

Government Gazette

0 F

WESTERN AUSTRALIA.

[Published by Authority.]

No. 51.] PERTH: FRIDAY, OCTOBER 27.

Strictly preserving Kangaroos within the South-West Division of the Colony. E.C. 345+

PROCLAMATION

Mestern Anstralia, to wit.

8989

GERARD SMITH,

(L.S.)

By His Excellency Lieut.-Colonel Sir GERARD SMITH, Knight Commander of the Most Distinguished Order of Saint Michael and Saint George, Governor and Commander-in-Chief in and over the Colony of Western Australia and its Dependencies, &c., &c.

WHEREAS by "The Game Act, 1892," the Governor is empowered, by Proclamation in the Government Gazette, to declare "That any bird or animal indigenous to Western Australia shall be at all times strictly preserved, either generally throughout the Colony or in any one or more portions thereof": AND WHEREAS it is deemed desirable that "Kangaroos" shall be strictly preserved within the South-West Division of the Colony, more particularly described in the Schedule hereto attached : Now THEREFORE I, the said Governor, with the advice of the Executive Council, do hereby declare "Kangaroos" within the limits described as aforesaid to be strictly preserved, and their destruction in any way is wholly forbidden except for purposes of human food.

Given under my hand and the Public Seal of the said Colony, at Perth, this 4th day of October, 1899.

> By His Excellency's Command, GEO. THROSSELL, Minister for Lands.

GOD SAVE THE QUEEN !!!

SCHEDULE.

Bounded on the West and South by the sea coast, including the islands adjacent to it; on the North by the Murchison River, from its mouth at Gantheaume Bay upwards to Bompas Hill, at the Great Northern bend of the said river; on the *East* by a South-Easterly line from Bompas Hill through Tallering Peak, the highest peak in the Wongau Hills, and Mount Stirling, in direction of the mouth of the Fitzgerald River, to a point West of Mount Ridley; thence East through said Mount Ridley to the sea coast.

[1899.

Closure of the Cemetery situate in Vale and Skinner Streets, Fremanile.

E.C. $\frac{2212}{69}$ Order in Council.

At the Executive Council Chamber, at Perth, this 12th day of July, 1899.

Present :

His Excellency the Governor.

The Honourables— The Colonial Treasurer, The Commissioner of Railways, The Minister for Lands, The Minister of Mines, The Attorney General, The Colonial Secretary.

W HEREAS by the provisions of "The Cemeteries Act, 1897," it is made lawful, in case

it should appear to the Governor that burials in any

Cemetery, under any law relating to Cemeteries or other burial ground or places of burial whatsoever,

should be wholly discontinued, or discontinued subject to any exception or qualification, for the Governor,

by order to be published in the *Government Gazette*, to direct that after a time mentioned in such Order.

not being less than three months from the date

thereof, burials in such Cemetery, or burial-place, ground, or place of burial shall be discontinued

wholly, or subject to any exception or qualification

+<u>79</u>3

mentioned in the same or any subsequent Order: AND WHEREAS it has been made to appear to the said Governor that it is advisable that, except in vaults at present owned by private persons, all burials should be discontinued in the Cemetery hereinafter described : Now, THEREFORE, His Excellency the Governor, by and with the advice and consent of the Executive Council, doth hereby direct that from and after the first day of November, 1899, burials within the limits of the Cemetery situate in Vale and Skinner Streets, Fremantle (Town Lots C 1 to C 8 inclusive) shall be wholly discontinued, except in cases where the special permission of the said Governor be first obtained.

F. D. NORTH,

Clerk of the Executive Council.

Closure of the East Perth Public Cemeteries. (The Cemeteries Act, 1897.)

E.C. $\frac{2213}{99}$ Order in Council.

At the Executive Council Chamber, at Perth, this 12th day of July, 1899.

Present :

His Excellency the Governor.

The Honourables— The Colonial Treasurer, The Commissioner of Railways, The Minister for Lands, The Minister of Mines, The Attorney General, The Colonial Secretary.

8<u>07</u>4

WHEREAS by the provisions of "The Cemeteries Act, 1897," it is made lawful (in case it should appear to the Governor that burials in any cemetery under any law relating to cemeteries or other burial ground or place of burial whatsoever should be wholly discontinued or discontinued subject to any exception or qualification) for the Governor, by order to be published in the Government Gazette, to direct that after a time mentioned in such order (not being less than three months from the date thereof) burials in such cemetery or burial place, ground, or place of burial shall be discontinued wholly, or subject to any exception or qualification mentioned in the same or any subsequent order: AND WHEREAS it has been made to appear to the said Governor that it is advisable that, except in vaults at present owned by private persons, all burials should be discontinued in the Public Cemeteries, East Perth: Now, THEREFORE, His Excellency the Governor, by and with the advice and consent of the Executive Council, doth hereby direct that from and after the first day of November, 1899, burials within the limits of the Public Cemeteries, East Perth, shall be wholly discontinued, except in cases where the special permission of the said Governor be first obtained.

F. D. NORTH,

Clerk of the Executive Council.

The Land Act, 1898.

E.C. $\frac{3378}{99}$ Order in Council.

At the Executive Council Chamber, at Perth, this 18th day of October, 1899.

Present:

His Excellency the Governor.

The Honourables— The Commissioner of Railways. The Minister of Mines. The Attorney General. The Colonial Secretary.

 $2\frac{67}{91}6$

WHEREAS by Section 43 of "The Land Act, 1898," it is made lawful for the Governor, by Order in Council, without issuing any deed of grant, to place any Reserve under the control of any Municipality, Road Board, or other person or persons, as a Board of Management, and to empower such Board to make, repeal, and alter by-laws for the control and management of such Reserves, and prescribe fees for depasturing thereon, and for other purposes: AND WHEREAS it is deemed expedient that Reserve 1944 (Peppermint Grove) should be placed under the control of the Chairman and Members of the Peppermint Grove Roads Board as a Board of Management: Now, THEREFORE, His Excellency the Governor, by and with the advice and consent of the Executive Council, doth hereby place the before-mentioned Reserve under the control of the Chairman and Members of the Peppermint Grove Roads Board as a Board of Management, and doth empower such Board to make, repeal, or alter by-laws for the control and management of the said Reserve, for prescribing fees for depasturing thereon, for directing the manner in which such fees shall be imposed, paid, collected, and disposed of, and to impose penalties not exceeding in any case £5 for any

impose penalties not exceeding in any case £5 for any breach thereof, and £2 a day for a continuing breach, but not more than £20 in the aggregate. F. D. NORTH,

D. NORTH, Clerk of the Council.

The Land Act, 1898.

E.C. 3430 Order in Council.

At the Executive Council Chamber, at Perth, this 18th day of October, 1899.

Present :

His Excellency the Governor.

The Honourables—

The Commissioner of Railways, The Minister of Mines, The Attorney General, The Colonial Secretary.

¹⁵³ W HEREAS by Section 43 of "The Land Act, 1898," it is made lawful for the Governor, by Order in Council, without issuing any deed of grant, to place any Reserve under the control of any Municipality, Road Board, or other person or persons, as a Board of Management, and to empower such Board to make, repeal, and alter by-laws for the control and management of such Reserves, and prescribe fees for depasturing thereon, and for other purposes: AND WHEREAS it is deemed expedient that Reserve $_{6896}$ (Cottesloe Sub-Lot 151, Recreation) should be placed under the control of the

Chairman and Members of the Cottesloe Roads Board as a Board of Management: Now, THERE-FORE, His Excellency the Governor, by and with the advice and consent of the Executive Council, doth hereby place the before-mentioned Reserve under the control of the Chairman and Members of the Cottesloe Roads Board as a Board of Management, and doth empower such Board to make, repeal, or alter by-laws for the control and management of the said Reserve, for prescribing fees for depasturing thereon, for directing the manner in which such fees shall be imposed, paid, collected, and disposed of, and to impose penalties not exceeding in any case £5 for any breach thereof, and £2 a day for a continuing breach, but not more than £20 in the aggregate.

F. D. NORTH, Clerk of the Council.

Justice of the Peace.

P. 1780

Premier's Department, Perth, 25th October, 1899.

IS Excellency the Governor in Executive Council has been pleased to appoint JAMES OGLE MOORE, of Mount Ida, to be a Justice of the Peace for the North Coolgardie Magisterial District.

> F. D. NORTH, Secretary to Premier.

No. 8282.-C.S.O.

Belgian Consul.

2074

Colonial Secretary's Office, Perth, 26th October, 1899.

IS Excellency the Governor in Executive Council has been pleased to provisionally recognise E. C. SHENTON as Belgian Consul at Perth, pending the receipt of Her Majesty's Exequatur.

OCT. BURT,

Under Secretary.

No. 8283.-C.S.O.

Colonial Secretary's Office,

 $204 \\ 99$ Perth, 26th October, 1899. IS Excellency the Governor in Executive Council has here Council has been pleased to appoint OCTAVIUS BURT to act as Inspector of Prisons during the absence on leave of J. B. Roe.

> OCT. BURT, Under Secretary.

No. 8224.-C.S.O.

Rottnest Stores.

Colonial Secretary's Office, $1\frac{30}{93}7$ Perth, 7th September, 1899. N future all Stores and other Goods for Rottnest, to be forwarded by the Contract Boat, should be left at the Queen's Warehouse, C. Store, Fremantle

> OCT. BURT, Under Secretary.

No. 8284.-C.S.O.

 $1\frac{92}{98}7$

Colonial Secretary's Office, Perth, 26th October, 1899.

IS Excellency the Governor in Executive Coun-cil has been placed to cil has been pleased to accept the resignation of Vincent Abbott as a member of the Local Board of Health at Wiluna, Lake Way.

> OCT. BURT, Under Secretary.

No. 8285.-C.S.O.

 $1\frac{9}{9}\frac{4}{9}6$

Early Closing Act, 1898.

Colonial Secretary's Office, Perth, 26th October, 1899.

THE Honourable the Colonial Secretary has been

Perth-Constable W. Walker, vice Corporal F. R. Fox. Fremantle-Constable J. H. Corry, vice Corporal A. E. Jones

Broad Arrow-Corporal A. E. Jones, vice Sergeant J. Smyth.

Coolgardie-Corporal M. Sullivan, vice Sergeant J. Smith.

OCT. BURT,

Under Secretary.

No. 8286.-C.S.O.

 $2 \frac{0}{3} \frac{6}{3} \frac{1}{3}$

The Industrial Schools Act, 1874.

Colonial Secretary's Office,

Perth, 26th October, 1899.

THE following Certificate, issued under "The Industrial Schools Act, 1874," is published in conformity with the requirements of the said Act.

OCT. BURT,

Under Secretary.

WESTERN AUSTRALIA, 2 TO WIT.

WHEREAS the Right Reverend Fulgentius Dominguez, Coadjutor Abbott of New Norcia, has applied, as the duly appointed Manager of the Boys' School and Orphanage at New Norcia, during the absence from the Colony of the Right Reverend Dr. Rosendo Salvado, Bishop of New Norcia, for a Certificate of Approval under "The Industrial Schools Act, 1874 :" This is to certify that I, Lieut.-Colonel Sir Gerard Smith, K.C.M.G., Governor of the said Colony, with the advice of the Executive Council, under and by virtue of the provisions of the afore-mentioned Act, hereby approve of the said Fulgentius Dominguez as the Manager of the said Boys' School and Orphanage at New Norcia.

> GERARD SMITH, (Signed) Governor.

25th October, 1899.

Crown Law Offices,

Perth, 26th October, 1899. C.L.D. 2097/99. Excellency the Governor in Executive Council has been pleased to appoint W. L. OWEN as Acting Resident Magistrate and Acting Magistrate of the Local Court at Broad Arrow, during the temporary absence on leave of L. R. Davis, from November 1st, prox.

W. F. SAYER,

Secretary Law Department.

C.L.D. No. 2915/99.

Crown Law Offices, Perth, 1st July, 1899.

IS Excellency the Governor in Executive been pleased to approve the Council has following days for holding the Local Courts at Niagara and Yerilla respectively :-

- Niagara.—July 11th, 1899; August 8th, 1899; September 12th, 1899; October 10th, 1899; and November 28th, 1899.
- Yerilla.-July 13th, 1899; August 10th, 1899; September 14th, 1899; October 12th, 1899; and November 30th, 1899.

W. F. SAYER, Secretary Crown Law Department.

12946 $\overline{99}$

12980 $\overline{99}$

Appointment.

Department of Lands and Surveys, Perth, 18th October, 1899.

IS Excellency the Governor in Executive Council has been pleased to make the following temporary appointment in the Department of Lands and Surveys :---

 $12632 \over 000$ J. F. HILL to be Clerk.

GEO. THROSSELL, Minister for Lands.

Clifton Estate, near Bunbury.

Reduction of Prices.

1463Department of Land and Surveys,
Perth, 4th October, 1899.

T is hereby notified, for general information, that His Excellency the Governor in Executive Council has been pleased to approve of the prices of the undermentioned lots within the Clifton Estate being reduced to the following amounts per acre :—

No. of	Price	No. of	Price				
Lot.	per Acre.	Lot.	per Acre.				
$2 \\ 3 \\ 13 \\ 14 \\ 18 \\ 23 \\ 24 \\ 25$	$\begin{array}{cccccccccccccccccccccccccccccccccccc$	27 28 29 30 31 32 34	£ s. d. 1 0 0 1 0 0				

Plans of the same, showing arrangement of the lots, reduced prices, description of the country, etc., will shortly be obtainable at this Office, and at the Offices of the Government Land Agents, Bunbury, York, Northam, Katanning, Newcastle, and Albany.

> R. CECIL CLIFTON, Under Secretary for Lands.

Regulation under The Fishery Act, 1889. (53 Vict., No. 4.)

Closure of Portion of Swan River, etc., against Net Fishing.



Department of Lands and Surveys, Perth, 18th September, 1899.

I T is hereby notified, for general information, that under Section 6 of "The Fishery Act, 1889," Sub-sections 1 and 2, His Excellency the Governor in Council declares it to be unlawful for any person to fish by means of any net or fixed engine (except for prawns) from 1st November next, in that portion of the Swan River extending downwards from a line drawn from the shore end of Point Walter Jetty to the Southern extremity of Point Resolution; also in that portion of the sea within a radius of a quarter of a mile from the Western extremity of the North Mole, Fremantle.

Every person committing a breach of this Regulation shall be liable, on conviction, to a penalty of not more than Twenty pounds, and shall forfeit the implements used and all fish which shall have been taken.

R. CECIL CLIFTON, Under Secretary for Crown Lands.

Roads Board Election.

Department of Lands and Surveys. Perth, 25th October, 1899.

C IS Excellency the Governor in Executive Council has been pleased to appoint Wednesday, 8th November proximo, to be the day on which the Open Court for the Revision of the Electoral Lists of the Broome Hill Roads Board District shall be held

R. CECIL CLIFTON,

Under Secretary for Lands.

Roads Board Election.

l epartment of Lands and Surveys, Perth, 26th October, 1899.

IS Excellency the Governor in Executive Council has been pleased to appoint Saturday, 28th October instant, to be the day on which the Open Court for the Revision of the Electoral Lists of the Preston Roads Board District shall be held.

R. CECIL CLIFTON,

Under Secretary for Lands.

Roads Board Election.

12915

12817

Department of Lands and Surveys, Perth, 26th October, 1899.

IS Excellency the Governor in Executive Council has been pleased to appoint Wednesday, the 1st day of November next, to be the day on which the Open Court for the Revision of the Electoral Lists of the Dundas Roads Board District shall be held.

R. CECIL CLIFTON,

Under Secretary for Lands.

Roads Board Election.

Department of Lands and Surveys, Perth, 25th October, 1899.

IS Excellency the Governor in Executive Council has been pleased to appoint Saturday, the 4th day of November next, to be the day on which the Open Court for the Revision of Electoral Lists of the Plantagenet Roads Board District shall be held.

R. CECIL CLIFTON,

Under Secretary for Lands.

The Land Act, 1898.

Regulation for the Conservation of Boronia.

14213 Dep

Department of Lands and Surveys, Perth, 25th October, 1899.

IS Excellency the Governor in Executive Council cil has been pleased to make the following Regulation under the provisions of Section 161 of "The Land Act, 1898":—

No person shall gather or injure any Boronia plant within the area of Albany Suburban Lot

356 (Reserve $\stackrel{\wedge}{6862.}$)

Any person offending against this Regulation shall be liable to a penalty not exceeding £20, to be recovered in a Court of Summary Jurisdiction.

> R. CECIL CLIFTON, Under Secretary for Lands.

90<u>5</u>9 99

 $7 \frac{7}{8} \frac{1}{9}$

5 6 5 1

2 + 6 + 9 = 8

Townsite of York.

Residential Lots open for Selection.

Department of Lands and Surveys Perth, 18th October, 1899.

T is hereby notified, for general information, that 31 lots within the Townsite of York will be thrown open for selection as "Residential Lots," on and after Wednesday, the 15th day of November prox., in accordance with Regulations published in the Government Gazette of 31st March, 1899, page 960.

The lots now offered for selection are numbered as follows :--262, 264 to 276 inclusive, 278, 362 to 369 inclusive, 442 to 447 inclusive, 453, and 454.

Plans of the same, showing the arrangement of the lots referred to, are now obtainable at this Office. and the Offices of the Government Land Agents, York, Northam, and Newcastle.

R. CECIL CLIFTON,

Under Secretary for Lands.

Preston Agricultural Area,

Additional Lots open for Selection (Under Section 60 of The Land Act, 1898).

Department of Lands and Surveys, Perth, 11th October, 1899.

T is hereby notified, for general information, that six additional Lots within Preston Agricultural Area have been surveyed, and, with the exception of those which have been reserved, will be open for selection under Section 60 of "The Land Act, 1898," on and after Monday, the 23rd October instant.

The lots now surveyed are numbered from 242 to 247 inclusive.

Lots 246 and 247 have been reserved.

The price of the lots now open will for the present be £1 per acre.

Plans of the same, showing the arrangement of the lots referred to, will shortly be obtainable at this Office, and the Office of the Government Land Agent, Bunbury.

R. CECIL CLIFTON,

Under Secretary for Lands.

Regulation prohibiting Catting of Timber on State Forest at Menzies.

10262

Department of Lands and Surveys, Perth, 19th October, 1899.

IS Excellency the Governor in Executive Council has been pleased to make the following Regulation under the provisions of Section 161 of "The Land Act, 1898":---

No person shall fell, cut, split, or remove any timber growing or standing on the area of Crown Land, hereafter to be known and distinguished as "Menzies State Forest," the boundaries of which are described hereunder:

Bounded on the North and West by lines starting from a point situate about 120 chains East from the South East corner of Reserve $\stackrel{\mbox{\ensuremath{\mathbb{A}}}}{_{5064}}$ (Water), and extending East about 66 chains 67 links, and South about 120 chains; the oppo-site boundaries being parallel and equal.

Any person offending against this Regulation shall, on conviction, be subject to a penalty not exceeding $\pounds 20$.

R. CECIL CLIFTON,

Under Secretary for Lands.

Bucklaud Hill Roads Board District.

Department of Lands and Surveys, Perth, 4th October, 1899.

T is hereby notified, for general information, that under the provisions of "The Roads Act, 1888" (52nd Victoria, No. 16), His Excellency the Governor in Executive Council has been pleased to designate and define the Buckland Hill District as a Roads Board District, the boundaries of which are described hereunder:

Bounded on the North by the South side of Johnston Street; on the Eastward and Southward by the right bank of the Swan River, and the East and part of the North boundaries of North Fremantle Townsite; and on the Westward by the Eastern side of the Eastern Railway Reserve.

> R. CECIL CLIFTON, Under Secretary for Lands.

Townsite of Broad Arrow.

Additional Town Lots open for Sale.

Department of Lands and Surveys, Perth, 4th October, 1899.

T is hereby notified, for general information, that and and a second second nine additional Town Lots within the Townsite of Broad Arrow have been laid out, and, exclusive of those which have been "excepted," are now open for sale.

The additional allotments now surveyed are numbered as follows :- 487 to 492 inclusive, 495, 496, and 498.

Lots 491, 495, 496, and 498 have been "excepted from sale " as $\wedge 6865$.

Crown Grants for the lots will only extend to a depth of 40 feet below the natural surface of the ground.

The upset prices at which these additional allotments will be offered for sale by public auction, as provided by "The Land Act, 1898," will for the present be as follows :--

£40 each—Lots 487 to 490 inclusive.

£50—Lot 492.

Plans of the same, showing the arrangement of the lots referred to, will shortly be obtainable at this Office, and Warden's Office, Broad Arrow Goldfield.

R. CECIL CLIFTON,

Under Secretary for Lands.

Roads Board Election.

Department of Lands and Surveys Perth, 5th October, 1899.

IS Excellency the Governor in Executive Coun-cil has been placed to are cil has been pleased to appoint the following dates in connection with the Annual Election of the Canning Roads Board (under Section 26 of "The Roads Act, 1888") :-

Preparation of Electoral Lists

 $12046 \\ 99$

- Tuesday, 10th October, 1899. Latest date on which ad-

ditions or objections to Lists may be received by Returning Officer by Saturday, 21st October, 1899. registered letter

Open Court for Revision of Friday, 10th November, 1899. Lists

R. CECIL CLIFTON,

Townsite of Albany.

Additional Suburban Lots open for Sale.

Department of Lands and Surveys,

Perth, 14th June, 1899.

TT is hereby notified, for general information, that 85 additional Suburban Lots have been laid out 85 additional Suburban Lots have been laid out within the Townsite of Albany, and with the exception of those which have been reserved, temporarily reserved, and "excepted," are now open for sale.

The additional allotments now surveyed are numbered as follows :---314 to 355 inclusive, and 357 to 399 inclusive. Sub. Lots 330, 336, 397, and 398 are "excepted from sale," Sub. Lot 379 reserved for water, and Sub. Lot 399 temporarily reserved.

The upset prices at which the additional Sub. Lots now open will be offered for sale by public auction, as provided by "The Land Act, 1898," will for the present be as follows :---

£5-Lot 335.

£6 each-Lots 334, 360, 361.

- £7 each—Lots 362 to 366 inclusive, 369, 373, and 374.
- £8 each-Lots 332, 333, 353 to 355 inclusive, 357, 358, 359, 368, 372, 376, 377, 378, and 396.
- £9 each-Lots 316, 325 to 329 inclusive, 375, and 380.
- £10 each—Lots 317, 331, 351, 352, 367, 370, 371, 382, 386, 387, and 388.
- £11—1.ot 381.

544 99

£12 each—Lots 314, 315, 318 to 324 inclusive, 337 to 350 inclusive, 383, 384, 385, 389 to 395 inclusive.

Lots 357, 358, 371 to 378 inclusive are now open for sale, under the conditions applying to Suburban Lands (12 months to complete payment and two years to fence external boundaries).

The balance of the lots are thrown open under the Regulations published in the Government Gazette of the 24th March, 1899, relating to the sale of Suburban Lots for cultivation.

Plans of the same, showing the arrangement of the lots referred to, will shortly be obtainable at this Office, and at the Offices of the Government Land Agents, Albany and Katanning.

> R. CECIL CLIFTON, Under Secretary for Lands.

The Land Act, 1898.

Portions of late Reserve 2962 (Lake Mealup) thrown open for Selection.

> Department of Lands and Surveys, Perth, 29th June, 1899.

IS Excellency the Governor in Executive Council has been pleased to approve of Murray Locations 427 to 431 inclusive (late Reserve 2962 Lake Mealup), with the exception of Location 429, which has been reserved, being thrown open for selection under Section 55 of "The Land Act, 1898," on and after Wednesday, 19th day of July proximo, at (10s.) Ten shillings per acre; also of the maximum area granted to any one person being limited to Fifty acres in accordance with Section 67 of the said Act. The boundaries of the Locations referred to are subject to alteration on survey.

R. CECIL CLIFTON,

Under Secretary for Lands.

Townsite of Bardoc.

(BROAD ARROW GOLDFIELD.)

Additional Town and Residential Lots open for Sale and Selection.

10332

Department of Lands and Surveys, Perth, 14th June, 1899.

T is hereby notified, for general information, that 18 additional Town Lots and 22 Residential Lots have been laid out within the Townsite of Bardoc, and, exclusive of those which have been "excepted," are now open for sale and selection.

The additional allotments now surveyed are numbered from 145 to 184 inclusive.

Lots 150, 153, 154, 159, 165, 166, 170, and 179 have been "excepted" from sale and occupation.

Crown Grants and Leases for the lots will only extend to a depth of 40 feet below the natural surface of the ground.

Lots 155 to 158 inclusive, 167, 168, 169, 171 to 178 inclusive, and 180 to 184 inclusive, will be thrown open for selection on and after 10th July prox. as residential lots, in accordance with the Regulations published in the Government Gazette of the 31st March, 1899, page 960.

The upset prices at which the additional allotments now open as Town Lots will be offered for sale by public auction, as provided by "The Land Act, 1898," will for the present be as follows :-

£10 each—Lots 146 to 149 inclusive, 151, 152, and 160 to 163 inclusive.

£12 each—Lots 145 and 164.

12006

7810

Plans of the same, showing the arrangement of the lots referred to, are now obtainable at this office, and at the Warden's Office, Broad Arrow Goldfield, and Inspecting Surveyor's Office, Coolgardie.

R. CECIL CLIFTON,

Under Secretary for Lands.

NOTICE.

Licenses and Crown Grants.

Department of Lands and Surveys, Perth, 27th July, 1899.

T is hereby notified, for general information, that any number of adjoining Town or Suburban Lots purchased from the Crown by one person may, on the written request of the purchaser, if such request is made before or at the time of completion of the purchase, be included in one License (and subsequently in one Crown Grant), and during the currency of such License it may be mortgaged or transferred on payment of the one fee.

> R. CECIL CLIFTON, Under Secretary for Lands.

Albany Town Lot 96.

Open for Sale.

Department of Lands and Surveys, Perth, 9th August, 1899.

T is hereby notified, for general information, that Albany Town Lot 96 is now open for sale.

The upset price for this allotment will for the present be £30.

R. CECIL CLIFTON,

Under Secretary for Lands.

4582

 $3\frac{7.9}{0.5}0$

4500

Townsite of Coolgardie.

Residential Lots open for Selection.

4087

Department of Lands and Surveys,

Perth, 26th July, 1899. T is hereby notified, for general information, that 32 Residential Lots have been laid out within the Townsite of Coolgardie, and, exclusive of those which have been "excepted," will be thrown open for selection on and after Wednesday, the 16th day of August proximo, in accordance with the Regulations published in the Government Gazette of 31st March last, page 960.

Lots 1871, 1873 to 1876 inclusive, 1879 to 1882 inclusive, 1886, 1888, 1891, to 1897 inclusive, 1902, 1903, 1907, and 1908 will be open for selection on above-mentioned date.

Lots 1867, 1868, 1869, 1870, 1877, 1878, 1889, 1890, 1909, and 1910 have been "excepted" from selection (Λ 6766).

Plans of the same, showing the arrangement of the lots referred to, are now obtainable at this Office, and at the Offices of the Warden and Inspecting Surveyor, Coolgardie Goldfield.

R. CECIL CLIFTON,

Under Secretary for Lands.

Townsite of Fremantle.

Residential Lots open for Selection.

 $3 \frac{30}{00} 3$

Department of Lands and Surveys, Perth, 9th August, 1899.

T is hereby notified, for general information, that 74 lots have been laid out within the Townsite of Fremantle, and, will be open for selection as Residential Lots on and after Monday, 21st August instant, subject to the Regulations published in the *Government Gazette* of the 31st March last, page 960.

1156 inclusive; 1274 to 1282 inclusive; 1293 to 1300 inclusive, and 1390 to 1418 inclusive.

Plans of the same, showing the arrangement of the lots referred to, will shortly be obtainable at this Office, and at the Office of the Government Land Agent, Fremantle.

> R. CECIL CLIFTON, Under Secretary for Lands.

Townsite of Kalgoorlie (East Coolgardie Goldfield).

Additional Town Lots open for Sale.

 $5\frac{41}{97}8$

Department of Lands and Surveys, Perth, 21st June, 1899.

I T is hereby notified, for general information, that 23 additional Town Lots have been laid out within the Townsite of Kalgoorlie, and are now open for sale.

The additional allotments now surveyed are numbered as follows:--871r to 888r inclusive, and 1204r to 1208r inclusive.

Crown Grants for the lots will only extend to a depth of 40 feet below the natural surface of the ground.

The upset prices at which these additional allotments will be offered for sale by public auction, as provided by "The Land Act, 1898," or be open under Section 30 of "The Goldfields Act," will for the present be as follows :—

£7--Lot 1205R.

£10 each--Lots 879r to 882r inclusive, and 1204r.

£12 each—Lots 883r to 888r inclusive.

£14 each—Lots 875r to 878r inclusive, and 1206r to 1208r inclusive.

£16 each—Lots 871r to 874r inclusive.

Plans of the same, showing the arrangements of the lots referred to, are now obtainable at this Office, and at the Warden's Office, East Coolgardie Goldfield, and Inspecting Surveyor's Office, Coolgardie.

> R. CECIL CLIFTON, Under Secretary for Lands.

The Land Act, 1898.

Regulation relating to Improvements on Reserves set apart for Public Bodies or Institutions other than Religious Denominations.

> Department of Lands and Surveys, Perth, 16th August, 1899.

IS Excellency the Governor has been pleased to make the following Regulation under, Section 161, Sub-section 9, of "The Land Act, 1898":---

Blocks of land reserved for Public Bodies or Institutions other than Religious Denominations shall, within 12 months of the date of reservation, be utilised in a *bonâ fide* manner for the purpose for which they have been set apart, failing which the reservation shall be cancelled; provided that where good and sufficient reason is shown for not utilising the land as aforesaid within the time allowed, the Minister may, in his discretion, extend such time for a further period not exceeding 12 months, but no Crown grant or lease of such lands shall be issued until the Minister is satisfied that this regulation is being complied with.

> R. CECIL CLIFTON, Under Secretary for Lands.

Townsite of Cue.

Residential Lots open for Selection.

Department of Lands and Surveys, Perth, 16th August, 1899.

I T is hereby notified, for general information, that 17 Residential Lots within the Townsite of Cue, and exclusive of those which have been excepted from sale or occupation, will be open for selection on and after the 1st day of September proximo, in accordance with Regulations published in the *Government Gazette* of 31st March, 1899, page 960.

The lots now surveyed are numbered from 249 to 265 inclusive.

Residential Lots 249, 258, 259, 264, and 265 have been excepted from sale or occupation $\begin{pmatrix} \Lambda \\ 6749 \end{pmatrix}$.

Plans of the same, showing the arrangement of the lots referred to, will shortly be obtainable at this Office, and the Warden's Office, Murchison Goldfield.

R. CECIL CLIFTON,

 $6\frac{9}{9}\frac{1}{6}5$

Townsite of Gingin.

Amended Boundaries and Suburban Lots open for Sale.

Department of Lands and Surveys, Perth, 13th July, 1899.

IS Excellency the Governor in Executive Council has been pleased to approve of the following Boundaries of the Townsite of Gingin in lieu of those published in the *Government Gazette* of the 12th December, 1871, which are hereby cancelled, and to order that the Crown Lands included within the area hereinafter particularised be classed as Town and Suburban :--

Bounded by lines starting from the North-East corner of Swan Location 375, and extending East 32 chains 67 links to the Eastern boundary of Swan Location 398, and along it North to the South boundary of Swan Location 155; thence East to the right bank of Gingin Brook, and along it Easterly, Southerly, and Westerly to a point North of the North-East corner of Gingin Town Lot 33; thence South to a post marked A, passing through a post situate 1 chain 64 links West and about 5 chains 50 links South from a post marked C; thence West 36 chains 2 links, passing along the North boundary of Swan Location 371 to an angle in the East boundary of Swan Location 378; and thence North 10 chains 33 links to the Western boundary of Roe Street, and North-West 1 chain 78 links to the North boundary of swan Location 273; thence North about 12 chains, passing along the West boundary of Swan Location 326 to the left bank of the Gingin Brook, and along it upwards to the North-West corner of Swan Location 262; thence North-West 1 chain 60 links, crossing said brook to an angle in Swan Location 265, and North along the Eastern boundaries of Swan Location 265, 316, 370, and 375 to the starting point. Excluding Swan Location 1418.

Also it is hereby notified, for general information, that 36 Suburban Lots have been surveyed within this Townsite, and with the exception of those which have been excepted from sale, reserved, and temporarily reserved, are now open for sale.

The allotments now surveyed are numbered from 1 to 36 inclusive.

Allotments 1, 26, and 27 have been excepted from sale, 36 reserved, and 32 to 35 inclusive have been temporarily reserved.

The upset prices at which the allotments will be offered for sale by public auction, as provided by "The Land Act, 1898," will for the present be as follows:—

£12 each—Lots 2 to 11 inclusive.

£15 each—Lots 12, 22 to 25 inclusive, and 28 to 31 inclusive.

£20 each—Lots 14 to 21 inclusive, and 32.

£23- -Lot 33.

£25-Lot 34.

£30-Lot 35.

£35—Lot 13.

These allotments are thrown open for sale under the Regulations published in the *Government Gazette* of the 24th March, 1899, relating to the sale of Suburban Lots for cultivation.

Plans of the same, showing the arrangement of the lots referred to, will shortly be obtainable at this Office.

R. CECIL CLIFTON,

Under Secretary for Lands.

Townsite of Colliefields.

Collie River Coal Mining District.

Residential Lots open for Selection.

Department of Lands and Surveys, Perth, 26th July, 1899.

T is hereby notified, for general information, that 99 Residential Lots have been laid out near the Wallsend Coal Mine, Colliefields, and, exclusive of those which have been "excepted," will be open for selection on and after Tuesday, 8th August proximo, in accordance with Regulations published in the *Government Gazette* of the 31st March, 1899, page 960.

The lots now surveyed are numbered 357 to 455 inclusive.

Residential Lots 357, 367, 384, 396, 397, 418, 419, 443, 444, 451, 452, and 454 have been "excepted" \wedge

from sale or occupation $\bigwedge^{\Lambda}_{(6770)}$.

 $8\frac{7}{0}\frac{7}{7}1$

Residential Lots 453 and 455 have been temporarily reserved.

Plans of the same, showing the arrangement of the lots referred to, will shortly be obtainable at this Office and the Office of the Registrar, Collie River Coal Mining District.

> R. CECIL CLIFTON, Under Secretary for Lands.

Townsite of Katanning.

(GREAT SOUTHERN RAILWAY.)

Additional Suburban Lots and Working Men's Blocks open for Sale and Selection.

Department of Lands and Surveys, Perth, 6th June, 1899.

T is hereby notified, for general information, that 21 additional Lots have been laid out within the Townsite of Katanning, and, with the exception of those which have been "excepted," are now open for sale and selection.

The additional allotments now surveyed are numbered as follows :--437 to 457 inclusive.

Suburban Lots 445 and 457 have been "excepted from sale."

The upset price at which Lots 437 to 444, and 446 to 450 (both inclusive) will be offered for sale by public auction, as provided by "The Land Act, 1898," will for the present be £18 each.

Sub. Lots 437 to 444 inclusive, and 446 to 450 inclusive, are thrown open for sale under the Regulations published in the *Government Gazette* of the 24th March, 1899, relating to the sale of Suburban Lots for cultivation.

Lots 451 to 456 inclusive are thrown open as "Working Men's Blocks," under Part IX. of "The Land Act, 1898," Section 88, at £18 per lot.

Plans of the same, showing the arrangement of the lots referred to, will shortly be obtainable at this Office, and at the Offices of the Government Land Agents, Katanning and Albany.

> R. CECIL CLIFTON, Under Secretary for Lands.

5614

 $9\frac{57}{97}6$

 $11043 \\ 97$

 $\frac{4}{9} \frac{6}{7} \frac{5}{7} \frac{3}{7}$

Southern Cross.

Residential Lots open for Selection.

Department of Lands and Surveys, Perth, 9th August, 1899.

8627 T is hereby notified, for general information, that COLUMN THE OWNER 18 Lots within the Townsite of Southern Cross will be thrown open for selection as Residential Lots on and after Wednesday, the 23rd day of August inst., in accordance with Regulations published in the Government Gazette of 31st March, 1899, page 960.

The lots now offered for selection are numbered from 205 to 222 inclusive.

Plans of the same, showing the arrangement of the lots referred to, are now obtainable at this Office, and the Offices of the Warden, Southern Cross, and the Government Land Agents, York and Northam.

R. CECIL CLIFTON,

Under Secretary for Lands.

Townsite of Hester.

(DONNYBROOK-BRIDGETOWN RAILWAY.)

Department of Lands and Surveys, Perth, 9th August, 1899.

Excellency the Governor in Executive \mathbf{IS} Council, by virtue of the powers given him by "The Land Act, 1898," has been pleased to order that the Crown lands included within the area hereinafter particularised be classed as Town and Suburban, to form a Townsite on the Donnybrook-Bridgetown Railway, hereafter to be known and distinguished as "Hester":--

Bounded by lines starting from the intersection of the North boundary of C.P. 49/929 with the East side of the Donnybrook-Bridgetown Railway Reserve, and extending West about 35 chains, North about 52 chains, East about 60 chains, and South to the South side of a public road passing along the North boundary of C.P. 48/2985 (618); thence Westerly and Southerly, passing along part of said Northern and the Western boundaries of C.P. 48/2985 afore-said to the starting point. said to the starting point.

R. CECIL CLIFTON,

Under Secretary for Lands.

Townsite of Menzies.

Reduction in the Upset Prices of Town Lots South of Kensington Street.

Department of Land and Surveys, Perth, 16th August, 1899.

T is hereby notified, for general information, that the upset prices of Menzies Town Lots lying South of Kensington Street have been reduced, as follows :-

- £30 each.-Lots 452 to 457 inclusive, and 459 £25 each.—Lots 440 to 449 inclusive.
- £15 each.-Lots 430 to 439 inclusive, 415 to 424 inclusive, 736, 737, 739 to 748 inclusive, and 751 to 755 inclusive.
- £10 each.—Lots 375 to 414 inclusive, 756, 757, 759 to 765 inclusive, and 845.
- £5 each .--- Lots 365 to 374 inclusive, 472 to 541 inclusive, 543 to 547 inclusive, and 805.

R. CECIL CLIFTON, Under Secretary for Lands.

Townsite of Albany.

Residential Lots open for Selection.

Department of Lands and Surveys, Perth, 9th August, 1899.

T is hereby notified, for general information, that 52 lots have been laid out within the Townsite of Albany, and, exclusive of those which have been "excepted from sale or occupation." will be open for selection as Residential lots on and after Tuesday, 29th of August instant, subject to the Regulations published in the Government Gazette of the 31st March, 1899, page 960.

The lots now surveyed are numbered as follows :----571 to 584 inclusive, 588 to 625 inclusive.

Lots 577, 594, 599, 617, 621, and 625 have been "excepted from sale or occupation." $(\Lambda 6781.)$

Plans of the same, showing the arrangement of the lots referred to, will shortly be obtainable at this Office, and at the office of the Government Land Agent, Albany.

> R. CECIL CLIFTON, Under Secretary for Lands.

Townsite of Leonora.

(MOUNT MARGARET GOLDFIELD.)

Additional Town Lots open for Sale.

Department of Lands and Surveys, Perth, 14th June, 1899.

T is hereby notified, for general information, that 75 additional Town Lots have been laid out within the Townsite of Leonora, and with the exception of those which have been "reserved" and "excepted," are now open for sale.

The additional allotments now surveyed are numbered from 83 to 157 inclusive.

Town Lot 157 has been reserved for public buildings, and Lots 83, 84, 95, 96, 99, 112, 113, 127, 128,

137, 138, 142, 143, 153, and 154 $\stackrel{\pi}{(6723)}$ have been "excepted from sale."

Crown Grants for the lots will only extend to a depth of 40 feet below the natural surface of the ground.

The upset prices at which the allotments now open will be offered for sale by public auction, as provided by "The Land Act, 1898," will, for the present, be as follows :-

- £10 each.—Lots 134, 135, 136, 139, 150, 151, 152, and 155.
- £12 each.—Lots 85 to 89 inclusive, 100 to 105 inclusive, 133, 140, 149, and 156.
- £15 each.—Lots 90, 92, 93, 94, 97, 106, 108 to 111 inclusive, 115 to 118 inclusive, 126, 129, 130, 131, 144, 145, 146, and 147.
- £20 each.-Lots 91, 98, 107, 114, 119 to 123 inclusive, 125, 132, 141, and 148.

£25—Lot 124.

Plans of the same, showing the arrangement of the lots referred to, will shortly be obtainable at this Office, and at the office of the Warden, Mount Margaret Goldfield.

R. CECIL CLIFTON, Under Secretary for Lands.

Amended Boundaries.

Department of Lands and Surveys, Perth, 16th August, 1899.

IS Excellency the Governor in Executive Council has been pleased to approve of the following

boundaries of the Townsite of Kanowna, in lieu of those published in the Government Gazette of the 23rd December, 1898, which are hereby cancelled :-

Bounded by lines starting from a point situate 1 chain 50 links West from the South-West corner of Kanowna 50 links West from the South-West corner of Kanowna Town Lot 337, and extending 0° 3′ 23 chains 75 links, 90° 3′ 6 chains 75 links, 0° 3′ 4 chains, 90° 3′ 10 chains $52\frac{1}{10}$ links, 0° 3′ 16 chains 84 links, 90° 3′ 58 chains 28 links, 180° 3′ 22 chains 34 links, 270° 3′ 17 chains 75 links, 180° 3′ 69 chains 9 links, 270° 3′ 71 chains 31 links, 0° 3′ 46 chains 84 links, 90° 3′ 13 chains 50 links to the starting point. To include also late Gold Wining Losso 868× include also late Gold Mining Lease 868x.

Excluding all lands at present legally held under the Goldfields Act and Regulations, except those held under business license or as residence areas.

> R. CECIL CLIFTON, Under Secretary for Lands.

Townsite of Malcolm.

Town Lot 131 thrown open for Sale.

 $9\frac{85}{97}9$

11698

Department of Lands and Surveys,

Perth, 26th July, 1899. T is hereby notified, for general information, that Lot No. 131, within the Townsite of Malcolm, is now open for sale.

The upset price at which this allotment will be offered for sale by public auction, as provided by "The Land Act, 1898," will for the present be £20.

Crown Grant of this allotment will only extend to a depth of 40 feet below the natural surface of the ground.

Plans of the same, showing the arrangement of the lot referred to, are now obtainable at this Office, and at the Warden's Office, Mount Margaret Goldfield.

> R. CECIL CLIFTON, Under Secretary for Lands.

Townsite of Menzies.

(NORTH COOLGARDIE GOLDFIELD.)

Additional Town Lots open for Sale.

Department of Lands and Surveys, Perth, 9th August, 1899.

T is hereby notified, for general information, that 23 additional Town Lots have been laid out within the Townsite of Menzies, and, exclusive of those which have been reserved or "excepted" from sale, are now open for sale.

The additional allotments now surveyed are numbered from 867 to 889 inclusive.

Town Lots 886 and 887 have been reserved, and lots 871, 872, 883, 884, and 889 (6788) have been excepted from sale.

Crown Grants for the lots will only extend to a depth of 40 feet below the natural surface of the ground.

The upset prices at which these additional allotments will be offered for sale by public auction, as provided by "The Land Act, 1898," will, for the present, be as follows :--

£40—Lot 875.

£30 each—Lots 867 to 870 inclusive, 873, 874 876 to 882 inclusive, 885, and 888.

Plans of the same, showing the arrangement of the lots referred to, are now obtainable at this Office and at the Offices of the Warden, North Coolgardic Goldfield, and Inspecting Surveyor, Coolgardie Goldfield.

R. CECIL CLIFTON,

Under Secretary for Lands.

Townsite of Wagerup.

(SOUTH-WESTERN RAILWAY.)

New Town and Suburban Lots and Working Men's Blocks open for Sale.

 $1\frac{26}{08}4$

Department of Lands and Surveys, Perth, 31st May, 1899.

IS Excellency the Governor in Executive Council, by virtue of the powers given him by "The Land Act, 1898," has been pleased to order that the Crown Lands included within the area hereinafter particularised be classed as Town and Suburban, to form a Townsite on the South-Western Railway, hereafter to be known and distinguished as "Wagerup ":-

Bounded by lines starting from the South-East corner of Wellington Location 895, and extending 180° 1' 44 chains 34 links, 269° 56' 74 chains 18 links to the East side of the 34 links, 269° 56° 74 chans 18 links to the East side of the South-Western Railway Reserve, and along said side of Railway Reserve Northward to the South boundary of Harvey A.A. Lot 173; thence East 13 chains 90 links to the West side of the Perth-Bunbury Road, and along said side of road South-Easterly to a point West of the South-West corner of said Location 895; thence 90° 1' along the Southboundary of Location 895 aforesaid to the starting point.

The allotments already surveyed are numbered from 1 to 45 inclusive.

Lots 6, 43, 44, and 45 have been reserved, and Lots 7, 10, 13, 17, 18, and 38 "excepted from sale."

Lots 1 to 27 inclusive (exclusive of reserves and "exceptions from sale") are thrown open as Town Lots.

Lots 28, 29, 30, 34, 35, 36, and 37 are thrown open as Suburban Lots (12 months to complete payment, and two years to fence external boundaries).

Lots 31, 32, 33, 39, 40, 41, and 42 are open for selection as Working Men's Blocks, in accordance with the provisions of Part IX. of "The Land Act, 1898," Section 88.

The upset prices at which these lots will be offered for sale by public auction, as provided by "The Land Act, 1898," will, for the present, be as follows :----

- $\pounds 12.-Lot 1.$
- £10 each.-Lots 2, 3, 28 to 37 inclusive, and 39 to 42 inclusive.
- £8 each.—Lots 4, 5, 8, 12, 14, 15, 20, 21, 25, and 26.

£6 each.—Lots 9, 11, 22, 23, 24, and 27.

£5 each.—Lots 16 and 19.

Plans of the same, showing the arrangement of the Lots referred to, will shortly be obtainable at this Office, and at the Office of the Government Land Agent, Bunbury.

R. CECIL CLIFTON,

Under Secretary for Lands.

 $2\frac{4}{9}\frac{7}{9}5$

Mt. Hardey Estate.

Reduction of Prices of Lots within Mt. Hardey Estate (near York).

 $1\frac{1}{9}\frac{5}{8}7$

Department of Lands and Surveys, Perth, 23rd August, 1899.

T is hereby notified, for general information, that His Excellency the Governor in Executive Council has been pleased to approve of the prices of the following Lots within the Mt. Hardey Estate being reduced :-

Lots 10, 11, 12, 13, 14, 15, 17, 19, 20, 25, 28, 36, 37, 42, and 98.

Plans, showing arrangement of these lots, reduced prices, description of country, etc., will shortly be obtainable at this Office, and the Offices of the Government Land Agents, York, Northam, Albany, Bunbury, Katanning, and Newcastle.

R. CECIL CLIFTON,

Under Secretary for Lands.

Reductions in the Upset Price of Mt. Hardey Suburban Area Lots.

 $3\frac{50}{98}7$

Department of Lands and Surveys,

Perth, 23rd August, 1899. T is hereby notified, for general information, that the Upset Prices of the undermentioned Mt. Hardey Suburban Lots have been reduced as follows:

 $\pounds 11$, Lot 89; $\pounds 12$, Lot 51; $\pounds 13$, Lot 50; £14, Lot 90; £15, Lot 88; £18, Lot 70; £20, Lot 87; £25, Lot 82; £26, Lot 83; £27, Lot 91; £31, Lot 95; £34, Lot 86; £35, Lot 85; £41, Lot 84.

These lots will be sold in accordance with the Regulations relating to the sale of Suburban Lands for Cultivation, published in the Government Gazette of 24th March, 1899, page 898.

> R. CECIL CLIFTON, Under Secretary for Lands.

Cancellation of Homestead Farms.

Department of Lands and Surveys, Perth, 10th August, 1899.

T is hereby notified, for general information, that the undermentioned Homestead Farms have been cancelled for non-compliance with the conditions under which they were granted, and the land contained therein will be again open for selection on and after the 1st September, 1899.

Corr. No.	No.	Agricultural Area or District.		No. of Lot.	Name of Selector.
8 <u>06</u> 3 95	15/1618	Preston		part of 217	Jackson, F. C.
$9 \frac{317}{99} 7 7 5 \frac{99}{97} 9 4 6 \frac{009}{98} 1 \frac{829}{97} 9 1 2 \frac{760}{97} 0 0 0 0 0 0 0 0 0 0 0 0 0 0 0 0 0 0 0$	15/1658 15/727 15/1247 15/610 15/1167	Swan Williams Jandakot Meckering Swan	···· ··· ···	162 part of 102	Stone, John Fallan, S. O. Kaye, Henry Brabham, Thos. A. Revitt, Chris.

R. CECIL CLIFTON, Under Secretary for Lands.

Cotteslee Suburban Area.

(ABOUT 11 MILES WEST OF CLAREMONT RAIL-WAY STATION.)

Residential Lots open for Selection.

Department of Lands and Surveys, 2285 99 Perth, 9th August, 1899.

T is hereby notified, for general information, that 30 additional Suburban Lots have been laid out within the Cottesloe Suburban Area, and, exclusive of those which have been "excepted from sale or occupation," will be thrown open for selection on and after Monday, 21st August instant, as Residential Lots, in accordance with the Regulations published in the Government Gazette of the 31st March, 1899, page 960.

The additional allotments now surveyed are numbered from 121 to 150 inclusive.

Sub. Lots 130, 140, and 141 have been "excepted from sale or occupation" as $\bigwedge^{\wedge}_{(6783)}$.

Plans of the same, showing the arrangement of the lots referred to, will shortly be obtainable at this Office, and the Government Land Agent's Office, Fremantle.

> R. CECIL CLIFTON, Under Secretary for Lands.

Bayley Suburban Area. (NEAR COOLGARDIE.)

New Suburban Lots open for Sale.

Department of Lands and Surveys, Perth, 2nd August, 1899.

IS Excellency the Governor in Executive . Council, by virtue of the powers given him by "The Land Act, 1898," has been pleased to order that the Crown Land included within the boundaries of Reserve $\stackrel{\wedge}{4650}$ (Coolgardie Goldfield) be classed as Suburban Land, hereafter to be known and distinguished as "Bayley Suburban Area."

5954

The allotments now surveyed are numbered from 1 to 24 inclusive.

Sub. Lots 1, 8, 11, 13, 20, and 23 have been "excepted from sale" \bigwedge^{Λ} (6772).

Crown Grants for the lots will only extend to a depth of 40 feet below the natural surface of the ground.

The upset prices at which the remaining allotments will be offered for sale by public auction, as provided by "The Land Act, 1898," will for the present be as follows :-

£8 each—Lots 4, 5, 9, 12, 16, 17, 21, and 24.

£4 each—Lots, 2, 3, 6, 7, 10, 14, 15, 18, 19, and 22.

Plans of the same, showing the arrangement of the lots referred to, will shortly be obtainable at this Office, and the Offices of the Warden and Inspecting Surveyor, Coolgardie Goldfield.

R. CECIL CLIFTON,

Reduction in Upset Prices of Paddington Town Lots.

10881

 $5 \pm \frac{8}{97} 5$

Department of Lands and Surveys, Perth, 2nd August, 1899.

T is hereby notified, for general information, that the upset prices of Paddington Town Lots have been reduced as shown hereunder:-

Lots 20 and 36 reduced to £20 each.

Lots 9, 10, 37, 41, 45, 51, 128, 137, and 140 reduced to £15 each.

Lots 23, 24, 25, 26, 27, 28, 29, 42, 43, 44, 46, 47, 48, 52, 53, 54, 72, 74, 75, 76, 77, 79, 126, 127, 138, and 139 reduced to £12 each.

> R. CECIL CLIFTON, Under Secretary for Lands.

Townsife of Woodanilling.

Great Southern Railway.

Additional Suburban Lots open for Sale.

Department of Lands and Surveys, Perth, 23rd August, 1899.

T is hereby notified, for general information, that 14 additional Suburban Lots have been laid out within the Townsite of Woodanilling, and, with the exception of Lot 132 (which has been reserved), are now open for sale.

The additional Suburban allotments now surveyed are numbered as follows :-

117 to 122 inclusive; 124, 125, and 127 to 132 inclusive.

The upset prices at which the additional lots now open will be offered for sale by public auction, as provided by "The Land Act, 1898," will for the present be as follows :--

- £10 each—Lots 117, 118, 121, 122, 124, and 125.
- £8 each--Lots 119, 120, and 127 to 131 inclusive.

Plans of the same, showing the arrangement of the lots referred to, are now obtainable at this Office, and the Office of the Government Land Agent, Katanning.

> R. CECIL CLIFTON, Under Secretary for Lands.

Townsite of Kalgoorlie.

Town Lot 497 thrown open for Sale.

 $7910 \\ 08$

Department of Lands and Surveys

Perth, 16th August, 1899. T is hereby notified, for general information, that Lot 497, within the Townsite of Kalgoorlie, is now open for sale.

Crown grant of this allotment will only extend to a depth of 40 feet below the natural surface of the ground.

The upset price at which this allotment will be offered for sale by public auction, as provided by "The Land Act, 1898," will for the present be $\pounds50$.

Plans of the same, showing the arrangement of the lot referred to, are now obtainable at this Office, and at the Offices of the Warden, East Coolgardie Goldfield, and Inspecting Surveyor, Coolgardie Goldfield.

R. CECIL CLIFTON,

Under Secretary for Lands.

Townsite of Moora.

Reduction in the Upset Prices of Town and Suburban Lots.

> Department of Lands and Surveys, Perth, 23rd August, 1899.

T is hereby notified, for general information, that the Upset Prices of the undermentioned Town and Suburban Lots within the Townsite of Moora have been reduced as follows:-

Town Lots:

9 $\frac{9}{3}$ $\frac{9}{3}$ $\frac{9}{3}$ 1

- £10 each—Lots 3, 4, 34 to 40 inclusive, and 89. £8 each—Lots 9 to 14 inclusive.
- £7 each-Lots 19 to 24 inclusive, 41 to 48 inclusive, 52 to 56 inclusive, and 59 to 80 inclusive.
- £6 each-Lots 83 to 88 inclusive, and 91 to 96 inclusive.

Suburban Lots:

 $1 \stackrel{0}{=} \stackrel{8}{=} \stackrel{$

 $1\frac{7}{96}3$

£15--Lot 56.

£12 each—Lots 57, 58, and 59.

£7 each—Lots 48 and 49.

£6 each—Lots 50 to 55 inclusive.

The Suburban Lots will be sold subject to the Regulations for the sale of Suburban Lands for Cultivation, published in the Government Gazette of the 24th March, 1899, page 898.

R. CECIL CLIFTON,

Under Secretary for Lands.

Townsite of Cue.

Amended Boundaries.

Department of Lands and Surveys, Perth, 23rd August, 1899.

T IS Excellency the Governor in Executive Council has been pleased to approve of the following Boundaries of the Townsite of Cue, in lieu of those published in the Government Gazette of the 16th July, 1897, which are hereby cancelled :-

Bounded by lines starting from a point situate about 11 chains 50 links North and about 15 chains West from the North-East corner of Gold Mining Lease 789, and extending 49° 54′ 72 chains; thence 139° 54′ 51 chains 34 links, 49° 54′ 20 chains, 139° 54′ about 28 chains 50 links, 229° 54′ 92 ch ins, and 319° 54′ 79 chains 84 links to the starting point. Excluding all lands at present legally held under the Goldfields Act and Regulations excent those held under the Goldfields Act and Regulations, except those held under Business Licenses or as Residence Areas.

R. CECIL CLIFTON,

Under Secretary for Lands.

Regulation under "The Fishery Act, 1889."

(53 Viet., No. 4.)

Department of Lands and Surveys,

Perth, 4th August, 1899. "T is hereby notified, for general information, that _____under Section 6 of "The Fishery Act, 1889," Sub-sections 1 and 2, His Excellency the Governor in Council declares it to be unlawful for any person to fish by means of any net or fixed engine during a period of twelve (12) months, commencing from the first day of January next, in any part of the Leschenault Estuary.

Every person committing a breach of this Regulation shall be liable, on conviction, to a penalty of not more than Twenty pounds, and shall forfeit the implements used and all fish which shall have been taken.

> R. CECIL CLIFTON, Under Secretary for Lands.

Townsite of Kurrajong (Diorite King) (MT. MARGARET GOLDFIELD).

New Town Lots open for Sale.

 $1\frac{25}{97}13$

Department of Lands and Surveys, Perth, 7th June, 1899.

I IS Excellency the Governor in Executive Council, by virtue of the powers given him by "The Land Act, 1898," has been pleased to order that the Crown Lands included within Reserve

6012 be classed as Town and Suburban, to form a

Townsite within the Mt. Margaret Goldfield, hereafter to be known and distinguished as "Kurrajong." The allotments already surveyed are numbered

from 1 to 54 inclusive, and 114c. Town Lots 13, 14, 21, 22, 23, 24, 27, 28, 33, 34,

10wn Lots 13, 14, 21, 22, 23, 24, 27, 28, 53, 54, and 54 have been reserved.

Crown Grants for the Lots will only extend to a depth of 40ft. below the natural surface of the ground.

The upset prices at which allotments within this Townsite will be offered for sale by public auction, as provided by "The Land Act, 1898," will for the present be as follows :—

£50—Lot 114c.

£15 each—Lots 1, 8, 9, 16, 17, 25, 32, 40, 41, 48, 49, and 53.

£12 each—Lots 2 to 7 inclusive; 10, 11, 12, 15, 18, 19, 20, 26, 29, 30, 31, 35 to 39 inclusive; 42 to 47 inclusive; 50, 51, and 52.

Plans of the same, showing the arrangement of the lots referred to, will shortly be obtainable at this Office, and at the Warden's Office, Mt. Margaret Goldfield.

R. CECIL CLIFTON,

Under Secretary for Lands.

Townsite of Kalgoorlie (East Coolgardie Goldfield).

Additional Town Lots open for Sale.

 $7\frac{53}{08}8$

Department of Lands and Surveys, Perth, 21st June, 1899.

I T is hereby notified, for general information, that 15 additional Town Lots within the Townsite of Kalgoorlie are now open for sale.

The additional allotments are numbered as follows: ---486 to 490 inclusive, 493 to 496 inclusive, 500, 501, and 504 to 507 inclusive.

Crown Grants for the lots will only extend to a depth of 40 feet below the natural surface of the ground.

The upset prices at which these additional allotments will be offered for sale by public auction, as provided by "The Land Act, 1898," will for the present be as follows :--

 $\pounds 12$ each—Lots 500 and 501

£15 each—Lots 504 to 507 inclusive.

£17 each—Lots 493 to 496 inclusive.

£20 each—Lots 486 to 490 inclusive.

Plans of the same, showing the arrangement of the lots referred to, are now obtainable at this Office and at the Warden's Office, East Coolgardie Goldfield, and Inspecting Surveyor's Office, Coolgardie.

The portion of the notice published in the *Government Gazette* of 4th February, 1898, referring to these lots is hereby cancelled.

R. CECIL CLIFTON,

Under Secretary for Lands.

Townsite of Mount Magnet.

Extension of Boundaries.

Additional Town Lots and Residential Lots open for Sale and Selection.

1694

Department of Lands and Surveys, Perth, 30th August, 1899.

IS Excellency the Governor in Executive Council has been pleased to approve of the following boundaries of the Townsite of Mount Magnet, in lieu of those published in the *Government Gazette* of the 14th May, 1897, which are hereby cancelled; and has also been pleased to order that the Crown Lands within such boundaries be classed as Town and Suburban :--

Bounded on the Northward and Westward by lines starting from a point situate about 128 chains South and about 70 chains East from Trigonometrical Station K 5, on the summit of West Mount Magnet, and extending 97° 35' about 89 chains and 187° 35' about 82 chains : the opposite boundaries being parallel and equal. Excluding all lands at present legally held under the Goldfields Act and Regulations, except those held under Business Licenses or Residence Areas.

The additional allotments now surveyed are numbered from 164 to 183 inclusive.

The registered holders of Lots 164, 165, 166, 173, 181, 182, and 183 will be allowed to acquire the Crown Grants of their holdings at the following upset prices:—

£15 each—Lots 165, 166, 173, 181 and 182.

£20 each—Lots 164 and 183.

The registered holders (should they prefer) will be allowed to hold their ground as Residential Lots.

Crown Grants for the lots will only extend to a depth of 40 feet below the natural surface of the ground.

The Residential Lots will be thrown open for selection on and after the 25th day of September next, in accordance with the Regulations published in the *Government Gazette* of 31st of March last, page 960.

Plans of the same, showing the arrangement of the lots referred to, will shortly be obtainable at this Office and the Warden's Office, Murchison Goldfield.

> R. CECIL CLIFTON, Under Secretary for Lands.

Coondle Suburban Area.

Reduction in the Upset Prices of Suburban Lots.

Department of Lands and Surveys, Perth, 30th August, 1899.

T is hereby notified, for general information. that the Upset Prices of the Suburban Lots within Coondle Suburban Area have been reduced as follows :—

£18 each—Lots 78 and 79. £22 —Lot 80. £23 —Lot 81.

£29	Lot 77.
£68	Lot 82.

10527

The above lots will be sold in accordance with the Regulations relating to the sale of Suburban Lands for Cultivation, published in the *Government Gazette* of the 24th March, 1899, page 898.

R. CECIL CLIFTON, Under Secretary for Lands.

 $+\frac{0.8}{9.7}2$

Somerville Suburban Area. (NEAR KALGOORLIE.)

East Coolgardie Goldfield.

New Suburban Lots open for Sale.

Department of Lands and Surveys, Perth, 6th September, 1899. $7 \frac{65}{97} 3$

TIS Excellency the Governor in Executive Council, by virtue of the powers given him by "The Land Act, 1893," has been pleased to order that the Crown Lands included within the boundaries of Reserve $\bigwedge_{4544}^{\wedge}$ be classed as Town and Suburban to form a "Suburban Area," near Kal-

The allotments already surveyed are numbered from 35 to 130, inclusive.

ground.

The upset prices at which the allotments within this Suburban Area will be offered for sale by public auction, as provided by "The Land Act, 1898," will, for the present, be as follows :-

£13 each—Lots 36 and 37.

- £12 each-Lots 38, 39, 48, 49, 50, 68 to 77 inclusive, 79, 95 to 98 inclusive, and 103 to 106 inclusive.
- £10 each-Lots 41, 42, 44, 45, 46, 56 to 63 inclusive, 65, 66, 67, 84, 85, 91 to -94inclusive, 109 and 110.

£9 each—Lots 51, 55, 81, 82, 119 to 125, inclusive, and 127 to 130 inclusive.

£8 each—Lots 52, 116, 117, and 118.

£7 each—Lots 86 to 90 inclusive.

£6 each—Lots 111, 112, 113, and 114.

Plans of the same, showing the arrangement of the lots referred to, will shortly be obtainable at this Office, and at the Offices of the Warden, East Coolgardie Goldfield, and the Inspecting Surveyor, Coolgardie.

> R. CECIL CLIFTON, Under Secretary for Lands.

Townsite of Moorumbine.

Amended Boundaries.

6 <u>9 5</u> 4

Department of Lands and Surveys, Perth, 6th September, 1899.

IS Excellency the Governor in Executive Council has been pleased to approve of the following boundaries of the Townsite of Moorumbine, in lieu of those published in the Government Gazette of the 6th December, 1895, which are hereby cancelled :

Bounded by lines starting from the South corner of Avon Loc. 561 and extending 62° 52' 22 chains 46 links to its East corner; thence 152° 52' 22 chains 11 links, passing along part of the Western boundary of Avon Loc. 1811; thence 242° 52' 69 chains 78 links; thence about 332° 52' 36 chains 24 links passing along part of the Eastern boundary of Avon Loc. 1791; thence 62° 52' 16 chains 9 links, 152° 52' about 55 links to have a loce for a loce for the South corner of Loc. 1791; thence 62° 52' 16 chains 9 links, 152° 52' about 55 links to the South corner of Avon Loc. 632 and along its Southern boundary and that of Loc. 1111 62° 52' 31 chains 23 links, and thence 152° 52' 13 chains 58 links passing along part of the Western boundary of said Loc. 561 to the starting point.

R. CECIL CLIFTON,

Under Secretary for Lands.

Townsite of Menzies.

Amended Boundaries.

Department of Lands and Surveys, Perth, 21st September, 1899.

IS Excellency the Governor in Executive Council has been pleased to approve of the following boundaries of the Townsite of Menzies, in lieu of those published in the *Government Gazette* of the 23rd December, 1898, which are hereby cancelled :-

of the 23rd December, 1898, which are hereby cancelled :— Bounded by lines starting from the North corner of Gold-mining Lease 3618, and extending 229° 2′ 9 chains 96 $\frac{1}{10}$ links to the East corner of Gold-mining Lease 3617; thence 338° 55′ 15 chains 40 links and 229° 2′ 8 chains 28 $\frac{1}{10}$ links, passing along its North-Eastern and North-Western boundaries; thence 338° 55′ 1 chain 68 $\frac{1}{10}$ links, 263° 49′ 1 chain 78 $\frac{1}{10}$ links and 222° 2′ 10 chains 46 $\frac{1}{10}$ links, passing along the North-Eastern boundaries of Gold-Mining Lease 4656; thence 322° 59′ 9 chains 27 links; thence 34° 47′ 4 chains 57 links, 311° 59′ 11 chains 64 links, passing along the North-Eastern boundary of Gold-mining Lease 360; thence 21° 59′ 72 links, 311° 59′ 13 chains 55 links, passing along the North-Eastern boundary of Gold-mining Lease 3106; thence 37° 55′ 7 chains 22 $\frac{1}{10}$ links, 307° 55′ 39 chains 8 links, passing along the North-Eastern boundary of Gold-mining Lease 3106; thence 37° 55′ 7 chains 22 $\frac{1}{10}$ links, 307° 56′ 9 chains 56 $\frac{1}{10}$ links, passing along the North-Eastern boundaries of Gold-mining Lease 3051 and 3050; thence 201° 56′ 9 chains 56 $\frac{1}{10}$ links, passing along the North-Eastern boundaries of Gold-mining Lease 2836; thence 59° 47′ 9 chains 48 $\frac{3}{10}$ links and 318° 19′ 15 chains 10 links, passing along parts of the Southern and North-Eastern boundaries of Gold-mining Lease 2836; thence 59° 47′ 9 chains 48 $\frac{3}{10}$ links and 320° 37′ 14 chains 87 links, passing along the Southern and part of the North-Eastern boundaries of Gold-mining Lease 3009; thence 89° 23′ 26 chains 6 links, passing along the South boundary of Gold-mining Leases 301 and 4473; thence 810° 23′ 6 chains $41\frac{1}{10}$ links, 4592; thence 130° 23′ 3 chains $31\frac{1}{10}$ links, 4592; thence 810° 23′ 112 chains 95 links; thence 179° 23′ 109 chains 96 links to the North boundary of A 5064 and along parts of its North and West boundaries 270° 1′ 43 chains 90 links and 180° 20 chains 90 links, and thence 269° 23′ 16 23' 16 chains 10 links to the starting point, also to include late Gold-mining Lease 3101z.

Excluding Town Lots 896 and 165 to 168 inclusive. (Original Plan $\frac{9}{9}$.)

> R. CECIL CLIFTON, Under Secretary for Lands.

Regulation under The Fishery Act, 1889 (53 Viet., No. 4).

Closure of Warnbro' Sound (Safety Bay) from Snapper Fishing during October, November, and December.

9664

Department of Lands and Surveys, Perth, 6th August, 1899.

T is hereby notified, for general information, that under Section 6 of "The Fishery Act, 1889," Sub-sections 1 and 2, His Excellency the Governor in Council declares it to be unlawful for any person to fish for, take, or remove by any means whatever, "Snapper," during a period extending from 1st October to 31st December (both days inclusive), in each and every year, in any part of Warnbro' Sound (Safety Bay).

Every person committing a breach of this Regulation shall be liable, on conviction, to a penalty of not more than Twenty pounds, and shall forfeit the implements used and all fish which shall have been taken.

The Regulation published in the Government Gazette of 25th November, 1898, is hereby cancelled.

R. CECIL CLIFTON,

Under Secretary for Lands.

goorlie, hereinafter to be known and distinguished as "Somerville Suburban Area."

Suburban Lots 35, 40, 43, 47, 53, 54, 64, 78, 80, 83, 99, 100, 101, 102, 107, 108, 115, and 126 have been "excepted from sale" as \wedge 6820.

Crown Grants for the Lots will only extend to a depth of 40 feet below the natural surface of the

Open for Selection.

Late Reserve $\stackrel{\wedge}{_{2553}}$ (Avon, Meenaar). (YILGARN RAILWAY.)

 $1 \frac{9}{9} \frac{6}{4} \frac{7}{4}$

Department of Lands and Surveys, Perth, 6th September, 1899. T is hereby notified, for general information, that

late Reserve 2553 (Avon, Meenaar) will be thrown open for selection under "The Land Act,

1898," on and after 25th September, 1899. R. CECIL CLIFTON,

Under Secretary for Lands.

Townsite of Kalgoorlie

Additional Town Lots open for Sale.

8571

Department of Lands and Surveys, Perth, 13th September, 1899.

T is hereby notified, for general information, that 23 additional Town Lots within the Townsite of Ralgoorlie have been laid out, and, exclusive of those which have been "excepted," are now open for sale.

The additional allotments are numbered as follows:-534 to 556 inclusive.

Lots 535, 541, 543, 544, 549, and 554 have been excepted from sale," as $\Lambda 6839$, and lots 537 and 538 have been temporarily reserved.

Crown Grants for the lots will only extend to a depth of 40 feet below the natural surface of the ground.

The upset prices at which these additional allotments will be offered for sale by public auction, as provided by "The Land Act, 1898," will for the present be as follows :--

£11-Lot 550.

£12-Lot 556.

£13—Lot 555.

 $6\frac{95}{97}8$

£14 each—Lots 536, 540, 545, 546, 551, and 552.

 $\pounds 15$ each—Lots 534 and 553.

£16 each—Lots 537, 539, 547, and 548.

£18 each—Lots 538, 542.

Plans of the same, showing the arrangement of the lots referred to, are now obtainable at this Office, and at the Offices of the Warden, East Coolgardie Goldfield, and Inspecting Surveyor, Coolgardie Goldfield.

> R. CECIL CLIFTON, Under Secretary for Lands.

Townsite of Nullagine.

(PILBARRA GOLDFIELD.)

New Town Lots open for Sale.

Department of Lands and Surveys, Perth, 6th September, 1899.

IS Excellency the Governor in Executive Council, -**I.I.** by virtue of the powers given him by "The Land Act, 1898," has been pleased to order that the Crown Lands included within the area hereinafter particularised be classed as Town and Suburban, to form a Townsite within the Pilbarra Goldfield, hereafter to be known and distinguished as '' Nullagine'':--

Bounded on the North-West and North-East by lines pearing 219° 0' 80 chains and 129° 0' 80 chains respectively from a point situate South 15 chains and East 20 chains from a point situate South 15 chains and East 20 chains from the East corner of Pilbarra Goldmining Lease 73L; the opposite boundaries being parallel and equal; exclud-ing all lands at present legally held under the Goldfields Act and Regulations, except business licenses or residence areas.

The allotments already surveyed are numbered from 1 to 104 inclusive.

Town Lots 25 to 32 inclusive, 45 to 52 inclusive, and 104 have been reserved; lots 35, 36, and 37 have been temporarily reserved, and lots 6, 9, 10, 39, 40, 53, 54, 65, 66, 73, 74, 79, 80, and 93 to 96 inclusive have been "excepted from sale" as \wedge 6826.

Crown Grants of the lots will only extend to a depth of 40 feet below the natural surface of the ground.

The upset prices at which allotments within this Townsite will be offered for sale by public auction, as provided by "The Land Act, 1898," will for the present be as follows :--

£8 each—Lots 55 to 59 inclusive, 62, 63, 64, and 67.

£10 each—Lots 60, 61, 68, 70, 71, 72, 75, 78, 81, 82, 83, and 86 to 91 inclusive.

£12 each—Lots 69, 76, 77, 84, 85, 92, 97, 98, 99, 102, and 103.

£15 each-Lots 21, 22, 23, 34, 35, 36, 41, 42, 43, 100, and 101.

 $\pounds 20$ each—Lots 2 to 5 inclusive 7, 8, 11 to 15 inclusive, 18, 19, 20, 24, 33, 37, 38, and 44.

£25 each—Lots 1, 16, and 17.

 $5 \frac{0}{9} \frac{4}{7} 0$

Plans of the same, showing the arrangement of the lots referred to, will shortly be obtainable at this Office, and at the Warden's Office, Pilbarra Goldfield, and Resident Magistrate's Office, Roebourne.

R. CECIL CLIFTON,

Under Secretary for Lands.

Moorumbine Agricultural Area.

Amended Boundaries.

Department of Lands and Surveys, Perth, 6th September, 1899.

IS Excellency the Governor in Executive Council has been pleased to approve of the following boundaries of the Moorumbine Agricultural Area, in lieu of those published in the Government Gazette of the 7th June, 1895, which are hereby cancelled :-

Bounded by lines starting from a point on the East side of the Great Southern Railway Reserve situate South-Westerly from the North-West corner of Avon Loc. 930 and extending North-Easterly along its Northern boundary and that of Avon Loc. 1664 to the West side of the Beverley-Moorumbine Main Road; thence in a general South-Easterly direction along said side of road to the North-West boundary \bigwedge_{581A} ; thence East-North-Easterly about 370 of Reserve chains, passing along part of its Northern boundary; thence South-South-Easterly about 440 chains, passing along part of the Eastern boundary of the said Reserve $\frac{\Lambda}{581 \mathrm{a}}$ and West-

South-Westerly about 485 chains along its Southern boundary; thence North-North-Westerly about 300 chains to the North-East corner of Sub-division J15; thence West to the East side of the Great Southern Railway Reserve aforesaid, and along it North-North-Westerly to a point situate about 20 chains Northerly from the North-West corner of Avon Loc. 1555; thence West to a point South of the South corner of Avon Loc. 1613 and thence North to the solution of the South corner; thence East-North-Easterly and North-North-Westerly along its Southern and Eastern boundaries to its North corner; thence North about 300 chains and East to the East side of the Great Southern Railway Reserve and along it in a Northerly direction to the starting point.

Excluding the townsite of Moorumbine.

R. CECIL CLIFTON,

Townsite of Burbanks.

Amended Boundaries.

Department of Lands and Surveys, 7343Perth, 13th September, 1899.

IS Excellency the Governor in Executive Council has been pleased to approve of the following boundaries of the Townsite of Burbanks, in lieu of those published in the Government Gazette of the 15th October, 1897, which are hereby cancelled, and has also been pleased to order that the Crown lands within such boundaries shall be classed as Town and Suburban :-

Bounded on the North and West by lines starting from a Bounded on the North and West by lines starting from a point situate 350° 47' 5 chains 58 links from the North-East corner of G.M.L. 2748, and extending 89° 47' 47 chains 15 links and 179° 47' 30 chains 27 links; the opposite boundaries being parallel and equal. Excluding all lands at present legally held under the Goldfields Act and Regulations, with the exception of those held under Business License or as Residence Areas.

R. CECIL CLIFTON,

Under Secretary for Lands.

Tammin Agricultural Area.

Amended Boundaries.

Department of Lands and Surveys, Perth, 6th September, 1899.

2906 IS Excellency the Governor in Executive Council has been shown by Council has been pleased to approve of the following boundaries of the Tammin Agricultural Area, in lieu of those published in the *Government* Gazette of the 13th November, 1896, which are hereby cancelled : -

Bounded by lines starting from the South-West corner of Avon Loc. 457 and extending North about 400 chains; or avon Loc. 457 and extending North about 400 chains; thence East about 515 chains; thence South about 3_{45} chains, West about 142 chains, South about 80 chains, West about 28 chains, $176^{\circ} 27'$ about 145 chains; thence $266^{\circ} 27' 80$ chains, $176^{\circ} 27'$ 10 chains, $266^{\circ} 27'$ about 107 chains, $356^{\circ} 27'$ a' out 65 chains, $266^{\circ} 27 - 23$ chains 10 links $356^{\circ} 27'$ 69 chains 30 links, $86^{\circ} 27' 23$ chains 10 links, $356^{\circ} 27'$ about 40 chains, $266^{\circ} 27'$ about 85 chains, $356^{\circ} 27'$ about 15 chains, and thence West to the starting point about 15 chains, and thence West to the starting point.

> R. CECIL CLIFTON, Under Secretary for Lands.

Cancellation of Homestead Farms.

Department of Lands and Surveys, Perth, 15th September, 1899.

IT is hereby notified, for general information, that the undermentioned Homestead Farms have been cancelled for non-compliance with the conditions under which they were granted, and the land contained therein will be again open for selection on and after the 1st October, 1899.

Cor. No.	No.	Agricultural or Distric		No. of Lot.	Name of Selector.
$\begin{array}{c} 2 & 2 \\ -\frac{2}{97} + \frac{2}{97} + \frac{2}{97} + \frac{2}{98} \\ -\frac{2}{97} + \frac{2}{97} + \frac{2}{98} \\ -\frac{2}{97} + \frac{2}{98} \\ -\frac{2}{99} + \frac{2}{99} + \frac{2}{99} \\ -\frac{2}{99} + \frac{2}{99} \\ -\frac{2}{99}$	15/634 15/809 15/1183 15/1284 15/1288 15/1362	Swau Avon Williams Jandakot Do. Coolup	···· ··· ···	 30 7 42	Hunter, S. I. Phillips, Geo. Clough, J. E. Wheatley, J. C. Barnes, W. Freitag, O.

R. CECIL CLIFTON,

Under Secretary for Lands.

Warding.

(PART OF GRASS VALLEY ESTATE.)

Reduction of Prices.

Department of Lands and Surveys, Perth, 30th August, 1899.

ន ភ្លូ ទ T is hereby notified, for general information, the His Excellency the Governor in Executi Council has been pleased to approve of the prices the undermentioned lots within Warding (part -Grass Valley Estate) being reduced, viz. :-

Lots 1 to 13 inclusive.

Plans of the same, showing the arrangement the lots, reduced prices, description of the countr etc., will shortly be obtainable at this Office and th Offices of the Government Land Agents, Yor Northam, Beverley, Bunbury, Katanning and Nev castle.

R. CECIL CLIFTON,

Under Secretary for Lands.

Coondle Estate.

Reduction in the Price of Lots.

5859

5702

Department of Lands and Surveys, Perth, 30th August, 1899.

T is hereby notified, for general information, th: His Excellency the Governor in Executi Council has been pleased to approve of the prices (the undermentioned lots within the Coondle Esta being reduced, viz. :-

Lots 3, 51, 54, 55, 61, 62, 63, 64, 66, 67, 68, 7 84, 87, 88, 89, and 90.

Plans, showing arrangement of lots, reduced price description of country, etc., will shortly be obtain able at this Office and the Offices of the Governmen Land Agents, Newcastle, York, Northam, Alban Bunbury, and Katanning.

R. CECIL CLIFTON,

Under Secretary for Lands.

Townsite of Cue.

Reduction of Upset Prices and "excepting Town Lots from Sale.

Department of Lands and Surveys Perth, 13th September, 1899.

T is hereby notified, for general information, th: L the upset prices of the undermentioned Tow Lots within the Townsite of Cue have been reduce as follows :-

£5 each—Lots 167, 201 to 208 inclusive, 214 1 218 inclusive, and 236 to 241 inclusive.

£10 each—Lots 169, 171, 173, 197, 213, 224, 22 228, 230, 232 and 242.

Lots 198, 199 and 201 are temporarily reserved. Lots 187, 189, 195, 220 and 235 have been "e cepted from sale" as $\stackrel{\Lambda}{6838}$

R. CECIL CLIFTON,

Crown Lands adjoining Moorumbine.

Open for Selection under Conditional Purchase.

 $6954 \\ 98$

 $7\frac{1}{9}\frac{5}{7}7$

Department of Lands and Surveys, Perth, 16th September, 1899.

T is hereby notified, for general information, that T is hereby notified, for general the the Crown Lands lately excluded from the Townsite of Moorumbine will be open for Selection under Conditional Purchase on and after Monday, 16th October next.

R. CECIL CLIFTON,

Under Secretary for Lands.

Townsite of Tambellup. (Great Southern Railway.)

New Suburban Lots open for Sale.

Department of Lands and Surveys, Perth, 30th August, 1899.

IS Excellency the Governor in Executive Council, by virtue of the powers given him by "The Land Act 1898," has been pleased to order that the Crown Lands included within the area hereinafter particularised be classed as Town and Suburban, to form a Townsite on the Great Southern Railway, hereafter to be known and distinguished as " Tambellup ":-

Bounded on the North and West by lines extending respectively East about 134 chains and South about 100 chains from a spot situate 40 chains West and 25 chains North from Survey Post B 18, near Kylobunup Pool; by opposite boundaries parallel and equal, and on the inner part by the Great Southern Railway Reserve.

The allotments now surveyed are numbered from 1 to 27 inclusive.

Suburban Lots 2, 3, and 21 have been reserved, and Suburban Lots 11, 12, and 16 have been excepted from Sale or Occupation $\stackrel{\Lambda}{(6816)}$.

The Upset Price at which the remaining Suburban Lots viz:-1, 4 to 10 inclusive, 13, 14, 15, 17 to 20 inclusive, and 22 to 27 inclusive, will be offered for sale by public auction, as provided by "The Land Act 1898," will for the present be £4 each.

Plans of the same, showing the arrangement of the lots referred to, will shortly be obtainable at this Office and the Offices of the Government Land Agents, Beverley, Katanning, and Albany.

> R. CECIL CLIFTON, Under Secretary for Lands.

Forrest Suburban Area. (NEAR COOLGARDIE.)

New Suburban Lots open for Sale.

 $5\frac{9}{9}\frac{5}{7}4$

Department of Lands and Surveys, Perth, 2nd August, 1899.

IS Excellency the Governor in Executive Council by vinture of 41 Council, by virtue of the powers given him by "The Land Act, 1898," has been pleased to order that the Crown Land included within the boundaries Λ of Reserve $\frac{n}{4649}$ (Coolgardie Goldfield) be classed as Suburban Land, hereafter to be known and distinguished as "Forrest Suburban Area.'

The allotments now surveyed are numbered from 1 to 38 inclusive.

Sub. Lots 1, 4, 8, 11, 16, 19, 24, 27, 31, and 36 have been "excepted from sale" $\binom{1}{6773}$.

Crown Grants for the lots will only extend to a depth of 40 feet below the natural surface of the ground.

The upset prices at which the remaining allotments will be offered for sale by public auction, as provided by "The Land Act, 1898," will for the present be as follows :-

£8 each--Lots 2, 3, and 18.

£7 each—Lots 5, 6, and 17.

£6 each-Lots 7, 9, 10, 12, 13, 14, 15, 20, 21, 22, 23, 25, 26, 28, 29, 30, 32, 33, 34, 35, 37, and 38.

Plans of the same, showing the arrangement of the lots referred to, will shortly be obtainable at this Office, and the Offices of the Warden and Inspecting Surveyor, Coolgardie Goldfield.

> R. CECIL CLIFTON, Under Secretary for Lands.

Townsite of Bejoording.

Additional Suburban Lots open for Sale,

Department of Lands and Surveys, Perth, 20th September, 1899.

IS Excellency the Governor in Executive Coun-cil, by virtue of the "The Land Act, 1898," has been pleased to order that the Crown Lands included within the area hereinafter particularised be classed as Town and Suburban, to form a Townsite within the Avon District, hereafter to be known and distinguished as "Bejoording ":-

Bounded by lines starting from the West corner of Avon Location 1708 and extending thence 333° 9' 62 chains 83 links, then 243° 11' 113 chains 9 links, and thence 153° 11' much then 243' 11' 113 chains 9 mins, and thence 133' 11 62 chains 83 links along portions of the Southern boundary of Location 5; thence 153° 11' 50 chains 56 links and 63° 4' 85 chains 94 links along one of the Eastern and Northern boundaries respectively of Location 4; thence 63° 4' 27 chains 15 links along one of the Northern boundaries of Location 1954; thence 333° 9' 50 chains 33 lin's along one of the Western boundaries of Location 1054 of even along one the Western boundary of Location 1954 aforesaid, and the Western boundary of Location 1708 aforesaid, to the starting point.

The additional allotments now surveyed are numbered as follows :---Sub. Lots 63, 64, 65, 67, 68, 69, 70, 73, 75, 78, 79, 80, 87, 88, 90, 91, 92, 94, 95, 96, and 102 to 117 inclusive.

Sub. Lots 65, 105, and 111 have been "excepted

from sale $\bigwedge_{(6846),"}$

8<u>36</u>3

The upset prices at which the remaining allotments will be offered for sale by public auction, as provided by "The Land Act, 1898," will, for the present, be as follows :-

£18.—Sub. Lot 107.

- £12 each.—Sub. Lots 63, 64, 67, 68, 69, 70, 75, 78, 79, 80, 87, 88, 90, 91, 92, 94, 95, 96, and 104.
- £11 each. -Sub. Lots 106, 108, 112, 115, and 116.
- £10 each.—Sub. Lots 73, 102, 109, 110, 113, 114, and 117.

£9.—Sub. Lot 103.

These suburban lots will be thrown open in accordance with the Regulations relating to the sale of Suburban Lands for Cultivation, published in the Government Gazette of 24th March, 1899, page 898.

Plans of the same, showing the arrangement of the lots referred to, will shortly be obtainable at this Office, and the Offices of the Government Land Agents, Northam, York, and Newcastle.

R. CECIL CLIFTON,

Throssell (Grass Valley Estate).

Reduction of Prices.

Department of Lands and Surveys, 1230 Perth, 30th August, 1899.

T is hereby notified, for general information, that His Excellency the Governor in Executive Council has been pleased to approve of the prices of the undermentioned lots within Throssell (Grass Valley Estate) being reduced, viz. :-

Lots 15, 16, 22, 23, 24, and 28.

Plans of the same, showing arrangement of the lots, reduced prices, description of the country, etc., will shortly be obtainable at this Office and the Offices of the Government Land Agents, York, Northam, Bunbury, Katanning, and Newcastle.

R. CECIL CLIFTON,

Under Secretary for Lands.

Yilgarn Agricultural Area (SOUTHERN CROSS.)

New Lots open for Selection under Parts V. and VIII. of "The Land Act, 1898."

6019

1055

Department of Lands and Surveys, Perth, 20th September, 1899.

T is hereby notified, for general information, that 16 lots have been laid out within the Yilearn 16 lots have been laid out within the Yilgarn Agricultural Area, and will be thrown open for Selection under Parts V. and VIII. of "The Land Act, 1898," on and after Monday, 16th October. proximo.

The Lots now surveyed are numbered from 1 to 16. inclusive.

Crown Grants for these lots will only extend to a depth of 40 feet below the natural surface of the ground.

Plans of the same, showing the arrangement of the lots referred to, will shortly be obtainable at this office, and Warden's office, Yilgarn Goldfield.

R. CECIL CLIFTON,

Under Secretary for Lands.

Townsite of Cranbrook.

(GREAT SOUTHERN RAILWAY.)

New Town Lots open for Sale.

Department of Lands and Surveys, Perth, 20th September, 1899.

TIS Excellency the Governor in Executive Coun cil. by virtue of the "The Land Act, 1898," has been pleased to order that the Crown Lands included within the area hereinafter particularised be classed as Town and Suburban, to form a Townsite on the Great Southern Railway, hereafter to be known and distinguished as " Cranbrook ":-

Bounded on the North-East and North-West by lines ex-tending $132^{\circ} 21' 80$ chains and $222^{\circ} 21' 110$ chains from a point situate 220 chains 55 links West and 86 chains 28 links South from the North-East corner of Plantagenet becation 413, the opposite boundaries being parallel and equal: and on the inner part by and exclusive of all alienated lands.

The allotments already surveyed are numbered from 1 to 57 inclusive.

Lots 38, 39, 42, 54, and 55 have been reserved, 56 temporarily reserved, and 8, 12, 17, 18, 25, 34, and 45 have been "excepted from sale," as $\stackrel{\wedge}{6833}$.

The upset prices at which the remaining lots will be offered for sale by public auction, as provided by "The Land Act, 1898," will, for the present, be as follows :-

£5 each.-Lots 1 to 7 inclusive, 9, 10, 11, 13 to 16 inclusive, 19 to 24 inclusive, and 26 to 33 inclusive.

£7 each.—Lots 44 and 46 to 53 inclusive.

£8 each.—Lots 40, 41, and 43.

£10 each.—Lots 36 and 37.

£12.—Lot 35.

£15.—Lot 57.

2316

Plans of the same, showing the arrangement of ' the lots referred to, will shortly be obtainable at this Office and the Offices of the Government Land Agents, Katanning and Albany.

R. CECIL CLIFTON,

Under Secretary for Lands.

Additional Working Men's Blocks at Swan View open for Selection

(Under Part IX of "The Land Act, 1998,")

Department of Lands and Surveys, Perth, 3rd October, 1899.

IS Excellency the Governor in Executive Council, in accordance with the provisions of Part IX of "The Land Act, 1898," has been pleased to set apart Swan View Suburban Lots 65 to 70 inclusive, and 76 to 81 inclusive, as "Working Men's Blocks," and declare them open for selection under the conditions mentioned in Section 88 of the said Act, on and after the 30th day of October:-

Swan View Suburban Lots.			А	rea,	Price.		
		1	а.	r,	р.	_	
No. 65 —			3	1	26	£12	
No. 66			3	2	24	£10	
No. 67			3	2	3	£15	
No. 68			3	2	32	£10	
No. 69			3	2	36	$\pounds 15$	
No. 70			3	2	38	£12	
No. 76			4	2	23	£20	
No. 77			.4	2	23	£20	
No. 78			3	3	.1,	£20	
No. 79			3	2	5	£20	
No. 80			3	2	38	£15 ·	
No. 81			3	-3	1	$\widetilde{\mathcal{E}}15$	

Plans of the same, showing the arrangement of the lots referred to, are now obtainable at this Office.

R. CECIL CLIFTON,

Under Secretary for Lands.

Upset Price of Greenbushes Town Lots 6 and 10.

5 <u>3 3 2</u> 9 9

Department of Lands and Surveys, Perth, 20th September, 1899.

T is hereby notified, for general information, that Greenbushes Town Lots 6 and 10 will be submitted to Public Auction at an upset price of £55 each, to which the value of improvements will be added.

R. CECIL CLIFTON,

Peppermint Grove Roads Board District.

Amended Boundaries.

Department of Lands and Surveys,

 $3\frac{5}{9}\frac{4}{5}3$ Perth, 4th October, 1899. IS Excellency the Governor in Executive Council has been pleased to approve of the following has been pleased to approve of the following boundaries of the Peppermint Grove Roads Board District, in lieu of those published in the Government Gazette of the 4th October, 1895, which are hereby cancelled :-

Bounded on the North by the South boundary of Swan Location 699 and its prolongation West; on the East by the shore of Freshwater Bay and the right bank of the Swan River; on the South by the South side of Johnston Street; and on the Westward by the Western side of the Perth-Fremantle Road (East of the Eastern Railway Reserve).

R. CECIL CLIFTON,

Under Secretary for Lands.

NOTICE.

Town and Suburban Lands purchased under the Land Act, 1898.

Department of Lands and Surveys, Perth, 22nd September, 1899.

T is hereby notified, for general information, that each purchaser of a Town or Suburban Lot is required, on payment of balance of purchase money, to make application for the Crown Grant on the prescribed form

R. CECIL CLIFTON,

Under Secretary for Lands.

Mt. Hardey Estate.

Reduction of Prices of Lots within Mt. Hardey Estate (near York).

1157

Department of Lands and Surveys. Perth, 23rd August, 1899.

T is hereby notified, for general information, that His Excellency the Governor in Executive Council has been pleased to approve of the prices of the undermentioned Lots, within the Mt. Hardey Estate, being reduced to the following amounts per acre :-

				£	s.	
Lot	10			0	18	per acre.
	11			0	18	× ,,
••	12			1	0	• •
,,	13			1	$\frac{1}{2}$	••
,,	14			ō	15	
,,	$\hat{15}$			Ĩ	Ĩŏ	» •
	$\tilde{17}$			$\hat{0}$	10	··
,,	19		•••	1	5	,,
,,	$\frac{10}{20}$			- Ô	15	**
••	$\frac{20}{25}$	• • •		0	$\frac{10}{15}$	••
••	$\frac{40}{28}$	• •				, •
,,		•••	-	1	0	,,
••	36	•••	• • •	1	_0	,,
,,	37	• • •	• • •	0	15	,,
• ?	42			-0-	15	••
,,	98			0	16	,,

Plans of the same, showing the arrangements of these lots, reduced prices, description of country, etc., will shortly be obtainable at this Office. and the Offices of the Government Land Agents, York, Northam, Albany, Bunbury, Katanning, and Newcastle.

R. CECIL CLIFTON,

Under Secretary for Lands.

Townsite of Mertondale (Mt. Margaret Goldfield).

New Town Lots open for Sale.

Department of Lands and Surveys, Perth, 26th July, 1899. $5 \pm 1 5$

IS Excellency the Governor in Executive _ Council, by virtue of the powers given him by "The Land Act, 1898," has been pleased to order

that the Crown Lands included within Reserve $\frac{75}{6750}$ be classed as Town and Suburban, to form a Townsite within Mt. Margaret Goldfield, hereafter to

be known and distinguished as "Mertondale."

The allotments already surveyed are numbered from 1 to 64 inclusive.

Town Lots 5, 9, 10, 21, 27, 28, 35, 38, 55, 56, 61,

and 62 have been excepted from sale. (6768.)

Crown Grants for the lots will only extend to a depth of 40ft. below the natural surface of the ground.

The upset prices at which allotments within this Townsite will be offered for sale by public auction, as provided by "The Land Act, 1898," will for the present be as follows :--

£25 each for corner lots.

 $\pounds 20$ each for all others.

Plans of the same, showing the arrangement of the lots referred to, will shortly be obtainable at this Office, and at the Warden's Office, Mt. Margaret Goldfield.

R. CECIL CLIFTON,

Under Secretary for Lands.

The Stock Diseases Act, 1895.

Department of Lands and Surveys, Perth, 20th September, 1899.

 $1 \frac{0.5}{9.9} 1$ IS Excellency the Governor in Executive Council, under the powers conferred by "The Stock Diseases Act, 1895," has been pleased to amend Regulation three of the Regulations duly made and published in the Government Gazette of the 6th of January, 1899, by adding at the end thereof the words following :-

"And shall not call at any place or port of the Colony other than the said spot and the port of Wyndham, for a period of two months after such disinfection : Provided that, for the purpose of taking water or coal on board, such vessels may be allowed by the Chief Harbour Master to approach to within 10 feet of the Fremantle Sea Jetty or River Wharf."

The Amended Regulation will read as follows :---

Vessels engaged in the shipment of cattle from 3. the East Kimberley Quarantine Area to the spot opposite to Reserve $\stackrel{\wedge}{6320}$. Owen's Anchorage, shall be thoroughly disinfected with steam immediately after the landing of the cattle, and shall not call at any place or port of the Colony other than the said spot and the port of Wyndham for a period of two months after such disinfection : Provided that, for the purpose of taking water or coal on board, such vessels may be allowed by the Chief Harbour Master to approach to within 10 feet of the Fremantle Sea Jetty or River Wharf.

R. CECIL CLIFTON,

11453

[Ост. 27, 1899.

Townsite of Bridgetown.

Reduction in the Upset Prices of Town and Suburban Lots.

6269	Department of Lands and Surveys,
98	Perth, 11th October, 1899.

T is hereby notified, for general information, that the Upset Prices of the undermentioned Town and Suburban Lots, within the Townsite of Bridgetown, have been reduced as follows :---

Town Lots:

- £10 each—Lots 108, 126, 128, 130, 132, 150, 151, 163, 165, 167, 168, 169, 172, 179 to 187 inclusive, 198, 199, 200, 201, 203, 204, 205, 206, 208, 209, 210, 213, 214, 215, 221 to 225 inclusive, 227, 238, 239, 243, 254, 255, 256, 260 to 268 inclusive, 270, 271, 272, 283 to 292 inclusive, 316 to 329 inclusive, 333 to 337 inclusive, 340 to 352 inclusive, 356 to 369 inclusive, 374, 376, 377, 378, 379, 389, 390, 393, 394, 397 to 402 inclusive, 417, 419, 421, 422, 423, 426 to 431 inclusive, 435 to 440 inclusive, 442, 443, 450 to 455 inclusive, 459 to 465 inclusive, 472 to 477 inclusive, and 480 to 483 inclusive.
- £12 each—Lots 211, 216, 237, 240, 244, 353, 354, 383, 384, 385, 388, 391, 392, 403 to 414 inclusive, 420, 432, 433, 434, and 467 to 471 inclusive.
- £15 each—Lots 202, 207, 217, 218, 257, 355, 380, 386, and 466.

Suburban Lots:

- £16 each—Lots 43, 44, and 46.
- £17-Lot 42.
- £20-Lot 48.
- $\pounds 22$ each—Lots 45 and 49.
- £23--Lot 40.
- £24--Lot 41.
- £32-Lot 55.
- £33—Lot 56.
- £38—Lot 54.

 $622 \\ 99$

The above Suburban Lots will be sold subject to the Regulations for the sale of Suburban Lands for Cultivation, published in the *Government Gazette* of the 24th March, 1899, page 898.

R. CECIL CLIFTON,

Under Secretary for Lands.

Reserve 3422 (Kellerberrin) thrown open for Sale as Suburban Land.

Department of Lands and Surveys, Perth, 4th October, 1899.

H IS Excellency the Governor in Executive Council, by virtue of the powers given him by "The Land Act, 1898," has been pleased to order that the Crown Lands included within the boundaries of Reserve $\frac{\Lambda}{3422}$ (Experimental Vineyard, Kellerberrin), be classed as "Suburban" and be open for sale under Part IV. of Land Act, 1898.

The area of the Reserve is 10 acres.

The upset price at which this Reserve will be offered for sale by public auction, as provided by "The Land Act, 1898," will for the present be £2 per acre.

R. CECIL CLIFTON, Under Secretary for Lands.

Townsite of Northampton.

Reduction of Upset Prices of Town Lots.

Department of Lands and Surveys, Perth, 4th October, 1899.

IT is hereby notified, for general information, that the Upset Prices of the undermentioned Northampton Town Lots have been reduced as follows:—

- £8 each—Lots 33 to 36 (inclusive), 77 to 80 (inclusive), and 82.
- £5 each—Lots 58 to 63 (inclusive), 89, 90, 91, 93 to 96 (inclusive), 98, 99, 100, 140 to 144 (inclusive), 158, 159, 162, 163, 164, 166 to 169 (inclusive), 174 to 179 (inclusive), 182 to 192 (inclusive), 194, 195, and 196.

Lots 21, 37, 74, 76, 81, 92, 97, 129, 145, 160, 161, 180, and 181 have been "excepted from sale" as Λ 6873.

R. CECIL CLIFTON,

Under Secretary for Lands.

Hampton (Land) District.

1 157 0

Department of Lands and Surveys, Perth, 4th October, 1899.

H IS Excellency the Governor in Executive Council, under the powers conferred upon him by "The Land Act, 1898," has been pleased to constitute and define the following boundaries of a new (Land) District, hereafter to be known and distinguished as "Hampton" (Land) District:---

Bounded by lines starting from a mile post on the Eastern boundary of the Coolgardie Goldfield, 40 miles Southerly from Survey Station R3, and extending 144° 46' 26 miles 62 chains 37 links along a surveyed line to the North-East corner of Location 53 ; thence Southerly along the Eastern boundary of Location 53 and the Western boundary of Location 51 to the South-West corner of Location 51; thence along the boundaries of that location Easterly 119 chains 87 links, Northerly 60 chains, Easterly 160 chains to a point on the Western boundary of Location 48; thence along the surveyed boundaries of Location 48, Southerly 564 chains 87 links, Easterly 443 chains 91 links to the South-East corner of that location ; thence Easterly about 7 miles 65 chains to a point South of the South-East corner of Location 45; thence North to the said corner : thence North along the Eastern boundary of Location 44; thence along the Eastern boundary of Location 45; thence along the Eastern boundary of Location 44; thence along the Eastern boundary 65 color 60 miles 53 chains to a point bearing about 54° 50' from the 40-Mile Post on the Eastern boundary of the Coolgardic Goldfield; thence about 234° 50' about 14¹/₂ miles to the starting point.

R. CECIL CLIFTON, Under Secretary for Lands.

Cancellation of Homestead Farms.

Department of Lands and Surveys, Perth, 13th October, 1899.

T is hereby notified, for general information, that the undermentioned Homestead Farms have been cancelled for non-compliance with the conditions under which they were granted, and the land contained therein will be again open for selection on and after the 1st November, 1899:—

Cor. No.	No.	Agricultural Area or District.	Lot. No.	Name.
30	15/1459 15/1778	Boyanup Kojonup	10 and part of 9 	Brien, J. Gould, John

R. CECIL CLIFTON, Under Secretary for Lands.

3510

Sub

 $6\frac{49}{96}2$

10745

5040

 $9680 \\ 999$

Townsite of Bridgetown.

Working Men's Blocks and Lots under Regulations applying to Suburban Lands fit for Cultivation open for Selection and Sale.

Department of Lands and Surveys, Perth, 11th October, 1899.

T is hereby notified, for general information, the 55 additional lots have been laid out within the Townsite of Bridgetown and, exclusive of those which have been reserved and "excepted," are now open for sale and selection.

The allotments now surveyed are numbered as follows :---485 to 538 inclusive, and 540.

Lots 499 to 502 inclusive, 511 to 521 inclusive, and 540 have been reserved; 487 and 538 have been "excepted from sale" as $\Lambda 6876$.

The upset prices at which the remaining allotments (if applied for as "Suburban Lands fit for Cultivation") will be offered for sale by public auction, as provided by "The Land Act, 1898," will for the present be as follows :—

£12 each—Lots 489 to 492 inclusive, and 530 to 532 inclusive, 534, 535, and 536.

£15 each—Lots 485, 486, 488, 493 to 498 inclusive, 503 to 510 inclusive, 522 to 529 inclusive, 537 and 538.

These additional lots will be thrown open for selection as "Working Men's Blocks" under Part IX. of "The Land Act, 1898," at the prices stated above, and also for sale under the Regulations published in the *Government Gaxette* of the 24th March, 1899, relating to the sale of Suburban Lands for Cultivation.

Plans of the same, showing the arrangement of the lots referred to, are now obtainable at this Office and the Offices of the Resident Magistrate, Bridgetown, and the Government Land Agent Bunbury.

R. CECIL CLIFTON,

Under Secretary for Lands.

The Land Act, 1898. (62nd Vict., No. 37.)

 $\frac{290}{94}$

Department of Lands and Surveys, Perth, 11th October, 1899.

T is hereby notified, for general information, that under Section 11 of "The Land Act, 1898," I have appointed the undermentioned person to be an Agent for receiving applications under the above Act, and before whom any statutory declaration required under the said Act may be made :---

J. H. SACKVILLE WEST, Kanowna.

GEO. THROSSELL,

Minister for Lands.

Forfeiture of a Special Occupation License.

 $5\frac{1}{9}\frac{5}{9}3$

Department of Lands and Surveys, Perth, 13th October, 1899.

T is hereby notified, for general information, that the undermentioned Special Occupation License has been forfeited for non-payment of Rent, and the land contained therein will be again open for selection on and after 1st November, 1899.

No.	Name.	Area.	District.		
7/1674	Gardiner, S	100	Swan.		

R. CECIL CLIFTON, Under Secretary for Lands.

Forfeiture of a Conditional Purchase.

Department of Lands and Surveys, Perth, 13th October, 1899.

I T is hereby notified, for general information, that the undermentioned Conditional Purchase has been forfeited for non-fulfilment of conditions, and the land contained therein will be again open for selection on and after 1st November, 1899.

No.	Agricultural Area or District.	Acreage.	Name.					
$\frac{1}{40}$	(Serpentine), Lots 55, 56, and 57	549	Clark, J. McH.					

R. CECIL CLIFTON,

Under Secretary for Lands.

Moorumbine Agricultural Area.

Additional Lots open for Selection under Part V. of "The Land Act, 1898."

Department of Lands and Surveys, Perth, 4th October, 1899.

T is hereby notified, for general information, that 49 additional Lots within the Moorumbine Agricultural Area have been surveyed, and, exclusive of those which have been reserved and "excepted," will be open for selection under Part V. of "The Land Act, 1898," on and after Monday, 16th day of October next.

The additional allotments now surveyed are numbered as follows :—105 to 115 inclusive, 117 to 151 inclusive, and 154 to 156 inclusive.

Lots 110 and 135 have been reserved, and 156 has been "excepted from sale" or selection as Λ 6867.

Plans of the same, showing the arrangement of the lots referred to, will shortly be obtainable at this Office, and at the Government Land Agent's Offices, Beverley and York.

> R. CECIL CLIFTON, Under Secretary for Lands.

Townsite of Boulder.

Amended Boundaries.

Department of Lands and Surveys, Perth, 27th September, 1899.

T IS Excellency the Governor in Executive Council has been pleased to approve of the following boundaries of the Townsite of Boulder, in lieu of those published in the *Government Gazette* of the 26th May last, which are hereby cancelled :---

Bounded by lines starting from a point situate 1 chain 50 links South from the South-West corner of Lot 556 R, Boulder Townsite, and extending East 57 chains 95 links; thence North 91 chains; thence West 126 chains 95 links; thence South 8 chains 50 links; thence West 9 chains 59 links; thence South 96 chains; thence East 78 chains 59 links; and thence North 13 chains 50 links to the starting point; to include also Boulder Town Lots R 667, R 671, R 672, and late G.M.L. 1614E (with the exception of Boulder Lot 664, and the area applied for as Water Lease No. 8).

Excluding all lands the surface rights of which are at present legally held under the Goldfields Act and Regulations, with the exception of those held under business licenses or as residence areas.

R. CECIL CLIFTON,

 $1 \frac{2}{9} \frac{4}{9} \frac{7}{9} 9$

 $1 \frac{0.6}{9.7} 1$

Townsite of Lakeside.

(GREAT SOUTHERN RAILWAY.)

1079

Department of Lands and Surveys, Perth, 11th October, 1899.

III IS Excellency the Governor in Executive Coun-cil. by virtue of the security cil, by virtue of the powers given him by "The Land Act, 1898," has been pleased to order that the Crown Lands included within the area hereinafter particularised be classed as Town and Suburban, to form a Townsite on the Great Southern Railway, hereafter to be known and distinguised as "Lakeside ": ---

Bounded by lines starting from the South-East corner of Plantagenet Location 150, and extending 62° 29' 50 chains: thence 152° 29' about 60 chains to the West side of a public road, and along it in a South-South-Easterly direction, crossing the Great Southern Railway to the North side of (Lake) Grassmere; thence in a general Westerly and Southerly direction along the North and part of the West boundaries of "Grassmere" to the Marbelup Brook; thence Northward along its left bank to the South boundary of said Location 150, and along it East to the starting point.

> R. CECIL CLIFTON, Under Secretary for Lands.

Townsite of Wagerup.

Amended Boundaries.

 $1\frac{2}{9}\frac{6}{8}$

Department of Lands and Surveys, Perth, 4th October, 1899.

II IS Excellency the Governor in Executive Coun-cil has been pleased to approve of the following boundaries of the Townsite of Wagerup, in lieu of those published in the Government Gazette of the 9th June, 1899, which are hereby cancelled ; and has also been pleased to order that the Crown lands ineluded within such boundaries be classed as Town and Suburban:-

and Suburban:— Bounded by lines starting from a point on the East side of the Perth-Bunbury Road, situate at the South-West corner of C.P. 48/2446 (Wellington Location 3207), and ex-tending East along its South boundary 44 chains 62 links : thence South 71 chains 16 links; thence 269° 56′ 74 chains 18 links to the East side of the South-Western Railway Reserve, and along said side of Railway Reserve North-ward to the South boundary of Harvey Agricultural Area Lot 173; thence East 13 chains 90 links to the West side of the Perth-Bunbury Road, and along said side of road South-Easterly to a point West of the Southside of road South-Easterly to a point West of the South-West corner of said C.P. 48/2446 (3207), and thence East to the starting point. (Plan S 11.)

R. CECIL CLIFTON, Under Secretary for Lands.

Doodlakine Agricultural Area.

Additional Lots open for Selection.

3359

Department of Lands and Surveys, Perth, 11th October, 1899.

T is hereby notified, for general information, that 10 additional lots within the Doodlakine Agricultural Area have been surveyed and will be open for selection on and after 12th November.

The additional allotments are numbered as follows : -55 to 57 inclusive, and 59 to 65 inclusive.

Plans of the same, showing the arrangement of the lots referred to, will shortly be obtainable at this Office and at the Offices of the Government Land Agents, York, Northam, and Newcastle.

R. CECIL CLIFTON,

Under Secretary for Lands.

Roads Board Election.

Department of Lands and Surveys, Perth, 18th October, 1899.

IS Excellency the Governor in Executive Coun-cil has been placed in cil has been pleased to appoint Tuesday, the 21st of November next, to be the day on which the Open Court for the Revision of the Electoral Lists of the Peak Hill Roads Board District shall be held under Section 26 of "The Roads Act. 1888."

R. CECIL CLIFTON,

Under Secretary for Lands.

Townsite of Narrogin.

Great Southern Railway.

Suburban Lots, and Suburban Lots for Cultivation, open for Sale; also Working Men's Blocks open for Selection.

Department of Lands and Surveys, Perth, 18th October, 1899.

T is hereby notified, for general information, that 56 Suburban Lots have been laid out within the Townsite of Narrogin, and are now open for sale or selection.

The new allotments are numbered from 269 to 324 inclusive.

The upset prices at which these lots will be offered for sale by public auction as provided by "The Land Act, 1898," will, for the present, be as follows :---

£3-Lot 320. £4 each—Lots 299, 302 to 309 inclusive, 311 to 318 inclusive, and 321 to 324 inclusive. £5—Lot 319. £6-Lot 310. £8-Lot 297. £9 each—Lots 295, 296, and 301. £16-Lot 298. £11 each-Lots 281, 284, 287, 288, 289, and 300. £12 each - Lots 282 and 283. £14-Lot 277. £15 each—Lots 278 and 280. £17 each—Lots 269, 270, 279, and 290 to 294 inclusive. £20--Lot 286. £22—Lot 273. £23 each-Lots 274 and 285. £24-Lot 276. £25-Lot 275. £26 each—Lots 271 and 272.

Lots 269 to 301 inclusive will be sold subject to the Regulations for the sale of Suburban Lands for Cultivation, published in the *Government Gazette* of the 24th March, 1899, page 898.

Lots 302 to 324 inclusive will be sold subject to the Regulations for the sale of Suburban Lands, published in the Government Gazette of the 31st March, 1899, page 963; and these lots (302 to 324 in-clusive) are also available as Working Men's Blocks at the prices above mentioned.

Plans of the same, showing the arrangement of the lots referred to, will shortly be obtainable at this Office, and the Offices of the Government Land Agents, Katanning, Albany, York, and Beverley.

R. CECIL CLIFTON,

LAND SALES.

Department of Lands and Surveys, Perth, 27th October, 1899.

THE undermentioned Allotments of Land will be offered for Sale, at Public Auction, on the dates and at the places specified in the Schedule below at 11 stability the places specified in the Schedule below, at 11 o'clock a.m.

SCHEDULE.

Dates	of Sale.	Places of Sale.		Description of	Lots.		Num	ber of L	018.	Quantities.			- Upset Prices.	
				· · · · ·						n.	r	p.		
10	00								1					
18 Nov.	99. 1	Albany		*Albany	8	h	382			4	0	15	>	
D_0 .	1	Do,		Do)o.	387			4	0	0	£10 each.	
Do.	1	Do.		Do		Do.	388			$\hat{4}$	ŏ	ŏ	and caten.	
Do.	1	Do.		Do)o.	383			$\hat{\overline{5}}$	ŏ	ŏ	3	
Do.	1	Do.		Do)o	384			$\overline{5}$	Ŏ	Õ	\pounds £12 each.	
Do.	î	D_0 .		Do)o	385			$\tilde{5}$	ŏ	ŏ	(and care.	
Do.	î	Bunbury		Boyanup		lown	57			ī	Ō	Ő	£5.	
Do.	ĩ	Coolgardie		Coolgardie		Do.	1593			Ō	0	38		
Do.	ĩ	Do.		Do		Do.	1595			- Ô	0	38	$\left\{ \pounds 10 \text{ each.} \right\}$	
Do.	1	Colliefields		Colliefields		Do.	84			0	1	0	5 and the	
Do.	1	Do.		Do		Do.	236			Ő	1	0	$\left\{ \pounds 15 \text{ each.} \right\}$	
Do.	ī	Katanning		Tambellup	8		1			Ó	2	8	f £1, with £50 added for (improvements,	
Do.	1	Do.		Do.	I		4			-0	$\overline{2}$	1	£4.	
Do.	ĩ	Newcastle		*Coondle		Do.	81			-11	1	$\overline{22}$	£23.	
Do.	î	Do.		*Bejoording		Do.	87			10	- 0	0		
Do.	î	Do.		Do		Do.	88			$\tilde{10}$	- Õ	Ŏ		
Do.	î	Do.		$\mathbf{\tilde{D}}_{0}$		Do.	90			$\tilde{10}$	- Õ	ŏ	$\geq \pounds 12$ each.	
\tilde{D}_{0} .	ĩ	Do.		Do		Do.	91			10	$-\tilde{0}$	ŏ	(wire cherry,	
\tilde{D}_{0} .	î	Do.		Do		Эо.	92			$\tilde{10}$	ŏ	ŏ		
Do.	î	Do.		Do		Do.	102			- 8	- Ŏ	14	£10.	
$D_0.$	1	York		*Mt. Hardey		Эо. —	51			7	3	$\hat{3}\hat{9}$	\mathfrak{L}^{10}	
Do.	3	Perth		Fremantle		Do.	178			- Ò	$\tilde{2}$	3	£30.	
D_0 .	3	Do.		*Gingin		Do.	24			$\frac{1}{2}$	1	29	2	
D_0 .	3	Do.		Do		Эо. Эо.	$\overline{25}$			$\overline{2}$	Î	$\tilde{10}$	$\{$ £15 each.	
Do	3	Do.		Lion Mill	Î		15			ō	$\overline{3}$	39	f £4, with £25 added for im + provements, £11.	
Do.	3	Do.		Sawyer's Valley			$\hat{21}$			$\frac{0}{2}$	$-\frac{3}{2}$	37	+ provements, -£11	
Do.	3	Do.		Swan View		Эо.	78			$\overline{3}$	3	4	15	
Do.	3	Do.		Do	I		$\frac{1}{79}$			3	$\frac{1}{2}$	5	$\langle \pounds 20 \text{ each.} \rangle$	
D_{0}	3	Do.		Walliabup		Do.	42			ŏ	$\overline{2}$	10	, £4.	
Do.	3	Dongarra		Dongarra		lown	6	,		Ĩ	$\tilde{3}$	32	$\widetilde{\pounds}^{n}_{10}$	
D_0 .	3	Greenbushes		Greenbushes	I		56			, i	1	- 0 -	£8.	
D_0 .	3	Malcolm		Leonora		Do.	54			ŏ	î	Ő	£15.	
Do.	3	Menzies		Menzies	Î		218			0	Î	ŏ	£5.	
Do. Do.	3	Do.		Do		Do.	$\overline{760}$			ŏ	$\tilde{0}$	38	$\mathfrak{L}^{\mathfrak{I}\mathfrak{I}\mathfrak{I}}$	
$\mathbf{D}_{0.}$	3	Do.		Do		Do.	756			ŏ	1	0	$\mathfrak{L}^{12.}$	
$D_0.$	3	Do.		Do	Î		748			ŏ	1	Ő	3	
Do.	3	Do.		Do		Do.	754			ŏ	1	0	£17 each.	
Do.	3	Do.		Do	Î		169			ŏ	1	Ö	5	
Do.	3	Do.	•••	Do		Do.	171			ŏ	1	ŏ	{ £20 each.	
D_0 .	3	Yalgoo		Gullewa		Эо.	57			ŏ	1	- ö	£10.	
Do.	4	Wagin		XX7 a suites		Эо. Эо.	21			ŏ	1	8	£10.	
Do.		Lawlers		TAT: lances	Î		124		••••	ŏ	1	0	£5.	
Do. Do.	4	Do.		T	1		118			0	1	0)	
D_{0} .	$\frac{4}{4}$	Do.	÷	Do Do	1		120			ŏ	1	- 0	$\{$ £10 each.	
Do. Do.	4	Do.	•••	Do,	I		32			0	1	- ŏ	1	
				T	I		121			0	1	Ő	: { £20 each,	
Do. Do.	$\frac{4}{18}$	Do. Peak Hill	• • •	Do. Peak Hill	I		71			0	1	0)	
		-	•••	T	1		72					0		
Do.	18	Do. Do	•••	Do Do	I		73	• • •	•••	0	$\frac{1}{1}$	0		
Do.	18	Do.	· · ·	m	I		: 79	• • •				0	+£25 each.	
Do.	18	Do. Do	•••				$\frac{79}{80}$		•••• :	0	1			
Do.	18	Do. D		Do	I		81	• • •	*** :	0	1	0		
Do. Do.	$\frac{18}{23}$	Do. Mt. Magnet		Do Boogardie	I I		81 7		•••	$-0 \\ 0$	1	0	£10.	
		e wit wisomet		BOOGSTODE		1()				()	1	()	A711	

* Conditions-suburban for cultivation.

Plans and further particulars of these lots can be obtained at this Office, and at the Office where they are to be sold.

N.B.—Land sold to a depth of 2,000ft, below the natural surface, except in Goldfields and Mining Districts, where it is granted to a depth of 40ft, only.

R. CECIL CLIFTON,

RESERVES.

Department of Lands and Surveys, Perth, 25th October, 1899.

IS Excellency the Governor in Executive Council has been pleased to set apart, as Public Reserves, the lands described in the Schedule below, for the purposes therein set forth :---

Recorded No.	Content. a. r. p.	Town or District, and Description of Boundaries.	Purposes for which made.
6880 12040	25 0 0	Coolgardie Goldfield (Widgemooltha).—Bounded on the Westward and S-uthward by lines starting from the South-West corner of late G.M.L. 3462, and extending 342° 31' 25 chains and 72° 31' 10 chains; the opposite boundaries being parallel and equal. (Lake Lefroy Locality Plan.)	Water (under Act 57 Viet., No. 20).
6893 5 <u>49</u> 9	40 0 0	Plantagenet (Moingup Sp.).—Kent Location 49. (Plan S 37.)	Water.
6900 6973 99	about . 140 0 0	Greenbushes.—The area coloured "pink" on page 39 in corres- pondence ${}^{6}_{0}{}^{5}_{0}{}^{3}$, Department of Lands and Surveys, excluding all lands at present legally held under the Mineral Lands Act, except those held as Residence or Business Areas. (Greenbushes Locality Plan.)	Townsite.
6902 1 1 9 9 2 9 9	038	Wellington (Yourdamung Lake).—Bounded on the South and East by lines starting from a point on the South boundary of C.P. $\frac{1}{34}\frac{1}{54}$, situate 15 chains West from its South-East corner, and extending West 2 chains, and North 4 chains; the opposite boundaries being parallel and equal. (Plan S 17.)	Water.

R. CECIL CLIFTON,

Under Secretary for Lands.

ROADS BOARD ELECTION.

5651

Department of Lands and Surveys, Perth, 25th October, 1899.

II S Excellency the Governor in Executive Council has been pleased to appoint J. ROBERT BYNG to be the Odicer to do the acts and things required to be done in and about the settling of the Electoral Lists of the Buckland Hill Roads Board District, to hold an Open Court for the Revision of the same, and to be Returning Officer at the first Election; also to appoint the following places and dates in connection therewith, viz. :--

	Place.	Dates.
Preparation of Electoral Lists	Cottesloe Beach, Coghlan Bros.' Store (opposite Railway Station)	Monday, 30th October, 1899.
Latest date on which additions or objections to Lists may be received by Returning Officer by registered letter	Fairlight Street, Buckland Hill	Monday, 13th Nov., 1899.
Open Court for Revision of Lists	Cottesloe Beach, Wesley Hall	Monday, 27th Nov., 1899.
Election of Members	Do. do	Monday, 4th Dec., 1899.

R. CECIL CLIFTON,

Townsite of Meckering.

Suburban Lots open for Sale under Regulations relating to Cultivation.

Department of Lands and Surveys, Perth, 25th October, 1899.

 $285 \over 91$ T is hereby notified, for general information, that the undermentioned Suburban Lots within the Townsite of Meckering are now open for sale in accordance with the Regulations relating to the sale of Suburban Lands for Cultivation, published in the Government Gazette of 24th March, 1899, page 898.

The Lots are numbered as follows :--

1, 3, 5, 8 to 13 inclusive, 15 to 19 inclusive, 21, 26. 27, and 30 to 37 inclusive.

The upset price for these Suburban lots will for the present be 30s. per acre.

Plans of the same, showing the arrangement and area of the lots referred to, are now available at this Office, and the Offices of the Government Land Agents, Northam, Newcastle, and York.

R. CECIL CLIFTON.

Under Secretary for Lands.

1711

The Roads Act, 1888.

T is hereby notified that the North Coolgardie Roads Board by the table Roads Board has taken, for the purpose of opening a new line of communication, the Crown lands hereinafter described, that is to say---

No. 949

A strip of land (Crown), 1 chain 50 links wide, extending from Niagara Road, Menzies Townsite, in a general North-Easterly direction, as surveyed by Mr. Surveyor G. D. Robinson, 1897, and shown on Original Plans North Cool-gardie (13 to 20 inclusive) and Diagram 173, to Challenge Street, Niagara Townsite. (Plan 24 M.)

And the said Board, with the approval of the Governor in Council, does hereby class the road along such lands to be a Main Road.

NICHOLAS DONNELLY,

Chairman of North Coolgardie Roads Board.

In pursuance of the provisions of Section 58 of "The Roads Act, 1888," I do hereby notify the new line of communication described above to be a Road within the meaning of "The Roads Act, 1888," subject to the provisions of the said Act.

Dated the 25th day of October, 1899.

GEO. THROSSELL, Minister for Lands.

 $\frac{7}{9}\frac{7}{4}$

The Roads Act, 1888.

WHEREAS the Northampton Roads Board, by resolution passed at a Meeting of the Board, held at Northampton on the fourteenth day of April, 1898, resolved to take, for the purpose of opening up a new line of communication, the lands hereinafter described, that is to say :--

No. 955.

A strip of land, one chain wide, the East side starting from a point situate 4 chains 28 links West from the South-East corner of Victoria Location 852, and extending 142° 4′ 17 chains 98 links to the South-East corner of Victoria Location 859; thence 195° 5′ about 23 chains to the Chapman River; passing through said Location 859 and C.P. 48/1272, as shown on Diagram 73/22 and O.P. Victoria 231, (Plan C 54.)

AND WHEREAS such resolution has been duly published by the said Board for three months in the Government Gazette, and in the local newspaper, circulating in the District of the said Board;

AND WHEREAS the said Board has given to the owner or occupier of the lands above described and intended to be taken, one month's notice in writing of the said resolution;

AND WHEREAS the Governor in Executive Council has confirmed the said resolution, it is hereby notified that the said lands have been taken by the said Board for the purpose aforesaid; and the said Board, with the approval of the Governor in Council, does hereby class the road along such lands to be a Minor Road.

Dated the 25th day of October, 1899.

A. JOHNSON,

Chairman Northampton Roads Board.

In pursuance of the provisions of Section 58 of "The Roads Act, 1888," I do hereby notify the new line of communication described in the abovementioned resolution of the Northampton Roads Board to be a Road within the meaning of "The Roads Act, 1888," subject to the provisions of the said Act.

Dated the 25th day of October, 1899.

GEO. THROSSELL,

Minister for Lands.

Alteration of Name of Greenbushes Townsite.

Department of Lands and Surveys, Perth, 25th October, 1899.

IS Excellency the Governor in Executive Gouncil has been pleased, under Section 7 of "The Land Act, 1898," to alter the name of Greenbushes Townsite, gazetted 26th May last, to that of "North Greenbushes," and such Townsite shall hereafter be known and distinguished as "North Greenbushes.'

R. CECIL CLIFTON,

Under Secretary for Lands.

$5 \frac{5}{9} \frac{0}{9} \frac{4}{9}$ The Roads Act, 1888.

T is hereby notified that the Arthur Roads Board has taken, for the purpose of opening a new line of communication, the Crown Lands hereinafter described, that is to say-

No. 896.

10579

A strip of land, one chain wide, leaving a surveyed road near the South-West corner of Williams Location 89, and extending in a general North-North-Westerly direction to Ballagin Pool, Arthur River, in Reserve \bigwedge_{1861} (Plan S 18.)

And the said Board, with the approval of the Governor in Council, does hereby class the road along such lands to be a Minor Road.

A. PERKINS,

Chairman of Arthur Roads Board.

In pursuance of the provisions of Section 58 of "The Roads Act, 1888," I do hereby notify the new line of communication described above to be a road within the meaning of "The Roads Act, 1888," subject to the provisions of the said Act.

Dated the 25th day of October, 1899.

GEO. THROSSELL,

Minister for Lands.

14106The Roads Act, 1888.

is hereby notified that the North Coolgardie Roads Board has taken, for the purpose of opening a new line of communication, the Crown Lands hereinafter described, that is to say-

No. 947.

A strip of land (Crown), one chain wide, extending in a general North-North-Easterly direction, as surveyed by Mr. Surveyor R. S. Allan, and shown on Original Plan, North Coolgardie, No. 30, from Menzies to Leonora Townsite. (Plan 24M.)

And the said Board, with the approval of the Governor in Council, does hereby class the road along such lands to be a Main Road.

NICHOLAS DONNELLY,

Chairman of North Coolgardie Roads Board.

In pursuance of the provisions of Section 58 of "The Roads Act, 1888," I do hereby notify the new line of communication described above to be a road within the meaning of "The Roads Act, 1888," subject to the provisions of the said Act.

Dated the 25th day of October, 1899.

GEO. THROSSELL, Minister for Lands.

Townsite of Greenbushes.

(ON BRIDGETOWN ROAD.)

New Town Lots open for Sale.

Department of Lands and Surveys, Perth, 25th October, 1899.

607.8 IS Excellency the Governor m Executive Council, by virtue of the powers given him by Council, by virtue of the powers given him by "The Land Act, 1898," has been pleased to order that the Crown Lands included within the boundaries of Reserve $\stackrel{\wedge}{6900}$ be classed as Town and Suburban, to form a Townsite near Bridgetown, hereinafter to be known and distinguished as "Greenbushes.

The allotments now surveyed are numbered from 1 to 179 inclusive.

Lots 9, 43, 44, 45, 64, 76, 151, 152, 156, 163, 164, 165, 170, and 171 have been "excepted from sale" as ▲ 6901.

Crown Grants for the lots will only extend to a depth of 40 feet below the natural surface of the ground.

The upset prices at which the remaining lots will be offered for sale by public auction, as provided by "The Land Act, 1898," will for the present be as follows :-

- £10 each.-Lots 147 to 150 inclusive, 153, 157 to 162 inclusive, 166, 167, 168, and 172 to 179 inclusive.
- £12 each.—Lots 10 to 15 inclusive, 26 to 33 inclusive, 46 to 50 inclusive, 60 to 63 inclusive, 74, 77, 78, 79, 90 to 95 inclusive, and 108 to 111 inclusive.
- £14 each.—Lots 36, 59, and 154.
- £15 each.-Lots 73, 96, 105, 106, 107, 112, 146, 155, and 169.

£16 each.-Lots 16, 34, 51, 75, 89, and 99.

- £17 each.—Lots 80, 127 to 135 inclusive, and 137 to 145 inclusive.
- £18 each.—Lots 100, 101, 102, 103, 114 to 119 inclusive, 122, 123, and 124.
- £19--Lot 98.

- £20 each.—Lots 1 to 7 inclusive, 17 to 24 inclusive, 37 to 41 inclusive, 53 to 57 inclusive, 66 to 72 inclusive, 82 to 87 inclusive, 120 and 121.
- £22 each.—Lots 88, 97, 104, 113, 125, 126, and 136.

£25 each.--Lots 8, 25, 35, 42, 52, 58, 65, and 81.

The value of improvements on the lots to be added to upset price.

Plans of the same, showing the arrangement of the lots referred to, will shortly be obtainable at this Office, and the Offices of the Mining Registrar, Greenbushes, and Government Land Agent, Bunbury.

R. CECIL CLIFTON,

Under Secretary for Lands.

$\frac{5076}{98}$ The Roads Act, 1888.

WHEREAS the Murray Roads Board, by resolution passed at a Meeting of the Board, held at Pinjarra on the second day of April, 1898. resolved to take, for the purpose of opening two new lines of communication, the lands hereinafter described, that is to say :-

No. 784.

A strip of land, one chain wide, leaving Pinjarra Town-site at the North-West end of Fawcett Road, and extending in a general North-Westerly direction (Óriginal Plan ing in a general North-Westerly direction (Original Plan Murray 91), passing through Reserve 525, Murray Loc. 13, to a point on its West boundary, situate 179° 45′ 30 chains 44 links from its North-West corner: thence through Murray Locs. 14 and 15, crossing the Murray River at Ravenswood (O.P. Murray 92); thence passing through Cockburn Sound Loc. 16 (O.P. Murray 87), crossing the Serpentine River at Barragup Bridge (O.P. Murray 90), to Mandurah Bridge (O.P. Murray 89, Department of Lands and Surveys). (Plan Murray 1.)

No. 785.

A strip of land, one chain wide, leaving the Eastern end of Finjarra Bridge, and extending in a general Northerly direction through Cockburn Sound Loc. 16, vid the residence of Mr. Paterson, to and across Dandalup River (O.P. Murray 91 and 92); thence in a general Westerly direction, to join the Pinjarra-Mandurah Road at a point North-North-West of Ravenswood. (Plan Murray 1.)

AND WHEREAS such resolution has been duly published by the said Board for three months in the Government Gazette, and in the Southern Times newspaper, circulating in the District of the said Board;

AND WHEREAS the said Board has given to the owner and occupiers of the lands above described and intended to be taken, one month's notice, in writing, of the said resolution ;

AND WHEREAS the Governor in Executive Council has confirmed the said resolution, it is hereby notified that the said lands have been taken by the said Board for the purpose aforesaid; and the said Board, with the approval of the Governor in Council, does hereby class the roads along such lands to be Main Roads.

Dated the 25th day of October, 1899.

A. R. ADAM, Chairman Murray Roads Board.

In pursuance of the provisions of Section 58 of "The Roads Act, 1888," I do hereby notify the new line of communication described in the abovementioned resolution of the Murray Roads Board to be a road within the meaning of "The Roads Act, 1888." subject to the provisions of the said Act.

Dated the 25th day of October, 1899.

GEO. THROSSELL,

Minister for Lands.

Coolgardie Roads Board District.

Amended Boundaries.

 $3268 \\ 968$

Department of Lands and Surveys, Perth, zöth October, 1899.

IS Excellency the Governor in Executive Council has been pleased to approve of the following boundaries of the Coolgardie Roads Board District in lieu of those published in the Government Gazette of the 7th August, 1896, which are hereby cancelled :-

Bounded by lines starting from the North-East corner of the Yilgarn Goldfield (which is a point about 50 miles West from a cairn marked NB 1 near Wangine Soak) and extending South about 118 miles through a cairn, H26, to Koorarawalye Granite Rock; thence East about 133 miles through the summit of a granite rock near the 50-Mile Soak on the Dundas and Lake Lefroy Road; thence North about 48 miles to a point 35 miles East of the South-East corner of Hampton Plains Location 48: thence West 35 miles to the South-East corner of the abovementioned miles to the South-East corner of the abovementioned Location; thence along the boundaries (surveyed) of Loca-tion 48, Westerly 443 chains 91 links, Northerly 564 chains 87 links to the South-East corner of Location 51; thence along the boundaries (surveyed) of that Location Westerly 160 chains, Southerly 60 chains, Westerly 119 chains 87 links to the South-West corner of Location 51; thence Northerly 400 chains along the Western boundary of Location 51 and the Eastern boundary of Location 53 to the North-East corner of Location 53; thence along a sur-veyed line 324° 46′ 36 miles 1,481 links; thence North 30 miles 47 chains 46 links along a surveyed line to a tree **R** 3. miles 47 chains 46 links along a surveyed line to a tree, R 3, near the Cane Grass Swamp on the 90-Mile Road; thence Westerly to a cairn marked NB 1 near Wangine Soak; thence Westerly about 50 miles to the starting point.

R. CECIL CLIFTON,

Under Secretary for Lands.

Change of Name of Colliefields Townsite.

 $1 \frac{0}{9} \frac{7}{7} = 0$

Department of Lands and Surveys, Perth, 25th October, 1899.

Perth, 25th October, 1899. IS Excellency the Governor in Executive Coun-cil has been placed and a first security of the secur cil has been pleased, under Section 7 of "The Land Act, 1898," to alter the name of Colliefields Townsite, gazetted 7th January, 1898, to that of "Collie," and such Townsite shall hereafter be known and distinguished as "Collie."

R. CECIL CLIFTON.

Under Secretary for Lands

Appointments.

Department of Mines, Perth, 26th October, 1899. T is hereby notified, for public information, that the following appointments have been made :

- 3<u>89</u>7 GEORGE EMERY to be Collector of Mining Revenue in conjunction with his position as Chief Accountant: to date from the 25th September, 1899.
- R. J. MOORE to act, temporarily, as Mining Registrar, Yerilla, during absence on leave of A. S. McIntosh: to date from 24th $\frac{5}{9} \frac{1}{6} \frac{2}{6}$ October, 1899.

H. S. KING, Under Secretary for Mines.

NOTICE.

Steam Boilers Act, 1897.

T is hereby notified, for public information, that copies of "The Steam Boilers Act, 1897," may be obtained at the various Wardens' or Registrars' Offices on the Goldfields, on payment of Ninepence each.

> H. S. KING. Under Secretary for Mines.

SCHEDULE I.

The Goldfields Act, 1895, Amendment Act, 1898.

(Section 12.)

Notice of Voidance.

Department of Mines,

Perth, 5th October, 1899.

OTICE is hereby given, that on the expiration of 30 days from this date, it is the intention of the Governor to void the undermentioned Lease, on the grounds stated.

Dated the 5th day of October, 1899.

H. B. LEFROY,

Minister of Mines.

Lessee or Applicant.	Description of Lease.	Grounds for Forfeiture.
Chas. Arthur Garden	Water Lease No. 3, district of Nia- gara, North Cool- gardie Goldfield	Non-payment of rent.

SCHEDULE I.

The Goldfields Act, 1895, Amendment Act, 1898.

(Section 12.)

Notice of Voidance.

Department of Mines, Perth, 5th October, 1899.

OTICE is hereby given that, on the expiration of 30 days from this date, it is the intention of the Governor to void the undermentioned Lease, on the grounds stated.

Dated the 5th day of October, 1899.

H. B. LEFROY,

Minister of Mines. Description of Lease. Lessee or Applicant. Grounds for Forfeiture. Tramway Lease No. 1, Dundas Goldfield Franz Bevilaqua Non-payment of rent.

The Goldfields Act, 1895.

Registration of Stacks of Earth, etc., on Forfeited or Abandoned Leases.

 $+\frac{17}{99}$ 5

Department of Mines, Perth, 31st August, 1899.

IS Excellency the Governor in Executive Coun-cil under the recurrence "The Goldfields Act, 1895" (59 Vict., No. 40), has been pleased to make the following Regulation 123A as hereunder.

> H. B. LEFROY, Minister of Mines.

Regulation 123A.

The provisions of Regulation 123 shall apply to the stacking of quartz, earth, or other substance, the produce of a forfeited or abandoned lease, as well as of a forfeited or abandoned claim, and shall be read as if the words "or lessee" were inserted after the word "miner," and the words "or lease" after the word "claim," wherever those words appear in the said Regulation,

Licensed Gold Buyers and Dealers.

Department of Mines, Perth, 25th October, 1899.

T is hereby notified that, in accordance with Regulation 14, under the provisions of "The Goldfields Act, 1895, Amendment Act, 1898," the undermentioned is a Return of all Gold Buyers and Dealers' Licenses issued prior to the 25th day of October, 1899.

H. S. KING, Under Secretary for Mines.

Name.	Place of Business.	Name.	Place of Business.					
Coolgardi	e Goldfield.	Murchison Goldfield.						
Transport Trading & Agency Company of W.A., Ltd. Pearl, Joseph Ridsdale, Ernest J Krug, E Rettig, Alexander Jerger, John	Coolgardie and Red Hill. Bayley Street, Coolgardie. Atlas Chambers, Coolgardie. Coolgardie. Bayley Street E., Coolgardie. Bayley Street, Coolgardie.	Roberts, Harrie Bridge, Percy T Young, R. P., and Jones Young, R. P., and Jones Steinberg, J Clarke, W. J Naghten, Michael	Day Dawn. Mt. Magnet. Lennonville. Austin Street, Cue. Day Dawn. Cue.					
			ET GOLDFIELD.					
East Coolga Krug, E	rdie Goldfield. Kalgoorlie.	Transport Trading and Agency Company of W.A., Ltd.	Diorite King, Mt. Malcolm.					
Lindell, B. V	Kalgoorlie.	EAST M	URCHISON.					
Addis, G. R Lester, Alfred James	Hannan's Street, Kalgoorlie. Kanowna Road, Kalgoorlie.	W. J. Clarke	Wiluna.					
Huntington, Wm	Kalgoorlie.	YALGOO (Goldfield.					
Lester, Frederick Robertson, James	Kalgoorlie. Burt Street, Boulder.	Abrahams, A. B	Gullewa.					
Cohen, Mayer	Piesse Street, Boulder.		Goldfield.					
Lambert, George	Boulder Block, Boulder.		Bangemall.					
Wilkie, William Hahn, Ludwig	Burt Street, Boulder. Boulder City.		8					
King, J. W	Lee's Chamber, Hannan's		GOLDFIELD.					
Sharp, George	Street, Kalgoorlie Piesse Street, Boulder.	Boyer, Clemmensen, & Co Walters & Co	Nullagine.					
Sharp, George Regan, Wm	274 Brookman Street, Boulder.		LANTLE.					
Deeble, Joel James	Boulder City.		Fremantle.					
Sommer, H. H Deeble, jun., Joel James	Piesse Street, Boulder City. Boulder City.		Fremantle.					
Decole, juin, boer balles	ponnaei eng.		втн.					
		Rowley, Henry	277 St. George's Terrace,					
NORTH-EAST COOL	GARDIE GOLDFIELD.	nowney, menny	Perth.					
Moore, Hy. Robert	Kanowna.	Krug, E	William Street, Perth.					
Peillon, Charles Huntington, Wm	Isabella Street, Kanowna. Kanowna.	Dixon Bros Hedley, John	Hay Street, Perth. Hay & Murray Streets, Perth.					
Huntington, Wm Tamblyn, James	Lot 44, Golconda Street,	Kahan, S	Hay Street, Perth.					
	Kanowna.	Visbord, Harry A	Wellington Street, Perth. 443 Wellington Street, Perth					
Huntington, Wm Manners, Wm. George	Bulong. Mercer Street, Kanowna.	Rosen & Co	443 Weinington Street, rerth					
manners, win. George	Mercer Street, Kanowna.	Throughou	T THE COLONY.					
		Bank of Australasia						
North Coolga	RDIE GOLDFIELD.	Bank of New South						
Hyde, Samuel James	Owen Street, Yerilla.	The Western Austra						
Ottery, Samuel Joseph	Owen Street, Yerilla.	The Union Bank of						
Bromley, Harry	Shenton Street, Menzies.	The National Bank	of Australasia, Ltd. ink of Australia, Ltd.					
Kennedy, Francis	Shenton Street, Menzies.	The Commercial Ba	enk of Austrana, Litu.					

Department of Mines.

Notice.

N application and payment of the undermentioned fees and charges, the following can be obtained at the Head Office, Perth :-

	£	s.	d.
Miner's Rights (each)	0	10	0
Mining Licenses (each)	0	10	0
Goldfields Act and Regulations	- 0	1	0
Mineral Lands Act, 1892, and			
Regulations	0	1	0
Reports and other pamphlets			
(each)	Э	1	0
Plans of Mining Centres, Routes,			
etc. (each)	0	1	0
H. B. LEFI Minist			Tines.

Notice.

Mines Regulation Act, 1895.

THE attention of Mine Managers and the Public is called to the fact that it is required that a is called to the fact that it is required that a printed copy of the General Rules shall be posted at the Office, or in some conspicuous place in connection with every Mine.

This is to notify that copies of the said General Rules, printed in large type on calico, may be obtained at all Wardens' or Registrars' Offices on the Goldfields, on payment of One shilling each.

> H. S. KING, Under Secretary for Mines.

Gold Mining Leases.

Department of Mines, Perth, 25th October, 1899.

T is hereby notified that, in accordance with the provisions of Section 48 of "The Goldfields Act, 1895," His Excellency the Governor in Executive Council of 18th October, 1899, has been pleased to deal with the following Gold Mining Leases, and applications therefor, as shown below.

H. B. LEFROY, Minister of Mines.

APPLICATIONS APPROVED, SUBJECT TO SURVEY.

GOLDFIELD.	DISTRICT.	NO. OF LEASE.											
BROAD ARROW	••••	1108w 1109w 1110w 1111w 1112w 1113w 1115w											
Coolgardie {	 Kunanalling	*3723 3737 3748 3751 5178 5188 5198 5208											
Dundas	••••	7 5 5											
EAST MURCHISON		400											
MURCHISON	MT. MAGNET NANNINE	473м 474м 475м 283х											
N.E. Coolgardie	KANOWNA Bulong	896x 912x 919x 924x 929x +721x 728x 729x 730x											
Peak Hill		180p 182p 184p 185p 187p											
Yalgoo	••••	437 138											
Yilgarn		470 471 472											
processing and the second process of the second particular second s	\$ C1												

* Conditionally. + Confirmed in Executive Council on 4-10-99.

FORFEITURES.

GOLDFIELD. DISTRICT.		No. of Le	ASE.	NAME OF LEASE.	NAMES OF LESSEES.		
BROAD ARROW		1084w	•••	Golden Crown	•••	Wm. Mettam.	
	: 	3562		Smith's Find		Chas. Smith. Richd. Bell. Wm. Simpson. C. C. Thompson.	
COOLGARDIE	•••	3637 3699			•••	J. W. Nichol. J. Adair. J. Silverthorne. D. Browne.	
(KUNANALLING	50 (s	••••	Jourdie O.K	•••	H. A. Wilkinson.	
	KANOWNA	43x		Confidence		(The Kanowna Gold Mining	
GARDIE		426x	••••	Mt. Ada No. 1 North	•••	Co. (N.L.) The Kanowna Gold Mining Co. (N.L.)	
PEAK HILL	····	66p	•••	The Venus		(T. G. Cue. (R. C. Field.	

GOVERNMEN'T GAZETTE, W.A.

Mineral Leases.

Department of Mines, Perth, 25th October, 1899.

T is hereby notified that the following Mineral Leases and Applications therefor have been dealt with under "The Mineral Lands Act, 1892," as shown below.

H. B. LEFROY,

Minister of Mines.

APPLICATIONS APPROVED, SUBJECT TO SURVEY.

Mining District.	No. of Lease.	Date of Decision.
GREENBUSHES		21st October, 1899.

FORFEITURES.

Mining District. No. of Lease.						Name of Lease.	Names of Lessees.	Date of Decision.		
Greenbushes	$\begin{cases} 36 \\ 52 \\ 53 \end{cases}$		•••			Woodwards Do. No. 1 West Do. No. 1 East	Do			

Department of Mines, Perth, 25th October, 1899.

THE undermentioned Gold Mining Leases are now ready for issue, and may be obtained on application by the Lessees or their orders:—

COOLGARDIE GOLDFIELD: Nos. 22, 122, 226, 516, 603, 831, 862, 1204, 1598, 1854, 2160, 2178, 2286, 2392, 2596, 2609, 2638, 2688, 2827, 2869, 2877, 3096, 3131, 3251, 3399, 3408, 3423, 3428, 3444, 3452, 3453, 3455, 3456, 3481, 3502, 3509, 3525, 3562, 3588, 3630.

Kunanalling District: 1s (238), 6s (441), 20s (1041), 119s (2045), 151s (2290), 376s (3432), 377s (3433), 456s.

EAST COOLGARDIE GOLDFIELD: Nos. 22E, 43E, 197E, 219E, 225E, 352E, 392E, 552E, 578E, 755E, 790E, 853E, 860E, 861E, 922E, 947E, 960E, 977E, 988E, 997E, 999E, 1003E, 1006E, 1007E, 1008E, 1012E, 1075E, 1095E, 1102E, 1108E, 1114AE, 1121E, 1134E, 1139E, 1162E, 1163E, 1172E, 1173E, 1175E, 1176E, 1177E, 1178E, 1179E, 1190E, 1191E, 1195E, 1205E, 1219E, 1223E, 1224E, 1225E, 1226E, 1227E, 1230E, 1231E, 1236E, 1239E, 1245E, 1250E, 1257E, 1272E, 1283E, 1292E, 1293E, 1294E, 1316E, 1326E, 1363E, 1363E, 1374E, 1394E, 1397E, 1401E, 1403E, 1639E, 1640E, 1643E, 1645E, 1653E, 1676E, 1698E, 2121E, 3006E, 3285E, 3287E, 3309E, 3349E, 3426E, 3452E, 3522E, 3550E, 3556E, 3599E, 3640E, 3665E, 3675E, 3682E, 3696E, 3709E, 3729E.

NORTH-EAST COOLGARDIE GOLDFIELD. Kanowna District: Nos. 12x (105E), 13x (106E), 14x (107E), 52x (237E), 55x (243E), 68x (308E), 75x (345E), 120x (668E), 153x (735AE), 171x, 829x, and 836x.

Bulong District: Nos. 894 (1375E), 6384, 6394.

Kurnalpi District : 16ĸ ().

BROAD ARROW GOLDFIELD.

Nos. 53w (526E), 62w, 147w (909E), 628w, 990w, 995w, 1028w, 1050w, 1056w, 1065w.

NORTH COOLGARDIE GOLDFIELD.

Menzics District : Nos. 2822z (1404c), 2834z, 3011z, 3031z, 3249z, 3269z, 3322z, 3480z, 3481z, 3806z, 3820z, 3914z, 4064z, 4457z, 4904z.

Niagara District: Nos. 2786, 2796, 2816, 2836, 2866, 3516.
 Ularring District: Nos. 360 (3456z), 1150, 1160 (4173z), 2600 (4745z), 2610 (4746), 2620 (4747), 3380 3390, 3430.

Yerilla District : Nos. 299n, 320n.

MT. MARGARET GOLDFIELD.

Mt. Malcolm District: 445c, 515c, 537c, 596c.

PEAK HILL GOLDFIELD.

Nos. 13P (87N), 15P, 16P (107N), 112P.

MURCHISON GOLDFIELD.

Murchison : Nos. 653, 784, 882, 1016, 1048, 1114.

Mount Magnet District: 40M, 65M, 66M, 141M, 172M, 179M, 182M, 185M, 201M, 220M, 225M, 226M, 264M, 339M, 367M, 381M, 382M, 409M.

Nannine District : 223N, 224N, 228N.

Day Dawn : 161D.

EAST MURCHISON GOLDFIELD.

Nos. 15, 129, 143, 159, 333.

Mineral Lease No. 3.

DUNDAS GOLDFIELD.

Nos. 16, 29, 35, 77, 685.

YILGARN GOLDFIELD.

Nos. 253, 356.

PILBARRA GOLDFIELD.

Pilbarra : Nos. 161, 187, 515, 516, 517, 518, 519, 520, 521, 522, 523, 524, 528, 529, 530, 531, 532, 533.

West Pilbarra : No. 51 (282P).

YALGOO GOLDFIELD.

Nos. 301, 409, 410.

NORTHAMPTON.

Mineral Lease No. 23.

COLLIE.

Mineral Lease Nos. 106, 107, 108, 109, 110, 111, 112, 113, 114, 115, 118, 119, 120.

GREENBUSHES.

Mineral Lease No. 17.

H. S. KING, Under Secretary for Mines. Ост. 27, 1899.]

5509 99

Government Assays.

 $4\frac{94}{97}0$

T is hereby notified, for public information, that the previous notice as to Government Assays is cancelled, and that the rates and conditions as set forth hereunder will be imposed.

H. B. LEFROY,

Minister of Mines.

Assays, Analyses, and Determinations of any Western Australian Ore or Rock will be made by the Assayer to the Geological Survey, when not unduly interfering with official work, subject to the following conditions :---

- 1. Each sample must weigh not less than 6oz., nor more than 1½lbs., and the pieces of which it is composed must not be of larger gauge than 3 inches, nor smaller than ½in.
- 2. Each sample must be enclosed in a separate canvas bag or strong paper wrapper, with a piece of white paper on which are written the name and postal address of the sender, together with a private mark or number by which it may be readily identified.

3. Address the parcel to :---

The Mineralogist and Assayer,

Geological Survey Branch,

Department of Mines,

Perth.

£ s. d.

589199

(N.B.—The rate of postage for mineral samples is 1d. for every 2oz. and under.)

- 4. Send a letter at the same time to the same address, enclosing the fees and stating for what metals the samples are to be assayed, or other instruc-tions, as the case may be.
- 5. Always keep duplicate samples of those sent, and mark them in a similar way.

6. The scale of fees is as follows :----

(a.) For the determination of a Rock or Mineral	0	10	6
(b.) For Assay for Lead, Iron, or Man- ganese, each	0	10	6
(c.) For Assay for Silver, Copper, or Tin, each	0	12	6
(d.) For Assay for Gold or Zinc, each \dots	0	15	0
(c.) For Assay for Lead, Silver, and Gold	1	5	0
(f.) For Assay for Mercury, Antimony, Bismuth, Chromium, Nickel, or Cobalt, each	1	11	6
(g.) For Analysis and Valuation of Coal	l	11	6
(h.) For complete Analysis of any Min- eral or Ore	2	12	6
(i.) For other determinations, according to time spent, up to	2	12	6

The Department reserves to itself the right of refusing to make any Assay of any samples sent.

With the object of encouraging bond fide prospecting, free Assays will be made, on conditions which can be ascertained on application at the Offices of the Government Geologist.

WESTERN AUSTRALIA.

Bonus for Lead.

Department of Mines, Perth, 10th October, 1899.

T is hereby notified, for general information, as follows :--

A bonus to the amount hereinafter stated is offered to any person who shall obtain lead ore by mining within the Colony of Western Australia, and dispose of the same as a marketable commodity in quantities of not less than five (5) tons.

The bonus shall be, for the first twelve (12)months from the above date, 25s. per ton for ore containing sixty (60) per cent. of pig lead; and for the second twelve (12) months, 15s. per ton, with an addition of 6d. per ton per unit for anything over this percentage, and a drawback of 6d. per ton for anything under this percentage.

The bonus to be paid only on the production at the Department of Mines, Perth. of the original account of sale of such ore, duly signed by the purchaser and declared by him to be correct before a Justice of the Peace.

The total amount to be paid as bonuses will not exceed £3,000, and will be distributed according to the priority of sale.

5.No more than $\pounds 400$ shall be paid as a bonus for the product of one mine during any one year.

The Minister of Mines shall finally adjudicate upon all claims, and shall determine to whom and to what amount the bonus shall be payable, and shall finally and absolutely settle all disputes.

H. B. LEFROY, Minister of Mines.

The Goldfields Act, 1895.

Amendment of Regulations 158 and 164.

Department of Mines, Perth, 26th October, 1899.

IS Excellency the Governor in Executive Council, under the powers conferred upon him by "The Goldfields Act, 1895," has been pleased to amend the Regulations made thereunder. in manner set forth hereunder.

H. B. LEFROY.

Minister of Mines.

1. Regulation 158 is amended by striking out the words, in the first line thereof. "being the holder of a Miner's Right," and by adding at the end of the seventh Sub-clause thereof the words following :—"Said notice shall be deemed to be duly given, if sont by post to the caveator in a registered letter addressed to the caveator at the address stated in the caveat, and the notice shall be presumed to have been received by the caveator at the time when, by the ordinary course of post, the letter would be delivered."

2. Regulation 164 is amended by striking out the words "one month" at the end thereof, and by inserting in lieu thereof the words "three months with or without hard labour."

Western Australian Government Railways.

W.R. 5744

IS Excellency the Governor in Executive Council has been pleased to approve of the following Rates for the carriage of Gold Dust, Bullion, Notes, Gold and Silver Coin :---

SPECIAL RATES FOR THE CARRIAGE OF GOLD DUST AND BULLION, NOTES, GOLD AND SILVER COIN.

The Commissioner of Railways will not be responsible for the safe conveyance of gold dust, bullion, Bank notes and bills, orders, notes and securities for the payment of money, and gold and silver coin, or any of the articles mentioned above, as the following charges are made, and the gold dust and bullion carried on condition of its being in charge of owners, and at their risk. (See 42 Vict., No. 31, Sec. 30.) :--

SCALE	OF	RATES.
-------	----	--------

	Dista no over mil	ot r 25	nc	ot : 50	1 10	ot : 100	Dista nc over mil	ot 150	n	ot : 200	Dista no over mile	t 250	Dista no over mil	t 300	no	ot • 350	
Gold dust and bullion per 100 ounces	s. 1	<i>d.</i> 0	s. 2	<i>d</i> . 0	s. 3	d. 0	s. 3	d. 9	s. 4	d. 6	s. 5	<i>d</i> . 0	s. 5	d. 6	s. 6	<i>d.</i> 0	6d. per 100 ounces for every additional 50 miles or part thereof. A reduction of 25 per cent. will be made on gold dust or bullion con- signed to the Perth Mint.
Notes and gold coin for each £100 or part thereof	0	6	0	8	0	10	0	11	1	0	1	1	1	2	1	3	1d. per £100 for every addi- tional 50 miles or part thereof.
Silver coin and bullion and copper coin for each £100 value or part thereof	1	0	1	6	2	0	2	6	3	0	3	6	4	0	4	6	6d. per £100 for every addi- tional 50 miles or part thereof.

If not accompanied by owners, insurance rates, as shown hereunder, must be charged in addition. Fractions over £100 or 100ozs., and under £50 or 50ozs., will not be charged, but fractions of 50 and over will be charged as 100. The minimum charge shall be as for £100 or 100ozs.

INSURANCE RATES.

One to 100 miles, 1s. 6d. per cent. on declared value; 3d. per cent. additional for each 100 miles or part of 100 miles. The minimum charge will be as for $\pounds 100$; fractions under $\pounds 50$ will not be charged for, but fractions of $\pounds 50$ and over will be charged as for $\pounds 100$.

By order of the Hon. Commissioner of Railways,

(Sgd.) ALPIN F. THOMSON,

Under Secretary for Railways.

5th October, 1899.

The Tramways Act, 1885.

(49 Viet., No. 23.)

N OTICE is hereby given that the Tramways Syndicate, Limited, with the approval of the Subiaco Town Council, has applied for a Provisional Order authorising the construction of certain tramways within the district of the said Council, in accordance with an advertisement published in the *Government Gazette* on the 18th day of August, 1899, and that pursuant to the provisions of the said Statute I, the undersigned, appoint the 30th day of October, 1899, as the day on or before which objections to the said application must be lodged with me.

Dated the 30th day of September, 1899.

(Sgd.) F. H. PIESSE, Commissioner of Railways. W.R.-627/299.

Western Australian Government Railways.

Currency of Return Tickets.

II IS Excellency the Governor in Executive Council has been pleased to approve of the following clause in connection with the currency of return tickets (page 78, Classification and Rate Book) being eliminated :--

- "Sunday is not considered a day unless it be the day of issue, when it is counted as any other day."
- By order of the Hon. the Commissioner of Railways,

ALPIN F. THOMSON, Under Secretary for Railways.

19th October, 1899.

Supplement to Government Gazette

OF

WESTERN AUSTRALIA.

[Published by Authority.]

No. 51. M.S. No. 1.) PERTH:	FRIDAY, OCTOBER 27.	[1899
Western	n Australian Goldfields.	
· · · · · · · · · · · · · · · · · · ·	G STATISTICS. EPTEMBER, 1899.	
. ci		
	CONTENTS	٨
SUBJECT. Total Gold Production	PAGE SUBJECT. 3523 Royal Mint Gold Returns from May, 1899 3524 H.M. Customs Gold Exports from 1st Janua 3525 H.M. Customs Monthly Exports from 1st Janua 3547 1894 3549 Royal Mint Notices	

Total Gold Production, in Ounces, from all Sources.

Goldfield.	Previous to	1000	18	1	
	1895.	1898,	January- August.	September,	Total to Date
Kimberley Pilbarra	$\begin{array}{c} 12,963\\ 35,296\\ 1,198\\ 303\\ 14\\ 21,954\\ 23,571\\ 202,748\\ 10,683\\ 27,584\\ 88,325\\ 23,594\\ 49,429\\ 440,593\\ 138,973\\ 111,267\\ 23,263\\ \ldots\\ \ldots\\ \ldots\\ \end{array}$	$\begin{array}{c} 440\\ 14,414\\ 327\\ 501\\ 14,970\\ 37,080\\ 79,256\\ 3,299\\ 49,718\\ 72,879\\ 27,726\\ 170,441\\ 422,392\\ 99,673\\ 11,769\\ 36,798\\ 15\\ \end{array}$	$\begin{array}{r} 802\\ 11,008\\ 931\\ 931\\ 875\\ 297\\ 22,087\\ 27,075\\ 49,504\\ 7,230\\ 49,418\\ 72,759\\ 28,724\\ 83,277\\ 507,916\\ 78,864\\ 9,018\\ 29,819\\ 208\\ 1,264\\ \end{array}$	$\begin{array}{r} 30\\ 1,769\\ 116\\ 410\\ \hline \\ 3,002\\ 3,726\\ 7,208\\ 1,299\\ 8,073\\ 10,973\\ 3,703\\ 7,960\\ 100,524\\ 12,672\\ 1,427\\ 2,329\\ 55\\ 1\end{array}$	$\begin{array}{c c} & & & & & & & & & & & & & & & & & & &$
	1,211,758	1,041,712	981,076	165,277	3,399,823

A Comparativo															1899.								
Previous to 1897.							1897.			1898.				athly.		Quarterly,							
Quarter.	Month,	From mknown tons.	Alluvial.	Dollied and Specimens.	Ore.	Gold.	Alluvial.	Dollhed and Specimens.	Ore.	Gold.	Alluvial.	Dollied and Specimens,	Ore.	Gold.	Alluvial.	Dollied and Specimens.	Ore.	Gold.	Alluvial.	Dollied and Specimens.	Ore.	Gold.	
	January	oz.	oz.	0Z.	tons.	oz. 	0Z. 	oz. 	tons 	oz.	oz. 213,875	oz. 1,359	tons. 150,164	oz. 184,662	$\begin{cases} 02. \\ 1,498 \\ 3,108 \\ 4,363 \end{cases}$	oz. 107 925 1,581	tons, 68,840 78,113 91,605	90,147	oz.	oz.	tons.	oz.	
\mathbf{First}	February March April May				40 •••••	···· ···	··· + ** ···	2,762	149,15 	246,688 	23,010	2,302	173,470	219,529	$\left\{\begin{array}{c} 5,778\\ 4,529\\ 4,268\end{array}\right.$	1,009 818 2,231	104,546	118,640 131,328 122,957			238,558 297,883	274,989	
Second {	June July August						ン へ	2,442	118,1	165,698	20,352	1,520	206,468	262,442	$\begin{cases} 4,239 \\ 2,634 \\ 4,333 \end{cases}$	900 851 300	109,152	$\frac{142,073}{152,250}\\160,644$				454,967	
Third {	September			••••		••••	$\left.\right\}_{11,324}$	1,855	148,1	211,815	15,946	3,098	231,982	293,617							mer Mandalan		
Fourth -	December Total		1 *	5,480		an Transformeration		1			73,183 ear 1897, a c	8,279 ompara	762,084	960,250	old Produe	 tion cam	 10t be mad	 e prior to	Hall British a		856,182	1,102,881	
	مۇرىيىتىنىڭ بىلىكى	* No I	lecord.	† As th	e publicatio)II OI ISTANIAC				and the second sec									Submation of the				

A Comparative Table showing the Monthly and Quarterly Gold Production of the Colony.

[Ocr. 27, 1899.

GOVERNMENT

GAZETTE,

W.A.

Explanatory.

The seventeen Goldfields of the Colony are herein arranged according to their geographical position, commencing with Kimberley in the North, and terminating with Dundas in the South. Six Goldfields are sub-divided into seventeen districts, and in the case of these Goldfields the district in which the Warden has fixed his headquarters is placed first in the return. The Mining centres have, in all cases, been shown in alphabetical order under the heading of their respective districts, and, finally, the groups of mines which make up the mining centres have been set down in similar fashion.

* * * * * *

These Returns represent all treatments reported to Mining Registrars as completed during the month; but, as Regulations 45 and 98 allow seven days in which to declare such results, the gold production of the Colony cannot be ascertained earlier than some ten days after the end of each month, when the totals of each district will be announced, followed at a few days' interval by full details.

* * * *

During the last week of each month the holders of leases and registered claims, as well as the managers of public crushing plants, will receive from the Mining Registrar of the district,---

- (a.) Two copies of Schedule 11 or 22, according as they may be applicable to machinery areas, leases, or registered claims.
- (b.) One addressed envelope, impressed with the Office and Frank Stamp of the local district in which the return is to be forwarded to the Mining Registrar.

From this, it will be gathered that all cost to the lessees and managers has been avoided, and the labour of completing the returns has been reduced to a minimum.

* * * * *

As one of the principal intentions of Regulation 45 is to credit each district with the amount of gold won therefrom, managers of gold-extracting plants, when taking delivery of ore presented for treatment, are particularly requested to insist upon the exact locality being declared from which such ore was derived. As it is imperatively necessary that the results from ore so treated should be in the hands of the Mining Registrar of the district from which it was obtained on the seventh day of each month, it behoves all managers to post the return as many days before that date as it will occupy in transit.

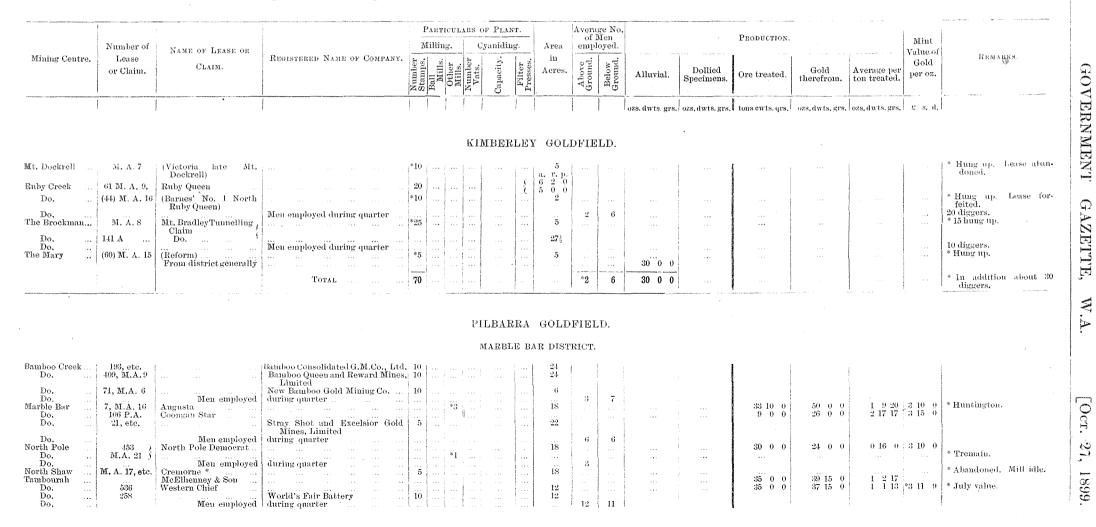
* * * * * *

Notification will be gladly received by the Statist, Perth, of any omissions that may occur or corrections that may be necessary, the aim of the Department being to arrive at as accurate an account as possible of the gold production of Western Australia.

Western Australian Goldfields.

Return of Crushings and other Treatments of Ore completed during the month of September, 1899.

Reported under Regulations 45 and 98 of "The Goldfields Act, 1895, Amendment Act, 1898."



3526

Warrawoona Do Do, Yandicoogiua Do Do Do Do Do Do Do	P.A. 107	Uncle Toni West Lady Adelaide No. 1		80 5	6 6 6 6 6 6 8 12	500 0 0	$\begin{array}{c ccccccccccccccccccccccccccccccccccc$	1 6 7 3 5 10 2 3 6 3 10 0 0 17 0 3 2 6 0 14 13 3 8 0 1 13 3 0 0 10 10 1 6 5 5 5 10 10	* August value. OCT. 27, 7, 1899. * Tremain.
			$\mathcal{Y}_{i,\mu}^{h}$	* In addit	tion to above there are about 7	9 diggers,			
				NU	ULLAGINE DISTRICT.			n o at /	
Nullagine Do. Do. Do. Do. Do.	82L 80L 89L 76L M.A. 4L (68L)	Daisy	V.N.P.	10	6	· · · · · · · · · · · · · · · · · · ·	$\begin{array}{c ccccccccccccccccccccccccccccccccccc$	$\begin{array}{cccccccccccccccccccccccccccccccccccc$	* Purchased by Nullagine Gold, Diamond, and Ex- ploration Co., Ltd.
Do Dò	88L M.A. 31	Latest Surprise	Nullagine Gold, Diamond, and	10	6		28 0 0 50 12 0	1 16 3	
Do Do	31L 32L 35L 55L 60L 70L 77L 80L 93L M.A. 1L 	From district			· · · · · · · · · · · · · · · · · · ·		$\begin{array}{cccccccccccccccccccccccccccccccccccc$	$\begin{array}{cccccccccccccccccccccccccccccccccccc$	LENT GAZETTE
		÷	TOTAL	30 1	38 45	27 0 0	345 8 0 720 2 0	2 1 16	
		()		WEST PI	ILBARRA GOLDFIELD.		38 0 0 : 42 13 10 :	1 2 11 + 3 13 0	*Tremain. August return.
Hong Kong Do. Pilbarra Do Towrauna Do	95 (25) 36 	(Hidden Treasure) Men employed Yellow Aster	during quarter	10			123 0 0 73 7 18 161 0 0 116 1 4	0 11 22	Lease abandoned.
			Тотаь	J I J J I				0 14 10	
	<i>`</i> *				n there are about 100 diggers. RTON GOLDFIELD.				
Mt. Mortimer	Q.C. 25	Molly Reilly)	····		*12 0 0	•••		* August. Dollied from 2qrs.
ро	Q.C. 27	 From district	generally			*20 0 0 188 0 0	··· ···	···· ···	* August. Dollied from lewt. August
Do		From district				190 0 0 :	1	1	* About 100 diggers.

GOLD YIELD—continued.

	Number of	NAME OF LEASE OR		Milling.	ARS OF PLANT. Cyaniding.	Area	Averag of n empl	nen oyed.	-		PRODUCTION.			Mint Value of	
Mining Centre.	Lease or Claim.	CLAIM.	REGISTERED NAME OF COMPANY.	Number Stamps. Ball Mills. Other Mills.	Number Vats. Capacity.	in Acres.	Above Ground.	Below Ground.	Alluvial.	Dollied Specimens.	Ore treated.	Gold therefrom.	Average per ton treated,	Gold per oz.	Remarks.
							1 1	Ì.	ozs, dwts, grs,	ozs. dwts. grs.	tons cwts. qrs.	ozs. dwts. grs.	ozs.dwts.grs.	£ s. d.	
					GASCOYN	E GOLDI	FIELI	Э.							
(M.A. 1	Men employed	Bangemall Crushing Plant during quarter	···· ··· *1 ···· ···			$\begin{bmatrix} & \ddots \\ & 2 \end{bmatrix}$	2							* Tremain.
			TOTAL	1			* 2	2							* In addition about 5 diggers.
		v	<u>.</u>		PEAK HI	LL GOI	DFIE	LD.					<u></u>		
eak Hill Do Do	5P, etc. M.A. 6P.		Peak Hill Goldfields, Limited Orchard's	*1		Leases 131 	61 59	137 93		••• •••	994 0 0 	3,002 3 0 	3 0 10 	•	* Horse Works, 3 stampers
		1	Total		· ·	••	* 120	230			994 0 0	3,002 3 0	3 0 10		* In addition about 80 diggers.
	4			EA	ST MURCH	uson e	OLDI	TELI	D.						
Lake Darlôt Do Do Do	329 278 363	Rise and Shine St. George Waikato		···· ··· ··· ··· ··· ··· 10	···· ··· ·· ·	$\begin{array}{c c} & 12 \\ & 12 \\ & 6 \end{array}$	···· ···		···· ···	$\begin{array}{cccccccccccccccccccccccccccccccccccc$	\dots 154 0 0	\dots 194 14 6	 156		August Return.
Do Do ake Way Do Do	 140 162	Men employed	during quarter Golden Age, Lake Way, Ltd	$ \begin{array}{cccccccccccccccccccccccccccccccccccc$			125 	50 							*10 head being erected.
Do Do	137 326	Monarch of the East	during quarter	10	··· ··· ·	$\begin{array}{c ccccccccccccccccccccccccccccccccccc$		60			10 0 0	20 0 0	200	300	
awler's Do Do	$386 \\ 384 \\ 155, 157 \\ 251$				···· ··· ·· ·· ·	$ \begin{array}{cccccccccccccccccccccccccccccccccccc$			 	 	$\begin{array}{rrrrrrrrrrrrrrrrrrrrrrrrrrrrrrrrrrrr$	$\begin{array}{rrrr} 74 \ 10 & 0 \\ 49 & 0 & 6 \\ 2,182 & 3 & 12 \end{array}$	$\begin{smallmatrix}&1&5&22\\&0&16&8\\&1&3&17\end{smallmatrix}$	*3 17 6 *3 18 6 	* Estimated. * Estimated. * Tremain,
Do Do Do	331 151 and 152 393	New Woman South Extd. Quartz Claims Wait-a-Bit	···· ··· ··· ··· ··· ···	···· ··· ···	···· ··· ·		···· ··· ···		 	 	$50 \ 0 \ 0 \ 68 \ 0 \ 0 \ 101 \ 10 \ 0$	$\begin{array}{cccc} 92 & 8 & 12 \\ 98 & 3 & 6 \\ 23 & 2 & 18 \end{array}$	$\begin{array}{c}1&16&23\\1&8&21\\0&4&13\end{array}$		
Do Black Range Iew England	P.A. 22 117 P.A. 16	Men employed Earlesville Glennis Golden Way	during quarter	 3 5		 18	250 	175 _.			$\begin{array}{cccccccccccccccccccccccccccccccccccc$	$\begin{array}{cccccccccccccccccccccccccccccccccccc$	$\begin{array}{ccc} 0 & 18 & 3 \\ 0 & 18 & 3 \end{array}$	3 12 9	
Samuel Do. Do.	$P.A. 15 \\ 396$	Invincible Carysfort	Bellevne Proprietary, Limited	$\begin{bmatrix} 20 \\ 5 \end{bmatrix} \dots \\ \begin{bmatrix} \dots \\ 2 \end{bmatrix}$	••• •• •		···· ···		 	 2 17 0	420 0 0		0 11 15	*3 8 0	* Estimated.
Do Do Wilson's Creek	339 258 112 and 160	Vanguard Men employed	during quarter Raff's Great Western G.M.Co.(N.L.)	5			100	70			200 0 0	70 0 0	070		
Do	 	Men employed	during quarter	10 	.	·· 24	 60	 25		•••		*64 0 0			* From Plates.
Do		From district	generally						134 19 0						

3528

GOVERNMENT GAZETTE,

W.A.

· [Oct. 27, 1899.

MURCHISON GOLDFIELD.

CUE DISTRICT.

						CUI	e disti	RICT.								
Cuddingwarra Do	1120 595, 1122	Quartz Claim-	Victory United G.M. Co. (N.L.)	iö		30 tons each			ii i				cy. 490 5 0			Cy. From 600 tons tailings.
Do	322 Leases	Amy Florence	····· ··· ··· ··· ···		.				1	2		16 0 0	27 8 12	1 14 6	*3 18 0	* Estimated.
Do Cue Do Do	634, 736 1046 1047 M.A. 16	Salisbury Agamemnon	Cuddingwarra Gold Mines, Ltd	1 	.			24 21		1 1	···· ···	$\begin{array}{ccc} 43 & 0 & 0 \\ 130 & 0 & 0 \\ \dots \end{array}$	27 12 *0 103 0 0 cy. 225 16 6	$\begin{smallmatrix} 0 & 12 & 20 \\ 0 & 15 & 20 \\ \vdots \\ $	425	Hung up. Cy. From 900 tons tailings.
. Do Do	Lense 1066 60	Countess	Cue Consolidated G.Ms., Ltd	25		each)		12		3	··· 	$egin{array}{cccc} 24 & 0 & 0 \ 21 & 0 & 0 \end{array}$	570 2970	$\begin{smallmatrix} 0&4&11\ 1&7&22 \end{smallmatrix}$	400	Tributers.
Do Do Do	60 674 M.A.5	From district generally	Do Do Cue Gold Recovery Co., Ltd	···· ··· ··· ···	· ··· · ··· · 4	1 1		14 .	4		 	700 1400 	$ \begin{array}{rrrrrrrrrrrrrrrrrrrrrrrrrrrrrrrrrrrr$	$ \begin{array}{ccc} 0 & 4 & 0 \\ 0 & 13 & 18 \\ \dots & & \\ \dots & & \\ \end{array} $	 	Tributers. Tributers. Cy. From 960 tons tailings.
Do	M.A. 5 Lease	From district generally	Cue Public Battery, Ltd	10	.	each		5 .				64 0 0	$22 \ 3 \ 0$	$0 \ 6 \ 22$		
Do	1044		Gem of Cue, Ltd	10	.			6 5	2 2			$125 \ 0 \ 0$	93 19 0	0150	••• ,	Battery erected on leases 523 and 1020
Do Do Do	208, 935 1134 335 1004 1005	··· ·· ·· ·· ··	Cue Victory Gold Mines, Ltd Gem of Murchison Lady Forrest G.M., Co	10 20	.			.	/ 	· · · · ·	 	 			••• •••	Crushing for leaseholders. Hung up. Hung up.
Do, Do, Do, Do,	$\begin{array}{ccc} 1034, & 1035 \\ & 1144 \\ & 1135 \\ & 1150 \end{array}$	Maud New Volunteer Princess	···· ··· ··· ··· ··· ···		. ' .	···		9		s	••• ••• • ••	$\begin{array}{cccc} & & & \\ 20 & 0 & 0 & \\ 54 & 0 & 0 & \\ 97 & 0 & 0 & \end{array}$	$\begin{array}{cccccccccccccccccccccccccccccccccccc$	$\begin{smallmatrix} & \\ 1 & 14 & 11 \\ 1 & 4 & 7 \\ 1 & 0 & 13 \end{smallmatrix}$	4 0 0	Hung up.
Do,	222		Princess Murchison Consolidated, Ltd.	10			1		•• •		 					Hung up.
Do Do	1151 920	Queen of the May		10	.			12 .	[` 1	:		77 0 0	47 9 0	0127	4 0 10	
Do Do	.882 1145	The Great White Eye Volunteer South Ex- tended				 		12 6	i			$\begin{array}{cccccccccccccccccccccccccccccccccccc$	$\begin{array}{cccccccccccccccccccccccccccccccccccc$	$\begin{smallmatrix}0&12&1\\1&2&16\end{smallmatrix}$	$\begin{array}{cccccccccccccccccccccccccccccccccccc$	* Estimated.
Do Do Weld Range	323 326 M.A. 17	Quartz Claims— Lady Hynes Gympie		*20				.			 	$egin{array}{cccc} 10 & 0 & 0 \ 25 & 0 & 0 \ \end{array}$	$\begin{smallmatrix}5&4&0\\4&3&0\end{smallmatrix}$	$\begin{smallmatrix}0&10&9\\0&3&7\end{smallmatrix}$		* Hung up.
Work analyce	M.A. I	Men employed at Non-				1 1		.		8 5 20	 8 8 18					nang ap.
			Тотац		12				9 128		8 8 18	834 10 0	1660 10 16	1 19 19		
						NANN	INE DI	STRICI	•							
Abbott's	171 N		Mt. Yagahong Gold Mining Ex-	10	• (•••			12 1	.5 2	, ; [350 0 0	549 6 0	1 11 9	3 17 10	·
Do Do Do	172n 247n 248n	}	ploration Company, Ltd. New Murchison King Gold Mines	10				$12 \\ 15 \\ 15 \\ 15 \\ 15 \\ 15 \\ 11 \\ 12 \\ 12$.2 1			100 0 0	129 6 0	1 5 20	3 18 0	
Do Do Burnagoora Do	250n Q.C 36n	Men employed at Juett's United R. Larsen's Q. Claim	other mines during quarter	···· ··· ···				12	5 10 1 3			$100 \ 0 \ 0 \\ 25 \ 0 \ 0$	$\begin{array}{cccccccccccccccccccccccccccccccccccc$	$egin{array}{cccc} 3 & 17 & 0 \ 0 & 17 & 20 \end{array}$	3109	
Do. Gabanintha Do.	237n 32n	Men employed at Gabanintha Tumbulgum	other mines during quarter	*				12			 	75 0 0 	49 0 0	0 13 1	350	*10-head in course of
Do Garden Gully Munarra Gully	. 27n 230n, 231n	Men employed at Crown After Many Years	other mines during quarter 	10 *				9	5 10 1 5 18							erection. * 20-head in course of
Do	259n 10n, 11n, 13n,	Beautiful Infant	Champion Reef (Nannine W.A.)					12 .			····	200 0 0	380 0 0	1 18 0		erection.
Do	17n, 37n, 43n 7n, 15n, 42n, 44n, 45n, 47n, 67n)	Golå Mining Company, Ltd. Champion Extended and Home Rule Gold Mines, Ltd.				ļ		150			700 0 0		. 0 9 15		
				<u>' </u>	1		}	1	ł	L i		I				· · · · · · · · · · · · · · · ·

10

3529

27, 1899.]

 $O_{\rm CT}$.

GOVERNMENT GAZETTE,

W.A.

			en ved me			G	OLD Y	IELD	cor	ntinue	d.					,		
		Number of	NAME OF LEASE OR	· · · · · · · · · · · · · · · · · · ·	Millin	ig.	of Plan: Cyaniding	. Ar	ea _	Average of Me employ	ed.			PRODUCTION	•		Mint Value of	
Mining Cen	tre.	Lease or Claim,	CLAIM.	REGISTERED NAME OF COMPANY.	Number Stamps, Ball Mills,	Other Mills. Number	yaus. Capacity.	L 30	n res.	Above Ground. Below	Ground.	Alluvial.	Dollied Specimens.	Ore treated.	Gold therefrom,	Average per ton treated.	Gold per oz.	Remarks.
		·	name and a second s		1			· .			oz	s, dwis, grs,	ozs, dwis, grs.	tons ewis, qrs,	ozs, dwis, grs,	ozs. dwts grs.	e s. a.	
			٢		·		HISON					d .						
						\mathbf{N}	NNINE				1.							
Nannine Do. Do.	•••	16n, 166n 18n 249n	New Year	Naunine Gold Mining Co. Mt. Yagahong Gold Mining Ex- ploration Company, Ltd.	10 10 10		· · · · · · · · · · · · · · · · · · ·		24 12 24	$\begin{vmatrix} 12\\1\\13\end{vmatrix}$	$\frac{2}{15}$			$\begin{array}{cccccccccccccccccccccccccccccccccccc$		1 13 0	$egin{array}{ccccccc} 3 & 10 & 0 \ 3 & 12 & 0 \ 3 & 10 & 0 \ \end{array}$	
Do. Do. Nowthanna		25n 213n	Royalist Consolidated Men employed at Nowthanna		3 5				9	$\begin{bmatrix} 1 \\ 6 \end{bmatrix}$	3 8 6	•••		18 0 0 40 0 0	40 0 0 97 13 6		$\begin{array}{cccc} 3 & 15 & 0 \\ 3 & 7 & 5 \end{array}$	
Stake Well Do.	1.	139N	Review						6	1	1 (•••		900	$ \begin{array}{r} 97 13 & 0 \\ 4 12 & 0 \end{array} $	$ \begin{array}{ccccccccccccccccccccccccccccccccc$	3 (3	
Star of the F	East	174n	Men employed at Men employed at	Star of the East, Limited other mines during quarter			·] ···		25	20	5 30 6			385 0 0	427 7 9	124	$3 \ 1 \ 6$	
Do, Tuckanarra Do, Do,		122n 134n	The Unity Trilby Men employed at	other mines during quarter Government Public Battery	. *5 	· · · · · · · · · · · · · · · · · · ·			12	° 10	$1 \\ 16$		** **	126 0 0	105 16 0	0 16 19		*Hung up.
190,			Cue Register No. 61	Alluvial Purchases		·						1 18 0				-		
	ļ			Тотаі	. 133	1		[*	*186 2	46	1 18 0		2,433 0 0	2,914 9 15	1 3 22		
	and a function of the		· · · ·	* In addition	1 to above,	30 Dryl	lowers in	Nannine,	20 Qu	unn's, 10) in otl	her district	s combined.					ananyon yang dari kanang da
							DAY I	DAWN D	ISTR	TCT,								
Day Dawn Do.		$\frac{15}{26}$	Eureka No. 5	Emperor Gold Mines, Limited	5	••• •			$\frac{12}{12}$	4	$\frac{8}{2}$	***		$ \begin{array}{cccccccccccccccccccccccccccccccccccc$	$ \begin{array}{r} 48 & 6 & 0 \\ 42 & 16 & 12 \end{array} $	$egin{array}{cccc} 1 & 0 & 21 \ 1 & 14 & 6 \end{array}$	$egin{array}{cccc} 3 & 11 & 6 \ 3 & 18 & 0 \ \end{array}$	Estimated.
Do.		1D, 2D, 7D, 86D, 87D, 99D, 119D, 129D, 158D, 159D,	···· •/· //·	Great Fingall Consolidated, Ltd.	30	*:	50 tons each	. 137	2 21	26	10				cy.334 14 12	n An a manufacture part of a second	3 13 3	* Leaching. Cy. from 896 tons tailings.
Do. Do.		170D M.A. 6D Lease 173D		Day Dawn Public Battery	*10 10	1 1 **	20 tons	•••	4	5					cy. 74 15 0		3 5 0	* Hung up. * Leaching. Cy. from 480 tons tailings. Estimated.
Do.		138D, 166D,		The Associated Murchison Gold	ı ⁱ		each	1	18	2	8			75 0 0	49 0 0	0 13 1	4 0 0	tons tailings. Estimated. Crushed at Polar Star Bat-
Do.		167 р 174 р		Mine, Limited					12	1	2	$1 \ 14 \ 0$		11 5 0	55 18 6		4 0 6	tery, Cue,
Island		35b, 42b, 68b 69b, 70b, 74b,	an and a second s	Golconda Gold Mines, Limited	. 10			90 :	2 10	15	15			256 0 0	58 19 6		317 0	
Do. Do.	••• •••	79D, 143D 5D, 9D, 142D 18D, 40D		Island Eureka G.M. Co., (N.L.) Island Lake Austin G.M. Co.	10	+2 +2	50 tons	16	$\frac{3}{12}$	3		**** ***		10 0 0	*155 5 12	15 10 13		* Retorted only, * Leaching, Hung up, + Jacques Dry Crusher,
Do.	- vi .	11.0	Von Moltke	ta an an an an an an			each		4			8 5 0		ł				+ Jacques Dry Crusher.
Do . Mainland		28p 6p, 52p 60p, 61p,	••• • ••• •••	Quartz Prospecting Protection Are Mainland Consols, Limited	a 10	···· ··			54	1 8	1 4	4 0 0		300 0 0	150 0 0	0 10 0	4 0 0	Estimated.
Do.		1350	Wild Cat Men employed at Non- Cue Register Nos. 50, 54, 57	producing Mines during quarter Alluvial Purchases		••••			6	17	3 22	1 3 12	840					
	and and the second second			TOTAL	85	2 1	5			85	79	15 2 12	840	723 10 0	969 15 0	1 6 19		

3530

GOVERNMENT GAZETTE. W.A.

[Ост. 27, 1899.

MT. MAGNET DISTRICT.

						. / 1	arr. mae	3 IN 15-1	DISTRI	UI.								4
Boogardie Do Do Do Do Do	459 M 463 M 190 M Do. - 456 M 445 M	Golden Stream Hesperus Dawn Jupiter No. 1 Do Mystery Neptune		· · · · · · · · · · · · · · · · · · ·					$\begin{array}{c} 6\\10\\18\\ \hline 6\\12 \end{array}$			••• ••• ••• ••	···· ··· ···	$\begin{array}{ccccc} 37 & 0 & 0 \\ 31 & 0 & 0 \\ 55 & 0 & 0 \\ 72 & 0 & 0 \\ 12 & 0 & 0 \\ 33 & 0 & 0 \end{array}$	$\begin{array}{cccccccccccccccccccccccccccccccccccc$	$\begin{array}{ccccc} 0 & 5 & 18 \\ 1 & 4 & 10 \\ 0 & 5 & 19 \\ 1 & 0 & 23 \\ 0 & 4 & 15 \\ 1 & 11 & 23 \end{array}$	4 2 9	Seconds.
Do Do Do Do Do	470m	Waverley Quartz P.A Unregistered area Do,	during quarter			···· ··· ··· ··· ··· ··· ··· ··· ··· ·	······································		5	*28		••		$\begin{array}{cccc} 60 & 0 & 0 \\ 7 & 0 & 0 \\ 11 & 0 & 0 \\ 11 & 0 & 0 \\ 29 & 0 & 0 \end{array}$	$\begin{array}{cccccccccccccccccccccccccccccccccccc$	$\begin{array}{cccccccccccccccccccccccccccccccccccc$	400	
Do Do Do Do Do	80m 333m 41m 52m	Fair Play	Colonial Finance Co		. 20			•••	12 6 12					$ \begin{array}{cccccccccccccccccccccccccccccccccccc$	$ \begin{array}{cccccccccccccccccccccccccccccccccccc$	$\begin{array}{cccc} 0 & 13 & 2 \\ 1 & 17 & 21 \\ 0 & 17 & 0 \end{array}$	$3\ 18\ 0$	Late Corsnir Consolidated.
Dō Do	30m, 31m, 39m, 247m, 433m	1	Government Public Long Reef G.M. Co.	ic Battery , Ltd	10 20				57					$506 0 0 \\ 27 0 0 0$	413 I 5 60 8 0	$\begin{array}{ccc} 0 & 16 & 7 \\ 2 & 4 & 18 \end{array}$		
Do Do Do Do Do	418m 40m, 66m 394m 399m 446m 405m	Mermaid	Mt. Magnet G.M. Co	., Ltd.	···· · ···		••••			· · · · · · · · · · · · · · · · · · ·		• ••• •••		$\begin{array}{cccccccccccccccccccccccccccccccccccc$	$\begin{array}{cccccccccccccccccccccccccccccccccccc$	$\begin{array}{c} 2 & 4 & 13 \\ 0 & 6 & 11 \\ 1 & 2 & 8 \\ 0 & 6 & 8 \\ 0 & 18 & 14 \end{array}$	3 15 0	Ø
Do Do Do Do Do	421 M 480 M 57 M	Splendour Victoria Welcome Men employed	during quarter		···· ··· ···· ···	*1		···· ····	6 6	110	115		•••• ••• •••	74 0 0 17 0 0	$ 38 17 10 \\ 1 14 0 $	$ \begin{array}{cccc} 0 & 10 & 12 \\ 0 & 2 & 0 \\ \dots & & \\ \dots \end{array} $		* Tremain.
Mt. Magnet	401м 317м, 314м,	Homeward Bound	Morning Star Quart:						6 24		5 - 1			871 0 0	cy. 24 0 0 354 1 0		;	Cy. from 20 tons tailings, treated at Cue Cyanide Works.
) Do Do Do	317 M, 314M, 320M 64M, 319M 7M, 206M, 257M, 301M, 313M, 315M, 316M, 324M,	· · · · · · · · · · · · · · · · · · ·	30 30				6 50 tons each	s			• • • • • •			340 0 0	151 15 0			* Mostly hung up. * Leaching.
Do Do Do	355 M, 356 M 339 M 1	Alluvial Claim Men employed Lady Margaret Lady Margaret West	Western Syndicate during quarter	· · · · · · · · · · · · · · · · · · ·	10 	• • •			12	75	 93			63 0 0	$\begin{array}{ccc}3&14&5\\20&8&12\end{array}$	0 6 11	3 18 6	From battery plates.
Mt. Magnet East Do Do Do Do	471 m 472 m 416 m 461 m 413 m	Pioneer		· · · · ·			4 5 5 5 5 5 5 5 5 5 5 5 5 5 5 5 5 5 5 5	***				•••	0 3 12 0 13 5 	$egin{array}{cccc} 6 & 0 & 0 \ 14 & 0 & 0 \ 16 & 0 & 0 \end{array}$	$egin{array}{cccc} 6 & 8 & 0 \ 3 & 10 & 0 \ 17 & 19 & 12 \end{array}$	$egin{array}{cccccccccccccccccccccccccccccccccccc$	1.1	* Tremnin,
Do Warringee Do Do	465 m 348 m	Men employed Empress Galtee More Men employed		···· ··· ···			••	· · · ·	$\frac{12}{12}$		41 9			$\begin{array}{ccc} 10 & 0 & 0 \\ 64 & 0 & 0 \end{array}$	$\begin{smallmatrix}5&6&15\\47&2&12\end{smallmatrix}$	$\begin{array}{c} 0 \ 10 \ 16 \\ 0 \ 14 \ 17 \end{array}$	100	
			TOTAL		105	2	6			250	292	1. 202	0 16 17	2,573 0 0	1,620 19 10	+ 0 12 14	. ł.	
		* In addition to the al	ove numbers there are	e about 13 digg	ers at Bo	oogardia	э.		† In Ma	arch qu	arterly	return <i>for</i> a	iverage 0oz. 19	dwts. 22grs. re	nd Ooz, 19dwts	, 18grs.		
		ů.	×				YAL(300	GOLD	FIEL	D.							
Carlaminda Do,	433 434	Carlaminda North Carlaminda	Government Public	Battery	5									15 0 0	10 15 0	0 14 8	3 17 6	Treated at Government Public Battery.

Carlaminda		Carlaminda North	Government Public Battery	ə				1				Treated at Government
Do			14			20			15 0 0	10 15 0	0.14 8 3	7 6 Public Battery.
	434	Carlaminda	2									i dinte indicity.
					100		10			1		
Do		Men employed	during quarter Field's Find Gold Mines, Ltd.	· · · · · · · · · · · · · · · · · · ·	· · · · · · · · · · · · · · · · · · ·		12	1				
Field's Find	114, 115, 116		Field's Find Gold Mines, Ltd.		•••	49			730 0 0	$510 \ 18 \ 0$	0 14 0 3	4 0
	414, R.C. 17											
Do	80	Protection Area	100 100 100 100 100	3		18			750	9 8 11	1, 5, 23 3	4 0
Do		Men employed	during quarter Gullewa Gold Mines, Ltd.			38	56					
Gullewa	6, 7, 34		Gullewa Gold Mines, Ltd.	*10		39						*Hung up.
	53 and 54			3					1			
	R.CNo. 5		1			1	1			1		
*	1.0.40.5)		1				
	,	· · · · · · · · · · · · · · · · · · ·		1 I I I I I I	. I	1	t ,		a i		1	

Ocr. 27, 1899.]

GOVERNMENT GAZETTE,

W.A.

	GOLD	YIELD-	-continued.
--	------	--------	-------------

	Number of	NAME OF LEASE OR		Milling.	RS OF PLANT Cyaniding		Average of M employ	en		PRODUCTION.			Mint Value of	
Mining Centre.	Lease or Claim.	Claim.	REGISTERED NAME OF COMPANY.	Number Stamps. Ball Mills. Other Mills.	Number Vats. Capacity.	Lilter Lesses Acres.	Above Ground.	Alluvial.	Dollied Specimens.	Ore treated.	Gold therefrom.	Average per ton treated.	Gold	Remarks.
						4		ozs. dwts. gr	s. ozs. dwts. grs.	tons cwts, qrs.	ozs. dwts. grs.	ozs. dwts. grs.	t s. d.	
				· YA	LGOO GO	DLDFIEL	D—cont	inued.						
Gullewa		Lady Elizabeth		*] 9			·					* Battery removed to Gul- lewa G.Ms., Ltd.
Do Noongal	. 229		during quarter		···· ···	12	20	36						* Being removed to Len- nonville.
Do Do Pinyalling	382, 406 	Men employed Men employed				36	6 15	 15 4						* Hung up.
Lothesay	$\begin{array}{c} &, \\ 14, 147, 148, \\ 149, 192, 193, \\ 209, 210, 213, \\ 220, 244, 254, \\ 400 \end{array}$	men employed	during quarter Woodley's Gold Mines, Ltd	20		163		··· ···		{ 1,179 0 0 {	339 7 8 con. 11 3 13	0 5 18 	$\begin{array}{cccc} 3 & 11 & 0 \\ 3 & 11 & 0 \end{array}$	Con. From 4 tons 8 cwts.
Do Wadgingarra	383	Men employed Crescent	during quarter, 			12	35 	42 		20 0 0	19 19 21	100	3 15 6	Treated at Government Public Battery.
Do Yalgoo	129, 189, 401	Men employed	during quarter Emerald Reward Gold Mines, Ltd.	··· 5 *1	$\begin{array}{c} \vdots \\ +6 \end{array} \begin{array}{c} 21 \text{ tons} \\ \text{each} \end{array}$	37	5 	7			cy. 335 0 0		2 10 0	*Huntington, Hung up. +Leaching. cy. From 504
Do	423	Endeavour				6				15 0 0	$6\ 3\ 0$	0 8 4	3 10 0	tons of tailings. Treated at Government Public Battery.
Do	425	Yalgoo Queen	···· ··· ··· ··· ··· ···			6				11 0 0	5 2 12	097	3 18 0	Treated at Government Public Battery.
Do Yuin	409 410, 427	Men employed	during quarter Carlyon and Saw	···· ··· ···	····	 15	26	20		73 0 0	37 1 12	0 10 4	3 17 6	
	421		Whatty, E. M			10				25 0 0	$13 \ 16 \ 0$	0 11 0	3 17 6	
Do	M.A. 8	Men employed	Carlyon and Saw during quarter	*3 	•••		8	ii			•••		 	* Tremain.
			TOTAL	71 4	6		161	203		2,075 5 0	1,298 15 5	0 12 12		٠

MOUNT MARGARET GOLDFIELD.

MOUNT MALCOLM DISTRICT.

Diorite King	r !	18c, M.A. 1c		Diorite King			[5	1	1 1	 1	156	1	(1	1	1 1	1	E. (
Do.		335c		Harquahala	G.M. Co.,	Ltd.		*			 	24								* 20-head being erected.
Do.		291c, 292c		Diorite Kin	g Consols			10				48	1					t t		
Do.		441c, etc.	Mt. Stirling Leases					*			 	24								* 10-head being erected.
Do.		599c	Queen of Hills								 	24				1	23 0 0	$30 \ 4 \ 0$	166	
Do.		23c, 24c	Vice Regent						1		 	24					34 0 0	133 17 0	3 18 18	
Do.			Men employed		ter				1.				47	29						
Dodger's We	ell	725c	Sheffield									12					10 6 0	15 11 0	1 10 4	
Leonora		689c	Clifton Hill									12	1	1			10 0 0	10 5 10	1 0 13	· ·
Do.		585c	Croydon									24					19 0 0	6 16 0	$\bar{0}$ 7 4	
Do.				Coromanan	t Public Ba	tterv		10	1				1							
Do.		195c, 196c	Leonora Gold Blocks					10			 1 [48					300 0 0	347 7 0	134356	, 1
Do,		91c/5c, 183c	Mount George Leases					10		1		129					145 0 0	111 13 0	0 15 9	i.
Do.		618c	Pride of Leonora									12	1	1			48 0 0	51 13 0	1 1 12	
Do.		25c	Protection Area	1		•••										1	ŽŎŎ	16 5 0	$\hat{2}$ $\hat{6}$ $\hat{10}$ 4 0 0	
Do.		589c	Reliance								 1	15		1			18 0 0	9 18 19		

GOVERNMENT GAZETTE,

3532

E, W.A.

 $\left[O_{CT} \right]$

27,

1899.

$\begin{array}{cccccccccccccccccccccccccccccccccccc$	Trump	Trump Cyanide Works 1 during quarter	<th>*3 15 t *3 15 t *3 1 </th> <th></th> <th>$\begin{array}{c ccccccccccccccccccccccccccccccccccc$</th> <th> 65 21 65 21 </th> <th></th> <th></th> <th>$\begin{array}{cccccccccccccccccccccccccccccccccccc$</th> <th>$\begin{array}{cccccccccccccccccccccccccccccccccccc$</th> <th>$\begin{array}{c} 1 & 0 & 1 \\ 0 & 10 & 18 \\ 0 & 19 & 13 \\ 1 & 0 & 14 \\ 1 & 5 & 17 \\ \\ 0 & 10 & 0 \\ 0 & 0 & 0 \\ 0 & 0 & 18 \\ 0 & 18 & 0 \\ 1 & 23 \\ 0 & 18 & 19 \\ 1 & 4 & 0 \\ 0 & 18 & 0 \\ \end{array}$</th> <th>3 10 0 3 18 0 3 18 0 3 17 6 3 19 0 3 19 0 3 19 0 3 19 0 </th> <th> * Leaching. Cy. from 75 tons tailings. * Tremain. In March Return, add word "Claim." * 10-head being erected. In June Return, add word "North." * Leaching. Cy. from 1899 tons tailings. * Huntington. </th> <th>Ocr. 27, 1899.] GOVERNMENT</th>	*3 15 t *3 15 t *3 1		$\begin{array}{c ccccccccccccccccccccccccccccccccccc$	65 21 65 21			$\begin{array}{cccccccccccccccccccccccccccccccccccc$	$\begin{array}{cccccccccccccccccccccccccccccccccccc$	$\begin{array}{c} 1 & 0 & 1 \\ 0 & 10 & 18 \\ 0 & 19 & 13 \\ 1 & 0 & 14 \\ 1 & 5 & 17 \\ \\ 1 & 5 & 17 \\ \\ 1 & 5 & 17 \\ \\ 1 & 5 & 17 \\ \\ 1 & 5 & 17 \\ \\ 1 & 5 & 17 \\ \\ 1 & 5 & 17 \\ \\ 1 & 5 & 17 \\ \\ 1 & 5 & 17 \\ \\ 1 & 5 & 17 \\ \\ 1 & 5 & 17 \\ \\ 1 & 5 & 17 \\ \\ 1 & 5 & 17 \\ \\ 1 & 5 & 17 \\ \\ 1 & 5 & 17 \\ \\ 1 & 5 & 17 \\ \\ 1 & 5 & 17 \\ \\ 0 & 10 & 0 \\ 0 & 0 & 0 \\ 0 & 0 & 18 \\ 0 & 18 & 0 \\ 1 & 23 \\ 0 & 18 & 19 \\ 1 & 4 & 0 \\ 0 & 18 & 0 \\ \end{array}$	3 10 0 3 18 0 3 18 0 3 17 6 3 19 0 3 19 0 3 19 0 3 19 0 	 * Leaching. Cy. from 75 tons tailings. * Tremain. In March Return, add word "Claim." * 10-head being erected. In June Return, add word "North." * Leaching. Cy. from 1899 tons tailings. * Huntington. 	Ocr. 27, 1899.] GOVERNMENT
Do 65c, 66c, 115c Do Do	Men employee	Webster's Find, Limited during quarter Register No. 30			·· ··· ·· ···	44	11 26 176 428	7 9 0 7 9 0	••• •••	43 0 0 230 0 0 4,107 6 0	$\begin{array}{cccccccccccccccccccccccccccccccccccc$	0 10 8 0 18 9 0 18 20		<i>T</i>	GAZE
	<u>]</u>	-		MOUI	NT MARG.	ARET D	ISTRICT.		I						AZETTE,
Do. 829T Do. 806T Do. Eagle's Nest 3T Do.	Ida, H Lancefield Eagle's Nest Men employed Men employed	during quarter	10 10	··· ··· ·· ··	··· ··· ··· ··· ··· ··· ··· ··· ··· ··	48 24 24 12	 77 112 10	···· ···	••• •• ••	$\begin{array}{cccccc} 5 & 0 & 0 \\ 394 & 0 & 0 \\ 51 & 0 & 0 \\ 398 & 0 & 0 \end{array}$	$\begin{array}{cccccccccccccccccccccccccccccccccccc$	$\begin{array}{c ccccccccccccccccccccccccccccccccccc$		•	W.A.
Erlistoun 543r Do. 796r Do. 795r Do. Do. Mt. Margaret Do.	Mistake Mistake North Quartz Claim Men employee	1 during quarter 1 during quarter	5 	··· ··· ·· ··		24 24	 20 30	· ···	 	$\begin{array}{cccccccccccccccccccccccccccccccccccc$	$\begin{array}{cccccccccccccccccccccccccccccccccccc$	$\begin{array}{c c} 0 & 11 & 9 \\ 1 & 11 & 16 \end{array}$	3 11 Š		

...

• • •

...

...

... ... ····

····

...

... , ...

···· ···

.... ...

... • • • ...

.....

... (...

8 5

...

...

*

. | $\frac{12}{18}$

...

5

...

5

... ...

••• ...

...

 54^{-1}

...

18

...

42

12

•••

...

•••

...

...

...

•••

•••

•••

•••

 $\begin{array}{cccc} 49 & 0 & 0 \\ 18 & 0 & 0 \\ 50 & 0 & 0 \\ 15 & 0 & 0 \end{array}$

...

 $\begin{array}{c|ccccc} 116 & 13 & 0 \\ 9 & 0 & 0 \\ 51 & 2 & 0 \\ 8 & 11 & 0 \end{array}$

...

...

.

...

•••• •••

...

···· ··· ··· ···

...

... ···· ···· ····

....

Men employed during quarter

ion Area ... during quarter ...

Mt. Weld

Waverley

Protection Area

.

 Do* ...
 ...

 Mt. Margaret
 ...

 Do. ...
 ...

 Mt. Weld
 ...

 Do. ...
 ...

Do. ...

...

811т

673т

781T

775r

...

Р.А. 43т

3533

* 10 head in course of erec-

tion.

$ \begin{array}{c c c c c c c c c c c c c c c c c c c $		Number of			Part Milli		OF PLANT Cyaniding			Avera of 1	Ien			Propuction			Mint	
$ \begin{array}{ c c c c c c c c c c c c c c c c c c c$	lining Centre.	Lease	NAME OF LEASE OR CLAIM.	REGISTERED NAME OF COMPANY.		and the second second second		lter sses.	\$		•	Alluvial.		Ore treated.			Value of Gold	Remarks
Marcan	···· · · · · · · · · ·									$\frac{1}{1}$	i i	ozs durts ars	ozs dwts ms	tons ewis ars	ozs dwis vrs	lozs dwts, grs,	l.e.s.a.	AAAAAAAAA waxaa dhahaa ahaaaaaaaaaaaaaaaaaaaaaaaaaa
Mourse Margaret P District 22 mail Margaret P Margare									~~r ==					- tono en va droi				
$ \begin{array}{c} \text{secal all } & 236 \\ \text{Mergan } \\ \text{Do. } & (32)7 \\ \text{Men exployed} \\ \text{Men exployed} \\ \text{Men exployed} \\ \text{Margan } \\ \text{Margan } \\ \text{Ld.} \\ \text{Men exployed} \\ \text{Margan } \\ \text{Men exployed} \\ \text{Margan } \\ \text{Marga } \\ \text{Margan } \\ \text{Margan } \\ \text{Margan } \\ M$				•														
Do. 2211 Westerlin (MI: Morgan) G.Ms. 20 12 22 23 24 24 25 25 1.5 0.5 2.6 1.5 0.5 1.5 0.	estralia (Mt.	326τ	Big Phœnix		, *j	THOURT	JIANGA		24		-conina · i	cu.	1 44-	1				* 10 head in course of erec-
Do. 7.321 Westmin (At Mongan) G.Ms., 20 r. r. r. 2 2 r. d. 24 r. d. 25 r. d. 21	Morgan)			:				1						(599 0 0	749 5 20	1 5 0	3 14 11	† Tremain. * Leaching. 20-
$ \begin{array}{c ccccccccccccccccccccccccccccccccccc$	Do	7 32I T		Westralia (Mt. Morgan) G.Ms.	20	+2 *2		•	94	1				j.			i For a const	head erected; 15-head crushing.
Men employed during quarter \dots \dots \dots 120 70 Total T \dots \dots 120 70 1730 0 4196 1326 0 4196 1326 0 4196 1326 0 4196 1326 0 4196 1326 0 0 4106 100 0 100 0 100 0 0 0 0 100 </td <td></td> <td>,</td> <td></td> <td>Ltd.</td> <td></td> <td>14 1</td> <td></td> <td></td> <td>-1</td> <td></td> <td></td> <td>***</td> <td>***</td> <td></td> <td></td> <td>2 6 23</td> <td>$\begin{vmatrix} 3 & 14 & 24 \\ 3 & 13 & 54 \end{vmatrix}$</td> <td>Scalings from plates, Tre-</td>		,		Ltd.		14 1			-1			***	***			2 6 23	$\begin{vmatrix} 3 & 14 & 24 \\ 3 & 13 & 54 \end{vmatrix}$	Scalings from plates, Tre-
$ \begin{array}{c c c c c c c c c c c c c c c c c c c $	Do		Men employed	during quarter						120	70		1					main.
$\begin{array}{c c c c c c c c c c c c c c c c c c c $				TOTAL	71	2 2				304	266			1,739 0 0	4,196 13 13	286		
Description 3/125 ds, 87.52 (alcelosinia Men employed durin sets via e Jump of the set of		· · · · ·	1 • • • • • • • • • • • • • • • • • • •	1 11 A second segment segment of a set of a second seco						{			1		<u> </u>	; ;		
$ \begin{array}{c c c c c c c c c c c c c c c c c c c $						NORT	н соог	LGAR	DIE	GOLI	FIEL	ıD.						
$ \begin{array}{c ccccccccccccccccccccccccccccccccccc$							MEN	ZIES	DISTI	BICT.								
$ \begin{array}{cccccccccccccccccccccccccccccccccccc$	Do			Lady Margaret G.M. Co., Ltd.			12		54	7	20			1				
$ \begin{array}{cccccccccccccccccccccccccccccccccccc$	oongarrie Do	2728z,	Caledonian					1							36 1 0	2 15 11	4 1 6	* Hung up.
$ \begin{array}{c ccccccccccccccccccccccccccccccccccc$	Do	2736z,		Lady Montefiore, United					62					1	12 7 2	064	3 18 6	v. ▲
$ \begin{array}{cccccccccccccccccccccccccccccccccccc$		3185z, 3951z,															Contract of the local distance of the local	
$ \begin{array}{cccccccccccccccccccccccccccccccccccc$		2809z, 4797z		Minosa Gold Mines, Limited		· · · · · · · · · · · · · · · · · · ·									} i			* Hung up.
$\begin{array}{cccccccccccccccccccccccccccccccccccc$	Do			Phœnix Gold Mines, Limited						30	$\ddot{25}$			700			400	
$ \begin{array}{c ccccccccccccccccccccccccccccccccccc$	Do	2821z	Alexandra	Florence G.M., Limited		••• •••	•••	··· .	18							$\begin{array}{c ccccccccccccccccccccccccccccccccccc$	*3 12 0	Late Vindicator. * Estimated.
$ \begin{array}{c ccccccccccccccccccccccccccccccccccc$		3149z	an an an an an an				6								•••			
$ \begin{array}{cccccccccccccccccccccccccccccccccccc$	Do	3277z	Kensington	*** ····	1 1	4 5		***	12	***				7500	92 9 0	1 4 15	*3 7 6	* Estimated.
$ \begin{array}{cccccccccccccccccccccccccccccccccccc$	Do	3011z, 3031z		130 and and a 11.1. 17 1. (11.1	- f	1				**				$\begin{array}{cccccccccccccccccccccccccccccccccccc$	$822 11 0 \\ 287 15 4$	+1 5 7 5 2 18	$*3 11 0 \\ *4 1 0$	
$\begin{array}{c ccccccccccccccccccccccccccccccccccc$		3123z	···· · · · · · ·															
$\begin{array}{c ccccccccccccccccccccccccccccccccccc$		3412z, 4882z	a an Anna anna 1	Menzies Consolidated Gold Mines, Limited	1 20	6			150		1-7			605-0-0		0 10 23	*3 15 0	
$ \begin{array}{c ccccccccccccccccccccccccccccccccccc$		4880z, 4881z												2	cy, 308 13 0 con, 213 12 0			Con, from 20 tons.
$ \begin{array}{cccccccccccccccccccccccccccccccccccc$				Menzies Crusoe Gold Claims, Ltd.	10	3			11					593 0 0	332 1 0	0 11 4	350	
$ \begin{array}{cccccccccccccccccccccccccccccccccccc$		2841z, 2842z		Menzies Gold Reefs Proprietary.		1				-				55 0 0	61 10 0	$1 \ 2 \ 8$	3 8 7	
$ \begin{array}{cccccccccccccccccccccccccccccccccccc$. 2824z, 3074z, 3722z		S Ltd.	20	3			96						cy. 298-11 0			Cy, from $1,080$ tons tailings.
$\begin{array}{c ccccccccccccccccccccccccccccccccccc$		2835z, 4064z, 3914z, 3806z	··· · ··· ··· ···						47					40 0 0	60 4 0	$1 \ 10 \ 2$	*3 11 0	* Estimated.
	Do	3100z, 2832z, 2844z,	······································						171					\geq 207 0 0	341 7 9	1 12 23		
De Uto 2000 (Corporation, Ltd.	Do	3138z			10	4	20 tons								en 18-0-0			Cy. from 60 tons tailings.

 Ψ_{i_j}

Do Do Do	4889z 3048z, 4376z, 3398z, 3235z	True Blue South Union Jack	quarter		0 tons each	20 12 6 52	320 295	••• •• ••	· · · · · · · · · · · · · · · · · · ·	22 0 0	$\begin{cases} 516 & 14 & 0 \\ cy593 & 15 & 0 \\ cy & 50 & 0 & 0 \\ cy & 50 & 0 & 0 \\ 17 & 10 & 0 \\ 23 & 11 & 6 \\ \end{cases}$	$\begin{array}{c ccccccccccccccccccccccccccccccccccc$	 * Estimated. * Estimated. Cy. from 500 tons tailings. Cy. from 160 tons tailings 	Ост. 27, 18
			Тотал 173	19	[]	+	357 340	***		3,137 0 0	4,898 1 9	1 11 5		1899.
					ULARRI	NG DIS	STRICT.							L)
Callion Do Do		King	Callion, Limited			18 3 69				$\begin{array}{ccccc} 54 & 15 & 0 \\ 29 & 0 & 0 \\ 120 & 0 & 0 \end{array}$	$\begin{array}{cccccccccccccccccccccccccccccccccccc$	$\begin{array}{c ccccccccccccccccccccccccccccccccccc$	Estimated.	
Mt. Higgins Do.		Big Gun Mona		···· ··· ···	···· ,···	6 18	19 27 			$\begin{array}{ccc} 32 & 0 & 0 \\ 12 & 0 & 0 \end{array}$	$\begin{array}{cccccccccccccccccccccccccccccccccccc$	$\begin{array}{c ccccc} 0 & 19 & 19 \\ 3 & 15 & 20 \end{array} \left \begin{array}{c} 3 & 15 & 0 \end{array} \right $		
Do Do Do	4190 4070 60 4280	Right Bower	Uharring Westralia G.M. Co		···· · · · · · · · · · · · · · · · · ·				2 1 15	$\begin{array}{cccccccccccccccccccccccccccccccccccc$	$\begin{array}{cccc} 73 & 0 & 9 \\ 198 & 10 & 0 \\ 21 & 9 & 13 \end{array}$	$\begin{array}{c ccccccccccccccccccccccccccccccccccc$	Estimated.	VO£
Do Mount Ida	· · · · · · · · · · · · · · · · · · ·	Men employed	during quarter			 96	28,45		Λ	132 0 0	319 0 0	2 8 8 3 10 0	1 2	ERN
Do	262 U 17 U) Boudie's Nest	Government Public Battery 10	••		12				180 0 0	123 3 0	6 13 18 3 17 6		MENT
Do Do		Great Mt. Ida	Mt. Ida Consols 10			12 155	•••		•••	$\begin{array}{cccccccccccccccccccccccccccccccccccc$	$\begin{array}{cccccccccccccccccccccccccccccccccccc$	1 2 0	August return.	NT
Do Do Do) Star of the East Sundry Claims Men employed	during quarter		••••	24 	50 74		515 757	$\begin{array}{c}9&10&0\\31&0&0\end{array}$	$\begin{array}{ccc} 6 & 19 & 17 \\ 74 & 7 & 0 \end{array}$	$\begin{array}{c cccc} 0 & 14 & 17 \\ 2 & 7 & 23 \end{array} 3 \ 18 0$		GA
Mulline		Dungan	Government Public Battery 10			10		•••		35 0 0	$17 \ 13 \ 9$	0 10 2 3 15 6	Estimated.	
Do Do Do Do	328u	Lady Florence Lady Gladys Marvellous West Mulline		····		18 12 12 15	····	•••• ••• •••		$\begin{array}{ccccc} 16 & 10 & 0 \\ 128 & 10 & 0 \\ 108 & 0 & 0 \\ 44 & 0 & 0 \end{array}$	$\begin{array}{ccccc} 41 & 13 & 0 \\ 164 & 2 & 0 \\ 88 & 17 & 0 \\ 84 & 18 & 0 \end{array}$	$\begin{array}{c ccccccccccccccccccccccccccccccccccc$	Estimated. Estimated.	ZETTE
Do Do Do Do	1620 		Multime Mining and Milling Co 10	··· · · · · · · · · · · · · · · · · ·	···· ··· ··· ··	$\begin{array}{c}18\\10\\5\end{array}$	···· / ···		 	$\begin{array}{cccc} 15 & 0 & 0 \\ 6 & 0 & 0 \\ 19 & 15 & 0 \end{array}$	$\begin{array}{cccccccccccccccccccccccccccccccccccc$	$\begin{array}{cccccccccccccccccccccccccccccccccccc$	Hung up.	E, W
Do Do Ularring Do Do	373 c 	Men employed Diamo Derby Trio		· · · · · · · · · · · · · · · · · · ·	· · · · · · · · · · · · · · · · · · ·		35 48 			$\begin{array}{cccccccccccccccccccccccccccccccccccc$	$\begin{array}{cccccccccccccccccccccccccccccccccccc$	$\begin{array}{cccccccccccccccccccccccccccccccccccc$		V.A.
Do Do	890, 920 	104	London and Coolgardie Explorers, Limited during Quarter			36 	 16 25			50 10 0	112 9 0	2 4 12 3 13 6	Estimated.	
			Тотак		•••		148 219	•••	2 1 15	1703 0 0	2837 7 3	1 13 7		
e					NIAGAR	A DIST.	RICT.					u.		·
Do Do Do	. 20 	Ballarat	Britannia Gold Mining Co		···· ··· ··· ··· ··· ··· ··· ··· ··· ·	$ \begin{array}{r} 12 \\ 36 \\ 21 \\ 12 \end{array} $	$\begin{array}{c cccc}1 & 4\\23 & 25\\5 & 10\\1 & 7\end{array}$	···· ···	···· ··· ···	$\begin{array}{cccccccccccccccccccccccccccccccccccc$	$\begin{array}{c cccccc} 95 & 13 & 0 \\ 336 & 12 & 0 \\ 182 & 17 & 12 \\ 44 & 13 & 0 \end{array}$	$\begin{array}{c ccccccccccccccccccccccccccccccccccc$	Estimated.	
Do.		Gladstone Golden Hope Puzzle The Sisters		···· ··· ··· ··· ··· ··· ··· ··· ··· ·	···· ···	$12 \\ 12 \\ 24 \\ 12 \\ 12 \\ 24 \\ 24 \\ 3$	$\begin{array}{cccccccccccccccccccccccccccccccccccc$			$\begin{array}{cccccccccccccccccccccccccccccccccccc$	$\begin{array}{c ccccccccccccccccccccccccccccccccccc$	$\begin{array}{c ccccccccccccccccccccccccccccccccccc$	* Hung up.	3535

······										-						
	Number of			PARTICULA Milling.	RS OF PL		Area	Average of Mo employ	en		• *	PRODUCTION.			Mint	
Mining Centre.	Lease or Claim.	Name of Leaše or Clain.	REGISTERED NAME OF COMPANY.	Number Stamps. Mills. Other Mills.	- •	Filter Presses,	in Acres,		nd.	Alluvial.	Dollied Specimeus.	Ore treated.	Gold therefrom.	Average per ton treated.	Value of Gold per oz.	REMARKS.
	1		 					[1	s. dwts. grs.	ozs.dwts.grs.	tons cwts, qrs.	ozs. dwts. grs.	ozs. dwts. grs.	£ s. d.	and a second
				NORTH C	COOLGA	RDIE	GOLD	FIELI	D—con	tinued.						
					NIAGAR	A DISI	RICT-	continue	ed.		ber Ber		*			
Niagara	253G		Victoria & Day Dawn G.M. Co				6		1	•••	1	7 0 0	13 6 0	1 18 0		1
Do Do Do Do Do Do	59G Reg. No. 14 Do. 15 Do. 16 Do. 17	Purchase Purchase		···· ··· ···		···· ··· ···	···· ··· ···	 15	2 15	$\begin{array}{c} 1 & 10 & 12 \\ 7 & 8 & 12 \\ 1 & 8 & 12 \\ 2 & 0 & 0 \end{array}$		30 0 0	11 15 0	0 7 20		
Tampa Do	38g	Men employed	at other mines during quarter Blevin's Find G.M. Co at other mines during quarter	*10			24 	8 6	$\begin{array}{c} 6 \\ 15 \end{array}$	•••			÷			* Hung up.
			TOTAL	95 1				141	177	12 7 12		2,899 0 0	2,337 12 12	0 16 3		
	I				YERI	LLA D	ISTRIC	r.						J		
Edjudina	1	Mt. Eiversley					18			[25 0 0	35 0 0	1 8 0	†3 10 0	† Estimated at Neta Battery.
Do Do	401R M.A. 3r	Neta	···· ··· ··· ··· ··· ···	*1 *1			$\frac{24}{1}$	1				100 0 0	133 2 19	1 6 15	386	* Tremain. Erecting 3-head Battery.
Eucalyptus Do	477 7 100 100 100 100 100 100 100 100 100	Seotchman Quartz Claim			1		$\frac{12}{24}$		13 		$\begin{array}{cccccccccccccccccccccccccccccccccccc$				†3 16 0 †3 16 6	† Estimated. † Estimated.
Do Do Do Linden	315R 196R	Shannon Gold Mine, Ltd. Men employed		$\begin{array}{cccccccccccccccccccccccccccccccccccc$	 3 20 toi		$\begin{array}{c} 24\\12\\ \\ 12\\12\end{array}$						***			* Tremain.
Do	406r	Blair Athol Great Carbine		1*+		18	6	•••• •			.,.		•••			* Tremain. + Erecting two 3-head Saunders' Rapid ore-crusher.
Do Do	408r 384r	Lady Edith (Greenhills G.M. Co., Ltd	5 ‡			$\frac{24}{12}$				· · · · · · · · · · · · · · · · · · ·	$egin{array}{cccc} 160 & 0 & 0 \ 1 & 10 & 0 \end{array}$	$220 \ 0 \ 0 \ 5 \ 17 \ 0$	$\begin{array}{cccc} 1 & 7 & 12 \\ 3 & 18 & 0 \end{array}$		Estimated.
Do Do	188n 468n	Portsea Recovery Men employed Men employed					$\ddot{12}$		 38		•••	800	51 17 0	6 9 15		‡ Battery dismantled.
Do Mt. Remarkable Pendinnie	 466r	bion omptojou	during quarter during quarter 		···· ···		 24	7	4	normania (press)		14 12 0	31 0 0	0.011	9 10 0	At Channen Ditter
Do	467R	Queen of the May South					12					14 12 0 16 11 0	33 0 0	$\begin{array}{cccc} 2 & 2 & 11 \\ 1 & 19 & 21 \end{array}$	3 18 0	At Shannon Battery, Encalyptus. At Shannon Battery,
Do	461 r	Woomera	· · · · · · · · · · · · · · · · · · ·				24					12 0 0	640	0 10 8		Eucalyptus. At Shannon Battery,
Do Pingin	425r	Men employed Protest Men employed	during quarter	 5			 6		18							Eucalyptus.
Do Yerilla	191r	Golden Star	during quarter	···· ··· ···	···· ···		12	3	8			31 10 0	$14 \ 12 \ 0$	096	3 17 10	At Government Public
Do	458r	McGregor	,				1					$22\ 15\ 0$	39 6 12	1 14 13	3 10 0	Battery. At Government Public
Do Do	55R, 59R, 60R 70R		···· ··· ··· ··· ··· ···	10			$\frac{56}{24}$					1950	17 19 12	0 18 16		Battery. At Government Public
Do	Sr	Quartz Claim										42 2 0	34 17 12			Battery. At Government Public Battery.

GOLD YIELD—continued.

3536

GOVERNMENT GAZETTE, W.A.

[Ocr. 27, 1899.

• , ••• •••	27 r	Quartz P.P. Area	<i>.</i> .						…			4530	22 1 18	0 9 18		At Government Public Battery.
	32R	Do		. .								16 0 0	3 10 0	049		At Government Public Battery.
*	155R	Yerilla Gold Mining Co. (N.L.)	···· ··· ··· ··· ··	. 5.			12					26 0 0	10 4 0	0 7 20	3 10 0	* In June for "Yilgangi centre" read "Yerilla centre."
···· ³			Government Public Battery . during quarter					34	25							
gi	1r 	Alluvial Reward Claim Men employed	during quarter	. .			··· ···	 3 	2 	6 5 13	*170					* Smelted.
		Notices of Purchase Reg. No. 32 Notices of Purchase Reg.			·· ··· ···	· ··· ·				13 0 0						
		Nos. 34 and 35 District generally	,	. .						70 0 0						
			TOTAL	. 55	. 3 8			137	119	89 5 13	136 16 0	540 8 0	658 12 1	1 4 9		
	<u> </u>	· · · · · · · · · · · · · · · · · · ·														
. 1					BRO	AD ARE	ROW G	OLDFI	ELD.							* *
c	25w, etc. 107w, etc.	Excelsior	Half-mile Reef Mines, Ltd.	10	.		$ \begin{array}{c} 36\\ 84 \end{array} $	$\begin{vmatrix} 5 \\ 14 \end{vmatrix}$	$\begin{vmatrix} 4\\31 \end{vmatrix}$			$\begin{array}{ccc} 40 & 0 & 0 \\ 150 & 0 & 0 \end{array}$	$\begin{bmatrix} 26 & 12 & 0 \\ 78 & 2 & 0 \end{bmatrix}$	$\begin{array}{c ccc} 0 & 13 & 7 \\ 0 & 10 & 9 \end{array} \ast$	$\begin{array}{cccccccccccccccccccccccccccccccccccc$	* Estimated.
0, 0 0	1101w 1101w 1100w	Nerrin Nerrin Three Star		. 10 .		.	$ 12 \\ 12 \\ 12 $	$5 \\ 2$	6 30		$2^{3}3$ 0	58 0 0 770 0 0	33 0 0 505 0 0	0 11 9	400	* Estimated.
0	959w, etc.	1	Slug Hill (Pride of the Hill) G.M. Co., Ltd. Lady Bountiful battery	, 20							`	24 0 0	15 1 15	0 12 13	0.0	
0 0 0		Sundry parcels treated at	Lake View South battery New Arrow Proprietary battery									$\begin{array}{cccc} 97 & 10 & 0 \\ 357 & 0 & 0 \end{array}$	$\begin{array}{cccccccccccccccccccccccccccccccccccc$	$\begin{smallmatrix} 0 & 13 & 22 \\ 0 & 16 & 16 \\ 10 & 10 & 10 \\ \end{smallmatrix}$		
0		Sundry parcels treated at Men employed	Nerrin Nerrin battery at other mines during quarter	,					 18			67 0 0 * 40 0 0	$\begin{array}{ccc} 42 & 19 & 0 \\ 24 & 0 & 0 \end{array}$	0 12 19	4 2 8	* Alluvial wash. July
Flag		Blacksmith	····					 1	2			18 0 0	2 · · · · · · · · · · · · · · · · · · ·	0 11 0		return. Alluvial wash. August
0	 43w, etc.	Do	Black Flag Proprietary Co., Ltd			i		16	4			475 0 0	186 3 18	0 7 20 *	3126	return. * Estimated.
0	Do.		Do			12 tons . each							cy, 95 17 16	069+	-300	* Leaching. Cy. from 300 tons tailings. + Estimated.
Do	79w 534w, etc.	Black Flag Reward	Crown United Gold Mines, Ltd.	·			8 51	3	4			46 0 0	31 0 0	0 13 11		Alluvial wash.
Do Do Do	960w, etc. 41w, etc.	···· ··· ··· ···	Dixie Gold Mine, Ltd Gladiators, Ltd Lady Bountiful G.M. Co. (N.L.).				30 70	2 5	6 6			$\begin{array}{cccccccccccccccccccccccccccccccccccc$	$\begin{array}{cccccccccccccccccccccccccccccccccccc$	0 6 12		* August return. * Leaching.
Do	47w, etc.	••• ••• •••				$\begin{array}{c c} 25 ext{ tons} \\ each_* \\ 10 ext{ tons} \end{array}$	36	2			 		 88 18 0	 0 5 9	 2119	Cy. from 330 tons tail-
Do Do	11w	Tailings Area Men employed	(S. E. Lang)			each		2	2		,					ings.
i Arrow	3w, etc. 2w, etc.		New Austral Co., Ltd	. 20	ï		71 20	26 25	$\frac{45}{23}$			$\begin{array}{cccccccccccccccccccccccccccccccccccc$	$\begin{array}{cccc} 102 & 13 & 9 \\ 680 & 2 & 0 \\ con, 75 & 3 & 16 \end{array}$	$\begin{array}{cccc} 0 & 3 & 10 \\ 0 & 16 & 0 \\ 3 & 0 & 3 \end{array}$	$\begin{array}{cccccccccccccccccccccccccccccccccccc$	* August return. Con., 25 tons.
Do Do	Do. 134/5w		Do Northam Milling and Mining Co Ltd.	; 20 .		1 1		 15	4				con. 10 0 10	500	011 0	001., 29 001
Do Do	1047w 147w	Star of W.A					24 24	$\begin{array}{c} 4\\ 1\end{array}$	$25 \\ 3$		 	$\begin{array}{cccccccccccccccccccccccccccccccccccc$	$\begin{array}{cccccccccccccccccccccccccccccccccccc$	$\begin{array}{ccc} 0 & 13 & 9 \\ 0 & 14 & 17 \end{array}$	3 17 10	-
Do Do	1028w	Yellow Jacket	at other mines during quarter		<i></i> 			 17 12	* 2 29 9		•••	28 0 0	31 14 9	1 2 16		
lington Do .	44w 58w, etc.	···· ··· ··· ···	Mona Gold Mining Co New Arrow Proprietary Gol Mines (W.A.), Ltd.	$i \begin{vmatrix} 10 \\ 10 \end{vmatrix}$	·· ·· ·· ··		48	12	9							
Do	53w, etc.		Paddington Consols, Ltd	. 40 .	*10	75 tons . each	143	72	100	•••	•••	2000 0 0	749 10 0			* Leaching.
00 00	Do. 80w, etc.	Pakeha	Do		 		36	 1 8	5				cy. 43 0 0	0 6 14	518	Cy. from 130 tons tail- ings.
Do hfield		Men employed Men employed	at other mines during quarter	· · · · · ·	·· ·· ·· ··			3	$\begin{array}{c} 15\\2\end{array}$							
		3	TOTAL	. 228	1 28	• .		* 278	375	· •••	230	6,404 10 0	3,701 7 11	0 11 13		-
			* In addition to the abov	e number	s there ar	e about 300	liggers wo	rking on	1 the lea	ds at Broad A	rrow and Pa	addington.		1		

						GOI	LD Y	IEL	D—ce	ontini	ied.				*			
	Number of	NAME OF LEASE OR			RTICUL ling.		F Plant	(-	Area	Avera of I empl	fen		energia de la constante de la constante por a	PRODUCTION.	e damendada a		Mint Value of	
Mining Centre.	Lease or Claim.	CLAIM.	REGISTERED NAME OF COMPANY.	Number Stamps. Ball	Mills. Other Mills.	Number Vats.	Capacity.	Filter Presses.	in Acres.	Above Ground.	Below Ground.	Alluvial.	Dollied Specimens.	Ore treated.	Gold therefrom.	Average per ton treated.	Gold per. oz.	Remarks.
					ł)	1	ozs, dwts.grs,	ozs. dwts, grs.	tons ewt. grs.	ozs, dwts, grs,	ozs. dwts, grs.	læs.d.	
		(°	3	NO	RTH-	EAS			ARDIE		DFII	ELD.						
Black Swan	864x, 882x,	· · · · · · · · · · · ·	Turn of the Tide Development	ł : .		1 1	KANC)WNA 	DISTI 39	лст. 1	i I		۰. ۱	1 35 0 0 ,	45 6 12	, 1 5 21	13 14 9	1
Do	889x		Syndicate, Ltd. during quarter							5	16							
ordon	891x 881x	Men employed General Gordon Mount Eva	during quarter	10 .	·· · · · ·				$\frac{12}{6}$	3	13		11 0 0	500	2 18 0	0 11 14		Treated at Lake View
D .				2004 FD														South Works. Not re- ported by owners.
Do. layes' New Find Do.	835x 392x, 394x,	Golden Puzzle South Gippsland Leases	during quarter	5 10						3	5							
Do Do	396x 847x Unreg. Q.C.	Whitehead's Find Crock and McGregor							12					$\begin{array}{ccc} 74 & 0 & 0 \\ 7 & 0 & 0 \end{array}$	$\begin{array}{cccccccccccccccccccccccccccccccccccc$		416	* Estimated. Treated at Golden Puzzle
Do.	Uureg. Q.C.	McDonald and Knight	· · · · · · · · · · · · · · · · · · ·											9 10 0	· 22 6 0	2 7 0	}	Works. Not reported by owners.
Do anowna	35x, 64x, 345x	Men employed	during quarter Ballarat and Prince Oscar Syndi- cate Ltd.		•• •••		•••		40	18	20 			5100	21 3 0	0 8 7	3 17 0	
Do	92x, 96x 38x, 55x		Bonnie Charlie G.M. Co. (N.L.) Golden Crown, Ltd.	10					26					104 0 0	53 3 6	0 10 5	3 12 6	*
Do. Do.	$75x \\ 367x, 510x,$	Golden Feather	Golden Valley Mines of W.A., Ltd.	10	*1			•	$\frac{12}{60}$				0 2 11	74 0 0	37 5 0		$\begin{array}{cccc} 3 & 12 & 6 \\ 5 & 17 & 6 \end{array}$	* Huntington
Do.	821x 134x, 285x, 886x	for the second	Kanowna Carbine G.M. Co. (N.L.)	10 .		*2	50 tons each		48					12 0 0	6 17 0	0 11 10	3 17 0	* Leaching.
Do	134x, 285x, 886x		Do. do.											•••	cy.42 2 12	0 3 5	3 17 0	Cy. from 260 tons tailings.
Do. Do. Do.	187x, 456x 40x 3x, 46x, 60x, 81x	1.0 1.1 1.4 1.1 1.1 1.1 1.4 1.1 1.1 1.1 1.4	London and Coolgardie Explorers New Fitzroy G.M. Co. (N.L.) North White Feather Consolidated	1	*1	•••			29	•••		•••		490 0 0 	374 9 0	0 15 7		* Huntington.
Do	52x, 68x, 185x, 213x	, 11	Robinson G.Ms., Ltd.	20												NAMES - LA REAL OF THE OWNER OF T		
Do. Do. Do.	122x, 374x 194x	Sunbeam	Shamroek G.M, Co., Ltd.						12		5 		• • •	47 0 0	70 10 0		3 14 3	* Gritlin.
Do.	880x 153x, 807x	Tutonia	Second Kanowna Syndicate, Ltd.	10	*	1.4.1			12					80 0 0	26 4 0	0 6 13	• •	Treated at Lake View South Works, Not re- ported by owners. * Puddler.
Do	12x, 13x, 14x, 15x	400	White Feather Main Reefs, Ltd.		•• • • • • • •	*6	40 tons each		50			•••		700 0 0	555 10 0		3 15 0	* Leaching.
Do Do	855x 1x, 9x, 10x, 72x, 83x, 180x, 200x, 201x,	••• •• •• •• ••	Do. do. White Feather Reward Claims, Ltd.	20	***		***			***					cy. 163 8 12	0 2 22	3 14 0	Cy, from 1,118 tons tailings.
Do. Julgarrie Do	431x 74x, 149x, 165x	Men employed Hit or Miss Leases Men employed	during quarter The Phonix Gold Mines, Ltd. during quarter		*1 			 		142 ₆	171 14	•••						* Salford.
			LEASES AND QUARTZ CLAIMS	175	5	8				177	239		11 2 11	1,688 10 0	1,533 4 18	0 18 3		
		From District generally– Cement from Alluvial § Do. do. by owners)–	Claims reported by owners do. treated locally (not reported	.					• • •					482 0 0	436 14 1	0 18 3		

3538

GOVERNMENT GAZETTE,

[Ocr. 27, 1899.

W.A.

$ \begin{tabular}{ c c c c c c c c c c c c c c c c c c c$	φ	At Golden Valley W At Haacksville Work At Machinery Area At Machinery Area At Monouth Wor At Machinery Area At Six-Mile (W.R. At Robinson Works At Shanrock Work At Simsand Sons (At Wilson and party At Davis and party At Bollo and party At Great Boulder N At Great Boulder N At Lake View Sont Alluvial per Banks	Vorks	$\begin{array}{cccccccccccccccccccccccccccccccccccc$	0 6 5 3 0	. *11 *1 i · · ··· ··· · ··· ··· · ··· ··· · ··· ··						1438 Î4 0	···· ··· ··· ··· ··· ··· ··· ··· ··· ·	 1,937 10 0 471 5 0 4,569 5 0	1,318 14 9 355 15 15 3,644 8 19	 0 15 2 0 15 22		Puddler. * Tremain. * Intentington. Hot lead process. Puddler. Puddler. * Huntington. Puddler. * Salford. Puddler. Puddler. Puddler.
		§ Doe	s not represent tl	he total mont	hly treatmen	t at these	works.			~		* In addi	tion to abov	ve there are al	out 1,200 digger	·s,		
	۰. ۲	and the second sec					. 1	BULON	G DIS	TRICT.								g
	Do. Do. Do. Do. Do. Po. Do. Unregistere Do. Do. Do. Do.	Carbine		··· ··· ··· ···	···· · · · · · · · · · · · · · · · · ·	··· ·· ·· ··	· ···· · ···· · ····	···· ····	 	 1 	 1 	· 	···· ··· ···	$\begin{array}{cccccccccccccccccccccccccccccccccccc$	$\begin{array}{cccccccccccccccccccccccccccccccccccc$	$\begin{array}{cccccccccccccccccccccccccccccccccccc$	*3 17 6 *3 17 6 *3 16 0 *3 17 6 *3 17 6 *3 17 6	Do. Do. Do. Do. Do.

Ň

1 In addition to above : at Bulong, 175 diggers ; at Mt. Monger, 50 diggers ; at Balagundi and Taurus, 100 diggers-total, 325.

3539

GOVERNMENT

GAZETTE,

W.A.

1899.]

27,

Oct.

				G	OLD Y	IELD-	contin	ued.							
	Number of	NAME OF LEASE OR		Milling.	les of Plan Cyanidin	4.,	ea en	erage M of Men uployee	No. d.	*	PRODUCTION.			Mint Value of	
Mining Centre.	Lease or Claim.	CLAIM.	REGISTERED NAME OF COMPAN	Number Stamps. Bull Mills. Other Mills.	Number Vats. Capacity.	ri Prosses.	res.	Ground. Below	Alluvial.	Dollied Specimens.	Ore treated.	Gold therefrom,	Average per ton treated.	Gold	Remarks.
			·]		and the second sec	ozs.dwts.grs	s. lozs. dwts. grs.	tons ewts. grs.	ozs. dwts. grs.	ozs.dwts.grs.	1 £ s. d.	
				NORTH-EAST	r COOLG	ARDIE	GOLI	OFIE	LD—continu	ed.			J		t
		r		v	KURNA	LPI DIST	RICT.								
Kurnalpi Do. Do. Do. Do. Do. Do. Do. Do. Do. Do.	M.A. 1ĸ 207ĸ 243ĸ Unreg.	Jubilee Gift South Success Kurnalpi Magic Circle From district generally Men employed	during quarter	$\begin{array}{cccccccccccccccccccccccccccccccccccc$	· · · · · · · · · · · · · · · · · · ·	••••		20	. 90 0 0 . 390 0 0		···· ··· ···	··· ··· ···	 t	 3 17 10	*Tremain. *Hung up. *Hung up.
and a second		* In addition to	the above numbers there are abo	out 70 diggers.			+ In Ma	rch qu	arterly return j	for average loz	. 4dwts. 0grs.,	read 10z. 4dwt	s. 10grs.	1	
*				EAS	T COOL	GARDIE	GO1	DFI	ELD.						
		4	, .	KALG	OORLIE	AND BO	ULDER	DIS'	TRICT.						

Boulder 38t	Se, 71e, 72e	Associated Gold Mines of W.A., 4	$*3 \begin{vmatrix} \frac{1}{18} \\ 18 \\ 10 \\ 10 \\ 10 \\ 10 \\ 10 \\ 10 \\ 10$	222 263	$\left(\begin{array}{cccccccccccccccccccccccccccccccccccc$	2800 0 0 12667 0 0 1 17 20	13 10 0 ‡ Estimated. Milled. * Hun- tington. † Leaching. 4 0 0 Smelted.
Do 24	4E, 888E, 949E	Central and West Boulder G.M		28 58	1300 0 0	$1050 \ 17 \ 12 \qquad 0 \ 16 4$	4 0 0 Milled.
Do	351E Ivanhoe South	I Chalden II analyse Detates Ch. 1991	+16 65 tons 24	141 193	5 3691 0 0	$\begin{array}{c ccccccccccccccccccccccccccccccccccc$	4 2 7 Milled. † Leaching.
Do	S73E Great Boulder S Extended		†8 70 tons 25 each	78 80	1506 0	$\begin{array}{c ccccccccccccccccccccccccccccccccccc$	3 3 6 Milled. † Leaching.
Do	50E	Great Boulder No. 1, Ltd 10	24		(1600 0 0	1685 14 18	4 0 0 Milled.
Do	66E Perseverance	Great Boulder Perseverance G.M	24	151 88	$\left\{\begin{array}{ccc} 1000 & 0 & 0 \\ 426 & 0 & 0 \\ & \dots \end{array}\right\}$	$\begin{array}{c ccccccccccccccccccccccccccccccccccc$	4 0 0 Smelted. 4 0 0 Cy. from 1,012 tons
Do 16E	E, 51E, 61E, 02E, 280E	Great Boulder Prop. G.Ms., Ltd. 30	7 15 tons 86	326 281		5148 7 0 con, 559 13 0 cy, 1500 0 1 14 21	$ \begin{array}{c} \text{tailings.} \\ \text{* Estimated. Milled.} \\ \text{$4 \ 0 \ 0$} \\ \text{$4 \ 0 \ 0$} \\ \text{$From 158 tons 5ewt. con.} \\ \text{$4 \ 0 \ 0$} \\ \text{$Cy. from 4.037 tons} \\ \text{$tailings.} \end{array} $
Do 41	40E, 532E	Hunnan's Oroya G.M. Co., Ltd	*3 †4 18	87 84	{ ²⁵⁵⁸ 0 0	947 0 0	4 0 0 Milled. * Huntington.
	15E, 60E		+8 70 tons * 18		$ \begin{array}{cccccccccccccccccccccccccccccccccccc$	$\begin{array}{cccccccccccccccccccccccccccccccccccc$	4 0 0 Smelted at Fremantle. 13 17 6 t Estimated. Milled. + Leaching. * Two to be
Do	31F Ivanhoe	Ivanhoe Gold Corporation, Ltd, 45	†16 100 tons 4 24	200 300	$ \begin{array}{cccccccccccccccccccccccccccccccccccc$	6580 9 12 1100 6 12 cy. 1772 1 12 2 2	Milled, † Leaching. From 3,047 tons slimes, Cy. from 2,808 tons tailings.

354()

Boulder	•••	33e	Bank of England	Kalgoorlie Bank of England G.M. Co., Ltd.		2	*2 1	4 40 tons	s]`{	10	31	41			700 0 0	228 7 0	0 6 12	$4^{3} 0 0$	‡ Estimated. Milled. * Huntington. † Leach-	Oct.
Do		73e, 74e		Kalgoorlie Mint and Iron King	10		.			42	18	22			240 0 0	286 14 0	1 3 21		ing. Estimated. Milled.	1
Do		75e		G.M. Co., Ltd. Lake View South	30		.			20										27,
Do		25e, 32e		Lake View Consols, Ltd	50		22	$\left(\begin{array}{c} 10 \text{ tons eac} \\ 10 \text{ tons eac} \\ 6 \text{ at } 10 \end{array}\right)$	h (19	48	370	230			3,926 0 0	2,269 8 0		4 2 7	Milled.	
Do		•••	···· ··· ··· ···	Do			.	tons eac							$\begin{array}{cccccccccccccccccccccccccccccccccccc$	1,432 4 0 30,580 7 0	1	$\begin{smallmatrix}3&17&7\\4&1&6\end{smallmatrix}$	Smelted. Sulphide ore. Sulphide ore treated at	[899.]
Do Do				Do			/ .									1,115 13 0		3 16 9	Dapto, N.S.W. From 3,081 tons sands.	Ľ
Do Do		35E		Do. North Boulder G.M. Co., Ltd.			2		s		55	75			509 0 0	$\begin{array}{cccccccccccccccccccccccccccccccccccc$	6 7 0.9 	$\begin{array}{cccccccccccccccccccccccccccccccccccc$	From 3,456 tons slimes. Estimated. Milled.	
[#] Do				Do				each								cy.1,414 11 12	$3 \ 6 \ 9$	$3\ 12\ 6$	Cy. from 1,587 tons tailings.	
Do Kalgoorlie	···· ···	46	Men employed Cassidy's Hill	at other mines during quarter			.			 9	418 1	377			28 0 0	147 2 0	5 5 1	3 14 0	Estimated. Milled by	and the second
Do		6E	Victory	Hannan's Block 45, Ltd Hannan's Brown Hill G.M. Co.,		 5	1	 28 72 tons	s 5	$\frac{18}{25}$	8 203	8 215			$\begin{array}{cccccccccccccccccccccccccccccccccccc$	$\begin{array}{cccc} 107 & 2 & 0 \\ 7,280 & 11 & 12 \end{array}$	$egin{array}{cccc} 1 & 1 & 0 \\ 2 & 0 & 7 \end{array}$	4 1 10	tributers. Milled. Estimated, Milled.	GO
Do Do	•••	698E, 944E	 Crœsus	Hannan's Brown Hill G.M. Co., Ltd. Hannan's Crœsus G.M. Co., Ltd.				each	s ə 	25 23	15	215			210 0 0	125 14 6	0 11 23	3 17 6	Estimated. Milled,	V(
Do		1024E, 1025E, 1035E, 1167E		Hannan's Proprietary Develop- ment Company, Ltd. Hannan's Public Crushing Co	1		*2 .			63	23	47			250 0 0	281 11 0	1 2 12	4 1 0	Estimated. Milled. * Huntington.	ER
Do Do Do		97E, 160E 796E, 1228E	···· ··· ··· ···	Hannan's Reward, Ltd	20			8		- 27 27	$\frac{34}{2}$	16 4			$\begin{array}{cccccccccccccccccccccccccccccccccccc$	$ \begin{array}{cccccccccccccccccccccccccccccccccccc$	$\begin{array}{ccc}1 & 9 & 11 \\0 & 7 & 14\end{array}$	$\begin{array}{cccccccccccccccccccccccccccccccccccc$	Milled. Estimated. Milled.	VERNMENT
Do			···· ··· ··· ···	Co. (N.L.) Kalgoorlie Crushing and Cyaniding			··· · 1												* Hung up.	ME
Do		22e, 34e		Co. Kalgurli Gold Mines, Ltd				8 100 ton	s 2	18										ľ
Do Do		2E, 279E 211E, 212E,		Maritana G.M. Co Mt. Charlotte G.M. Co., Ltd	iö			each		$\frac{15}{68}$	$\begin{array}{c} 2\\ 14 \end{array}$	$\frac{2}{16}$			$\begin{array}{cccc} 17 & 0 & 0 \\ 313 & 0 & 0 \end{array}$	$ \begin{array}{cccccccccccccccccccccccccccccccccccc$	$ \begin{array}{cccc} 1 & 9 & 22 \\ 0 & 9 & 19 \end{array} $	$\begin{array}{rrrrrrrrrrrrrrrrrrrrrrrrrrrrrrrrrrrr$	Milled by tributers. Estimated. Milled.	
Do		213E, 1653E 1260E, 1285E,		North and East Coolgardie De-	1										$\begin{pmatrix} 34 & 0 & 0 \\ 124 & 0 & 0 \end{pmatrix}$	89 14 0 85 18 0	$\begin{array}{cccccccccccccccccccccccccccccccccccc$	3 18 6	+Milled by tributers on	G
		1286E, 1733E, 1734E, 1735E		velopment Syndicate, Ltd.	• • • • •		.			115	10	30		150	$ \begin{array}{c} 124 & 0 & 0 \\ 61 & 10 & 0 \\ 89 & 0 & 0 \end{array} $	$\begin{array}{rrrrrrrrrrrrrrrrrrrrrrrrrrrrrrrrrrrr$	1 11 16	$\begin{array}{cccccccccccccccccccccccccccccccccccc$	(property.	GAZETTE,
Do Do	•••	1556e 2229e	Talmalmo Maritana South	North Mt. Charlotte G.M., Ltd. Registered Holder, J. T. Veitch			.			$\frac{24}{9}$	$\begin{array}{c}1\\2\end{array}$	$\begin{vmatrix} 3\\1 \end{vmatrix}$		0 6 0	42 0 0	22 10 6	0 10 17	3 12 6	Dollied by tributers.	ET
Binduli		3790E	Exhibition							24	4				16 0 0	6 11 6	084		*	TE
Do			From District generally- Lake View South Battery	Bremner and party Adeline Lead			.								35 0 0	940	056		Tributers, Hannan's North Crœsus, 1004E.	1.5
Do	•••			Mills and party (Tributers Brown Hill Proprietary)			.			•••					17 0 0	9 13 0	0 11 8			W
Do			···· ··· ··· ···	Williams and party, Adeline Lead			.								11 0 0	3 14 0	0 6 17		Tributers, Hannan's North Crœsus, 1004E.	A
Do		•••	Hannan's Reward Battery	Hancock and party, Adeline Lead			.								114 0 0	$145 \ 0 \ 0$	1 5 10		Tributers, Hannan's Pro- prietary.	
Do Do		989E, 1013E	Dattery	Tributers on Harquahala Mine Brown Hill Central G.M., Ltd						 60	5	 10			$\begin{array}{cccc} 20 & 0 & 0 \\ 298 & 10 & 0 \end{array}$	$\begin{array}{cccc} 8 & 0 & 0 \\ 247 & 11 & 0 \end{array}$	$\begin{smallmatrix}&0&8&0\\0&16&14\end{smallmatrix}$, <i>°</i> , °	
Do		1170É, 1596E		Trevena and party, Adeline Lead											$124 \ 0 \ 0$	194 11 16	1 11 9		Tributers, Hannan's Pro- prietary.	ta ta del control
Do			Brookman Boulder	Tributers on Lease 261E			.							, ···	599 0 0	828 2 0	1 7 15	409	precesy.	
Do	•••	261E, 281E	Battery	Brookman Bros. Boulder G.M.,	10		.			36	38	43			$132 \ 0 \ 0$	82 4 0	0 12 10	400		
Do Do			Notices of Purchase	Co., Ltd. Ivanhoe Venture Register Nos. 2, 3, 4, 5, 6, 7, 8, 9,									80 10 0	·	20 0 0	18 9 0	0 18 10	4 0 0		al and a
Feysville			Men employed	and 10 during guarter						••••	 146	2	0							
Do	•••		Men employed at	other mines during quarter						•••		248			49.904 0 0	100 441 0 1	2 7 11			
				TOTAL	300	19	12 10	65	23	•••	§2703	2818	80 10 0	1 11 0	42,304 0 0	100,441 2 1	6 7 II {	•		3

+ Exigencies of space necessitate the inclusion of these returns under the heading of "Ore treated."

§ In addition about 1,500 diggers.

3541

GOLD YIELD-continued.

						1 1							
	Number of			Milling. Cyanidin		Average No. of Men employed,			PRODUCTION.			Mint Value of	
Mining Centre.	Lease		REGISTERED NAME OF COMPANY.	ber s	in in	ove und. low und.	π	Dollied	1	Gold	Average per	Gold	REMARKS,
	or Claim.	CLAIM.		Anni Mill Mills Mills Vats vats apac	Acres.	A bou Belo Frou	Alluvial.	Specimens.	Ore treated,	therefrom.	ton treated.	per oz.	
				Z 2 4 - 14 - 0						}		(· · · · · · · · · · · · · · · · · · ·	· · · · · · · · · · · · · · · · · · ·
		1					ozs, dwts. grs,	ozs, dwts, grs.	tons cwts, grs.	ezs, dwts. grs.	lozs.dwts.grs.	£ s. d.	i

COOLGARDIE GOLDFIELD.

COOLGARDIE DISTRICT.

								COOL	131(1)	ure mer	aror.												
	I				20		6	40 ton	. Í	51			l	1		1,580	0 0	\$ 1,658 17 cy245 15	0	1 0 23	3 12 6	cy. From 840 tons tailings.	GO
Burbanks		134, etc.	···· ··· ···	Burbanks Birthday Gift Gold Mines, Limited	- 06	•••	0	each		51						1,000		Con11 10	0			con. From 4 tons concen- trates.	2.
		971 3636	Burbanks Grand Junction Burbanks Welcome				*1			12	•••			N 1		16	0 0	6 19	0	0 8 16		*Tremain.	Έ
Do.		3716	Treasure	1 1	*10					12 	•••		·		•••• •••	22	Ó Ó	9 16 	16	0 8 22	3 13 3	*Late Empress of Cool- gardie.	RN
Do. Bonnievale		126, etc.	Men employed	during quarter Bendigo and Coolgardie Pro- prietary Gold Mining Co. (N.L.)	15				•••	45	100	193		, ,	с. С. С. С				Ard Summer Parameter		C	cη. From 828 tons tailings.	VERNMENT
Do.			Bendigo & Coolgardie	Tailings Treatment Syndicate						•••								* <i>cy</i> 469 4	0	•••	}	ey. From 552 tons tailings. * Unable to separate Bul- lion.	VT
Do,		2413	···· ···	Mount Burgess G.M. Co., Ltd.	15		*.1	92 ton each		25						41	0 0	23 12	0	0 11 12	400	* Cyanide vats property of "Tailings Treatment Syndicate."	G
Do,		1610		North Burgess G.M. Co., Ltd	5			···· ·		18 a. r. p.				1									AZ
Do,		595, etc.		New Victoria Consols Gold Mining Company (N.L.)						41 3 11		(2010 5					E
D.		1552 144, etc.	···· ··· ··· ···	Vale of Coolgardie, Limited Westralia and East Extension Mines, Limited	10 40						•••					945	0 0	600 0	9	0 12 16	3 15 0		ZETTE.
Do, Bulla Bulling		***	Men employed Men employed	during quarter during quarter		 				 a. r. p.	$^{92}_{2}$	143 2		440 mm				÷		a v v statiliteti internet		. (p	5
Coolgardie		123, etc.	···· ··· ···	Bayley's United G.Ms., Limited	20	.	4	65 ton each	s	99 1 26]	2,346	0 0	$\begin{array}{c} 5 & 3,453 & 16 \\ \ell & cy281 & 12 \end{array}$	21		$^{*3}181$ $^{*3}96$	*Estimated. cy.From 1,785 tons tailings.	W
		22 122, 3618		Bayley's Consols G.M. Co. (N.L.) Cosgrove's Bayley's Reward South G.M. Co. (N.L.)	$\begin{array}{c} 10 \\ 10 \end{array}$						····				•••	354 	0 0	193 3 cy. 211 9		$\begin{smallmatrix} 0 & 10 & 21 \\ 0 & 4 & 3 \end{smallmatrix}$		$cy. {f From 1,020 tons tailings.}$	A
n		1604, etc. 3590		Flagstaff Company, Limited Flagstaff Mines, Limited	+20					541	•••			1			$\begin{bmatrix} 0 & 0 \\ 0 & 0 \end{bmatrix}$	$\begin{array}{ccc}104&18\\&30&4\end{array}$	0	011 9		*Estimated. †Late Big Blow Battery	
Do.		20, 188a	•••	Golden Bar G.M. Co. (N.L.)	15		4	40 ton each	s	15	•••					389	0 0	$163 \ 12$		0 8 10		•	
Do.		Q.C. 227	Golden Cross	··· ··· ··· ··· ···						a. r. p.	•••						10 0	7 0			350		
		1204, etc. 3607	Home Rule	Herbert Gold, Limited	10					$ \begin{array}{ c c c c c c c c c c c c c c c c c c c$							0 0	$\begin{array}{ccc}103 & 6\\ & 5 & 7\\ & & 5\end{array}$	2	$\begin{bmatrix} 0 & 8 & 23 \\ 0 & 8 & 22 \\ 0 & 8 & 21 \end{bmatrix}$			0
Do.		18, etc. 284, etc. ♥		King Solomon's G.Ms., Ltd Lady Loch Gold Mines, Ltd	10 15		··· ···			60	•••			2			0 0	$392\ 12\ 506\ 13$	20	$\begin{array}{c cccc} 0 & 12 & 11 \\ 0 & 16 & 2 \end{array}$	*3 15 0	* Estimated.	Ocr.
Do.		666, etc.		Lady Charlotte G.Ms., Ltd	10	.				a. r. p. 63 3 24 a. r. p.	•••					721	0 0	653 18			*3 14 10	* Estimated.	27
		543, etc. 808, 2232		Lady Maud G.Ms., Ltd. Lindsay's Consolidated Ms., Ltd.	ii					$\begin{array}{ccc} 31 \ 2 \ 23 \\ 48 \end{array}$							$\begin{bmatrix} 0 & 0 \\ 0 & 0 \end{bmatrix}$	$\begin{array}{ccc} 2 & 3 \\ 84 & 1 \end{array}$	0 12	$\begin{array}{cccc} 0 & 4 & 7 \\ 0 & 7 & 6 \end{array}$	4 0 0		5-2
T 2		3530		Lanarkshire G.Ms. of Australia, Limited	10	.						1				02	0.0	59 8	0	0.12 9			x
The second s		84, etc. 1093, etc.	···· ··· ··· ···	New Clyde G.Ms., Ltd New Australasian G.Ms., Ltd		*	1 4	20 ton 40 tor each	ıs	82 27	····					96 	0 0	59 8	0		·. *	* Machinery dismantled.	899.
1	,		5	£																			

Do Do Do ⊕ Do	1865 3623 1019, etc. 3415, 3416		Phœnix Gold Mines, Ltd Richmond Cousolidated Mining Co., Ltd. Sherlaw's G.Ms., Ltd	1.1			0 tons				···· ····	ter : Turkey, constraint, con	$\begin{array}{cccccccccccccccccccccccccccccccccccc$	$\begin{array}{cccccccccccccccccccccccccccccccccccc$	$egin{array}{c} 0 & , 8 & , 6 \ 1 & 0 & 0 \ \end{array}$	$^{3,15}_{*3}{}^{0}_{15}$	* Estimated. * Estimated. In June return bracket 410z, 30wts, 10grs, with 2560z, 12dwts, 6gr.	Oct. 2
Do Do Do Do Do Do	33 73 1902 3556 3701 Q.C., 232	Star of the South Morning Star Lily Morning Star Star South	Tindall's Coolgardie G.M. Co. (N.L.)		···· · · · · · · · · · · · · · · · · ·	 	···· ··	$ 12 \\ 12 \\ 6 $			····		$\begin{array}{cccccccccccccccccccccccccccccccccccc$	$\begin{array}{c} cy290 & 0 & 0 \\ 44 & 12 & 9 \\ pl & 46 & 10 & 17 \\ 35 & 0 & 0 \\ 13 & 0 & 0 \end{array}$	$\begin{array}{c} \dots \\ 0 & 3 & 13 \\ \dots \\ 0 & 2 & 19 \\ 0 & 6 & 12 \end{array}$	$\begin{array}{cccccccccccccccccccccccccccccccccccc$	cy, From 985 tons tailings. From plates.	7, 1899.]
Do Gnarlbine	-M.A. 36	Men employed	Works, Limited during quarter			6	5 tons each *		 380 2	$\frac{463}{2}$					·		*Capable of treating 800 to 1,000 tons per month,	
Londonderry Do Do Red Hill	3714 Q.C., 188 575, etc. 3481, etc.	Amber Queen Golden Junction	Londonderry Gold Mines, Limited during quarter Orchin Gold Mining Company, Limited	10	···· ····· ···· ···· ···· ···· ···· ···· ···· ···· ···· ·				 64	 93	 	•••	$\begin{array}{cccccccccccccccccccccccccccccccccccc$	$\begin{array}{cccc} 3 & 13 & 0 \\ 24 & 2 & 0 \\ 172 \cdot 12 & 2 \end{array}$	$\begin{array}{cccc} 0 & 2 & 22 \\ 1 & 0 & 2 \\ 0 & 9 & 19 \end{array}$			GOT
Do Do Widgiemooltha Do Do	3404, etc. 3706 3548 	Federal	Red Hill W.A. Gold Syndicate during quarter		 		···· ··	159 1 13 12	 54 12	37 			600 0 0 28 0 0	1098 19 12 17 3 14	$\begin{array}{ccc}1&16&15\\0&12&6\end{array}$	3184	Estimated,	VERNMENT
277.7 1922 - 1111 - 1122 - 1111	N. 4	Notice of purchase Do, do,	during quarter				···· ··		706	· · ·	$\begin{array}{cccc} 0 & 0 & 2 \\ 130 & 16 & 1 \\ \hline 130 & 16 & 3 \end{array}$		 10,762 10 0	11,278 11 17	1 0 23		Understated August.	MENT
			. \						mptom	,							Afre	-
						KUN	NANALI	LING DIS	TWINT					*			5	G
Balgarri Do, Do, Cashmans Do,	382s 376s, etc. 7s, 119s 3s	Zuleika North Men employed 	Scottish Westralia, Limited during quarter Bunyip Gold Mines, Limited Lady Evelyn Gold Mines, Limited	5 10 *10	· · · · · · · · · · · · · · · · · · ·	···· ····	NANALI	$ \begin{array}{c c} 12 \\ 36 \\ \\ 27 \\ \\ 27 \\ \\ 27 \\ \\ 27 \\ \\ \\ 27 \\$	57 	36	···	•• •••	$\begin{array}{cccccccccccccccccccccccccccccccccccc$	$ \begin{array}{cccccccccccccccccccccccccccccccccccc$	$\begin{array}{cccc} 0 & 9 & 15 \\ 0 & 16 & 14 \\ 1 & 0 & 8 \end{array}$		Estimated. *Purchased	GAZET
Do Do Cashmans Do Do Carnage Carnage Dunnsville Do * Do	376s, etc. 7s, 119s 3s 496s ∴514s 17s, etc.	Men employed Men employed Men employed	Bunyip Gold Mines, Limited Lady Evelyn Gold Mines, Limited during quarter during quarter during quarter	10 *10 				$\begin{array}{cccccccccccccccccccccccccccccccccccc$	57 	36			$260 \pm 0 \pm 0$	216 0 0	$\begin{array}{ccccccc} 0 & 16 & 14 \\ 1 & 0 & 8 \\ \end{array}$ $\begin{array}{cccccccccccccccccccccccccccccccccccc$	3 8 6 3 7 10	Estimated. *Purchased from Miner's Dream Co. From plates, etc.	AZETTE,
Do Do Cashmans Do Carbine Carbine Do	376s, etc. 7s, 119s 3s 496s 514s 17s, etc. 58s, etc. 444s 64s, 65s 445s 9s, etc.	Men employed Men employed Men employed Shamrock Men employed Shamrock Men employed British Lion Daisy Bell	Bunyip Gold Mines, Limited Lady Evelyn Gold Mines, Limited during quarter during quarter Pride of the Jaurdie North Wealth of Nations, Limited Central Wealth of Nations, Ltd. during quarter City of London Gold Mines, Ltd. Doncaster Gold Mines, Limited	10 *10 10 3 5 10				$\begin{array}{cccccccccccccccccccccccccccccccccccc$	 57 26 26 22 67 	36 68 42 7 78 		··· · · · · · · · · · · · · · · · · ·	$\begin{array}{cccccccccccccccccccccccccccccccccccc$	$\begin{array}{cccccccccccccccccccccccccccccccccccc$	$\begin{array}{c} 0 \ 16 \ 14 \\ 1 \ 0 \ 8 \\ 0 \ 13 \ 4 \\ 1 \ 2 \ 23 \\ \cdots \\ 1 \ 9 \ 4 \\ 0 \ 13 \ 20 \\ 0 \ 5 \ 2 \end{array}$	3 8 6 3 7 10 3 3 0 3 18 0	from Miner's Dream Co.	
Do Do Cashmans Do Carbine Carbine Carbine Do	376s, etc. 7s, 119s 3s 	Men employed Men employed Men employed Shamrock Men employed British Lion Daisy Bell Kieora Pantomime	Bunyip Gold Mines, Limited Lady Evelyn Gold Mines, Limited during quarter during quarter during quarter Pride of the Jaurdie North Wealth of Nations, Limited Central Wealth of Nations, Ltd. during quarter City of London Gold Mines, Ltd. Doneaster Gold Mines, Limited Great Cement Proprietary, Ltd. Hands Across the Sea G.Ms., Ltd.	10 *10 10 3 3 5 10 20 5 				$\begin{array}{c ccccccccccccccccccccccccccccccccccc$	 57 26 26 22 67 	36 68 42 7 78 		· · · · · · · · · · · · · · · · · · ·	$\begin{array}{cccccccccccccccccccccccccccccccccccc$	$\begin{array}{cccccccccccccccccccccccccccccccccccc$	$\begin{array}{c} 0 \ 16 \ 14 \\ 1 \ 0 \ 8 \\ 0 \ 13 \ 4 \\ 1 \ 2 \ 23 \\ \cdots \\ 1 \ 9 \ 4 \\ 0 \ 13 \ 20 \end{array}$	3 8 6 3 7 10 3 3 0 3 18 0	from Miner's Dream Co. From plates, etc.	AZETTE, W.
Do Do Cashmans Do Carbine Carbine Do	376s, etc. 7s, 119s 3s 496s 514s 17s, etc. 58s, etc. 444s 64s, 65s 445s 49s, etc. 77s, etc. 61s, 62s 405s 189s 456s 23s 479s 470s	Men employed Men employed Men employed Shamrock Men employed British Lion Daisy Bell Kieora Pantonine Virgin Men employed Fair Adelaide Golden	Bunyip Gold Mines, Limited Lady Evelyn Gold Mines, Limited during quarter during quarter Pride of the Jaurdie North Wealth of Nations, Limited Central Wealth of Nations, Ltd. during quarter City of London Gold Mines, Ltd. Doncaster Gold Mines, Limited Great Cement Proprietary, Ltd. Hands Across the Sea G.Ms., Ltd. during quarter	10 *10 10 3 5 5 20 5 *3				$\begin{array}{cccccccccccccccccccccccccccccccccccc$	···· 557 ···· 26 ·26 ·22 ··· ··· 67 ··· ··· ··· 67 ····	36 68 42 7 78 78 	 	· · · · · · · · · · · · · · · · · · ·	$\begin{array}{cccccccccccccccccccccccccccccccccccc$	$\begin{array}{cccccccccccccccccccccccccccccccccccc$	$\begin{array}{c} 0 \ 16 \ 14 \\ 1 \ 0 \ 8 \\ 0 \ 13 \ 4 \\ 1 \ 2 \ 23 \\ 0 \ 13 \ 20 \\ 0 \ 5 \ 2 \\ 0 \ 7 \ 1 \\ 1 \ 16 \ 4 \\ 0 \ 15 \ 20 \end{array}$	3 8 6 3 7 10 3 3 0 3 18 0 3 15 0	from Miner's Dream Co. From plates, etc. ⁷ *In charge of Mexico Syn- dicate.	AZETTE, W.
Do	376s, etc. 7s, 119s 3s 496s 514s 17s, etc. 55s, etc. 444s 64s, 65s 445s 445s 445s 445s 445s 445s 445s 4	Men employed Men employed Men employed Shamrock Men employed British Lion Daisy Bell Kicora Pantomine Virgin Men employed Fair Adelaide Golden Independence Mexico Pole Caim	Bunyip Gold Mines, Limited Lady Evelyn Gold Mines, Limited during quarter during quarter Pride of the Juurdie North Wealth of Nations, Limited Central Wealth of Nations, Ltd. during quarter City of London Gold Mines, Ltd. Doncaster Gold Mines, Limited Great Cement Proprietary, Ltd. Hands Across the Sea G.Ms., Ltd.	10 *10 10 3 5 *3 *3 *3		·····		$\begin{array}{cccccccccccccccccccccccccccccccccccc$	 57 266 -26 -26 -26 -26 -26 -26 -26 -26 -26	36 68 42 7 78 78 	 	2000 2000 2000 2000 2000 2000 2000 200	$\begin{array}{cccccccccccccccccccccccccccccccccccc$	$\begin{array}{cccccccccccccccccccccccccccccccccccc$	$\begin{array}{cccccccccccccccccccccccccccccccccccc$	3 8 6 3 7 10 3 3 0 3 18 0 3 15 0 3 18 0	from Miner's Dream Co. From plates, etc. ⁷ *Iu charge of Mexico Syn-	AZETTE, W.

Oct. 27, 1899.]

GOLD YIELD—continued.

1	Number of	NAME OF LEASE OR		PARTICULA Milling.	rs of PL		Area	Average No of Men employed.	• •		PRODUCTION.			Mint Value of	_
Mining Centre.	Lease or Claim.	CLAIM.	Registered Name of Company.	Number Stamps. Ball Mills. Other Mills.	Number Vats. Capacity.	Filter Presses.	in Acres.	Above Ground. Below Ground.	1	Dollied Specimens.	Ore treated.	Gold therefrom.	Average per ton treated.	Gold	Remarks.
	1	}	· · · · · · · · · · · · · · · · · · ·			[ozs. dwts. grs.	ozs, dwts, grs.	tons. ewts, qrs.	ozs. dwts. gra	ozs, dwts, grs.	£ s. d.	

COOLGARDIE GOLDFIELD-continued.

KUNANALLING DISTRICT-continued.

25-Mile 439s Do 28s, etc.	Big Blow	Blacketit's Gold Mines, Ltd +1 *3 20 tons each	12	$55 0 0 46 1 9 \dots$	0 16 18 3 10 0 "Leaching. +From roll plant.
Do • 458s Do Q.C. 30s Do 70s, etc.	Broncho Daddy's Luck 	each Premier Gold Mining Co. (N.L.) 25 **	12 71	$\begin{array}{c ccccccccccccccccccccccccccccccccccc$	$\left \begin{array}{cccc} 0 & 16 & 22 \\ 0 & 14 & 18 \end{array}\right ^{3} 16 0$
Do	Men employed	during quarter	79 123 390 488 4 4 8 4	0 0 2,235 10 0 1,255 0 14	0 11 5
		$\begin{array}{c ccccccccccccccccccccccccccccccccccc$	390 488 4 4 6 4	0 0 2,200 10 0 11,200 0 11	

YILGARN GOLDFIELD.

Hope's Hill Do Do Do		· · · · · · · · · · · · · · · · · · ·	Hope's Hill Gold Mines, Ltd	30			•••		$ \begin{pmatrix} 15\\ 24\\ 12\\ 12\\ 12 \end{pmatrix} $ a. r. p. (12 0 0)	42	20		•	775 0 0	*290 10 0	0711	†4 0 0	(*September3/402. 10dwis. Less amount overstated3rd quarter, 1898Stoz. Total- 2900z. 10dwts. †Estimated. Old 30-head battery crushing irre- gularly. New 40-head battery approaching completion.	GAZETTE,
Mount Jackson Do Do Do	$\left \begin{array}{c} 462 \\ 233 \\ 212 \\ 217 \end{array}\right\}$		Mt. Jackson Gold Mines, Ltd	10	1.				$\left\{ \begin{array}{ccc} 12 & 0 & 0 \\ 11 & 3 & 15 \\ 18 & 3 & 4 \\ 11 & 3 & 11 \end{array} \right.$	18	21	***		230 0 0	197 14 12	$0\ 17\ 4$	3 8 0		W
Parker's Range	Tailings Area No. 9		The Australian Mines Agency, Ltd.		.	. 3	44, 5, & 4 tons each		3 .										
Do			The Australian Mines Agency,	10	.		each			•							•••	Old battery erushing for public.	
Do	Late G.M.L.	Late " Good Brothers "	Ltd.							2	•••			35 0 0	24 0 0	0 13 17	3 10 0	Crushed at Parker's Range Battery.	
Do	310 Tailings	Cyaniding Syndicate	McMahon and others			2	8 tons each		1	2						•••		Planthung up, Repairing,	
Do. Southern Cross	Area No. 13 Tailings Area No. 11	Small Horse Battery Bonnar, R. W	Stubbs, J. H		*	1 3	3 tons each		1	 3			• • •			•••		 3-head stampers hung up. Plant just started, not yet cleaned up. C Battery hung up. 	[0
Do	279		/ Central G.M. Co. (N.L.)	25	••••				24	3		••••						Cyanide plant being erected, capable treat- ing 2,000 tons tailings per month,	cr. 2
Do Do,	13 29		Fraser's G.M. Co. (N.L.) Fraser's South G.M. Co. (N.L.)	$\frac{30}{25}$		1		 	$\frac{25}{25}$	60 6	90 6	···· ···		1,890 0 0 	867 4 0 	094	3 13 6	Crushing for public.	7,
^э	256		(incorporated with Fraser's) Fraser's South Extended G.M.	10					24	16	10					·		Battery started 30th Sep- tember, 1899,	189
Do	470	Great Southern	Co., Ltd.						18	2	4	•••	•	28 0 0	47 7 10	1 13 20	*3 17 6	*Estimated. Crushed at Fraser's South Battery,	899.

3544

GOVERNMENT GAZETTE, W.A.

974.07

Do.				No. 1 Central Extended G (N.L.), Forfeited Lease Mines during quarter TOTAL		<u> </u>	···· ··· ··· ··· ··· ··· ···		···· ····	29 183	23 174			 2,958 0 0	1,426 15 22	0 9 15	Battery hung up,
				•	Ŷ	DĮ	JNDAS	GOLI	, FIELL).					46		a N
Buldania		M. A. 28	Pathway	···· ··· ··· ··		1*1	: 	. []	()		*Rapid ore erusher, Hung
Dundas Do. Do. Do. Do.	م بر	736 1 and 4 1 and 4 734	Birthday Gift Reward Claim 1, G.M.L.4 Do. Southern Cross	Mawson's Reward Chaim, J Do. do.		· · · · · · · · · · · · · · · · · · ·	···· ··		12 27 5	 9 1 4	 9 1 2		···· ···· ···	$\begin{array}{cccccccccccccccccccccccccccccccccccc$	$36 \ 3 \ 0 \\ 88 \ 7 \ 14 \\ 1 \ 6 \ 15$	$\begin{array}{cccccccccccccccccccccccccccccccccccc$	up. * Hung up. August return. *Estimated. *Do.
Norseman Do. Do. Do.	••••	729 571 612 84/5	Block 14 Proprietary Break-o'-Day Break-o'Day South	Desirable Proprietary Gold W.A., Limited.	10 1 Mines, 20		 4 50 t ea	ions	10 24 12 84	$\begin{vmatrix} 1\\15\\2\\2\\2 \end{vmatrix}$	$\begin{array}{c} 1 \\ 16 \\ 2 \\ \cdots \end{array}$	••••	···· ····	$egin{array}{ccccc} 4 & 0 & 0 \\ 245 & 0 & 0 \\ 14 & 0 & 0 \\ \end{array}$	$\begin{array}{c} 4 & 1 & 0 \\ 232 & 16 & 0 \\ 4 & 4 & 0 \\ \dots \\ \end{array}$	$ \begin{array}{cccccccccccccccccccccccccccccccccccc$	6 0 Hung up.
Do. Do. Do.	•••	$\left\{ egin{array}{c} 686 \\ 128 \\ \mathbf{M. A. 29} \\ 743 \\ 727 \end{array} ight\}$	Edinburgh Castle Edwards G.G. Glasgow	···· ··· ··· ··· ···	···· ··· ··· ··· ··· ··· ···				12 18 5 5 10		 1 1	···· ···· ···	 0 15 0 	20 0 0 6 0 0	$\begin{array}{ccc} 6 & 4 & 0 \\ \cdots \\ 1 & 4 & 0 \end{array}$	0 6 4 3 0	* Hung up.
Do. Do.	••••	G. R. 6623 712	Kyneton	Government Public Batter	y 10	1 1			12				·	38 0 0	$14\ 5\ 0$	0 7 12	Obtained from stack. Treated by Government Public Battery.
Do. Do.		757 49, 99, 635/6	Lady Jane	Lady Mary G.M. Co. (N.L	20)			$ 12 \\ 54 $	$\begin{vmatrix} 1\\ 34 \end{vmatrix}$	47		600 	816 0 0	542 3 18	0 13 6 *3 18	0 * Estimated. Men employed estimated.
Do. Do. Do.	 	$\stackrel{695}{\mathrm{M.A.}}_{27}$	Lily Little Wonder Mararoa						12 24		2 4	····	•••• · •••	40 0 0 98 0 0	$\begin{array}{ccc} 7 & 0 & 0 \\ 72 & 4 & 0 \end{array}$	0 3 12 3 2	0 Hung up.
Do.		42/3, 681	···· ··· ··· ···	Mt. Benson G.M. Co. (N.I	}		2 50 t		18	 3	10			101 0 0	106 11 0	1 1 2 3 17	6 Five head of which in
Do.		14, 16, 482	···· ··· ···	New No. 1 North Norsema Co., (N.L.)	ın G.M. 10)	$\begin{array}{c c} 3 & ea \\ 30 t \\ ea \end{array}$	ons	36	4	14			215 0 0	58 0 0	0 5 9 *3 10	0 * Estimated.
Do.	••••	18, 20, 24, 26 M. A. 18	······································	Norseman Crushing and	1		$\begin{pmatrix} 3 \\ 15 \\ ea \end{pmatrix}$	ons	32	46	57	*		1,902 0 0	1,041 14 12	0 10 22 3 8	0 * Hung up.
	••••	106 and 187		Works			$\left(\begin{array}{c c} 2 & 4\frac{1}{2} & t \\ & ea \end{array} \right)$	ons ch									ei I
Do. Do.		760	Priscilla	Princess Royal G.M. Co. (1			ea	ch	40 15	53	61			 26 0 0	 74 4 0	 2 17 1 2 17	Men employed estimated. 0 Treated Government Pub-
Do.		M.A. 10	Three Colonies G. M. Co. (N.L.)	···· ··· ··· ··· ···	••• ••• •••		*4 12 t	ons					••• •••		· · · · ·		Lic Battery 1 Langley and 1 Hunt- ington. Hung up.
Do.	·	732	Welcome						12		3		•	22 0 0	8 10 0	0 7 17	* Leaching. Treated Government Pub-
Do. Do. ~ Do. Do.	 •	$44 \\ 40/1 \\ 27 \\ 39$	Quartz Claim Do Do Do	···· ··· ··· ··· ··· ··· ··· ··· ··· ·	· · · · · · · · · · · · · · · · · · ·	· · · · · · · · · · · · · · · · · · ·	 A	·· /		1 1 1 1 1 1 1	$\begin{array}{c} 1\\ 1\\ 1\\ 1\\ 1\\ 1\end{array}$		 7 ^{°°} 0 0	$\begin{array}{cccccccccccccccccccccccccccccccccccc$	$egin{array}{cccc} 2 & 10 & 0 \ 2 & 0 & 0 \ 8 & 12 & 0 \ \end{array} \\ \end{array}$	$\begin{array}{cccccccccccccccccccccccccccccccccccc$	Do. do. Do. do.
Do.	•••	····.	Prince of the West		r l				, 	29	1 51			700	$2\ 12\ 0$	0 7 10	
Peninsula Do.		96 and 129	· ·	other mines during quarter Central Wealth Cose Gol fields, Ltd.				4	38	5	8		¢			·	* Hung up.
Do. Do.		•••	Men employed at Men employed	other mines during quarte machine areas whole field TOTAL	••• •••	2 3	21 ···	•	••••	$\frac{10}{20}$ $\overline{\ddagger 245}$	5 304		13 15 0	3,921 0 0	2,314 12 11	0 11 19	

‡ Not included about 25 diggers.


3545

Ocr. 27, 1899.]

GOVERNMENT

GAZETTE,

W.A.



GAZETTE,

A General Return showing the Particulars of Plant, Men employed, Alluvial as reported, and the Quantity of Ore treated, with Gold Yield, for the Third Quarter of 1899.

$ \begin{array}{ $							P	ARTIC	ULARS	of Pl	LANT.]	Aver: Numb	er of					PROD	UCTION.				
	Goldfi	LD.		DISTRICT.	WARDEN'S	Month.							emplo;	n yed.	•		MONTHLY.					QUARTERLY.		
Do. III III III IIII Advantable To IIIII IIIIIIIII IIIIIIIIIIIIIIIIIIIIIIIIIIIIIIIIIIII		•			HEAD QUARTERS.		Number Stamps.	Ball Mills.	Other Mills.	Number of Vats.	Capacity.	Presses.	Above Ground.	Below Ground.		Specimens.		therefrom.	per ton treated.		and Specimens.	,	therefrom.	Average per ton treated. oz. dwt. gr.
$ \begin{array}{cccccccccccccccccccccccccccccccccccc$	Do.	•••	····			. August	70						 a:2		$\begin{array}{cccccccccccccccccccccccccccccccccccc$									**************************************
$ \begin{array}{cccccccccccccccccccccccccccccccccccc$	Do.	· · · · · · ·	 	Do	Marble Bar	. August				1							452 3 0	$\begin{array}{cccccccccccccccccccccccccccccccccccc$	$ \begin{array}{r} 2 & 1 & 11 \\ 1 & 13 & 15 \\ 1 & 6 & 5 \end{array} $, 	×
$ \begin{array}{cccccccccccccccccccccccccccccccccccc$	Do.	 		Do	··· ·· ·· ·· ··	. August		 1			 				38 1 0	$11 \ 9 \ 0$	214 10 0	361 2 0	1 13 16					1 14 10
$ \begin{array}{cccccccccccccccccccccccccccccccccccc$	Do.	 	••••		Roebourne	. August											157 0 0	86 0 6	0 10 23	133 16 0	26 9 0		1994	1 14 8
$ \begin{array}{cccccccccccccccccccccccccccccccccccc$	Do.		•••			. August																460 0 0	434 8 10	0 18 21
$ \begin{array}{c} \begin{array}{c} \begin{array}{c} \begin{array}{c} \begin{array}{c} \begin{array}{c} \begin{array}{c} \begin{array}{c}$	Do.	 				. August			 ïi					$\frac{1}{2}$	$\begin{smallmatrix}&0&8&0\\&0&3&12\end{smallmatrix}$	- 1 -	58 0 0	34 12 0	0 11 22		77 0 0	1 .		X
Base autremission Image and the maximum and the	Do			A CONTRACT OF	Peak Hill	. August											2083 0 0	6314 10 0	$\begin{array}{rrrrrrrrrrrrrrrrrrrrrrrrrrrrrrrrrrrr$	0 11 12				0 11 22
Internation	Do.			···· ··· ···	,.	. August	1								$163 \ 14 \ 0$	$\begin{array}{rrrrrrrrrrrrrrrrrrrrrrrrrrrrrrrrrrrr$	$\begin{array}{cccccccccccccccccccccccccccccccccccc$	3819 19 10	1 0 16					3017
$ \begin{array}{cccccccccccccccccccccccccccccccccccc$	Do.			Do	i in in in in	August	 145	1								$\begin{smallmatrix}&\cdots\\0&5&0\\8&8&18\end{smallmatrix}$	747 15 0	$\begin{array}{cccccccccccccccccccccccccccccccccccc$	234			·		1 0 12
$ \begin{array}{cccccccccccccccccccccccccccccccccccc$	Do.			Do	···· ··· ··· ···	August	 133			1							3165 10 0	$\begin{array}{rrrrrrrrrrrrrrrrrrrrrrrrrrrrrrrrrrrr$	$ \begin{array}{ccccccccccccccccccccccccccccccccc$		8 13 18			1 17 13
$ \begin{array}{cccccccccccccccccccccccccccccccccccc$	Do.			Do	· · · · · · · · · · · · · · · · · · ·	. August									7 1 0.		251 10 0	$\begin{array}{r} 488 \ 13 \ 18 \\ 359 \ 1 \ 12 \\ 969 \ 15 \ 0 \end{array}$	$ \begin{array}{r} 1 & 11 & 15 \\ 1 & 18 & 13 \\ 1 & 6 & 19 \end{array} $				7002 7 15	1 1 6
$ \begin{array}{cccccccccccccccccccccccccccccccccccc$	Do.	•••		Do	· · · · · · · · · · · · · · · · · · ·	August										26 2 0	$\begin{array}{cccccccccccccccccccccccccccccccccccc$	1453 13 13	0 12 19	35 19 19				187
$ \begin{array}{cccccccccccccccccccccccccccccccccccc$	Do					August	 										2160 0 0	1471 13 1	$0\ 13\ 15$		54 18 17			0134
Do Mount Margaret July	Do.	ret		Do	·	August	 148		 2						$\begin{array}{rrrrrrrrrrrrrrrrrrrrrrrrrrrrrrrrrrrr$		5324 8 0	5118 7 15	0 19 5	,	1		Å -	0133
Do Do Do Do September 71 2 2 304 266 1759 0 0 4196 13 13 2 8 6	Do.			Do		August				 2			 304	 266			2913 0 0	$\begin{array}{rrrrrrrrrrrrrrrrrrrrrrrrrrrrrrrrrrrr$	$ \begin{array}{ccccccccccccccccccccccccccccccccc$	184 2 12	29 10 19	13986 10 0	13167 1 1	0 18 19

			e.		PARTIC	ULARS	S OF PI	LANT.		Ave Numi M	er of					PROI	DUCTION.		an management and a second second bar		
()	Ď	WARDEN'S	Maxmir	М	illing.	.	Cya	nidin	g.	empl			ч.	MONTHLY.			· ·		QUARTERLY.		
GOLDFIELD,	DISTRICT.	HEAD QUARTERS.	Month.	Number Stamps.	Ball Mills.	Other Mills.	Number of Vats.	Capacity.	Filter Presses.	Above Ground.	Below Ground.	Alluvial.	Dollied and Specimens.	Ore treated. Tons cwt.qr.	mererroni.	Average per ton treated.	Alluvial.	Dollied and Specimeus.	Ore treated. Tops cwt. ars.	Gold therefrom. oz. dwt. gr.	Average per ton treated,
	1	1	<u> </u>	202		<u> </u>	83	<u> </u>	F4'	40 -	<u>шо</u>	oz. uwt. gr	loz. dwt. gr.	1	1	1	1 ontantişti		1		
Do Do Do	Menzies Do Do	Menzies	July August September	 173	···· ····		 19	··· ···	···· ···	357	${340}$	••• •••	53 0 0	$\begin{array}{rrrrrrrrrrrrrrrrrrrrrrrrrrrrrrrrrrrr$	4892 10 11	$ \begin{array}{rrrrrrrrrrrrrrrrrrrrrrrrrrrrrrrrrrrr$		53 0 0	9621 10 0	14527 18 0	114
Do Do Do	Ularring Do Do	 <li< td=""><td>July August September</td><td> 60</td><td></td><td></td><td></td><td>***</td><td></td><td> 148</td><td> 219</td><td></td><td> 2 Î 15</td><td>$\begin{array}{cccccccccccccccccccccccccccccccccccc$</td><td></td><td>$\begin{array}{ccccccccc} 1 & 12 & 14 \\ 1 & 6 & 5 \\ 1 & 13 & 7 \end{array}$</td><td></td><td>2 1 15</td><td>4770 0 0</td><td>7347 15 15</td><td>1 10 19</td></li<>	July August September	 60				***		 148	 219		 2 Î 15	$\begin{array}{cccccccccccccccccccccccccccccccccccc$		$\begin{array}{ccccccccc} 1 & 12 & 14 \\ 1 & 6 & 5 \\ 1 & 13 & 7 \end{array}$		2 1 15	4770 0 0	7347 15 15	1 10 19
Do Do Do	Niagara Do Do	· ··· ··· ··· ···	July August September	 95	 	 1		 	 	 141	 177	$\begin{array}{rrrrrrrrrrrrrrrrrrrrrrrrrrrrrrrrrrrr$	$ \begin{array}{cccccccccccccccccccccccccccccccccccc$	$\begin{array}{cccccccccccccccccccccccccccccccccccc$	2804 0 10				9434 10 0	7232 3 2	0 10 0
Do Do Do	Yerilla Do.	· · · · · · · · · · · · · · · · · · ·	July August September	 55	 	 3	 3	··· ···		 137	 119	64 9 6	$\begin{array}{rrrrrrrrrrrrrrrrrrrrrrrrrrrrrrrrrrrr$	$\begin{array}{c ccccccccccccccccccccccccccccccccccc$	522 10 16	$\begin{array}{cccccccccccccccccccccccccccccccccccc$	25 2 0	23 16 0		e	
road Arrow Do. Do.		Broad Arrow	July August September		 1		 23	•••• •••		 1 278	375		$ \begin{array}{c} 2 & 0 & 0 \\ 2 & 3 & 0 \end{array} $	$\begin{array}{cccccccccccccccccccccccccccccccccccc$	$\begin{array}{r} 4286 \ 10 \ 2 \\ 3811 \ 1 \ 18 \end{array}$	$ \begin{array}{c ccccccccccccccccccccccccccccccccccc$	217 15 18	466 17 13	2129 18 1	2346 0 9	120
orth-East Coolgardie Do	Do	Kanowna	July August		 1			•••		j 177	239	$\begin{array}{c ccccccccccccccccccccccccccccccccccc$	••	$\begin{array}{c ccccccccccccccccccccccccccccccccccc$	4391 18 3	$\begin{smallmatrix} & 0 & 16 & 21 \\ & 0 & 15 & 4 \end{smallmatrix}$		430	17181 3 0	11798 19 7	0 13 17
Do Do Do	Do Bulong Do	· · · · · · · · · · · · · · · · · · ·	September		 		•	 	 			$\begin{array}{r} 1218 \ 18 \ 17 \\ 943 \ 17 \ 16 \end{array}$	$\begin{array}{cccccccccccccccccccccccccccccccccccc$	$\begin{array}{rrrrrrrrrrrrrrrrrrrrrrrrrrrrrrrrrrrr$	$\begin{array}{rrrrrrrrrrrrrrrrrrrrrrrrrrrrrrrrrrrr$	$ \begin{array}{r} 1 & 2 & 15 \\ 1 & 3 & 9 \end{array} $	3932 4 4	11 2 11	15650 11 0	12499 12 3	0 15 23
Do Do	Do Kurnalpi		September	50					άŤ	k 150	450	993 6 15 553 0 0		1707 16 0 145 0 0	$\begin{array}{r cccccccccccccccccccccccccccccccccccc$		3156 3 0	185 4 0	5343 16 0	5577 19 3	1 0 21
Do Do	Do Do	· · · · · · · · · · · · · · · · · · ·	August September			 1		···· ···	··· ···	<i>i</i> 10	 20	$\begin{array}{cccccccccccccccccccccccccccccccccccc$			a a a construction of the second seco	-	1377 0 0		145 0 0	154 8 0	1 1 7
Do	···· ··· ··· ··	. Kalgoorlie	July August September	 300	 19	 12	165	••• •••	 23	 m 2703	 2818	80 10 0	$\begin{array}{cccc} 2 & 16 & 12 \\ 1 & 11 & 0 \end{array}$	$\begin{array}{rrrrrrrrrrrrrrrrrrrrrrrrrrrrrrrrrrrr$		$ \begin{array}{c ccccccccccccccccccccccccccccccccccc$	80 10 0	4 7 12	127779 10 0	270815 8 0	2 2 9
oolgardie Do Do	Coolgardie Do Do	Coolgardie	July August September	 387	 	 1	37	 	• 	 706	 970	$\begin{array}{cccccccccccccccccccccccccccccccccccc$	48 0 0	$\begin{array}{rrrrrrrrrrrrrrrrrrrrrrrrrrrrrrrrrrrr$	$\begin{array}{rrrrrrrrrrrrrrrrrrrrrrrrrrrrrrrrrrrr$	$\begin{array}{cccc} 0 & 15 & 3 \\ 0 & 18 & 8 \\ 1 & 0 & 23 \end{array}$	382 11 15	86 9 0	35703 17 0		0 17 22
Do Do Do	Kunanalling Do Do		July August September	 116	 2		 ₆	•••	· · · · · · ·	 390	 488	 4 ^{°°} 4 8	$egin{array}{cccccccccccccccccccccccccccccccccccc$	$\begin{array}{cccccccccccccccccccccccccccccccccccc$	$\begin{array}{rrrrrrrrrrrrrrrrrrrrrrrrrrrrrrrrrrrr$	$\begin{array}{cccc} 0 & 10 & 9 \\ 0 & 10 & 18 \\ 0 & 11 & 5 \end{array}$					-
Cilgarn Do. Do.		Southern Cross	July August September	 162	 1	 		· · · ·		 183	174			$\begin{array}{cccccccccccccccccccccccccccccccccccc$		$\begin{array}{cccc} 0 & 8 & 6 \\ 0 & 9 & 17 \\ 0 & 9 & 15 \end{array}$	448	85 14 15	8955 1 0	4799 17 10	0 10 17
undas Do Do	· · · · · · · · ·	. Norseman	July August September							n 245	304		13 15 0	$\begin{array}{cccccccccccccccccccccccccccccccccccc$	$\begin{array}{c ccccccccccccccccccccccccccccccccccc$	$\begin{array}{c ccccccccccccccccccccccccccccccccccc$			8753 0 0	4012 15 22	094
onnybrook o Do		Bridgetown p	July August		 			••••	•••				······································	111 0 0	60 5 6	0 10 20		13 15 0	13098 0 0	8394 3 10	0 12 19
Do	· · · · · · ·		September	•••				•••		8	17	····	· [40 19 0	55 7 0	1 7 0	16 2 0		151 19 0	$115 \ 12 \ 6$	$0\ 15\ 5$
From Goldfields Do Do	, generally	 	July August September		••• •••	••• ••• •••	··· ···	••• ••• •••	···· ···	···· ···	 	$\begin{smallmatrix}1&1&0\\&0&13&0\end{smallmatrix}$			*14		1 14 0	1 11 12			
		TOTAL		3102	28	52	337		23	8081	9096	11206 3 12	2050 11 23	319740 12 2	454967 0 21	1 8 11	11206 3 12	2050 11 23	319740 12 2	454967 0 21	1 8 11

A GENERAL RETURN, SHOWING THE PARTICULARS OF PLANT, ETC.—continued.

Synopsis of the Production of each Goldfield up to the 30th of September, 1899.

Year.	Month.	Alluvial.	Dollied and Specimens.	Ore treated.	Gold therefrom.	Alluvial.	Dollied and Specimens.	Ore treated.	Gold therefrom.
		ozs, dwts, grs.	ozs. dwts.grs.	tons ewt. qrs.	ozs. dwts.grs.	ozs. dwts.grs.	ozs, dwts.grs.	tons cwt. qrs.	ozs, dwts, grs,
		KIMI	BERLEY.		. Ÿ		PILB	ARRA.	
Previous to 1898 1898 1899 Do.	 January February	$\begin{array}{c} & \dots \\ & 310 & 0 & 0 \\ & 50 & 0 & 0 \\ & 35 & 0 & 0 \end{array}$	 x	$\begin{array}{cccccccc} 13,583 & 0 & 0 \\ 175 & 0 & 0 \\ \dots \\ 230 & 0 & 0 \end{array}$	$egin{array}{ccccccccc} 12,963 & 5 & 23 \ 130 & 3 & 10 \ & & & & \\ & & & & & & \\ & & & & & & \\ & & & & & & 175 & 0 & 0 \ & & & & \end{array}$	$2,000 ext{ 0 } 0 ext{ 110 } 0 ext{ 0 } 0 ext{ 0 } 0 ext{ 110 } 0 ext{ 11$		$\begin{array}{rrrrrrrrrrrrrrrrrrrrrrrrrrrrrrrrrrrr$	$\begin{array}{rrrrrrrrrrrrrrrrrrrrrrrrrrrrrrrrrrrr$
Do. Do. Do. Do. Do. Do.	March April May June July	$\begin{array}{cccccccccccccccccccccccccccccccccccc$	··· ··· ···	$\begin{array}{cccccccccccccccccccccccccccccccccccc$	$\begin{array}{ccccccc} 95 & 9 & 0 \\ 60 & 0 & 0 \\ 132 & 11 & 0 \\ 37 & 3 & 0 \\ \dots \end{array}$	$\begin{array}{cccccccc} 110 & 0 & 0 \\ 131 & 5 & 0 \\ 102 & 4 & 0 \\ 80 & 0 & 18 \\ 127 & 5 & 0 \end{array}$	$ \begin{array}{cccccccccccccccccccccccccccccccccccc$	$\begin{array}{cccccccccccccccccccccccccccccccccccc$	$\begin{array}{rrrrrrrrrrrrrrrrrrrrrrrrrrrrrrrrrrrr$
Do Do	August September	$ \begin{array}{ccccccccccccccccccccccccccccccccccc$				$\begin{array}{cccccccccccccccccccccccccccccccccccc$	$\begin{array}{cccccccccccccccccccccccccccccccccccc$	$\begin{array}{cccccccccccccccccccccccccccccccccccc$	$\begin{array}{cccccccc} 1,121 & 7 & 6 \\ 1,241 & 17 & 0 \end{array}$
	Total	642 0 0		14,452 0 0	13,593 12 9	3,275 15 18	768 9 0	28,198 12 0	56,360 11 5
		WEST	PILBARRA.			N	ASHBU	JRTON.	.)
Previous to 1898 1898 1899	 		•••	$\begin{array}{ccccc} 768 & 17 & 0 \\ 202 & 6 & 0 \end{array}$	$\begin{array}{rrrrrrrrrrrrrrrrrrrrrrrrrrrrrrrrrrrr$	$\begin{array}{cccccccccccccccccccccccccccccccccccc$	$\begin{array}{cccc} 197 & 0 & 0 \\ 66 & 0 & 0 \end{array}$		
Do. Do. Do. Do. Do. Do. Do. Do.	January February March April May June July	····	··· ··· ··· ···	$\begin{array}{cccccccccccccccccccccccccccccccccccc$	$\begin{array}{cccccccccccccccccccccccccccccccccccc$	$\begin{array}{cccccccccccccccccccccccccccccccccccc$	 45 0 0		
Do Do	August September	·		$egin{array}{cccc} 157 & 0 & 0 \ 161 & 0 & 0 \end{array}$	$\begin{array}{cccccccccccccccccccccccccccccccccccc$	378 0 0	32 0 0	•	
	Total			1,715 3 0	2,571 3 8	1,748 13 12	340 0 0		
	,	GAS	COYNE.				PEAK	HILL.	
Previous to 1898 1898 1899 Do,	 January February	 90 0 0	$\begin{array}{cccc} 6 & 16 & 0 \\ 13 & 10 & 0 \\ \dots \end{array}$	1 7 0 	$egin{array}{cccc} 6 & 15 & 0 \ \ \ \end{array}$	 	$ 398 15 0 \\ 368 16 0 \\ \dots $	$3,895 2 0 \\ 4,018 1 3 \\ \dots \\ 754 0 0$	17,003 0 19 14,600 10 12
Do Do Do Do Do	F'ebruary March April May June	$\begin{array}{cccccccccccccccccccccccccccccccccccc$	···· ···· ···	$\begin{array}{cccccccccccccccccccccccccccccccccccc$	$\begin{array}{cccc}129&&7&&0\\&&&\\25&&9&&0\end{array}$	 	164 18 0 46 7 0	1,800 0 0 1,117 0 0	$\begin{array}{cccccccccccccccccccccccccccccccccccc$
Do Do Do	July August September	$\begin{array}{cccccccccccccccccccccccccccccccccccc$	···· ··· ···	58 0 0 	 34 12 0 	 	$\begin{array}{cccccccccccccccccccccccccccccccccccc$	$\begin{array}{ccccccccc} 1,265 & 0 & 0 \\ 2,083 & 0 & 0 \\ 994 & 0 & 0 \end{array}$	$\begin{array}{rrrrrrrrrrrrrrrrrrrrrrrrrrrrrrrrrrrr$
ı.	Total	108 8 16	20 6 0	217 7 0	196 3 0	·	1,242 16 0	15,926 3 3	56,217 11 7

Ост. 27, 1899.]

GOVERNMENT GAZETTE,

W.A.

3549

Year.	Month.	Alluvial.	Dollięd and Specimens,	Ore treated.	Gold therefrom.	Alluvial.	Dollied and Specimens.	Ore treated.	Gold therefrom.
444.4		ozs. dwts.grs.	ozs. dwts.grs.	tons cwt. qrs.	ozs. dwts.grs.	ozs. dwts.grs.	ozs. dwts.grs.	tons ewt. qrs.	ozs. dwts.grs.
		EAST M	URCHISON.				MURC	HISON.	
Previous to 1898 1899 Do. Do.	January February March April June July July September	$\begin{array}{cccccccccccccccccccccccccccccccccccc$	$\begin{array}{cccccccccccccccccccccccccccccccccccc$	$\begin{array}{cccccccccccccccccccccccccccccccccccc$	$\begin{array}{cccccccccccccccccccccccccccccccccccc$	$\begin{array}{cccccccccccccccccccccccccccccccccccc$	$\begin{array}{cccccccccccccccccccccccccccccccccccc$	$\begin{array}{cccccccccccccccccccccccccccccccccccc$	$\begin{array}{rrrrrrrrrrrrrrrrrrrrrrrrrrrrrrrrrrrr$
	Total	2,686 4 18	2,716 10 7	74,067 16 3	86,047 18 4	177 2 15	7,472 8 14	322,168 15 0	329,995 17 22
TD I I		YA	LGOO.				MT. MA	RGARET.	
Previous to 1898 1898 1899 Do.	January February March April May June July July September	···· ··· ··· ··· ··· ··· ···	 16 10 0 	$\begin{array}{cccccccccccccccccccccccccccccccccccc$	$\begin{array}{cccccccccccccccccccccccccccccccccccc$	$\begin{array}{cccccccccccccccccccccccccccccccccccc$	$\begin{array}{cccccccccccccccccccccccccccccccccccc$	$\begin{array}{cccccccccccccccccccccccccccccccccccc$	$\begin{array}{rrrrrrrrrrrrrrrrrrrrrrrrrrrrrrrrrrrr$
	Total		16 10 0	22,868 19 2	22,493 12 10	1,556 12 21	3,219 6 12	104,720 3 1	130,017 15 21
Previous to	1 .	NORTH C	OOLGARDIE.				BROAD	ARROW.	
1898 1898 1899 Do.	January February March April June June July September Total	$\begin{array}{cccccccccccccccccccccccccccccccccccc$	$\begin{array}{cccccccccccccccccccccccccccccccccccc$	$\begin{array}{c ccccccccccccccccccccccccccccccccccc$	$\begin{array}{cccccccccccccccccccccccccccccccccccc$	$\begin{array}{cccccccccccccccccccccccccccccccccccc$	$\begin{array}{cccccccccccccccccccccccccccccccccccc$	$\begin{array}{c ccccccccccccccccccccccccccccccccccc$	$\begin{array}{c ccccccccccccccccccccccccccccccccccc$

Synopsis of the Production of each Goldfield-continued.

¥

.

3550

GOVERNMENT GAZETTE,

W.A.

[Ocr. 27, 1899.

$\begin{array}{c ccccccccccccccccccccccccccccccccccc$	$egin{array}{cccccccccccccccccccccccccccccccccccc$	$\begin{array}{cccccccccccccccccccccccccccccccccccc$	$\begin{array}{c ccccccccccccccccccccccccccccccccccc$	$\begin{array}{c ccccccccccccccccccccccccccccccccccc$	$\begin{array}{cccccccccccccccccccccccccccccccccccc$	Oct. 27, 1899.] C
Total 107,433 14 22 COOL	GARDIE.			ARN.		GOVERN
$\begin{array}{c ccccccccccccccccccccccccccccccccccc$	$\begin{array}{c ccccccccccccccccccccccccccccccccccc$	$\begin{array}{cccccccccccccccccccccccccccccccccccc$	738 3 12	$\begin{array}{cccccccccccccccccccccccccccccccccccc$	$\begin{array}{cccccccccccccccccccccccccccccccccccc$	* VERNMENT GAZETTE
Total 1,434 5 5	2,250 13 23 311,844 16	6 2 326,497 9 21	738 3 12	262,551 10 2	132,743 2 23	Ę,
DU Previous to 1	UNDAS.		* DONNY	BROOK.	•	W.A.
1898 1898 1899 January Do. February 8 17 0 Do. March 133 18 1 Do. April	$\begin{array}{c ccccccccccccccccccccccccccccccccccc$	$\begin{array}{cccccccccccccccccccccccccccccccccccc$	···· ··· ··· ··· ··· ··· ··· ··· ··· ·	$18 ext{ } 0 ext{ } 0$ $26 ext{ } 10 ext{ } 0$	$14 \ 13 \ 0$ $39 \ 10 \ 0$	
Do May Do June Do July	$\begin{array}{c ccccccccccccccccccccccccccccccccccc$	$\begin{array}{c ccccccccccccccccccccccccccccccccccc$	$ \begin{array}{cccccccccccccccccccccccccccccccccccc$	$\begin{array}{c ccccccccccccccccccccccccccccccccccc$	$\begin{array}{cccccccccccccccccccccccccccccccccccc$	
	$\begin{array}{cccccccccccccccccccccccccccccccccccc$		6 0 0 ,	40 19 0	55 7 0	22
Total 142 15 1	203 5 8 94,758 12	2 2 91,863 2 14	32 2 0	222 14 0	246 5 6	3551

S.

Year.	Month.		Alluvial.	Dollied and Specimens.	Ore treated.	Gold therefrom.	Alluvial.	Dollied and Specimens.	Ore treated.	Gold therefrom.
			ozs. dwts.grs.	ozs. dwts. grs.	tons ewt. qrs.	ozs. dwts. grs.	ozs. dwts. grs.	ozs. dwts. grs.	tons cwt. qrs.	ozs. dwts. grs.
			FROM GOLDFI	ELDS GENERALL	Υ.	ŕ		TO'	FALS.	
1898 . 1899 . Do. .		···· ···· ···· ····	 • 10 13 0 4 10 23 1 1 0 0 13 0	$\begin{array}{cccccccccccccccccccccccccccccccccccc$		$\begin{array}{c} \cdots \\ \cdots \\ \cdots \\ 321 & 18 & 0 \\ 256 & 8 & 0 \\ 364 & 12 & 0 \\ 291 & 0 & 0 \\ \cdots \\$	$\begin{array}{cccccccccccccccccccccccccccccccccccc$	$\begin{array}{cccccccccccccccccccccccccccccccccccc$	$\begin{array}{ c c c c c c c c c c c c c c c c c c c$	$\begin{array}{rrrrrrrrrrrrrrrrrrrrrrrrrrrrrrrrrrrr$
	Total		16 17 23	+ 14 3 12		1,233 18 0	120,287 1 2	29,540 8 3	2,453,916 4 0	3,241,264 16 4

Synopsis of the Production of each Goldfield-continued.

đ

N.B.-The following "Ounces from Unknown Tons," brought forward from years previous to 1897, are not included in the above figures :---

							ozs. (lwts	. grs
From	Marble Bar	 		 	A + Y	 	2,082	- 0	0
,,	Peak Hill	 		 		 	4,551	11	23
,,	Cue	 		 		 ÷	1,072	- 0	- 0
,,	Yerilla	 	••	 		 	275	- 0	. 0
,,	Broad Arrow	 	•••	 		 	250	- 0	0
,,	Kalgoorlie	 •••		 		 	500	0	0
		To	otal	 		 	8,730	11	23

The amounts (51 lbs.) in the lbs. column of the "Total Gold Production," shown on page 5, Gold Mining Statistics, 1898, have also been omitted

* Not a proclaimed goldfield.

ъ.

H. S. KING, Under Secretary for Mines.

Pro P

GOVERNMENT GAZETTE,

W.

7

[Out.

27, 1899.

3552

Ø

JAMES WALLACE, Statist.

GOVERNMENT

GAZETTE,

W.A.

Return of Gold received at the Royal Mint from May to 30th September, 1899, showing Quantity obtained from the respective Goldfields. (Abbreviated from the Treasury Return.)

Month.	Kimberley.	Pilbarra,	West Pilbarra.	Ashburton,	Gascoyne.	Peak Hill.	East Murchison.	Murchison.	Yalgoo.	Mt. Margaret.	North Cool- gardie,	Broad Arrow.	North-East Coolgardie,
1899. (Constraints) June July July July July July July July July	ozs. dwts.grs. 49 13 14 33 1 19 	ozs. dwts, grs. 31 8 19 63 1 19 	ozs. dwts. grs. 	$\begin{array}{c} \text{ozs. dwts. grs.} \\ 87 & 2 & 14 \\ 22 & 16 & 0 \\ 76 & 10 & 0 \\ 65 & 5 & 19 \\ \dots \end{array}$	ozs. dwts. grs 37 7 5 34 13 14 	ozs. dwts. grs. 2,562 10 0 2,643 2 19 2,509 7 5 1,398 9 19	$\begin{array}{c} \text{ozs. dwts. grs.} \\ 277 & 1 & 14 \\ 438 & 2 & 14 \\ 567 & 3 & 19 \\ 354 & 8 & 14 \\ \end{array}$	ozs. dwts. grs. 4,531 17 4 6,557 10 19 1,830 3 19	ozs. dwts. grs. 53 16 14 703 15 10 1,250 8 9 1,083 13 0	ozs, dwts. grs. 2,313 5 5 999 9 5 2,856 5 10 	ozs. dwts. grs. 154 17 0 9,520 13 0 9,380 13 9 9,102 15 5 	$\begin{array}{c} \text{ozs. dwts. grs.} \\ 1,375 & 5 & 0 \\ 815 & 17 & 0 \\ 2,562 & 1 & 0 \\ 1,082 & 16 & 0 \\ \dots \end{array}$	ozs. dwts. grs. 2,965 6 0 3,194 17 19 4,372 7 5 1,851 16 0
November December Total	 82 15 9	 94 10 14	···· ····	251 14 9	72 0 19	9,113 9 19		12.919 11 18	3,091 13 9	 6,168 19 20	 28,158 18 14	5,835 19 0	 12.384 7 0

			East	<i>a</i> , , , ,			~ 1 1	Goldfields	Tota	s.
Month	•		Coolgardie.	Coolgardie,	Yilgarn,	Dundas.	Donuybrook.	generally.	Quantity.	* Value.
June July August September October November			ozs. dwts. grs. 2,659 9 12 2,719 16 15 6,317 7 0 5,537 10 15 5,166 19 15 	$\begin{array}{c} \text{ozs. dwts. grs.} \\ 1,749 \ 10 \ 12 \\ 873 \ 13 \ 0 \\ 6,756 \ 6 \ 0 \\ 6,553 \ 5 \ 19 \\ 3,005 \ 4 \ 19 \\ \\ \\ \\ \\ \\ \\ \\ \\ \\ \\ \\ \\ \\ \\ \\ \\ \\ $	ozs, dwts, grs. 297 12 19 1,016 18 20 1,730 11 20 1,064 12 5 	ozs. dwts. grs. 	ozs. dwts. grs. 52 4 10 116 1 20 27 17 5 	ozs. dwts. grs. 538 0 0 517 0 0 42 14 10 12 6 9 72 10 19 • 	ozs. dwts. grs. 4,947 0 0 11,973 12 19 38,398 15 14 42,321 11 0 28,997 11 19 	£ s. d. 18,798 12 0 45,499 16 7 145,915 7 3 160,821 17 9 110,190 16 9
Total .			22,401 3 9	18,938 0 2	4,109 15 16		196 3 11	1,182 11 14	126,638 11 4	481,226 10

* Valuation at £3 16s, per ounce.

Return of Gold, the produce of the Colony, entered for Export from 1st January, 1886, to 30th September, 1899, showing Quantity obtained from the respective Goldfields; also amount received at the Royal Mint, Perth.

Year.	Kiml	berley		Pilbar	ra.	a Wes	t Pilb	arra.	Ash	burtor		b Gase	упе.	c Pea	k Hil	1.	c East N	furch	ison.	Mur	chisoı	u.	d Ya	lgoo.	c Mt.	Marga	uret.	e No Cool	orth gardie		f Broa	d Arr	ow.
1886 1887 1888 1889 1891 1891 1892 1893 1894 1895 1896 1896		$\begin{array}{c} 0 \\ 0 \\ 0 \\ 0 \\ 12 \\ 16 \\ 13 \\ 12 \end{array}$	grs. 0 0 0 0 8 22 23 17 16 6 12	ozs. dw 11,170 (0 16,055 (1 11,875 (1 12,892 14 11,698 14 16,254 14 19,522 4 11,810 1 11,955 17) 0 3 6 3 0 3 0	025.	dwts	grs.	028. 838 0 467 285 540 669 1,038	dwts. 14 14 14 5 15 3 3	grs. 10 0 22 10 4 9 13	ozs. dw		028. 5.110	dwts	. grs.	ozs. 9,453	dwts.	grs.	2,064 24,356 21,210 52,946 55,477 71,282 82,891	•••	grs. 16 12 22 11 3 17 1	2,034	wts. grs	8,685	dwts	14	17,160 74,556	 10	grs. 4 12	4,159	dwts.	grs.
$1898 \\ +1899$	$\frac{287}{767}$	$\frac{17}{7}$	$\frac{17}{6}$	11,662 1 15,035 1	1 5 1 11	$2,028 \\ 1,552$	5	$^{10}_{21}$	449 180	17 15	$\frac{12}{9}$		14 8	$13,736 \\ 15,525$	$17 \\ 12$	$1 \\ 14$	39,563 26,697	$\frac{7}{10}$	$\stackrel{0}{1}$	$93,667 \\ 53,404$	$\frac{3}{16}$	$\frac{6}{14}$	` 3,756 4,233	$ \begin{array}{ccc} 7 & 16 \\ 9 & 21 \end{array} $	43,266 51,096	$\begin{array}{c} 13 \\ 10 \end{array}$	$\frac{20}{17}$	$70,625 \\ 49,456$	$\frac{6}{2}$	$\frac{4}{9}$	$24,631 \\ 26,406$	$\frac{8}{5}$	$\frac{20}{19}$
Total	24,982	13	7	1-49,932 1	2 11	3,580	11	7	4,471	3	17	229	14 8	34,372	9	15	75,714	13	7	467,301	9	6	10,024	2 4	103,048	19	3	211,798	1	5	55,197	0	0

((\mathbf{A})	obrev	iated	from	the	Treasury	Return.)	
---	----------------	-------	-------	------	-----	----------	----------	--

Year.		th-Ea		c East Co	olge	rdie.	g Coo	lear	lie.	Yil	gari	ı.	$h \mathbf{D}$	ında	s.	í Doi	mybrook.			тот	ALS.	
. carr	Cools	çardie	•															Qu	intity	•	* Value.	
1886 1887 1888 1889 1890 1891 1892 1893 1894 1895 1896 1895 1896 1895 1898 †1899 Total			15 8 19 11 5	ozs. d \$5,287 300,037 450,312 611,186 1,446,823	•	7 18 10 21 8	-		11 18 16 9 8 0 14		10 10 5 9 10 7 15 5 9 3 7 5	$\begin{array}{c} 0\\ 0\\ 23\\ 18\\ 23\\ 17\\ 2\\ 0\\ 13\\ 13\\ 11\\ \end{array}$	and a second second second second second	19 7 18 6 16 16 9	$ \begin{array}{c} 11 \\ 12 \\ $	025. / 50	dwts. grs.	$\begin{array}{c} 025,\\ 300\\ 4,87,\\ 3,49,\\ 15,40,\\ 22,80,\\ 30,31\\ 59,54\\ 110,89\\ 207,13\\ 281,26\\ 674,99\\ 1,050,18\\ 1,033,56\\ 3,726,36\end{array}$	$\begin{array}{cccccccccccccccccccccccccccccccccccc$	$\begin{array}{c} \text{grs.} \\ 0 \\ 0 \\ 0 \\ 0 \\ 6 \\ 9 \\ 4 \\ 5 \\ 6 \\ 21 \\ 12 \\ 23 \\ 18 \\ 10 \end{array}$	$\begin{array}{c} \pounds \\ 1,147 \\ 18,517 \\ 13,273 \\ 58,871 \\ 86,663 \\ 115,182 \\ 226,283 \\ 421,385 \\ 787,098 \\ 879,748 \\ 1,068,508 \\ 2,564,976 \\ 3,900,697 \\ 3,927,543 \\ \hline 14,160,197 \end{array}$	$\begin{array}{cccccccccccccccccccccccccccccccccccc$
			t	1899.—R	eceiv	ed a	t the Roy	al N	fint (See Mint	Ret	urn)	···· .	÷			•• •••	126,63	8 11	4	481,226	10 4
										GRAN	» Т	OTAL					•• •	3,853,00	6 8	14	14,641,424	8 6

* Valuation at £3 16s. per oz. † To 30th September. a. Prior to 1st May, 1898, included with Pilbarra. b. Prior to 1st March, 1899, included with Ashburton. c. From 1st August, 1897. d. Prior to 1st April, 1897, included with Murchison. c. Prior to 1st May, 1896, included with Coolgardie. f. From 1st September, 1897. g. Declared 5th April, 1894, to which date included with Yilgarn. h Prior to 1893 included with Yilgarn. From 1st March, 1899.

W.A.

	71/7					1			100			1000			too	-		100			and the subscription of th		and Toks State (1994)	189	9.			
	INI (onth.				189	÷.		189;	5.		1896,			189	7.		1893	5.		Custo	oms.		Royal	Mint	•	Tota	d.
						ozs, dv	vts. gr	s.	ozs. dv	vts.	grs.	ozs. dwt	s. g	rs.	ozs. d	wts.	grs.	ozs. d	wts.	grs.	ozs. d	wts.	grs.	ozs. di	vts.	grs.	ozs. dw	ts. grs.
JANUARY FEBRUARY MARCH	····	••••	•••	· · · · · · ·	···· ···	$\left.\right\}$ 35,367	18 1	3	15,509	$\begin{array}{c}13\\2\\10\end{array}$	$ \begin{array}{c} 18 \\ 23 \\ 0 \end{array} $	$16,350 \\ 17,922 \\ 11,084 $	$\begin{array}{c} 0 \\ 5 \\ 17 \end{array}$	$\begin{array}{c}11\\21\\5\end{array}$	$\begin{array}{c} 40,386\ 32,526\ 40,296 \end{array}$	$\begin{array}{c} 14\\0\\7\end{array}$	$\begin{array}{c} 3\\ 0\\ 12 \end{array}$	93,395 53,739 75,380	3.	$19 \\ 14 \\ 21$	$110,090 \\ 100,565 \\ 106,098$		$19 \\ 19 \\ 19 \\ 19$				$\begin{array}{c} 110,090\\ 100,565\\ 106,098\end{array}$	1, 19
1st Janua	ry to 31	st Mare	h		•••	35,367	18 1	3	53,815	6	17	45,357	3	13	113,209	I	15	222,514	13	6	316,753	15	9				316,753	15 9
April May June	••••	•••• •••	• • • • • • • • •	· 	•••• ••••	$\left.\right\} 40,450$	0	5.	$\left\{ \begin{array}{c} 19,128\\ 19,208\\ 16,128 \end{array} \right.$	3	$14 \\ 21 \\ 19$	22,266	1	$egin{array}{c} 14 \\ 6 \\ 0 \end{array}$	$39,660 \\ 59,111 \\ 53,348$		${12 \atop 3}{20}$	84,082 83,346 80,749	$12 \\ 18 \\ 12$	18	$116,466\\.109,676\\.149,979$	$7 \\ 6 \\ 3$	$7 \\ 8 \\ 16$	4,947	$\begin{array}{c} 0\\ 12 \end{array}$	0 19	$\begin{array}{c} 116,\!466\\114,\!623\\161,\!952 \end{array}$	$egin{array}{ccc} 7 & 7 \ 6 & 8 \ 16 & 11 \end{array}$
1st Janua	ry to 30	th June				75,817	18 1	8	108,280	б	23	112,329	11	9	265,329	19	2	470,693	17	12	692,875	12	16	16,920	12	19	709,796	5 11
JULY U August September	 		 	 	 	$\left. ight\} 62,846$	6 1	6 -	$\left\{egin{array}{c} 20,195 \\ 23,668 \\ 18,244 \end{array} ight.$	7	$ \begin{array}{c} 22 \\ 18 \\ 10 \end{array} $	$16,258 \\ 29,516 \\ 35,301$		$19 \\ 22 \\ 15$	$\begin{array}{c} 48,811 \\ 65,129 \\ 71,776 \end{array}$	3	$ \begin{array}{c} 17 \\ 10 \\ 6 \end{array} $	76,980 89,395 89,179		9 10 4	99,533 103,076 138,078	$\begin{array}{c} 3 \\ 6 \\ 17 \end{array}$	$^{4}_{22}$		$15 \\ 11 \\ 11 \\ 11$	$14 \\ 0 \\ 19$	$\begin{array}{r} 137,931 \\ 145,397 \\ 167,076 \end{array}$	
1st Janua	ry to 30	h Septe	ember			138,664	5 1	0	170,389	I	I	193,406	6	17	451,046	18	ΙI	726,249	б	11	1,033,563	19	18	126,638	11	4	1,160,202	10 22
October November December	 	···· ··· ···	 		 	17,453 23,628 27,385	$egin{array}{ccc} 6&2\\7&6&1 \end{array}$	5		$13 \\ 17 \\ 2$		27,331 30,874 29,653	$\overline{7}$	$ \begin{array}{c} 13 \\ 12 \\ 18 \end{array} $	75,690 75,845 72,411	${3 \atop 0 \atop 14}$	$15 \\ 15 \\ 9$	$116,\!824\\111,\!793\\95,\!316$	$ \begin{array}{c} 12 \\ 2 \\ 10 \end{array} $	$5 \\ 9 \\ 22$					а.			
		TOT	$^{\rm AL}$	•••		207,131	6	6	231,512	13	21	281,265	6	12	674,993	17	2	1,050,183	11	23								

Return showing Quantity of Gold, the produce of the Colony, entered Monthly for Export from 1st January, 1894, to 30th September, 1899; also amount received at the Royal Mint, Perth.

(Abbreviated from the Treasury Return.)

GAZETTE, W.A.

-3555

3

Ocr. 27, 1899.]

GOVERNMENT

ROYAL MINT, PERTH BRANCH.

Q.

On 20th June His Excellency the Governor declared the Perth Branch of the Royal Mint to be open for the receipt of gold for coinage.

Subject to the Regulations, any person may deposit gold at the Mint in his own name. Those who cannot attend personally for the purpose may send the gold by an agent, through the post, or under Police escort.

A pamphlet has been published giving all necessary information for intending depositors, conditions of the Escort Service, Coining Regulations, etc., etc. Copies of this pamphlet can be obtained rom the Deputy Master of the Mint.

Parcels up to 43 ounces gross may be sent through the post. (See page 18 of pamphlet.)

An Escort Service is provided by the Police Department for parcels of all sizes. The consignor pays for the carriage by coach or train, but the escort charges are collected by the Mint. (See page 19 of pamphlet.)

Forms for use in connection with gold sent to the Mint by post or under Police escort can be obtained on application.

The charges for the conversion of gold into coin are as follows :----

(1.) For Assaying and Refining:

A minimum charge of 6s. 9d. is made for all weights up to 27ozs.

From	30ozs. to 10	00ozs. an	addition a	at the rat	e of 1s. 6d	. for ever	ry 5ozs. l	by grades of	õozs.
"	101ozs, " 50	0ozs.	"	,,	3s.	,,	10	,,	10ozs.
,,	501ozs. ,, 1,00)0ozs.	,,	,,	3s.	,,	10	,,	20ozs.
,,	1,001ozs. ,, 1,50)0ozs.	,,	"	2s.	,,	10	,,	50ozs.
,,	1,501ozs. and uj	pwards	,,	,,	1s.	,,	10 ·	**	100ozs.
~ P			3, 75				10		

(2.) For Coining:

For Deposits under	r 500ozs. standard		 	••••	 1≟d. per oz.
For Deposits over	500ozs. standard	•••	 		 1d. per oz.

The following table illustrates the operations of these charges in cases of gold of the value of $\pounds 3$ 17s. $10\frac{1}{2}$ d. an ounce:—

	Rate	of Charge p	er oz.	A	mount of Charg	ge.	
Weight of Deposit.	Assaying and Refining.	Coining.	Total Rate.	Assaying and Refining.	Coining.	Total Charge.	Gross Value of Deposit.
ounces. 30 100 600 1,000 5,000 10,000	$ \begin{array}{c} \text{d.} \\ 3 \cdot 0 \\ 3 \cdot 0 \\ 3 \cdot 0 \\ 3 \cdot 0 \\ 1 \cdot 7 \\ 1 \cdot 4 \end{array} $	$\begin{array}{c} d. \\ 1 \cdot 5 \\ 1 \cdot 5 \\ 1 \cdot 0 \end{array}$	$\begin{array}{c} \text{d.} \\ 4.5 \\ 4.5 \\ 4.0 \\ 4.0 \\ *2.7 \\ 2.4 \end{array}$	$\begin{array}{c} \pounds & \text{s. d.} \\ 0 & 7 & 6 \\ 1 & 5 & 0 \\ 7 & 10 & 0 \\ 12 & 10 & 0 \\ 35 & 0 & 0 \\ 60 & 0 & 0 \end{array}$	$\begin{array}{cccccccccccccccccccccccccccccccccccc$	$\begin{array}{c ccccccccccccccccccccccccccccccccccc$	$\begin{array}{cccccccccccccccccccccccccccccccccccc$

GOLD ESCORT SERVICE.

Table of Rates.

From		То	Period.		Rate per Ounce.	
\$,	· · · · · · · · · · · · · · · · · · ·			d.
Mount Sir Samuel	 Perth	••••		 Monthly		5
Lawlers	 Do			 Do.		4
Do	 Kalgoorlie o	or Coolgard	ie	 Do.		3
Leonora	 Do.	do.		 Do.		2
Mount Malcolm	 Do.	do.		 Do.		2
Niagara	 Do.	do.		 Do.		2
Yerilla	 Do.	do.		 Do.		2
Menzies	 Do.	do. 🔨		 Do.		2
Paddington	 Do.	do.		 Do.		2
Kanowna	 Kalgoorlie,	Coolgardie.		 Fortnigh	tlv	1
Kalgoorlie	 Perth			 Do.		1
Coolgardie	 Do			 Do.		1
Burbanks	 Coolgardie			 Do.		01
100-Mile radius	 Coolgardie o			 Monthly		2°
Nannine	 Cue			 Do.		ĩ
Cue	 Geraldton		··· ··· ·	 Do.		1
Tauromaan	 Coolgardie			 Do.		3
Tankla and	Perth	••• ••		Fortnigh	t_{1r}	No charge
Southern Cross	 Do			 Do.		No charge

13th May, 1899.

GEO. PHILLIPS, Commissioner of Police.

Rates for carriage of gold on Government Railways :---

1			Dista	nce not	over			
	25 miles.	50 miles.	100 miles.	150 miles.	200 miles.	250 miles.	300 miles.	350 miles.
Gold dust and bullion per 100ozs	s. d. 1 0	s. d. 2 0	s. d. 3 0	s. d. 3 9	s. d. 4 6	s. d. 5 0	s. d. 5 6	s. d. 6 0

6d. per 100ozs. for every additional 50 miles.

Note.-A special reduction of 25 per cent. is made for all gold dust or bullion consigned to the Perth Mint.

To find the value per ounce of gold sent from a mine to the Mint.—Divide the standard gold by the weight before melting, and multiply the result by $\pounds 3$ 17s. $10\frac{1}{2}d$. For instance, supposing the Mint return to show :—

	Weight before m Standard gold	elting 	<i>.</i>	•••		 $47.41 \\ 38.19$	
The calculation	would be as follow	ws :—					
		4741)	$3819.0 \\ 37928$	(.8	05		
			2620 2370				
			249	— 95			

Value of 805 standard gold at £3 17s. $10\frac{1}{2}d.=$ £3 2s. 8d., which is the value of the gold as produced from the mine.

J. F. CAMPBELL, Deputy Master.

24th October, 1899.



R.W.-6133/99.

Western Australian Government Railways.

Conveyance of Ore.

IS Excellency the Governor in Executive Council has been pleased to approve of the following Revised Rates and Regulations for the conveyance of Ore over the Government Railways, to take effect as from the 1st September, 1899 :--

Page 25.—Insert Ores, gold-bearing. (See page 45.) Page 26.—Alter "quartz," to read as follows:—

20. After quartz, to read as follows :-

Quartz, gold-bearing. (See "Ores," page 45.)

C.R. $O.R_{.}$

Do.	not gold-bearing, in quantities	of		
	5 tons and upwards	• • •	В.	$\mathbf{M}.$
n	• 11 /•			

Do. in smaller quanties 1. B. Page 45.—Cancel the rates appearing under "Ores," and insert the following in lieu thereof :—

Ores,	gold-bearing		· · ·			C.R.	O.R.
Do.	not exceeding	in val	ue 2oz	s. of go	əld		
	per ton, mini	mum 4	tons p	er wag	on	В.	А.
Do.	in lesser quant	ities			• • •	1.	1.*

Do. exceeding in value 202s., and not exceeding 100zs. of gold per ton ... 1. B.

Do. exceeding in value 10 ozs., and not exceeding 25ozs. of gold per ton ... 1. 1.*

Do. exceeding in value 25 ozs., and not exceeding 40 ozs. of gold per ton \dots 2 -2 *

Do. exceeding in value 400zs. of gold per ton \dots \dots \dots 3 2

* Less 10 %.

REDUCED RATES WHEN CARRIED AT OWNER'S RISK AND UNDER SPECIAL AGREEMENT.

a. Ores not exceeding in value 2028. of gold per ton, loaded in wagons which have been loaded on the outward journey, ¹/₂d. per ton per mile. (Minimum, 5 tons per fourwheeled wagon.)

b. Ores exceeding in value 2028. of gold perton, for every additional ounce or part of an ounce, one-twentieth of a penny per ton per mile, added to the rate for ores not exceeding 2028. of gold to the ton.

c. Additional charges as under will be levied on ores exported :—

Ores not exceeding in value 10ozs, of

gold per ton ... 5s. per ton Ores exceeding in value 10ozs. of gold

per ton 10s. per ton

The Commissioner will undertake the ordinary risks of a common carrier on payment of an Insurance rate of 20 per cent. on the foregoing rates—a, b, and c.

Consignors must declare the approximate value of the ores when consigning, and produce later the return from the smelting works showing the actual value of the ore per ton—Railway charges to be adjusted accordingly.

Freight on ores consigned to Fremantle smelting works must be prepaid.

By order of the Hon. the Commissioner of Railways,

ALPIN F. THOMSON,

Under Secretary for Railways.

Railway Department,

Perth, 5th October, 1899.

TENDERS ACCEPTED.

No. 131.

Public Works Department, Perth, 26th October, 1899.

THE following list of Tenders, recently accepted, is published for general information :---

		ount.	
r Coolgardie Hospital—Male and Female Servants' Quarters	£ 117 539 509	$\overset{\mathrm{s.}}{\overset{14}{0}}$	d. 6. 0
~	er Coolgardie Hospital—Male and Female Servants'	er Coolgardie Hospital—Male and Female Servants' 539 Quarters	tibbs Picton School—Additions 117 14 ter Coolgardie Hospital—Male and Female Servants' 539 0 Quarters Quarters 539 0

By order of the Hon. the Director of Public Works,

M. E. JULL,

Under Secretary for Public Works.

TENDERS FOR PUBLIC WORKS.

Collie Coalfields.

Lockup Contract.

TENDERS will be received at this Office up to noon on Tuesday, the 31st October, 1899, for the above Contract.

They are to be addressed to "The Hon. the Director of Public Works, and marked outside, "Tender for Collie Coalfields Lockup."

Conditions of Contract, Specifications, and Drawings may be seen at this Office, and at the Court House, Bunbury, and at the Mining Registrar's Office, Collie Coalfields, on and after the 17th instant.

The lowest or any tender will not necessarily be accepted.

By order of the Hon. the Director of Public Works,

M. E. JULL, Under Secretary for Public Works.

Public Works Office, Perth, Western Australia, 11th October, 1899.

Wedgecarrup.

School and Quarters Contract.

LENDERS will be received at this Office up to noon on Tuesday, the 7th November, 1899, for the above Contract.

They are to be addressed to "The Hon. the Director of Public Works," and marked outside, "Tender for Wedgecarrup School and Quarters."

Conditions of Contract, Specifications, and Drawings may be seen at this Office; at the Post Office, Wagin; and at the P.W.A.D. Office, Albany, on and after the 24th instant.

The lowest or any tender will not necessarily be accepted.

By order of the Hon. the Director of Public Works,

M. E. JULL,

Under Secretary for Public Works.

Public Works Office, Perth, Western Australia, 19th October, 1899. Supply of 30,000 Jarrah or Karri Sleepers.

SEALED Tenders will be received by the Director of Public Works at Perth, on behalf of the Cevlon Government, up to Wednesday, 1st November, 1899, for the supply of 30,000 Jarrah or Karri Sleepers, of the following dimensions, viz. :---

1. 9ft. long by 10in. wide by 5in. deep, rectangular in form, and sawn perfectly

parallel on the two broad sides; no wane will be admitted.

- 2. The width may be $\frac{1}{2}$ in. greater, and the thickness may be $\frac{1}{4}$ in. greater; but there must be no inequality in width or thickness.
- 3. For a total number, not exceeding 10 per cent. of the whole contract, short width will be allowed to the extent of ¹/₄in., or short thickness to the extent of ¹/₈in. The remaining 90 per cent. must be of full width and thickness.
- 4. All the sleepers are to be sawn from sound and matured wood, free from shakes and large and loose knots, and are to be subject to the special approval of an Inspecting Officer, and all sleepers are to be submitted prior to shipment for the final examination of the Inspecting Officer, who must give a certificate of approval before shipment.
- 5. Delivery to be made in March or April, 1900, and the Tenderers must state price for each kind of sleepers delivered at the ship's side in Colombo Harbour at the currency of that colony, and date of delivery.
- 6. The Director of Public Works reserves to himself the right on behalf of the Government of Ceylon of rejecting, without question, any or all Tenders, and is further not bound to accept the lowest Tender.

By order of the Hon. Director of Public Works,

M. E. JULL, Under Secretary for Public Works.

{ at Perth.

BANK OF AUSTRALASIA.

HALF-YEARLY RETURN of the Aggregate Average Amount of the WEEKLY LIABILITIES and Assets of THE BANK OF AUSTRALASIA, within the Colony of Western Australia, from the 10th day of April, 1899, to the 16th day of October, 1899, inclusive.

[Published pursuant to the Royal Charter of Incorporation].

Notes in Circulation not bearing Interest	oin and Bullion £ s. d. anded Property (Bank Premises) 220,948 10 7 otes and Bills of other Banks 28,404 3 0 alances due from other Banks 15,236 13 5 alances due from other Banks 113,691 14 0 other Securities 113,691 14 0 Total Assets within the Colony

16th October, 1899.

ALEX. CHRISTIE, Manager, J. D. DOYLE, Accountant,

Police Office, Perth, 3rd October, 1899.

L ENDERS FOR POLICE SERVICE (endorsed "Tender for......", as the case may be) will be received at the Office of the Commissioner of Police until noon of MONDAY, the 20th NOVEMBER, 1899, from persons willing to contract for the performance of the following Services uring the year 1900:—

1.-OATS (Brown) for POLICE HORSES for 1900.

To be supplied and delivered, as required, at the several olice Stations named, at per bushel of 50lbs.

	· 1	
	Probable	Probable
	quantity	quantity
	required : bushels.	required : bushels.
Albany	264	Laverton 66
Bardoc	66	Lawlers 300
Beverley	132	Leonora 66
Bunbury	264	Marble Bar 200
1011 . 1 ⁻¹	100	35
	100	
D	132 200	M 100
TD 1 • 11	00	
	* 6 3	
Bulong	100	Mount Magnet 132
Busselton	132	Mount Malcolm 264
Broad Arrow	66	Mount Morgan 66
Boulder	132	Mount Wittenoom 132
Carnarvon	300	Midland Junction 66
Coolgardie	450	Nannine 264
Colliefields	66	Northampton 132
Cue	264	Northam 200
Claremont	132	Norseman 200
Day Dawn	132	Newcastle 132
Derby	300	Niagara 66
Donnybrook	66	Onslow 132
Dongara	132	Perth 1,000
Esperance Bay	300	Pinjarrah 66
Field's Find	132	Paddington 66
Fremantle	200	Peak Hill 132
Geraldton	200	Rockingham 66
Guildford	132	Roebourne 450
Gingin	132	Rothesay 132
Greenough	66	G
Greenbushes	132	G 11 G 100
(1)	00	TT' / ' TO 1 00
TT 1.	00	
8	00	Wagin 66
Jarrahdale	66	Weeloona 132
Katanning	66	Whim Creek 132
Kelmscott	66	Williams River 66
Kojonup	66	Wyndham 200
Kalgoorlie	300	York 132
Kanowna	132	Yalgoo 200
Lyons and Gascov	ne	

Lyons and Gascoyne Junction ... 132

The Oats (brown) to be of first-rate quality, and delivered the respective Police Stations at the Contractor's expense i or after the 1st January, 1900, in such quantities and at the times only at the above-named Stations as may be manded in writing by the Officer in charge of such tations, and to be subject to approval on delivery.

The Government does not bind itself to take from the ontractor the whole quantity tendered to be supplied, iless demanded in writing as above.

2.—CHAFF for POLICE HORSES for 1900.

Good Sown Wheat or Oat Hay, to be supplied and livered at the several Police Stations named, at per ton 2.240lbs.

		Probable quantity required : tons.		Probable quantity required : tons.
Albany		10	Beverley	 6
Bardoc		3	Bunbury	 10
4				

The Government does not bind itself to accept the lowest or any tender for any of the above-named rvices, and reserves to itself the right of accepting a portion of the tender.

The whole of the supplies to be of unexceptionable quality, and subject to approval on delivery.

No transfer of any Contract will be permitted without the previous consent of the Government.

Empty bags and packages may be obtained by Contractors, or their agents, upon application to the Officers charge of the Stations for which they have Contracts, but the Government will not be responsible for or adertake to return empties.

Each Tender must bear the bona fide signatures of two responsible and approved sureties, who will be required be bound for the due performance of the Contract under a penalty of about one-fourth of the estimated sum be paid under each Contract. Parties are requested to be careful in drawing up their Tenders, which should in strict conformity with this Notice.

Forms of Tender may be had on application at the various Police Stations throughout the Colony, and no ender will be entertained unless rendered on the prescribed form. It is not necessary to forward *duplicate* inders; one tender form properly filled up and witnessed, both as regards the Contractor and his sureties, ill suffice.

GEO. PHILLIPS, Commissioner of Police.

2.—CHAFF	\mathbf{for}	POLICE	${\rm HORSES-} continued.$
		Probable	Pre

		antity				intity
		uired :			reat	ured :
		ons.				ons,
Black Flag		 6	Leonora	•••		3
Bridgetown		 6	Marble Bar			9
Broome		 9	Menzies			18
Broomehill		 3	Mingenew			9
Bulong		 6	7 7 11			6
Busselton		 6	Mount Barke			6
Broad Arrow	•••	 3	Mount Magne	et		6
Boulder		 6	Mount Malcol	m		12
Carnarvon		 12	Mount Morga	n		3
Coolgardie		 20	Mount Witten	100m		6
Colliefields		 3	Midland June	tion		3
Cue		 12	Moora			6
Claremont		 6	Nannine			12
Day Dawn		 6	Niagara	•••		3
Derby		 15	Northampton			6
Dongara		 9	37 13	•••		9
Donnybrook		 3	Norseman			9
Esperance Ba	y	 12	Newcastle			6
	•	 6	Onslow			6
Fremantle		 9	Perth	• • •		45
Geraldton		 9	Pinjarrah	• • • •		3
Guildford		 6	Pilbarra			9
Gingin		 6	Paddington			3
0 1		 3	Peak Hill			6
Greenbushes		 6	Rockingham			3
Gullewa		 3				21
Hamelin		 3	Rothesay			6
Jarrahdale		 3	Southern Cro	ss		6
Katanning		 3	Subiaco			3
Kojonup		 3	Victoria Parl	τ		3
Kaľgoorlie		 15	Wagin			3
Kanowna		 6	Whim Creek			6
TT 7 1/		 3				6
- 1		15	Williams Rive			3
	Jascoy		777 33			9
Junction		 6	37 3			6
Laverton		 3	Nr. 1			9
		 -	- -			

The Chaff to be of first-rate quality, and delivered at the respective Police Stations at the Contractor's expense on or after the 1st January, 1900, in such quantities and at such times only at the above-named Stations as may be demanded in writing by the Officer in charge of such Stations, and to be subject to approval on delivery.

The Government does not bind itself to take from the Contractor the whole quantity tendered to be supplied, unless demanded in writing as above.

3.—For the Supply of Bedding to the above Stations and (with the exception of the Perth and Fremantle Stations) the removal of the Manure therefrom.

4.—For Shoeing Police Horses at the above Stations.

Tenders to state the rate per set and for removes.

The shoeing to be performed to the satisfaction of the Officer in charge, and in accordance with specified conditions.

Probable

Education Department, Perth, 18th October, 1899.

THE following appointments have been, temporarily and provisionally, made in the above Department, His Excellency the Governor in Executive Council :-

File.	Name.	Classification.	Office.	School.	Date.
5 5 5 0 0 0 4 5 5 7 0 4 1 7 5 0 0 1 7 2 2 5 5 1 7 5 1 7 5 5 5 5 1 7 5 5 5 5 5 5 5	Smith, Martha McDowall, Daisy Braddock, Roma Armstrong, Andrew C Armstrong, Jane Cook, Louisa R Harms, Sara Smith, Ellen G Shaw, Alice Viney, Isabella May Viney, Isabella May Reymond, Bertha C. A McLean, Charles F Brown, Thomas J Foley, Julia Rogers, Annie M Burgess, Frances H Dusting, Clarinda	C 1 prov. C 1 prov. C 1 C 1	Relieving Assistant Monitor (half-time) Assistant Head Teacher Sewing Mistress Assistant (temporary) Sewing Mistress and Monitress Assistant on supply Monitress Monitress Fourth Class Pupil Teacher Head Teacher Head Teacher Assistant Head Teacher Head Teacher Head Teacher on probation Head Teacher Head Teacher	Woodville Coolgardie Kalgoorlie Infants' Northampton Do Woodville Waterous Mill Esperance Boulder Infants' Subiaco Mogumber Coolingup Boulder Geraldton Burbanks Menzies	October 1 September 28 October 4 September 28 September 28 September 28 October 1 October 3 September 25 October 1 October 9 October 1

CYRIL JACKSON,

Inspector General of Schools.

E. ³¹³¹/₉₈.

Education Department.

Perth, 21st October, 1899. IS Excellency the Governor in Executive Council has been pleased to appoint the following to the Coolgardie Committee of School Management :---

> Mrs. CHESTON, Mrs. WATKINS, Professor Nicholas. CYRIL JACKSON,

> > Inspector General of Schools.

Geological Survey Office, Perth.

515 512 N Sale at this Office the Reports and other Publications of the Geological Survey.

Catalogue on application.

A. GIBB MAITLAND, Government Geologist.

14th September, 1898.

Government Labour Registry Office.

MPLOYERS of labour are hereby informed that there is registered at the Office of the Inspector of Charitable Institutions, Perth, a list of persons in need of work.

The list includes---

Farm Labourers,	
Bushmen,	1
General Labourers,	
Handy Men,	

Carpenters, Sawyers, Cooks, etc., etc.

Contractors and others in need of such, or any other description of labour, please communicate with the undersigned.

> JAMES LONGMORE, Superintendent of Public Charities, etc.

NOTICE.

ROTTNEST SALT.

O.R. Sale, at Government Stores, North F mantle :-

Fine Salt, in quantities not less than 1 ton, £3 per (bags included).

Crude Salt, in quantities not less than 1 ton, £1 per ton (bags included).

Applications should be made to the undersigned.

By order of the Right Hon. the Colonial Treasur

CARLTON R. PETHER,

Government Storekeeper

Government Stores Department, North Fremantle, 17th October, 1898.

NOTICE.

Supply of Telephone and Telegraph Poles i Year ending 30th June, 1900.

General Post Office, Perth, 20th October, 1899

TO satisfactory Tenders having been receiv fresh Tenders will be received at this Of fresh Tenders will be received at this Of up to noon on Monday, 13th November, 1899, the above Contract.

They are to be addressed to the Postmas General and General Superintendent of Telegrap and marked outside "Tender for Supply of Jan Telegraph and Telephone Poles.'

Conditions of contract and specifications may seen at this Office.

The lowest or any tender not necessarily accept

R. A. SHOLL, Postmaster General and General Superintendent of Telegraphs

General Post Office, Perth, 13th September, 1899.

LENDERS (endorsed "Tender for las the case may be Mail") will be received at this Office until noon on Saturday, 25th November, 1899, for the conveyance of the undermentioned Mails, for one, two, or three years :--

CENTRAL AND EASTERN DISTRICTS.

1. Perth-Suburban Delivery.

To supply saddle horses, three times a day, for the delivery of correspondence by Letter Carriers in the Suburbs of the City.

2. Perth-Clearance of Letter Receivers.

To supply covered vehicles, with drivers, when re-quired, for the clearance of the Letter Receivers throughout the City.

3. Perth-Late Clearance, etc.

To convey mails between the Perth Railway Station and the General Post Office, and to clear all Pillar Receivers in the City at 11 p.m., earlier or later, if required.

4. Perth-Victoria Park.

Between the General Post Office and the Post Office, Victoria Park, twice daily, in a spring vehicle.

5. Canning-Railway Station.

From the Post Office at the Canning to the Railway Station, and *vice versa*, twice daily, on horseback.

6. Kellerberrin-Mangowine.

Between the Post Office at Kellerberrin and Mangowine, once a fortnight, on horseback.

7. Newcastle-Railway Station.

Between the Newcastle Post Office and Railway Station, as often as required, in a spring vehicle.

8. Northam-Newcastle.

Between the Post Office at Northam and the Post Office at Newcastle, via Irishtown, Bardeen, and Bucklands, Wongamine, and Newnyle, once a week, on horseback.

 $9. \ Northam-Badbatting-Dowerin.$

From Northam to Badbatting and Dowerin, via Slaters, Goomalling, F. T. Rose's, the Quelquelling Road, calling at Mongalin and the homesteads of Messrs. Carroll, Enright, Martin, D. T. Morrell, J. Watson, H. Watson, jun., J. Morris's, H. J. Leeder, J. Eaton, W. Eaton, and Jas. Forward's, and vice versa, once a week, in a spring vehicle. The mails to be con-veved beyond Goomalling on horseback veyed beyond Goomalling on horseback.

10. Northam-Yarramony.

From the Post Office at Northam to Yarramony, and vice versa, once a week, by spring vehicle, calling at the various homesteads for the receipt and delivery of correspondence.

11. Subiaco Delivery.

To supply one suitable horse, daily, for the delivery of correspondence at Subiaco.

12. Swan Post Office-A. D. Harper.

Between Swan Post Office and A. D. Harper's home-stead (Bullsbrook), via Warbrook, calling at the various homesteads for the receipt and delivery of correspondence, once a week, on horseback.

13. Subjaco-Railway Station.

Between the Post Office, Subiaco, and the Railway Station, as often as required, in a spring vehicle.

14. York-Mt. Caroline.

From York to Mt. Caroline, via Malebelling, and Youndegin, returning to York, via Mt. Stirling, Caroling, Dangin, and Greenhills, once a week, on horseback.

15. York-Homesteads.

From the Post Office, York, to Messrs. Lodge and White's homestead (Yangedine), via White and Cole's (Mackie), Jessie Scott's (Glenroe), Robert Scott's, and E. Parker's (Northbourne), returning via James Draper's (Westbourne), Mrs. Negus, and Mackie's, for the purpose of receiving and delivering correspondence, once a week, on horseback.

SOUTHERN CROSS AND COOLGARDIE DISTRICTS.

16. Boulder-Railway Station.

Between the Post Office, Boulder, and the Railway Station, as often as required, in a spring vehicle.

17. Bulong-Kurnalpi.

Between the Post Office, Bulong, and the Post Office, Kurnalpi, via Taurus and Jubilee, once a week, in a spring vehicle.

18. Bulong-Kalgoorlie.

Between the Post Office, Bulong, and the Post Office, Kalgoorlie, via Ballagundi, daily, in a spring vehicle. 19. Coolgardie-Londonderry.

Between the Post Office, Coolgardie, and the Post Office, Londonderry, via Burbanks, daily, in a spring vehicle.

20. Kanowna-Railway Station.

Between the Post Office, Kanowna, and the Railway Station, as often as required, in a spring vehicle.

21. Kalgoorlie and Boulder Newspapers.

To supply a suitable horse and vehicle, one day in each week, for the delivery of newspapers at Kalgoorlie and Boulder.

22. Laverton-Mt. Weld.

Between the Post Office, Laverton, and Mt. Weld, via Euro, once a week, in a spring vehicle.

23. Mt. Malcolm-Mertondale.

Between the Post Office at Mt. Malcolm and Mertondale. via East Lynne, twice a week, in a spring vehicle.

24. Murrin-Murrin-Australia United.

Between the Post Office at Murrin-Murrin and Australia United, once a week, on horseback.

25. Paddington-Railway Station.

Between the Paddington Post Office and the Railway Station, daily, or as often as required, in a spring vehicle.

26. Niagara-Kookynie.

Between the Post Office at Niagara and Kookynie. three times a week, in a spring vehicle.

27. Southern Cross-Railway Station,

Between the Post Office, Southern Cross, and the Railway Station, as often as required, in a spring vehicle.

27A. Southern Cross-Hope's Hill.

Between the Post Office at Southern Cross and Hope's Hill, daily, on horseback.

MURCHISON DISTRICT.

28. Austin-Mainland.

Between the Post Office at Austin and the Mainland, twice a week, on horseback.

29. Lawlers-Lake Darlôt.

Between Lawlers and Lake Darlôt, once a week, in a spring vehicle.

30. Mt. Sir Samuel-Lake Way.

Between Mt. Sir Samuel and Lake Way, via Kathleen Valley, Mt. Pascoe, once a fortnight, in a spring vehicle.

31. Mingenew-Field's Find.

Between Mingenew and Field's Find, via Rothesay and places en route, once a week, in a spring vehicle.

32. Mt. Magnet-Lawlers.

Between the Post Office at Mt. Magnet and Lawlers, once a week, in a spring vehicle.

33. Mt. Magnet-Jones' Well.

Between the Post Office, Mt. Magnet, and Jones Well, daily, by horseback, vehicle, or bicycle.

34. Waldeck's-Paynesville.

Between Waldeck's Station and Paynesville, or vice versa, once a week, on horseback.

35. Yalgoo-Melville.

Between the Post Office at Yalgoo and the Post Office at Melville, via Karlaminda, twice a week, in a spring vehicle.

NORTHERN DISTRICT.

36. Cossack-Wharf Landing.

Between the Cossack Wharf Landing, Tram Shed, and Post Office, as often as required.

37. Derby-Lilmooloora Police Camp.

From Derby to Lilmooloora Police Camp, via Meda River Station, Balmanurgura Station and Lennard River Station, returning by the same route to the Meda River Station; thence via Rarawell Station to Abogoonio Station, and thence to Derby via Rarawell and Meda River Station, once a month, on horseback.

38. Derby-Fitzroy.

From Derby to Fitzroy Telegraph Station up the Fitzroy River, via all stations, and vice versa, once a fortnight, on horseback.

 $39. \ Geraldton-Railway \ Station.$

Between the Post Office, Geraldton, and the Railway Station, also the Jetty, as often as required, in a spring vehicle.

40. Northampton-Homesteads.

From the Post Office at Northampton to the Homestead of Mr. T. Drage, and thence to Mr. A. J. Ogilvie's, returning to Northampton, via Messrs. Thomas and Linton's, for the present following the existing route, and calling at the various Homesteads *en route*, once a fortnight, on horseback.

41. Onslow-Ashburton.

From the Post Office at Onslow to Ashburton Downs (Bresnahan's), via Minderoo, McRae and Harper's, Uaroo, H. Higham's, and Hooley and New Homesteads, Hardy Junction, and Mount Mortimer Goldfields, twice a month, in a spring vehicle.

42. Onslow-Fortescue.

Between the Post Office, Onslow, and the Post Office at Fortescue, *via* Burt Bros., Peedamulla, Yarraloola, Mardie, and Redhill, once a fortnight, in a spring vehicle.

43. Onslow-Lefroy's.

From Onslow to Lefroy's, via homesteads of Minderoo, Yananey, Yanrey, Towera, Wogoola, Winning Pool Telegraph Station, Lyndon to Yanyeareddy (Lefroy's); thence to Onslow, via Mansfield's, Lyndon, Towera, Winning Pool Telegraph Station, Wogoola, Yanrey, Yananey, and Minderoo, twice a month, in a spring vehicle.

44. Roebourne-Fortescue.

From the Post Office at Roebourne to the Post Office at Fortescue, and *vice versa*, *via* the Nicol Mines and the Cheritta, Karratha, and Balmoral Stations, once a fortnight, in a spring vehicle.

45. Roebourne-Tableland.

From the Post Office at Roebourne to Tableland, and vice versa, via Cooyapooya, Millstream, Middle Creek, Tambray Springs, and Mt. Florence, once a fortnight, on horseback.

45A. Sharks Bay-Hamelin Pool.

Between Sharks Bay and Hamelin Pool, once every two months, in a cutter.

Southern and South-Western Districts.

46. Albany-Railway Station.

From the Post Office, Albany, to the Railway Station and vice versa; also for the conveyance of all mails from the Post Office to the steam iaunch lying at (a) the Town Jetty, and vice versa, and (b) the Jetty known as the Land Company's, and vice versa, as often as required, in a spring vehicle.

47. Albany-Affleck's.

From the Post Office at Albany, via Perth Road, to Brookman's, Balston's, Vincent's, Drew's, Beunett's, Greenwood's, Blaxland's, Government School, Bailey Townsley's, Newman's, *Ah Sam's, *Horner's, *Brown's, *Patterson's, *J. Bradley's, *P. Bradley's, *Stone's, *Sharpe's, and *Granahan's, Gibb's, Kelly's, King River Crossing, and Affleck's, returning via the same places, twice a week, on horseback or in a spring vchicle. Note...*On outward journey only.

48. Balingup-Warren.

From Balingup to Warren (Brockman's), via Brooklands, Ferndale, The Junction, Dudenalup, Tanganerup, and Lower Blackwood Bridge, and vice versa, once a week, on horseback.

49. Busselton-Darradup.

From the Post Office at Busselton to Lower Blackwood, thence to Darradup, and *vice versa*, once a week, on horseback.

50. Bridgetown-Balbarrup.

Between the Post Office, Bridgetown, and Balbarrup on horseback, or in a spring vehicle, twice a week.

51. Donnybrook-Mrs. Nunn's.

Between the Post Office, Preston, and the homestead of Mrs. Nunn, via Mr. Fisher's residence, calling at the various homesteads *en route*, twice a week, on horseback.

52. Donnybrook-Thompson's Brook.

Between the Post Office, Preston, and Thompson's Brook, calling at the various homesteads, once a week, on horseback. [For particulars, apply at the Donnybrook Post Office.]

53. Jarrahdale-Mundijong.

Between the Post Office at Jarrahdale and Mundijor daily, on horseback.

54. Katanning-Cronin's.

From Katanning to Cronin's, via the homesteads Messrs. Andrews, Hynes, Maley, Haddleton, and Carls returning via Harvey's, Patterson's, Crane's, a Bradbury's to Haddleton's; thence via Higgir Stewart's, Smith's, Day's, and Andrew's, to Katanni once a week, on horseback.

55. L ckeville-Main Road.

From the Post Office at Lockeville to the Main Ros and vice versa, daily, on horseback.

56. Pinjurrah-Scott's.

Between the Post Office, Pinjarrah, and the houstead of Mr. T. H. Scott, and for the receipt and delive of correspondence at the various places *en route*, tw a week, on horseback.

57. Pinjarrah-Railway Station.

Between the Post Office at Pinjarrah and the Ri way Station, as often as required, in a spring vehicle 58. *Pinjarrah-Kennedy*'s.

From the Post Office at Pinjarrah to Kenned homestead (Glenish), via Pinjarrah Park, Pearson Riche's, Salter's, Marinup, Tuckey's, Burnside's, a

Farmer's, and vice versa, once a week, on horseback.

59. Pingelly-Mou ambine. Between Pingelly and Mourambine, daily, calling the various homesteads on prescribed mail route deliver and receive letters and newspapers, on hor

back. 60. Serpentine-Lowlands.

From the Post Office at Serpentine to Mr. A. Richardson's (Lowlands), and vice versa, three times week, calling at the various homesteads en route, horseback.

61. Serpentine-Railway Station.

Between the Post Office, Sorpentine, and the Railv Station, daily, in a spring vehicle.

62. Upper Capel-J. Moore's.

From the Upper Capel Railway Siding to the horstead of J. Moore, via Castle's and Rvalls', return via T. L. Moore's, Brazier's, and Wright's, once week, on horseback.

63. Wagin-Eastward.

From the Post Office at Wagin Eastward, Cowcher's Cattle Station, Kersley's, Cronin's, Cr dock's, and Spanswick's, and thence to Wagin, visit the settlers *en route*, to receive and deliver correspoence, once a week, on horseback.

Every tender must be accompanied by a sketch the route, as provided for on the Tender Form.

The arrival and departure of Mails will be subj to instructions from the Postmaster General, a liable to alterations at any time during the year.

Every tender must bear the $bon\hat{a}$ fide signatur duly witnessed, of the tenderer and of two responsi persons willing to become bound for the due ful ment of the Contract, in a sum not exceeding 1 gross amount of the Contract for the whole periover which it extends.

Every tender must be accompanied by the write consent, duly witnessed, of persons proposed bondsmen, as hereinbefore provided, to execute 1 bonds as aforesaid for the due performance of Contract, in the event of such tender being accept

The Government reserves the right of terminat the Contract at any time by giving one mont notice to the Contractor.

Special forms of Tender, with conditions attach may be obtained on application to the various Pc masters, and at the General Post Office, Perth; s no tender will be entertained unless rendered the prescribed form.

The Government does not bind itself to accept lowest or any tender.

R. A. SHOLL, Postmaster General and General Superintendent of Telegraphs

Appointment. (35 Vict., No. 3.)

IS Honour the Chief Justice has been pleased to appoint ARTHUR S. BAILLIEU. of Melbourne, in the Colony of Victoria, Esquire, a Commissioner to administer Oaths and to take and receive Affidavits, Declarations, &c., within the Colony of Victoria, to be used in the Supreme Court of Western Australia; also to take acknowledgments of Deeds executed by Married Women within the Colony of Victoria.

F. A. MOSELEY, Registrar Supreme Court.

Supreme Court Office,

Perth, 19th October, 1899.

Appointment. (35th Viet., No. 3.)

NOTICE is hereby given that the name of H. B. CATHCART, of Melbourne, in the Colony of Victoria, Solicitor, who was on the twenty-third day of August, 1898, appointed a Commissioner to administer Oaths, and to take and receive Affidavits, Declarations, etc., and also to take acknowledgments of Deeds executed by Married Women within the said Colony of Victoria for use in the Supreme Court of Western Australia, has been expunged from the List of Commissioners.

> F. A. MOSELEY, Registrar Supreme Court.

Supreme Court Office, Perth, 24th October, 1899.

NOTICE.

The Newspaper Libel and Registration Act, 1884.

T is hereby notified that non-compliance with the provisions of Sections 9 and 10 of the above Act, relating to Annual Returns, renders Printers and Publishers liable to a penalty not exceeding Twenty-five pounds.

Failure in observing the requirements of these Sections will in future be followed by prosecution.

F. A. MOSELEY,

Registrar Supreme Court.

Supreme Court Office, Perth, 19th January, 1897.

Eucla.

Jetty and Tramway.

Leasing for a Period of 12 Months, from 24th November, 1899.

TENDERS will be received at this Office up to noon on Tuesday, the 14th November, 1899, for the above Contract.

They are to be addressed to "The Collector of Customs," and marked outside "Tender for Leasing Eucla Jetty and Tramway."

Conditions of Lease may be seen at this Office, and at the Telegraph Station, Eucla, where local tenders will also be received up to noon on the same date.

The lowest or any tender will not necessarily be accepted.

By order of the Hon. Colonial Treasurer,

CLAYTON T. MASON,

Collector of Customs.

Custom House, Fremantle, 20th September, 1899.

Carnarvon.

New Jetty and Tramway.

Leasing Contract for period of 12 months from 16th January, 1900.

TENDERS will be received at this Office up to noon on Tuesday, the 19th December, 1899, for the above Contract.

They are to be addressed to "The Collector of Customs," and marked outside, "Tender for Leasing Carnarvon New Jetty and Tramway for 1900."

Conditions of Lease may be seen at this Office, and at the Office of the Resident Magistrate, Carnarvon, where local tenders will also be received up to noon on the same date.

The highest or any tender will not necessarily be accepted.

By order of the Hon. Colonial Treasurer, CLAYTON T. MASON,

Collector of Customs.

Custom House, Fremantle, W.A., 25th October, 1899.

Derby.

Jetty and Tramway (including Cattle Yards and Race.)

Leasing Contract for period of 12 months from 5th January, 1900.

TENDERS will be received at this Office until noon on Tuesday, the 12th December, 1899, for the above Contract.

They are to be addressed to "The Collector of Customs," and marked outside, "Tender for Leasing Derby Jetty and Tramway for period of 12 months."

Conditions of Lease may be seen at this Office, and at the Office of the Resident Magistrate, Derby, where local tenders will also be received up to noon on the same date.

The highest or any tender will not necessarily be accepted.

By order of the Hon. Colonial Treasurer,

CLAYTON T. MASON,

Collector of Customs.

Custom House, Fremantle, W.A., 25th October, 1899.

Metropolitan Waterworks Board.

DURSUANT to Section 48 of "The Waterworks Act, 1889" (53 Vict., No. 13), and "The Metropolitan Waterworks Act, 1896" (60 Vict., No. 19), the Metropolitan Waterworks Board does hereby give notice that Mains have been laid in the following streets in the City of Perth:---

Item 86.--Wright Street, from Lincoln Street $5\frac{1}{2}$ chains in a Northerly direction.

Item 87.—Jewell Street, from Kensington Street to railway line.

Item 88.—Kennedy Street, from Jewell Street 7 chains in an Easterly direction.

Item 89.—Belvidere Street, from Jewell Street 5 chains in an Easterly direction.

And the said Board is prepared to distribute a constant supply of water therefrom to the lands and premises situated in such streets.

Dated at Perth, this 25th day of October, 1899.

By order,

R. H. NEWMAN,

Acting Secretary.

DEPARTMENT OF LAND TITLES.

Transfer of Land Act, 1893, and the Real $\frac{206}{99}$ Property Limitations Act. 1878.

TAKE NOTICE that George William Barnard of Busselton merchant has made application to be registered as the proprietor of an estate in fee simple in possession in the following parcel of land situate in the Sussex District and being

Portion of Sussex Location 5 (containing 2 acres 3 roods 5 perches).

Bounded by lines starting from a point on the South side of the main road from Busselton to Quindalup situate 21 chains $58\frac{3}{10}$ links West from the intersection of said road with West Street and extending Westward along the South with west street and extending westward along the order in a side of said main road for 2 chains 30_{10}^{-3} links thence in a South-Easterly direction for 12 chains 74_{10}^{-3} links thence in a North-Easterly direction for 2 chains 10_{10}^{-3} links thence in a North-Westerly direction for 12 chains 55_{10}^{-9} links to the starting point.

The land is more particularly defined as Lot 13 on plan 1715 deposited in the Land Titles' Office.

AND FURTHER TAKE NOTICE that all persons other than the applicant claiming to have any estate right title or interest in the above parcel of land ARE HEREBY REQUIRED to lodge in this Office on or before the 30th day of December next a *caveat* forbidding the same from being brought under the operation of the Act.

ALFRED E. BURT, Registrar of Titles.

Land Titles' Office, Perth, ? 18th October, 1899.

Parker & Parker, Perth, Applicant's Solicitors.

*#7 Transfer of Land Act, 1893, Section 222, and the Real Property Limitations Act, 1878.

TAKE NOTICE that Eliza Mason of Cannington widow has made application to be registered as the proprietor of an estate in fee simple in possession in the following parcel of land situate in the Canning District and being

Portion of Canning Location 105 (containing about 3 roods 29 perches)

Being so much of the above location as lies between the Southern side of the Perth-Albany Road and the North-East boundaries of Canning Locations 20A and 20 and being a portion of the land comprised in Certificate' of Title registered in Volume CIV. Folio 69.

AND FURTHER TAKE NOTICE that all persons other than the applicant claiming to have any estate right title or interest in the above parcel of land ARE HEREBY REQUIRED to lodge in this Office on or before the 7th day of December next a *careat* forbidding registration of the said Eliza Mason as proprietor thereof.

ALFRED E. BURT. Registrar of Titles.

Land Titles' Office, Perth,) 26th October, 1899.

Stone & Burt, Perth, Applicant's Solicitors.

Transfer of Land Act, 1893, Secs. 121 447 and 122.

TAKE NOTICE that Maitland Brown of Geraldton and George Paylon of Porthe work L George Parker of Perth gentlemen the proprietors of Mortgage No. ³/₂⁹ to secure the sum of one hundred and fifty pounds and interest have made application to the Commissioner of Titles for a foreclosure order against Clara Mary Howard of Leederville married woman the registered proprietor of the hereinafter described land and that by direction of the said Commissioner I hereby offer for sale the following parcels of land viz. :-

Lots 19 and 20 of Sub-divisions 36 and 37 of Perthshire Location Ac

Plan deposited No. 1149 together with a right of carriage way over the several roads and streets delineated and coloured brown on said plan

Registered Volume CVI, Folio 121.

AND FURTHER TAKE NOTICE that after the 31st day of October next I shall issue to the said Mortgagees an order for foreclosure unless in the interval a sufficient sum has been obtained by the sale of the land to satisfy the principal and interest moneys secured and all expenses incurred in and about such sale and proceedings.

The amount due in respect of principal and interest and all expenses incurred was on the 20th day of September 1899 £191 3s. 2d.

Dated at the Land Titles' Office, Perth, this 20th day of September, 1899.

> ALFRED E. BURT, Registrar of Titles.

Parker & Parker, Perth, Applicants' Solicitors.

$\frac{3}{9} \frac{5}{9} \frac{9}{9}$ Transfer of Land Act, 1893.

Wick in the Wellington District farmer has made application to be registered as the proprietor of an estate in fee simple in possession in the following parcel of land situate in the Wellington District and being

Lots 19 20 and part of Lot 17 (Mornington Road) of Wellington Location 1 (containing in the aggregate 249_{4}^{3} acres.)

Bounded on the North by 62 chains 58 links of Mornington Road

On the East by the West boundaries of Lots 22 and 20 (Ommaney Road) measuring together 41 chains $20\frac{1}{10}$ links On the South by the North boundaries of Lots 5 and 7 (Cowley Road) and part of the North boundary of Lot 3

(Cowley Road) measuring together 62 chains 57 links and

On the West by the other portion of Lot 17 (Mornington Road) measuring 41 chains $2J_{10}^{n}$ links.

The land is more particularly defined on diagram 1030 deposited in the Land Titles' Office.

AND FURTHER TAKE NOTICE that all persons other than the applicant claiming to have any estate right title or interest in the above parcel of land ARE HEREBY REQUIRED to lodge in this Office on or before the 31st day of October next a caveat forbidding the same from being brought under the operation of the Act.

ALFRED E. BURT,

Registrar of Titles.

Land Titles' Office, Perth,) 20th September, 1899.

Stanley, Money, & Walker, Bunbury, Applicant's Solicitors.

Transfer of Land Act, 1893. 360

TAKE NOTICE that Thomas Adrian Piggott of Brunswick I farmer has made application to be registered as the proprietor of an estate in fee simple in possession in the following parcel of land situate in the Wellington District and being :

Portion of Wellington Location 21 (containing 318 acres 3 roods 31 perches).

Bounded on the North by a boundary of Location 42 measuring 60 chains 24½ links

On the West by 53 chains 37! links of another boundary of Location 42

On the South by the North boundary of the other portion of Location 21 measuring 38 chains 83 links and 21 chains 464 links

And on the East by 50 chains 981 links of the West boundary of Location 48.

The land is more particularly defined on Plan 2124 deposited in the Land Titles' Office.

AND FURTHER TAKE NOTICE that all persons other than the applicant claiming to have any estate right title or interest in the above parcel of land ARE HEREBY REQUIRED to lodge in this Office on or before the 31st day of October next a caveat forbidding the same from being brought under the operation of the Act.

ALFRED E. BURT, Registrar of Titles.

Land Titles' Office, Perth, ¿ 20th September, 1899.

Stanley, Money, & Walker, Bunbury, Applicant's Solicitors.

$\frac{3}{\sigma 9} \frac{8}{\sigma 9}$ Transfer of Land Act, 1893.

TAKE NOTICE that Mary Fanny Crogau of Perth widow has made application to be registered as the proprietor as executrix of the will of Edward Crogan late of Perth boat owner deceased of an estate in fee simple in possession in the following parcels of land situate in the City of Perth and being

Perth Town Lots W 53 and W 54 (containing together 1 acre 1 rood 32 perches)

Bounded on the North-East by 3 chains $\frac{a}{10}$ link of Newcastle Street

On the South-West by 3 chains $\frac{6}{10}$ link of Short Street

On the South-East and North-West by lots W 52 and W 55 measuring respectively 4 chains $99\frac{3}{10}$ links and 4 chains $99\frac{3}{10}$ links

Bounded on the inner part by a drain reserve

The land is more particularly defined on Diagram 1081 deposited in the Land Titles' Office.

AND FURTHER TAKE NOTICE that all persons other than the applicant claiming to have any estate right title or interest in the above parcels of land ARE HEREBY REQUIRED to lodge in this Office on or before the 31st day of October next a caveat forbidding the same from being brought under the operation of the Act.

ALFRED E. BURT,

Registrar of Titles.

Land Titles' Office, Perth, 5th October, 1899.

Parker & Parker, Perth. Applicant's Solicitors.

 $\frac{c_{0,0}}{98}$ Transfer of Land Act, 1893.

TAKE NOTICE that John Maxwell Ferguson of Fremantle merchant has made application to be registered as the proprietor of an estate in fee simple in possession in the following parcels of land

(a) York Town Lots 117, 118, and 119 (containing in the aggregate 3 acres)

Bounded on the North by the South boundary of Lot 116 measuring 6 chains

On the East by 5 chains 1 link of Newcastle Street

On the South by 6 chains of Lincoln Street, and

On the West by a line parallel and equal to the East boundary.

(b) Geraldton Town Lot 30 (containing 3 roods $4\frac{1}{2}$ perches)

Bounded on the South by 3 chains 11 links of Sandford Street

On the West by 3 chains 68! links of Fitzgerald Street On the North by 1 chain 55! links of the South boundary

of Lot 19 and

On the *Bast* by the West boundary of Lot 31 measuring 3 chains 34 links.

(c) Part of Avon Location V (containing 1 acre 2 roods and $\frac{s}{10}$ perch)

Bounded on the South-East by 2 chains 25 links of a public street starting from a point 8 chains 37 links from the South-West corner of Location V and extending North-East

On the South-West by a North-West line 6 chains $68\frac{8}{10}$ links in length running to a point on Horley Street situate 8 chains $46\frac{5}{2}$ links from the South-West boundary of Location V

On the North-West by 2 chains 25 links of Horley Street and

On the North-East by a line parallel and equal to the South-West boundary.

The land is more particularly defined on Diagram 1094 deposited in the Land Titles' Office.

AND FUETHER TAKE NOTICE that all persons other than the applicant claiming to have any estate right title or interest in the above parcels of land ARE HEREEV REQUIRED to lodge in this Office on or before the 31st day of October next a caveat forbidding the same from being brought under the operation of the Act.

ALFRED E. BURT,

Registrar of Titles.

Land Titles' Office, Perth, 27th September, 1899.

Kidson & Gawler, Fremantle, Applicant's Solicitors.

Transfer of Land Act, 1893, Secs. 121 and 122.

TAKE NOTICE that Tolley and Company Limited of Fremantle wine and spirit merchants the proprietors of Mortgage No. $\frac{4}{5}$ to secure the sum of £1347 14s. 6d. and further advances not to exceed in all £1500 and interest have made application to the Commissioner of Titles for a foreclosure order against Robin Frances Speight formerly Robin Frances Robson of Menzies hotelkeeper the registered proprietor of the hereinafter described land and that by direction of the said Commissioner I hereby offer for sale the following parcel of land viz.:—

Menzies Town Lot 28 as the same is registered in Volume LXXVII. Folio 200.

AND FURTHER TAKE NOTICE that after the 31st day of October next I shall issue to the said Mortgagee an order for foreclosure unless in the interval a sufficient sum has been obtained by the sale of the land to satisfy the principal and interest moneys secured and all expenses incurred in and about such sale and proceedings.

The amount due in respect of principal and interest and all expenses incurred was on the 19th day of September 1899 £1527 10s.

Dated at the Titles' Office Perth this 20th day of September 1899.

ALFRED E. BURT, Registrar of Titles.

Kidson and Gawler, Fremantle, Applicant's Solicitors.

++5Transfer of Land Act, 1893, Section 121and 122.

TAKE NOTICE that Tolley and Company Limited of Fremantle Merchants the proprietors of mortgage dated 21st day of February 1896 on Permit No. $\frac{2}{60}$ to secure the sum of £700 and further advances not to exceed in all £1200 and interest has made application to the Commissioner of Titles for a foreclosure order against Rowland Hill Macdonald of Londonderry publican the registered proprietor of the herinafter described land and that by direction of the said Commissioner I hereby offer for sale the following parcel of land viz :--

Londonderry Town Lot 17

As the same is registered in Volume LXXXVIII. Folio 163.

AND FURTHER TAKE NOTICE that after the 31st day of October next I shall issue to the said Mortgagee an order for foreclosure unless in the interval a sufficient sum has been obtained by the sale of the land to satisfy the principal and interest moneys secured and all expenses incurred in and about such sale and proceedings.

The amount due in respect of principal and interest and all expenses incurred was on the 16th day of September 1899 £1393 6s. 8d.

Dated at the Titles Office, Perth, this 20th day of September, 1899.

ALFRED E. BURT, Registrar of Titles.

Kidson & Gawler, Fremantle, Applicant's Solicitors.

947 Transfer of Land Act, 1893, Sec. 75.

N OTICE is hereby given that pursuant to the direction of the Commissioner of Titles in this behalf it is intended on the Fourth day of November next to issue to William Gore of Serpentine Master Mariner a Special Certificate of Title to the land described below the duplicate Certificate having as is alleged been destroyed by fire.

Dated eleventh day of October, 1899.

THE LAND REFERRED TO: Serpentine Town Lot 43 as the same is registered in Volume CXXIV. Folio 177.

> ALFRED E. BURT, Registrar of Titles.

 $\frac{310}{99}$

P Transfer of Land Act, 1893.

TAKE NOTICE that William Gordon Brookman of Perth gentleman has made application to be registered as the proprietor of an estate in fee simple in possession in the following parcel of land situate in the City of Perth and being

Part of Perth Town Lot P 12 (containing 19 perches)

Bounded on the North-West by $60\frac{e}{10}$ links of Barrack Street

On the North-East by the South-West boundary of Q17 measuring 1 chain 96 $_{1^{\prime}\bar{0}}^{-}$ links

On the South-East by 60 $_{\overline{1\,0}}^{0}$ links of the North-Wes^t boundary of Q 16 and

On the South-West by the North-East boundary of the other part of P 12 measuring 1 chain $96_{\frac{1}{10}}$ links.

Togetler with a right-of-way over $15\frac{15}{100}$ links of the other part of P12 running along the South-West boundary of the land above described.

The land is more particularly defined on Diagram 1116 deposited in the Land Titles' Office.

AND FURTHER TAKE NOTICE that all persons other than the applicant claiming to have any estate right title or interest in the above purcel of land ARE HEREBY REQUIRED to lodge in this Office on or before the 31st day of October next a caveal forbidding the same from being brought under the operation of the Act.

ALFRED E. BURT,

Registrar of Titles.

Land Titles' Office, Perth.) 5th October, 1899. Horace B. Joseph, Perth, Applicant's Solicitor.

Transfer of Land Act, 1893, and The Real Property Limitations Act, 1878.

 $\frac{4}{9}\frac{9}{9}$ and $\frac{5}{9}\frac{9}{9}$

TAKE NOTICE that Henry Offer the elder of Mornington farmer has made application to be registered as the proprietor of an estate in fee simple in possession in the following parcels of hand situate in the Wellington District and being

(a.) Portion of Wellington Location 1 including—with other portions—the lots known as 42, 44, 46, 48, 50, 52, 54, 58, 60, and 62 Ommancy Road (containing in the aggregate 1,2612 acres)

Bounded by lines starting from the North-East corner of Lot 40 (Ommaney Road) situate on the West side of Ommaney Road and extending West along the North boundary of said Lot 40 for 50 chains 33 links thence in a North-Easterly direction for 20 chains 62 links thence West 12 chains 50 links thence in a North-Easterly direction for 41 chains 27 links thence East 12 chains 49 links thence in a North-Easterly direction for 83 chains 91 links thence west 59 chains 70 links thence East 59 chains 68 links thence in a North-Easterly direction 48 chains 64 links thence in a North-Easterly direction 48 chains 64 links thence in a North-Easterly direction along Ommaney Road for 62 chains 51 links thence along the North the West and the South boundaries of Lot 56 Ommaney Road measuring respectively 50 chains 28 links 20 chains 93 links and 50 chains 28 links thence in a South-Westerly direction along Ommaney Road for 42 chains 78 links 46 chains 43 links and 56 chains 63 links to the starting point.

The land is more particularly defined on Diagram 957 deposited in the Land Titles' Office.

(b) Portion of Wellington Location 1 (containing 2 acres 1 rood 17 perches)

Bounded on the West by 51_{10}^{-6} links of the South-Western Railway Reserve

On the North by the South boundary of Lot 47 Ommaney Road measuring about 47 chains 16 links

On the East by a South-Easterly line measuring $51\frac{a}{10}$ links

And on the South by the North boundary of Lot 45 Ommaney Road measuring about 47 chains 16 links. The land is more particularly defined on Diagram 958 deposited in the Land Titles' Office.

Portion of Wellington Location 1 (containing 285 acres 1 rood 25 perches known as Lots 43 45 and 47 Ommaney Road)

Bounded on the North by the South boundary of Lot 49 Omman-y Road measuring 47 chains 8 links

On the East by a South-Easterly line measuring $62\ {\rm chains}\ 48\ {\rm links}$

On the South by the North boundary of Lot 41 Ommaney Road measuring 47 chains $32\frac{1}{10}$ links

And on the West by 63 chains $25\frac{7}{10}$ links of the South-Western Railway Reserve

Bounded on the inner part by another portion of Wellington Location 1 50 links wide situate between Lots 45 and 47.

The land is more particularly defined on Diagram 958 deposited in the Land Titles' Office.

AND FURTHER TAKE NOTICE that all persons other than the applicant claiming to have any estate right title or interest in the above parcels of land ARE HEREBY REQUIRED to lodge in this Office on or before the 30th day of November next a *caveat* forbidding the same from being brought under the operation of the Act.

ALFRED E. BURT,

Registrar of Titles.

Land Titles' Office, Perth,) 5th October, 1899.

Stanley, Money, & Walker, Bunbury, Applicant's Solicitors.

$\frac{38.6}{99}$ Transfer of Land Act, 1893.

TAKE NOTICE that Robert John Rayner of Greenough farmer has made application to be registered as the proprietor of an estate in fee simple in possession in the following parcels of land situate in the Victoria District and being

Victoria Locations 544 and 302 (containing together 150 acres)

Bounded on the North-West by 25 chains of McCartney Road

On the South-West by 60 chains of Gregory Road.

On the South-East by the North-West boundary of Location 204 measuring 25 chains

And on the *North-East* by a line parallel and equal to the South-West boundary.

Victoria Locations 163 and 164 (containing together 50 acres)

Bounded on the North-East by 20 chains of Gregory Road On the South-East by the North-West boundary of Location 165 measuring 25 chains

On the South-West by the North-East boundaries of Locations 81 and 82 measuring together 20 chains

And on the North-West by the South-East boundary of Location 162 measuring 25 chains.

Portions of Victoria Locations 81 and 82 (containing together about 39 acres)

Bounded on the North-West by about 16 chains of the South-E st boundary of Location 83

On the North-East by the South-West boundaries of Locations 163 and 164 measuring together 20 chains

On the South-East by about 24 chains of the North-West boundary of Location 80

And on the *South-West* by the centre of the Greenough River between the South-East and North-West boundaries.

AND FURTHER TAKE NOTICE that all persons other than the applicant claiming to have any estate right title or interest in the above parcels of land ARE HEREBY REQUIRED to lodge in this Office on or before the 6th day of November next a *caveal* forbidding the same from being brought under the operation of the Act.

ALFRED E. BURT,

Registrar of Titles.

Land Titles' Office, Perth, 11th October, 1899.

Stone & Burt, Perth, Applicant's Solicitors.

$\frac{355}{99}$ Transfer of Land Act, 1893.

TAKE NOTICE that Benjamin Piggott of Springhill farmer has made application to be registered as the proprietor of an estate in fee simple in possession in the following parcel of land situate in the Wellington District and being

Wellington Location 20 and part of Wellington Location 21 (containing together about 964 acres 24 perches).

Bounded on the South by the North boundary of Location 17 measuring 60 chains and $\frac{1}{2}$ a link

On the East by parts of the West boundary of Location 48 measuring 106 chains 92 links 10 chains 3 links and 55 chains 55 links

 $^\circ$ On the North by the South boundary of the other part of Location 21 measuring 21 chains 464 links and 38 chains 83 links

On the West by parts of the East boundary of Location 42 measuring 53 chains 14 links 10 chains 10 links and 21 chains 22 links and by 85 chains 74 links of the East boundary of Location 942.

The land is more particularly defined on Diagram 1029 deposited in the Land Titles' Office.

AND FURTHER TAKE NOTICE that all persons other than the applicant claiming to have any estate right title or interest in the above parcel of land ARE HEREBY REQURED to lodge in this Office on or before the 31st day of October next a caveat forbidding the same from being brought under the operation of the Act.

ALFRED E. BURT,

Registrar of Titles.

Land Titles' Office, Perth, 7 20th September, 1899.

Stanley, Money, & Walker, Bunbury, Applicant's Solicitors.

509 Tran-fer of Lond Act, 1893, Sec. 75.

N OTICE is hereby given that pursuant to the direction of the Commissioner of Titles in this behalf it is intended on the Twenty-eighth day of October next to issue to Thomas John Nankervis Williams of Kalgoorlie Mine Manager a Special Certificate of Title to the hand described below the duplicate certificate having as is alleged been destroyed by mice.

Dated eleventh day of October, 1899.

THE LAND REFERRED TO :

Lot 15 of Sub-division 21 of Swan Location 34 as the same is registered in Volume CXIII. Folio 31.

> ALFRED E. BUR'T, Registrar of Titles.

Henning & Isbister, Perth, Applicant's Solicitors.

^{3.6.5}/_{9.9} Transfer of Land Act, 1893, Sec. 219

TAKE NOTICE that Thomas Adrian Piggott of Brunswick farmer has made application to be registered as the proprietor of an estate in fee simple in possession in the following parcels of land situate in the Wellington District and being

(a) Portion of Welling on Location 48 (containing 777 acres and 16 perches)

Bounded by lines starting from the junction of the West boundary of Location 48 with the shore of Lake Preston and extending South along said West boundary for 15 chains 8_{10}^{-1} links thence East for 10 chains thence in a South-Easterly direction for 64 chains 72_{1}^{-1} links to the West side of a public road thence South along said road for 23 chains 65_{10}^{-6} links and 46 chains 32_{10}^{-5} links thence East crossing said road for 33 chains 58 links to the West boundary of Location 1 thence North along said West boundary for 152 chains 34_{10}^{-1} links thence West for 78 chains 68_{10}^{-1} links to the shore of Lake Preston thence by the shore of Lake Preston in a Southerly direction to the starting point. Bounded on the inner part by public roads.

The land is more particularly defined on Plan 2124 deposited in the Land Titles' Office and registered Volume V. Folio 238.

(b) Portion of Wellington Location 42 (containing 889 acres 12 perches).

Bounded on the North by the South boundary of Location 698 measuring 99 chains 40 links

On the East by 75 chains $15\frac{4}{10}$ links of the West boundary of Location 48

On the South by the North boundary of Location 21 measuring 60 chains $24\frac{1}{2}$ links then by 53 chains $37\frac{1}{2}$ links of the West boundary of Location 21 and by the North boundary of the other portion of Location 42 measuring 30 chains $21\frac{1}{2}$ links and

On the West by part of the shore of the Indian Ocean.

The land is more particularly defined on Plan 2124 deposited in the Land Titles' O lice and Registered Volume V. Folio 237 as Devisee under the will of Benjamin Piggott late of Spring Hill near Bunbury farmer deceased whose will was duly proved on the 17th day of August 1892.

AND FURTHER TAKE NOTICE that all persons other than the applicant claiming to have any estate right title or interest in the above parcels of land ARE HEREBY REQUIRED to lodge in this Office on or before the 31st day of October next a *caveat* forbidding registration of the said Thomas Adrian Piggott as proprietor thereof.

ALFRED E. BURT,

Registrar of Titles.

Land Titles' Office, Perth, 27th September, 1899.

Stanley, Money & Walker, Bunbury, Applicant's Solicitors.

$\frac{197}{99}$ Transfer of Land Act, 1893.

TAKE NOTICE that John Edward James Fleay James Henry Fleay Francis William Fleay and William Walter Fleay all of Oakover Gilgerring farmers have made application to be registered as the proprietors of an estate in fee simple in possession in the following parcels of land situate in the Avon district and being

(a.) Avon Location 29 (containing 2,003 acres).

Bounded by lines starting from the North-East corner of Avon Location 1546 and extending in a South-Easterly direction for 151 chains 97 $\frac{1}{10}$ links passing along the North-East boundaries of Locations 1546 1547 1090 and 3090 to the North-West boundary of Location 21 thence in a North-Easterly direction for 131 chains 88 $\frac{1}{10}$ links passing along part of the North-West boundary of Location 21 thence in a North-Westerly direction for 151 chains 84 $\frac{1}{10}$ links passing along part of the South-West boundary of Location N thence in a South-Westerly direction along the South-East boundary of Location 26 for 131 chains 82 $\frac{2}{10}$ links to the starting point.

The land is more particularly defined on plan 2157 deposited in the Land Titles' Office.

(b.) Avon Location G (containing about 2060 acres)

Bounded on the North-West by 152 chains 92 links of the South-East boundary of Avon Location E.

On the North-East by the South-West boundaries of Avon Locations γ 617 170 and 169 measuring together 113 chains 31 links.

On the South-East by 203 chains 20 links of the North-West boundary of Avon Location H2 and

On the South-West by part of the right bank of the Avon River.

AND FURTHER TAKE NOTICE that all persons other than the applicants claiming to have any estate right title or interest in the above parcels of land ARE HEREBY REQUIRED to lodge in this office on or before the 30th day of November next a *caveat* forbidding the same from being brought under the operation of the Act.

ALFRED E. BURT,

Registrar of Titles.

Land Titles' Office, Perth, 18th October, 1899.

J. & R. Maxwell, Perth, Applicants' Solicitors

$\frac{4}{9}$ Transfer of Land Act, 1893.

TAKE NOTICE that Reginald Cusack of Lees Pueblo Colorado in the United States of America farmer has made application to be registered as the proprietor of an estate in fee simple in possession in the following parcet of land situate in the City of Perth and being

Perth Town Lots W86 and part of Perth Town Lot W37 (containing together 1 acre 2¹/₂ perches)

Bounded on the North-East by 3 chains $S_{\overline{10}}^*$ links of Small Street

On the South-East by 3 chains $11\frac{2}{10}$ links of Lord Street

On the South-West by the North-East boundary of W 66 the North-East boundary of a part of W 112 and part of the North-East boundary of W 59 measuring together 4 chains 29_{10}^{+10} links

On the North-West by part of the South-East boundary of W 36 measuring 2 chains $25\frac{3}{10}$ links and by 1 chain $42\frac{7}{10}$ links of the Eastern Railway

Bounded on the inner part by part of W 112.

The land is more particularly defined on Diagram 1033 deposited in the Land Titles' Office.

AND FURTHER TAKE NOTICE that all persons other than the applicant claiming to have any estate right title or interest in the above parcel of land ARE HEREBY REQUIRED to lodge in this Office on or before the 7th day of December next a *caveat* forbidding the same from being brought under the operation of the Act.

ALFRED E. BURT, Register of Titles.

Land Titles' Office, Perth,)

26th October, 1899.

Haynes, Robinson, Sholl, & Foulkes, Perth, Applicant's Solicitors.

- Search Transfer of Land Act, 1893, Section 75.

N OTICE is hereby given that pursuant to the direction of the Commissioner of Titles in this behalf it is intended on the eighteenth day of November next to issue to John Cunningham of Perth contractor a Special Certificate of Title to the land described below the duplicate certificate having as is alleged been lost.

Dated 26th day of October, 1899.

THE LAND REFERRED TO :

Lots 9, 13, and 17 of Avon Location $1222~\mathrm{as}$ the same are registered in Volume XIV. Folio 28,

ALFRED E. BURT, Registrar of Titles.

H. B. Joseph, Barrack Street, Perth, Applicant's Solicitor.

(4+8) 55 Transfer of Land Act. 1893, Secs, 121 and 122.

TAKE NOTICE that Sir Malcolm Fraser of London in England K.C.M.G. the proprietor of Mortgage No. $\frac{1}{97}$ to secure the sum of four hundred pounds and interest has made application to the Commissioner of Titles for a foreclosure order against Edward Merton of Perth the registered proprietor of the hereinafter described land and that by direction of the said Commissioner I

hereby offer for sale the following parcels of land viz.: -(a.) Lots 18 19 31 and 46 of Cottesloc Suburban Lot 1

together with a right of carriage way over and along the several roads shown on deposited plan No. 691

Registered Volume XCII. Folio 75.

(b.) An undivided moiety of and in Swan Location 1325

Registered Volume CII. Folio 48.

AND FURTHER TAKE NOTICE that after the 31st day of October next I shall issue to the said Mortgagee an order for foreclosure unless in the interval a sufficient sum has been obtained by the sale of the land to satisfy the principal and interest moneys secured and all expenses incurred in and about such sale and proceedings.

The amount due in respect of principal and interest and all expenses incurred was on the 20th day of September 1899 £477 16s. 4d.

Dated at the Titles' Office Perth this 20th day of September, 1899.

ALFRED E. BURT, Registrar of Titles.

Parker & Parker, Perth, Applicant's Solicitors.

Appointment. (Under Section 23 Health Act, 1898.)

THE Central Board of Health approve of the undermentioned appointment made by the Lennonville Local Board of Health :---

G. A. KEARNEY, L.R.C.P. and S. (Ireland), to be Health Officer.

CHAS. D'OYLY FORBES,

Secretary.

Perth, 20th October, 1899.

Municipality of Bulong.

Valuers.

NOTICE is hereby given that Messrs. EDWARD W. STEPHENS and GEORGE MCNABOE have been appointed Valuers for the ensuing year.

> GEO. McNABOE, Town Clerk.

Municipality of Kanowna.

ESSRS. GEORGE KENNA and W. J. CURTIS have been duly appointed as Valuers for ensuing year.

A. L. TAIT, Town Clerk.

Council Chambers, Kanowna, 22nd October, 1899.

Municipality of Claremont. (59 Vict., No. 10, Clauses 94 and 60.)

HEREBY give notice that, owing to the resignation of Messrs. Briggs, Harney, and Williams, three (3) Extraordinary Vacancies have occurred in this Council; and I hereby further appoint Saturday, 11th day of November next, at the Council Chambers, Claremont, at 11 a.m., to be the day of election to supply such vacancies. Nominations must reach this Office, addressed to the Town Clerk, not later than 9 a.m. on Saturday, 4th November, 1899.

> JAMES KING, Mayor.

Council Chambers, Claremont, 27th October, 1899.

Municipality of Subiaco.

Extraordinary Election.

I HEREBY give notice, in accordance with the requirements of the Municipal Institutions Act, that an Extraordinary Election, to fill the vacancy in the North Ward, caused by the resignation of Councillor John Coyle, will be held on Monday, 20th day of November, 1899.

Nominations, in accordance with the Municipal Institutions Act, will be received at the Council Chambers, Rokeby Road, Subiaco, up to 12 o'clock noon on Saturday, 11th day of November, 1899.

CHARLES HART,

Mayor and Returning Officer,

Council Chambers, Subiaco, 19th October, 1899.

Municipality of Albany.

VALUERS.

OTICE is hereby given that Messrs. CHARLES C. KEYSER and HARRY F. BAILEY have been appointed Valuers for the Municipality of Albany, for the twelve months ending 31st October, 1899, pursuant to Section 157 of "The Municipal Institutions Act, 1895."

By order,

JAMES S. BUTLER,

Town Clerk.

Town Hall, Albany, 19th October, 1899.

NOTICE.

T a Meeting of the Greenough Roads Board held on the 3rd of April, 1899, it was resolved that the one chain Road, known as Simpson's Road, running from Arthur Road to Kennedy Road, be closed.

H. E. HAMMERSLEY,

Chairman Greenough Roads Board.

Greenough, 9th September, 1899.

Sussex Roads Board.

CLOSURE OF ROAD.

E, the undersigned, being the occupiers of land over or along which the undermentioned road passes, have applied to the Sussex Roads Board to close the said portion of road, more particularly described hereunder, viz. :--

That portion of Road No. 170, extending in a South-Westerly and Easterly direction from Road No. 641 in Sussex Location 53, passing through said Location 53, Locations 52 and 11, to Bryan's Ford. (Plan S. 21.)

JAS. H. FORREST. E. C. B. LOCKE. J. G. REYNOLDS.

Roads Act, 1888.

W HEREAS the Murray Roads Board, by resolution passed at a Meeting held at Pinjarrah on the second day of September, resolved to take, for the purpose of opening two new lines of communication, a strip of land, half-chain wide, as a Minor Road, to start from a surveyed road running from the North-East corner of Location 15, and running West across Location 17; running North along the boundary of $\frac{4.9}{66.5}$ to its North-East corner. Also to deviate from the present road from the Lower Harvey road to Coolup, starting seven chains from the North-East corner of Block 41, and to pass along in a Westerly line for 25 chains, where it again joins the Lower Harvey and Coolup Road.

A. R. ADAM,

Chairman Murray Roads Board.

Sussex Roads Board.

T a Meeting of the above Board, held at Busselton on the 14th day of October, 1899, it was resolved to take, for the purpose of opening a new line of communication, a strip of land, one chain wide, starting from the North corner of Wonnerup Sub. Lot 26 and extending 127° 56' 5 chains 71 links along cross road; thence as surveyed (Original Plan 25/2 Wonnerup) in a general South-South-Easterly direction, passing through said Lot 26, Lot 6, and Sussex Locations 41, 4, and 31 to join the Busselton Road. (Original Plan Wellington 43.) (Plan S. 21.)

THOS. A. THURKLE,

Busselton, 24th October, 1899.

Murchison Roads Board.

A T a recent Meeting of the above Board, it was resolved "That a Minor Road be declared from New Forest, *via* Meelya, to the present crossing over Murchison River, near peg marked J. 29."

M. PHILLIPS,

Secretary.

Chairman.

Murgoo, 7th August, 1899.

Broome Hill Roads Board.

T is hereby notified that the Broome Hill Roads Board has taken, for the purpose of opening a new line of communication, the Crown Lands hereinafter described :--A strip of land, one chain wide, starting from the Great Southern Railway, at the level crossing, Tambellup Siding, and extending in an Easterly direction, as surveyed (Diagram 175), to the South-West corner of Plantagenet Location 638; thence Easterly, as surveyed (Plantagenet O. Plan 200), passing along the South boundaries of Plantagenet Locations 638, 636, 637, 597, and 579, through 503, and along part of its South boundary and those of Locations 624 and 628, through C.P. 48/3972 (Location 626) to its East boundary; and thence in a South-East direction to join Pootenup Road, near the North-East corner of C.P. 48/4345 (Location 728). (Plan S. 31.)

> L. H. VANZUILECOM, Chairman.

Brunswick Roads Board.

T a Meeting of the above Board, held at Brunswick on the 14th day of October, 1899, it was resolved to take, for the purpose of opening two new lines of communication, a strip of land, one chain wide, the South side starting from the North-West corner of Keserve 3955 (Post Office), and extending in a Westerly direction for a distance of about 24 chains; thence South-Westerly about 14 chains to join a road surveyed by Mr. Surveyor N. M. Brazier (Original Plan Wellington 149); thence in a general South-Westerly direction, passing through Leschenault Location 1 to join Clifton Road, as shown on plan aforesaid.

Clifton Road passing through Leschenault Location 1.

WM. READING,

Chairman.

Beverley Roads Board.

A T a Meeting of the above Board, held at Beverley A on the 22nd day of January, it was resolved to take, for the purpose of opening a new line of communication, a strip of land, one chain wide, the North side leaving the East side of the York-Staunton Spring Road at a point situate 178° 54′ 18 chains 10 links from the 26-Mile Post (from York), and extending in a general North-North-Easterly direction, as surveyed and shown on Original Plans, Avon 331 and 332, to a point on the Western boundary of Avon Location 19, situate 332° 31′ 9 chains 94 links from its South-West corner; thence 35° 56′ 8 chains and $\frac{s}{10}$ link, 5° 29′ 3 chains 71 $\frac{s}{10}$ links; thence as surveyed by Mr. Surveyor N. Brazier (Diagram 79/39), crossing the Dale River at the new bridge, 69° 57′ 24 chains 76 links and 22° 1′ 24 chains 31 links; thence passing along the South boundaries of Beverley A.A. Lots 94, 95, 96, 97, 87, 85, 82, 81, 80, and 77, Avon Location 1699 and Avon Location 60, to the Great Southern Railway Reserve. (Plan S. 3, and Beverley A.A. Plans.)

> (Signed) SAML. WILLIAMS, Chairman Beverley Roads Board.

Albany Roads Board.

A T a Meeting of the above Board, held at Albany A T a Meeting of the above Board, held at Albany on the 26th day of August, 1899, it was resolved to take, for the purpose of opening a new line of communication, a strip of land, one chain wide, extending in a general North-Easterly direction from North Road, Albany, and passing along the Eastern boundaries of Plantagenet Locations 121, 384, 271, A73, and 245, crossing the King River, along the South-Eastern boundary of A18, the Southern boundary of 822, through Plantagenet Locations 3 and 4 and Reserves 1973 and 812 to the Kalgan Bridge, as surveyed and shown on Original Plan Plantagenet 247. (Plans Ss. 42 and 46.)

> A. Y. HASSELL, Chairman Albany Roads Board.

Bayswater Roads Board.

A^T a Meeting of the above Board, held at Bayswater on the 17th day of November, 1897, it was resolved to take, for the purpose of opening new lines of communication,—

- Garratt Road.—A strip of land, one chain wide, extending North-Westerly from the right bank of the Swan River to the Eastern Railway Reserve, as surveyed and shown on Titles Office Plan 2142, passing through Swan Locations V and W.
- Leake and Lawrence Streets.—A strip of land, one chain wide, extending North-Westerly from the right bank of the Swan River to the North Guildford Road, as surveyed and shown on Titles Office Plan 2142, passing through Swan Locations U and V.
- Coode Street.—A strip of land, one chain wide, extending North-Westerly from the Eastern Railway Reserve to the North Guildford Road, passing through Swan Location U, as surveyed and shown on Titles Office Plan 2142.
- Drake Street.—A strip of land, one chain wide, extending North-Westerly from the Eastern Railway Reserve to the North Gui'dford Road, as surveyed and shown on Titles Office Plan 2142, passing through Swan Locations T and U.

H. T. HALLIDAY,

Chairman Bayswater Roads Board. 20th September, 1899.

York Roads Board.

T a Meeting of the above Board, held at York on the 3rd day of July, 1899, it was resolved to take, for the purpose of opening a new line of communication, a strip of land, one chain wide, the South side leaving the York-Meckering Road at the North corner of C.P. 48/1783, and extending South-Westerly as surveyed (Original Plan Avon 91), passing along the North-West boundaries of C.Ps. 48/1783, 48/12, Avon Location 1990; thence South-Easterly to the North-West boundary of Avon Location 1807, and South-Westerly passing along the North-West boundaries of Avon Location 1807 aforesaid and 876 to the latter's West corner, passing through Avon Location J. (Plan Avon 9.)

KENNETH EDWARDS,

Chairman.

Brunswick Roads Board.

T a Meeting of the above Board, held at Brunswick on the 5th day of August, 1899, it was resolved to take, for the purpose of opening two new lines of communication:—

A strip of land, one chain wide, leaving the Perth-Bunbury Road at a point situate about 40 chains Southward from the North-West corner of C.P. 48/437, and extending in a general Easterly direction (Diag. 50/73), the North side passing along the South boundary of Wellington Location 688; thence Southerly through C.Ps. 48/389 and 48/1004 to the North-West corner of C.P. 48/1491, and along its North boundary East for a distance of about 25 chains (D.ag. 64/23); thence (Diag. 74) 112° 7' 11 chains 4 links, 94° 44' 3 chains 60 links, 84° 47' 11 chains 38 links, and 56° 33' 1 chain 36 links to join a road on the West boundary of C.P. 48/2452. (Plan S 11.)

A strip of land, one chain wide, leaving the above road at an angle in C.P. 48/389, situate 120° 19' 15 chains 34 links from the South-East corner of Wellington Location 688, and extending as surveyed (Diag. 2525) in a general East-South-Easterly direction through said C.P. 48/389 and C.P. 48/997 to join a surveyed road on the North boundary of C.P. 48/2452; and thence East to the West boundary of C.P. 48/2728, Location 954. (Plan S 11.)

WM. READING, Chairman.

Plantagenet Roads Board.

T a Meeting of the above Board, held at Mt. A Barker on the 2nd day of August, 1899, it was resolved to take, for the purpose of opening a new line of communication, a strip of land, one chain wide, starting from the South boundary of the Plantagenet Roads Board District at a point near the South-East corner of late Plan' agenet Loc. 409, and extending in a general North-North-Easterly direction passing through Plantagenet Location 372 (Woodburn) and Reserve $\stackrel{\wedge}{1023}$; thence as surveyed (Original Plan Plantagenet 184), crossing the Kalgan River in Reserve $\frac{\Lambda}{800}$; thence through Plantagenet Loc. 49 (Moingup); thence through Loc. 182 (Amelup), crossing the Pallinup River in Reserve \bigwedge_{1024} (Yolmumup); thence through Locs. 290, 58, 59, 144, 127, 318, and 128 (Mungerup); thence in a general Easterly direction along the Peenebup Creek and via Cowalellup, Chereninup, Peniup to Jeramungup, passing through Kent Locs. 29, 6, and 1. (Plans S. 32, 37, 38, 42, and 48).

> A. MUIR, jun., Chairman.

Kelmscott Roads Board.

T a Meeting of the above Board, held at Kelm-A Ta Meeting of the above Board, new as resolved scott on the 7th day of August, it was resolved take, for the purpose of opening a new line of ommunication, a strip of land, one chain wide, as urveyed (Original Plan Canning 172), leaving the Kelmscott Canning Mills Road in C.P. 48/4295 Location 411), and extending in a general Easterly irection through said C.P. 48/4295, C.P. 48/3096 Location 317), Canning Locations 161, 160, and J.P. 48/2522, and along the South boundary of 5/993 (Location 389), to C.P. 48/3063 (Location 75). (Central Plan.)

J. L. LOCKYER, Chairman.

Wandering Roads Board.

 Δ T a Meeting of the above Board, held at Wandering on the 30th day of April, 1898, t was resolved to take, for the purpose of opening a ew line of communication, a strip of land, one chain vide, the West side starting from the South-east orner of Avon Location 1640 and extending as urveyed (Diagram 1561) North 10 chains, 300° 29', 4 chains 58 links to join the Wandering-Pingelly Road, passing through said Avon Location 1640. Plan S. 8.)

FRANCIS S. WATTS,

Chairman.

Beverley Roads Board.

T a Meeting of the above Board, held at Beverley on the 3rd day of August, 1899, it vas resolved to take, for the purpose of opening a ew line of communication, a strip of land, one chain vide, starting from the Beverley-Mourambine, at its ntersection with the Southern boundary of Avon Location D, and extending in an Easterly direction, rossing the Avon River, and passing through Sub-livision K29 to the North-West corner of Avon Location 1649. (Plan Avon 17.)

> (Signed) SAML. WILLIAMS,

Chairman Beverley Roads Board. 3rd August, 1899.

Swan Roads Board.

T a Meeting of the above Board, held at Guild-ford on the 7th day of June, it was resolved A o take, for the purpose of opening a new line of ommunication, a strip of land. one chain wide, leavng the West Guildford-Cruise's Mill Road at its ntersection with the North boundary of Swan Location E, and extending West about 54 chains, he centre of road being part of the North boundary f Location E aforesaid; thence in a general North-Nesterly direction as surveyed (original Plan Swan (36), passing through Swan Locations E1 and B to he latter's West boundary; thence continuing in a North-Westerly direction, passing through Swan location 1628 and C.Ps. 54/203 and 49/1334 (Locaion 1496) to the South boundary of C.P. 49/899. Plan Swan 5.)

S. H. VIVEASH,

Chairman.

Goomalling Roads Board.

T a Meeting of the above Board, held Mumbakine on the 4th day of July, 1898, it was resolved to take, for the purpose of opening a new line of com-munication, a strip of land, one chain wide, the West side starting from the East corner of C.P. 48/1763. and extending 333° 44' 23 chains 47 links along part of the North-Eastern boundary of said C.P. 48/1763; thence in a North-Easterly direction, the North side passing along one of the North-Western boundaries of Avon Location 2243, and onward to join the Quellquelling-Goomalling Road through said Location 2243. (Plan Avon 9.)

JAMES H. BOWEN.

Chairman Goomalling Roads Board.

10th August, 1899.

Chittering Roads Board.

T a Meeting of the above Board, held at Mr. W. A J. Spice's residence on the 13th day of February, 1897, it was resolved to take, for the purpose of opening a new line of communication, a strip of land, one chain 50 links wide, leaving the Midland Railway at Muchea Station, and extending in a general East-North-Easterly direction as surveyed (Original Plan Swan 188) along the South boundary of Reserve $\frac{\Lambda}{4279}$ and through Swan Location 105 to join the Perth-Gingin Road; thence, one chain wide, as surveyed (Original Plan Swan 207), passing through Swan Locations 1352 and 1351 to the West boundary of Swan Location 575; and thence 50 links wide through said Location 575 to join the road to Chittering. (Plan Swan 4.)

H. MORLEY, Sen., 6th October, 1899.

Chairman.

Darling Range Roads Board.

Final Notice.

OTICE is hereby given that Legal Proceedings will be taken against all those whose Cart and Carriage Licenses remain unpaid after the 31st day of October, 1899.

It is hereby notified that the fees may be paid to the Secretary or any Member of the Board, whose receipt will be a sufficient discharge.

By Order of the Board,

W. H. McGLEW,

Chairman.

Secretary's address-

3 Tannatt Chambers, High Street, Fremantle.

I a Meeting of the Greenough Roads Board, held on the 3rd of April, 1899, it was resolved that a Public Road, half-a-chain wide, running from Arthur to Kennedy Road, be opened (known as Simpson's Road).

H. E. HAMMERSLEY,

Chairman Greenough Roads Board. Greenough, 2nd October, 1899.

T a Meeting of the above Board, held at Geraldton on the 14th day of December, 1898, it was resolved to take, for the purpose of opening a new line of communication, a strip of land, one chain wide, the South side extending East from the South-West corner of Victoria Location 1045 to the Glengarry-Tibradden Road. (Plan C. 48.)

ARTHUR H. DU BOULAY,

Chairman.

Plantagenet Roads Board.

A T a Meeting of the above Board, held at Mount Barker on the 2nd day of August, 1899, it was resolved to take, for the purpose of opening a new line of communication, a strip of land, one chain wide (as surveyed by Mr. W. H. Angove, October, 1898), extending in a general Northward and Westward direction from the Mount Barker-Blackwood Road, passing through Plantagenet Locations 23 and 14, the South side of road passing along the South boundary of B 20 to its South-west corner; thence North, the West side passing along its West boundary and that of B 19; thence East, passing along part of the North boundary of said B 19, and North, passing along the West boundary of C.P. 260/55w (Location 885) to join a public road. (Diagram 1222, and Plan S. 42.)

A. MUIR, jun., Chairman.

Upper Blackwood Roads Board.

T a Meeting of the above Board, held in Upper Blackwood Agricultural Hall, on the 28th day of January, it was resolved to take, for the purpose of opening a new line of communication, a strip of land, one chain wide, leaving the Blackwood River at the North-East corner of C.P. 15/973 (Loc. 695) and extending West and North, passing along the West boundaries of C.Ps. 48/3557 (Loc. 709) and 15/897 (Loc. 710) to the North-East corner of C.P. 15/1466 (Loc. 800); thence in a Westerly direction, passing along its North boundary, through C.Ps. 48/4383 (Loc. 799), 15/1047 (Loc. 721), the South side passing along its South boundary; thence in a general South-Westerly direction through C.P. 15/1495 (Loc. 861) and 48/4452 (Loc. 860) to join the Main Bridgetown-Jayes Road. (Plan S. 29.)

E. LEE STEERE,

Chairman.

Dardanup Roads Board.

A T a Meeting of the above Board, held at Dardanup on the 29th day of July, 1899, it was resolved to take, for the purpose of opening a new line of communication, a strip of land, one chain wide, the South side starting from the South-West corner of Wellington Location 604, and extending West through Location 606, to join the Dardanup-Ferguson Road. (Plan S. 16.)

EPHRAIM GARDINER,

Chairman.

Brunswick Roads Board.

T a Meeting of the above Board, held Brunswick on the 5th day of August, 18 it was resolved to take, for the purpose of openin new line of communication, a strip of land, chains wide, leaving a surveyed road (to Lunenbu Railway Station) at a point situate about two cha Northward from the North boundary of Welling Location 56, and extending, as surveyed by Surveyor Ewing (Diag. 1786), in a general Ea North-Easterly direction through Wellington Le tion 51 to the West boundary of Wellington Locat 1072. (Plan S.16.)

WM. READING,

Chairman

Kojonny Roads Board.

T a Meeting of the above Board, held Kojonup on the 12th day of August, 18 it was resolved to take, for the purpose of openin new line of communication, a strip of land, chain wide, leaving road from Kojonup to Moorac at a point near the 4-mile post and extending i general South-Westerly direction as surve (Surveyor's Plan 46), passing through Kojon Locations 10 and 9 to the North-East corner Kojonup Location 297; and thence South, pass along its East boundary, to the North boundary Kojonup Location 325. (Plan S. 30.)

> J. J. TREASURE, Chairman Kojonup Roads Board

Kelmscott Roads Board.

T a Meeting of the above Board, held Kelmscott on the 2nd day of May. 1898 was resolved to take, for the purpose of openin new line of communication, a strip of land, 50 li wide, the East side starting from a point on North side of Orlando Street (A4,001), situat chains 8 $\frac{1}{100}$ links West from the West side Marmion Street, and extending 330° 38' 8 chains links to join Clifton Street, passing through Ke scott Sub Lot 40 (as shown on Diagram 1.20 (Kelmscott Town Plan).

> J. L. LOCKYER, Chairman

Northampton Roads Board.

T a Meeting of the above Board, held at No: hampton, on the 25th day of March, 1899 was resolved to take, for the purpose of openin new line of communication, a strip of land, one cl wide, extending in a general Southerly direction fi the Geraldine Mine in Murchison Location 1, passing through said Location 1, Reserve $\frac{\Lambda}{1474}$ M chison Locations 7 and 9, Reserves $\frac{\Lambda}{1475}$ and 4 to join the Lynton-Northampton Road in Vict Location 990. (Plans C, 62 and 71)

A. JOHNSON,

Chairmar

21st July, 1899.

Wandering Roads Board.

Closure of Road.

I FRANCIS S. WATTS, being the owner of land over or along which the portion of Road hereunder described passes, have applied to the Wandering Roads Board to close the said portion of road, viz.:--

The surveyed road leaving the Wandering Main Road at the North-West corner of Avon Location 1407, and extending East along its North boundary to its North-East corner. (Plan Avon 20.)

FRANCIS S. WATTS.

NOTICE.

The Companies Act, 1893. (56 Vic., No. 8).

A TTENTION is hereby drawn to the following Sections of the above Act relating to the making of Yearly List of Members, &c.

F. A. MOSELEY, Registrar of Companies.

Supreme Court, Perth, 15-4-96.

Yearly list of members. Imp. Act, 1862, s. 26.

30. Every company having a capital divided into shares shall make once in every year a list of all persons who, on the thirty-first day of March then next preceding, are members of the company; and such list shall contain the names, and addresses, and occupations, if any, of all the members therein mentioned, the number of shares held by each of them, and a summary specifying the following particulars—

- (1.) The amount of the capital of the company and the number of shares into which it is divided:
- (2.) The number of shares taken from the commencement of the company up to the said thirtyfirst day of March :
- (3.) The amount of calls made on each share:
- (4.) The total amount of calls received :
- (5.) The total amount of calls unpaid :
- (6.) The total amount of shares forfeited :
- (7.) The names, and addresses, and occupations, if any, of the persons who have ceased to be members since the thirty-first day of March next preceding the completion of the last list, and the number of shares held by each of them on the same thirty-first day of March.

The above list and summary shall be contained in a separate part of the register and shall be completed within seven days after the said first-mentioned thirty-first day of March, and a copy shall forthwith be forwarded to the Registrar. Provided that this section shall not apply to a no-liability company.

Penalty on company not keeping a proper register. Imp. Act, 1862, s. 27.

31. If any company having a capital divided into shares make default in complying with the provisions of the last preceding section, such company shall incur a penalty not exceeding Five Pounds for every day during which such default continues; and every director, manager, and secretary of the company who knowingly and wilfully authorises or permits any such default shall incur a like penalty.

Nore.--A fee of five shillings is payable on filing the above return.

NOTICE.

An Act to amend the Companies Act, 1893, Amendment Act, 1897 (62 Vict., No. 28).

TTENTION is hereby drawn to the following Section of the above Act relating to Foreign Companies.

F. A. MOSELEY,

Registrar of Companies.

Supreme Court, Perth, 17th November, 1898.

Local register to be kept by foreign companies.

3. The attorney of every foreign company carrying on business in this Colony shall, in the case of companies carrying on business therein at the time of the passing of this Act, within two calendar months from such time, and, as to all other companies so carrying on business at any time after the passing of this Act, within two calendar months from the registration of the company in the Colony, open, keep, and maintain, or cause to be opened, kept, and maintained, at the registered office of the said company in the Colonial Register, for the registration of all shareholders in such company who may apply in writing to such attorney to be registered therein.

Every such registered therein. Every such register shall be kept in the manner provided by Part III. of the Companies Act, 1893, and transfers shall be effected on such register in the same manner and at the same charges as on the register kept at the head office of the company, and transfers lodged in the colonial office of the company shall be binding upon the company, and the Court shall be entitled to exercise the same jurisdiction of rectifying the same as is by Section Thirty-six of the said Act vested in such Court with respect to a register of a company incorporated in the Colony.

Every such foreign company refusing to register a shareholder in compliance with this section shall incur a penalty not exceeding Five pounds for every day during which such non-compliance continues; and every attorney of such company who, in the Colony, knowingly and wilfully authorises or permits such non-compliance shall incur the like penalty.

NOTICE.

The Companies Act, 1893. (56 Vic., No. 8.)

TTENTION is hereby drawn to the following Sections of Part VIII. of the above Act, relating to Foreign Companies.

F. A. MOSELEY,

Registrar of Companies.

Supreme Court, Perth, 13th August, 1896.

Penalty on Company not complying.

203. (1.) Any foreign company carrying on business contrary to this part of this Act shall be liable to a penalty of Twenty pounds for every day on which it shall so carry on business; and any attorney of such company, or any other person, who shall on behalf of such company wilfully and knowingly assist in the carrying on of such business contrary to this part of this Act, shall incur a penalty of Five pounds for every day on which he shall so assist.

Effect of non-compliance.

(2.) If any foreign company shall carry on business contrary to this part of this Act the validity of any contracts, dealings, or transactions in relation to such business shall not be affected by this part of this Act, but such company shall not be entitled to bring or maintain any action, set-off, counter claim, or legal proceeding in respect of any such contract, dealing, or transaction until it shall have complied with this part of this Act.

LOCT. 27, 1899.

NOTICE.

T is hereby notified, for general information, that under the provisions of "The Firms Registration Act, 1897," which comes into operation on the 1st proximo, all firms and persons commencing business under a firm-name are required to register the name of such firm before commencing business; and that firms and persons who shall at the commencement of this Act be already carrying on business are required to comply with the requirements of the said Act within three months from the date on which the Act shall come into force.

F. A. MOSELEY,

Registrar of Companies.

Supreme Court Office, Perth, 24th February, 1898.

In the matter of " The Companies Act, 1893" (56 Vict., No. 8).

OTICE is hereby given that, under the provisions of Section 20 of the above Act, a Certificate of Incorporation, as a No-Liability Company, has this day been issued to "The Fremantle Tim Mining Company (No-Liability.)"

Dated this 24th day of October, 1899.

F. A. MOSELEY,

Registrar of Companies.

Supreme Court Office, Perth, W.A.

The Companies Act, 1893.

OTICE is hereby given, in pursuance of Section 208, Sub-section 1, of "The Companies Act. 1893," that "The True Blue (Hannan's) Gold Mine, Limited," will, at the expiration of three months from the date of this notice, cease to carry on business in Western Australia.

Dated the 19th day of October, 1899.

HENNING, ISBISTER, & HORN, Hannan Street, Kalgoorlie, Solicitors for Wm. Frank Grace (Attorney for the said Company in Western Australia).

In the matter of "The Companies Act, 1893" (56 Vict., No. 8).

OTICE is hereby given that, under the provisions of Section 20 of the above Act, a Certificate of Incorporation, as a Limited Company, has this day been issued to "The West Australian Goldfields Firewood Supply, Limited."

Dated this 20th day of October, 1899.

F. A. MOSELEY,

Registrar of Companies.

Supreme Court Office, Perth, W.A.

The Companies Act, 1893.

The Empress Gold Mines, Limited.

NOTICE is hereby given that the Registered Office of the above Company is situate on Lease No. 97, near Pilbarra, West Pilbarra Goldfield.

C. WHARTON HOOD,

Attorney for the said Company.

25th October, 1899.

The Companies Act, 1893.

The Fremantle Tin Mining Company (No-Liability).

NOTICE is hereby given that the Registered Office of the above-named Company is situated at 151 High Street, Fremantle, and is accessible to the public for the transaction of business daily (Sundays and public holidays excepted) between the hours of 10 a.m. and 4 p.m., except on Saturdays, when the said Office is open between the hours of 10 and 12 noon.

Dated this 24th day of October, 1899.

MOORHEAD, BARKER, & NORTHMORE,

Henry Street, Fremantle, Solicitors for said Company.

The Companies Act, 1893.

Blackett's Mines, Limited,

OTICE is hereby given that the Registered Office of the above Company has been removed to Woodward Street, Coolgardie, and that William Nicholas is now the Attorney for the Company in Western Australia.

Dated this 16th day of October, 1899.

ARTHUR F. ABBOTT, Solicitor for the Company,

Trustee Chambers, Barrack Street, Perth.

The Companies Act, 1893.

The Hannan's Central Extended Gold Mining Company (No-Liability).

OTICE is hereby given that the Registered Office of the above Company is situate on the Company's Lease, No. 1131E, near Kalgoorlie, and that Joseph Thomas Paull is Attorney for the said Company in Western Australia.

Dated this fifth day of October, A.D. 1899.

J. T. PAULL, Attorney for the above Company in Western Australia.

In the matter of "The Compunies Act, 1893," and in the matter of "The Western Australian International Mining and Industrial Exhibition Association, Incorporated."

T an Extraordinary General Meeting of the members of the above Association, duly convened and held at the Exhibition Buildings, Bayley Street, Coolgardie, on the 25th day of September, 1899, the following special resolutions were duly passed :---

- 1. That the Association be wound up voluntarily.
- 2. That Richard George Williams, Secretary of the Association, of Coolgardie, be and is hereby appointed Liquidator for the purpose of such winding-up.
- 3. That the remuneration of the Liquidator be $\pounds75$ and expenses.

Dated this 29th day of September, 1899.

H. LAWRENCE READ, Chairman. The Companies Act, 1893.

Maritana Gold Mining Company (No-Liability).

OTICE is hereby given that the Registered Office of the above Company has been removed from Solomon's Buildings, Hannan Street, Kalgoorlie, to Exchange Buildings, Hannan Street, Kalgoorlie.

> KEENAN & RANDALL, Kalgoorlie, Solicitors for the Company.

The Companies Act, 1893.

Ivanhoe South Extended Gold Mining Company (No-Liability).

NOTICE is hereby given that the Registered Office of the above Company has been removed from Solomon's Buildings, Hannan Street, Kalgoorlie, to Exchange Buildings, Hannan Street, Kalgoorlie.

> KEENAN & RANDALL, Kalgoorlie, Solicitors for the Company.

The Companies Act, 1893.

Re Ivanhoe Junction Gold Mining Company (No-Liability).

NOTICE is hereby given that Registered Office of the above Company is situate on the Mine, Lease Number 321, at Boulder.

KIDSON & GAWLER, Solicitors, Fremantle, Solicitors for the Attorney of the above Company.

The Companies Act, 1893.

The Golden Arrow Mine, Limited.

NOTICE is hereby given that the Registered Office of the above Company has been removed to Woodward Street, Coolgardie, and that William Nicholas is now the Attorney for the Company in Western Australia.

Dated this 16th day of October, 1899.

ARTHUR F. ABBOTT,

Solicitor for the Company, Trustee Chambers, Barrack Street, Perth.

The Companies Act, 1893.

The Pride of Gwalia Gold Mines, Limited.

NOTICE is hereby given that the Registered Office of the Pride of Gwalia Gold Mines, Limited, is situate at Lindsay Street, Coolgardie, and that George William Hall is the Attorney for the Company in Western Australia.

> GEO. W. HALL, Attorney for the said Company.

The Companies Act, 1893.

The Mount Charlotte Gold Mining Company, Limited.

NOTICE is hereby given that the Power of Attorney from the above Company to Henry Nutman has been revoked, and that Henry Lawrence Read, of Coolgardie, is now the Attorney of the Company in Western Australia.

Dated the 16th day of October, 1899. HENNING & ISBISTER, No. 277 St. George's Terrace, Perth, Solicitors for the Company.

The Companies Act, 1893.

The Ruby Tin Mining Company, Limited.

OTICE is hereby given that the Registered Office of the above Company is situate at Moir's Chambers, St. George's Terrace, Perth, and is accessible to the public for transaction of business daily (Sundays and public holidays excepted) between the hours of 10 a.m. and 4 p.m., except on Saturdays, when the said Office is open between the hours of 10 a.m. and 12 noon.

Dated this 18th day of October, 1899.

NICHOLSON & HENSMAN, Solicitors for the said Company.

The Companies Act, 1893.

The Empress of Gwalia Gold Mines, Limited.

OTICE is hereby given that the Registered Office of the Empress of Gwalia Gold Mines, Limited, is situate at Lindsay Street, Coolgardie, and that George William Hall is the Attorney for the Company in Western Australia.

> GEO. W. HALL, Attorney for the said Company.

The Companies Act, 1893.

N. Guthridge, Limited.

OTICE is hereby given that the Registered Office of the above-named Company is situate at No. 32 Cliff Street, Fremantle, and that Edwin Alfred Cole is the Attorney for the Company in Western Australia.

Dated this 10th day of October, 1899.

ARTHUR F. ABBOTT,

Trustee Chambers, Barrack Street, Perth, Solicitors for the Company.

The Companies Act, 1893.

The Catherwood Gold Mines, Limited.

OTICE is hereby given that William Nich das is now the Attorney for the Company in Western Australia.

Dated this 16th day of October, 1899.

ARTHUR F. ABBOTT,

Solicitor for the Company,

Trustee Chambers, Barrack Street, Perth.

To the Registrar of Companies, Western Australia, and all whom it may concern.

OTICE is hereby given, pursuant to "The Companies Act, 1893," that the Office or Place of Business in Western Australia of "Princess Royal North Gold Mining Company, No-Liability" (a Company incorporated in South Australia) where all legal proceedings may be served upon, and all notices addressed or given to the said Company, is situated at the Office of the undersigned, Roberts Street, Norseman, Western Australia.

Dated this 18th day of October, 1899.

THOMAS JOHN CARR, Attorney for the said Company in

Western Australia.

To the Registrar of Companies, Western Australia, and all whom it may concern.

OTICE is hereby given, pursuant to "The Companies Act, 1893," that the Office or Place of Business in Western Australia of "Princess Royal South Gold Mining Company, No-Liability" (a Company incorporated in South Australia) where all legal proceedings may be served upon, and all notices addressed or given to the said Company, is situated at the Office of the undersigned, Roberts Street, Norseman, Western Australia.

Dated this 18th day of October, 1899.

THOMAS JOHN CARR, Attorney for the said Company in Western Australia.

. . . .

The New Zealand Syndicate (No-Liability).

NOTICE OF CALL.

NOTICE is hereby given that a Call (the Second) of Four pounds (£4) per Share has this day been made on all the Contributing Shares in the Company, which said Call is due and payable to the undersigned, at the Registered Office of the Company, McNeil Chambers, Barrack Street, Perth, on or before Saturday, the 11th day of November, 1899.

By order of the Directors,

V. GEARY,

Legal Manager and Secretary.

McNeil Chambers, Barrack Street,

Perth, October 25, 1899.

N.B.—Exchange must be added to country cheques.

In the matter of the "Tramways Act, 1885," and in the matter of an application by Ernest Edward Rogers for a Provisional Order authorising the Construction of Tramways in the Municipality of Kalgoorlie.

OTICE is hereby given that it is the intention of Ernest Edward Rogers to apply to the Commissioner of Railways for Western Australia for a Provisional Order having for its object the authorisation of the construction of tramways within the Municipality of Kalgoorlie, as follows:—

- 1. From the Eastern end of Hannan Street, along Hannan Street to the Western end of Hannan Street to Throssell Street.
- 2. From the junction of road at Hannan and Wilson Streets to Forrest Street, opposite the Railway Station.
- 3. From the junction at Hannan and Maritana Streets, along Maritana Street to Varden Street.

- 4. From the junction of Maritana and Collins Streets, along Collins Street to the end thereof at the Government Reservation 4557.
- 5. From the junction at Hannan and Lane Streets, along Lane Street, thence along McDonald Street by approved route to the Racecourse; provided that the Municipality be extended to embrace this area.

The said tramways are to be constructed on the 3ft. 6in. gauge, on which cars for the carriage of passengers and goods shall be run and are to be worked, at the option of the promoter, with horse or other power for the first fifteen months from the date of the Act confirming the passing of the Provisional Order; but after the expiration of that term, with electoral power or other power approved of by the Local Authority.

Dated this 9th day of October, 1899.

E. E. ROGERS.

Henning, Isbister, & Horn, Hannan Street, Kalgoorlie, Solicitors for the Promoter.

NOTICE TO CREDITORS.

Thomas Arthur Salt, deceased.

DURSUANT to an Act of Parliament, made and passed in the 22nd and 23rd years of the reign of Her present Majesty, Chapter 35, initialed "An Act to further amend the Law of Property and to relieve Trustees" (as adopted by Local Ordinance 31 Vict., No. 8): Notice is hereby given that all creditors and persons having any claims or demands upon or against the estate of Thomas Arthur Salt, late of Fremantle, in the Colony of Western Australia, deceased, cabinetmaker (who died at Fremantle aforesaid on the 20th day of June, 1899, and letters of adminstration to whose estate were on the 21st day of September, 1899, granted by the Supreme Court of the Colony of Western Australia to Alfred Bowman Kidson, of Fremantle aforesaid, solicitor, as attorney for Mary Jane Salt, of Sydney, in the Colony of New South Wales, widow of the said deceased), are hereby required to send in particulars of their claims and demands to the said Alfred Bowman Kidson on or before the 8th day of November, 1899: And notice is hereby also given that after that date the said administrator will proceed to distribute the assets of the deceased among the parties entitled thereto, having regard only to the claims of which the said administrator shall then have notice; and that he will not be liable for the assets, or any part thereof so distributed, to any person of whose debt or claim he shall not then have had notice.

Dated this 4th day of October, 1899.

KIDSON & GAWLER, Solicitors, Henry Street, Fremantle.

Re Walter Scott, deceased.

DURSUANT to an Act of the Imperial Parliament, made and passed in the 22nd and 23rd years of the reign of Her present Majesty, Chapter 35, intituled "An Act to further amend the Law of Property and to relieve Trustees" (adopted by Local Ordinance 31 Vict., No. 8): Notice is hereby given that all persons having claims or demands upon or against the estate of Walter Scott late of Bunbury, in the Colony of Western Australia, farmer, deceased (who died at Bunbury on the 24th day of September, 1899, and probate of whose will was duly granted by the Supreme Court of Western Australia, on the 12th day of October, 1899, to Robert Scott, the younger, of Preston, the sole executor therein named), are hereby required to send particulars, in writing, of their claims and demands to the undersigned, Stanley, Money, & Walker, solicitors, Bunbury, on or before the 21st day of November, 1899: And notice is hereby given that, at the expiration of the last-mentioned date, the said Robert Scott, the younger, will distribute the assets of the said Walter Scott, deceased, amongst the parties entitled thereto, having regard only to the claims and demands of which he shall then have had notice; and that he will not be liable for the assets of the said Walter Scott, deceased, or any part thereof so distributed, to any person of whose claim he has not had notice at the time of such distribution.

Dated the 16th day of October, 1899.

STANLEY, MONEY, & WALKER,

Bunbury and Perth,

Solicitors for the said Executor.

NOTICE TO CREDITORS.

Re William Hill, deceased.

PURSUANT to an Act of the Imperial Parliament, I made and passed in the 22nd and 23rd years of the reign of Her present Majesty, Chapter 35, intituled "An Act to further amend the Law of Property and to relieve Trustees" (as adopted by Local Ordinance 31 Vict., No. 8): Notice is hereby given that all creditors and persons having any claims or demands upon or against the estate of William Hill, late of Boulder City, in the Colony of Western Australia, deceased, mine manager, and formerly of 525 Chapel Street, South Yarra, in the Colony of Victoria, licensed victualler (who died at Boulder City aforesaid on the 22nd day of November, 1898, and probate of whose will was, on the 12th day of June, 1899, granted by the Supreme Court of the Colony of Victoria to Thomas William Briden and Edwin Cooper, both of South Yarra aforesaid, jewellers; and afterwards on the 14th day of Sep-tember, 1899, sealed with the seal of the Supreme Court of Western Australia to Charles Oliver Ekers, of Boulder City aforesaid, clothier, as attorney for the said executors), are hereby required to send in particulars of their claims and demands to the said Charles Oliver Ekers on or before the 30th day of November, 1899: And notice is hereby also given that, after that date, the said attorney will proceed to distribute the assets of the deceased in Western Australia among the parties entitled thereto, having regard only to the claims of which the said attorney shall then have notice; and that he will not be liable for the assets, or any part thereof so distributed, to any person of whose debt or claim he shall not then have had notice.

Dated this 23rd day of October, 1899.

THOS. WILKINSON,

Hannan Street, Kalgoorlie, Solicitor for the said Charles Oliver Ekers.

Re William Bingham, deceased.

URSUANT to an Act of the Imperial Parliament, made and passed in the 22nd and 23rd years of the reign of Her present Majesty, Chapter 35, intituled "An Act to further amend the Law of Property and to relieve Trustees" (adopted by Local Ordinance 31 Vict., No. 8): Notice is hereby given that all persons having any claims or demands upon or against the estate of William Bingham, late of the Williams, in the Colony of Western Australia (who died at the Williams aforesaid on the 26th day of August, 1899, and probate of whose will was duly granted by the Supreme Court to Frederick Henry Piesse, of Perth, in the said Colony, gentleman, one of the executors named in and appointed by the said will, are hereby required to send, in writing, particulars of their claims and demands to the said Frederick Henry Piesse, at the office of Messrs. Stone & Burt, of 308 Hay Street, Perth aforesaid, solicitors, on or before the 21st day of November, 1899: And notice is hereby also given that at the expiration of the last-mentioned date the said executor will distribute the assets of the said William Bingham, deceased, amongst the parties entitled thereto, having regard only to the claims and demands of which he shall then have had notice; and the said executor will not be liable for the assets of the said William Bingham, deceased, or any part thereof so distributed, to any person of whose claim the said executor has not had notice at the time of such distribution.

Dated the 19th day of October, 1899.

STONE & BURT, Hay Street, Perth, Solicitors for the said Executor.

Bankruptcy Act Amendment Act, 1898.

NOTICE OF INTENTION TO DECLARE A DIVIDEND.

In the matter of Isidore Herman, a Debtor, trading as "The People's Cash Store," Hay Street, Subiaco, Victoria Park, and Guildford.

OTICE is hereby given that it is intended to declare a Dividend (the first) in the above, on Friday, the 10th day of November, 1899.

Dividends are payable to those Creditors only who have signed, or assented to, the Deed of Assignment.

[L.S.] L. A. WOOLF & Co., Accountants.

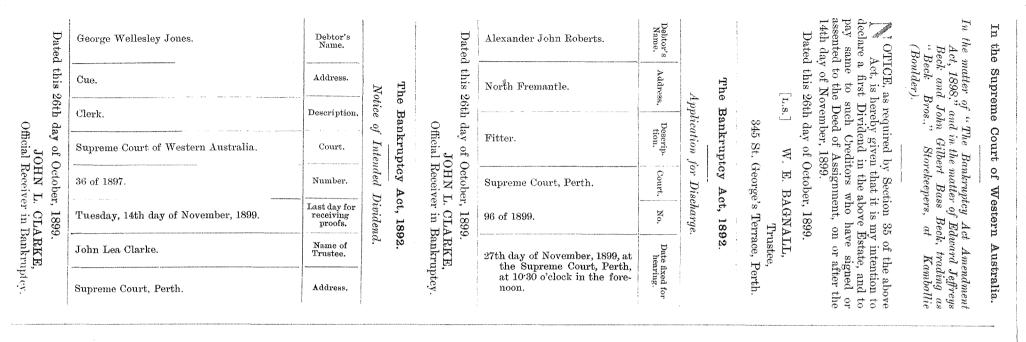
In the Supreme Court of Western Australia-In Bankruptcy.

In the matter of "The Bankruptcy Act Amendment Act, 1898," and in the matter of Teague and White, of Queen Street, Perth, Debtors.

NOTICE is hereby given that the above-named Debtors have executed a Deed of Assignment under the provisions of "The Bankruptcy Act Amendment Act, 1898," and that the same is now lying for inspection and execution at the Offices of C. E. Manthorpe, Mouatt Street, Fremantle.

Dated this 26th day of October, 1899.

[L.S.] JOHN L. CLARKE, Official Receiver in Bankruptcy.



The Bankruptcy Act, 1892.

Receiving Orders.

Debtors' Name.	Address.	Description.	Court.	No. of Matter.	Date of Order.	Date of Petition.	Act or Acts of Bankruptey.	
Robert Tonniges	Kanowna	Auctioneer and Storekeeper	Supreme Court, Perth	143 of 1899	25th day of October, 1899	25th day of October, 1899	Debtor's Petition.	
Hugh Nilen	Fremantle	Beer-bottler	Do.	135 of 1899	16th day of October, 1899	15th day of September, 1899	Non-compliance with Bankruptcy notice.	
Augustus Frederick James	Cottesloe	Agent	Do.	141 of 1899	19th day of October, 1899	19th day of October, 1899	Debtor's Petition.	

Dated this 26th day of October, 1899.

JOHN L. CLARKE, Official Receiver in Bankruptcy.

Ocr. 27, 1899

3580

W.A

The Bankruptcy Act, 1892.

CUT. 61, Г. ско т

GUV EKNMENT GAZETTE, W.A.

The Bankruptcy Act, 1892. 									
 Description.	Court.	Number.	Date of first Meeting.	Hour.	Place.	Date of Public Examination.	Hour.	Place.	Date of Order (if any) for summary administration.
 Married woman	Supreme Court, Perth	139 of 1899	6th day of Nov., 1899	3 p.m.	Supreme Court, Perth	6th day of Nov., 1899	10 [.] 30 a.m.	Supreme Court, Perth	

Do.

Do.

Do.

Do.

Do.

Do.

Dated this 26th day of October, 1899.

Do.

Do.

JOHN L. CLARKE,

Do.

Do.

Official Receiver in Bankruptcy.

Dated this 26th day of October, 1899.

Watchmaker

and Jeweller

Auctioneer and Storekeeper

Address.

Northam

Kanowna

95 of 1899

143 of 1899

Do.

Do.

Adjudications.

Debtor's Name.	Address.	Description.	Court.	Number.	Date of Order.	Date of Petition.
Charles Hugh Stewart (a partner in the firm of C. H. Stewart & Co.)	Kalgoorlie	Sharebrokers	Supreme Court, Perth	121 of 1899	20th day of October, 1899	1st day of September, 1899
Charles Herbert Topham (a partner in the firm of C. H. Stewart & Co.)	Do	Do	Do.	121 of 1899	20th day of October, 1899	1st day of September, 1899
Augustus Frederick James	Cottesloe	Agent	Do.	141 of 1899	21st day of October, 1899	19th day of October, 1899

Debtors' Name.

Christina Marie Weick-

Frederick Watson Gibson Bunbury

hardt

Robert Tonniges

3581

25th day of Oct., 1899.

JOHN L. CLARKE,

Official Receiver in Bankruptcy.

Do.

Do.

In the Supreme Court of Western Australia.

In the matter of "The Bankruptcy Act Amendment Act, 1898," and in the matter of Harry Blake of the Hotel Metropole, Hay Street, Perth. Licensed Victualler.

OTICE, as required by Section 26, Sub-Section 8, of the above Act, is hereby given that it is my intention to declare a first and final Dividend in the above Estate, and to pay same to such Creditors who have signed or assented to the Deed of Assignment, on or after the 12th day of December, 1899.

Dated this 26th day of October, 1899.

[L.S.] W. E. BAGNALL, Trustee, 345 St. George's Terrace, Perth.

In the Supreme Court of Western Australia-In Bankruptcy.

In the matter of "The Bankruptcy Act Amendment Act, 1898," and in the matter of George Edward Reuben Barling, of Fremantle. Storekeeper, a Debtor.

NOTICE is hereby given that the above-named debtor has executed a Deed of Assignment under the provisions of "The Bankruptey Act Amendment Act, 1898," and that the same is now lying for inspection and execution at the offices of Messrs. R. M. Walker & Gray, Accountants, Henry Street, Fremantle.

Dated this 26th day of October, 1899.

[L.S.] JOHN L. CLARKE, Official Receiver in Bankruptcy.

In the Supreme Court of Western Australia.

In the matter of "The Bankruptcy Act Amendment Act, 1898," and in the matter of the Assigned Estate of Teague & White, of Perth.

NOTICE is hereby given that it is my intention to declare a first Dividend in the above Estate, and to pay same to such Creditors who have signed or assented to the Deed of Assignment, on and after the eleventh day of November, 1899.

Dated this 20th day of October, 1899.

L. S.

C. E. MANTHORPE, Trustee,

Mouatt Street, Fremantle.

NOTICE is hereby given that the Partnership which has for some time past been carried on by ARTHUR SELWAY and CHRISTIAN FREDERICK MOURITZEN, under the style or firm of "Selway & Mouritzen," at Perth, in the business of Produce Merchants, was this day dissolved by mutual consent.

The business in future will be carried on by the said Arthur Selway.

As witness our hands this 17th day of October, 1899.

ARTHUR SELWAY. C. F. MOURITZEN.

Signed in the presence of ALBERT CARD, 4A Eagle Chambers, Perth.

Statutes of Western Australia.

A N Index giving Concise Headings of all the Statutes in force at the end of 1897, in chronological order, can be obtained at the Government Printing Office. Price--One shilling.

By Authority: RICHARD PETHER, Government Printer, Perth.