

# Gazette **Bovernm**

OF

### WESTERN AUSTRALIA.

[Published by Authority at 3'30 p.m.]

[RRGISTERED AT THE GENERAL POST OFFICE, PERTH, FOR TRANSMISSION ET POST AS A NEWSPAPEE.]

				41 - 1 - H.	4 77 4
No. 52.]	PERTH:	FRIDAY,	OCTOBER	2.	[1914.

No. 14631.-C.S.O.

Bank Holidays at Metropolitan Area, Pingelly, Meckering, Northam, and Broomehill.

PROCLAMATION

 WESTERN AUSTRALA, | By His Excellency Major General Sir ro WIT.
 Harry Barron, Knight Commander of the Most Distinguished Order of St.

 HARRY BARRON, Governor.
 Michael and St. George, Commander of the Royal Victorian Order, Governor in and over the State of Western Australia and its Dependencies, in the Commonwealth of Australia.

IN pursuance of the provisions contained in the fifth section of "The Bank Holidays Act, 1884," I, the Governor of the said State, do by this my proclamation appoint special days to be observed as Bank Holidays as follows :-

Date and Town.

Wednesday, 7th October, 1914, Metropolitan Area. Wednesday, 14th October, 1914, Pingelly. Tuesday, 27th October, 1914, Meckering. Tuesday, 27th October, 1914, Northam.

Wednesday, 28th October, 1914, Northam. Thursday, 29th October, 1914, Broomehill.

Given under my hand and the Public Seal of the said State, at Perth, this 29th day of September, 1914.

By His Excellency's Command,

J. M. DREW,

Colonial Secretary.

GOD SAVE THE KING !!!

The Registration of Births, Deaths, and Marriages Act Amendment Act, 1914

(5 George V., No. 4).

ORDER IN COUNCIL.

At the Executive Council Chamber, at Perth, the 30th day of September, 1914.

Present:

His Excellency the Governor. The Honourables—The Attorney General.

W. C. Angwin, M.L.A.

2377/13.

HIS Excellency the Governor, by and with the advice of the Executive Council, in exercise of all powers in this behalf enabling him, does for the purpose of carry-

ing out the provisions of Section 8 of "The Registration of Births, Deaths, and Marriages Act Amendment Act, 1914," prescribe as follows:---

1. Any application for the making of an entry on any register of the surname of any adopting parent con-ferred on an adopted child by virtue of any order of adoption shall be according to the form A in the Schedule hereto, and the applicant shall on lodging his applica-tion with the district registrar pay a fee of 2s. 6d.

2. Every entry made on any register pursuant to any such application as aforesaid shall be according to the form B in the schedule hereto.

# The Schedule. ''A.'' Western Australia.

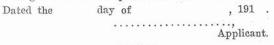
The Registration of Births, Deaths, and Marriages Act Amendment Act, 1914.

Application to register surname of adopted child. To the District Registrar,

Pursuant to Section 8 of "The Registration of Births, Deaths, and Marriages Act Amendment Act, 1914," I hereby apply to you to make an entry on the register of the surname of ..... which (by virtue of an order of adoption, an office copy whereof is hereunto annexed) has been conferred on ......in

addition to his (or her) proper name. The birth of the said......was registered in this district on the......day of......, 191.

I lodge herewith the prescribed fee of 2s. 6d.



"B."

proper name.

#### Dated the

, 191 . day of . . . . . . . . . . . . .

District Registrar. BERNARD PARKER,

Clerk of the Council.

Alteration of Boundaries of Tambellup Health District under the provisions of "The Health Act, 1911."

# ORDER IN COUNCIL.

At the Executive Council Chamber, at Perth, the 30th day of September, 1914.

Present:

His Excellency the Governor. The Honourables-The Attorney General. W. C. Angwin, M.L.A.

2986/14.

WHEREAS it is enacted by Section 19 of "The Health Act, 1911," that the Governor may alter the boundaries of any Health District constituted by the Governor under the said Act: And whereas it is desired to alter the boundaries of the Tambellup Health District which was so constituted: Now, therefore, His Excellency the Governor of Western Australia, by and with the advice

of the Executive Council, does hereby alter the boundaries of the said Health District to include the following areas:-

(a.) Bounded by lines starting from a point situate 73 chains 89 links East, and 57 chains 87 links South from the South-East corner of Kojonup Location 263, and extending 180deg. 2min., 100 chains 3 links, 270deg. 2min., 133 chains 33 links, 0deg. 2min., 82 chains 78 links, to the left bank of the Gordon River, and along it Easterly to the West side of the old Ettakup Road; thence Northerly along said side of road to the South-East corner of Kojonup Location 546 (15/964), and

(b.) All lands situate within the townsite of Cranbrook.

> BERNARD PARKER, Clerk of the Executive Council.

# COMMONWEALTH OF AUSTRALIA.

# Notification of Vacancies.

The Treasury, Perth, 29th September, 1914.

APPLICATIONS are invited by the Commonwealth Public Service Commissioner from persons qualified for appointment to the following positions.

Applicants outside the Public Service are eligible for appointment to the Administrative and Professional Divisions, but are not eligible for appointment to Clerical or General Division vacancies, unless they were in the service of a State on 1st January, 1901, or have retired from the service of the Commonwealth or of a State.

Applicants who are officers of the Public Service of a State should state the date of their appointment to the service, present position, and salary.

Applicants from outside the service should state their qualifications for the office they seek. Copies only of diplomas,

references, testimonials, or certificates should be forwarded. If the originals are required they will be asked for. Date and year of birth should be stated, and applications must be in applicants' hand-writing. Applications should be addressed to the "Commonwealth Public Service Inspector" of the State in which the vacancy exists, and in the case of officers of the Commonwealth Service be forwarded through the chief officer of the department to which the applicant belongs.

Minimum and maximum salaries, where shown indicate the limits of the class or grade in which the position is classified. Subject to the provisions of the Public Service Act, appointments may be made at any salary within those limits. Successful appointees must comply with the life assurance provisions of the Public Service Act and Regulations.

E. A. BLACK

Under Treasurer and Controller General of Accounts.

Position.	L	ocality.			Division and Salary per Annum.
		Postm	ASTER	Gene	RAL'S DEPARTMENT.
			Ne	n Sou	th Wales.
Postmaster	Ardlethan	•••	••		Clerical, £156 to £200, less 10 per cent. for rent; quarters, six rooms.
Senior Postal Assistant in charge	Woolombi	••	••		General, £144 to £192, less 10 per cent. for rent; quarters, eight rooms, etc. Applicants should p ssess a good knowledge of switching and testing lines, and must not be less than 21 years of age.
Postal Assistant in charge	Howell	••	••		General, £132 to £156; district allowance, scale I.; no quarters. Applicants must be not less than 21 years.
Postmaster	Goodooga			••	Clerical, £156 to £200, less 10 per cent. for rent ; district allow- ance, scale II. ; quarters, five rooms, etc.
Senior Postal Assistant in charge	Yerranderie	••	••	••	General. £144 to £192, less 10 per cent. for rent; forage allow- ance, £23 8s.; quarters, six rooms etc. Applicants must be not less than 21 years of age.
	Victo	ria_Ta	omertion	and	Inland Mail Branch.
Office Cleaner	Melbourne		···		General, £126 to £132, in lieu of notification for position of labourer advertised in <i>Gazette</i> of 19th instant.
Postmaster	Sea Lake		••	•••	Clerical, £210 to £235, less 10 per cent. for rent; quarters, five rooms, etc.
				Queer	nsland.
Postmaster	Croydon				Clerical, £156 to £200, less £3 rent deduction ; district allowance,
Lineman	Herberton	••	··.	••	0 1 0190 4 0100 1 4 1 4 1 1 1 TT 6

Applications returnable 10th proximo.

Please note that applications for positions in other States must be forwarded to the Commonwealth Public Service Inspecto of the State in which the position is sought.

# GOVERNMENT SAVINGS BANK.

# Treasury, Perth, 30th September, 1914.

IT is hereby notified, for general information, that the Agency of the above at Mt. Morgans has been transferred from the Western Australian Bank to the Railway Station; the Stationmaster to act as Agent, as from the 26th instant.

E. A. BLACK, Under Treasurer and Controller General of Accounts.

# Treasury.

Perth, 30th September, 1914. HIS Excellency the Governor in Executive Council has been pleased to appoint J. H. Bennett to be Paying Officer, under Regulation 43 of "The Audit Act, 1904," for the Workers' Homes Board, during the absence, on leave, of Mr. Thomas, for two weeks from the 28th instant.

Also T. L. Hair to be Paying Officer, under Regulation 43 of "The Audit Act, 1904," for the State Saw Mills, during the absence of Mr. Parker, from the 21st instant, on military duty.

E. A. BLACK, Under Treasurer and Controller General of Accounts.

No. 14632,-C.S.O.

3033/14:

THE FISHERIES ACT, 1905-13. Colonial Secretary's Office,

Perth, 2nd October, 1914.

A. & F. 2163/14.

HIS Excellency the Governor in Executive Council has been pleased to appoint Frank G. Allnutt, of Augusta (near Karridale), as an Honorary Inspector of Fish-eries, under "The Fisheries Act, 1905-13," and as a Guardian in an honorary capacity under "The Game Act, 1912-13."

F. D. NORTH, Under Secretary.

No. 14633 .--- C.S.O.

# THE LUNACY ACT, 1903.

# Colonial Secretary's Office,

69/12. Perth, 2nd October, 1914. HIS Excellency the Governor in Council has been pleased to approve of the transfer of the license granted to Mrs. Anne Smith to keep a house for the reception of two female insane patients in Warton Street, Cottesloe Beach, to a house known as "Thornbury," situated in Marmion Street, Cottesloe.

> F. D. NORTH, Under Secretary.

No. 14629.-C.S.O. C.S.O. 913/14; A. & F. 534/14. NOTICE.

The Oyster Fisheries Act, 1881.

# Colonial Secretary's Office,

Perth, 25th September, 1914.

NOTICE is hereby given that a License under the pro-visions of Section 2 of the above Act has been granted to Messrs. Moody and Edwards, of Hopetoun, for the cultivation of oysters at Culham Inlet, near Hopetoun.

F. D. NORTH,

Under Secretary.

### Office of Public Service Commissioner Perth, 1st October, 1914.

HIS Excellency the Governor in Executive Council has approved of the following appointments:

Ex. Co. 5858; P.S.C. 974/14.

H. W. Simons, Clerk, Crown Solicitor's Office, Crown Law Department, to be Clerk, Seed Wheat Board, De-partment of Agriculture and Industries, at his present

partment of Agriculture and Industries, at his present rate of salary (£180), as from 1st July, 1914. Ex. Co. 5858; P.S.C. 1249/3. Howard John Basil Rowe, under Section 29 of the Public Service Act, to be Clerk, Accounts Branch, De-partment of Agriculture and Industries, at a salary of £120 per annum, as from 1st January, 1914. Ex. Co. 5858; P.S.C. 1333/13. James Herbert Ainsworth, under Section 29 of the Public Service Act, to be Clerk, State Implement Works, Department of Agriculture and Industries, at a salary of £168 per annum, as from 11th March, 1914. Also of the accentance of the following resignations:—

Also of the acceptance of the following resignations:-

Ex. Co. 5858. R. O'Connor, Assistant Engineer, Public Works De-partment, as from 23rd July, 1914. Ex. Co. 5858.

C. Martin, Clerk, Water Supply Department, as from 26th May, 1914. Ex. Co. 5858. J. F. O'Dwyer, jun., Clerk, Lands Department, as from 1st September, 1914.

M. E. JULL, Public Service Commissioner.

Office of Public Service Commissioner Ex. Co. 5852. Perth, 1st October, 1914. HIS Excellency the Governor in Executive Council has approved of the amendment of Public Service Regula-tion No. 4, by including the "Accountant, Colonial Secretary's Department," in the list of officers entitled "Heads of Sub-Department."

M. E. JULL, Public Service Commissioner.

# STATE PUBLIC SERVICE.

# VACANCIES IN THE PUBLIC SERVICE.

Department.	Position.	Salary.	Date returnable.
Vater Supply (Adminis- trative Division)	Clerk in Charge	£216 to £252	10th October, 1914
Audit	Examining Audit Clerk Manager, Abattoirs, Midland	£216 to £252 £288 to £360	17th October, 1914. 24th October, 1914

Applications are called under Section 38 of "The Public Service Act, 1904," and are to be addressed to the Public Service Commissioner, and should be made on the prescribed form obtainable from the offices of the various Permanent Heads of Departments.

Officers in Class G are not eligible for promotion to Class F until they have attained to the Maximum of their Class or to 20 years of age, and should, therefore, not apply for vacancies to which they have no claim for promotion.

> M. E. JULL, Public Service Commissioner.

Crown Law Department,

Perth, 1st October, 1914. HIS Excellency the Governor in Executive Council has

approved of the following appointments:-C.L.D. 5763/14.—L. R. Sieveking as Electoral Regis-trar, Coolgardie Electorate, vice C. M. F. Hill, trans-ferred, as from the 23rd September, 1914.

C.L.D. 5864/14.-J. J. Cadden as Acting Electoral Registrar for the Bunbury Electoral District, during the absence on leave of G. A. Eastaugh, as from the 24th September, 1914.

> H. G. HAMPTON, Under Secretary for Law.

# THE ELECTORAL ACT, 1907.

Appointments and Cancellations of Polling Places for the Legislative Assembly General Election to be held on the 21st October, 1914.

C.L.D. 5954/14.

THE Hon. Attorney General has directed the publi-cation of the following notice, under Section 99 of "The Electoral Act, 1907."

H. G. HAMPTON, Under Secretary for Law.

I, THE undersigned, being the responsible Minister of the Crown charged for the time being with the adminis-tration of "The Electoral Act, 1907," hereby appoint the following Polling Places in addition to those already appointed for the Legislative Assembly General Elec-tion, to be held on Wednesday, the 21st October, 1914, under "The Electoral Act, 1907":—

# APPOINTMENTS.

# Albany.

Forrest Hill-Public Hall. Narrikup-Public Hall.

Bunbury. Burekupp--State School.

Geraldton.

White Peak-Railway Station.

Greenough. Binnu Siding-Mr. O'Connor's residence.

Leederville. North Subiaco-Cambridge Street, Mrs. Sims' residence, near cr. Wilson Street. Osborne Park—Georgeff's store.

Moore.

Moora-Hall.

Sussex. Mummballup-State School Wonnerup-Agricultural Hall.

Williams-Narrogin. Malyalling-Railway Siding. Maybrook-A. B. Dall's house.

York. Wadderin-Mr. Hemley's residence. Katanning.

Boscabel-State School.

CANCELLATIONS.

Albany. Forrest Hill-Mr. Muir's residence.

Narrikup-Railway Station.

Bunbury.

Burekupp-Mr. Clarke's residence. Geraldton.

White Peak-Homestead.

Leederville. Osborne Park-Linney's stone.

Moore. Moora-State School.

Williams-Narrogin.

Malyalling-Mr. Rahaley's residence. Maybrook-Mr. W. Fleay's residence.

Katanning. Boscabel-State School.

THOS. WALKER, Attorney General,

30th September, 1914,

# DECLARATIONS AND ATTESTATIONS ACT, 1913. Crown Law Department, Perth, 1st October, 1914.

THE Honourable Attorney General, in exercise of the power conferred upon him by Section 3 of the above Act, has made the following appointment :-

Name and Address. Inspector White—Agricultural Bank, Esperance.

H. G. HAMPTON,

Under Secretary for Law.

# THE ELECTORAL ACT, 1907.

Crown Law Department,

Perth, 1st October, 1914. C.L.D. 5814/14. HIS Excellency the Governor in Executive Council has extended the time for the taking of the Poll and the Return of the Writ in the Roebourne, Gascoyne, Pilbara, and Kimberley Districts, under the provisions of Sec-tion 75 of the above Act, as follows:—

District.		Polling Day.	Return of Writ.
Roebourne		11th November	 25th November.
Gascoyne		4th November	 20th November.
Pilbara		4th November	 18th November.
Kimberley	• •	11th November	 19th December.

H. G. HAMPTON,

Under Secretary for Law.

# THE ELECTORAL ACT, 1907.

# Crown Law Department,

Perth, 30th September, 1914.

C.L.D. 5813/14, 5812/14, and 5955/14. THE Honourable the Attorney General has approved of the following appointments and cancellations of Postal Vote Officers, under Section 89 of "The Electoral Act, 1907":--

# APPOINTMENTS.

#### Albany.

Hortin's Siding (Denmark Line)-Sampson, Walter Joseph.

Torbay Junction—Stewart, Alex. (Station Master). Frankland River, via Cranbrook—Bateman, Guy V. Williams Bay, Denmark—Bowman, Joseph Victor. W.

Beverley.

Beverley (Vincent Street)-Norris, John Richard.

Bunbury.

Australind-Clifton, Joseph. Burekupp-Clarke, L. C.

Brown Hill-Ivanhoe.

Brown Hill-Hayes, Edward Joseph (Teacher).

Canning.

Belmont-Northey, J. P. (Seey. Road Board). Steinway-Alday, C.

### Collie.

Biddelia-Dickson, Thos., jun. McLean, Hugh K.

Collie-Lasscock, Arthur T. (Teacher).

#### Claremont.

Cottesloe-Beach-McEwin, John (Secretary Road Board).

Cue.

Noondie Station, via Meeka, via Yalgoo-Milne. Alan Douglas

Fremantle.

S.S. "Western Australia"-Taylor, John G. (Purser). North-East Fremantle.

East Fremantle, Sewell Street-Haynes, Wm. Henry.

Gascoyne.

Boolathana Station-Balme, Arthur. Wooramel Road, No. 5 Bore-Stevens, W.

Greenough,

Yuin Reef-McLean, R, F,

# Irwin.

Coorow—Bain, Donald. Ruddock, S. B. Latham's Rock—Aspley, B. L. Taylor, Arthur. Arrino—Daley, J. Carnamah—Macpherson, D. Duckling Miling, via Round Hill—Annear, E. J.; Grime, E. M.

E. M. Gunyidi—O'Hern, Geo. Tootra Station, via Moora—Botterill, R. C. Warren Point, Moora—Warren, Clem. Marchagee—Thurston, T. M. Nugadong—Gurr, Gordon C.

Moore.

Konnongorring-Penberthy, Edwin. Bindoon-Gould, (Miss) Ada (Teacher).

Mt. Leonora.

Gwalia-Dobbins, (Miss) Georgina (Teacher).

Mt. Magnet.

Field's Find (Golden Eagle)—Moran, W. J. Hancocks—Kofoed, H. R. Ninghan Station—Clonsey, James. Wydgee Station, via Yowergabbie—Hymus, S. F.

Murchison.

# Burna Kurra-Zeigler, R. H. (Postmaster).

Murray-Wellingion.

Roelands-Stewart, James (Teacher) ..

Nelson.

Benjinup—Lee Steere, Wilfred.
Dinninup Vale, Upper Blackwood—Swiney, G. J. A.
Donnelly River, via Manjimup—Simpson, Wm.
Jarnadup—Thomas, Arthur C.
Mickalarup, Via Dwalganup—McGregor, R.
Mungetup, Frankland River—Parsons, Thomas.
Springside, via Bridgetown—Wynne-Kinnear, T. K.
The Warren, "Craigian," via Manjimup—Moon, Frederick.
Warren, "Diamond Tree"—Collins, P.
Dwalganup, Upper Blackwood—Forrest, P. D.
Greenbushes—Thorley, Edwin T.

### Perth.

Cr. Aberdeen & Lake Sts.—Maloney, Michael (Chemist). Murray Street, Central Gardeners' Makets—Stack, Garrett (Auctioneer).

465 Wellington Street-Hesford, Richard (Draper).

# North Perth.

25 Albert Street-Jones, Wm. Thos.

#### Pingelly.

East Brookton, Aldersyde, 18-Mile Siding—Webb, V. W. Wickepin, Ardgowan—Marshall, T. S.

#### Roebourne.

Coolawaniah Station, via Roebourne-Von Pestalozzie, F. C.

Hamersley Station, via Roebourne—Straker, C. M. Read, B. O. Maroomah Station, via Onslow—Roberts, Percy. Millstream Station, via Roebourne—Delaporte, B.

Irvine, C. R. Mulga Downs, via Roebourne—Canning, A. Criddle, S. J.

Yanrey Station, via Onslow-Twitchin, Henry. Yanrey Station, via Onslow-Depledge, T. F. Yarraloola Station, via Onslow-Paterson, Keith.

Swan.

Gosnells-Lambert, Wm. John.

# Toodyay.

Wongamine—Lawler, M. G. Goomalling—Cockey, Dr. Edmund Pereival. Dandanning—Strugnell, Wm. Laurence.

### Wagin.

Alterhagen, E. Wagin-Kruger, Friedrich, W. Beaufort River-Church, George. Dongoloeking, E. Wagin-Rankine, Gavin G. Lime Lake-Cassels, Wm. (Teacher). Llanfair, via Kojonup-Hustler, James B. Merilup, E. Wagin-Harris, W. H. A. Wagin-Williams, A. G.

### Williams-Narrogin.

Manaring, via Narrogin—Hurst, William. Popanyinning—Calvert, W. J. (Teacher). Traysurin—Ledwith, T. Yilliminning (P.W.D.)—O'Driscoll, T. D. Cuballing—Lacey, F.

Yilgarn.

Beorabbin-Scott, W. H.

York. Malycening, via Cunderdin—Eaton, Albert.

# CANCELLATIONS.

# Albany. Warriup-Hassell, E. A.

Avon. Westonia—Dick, A. H. Stuckey, N. S.

Brown Hill-Ivanhoe. Golden Ridge-Ross, H. H.

Bunbury. Australind-Clifton, Joseph.

Claremont. Cottesloe Beach-Jenner, T. E.

Geraldton-Mills, Joshua.

Irwin. Arrino-Turner, W. J.

Menzies.

Menzies-Dunmall, Wm. Moore.

Moora-Male, James.

Mt. Magnet Lennonville—Thring, W. F.

Murray-Wellington. Roelands-Stevens, (Mrs.) L.

Nelson. Mickalarup, via Dwalganup-McGregor, R.

Perth. Electoral Department—Esmond, F. J. Crown Law Department—Butler, E. Y.

Toodyay. Wyalcatchem-Thurston, V. T.

Wagin. Tamacurrie—Moran, C. J.

Filgarn. Boorabbin-McGowan, W. R.

York. Nalycening-McGinniss, Edith R.

> H. G. HAMPTON, Under Secretary for Law.

# ERRATA.

IN notice reading Boulder Lots 1867, 1868, and 1882, on pages 3749, 3912, 3948, 4029, and 4068, open for leasing on and after 30th September, 1914, in lieu of Boulder Lots read South Boulder Lots.

# R. CECIL CLIFTON,

Under Secretary for Lands.

# REDUCTION OF UPSET PRICE.

Department of Lands and Surveys, 9. Perth, 2nd October, 1914. Corr. 12457/09. HIS Excellency the Governor in Executive Council has been pleased to approve of the Upset Price of Denmark Lot 371 being reduced to £122.

R. CECIL CLIFTON, Under Secretary for Lands.

# LOTS OPEN FOR LEASING FOR CULTIVATION.

Department of Lands and Surveys,

Perth, 2nd October, 1914.

IT is hereby notified, for general information, that the undermentioned Lots are available for leasing, subject to the Regulations for the Leasing of Town and Suburban Lands for Cultivation, on and after the dates specified in the Schedule below :-

Corr. No.	Town.	Lot Nos.	Capital Value.	Annual Rental.	Open	Applications to be lodged at	Remarks.
10068/12 11700/11 9932/13 429/13 2439/14 459/90	Wagin Bridgetown Dwellingup Bejoording Murray Swan	Lot 746 Lot 400 Lot 155 Lot 149 Loc. 1075 Loc. 2736	£25 £16 13s. 4d. £16 13s. 4d. £43 6s. 8d. £70 £16 13s. 4d.	15s. 10s. 10s. £1 6s. £2 2s. 10s.	7th October do. do. do. do. do. do.	Wagin Bridgetown Perth Northam Perth Perth	Reserve 1654 is hereby re-
381/13 5123/05	Bejoording Southern Cross	Lot 150 Lots 48 and 49	£43 6s. 8d. £23 6s. 8d. each	£1 6s. 14s. each	14th October do.	Northam Southern Cross	duced. Lots 48 and 49 are subject to the payment within 30 days of £5 155.6d. each for the improvements existing thereon.
2641/13 10084/12 822/06 820/06 821/06 8761/08	Cuballing Darkan Bedfordale Bedfordale Bedfordale Cunderdin	Lot 363 Lot 135 Lot 27 Lot 25 Lot 24 Lot 51	£23 6s. 8d. £16 13s. 4d. £20 £16 13s. 4d. £16 13s. 4d. £16 13s. 4d. £16 13s. 4d.	14s. 10s. 12s. 10s. 10s. 10s.	21st October do. do. do. do. do.	Narrogin Narrogin Perth Perth Perth Northam	Subject to the payment, with- in 30 days, of £17 155. for the improvements existing there-
5354/9	Grass Valley	Lots 110 and 111	£30 each	18s. each	do.	Northam	on.
<b>413∤</b> 07	Kojonup	Lot 32 Lots 38, 39 and 45	£30 £23 6s. 8d. each	18s. each 14s. each	do. do.	Katanning	
		Lots 150, 151 and 153	£20 each	12s. each	do.	1 ·	
	•	Lots 40, 41 152, 154, 156 and 158	£16 13s. 4d. each	10s. each	do.		
6013/07	Wungong	Lots 7, 10, 33 34 and 42	£40 each	£1-4s. each	do.	Perth	
		Lots 24, 25 and 30	£36 13s. 4d. each	£12s. each	do.		
		Lots 13, 31, 32, 43, 44 and 47	£33 6s. 8d. each	£1 each	do.		
		Lot 48	£30	18s.	do.		

Selection is limited to ONE LOT to each person unless otherwise stated.

Plans showing the arrangements of the Lots referred to will shortly be obtainable at this office and the various District or Branch Land and Survey Offices.

Applications may be lodged at the offices mentioned at any time prior to the dates specified, and any applications so lodged will be deemed to have been lodged on that day.

lodged will be deemed to have been lodged on that day. In the event of two or more applications for the same lot, priority will be determined as prescribed by Section 17 of "The Land Act, 1898," and Section 2 of "The Land Act Amendment Act, 1900." In the event of any applicant obtaining a lot on which there are improvements not erected or owned by such applicant, he shall pay the fair value of such improvements to Clerk in charge of the District or Branch Land and Survey office at the place mentioned before his application is approved. Intending applicants are requested to lodge their applications before the date specified, and are reminded that it is unnecessary to employ an agent, as applications may be lodged personally or sent through the post. Each of the above mentioned lots will be leased on the condition that the purchaser or his transferees shall not at any time abtein or hold a license for the sale of intervient in club lot purchased

at any time obtain or hold a license for the sale of intoxicating liquor on the lot purchased.

R. CECIL CLIFTON, Under Secretary for Lands.

# LAND BOARD NOTICE.

Department of Lands and Surveys Perth, 2nd October, 1914. Corres. 1995/10. IT is hereby notified, for general information, that the Boad appointed under Section 14, paragraph 3, of "The Land Act Amendment Act, 1906," to deal with simul-taneous applications, will sit at the undermentioned place, date, and time:-

Lands and Survey Office, Geraldton, on Wednesday, 14th October, commencing at 11 a.m.:-

Victoria Loc. 3172, on Plan 157/80, D2.

Late Reserve 6753, on Plan 157, D4. Northampton Sub. Lot 284, at Northampton.

R. CECIL CLIFTON

Under Secretary for Lands.

#### TOWN LOTS OPEN FOR LEASING BY PUBLIC AUCTION.

# Department of Lands and Surveys, Perth, 18th September, 1914.

IT is hereby notified, for general information, that the undermentioned lots are available for leasing, subject to the Regulations for the Leasing of Town and Suburban Lands, on and after the dates specified in the schedule below:

9812/06—DUMBLEYUNG, 207, £70 (£2 16s.); 208, £50 (£2); 217, £45 (£1 16s.); 209, 210, 211, 227, £40 each (£1 12s. each); 213, 214, 215, 218, £35 each (£1 8s. each); 223, 224, 225, 226, £30 each (£1 4s. each); 219, 220, 221, £25 each (£1 each).

The leasehold interest in these lots will be submitted to auction, at DUMBLEYUNG, on THURSDAY, 15th OCTOBER, 1914, at 10.30 a.m.

Lots 212 and 222 have been excepted from leasing and occupation as Reserve 15626.

Plans showing the arrangements of the lots referred to are now obtainable at this office and the various District or Branch District Land and Survey offices.

In the event of any applicant obtaining a lot on which there are improvements, not erected or owned by such applicant, he shall pay the fair value of such improve-ments to the Minister for Lands in the manner provided by Clause 16 of the above Regulations.

R. CECIL CLIFTON, Under Secretary for Lands.

### TOWN LOTS OPEN FOR LEASING.

Department of Lands and Surveys Perth, 2nd October, 1914.

IT is hereby notified, for general information, that the undermentioned Lots are available for leasing, subject to the Regulations for the Leasing of Town and Suburban Lands, on and after the dates specified below, at the annual rentals shown in brackets:-

# OPEN WEDNESDAY, 30th SEPTEMBER, 1914.

Applications to be lodged at Kalgoorlie:-14131/03.—SOUTH BOULDER, Lot 1867, £12 10s. (10s.)

14134/03.—SOUTH BOULDER, Lot 1882, £12 10s. (10s.)

14132/03.-SOUTH BOULDER, Lot 1868, £12 10s. (10s.).

# OPEN WEDNESDAY, 7th OCTOBER, 1914.

Applications to be lodged at Northam :---

8247/12-NUNGARIN, Lot 20, £50 (£2).

Applications to be lodged at Wagin:-

2633/12-WAGIN, Lot 886, £18 15s. (15s.).

Applications to be lodged at Northam :--

2090/14-\*DALWALLINU, Lot 40, £22 10s. (18s.).

Applications to be lodged at Albany:-11259/12—\*ONGERUP, Lot 30, £70 (£2 16s.). 10246/12—\*ONGERUP, Lot 34, £50 (£2). 11258/12—\*ONGERUP, Lot 29, £50 (£2).

11265/12-*ONGERUP, I	ot 45, £40 (£1 12s.).
11260/12-*ONGERUP, I	ot 31, £40 (£1 12s.).
10858/12-*ONGERUP, I	ot 38, £35 (£1 8s.).
1845/13-*ONGERUP, Lo	t 58, £35 (£1 8s.).
11271/12*ONGERUP, L	ot 55, £30 (£1 4s.)
11249/12-*ONGERUP, L	ot 16, £25 (£1.).
11246/12-*ONGERUP, L	
11245/12—*ONGERUP, L	ot 11, £17 10s. (14s.).
Annitions to be To	

Applications to be lodged at Beverley:-4697/14—\*DWARDÄ, Lot 13, £25 (£1).

Applications to be lodged at Bunbury:-5368/02-COLLIE, Lot 719, £15 (12s.).

Applications to be lodged at Geraldton:-3040/13-GERALDTON, Lot 758, £60 (£2 8s.). Subject to the payment, within thirty days, of 15s. for the improvements of fencing on its front and back boundaries existing thereon.

Applications to be lodged at Northam:— 990/13—\*YARDING, 1, 6, 7, 11, and 16, £25 each (£1 each); 2, 3, 4, 5, 12, 13, 15, 24, and 25, £22 10s. each (18s. each); 17 and 32 £20 each (16s. each); 18, 19, 21, 22, 23, 26, 29, 30, and 31, £15 each (12s. each). Lots 14, 20, 27, and 28 have been excepted from leasing and computing as preserved 15501 occupation as Reserve 15591.

Applications to be lodged at Bridgetown:-

14012/11—BOYANUP, Lot 118, £25 (£1); Lot 119, £22 10s. (18s.); Lots 120, 121, 123, 124, 126, 131, and 132, £15 each (12s. each); Lots 125, 127, 128, 129, 130, 133, 134, 135, and 136, £12 10s. each (10s. each). Lot 122 has been excepted from leasing and occupation as Descent 15925 Reserve 15235.

OPEN WEDNESDAY, 14th OCTOBER, 1914.

Applications to be lodged at Perth:-3038/13-PARKERVILLE, 116, £12 10s. (10s.).

Applications to be lodged at Northam:-

8414/11-WYALKATCHEM, 41, £12 10s. (10s.).

6194/13-BRUCE ROCK, 18, £20 (16s.).

Applications to be lodged at Narrogin:-

2388/13—NARROGIN, 908, £40 (£1 12s.); 909, 910, and 947, £30 each (£1 4s. each); 917, £25 (£1). Lots 908, 909, and 910 are subject to the payment within thirty days of £1 5s., £1 5s., and 16s. respectively for the improvements existing thereon.

Applications to be lodged at Geraldton:-

4209/13—HOWATHARRA, Lot 106, £12 10s. (10s.). 3582/12—HOWATHARRA, Lot 107, £12 10s. (10s.).

Applications to be lodged at Northam:-

861/13-KUNUNOPPIN, Lot 40, £25 (£1). 9518/12-KUNUNOPPIN, Lot 78, £37 10s. (£1

10s.). 11224/02-GOOMALLING, Lot 257, £22 10s. (18s.). 6706/12-BAANDEE, Lot 17, £12 10s. (10s.).

Applications to be lodged at Kalgoorlie:-

6243/05.-KALGOORLIE, Lot 2243, £40 (£1 12s.).

8191/01.-BOULDER, Lot 1192, £12 10s. (10s.). 1403/05.—SOUTH BOULDER, Lot 824, £12 10s.

(10s.).

9645/99.-SOUTH BOULDER, Lot 130F, £12 10s. (10s.).

# OPEN WEDNESDAY, 21st OCTOBER, 1914.

Applications to be lodged at Perth:-

2863/14—DWELLINGUP, Lots 168 and 169, £12 10s. each (10s. each). Subject to the payments, within thirty days, of £25; Lot 168, and £15, Lot 169, for the value of the improvements existing thereon.

6013/07-WUNGONG, Lots 84, 90, and 91, £15 each (12s. each); Lots 85, 86, 87, 88, 89, 92, 93, 94, 95, and 96, £12 10s. each (10s. each). Lots 11, 12, 49, 97, and 98 have been excepted from leasing and occupation as Reserve 12128.

Applications to be lodged at Narrogin: --

5614/13—\*KULIN, Lot 40, £25 (£1); Lots 37, 38, 39, 41, 48, 51, 52, 53, 54, 55, 57, and 64, £20 each (16s. each); Lots 42, 43, 44, 45, 46, 47, 58, 61, 62, and 63, £15 each (12s. each).

Applications to be lodged at Northam:-

7005/12-DOODLAKINE, Lot 102, £32 10s. (£1 6s.).

# OPEN WEDNESDAY, 28th OCTOBER, 1914.

Applications to be lodged at Kalgoorlie:-3192/10—BOULDER, Lot 616, £30 (£1 4s.). 11541/01—BOULDER, Lot 1516, £15 (12s.). 3486/08—BOULDER, Lot 2265, £15 (12s.). 3740/08—BOULDER, Lot 2264, £15 (12s.). 9598/99—SOUTH BOULDER, Lot 83F, £12 10s.

(10s.) 3566/01-BOULDER, Lot 1354, £15 (12s.). Subject to the payment, within thirty days, of £56 for the im-provements existing thereon.

# OPEN WEDNESDAY, NOVEMBER 4th, 1914.

Applications to be lodged at Kalgoorlie:-

Appreciations to be todged at Radgorite:-12119/08-BOULDER, Lot 2441, £25 (£1). 2631/05-BOULDER, Lot 1874, £12 10s. (10s.). 12607/05-BOULDER, Lot 1666, £12 10s. (10s.). 14113/00-KALGOORLIE, Lot 1676, £20 (16s.). 3770/14-LAVERTON, Lots 75, 131, 141, 170, and 171, £20 each (16s. each); Lots 76, 78, 79, 124, 132, 163, 165, 166, 169, and 168, £15 each (12s. each). 6339/07-LAKE VIEW, Lot 539, £12 10s. (10s.). 588 improvements

£88 improvements.

14091/03-SOUTH BOULDER, Lot 1739, £12 10s.

(10s.). £4 improvements. 13153/04—SOUTH BOULDER, Lot 908, £12 10s. (10s.). £15 improvements. 13141/04—SOUTH BOULDER, Lot 911, £12 10s.

(10s.). £25 improvements. 1051/04—KALGOORLIE, Lot 1791, £12 10s. (10s.). £120 improvements

5119/00-KALGOORLIE, Lot 1194, £12 10s. (10s.). £50 improvements. 8397/10—KALGOORLIE, Lot 2865, £12 10s. (10s.).

£58 improvements

1434/01-BOULDER, Lot 1195, £12 10s. (10s.). £42 improvements.

\$493/00-BOULDER, Lot 775, £12 10s. (10s.) £9 improvements.

9314/05-LAVERTON, Lot 9, £20 (16s.). £50 improvements.

Plans showing the arrangements of the lots referred to are now obtainable at this office and the various District or Branch District Land and Survey Offices.

Applications may be lodged at the offices mentioned at any time prior to the dates specified, and any appli-cations so lodged will be deemed to have been lodged on the specified day.

In the event of two or more applications for the same lot, priority will be determined as prescribed by Section 17 of "The Land Act, 1898," and Section 2 of "The Land Act Amendment Act, 1900."

In the event of any applicant obtaining a lot on which there are improvements not erected or owned by such applicant, he shall pay the fair value of such improvements to the Minister for Lands in the manner provided, by Clause 16 of the above Regulations.

Intending, applicants are requested to lodge their applications before the date specified, and are reminded that it is unnecessary to employ an agent, as applica-tions may be lodged personally or sent through the post.

\*Each of the above-mentioned lots in townsites marked with an asterisk, exclusive of reserves, will be leased on the condition that the purchaser or his transferees shall not at any time obtain or hold a license for the sale of intoxicating liquor on the lot purchased.

†Subject to the condition that the lessee shall not carry on, or permit or suffer to be carried on, on this lot any trade or business whatsoever without the consent in writing of the Minister for Lands being first obtained.

R. CECIL CLIFTON,

Under Secretary for Lands.

# LAND OPEN FOR SELECTION. Department of Lands and Surveys Perth, 2nd October, 1914.

IT is hereby notified, for general information, that . His Excellency the Governor in Executive Council has been pleased to approve of the areas scheduled hereunder being made available for selection under "The Land Act, 1898," and its amendments. The selector of a Homestead Farm from any location available under Part VIII. must take the balance thereof under Conditional Purchase, and a selector of a portion of any

location available under Part VI. must take the balance of same under Grazing Lease Conditions.

The areas which are open under Part V. are open under Section 55 (Residential Conditions), and only under Section 56 (Non-residential Conditions), in the only persons already holding their full complement under Section 55 in the immediate vicinity.

The lands marked with an asterisk are available under Part VI.

Applications must be lodged at the Local Land Office for the District in which the land is situated.

Any application may be lodged before the fixed date, but will be treated as having been received on that day; if there are more applicants than one for any lot, the application to be granted will be determined by the Land Board, and should any lands remain unselected such will continue available until applied for or otherwise dealt with.

If a Land Board sitting becomes necessary, after the closing of the date for receiving applications, notice will be given in the Government Gazette and at least one newspaper advising the applicants for the blocks of the date, time, and place of the meeting of the Board, to deal with the matter; but it shall not be obligatory on the Department to give any other notice.

If an applicant wishes to appear before the Land Board in person, he may apply to the Head Office or to the Clerk in Charge of any of the District or Branch Land Offices for a certificate to the Railway Depart-ment, which, on presentation at the nearest Railway Station, will entitle him to a Return Ticket, at Excur-sion Rates, to the place where the Board will sit, available for seven days from the date of issue.

Land specified as carrying an Agricultural Bank advance which is situated within 15 miles of a railway or authorised railway is available subject to the special or authorised railway is available subject to the special conditions that an expenditure of not less than one-fourth of the amount set out shall be made on prescribed improvements in each of the first four years of the lease; but this shall not release the holder from any covenant in the Agricultural Bank Mortgage requiring the im-provements to be made at an earlier date. Such advance is subject to the word expedition generating the first four is subject to the usual condition governing a loan from the Agricultural Bank, particulars of which may be had on application to the Managing Trustee. Appli-cations for advance must be accompanied by a fee of one per cent.

# SCHEDULES

# OPEN WEDNESDAY, 7th OCTOBER, 1914. BRIDGETOWN LOCAL LAND DISTRICT.

Nelson District (near Big Hill Brook).

Corr. No. 1712/14.

Open, under Parts V. and VIII. (Plan 442/80.)

Location No.	Area.	Price per acre.
6354 6357	a. r. p. 187 1 0 183 3 0	£ s. d. 0 17 6 1 2 0

# OPEN WEDNESDAY, 14th OCTOBER, 1914. ALBANY LOCAL LAND DISTRICT.

Hay District (near Irwin Inlet).

Corr. No. 2015/12. Open, under Parts V., VI., and VIII. (Plan 456/80,

A1.) The vacant unsubdivided Crown land on Section A1 of Plan 456/80, West of Irwin Inlet, South of the main road from the Franklin River to the Bow River; subject to survey and classification, after which prices will be fixed.

# NORTHAM LOCAL LAND DISTRICT. Avon District (near Korrelocking).

Corr. No. 5209/14. Open, under Part VI. (Plan 33/80S, E & F4.)

Location No.	Area,	Price per acre.
18241*	a, r. p. 310 2 0	£ s. d. 0 9 0

Avon District (near Wyalkatchem). Corr. No. 3568/14. Open, under Part VI. (Plan 33/80, D3.)

Locat No.		Area.	Price per acre.
15724* 19951*		acres. 709 704	£ 8 0 7 6

WAGIN LOCAL LAND DISTRICT. Williams District (near Kukerin). Corr. No. 9831/09. Open, under Part V. (Plan 386/80, F4.)

Location No.	Area.	Price per acre.
11482	acres. 500	£ s. d. 0 10 0

# BEVERLEY LOCAL LAND DISTRICT. Avon District (near Quairading).

Corr. No. 3095/14.

Open, under Parts V. and VI. (Plan 343B/40, E & F1.)

Location No.	Area	Price per acre.
19873*	acres. 267	£ s. d. 0 6 6

BRIDGETOWN LOCAL LAND DISTRICT. Sussex District (near Calgardup Brook). Corr. No. 3377/14.

Open under Parts V. and VIII. (Plan 440/80, A2.)

Location No.		Area.	]	Price per acre.			
1202		n. r. 1 124 0.	0	<b>£</b> 0	в. 17	d 6	
1202		n. r. 1 124 0	0	2	<u>.</u>		

Sussex District (near Calgardup Brook). Corr. No. 3377/14. Open under Part VI. (Plan 440/80, A3.)


Location No.			Area.		rice r aci	
*1203 *1204			acres. 641 455	<b>1</b> 0 0	s. 10 10	d. 6 6

# OPEN WEDNESDAY, 21st OCTOBER, 1914.

BEVERLEY LOCAL LAND DISTRICT.

Avon District (near Corrigin).

Corr. No. 6471/13. Open under Parts V. and VI. (Plan 344/80, D4.)



# BRIDGETOWN LOCAL LAND DISTRICT.

Nelson District (near Big Hill Brook).

Corr. No. 1712/14, Open under Parts V, and VIII. (Plan 442/80.)

Location No.	Area	Price per acre.		
6355 6356	a. r. p. 161 1 0 159 1 0	£ s. d. 1 2 0 1 1 0		

Nelson District (near Balingup Brook). Corr. No. 3526/08.

Open under Parts V. and VIII. (Plan 414/80.) Subject to elassification and pricing and that a right he reserved to the holders of Timber Lease 257/113 to construct and use tramways through or upon the said land and to employ locomotive engines or other motive power and wagons for the haulage of timber thereon.

Location No.	Area,	Price per acre
3918	a. r. p. 66 3 0	£ s. d.
		1

# BUNBURY LOCAL LAND DISTRICT.

Murray District (near Crossman River). Corr. No. 1426/93. Open under Parts V., VI., and VIII. (Plan 384/80,

Open under Parts V., VI., and VIII. (Plan 384/80, C & D 1 & 2.) (Subject to classification, survey, and pricing.)

Location No.	Area.
Late 8158	acres. 9976

# KATANNING LOCAL LAND DISTRICT. Kojonup District (near Nyabing). Corr. No, 9414/13.

Open under Part VI. (Plan 408/80, F3 & 4.)

	Location No.	Area,	Price per acre.
а) - с - ал - а	*7260	acres. 778	£ s. d. 0 7 0

Plantagenet District (near Cranbrook). Corr. No. 242/13.

Open under Part V. (Sec. 55). (Plan 445/80, Al.) The area comprised within the closed road extending along the North and part of the East boundaries of Plantagenet Location 360 from its North-West corner Eastward and Southward to Road No. 4725. The land is available only to the owners of land

The land is available only to the owners of land abutting thereon, at £1 per acre in addition to the cost of survey. The Crown Grant will not issue until those of the adjoining holdings in the same name are about to issue.

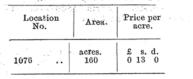
# NORTHAM LOCAL LAND DISTRICT, Melbourne District (near Wongan Hills).

Corr. No. 9559/08. Open under Section 60 only. (Plan 57/80, D4.)

Location No.	Area,	Price per acre.
2599	acres. 20	£ s. d. 1 6 6

PERTH LOCAL LAND DISTRICT. Murray District (near Keysbrook).

Corr. No. 10004/13. Open under Parts V. and VIII. (Plan 380/80, D1.)



R. CECIL CLIFTON. Under Secretary for Lands.

# LAND OPEN FOR SELECTION.

Department of Lands and Surveys, IT is hereby notified, for general information, that the lands described hereunder will be available for selection on the days as hereinafter shown, under Parts V. and VIII. of the Land Act and its Amendments,

and the Regulations framed thereunder. The lands marked with an asterisk are also available under Part VI.

Applications must be lodged at the Local Land Office for the District in which the land is situated.

Any application may be lodged before the fixed date, Any application may be lodged before the fixed date, but will be treated as having been received on that date; if there are more applicants than one for any lot, the application to be granted will be determined by the Land Board, and should any lands remain un-selected such will continue available until applied for or otherwise dealt with.

If a Land Board sitting becomes necessary, after the closing of the date for receiving applications, notice will be given in the *Government Gazette* and at least one newspaper advising the applicants for the blocks of the date, time, and place of the meeting of the Board, to deal with the matter; but it shall not be obligatory on the Department to give any other notice.

If an applicant wishes to appear before the Land Board in person, he may apply to the Head Office or the Clerk in Charge of any of the District or Branch Land Offices for a certificate to the Railway Depart-Land Offices for a certificate to the Railway Depart-ment, which, on presentation at the nearest Railway Station, will entitle him to a Return Ticket at Excur-sion Rates, to the place where the Board will sit, available for seven days from the date of issue.

Land specified as carrying an Agricultural Bank advance is available subject to the special condition that an expenditure of not less than one-fourth of the amount set out shall be made on prescribed improvements in each of the first four years of the lease; but this shall not release the holder from any covenant in the Agri-cultural Bank Mortgage requiring the improvements to be made at an earlier date. Such advance is subject to the usual conditions governing a loan from the Agricultural Bank, particulars of which may be had on application to the Managing Trustee. Applications for advance must be accompanied by a fee of one ner cent. an expenditure of not less than one-fourth of the amount per cent.

The areas which are open under Part V. are open under Section 55 (Residential Conditions), and only under Section 56 (Non-residential Conditions) to those persons already holding their full complement under Section 55 in the immediate vicinity.

# OPEN WEDNESDAY, 7th OCTOBER, 1914.

ALBANY LOCAL LAND DISTRICT.

Plantagenet District.

Corres. 6131/12

Denmark Lot 400, containing 103% acres, at 15s. Denmark Lot 400, containing 103% acres, at 15s. per acre; being Frank Bayley's abandoned Conditional Purchase 32026/55 (Part V. only). (Plan 452C/40.) (Subject to the conditions published in the *Govern-*ment Gazette, 18th March, 1910, page 751.)

# BRIDGETOWN LOCAL LAND DISTRICT. Nelson District.

Corres. 6354-5/12. \*Nelson Location 6137, containing 1,100 acres, at 7s. 6d. per acre; being J. Swift's forfeited Homestead Farm 18570/74 and Grazing Lease 7832/68. (Plans 415/80, E & F4, 438/80, E1.)

Corres. 2000/14.

Nelson Location 5503, containing 160 acres, at 16s. per acre; being J. K. Kannegeiser's abandoned Home-stead Farm 20166/74. (Plan 443/80, A2.)

# BUNBURY LOCAL LAND DISTRICT. Williams District.

Corres. 10749/08. Williams Location 8531, containing 300 acres, subject to classification and pricing; being R. W. Miller's for-feited Conditional Purchase 6872/56. (Plan 384/80, B2.)

# Wellington District.

Corres. 15121/11. Wellington Location 2968, containing 160 acres, at 9s. per acre; being C. Peck's forfeited Homestead Farm 18047/74. (Plan 410/80, C2 & 3.)

# GERALDTON LOCAL LAND DISTRICT. Murchison District.

Corres. 557/13. Murchison Location 21, containing 583 acres, at 13s. per acre; being J. Putala's forfeited Conditional Pur-chase 33009/55 and Homestead Farm 19159/74. (Plan 191/80, A3; Geraldine, Sheet 1.)

# Victoria District.

Corres. 691/13. Victoria Location 6834, containing 1,006 acres: 706 acres at 13s. 6d. per acre, and \*300 acres at 5s. 6d. per acre; being S. R. Exten's forfeited Homestead Farm 19172, Conditional Purchase 33047, and Grazing Lease 8311/68. (Plan 157/80, F1; Bindu, Sheet 2.)

# Corres. 13186-7/11 and 13284/11.

Victoria Location 5537, containing 1,000 acres, at 16s. 3d. per acre; being Coombe & Lee's forfeited Con-ditional Purchase 30644/55 and Homestead Farm 17661/74 and 17662/74. (Plan 128/80, A3; Pintharuka, Sheet 2.)

# KATANNING LOCAL LAND DISTRICT. Kent District.

Corres. 9474-5/12.

Kent Location 396, containing 1,000 acres, at 12s. 6d. per acre; being J. Carstair's forfeited Conditional Pur-chase 32527/55 and Homestead Farm 18877/74. (Plan 418/40; Lake Pingarup.)

# Kojonup District.

Corres. 6107/07. Kojonup Location 4783, containing 160 acres, subject to elassification and pricing; being H. M. Yates' for-feited Homestead Farm 9358/74. (Plan 416D/40, A3 & 4.)

### NARROGIN LOCAL LAND DISTRICT. Avon District.

# Corres. 9151-2/11; D.O. 34/13.

Avon Location 14504, containing 1,000 acres, subject to classification and pricing; being R. Walker's for-feited Conditional Purchase 30018/55 and Homestead Farm 17158/74. (Plan 377/80, D2 & 3; Geetarning, Sheet 2.)

# Williams District.

Corres. 11685/10.

Williams Location 9898, containing 160 acres, at 11s. 6d. per acre; being A. Edward's forfeited Homestead Farm 15432/74. (Plan 378C/40, D4.)

# NORTHAM LOCAL LAND DISTRICT. Avon District.

Corres. 77-78/13. \*Avon Location 14320, containing 1,339 acres, at 9s. per acre; being T. McGrath's forfeited Homestead Farm 19134/74 and Grazing Lease 8272/68. (Plan 35/80, B1; Lake Brown, Sheet 1.) Corres. 9618-19-20/12.

Avon Location 18321, containing 991 acres: 640 acres at 19s. per acre, and \*351 acres at 4s. 6d. per acre; being E. A. Dewhurst's forfeited Homestead Farm 18887/74, Grazing Lease 8046/68, and Conditional Purchase 32541/55. (Plan 5/80; Yawerlin, Sheet 2.)

Corres. 8922-3/12. \*Avon Location 12184, containing 744 acres, at 6s. per acre; being W. Phillip's forfeited Grazing Lease \$306/68 and Homestead Farm 18806/74. (Plan 25/80, D1.)

Corres. 6247/10. \*Avon Location 16684, containing 275½ acres, at 7s. 6d. per acre; being J. Gillespie's forfeited Condi-tional Purchase 8696/56. (Flan 33/80, B2.)

# PERTH LOCAL LAND DISTRICT. Swan District.

Corres. 6893/13.

Swan Location 2715, containing 160 acres, at 5s. 6d. per acre; being F. Binghom's forfeited Homestead Farm 19756/74. (Plan 31/80, D3.)

# WAGIN LOCAL LAND DISTRICT. Williams District.

Corres. 311-312/13.

Williams Location 9703, containing 1,000 acres, at 12s. 6d. per acre; being R. D. McEntyre's forfeited Conditional Purchase 32963/55 and Homestead Farm 19132/74. (Plan 408/80; Pingarning Subdivision.)

Corres. 4545/09; D.O. 539/13.

Williams Location 6861, containing 160 acres, at 10s. 6d. per acre; being W. Lloyd's forfeited Homestead Farm 12560/74. (Plan 408/80, D3.)

Corres. 4737/03.

Williams Location 2786, containing 160 acres, subject to classification and pricing; being J. A. Finlay's for-feited Homestead Farm 2599/14. (Plan 409A/40C.)

# OPEN WEDNESDAY, 14th OCTOBER, 1914 ALBANY LOCAL LAND DISTRICT. Plantagenet District.

Corres. 8469/04. Plantagenet Location 1436, containing 160 acres (sub-ject to classification and pricing); being J. Right's forfeited Homestead Farm 5519/74. (Plan 445/80, A4.)

Corres. 7557/12. Plantagenet Location 3514, containing 160 acres, at 13s. 6d. per acre; being A. L. Archer's forfeited Home-stead Farm 18678/74. (Plan 451/80, B3.)

Corres. 4255/09.

Plantagenet Location 2453, contaning 160 acres (sub-ject to classification and pricing); being W. J. Roger's forfeited Homestead Farm 12526/74. (Plans 444/80, F4, and 445/80, A4.)

Kojonup District.

Corres. 12046/03.

Kojonup Location 2698, containing 160 acres (sub-ject to classification and pricing); being W. Harrison's forfeited Homestead Farm 3822/74. (Plan 437/80, D4.)

# BEVERLEY LOCAL LAND DISTRICT.

Avon District.

Corres. 11331/10.

Avon Location 13647, containing 750 acres, at 15s. 6d. per acre; being J. R. Norris' forfeited Conditional Purchase 27521/55. (Plan 344/80, E4.)

(Subject to the payment of Agricultural Bank mortgage.)

Corres. 9708 and 9709/12.

Avon Location 18841, containing 498 acres, at 11s. 6d. per sere; being A. J. L. Branley's forfeited Conditional Purchase 32585/55 and Homestead Farm 18917/74. (Plan 378B/40, E1.)

# BRIDGETOWN LOCAL LAND DISTRICT. Nelson District.

Corres. 5639/12.

Nelson Location 5191, containing 146 acres (subject to classification and pricing); being P. J. Wheeler's forfeited Homestead Farm 18507/74. (Plan 442/80, C3; Warren River, Sheet 4.)

Corres. 7882/07. Nelson Location 3740, containing 120 acres (subject to classification and pricing); being E. Rodda's for-feited Homestead Farm 10239/74. - (Plan 439/80, A3.)

# GERALDTON LOCAL LAND DISTRICT.

Victoria District. Corres. 12112/10.

\*Victoria Location 5564, containing 685 acres, at 6s. per acre; being A. Marsland's abandoned Grazing Lease 5980/68. (Plan 95/80, F4.)

# Corres. 6404/13.

\*Victoria Location 6209, containing 300 acres, at 6s. 6d. per acre; being J. P. Lauder's abandoned Grazing Lease 8666/68. (Plan 157A/40, B2.)

# KATANNING LOCAL LAND DISTRICT. Kojonup District.

Corres. 3503/04.

Ewlyamartup A.A. Lot 4, containing 160 acres (subject to classification and pricing); being F. Kleemann's forfeited Homestead Farm 4629/74. (Plan 417D/40, A3.)

Corres. 12682/10.

Kojonup Location 6305, containing 160 acres, at 9s. per acre; being A. V. Watt's abandoned Homestead Farm 15128/74. (Plan 437/80, E4.)

Corres. 7437/10. Kojonup Location 6047, containing 158½ acres, at 11s. per acre; being E. W. Buckley's forfeited Home-stead Farm 14896/74. (Plan 437/80, A1.)

Corres. 4279, 4280, and 4281/14. Kojonup Location 6616, containing 1,350 acres: 518 acres at 12s. per acre, \*832 acres at 6s. 6d. per acre; being Dave Singh's cancelled applications. (Plan 437/80, C2 & 3; Ryan Brook.)

Corres. 9467/13.

\*Kojonup Location 7254, containing 895 acres, at 5s. per acre; being F. Gallinat's abandoned Grazing Lease 8889/68. (Plans 407/80, A4, and 408/80, F4.)

Kent District. Corres. 7066 and 7067/12. Kent Location 392, containing 1,000 acres, at 10s. per acre; being L. Urwin's forfeited Conditional Pur-chase 32166/55 and Homestead Farm 18633/74. (Plan 418/80; Lake Pingarup.)

# NARROGIN LOCAL LAND DISTRICT. Williams District.

Corres. 9375/13 and 9377/13. \*Williams Location 11542, containing 789 acres, at 7s. 6d. per acre; being F. Thompson's forfeited Con-ditional Purchase 34166/55 and Homestead Farm 19938/74. (Plan 385C/40, E3.)

# NORTHAM LOCAL LAND DISTRICT. Avon District.

Corres. 14360/11. Avon Location 12096, containing 160 acres, at 16s. per acre; being A. A. Muldoon's forfeited Homestead Farm 17768/74. (Plan 34/80, A1.)

Corres. I6896 and 16897/10. Avon Location 14020, containing 789 acres, at 12s. per acre; being W. G. Pilkington's forfeited Condi-tional Purchase 28497/55 and Homestead Farm 16038/74. (Plan 35/80, B3; Goomarin, Sheet 2.)

Corres. 13681/11 and 6035/12.

Avon Location 19387, containing 465 acres: 100 acres at 20s. per acre, \*365 acres at 4s. 6d. per acre; being J. L. Loller's forfeited Conditional Purchase 30711/55 and Grazing Lease 7818/68. (Plan 25/80, D2 & 3.)

# Victoria' District.

Corres. 6527 and 6528/10. Victoria Location 4447, containing 585 acres (subject to re-classification and pricing); being E. E. Aspinall's forfeited Conditional Purchase 26463/55 and Homestead Farm. 14698/74. (Plan 89/80, D2; Jibberding Subdivision.)

Melbourne District. Corres. 1287/13 and 4271/13. Melbourne Location 2785, containing 800 acres: 240 acres at 15s. per acre, \*560 acres at 7s. per acre; being W. Harvey's forfeited Grazing Lease 8525/68 and Con-ditional Purchase 33170/55. (Plan 57/80, D2.)

# PERTH LOCAL LAND DISTRICT.

Murray District, Murray District, Murray Location 293, containing 51 acres (subject to classification and pricing); being L. B. Birch's for-feited Conditional Purchase 49/1547. (Plan 380/80, A3.)

# Swan District.

Corres. 9473/04. Swan Location 2151, containing 100 acres (subject to classification and pricing); being A. L. R. Green-wood's forfeited Homestead Farm 5611/74. (Plan 1A/40, C1.)

# Corres. 4022/04.

Swan Location 1826, containing 99 acres 0 roods 22 perches (subject to classification and pricing); being J. Standing's forfeited Homestead Farm 4819/74. (Plan 1A/40, B1.)

# WAGIN LOCAL LAND DISTRICT.

William's District.

Corres. 5815/09.

Williams Location 8928, containing 100 acres (subject to classification and pricing); being A. Kennewell's forfeited Conditional Purchase 23423/55. (Plan 385C/ 40, E4.)

# OPEN WEDNESDAY, 21st OCTOBER, 1914.

ALBANY LOCAL LAND DISTRICT.

# Hay District.

corres. 1301 and 1302/12, and 13545/11. riay Location 42, containing 822 acres, at 12s. 6d. per acre; being A. F. & H. Oken's forfeited Conditional runchase 3067755 and Homestead-Farms 18138/74 and 18137/74. (Plan 444/80.)

Corres. 365/04.

Hay Location 134, containing 1001/2 acres (subject to classification and pricing); being R. Thorpe's for-feited Homestead Farm 4218/74. (Plan 452/80, F2.)

Plantagenet District. Corres. 4420/12.

Plantagenet Location 3466, containing 30 acres, at 23s. 6d. per acre; being P. Elliott's abandoned Condi-tional Purchase 1382/60 (Section 60 only). (Plan 451/80, B2.)

Corres. 662/10.

Plantagenet Location 824, containing 160 acres, at 108. 6d. per acre; being J. A. Watson's forfeited Home-stead Farm 13717/74. (Plan 451/80.)

#### Corres. 5152/10.

Plantagenet Location 2904, containing 160 acres, at 7s. 6d. per acre; being R. V. Jefferiss' forfeited Home-stead Farm 14476/74. (Plan 451/80, A3.)

# BEVERLEY LOCAL LAND DISTRICT. Avon District.

Corres. 7632/09. Avon Location 14576, containing 160 acres, at 14s. rer acre; being E. E. White's forfeited Homestead Farm 12947/74. (Plan 379/80, E4.)

# BUNBURY LOCAL LAND DISTRICT. Wellington District.

Corres. 10165/12.

Harvey A.A. Lot 247, containing 10234 acres, at 12s. per acre; being J. H. White's forfeited Homestead Farm 18963/74. (Plan Harvey A.A., Sheet 2.)

# BRIDGETOWN LOCAL LAND DISTRICT.

Wellington District. Corres. 10977/99.

Boyanup A.A. Lot 173, containing 138 acres (subject to classification and pricing); being W. H. Emmett's forfeited Homestead Farm 395/74. (Plan 411/D40.)

# GERALDTON LOCAL LAND DISTRICT.

# Victoria District.

Corres. 5277 and 5278/14; D.O. 200/14. Starting from a point 5 chains North of the North-West corner of Location 6331; thence 95 chains South; thence West 48 chains; thence North 95 chains to Stock Route; thence East by Stock Route 48 chains; contain-ing about 460 acres; being the land rendered vacant by the amendment of J. R. Morris' Grazing Lease and Homestead Farm applications. (Plan Northampton, Classification 2.) Classification 2.)

# KATANNING LOCAL LAND DISTRICT.

Kojonup District.

Corres. 9442/09.

Kojonup Location 5951, containing 200 acres, at 10s. per acre; being R. W. Brockman's forfeited Conditional Purchase 24158/55. (Plan 436/80, F1.)

#### Corres. 6609/08.

Kojonup Location 4422, containing 160 acres (subject to classification and pricing); being J. Lowe's for-feited Homestead Farm 10754/74. (Plan 437/80, A1.)

Plantagenet District.

Corres. 13775/11.

Plantagenet Location 3367, containing 160 acres, at 10s. per acre; being E. Winstanley's forfeited Home-stead Farm 17727/74. (Plan 436/80, B3.)

### Corres. 12095/04.

Plantagenet Location 1479, containing 160 acres (subject to classification and pricing); being J. H. Gerrand's forfeited Homestead Farm 5952/74. (Plan 445/80, A1 & 2.)

#### NARROGIN LOCAL LAND DISTRICT.

Corres. 1395/05. Williams Location 4417, containing 160 acres (subject to classification and pricing); being A. D. Beatty's for-feited Homestead Farm 6258/74. (Plan 385C/40, D3.)

#### Corres. 6521/04.

Williams Location 4932, containing 160 acres (subject to classification and pricing); being J. H. Clarke's for-feited Homestead Farm 5200/74. (Plan 385C/40, D3.)

# NORTHAM LOCAL LAND DISTRICT.

Avon District.

Avon District. Corres. 6795, 6796, 6797, and 6798/13. Avon Location 20449, containing 685 acres: 385 acres at 17s. per acre, \*300 acres, at 6s. 6s. per acre; 20450, containing 1,054 acres: 694 acres at 16s. per acre, \*360 acres at 7s. per acre; being A. & J. Scott's aban-doned Conditional Purchase 33832/55, Grazing Lease 8693/68, and Homestead Farms 19696/74 and 19697/74. (Subject to the payment of existing improvements.) (Plan Merredin, Sheet 2.)

Corres. 2707, 2708, and 2709/14. Avon Location 18169, containing 1,000 acres: 640 acres at 18s. per acre, \*360 acres at 4s. 6d. per acre; Location 18343, containing 977 acres: 410 acres at 15s. per acre; \*367 acres at 5s. per acre; being A. Scott's abandoned Grazing Lease 9152/68, Conditional Purchase 34654/55, and Homestead Farm 20213/74. (Subject to the payment of existing improvements.) (Plan 5/80, C3.) C3.)

# Corres. 1369/14.

The area comprised within closed road extending along part of the North and the East boundaries of Location 2526 to its South-East corner; containing 6 acres 0 roods 9 perches, at £1 per acre, in addition to

This land is available only to the holders of land abutting thereon, under Section 57 of "The Land Act, 1898," and the Crown Grant will not issue before those of adjoining blocks in the same name.

That portion of land containing 160 acres, shown on plan as Location 17265; being A. E. Sweetman's forfeited Homestead Farm 13208/74 (subject to pricing). (Plan 26/80, D1.)

# Ninghan District.

Corres. 3371/09 and 3607/09. Ninghan Locations 142 and 391, containing 140 and 440 acres respectively (subject to classification and pricing); being G. E. Sinclair's abandoned Conditional Purchases 23156/55 and 7353/56. (Plan 56/80, A1.)

# PERTH LOCAL LAND DISTRICT. Swan District.

Corres. 5728/04.

Swan Location 2102, containing 100 acres (subject to classification and pricing); being M. Butler's for-feited Homestead Farm 5095/74. (Plan 28/80, A4.)

# WAGIN LOCAL LAND DISTRICT.

Corres. 1113/13.

Williams Location 11091, containing 1,000 acres: 565 acres at 14s. per acre, \*435 acres at 5s. 6d. per acre; being W. Bradley's forfeited Grazing Lease 8334/68, Conditional Purchase 33084/55, and Home-stead Farm 19202/74. (Plan 407/80, C1; Lake Grace, Sheet 2.)

> R. CECIL CLIFTON, Under Secretary for Lands.

# THE ROADS ACT, 1911. Department of Lands and Surveys,

Perth, 2nd October, 1914.

IT is hereby declared that the undermentioned lands have been set apart, taken, or resumed under Section 17 of "The Public Works Act, 1902," for the purpose of new roads, that is to say :-

#### ARMADALE-KELMSCOTT.

2731/96.

Deviation of Road No. 1479 .- A strip of land, one chain wide, its Western side leaving the East side of the present road in Reserve 4127, and extending as sur-veyed (Diagram P. 932) 165deg. 52min. 3 chains 25.3 links; thence 180deg. 2min. 9 chains 1.8 links; thence 259deg. 9min. 5 chains 38.2 links to rejoin the old road. 0 acres 1r. 3.5p. being resumed from Canning Loca-

tion 133.

0 acres 1r. 6.5p. being resumed from Canning Location 489. (Plan 341b/40.)

# NARROGIN.

4788/05.

Extension of Road 2112 .-- A strip of land, one chain wide, leaving the present road at its intersection with Road 3820, and extending West as surveyed (Diagram Narr. 2437) along the North boundaries of Kojonup Locations 1404 and 8589 to a surveyed road on the latter.

3 acres being resumed from Kojonup Location 1404. (Plan 385D/40, C4.)

### DARLING RANGE.

4444/13.

Extension of Road 4782 .- A strip of land, one chain wide, leaving the present road at a North-East corner of Swan Location 1793 and extending North, as surveyed (Diagram 57/98) along the East boundary of Swan Location 1790 to its North-East corner; thence as surveyed (Diagram P. 1748) North through Location 1350 to a surveyed road on its North-West boundary.

1 acre 0r. 7.2p, being resumed from Swan Location 1350. (Plan 1c/40, D3.)

#### KATANNING.

3058/14.Deviation of Road No. 5007 .- A strip of land, one chain wide, leaving the present road on the East boundary of Kojonup Location 5845, and extending as surveyed (Diagram A. 2178) 219deg. 58min. to rejoin the present road.

1 acre 0r. 27p. being resumed from Kojonup Location 5845. (Plan 408/80, E4.)

# AVON.

No. 5026 .- A strip of land, one chain wide, leaving the East corner of Avon Location 19706 and extending as surveyed North-Westward along the North-East boundary of said location and that of Location 19730 to the South-East corner of Location 10964; thence continuing as surveyed (Diagram Narrogin 2371) along the North-East boundary of latter location to its North-East corner; thence continuing in direction aforesaid along the South-Western side of the No. 2 Rabbit-proof Fence to the South boundary of Location 14620; thence as surveyed (Diagram Narrogin 2372) along the North-Eastern boundaries of Locations 14620 and 9515 to a surveyed road passing through the latter.

15 acres 1r. 20p. being resumed from Avon Location 10964.

4 acres 1r. 36p. being resumed from Avon Location 14620.

6 acres 1r. 33.5p. being resumed from Avon Location 9515. (Plans 3c/40, 343b/40, 344/80.)

# KATANNING.

12889/11.

5726/13.

Road 5028.—A strip of land, of varying widths, leav-ing the West boundary of Reserve 9446, Nampup Soak, and extending South-Westward as surveyed (O.P. Albany 1381) along the North boundary of the Katanning-Nyabing Railway Reserve, through Kojonup Locations 4204, 5438, 5955, and 7302 to a road along the Rabbitproof Fence, commencing again on the opposite side of said road and continuing along the North boundary of Railway Reserve above mentioned through Crown land to the East boundary of Location 6144; thence as surveyed (O.P. Albany 1380) through said Location 6144; thence as sur-veyed (O.P. Albany 1380) through said Location 6144 and Reserve for Townsite at Shannon's Station and Locations 5703, 6146, 5425, 5426, again through 5425 and Crown land to the East boundary of Location 5429, continuing through said Location 5429 and Locations 5428, 5424, 5288, 5289, 2160 to the latter's South boundary; thence along part of the North boundary of Loca-tion 5271 and the North and West boundaries of Location 5272 to the North side of the Railway Reserve; commencing again on the opposite side of said Reserve and continuing along its South boundary through Kwobrup Townsite Reserve and Locations 5891, 5892, and 5084 to Road 3706.

0 acres 3r. 21p. being resumed from Kojonup Location 5438.

1 acre 3r. 33p. being resumed from Kojonup Location 5955.

6 acres 2r. 5p. being resumed from Kojonup Location 6144. 4 acres 3r. 22p. being resumed from Kojonup Loca-

tion 5703. 4 acres 3r. 38p. being resumed from Kojonup Loca-

tion 6146. 5 acres 1r. 28p. being resumed from Kojonup Loca-

tion 5425. 4 acres 3r. 28p. being resumed from Kojonup Location 5426.

6 acres 2r. 32p. being resumed from Kojonup Location 5429.

2 acres 2r. 29p. being resumed from Kojonup Location 5428.

2 seres Or. 2p. being resumed from Kojonup Location 5424.

6 acres 3r. 15p. being resumed from Kojonup Location 5288. 28.3 perches being resumed from Kojonup Location

5289.7 acres 0r. 23p, being resumed from Kojonup Loca-

tion .2160. 3 acres 1r. Sp. being resumed from Kojonup Loca-

tion 5891. 3, acres 2r. 38p. being resumed from Kojonup Location 5892.

6 acres 2r. being resumed from Kojonup Location 5084. - (Plans 417/80, D.E.F.1; 408/80, F4.)

# NORTHAMPTON.

4110/12.

No. 5029.—A strip of land, one chain wide, commenc-ing at the North-West corner of Victoria Location 4660, and extending as surveyed (O.P. Geraldton 603) East along its North boundary to its North-East corner; commencing again at the South-West corner of Location 4879, and extending as surveyed O.P. aforesaid and as amended Diagram G847 (deviating into Location 4675) East along the South boundaries of Locations 4879, 4671, and 4672 to the South-West corner of Reserve 4673. 11 acres 2r. 5p. being resumed from Victoria Location

4660: 3 acres 3r. 38p. being resumed from Victoria Location

4879. 7 acres 3r. 39p. being resumed from Victoria Location

4671.8 acres 1r. 21p. being resumed from Victoria Location

4672.21 perches being resumed from Victoria Location 375. (Plan 191/80, A4.) 4675.

÷.,

GOOMALLING.

-3323/14.

No. 5031.—A strip of land, one chain wide, leaving the North-West corner of Melbourne Location 1597, and extending as surveyed East along the North boundaries of Locations 1597, 2221, and 1768 to the West boundary of Location 1450; thence as surveyed (Diagram N. 2728) South-Eastward through Location 1450 to a surveyed road on the West boundary of Railway Siding in said location location.

9 acres 2r. 5p. being resumed from Melbourne Loca-tion 1450. (Plan 57/80, D3.)

# KUNJINN.

5513/14. Road No. 5032 .- A strip of land, one chain wide, leaving the old Pingelly Goldfields Road at the South-West corner of Avon Location 17281, and extending North as surveyed (Diagram Narr. 2373) along and inside the West boundary of said Location 17281, through Location 17280 and along the West boundary of Locations 16563 and 19726, to a surveyed road along its North boundary.

15 acres 2r. 21p. being resumed from Avon Location 17281.

16 acres 3r. 37p. being resumed from Avon Location 17280. (Plan 344/80, A2 & 3.)

# NORTHAMPTON.

1164/14. No. 5033.—A strip of land, one chain wide, leaving the West boundary of Victoria Location 5681; and ex-tending as surveyed North-Eastward through Locations tenung as surveyed North-Eastward through Locations 5681, 3137, and 2990 to the South-West corner of Loca-tion 2910; thence East along the latter's South boundary to its South-East corner; thence Eastward as surveyed (Diagram G. 894), through Location 2982, to a surveyed road passing North-Eastward and South-Westward through same.

10 acres 1r. 34p. being resumed from Victoria Location 2982. (Plans 159 and 160/80 North.)

#### KUNJINN.

724/14. Road No. 5034.—A strip of land, one chain wide, leaving a surveyed road at a South-East corner of Avon Location 8821, and extending North along part of the West boundary of Location 8822, and through Crown land to the South boundary of Location 18565; thence through said Location 18565 and Location 15808 to the South-East corner of Location 9545; thence as surveyed (Diagram Narr. 2374) along the East boundary of said Location 9545, and through Location 17284 to a surveyed road along its North-West boundary; exclusive of the crossing over the Wickepin-Merredin Railway Reserve.

12 acres 2r. 29p. being resumed from Avon Location 17284. (Plan 344/80, A3.)

Plans of the lands so set apart, taken, or resumed may be inspected at the Department of Lands and Surveys. Perth.

By order of His Excellency the Governor,

THOS. H. BATH,

Minister for Lands.

# THE ROADS ACT, 1911.

WHEREAS Michael John Moloney, being the owner of with the above of a long which the undermentioned road in the AVON Road District passes, has applied to the Avon Road Board to close the said road, which is more par-ficularly described hereunder, that is to say:—

5569/13. A. 30.-The surveyed road starting from the North-East corner of Avon Location 19574, and extending North-Eastward and North-Westward along part of the South-East and North-East boundaries of Location 8381 to Road No. 4729. (Plan 3C/40, F3.)

WHEREAS Robert Bechtel and Eliza Dorothea Bechtel, being the owners of land over or along which the under-mentioned road in the BEVERLEY Road District passes, have applied to the Beverley Road Board to close the said road, which is more particularly described here-under, that is to say:---

No. 9606/8.

B. 168 .- The surveyed road starting from the South-B. 108.—The surveyed road starting from the Soun-West corner of Avon Location 6446, and extending North along part of its West boundary; thence North-East-ward through Locations 6446 and 6445 and North and East along a West and part of the North boundaries of the latter to Road No. 4375; excepting that part where crossed by Road 4375 on the West boundary of Location 6446. (Plan 342/80. C3.) (Plan 342/80, C3.) Location 6446.

WHEREAS Michael Bario, being the owner of land over or along which the undermentioned road in the BROOMEHILL Road District passes, has applied to the Broomehill Road Board to close the said road, which is more particularly described hereunder, that is to say:---

5445/13.

B. 173.—The whole of Road No. 1907 extending from the North-East corner of Kojonup Location 2987 South-Eastward to the South-East corner of Location 7130. (Plan 436/80, B1.)

WHEREAS the Minister for Lands, being the occupier of land over or along which the undermentioned road in the KOJONUP Road District passes, has applied to the Kojonup Road Board to close the said road, which is more particularly described hereunder, that is to 

K. 61.—The surveyed road leaving Road No. 285 at the North-East corner of Kojonup Location 6407, and extending Southward along the East boundary to the North-Eastern side of a road extending North-Westward through said location. (Plan Jackamdup, and 416C/40, D3.)

WHEREAS William M. Baker, being the owner of land over or along which the undermentioned road in the KATANNING Road District passes, has applied to the Katanning Road Board to close the said road, which is more particularly described hereunder, that is to say:

3229/14.

K. 71 .- The surveyed road passing along the Eastern boundary of Kojonup Location 1729, from its North-East to South-East corners. (Plan 416B/40, F2.)

WHEREAS Catherine Perry, being the owner of land over or along which the undermentioned road in the MECKERING Road District passes, has applied to the Meckering Road Board to close the said road, which is more particularly described hereunder, that is to say:-3443/11.

M. 54.—The surveyed road deviated from by Road No. 4361, passing through Avon Location 13769. (Plan 26/80, S. F. 3.)

WHEREAS A. C. McCorry, being the owner of land over or along which the undermentioned road in the MERREDIN Road District passes, has applied to the Merredin Road Board to close the said road, which is more particularly described hereunder, that is to say:

7983/12.

M. 75.-The whole of Road No. 4281 excepting where crossed by Road 4699.

Also the surveyed road commencing at the South-East corner of Avon Location 13089, and extending West along the latter's South boundary to the East side of Road No. 4699. (Plan 34/80, E & F2.)

WHEREAS James Gregory, being the owner of land over or along which the undermentioned road in the MECKERING Road District passes, has applied to the Meckering Road Board to close the said road, which is more particularly described hereunder, that is to say:-

8588/13.

M. 89 .- The surveyed road passing along the South boundary of Avon Location 7406. (Plan 26C/40.)

WHEREAS Charles Wetherall, being the owner or land over or along which the undermentioned road in the MECKERING Road District passes, has applied to the Meckering Road Board to close, the said road, which is more particularly described hereunder, that is to say: 3442/14.

M. 91 .- The surveyed road leaving the East corner of Avon Location 9988, and extending South-Eastward through Location 20336 and along the North-East boun-dary of Avon Location 9927; thence South-Westward along the South-East boundaries of the latter location and Avon Location 7886 to the South corner of the (Plan 26D/40.) latter.

WHEREAS the New Zealand and Australian Land Company, Limited, being the owner of land over or along which the undermentioned road in the MOORA Road District passes, has applied to the Moora Road Board to close the said road, which is more particularly de-scribed hereunder, that is to say:—

9740/13.

M. 92.—A surveyed road in Melbourne Location 914 extending East from South-East corner of Location 168 to and thence South along the East boundary of Loca-tion 914 to Road No. 1474. (Plans 64/80 South, A4, 57/80 North, A1.)

WHEREAS George T. Wilkerson, being the owner of land over or along which the undermentioned road in the NORTHAM Road District passes, has applied to the Northam Road Board to close the said road, which is more particularly described hereunder, that is to say:

6849/13

N. 81 .-- The surveyed road commencing at the South-East corner of Avon Location 1309, and extending in a general North-Westerly direction along the East boundaries of Location 1309, and continuing through Loca-tion "a" to Road No. 106. (Plan 27/80.)

WHEREAS Richard Hill and Giacomo Togno, being the owners of land over or along which the undermen-tioned road in the PLANTAGENET Road District passes, have applied to the Plantagenet Road Board to close the said road, which is more particularly described hereunder, that is to say:--495/14.

P. 28 .- The surveyed road along the East and part the East boundary of Hay Location 144, and along the East boundary of Location 420; from Road No. 4980, at the former's North-East corner, to the South-East corner of latter location. (Plans 437/80, S., and 444/80, N.)

And whereas such applications have been duly published in the Government Gazette:

And whereas the said Boards have assented to the said applications:

And whereas the Governor in Executive Council has confirmed the said assents:

It is hereby notified that the said roads are closed. Dated this 2nd day of October, 1914.

R. CECIL CLIFTON.

Under Secretary for Lands.

# THE ROADS ACT, 1911.

WHEREAS the NORTHAMPTON Road Board, by resolution passed at a meeting of the Board, held at Northampton on or about the 30th day of March, 1914, resolved to open the road hereinafter described, that is to say:

6016/3.

Deviation of part of Road 1746 .- A strip of land, one chain wide, leaving the present road on the West boun-dary of Nonga A.A. Lot 74, 8 chains 72.4 links from its South-West corner, and extending as surveyed (Dia. Geraldton 884) 152deg. 14min. through the said Lot 74

to its South boundary. 1 acre 0r. 18p. being resumed from Lot 74. (Plans, Nonga A.A. and 159/80.)

WHEREAS the ALBANY Road Board, by resolution passed at a meeting of the Board, held at Albany on or about the 13th day of June, 1914, resolved to open the road hereinafter described, that is to say:---

4800/13.

Extension of Road No. 4689 .- A strip of land, one chain wide, leaving the present road at the South-West corner of Plantagenet Location 3773, and extending as surveyed North-Westward along the South-West boun-dary of said Location to its North-West corner; thence as surveyed (Diagram A. 2169) West along part of the South boundary of Location 6 to its South-West corner. I aere 2r. 19p, being resumed from Plantagenet Loca-tion 6. (Plan 451/80, E3.)

WHEREAS the BEVERLEY Road Board, by resolution passed at a meeting of the Board, held at Beverley on or about the 9th day of March, 1914, resolved to open the road hereinafter described, that is to say:---12639/5.

Extension of Road 2499.-A strip of land, one chain wide, leaving the South corner of Avon Location 8549 and extending as surveyed (Diagram N. 2797) along the South-West boundaries of Locations 6658 and 8605 and part of the latter's South-Eastern boundary to an angle. in a surveyed road thereon.

2 acres or. 1p. being resumed from Avon Location 6658.

1 acre 3r. 24p. being resumed from Avon Location 8605. (Plans 3D/40, B4; 343A/40; B1.)

WHEREAS the BROOKTON Road Board, by resolution passed at a meeting of the Board, held at Brook-ton on or about the 12th day of April, 1913, resolved to open the road hereinafter described, that is to say :---2677/13.

Re-Gazettal of Road No. 4888 .- A strip of land, one chain wide, leaving a surveyed road at the South-East chain wide, leaving a surveyed road at the South-East corner of Avon Location 4737, and extending as sur-veyed (O.P. Narrogin 2159) in a general Northerly direction inside and along the East boundary of Location 4737, through Location 4522 to the South-East corner of Location 4039, along the latter's Fast boundary and that of Location 8135; thence Eastward along the North boundaries of Location 10686 and North-Eastward inside and along the North-West boundary of Location 7568 to its North corner, widening in Location 4737 as shown on the said original plan.

An extra area of 3 roods 31 perches being resumed from Avon Location 7568.

An extra area of 0 roods 1 perch being resumed from Avon Location 4737.

An extra area of 0 roods 1 perch being resumed from Avon Location 4522.

An extra area of 0 roods 1 perch being resumed from Avon Location 10686. (Plan 342C/40, E & F4.)

WHEREAS the NORTHAMPTON Road Board, by resolution passed at a meeting of the Board, held at Northampton on or about the 4th day of July, 1914, resolved to open the road hereinafter described, that is to say:-

11483/99.

No. 5015 .- A strip of land, one chain wide, its Western side leaving Stephen Street at the South-West corner of Northampton Town Lot 37, and extending as surveyed (Diagram G. 861) North along the West boundary of said Lot and that of Lot 21 to Mary Street, at the latter's North-West corner.

0 acres 2r. 3p. being resumed from Northampton Town Lot 37. (Plan, Northampton Townsite.)

WHEREAS the GNOWANGERUP Road Board, by resolution passed at a meeting of the Board, held at Gnowangerup on or about the 14th day of March, 1914, resolved to open the road hereinafter described, that is to sav:-

2404/14.

No. 5018.—A strip of land, one chain wide, leaving Road No. 3898 on a West boundary of Plantagenet Location 1817, and extending as surveyed (Diagram A. 1928) South-Eastward through said Location 1817 and along the North-East boundaries of Locations 345 and 339 to Road No. 3601.

2 acres 2r. 11p. being resumed from Plantagenet Loca-tion 1817. (Plan 436/80, F3.)

WHEREAS the CUBALLING Road Board, by resolution passed at a meeting of the Board, held at Cuballing on or about the 22nd day of November, 1913, resolved to open the road hereinafter described, that is i Control adam Kristeradi to say :---

9417/13. No. 5020.—A strip of land, one chain wide, leaving Road No. 1243 at a North-East corner of Williams Location 5492, and extending as surveyed (Diagram

Narrogin 2439) South along the East boundaries of Locations 5492 and 4377 to the North boundary of Location 3756; thence West along part of the North boundary of Loca-dary of the latter to its West corner; thence South along its West boundary and the West boundaries of Locations 1226 and 730 to Road No. 1241, at the latter's South-West corner.

2 acres 0r. 28p. being resumed from Williams Location 5492.

2 acres 3r. 14p. being resumed from Williams Location 4377. (Plan 385A/40, B1.)

9417/13.

No. 5019.—A strip of land, one chain wide, leaving a surveyed road at a North-East corner of Williams Loca-tion 4749, and extending as surveyed (Diagram Narrogin 2439) South, East, and again South, along the East boundaries and a North boundary of location aforesaid

70 Road No. 1243.
5 acres 3r. 38p. being resumed from Williams Location 4749. (Plan 385A/40, B1.)

WHEREAS the KATANNING Road Board, by resolution passed at a meeting of the Board, held at Katan-ning on the 15th day of November, 1913, resolved to open the road hereinafter described, that is to say:---

3165/14.

No: 5025 .- A strip of land (Crown), one chain wide, its North-Eastern side leaving the West boundary of Kojonup Location 6391 at a point situate 11 chains 83 links from its North-West corner, and extending as surveyed (Diagram A. 2141) South-Eastward, through location aforesaid to the Eastern side of a surveyed road along its East boundary; thence South along the latter to Road 5028. (Plan 417/80, E1.)

WHEREAS the UPPER BLACKWOOD Road Board, by resolution passed at a meeting of the Board, held at Nanson on the 3rd day of August, 1914, resolved to open the road hereinafter described, that is to say:

5123/14.

No. 5030.—A strip of land (Crown), one chain wide, leaving Road No. 2421 at the South-East corner of Nelson Location 3978, and extending as surveyed (O.P. Nelson 500 and Diagram B. 188) in a Northerly direction along the East boundaries of Locations 3978, 3977, 2076 and 6921 to Read No. 1701 at the letter's North 3976, and 6231, to Road No. 1701 at the latter's North corner. (Plans 45/80, D4, and 438/80, D1.)

WHEREAS the UPPER IRWIN Road Board, by resolution passed at a meeting of the Board, held at Mingenew on or about the 19th day of May, 1911, resolved to open the road hereinafter described, that is to say:—

Corres. 6606/11.

No. 5022.—A strip of land, one chain wide, being Macpherson Street (Carnamah Townsite) and its extension, leaving Road 2367 in Carnamah Townsite and ex-tending as surveyed (L.T.O. Plan 3397 and L.T.O. Dia-Fining as an ofth Castward through said Townsite and Victoria Location 1936 to a surveyed road on the West boundary of Location 1172.

4 acres 0r. 21.5p. being resumed from Victoria Loca-tion 1936. (Plan 95/80, B4.)

And whereas His Excellency the Governor, pursuant to Section 17 of "The Public Works Act, 1902," by notices published in the Government Gazette, declared that the said lands had been set apart, taken, or resumed for the purpose of the said roads, and that plans of the said lands might be inspected at the Department of Lands and Surveys, Perth.

And whereas the said Boards have caused a copy of the said notices to be served upon the owners and occupiers of the said lands resident within the State, or such of them as can with reasonable diligence be ascertained, either personally or by registered letter posted to their last-named places of abode.

And whereas the Governor in Executive Council has confirmed the said resolutions, it is hereby notified that the lines of communication described above are roads within the meaning of "The Roads Act, 1911," subject to the provisions of the said Act. Dated this 2nd day of October, 1914.

# R. CECIL CLIFTON,

Under Secretary for Lands.

# AGRICULTURAL BANK ACT, AMENDMENT ACTS. 1906, AND Mortgagee's Sale.

88/13.

THE Agricultural Bank invites Tenders, returnable on 12th October, 1914, for the purchase of Avon Locations 9414, 9362, 9363, 18107, 12536, being C.P. Leases 25394/55, 9121/56, 8302/56, and Homestead Farm 13957/74.

The property is situated one mile South-East of Minnivale, and consists of 1,726 acres of good agricultural land, with improvements described as follows:---

Clearing, 620 acres. Part clearing, 100 acres. Ringbarking, 175 acres. Fencing, 152 chains 6w., 327 chains 3w. Reservoirs, 1 325 c. yds., 1 225 c. yds.

Full particulars on application. No tender necessarily accepted.

W. PATERSON.

Managing Trustee.

23rd September, 1914.

# AGRICULTURAL BANK ACT, 1906, AND AMENDMENT ACTS. Mortgagee's Sale.

2072/10. THE Agricultural Bank invites Tenders, returnable on 12th October, 1914, for the purchase of Williams Loca-tions 5911 and 5912, being C.P. Lease 17909/55 and Homestead Farm 8595/74.

The property is situated nine miles West of Borton, and consists of 315% acres, with improvements valued at £100.

Full particulars on application.

No tender necessarily accepted.

W. PATERSON Managing Trustee.

23rd September, 1914.

# AGRICULTURAL BANK ACT, 1906, AND AMENDMENT ACTS.

Mortgagee's Sale.

1611/08. THE Agricultural Bank invites Tenders, returnable on 12th October, 1914, for the purchase of Jandakot Agri-cultural Area Lot 51, being C.P. Lease 3118/56.

The property is situated two miles North-East of Jandakot Station, and consists of 133 acres, with improvements valued at £112 10s.

Full particulars on application. No tender necessarily accepted.

# W. PATERSON,

Managing Trustee.

24th September, 1914.

# AGRICULTURAL BANK ACT, 1906, AND AMENDMENT ACTS.

# Mortgagee's Sale.

1114/10. THE Agricultural Bank invites Tenders, returnable on 12th October, 1914, for the purchase of Avon Locations 15413 and 15414, being C.P. Lease 24690/55 and Homestead Farm 13476/74.

The property is situated five miles South-East of Baandee, and consists of 924 acres, with improvements described as follows:---

Clearing, 240 acres. Fencing 465 chains 6 wires.

Full particulars on application.

No tender necessarily accepted.

W. PATERSON. Managing Trustee.

24th September, 1914.

1645.

# AGRICULTURAL BANK ACT, 1906, AND AMENDMENT ACTS. Mortgagee's Sale.

THE Agricultural Bank invites separate Tenders, re-turnable on 7th October, 1914, for the purchase of the undermentioned lots, or alternative tenders for two or more lots to suit the requirements of buyers:-Lot (1).-Avon Location 14594, Homestead Farm 10363/74, containing 160 acres of good chocolate soil, timbered with Salmon, Morrell, Jam, and little White Gum.

Improvements .- Boundary fence, 2 barbed, 1 plain, and three feet netting. Avon Location 11709, C.P. Lease 20297/55, containing

994 acres.

Improvements.—100 acres ready for plough, ringbarked 900 acres on C.P. Fencing, 3½ miles netting, plain and 2 barbed, Jam posts 12ft. apart. Reservoir, 1,060 cubic yards; 300 acres burnt down; 2-roomed iron house, 12ft. x 12ft.

Lot (2).—Avon Location 11708, Homestead Farm 10339/74, containing 156 acres. Avon Location 11707, Conditional P. Lease 20296/55, containing 834 acres. Timber and soil same as Lot (1), with a little sand-plain. Improvements.—179 acres cleared, 120 chains fene-

ing: 2 barbed 1 plain, and 3 feet netting. Dam, 437 cubic yards, 2-roomed iron house, 12ft. x 12ft.; 85 chains horse paddock, 2 barbed; about 10 chains garden pad-dock, 2 barbed, 1 plain, and 3 feet netting.

Lot (3) .- Kunjinn Agricultural Area Lot 136, Homestead Farm 12932/74, containing 160 acres.

Kunjinn Agricultural Area Lot 68, C.P. Lease 6458/56. containing 340 acres; good red chocolate and gravely soil, timbered with Salmon, Morrell, and Jam. Improvements.—226 acres burnt down.

Lot (4) .- Avon Location 14595, Homestead Farm 10365/74, containing 160 acres. Avon Location 11712, Homestead Farm 6353/56, con-

taining 1,000 acres; good red chocolate soil, timbered with Salmon, Morrell and Jam.

Improvements.-920 acres ringbarked, 500 chains fenc-ing, 2 barbed, 1 plain, and 3 feet netting. Dam, 1,000 cubic yards.

Lot (5).—Avon Location 14597, C.P. Lease 6336/56, containing 500 acres of deep chocolate soil, timbered with Salmon and Morrell.

Improvements .- Burnt down 60 acres.

The holdings comprise four Homestead Farms and five C.P. Leases, area 4,304 acres, and is described as 2,700 acres of good soil, 1,150 acres fair light loam, and 434 acres of sand-plain, situated about eight miles North-East of Stretton, on the Wickepin-Merredin Railway.

Full particulars on application.

No tender necessarily accepted.

W. PATERSON. Managing Trustee.

25th September, 1914.

# WESTERN AUSTRALIAN GOVERNMENT RAILWAYS.

# Dwellingup-Boarding-house, No. 2.

SEALED Tenders (marked on the outside "Tender for Boarding-house") will be received by the under-signed until noon on Thursday, the 22nd October, 1914, for the leasing of a Boarding-house at Dwellingup Working Railways Timber Mill.

Tender forms and full particulars may be obtained from the Mill Manager, Working Railways Timber Mill. Dwellingup, or from the undersigned.

No tender will necessarily be accepted.

E. S. HUME,

Deputy Commissioner of Railways.

Perth, 30th September, 1914.

# LAND TAX AND INCOME TAX. Taxation Department, Perth, 30th September, 1914.

NOTICE is hereby given that, by virtue of Section 53 of the above-named Act, and of every other power enabling me in that behalf, I, the Commissioner of Taxation under the said Act, appoint the days mentioned below to be the days on which the following Taxes shall respectively be due and payable, that is to say:----

# LAND TAX.

First Assessment, Original, 20154/89, 31st July, 1908. Amended, 20150, 31st July, 1908; 8791, 8512, 3rd October, 1914.

Second Assessment .- Original, 17254/60, 30th June,

Become Assessment.—Original, 17205/05, 30th 50th 1908, 1909.
 Amended, 17246, 30th June, 1909; 14642, 15712, 15753, 3311, 11093, 13179, 3rd October, 1914.
 Third Assessment.—Original, 17447/56, 30th March, 1910.
 Amended, 17439, 15388, 12063, 30th March, 1910; 13331, 4016, 9960, 2670, 10400, 3rd October, 1914.

Fourth Assessment .--- Original, 18289/309, 30th March, Fourth Assessment.—Original, 1525/505, 5504 Match,
 1911. Amended, 18284, 17775, 18126, 14756, 14094,
 30th March, 1911; 285, 13007, 5261, I0456, 794, 5118,
 3rd October, 1914; 6000, 19th October, 1914.
 Fifth Assessment.—Original, 18399/40, 18344,
 Fifth October, 1014, 18276, 10456, 10267

18346/63, 18365/6, 18370, 3rd October, 1914; 18367/9, 18371/2, 19th October, 1914. Amended, 7891, 17618, 7708, 11032, 12567, 9496, 10825, 18294, 5150, 14262, 9096, 17063, 3rd October, 1914; 18069, 16453, 7913, 19th October, 1914.

Sixth Assessment.—Original, 17754, 17814, 17816, 17821/
Sixth Assessment.—Original, 17754, 17814, 17816, 17821/
G. 17829, 17841/52, 17854/9, 17861/80, 17882, 17884/5, 17887/98, 17900, 31st March, 1913; 17899, 19th October, 1914. Ameuded, 8859, 8658, 13331, 10688, 9067, 3108, 1116, 6146, 8446, 2341, 12957, 12834, 11564, 3rd October, 1914; 6173, 13886, 4962, 19th October, 1914; 3407, 17716, 3873, 17209, 5534, 31st March, 1913.
Saronth Assessment—Original 12927, 12411, 13455

ber, 1914; 6173, 13886, 4962, 19th October, 1914; 3407, 17716, 3873, 17209, 5534, 31st March, 1913. Seventh Assessment.—Original, 13227, 12411, 13455, 13459/61, 13463/4, 13466/7, 13470, 13474, 13481/3, 13485/6, 13489, 13493/6, 13498/502; 13504, 13707/8, 13717, 13719, 13722, 13738, 13812, 13818/9, 13820/7, 13833/5, 13840, 13842/3, 13847/53, 13948/9, 14054/6, 14058/9, 14079, 14083, 14085, 14094, 14114, 14125, 14127/8, 14412, 14414, 3rd April, 1914; 6726, 13002, 13140/1, 13167, 13183, 13203, 13223/6, 13238, 13299, 13326, 12056, 12318, 12584, 12798, 11926, 13383/454, 13456/7, 13462, 13465, 13468/9, 13471/3, 13475/80, 13484, 13487/8, 13490/2, 13497, 13503, 13505/55, 13557/68, 13570/82, 13584/610, 13612/25, 13627/58, 13660, 13661/706, 13709/16, 13718, 13720/1, 13723/32, 13734/7, 13739, 13741, 13742/93, 13795/9, 13801/11, 13814/7, 13829/32, 13836/7, 13839, 1341, 13844/6, 13854/900, 13902/5, 13907, 13908/47, 13950/9, 13961/94, 13996/9, 14000/7, 14009/53, 14057, 14060/78, 14080, 14082, 14087/9, 14096/7, 14099/13, 14115/21, 14123/4, 14127/86, 14188/96, 14198/2003, 14205/9, 3rd October, 1914; 13247, 13583, 14008, 14098, 14125/6, 14187, 14197, 14204, 14209/14, 14216, 14219/66, 14269/78, 14280/2, 14284/319, 14381/4, 14326/74, 14376/87, 14389/400, 14413, 19th October, 1914, 1425/6, 14187, 14197, 14204, 14209/14, 14216, 14219/66, 14269/78, 14280/2, 14284/319, 14381/4, 14326/74, 14376/87, 14389/400, 14413, 19th October, 1914, 13575/4, 10810, 1401, 9526, 11436, 12060, 10357, 10367, 12353, 13553, 2865, 3rd October, 1914; 8506, 12059, 3rd April, 1914; 11725, 13100, 11694, 19th Octo-ber, 1914. INCOME TAX. ber, 1914.

### INCOME TAX.

First Assessment .--- Original, 10469/71, 31st July, 1908.

Second Assessment .--- Original, 9875/8, 30th June, 1909.

Third Assessment.—Original, 10229/33, 30th March, 10. Amended and Additional, 10187, 19th October, 1910.1914.

Fourth Assessment.—Original, 10602/6, 30th March, 1911 Amended and Additional, 8133, 3rd October, 1914; 10540, 19th October, 1914.

Fifth Assessment .- Original, 12656/63, 3rd October, 1914; 12664/5, 19th October, 1914. Amended and Addi-tional, 12315, 3rd October, 1914; 4557, 5805, 12544, 5499, 19th October, 1914.

Sixth Assessment.—Original, 13181/95, 31st March, 1913. Amended and Additional, 10178, 8870, 9839, 8213, 3rd October, 1914; 5907, 3328, 5595, 12340, 19th October, 1914.

1914. Seventh Assessment.—Original, 10285, 10298/300, 10310/27, 10329/33, 10336, 10344/5, 10351/3, 10356/64, 10366/73, 10375, 10418/30, 10441/50, 3rd April, 1914; 10276/84, 10286/97, 10301/9, 10328, 10325, 10324, 10337/43, 10346/50, 10354/5, 10365, 10374, 10376/410, 3rd October, 1914; 10411/7, 10431/40, 19th October, 1914. Amended and Additional, 9658, 9637, 9801, 9747, 5069, 5064, 4518, 9759, 10085, 10086, 3rd October, 1914; 8813, 6923, 8816, 5061, 10277, 7484, 19th October, 1914.

EDGAR T. OWEN, Commissioner of Taxation.

# APPOINTMENT.

# Department of Mines,

2809/14. Perth, 30th September, 1914. HIS Excellency the Governor in Executive Council has been pleased to appoint Lawrence Ray Sieveking as Acting Mining Registrar at Coolgardie, Coolgardie Gold-field; to date from the 23rd day of September, 1914.

H. S. KING,

Secretary for Mines.

# THE MINING ACT, 1904.

Department of Mines, Perth, 30th September,1914.

IT is hereby notified that, in accordance with the provisions of "The Mining Act, 1904," His Excellency the Governor in Executive Council has been pleased to deal with the leases and applications for leases as shown below.

H. S. KING, Secretary for Mines.

# Gold Mining Leases.

The undermentioned applications for Gold Mining Leases were approved, subject to survey :---

Goldfield.		District.		Nos. of Applications.
Broad Arrow Coolgardie East Murchison Mt. Margaret Murchison	···· ····	Wiluna Mt. Malcolm Cue Day Dawn		1745w 4472, 4474*, 4475 1897* 1475c*, 1476c 1896 525p
North Coolgardie Pilbara Yalgoo	•••	Mt. Magnet Menzies Nullagine 	···· ···	1108m, 1111 m 5420z*, 5421z* 209r 742, 744, 745

# \* Conditionally.

The undermentioned application for a Gold Mining Lease was refused :---

Goldfield.	District.	No. of Application,	Name of Lease.	Applicants.
Yilgarn		2782	Unknown North	Flynn, Michael; Brown, Harold

# The surrenders of the undermentioned Gold Mining Leases were accepted :---

Goldfield.		District.	No. of	Lease.	Nam	e of Lea	se.		Lessees.
Coolgardie Dundas			 $4468 \\ 1201$	 	Red Seal Pooncarie		,  	 ·	Nioa, Charles Richards, Joseph; Petersen, Edward

The forfeiture of the undermentioned Gold Mining Leases for non-payment of rent and penalties for 1914, published in the *Government Gazette* of the 26th June, 1914, was declared cancelled, and the Lessees re instated as of their former estate :---

Goldfield.	District.	No. of Lease.	Name of Lease.	Lessee.
East Coolgardie Yilgarn	 	4289 2698	Union Club Great Unknown North	Dominish, Francis Edward Jones, Charles Edwin

#### Mineral Leases.

The undermentioned application for a Mineral Lesse was approved, subject to survey :--

Goldfield.	District.	No. of Application.
West Pilbara		172

# The undermentioned application for a Mineral Lease was refused :---

Goldfield.	District.	No. of Application,	Name of Lease.	Applicant.
North Coolgardie	Menzies		Quarry	Breton, William George

# Miner's Homestead Lease.

The undermentioned application for a Miner's Homestead Lease was approved, subject to survey, to date from 1st July, 1914 :---

Goldfield.	District,	No. of Application.
East Coolgardie	••••, •••	211E

# THE MINING ACT, 1904. License to treat Tailings.

Department of Mines, Perth, 30th September, 1914. 3176/10. HIS Excellency the Governor in Executive Council has been pleased to grant an extension for a further period of twelve months from the 7th day of September, 1914, of a License to treat tailings, No. 81H (1E/10), East Coolgardie, at present held by Frederick William Allsop and David Hector Don.

H. S. KING, Secretary for Mines.

# THE ROADS ACT, 1911. Williams Road District. Alteration of Ward Boundaries.

# Department of Public Works,

P.W. 6642/14. Perth, 4th September, 1914. IT is hereby notified, for general information, that by virtue of the power conferred by Section 8 of "The Roads Act, 1911," it is the intention of the Governor, by Order in Council, to alter the boundary between the North West and North Fact Words by the provement for by Order in Council, to after the boundary between the North-West and North-East Wards, by transferring from the said North-West Ward to the said North-East Ward all that territory North and East of a line starting from the North-East corner of Location 11286, and ex-tending Westward along the North boundary of same, part of the North boundary of Location 7675, the East and North boundaries of Location 7972, the North boundaries of Location 7972, the North boundary of Location 7676, part of the East and part of the North boundaries of Location 4372, and the East boundary of Location 1366; thence Northward along the West boundary of Road District to North-West corner of same.

(Sgd.) C. A. MUNT, Under Secretary for Public Works.

# MUNICIPAL CORPORATIONS ACT, 1906.

#### Subiaco Municipality.

P.W. 8077/14.

IT is hereby notified, for general information, that a petition has been lodged with the Honourable the Minister for Works, the substance and prayer of which is that His Excellency the Substance and prayer of and a that His Excellency the Governor may sever that portion of Swan Locations 86, 268, and 123, known as Nedlands Park, being subdivisions 1 to 358 inclusive and 793; bounded on the North by the Perth-Freemantle Road, on the West by the Broadway Road, on the South by the Swan River, and on the East by the Government Reserve known as "Crawley Park," together with the streets or roads therein contained, and annex such territory to the Claremont Road District.

C. A. MUNT, Under Secretary for Public Works.

# THE ROADS ACT, 1911.

Alteration of the Boundaries of the Wandering, Pin-gelly, Cuballing, and Williams Road Districts.

Department of Public Works, Perth, 4th September, 1914. P.W. 14511/11. P.W. 14511/11. Perth, 4th September, 1914. IT is hereby notified, for general information, that by virtue of the power conferred by Section 8 of "The Roads Act, 1911," it is the intention of the Governor, by Order in Council, to alter the boundaries between the Wandering, Pingelly, Cuballing, and Williams Road Districts, so as to include within the Wandering Road District Pumphrey's Bridge over the Hotham River, such alteration being as follows:—

Starting from a point on the East boundary of the Wandering Road District, at its intersection with the North boundary of Location 1099; thence along part of the North and the East boundary of same, crossing the Hotham River, and along the North, East, and South boundaries of Reserve 907; thence Northward along the East boundary of Location 5019 to the South boun-dary of the Wandering Road District.

(Sgd.) C. A. MUNT, Under Secretary for Public Works.

# TENDERS ACCEPTED.

# Public Works Department, Perth, 30th September, 1914.

THE following list of tenders, recently accepted, is published for general information :-

- Date of acceptance, Name of contractor, Description of contract, and Amount.
- H. Englund-Ewington School (5149), Sept. 28.-A. £270 10s.

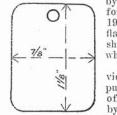
By order of the Honourable the Minister for Works,

C. A. MUNT, Under Secretary for Public Works.

# THE DOG ACT, 1903.

#### Department of Public Works, P.W. 12889/13. Perth, 24th September, 1914.

1T is hereby notified, for general information, that His Excellency the Governor in Exceutive Council has been pleased to make and prescribe the following addi-tional Regulations under the provisions of "The Dog Act, 1903," to come into operation in every Municipal Act, 1903," to come into operation in every Municipal and Road District throughout the State on and from the 1st day of January, 1915:-



6. The registration label required by Section 9 is hereby prescribed for the year ending 31st December, 1915, to be an elongated piece of flat metal of the shape and size shown in margin hereof, with a hole whereby it shall be affixed.

7. Regulation number three previously made under this Act and published in the Government Gazette of the 5th December, 1913, is here-by repealed as from the 31st day of December, 1914.

(Sgd.) C. A. MUNT, Under Secretary for Public Works.

# WEST ARTHUR ROAD BOARD.

P.W. 3832/14. IN terms of Section 214 of "The Roads Act, 1911," I hereby order that the time for making up the Rate Book of the above Board be extended to 31st August, 1914.

> (Sgd.) W. D. JOHNSON, Minister for Works.

#### GNOWANGERUP ROAD BOARD.

P.W. 8209/14.

IN terms of Section 214 of "The Roads Act, 1911," I hereby order that the time for making up the Rate Book of the above Board be extended to 31st October, 1914.

(Sgd.) W. D. JOHNSON, Minister for Works.

# THE ROADS ACT, 1911.

# Merredin Road Board.

# Department of Public Works, Perth, 24th September, 1914.

P.W. 8069/14. IT is hereby notified, for general information, that His Excellency the Governor in Council has been pleased to approve, under the provisions of Section 140 of "The Roads Act, 1911," of the well on Reserve 15294, at Yerapin, being placed under the control of the Merredin Road Board.

> (Sgd.) C. A. MUNT, Under Secretary for Public Works.

# THE ROADS ACT, 1911.

#### Kunjinn Road District.

# Renaming of District and Division of same into Wards.

P.W. 3859/14.

#### Department of Public Works, Porth, Sth September, 1914.

IT is hereby notified, for general information, that by virtue of the power conferred by Section 8 of "The Roads Act, 1911," it is the intention of the Governor, by Order in Council, to alter the name of the Kunjinn Road District to that of Corrigin Road District, also to redivide the said Corrigin Road District into six Wards, with the names and boundaries and the number of members allotted to each Ward as shown in Schedule hereunder.

# (Sgd.) C. A. MUNT, Under Secretary for Public Works.

#### Schedule.

# Kunjinn Ward.

Bounded on the North by part of the North boundary of Road District, from the North-West corner of same to a North-East corner of Location 19730, on Rabbit-proof Fence Reserve.

Bounded on the East by a line along the West side of Rabbitproof Fence Reserve, from a North-East corner of Location 19730 to the North side of the Brookton Kunjinn Railway Reserve.

Bounded on the South by a line along the North boundary of Brookton-Kunjinn Railway Reserve, from a point at its intersection with the Rabbit-proof Fence to its intersection with the West boundary of Road District.

Bounded on the West by part of the West boundary of Road District, from the North side of Brookton-Kunjinn Railway Reserve extending Northward to starting point .--1 Member.

#### Bullaring Ward.

Bounded on the North by the South boundary of Kunjinn Ward.

Bounded on the East by a line along the West side of Rabbit-proof Fence Reserve, from the South-East corner of Kunjinn Ward Southward to the South boundary of Road District.

Bounded on the South by part of the South boundary of Road District, from its intersection with Rabbit-proof Fence Westward to South-West corner of Road District.

Bounded on the West by part of the West boundary of Road District, from the South-West corner of same to the South-West corner of Kunjinn Ward.-1 Member.

# Kurrenkutten Ward.

Bounded on the North by part of the North boundary of Road District, from the North-West corner of Location 18713 to the North-East corner of Location 18623.

Bounded on the East by a line starting from the North-East corner of Location 18623, and extending Southward along the East boundary of said location and its prolongation South to the North-West corner of Location 16135, along the West boundary of same and Location 16135 and part of West boundary of Location 16129 to North-West corner of Reserve No. 14320.

Bounded on the South by a line starting from the North-West corner of Reserve No. 14320, and extending Westward along the North boundary of same, and Locations 16133, 16142, 16144, and 16145, part of the North boundary of Reserve No. 16855, the North East boundary of Locations 16852 and 16858, the North boundaries of Locations 16853, 16860, 16867, 17921, 17922, a North boundary of Location 16869, the North boundary of Reserve 18806, a North boundary of Location 18805, the North boundary of Location 18804; thence crossing road to South-West corner of Location 16889; thence Westward and along the South boundary of Locations 16890, 15463, 18799, and 17617, along the South and part of the West boundary of Location 11766, part of the South boundary of Location 9944, the East, South, and West boundaries of Location 9112, part of the West boundary of Location 8659, the South boundaries of Locations 817 and 9110, a part of the East, the North, and part of the West boundary of Corrigin Townsite, the South boundaries of Locations 18827, 19653, and 19654, and a South boundary of Kunjinn A.A. Lot 41, and the South boundary of Kunjinn A.A. Lot 126 to East boundary of Kunjinn Ward.

Bounded on the West by the East boundary of Kunjinn Ward.-2 Members.

Dondakin Ward, Bounded on the North by part of the South boundary of Kurrenkutten Ward, from the South-West corner of same to the West boundary of Corrigin Townsite; thence

along part of the West, the South, and part of the East boundary of Corrigin Townsite to the South boundary of Kurrenkutten Ward; thence along the South boundary of said Kurrenkutten Ward to South East corner of same.

Bounded on the East by a line starting from the South-East corner of Kurrenkutten Ward, and extending Southward along the East boundary of Reserve 14320 and East boundary of Location 16133, the North and East boundary of Location 16132, the East boundary of Location 16137. part of the North and the East boundary of Location 16137. the East boundary of Locations 15100, 15096, 15090, and 15092 to the West side of Yilliminning-Kondinin Railway Reserve ; thence Southward along West side of said Railway

Reserve to South boundary of Road District. Bounded on the South by part of the South boundary of Road District, from its intersection of West side of Yilliminning-Kondinin Railway Reserve to the South-East corner of Bullaring Ward. Bounded on the West by the East boundary of Bullaring

Ward.-1 Member.

# Kondinin Ward.

Bounded on the North by part of the North boundary of Road District, from the North-East corner of Location 18623 to the North-East corner of Road District.

Bounded on the East by the East boundary of the Road District.

Bounded on the South by part of the South boundary of Road District, from the South-East corner of same to the South-East corner of Dondakin Ward.

Bounded on the West by the East boundaries of Dondakin and Kurrenkutten Wards .--- 1 Member.

# Central Ward.

Comprising the whole of the area within the boundaries of the Corrigin Townsite.—I Member.

# THE ROADS ACT, 1911.

Gnowangerup Road District.

Alteration of Ward Boundaries.

# Department of Public Works

# Perth, 15th September, 1914.

P.W. 6033/14. IT is hereby notified, for general information, that by virtue of the power conferred by Section 8 of "The Roads Act, 1911," it is the intention of the Governor by Order in Council to alter the boundaries of the Central Ward of the Gnowangerup Road District, by transferring a portion thereof to a new Ward to be called the West Ward, the boundaries of which are described in the schedule hereunder, and to increase the number of members for the said Road District from seven to nine, and allocate them as follows:-

East Ward			2 members.
South Ward			2 members.
Central Ward			2 members.
West Ward			2 members.
Town Ward			1 member.
S	CHEI	DULE.	

# West Ward.

Bounded on the North by part of the North boundary of Road District, from the North-West corner of same to the East boundary of Location 6807.

Bounded on the East boundary of Docation 0507. Bounded on the East by a line starting from a point on the North boundary of Road District, at its inter-section with Location 6807, and extending Southward along the East boundary of Location 6807, part of the East boundary of Location 5562, a North and the East boundaries of Location 5704, the East boundary of Location 6946, thousa along vert of the South bound boundaries of Location 5704, the East boundary of Location 6246; thence along part of the South boun-dary of Location 6243 for about 40 chains; thence Southward and along the West and a South boun-daries of Location 5869, part of the West boundary of Location 4334, the West and part of the South boundary of Location 5504, the West boundary of Locations 3836, 3837, and 3712, part of the North and the West boun-dary of Location 3918, the West boundary of Location 4328 a West a North and again a West boundary of 4328, a West, a North, and again a West boundary of Location 4260, a West, a North, and again a West boundary of Location 6264, the West boundary of Locaboundary of Location 6204, the west boundary of Loca-tions 4350, 4123, 4348, 3300, and 3296, part of the West boundary of Location 3304, a North and a West boundary of Location 3295, the West and part of the South boundary of Location 3295, the East boundary of Locations 3055, 1434, 1445, 1629, and 5480, and an East boundary of Reserve 12373 to South boundary of Road District District.

Bounded on the South by part of the South boundary of Road District. Bounded on the West by the West boundary of Road

District.

(Sgd.) C. A. MUNT, Under Secretary for Public Works,

# TENDERS FOR PUBLIC WORKS.

Date of Notice		Nature of Work.	Date and time for Closing.	Where and when Conditions of Contract, etc., to be seen.
1914.			1914. (Noon on Tuesday)	•
Sept. 1	7	Carrabing Springs School and Quarters—Additions (5168)	6th October	. Contractors' Room, Perth, and Court House, Nor- tham, Police Station, Merredin and Tammin, on and after 22nd September, 1914.
Sept. 2	4	Bridgetown Hospital—Painting and Renovations (5180)	13th October	<ul> <li>Contractors' Room, Perth, and Court Houses, Bridge- town, Bunbury, and Busselton, on and after 29th September, 1914.</li> </ul>
Det.	1	North Guildford School (5172)	20th October	. Contractors' Room, Perth, and Court House, Midland Junction, on and after the 6th October, 1914.
Det.	1	Wokolup School-Removal from Muja (5181)	20th October	. Contractors' Room, Perth, and Court Houses, Bunbury and Pinjarrah, on and after the 6th October, 1914.
Oct.	1	Mujı School — Removal from Glenfield (5182)	20th October	<ul> <li>Contractors' Room, Perth, P.W.D. Office, Albany, and Court Houses, Williams and Narrogin, on and after the 6th October, 1914.</li> </ul>

Tenders are to be addressed to "The Hon. the Minister for Works," and will be received at the Public Works Office, Perth. The lowest or any tender will not necessarily be accepted.

By order of the Hon. the Minister for Works,

C. A. MUNT,

Under Secretary for Public Works.

# THE ROADS ACT, 1911. Upper Chapman Road Board.

Arrears of Rates.

Public Works Department,

Perth, 11th September, 1914. P.W. 5223/14. IT is hereby notified, for general information, that the Minister for Works has approved of the Upper Chap-man Road Board writing off Arrears of Rates stated in Schedule hereunder, in accordance with Section 240 of "The Roads Act, 1911."

# C. A. MUNT

Under Secretary for Public Works,

# Schedule.

- Assessment No., Person rated, Location, Amount, and Reason why abandoned. 21-Cream's Estate (L. John), 54/191, 17s. 1d. As-
- sessed in error. 22-Cream's Estate (L. John), 48/4244, 12s. 6d. Assessed in error.
- Cream's Estate (L. John), 1403/56, 6s. 7d. Assessed in error. 43-Hounselow, A. E., 15N, £2 14s. 2d. Assessed in
- error.
- 46-Mills, J. S., 20/1054, £10 11s. 10d. Assessed in error.

- 46—Mills, J. S., Health, 16s. 1d. Assessed in error. 49—Miltchell, Clara, 4N, £3 7s. 11d. Assessed in error. 87—Waugh, E., 300/68, £2 7s. 5d. Assessed in error. 88—Wittenoom, F. F., 17/160, £4 9s. 8d. Assessed in
- error.
- 90-Easthough, T. C., 193, 4s. 6d. Assessed in error. 92-Burges, S. L., 301/68, 11s. 9d. Assessed in
- error. 149—Bray, Wm., 48/2376, 11s. 3d. Assessed in error. 268—Stone, Patrick, 3337/71, 5s. 6d. Assessed in error. 269—Stone, Patrick, 501/56, £1 5s. 2d. Assessed in
- error.
- 270--Thompson, David, 55/753, £1 3s. 2d. Assessed in error.
- -Smith, Charles, 48/1465, 11s. Assessed in error. 306-Barndon, V. M., 22722/55, 6s. 3d. Assessed in
- error. 307-Barndon, V. M., 5352/68. 10s. 4d. Assessed in
- error. 308—Barndon, V. M., 5353/68, 7s. Asse 308—Barndon, V. M., 27 M.E., 7s. 6d. Assessed in error.
- Assessed in error.
- 318-Burges, L. C., jun., 2929/68, £1 0s. 11d. Assessed
- in error. 334—Cream, J. S., 21067/55, 7s. 6d. Assessed in error. 350—Grant, McKenzie W., 66/2142, 7s. 4d. Assessed Assessed in error.
- 355-Patten, E. M., 3113, 9s. 10d. Assessed in error. 433-Pearse, M. A., 3377, 7s. 6d. Assessed in error. 468-Webber, J. H., 5372B, £2 10s. 9d. Assessed in error.

- Assessment No., Person rated, Location, Amount, and Reason why abandoned. 475-McMoran, A. H., 3634/68, £10 2s. 2d. Assessed in error. 476-Woodman, Henry, 4361/55, £3 11s. 8d. Assessed
- in error. 477-Ronan, John, 4731/55, £1 9s. 6d. Assessed in
- error. 511-Cahill, Elizabeth, 5369B, 17s. 1d. Assessed in
- error. 512-Campbell, Grace, 5377B, £2 6s. 6d. Assessed in error.
- 513-Campbell, Grace, 5378B, £2 2s. 3d. Assessed in error.
- 514-Campbell, Grace, 5376B, £1 7s. 5d. Assessed in error
- 519-Criddle, Jas., 5355B, £3 13s, 11d. Assessed in error.
- 543-Hayward, A. L., 5379B, 15s. 2d. Assessed in error. 558-Johnson, Alfred, 4078/68, 3s. 2d. Assessed in error.
- 566-McKenzie, Alex., 1873, 7s. 6d. Assessed in error. 572-McNaull, Robt., 5387B, £1 15s. 2d. Assessed in error.
- 572-MeNaull, Robt., Health, 7s. 11d. Assessed in error.
- 578-O'Donnell, Morris, 2149, 4s. 9d. Assessed in error.
- 584—Penn. George, 5101B, 4s. 1d. Assessed in error. 585—Penn, George, 5102B, 2s. 8d. Assessed in error. 587—Powesland, F. G., 5395B, £1 14s. 10d. Assessed
- in error.
- 587--Powesland, F. G., 1388, 16s. 1d. Assessed in error. 516-Tetlow, Wm., 5368B, £5 3s. 9d. Assessed in error. 621-Wilson, W. G., 5109B, 9s. 3d. Assessed in error.
- 622—Wells, John, 5113B, 12s. 3d. Assessed in error. 623—Wilson, W. G., 5107B, 7s. 10d. Assessed in error. 627—Dillon, Maurice, 5357B, £1 12s. 3d. Assessed in
- error.
- -Dillon, Maurice, Health, 7s. 6d. Assessed in error. -Wellington and Farrel, 5354B, £2 13s. 2d. As-629 sessed in error.
- -Morrisey, T. H., 906/93, 13s. 10d. Assessed in 632error.
- 633 --Moffen, Percy, 1326/93, £1 8s. 8d. Assessed in error.

- 634.—Moffen, Perey, 1327/93, 11s. 7d. Assessed in error.
  635.—Triat, Ellen, 2851, 7s. 7d. Assessed in error.
  636.—Triat, Ellen, 2285, 2s. 8d. Assessed in error.
  637.—Smith, John, 5357, £3 19s. Assessed in error.
  638.—Hungerford, L. M., 14297/56, 5s. 6d. Assessed
- in error. 639-Williamson, G. J., 5381, £3 8s. 11d. Assessed in error.

(Sgd.) C. E. Lander, Secretary.

I approve of Arrears in this Schedule being written off, in accordance with the provisions of "The Roads Act, 1911." (Sgd.) W. D. JOHNSON,

11th September, 1914.

Minister for Works.

### WATER SUPPLY, SEWERAGE, AND DRAINAGE DEPARTMENT.

# Area No. 6 (part of), Fremantle.

W.S. 5153/14. IN accordance with the provisions of "The Metropolitau Water Supply, Sewerage, and Drainage Act, 1909," it is hereby notified, for general information, that sewers have been constructed and are now available for connection in part of Area No. 6, within the boundaries of the Municipality of East Fremantle, as described hereunder.

All owners of properties within this area are hereby notified that as such properties are capable of being connected to the sewers, they must connect thereto within thirty days from this date.

Owners of property within this area are also notified that in accordance with the By-laws, sewerage rates on the above-mentioned premises will be enforced as from the 1st day of January, 1915, if not previously connected, and will be payable in advance on that date. If the premises are connected prior to 1st January, 1915, rates will be charged as from dates of connection. A plan of the works to be carried out at each pro-perty must first be obtained from the Department.

The areas above referred to are enclosed by the following boundaries :-

Commencing at a point on the West side of Sewell Street, at its junction with Marmion Street, and proscreet, at its junction with Marmion Street, and pro-ceeding due North along Sewell Street to its junction with Richmond Road; thence Westerly along Richmond Road to its intersection with East Street, South along East Street to a point 245 feet from its junction with Marmion Street; thence East through prvate property, a distance of 135 feet; South through private property, a distance of 130 feet, and East through private pro-perty to Clyde street; thence South to Marmion Street perty to Clyde street; thence South to Marmion Street and East along Marmion Street to point of commencement.

This area forms portion of the East Ward of the Municipality of East Fremantle.

Dated this 30th day of September, 1914, at the office of the Department, 56 James Street, Perth.

W. D. JOHNSON, Minister for Water Supply, Sewerage, and Drainage.

# WESTERN AUSTRALIAN GOVERNMENT TENDER BOARD.

# Accepted Tenders.

The following Tenders have been accepted :---

Tender Board No.	Date.	Contractor.	Sched- ule No.	Particulars.	Department concerned.	Rate.
895/14	26-9-14	Hoskins & Coy., Ltd.	161A 1914	Tailings Pump, Item 2	Mines Depart- ment	£225
952/14	26 - 9 - 14	Briggs & Rowlands	165A 1914	Quicklime	Water Supply	58s. per ton
869/14	26-9-14	Starlight Gold Mining Syndicate, No Lia- bility	160a 1914	Purchase of Pigwell Battery	Mines Depart- ment	£225 less £9 6s 7d.
766/14	26-914	W. H. Emmelton	146a 1914	Cartage to State Battery, Niagara Item 1 , 2 , 3 , 4 , 5 , 6	Mines Depart- ment   	2s. 6d. 2s. 6d. 3s. 6d. 6d. 7s. 6d.
951/14	26-9-14	Tomlinson Bros. & Coy.	164л 1914	Shafting, Pulleys, Bearings, etc	Mines Depart- ment	£146 6s. 9d.

1st October, 1914.

JAS. THOMPSON, Chairman W.A. Government Tender Board.

Tenders for Government Supplies.

Date of advertising.	Schedule	No.	Supplies requir	ed,			Date closin	
1914, September 8. September 29 September 24 September 29 September 29 September 29 September 10	171A, 1914 180A, 1914 182A, 1914 177A, 1914 181A, 1914 179A, 1914 174A, 1914	· · · · · · · · · ·	Cartage of Supplies to State Battery, Yarri Cast Iron Pipes and Specials 4 only Ingersoll-Sargeant Pneumatic Drills Firewood for State Battery, Boogardie 40,000 gallons Coal Tar Charcoal for Meekatharra W.S. Pump 500 Car and Wagon Tyres	···· ··· ···	 ···· ····	    ···· ···· ····	1914 Oct. Oct. Oct. Oct. Oct. Oct. Nov.	$ \begin{array}{c} 8 \\ 8 \\ 15 \\ 22 \\ 22 \\ 5 \end{array} $

Tenders, addressed to the Chairman, Tender Board, Perth, will be received for the above-mentioned supplies until 2 15 p.m. on the dates of closing.

Tenders must be properly endorsed on envelopes, otherwise they are liable to rejection. Tender forms and full particulars may be obtained on application at the Tender Board Office, Murray Street, Perth.

No tender necessarily accepted.

1st October, 1914.

JAS. THOMPSON

Chairman Tender Board.

# Registrar General's Office, Perth, 1st October, 1914.

IT is hereby published, for general information, that the undermentioned Minister has been duly registered in this office for the Celebration of Marriages throughout the State of Western Australia :--

R.G. No.	Date.	Denomination and Name.	Residence.	Registry District.
115	1914. 24th September	Church of England. (Diocese of Perth.) The Reverend Charles Lawrence Riley, M.A., LL.B.	Bishop's House, Perth	Perth

IT is hereby published, for general information, that the following change of address of the undermentioned Minister registered for the Celebration of Marriages throughout the State of Western Australia has been duly notified to, and recorded in, this Office :-

	1			Trans	ferred		
3.G. No.	Date.	Date. Denomination and Name.		rom	То		
		· · · · · · · · · · · · · · · · · · ·	Residence.	Registry District.	Residence.	Registry District	
	1914. 28th Sept	Roman Catholic Church. (Diocese of Perth) The Reverend Timothy O'Brien	Subiaco	Subiaco	Coolgardie	Coolgardie	

MALCOLM A. C. FRASER, Registrar General,

# ESTATES placed under the charge of the Curator of Intestate Estates for Management during the Month of September, 1914

			Supposed	Date of	Estimated	value of	Date of	
No. Name di Decease	Name Deceased.	Residence,	Nationality.	Order.	Personalty.	Realty.	i reath.	Remarks.
		)			£ s. d.	£ s. d.	1	1
224/14	Ostrovski, Isaac	Fremantle	Russian	2-9-14	30 0 0	Nil	28 - 8 - 14	
$\frac{224}{199}/14$	Knapp, Thomas	Talbot, near York	English	10-9-14	5 10 10	Nil	15-7-14	
$\frac{1}{234}/14$	McQueen, Geo. Thom-	Beaconsfield	Scottish	14-9-14	0 10 0	Nit	27 - 8 - 14	
215/14	Tate, James	Bayswater	English	27 - 8 - 14	0 10 0	Nil	31-7-14	
216/14	Caddick, John	Kalgoorlie	English	28 - 8 - 14	2 0 0	Nil	2 - 8 - 14	
221/14	Sykes, May	Katanning	South Aus- tralia	14-9-14	0 15 0	Nil	18-5-14	
217/14	Bulla Bulla	Kalgoorlie	West Aus- tralian	14-9-14	8 0 0	Nil	14-8-14	
218/14	Cordwell, John Alex- ander	Coolgardie	Unknown	14-9-14	4 0 0	Nil	30 - 7 - 14	
227/14	Proctor, John	Nanga Brook	English	14 - 9 - 14	2 0 0	Nil	22 - 8 - 14	
235/11	Hayward, Arthur Lionel	Kanowna	Unknown	23 - 9 - 14	900	Nil	7-9-14	
228/14	McMahon, Patrick	Kalgoorlie	Victorian	23 - 9 - 14	6 0 0	Nil	22 - 8 - 14	
230/14	Stanley, John	Guildford	Unknown	23 - 9 - 14	2 1 0	Nil	31 - 8 - 14	
232/14	Fechner, Albert	Perth	Polish	23 - 9 - 14	99 0 0	Nil	7 - 9 - 14	
229/14	Thomas, James Lewis	Norseman	Unknown	23-9-14	10 0 0	10 0 0	30 - 8 - 14	
238/14	Wilkes, Thomas	Fremantle	English	23-9-14	42 0 0	Nil	1 - 9 - 14	
119/14	Plate, Gustav Adolf	Sydney, N.S.W.	German	28-9-14	875 0 0	Nil	26 - 3 - 14	
236/14	McAuley, Alfred	Onslow	Queens- land	28-9-14	20 0 0	Nil	4-9-14	
241/14	Swiggs, Albert Ed- ward	Perth	English	28-9-14	40 0 0	Nil	21-9-14	
247/14	Hoev, Jimmy	Williams	Chinese	28 - 9 - 14	18 0 0	Nil	15 - 9 - 14	

Dated this 1st day o' October, 1914.

# MISSING FRIENDS.

ROBERT AIDEN CRAWFORD (no description given), formerly employed in the Telegraph Depart-ment; left for South Africa about 1900 and has since returned to this State; last known address, G.P.O., Perth, in September, 1913. (Information to the Officer-in-Charge, Criminal Investigation Branch, Perth.—B3/ 4444.)

EDWARD KELLY, stout build, height about 5ft., blue eyes, dark complexion, bootmaker. (Information to the Officer-in-Charge, Criminal Investigation Branch, Perth.-B3/4445.)

Curator of Intestate Estates.

# Education Department, Perth, 25th September, 1914.

HIS Encellency the Governor in Executive Council has approved of the appointment of Messrs. John Kaye. Ray Grenfell, William C. Smith, James Magor, and James Searle as members of the Meekatharra Committee of School Management.

GERVASE (LIFTON,

CECIL ANDREWS, Director of Education.

# TRANSFER OF LAND ACT, 1893.

(Section 75.)

# Application No. 1617/1914. NOTICE is hereby given that pursuant to the direction of the Commissioner of Titles in this behalf it is intended on the 24th day of October next to issue to Henry Mort of Nangeenan farmer a Special Certificate of Title to the land described below the duplicate cer-

tificate having as it alleged been destroyed by fire.

Dated 30th day of September, 1914.

# ALFRED E. BURT, Registrar of Titles.

# The land referred to.

Portion of Sussex Location 402 being the whole of the land comprised in Certificate of Title Volume 455 Folio 31.

# TRANSFER OF LAND ACT, 1893. (Section 75.)

# Application No. 1602/1914.

Application No. 1602/1914. NOTICE is hereby given that pursuant to the direction of the Commissioner of Titles in this behalf it is intended on the 21st day of October next to issue to John Ethelbert Chipper of Fremantle and Henry Law-rence Chipper of Narrogin surviving executors of the will of John Thomas Whidby Chipper deceased a Special Certificate of Title to one undivided half part share or interest of and in to the land described below the duplicate certificate having as it allocad beau lost or duplicate certificate having as it alleged been lost or destroyed.

Dated 30th day of September, 1914.

ALFRED E. BURT

Registrar of Titles.

The land referred to.

Plantagenet Location 393 being the whole of the land comprised in Certificate of Title Volume 35 Folio 161. Stone & Burt, Perth, Solicitors for the applicants.

# TRANSFER OF LAND ACT, 1893. (Section 75.)

Application No. 1485/1914. NOTICE is hereby given that pursuant to the direction of the Commissioner of Titles in this behalf it is intended on the 19th day of October next to issue to Minnie Amelia Buttle of 23 Vincent Street Perth widow a Special Certificate of Title to the land described below the duplicate certificate having as is alleged been lost.

Dated 30th day of September, 1914.

# ALFRED E. BURT, Registrar of Titles.

# The land referred to.

Portion of Canning Location 2 being Lots 78 79 and 80 on deposited Plan 1955 and being the whole of the land comprised in Certificate of Title Volume 155 Folio 154.

# TRANSFER OF LAND ACT, 1893.

.

Application No. 1597/1914. TAKE notice that Jeremiah Clune of New Norcia in the State of Western Australia farmer has made appli-cation to be registered as the proprietor of an estate in fee simple in possession in the following parcels of land situate in the District of Melbourne being:---

Melbourne Location 84 containing 40 acres Bounded on the North by part of the South boundary of Melbourne Location 462 measuring 23 chains 53 links

On the East by parts of the West boundaries of Mel-bourne Locations 462 and 143 measuring together 17 chains

On the South by part of the North boundary of Melbourne Location 463 measuring 23 chains 53 links

On the West by part of the East boundary of Mel-bourne Location 796 measuring 17 chains.

Also Melbourne Location 143 containing 40 acres

Bounded on the North by part of the South boundary of Melbourne Location 462 measuring 26 chains 66 links

On the East by part of the West boundary of Mel-bourne Location 935 measuring 15 chains

On the South by part of the North boundary of Mel-bourne Location 463 measuring 26 chains 66 links and

On the West by parts of the East boundaries of Mel-bourne Locations 463 and 84 measuring together 15 chains.

And further take notice that all persons other than the applicant claiming to have any estate right title or interest in the above parcels of land are hereby required to lodge in this Office on or before the 30th day of October instant a *caveat* forbidding the same from being brought under the operation of the Act.

# ALFRED E. BURT, Registrar of Titles.

Land Titles Office, Perth, 1st October, 1914.

Stone & Burt, Perth, Solicitors for the Applicant.

# TRANSFER OF LAND ACT, 1893.

Application No. 1598/1914. TAKE notice that Thomas Jecks of Guildford in the State of Western Australia gentleman has made application to be registered as the proprietor of an estate in fee simple in possession in the following parcel of land situate in the Town of Rockingham being:---

Rockingham Town Lots 81 and 82 containing together ore acre and eleven perches Bounded on the North-West by Kent Street measuring

1 chain 99 links

On the North-East by the South-West boundary of Rockingham Town Lot 83 measuring 5 chains

On the South-East by a public street measuring 2 chains 29 links and

On the South-West by Victoria Street measuring 5 chains 2 links

And further take notice that all persons other than the applicant claiming to have any estate right title or interest in the above parcel of land are hereby required to lodge in this Office on or before the 30th day of October instant a carcat forbidding the same from being brought under the operation of the Act.

# ALFRED E. BURT.

# Registrar of Titles.

Land Titles Office, Perth, 1st October, 1914.

Stone & Burt, Perth, Solicitors for the Applicant.

# TRANSFER OF LAND ACT, 1893.

Application No. 1227/1914. TAKE notice that the Western Australian Bank whose registered office and principal place of business in Western Australia is at St. George's Terrace Perth has made application to be registered as the proprietor of an estate in fee simple in possession in the following parcel of land situate in the Town of Busselton being:-Parts of Busselton Town Lots 141 and 142 containing

together two roods and five-tenths of a perch Bounded on the South-East by 2 chains and nine-tenths of a link of Kent Street

On the South-West by part of the North-East boun-dary of Busselton Town Lot 140 measuring 2 chains 51 2/10 links

On the North-West by other portions of Busselton Town Lots 141 and 142 measuring together 2 chains and one-tenth of a link

On the North-East by the South-West boundary of Busselton Town Lot 143 measuring 2 chains 51 2/10 links

The land is more particularly defined on Diagram 4097 deposited in the Land Titles Office.

And further take notice that all persons other than the applicant claiming to have any estate right title or interest in the above parcel of land are hereby required to lodge in this Office on or before the 31st day of October instant a *caveat* forbidding the same from being brought under the operation of the Act.

ALFRED E. BURT

Registrar of Titles.

Land Titles Office, Perth.

1st October, 1914. Stone & Burt, Ferth, Solicitors for the Applicant.

# TRANSFER OF LAND ACT, 1893.

#### (Section 75.)

Application No. 1603/1914.

NOTICE is hereby given that pursuant to the direction of the Commissioner of Titles in this behalf it is intended on the 21st day of October next to issue to Bernice Elizabeth Chipper of Narrogin spinster a Special Certificate of Title to the land described below the duplicate certificate having as is alleged been lost or destroyed by fire.

Dated 24th day of September, 1914.

ALFRED E. BURT, Registrar of Titles.

# The land referred to.

Narrogin Town Lot 152 being the whole of the land comprised in Certificate of Title Volume 246 Folio 138. Stone & Burt, Perth, Solicitors for the Applicant.

# TRANSFER OF LAND ACT, 1893.

Application No. 236/1914.

TAKE notice that Mary Ann Gray of Geraldton in the State of Western Australia executrix of the will of Charles Watson Gray late of Geraldton merchant deceased has made application to be registered as the proprietor of an estate in fee simple in possession in the following parcel of land situate in the Town of Geraldton being:—

Geraldton Town Lot 14 containing 2 roods Bounded on the South-East by 1 chain 50 2/10 links of Eleanor Street

On the North-East by the South-West boundary of Geraldton Town Lot 15 measuring 3 chains 34 4/10 links

On the North-West by the South-East boundary of Geraldton Town Lot 5 measuring 1 chain 50 2/10 links and

On the South-West by the North-East boundary of Geraldton Town Lot 13 measuring 3 chains 34 4/10 links.

The land is more particularly defined on Diagram 4160 deposited in the Land Titles Office.

And further take notice that all persons other than the applicant claiming to have any estate right title or interest in the above parcel of land are hereby required to lodge in this Office on or before the 25th day of October next a *caveat* forbidding the same from being brought under the operation of the Act.

ALFRED E. BURT,

Registrar of Titles.

Land Titles Office, Perth, 24th September, 1914.

James & Darbyshire, Perth, Solicitors for the Applicant.

# TRANSFER OF LAND ACT, 1893. (Section 75.)

Application No. 1600/1914. Application No. 1000/1914. NOTICE is hereby given that pursuant to the direction of the Commissioner of Titles in this behalf it is intended on the 21st day of October next to issue to Amelia Ellen Chipper of Narrogin spinster a Special Certificate of Title to the land described below the duplicate certificate having as is alleged been lost or destroyed by fire destroyed by fire.

Dated 24th day of September, 1914.

# ALFRED E. BURT, Registrar of Titles.

# The land referred to.

Narrogin Town Lot 150 being the whole of the land comprised in Certificate of Title Volume 246 Folio 136. Stone & Burt, Perth, Solicitors for the Applicant.

# TRANSFER OF LAND ACT, 1893.

# (Section 75.) Application No. 1601/1914.

NOTICE is hereby given that pursuant to the direction of the Commissioner of Titles in this behalf it is intended on the 21st day of October next to issue to Ada Mary Chipper of Narrogin spinster a Special Certificate of Title to the land described below the duplicate certificate having as is alleged been lost or destroyed by fire.

Dated 24th day of September, 1914.

ALFRED E. BURT. Registrar of Titles.

The land referred to. Narrogin Town Lot 151 being the whole of the land comprised in Certificate of Title Volume 246 Folio 137. Stone & Burt, Perth, Solicitors for the Applicant.

# TRANSFER OF LAND ACT, 1893.

# Application No. 1565/1914.

TAKE notice that Timothy Cream of Geraldton in the State of Western Australia farmer has made application to be registered as the proprietor of an estate in fee simple in possession in the following parcel of land situate in the Town of Geraldton being the:---

Eastern moiety of Geraldton Town Lot 33 containing 1 rood Bounded on the South-East by 75 links of Sandford

Street

On the North-East by the South-West boundary of Geraldton Town Lot 34 measuring 3 chains 34 links

On the North-West by 75 links of the South-East boundary of Geraldton Town Lot 21 and

On the South-West by the North-East boundary of the other part of Geraldton Town Lot 33 measuring 3 chains 34 links.

And further take notice that all persons other than the applicant claiming to have any estate right title or interest in the above parcel of land are hereby required to lodge in this Office on or before the 25th day of October next a *caveat* forbidding the same from being brought under the operation of the Act.

ALFRED E. BURT, Registrar of Titles.

Land Titles Office, Perth, 24th September, 1914.

George H. Joseph, Perth, Solicitor for the Applicant.

PERTH WATER SUPPLY-CATCHMENT AREA. THE following appointment made by the Honourable Minister for Water Supply has been approved:---H. Griffiths to be Health Inspector.

JAMES W. HOPE Commissioner of Public Health. 30th September, 1914.

# THE ROADS ACT, 1911. Closure of Road.

I, PHILIP A. HUGHES, being the owner of land over or along which the portion of road hereunder described passes, have applied to the Tambellup Road Board to close the said portion of road, viz.:--

TAMBELLUP.

5884/13.585±/13. T. 38.—The surveyed road through Kojonup Loca-tion 6439, and along part of its South boundary, devi-ated from by Road No. 4788. (Plan 43/80, E1 & 2.) PHILIP A. HUGHES.

I. James Sharman Crawford, on behalf of the Tambellup Road Board, hereby assent to the above application to close the road therein described.

J. S. CRAWFORD,

Chairman Tambellup Road Board. 21st April, 1914.

# MEEKATHARRA DISTRICT ROAD BOARD.

# BY-LAWS.

WHEREAS by "The Roads Act, 1911," the Road Board of any district is empowered to make By-laws for any of the purposes cited in the said Act under Section 179, also so far as concerns By-laws herein under Section 139 of the said Act: Now, therefore, the Meekatharra Road Board, in pursuance of the powers vested in them under and by virtue of the said Act, doth hereby make and publish the following By-laws:—

# Interpretation.

In these By-laws the following terms shall have the meanings as stated:

- "District."-The locality or area for the time being under the control of the Meekatharra Road Board. "Chairman."-The member acting for the time
- being as chairman of the Board. "Board."—The Meekatharra Road Board. "Member."—A member of the Board.

- "The Act"-The Roads Act, 1911, and its amendments.
- "Road."—Any road as defined by the Act. "Reserve."—Any reserve under the control of the Board.
- "Footpath."-Any portion of any road set apart for the sole use of foot passengers, whether paved, kerbed, or otherwise. "Person" shall include the plural, also a body cor-

- porate.
  "Officer" shall mean any officer of the Board.
  "Returning Officer."—The person appointed to conduct any election of a member of the Board or for the election of any auditor, or for the taking of any poll which by the Act is authorised.
- "Deputy Returning Officer."—Any person ap-pointed by the returning officer to preside at any polling place. "Secretary" shall mean the secretary of the Board.

# BY-LAW No. II.

For the conduct of election of members of the Board.

(a.) The returning officer shall appoint such polling or voting places within the district as may be requisite for the proper taking of the poll or vote for the election of a member of the Board.

(b.) The returning officer shall appoint such deputy returning officers and poll clerks as may, in his opinion,

be requisite for the taking of the poll at any election. (c.) Each polling place so appointed shall be under the immediate control of the returning officer or a de-puty returning officer.

(d.) The returning officer shall cause to be published all notices as may be prescribed by the Act. He shall cause to be printed in time for any election a sufficient number of ballot and voting papers as may be requisite for the taking of a poll at any election. He shall con-duct every election of a member of the Board as by the Act prescribed. He shall keep a true account of all expenses incurred by him in the conduct of any election or by these by-laws prescribed.

(e.) The returning officer shall be reimbursed all ex-penses as shall have been incurred by him in the conduct of any election from the funds of the Board.

# BY-LAW No. III.

# For regulating the meeting and general conduct of the Board.

(a.) The Board shall meet for the transaction of business at the Board's offices, Main Street, Meka-tharra, at least once in each month, on such regular day and at such regular hour as may from time to time be appointed by resolution: And such regular day and hour so appointed shall only be altered as in the manner prescribed by the Act, for the revocation of resolutions.

(b.) The Board shall commence business so soon after the hour so appointed as there is a sufficient number of members present to constitute a quorum. But if at the expiration of thirty minutes from the time appointed there is not a quorum present, no business shall be trans-acted by the Board at that meeting.

(c.) In the case of Special Meetings to be held other than on the day of regular meeting, notice in writing under the hands of the chairman or secretary shall be given to each member at least seven days before the date for the holding of such meeting. And such notice

shall specify the nature of the business proposed to be (d.) Should the chairman not be present, the mem-

bers present shall elect one of their number to preside

(e.) Any three members may require the Board room to be cleared of strangers, and the chairman shall immediately declare the room closed to strangers and shall order of whether the room closed to strangers and shall order all persons other than the members of the Board and its officers to retire from the room.

(f.) At all meetings other than special meetings of the Board the minutes of any preceding meeting not previously confirmed shall be read as the first business in order to their confirmation, and no discussion, except as to their correctness as a record of the proceedings, shall be permitted. Provided it shall be competent to shall be permitted. Provided it shall be competent to facilitate the business of the Board to have the minutes typed or printed, and a copy of such sent to each mem-ber before the meeting shall be equivalent to reading of such minutes at the subsequent meeting, and which reading may then be dispensed with. (g.) The minutes, with or without correction or recti-

fication of error, shall then be confirmed and shall be signed by the chairman in token of such confirmation, and shall not thereafter be questioned.

# Order of Business.

(h.) After the signing of the minutes as aforesaid, 

- Announcements. (2.) Consideration of business arising out of the minutes.
- (3.) Correspondence: Reading and ordering thereon.
- (4.) Deputations. Petitions. Memorials.
- (5.) Tabling and consideration of reports.
- Consideration of tenders.
- (7.) Finance. Financial statement. Examinat of and passing for payment of accounts. Examination
- Motions of which notice has been given. Notices of motion for consideration at a
- (9.)future meeting.
- (10.) General business.

### Order of Debate.

(a.) Any member proposing a motion or amendment shall, if the chairman so desire it, put it in writing and sign and deliver it to the chairman, after it has been duly seconded: And the chairman shall read the same aloud before being discussed: And no motion or amend-ment shall be withdrawn without leave of the Board, and which leave shall be by motion duly moved and seconded and carried by a majority of members pre-sent sent.

(b.) No member shall speak twice upon the same question, except by way of explanation or in reply upon any original motion of which he may have been

the mover, or as mover of the amendment last carried. Any member who may have been misrepresented or misunderstood shall be allowed to explain immediately before the mover rises to reply. The amendment or the original motion, as the case may be, shall be immediately (c.) The chairman shall, without waiting the inter-

position of the members, call to order any member proceeding to speak a second time on the same question unless entitled to reply, or in explanation where he has been misrepresented or misunderstood.

(d.) Any member moving a motion or amendment shall be held to have spoken on that question, but a member merely seconding a motion shall not be held to have spoken upon it. No motion or amendment shall be discussed or put to the vote unless it shall first have heave seconded been seconded.

(e.) No member shall digress from the subject matter of the question under discussion, or impute improper motives to any other member.

(f.) A member when speaking on any motion or amendment shall rise in his place and shall address himself to the chair.

(g.) Any member using any objectionable or offensive expression may be called upon to withdraw such expression. Should such member refuse to withdraw such expression when called upon to do so by the chairman, the chairman shall name such member, whereupon it shall be competent for any other member to move that such offending member be suspended from that sitting of the Board and in addition thereto be subject to a penalty in any sum not exceeding £5 as the Board may impose.

(h.) Any motion for the suspension of any member or the infliction of any fine as herein provided shall be moved and seconded and voted on without discussion.

(i.) Any fine inflicted on any member under this by-law shall be recoverable in any court of competent juris-diction or before any two justices on complaint laid by the chairman or the secretary.
(j.) One amendment only shall be discussed at one time, but if lost, another may be moved before the minimum secretary.

original question is put to the vote, but upon any amendment being carried it shall be competent for any member to move one other amendment thereon but no more.

(k.) No motion the effect of which if carried would be to rescind or nullify any motion which has already passed the Board shall be dealt with except as provided in Section 128 of the Act.

(1.) The chairman when called upon to decide a point of order or practice shall state the rule or precedent applicable to the case, without argument or comment, and his decision shall be final in that particular case.

(m.) In the event of any member having urgent business to place before the Board, he may move the suspension of the Standing Orders, and if agreed to by a majority of members present, such urgent business shall take precedence of all other.

# BY-LAW No. IV.

To regulate the appointment, duties, and conditions of service of officers of the Board.

(a.) When any office to which a salary exceeding £200 per annum is attached is at the disposal of the Board, at least ten clear days' notice shall be given by advertisement in one or more newspapers circulating in the district inviting applications for same: And no appointment be made unless application is so made. (b.) The salary or allowances attached to all offices

and places at the disposal of the Board shall, in all cases, be fixed before proceedings are taken to appoint any person to fill the same, and before the advertise-ment inviting applications as aforesaid, and shall be specified in such advertisement.

(c.) At the next regular meeting of the Board or at (c) At the next regimer meeting of the Doard of at a special meeting called for the purpose, after notice as before mentioned has been given, all letters of application for the office shall be opened and the names read alond and the appointment then made.
(d.) All elections for offices at the disposal of the Poord shall be off-acted by voting by hellot and it shall

Board shall be effected by voting by ballot, and it shall be a general rule that the two candidates polling the highest number of votes be again put to the ballot until one of such candidates shall have polled the majority of the votes of the members present.

(e.) The salary of any officer, when fixed, shall not at any time be considered with a view to its reduction. unless specially sanctioned by and at a meeting of the Board at which at least two-thirds of the members are present.

# The Secretary.

(f.) The Secretary shall be the chief administrative officer of the Board, and the custodian of all property whatsoever belonging to or held in trust by the Board, and shall have and exercise, on the Board's behalf, full authority over every officer and every servant of the Board. All officers and other servants of the Board shall be subordinate to the Secretary, whose directions and instructions such officers and servants shall promptly execute.

(g.) If, in the opinion of the Secretary, the suspension from duty of any officer pending the pleasure of the Board would be in the best interests of the Board, the Secretary may, in writing, suspend any officer accord-ingly; and every such suspension shall be good and binding until the pleasure of the Board therein. (h.) Immediately any officer has been suspended as aforesaid the Secretary shall report to the Board the facts in respect thereof.

(i.) The Chairman may, in writing, suspend the Sec-retary from duty for any misconduct or punishable of-fence, and shall immediately thereafter call a special meeting of the Board to deal with such suspension.

# Duties of Secretary.

(j.) To attend all meetings of the Board and all committee meetings when requested to do so.

(k.) To conduct all correspondence and give other officers instructions as directed by resolution of the Board.

(1.) Prepare the rate book and the Board's electoral lists and keep all books of account of the Board.

(m.) Prepare and place before the Board the quarterly financial statement, and enter same in the minute book.

(n.) To take minutes of proceedings of the Board and committee meetings and prepare reports of committees.

(o.) Obey all Lawful commands or orders of the Board, and attend to all matters affecting the finances of the Board and not herein specified.

# BY-LAW No. V.

# Duties of collector.

(a.) The collector shall collect all moneys that may be due to the Board, issuing receipts for payments, and entering particulars of all payments in the book for that purpose.

(b.) He shall pay all such moneys as are collected from day to day to the Secretary of the Board, who shall check all such entries on receiving the moneys an-

(c.) He shall be particularly diligent in the collection of license fees, and shall initial such entries which come under his observation of the evasion of the payment of such fees, with a view to the Board taking action for the recovery thereof from the person from whom such fees are due.

#### BY-LAW No. VI.

For the custody of deeds, records, books, papers, etc. (a.) The Secretary of the Board shall be the custodian of all deeds, books, records, papers, etc., of the Board; and shall be responsible for their safe keeping. All deeds shall be lodged with the Bank where the ac-count of the Board is kept. All books and papers, etc., may be kept, so far as is practicable and convenient, in a safe of which the Secretary retains the key, and a duplicate of which shall be lodged with the said Bank in the name of the Chairman of the Board.

(b.) No deeds, records, books, or papers of the Board shall be available to the public at any time nor to any ratepayer except in the manner provided in the Act.

(c.) The seal of the Board shall be kept by the Secretary and shall not be affixed to any document except in the presence of or under the direction of the Chairman of the Board.

#### BY-LAW No. VII.

# As to the time and mode of collecting and enforcing the payment of rates and license fees.

(a.) All rates levied under the Road Act or other Act empowering the Board to make shall be payable yearly in advance. And after the expiration of one calendar month from the date of the making of such rate the same shall thereon become payable, and the Board may recover any rate not then paid in the manner provided by the Act.

(b.) All license fees payable under the Cart and Car-riage Licensing Act, the Dog Act, and by these by-laws, shall be payable on the first day of January in every year.

(c.) For the purpose of these by-laws, notwithstand-ing that a collector may be employed by the Board, all rates, license fees, and other charges shall be payable at the office of the Board.

#### BY-LAW No. VIII.

For the general regulation of traffic upon roads.

(a.) Any person who, excepting for a period of four nights before and three nights immediately after full moon, between the hours of sunset and the following moon, between the hours of sunset and the following sunrise, shall in or upon or along any of the streets of the town of Meekatharra or along any of the roads or tracks leading thereinto and within three miles there-from, shall drive any vehicle without having a lamp or lantern securely fixed and lighted at the off or right-hard side of the front of such value or having a lan. hand side of the front of such vehicle or having a lantern securely fixed and lighted to the axle or underpart of such vehicle, shall be guilty of an offence against this by-law and shall forfeit and pay on conviction a sum not exceeding £2 for every such offence.

# BY-LAW No. IX.

#### Feeding animals in streets.

Any person who shall feed any horse, ass, camel, or other animal in any street or public place in the town of Meekatharra, or any person who shall cause or al-low any horse, ass, camel, or other animal belonging to him to be so fed, shall forfeit and pay on conviction a penalty not exceeding £2.

Any person who, having the care of any vehicle in the streets of the town of Meekatharra, shall be at such a distance from such vehicle as not to have complete control over every horse or other animal drawing the same or harnessed thereto, and shall not have one wheel of such vehicle chained, or the horse or other animal securely tied, shall forfeit and pay on conviction a penalty not exceeding £2.

# BY-LAW No. XI.

# Animals, etc., on footpaths.

Any person who shall drive, or trundle upon any footpath in the town of Meekatharra, any wagon, cart, dray, bicycle, or other vehicle, or who shall lead, drive, or ride any animal upon any footpath within the said town, shall forfeit and pay on conviction a penalty not exceeding £5.

# BY-LAW No. XII.

# Removal of vehicles and animals left unattended.

Any officer of the Board or any police constable may seize and remove any animal or vehicle left unattended in any street, and the owner of such animal or vehicle so seized and removed shall pay any expenses of the keep of such animal and care of such vehicle after renoval, and shall pay a penalty on conviction of a sum not exceeding £2 for each such offence.

# BY-LAW No. XIII.

# Lamp posts, etc.

No lamp post, bridle post, flag pole, or verandah post shall be erected by any person in any street of the town of Meekatharra without the written consent of the Board: And such lamp post, bridle post, flag pole, or verandah post for the erection of which consent shall have been given, shall be placed in such a position and erected in such a manner as the Board may direct. And all such posts so erected shall be painted at least once all such posts so erected shall be painted at least once in every three years. And the Board may order the re-moval of any bent, dangerous, or unsightly post or pole, erected within a distance of 12 feet from the building line. Any person offending against the provisions of this by-law or refusing to remove any post or pole when ordered to do so shall forfeit and pay, on conviction,  $\frac{62}{2}$ a penalty not exceeding £5.

# BY-LAW No. XIV.

# To prevent danger from fire.

Any person who shall (without first obtaining permission of the Board) anywhere within the limits of the town of Meekatharra light any unguarded fire or set fire to any straw, wood, or rubbish, or make any bon-fire, or let off any fireworks or crackers, shall forfeit and pay on conviction a penalty not exceeding £5 for such offence.

# BY-LAW No. XV.

# Damaging property of the Board.

person who shall break up any footpath, cut Any down, damage, or destroy or injure or remove any tree, fence, post, gate, drain, watercourse, building, or other property of the Board shall forfeit and pay on conviction a penalty not exceeding £10 for every such offence.

# BY-LAW No. XVI.

# Motor traffic.

The uniform general by-laws for the regulation of motor traffic as published in the Government Gazette of 3rd January, 1913, and all alterations and additions thereto, are hereby incorporated in these by-laws.

# BY-LAW No. XVII.

#### For regulating the use of and registration of camels.

(a.) No person shall own, keep, or use within the district any camel unless such camel shall have been registered for the time being at the office of the Board. (b.) Application for the registration of any camels

shall be made to the Secretary in writing giving descrip-tion, marks, and brands of the camel which it is desired to register.

(c.) The following fees shall be payable on registration :-

For every cow or gelded camel, or bull camel under the age of three years, if used for packing-10s. per annum.

- For every cow or gelded camel, or bull camel under the age of three years, if used for draught-5s. per annum.
- For every bull camel over the age of three years, whether used for draught or for packing-20s. per annum.

(d.) Every registration shall be for the period as from the first day of the then preceding January, and shall expire on the thirty-first day of the succeeding December.

(e.) In all cases of camels meeting or overtaking a horse team or a vehicle of any description, the person in charge of such camels shall, when within two hundred yards of the team or vehicle, take the camels off the road and at least twenty yards from the centre thereof. (f.) No camel owner or person in charge of camels shall allow any camel to ranging at a well or near

shall allow any camel to remain at a well or pool more than one hour for the purpose of watering, or allow any camel to camp within half a mile of any well or natural surface water, nor allow any camel to camp

(g.) Any camel found straying in any part of the district may be seized, and after such camel has been advertised giving the description and the brands (if any) for three weeks in some paper circulating in the district, if not claimed and all expenses incurred in con-nection therewith paid, may be sold or destroyed.

(h.) If any person drives or rides any camel suffer-ing from any infectious or contagious disease on any road in the district he shall be guilty of an offence against this by-law and shall be liable on conviction to a penalty not exceeding £5.

 (i.) No camel suffering from any infectious or con-tagious disease shall be allowed to water at any public watering place. Any person who having as owner or driver the custody of any camel suffering from any in-fectious or contagious disease permits such camel to water at any public watering place shall be guilty of an offence against this By-law, and shall on conviction by light to guarding offence against the set overgring of the be liable to a penalty not exceeding £10.

(j.) It shall be lawful for any person acting with the authority of the Board or any officer of the Board to

authority of the board of any onder of the Board to destroy any camel found suffering from any infectious or contagious disease on any road in the district. (k.) The owner or driver or any other person having the custody of any camel shall produce the certificate of registration for every such camel in his charge when called upon by any officer of the Board or any police curve the constable.

# BY-LAW No. XVIII.

#### For prescribing and regulating the manner of keeping goats.

(a.) Every person who shall keep any goat within the limits of the town of Meekatharra shall register such goat at the office of the Board, and shall pay a registration fee of sixpence for each goat so registered.

(b.) Any goat found at large in any public place may be seized and impounded or destroyed; and any officer of the Board or other person duly authorised by the Board may so seize or destroy any goat so found at large.

(c.) The owner of any goat so found straying at large on any public place shall be liable for all ex-penses attendant on the seizure, impounding or destruction and removal of any such goat.

(d.) Every person who shall keep any goat outside the limits of the town of Meekatharra shall keep such goat under proper control so as not to be a nuisance to any person, or commit any depredation or damage to other persons' property. Any goat found so out of control and (or) committing any such depredation or damage or being a nuisance to any person may, on the authority obtained from the Board, be destroyed by the person on whose property such depredation shall have person on whose property such depredation shall have been committed or whose property shall have been damaged by such goat.

(e.) Any person who offends against any of the provisions of this by-law shall be liable on conviction to a penalty not exceeding £5; and in addition shall be liable to pay the cost of any damage done by any goat owned by him.

# BY-LAW No. XIX.

# For the management of recreation grounds and reserves.

(a.) All recreation grounds shall be open to the public for recreation purposes, excepting as otherwise pro-vided by these by-laws. (b.) The Board shall have power to grant the ex-clusive right to use and occupy any recreation ground or reserve within the town of Meekatharra for the holding of public sports or amusements to responsible persons for any time not exceeding two consecutive days, and upon such terms and conditions as the Board may require, and upon the payment by the persons to whom such exclusive right shall have been granted of a fee or percentage of gate-moneys to the Board as may be required. Any person or persons obtaining such exclusive right shall be responsible for the proper care of all fences, buildings, and trees upon or enclosing such reserve or recreation ground.

(c.) All persons using or being upon any reserve or recreation ground shall at all times conduct themselves in an orderly and becoming manner, and any person creating any disturbance or annoyance to the public shall be liable to be expelled from such reserve or recreation ground by any police constable or officer of the Board: and shall in addition be guilty of a breach of this by-law and be liable on conviction to a penalty not exceeding £5.

(d.) No person shall sell or expose for sale any goods wares, fruit, or merchandise or liquid refreshment in any reserve or recreation ground without first having obtained the written consent of the Board thereto, and shall pay a fee in an amount as may be fixed by the Board not exceeding £2,

(e.) No person shall damage or injure any buildings. fence, tree, shrub, plant, or other property in any reserve or recreation ground.

(f.) Any person offending against the provisions of this by-law shall be liable on conviction to a penalty not exceeding £5 for each such offence.

# BY-LAW No. XX. For regulating the flow of poisonous water from mines.

(a.) Any person who, while conducting or being in charge of any mining operations or treatment works for the extraction of metals from their ores or residues, shall suffer or permit any poisonous water to flow or be conveyed from such operations or treatment works into any creek, watercourse, water channel, or drain without any creek, watercourse, water channel, or drain without immediately taking precaution to properly and effi-ciently protect every such creek, watercourse, water channel, or drain from being reached by any animals or human beings, shall be guilty of an offence against this by-law and shall, on conviction, be liable to a penalty not exceeding £20 for each offence, and to a further penalty not exceeding £5 for every day which such creek, watercourse, water channel, or drain be allowed to remain unprotected in the manner aforesaid to remain unprotected in the manner aforesaid.

(b.) Every person while conducting any mining operations or treatment works as aforesaid shall take due precautions against the leakage from any vats, tanks, vessels, pits, conduits, or open channels of any poison-ous water therefrom, and shall sufficiently fence off and protect from the public or from stray stock all such vats, tanks, vessels, pits, conduits or open channels con-taining any poisonous water; and every person who shall fail or neglect to so take precautions or who shall neglect to so fence off and protect any such vat, tank, vessel, pit, conduit, or open channel shall be guilty of an offence against this by-law and shall, on conviction, be liable to a penalty not exceeding £10.

(c.) Every person, while conducting any mining opera-tions or treatment works as aforesaid, shall make due provision for the conveyance away, from all such mining operations or treatment works of all offensive or waste waters other than poisonous water derived from such mining operations or treatment works in properly constructed channels or water courses or con-duits and shall make married by marging by means of culture to the such marging by marging by means of culture to the such as the s duits, and shall make provision by means of culverts or bridges for the crossing over by the public of all such channels, water courses, or conduits. Such culverts or bridges or crossing places shall be constructed in such a manner as the Board directs, and shall at all times be kept and maintained in an efficient manner to the satis-

faction of the Board, (d.) Any person offending against the provisions of this by-law shall be liable on conviction to a penalty not exceeding £5.

# BY-LAW No. XXI.

For the regulation of the erection of hessian or calico structures.

(a.) No person shall erect or construct any tent, or other structure the exterior walls of which are wholly or in part composed of hessian, calico, canvas, or other nflammable material within the town of Meekatharra.

(b.) Temporary licenses permitting any person persons to erect or construct a tent or other structure the walls of which are composed either wholly or in part of calico or canvas, for any period not exceeding one week, may be granted by the Board, and upon such conditions as the Board may impose, and on payment of a registration fee of one pound sterling.

(c.) All such tents or calico structures for which a temporary permit or license shall have been granted shall be removed by the owner on the expiration of the date for which such permit or license shall have been granted.

(d.) Any person offending against the provisions of this by-law shall be liable on conviction to a penalty not exceeding £5.

# BY-LAW No. XXII.

#### For regulating the management of and control of common.

(a.) Except as provided in Section (b.) of this by-law, no person or business firm shall run a greater number of stock over the commonage lands than the numbers

prescribed herein :-Horned cattle of any age-Not more than 10 head.

Goats-Not more than 30 head.

Sheep-Not more than 30 head.

Horses-Not more than 10 head.

Donkeys-Not more than 20 head.

Owners of sheep or cattle awaiting entrainment may use the commonage for grazing purposes for a period not

(b.) Before any person or business firm shall pro-ceed to run any stock he shall apply to the Board for permission and shall register all such stock as he wishes to run, giving description and brands of same, and shall pay a registration fee of one shilling per head per annum.

(c.) Any stock found running on the commonage, other than in accordance with this by-law, may be seized and impounded by any officer of the Board, and the owner thereof shall, in addition to any penalty for breach of this by-law, be liable and shall pay all costs and charges attendant on the seizure and impounding

of all such stock. (d.) Any person offending against the provisions of this by-law shall be liable on conviction to a penalty not exceeding £5.

# BY-LAW No. XXIII.

# Prohibiting the erection of dangerous fences, etc.

(a.) No person shall erect any fence in which barb wire forms a component part abutting on any street, road, or public place within the limits of the town of Meekatharra.

(b.) Where any owner of land abutting upon any footpath, as provided in Section 175 of the Act, has been served with an order to fence such frontage by the Board, the said owner shall, within the time specified in such order, well and sufficiently fence such land with a fence not inferior to the following materials and construction:

- Sawn jarrah posts of least dimensions 6 inches by 3 inches, sunk at least 18 inches in the ground. At least two sawn jarrah rails of least dimensions 4 inches by 2 inches, notched into and spiked on to posts.
- The face of such fence to be covered with galvanised corrugated iron securely nailed thereto and laid with lap of one corrugation at sides, and at least 4 feet 6 inches in height.

The whole to be erected to line and in a workmanlike and substantial manner.

Any person offending against the provisions of this by-law shall be liable on conviction to a penalty not exceeding £5.

# BY-LAW No. XXIV.

# To regulate and control blasting operations.

No person shall fire any explosive or perform any blasting operations on any land within the town of Meekatharra without first having obtained permission from the Board. He shall take precaution to warn any person approaching the scene of operations by station-ing some person at a sufficient distance on each side of approach to such place of operations.

Any person offending against the provisions of this by-law shall, on conviction, be liable to a penalty not exceeding £2.

# BY-LAW No. XXV.

# Repeal of previous By-laws.

All by-laws heretofore made by the Meekatharra Road Board under the provisions of the Roads Act are hereby repealed, with the exception of a by-law published in *Government Gazette* of 31st October, 1913, requiring fees for tents and other structures which shall remain in force and shall be numbered 26.

Made and passed by the Meekatharra District Road Board the sixteenth day of December, 1913.

### J. SEARLE, Chairman.

JOHN S. D'ALTON, Secretary.

Recommended,-

W. D. JOHNSON, Minister for Works.

Approved by His Excellency the Governor in Executive Council, this twelfth day of August, 1914.

BERNARD PARKER, Clerk of the Council.

#### BY-LAWS OF THE TAMBELLUP ROAD BOARD.

WHEREAS by "The Roads Act, 1911," the Road Board of any District is empowered to make By-laws for all or any purposes in the said Act mentioned, the Tambellup Road Board, in pursuance of the powers vested in the said Board under and by virtue of the said Act, and of every other authority enabling it in that behalf, doth hereby make and publish the following By-laws:----

# Interpretation.

In these By-laws the interpretation set out in 1. the Roads Act shall apply in addition to which the following terms shall, unless the context otherwise indicates, hear the meaning set against them in the Roads Act, or respectively, that is to say:— "The Act"—"The Roads Act, 1911," and all

- amendments thereto which may hereafter come
- into force. "Board"—The Tambellup Road Board. "Board Room" shall be the office, hall, or building in which the meeting of the Board is held from time to time.
- "Cycle"—A bicycle, tricycle, or other velocipede. "Cyclist"—Any person riding, impelling, or other-wise using or having the management or control
- of any cycle. "District"-The district under the jurisdiction of
- the Tambellup Road Board. "Footpath" or "Footway" shall include any part of a street set apart for the sole use of foot
- of a street set apart for the sole use of foot passengers, and whether the same be made or kerbed or otherwise.
  "Motorist"—Any person impelling or otherwise using or having the management or control of any motor ear, wagon, or carrier.
  "Secretary"—The Secretary of the Board.

All other interpretations to be as prescribed in the Roads Act or other Acts or regulations thereunder.

# Duties of Secretary.

- 2.

  - (c.) To take notes of minutes and prepare reports of Committees.
  - (d.) Conduct all correspondence, and to give the other officers instructions as directed by the minutes.
  - Answer all questions on the Board's business.
  - (e.) Answer all questions on the Board's business.(f.) See that the accounts are audited once a year, and the balance sheets prepared and published yearly in the *Government Gazette* and at least one newspaper circulating in the district, and any other duties specified under the Roads Act. (g.) Prepare and place before the Board the quar-
  - terly financial statement at the end of each quarter of the financial year, and enter the same on the minutes as required by the Act.

- (h.) Supervise the preparation of the rate-books and the Board's electoral lists; to examine proof of the latter, and to arrange for the distribution of copies prior to elections; also to attend all courts of revision or appeal; to make the necessary arrangements for the elections; to issue instructions to the supervisor in accordance with the Board's resolution.
- (i.) Summon the members to Board and Committee (j.) Keep all books entered up to date in accord-
- ance with instructions issued by the Minister, and additional instructions of Board.
- (k.) Check all accounts sent into the Board, and see all accounts for works have stated in them the authority under which such works have been done, and to check all returns made by the Collector or other of the Board's officers, and see that the counterfoils of the receipt book accompany all returns; to supervise and attend to the due payment of all moneys coming through the hands of the Board's officers and payable to the credit of the Board.
- (1.) Report to the Board at its next meeting any officer neglecting to make his returns as pro-vided, with the necessary vouchers attached thereto.
- (m.) To pay into the bank after receipt, to the credit of the Board, all moneys received by him on behalf of the Board when such him on behalf of the Board when such moneys shall amount in the aggregate to the sum of £5 or over, with the exception of moneys granted by the Government, which are paid into Treasury book.
  (n.) No money shall be paid into the bank to the credit of the Board by any officer of the Board except by or through the Secretary, as directed by the Board, and the Secretary shall give all receipts on printed forms.
  (o.) Readily and cheerfully obey all lawful commands or orders of the Board, and to attend to all other matters affecting the finances and welfare of the Board and not herein specified.
- specified.
- (p.) See that all bonds and other forms of security to be taken from the contractors are pre-pared, and that the security required of ser-vants is taken within due time and report as to such matters to the Board.
- (q.) Report to the Chairman any servant of the Board who has been guilty of any neglect of duty or who is incapable of performing the duties allotted to him.
- (r.) Exercise, subject to any directions given by the Board or Chairman, control over all ser-vants of the Board.

# Appointment of Officers.

3. No permanent appointment shall be made to any office under the Board until after an advertisement has been published in one or more local newspapers calling for applications from persons competent to fill such an appointment. All appointments shall be made by reso-lution passed by the Board. In the event of there being more than one applicant for such appointment, the election thereto shall be conducted by ballot so as to obtain an absolute majority of the members present to obtain an absolute majority of the members present.

The election of all other officers shall be conducted by a show of hands, unless a ballot be demanded, in which case the procedure in the foregoing By-law shall be followed.

The salary or allowance attached to the office 5. The salary or allowance attached to the office under consideration of the Board shall be fixed in all cases preceding the election, and the salary of any officer when fixed shall not at any time be considered with a view to its increase or reduction unless specially authorised by a meeting of the Board at which at least five of the members are present.

6. All complaints against servants of the Board must he in writing, and must in every case be signed by the person or persons complaining, and no notice whatever shall be taken of any complaint not made in accordance with this By-law. All such complaints as are receivable may be addressed to the Chairman, who, upon the receipt of such complaint, shall have power to investi-gate the same, and he shall report thereon to the Board at their next meeting.

# Meetings and Proceedings.

7. Meetings and Proceedings. 7. Meetings of the Board shall be of two kinds— "Ordinary" and "Special." Ordinary meetings are the regular meetings held in pursuance of these By-laws for the transaction of the general business of the Board, including meetings adjourned for the purpose of any incomplete business, but an adjourned meeting would not exclude any business which was considered necessary to transact. Special meetings are those called under Section 123 of the Act, and shall include those called by the Chairman in response to a requisition called by the Chairman in response to a requisition signed by three members on his own behalf, and the notices for such special meetings shall have such special business notified thereon for which the meeting was called, and for which each member shall receive seven days' notice. No business shall be transacted at a special meeting other than that for which the special meeting was called, provided that any matter of emergency may be discussed, with the consent of those pre-sent. The ratepayers' meeting shall consist of one called under Section 136 of the Roads Act, and the standing orders shall, so far as the Act allows, apply to the proceedings, but the provisions of the Act shall be first dealt with. The Chairman, if present, shall preside at all meetings of ratepayers and of the Board, and in his absence, or after being present he shall retire, one of the members of the Board chosen by the ratepayers or members of the Board, as the case may be, shall preside.

8. Ordinary meetings shall be held at the office of the Board, Tambellup, on the last Saturday in the month, unless otherwise arranged by resolution carried to that effect at the preceding ordinary meeting of the Board, of which each member has received due notice of the proposed alteration.

9. A special meeting may, on the requisition of three members of the Board, be called at any time in the manner prescribed by the Act, but the Chairman may call a special meeting of the Board as often as he may think proper. No business will be transacted at any ordinary or special meeting unless at least three members of the Board, inclusive of the Chairman or the member of the Board chosen to preside in his absence, shall be present.

10. Any three members may require the Board room to be cleared of strangers, and the Chairman, or other presiding Chairman, shall immediately give directions to have the order executed.

11. At all meetings of the Board when there is not a quorum present, or when the Board is counted out (which counting out shall take place whenever there shall be less than a quorum present), or within 30 minutes after time for which meeting is called, such eircumstances, together with the names of the members then present, shall be recorded in the minute-book.

12. The first business of all meetings of the Board shall be the reading of the minutes of the preceding meeting aloud with a view of their confirmation.

# Voting.

13. Each member (including the Chairman) shall have one vote, and such Chairman shall, in case of equality of votes, have a casting vote in addition to his ordinary vote, and all questions at such meetings shall be decided by a majority of the votes of the members present. All motions and amendments shall be decided by a show of hands, unless a division is before the next business is proceeded with. demanded,

# Standing Orders.

14. The minute-book prescribed by the Act shall be kept, in which any item of business transacted by the Board at a meeting shall be then and there entered by the Secretary. Minutes of special or ordinary meetings shall be confirmed at the next ordinary meeting. No discussion shall take place upon the minutes of pro-ceedings, except as to their accuracy or for the rectification of a clerical error.

# Standing Orders.

- 15. The order of business at all ordinary meetings of the Board shall be as follows, that is to say :-
  - (a.) Reading and confirmation of minutes of last ordinary, also special meetings (if any). (b.) Consideration of business arising out of min-
  - utes.
  - (c.) Questions, of which due notice has been given by members or officers of the Board,

- contained therein. (c.) Reports of sub-committees.
- (f.) Presentation of petitions or memorials, and consideration thereby.
- (g.) Reading of correspondence (received and despatched) and taking action as may be deemed expedient in regard thereto.
- (h.) Consideration of tenders and ratification of contracts.
- (i.) Passing of accounts for payment.
- (j.) Motions of which previous notice has been given.
- (k.) Motions without notice (by leave of the Board under By-law 2).
- (1.) General business.
- (m.) Notice of motions.

16. In the event of any member having urgent business to place before the meeting, he may move the sus-pension of the Standing Orders, and, if agreed to by the Board, such business shall take precedence to all others.

17. Any member wishing to rescind any motion shall act in direct compliance with Section 128 of the Roads Act, by giving seven days' notice to each member or submitting to the Secretary of the Board notice of his intention in time to enable him to give the necessary notice prescribed by the Act to each member.

# Petitions.

18. Every petition or memorial shall be respectful and temperate in its language, and shall be presented to the Board by a member only, and any member presenting a petition or memorial to the Board shall affix his name to the beginning thereof, with the number of signatures; and any member presenting a petition or memorial shall acquaint himself with the contents thereof and ascertain that it does not contain language disrespectful to the Board. The nature or prayer of every petition or memorial shall be stated to the Board by the member presenting the same.

# Tenders.

19. Tenders for work shall be opened and dealt with when the subject matter of the tenders comes on to be considered at the meeting of the Board, or by a Committee appointed for the purpose.

### Orders of Debate.

Speakers must not digress. 20. A member having audience shall not digress from the subject of debate.

# Unopposed Notices of Motion.

21. The Chairman may call over the notices of motion on the business paper in the order in which they appear thereon ; and if objection is not taken to a motion being taken as a formal motion, may call upon the mover to move the same, and upon the motion being seconded may then, without discussion, put the motion to the vote.

#### Correspondence.

22. All correspondence with the Board shall be addressed to the Secretary and submitted to the Board. No letter addressed to the Board shall be presented or read by a member.

# Consideration of Reports.

23. (a.) If in a report of a committee, distinct recommendations are made, the decision of the Board

may be taken separately on each recommendation. (b.) Any report of a committee or any portion thereof may be amended by the Board in any matter it may think fit, or may be referred back to the committee for further consideration.

(c.) The recommendations of any committee when adopted by the Board shall be resolutions of the Board.

# Precedence of Chairman.

24. When the Chairman rises in his place during the progress of a debate, any member then speaking or offering to speak shall immediately resume his seat, and every member present shall preserve strict silence so that the Chairman may be heard without interruption.

# Notice of Motion: Absence of Mover.

25. In the absence of a member who has placed a notice of motion on the business paper for any meeting, any other member may at such meeting move the same, or such motion may be deferred until the next ordinary meeting of the Board.

# Withdrawal of Motions.

26. Except as elsewhere provided, no motion after being placed on the business paper shall be withdrawn without the consent of the Board.

#### Motions to be Seconded.

27. No motion shall be debated unless or until it has been seconded.

# Motions not to be withdrawn without consent.

28. When a motion has been proposed and seconded it shall become subject to the control of the Board, and shall not be withdrawn without consent of the Board.

# Amendment may be moved.

29. When a motion has been proposed and seconded, any member shall be at liberty to move an amendment thereon, but no such amendment shall be debated unless or until it has been seconded.

Motions and Amendments to be in Writing.

30. No motion or amendment shall be debated unless or until it has been reduced to writing if the Chairman so directs.

### Further Amendment may be moved on Amended Question.

31. If an amendment has been carried the question as amended thereby shall become itself the question before the Board, whereupon any further amendment upon such question may be moved.

# How Subsequent Amendments may be Moved.

32. If an amendment, whether upon an original 32. It an amendment, whether upon an original question or upon any question amended as aforesaid, has been negatived, then a further amendment may be moved to the question to which such first-mentioned amendment was moved and so on, provided that not more than one question and one proposed amendment thereof shall be before the Board at any one time.

# Motions for Adjournment.

No discussion shall be permitted upon any motion 33. for adjournment of the Board. If upon the question being put on any such motion the same is negatived, the subject then under consideration or next on the business paper shall be discussed, and it shall not be competent for any member to again move a motion for adjournment until half an hour has elapsed from the time of moving the one that has been negatived.

# Mover of Adjournment when entitled to Priority.

34. On resuming any discussion which has been ad-journed, the mover of such adjournment shall be entitled, if he has not already spoken on the subject under discussion, to speak first.

# Notice of Questions to be given.

35. Sufficient notice of every question shall be given to the Chairman or member expected to reply thereto, to permit of consideration of such reply and, if neces-sary, reference to other persons or to documents.

# Questions to be put without argument.

Every such question shall be put categorically and without any argument.

Replies and Objections and subsequent Motion received. 37. No discussion shall be permitted respecting any reply or refusal to reply to any question,

# Mode of addressing Board, etc.

38. Members shall on all occasions when at a meeting address and speak to each other by their official designations, as Charman or Secretary, as the case may be; and, with the exception of the Chairman, shall rise in their place and stand while speaking (except when prevented from so doing by bodily infirmity).

# Speaker not to be interrupted if in order.

No member shall be interrupted while speaking 39. except for the purpose of calling him to order as hereinafter provided or in pursuance of By-laws. 40. Only one amendment may be proposed on a

wotion before the Board. The question shall be first put on the amendment, and then on the original motion, if the amendment is not carried. 41. A motion or amendment not seconded cannot be

discussed by any member except the mover, nor put

by the Chairman, 42. In submitting a motion or amendment the Chair-man shall put the question first in the affirmative and then in the negative.

43. When an amendment is carried, the motion amended thereby becomes a substantive motion, upon which further amendments may be moved before it is finally dealt with.

Limitation as to number of Speeches. 44. The mover of an original motion shall have the right of general reply to all observations which have been made in reference to such motion and to any amend-ment moved thereon, as well as the right to speak upon every such amendment. Every member, other than the mover of an original motion, shall have the right to speak procession and once when every speak once upon such motion and once upon every amendment moved thereon. No member shall, without the consent of the Board, speak more than once upon any one question, or for longer than ten minutes at any one time, unless when misrepresented or misunderstood, in which case he may be permitted to explain without adding any further observations than may be necessary for the purpose of such explanation.

# All Members to Vote.

45. Upon a vote being taken, all members present within the Board room, unless disqualified from voting. shall, and the Chairman, unless so disqualified, may, shall, and the Chairman, thiese so disquanted, may, upon the question being put, record their respective votes in the affirmative or negative as each shall deem desirable; but if a member other than the Chairman neglects or refuses to vote, his vote shall be counted for the negative.

# Determination of Questions.

46. (a.) All questions shall, if not otherwise decided by law, be determined thus:---Upon a question being put, those in favour shall say "Aye" and those against "No," and the Chairman shall declare whether the "Ayes" or "Noes" have determined the question; or if the Chairman prefer he may call for a show of hands for and against the question. The decision of the Chairman shall be final and conclusive, unless such decision be immediately challenged and two members rise and demand a division.

(b.) Where there is only one dissentient, he may request that his name be recorded in the minutes as opposed to the motion, and it shall be so recorded.

#### Divisions.

47. Upon a division being so called for, the question shall first be put in the affirmative and then in the negative, and the Chairman and all members present shall vote by show of hands, and the names and votes of the Chairman and members present shall be recorded in the minutes by the Secretary. Any member of the Board present when a division is called for who does not in the manner above indicated vote on such motion, not being disabled by law from so voting, his vote shall be counted for the negative.

Chairman may repeat Question. 1 48. The Chairman shall be at liberty to put any question as often as may be necessary to enable him to form his opinion as to the result of the voting and declare the same.

Acts of Disorder. 49. Any member who, at any meeting of the Board or any committee, commits a breach of any By-law, or who moves or attempts to move any motion or amend-

ment embodying any matter beyond the legal jurisdiction of the Board or committee, or who in any other way raises or attempts to raise any question, or addresses or attempts to address the Board or committee upon any subject which the Board or committee have no legal any subject which the Board or committee have no legal right to entertain or discuss, or who uses any language which, according to the common usage of gentlemen would be held disorderly, or makes use of any expres-sion inconsistent with good order and decorum, or who says or does anything calculated to bring the Board or committee into contempt, shall be guilty of an act of disorder of disorder.

# Members called to Order more than once.

50. Any member who, having been called to order by the Chairman for any infringement of any of the provisions of By-law or for any breach of decorum, shall, upon the request of the Chairman, withdraw from the Board room for the remainder of the meeting.

# Removal from Board Room: Penalty for continued Breach of Order, etc.

51. In the event of a member declining to withdraw from the Beard room on being required so to do by the Chairman, the Chairman may order his removal until the termination of the sitting, and such member shall he deemed guilty of an offence, and shall be liable to a penalty not exceeding two pounds.

# Disorder.

52. If disorder arise at any meeting the Chairman may adjourn the meeting for a period of fifteen minutes and quit the chair. The Board on resuming shall, on question put from the chair, decide without debate whether the business shall be proceeded with or not.

Appointment of Committee. 53. The Board may at any time appoint one or more members as a committee to inquire into any matter and make a report and recommendation thereon, but no committee shall incur any financial liability, or in any way commit the Board to any responsibility whatever, without express and specific authority conferred by the By-laws, or a resolution of the Board.

# Finance and Accounts.

54. All accounts, bills, and vouchers shall be sub-nuitted to the ordinary meeting, and after being certified as correct, shall be paid by cheque.

55. An account shall be opened with such bank as the Board may from time to time direct, and all moneys the Board may from time to time direct, and all moneys received from whatever source, with the exception of money granted by the Government, shall be paid into such bank to the credit of the Board, and no account shall be paid except by cheque signed by the Chairman and one or more members of the Board, and counter-signed by the Secretary. All moneys belonging to the Board shall, within 24 hours after they come into the hands of any officer, servant, or clerk, be paid to the Secretary or to any officer servant, or clerk, be paid to the Secretary or to any other responsible officer if directed by the Board.

Urgent Works. 56. The Chairman, with one member, or, in the absence of the Chairman, any two members may, in case of urgency, authorise the expenditure of a sum cot exceeding £10, which should be confirmed at the next meeting.

# Unauthorised Expenditure.

57. Every item of expenditure and every liability otherwise than under the authority of the Board, otherwise than under the authority of the Act or of these By-laws, shall be deemed unlawful expenditure, and a breach of this By-law by such person.

# Common Seal.

58. The common seal of the corporation shall be kept in a strong box with two locks and keys, one of which keys shall be kept by the Chairman and the other by the Secretary. The common seal shall not be affixed to any deed or other instrument except by order of the Board.

# Prevention of Nuisances.

59. Any person who-

(a.) Shall keep, or cause to be kept, any abattoir, slaughter-house, pigsty, manure works, works for boiling down meat, bones, blood, or offal, bone mill, bone manure depôt, fellmongery,

tannery, wool-scouring establishment, glue factory, soap or candle works, fish-curing establishments, place for storing, drying, or preserving bones, hides, hoofs, or skins, dairy or other work or establishment; or
(b.) Shall keep, or cause to be kept, any house, passage, yard, way, cellar, drain, stable, cowshed, earth or other closet or cesspool; or
(c.) Shall permit any accumulation of stagnant water, manure, dung, offal, or other filth upon any premises owned or occupied by him; or
(d.) Shall deposit, or cast, or allow to remain upon any road or public place the carcase of a dead animal, or any refuse or offensive

- of a dead animal, or any refuse or offensive matter; or
- (e.) Shall cause or permit any foul or offensive liquid to flow from any land, house, or pre-mises owned or occupied by him in and upon

any road or footpath, so as to be or likely to become a nuisance or injurious to public health, shall be deemed guilty of an offence against these By-laws, and shall, on conviction, be liable to a penalty not exceeding £20.

# Offences, Omissions, or Neglects.

60. Any person guilty of any of the following offences shall, on conviction thereof, pay a penalty not exceeding £20:---

- (a.) Riding or driving cattle or horses, or other animals, or wheeling any barrow, or driving any carriage or cart upon or along any foot-
- (b.) Placing any timber, bricks, or other material upon any footpath, channel, surface drain, or road without the permission of the Board having been first obtained.
- naving been mist obtained.
  (c.) Burning any shavings or other material or matter in any road or open or public place.
  (d.) Damaging or destroying any dam, well, tank, pump, windmill, windlass; bucket, rope, piping, troughing, fence, or gate under the control of the Board.
  (a) Playing our placed or other document with the second of the second
- (e.) Placing any placard or other document, writing, printing on or otherwise defacing any house or building abutting or contiguous to a public road, or on any wall, fence, gate, or lamp-post without the consent of the occupier or owner thereof. (f.) Opening or obstructing any drain or sewer,
- or removing the surface of any footpath or road, without the permission of the Board having first been obtained.
- (g.) Rolling any eask, beating any carpet, breaking in any horse, flying any kite, using any bow or arrow, or playing at any game to the annoyance of any person in any public place, or allowing any cart or animal to remain upon any footpath, placing goods upon any footpath, or otherwise obstructing more fast act and the second second
- any footpath.(h.) Throwing or discharging any stone or other missile in any road to the damage or danger
- (i.) Having any awning upon or over the footpath in any road not being eight feet clear above the footway, or hanging any goods on or under such awning over the footway with
- out permission of the Board. (j.) Ploughing any fire-break along or across any road.
- (k.) Blasting any rock, stone, or timber in or near any road without the permission of the Board, and not attending to such directions in regard thereto given by such Board.
- (1.) Furiously or negligently driving or riding along any road.
- (m.) Making any cellar-door or other opening from the footway of any road without the consent of the Board.
- (n.) Plying for hire without a license in the form set forth in Schedule "C" hereto.
- (o.) Using or having in possession or control any unlicensed vehicle or machine engaged or to he engaged in heavy traffic without having a license in the form set forth in Schedule "B" hereto.
- (p.) Using or having in possession or control any unlicensed cycle or motor without having a license in the form set forth in Schedule "B" hereto.

# General Regulation of Traffic.

61. Every person having the care or conduct of any carriage shall keep the same on the left side or near side of the road, except in case of actual necessity or other sufficient reason for deviation, and shall not inter-rupt or interfere with any person or carriage passing or attempting to pass his carriage.

62. No person shall drive any vehicle between sunset and the following sunrise along any road unless pro-vided with proper lamps as required under the Uniform General By-laws for regulating Motor Traffic and standard lights to be carried by all vehicles, published in *Government Gazette* of 3rd January, 1913, and subse-quent amendments published in *Gazettes* of 23rd May, 1913, 15th December, 1913, and 1st May, 1914. 63. No person having the care or control of a horse or other animal or of any vehicle shall allow the same

or other animal, or of any vehicle, shall allow the same to remain in any road of the district, or to obstruct any portion of such road, for a longer period than neces sary for loading and unloading the vehicle; provided that where suitable bridle posts are provided the horses may be securely fastened thereto, for any period not exceeding sixty minutes, but immediately upon the re-quest of any officer or member of the Board or police constable such shall be removed.

64. Any person leading any horse or cattle shall, on passing any vehicle or equestrian, keep on the right side of the road, and the attendant must be on the near side of such horse or cattle.

To prevent Trees falling across any Road or Track. 65. No person shall make or leave a fire near any road or track or reserve under the jurisdiction of the Board without taking proper precautions against such fire spreading, and any person offending against this. By-law shall, upon conviction, pay a penalty not exceeding £20.

No person shall set fire to any standing tree 66. upon or near any road or track, and any such offender shall, upon conviction, pay a penalty not exceeding £20.

### To prevent Accidents, from Riding, etc., on Bicycles, etc.

67. (a.) No person shall leave any cycle or motor in or on any road or footpath so as to become an obstruc-tion, and every person shall remove his cycle or motor immediately upon being requested to do so by any constable or officer or member of the Board.

(b.) No person shall pass at a speed exceeding eight miles an hour any person who shall be riding or driving any horse or other animal. (c.) No person shall ride any cycle or motor round

the corner formed by the junction of any roads in the district, or cross the intersection of any of the said roads, at a pace exceeding six miles an hour.

# To prevent Obstructions on the Footpaths.

68. No person shall permit any box, case, coal, sand, firewood, goods, wares, merchandise, or other articles or effects to remain on any part of a road, or on any part of a footpath, within the district after sunset, nor in any case for a longer period than shall be necessary for housing and removing same.

69. No person shall place, lay, deposit, shoot or discharge any rubbish or materials whatsoever on the surface of any street, road, footway, or public reserve within the district without having first obtained permission of the Board.

70. Every person shall, after having received from the Board, as in the last preceding section provided. a permit to deposit rubbish or materials on the surface of any road, footway, or public reserve, have and keep sufficient and continuous light burning thereon from sunset to the following sunsise during the time such rubbish or material shall remain or continue so deposited.

# To prevent Damage to Footpaths and any other Board Property.

71. No person, without first having obtained the written sanction of the Board, shall break up, cut down, damage, destroy, or injure any footpath, gutter, drain, culvert, bridge, road, public way, tree, plant, gate, fence, post, lantern, lamp-post, implements, materials, buildings or other property of the Board, or under the control thereof.

# Preservation of Trees, etc.

72. Any person who shall carelessly, wilfully, or wantonly injure, destroy, carry away, or remove from

its place any tree, shrub, or plant, standing in any of the roads, enclosures, public places of, belonging to, or under the care or superintendence of the Board, or who shall carelessly, wilfully, or wantonly injure, destroy, carry away, or remove out of its place, or ride or drive against any of the tree-guards, fences, or other protection to any such trees, shrubs, or plants as aforesaid, shall forfeit for every such offence a penalty not more than £10.

# Throwing Dangerous Substances on Footways.

73. Any person who shall throw vegetable substances. or any offensive, noxious, or dangerous substance upon any footway within the district shall forfeit and pay on conviction a penalty not exceeding £1 for every such offence. Any person or persons placing, or causing to be placed, or broken in or upon any road, pathway, reserve, or park lands under the care or supervision of the Board, any glass, metal, or earthenware bottles or utensils, without having first obtained the consent of the Board so to do, shall be liable, beyond the costs and charges incidental to the removal of any such glass, metal, or earthenware, to a fine, upon conviction, not exceeding £2, in addition to amount of damages caused thereby.

### Park Lands, Reserves, and Recreation Grounds.

74. All park lands and recreation grounds shall be open to the public daily for recreation purposes, except-The ing as otherwise provided for in these By-laws. Board shall have the power to grant exclusive right to use any park lands, recreation grounds, or reserves placed under its control within the district for holding public sports or amusements to any responsible person or persons; and any person or persons obtaining such right shall be responsible for the proper care of all such fences, buildings, and trees, or other improvements upon or enclosing such park lands, recreation grounds, and reserves, and shall pay the Board a fee to be fixed for admission on such occasions.

75. No horse, cattle, or vehicle shall be allowed on any park lands or recreation grounds without the written permission of the Board,

76. All persons using or being upon any park lands, recreation grounds, or reserves shall at all times conduct themselves in a becoming manner, and any person creating any disturbance or annoyance to the public shall be liable to be expelled from such lands by any police constable or officer of the Board.

77. The Board may, in its discretion, prohibit any games or gynnastics from being played or carried on by any person or persons upon any park lands, recreation grounds, or reserves on any Sunday, Christmas Day, or Good Friday.

78. No person shall sell, or expose for sale, any goods, wares, fruit, or merchandise in any park lands, recreation ground, or reserve without first having obtained the permission of the Board, and shall pay a fee, the amount of such fee not to exceed £10. 79. No person shall damage or injure any tree,

shrub, or plant in any park lands, recreation grounds, or reserves. Any person offending against this By-law shall forfeit and pay, on conviction, a penalty not ex-ceeding \$10 for every such offence.

#### Sand and Timber.

80. Any person who shall remove any saud or other materials from any lands beloning to, or in charge of, or under the control of the Board, without a license in form set forth in Schedule "E" hereto, shall forfeit and pay, upon conviction, a penalty not exceeding £5.

81. Any person who shall cut or remove any timber or bush on any lands belonging to, or in charge of, or under the control of the Board, without a license in the form set forth in Schedule "E" hereto, shall forfeit and pay, upon conviction, a penalty not exceeding £5.

# Construction of Footways, Crossing Places.

82. It shall be lawful for the owner of any land fronting or adjoining any road or public way requiring access thereto with horses and vehicles from such street to such land across any existing made footway, kerbing. channel, or gutter, having first had and obtained the consent of the Board, to construct a crossing of such dimensions and materials, and in such form and manner as the regulations of the Board for the time being require, or as may be directed by the Secretary, and shall thereafter keep and maintain the same in good and safe repair. Any person not complying with the provisions of this By-law shall, upon conviction, forfeit and pay a sum not exceeding £5.

83. Every person who wilfully and without lawful excuse shall ride or drive, or wheel any carriage, cart, or other vehicle, or shall ride any bicycle, velocipede, tricycle, or motor upon, along, or across any footway, kerbing, or water channel, or gutter by the side of any street, road, or public way, save in each such case, upon or by, or at some proper constructed crossing, shall forfeit and pay, upon conviction, a sum not exceeding £5, and shall also pay to the Board such sum, not exceeding £10, by way of compensation for any damage done to the footway, kerbing, or channel, as the Justice adjudicating upon the information shall on the hearing thereof order.

Lamp-posts, etc. 84. No lamp-post, bridle-post, water-trough, telegraph, telephone, or electric lighting pole, or flagstaff shall be erected by any person in any street or road without the written consent of the Board, and upon consent being obtained shall be placed in such position, and shall be painted at lenst once in every three years, as may be directed by the Board; and the Board may order the removal by the owners of all bent, dangerous, or unsightly posts or poles. Any person offending against this By-law shall forfeit and pay, on conviction, a peoplity not acceeding for for every such offence a penalty not exceeding £2 for every such offence.

Prescribing the Removal of Verandahs and Balconies, etc., at expense of Owner or Occupier. 85. Any verandah or balcony which obstructs the footway or roadway, or is dangerous, and all other obstructions on the footways, or roadways, or over-hanging same, shall be removed when ordered within such time as shall be notified by the Board, and all overeness incurred in removing same shall be horne by expenses incurred in removing same shall be borne by the owner or occupier of such verandah, balcony, or other obstruction, whether removed by the Board or otherwise; and any person whatsoever interfering or obstructing any officer or person employed by the Board in carrying out this By-law, on conviction, shall pay a sum not exceeding £10.

### Encroachments or Obstructions to be removed.

86. On the order of the Board, the Secretary or other appointed officer may direct the removal, within 14 days, of any building, fence, or other obstruction or encroachment in or upon any street, road, public place under the control of the Board. lane, or

In any case where, after service of notice for such removal, any such obstruction or encroachment has not been removed within the specified time, it shall be lawful for the officer appointed by the Board to remove same at the cost and charges of the person so offending and to proceed against the offender for the breach of this By-law, the penalty for which breach shall be not more than £20 for every day or part of a day during which such offence shall be committed or continued after the expiry of the notice prescribed therein.

# Damaging Roads.

87. No person shall damage or destroy by means of borse, team, wagon, dray, or any other means, any road or portion of a road under construction or repair, and any person found guilty of such damage or destruction shall be liable to a penalty not exceeding £20. 88. Any person who:—

- (a.) Cuts or removes without the consent in writing of the Chairman of the Board, timber, earth. sand, gravel, stone, or other material from a road; or (b.) Erects, without the consent aforesaid, upon a
- road so as to encroach thereon; or
- (c.) Draws, without any consent aforesaid, across the water-side of a road, except over a pro-perly constructed approach or culvert, a dray or other wheeled vehicle; or
- (d.) Draws upon a road, timber, stone, or other material otherwise than on a wheeled vehicle. or suffers such material, when carried prin-cipally or in part upon a wheeled vehicle, to drag or trail upon a road, or draws upon a road a whim or timber carriage any portion of which, or any portion of chains attaching thereto, or any portion of any other attach-ment, trails or drags upon a road, or locks

by damaging road, shall be deemed guilty of an offence against these By-laws, and shall be liable to a penalty not exceeding £5 for every such offence.

# Cattle to keep off the Roads.

89. The owner of any cattle, sheep, horse, pig, or other animal straying on any road within the district

other animal straying on any road when the district shall be liable to a penalty not exceeding £2. 90. The owner of any bull, stallion, or boar straying on any road within the district shall be liable to a penalty not exceeding £10.

#### Copulation of Stock.

91. Any owner, who, as owner or otherwise, while in charge of an entire horse, bull, or ass, shall cause, allow, permit, or suffer any such entire horse, bull, or ass to try to cover any mare or cow, within the Township, or shall cause of permit or allow or suffer any such entire horse, bull, or ass to be turned loose in any yard or other place with any mare or cow for the purpose of allowing such mare or cow to be tried or covered, except in some yard, building, or other premises as shall be entirely and sufficiently screened from public view, shall forfeit and pay on conviction a sum not exceeding. Ten pounds (\$10) exceeding Ten pounds (£10). 92. No entire shall be led or exhibited in township

at inexpedient hours.

Heavy Traffic. 93. The owner of every vehicle or engine which, together with its load, shall weigh more than five tons,

shall travel the roads, bridges, and culverts at his own risk, and shall be liable to pay for any damage done. 94. The Board may, by notice affixed to any bridge or culvert, declare the maximum weight of any engine, agricultural or other machine, or vehicle of any kind, and of any load or material which shall be permitted to cross such bridge or culvert, and also the pace or speed at which such engine, machine, vehicle, or load shall be driven, led, or taken over any such bridge or culvert, and any person who shall cross any such bridge or culvert in contravention of this By-law shall, in addition to any liability for damage he may have caused, be liable, on conviction, to a penalty not exceeding £10.

#### Pounds.

95. Any person who shall break, damage, or destroy any pound fence, gate lock, shed, trough, or premises shall, on conviction, be liable to a penalty not exceeding £5.

96. Any person who shall obliterate, deface, or damage any table of fees, placard, or other notice required by "The Cattle Trespass, Fencing, and Im-pounding Act, 1882." shall be guilty of an offence against this By-law, and shall, on conviction, be liable

against this by aw, and shall, on conviction, be hable to a penalty not exceeding £5. 97. Any person who shall release, or attempt to release, any cattle which shall be lawfully seized for the purpose of being impounded, whether such cattle shall be in the nound or on the way to or from any such pound, shall be guilty of an offence against this Brilew and shall be guilty of an offence against this By-law, and shall, on conviction, be liable to a penalty not exceeding £5.

# Bathing.

98. No person shall bathe in any river or open public of the Board, between the hours of seven in the morning and eight in the evening, without suitable bathing costume or clothing.

99. Any person offending against any of the pro-visions of this By-law shall, for every such offence, be liable to a penalty not exceeding £20.

Water Supply. 100. Any person who shall injure or damage any well, bore, pipe, tank, or place for storage of water under the control of the Board, or any machinery, appliances, or property used in connection therewith, shall be guilty of an offence against this By-law, and notwithstanding any civil remedy for damages so caused, shall be liable, on conviction, to a penalty not exceed-ing £5.

shall be hable, on conviction, to a pointly list ing £5. 101. Any person who shall waste, or allow water to escape, foul or pollute any water contained in any bore, pipe, tank, or place of storage shall be guilty of an offence against this By-law, and shall, on conviction, be liable to a penalty not exceeding £20, in

addition to any other sum which he may be legally required to pay for damages.

102. No person shall pollute or cause to be polluted any watercourse, pool, well, tank, reservoir or other water within the district.

103. No animal shall be allowed to stray on any roads or places, and no animal suffering from an infectious or contagious disease shall be ridden or driven on any road. Any animal found so suffering may be slaughtered and destroyed at the owner's expense.

#### Licenses.

104. The several licenses contained in the schedules hereto may be granted by the Board for such periods not exceeding twelve months, or for such purposes irrespective of any period of duration, and upon pay-ment of such fees as shall be prescribed; and if any person holding any such license shall make default in any of the conditions obtained in such license the license shall thereupon become absolutely null and void, and the fees paid therefor shall be forfeited to the Board, and such person shall, in the event of any breach of the said license, be guilty of an offence against this By-law, and shall, on conviction thereof, be liable to a penalty not exceeding £5.

105. The owner of every licensed vehicle plying for hire or engaged in heavy or medium traffic, and of every licensed bicycle or motor shall have their license number affixed on some conspicuous part of such vehicle, eycle, or motor, and any person who shall refuse or neglect to have such number so affixed shall be guilty of an offence against this By-law, and shall, on con-viction, be liable to a penalty not exceeding £2.

# Penalties.

106. Where any person by these By-laws, or any of them, is required to do or perform any act, and such act is not done or remains undone or unperformed, it shall be lawful for the Board to perform the same and charge the cost and expenses against such person, and the amount thereof may be recovered summarily.

107. Every person who does, permits, or suffers any act, matter, or thing contrary to any of these By-laws, or commits or permits any breach or neglect thereof, shall be deemed guilty of an offence against these By-laws, and, where not otherwise provided, shall be deemed liable to a penalty not exceeding £20 for every such offence.

108. No person shall commence to build, take down, alter, repair, or add to any building or do any act whereby any road may be obstructed, without first sub-mitting plans and specifications to the Board and receiving the Board's approval.

109. All penalties or other sums recovered under provisions of these By-laws shall, unless otherwise pro-vided, be paid to the Board, and shall become the pro-perty of, and form part of the ordinary income of the district except so much as may be paid to any informer.

#### Previous By-laws.

110. All By-laws issued previous to this date are hereby repealed.

Passed by resolution of the Tambellup Road Board on the 11th day of July, 1914.

# W. J. ROURKE. Chairman.

ALBERT GMEINER,

Secrotary.

Recommended,----

[L.S.]

this 26th day of August, 1914.

Schedule \*\* B.\*\*

See Heavy Traffic By-laws, also Schedule "J" of Uniform By-laws for regulating Motor Traffic and Standard Lights to be carried by all Vehicles.

# Schedule "C."

See Schedule "A," Uniform General By-laws for regulating Motor Traffic and Standard Lights to be carried by all Vehicles.

# Schedule "E."

License to (here insert "Remove sand" or "gravel" or "stone") name of applicant.....

Description of Licenses (see marginal note).

Quantity of material (loads or cords).

The above-named...... is hereby licensed to (here insert "Remove" or "ent and re-move") from (here insert "Roads or Reserves") (here insert "tons," "loads," or other measurements) of (here insert "sand," "timber," etc.) within..... from the date hereof.

, 191 . Given under my hand this day of

# THE ROADS ACT, 1911. Nelson Road Board.

WHEREAS by Section 179 of "The Roads Act, 1911," the Board of any Road District is empowered to make By-laws for any of the purposes mentioned in the said section, and whereas the Nelson Road Board is desirous of making a By-law for the purpose mentioned in subsections 26 and 27 of the said section: Now, therefore, the said Road Board doth, in the exercise of the powers aforesaid and of every power enabling it in this behalf, hereby make and publish the following By-law:---

A By-law regulating the Copulation of Stock.

Any owner who, as owner or otherwise, while in charge of an entire horse or bull or ass, shall cause, allow, permit, or suffer any such entire horse, bull or ass to try to cover any mare or cow within the township of Bridgetown, or shall cause or permit or allow or suffer any such entire horse, bull, or ass to be turned loose in any yard or other place with any mare or cow for the purpose of allowing such mare or cow to be tried or covered, except in some yard, building, or other premises as shall be entirely and sufficiently screened from public view, shall forfeit and pay on conviction a sum not exceeding Ten pounds (£10). Passed by resolution of the Nelson Road Board on

the 13th day of July, 1914.

J. W. BLECHYNDEN, Chairman.

R. GANNAWAY, Secretary.

Recommended,-

[L.S.]

(Sgd.) W. D. JOHNSON,

Minister for Works,

Approved by His Excellency the Governor in Council this 29th day of July, 1914.

> (Sgd.) BERNARD PARKER, Clerk of the Council.

# Western Australia.

# THE COMPANIES ACT, 1893. Marie's Find Gold Mines (No-Liability).

NOTICE is hereby given that the Registered Office of the above-named Company is situate at Gold Mining Lease No. 714, in the Yilgarn Goldfield, near Southern Cross, and that Thomas Henry Williams, of Marvel Loch, in the State of Western Australia, mine manager, is the duly appointed attorney of the said Company in the said State of Western Australia.

Dated this 22nd day of September, 1914.

LOHRMANN & McDONALD,

No. 105 St. George's Terrace, Perth, Solicitors for the said Company.

W. D. JOHNSON, Minister for Works,

Approved by His Excellency the Governor in Council

BERNARD PARKER, Clerk of the Council.

# IN THE MATTER OF THE COMPANIES ACT, 1893. Notice of Removal.

We hereby give notice that our registered office is now situate at 23 Henry Street, Fremantle, and our office hours are 10 a.m. to 4 p.m., and 10 a.m. to noon on Saturdays.

THOMPSON, WALKER, & CO., LTD.

# Union Theatres, Limited.

NOTICE is hereby given that the Registered Office of the above-named Company is situate at the offices of Messrs. Stawell & Keall, Solicitors, 23 Barrack Street, Perth.

Dated the 17th day of September, 1914.

# H. C. F. KEALL, Attorney for the Company in Western Australia.

In the matter of "The Companies Act, 1893," and in the matter of Donaldson & Collins, Limited.

THE creditors of the above-named company are required on or before the 21st day of October, 1914, to send their names and addresses, and the particulars of their debts or claims, and the names and addresses of their solicitors (if any) to Thomas Wall Hardwick and Walter de Laey Bacon, the liquidators of the said company, at the office of the said Company, No. 48 Murray Street, Perth, and if so required by notice in writing from the said liquidators are by their solicitors or otherwise to prove their said debts or claims, at the said office of the said liquidators, at such time as shall be specified in such notice, or in default thereof they will be excluded from the benefit of any distribution made before such debts are proved.

Dated this 28th day of September, 1914. STONE & BURT, 514 Hay Street, Perth, Solicitors for the Liquidators.

# THE ADMINISTRATION ACT, 1903. Notice to Creditors.

NOTICE is hereby given that all persons having claims against the estate of David Strachan, late of "Calder Green," the Warren, in the State of Western Australia, farmer, deceased, are requested to send particulars in writing of the same to the executors, Abraham Benjamin Clarence Doust and Andrew Muir. care of the undersigned, on or before the twenty-eighth day of October, One thousand nine hundred and fourteen; and further that, at the expiration of such last mentioned date, the said executors will distribute the assets of the said deceased amongst the persons entitled thereto, having regard only to such claims of which they shall then have had notice.

Dated this 18th day of September, 1914. STANLEY, MONEY, & WALKER, Bridgetown, Solicitors for the Executors.

# RE FREDERICK JOHN NALTY, DECEASED.

NOTICE is hereby given that all creditors and others having any claims or demands upon or against the estate of Frederick John Nalty, of Gatooma, Southern Rhodesia, miner, deceased, and formerly residing in the State of Western Australia, are hereby requested to send in particulars in writing of the same to John Nicholson, of Surrey Chambers, St. George's Terrace, Perth, solicitor, the duly constituted attorney of Walter Maurice Clatworthy, of Hartley, Southern Rhodesia, the executor testamentary of the said deceased, on or before the 26th day of October, 1914; and further that, at the expiration of the last mentioned date, the said attorney will proceed to distribute the assets of the said deceased amongst the persons entitled thereto, having regard only to the claims and demands of which he shall then have had notice.

Dated this 26th day of September, 1914.

NICHOLSON & HENSMAN, Surrey Chambers, St. George's Terrace, Perth, Solicitors for the said Attorney. In the matter of the Estate of Thomas Hood Chatman, late of Derby, in the State of Western Australia, Pastoralist, deceased, intestate.

#### Notice to Creditors.

NOTICE is hereby given that all creditors and others having any claims or demands upon or against the estate of the above-named deceased are hereby required to send in particulars in writing of their claims and demands to Marian Chatman, the administratrix, care of Walter Clarke-Hall, Esq., Solicitor, Broome, on or before the 16th day of November, 1914; and further that, at the expiration of the last mentioned date, the said administratrix will proceed to distribute the assets of the said deceased amongst those persons entitled thereto. having regard only to such claims and demands of which the said administratrix shall then have had notice.

Dated the 26th day of September, 1914.

# ARTHUR F. ABBOTT.

Arthur F. Abbott, Solicitor, Perth, agent for W. Clarke-Hall, Esq., Solicitor, Broome, Solicitor for the said Administratrix.

### NOTICE TO CREDITORS.

In the Supreme Court of Western Australia— Probate Jurisdiction.

In the matter of the Estate of Samuel Thompson, deceased.

WHEREAS on the 28th day of September, 1914, an order to administer the estate and effects of Samuel Thompson, late of Kalgoorlie, in the State of Western Australia, watchman, deceased, who died on or about the 24th day of June, 1914, was granted by the Supreme Court of the said State, under the provisions of "The Administration Act, 1903," to the undersigned, the Curator of Intestate Estates, Perth.

Now notice is hereby given that all creditors and other persons having claims or demands against the estate of the said deceased are hereby required to send particulars of such claims or demands to the undersigned, on or before the 28th day of October, 1914.

And further, that the undersigned will, immediately after such date, proceed to distribute the assets of the said deceased among the creditors and persons entitled thereto, having regard only to those claims of which he shall then have had notice. And the said Curator will not be liable for the assets, or any part thereof so distributed or dealt with, to any person whose claim or demand he shall not then have received notice.

Dated at Perth, this 28th day of September, 1914.

GERVASE CLIFTON, Curator of Intestate Estates.

# NOTICE TO CREDITORS. In the Supreme Court of Western Australia-Probate

Jurisdiction. In the matter of the Estate of Oliver John Spaaks,

deceased.

WHEREAS on the 23rd day of September, 1914, an order to administer the estate and effects of Oliver John Spaaks, late of Meekatharra, in the State of Western Australia, carpenter, deceased, who died on or about the 23rd day of April, 1914, was granted by the Supreme Court of the said State, under the provisions of "The Administration Act, 1903," to the undersigned, the Curator of Intestate Estates, Perth.

Now notice is hereby given that all creditors and other persons having claims or demands against the estate of the said deceased are hereby required to send particulars of such claims or demands to the undersigned, on or before the 31st day of October, 1914.

And further, that the undersigned will, immediately after such date, proceed to distribute the assets of the said deceased among the creditors and persons entitled thereto, having regard only to those claims of which he shall then have had notice. And the said Curator will not be liable for the assets, or any part thereof so distributed or dealt with, to any person whose claim or demand he shall not then have received notice.

Dated at Perth, this 24th day of September, 1914.

GERVASE CLIFTON, Curator of Intestate Estates.

[L.S.]

NOTICE TO CREDITORS.

### In the Supreme Court of Western Australia-Probate Jurisdiction.

# In the matter of the Estate of George Knopp, deceased.

WHEREAS on the 28th day of September, 1914, an order to administer the estate and effects of George Knopp, late of Mingenew, in the State of Western Aus-tralia, fettler, deceased, who died on or about the 21st day of June, 1914, was granted by the Supreme Court of the said State, under the provisions of "The Ad-ministration Act, 1903," to the undersigned, the Cura-tor of Intestate Estates, Perth.

Now notice is hereby given that all creditors and other persons having claims or demands against the estate of the said deceased are hereby required to send particulars of such claims or demands to the undersigned, on or before the 28th day of October, 1914.

And further, that the undersigned will, immediately after such date, proceed to distribute the assets of the said deceased among the creditors and persons entitled thereto, having regard only to those claims of which he shall then have had notice. And the said Curator will not be liable for the assets, or any part thereof so distributed or dealt with, to any person whose claim or demand he shall not then have received notice.

Dated at Perth, this 28th day of September, 1914.

# GERVASE CLIFTON. Curator of Intestate Estates.

In the Supreme Court of Western Australia-Probate Jurisdiction.

In the matter of the Estate of John George Clarke, late of Broome, in the State of Western Australia Pearler, deceased, intestate.

NOTICE is hereby given that all creditors and others having any claims or demands upon or against the estate of the above-named deceased are hereby required to send in particulars in writing of their claims and demands to Thomas Clarke, the administrator, care of Walter Clarke Hall, Esq., Solicitor, Broome, on or before the 16th day of November, 1914; and further that, at the expira-tion of the last mentioned date, the said administrator will proceed to distribute the assets of the said deceased amongst those persons entitled thereto, having regard only to such claims and demands of which the said administrator shall then have had notice. Dated the 26th day of September, 1914.

ARTHUR F. ABBOTT. Arthur F. Abbott, Solicitor, Perth, agent for W. Clarke-Hall, Esg., Solicitor, Broome, Solicitor for the Administrator.

NOTICE OF DISSOLUTION OF PARTNERSHIP. NOTICE is hereby given that the partnership heretofore subsisting between us, the undersigned. William Brown and James Murray Anderson, both of Mount Kokeby, and values and any Anderson, both of Adult Rokeby, carrying on business as farmers at Inverabon Farm, Mount Kokeby aforesaid, under the style or firm of "Brown & Anderson," was on the twenty-fourth day of September, 1914. dissolved by mutual consent. All debts due to and owing by the late firm will be received and paid by the undersigned, William Brown, by whom the business will in future be carried on.

Dated this 24th day of September, 1914.

WILLIAM BROWN. JAS. M. ANDERSON.

Witness to the signatures of William Brown and 

NOTICE OF DISSOLUTION OF PARTNERSHIP.

NOTICE is hereby given that the partnership which has for some time past been carried on by Alexander McRae and John McDonald, under the firm or style of "J. McDonald & Co.," at Meekatharra, in the Murchison Goldfields, in the trade or business of station owners, butchers, dealers, etc., was dissolved by mutual consent on the 7th day of September, 1914. All debts due and owing to the said firm will be collected by the said Alexander McRae, and debts due and owing by the firm will be paid by the said Alexander McRae.

As witness our hands this 14th day of September, 1914.

ALEXANDER MCRAE. JOHN MCDONALD.

Witness,-A. W. Palfreyman, Solicitor, Cue.

In the Supreme Court of Western Australia.

In the matter of "The Bankruptcy Act Amendment Act, 1898," and in the matter of Aage Saunderson,

of Wellington Street, Perth, Manufacturer, a Debtor. Notice of intention to declare a first and final Dividend. NOTICE is hereby given that it is my intention to declare a first and final Dividend in the above matter Dividends will be payable only to those creditors

who have signed or assented to the deed of assignment. Dated this 19th of September, 1914.

> Q. H. JAMES, Trustee.

Q. H. James & Co., Public Accountants, 4 and 5 Brookman's Buildings, Barrack Street, Perth.

In the Supreme Court of Western Australia.

In the matter of 4'The Bankruptcy Act Amendment Act, 1898,'' and in the matter of George Elliss, of Hack Street, Sandstone, Produce Merchant, a Debtor.

Notice of intention to declare a third Dividend. NOTICE is hereby given that it is my intention to declare a third Dividend in the above matter on the 5th day of October, 1914.

Dividends will be payable to those creditors only who have signed or assented to the deed of assignment.

Dated the 19th of September, 1914. [L.S.] Q. H. JAMES

Trustee.

Q. H. James & Co., Public Accountants, 4 and 5 Brookman's Buildings, Barrack Street, Perth.

In the Supreme Court of Western Australia.

In the matter of "The Bankruptcy Act Amendment Act, 1898," and in the matter of Joseph James Graham, of Brookton, Storekeeper.

NOTICE is hereby given that a Meeting of the Creditors of Joseph James Graham, of Brookton, Store-keeper, will be held at the office of George Hort Joseph, of 51 Weld Chambers, St. George's Terrace, agent for John David-Moss, of Fremantle, solicitor for the debtor, on Wednesday, the 14th day of October, 1914, at 3.30 p.m.

Dated this 1st day of October, 1914.

[L.S.]

J. DAVID-MOSS,

Solicitor for the Debtor,

33 Henry Street, Fremantle.

In the Supreme Court of Western Australia-In Bankruptcy.

In the matter of "The Bankruptcy Act Amendment Act, 1898," and in the matter of William Charles Ryder (trading as "The City Bottling Co."), of Lord and Parry Streets, Perth, a Debtor.

NOTICE is hereby given that the above-named debtor has executed a deed of assignment under the provisions of "The Bankruptey Act Amendment Act, 1898," to John Francis Burkett, accountant, as trustee, and that the same is now lying for inspection and execution at the offerer of Mercure Bro. Burkett & Co. public the offices of Messrs. Pye, Burkett, & Co., public accountants, of Saint George's Terrace, Perth. Dated this 30th day of September, 1914.

M. M. MOSS, Official Receiver in Bankruptcy.

In the Supreme Court of Western Australia-In Bankruptcy.

In the matter of "The Bankruptcy Act Amendment Act, 1898," and in the matter of Francis Sproule, of Wagin, Builder and Contractor, a Debtor.

NOTICE is hereby given that the above-named debtor has executed a deed of assignment under the provisions of "The Bankruptey Act Amendment Act, 1898," to Robert Sinclair, of Wagin, business manager, as trustee, and that the same is now lying for inspection and execu-tion at the offices of Messrs. C. A. Piesse & Sons, Piesse's Buildings, Wagin.

Dated this 30th day of September, 1914.

M. M. MOSS, Official Receiver in Bankruptcy,

# THE BANKRUPTCY ACT, 1892.

#### Adjudication.

Debtor's Name.	Address.	Description.	Description. Court. No. of Matter		Date of Order.	Date of Petition.	
Norman Druce Young	Hotel Metropole, Perth	Commercial Traveller	Supreme Court, Perth	78 of 1914	18th day of September, 1914	18th day of September, 1914	

Notices of Dividends.

Debtor's Name.	Address.	Descrip- tion.	Court.	Number.	Amount per £.	First or final or otherwise.	When payable,	Where payable.
George Brimson	Three Springs	Farmer	Supreme Court, Perth	7 of 1913	Three shil- lings and six- pence in £	First	M o n d a y, 5th day of October, 1914	At the office of the Officia Receiver in Bankruptcy, Supreme Court, Pertl
Walter Ulysses Ker	Mount Street, Perth	Civil Servant	do.	30 of 1913	Two shillings in £	do.	M on day, 28th day of Sept., 1914	do.
John Buzza	17 Forrest Avenue, Perth	Compositor	do.	112 of 1905	Five shillings in £ (making 20s. in £ and part interest)	Third and final	M o n da y, 5th day of October, 1914	do.
Edward Peace, trading as "Ed- ward Peace and Company"	Bunbury	Merchant	do.	44 of 1914	Seven shillings and sixpence		Wednesday, 7th day of October, 1914	At the offic of Messrs, Ford, Rhodes, and Davies, Phil limore St. Fremantle

Dated this 1st day of October, 1914.

In the Supreme Court of Western Australia-In Bankruptcy.

In the matter of "The Bankruptey Act Amendment Act, 1898," and in the matter of Aage Saunderson, of Wellington Street, Perth, Manufacturer, a Debtor.

NOTICE is hereby given that the above-named debtor has executed a deed of assignment under the provisions of "The Bankruptcy Act Amendment Act, 1898," to Quintin Hobden James, as trustee, and that the same is now lying for inspection and execution at the offices of the said trustee, 4 and 5 Brookman's Buildings, Barrack Street, Perth.

Dated this 1st day of October, 1914. M. M. MOSS, Official Receiver in Bankruptey.

> Executive Council Office, Perth, 1st October, 1914.

IT is hereby notified that His Excellency the Governor, in the name and on behalf of His Majesty, assented, on the dates specified, to the undermentioned Acts passed by the Legislative Council and Legislative Assembly in Parliament assembled, during the Fourth Session of the Eighth Parliament :-

Short Title, and Date of Assent.

Supply Bill No. 1; 2nd July, 1914. Land and Income Tax; 8th August, 1914. Supply Bill (Temporary Advances); 8th August, 1914. Registration of Births, Deaths, etc.; 8th August,

1914. Control of Trade in War Time; 8th August, 1914. Royal Commissioners' Powers; 8th August, 1914. Cortesloe Rates Validation; Sth September, 1914. Melville Tramways; Sth September, 1914. Melville Tramways; 8th September, 1914. Foodstuffs Commission; 8th September, 1914. Bunbury Motor-bus; 8th September, 1914. Osborne Park Tramways; 8th September, 1914. Agricultural Bank Act; 8th September, 1914. Friendly Societies Amendment; 8th September, 1914. Kingia Grass Tree; 8th September, 1914. Supply Bill No. 2; 8th September, 1914. Workers' Homes Amendment; 8th September, 1914. Special Lease Enabling; 8th September, 1914. Leederville Rates Validation; 22nd September, 1914. Rights in Water and Irrigation; 22nd September, 1914. 1914. Perth Gas and Electric Light; 22nd September, 1914.

M. M. MOSS, Official Receiver in Bankruptey. Supreme Court, Perth.

Geraldton Agricultural and Horticultural; 22nd September, 1914. Licensing Act Amendment; 22nd September, 1914.

Plant Diseases; 22nd September, 1914. Bills of Sale Act Amendment; 22nd September,

1914.

East Perth Siding; 22nd September, 1914. Postponement of Debts; 22nd September, 1914.

BERNARD PARKER

Clerk of the Council.

# 30th September, 1914.

# ACTS OF PARLIAMENT, ETC., FOR SALE AT GOVERNMENT PRINTING OFFICE.

		£	s.	d.
Abattoirs		0	0	6
Abattoirs		0	1	6
Administration Act Agricultural Bank Act and Amendments		0	2	6
Agricultural Bank Act and Amendments		0	3	9
		0	0	9
Arbitration Act Associations Incorporation Act		0	0	6
Auctioneers Act and Amendments		0	1	6
Bankruptcy Act, 3s.; Rules, 1892, 5s.; Ru	les,			
1898, 1s		0	9	0
1898, 1s		0	3	6
Boat Licensing Act and Amendments	2.2	0	2	6
Brands Act		0	1	0
Brands Act		0	1	6
Bunbury Harbour Board		0	1	0
Bush Fires Act		0	1	0
Bush Fires Act		0	0	6
Cart and Carriage Licensing Cemeteries Act and Amendments		0	2	9 6
Companies Act and Amendments		0	3	6
Co-operative and Provident Societies Act			1	3
Convright Act			1	3
Copyright Act Criminal Code Act and Rules, 1/4 bound, w	vith			
index (new edition)		0	10	6
Crown Suits Act		0	0	9
Crown Suits Act		0	0	6
Dentists Act and Amendment		0	1	0
Distillation Act		0	1	6
Distillation Act District Fire Brigades and Amendment		0	2	3
Dividend Duties		0	2	0
Dividend Duties Divorce Act and Amendment, 2s. 3d.; Ru	ales.			
1s. 6d		0	3	9
Dog Act	- 22	0	0	9
Droving Act	- 2.2	0		6
Droving Act		0	0	9
Education Act and Amendments				
Electoral Act and Amendment		Ő	3	9
	1.00			

# Acts of Parliament, etc.-continued.

Acts of Parliament, etccontinued.	c	-	a
Electric Lighting Act	£ 0	s. 1	d. 6
Electric Lighting Act Employers Liability Act Employment Brokers Act Evidence Act Explosives Act and Regulations	0	0	6
Employment Brokers Act	ŏ	ŏ	<b>9</b> .
Evidence Act	0	2	0
Explosives Act and Regulations	0	3	0
Extragation Casesrrocedure	0	$\frac{5}{1}$	0 6
Factories Act Fencing and Trespass Act and Amendment.	0	2	3
Fertilisers and Feeding Stuffs Act and Amend-	0	2	Ŭ
ments	0	1	6
ments Firms Registration Act and Amendment	0	1	0
Fisheries Act and Amendment		1	9 3
Fremantle Harbour Trust Act and Amendment	0	$\frac{2}{2}$	6
Friendly Societies	-	ĩ	ŏ
General Loan and Inscribed Stock Act		0	9
Goldfields Water Supply Act	0	1	9
Government Savings Bank Act		$^{0}_{7}$	9 6
Hansard Report, per vol	ő	ó	6
Hansard Report, Annual Subscription	-	10	6
Howkove and Podlars Aat and Amendment	0	1	0
Health Act	0	4	6
Health Act Health Act Index: paper covers, 5s.; stiff covers	0	5	6
Illicit Sale of Liquor	ŏ	ŏ	ĕ
Immigration Act and Amendments	0	2	0
Imported Labour Act and Amendments	0	1	9
Income (and Land) Tax Assessment	0	$\frac{1}{1}$	9 0
Index to Government Gazette (yearly) Industrial Arbitration Act Inspection of Machinery Act, with Regulations Intestate Destitute Persons Relief	0	1	9
Inspection of Machinery Act, with Regulations	ŏ	î	6
Intestate Destitute Persons Relief	0	0	9
Justices Act	0	3	0
Justices Act	0	$10 \\ 1$	6 0
Land and Income Tax Assessment	ŏ	î	9
Land Tax and Income Tax (Regulations)	0	0	3
Landlord and Tenant Act, 1912	0	0	6
Legal Practitioners Act	0	1 0	3 6
Land and Income Tax Assessment Land Tax and Income Tax (Regulations) Landlord and Tenant Act, 1912 Legal Practitioners Act	0	ő	9
Licensing Act	0	3	6
Life Assurance Act	0	1	9
Limited Partnerships	0	0 1	$\frac{6}{9}$
Local Court Act and Rules (cloth)	1		0
Local Court Act and Rules (1/2 bound)	1		0
Local Courts Act Amendment Act, 1911, and			
Local Court Rules of 1911 and 1912	0		0 6
Luccal Option vote Continuance	ő		6
Marine Stores Act	ŏ	õ	ŷ
Local Option Vote Continuance	0	1	3
Married Women's Property Act and Amend-		1	2
Masters and Servants Act	0	1	3 9
Matches, White Phosphorus	ŏ	õ	6
Metropolitan water Supply, Sewerage, and		-	
Drainage	0	2	0
Medical Practitioners Act	0	1 0	3 6
Merchant Shipping Act Application Act	ŏ	ĭ	š
Mining Development Act	0	0	9
Money Lenders Act and Amendment	0	1	0
Municipal Corporations Act	0	$\frac{4}{2}$	0 3
Navigation Act	ŏ	õ	6
Opium Smoking Prohibition	0	0	6
Pawnbrokers Act and Amendment	0	1	3
Pearling Act	0	1	9 9
Perth Tramways	ŏ	ĭ	ő
Police Act and Amendments	0	3	6
Prevention of Cruelty to Animals	0	0	9
Prisons Act and Amendment	0	1	0 6
Public Notaries Act	0	2	0
Public Works Act and Amendment	ŏ	$\frac{1}{2}$	6

# Acts of Parliament, etc.-continued.

, , , , , , , , , , , , , , , , , , , ,					
		£	s.	đ.	
Rabbits Act		0	0	9	
Railways (Government) Act		0	1	9	
Redemption of Annuities		0	0	6	
Registration of Births, Deaths, and Marr	iages	0	2	6	
Reports of Proceedings before the Board	ls of				
Conciliation and the Court of Arbitra	ation.				
Volumes I. to IX.; per vol	,	0	10	0	
Roads Act		õ	4	ŏ	
Roads Act		ŏ	õ	ě	
Secondhand Dealers Act		ŏ	ŏ	6	
Stamp Act and Amendments		ŏ	Å.	ŏ	
Statutes (sessional sets, per vol.)		ŏ	10	6	
Supreme Court Rules		ĭ	5	ŏ	
Totalisator Act and Amendment		Ô	2	ŏ	
Trade Marks Act and Amendment		ŏ	2	6	
Trade Unions Act		ŏ	õ	ğ.	
Tramways Act		ŏ	ž	õ	
Tramways Act		ŏ	õ	6	
Transfer of Land Act and Amendment	s	õ	4	ŏ	
Trespass, Fencing, and Impounding Ac		ŏ	ĩ	6	
Truck Act and Amendment		ŏ	1	6	
Trustees Act		0	1	ŏ	
Unclaimed Moneys	• •	ŏ	0	6	
Vermin Boorde	• •	ő	0	9	
Vermin Boards	••	0	0	9 6	
Veterinary	• •	0	1	9	
Weights and Macques Act and Amender	• •		0	9	
Weights and Measures Act and Amendme	nts	0		3	
Workers' Compensation Act and Regulation	ons	0	1		
Workers' Homes		0	1	6	
Workmen's Wages Act	• •	0	1	6	

# CONTENTS.

CONTENTS.					
	Page				
Acts of Parliament assented to	4131				
Administration Act	4131 4115, 4129-30				
Agricultural Bank	4108-9				
Appointments	4095-6-7-4109-15-17				
Appointments					
Bankruptey					
Baukruptcy	4093, 4095				
Companies	4128-9				
Crown Law Department	1000 5				
Deceased Persons' Estates	4115, 4129-30				
	1000				
Declarations and Attestations	4096				
Dog Disc	$   \ldots  \ldots  4111 \\   \ldots  \ldots  4115 $				
Education Department	1000 5				
Dog Disc Education Department Electoral	100 5				
Government Savings Bank	4095				
Health Honorary Inspector of Fisheries	4094, 4117				
Honorary Inspector of Fisheries	$\begin{array}{cccc} \dots & 4095 \\ \dots & 109 \end{array}$				
Land Tax and Income Tax					
Lands Department Lunacy					
Lunacy	4095				
Mines Department	4109-11				
Missing Friends	$ \begin{array}{cccccccccccccccccccccccccccccccccccc$				
Mortgagees' Sales	4108-9				
Municipalities	$ \begin{array}{cccccccccccccccccccccccccccccccccccc$				
Orders in Council	4093-4				
Partnerships Dissolved	4130				
Perth Water Supply	4117				
Proclamations	4093				
Partnerships Dissolved Perth Water Supply Proclamations Public Service Commissioner (Con Public Service Commissioner (Stat Public Works Department	nmonwealth) 4094				
Public Service Commissioner (Stat	e) 4095				
i upite works irepareneut					
Railways	4109				
Railways	4093, 4115				
Registration of Births, Deaths, and	Marriages 4093, 4115				
Road Boards (see also under "1	Lands'' and				
"Public Works" Departments	s) 4117-28				
Tender Board	4114				
Tenders Accepted	4111, 4114				
Tender Board Tenders Accepted Tenders Invited	4108-9, 4113-4				
Transfer of Land	4116-7				
Treasury	4094-5				
Transfer of Land Treasury	nage 4095, 4114, 4117				

By Authority: FRED. WM. SIMPSON, Government Printer, Perth.