

OF

# WESTERN AUSTRALIA

(Published by Authority at 3.30 p.m.)

#### No. 130] **PERTH:** FRIDAY, 20 DECEMBER [1985]

# NOTICE TO SUBSCRIBERS.

# "GOVERNMENT GAZETTE". CHRISTMAS AND NEW YEAR PUBLICATIONS.

IT is hereby notified for public information that the publishing times for the "Government Gazette" during the Christmas and New Year period will be as follows:-

- No publication for the week ending Friday, 27 December 1985.
- First issue of 1986, 3 January at 3.30 p.m. Closing time for copy 3.00 p.m. Monday 23 December 1985.

WILLIAM C. BROWN, **Government Printer.**  Justices Act 1902.

Governor. [L.S.]

PROCLAMATION

WESTERN AUSTRALIA GORDON REID, By His Excellency Professor Gordon .Reid, Governor in and over the State of Western Australia and its Dependencies in the Common-wealth of Australia.

UNDER section 171B (1) of the Justices Act 1902, I, the Governor, acting with the advice and consent of the Executive Council, do hereby declare that-

- (a) the Northern Territory of Australia shall be a reciprocating Territory for the purposes of enforce-ment in this State of a fine payable under a conviction or order of a court having summary jurisdiction in that Territory against a body corporate in this State; and
- (b) any court of summary jurisdiction of the Northern Territory of Australia shall be a reciprocating court for the purposes of the enforcement in this State of a fine payable under a conviction or order of that court against a body corporate in this State.
  - Given under my hand and the Public Seal of the said State, at Perth, on 15 October 1985. By His Excellency's Command,

J. M. BERINSON. Attorney General.

GOD SAVE THE QUEEN !

# Notice to Subscribers

As Government Gazette (No. 127) pages 4815 to 4816 contained determinations of restricted publications under the Indecent Publications Act only and as the issue of this is not covered by the Annual Subscription it was not issued to subscribers in the usual manner. Copies may be purchased from-

> Government Printer, Parliamentary Papers, 9 Salvado Road, Wembley; or Ground Floor, 32 St. George's Terrace, Perth.

20 December 1985.

WILLIAM C. BROWN. **Government Printer.** 

### Taxi-car Control Act 1985. PROCLAMATION

WESTERN AUSTRALIA	By His Excellency Professor Gordon Reid,
GORDON REID,	Governor in and over the State of Western
Governor,	Australia and its Dependencies in the Common-
[L.S.]	wealth of Australia.

PURSUANT to section 2 of the Taxi-car Control Act 1985, I, the Governor, acting with the advice and consent of the Executive Council, do hereby fix 1 January 1986 as the day on which the Taxi-car Control Act 1985 shall come into operation.

Given under my hand and the Public Seal of the said State, at Perth, on 18 December 1985.

By His Excellency's Command,

JULIAN GRILL, Minister for Transport.

GOD SAVE THE QUEEN !

Acts Amendment and Repeal (Transport Co-ordination) Act 1985.

#### PROCLAMATION

WESTERN AUSTRALIA GORDON REID, Governor. [L.S.] By His Excellency Professor Gordon Reid, Governor in and over the State of Western Australia and its Dependencies in the Commonwealth of Australia.

Pursuant to section 2 of the Acts Amendment and Repeal (Transport Co-ordination) Act 1985, I, the Governor, acting with the advice and consent of the Executive Council, do hereby fix 1 January 1986 as the day on which the Acts Amendment and Repeal (Transport Co-ordination) Act 1985 shall come into operation.

Given under my hand and the Public Seal of the said State, at Perth, on 10 December 1985.

> By His Excellency's Command, JULIAN GRILL, Minister for Transport.

GOD SAVE THE QUEEN !

### Liquor Licensing (Moratorium) Amendment Act 1985. PROCLAMATION

WESTERN AUSTRALIA GORDON REID, Governor. [L.S.] By His Excellency Professor Gordon Reid, Governor in and over the State of Western Australia and its Dependencies in the Commonwealth of Australia.

UNDER section 2 of the Liquor Licensing (Moratorium) Amendment Act 1985, I, the Governor, acting with the advice and consent of the Executive Council, do hereby fix 1 January 1986 as the day on which all of the provisions other than section 3 of the Liquor Licensing (Moratorium) Amendment Act 1985 shall come into operation.

Given under my hand and the Public Seal of the said State, at Perth, on 10 December 1985.

By His Excellency's Command,

D. K. DANS, Minister for Racing and Gaming.

# GOD SAVE THE QUEEN !

#### Acts Amendment (America's Cup Defence and Special Events) Act 1985.

#### PROCLAMATION

WESTERN AUSTRALIA GORDON REID, Governor. [L.S.]

By His Excellency Professor Gordon Reid, Governor in and over the State of Western Australia and its Dependencies in the Commonwealth of Australia.

PURSUANT to section 2 of the Acts Amendment (America's Cup Defence and Special Events) Act 1985 I the Governor, acting with the advice and consent of the Executive Council, do hereby appoint the periods specified opposite and corresponding to the provisions of the Acts Amendment (America's Cup Defence and Special Events) Act 1985 referred to in the Schedule to this proclamation as the periods during which those provisions have effect.

Sched	ule.
Provisions	Period.
1. Long title, Parts I, II and	1 January 1986 to 28
IV to VIII	February 1987
2. Part III	1 January 1986 to 28
	February 1986
Given under my hand and State, at Perth, on 10	l the Public Seal of the said December, 1985.
By His Excellence	r's Command,
	JEFF CARR,
Acting Minis	ter for Racing and Gaming.
GOD SAVE TH	IE QUEEN !

AT a meeting of the Executive Council held in the Executive Council Chambers, at Perth, this 10th day of December, 1985, the following Orders in Council were authorised to be issued:—

#### Land Act 1933.

#### ORDERS IN COUNCIL.

WHEREAS by section 33 of the Land Act, 1933, it is made lawful for the Governor to direct that any Reserve shall vest in and be held by any person or persons to be named in the Order, in trust for any purpose specified in such Order and with power of leasing; and whereas it is deemed expedient as follows:—

File No. 6526/03.—That Reserve No. 8869 (Mount Magnet Lot 502) should vest in and be held by the Shire of Mount Magnet in trust for the purpose of "Recreation".

File No. 4765/49.—That Reserve No. 26447 (Avon Location 28144) should vest in and be held by the Shire of Koorda in trust for the purpose of Bowling Club Site, Club Premises and Squash Courts.

File No. 2812/983.—That Reserve No. 39327 (Gregory Location 53) should vest in and be held by the Shire of West Pilbara in trust for the purpose of "Recreation (Speedway)".

File No. 2579/985.—That Reserve No. 39328 (Gregory Location 60) should vest in and be held by the Shire of West Pilbara in trust for the purpose of "Recreation (B.M.X. Circuit)".

Now, therefore, His Excellency the Governor, by and with the advice and consent of the Executive Council, does hereby direct that the before-mentioned Reserves shall vest in and be held by the abovementioned bodies in trust for the purposes aforesaid with power to the said bodies subject to the approval in writing of the Minister for Lands and Surveys to each and every lease or assignment of lease being first obtained, to lease the whole or any portion thereof for any term not exceeding twenty-one (21) years from the date of the lease, subject nevertheless to the powers reserved to me by section 37 of the said Act; provided that no such lease or assignment of lease shall be valid or operative until the approval of the Minister for Lands and Surveys or an officer authorised in that behalf by the Minister, has been endorsed on the Lease Instrument, or Deed of Assignment, as the case may be.

> D. G. BLIGHT, Clerk of the Council.

### Land Act 1933. ORDER IN COUNCIL.

File No. 4335/52.

WHEREAS by section 33 of the Land Act 1933, it is made lawful for the Governor to direct that any Reserve shall vest in and be held by any person or persons to be named in the Order, in trust for any purpose specified in such Order and with power of leasing; and whereas it is deemed expedient that Reserve No. 32805 (Bunbury Lots 560 and 664) should vest in and be held by the Western Australian College of Advanced Education in trust for the purpose of "Advanced Education Centre". Now, therefore, His Excellency the Governor, by and with the advice and consent of the Executive Council, does hereby direct that the beforementioned Reserve shall vest in and be held by the Western Australian College of Advanced Education in trust for "Advanced Education Centre" with power to the said Western Australian College of Advanced Education to lease the whole or any portion thereof for any term not exceeding twenty-one (21) years from the date of the lease, subject nevertheless to the powers reserved to me by section 37 of the said Act; provided that no such lease or assignment of lease shall be valid or operative until the approval of the Minister for Lands and Surveys or an officer authorised in that behalf by the Minister, has been endorsed on the Lease Instrument, or Deed of Assignment, as the case may be.

> D. G. BLIGHT, Clerk of the Council.

### Land Act 1933. ORDERS IN COUNCIL.

WHEREAS by section 33 of the Land Act 1933, it is made lawful for the Governor to direct that any Reserve shall vest in and be held by any person or persons to be named in the order in trust for the like or other public purposes to be specified in such order: And whereas it is deemed expedient as follows:—

File No. 3211/93 V2.—That Reserve No. 42 (Swan Location 4897) should vest in and be held by the National Parks and Nature Conservation Authority in trust for the purpose of "Conservation of Flora and Fauna".

File No. 5490/97.—That Reserve No. 4211 (Derby) should vest in and be held by the Commissioner of Main Roads in trust for the purpose of "Government Requirements (Main Roads Department)".

File No. 10234/06.—That Reserve No. 10584 (Avon Location 28879) should vest in and be held by the National Parks and Nature Conservation Authority in trust for the purpose of "Conservation of Flora and Fauna".

File No. 2422/19.—That Reserve No. 17660 (Denmark Estate Lot 583) should vest in and be held by Richard John Marshall, Richard William Mumford and Eric Rose in trust for the purpose of "Agricultural Hall Site".

File No. 10104/06.—That Reserve No. 20939 (Narrogin Lots 1133, 1560 and 1594) should vest in and be held by the Town of Narrogin in trust for the purpose of "Parkland and Recreation".

File No. 5160/49.—That Reserve No. 23029 (Avon Location 1311) should vest in and be held by the National Parks and Nature Conservation Authority in trust for the purpose of "Conservation of Flora and Fauna".

File No. 2981/60.—That Reserve No. 26145 (Swan Location 7118) should vest in and be held by the City of Wanneroo in trust for the purpose of "Public Recreation".

File No. 2666/61.—That Reserve No. 26851 (Kununurra Lots 69, 84, 85, 116, 117, 123, 124, 125, 133, 161 and 162) should vest in and be held by the Commissioner of Main Roads in trust for the purpose of "Housing (Main Roads Department)."

File No. 4092/74.—That Reserve No. 33301 (Fitzroy Location 79) should vest in and be held by the Water Authority of Western Australia in trust for the purpose of "Water".

File No. 2306/984.—That Reserve No. 39217 (Swan Location 10701) should vest in and be held by the City of Wanneroo in trust for the purpose of "Drainage".

File No. 1997/984.—That Reserve No. 39219 (Cockburn Sound Location 2806) should vest in and be held by the Shire of Mandurah in trust for the purpose of "Public Recreation".

File No. 432/984.—That Reserve No. 39263 (Swan Location 10719) should vest in and be held by the Shire of Swan in trust for the purpose of "Public Recreation".

File No. 646/984.—That Reserve No. 39323 (Broome Lot 1672) should vest in and be held by the Agriculture Protection Board of Western Australia in trust for the purpose of "Depot Site (Agriculture Protection Board)".

File No. 2122/985.—That Reserve No. 39326 (Swan Location 10645) should vest in and be held by the Water Authority of Western Australia in trust for the purpose of "Water Supply".

File No. 1775/985.—That Reserve No. 39330 (Kalgoorlie Lot 4047) should vest in and be held by the Town of Kalgoorlie in trust for the purpose of "Recreation". File No. 8850/99.—That Reserve No. 39331 (South Boulder Suburban Area Lot F37) should vest in and be held by the Western Australian Museum in trust for the purpose of "Storage Site (Western Australian Museum)".

File No. 2470/982.—That Reserve No. 39333 (Kununurra Lot 1470) should vest in and be held by the Shire of Wyndham-East Kimberley in trust for the purpose of "Shire Housing".

File No. 2703/984.—That Reserve No. 39337 (Fitzroy Location 148) should vest in and be held by the Commonwealth of Australia in trust for the purpose of "Microwave Translator Site".

File No. 3023/985.—That Reserve No. 39344 (Corrigin Lot 496) should vest in and be held by the Shire of Corrigin in trust for the purpose of "Water".

Now, therefore, His Excellency the Governor, by and with the advice and consent of the Executive Council, does hereby direct that the beforementioned Reserves shall vest in and be held by the abovementioned bodies in trust for the purposes aforesaid, subject nevertheless to the powers reserved to him by section 37 of the said Act.

> D. G. BLIGHT, Clerk of the Council.

#### Land Act 1933. ORDERS IN COUNCIL.

WHEREAS by section 34B (1) of the Land Act 1933, it is made lawful for the Governor to revoke an Order in Council issued pursuant to section 33 of that Act.

File No. 6526/03.—And whereas by Order in Council dated 21 December 1982 Reserve 8869 (Mount Magnet Lots 214 and 476) was vested in the Shire of Mount Magnet in trust for the purpose of "Recreation", with power, subject to the approval in writing of the Minister for Lands and Surveys being first obtained, to lease the whole or any portion thereof for any term not exceeding twenty-one (21)' years from the date of the lease.

File No. 2422/19—And whereas by Order in Council dated 22 June 1977 Reserve 17660 was vested in William Joseph Kingston, Richard John Marshall and Richard William Mumford in trust for the purpose of "Agricultural Hall Site".

File No. 10104/06—And whereas by Order in Council dated 13 June 1979 Reserve 20939 was vested in the Town of Narrogin in trust for the purpose of "Water Supply and Recreation".

File No. 803/958.—And whereas by Order in Council dated 11 June 1958 Reserve 25034 was vested in the Marradong Road Board in trust for the purpose of "Recreation (Golf Course)", with power, to lease the whole or any portion thereof for any term not exceeding twenty-one (21) years from the date of the lease.

File No. 4765/49.—And whereas by Order in Council dated 6 February 1963 Reserve 26447 was vested in the Shire of Koorda in trust for the purpose of "Bowling Club and Club Premises Site", with power, subject to the approval in writing of the Minister for Lands and Surveys being first obtained, to lease the whole or any portion thereof for any term not exceeding twenty-one (21) years from the date of the lease.

File No. 961/63.—And whereas by Order in Council dated 3 August 1978 Reserve 27797 was vested in the Shire of Gnowangerup in trust for the purpose of "Recreation".

File No. 1308/68.—And whereas by Order in Council dated 29 April 1970 Reserve 30355 was vested in the Commissioner of Main Roads in trust for the purpose of "Housing (Main Roads Department)".

File No. 4335/52.—And whereas by Order in Council dated 14 August 1974 Reserve 32805 was vested in the Western Australian Tertiary Education Commission in trust for the purpose of "Advanced Education Centre", with power to lease the whole or any portion thereof for any term not exceeding twenty-one (21) years from the date of the lease.

File No. 4092/74.—And whereas by Order in Council dated 7 May 1975 Reserve 33301 was vested in the Minister for Works in trust for the purpose of "Water".

Now, therefore, His Excellency the Governor, by and with the advice and consent of the Executive Council, hereby directs that the beforementioned Orders in Council be revoked and the Vesting Orders cancelled accordingly.

> D. G. BLIGHT, Clerk of the Council.

# Land Act 1933.

#### ORDER IN COUNCIL.

File No: 5160/49.

WHEREAS by section 34B (2) of the Land Act 1933, it is made lawful for the Governor to revoke an Order in Council issued pursuant to section 34 of that Act. And whereas by Order in Council dated 13 January 1950 Reserve 23029 was placed under the control of the Koorda Road Board as a Board of Management for the purpose of "Common for Travellers and Stock".

Now, therefore, His Excellency the Governor, by and with the advice and consent of the Executive Council, hereby directs that the beforementioned Order in Council be revoked and the appointment of the Koorda Road Board as a Board of Management cancelled accordingly.

> D. G. BLIGHT, Clerk of Council.

### Workers' Compensation and Assistance Act 1981-1985. ORDER IN COUNCIL.

WHEREAS it is enacted, *inter alia*, by section 160 of the Workers' Compensation and Assistance Act 1981-1985, that it shall be obligatory for every employer to obtain from an incorporated insurance office, approved by the Minister, a policy of insurance for the full amount of the liability to pay compensation under the said Act to all workers employed by him, but that if an employer or group of employers proves to the satisfaction of the Minister that such employer or group of employers has established a fund for insurance against such liability and has deposited at the Treasury securities charged with all payments to become due under such liability, the Governor may, by Order in Council, exempt such employer or group of employers from the operation of that section; and whereas B.P. Australia Ltd, B.P. Refinery (Kwinana) Pty Ltd, B.P. Developments Australia Ltd, and B.P. (Fremantle) Ltd being employers within the meaning of the section has duly, in accordance with the Act made application for exemption from operation of the section and has satisfied the Minister that it has established a fund for insurance against the said liability, and has deposited at the Treasury a security, to wit, a bond of One Million Dollars (\$1000 000) charged with all payments to become due under the said liability: Now, therefore, His Excellency the Governor acting with the advice and consent of the Executive Council and in exercise of the powers conferred by the Act, doth hereby exempt B.P. Australia Ltd, B.P. Refinery (Kwinana) Pty Ltd, B.P. Developments Australia Ltd, and B.P. (Fremantle) Ltd from the operation of section 160 of the Workers' Compensation and Assistance Act 1981-1985.

> D. G. BLIGHT, Clerk of the Council.

# PARLIAMENT OF WESTERN AUSTRALIA.

#### Bills Assented To.

IT is hereby notified for public information that His Excellency the Governor has Assented in the name and on behalf of Her Majesty the Queen, on the dates shown, to the undermentioned Bills passed by the Legislative Council and the Legislative Assembly during the Second and Third Sessions of the Thirty-First Parliament.

Short Title of Bill; Date of Assent; Act No.

- North West Gas Development (Woodside) Agreement Amendment; 18 July 1985; No. 45 of 1985.
- Parliamentary Papers Amendment; 17 September 1985; No. 46 of 1985.
- Agricultural Products Amendment; 3 October 1985; No. 47 of 1985.
- Totalisator Agency Board Betting Amendment; 16 October 1985; No. 48 of 1985.
- Commercial Tenancy (Retail Shops) Agreements Amendment (No. 2); 28 October 1985; No. 49 of 1985.
- Liquor Amendment; 23 October 1985; No. 50 of 1985.

Fire Brigades Amendment; 23 October 1985; No. 51 of 1985.

- Occupiers' Liability; 28 October 1985; No. 52 of 1985.
- Acts Amendment (Hospitals); 5 November 1985; No. 53 of 1985.

- Acts Amendment and Repeal (Transport Co-ordination); 28 October 1985; No. 54 of 1985.
- Liquor Licensing (Moratorium) Amendment; 28 October 1985; No. 55 of 1985.
- Local Government Grants Amendment; 28 October 1985; No. 56 of 1985.
- Acts Amendment and Repeal (Statutory Bodies); 28 October 1985; No. 57 of 1985.
- Wildlife Conservation Amendment; 28 October 1985; No. 58 of 1985.
- Queen Elizabeth II Medical Centre Amendment; 5 November 1985; No. 59 of 1985.
- Law Society Public Purposes Trust; 28 October 1985; No. 60 of 1985.
- Contraceptives Amendment; 5 November 1985; No. 61 of 1985.
- Electoral Districts Amendment; 5 November 1985; No. 62 of 1985.
- Gas Standards Amendment; 5 November 1985; No. 63 of 1985.
- Casino Control Amendment; 5 November 1985; No. 64 of 1985.
- Australia Acts (Request); 6 November 1985; No. 65 of 1985.
- Reserve (No. 36636) Revestment; 15 November 1985; No. 66 of 1985.
- Skeleton Weed and Resistant Grain Insects (Eradication Funds) Amendment; 15 November 1985; No. 67 of 1985.
- Authority for Intellectually Handicapped Persons; 15 November 1985; No. 68 of 1985.
- Acts Amendment (Authority for Intellectually Handicapped Persons); 13 November 1985; No. 69 of 1985.
- Medical Amendment; 15 November 1985; No. 70 of 1985.
- Camballin Farms (AIL Holdings Pty Ltd) Agreement; 20 November 1985; No. 71 of 1985.
- Criminal Injuries Compensation; 4 December 1985; No. 73 of 1985.
- Acts Amendment (Sexual Assaults); 20 November 1985; No. 74 of 1985.
- Coal Mine Workers (Pensions) Amendment; 4 December 1985; No. 75 of 1985.
- Collie Coal (Western Collieries) Agreement Amendment; 4 December 1985; No. 76 of 1985.
- Acts Amendment (Educational Institutions Superannuation); 20 November 1985; No. 77 of 1985.
- Superannuation and Family Benefits Amendment; 20 November 1985; No. 78 of 1985.
- Registration of Births, Deaths and Marriages Amendment; 4 December 1985; No. 79 of 1985.
- Oil Refinery Industry (Anglo-Iranian Oil Company Limited) Amendment; 4 December 1985; No. 80 of 1985.
- Financial Institutions Duty; 4 December 1985; No. 81 of 1985.
- Pay-roll Tax Amendment; 4 December 1985; No. 82 of 1985.
- Pay-roll Tax Assessment Amendment; 4 December 1985; No. 83 of 1985.
- Stamp Amendment; 4 December 1985; No. 84 of 1985.
- Stamp Amendment (No. 2); 4 December 1985; No. 85 of 1985.
- Conservation and Land Management Amendment; 4 December 1985; No. 86 of 1985.
- Fire Brigades Superannuation; 4 December 1985; No. 87 of 1985.
- Blood Donation (Limitation of Liability); 4 December 1985; No. 88 of 1985.
- Road Traffic Amendment; 4 December 1985; No. 89 of 1985.
- Alumina Refinery (Mitchell Plateau) Agreement Amendment; 4 December 1985; No. 90 of 1985.
- State Planning Commission; 4 December 1985; No. 91 of 1985.
- Acts Amendment (State Planning Commission); 4 December 1985; No. 92 of 1985.
- Western Mining Corporation Limited (Throssell Range) Agreement; 4 December 1985; No. 93 of 1985.
- Iron Ore (Dampier Mining Company Limited) Agreement Amendment; 4 December 1985; No. 94 of 1985.
- Iron Ore (Cleveland-Cliffs) Agreement Amendment; 4 December 1985; No. 95 of 1985.

Acts Amendment (Potato Industry); 4 December 1985; No. 96 of 1985.

Fatal Accidents Amendment; 4 December 1985; No. 97 of

Acts Amendment (Financial Administration and Audit); 4 December 1985; No. 98 of 1985.

Local Government Amendment (No. 2); 4 December 1985; No. 99 of 1985.

Mining Amendment; 4 December 1985; No. 100 of 1985. 12 December 1985.

> L. B. MARQUET, Clerk of the Parliaments.

Crown Law Department, Perth, 20 December 1985.

IT is hereby notified for public information that His Excellency the Governor in Executive Council has:-

Approved of the following appointments to the Com-mission of the Peace for the State of Western Australia.

Leonard Barrett, of, 13 Walter Street, Boulder, and Eastern Goldfields Regional Prison, Vivian Street, Boulder.

> J. G. BUSCH, Acting Under Secretary for Law.

#### CASINO CONTROL ACT 1984.

PURSUANT to section 22 (1) of the Casino Control Act 1984 notice is hereby given that the following games are declared by the Casino Control Committee to be authorized games for the purposes of that Act-

Blackjack. Roulette. Baccarat. Craps. Keno. Two-up Two-up (Dice). Mini Dice. Money Wheel. Big and Small. Video Blackjack (Sneaky Peek). Video Blackjack (Winning Streak). Video Keno. Video Draw Poker. Dated 17th December, 1985. For the Casino Control Committee.

> M. J. EGAN, Chief Casino Officer.

### FIRE BRIGADES ACT 1942 (AS AMENDED).

Western Australian Fire Brigades Board.

IN accordance with the provisions of the Fire Brigades Act 1942 (as amended), and the Regulations thereunder, I hereby declare the following candidate duly elected as a member of the Western Australian Fire Brigades Board for a period of three years as from, 1 January 1986.

To represent the Insurance Companies carrying on business within the State:-

Jones, Robert Morris.

9 December 1985.

# T. L. DOLAN.

Returning Officer. (State Electoral Department, 170 St. George's Terrace, Perth 6000.)

# FIRE BRIGADES ACT 1942 (AS AMENDED). WESTERN AUSTRALIAN FIRE BRIGADES BOARD.

IN accordance with the provisions of the Fire Brigades Act 1942 (as amended), and the Regulations thereunder, I hereby declare the following candidate duly elected as a member of the Western Australian Fire Brigades Board for a period of three years as from 1 January 1986.

To represent the Local Authorities designated in Part IV of the Second Schedule to the Act:-

Kilpatrick, Gordon Lawrence. 9 December 1985.

T. L. DOLAN, Returning Officer,

(State Electoral Department, 170 St. George's Terrace, Perth 6000.)

#### ELECTORAL ACT 1907.

State Electoral Department, Perth, 10 December 1985.

Bunbury District South-West Province.

Kalgoorlie District South-East Province.

Welshpool District. Vasse District. South Perth District.

Province.

Fremantle

Murray-Wellington District.

Pilbara District and North

South Metropolitan Prov-

District

Mitchell District.

and

and

and

HIS Excellency the Governor in Council has, under the provisions of section 6 of the Electoral Act 1907 cancelled the appointments of persons listed in Column 1 as Returning Officers for the Districts and Provinces listed in Column 2 hereunder-Column 2.

Column 1. Alan Lloyd Jacques.

Lenard John Clark. James Tomlinson. Graham John Bruce.

John Robert Love. Alan George Down. Robert Edward Whitney. Ross William Bradley.

Peter John Dama.

Robert Joseph Rigby.

Kevin John Leahy.

Roger Frederick Simm. John James Cunningham. Mount Marshall District. Albany District and South Province.

# ELECTORAL ACT 1907.

State Electoral Department, Perth, 10 December 1985.

HIS Excellency the Governor in Council has, under the provisions of section 6 of the Electoral Act 1907 appointed the persons listed in Column 1 to be Returning Officers for the Districts and Provinces listed in Column 2 hereunder-Column 1. Column 2. and

Peter Rafferty.

Martin Bradley Morris. David Ashley Kindred. Crawford James Watt. Kenneth Llewellyn Bruce Bird. Lyn Donald Jones. Graeme John Layton.

Peter John Dama.

Gregory John Rickie. Gavan Raymond Jones. William John Ireland.

Shirley Joan Rigby. Raymond John Bennett.

Stephen McKenzie Wilson.

Robert John Matson.

Rohan Richard Quinn.

ince. Balcatta District and North Central Metropolitan Province. Gascoyne District and Lower North Province. R. S. SHAW Chief Electoral Officer.

Bunbury District South-West Province. Mitchell District.

Murray-Wellington District. Kalgoorlie District. Welshpool District.

Vasse District. South Perth District. Pilbara District and North Province. Fremantle District. South-East Province. South Metropolitan Province. Balcatta District. North Central Metropolitan Province. Gascoyne District and Lower North Province. Albany District and South Province. Mt Marshall District. R. S. SHAW. Chief Electoral Officer.

### NOISE ABATEMENT ACT 1972.

Department of Conservation and Environment, Perth, 10 December 1985.

N.C.S. 265/74 Vol. III.

THE appointment of Mr. W. H. Sidebottom as a Local Authority Noise Inspector under section 34 (1) of the Noise Abatement Act and Noise Abatement (Appointment of Inspectors) Regulations to the City of Perth is hereby cancelled.

> RON DAVIES, Minister for the Environment.

### CORRIGENDUM.

#### NOISE ABATEMENT ACT 1972 (AS AMENDED).

Department of Conservation and Environment. Perth, 10 December 1985.

N.C.S. 265/74 Vol. III

WHEREAS an error occurred in the Notice published in the *Government Gazette* on Page 4400 of the *Government Gazette* No. 116 dated 22 November 1985, it is corrected as follows:

Mr. S. Colloua should read Mr. S. Collova.

RON DAVIES, Minister for the Environment.

# HEALTH ACT 1911.

(Section 241C).

Pesticides Advisory Committee.

P.H.D. 212/81.

I, BARRY JAMES HODGE being the Minister administering the Health Act—

 Cancel the appointment of the persons named in the schedule below as members or deputy members as the case may be of the Pesticides Advisory Committee.

#### Schedule.

Mr R. C. Gorman—Member.

Dr R. S. W. Lugg-Member.

Dr'C. D. J. Holman—Deputy Member.

Mr H. C. Hughes—Deputy Member.

- 2. Appoint the persons named in the schedule below
  - as members of the Pesticides Advisory Committee. Dr P. Psaila-Savona—nominated by the Executive Director, Public Health.
    - Mr H. C. Hughes—being the Acting Government Analyst.
    - Dr R. S. W. Lugg—Deputy to Dr P. Psaila-Savona nominated by the Executive Director, Public Health.
    - Mr F. E. Uren—Deputy to Mr H. C. Hughes being the Government Analyst.

BARRY HODGE, Minister for Health.

#### HEALTH ACT 1911.

Health Department of W.A., Perth, 20 December 1985.

221/67.

THE appointment of Mr. Lyal Davieson as a Relieving Health Surveyor to the Shire of Toodyay is approved for a period from 23 December 1985 to 14 February 1986.

> J. C. McNULTY, Executive Director, Public Health and Scientific Support Services.

# HOSPITALS ACT 1927.

#### Health Department of W.A. Perth, 18 December 1985.

5082/83 Ex Co. 3523.

HIS Excellency the Governor in Executive Council has approved under section 17 (2) of the Hospitals Act 1927, the leasing by Narembeen District Memorial Hospital Board to the Narembeen Homes for the Aged (Inc). portion of the Narembeen District Hospital Site, Reserve No. 22420 (Avon Locations 27062 and 28322), approximately 850 m<sup>2</sup> of land on a peppercorn rental basis for the purpose of a Frail Aged Hostel.

Period of lease to be 21 years, with the right of renewal for a further 21 years.

W. D. ROBERTS, Commissioner of Health.

### HOSPITALS ACT 1927.

#### Health Department of W.A., Perth, 18 December 1985.

SG 1.9.

HIS Excellency the Governor in Executive Council has appointed under the provisions of the Hospitals Act 1927 the following persons as members of the Sir Charles Gairdner Hospital Board for the period ending 31 December 1988.

Messrs: J. J. Tate, R. Ledger, P. M. McGann. Mrs: J. Barker. Ms: P. J. Keeley, K. E. Miller. Doctor: Teik Oh. Professor: R. M. C. Lourens, J. W. Paterson. W. D. ROBERTS,

Commissioner of Health.

### HOSPITALS ACT 1927.

Health Department of W.A., Perth, 18 December 1985.

NS 1.9.

HIS Excellency the Governor in Executive Council has cancelled under the provisions of the Hospitals Act 1927, the appointment of Mrs. V. L. Wintle as a member of the Norseman District Hospital Board.

W. D. ROBERTS, Commissioner of Health.

### HOSPITALS ACT 1927.

Health Department of W.A., Perth, 18 December 1985.

QD 1.9.

HIS Excellency the Governor in Executive Council has accepted under the provisions of the Hospitals Act 1927 the resignation of Mr. J. R. Hollands as a member of the Quadriplegic Centre Board.

> W. D. ROBERTS, Commissioner of Health.

QUEEN ELIZABETH II MEDICAL CENTRE ACT 1966.

Health Department of W.A., Perth, 18 December 1985.

SG 5.8.

HIS Excellency the Governor in Executive Council has approved under section 13 (6) of the Queen Elizabeth II Medical Centre Act 1966 the allocation by the Queen Elizabeth Medical Centre Trust of Land on the eastern side of Hospital Avenue adjacent to the corner of Hospital Avenue and Aberdare Road on the Queen Elizabeth II Medical Centre Reserve, to the St. John Ambulance Association in Western Australia incoporated, for the purpose of conducting an Ambulance Service, to service the needs of the Sir Charles Gairdner Hospital.

> W. D. ROBERTS, Commissioner of Health.

#### HEALTH ACT 1911 (AS AMENDED).

#### City of Belmont.

# Health By-laws—Stables.

WHEREAS under the provisions of the Health Act 1911 (as amended), a local authority may make or adopt by-laws and may alter, amend or repeal any by-laws so made or repeal any by-laws so made or adopted; Now therefore the City of Belmont, being a local authority within the meaning of the Act doth hereby record having resolved on 11 February 1985 to make the following by-laws—

1. These by-laws may be cited as the City of Belmont Stables By-laws and shall come into operation on publication in the *Government Gazette* and shall apply and have operation throughout the whole of the City of Belmont. The Stable By-laws appearing in the *Government Gazette* on 6 July 1965 and amended on 26 July 1966, 18 November 1966, 7 December 1973 and 12 April 1976, are hereby repealed.

2. In these By-laws, unless inconsistent with the text or subject matter-

"Act" means the Health Act 1911 (as amended).

"Council" means the Council of the City of Belmont.

"Health Surveyor" means any Health Surveyor appointed by the Council under the Act.

"Dwelling House" means a building used solely for human habitation, and also means any part of a building which is designed for use as a self-contained unit for living purposes and is used solely for human habitation.

"Habitable Room" as defined in the Uniform Building By-laws.

"Sleeping Quarters" means a building used for housing employees and would only be permitted on a lot which has a dwelling house constructed.

"Horse" means a stallion, mare, gelding, colt, filly or foal.

"Persons" and the words applying to any person or individual includes a corporation.

"Stables" means a building for the keeping, caring and feeding of a horse.

"Stall" means a single compartment for one animal in a stable.

"Associated Buildings" means a feed room, gear room, shoeing area, hosing down area, shelter, veterinary treatment room.

"Yard" means an area where horses are temporarily contained by a fence or rails.

"Rolling Yard or Longeing Yard" means a roofed area where horses are contained and may roll after being washed down.

3. As from and after the date of this By-law coming into operation:

- No person shall keep or stable, any horse within the City of Belmont except in a stable registered under this By-law.
- (2) No person shall keep or stable in any stable a greater number of horses than the number for which such stable is registered.
- (3) Registration shall only be granted in the name of the owner of the property or an occupier holding a lease on the whole of the property on which the stables are situated.

4. (1) Every person required by these By-laws to register any premises as a stable shall make application therefore in the form prescribed for that purpose in the schedule hereto. With every application for original registration there shall be lodged in respect of the premises for which registration is applied such plans, drawings and particulars as the Council may require.

(2) Application for the renewal of any registration shall be made annually during the month of December, and the certificate of registration then in force shall be lodged with the said application.

(3) If any person in whose name a stable is registered desires to have same transferred to any other person and the proposed transferee shall make application in the form prescribed for the purpose in the schedule hereto and such application shall be lodged with the Council, together with a transfer fee of ten dollars.

If the Council approves such application it shall register the stable in the name of the transferee.

5. Upon receipt of such application the Council shall cause such premises to be inspected by the Health Surveyor and reported upon in respect to the sufficiency of such premises, the condition thereof as to repair and cleanliness and such matters as are required by these By-laws.

6. If upon such application for registration or renewal of registration, and report being submitted to the Council, it shall appear to the Council that such application for registration shall be granted, it shall, upon being paid the registration fee hereinafter prescribed, register with or without conditions, such premises as a stable.

7. Every registration or renewal of registration hereunder shall be of force until the 31st day of December next, after the making hereof, and thereafter during the period of every annual renewal and no longer, but may be sooner suspended or cancelled by the Council upon conviction for breach of any of the By-laws, orders or regulations to which the same is subjected.

8. For every registration and every renewal thereof there shall be paid to the Council by the person for whom such registration is made, the sum of three (3) dollars for every stall within the stable.

9. Every stable in respect to which application is made for registration must fulfill all the following requirements—

(1)

- (a) The construction of stables and its situation with respect to adjacent building must be in accordance with the Uniform Building By-laws and the Town Planning Scheme of the City, but the Council may, if it thinks fit, waive strict compliance with this requirement with respect to any stable in existence prior to the day of the By-law coming into force; except in accordance with By-law 9 (2) (a), (b), (c), (d) and (e).
  - (b) The construction of all stables and associated building must be built in brickwork and provided with a 75 mm minimum concrete floor raised 75 mm above the surrounding floor level; except in accordance with By-law 9 (2) (a), (b), (c), (d) and (e).

- (c) Every stable shall have an area of not less than 11 square metres and walls not less than 3 metres, measured either horizontally or vertically; except in accordance with By-law 9 (2) (a), (b), (c), (d) and (e).
- (d) Every stable shall be constructed with full height external walls to the requirements of the Uniform Building By-laws. Partition walls between stalls shall not be less than 1.5 metres high. Full height partition walls must provide a minimum area of 0.5 square metres of permanent ventilation, not more than 300 mm below the roofline. Openings within external walls for doorways and grilles shall be fixed to the satisfaction of the Council; except in accordance with By-law 9 (2) (a), (b), (c), (d) and (e).
- (2) The construction of any stable with a sand floor may be permitted by Council, subject to—
  - (a) The site must be well drained with the highest known water table no closer than 1.5 metres of the ground or sand floor level. This may be achieved artificially.
  - (b) Whether natural or imported sand, it must be clean, coarse and free from dust.
  - (c) Footings to each stable shall be a minimum of 450 mm below ground level.
  - (d) The stable design must allow for the access of small machinery, such as a bobcat, into each individual stall to maintain the correct floor height.
  - (e) The minimum floor area of each stall shall not be less than 28 square metres and walls shall not be less than 3 metres vertically or 4 metres horizontally.
  - (f) In all other respects By-law 9 (1) shall apply to the stable building.

(3) A shelter may be erected in a "Yard" for the protection of horses subject to the structures being approved by Council and having—

- (a) A roof with a minimum clear height of 2.4 metres and a wall on one side adjoined by a wall along one-third of the distance of one other adjoining side.
- (b) A curved cantilever type roof with a minimum clear height of 2.4 metres and a wall on one side adjoined by a wall along one third of the distance of one adjoining side.
- (c) Provided that shelters may comprise of a suitable supported roof only with a minimum clear height of 2.4 metres and no walls.
- (d) The maximum width of the roof to a shelter shall not be more than 2 metres wide when within 15 metres of a habitable room.
- (4) A rolling yard is not to be constructed within 15 metres of a habitable room.

10. (1) Every stable shall be provided with a mobile or free-standing fly proof receptacle of a size, number and construction required by a Health Surveyor and into which shall be placed all wastes, inclusive of soiled bedding and manure produced on the premises, the contents of such receptacles shall be removed from the premises at a no greater interval than 7 days.

(2) Every stable shall have approved impervious rat-proof receptacles for the storing of horse feed such as chaff, bran, pollard, grain or seed and the like.

11. (1) No part of any stable shall be less than 15 metres from any habitable room of a dwelling house.

(2) Shoeing room, hosing down area or veterinary treatment room must not be closer than 15 metres to any habitable room of a dwelling house.

(3) Any feed room, gear room, must not be closer than 6 metres to any dwelling house.

(4) Any office or sleeping quarter must not be closer than 6 metres to any stable or associated buildings. Sleeping quarters are to be fitted with a bathroom and sanitary requirements in accordance with the Uniform Building By-laws.

12. "Yards" to be constructed of approved material.

- (1) Any yard shall have a fence or railing at a distance of not less than 1.2 metres from the boundary of any land not in the same occupation and/or possession, and not less than 15 metres from any dwelling house on such land, except in accordance with By-law 12 (3) and (4).
- (2) To be 6 metres from any dwelling house erected on the same lot.
- (3) Where a yard abutts a boundary fence built of brickwork with a minimum height of 1.8 metres, the yard is not required to have a rail 1.2 metres off the boundary.
- (4) On a corner lot the yards may be permitted to the street boundary, provided the boundary fence is constructed in brickwork to 1.8 metres high provided all clearances to a dwelling house are met.

13. (1) Notwithstanding the restrictions which may prevail by any other means, no lot of less than 905 square metres shall accommodate more than four (4) horses; no lot of area between 905 square metres—1 393 square metres shall accommodate more than eight (8) horses, and lots in excess of 1 393 square metres in area should be subject to specific approval by Council to determine the number of horses which may be maintained thereon. In this latter instance the Council shall take into regard the nature of planning and aesthetics and the location of the other buildings.

(2) The maximum site coverage within the stable zone shall be in conformity with the Council Town Planning Scheme as amended.

14. The person in whose name the stable/s are registered, shall with respect to such stables—

- (1) Cause all manure and offensive litter therein to be carefully swept up once at least in every day and forthwith placed in the manure bin.
- (2) Remove and carry away or cause to be removed and carried away from such stable the contents of the manure bin once at least in each week, and more often if required by notice in writing from the Health Surveyor to do so.
- (3) Spray, or caused to be sprayed with an approved pesticide every manure bin, immediately after it is emptied and before it is used again.
- (4) Spray, or cause to be sprayed with an approved residual pesticide any surface of any building, stable or associated buildings and shelter if required by notice in writing from the Health Surveyor to do so.

(5) Employ all means and adopt such precautions as may be necessary to keep the stables in a clean and sanitary condition, in good repair, and as far as possible, free from flies, rats, vermin and offensive odours.

15. Any person who makes a false statement in connection with any application under these By-laws shall be guilty of an offence.

16. Any person doing any act forbidden to be done, or failing to do any act directed to be done by these By-laws commits an offence and is liable to a penalty in accordance with section 360 of the Act.

> City of Belmont. STABLE BY-LAWS. Schedule-Form 1.

#### Application for

* Registration * Renewal of Registration
I, the undersigned hereby apply to have the undermentioned premises registered as a stable:
Name in full Address
Address
Situation of Premises
Whether Owner or Occupier
Owner's name and address, if Occupier
-
Distance of stable from nearest adjacent building
**Number of stalls
Area of land in square metres
DateSignature
*Strike out what is inapplicable.

\*\*Number of horses permitted to be kept shall not exceed the number of stalls for which the property is registered.

#### City of Belmont.

# HEALTH BY-LAWS-STABLES.

Schedule—Form 2.

# Certificate of

\* Registration\* Renewal of Registration

of..... The Council of the City of Belmont in pursuance of the powers vested in it by the Health Act 1911, as amended, doth hereby, subject to the following conditions— .....

#### \*Register

..... of the premises as depicted in lodged plan

*Renew the Registration
Situated at
and *now being used as *desired to be used as
This certificate of
*Registration *Renewal of Registration
is granted to
and shall have effect subject to the said Act and any By-Laws made thereunder until and inclusive of the 31st day of December, 19
Dated at day of

.....

. . . . . . . . .

# City of Belmont. HEALTH BY-LAWS-STABLES.

### Schedule—Form 3.

# APPLICATION FOR TRANSFER OF REGISTRATION.

I,			• • • • • • • • • • • • • • • • • • • •
the holder of Certificate	of Registration of		
	e registration of the said pre		
Deted at	this	day of	
Dateu at	this	ady or	

Signature of proposed transferor.

[20 December 1985.

I, the abovenamed	
do hereby apply for the said transfer. Dated at this	day of
Dated at this	
	Signature of proposed transferee.
Dated this 18th day of February, 1985. The Common Seal of the City of Belmont was	
hereunto affixed in the presence of—	
[L.S.]	
	F. W. RAE,
	Mayor.
	E. D. F. BURTON, Town Clerk.
Confirmed—	
	R. S. W. LUGG, Acting Executive Director Public Health and Scientific Support Services.

Approved by His Excellency the Governor in Executive Council this 18th day of December, 1985.

D. G. BLIGHT. Clerk of the Council.

#### HEALTH ACT 1911.

#### Shire of Dalwallinu.

WHEREAS under the provisions of the Health Act 1911 a local authority may make or adopt by-laws, and may alter, amend or repeal any by-laws so made or adopted.

Now, therefore the Shire of Dalwallinu being a local authority within the meaning of the Act and having adopted the Model By-laws described as Series "A" as printed pursuant to the Reprinting of Regulations Act 1954, in the *Government Gazette* on 17 July 1963, and so amended from time to time thereafter doth hereby resolve and determine that the said Model By-laws so amended and adopted shall be further amended as follows.

Sale of Food by Itinerant Vendors.

By-law 51 part (2).

Amend fee of five pounds to: fee of sixty dollars.

Dated this 9th day of October, 1985.

The Common Seal of Shire of Dalwallinu was hereunto affixed by authority of the Council in the presence of-[L.S.]

W. M. DINNIE,

President.

B. J. GOLDING, Shire Clerk.

Confirmed—

J. C. McNULTY, Executive Director, Public Health and Scientific Support Services.

Approved by His Excellency the Governor in Executive Council this 18th day of December, 1985.

D. G. BLIGHT. Clerk of the Council.

# AUTHORITY FOR INTELLECTUALLY HANDICAPPED PERSONS ACT 1985.

# AUTHORITY FOR INTELLECTUALLY HANDICAPPED PERSONS REGULATIONS 1985.

Citation.	1. These regulations may be cited as the Authority for Intellectually Han capped Persons Regulations 1985.
Commence- ment.	2. These regulations shall come into operation on the day fixed for the commencement of the Authority for Intellectually Handicapped Persons 4 1985.
Prescribed forms for sec- tions 35 and 38.	3. The form in Schedule 1, suitably amended for an application for a licer or a renewal of a licence as the case may require, is prescribed for the purposes sections 35 and 38 of the Act.
Prescribed fees for sections 35 and 38.	<ul> <li>4. (1) A fee of \$15 is prescribed for each of sections 35 and 38 of the Act.</li> <li>(2) The Director may, on an application under section 35 or 38, waive paym of the fee prescribed by subregulation (1) if he is satisfied that no service which the application relates is provided for profit.</li> </ul>
	SCHEDULE 1.
	[reg
	AUTHORITY FOR INTELLECTUALLY HANDICAPPED PERSONS AC 1985.
	APPLICATION FOR LICENCE.
	Name of applicant
	Address of premises
	to which application relates
	1. The abovenamed applicant hereby applies for
	a licence renewal of the licence to use the premises described above for the p
	vision to intellectually handicapped persons of—
(1) Delete as ap-	
propriate	vocational services <sup>(1)</sup>
	—employment related services <sup>(1)</sup> —living accommodation <sup>(1)</sup> .
(2) Delete	2. The application fee of \$15 is paid herewith $^{(2)}$ .
whichever does not apply—see	OR
reg. 4 (2).	No service to which the application relates is provided for profit $^{(2)}$ .
	Applicant:
	Address:
	Tel. No
	Date
	By His Excellency's Command,

# MENTAL HEALTH ACT 1962.

MENTAL HEALTH (ADMINISTRATION) AMENDMENT REGULATIONS (No. 2) 1985. MADE by His Excellency the Governor in Executive Council.

Citation.	1. These regulations may be cited as the Mental Health (Administration) Amendment Regulations (No. 2) 1985.
Principal regu- lations.	2. In these regulations the Mental Health (Administration) Regulations 1965* are referred to as the principal regulations.
Commence- ment.	3. These regulations shall come into operation on the day fixed for the commencement of the Authority for Intellectually Handicapped Persons Act 1985.
Regulation 2 amended.	<ul> <li>4. Regulation 2 of the principal regulations is amended by deleting—</li> <li>" Division 2—Approved Private Hostels, Day Activity Centres and Sheltered Workshops for the Intellectually Handicapped (regulations 8S-8ZH)."</li> </ul>
Part IIA amended.	5. Part IIA of the prinicpal regulations is amended by repealing Division 2.

<sup>\*</sup>Reprinted in the Government Gazette on 9 February 1978 at pp. 391-416 and subsequently amended (see Government Gazette 8 February 1985 at pp. 521-523).

First Schedule amended.

- 6. The First Schedule to the principal regulations is amended-(a) by deleting Form 9; and
  - (b) in Form 10-
  - - (i) by deleting "(Regulation 8S)" and substituting the following-(Regulation 8A) "; and
    - (ii) by deleting "private ..... (hostel, etc.) pursuant to section 26D or 26Q" and substituting the following—
      - " private psychiatric hostel pursuant to section 26D

By His Excellency's Command, D. G. BLIGHT, Clerk of the Council.

# MENTAL HEALTH ACT 1962.

#### MENTAL HEALTH ORDER (No. 2) 1985.

#### MADE by His Excellency the Governor in Executive Council under section 19 (3).

Citation Commence

ment

- 1. This Order may be cited as the Mental Health Order (No. 2) 1985 This Order shall come into operation on the day fixed for the commence-2
- ment of the Authority for Intellectually Handicapped Persons Act 1985

Places provided under section 19.

- 3. Each of the premises referred to in this paragraph, being buildings or places or parts of buildings or places provided by the State, or parts of public
- hospitals, are set aside for the purposes of the services designated hereunder in relation to those premises-(a) for the services mentioned in section 19 (1) (c) of the Act-

  - Hillview Terrace Hospital, 999 Albany Highway, East Victoria Park, as a hospital for the treatment of adolescents with emotional and psychosomatic dysfunction;
  - (b) for the services mentioned in section 19 (1) (d) of the Act-Stubbs Terrace Hospital, 233 Stubbs Terrace, Shenton Park,
    - as an inpatient child psychiatric hospital;
  - (c) for the services mentioned in section 19 (1) (f) of the Act-(i) Whitby Falls Hostel, South Western Highway, Mundijong, as a psychiatric hostel;
    - (ii) Industrial Rehabilitation Division, Camelia Avenue, Graylands as a sheltered workshop;
  - (d) for the services mentioned in section 19 (1) (h) of the Act-
    - (i) Creative Expression Unit, Lautana Avenue, Graylands;
    - (ii) Guildford Community Occupational Therapy Day Centre, 144 Queens Road, South Guildford;
    - (iii) Harrow House Community Occupational Therapy Day Centre, 59 Hamersley Road, Subiaco;
    - (iv) Heathcote Day Centre, 70 Duncraig Road, Applecross;
    - (v) Housecraft Training Centre, Lantana Avenue, Graylands;
    - (vi) Primary Rehabilitation Unit, Lantana Avenue, Graylands;
    - South of the River Community Occupational Therapy Day (vii) Centre, Jarrah Road, Bentley,

as day centres for the welfare, rehabilitation and occupation of persons who are or have been receiving treatment under the Act;

- (e) for the services mentioned in section 19 (1) (i) of the Act-
  - (i) Armadale Clinic, 3056 Albany Highway, Armadale;
  - (ii) Bentley Clinic, 35 Mill Street, Cannington;
  - (iii) Bunbury Clinic, Blair Street, Bunbury;
  - (iv) Fremantle Clinic, 1 Stirling Street, Fremantle;
  - (v) Havelock Clinic, 1 Havelock Street, West Perth;
  - (vi) Osborne Clinic, Osborne Place, Stirling;
  - (vii) Swan Clinic, La Salle Avenue, Viveash,
  - as outpatient psychiatric clinics;
  - (viii) Child Guidance Clinic, Selby Street, Shenton Park;
    - (ix)Hillview Child and Adolescent Clinic, 999 Albany Highway, East Victoria Park;
  - (x) Warwick Child and Adolescent Clinic, Erindale Road, Warwick,
- as community based child and adolescent psychiatric clinics;
- (f) for the services mentioned in section 19 (1) (j) of the Act-
  - (i) Armadale Lodge, Albany Highway, Armadale;
  - (ii) Bentley Lodge, Mill Street, Bentley;
  - (iii) Eden Hill Cluster Homes, Freeland Square, Eden Hill;
  - (iv) Moss Street Lodge, 33 Moss Street, East Fremantle;
  - (v) Osborne Lodge, Osborne Place, Stirling;
  - (vi) Selby Lodge, Lemnos Street, Shenton Park;
  - (vii) Swan Lodge, Eveline Road, Middle Swan,
  - as psychiatric extended care units;
  - (viii) Mildred Creak Autistic Centre, 999 Albany Highway, East Victoria Park:

- (ix) Multicultural Psychiatric Centre, 590 Newcastle Street, North Perth;
- (x) Neurosciences Unit, Selby Street, Shenton Park,
- as specialist psychiatric facilities; and
- (xi) W. E. Robinson Training Unit, 999 Albany Highway, East Victoria Park,
- as a residential training centre for autistic persons.

4.

Approved hospi-tals. The following buildings or places or parts of buildings or places or parts of a public hospital are declared to be an approved hospital for the purposes of the Act

- (a) Graylands Hospital, Lantana Avenue, Graylands comprising buildings and places known as
  - Admission Centre; Hospital Ward;
  - Manning House;
  - Nedlands House;
  - Osborne House;
  - Palmyra House;
  - Riverton House; Shenton House;
  - Tuart House;
  - Victoria House;
  - Wembley House; and
- Graylands Occupational Therapy Department; (b) Swanbourne Hospital, Davies Road, Claremont;
- (c) Heathcote Hospital, Duncraig Road, Applecross, comprising buildings
- and places known as-
  - Avon House; Canning House;
  - Murray House;
  - Swan House; and
  - Heathcote Occupational Therapy Department; and
- (d) Lemnos Hospital, Stubbs Terrace, Shenton Park, comprising buildings and places known as-
  - Alamein House;
    - Borneo House;
    - Flanders House:
  - Gallipoli House; and
- Lemnos Occupational Therapy Department, being Crete House. 5. The Mental Health Order 1985 is cancelled.

Revocation

By His Excellency's Command, D. G. BLIGHT. Clerk of the Council.

#### POISONS ACT 1964.

### POISONS (SCHEDULED SUBSTANCES) AMENDMENT ORDER (No. 7) 1985.

MADE by His Excellency the Governor in Executive Council.

- 1. This Order may be cited as the Poisons (Scheduled Substances) Amendment Order (No. 7) 1985.
- 2. This Order shall come into operation on the day of publication of this Order in the Government Gazette.
  - 3. Appendix A\* to the Poisons Act 1964 is amended-
    - (a) in the Fourth Schedule-
      - (i) by deleting the item commencing "KITASAMYCIN"; and
      - (ii) by inserting after "KHELLIN." the following item-
        - KITASAMYCIN except-
        - (a) when included in the Sixth Schedule;
          - in animal feeds for growth promotion containing 100mg/kg or (b) less of antibiotic principles.
    - (b) in the Fifth Schedule by deleting the item "PROMETRYNE" and substituting the following item-
      - 44 PROMETRYN ":
    - (c) in the Sixth Schedule-
      - (i) in the item commencing "ARSENIC" in paragraph (a) by inserting after "0.4 per cent" the following
        - " or less "; and
      - (ii) in the item commencing "LEVAMISOLE" by inserting after "Fourth" the following
        - or Fifth

By His Excellency's Command, D. G. BLIGHT, Clerk of the Council.

<sup>\*</sup>Repealed and substituted by Order published in the *Government Gazette* on 24 August 1984 and amended by Order from time to time thereafter.

# DENTAL ACT 1939.

# DENTAL BOARD AMENDMENT RULES 1985.

### MADE by the Dental Board of Western Australia and approved by the Governor in Executive

1. These rules may be cited as the Dental Board Amendment Rules 1985.

2. These rules shall come into operation on 1 January 1986.

. Second Schedule amended.

- The Second Schedule to the Dental Board Rules 1973\* is amended-3. (a) by deleting "45" and substituting the following-50 "; and
  - (b) by deleting "20" and substituting the following-
    - " 25,,

Passed by a resolution of the Dental Board of Western Australia at a duly convened meeting of the Board held on 13 September 1985.

K. J. SUTHERLAND, President. P. M. FORBES, Registrar.

Approved by His Excellency the Governor in Executive Council this 18th day of December, 1985

D. G. BLIGHT, Clerk of the Council.

\*Published in the Government Gazette on 25 January 1974 at pp. 194-202.

# PODIATRISTS REGISTRATION ACT 1984.

# PODIATRISTS REGISTRATION AMENDMENT RULES 1985.

MADE by the Podiatrists Registration Board and approved by His Excellency the Governor in Executive Council.

These rules may be cited as the Podiatrists Registration Amendment Citation. Rules 1985.

These rules shall come into operation on 1 January 1986. Commence-2.

Rule 51 amended.

Rule 51 of the Podiatrists Registration Rules 1985\* is amended in subrule 3 (1) by deleting "40.00" in paragraph (b) and substituting the following-45.00By His Excellency's Command,

> D. G. BLIGHT, Clerk of the Council.

\*Published in the Government Gazette on 22 February 1985 at pp. 664-670.

#### WESTERN AUSTRALIAN MARINE ACT 1982.

Restricted Speed Areas-Specific Commercial Vessels.

Department of Marine and Harbours Fremantle, 11 December 1985.

ACTING pursuant to the powers conferred by section 67 of the Western Australian Marine Act the Department of Marine and Harbours, by this notice-

(1) Limits the speed of specific commercial vessels to that of eight (8) knots within the areas described and being in addition to the general speed restrictions published in the Government Gazette edition of 16 November 1984 pursuant to the powers con-ferred by section 67 of the Western Australian Marine Act-

Swan River:

(i) All those wat extending for 9 North East Poi

(ii) All those wat extending for 95 line intersecting crete Spit. The restric sub-paragraphs plv at all times following vessel: (i) M.V. Gol (ii) M.V. Rot

- (iii) M.V. Temeraire II.
- (iv) M.V. Sea Raider.
- (v) M.V. Katameraire.
- (vi) M.V. Captain Cook.
- (vii) M.V. Sea Spirit.
- (2) Revokes the notice relating to the speed of specific commercial vessels published in the *Government Gazette* edition of 16 November 1984, pursuant to the powers conferred by section 67 of the Western Australian Marine Act 1982.

G. T. CUNNANE, Acting General Manager.

### WESTERN AUSTRALIAN MARINE ACT 1982.

#### Speed Measuring Equipment.

I, JULIAN F. GRILL Minister for Transport acting pursuant to section 68 (1) of the Western Australian Marine Act 1982 do hereby approve of the following apparatus for ascertaining the speed at which a vessel is moving.

Model Falcon hand held digital Kustom radar manufactured by Kustom Quality Electronics of Lenexa, Kansas, United States of America.

Dated at Perth this 30th day of November, 1985.

J.F. GRILL, Minister for Transport.

Council. Citation. Commencement

# FREMANTLE PORT AUTHORITY ACT 1902.

# FREMANTLE PORT AUTHORITY NOTICE 1985.

### GIVEN by His Excellency the Governor in Executive Council under section 22.

Citation. Alteration of port boundaries. 1.

2. The boundaries of the port of Fremantle described in the First Schedule to the Fremantle Port Authority Act 1902, as altered from time to time by notices published in the *Government Gazette*<sup>\*</sup>, are further altered—

lished in the *Government Gazette*\*, are further altered— (a) by the excision from the Outer Harbour of all that portion of land

This notice may be cited as the Fremantle Port Authority Notice 1985.

- referred to in Schedule A;(b) by the excision from the Outer Harbour of all that portion of reclaimed land referred to in Schedule B; and
- (c) by redescribing the boundaries of the Inner Harbour in accordance with Schedule C.

#### Schedule A.

All that portion of land delineated and shown bordered in red on Lands and Surveys Miscellaneous Diagram Number 105.

Lands and Surveys Public Plan: Perth 2 000 06.13.

#### Schedule B.

All that portion of reclaimed land delineated and shown bordered in red on Lands and Surveys Miscellaneous Plan Number 1527.

Lands and Surveys Public Plans: Perth 2 000 06.13; Perth 2 000 06.14; Perth 2 000 16.15.

#### Schedule C.

All that portion of land and harbour bed as surveyed and shown bordered in red on Lands and Surveys Original Plan Number 16390. Lands and Surveys Public Plans: Perth 2 000 06.13 to 06.16; Perth 2 000 07.14 to 07.17.

> By His Excellency's Command, D. G. BLIGHT, Clerk of the Council.

\*Notices published 26/8/1932, 26/8/38, 24/1/41, 2/10/42, 7/1/43, 23/2/45, 8/3/46, 17/6/49, 20/3/53, 27/8/54, 25/11/60, 12/5/61, 29/6/62, 7/5/65, 23/1/70, 8/4/71 and 9/12/77.

# TRANSPORT CO-ORDINATION ACT 1966. INTERPRETATION ACT 1984.

### TRANSPORT CO-ORDINATION REGULATIONS 1985.

#### MADE by His Excellency the Governor in Executive Council.

Citation.	1. These regulations may be cited as the "Transport Co-ordination Regulations 1985".
Commence-	2. These regulations shall come into operation on 1 January 1986.
ment. Interpretation.	<ol> <li>In these regulations, unless the context otherwise requires—         "common seal" means the common seal of the Minister referred to in         regulation 4;         "Form" means a form in Schedule 2.</li> </ol>
Common seal.	<ol> <li>(1) The common seal of the Minister shall be in the form of 2 concentric circles containing the corporate name of the Minister.</li> <li>(2) The common seal shall be kept in the custody of the Director General.</li> <li>(3) The common seal shall not be affixed to any document except on the direction of the Minister.</li> <li>(4) The affixing of the common seal shall be attested by the signature of the Minister and the Director General or the Deputy Director General.</li> <li>(5) For the purposes of subregulation (4) the signatures of the Minister and the Director General may be facsimile signatures.</li> </ol>
Forms.	5. An applicant for a licence shall provide such particulars as are required by a Form and the Director General may require an applicant to provide such other information in support of the application as the Director General considers necessary.

Application for permits and temporary licences.

6. An application for a permit or temporary licence shall be made as far as is practicable at least 24 hours before the time it is intended to operate the vehicle in respect of which the permit or temporary licence is sought.

Fees and returns. 7. (1) The fees payable in respect of a licence shall be paid-

- (a) where the fee is a fee determined under section 21 (1) (a) (i) or (aa) (i) of the Act within 7 days after the last day of each month of the term of the licence;
- (b) where the fee is a fee determined under section 21 (1) (a) (ii), (aa) (ii)(b) or (c) on the issue of the licence.

(2) Where the fee payable in respect of a licence is a fee determined under section 21 (1) (a) (i) or (aa) (i) the licensee shall forward a return in the form of Form 3 or 9 as the case requires in respect of the last preceding month together with the fee.

(3) Where the fee payable is a fee payable in respect of a permit or temporary licence the fee shall accompany the application for the licence.

Number plates.

8. (1) A person who is the holder of an omnibus licence shall place on the omnibus a plate containing distinguishing letters and numerals issued by the Director General in respect of the omnibus being operated under the licence.

(2) The plate referred to in subregulation (1) remains the property of the Minister and shall be returned to the Department whenever the omnibus ceases to be licensed under the Act.

(3) Where a plate is issued in respect of a vehicle under subregulation (1), the plate shall not be placed on any vehicle other than the vehicle in respect of which the plate is issued.

(4) A plate issued under this regulation shall be kept in good condition and so that the numbers and letters on the plate are clearly distinguishable.

(5) Where a plate issued under this regulation becomes so damaged that the numbers or letters cannot be easily distinguished the person who has custody of the vehicle shall return the plates to the Department.

(6) Where the plate issued under this regulation in respect of a vehicle has been lost, damaged or destroyed the licensee shall obtain a replacement plate for the vehicle in question.

Appeals.

9. An appeal under section 57 of the Act shall be lodged within 14 days after the notification of the decision is received.

Weights of vehicles.  $10.\,$  The weight of any goods carried on a vehicle may be determined on any basis set out in the Vehicle Standards Regulations 1977 as amended from time to time.

11. A form numbered in column 1 of Schedule 1 is the form for the purpose specified in column 2 of that Schedule opposite and corresponding to that numbered form.

#### Schedule 1.

Column 1	Column 2
Form 1	Application for an omnibus licence.
Form 2	Omnibus licence.
Form 3	Omnibus statistical return and statement of gross earnings.
Form 4	Application for a commercial goods licence.
Form 5	Commercial goods vehicle licence.
Form 6	Application for renewal of commercial goods vehicle licence.
Form 7	Application for an aircraft licence.
Form 8	Aircraft licence.
Form 9	Statement of gross earnings of aircraft.
Form 10	Application for licence to engage in coasting trade.
Form 11	Licence to engage in coasting trade.
Form 12	Application for renewal of licence to engage in coasting trade.
Form 13	Application for a temporary licence or permit
Form 14	Temporary licence or permit
Form 15	Application for permit to engage in the coasting trade.
Form 16	Permit to engage in the coasting trade.
Form 17	Application for transfer of licence other than an omnibus licence.
Form 18	Application for transfer of omnibus licence.
Form 19	Transfer of licence.
Form 20	Notice of appeal against revocation or suspension of licence.
Form 21	Election not to appear at a hearing (section 56A).
Form 22	Notice relating to prior convictions (section 56B).
Form 23	Search warrant (section 49).

Wajahta

Forms.

# Schedule 2.

# Forms.

# Western Australia.

# TRANSPORT CO-ORDINATION ACT 1966.

# TRANSPORT CO-ORDINATION REGULATIONS 1985.

# APPLICATION FOR AN OMNIBUS LICENCE.

Form 1

# To the DIRECTOR GENERAL OF TRANSPORT:

I/WE [full name] ......hereby make application for an Omnibus Licence, under the provisions of the Transport Co-ordination Act, in respect of the vehicle described hereunder and submit answers to the following questions in connection with the service proposed to be conducted:----

Description of Omnibus.

Make and Model	Registration Number	Year of Manufacture	Passenger Seating Capa	city	Chassis Number	Star Rating	3rd Party Class
Nature of Propos	ed Operation [Ple	ase tick as approp	riate]			Use Only e Fee	
<ul> <li>Full and Half day Tours</li> <li>Extended Tours</li> <li>Group Package Tours</li> <li>Safari Camping Tours</li> <li>Regular Passenger Service</li> </ul>				Rat Ter	sis e m ount \$	 No Date	<u>Receipt</u>

1. Proposed date of commencement of operation.

2. In the case of tours and Regular Passenger Service

)

)

2-(1) Route

2-(2) Timetable ) Full details required—attach schedule

2-(3) Fares

PLEASE SEE OTHER SIDE

### QUESTIONS—continued

nder such	3.	Do you propose to employ any person to drive the vehicle?
s Licence ur renewal of s	4.	If answer to Question 3 is in the affirmative, state the name of the Industrial Award under which wages will be paid
olds an Omnibu in effect, for a	5.	Names and addresses of persons to whom reference can be made as to your character and financial standing.
is 5 to 7 need not be answered if applicant already holds an Omnibus Licence under isport Co-ordination Act 1966, and this application is, in effect, for a renewal of such		What other passenger transport facilities are there on or near the route over which you propose to operate?
Questions 5 to the Transport ( licence.		herein and that the information contained herein is true and correct in every particular. Signature of Applicant(s) Private Address
		Business Address or Registered OfficePhone No

NOTE: Current Licences for the vehicle under the Road Traffic Act should be submitted with this application. They will be returned after perusal.

# Western Australia. TRANSPORT CO-ORDINATION ACT 1966. TRANSPORT CO-ORDINATION REGULATIONS 1985. OMNIBUS LICENCE.

This licence shall authorize

Form 2

(hereinafter called the licensee) subject to the provisions of the Transport Co-ordination Act 1966, and the regulations made from time to time thereunder, and to the conditions (if any) endorsed hereon to operate the said vehicle on the route or routes described hereon until the day of 19 .

DESCRIPTION OF	VEHICLES AN	<b>VD FEES</b>	PAYABLE.
----------------	-------------	----------------	----------

Make and Type	Plate No.	Year	Star Rating	Max:Pass: Seating	\$ c
		r			

ISSUED with the authority of the MINISTER FOR TRANSPORT and effective on and from the day of 19  $\,$ 

Form 3. OMNIBUS STATISTICAL RETURN AND STATEMENT OF GROSS EARNINGS.

			 MONT	гн		YEAI	R	
Name of License	ee				19			
					-			
								I

	LICENCE NO.	ROUTE NO.	TRIPS	PASS. CARRIED	TOTAL SEATS AVAILABLE	KM. TRAVELLED	GROSS REVENUE \$	REV. FOR ASSESS. OF LIC, FEES	
--	----------------	--------------	-------	------------------	-----------------------------	------------------	------------------------	-------------------------------------	--

1. TOURS: HALF-DAY, FULL-DAY, EXTENDED, SAFARI.

-			1 1 1	1 1 1 1	
		1 1 1			
1 1 1 1					
1 1 2 1				1 = 1	
	111	1.1.1			
		1 1 1			
· · · · ·					
				Li i i i	

### 2. REGULAR TIMETABLED SERVICES

				1 1 1	F 1 1		
1							
<u> </u>	4 1	1 1	<u> </u>	1			
						_ [ ] I	
1							 
<u></u>				1 1 1		3 1 1	
<u> </u>	1 1	1 1	<u> </u>			111	
	L						

3. CHARTER TRIPS

|--|--|--|

### 4. TRIPS UNDER TEMPORARY LICENCE/PERMITS

	ı		1	ı		1	L		ı	1			1	1	1		1	1	ı	1	1	
															L							

Please place CROS	SS in BOX	REVENUE FOR ASSESS. OF LICENCE FEES \$	RATE %	LICENCE FEES PAYABLE \$
	TOURS			
AMOUNT OF GROSS EARNINGS	R.P.T.			
FROM—	OTHER			
	TOTAL			

I certify that the above information is true and correct in every particular.

Form 4.

### APPLICATION FOR A COMMERCIAL GOODS VEHICLE LICENCE. NOTE—THIS FORM NOT TO BE USED FOR RENEWAL OF LICENCE

PLEASE TICK WHETHER-
New application
Replacement vehicle
Additional vehicle

To the DIRECTOR GENERAL OF TRANSPORT: I/WE (full name)

hereby make application, under the provisions of the Transport Co-ordination Act 1966—as amended for a Commercial Goods Vehicle Licence to operate the vehicle(s) described hereunder in accordance with the particulars set out herein.

PARTICULARS	OF VEHICLES	FO	R OFFICE USE ONL	Y	
	WEIGHTS	Annual	Temporary	тот	AL
	Unladen (Tare) kg				
Make	Maximum Load kg	Rate:	Rate:		
*Туре	EXTRA load authorised by:	From	From		
Reg. No	Overload Permit kg	То	То		
	Gross Weight kg	Fee	Fee		
	Unladen (Tare) kg	n-to-	Dette		
Make		1	Rate:		
*Туре	-	From	From		
Reg. No	Overload Permit kg	То	То		
	Gross Weight kg	Fee	Fee		
	Unladen (Tare)kg				
Make	Maximum Load kg	Rate:	Rate:		
*Туре	EXTRA load authorised by:	From	From		
Reg. No	Overload Permit kg	То	То		
	Gross Weight kg	Fee	Fee		
*TYPE: State TT (Tabletop) TLR (Trailer)	Rec. No		\$	_	
ST (Semi-Trailer)	Amount	···· Add—Debit Bro	ught Forward		
TANK (Tanker) UTE (Utility)	Licence No		Brought Forward		
S/WGN (Station Wagon) CAR (Motor Car)	Date Paid	Final Total	\$		

(Continued on back)

.....

equired for both forward and return urneys)				
. Type of Transport to be conducted.	A 🗍	в	с	α
Place "x" in the appropriate square).	Conduct of a Regular Public Transport Service	Specific Ha Contrac	ulage General Hire ts or Reward	Carriage of Own Goods
. Purpose for which goods carried are to be sed. (State also if intended for sale by any- ne)				
		······		
. Frequency of Operation. (If regular Public 'ransport Service, attach proposed time able)			6. Proposed date of (	Commencement
7. Reasons why existing transport facilities road, rail, sea or air) cannot cater ad- equately for the transport proposed in this application. (Required only in case of appli- cation for a New Licence)				
				· · · · · · · · · · · · · · · · · · ·
Any further information in support of his application.				
his application				
his application				
his application.  I/WE HEREBY DECLARE THAT—	(s) described in this appl			
his application.  I/WE HEREBY DECLARE THAT— (a) I am/we are the Owner(s) of the vehicle (b) The information contained in this app	(s) described in this appl dication and the attach			
his application.  I/WE HEREBY DECLARE THAT— (a) I am/we are the Owner(s) of the vehicled (b) The information contained in this app particular.	(s) described in this appl lication and the attach			
his application.  I/WE HEREBY DECLARE THAT— (a) I am/we are the Owner(s) of the vehiclet (b) The information contained in this app particular. Signature of Owner Occupation of Owner Place of Business	(s) described in this appl	cation. nents (if any	r) hereto are true and	
his application	(s) described in this appl blication and the attach	cation. nents (if any	<pre>/) hereto are true and</pre>	
his application.  I/WE HEREBY DECLARE THAT— (a) I am/we are the Owner(s) of the vehiclet (b) The information contained in this app particular. Signature of Owner Occupation of Owner Place of Business	(s) described in this appl blication and the attach	cation. nents (if any	<pre>/) hereto are true and</pre>	

IF AN APPLICATION FOR A REPLACEMENT OR ADDITIONAL VEHICLE, PLEASE FORWARD CURRENT COM-MERCIAL GOODS VEHICLE LICENCE IN ADDITION TO ABOVE

#### COMMERCIAL GOODS VEHICLE LICENCE.

Form 5. Licence No.

Licensee No.

This licence shall authorize

(hereinafter called the licensee) subject to the provisions of the Transport Co-ordination Act 1966, and the regulations made from time to time thereunder, and to the conditions (if any) endorsed hereon to operate the said vehicles on the route or routes described hereon until the day of 19 .

### DESCRIPTION OF VEHICLES AND FEES PAYABLE

Make and Type	Plate No	Max Load kg	Gross Weight kg	\$ c
RATE			TOTAL	

ISSUED with the authority of the MINISTER FOR TRANSPORT and effective on and from the day of 19 .

# Western Australia. TRANSPORT CO-ORDINATION ACT 1966. TRANSPORT CO-ORDINATION REGULATIONS 1985.

#### Form 6. APPLICATION FOR RENEWAL OF A COMMERCIAL GOODS VEHICLE LICENCE.

Γ		

L

1	I/WE hereby make application, under the provisions of the Transport Co-ordination Act 1966 for a Commercial Goods Vehicle Licence to operate the vehicle(s) described hereunder.
	LICENCE EXPIRES

on the.....day of.....19.....

RENEWAL OF EXISTING LICENCE:

Make and Type	Road Traffic Act Plate No.	Max. Load (kg)	Gross Weight (kg)	TOTAL \$ C
If renewal of your licence for the above ve- bicles is required, please sign and date form				

below, and return to this office with fees of:--

PLEASE CROSS OUT VEHICLE(S) NO LONGER REQUIRED

FIRST AND FINAL NOTICE

THIS LICENCE MUST BE RENEWED BY EXPIRY DATE. OTHERWISE OPER-ATION OF THE VEHICLE(S) AFTER SUCH DATE WILL RESULT IN LEGAL ACTION BEING TAKEN FOR BREACHES OF THE TRANSPORT CO-ORDINATION ACT 1966.

NOTE-Requests for amendments to be shown on reverse of this form.

Date of Application .....

I/WE HEREBY DECLARE THAT-

(a) I am/we are the Owner(s) of the vehicle(s) described in this application.

(b) The information contained in this application and the attachments (if any) hereto are true and correct in every particular.

Signature of Owner	
Occupation of Owner	
Place of Business	
	Tel. No
Private Address (if any)	

### ADDITIONAL/REPLACEMENT VEHICLE/S:

Make and Type	Road Traffic Act	Max. G Load W	Max. Load	Gross Weight (kg)	FOI	R OFFICI	E USE ON	LY
	Plate No.	(kg)	(kg)	Months	Rate	TO	TAL	
	-							
	1	1	L					
						L		

# AMENDMENTS TO ROUTE AND/OR GOODS

I. Proposed Route or area of operation		
2. Nature of goods to be carried (Details required for both forward and return journeys).		
		••••••
3. Purpose for which goods carried are to be used. (State also if intended for sale by any-		
one.)		
4. Frequency of Operation. (If regular Public Transport Service, attach proposed time- table.)		5. Proposed date of Commencement.
6. Freight Rates to be charged in case of Regular Public Transport Service or General Hire. (If space inadequate attach separate statement.)	•••••	
7. Reasons why existing transport facilities (road, rail, sea or air) cannot cater ad- equately for the transport proposed in this application.		
8. Any further information in support of this application.		
	••••••	••••••

Form 7.

# APPLICATION FOR AN AIRCRAFT LICENCE.

To the DIRECTOR GENERAL OF TRANSPORT:

I/WE (full name) ...... hereby make application, under the provisions of the Transport Co-ordination Act 1966, for an Aircraft Licence to operate the aircraft described hereunder in accordance with the particulars set out herein.

DESCRIPTION OF AIRCRAFT			FOR OFFICE USE ONLY					
Make and Model	Identification Letters	No. of Engines	Passenger Capacity	Maximum Take-Off Weight	Licence Fees payable before issue of Licence			
				kg.	Rate	Period	\$	с
						_		
							-	
LICENCE FEES	Date		lec. No.	Amount		1		
Basis Rate						\$		

NATURE OF PROPOSED OPERATION (Place "X" in appropriate square(s)— (A) Regular (B) Charter (C) Business Purposes Airline Flights (D) other than (A) or (B) (C)

(B) Unarter	(C) Dusiness rurposes
Flights	other than (A) or (B)

Proposed date of commencement of operation ..

A. In the case of a REGULAR PUBLIC SERVICE—

(1) Proposed timetables are as appended hereto (Attach Timetables)
(2) Schedule of Fares and Freight rates proposed to be charged is appended hereto (Attach Schedule)
(3) Route (Attach Schedule if necessary)

B. In the case of CHARTER FLIGHTS—

(2) Content of the second s

In the case of CHARTER FLIGHTS—
<ol><li>The places or areas to be served are</li></ol>

.....

..... \_\_\_\_\_ ..... . . . . . . . . . . . .

(Continued on back)

.....

### APPLICATION FOR AIRCRAFT LICENCE-CONTINUED

(2)	1 ne charter	rates to	be charged	are—

C.	In tl	he case of OTHER BUSINESS PURPOSES—
	(1)	Place or area of operation will be:-
		-
	(9)	Nature of loading to be carried is:
	(2)	
	(0)	
	(3)	Goods carried will be used for the following purposes:—
	(4)	Reasons why regular air or other transport services cannot be used for such transport are:—

### I/WE HEREBY DECLARE that-

(a) I am/We are the owner(s) of the aircraft described in this application;(b) the information contained in this application and in the attachments hereto is true and correct in every particular.

Signature
Occupation
Address

# OPERATIONS REQUIRING A LICENCE-

Except where the above mentioned exemptions apply, a licence is required in respect of every aircraft which is used to carry passengers or goods for hire or for any consideration, or in the course of or in connection with any trade or business whatever.

> Western Australia. TRANSPORT CO-ORDINATION ACT 1966.

### TRANSPORT CO-ORDINATION REGULATIONS 1985.

Form 8.

#### AIRCRAFT LICENCE.

Licence No. Licensee No.

This licence shall authorize

(hereinafter called the licensee) subject to the provisions of the Transport Co-ordination Act 1966, and the regulations made from time to time thereunder, and to the conditions (if any) endorsed hereon to operate the said aircraft on the route or routes described hereon until the day of 19

DESCRIPTION OF AIRCRAFT AND FEES PAYABLE

Make and Type	Identification No.	No. of Engines	Max Take-off Weight kg	\$ c
RATE			TOTAL	

RATE

ISSUED with the authority of the MINISTER FOR TRANSPORT and effective on and from day of 19 the

STATEMENT OF GROSS EARNINGS OF AIRCRAFT FOR MONTH(S) OF
Name of Licensee

Form 9. 19

Address Freight Carried Inc. Mails No. of Passengers. Licence Fee TYPE OF OPERATION Gross Earnings Rate Amount \$ с \$ kg с Regular Airline Service-Authorised by Licence No.... Authorised by Licence No...... Authorised by Licence No.... Charter Flights-Authorised by Licence No..... TOTALS.....

To the

Director General of Transport

I/WE CERTIFY that the above information is true and correct in every particular.

FOR OFFICE USE ONLY

Rec. No.	Amount	Date Paid	
			Signature of License
			Date

# Western Australia. TRANSPORT CO-ORDINATION ACT 1966. TRANSPORT CO-ORDINATION REGULATIONS 1985.

Form 10.

APPLICATION FOR A LICENCE TO ENGAGE IN THE COASTING TRADE. To the DIRECTOR GENERAL OF TRANSPORT:

I/WE (name of applicant)
of (address)
Designation
(State whether Owner, Master, Charterer or Agent of Ship)
of the undermentioned ship HEREBY MAKE APPLICATION FOR A LICENCE for such

### PARTICULARS OF SHIP

Name of Ship..... Port of Registry.....

Name of Registered Owner and Master .....

Official Number.....

Reasons why the cargo described herein, or any portion of it, cannot be forwarded by a ship which is licensed, or deemed to be licensed, under the Transport Co-ordination Act 1966.

\*Strike out if not applicable.

(Reverse of Form No. 10) Application for a Licence to engage in the Coasting Trade—continued				
Ports of Call		Consignors and Consignees	Names of parties to, period of, any contra for the carriage of	

	of Cargo	and Consignees	period of, any contract for the carriage of cargo, and purpose (if known) for which the cargo is to be used
Port of Loading—		Consignor—	
Port of Discharge		Consignee—	
			·····

I/WE HEREBY DECLARE that the information contained in this application and the attachments (if any) hereto is, to the best of my/our knowledge and belief, true and correct in every particular.

### Western Australia.

### TRANSPORT CO-ORDINATION ACT 1966.

# TRANSPORT CO-ORDINATION REGULATIONS 1985.

Form 11.	
S. 47B.	

and

### LICENCE TO ENGAGE IN THE COASTING TRADE.

WHEREAS	(Name)
of	(Address)
	9 Ship
(Designation)	
registered at the Port of	has applied for a LICENCE to engage in the

and to carry passengers also between the ports of.....

# DESCRIPTION OF CARGO

Ports of Call	Description of Cargo	Consignors and Consignees
Port of Loading—		Consignor—
Port of Discharge—		Consignee—

#### LICENCE FEE:

\$.....

Receipt No.—

Date of Payment—

.....

\*Strike out if not applicable.

Form 12.

#### APPLICATION FOR RENEWAL OF LICENCE TO ENGAGE IN THE COASTING TRADE.

To the DIRECTOR GENERAL OF TRANSPORT:

I/WE (name of applicant) .....

of (address) ..... Designation .....

(State whether Owner, Master, Charterer or Agent of ship)

of the undermentioned ship hereby make application for the renewal of the licence dated the Period of renewal applied for .....

#### PARTICULARS OF SHIP

Name of Ship	Port of Registry	
Name of Registered Owner	Official Number	

Western Australia.

TRANSPORT CO-ORDINATION ACT 1966. TRANSPORT CO-ORDINATION REGULATIONS 1985. No. .....

Telephone application No. issued (if any)

APPLICATION FOR PERMIT/TEMPORARY LICENCE.

Form 13. S.41(2).

To the DIRECTOR GENERAL OF TRANSPORT:

I (Name)...... hereby make application for a Permit (or Temporary Licence) under the provisions of the Transport Co-ordination Act 1966 to operate the undermentioned vehicle in accordance with the particulars set out hereon.

PARTICULARS OF THE JOURNEY (OR JOURNEYS):- JOURNEY 1.	-	PARTICULARS	S OF THE VEHI	CLE:	
From		Address of Owne	er	······Postc	ode
p.m.				••	
PARTICULARS OF THE JOURNEY (OR JOURNEYS):- JOURNEY 2.	_	Road Traffic Act Identification Plates///			
From					
То					
Via	1				
Departurea.m	19		e Mover Owner (i		
Period for which Permit/Temporary Licence required (if ap	plicable)				
From	To .		a	.m .m.	19
Goods (or Passengers*)-Each Item of Goods (or Name or	Party*)	to be specified	Weight or No.	Rate	Fee
			······	·····	
	••••••				
			TOTA	L FEES	
*Charge for use or hire of the vehicle for above transport\$					·····
REASONS why existing transport services cannot be used:-					
(*OMNIBUS APPLICATIONS ONLY)					
FOR OFFICE USE ONLY					
Rec. No Amount Date	true propo the p	REBY CERTIFY and correct in e used to be used i rovisions of the F to time.	that the inform every particular, s correctly licens toad Traffic Act	ation set ou and that sed in accor 1974, as am	it hereon is the vehicle dance with ended from
Permit No Expires		of Application bation of Applicar			

Address of Applicant ......

Form 14.

# PERMIT/TEMPORARY LICENCE.

THIS PERMIT (or TEMPORARY LICENCE) authorises the undermentioned vehicle owner to operate the vehicle described hereon, in accordance with the following particulars, subject to the conditions (if any) endorsed hereon.

	1	Name of Owner Name of prime co Address	ntractor (if ap	oplicable)	
· · · · · · · · · · · · · · · · · · ·		Prim	e Mover Own	er (if applical	ole)
PARTICULARS OF THE JOURNEY (OR JOURNEYS):- JOURNEY 1.	PARTI	CULARS OF TH	E VEHICLE		
From To Via Departure	Type of No. of J	f Vehicle Vehicle Axles Fraffic Act Iden			
PARTICULARS OF THE JOURNEY (OR JOURNEYS): JOURNEY 2.					
From To Via Departure					
p.m. Period for which Permit/Temporary Licence granted (if app From	  licable) To	a.m p.m			
LOADING	······	Weight or No.	Kilometres	Rate	Fee
NOTE-SPECIAL CONDITIONS BELOW ARE/ARE		LICABLE	TOTAL FE	LES DUE \$	
Issued with the authority of the Minister for Transport				alance trans: To/From Cr	
Authorised Officer	Date		\$		

N.B.—This Permit is not transferable under any circumstances.

Form 15.

# APPLICATION FOR A PERMIT TO ENGAGE IN THE COASTING TRADE.

To the—

Director General of Transport:

/WE (name of applicant)
of (address)
Designation

(State whether Owner, Master, Charterer or Agent of Ship) of the undermentioned ship HEREBY MAKE APPLICATION FOR A PERMIT for such ship to carry the cargo described on the back hereof between the Ports specified in accordance with the proposed dates set out, and to carry passengers<sup>†</sup> also between the Ports of.....

PARTICULA Name of Ship	
Name of Registered Owner Master	Official Number
PURPOSE FOR WHICH CARGO IS TO BE USED*	REASONS WHY CARGO CANNOT BE FORWARDED
	BY A SHIP WHICH IS LICENSED, OR IS DEEMED TO BE LICENSED, UNDER THE ABOVE ACT*

† Strike out if not applicable.

\* If these particulars are not known to the applicant, write "unknown" but the supply of the information, if available, will expedite determination of the application.

(CONTINUED ON BACK)

PARTICULARS OF VC	YAGE	PARTICULARS OF CARGO			
Port at which cargo is to be loaded—	Proposed date of Sailing	Description	Quantity	Name of Consignor—	
Port at which cargo is to be discharged—	Proposed date of discharge			Name of Consignee—	
Port at which cargo is to be loaded—	Proposed date of Sailing	Description	Quantity	Name of Consignor—	
Port at which cargo is to be discharged—	Proposed date of discharge	······································		Name of Consignee—	
Port at which cargo is to be loaded—	Proposed date of sailing	Description	Quantity	Name of Consignee—	
Port at which cargo is to be discharged—;	Proposed date of discharge	· · · · · · · · · · · · · · · · · · ·		Name of Consignor	
Port at which cargo is to be loaded—	Proposed date of sailing	Description	Quantity	Name of Consignee—	
Port at which cargo is to be discharged—	Proposed date of discharge			Name of Consignor—	

APPLICATION FOR A PERMIT TO ENGAGE IN THE COASTING TRADE—Continued

Signature of Applicant

4851

20 December 1985.]

GOVERNMENT GAZETTE, W.A.

			Form 16
PERMIT I	O ENGAGE	IN THE CO.	ASTING TRADE.
WHEREAS		••••••	(Name
of			(Address
			(Name of Ship)
PERMIT to engage in the Coa the undermentioned cargo to a	asting Trade, nd from the I	authority is Ports specified	hereby granted for such ship to carr d.
			ge on or about ge on or about
			Consigned—

# Western Australia. TRANSPORT CO-ORDINATION ACT 1966. TRANSPORT CO-ORDINATION REGULATIONS 1985.

Form 17.

# APPLICATION FOR TRANSFER OF LICENCE OTHER THAN AN OMNIBUS LICENCE.

For
(state whether "Commercial Goods vehicle" Licence or "Aircraft" Licence.
Date:
To the DIRECTOR GENERAL OF TRANSPORT:
I, (transferee)
Occupation
of (Address)
hereby apply for the transfer to me of "Commercial Goods Vehicle" Licence No
OR
"Aircraft" Licence No
held by (transferor)
Signature of Transferee
Date
Telephone No
The public vehicle in respect of which the abovementioned licence has been issued has been disposed of to (transferee)
and I agree to the licence being transferred to him.
Signature of Transferor
Date
Telephone No

# Western Australia. TRANSPORT CO-ORDINATION ACT 1966. TRANSPORT CO-ORDINATION REGULATIONS 1985 APPLICATION FOR TRANSFER OF AN OMNIBUS LICENCE.

Form 18. S. 30.
To the DIRECTOR GENERAL OF TRANSPORT:
I (transferee)
Occupation
of (Address)
hereby apply for the transfer to me of Omnibus Licence No held by (transferor)
I certify that no monies or other consideration by way of premium, or otherwise has been paid, or is to be paid, for the transfer of this licence, as per Section 30 (2) of the Transport Co-ordination Act 1966.
Signature of Transferee

10 Telephone No

Date		19		Telephone No						
The omnibus	in respect	of which	the	abovementioned	licence	has	been	issued	has	been
and I agree to										
Date	19	Sign	atur	e of Transferor						

Western Australia. TRANSPORT CO-ORDINATION ACT 1966. TRANSPORT CO-ORDINATION REGULATIONS 1985.

Form	19.
S.	30.

# TRANSFER OF LICENCE.

Date of issue.....19....

Application having been made by-(Transferee) ..... (Occupation)..... (Address) ..... for the transfer to him of Omnibus/Commercial Goods Vehicle/Aircraft Licence No. ..... issued to ..... (who has agreed to such transfer), the Licence is hereby transferred accordingly and hence-forth the transferee shall be the licensee and, as such, shall comply in all respects with the terms and conditions of the licence. Issued with the authority of the Minister for Transport

.....Authorised Officer

# Western Australia. TRANSPORT CO-ORDINATION ACT 1966. TRANSPORT CO-ORDINATION REGULATIONS 1985.

Form 20. S.57.

# NOTICE OF APPEAL AGAINST REVOCATION OR SUSPENSION OF LICENCE.

To the MINISTER FOR TRANSPORT:

Маке			
Туре			
Engine No			
Notification of	such Revocation	(or Suspension) was	received by me
on	and the grounds	on which I intend to appeal	are as follows—
Dated the	day of	19	
Signature of Appell	ant		
Full Name of Appel	lant		
Occupation			
Address			

Form 21.

#### Western Australia.

#### TRANSPORT CO-ORDINATION ACT 1966.

#### TRANSPORT CO-ORDINATION REGULATIONS 1985.

# PART 1.

NOTICE TO DEFENDANT RELATING TO ELECTING TO APPEAR OR NOT TO APPEAR AT A HEARING.

То
(Defendant)
of
(Address)
Charge/Reference
Date of Hearing
Court

1. THIS IS TO ADVISE you that under section 56A of the Transport Co-ordination Act 1966, you may by an election in writing in the prescribed form (copies of which are attached to this notice) elect to appear or not to appear on the hearing of the complaint referred to in the summons which this notice accompanies.

2. If you wish to make an election please complete the copies of the form of election accompanying this notice so as to indicate either that you will appear at the hearing of the complaint contained in the summons or that you will not appear at the hearing.

3. For an election to be properly made under the Act one copy of the form of election should be delivered by post or otherwise to the clerk of petty sessions at the place appointed in the summons for the hearing and one copy should be delivered by post or otherwise to the complainant whose address is .....

so as to reach each addressee not later than 21 days before the time appointed in the summons for the hearing of the complainant.

-----

4. If you DO NOT APPEAR, whether you elect to do so or not, the court of petty sessions hearing the complaint may under the alternative procedure provided for in the Act proceed—

- (a) to hear and determine the complaint in your absence;
- (b) to permit the affidavits accompanying the summons and this notice to be tendered in evidence; and
- (c) to determine the complaint on such particulars in the affidavits in support of the matters alleged in the complaints as would, under the laws of evidence apart from section 56A of the Transport Co-ordination Act 1966, be admissable if given orally before the Court, and not on any other particulars.

5. If you DO APPEAR at the hearing having elected not to appear or having made no election at all, the Court hearing the complaint is required, on the application of the complainant, to adjourn the hearing of the complaint for at least such time as is shown to the satisfaction of the Court to be necessary to enable the complainant to proceed otherwise than by the procedure referred to in paragraph 4 of this notice.

Complainant.

#### PART 2.

### ELECTION BY DEFENDANT

I,.....

of...... having been served with a summons at least 28 days before the date appointed in the summons for the hearing of a complaint of an offence under the Transport Co-ordination Act 1966, together with a notice that I may, under section 56A of the Act, elect to appear or not to appear at the court of petty sessions on the hearing of the complaint hereby NOTIFY you that I elect.—

PLEASE INDICATE THE SELECTION YOU ARE MAKING BY DELETING WHICH EVER DOES NOT APPLY.

—TO APPEAR AT THE HEARING. —NOT TO APPEAR AT THE HEARING.

(Signature of Defendant).

# PART 1.

Form 22. S:56B.

#### NOTICE RELATING TO ALLEGED PRIOR CONVICTIONS.

то

# (Defendant)

of.....(Address)

THIS IS TO ADVISE you that if-

(a) you do not appear on the hearing of the complaint referred to in the summons with which this notice is served or delivered; and

(b) you are convicted of the offence alleged in that complaint,

the document set out below shall be admissible evidence under section 56B of the Transport Co-ordination Act 1966 that you were convicted of the offences alleged in the document and of the particulars relating to those convictions.

#### PART 2.

#### PARTICULARS OF ALLEGED PRIOR CONVICTIONS.

It is alleged that the defendant in this case has previously been convicted of certain offences particulars of which are as follows—

Date of Offence	Section	Charge Number	Date of Hearing	Fine

Complainant.

. . . . . . . . . . . .

# Western Australia. TRANSPORT CO-ORDINATION ACT 1966. TRANSPORT CO-ORDINATION REGULATIONS 1985.

Form 23.

#### SEARCH WARRANT.

CD<sup>2</sup>......a member of the Police Force of Western Australia. WHEREAS I, the undermentioned justice, being satisfied on oath by you that—

(a) there is reasonable cause to suspect that a vehicle, goods or documents concerned in an offence or suspected offence or attempt to commit an offence under the Transport Co-ordination Act 1966 may be found on the premises situate at EF<sup>3</sup>.....

(b) the issue of this warrant is reasonably required for the purpose referred to in subsection (1) of section 49 of the Transport Co-ordination Act 1966

or

J.P.

<sup>1</sup> Name of authorised person who satisfies the justice on oath as to (a) and (b).

<sup>3</sup> Address of premises.

<sup>4</sup> If not a member of the Police Force the name of this person must be set out in the warrant. Description of a person as an authorised person is not enough.

<sup>5</sup> If Police Officer no need to mention name of police officer.

(Delete 4 or 5 whichever does not apply.)

#### By His Excellency's Command,

D. G. BLIGHT, Clerk of the Council.

and

J.S.,

<sup>&</sup>lt;sup>2</sup> Name of member of Police Force.

# TRANSPORT CO-ORDINATION ACT 1966.

#### INTERPRETATION ACT 1984.

### TRANSPORT (COUNTRY TAXI-CAR) AMENDMENT REGULATIONS 1985.

MADE by His Excellency the Governor in Executive Council.

Citation and principal Regulations. (1) These regulations may be cited as the Transport (Country Taxi-car) Amendment Regulations 1985.

- (2) In these regulations the Transport (Country Taxi-car) Regulations 1982\* are referred to as the principal regulations.
  - 2. These regulations shall come into operation on 1 January 1986.
- Commencement. Regulation 4 amended.
- 3. Regulation 4 of the principal regulations is amended---
- (a) in the definition of "approved" by deleting "Commissioner" and substituting the following—
  - " Director General ";
  - (b) in the definition of "authorized officer" by deleting paragraph (a) and substituting the following paragraph—
    - " (a) an officer of the Department authorized in that behalf by the Director General; ";
  - (c) by deleting the definition of "the Act".
- 4. Regulation 6 of the principal regulations is repealed.

Regulation 6 repealed. Regualtion 35 amended. General amend-

ments.

subregulation (3).
6. (1) The provisions of the principal regulations specified in Schedule 1 to this regulation are amended by deleting "Commissioner" wherever occurring in those provisions and substituting in each case the following—

5. Regulation 35 of the principal regulations is amended by repealing

" Director General ".

(2) The provisions of the principal regulations specified in Schedule 2 to this regulation are amended by deleting "Commissioner" wherever occurring in those provisions and substituting in each case the following—

" Minister ".

#### Schedule 1.

#### "Commissioner" to "Director General".

10(1), 11(1)(a), 12, 13, 14, 16, 20, 21, 22, 23, 29, 32, 33, 34, 36, 37, Heading to Part VIII, 42, 43.

#### Schedule 2.

#### "Commissioner" to "Minister".

7, 8, 10(2), 11(1)(b), 11(2), 11(3), 15, 17, 18, 19, 44, 45, 46(1), 46(2).

#### By His Excellency's Command,

G. PEARCE, Clerk of the Council.

#### TRANSPORT CO-ORDINATION ACT 1966.

### INTERPRETATION ACT 1984.

#### TRANSPORT AMENDMENT REGULATIONS 1985.

#### MADE by His Excellency the Governor in Executive Council.

Citation and principal regu- lations.	<ol> <li>(1) These regulations may be cited as the Transport Amendment Regulations 1985.</li> <li>(2) In these regulations the Transport Regulations 1967* are referred to as the principal regulations.</li> </ol>
Commence-	2. These regulations shall come into operation on 1 January 1986.
ment. Regulation 1 amended.	3. Regulation 1 of the principal regulations is amended by deleting "Transport Regulations 1967" and substituting the following—
	" Transport (Petroleum Products Licensing) Regulations 1985 ".
Regulations 2 to 35C repealed.	4. The principal regulations are amended by repealing regulations 2 to $35C$ and the headings thereto.
Heading to Part IIIB deleted.	5. The principal regulations are amended by deleting the heading to Part IIIB.
Regulations 35E to 35L re-numbered.	6. The principal regulations are amended by re-numbering regulations 35E to 35L as regulations 2, 3, 4, 5, 6, 7, 8 and 9, respectively.

[ 1965.]	GOVERNMENT GAZETTE, W.A.
Regulation 35E	7. Regulation 35E of the principal regulations is amended in subregulation
amended.	<ul><li>(1)—</li><li>(a) by deleting "this Part" and substituting the following—</li></ul>
	"these regulations";
	(b) in the definition of "diesel fuel certificate" by deleting "35I" and substituting the following— " 6 ".
Regulation 35G	8. Regulation 35G of the principal regulations is amended—
amended.	<ul> <li>(a) in subregulation (1), by deleting "35H" in paragraph (c) and substituting the following—</li> <li>" 5 ";</li> </ul>
	<ul> <li>(b) in subregulation (3)—         <ul> <li>(i) by deleting "35J" in paragraph (a) and substituting the follow-ing—</li></ul></li></ul>
	(ii) by deleting "35K" in paragraph (b) and substituting the follow-
	ing " 8 ".
	0 Deviation $251$ of the network learning temperature is supervised in subseculation (2)
Regulation 35I amended.	9. Regulation 35I of the principal regulations is amended in subregulation (2) by deleting "Form No. 17A in the Schedule to these regulations" and substituting the following—
	" Form in the Schedule ".
Regulation 35L amended.	10. Regulation 35L of the principal regulations is amended in subregulation (2) by deleting "Form No. 17A in the Schedule to these regulations" and substituting the following—
	" the Form in the Schedule ".
Regulations 36 to 39A repealed.	11. The principal regulations are amended by repealing regulations 36 to 39A and the headings thereto.
Schedule amended.	<ul><li>12. The Schedule to the principal regulations is amended—</li><li>(a) by deleting Forms 1 to 17;</li></ul>
	(b) by deleting Form No. 17A and substituting the following Form—
	" FORM.
	WESTERN AUSTRALIA.
	Transport Co-ordination Act 1966.
	Transport (Petroleum Products Licensing) Regulations 1985.
	DIESEL FUEL CERTIFICATE.
	This is to certify that
	NAME:
	ADDRESS:
	is a person who requires diesel fuel for use otherwise than in propelling diesel engined road vehicles on roads. Issued with the authority of the Director General of Transport.
	Dated thisday of
	for DIRECTOR GENERAL FOR TRANSPORT ";
General amend- ment.	<ul> <li>(c) by deleting Forms 18, 19 and 20.</li> <li>13. The principal regulations referred to in the Schedule to these regulations are amended by deleting "Commissioner" wherever occurring and substituting in each case the following—</li> <li>" Director General "</li> </ul>
	Schedule.
	Regulation 35H, 35I, 35J, 35K, 35L.
	By His Excellency's Command,
	and and converting a community

Clerk of the Council.

\*Reprinted in the *Government Gazette* on 7 February 1978 at pp. 367-390.

### FISHERIES ACT 1905.

#### Notice No. 188.

Acting in exercise of the powers conferred by sections 9 and 11 of the Act I hereby prohibit the taking of all fish by any means of capture in Waroona Dam, including all streams, brooks and creeks which flow into Waroona Dam, from 1 May to 31 August in each and every year.

H. D. EVANS, Minister for Fisheries.

#### FISHERIES ACT 1905.

#### PART IIIB-Processing Licences.

F.D. 934/85.

The public is hereby notified that I have issued a permit to G. Tozer, P.O. Box 8, Wickham, to establish a processing establishment to process fish in pursuance of the provisions of section 35C of the Fisheries Act 1905 on board licensed fishing boat *Jess Lyn* registered number LFBPS10, subject to the following conditions:

That the processing establishment—

- 1. Shall comply with the requirements of the Fisheries Act 1905 and all Regulations, Orders in Council and Notices and Ministerial Directions issued thereunder.
- 2. Shall not be used for the processing of rock lobster.
- 3. Shall comply with the requirements of the Health Act 1911 (as amended).
- 4. Shall be registered as an export establishment pursuant to the provisions of the Export (Fish) Regulations made under the provisions of the Customs Act 1901 (as amended) and the Commercial (Trade Descriptions) Act 1905 (as amended) of the Parliament of the Commonwealth should it be used to process fish for export.
- 5. Shall not be used for the processing of marron (*Cherax tenuimanus*) unless a licence is held under section 39C of the Fisheries Act 1905.
- 6. Shall not be used for the processing of fish or crustacea caught by any other vessel.

In accordance with the provisions of section 35K, any person aggrieved by this decision, may within 14 days after publication of this notice, appeal against the decision or order by serving on the Minister for Fisheries a statement in writing on the grounds of their appeal.

> B. K. BOWEN, Director of Fisheries.

#### OYSTER FISHERIES ACT 1881. Fisheries Department, Perth, 28 November 1985.

FD 299/72.

NOTICE is hereby given that Messrs V. A. Greechan and G. B. Sibosado of Broome have applied for a Private Oyster Fisheries Licence in the Cygnet Bay area of King Sound. Any person who wishes to object to the application should notify me in writing and set out details of their objections.

B. K. BOWEN, Director of Fisheries.

#### FISHERIES ACT 1905.

#### Notice No. 208.

PURSUANT to the powers vested in me by virtue of section 17 of the Act, I hereby direct all Licensing Officers to impose the following conditions in respect of fishing boat licences—

1. A fishing boat shall be relicensed each year under the same name given it the previous year irrespective of whether there has been a change of ownership or of registration number. No boat shall be licensed if it has been given the same name as a previously licensed boat: provided that this shall not apply if the name of each such licensed vessel is given a distinguishing serial number or an additional distinguishing name.

- 2. (FD 742/73) A fishing boat, unless so authorized in writing by a Licensing Officer, in accordance with Fisheries Notice No. 162 shall not be used and a person shall not permit or suffer a boat to be used for the purpose of taking, transporting or storing Southern Bluefin Tuna (*Thunnus maccoyii*) in any Western Australian waters.
- 3. (FD 742/73) A fishing boat not authorized to take Southern Bluefin Tuna in accordance with Fisheries Notice No. 162 may with the prior approval in writing of a Licensing Officer be used to take up to five tonnes of Southern Bluefin Tuna by longlining or trolling during anyone year of the Southern Bluefin Tuna Fishery as defined in Fisheries Notice No. 162.
- 4. (FD 134/75) A fishing boat, unless so authorized in writing by the Director of Fisheries, shall not be used, and a person shall not permit or suffer a boat to be used during the period of 1 January to 30 September in each year, for the purpose of taking prawns by means of trawling in any waters of the Indian Ocean lying between Parkes Reef and Beadon Point, near Onslow, with a width seawards of two nautical miles from high water mark as delineated and shown bordered in red on Lands and Surveys Miscellaneous Plan 732.
- 5. (FD 374/78) A fishing boat, unless so authorized in writing by a Licensing Officer, shall not be used, and a person shall not permit or suffer a boat to be used, for the purpose of taking snapper (*Chrysophyrys unicolor*) by means of fish traps.
- 6. (FD 506/77) A fishing boat, unless so authorized in writing by a Licensing Officer, shall not be used, and a person shall not permit or suffer a boat to be used, for the purpose of taking, transporting or storing any Western Rock Lobster (*Panulirus cygnus*) in any water south of 34 degrees 24 minutes south latitude and west of Pt. D'Entrecasteaux.
- 7. (FD 1111/82) A fishing boat, unless so authorized in writing by a Licensing Officer, shall not be used, and a person shall not permit or suffer a boat to be used for the purpose of taking scallops (*Amusium* balloti) in the waters of the Indian Ocean and Shark Bay below high water mark lying between the parallels of 23 degrees and 27 degrees of south latitude and east of 112 degrees 50 minutes of east longitude.
- 8. (FD 5/49) A fishing boat, unless so authorized in writing by a Licensing Officer, shall not be used, and a person shall not permit or suffer a boat to set a net known as a herring trap in any Western Australian waters.
- 9. (FD 598/83) A fishing boat, unless so authorized in writing by a Licensing Officer, shall not be used, and a person shall not permit or suffer a boat to operate a trawl net in Western Australian waters enclosed by a line commencing 800 metres west of the high water mark at Becher Point and extending generally southerly parallel to the high water mark to a point 800 metres west of the intersection of the southern boundary of Reserve No. 26469 with the high water mark: thence in a generally southwesterly direction in a line tangential to a circle 1 600 metres radius from the northern end of the western groyne at the mouth of the Channel Entrance to the Peel Inlet at Mandurah; thence anti clockwise around that circle to a point due west from the high water mark at Robert Point; thence west along that line to longitude 115 degrees 40 minutes east; thence north along that longitude to a point due west of Becher Point; thence east to the starting point.
- 10. (FD 576/84) A fishing boat, unless so authorized in writing by a Licensing Officer, shall not be used, and a person shall not permit a boat to be used for the purpose of taking scallops (*Amusium balloti*) in the Western Australian waters of the Abrolhos Islands.
- 11. (FD 491/75) A fishing boat, unless so authorized in writing by a Licensing Officer shall not be used, and a person shall not permit or suffer a boat to be used for the purpose of taking prawns by the method known as beam tide trawling in Western Australian waters within a radius of 800 metres from the northern end of the western groyne at the mouth of the Peel Inlet.

- 12. (FD 13/31) A fishing boat, unless so authorized in writing by a Licensing Officer, shall not be used, and a person shall not permit or suffer a boat to be used, to take any species of fish by means of bottom trawling during the months of January, November and December in any year in any Western Australian waters lying between latitudes 26 degrees 30 minutes south and 34 degrees 24 minutes south with the exception of the waters enclosed by a line commencing at the intersection of 31 degrees 57 minutes south latitude and 115 degrees 39 minutes east longitude drawn due west along latitude 31 degrees 57 minutes south to its intersection with 115 degrees 36 minutes east longitude; thence north along longitude 115 degrees 36 minutes south latitude; thence east along latitude 31 degrees 53 minutes south to its intersection with 115 degrees 39 minutes east longitude; thence south latitude; thence east along latitude 31 degrees 39 minutes east longitude; thence south along longitude 115 degrees 39 minutes east to the starting point.
- 13. (FD 25/25) A fishing boat, unless so authorized in writing by a Licensing Officer, shall not be used, and a person shall not permit or suffer a boat to be used, for taking fish in the waters of Cockurn Sound defined by a line commencing at a point on the high water mark at the western extremity of the South Mole and extending westerly to the southernmost rock of the Straggler Rocks; thence south easterly to the high water mark on the nothernmost point of Mewstone; thence generally southerly along that high water mark on the eastern shore of that island to its southernmost point; thence southerly to the high water mark on the eastern shore of that island to its southernmost point; thence southerly to the high water mark on the eastern shore of that island to its southernmost point; thence southerly to the high water mark at Entrance Point on Garden Island; thence generally southerly along that high water mark on the eastern shore of that island to McKail Point; thence southerly to the high water mark on the eastern shore of that high water mark on the eastern shore of that island to McKail Point; thence southerly to the high water mark to the starting point.

Fisheries Notice No. 179 published in *Government Gazette* of 22 March 1985 is hereby cancelled.

H. D. EVANS, Minister for Fisheries.

#### LAND ACT 1933.

#### Reserves.

Department of Lands and Surveys, Perth, 20 December 1985.

HIS Excellency the Governor in Executive Council has been pleased to set apart as Reserves the land described below for the purposes therein set forth.

File No. 646/984.

BROOME.—No. 39323 (Depot Site (Agriculture Protection Board)), Lot No. 1672; (2 080 square metres). (Original Plan 15912, Plan Broome 2 000 29.14 (Hunter Street).)

File No. 2122/985.

SWAN.—No. 39326 (Water Supply), Location No. 10645; (302 square metres). (Diagram 86966, Plan Perth 2 000 09.30 (Scarborough Beach Road, Innaloo).)

File No. 2812/983.

GREGORY.—No. 39327 (Recreation (Speedway)), Location No. 53; (13.311 8 hectares). (Diagram 86853, Plan Mt. Bruce 1:250 000 (Near Tom Price).)

File No. 2579.985.

GREGORY.—No. 39328 (Recreation (B.M.X. Circuit)), Location No. 60; (5.988 8 hectares). (Diagram 86853, Plan Mt. Bruce 1:250 000 (Near Tom Price).)

File No. 935.982.

MUKINBUDIN.—No. 39329 (Use and Requirements of the Commissioner of Main Roads), Lot No. 163; (1.510 8 hectares). (Diagram 87161, Plan Mukinbudin Townsite (Clamp Street).)

File No. 1775/985.

KALGOORLIE.—No. 39330 (Recreation), Lot No. 4047; (2 764 square metres). (Original Plan 16428, Plan Kalgoorlie/Boulder 2 000 28.40 (Cotter Street).) File No. 8850/99.

SOUTH BOULDER SUBURBAN AREA.—No. 39331 (Storage Site (Western Australian Museum)), Lot No. F37; (1012 square metres). (Plan Kalgoorlie/Boulder 2 000 30.33 (Chesapeake Street South Boulder).)

File No. 2470/982

KUNUNURRA.—No. 39333 (Shire Housing), Lot No. 1470; (1 260 square metres). (Original Plan 14792, Plan Kununurra 2 000 24.16 (Dryandra Road).)

File No. 2703/984.

FITZROY.—No. 39337 (Mircrowave Translator Site), Location No. 148; (5.712 5 hectares). (Original Plan 159 79, Plan Lennard River S.E. (Great Northern Highway).)

File No. 2577/985.

KALGOORLIE.—No. 39342 (Use and Requirements of the Government Employees Housing Authority), Lot Nos. 4011, 4022 and 4032; (2 363 square metres). (Original Plan 16428, Plan Kalgoorlie/Boulder 2 000 28.40 (Cotter and Graeme Streets).)

File No. 2011/981.

KALGOORLIE.—No. 39343 (Use and Requirements of the Government Employees Housing Authority), Lot Nos. 3815 and 3776; (1 713 square metres). (Original Plan 15158, Plan Kalgoorhe/Boulder 2 000 28.40 (near Flanagan Parade).)

File No. 3023/985.

CORRIGIN.—No. 39344 (Water), Lot No. 496; (3.921 2 hectares). (Diagram 87104, Plan Corrigin 2 000 12.23 (Campbell Street).)

File No. 2102/983.

POINT SAMSON.—No. 39350 (Use and Requirements of the Government Employees Housing Authority), Lot Nos. 202, 203 and 206; (3 230 square metres). (Original Plan 16378, Plan Point Samson 2 000 13.39 (Point Samson Road).)

> B. L. O'HALLORAN, Under Secretary for Lands.

## AMENDMENT OF RESERVES.

Department of Lands and Surveys, Perth, 20 December 1985.

HIS Excellency the Governor in Executive Council has been pleased to approve, under section 37 of the Land Act 1933 of the amendment of the following Reserves:—

File No. 3051/883V7.—No. 670 (at Bunbury) "Municipal Endowment" to exlcude that portion now comprised in Bunbury Lot 664, as surveyed and shown bordered in red on Original Plan 16304, and of its area being reduced to 587.182 hectares accordingly. (Plans Bunbury 2 000 02.28 and 10.000 1.6 (Dettman Drive).)

File No. 8044/96.—No. 5379 (Bullabulling) "Townsite" to comprise an area of 18.403 1 hectares to agree with the recalculation of area. (Plan Bullabulling Townsite).

File No. 2349/94V2.—No. 5771 (Katanning Lots D5, D6, D7, D8, 411, 917 and 1004) "School Site" to include Katanning Lots 398 and 399 and of its area being increased to 3.511 1 hectares accordingly. (Plan Katanning 2 000 33.32 (Thompson Street).)

File No. 4423/01.—No. 8819 (Boulder Lots 1227 and 1234) "Drainage" to exclude Lot 1227 and of its area being reduced to 1012 square metres accordingly. (Plan Kalgoorlie-Boulder 2 000 29.34 (Forrest Street).)

File No. 6526/03.—No. 8869 (Mount Magnet) "Recreation" to comprise Mount Magnet Lot 502 as shown bordered in red on Lands and Surveys Diagram 87122 in lieu of Mount Magnet Lots 214 and 476 and of its area being reduced accordingly. (Plan Mount Magnet Townsite (Warren Street).)

File No. 5287/04.—No. 9308 (Kojonup District) "Conservation of Flora and Fauna" to comprise Kojonup Location 9263 as shown bordered red on Lands and Surveys Diagram 87099 and of its area being reduced to 39.5523 hectares. (Plan Lake Clabburn 1:50 000 (Fisher Road).)

File No. 10234/06.—No. 10584 (Avon District) "Water" to comprise Avon Location 28879 as shown bordered red on Lands and Surveys Diagram 87124 and of its area being increased to 20.689 5 hectares accordingly. (Plan Quajabin N.E. 1:25 000 (Old Beverley Road).) File No. 5637/12.—No. 14239 (Plantagenet District) "Trig Station" to comprise Plantagenet Location 7572 as shown bordered red on Lands and Surveys Diagram 87145 and of its area remaining unaltered. (Plan Ratcliffe N.W. 1:25 000 (Near Lights Road).)

File No. 10104/06.—No. 20939 (Narrogin Lots 1133 and 1594) "Water Supply and Recreation" to include Narrogin Lot 1560 and of its area being increased to about 15.9977 hectares accordingly. (Plan Narrogin 2 000 11.35 (Mokine Road).)

File No. 805/62.—No. 26418 (at Corrigin) "Water" to comprise Corrigin Lot 394 as surveyed and shown bordered pink on Lands and Surveys Diagram 87104 and its area being increased to 4.1024 hectares accordingly. (Plan Corrigin 2 000 12.23 (Kunjin Street).)

File No. 2102/983.—No. 27673 (portion of Point Samson Lot 47 and Lots 79 and 119) "Harbour Purposes" to exclude those lots now surveyed as Point Samson Lots 199 to 206 inclusive and those areas shown coloured dark brown on Original Plan No. 16378 and of its area being reduced to about 8.8583 hectares accordingly. (Plan Point Samson 2 000 13.39 (Point Samson Road).)

File No. 3213/71.—No. 32648 (at Port Hedland) "Police Station Site" to comprise Port Hedland Lot 3252 as surveyed and shown bordered red on Lands and Surveys Diagram 83410 in lieu of Lot 5536 and of its area being reduced to 8 448 square metres accordingly. (Plan South Hedland 2 000 25.23 (Forrest Circle).)

File No. 4335/52.—No. 32805 (Bunbury Lot 560) "Advanced Education Centre" to include Bunbury Lot 664, as surveyed and shown bordered in red on Original Plan 16304, and of its area being increased to 30.742 2 hectares accordingly. (Plans Bunbury 2000 02.28 and 10000 1.6 (Dettman Drive).)

File No. 2888/982.—No. 38067 (Victoria Location 11501) "School Site" to include Victoria Location 11132 and of its area being increased to 6.366 2 hectares accordingly. (Plan Dongara 2 000 35.03 (Flanagan Way, Dongara).)

B. L. O'HALLORAN, Under Secretary for Lands.

## CANCELLATION OF RESERVES. Department of Lands and Surveys,

Perth, 20 December 1985

HIS Excellency the Governor in Executive Council has been pleased to approve, under section 37 of the Land Act 1933 of the cancellation of the following Reserves:

File No. 1757/76-No. 703 (North District) "Public Purposes". (Plan Glenburgh 1:250 000 (Near Mt Puckford).)

File No. 247/87.—No. 1215 (Gascoyne District) "Water and Stopping Place". (Plan Glenburgh 1:250 000 (Dalgety Downs-Landor Roads).)

File No. 7787/03.—No. 10935 (Avon Location 4983) "Water". (Plan Quajabin N. E. 1:25 000 (Old Beverley Road).)

File No. 1582/17-No. 17983 (Katanning Lots 398 and 399) "Railway Department (Barracks)". (Plan Katanning 33.32 (Thompson Street).)

File No. 1760/26.-No. 19637 (Corrigin Lot 244) "Stock Yards". (Plan Corrigin 2 000 12.23 (Campbell Street).)

File No. 803/958.—No. 25034 (Williams Location 15245) "Recreation (Golf Course)" (Plan Marradong N.E. 1:25 000 (Newmarket Road).)

File No. 961/63.-No. 27797 (Borden Lots 73, 74 and 75) "Recreation". (Plan Borden Townsite 2000 32.29 (Near Moir Street).)

File No. 2245/65.—No. 29314 (Narrogin Lot 1560) "Government Requirements". (Plan Narrogin 2000 11.35 (Great Southern Highway).)

File No. 2888/982 .- No. 32270 (Victoria Location 11132) "Schoolsite". (Plan Dongara 2 000 35.03 (Flanagan Way).)

File No. 6304/97.—No. 33621 (Cuballing Lot 397) "Use and Requirements of the Shire of Cuballing". (Plan Cuballing Townsite (Beeston Street).)

B. L. O'HALLORAN, Under Secretary for Lands.

#### CHANGE OF PURPOSE OF RESERVES.

Department of Lands and Surveys, Perth, 20 December 1985.

HIS Excellency the Governor in Executive Council has been pleased to approve, under section 37 of the Land Act 1933, of the change of purpose of the following Reserves:

File No. 3211/93V2.-No. 42 (Swan Location 4897) being changed from "Resting Place for Stock and Travelling" to "Conservation of Flora and Fauna". (Plan Chittering S.W. 1:25 000 (Great Northern Highway).)

File No. 10234/06.—No. 10584 (Avon Location 28879) being changed from "Water" to "Conservation of Flora and Fauna". (Plan Quajabin N.E. 1:25 000 (Old Beverley Road).)

File No. 10104/06.—No. 20939 (Narrogin Lots 1133, 1560 and 1594) being changed from "Water Supply and Rec-reation" to "Parkland and Recreation". (Plan Narrogin 2 000 11.35 (Mokine Road).)

File No. 5160/49.—No. 23029 (Ninghan District) being changed from "Conservation of Flora" to "Conservation of Flora and Fauna". (Plan Mollerin 1:50 000 (Bonnie Rock-Burakin Road in the Shire of Koorda).)

File No. 2981/60.—No. 26145 (Swan Location 7118) being changed from "Recreation" to "Public Recreation". (Plan Swan 10 000 3.2 (Franklin Road).)

File No. 4765/49.—No. 26447 (Avon Location 28144) be-ing changed from "Bowling Club and Club Premises Site" to "Bowling Club Site, Club Premises and Squash Courts". (Plan Koorda Townsite).)

File No. 2666/61.-No. 26851 (Kununurra Lots 69, 84, 85, 16, 17, 123, 124, 125, 133, 161 and 162) being changed from "Government Requirements (Main Roads Depart-ment)" to "Housing (Main Roads Department)". (Plan Kununurra Townsite (near Nutwood Crescent).)

File No. 3401/68.—No. 29775 (Merredin Lots 1184 and 1213) being changed from "Government Requirements (Agriculture Protection Board)" to "Use and Requirements of the Government Employees Housing Authority. (Plan Merredin 2 000 36.36.)

File No. 1308/68.—No. 30355 (Kalgoorlie Lot 1593) being changed from "Housing (Main Roads Department)" to "Use and Requirements of the Commissioner of Main Roads". (Plan Kalgoorlie-Boulder 2 000 29.40 (Lyall Street).)

> B. L. O'HALLORAN, Under Secretary for Lands.

#### LAND ACT 1933.

#### Land Releases.

#### Department of Lands and Surveys Perth, 13 December 1985.

THE undermentioned allotments of land are now open for sale pursuant to the provisions of Part IV of the Land Act 1933 and are to be sold by Public Auction by Order of the Minister, at the places and on the dates stated, at the upset prices and subject to the conditions specified hereunder:

#### Port Denison Townsite.

File 511/51V3.

Lot; Street; Area (square metres); Upset Price; Conditions. 489; Plester street; 875; \$10 000; (A)(B).

507; Richardson Road; 807; \$7 500; (A)(B). 584; Fletcher Street; 968; \$7 750; (A)(B)(C).

585; Fletcher Street; 968; \$7 750; (A)(B)(C).

586; Fletcher Street; 968; \$8 000; (A)(B)(C). 587; Fletcher Street; 1 068; \$8 500; (A)(B)(C).

588; Healy Street; 851; \$7 500; (A)(B)(C). Friday 17 January 1986 at 4.00 p.m. in the Fishermans

Hall, Port Denison. (Public Plans: Port Denison 34.40, 35.01, Dongara-Port Denison 34.02)

Greenhead Townsite.

File 1220/69.

- Lot; Street; Area (square metres); upset price; conditions.
- 124; McGilp Street; 852; \$6 250; (A)(B).
- 137; Kau Street; 1 012; \$8 000; (A)(B).
- 166; Cnr Rowlands Road and Bingham Street; 1 204; \$7 000; (A)(B).
- 175; Ocean View Drive; 1 070; \$13 000; (A)(B).

177; Bierman Street; 1 012; \$8 000; (A)(B).

247; Cnr Mitchell Street and Battersby Road; 1 012; \$8 000; (A)(B).

Saturday 18 January 1986 at 10.30 a.m. in the Leeman Country Club, Leeman.

(Public Plan Greenhead Townsite.)

These lots are sold subject to the following conditions:

(a) the purchaser shall erect on the lot purchased a residence to comply with Local Government by-laws within two years from the due date of the first instalment. If this condition has not been complied with in the time prescribed, the land may be absolutely forfeited together with all purchase money and fees that may have been paid. However, freehold title to the land may be applied for when a residence has been erected to "top plate height" stage, and is not less than 50 per cent completed to the satisfaction of the Minister for Lands and Surveys.

On payment of the first instalment of purchase money a licence will be available, upon which a mortgage can be registered. A Crown Grant (freehold) will not issue until the purchaser has complied with the building condition. A holder of a Licence may apply to the Minister for Lands and Surveys for permission to transfer a Licence.

- (b) Purchases by Agents will need to be ratified by the Principals.
- (c) Subject to examination of survey.

B. L. O'HALLORAN, Under Secretary for Lands.

### LAND ACT 1933. CORRIGENDUM.

#### APPLICATION FOR LEASING.

#### Reserve No. 18278 (Balgarri Townsite).

WHEREAS an error occurred under the above heading on page 4537 of *Goverment Gazette* (No. 121) of 6 December 1985 it is hereby corrected as follows:

Condition 15 should read "The Water Authority of Western Australia shall at all times have free and uninterrupted access over the demised land to the pipeline".

> B. L. O'HALLORAN, Under Secretary for Lands.

#### LAND ACT 1933.

#### Land Release.

Department of Lands and Surveys, Perth, 20 December 1985.

File No. 1047/985.

HIS Excellency the Governor in Executive Council has been pleased to approve under section 45A of the Land Act 1933 of the Wickepin Lot 70 being made available for sale for "Stabling Purposes" at the purchase price of five hundred dollars (\$500.00) and subject to the following conditions:

- (a) The purchaser shall erect on the lot purchased stables to comply with Local Authority by-laws within two (2) years. If this condition has not been complied with in the time prescribed, the land may be absolutely forfeited together with all purchase money and fees that may have been paid.
- (b) A deposit of 10 per cent of the purchase price is payable on application and the balance of purchase money shall be paid within thirty (30) days of the date of approval of application. Nothing shall prevent the balance of purchase money and fees being paid at an earlier date should the purchaser so desire but a Crown Grant shall not issue until the conditions under which the lot was made available for sale have been fulfilled.

Applications accompanied by a deposit of 10 per cent of the purchase price must be lodged at the Department of Lands and Surveys, Perth on or before Wednesday, 22 January 1986.

All applications lodged on or before the closing date will be treated as having been received on that date, and if there are more applications than one for the lot the application to be granted will be decided by the Land Board.

(Públic Plan Wickepin Townsite.)

B. L. O'HALLORAN, Under Secretary for Lands.

#### WITHDRAWN FROM LEASING.

Burracoppin Townsite.

Department of Lands and Surveys, Perth, 20 December 1985.

Corres. No. 2288/36.

IT is hereby notified for general information that Burracoppin Lots 147 and 148 have been withdrawn from leasing under section 117 of the Land Act as gazetted on 28 October 1983. *Government Gazette* No. 80, page 4380.

> B. L. O'HALLORAN, Under Secretary for Lands.

#### WITHDRAWN FROM LEASING.

Wickham Townsite.

Department of Lands and Surveys, Perth, 20 December 1985.

Corres. No. 1019/73.

IT is hereby notified for general information that Wickham Lots 5, 6, 7 and 8 have been withdrawn from leasing under section 117 of the Land Act as gazetted on 24 August 1984. *Government Gazette* No. 60, pages 2575 and 2576.

B. L. O'HALLORAN, Under Secretary for Lands.

## LOCAL GOVERNMENT ACT 1960. CLOSURE OF STREETS.

WHEREAS, Northlands Holdings Pty Ltd, being the owner of the land which adjoins the street hereunder described has agreed to the request of the City of Stirling to close the said street:—

#### Stirling.

File No. 760/984.

File No. 1771/984.

S. 335. All that portion of Paghan Road, Balcatta, as shown bordered blue on Lands and Surveys Diagram 86840. (Public Plan Perth 11.33.)

WHEREAS, the Trustees of the Diocese of North West Australia, Edith Merle Clinch and The National Trust of Australia being the owners of the land which adjoins the street hereunder described have agreed to the request of the Shire of Greenough to close the said street:—

## Greenough.

G. 724. All that portion of Clinch Place and surveyed way, now comprised in Victoria Location 11566, surveyed and shown bordered pink on Lands and Surveys Diagram 86870. (Public Plan Geraldton S.E. 1:25 000.)

WHEREAS, Rosario Ariti, being the owner of the land which adjoins the street hereunder described has agreed to the request of the Shire of Greenough to close the said street:—

Greenough. File No. 3199/982.

G.722. All those portions of surveyed roads abutting Victoria Locations 2362 and 2444 and through Railway Reserve as shown bordered blue or Original Plan No. 16167. (Public Plans Geraldton 18.12, 18.13 and 19.12.)

And whereas the Council has requested closure of the said streets; and whereas the Governor in Executive Council has approved these requests; it is notified that the said streets are hereby closed.

B. L. O'HALLORAN, Under Secretary for Lands.

#### CALLING OF TENDERS

#### Department of Lands and Surveys. Perth, 20 December 1985.

Corres. No. 8267/04 DUP.

1. Tenders are invited for the purchase and removal of improvements, and structures, including foundations, floors and underground tanks situated on Popanyinning Lot 313 (Reserve 35567) as detailed hereunder:

- (a) Old School Building.
- (b) Car Port.
- (c) Two Detached Toilets.

2. Work may be carried out only after written acceptance of tender has been received from the Under Secretary for Lands.

3. The successful tenderer shall fill in, consolidate and level off any unevenness, excavation or hole caused by the removal of the said improvements and shall leave the land in a clean, neat and tidy condition to the satisfaction of the Minister for Lands and Surveys.

4. Tenderers should indicate their anticipated time to complete work after receipt of acceptance of a tender.

5. Enquiries may be made at the Marketing and Inspections Branch, Department of Lands and Surveys, Cathedral Avenue, Perth. Telephone: 323 1252.

6. Tenders will close at noon on Wednesday, 22 January 1986 at the Department of Lands and Surveys, Cathedral Avenue, Perth. Envelopes should be marked "Popanyinning Lot 313 Tenders"

7. The lowest, or highest, or any tender, will not necessarily be accepted.

> B. L. O'HALLORAN, Under Secretary for Lands.

## LAND ACT 1933.

## LAND AMENDMENT REGULATIONS (No. 2) 1985.

MADE by His Excellency the Governor in Executive Council.

Citation and principal regu-lations.

**Regulation** 6

repealed. Schedule to regulation 13 amended. aled

Regulation 14 amended.

Regulation 21 and schedule thereto amended.

(2) In these regulations the Land Act Regulations  $1968^*$  are referred to as the principal regulations. Regulation 6 of the principal regulations is repealed. 2. The Schedule to regulation 13 of the principal regulations is amended in

the Second Schedule-

(No. 2) 1985.

(a) by deleting "Governor" where it first occurs and substituting the following-

(1) These regulations may be cited as the Land Amendment Regulations

- " Minister for Lands ";
- (b) by deleting ", with the consent and by the direction of the Governor-in-Council,"; and
- (c) by deleting "Registrar or Titles" and substituting the following-
  - Registrar of Titles "

4. The First Schedule to regulation 14 of the principal regulations is amended by deleting "Under Secretary for Lands" and substituting the following

" Permanent Head of the Department ".

- 5. (1) Regulation 21 of the principal regulations is amended-
  - (a) in subregulation (1) by deleting "recommended by the Minister for Lands and approved by the Governor, for such term as may be ap-proved by the Governor" and substituting the following— "
    - approved by the Minister, for such term as may be approved by the Minister
  - (b) in subregulation (2) by deleting "day" and substituting the followingdays
  - in subregulation (4) by deleting "recommended by the Minister for Lands and approved by the Governor" and substituting the following— (c) " approved by the Minister "; and
  - (d) in subregulation (5) by deleting "Governor" and substituting the following-
    - 44 Minister for Lands ".
- (2) The Schedule to regulation 21 of the principal regulations is amended-
  - (a) by deleting "Governor in Council" in both places where it occurs and substituting the following-
    - " Minister for Lands ";
- (b) by deleting "Governor" in paragraph (a) and substituting the following-
  - Minister "; and
- (c) by deleting "recommended by the Minister for Lands and approved by the Governor" in paragraph (c) and substituting the followingapproved by the Minister for Lands ".

6. The Schedule to regulation 22 of the principal regulations is amended by deleting "Under Secretary for Lands" in the 3 places where it occurs and substituting the following—

Permanent Head of the Department ".

- 7. Regulation 23 of the principal regulations is amended
  - in Schedule A by deleting "Under Secretary for Lands" and substituting (a) the following-
    - Permanent Head of the Department "; and
  - (b) in Schedule B by deleting "Under Secretary for Lands" and substituting the following-
    - " Permanent Head of the Department ".

Schedule to regulation 22 amended.

Regulation 23 amended.

Regulation 29 amended.

Regulation 33 amended.

8.~ Regulation 29 of the principal regulations is amended in the modified form of the Seventh Schedule to the Act by deleting "Under Secretary for Lands" and substituting the following—

" Permanent Head of the Department ".

9. Regulation 33 of the principal regulations is amended in the modified form of the Eighteenth Schedule to the Act by deleting "Under Secretary for Lands" and substituting the following—

' Permanent Head of the Department ".

Regulation 35 repealed and substituted. 10. Regulation 35 of the principal regulations is repealed and the following regulation is substituted—

" 35. The Twenty-First Schedule to the Act, being the form of Special Lease, is modified by substituting therefor the following form:—

#### SPECIAL LEASE.

Lease No:

Elizabeth the Second, by the Grace of God, Queen of Australia and Her other Realms and Territories, Head of the Commonwealth. To all to whom these presents shall come, GREETING: Know Ye that whereas by section 116 of the Land Act 1933 and amendments thereto, power is given to the Minister for Lands to grant leases of any portion of Crown land to any person for any purpose referred to in that section upon the terms and conditions set forth in that section: And whereas

, of in the said State, has made application for a lease of the land hereinafter described for the purpose of ;

And Whereas the Minister for Lands has approved the granting of the said lease; We of Our especial Grace, and in consideration of the premises, and also in consideration of the rents hereinafter reserved and on the part of the said

his or her executors, administrators, and assigns (hereinafter called "the Lessee") to be paid, and in exercise of the powers given by the said Act, do by these Presents demise and lease to the said Lessee the natural surface and so much of land as is below the natural surface to the а depth of metres THAT of ALL piece or parcel of land

## being

and containing

as delineated by a border of green colour on the plan hereon, with the appurten-ances: TO HAVE AND TO HOLD the premises hereby demised subject to the powers, reservations, and conditions herein and in the said Act contained, and with all the rights, powers, and privileges conferred by the said Act as are applicable hereto, unto the said Lessee, for the term of years, to be computed from the day of , 19 , for the purposes aforesaid. YIELDING AND PAYING therefor during the said term unto Us, Our Heirs and Successors, the yearly rent of without deduction, by equal payments half-yearly, in advance on or before the first day of March and the first day of September in every year, such rent to be paid to Our Minister for Lands of Our said State: Provided, neveretheless, that it shall at all times be lawful for Us, Our Heirs and Successors, or for any person or persons acting in that behalf by Our or Their authority, to resume and enter upon possession of any part of the said lands which it may at any time by Us, Our Heirs and Successors, be deemed necessary to resume for roads, tramways, railways, railway stations, bridges, canals, towing paths, harbour or river improvement works, drainage or irrigation works, quarries, and generally for any other works or purposes of public use, utility, or convenience, and for the purpose of exercising the power to search for minerals and gems hereinafter reserved, and such land so resumed to hold to Us, Our Heirs and Successors, as of Our or Their former estate, without making to the said Lessee, or any person claiming under the Lessee, any compensation in respect thereof; so, nevertheless, that the lands so to be resumed shall not exceed one-twentieth part in the whole of the lands aforesaid, and that no such resumption be made of any part of the said lands upon which any buildings may have been erected, or which may be enclosed and in use as gardens, or otherwise for the more convenient occupation of any such buildings or on which any other improvements as defined by the said Act have been made without compensation: Provided also, that it shall be lawful at all times for Us, Our Heirs and Successors, or for any person or persons acting in that behalf by Our or Their authority, to cut and take away any such indigenous timber, and to search and dig for and carry away any stones or other materials which may be required for making or keeping in repair any roads, tramways, railways, railway stations, bridges, canals, towing paths, harbour works, breakwaters, river improvements, drainage or irrigation works, and generally for any other works or purposes of public use, utility, or convenience, without making to the Lessee, or any person claiming under the Lessee any compensation in respect thereof; and We do hereby save and reserve to Us, Our Heirs and Successors, all mines of gold, silver, copper, tin or other metals, ore, and mineral, or other substances containing metals and all gems and precious stones, and coal or mineral oil, and all phosphatic substances in and under the said land, with full liberty at all times to search and dig for and carry away the same; and for that purpose enter upon the said land or any part thereof; and We do hereby save and reserve to Us, Our Heirs and Successors, all petroleum (as defined in the Petroleum Act 1967 and all amendments thereof for the time being in force) on or below the surface of the said land with the right reserved to Us, Our Heirs and Successors and persons authorized by Us, Our Heirs and Successors to have access to the said land for the purpose of searching for and for the operations of obtaining petroleum in any part of the said land subject to and in accordance with the provisions contained in the Petroleum Act 1967 and all amendments thereof for the time being in force or any Act repealing and enacted in GOVERNMENT GAZETTE, W.A.

substitution of that Act: Provided also that if the said Lessee shall, during the term hereby created, at any time make default in payment of the rent hereby reserved, or shall fail or cease to use, hold, and enjoy the said land for the said purpose, it shall thereupon be lawful for Us, Our Heirs and Successors into and upon the said demised premises, or any part thereof in the name of the whole to re-enter, and the same to have again, repossess and enjoy as if this deed-poll had never been executed, without making any compensation to the said Lessee.

PLAN

#### SCALE:

IN WITNESS whereof the Minister for Lands hereto sets his hand and affixes his seal. Dated this day of 19 . An officer authorized in this behalf by the Governor. ".

Regulation 36 amended. 11. Regulation 36 of the principal regulations is amended-

- (a) in the form entitled "APPLICATION TO PURCHASE A TOWN OR SUBURBAN LOT UNDER SECTION 45A" by deleting "Under Secretary for Lands" and substituting the following—
   " Permanent Head of the Department "; and
- (b) in the form entitled "APPLICATION TO SURRENDER PASTORAL LEASE(S) AND FOR THE ISSUE OF A NEW LEASE UNDER SECTION 114 OF THE LAND ACT, 1933" by deleting "Under Secretary for Lands" and substituting the following—
   " Permanent Head of the Department ".

By His Excellency's Command,

D. G. BLIGHT, Clerk of the Council.

\*Published in the Government Gazette on 1 August 1968 and amended from time to time thereafter.

File No. 3027/85.

Local Government Act 1960 (as amended); Public Works Act 1902 (as amended). NOTICE OF INTENTION TO TAKE OR RESUME LAND. Drain—Shire of Mundaring.

THE Minister for Works hereby gives notice in accordance with the provisions of section 17 (2) of the Public Works Act 1902 (as amended) that it is intended to take or resume under section 17 (1) of that Act, the piece or parcels of land described in the Schedule hereto, and being all in the Mount Helena District, for the purpose of the following public work, namely, Drain, and that the said piece or parcel of land is marked off on Plan L.&S., W.A. 69, which may be inspected at the office of the Minister for Works, Perth. The additional information contained in the Schedule after the land description is to define locality only and in no way derogates from the Transfer of Land Act description.

Schedule.				
No. on Plan L.&S., W.A. No. 69	Owner or Reputed Owner	Occupier or Reputed Occupier	Description	Area (approx.)
	Kenneth Charles O'Neil and Deidre Clare O'Neil	Kenneth Charles O'Neil and Deirdre Clare O'Neil	Portion of Mount Helena Lot 134 and being part of Lot 200 on Diagram 49748 and being part of the land in Certificate of Title Volume 1427 Folio 113	

Dated this 9th day of December, 1985.

#### L. & P. B. 1042/85

### Local Government Act 1960 (as amended); Public Works Act 1902 (as amended) NOTICE OF INTENTION TO TAKE OR RESUME LAND

#### Drain—City of Gosnells.

THE Minister for Works hereby gives notice in accordance with the provisions of section 17 (2) of the Public Works Act 1902 (as amended) that it is intended to take or resume under section 17 (1) of that Act, the pieces or parcels of land described in the Schedule hereto, and being all in the Canning District, for the purpose of the following public work, namely, Drain and that the said pieces or parcels of land are marked off on Plan L&S., W.A. 25, which may be inspected at the office of the Minister for Works, Perth. The additional information contained in the Schedule after the land descriptions is to define locality only and in no way derogates from the Transfer of Land Act description.

#### Schedule.

No. on Plan. L. & S., W.A. No. 25	Owner or Reputed Owner	Occupier or Reputed Occupier	Description	Area (approx.)
1.	John Frederick Roe and George Arthur Clifton (Executors of the es- tate of James Broun Roe)	Vacant	Portion of Canning Location 13 and being the Drain Reserve shown on Plan 1807 remaining in Certificate of Title Vol- ume 157 Folio 5.	1 238 m²
2.	John Frederick Roe and Harvey Carrington Tervell as Joint Ten- ants and Trustees of the estate of James Broun Roe	Vacant	Portion of Canning Location 13 and being that area defined as drain on Plan 3047 and Diagram 17225 and being part of the land remaining in Certificate of Title Volume 436 Folio 18.	549 m²

Dated this 11th day of December, 1985.

M.R.D. 42/170-B

## Main Road Act 1930 (as amended); Public Works Act 1902 (as amended) NOTICE OF INTENTION TO TAKE OR RESUME LAND

THE Minister for Works hereby gives notice, in accordance with the provisions of section 17 (2) of the Public Works Act 1902 (as amended) that it is intended to take or resume under section 17 (1) of that Act, the pieces or parcels of land described in the Schedule hereto and being all in the Mandurah District, for the purpose of the following public works, namely, widening the Mandurah-Pinjarra Road (2.9-3.9 SLK section) and that the said pieces or parcels of land are marked off on Plan M.R.D., W.A., 8502-0086 to 8502-0089 (incl.) which may be inspected at the office of the Commissioner of Main Road, Waterloo Crescent, East Perth.

	Schedule.			
No.	Owner or Reputed Owner	Occupier or Reputed Occupier	Description	Area (approx.)
1.	State Housing Commission	State Housing Commission.	Portion of Cockburn Sound Location 16 and being part of Lots 116 and 119 and Pt Lot 120 on Plan 2086 (Sheet 2) and being part of the land comprised in Certificate of Title Volume 1704 Folio 798.	2.46 ha
2.	Colin Garfield Maynard and Patricia Maynard as joint tenants of one undivided half share and John Arthur Long and Janice Jean Long as joint ten- ants of one undivided half share	C. G. and P. Maynard and J. A. and J. J. Long	Portion of Cockburn Sound Location 16 and being part of Lot 7 on Diagram 42593 and being part of the land comprised in Certificate of Title Vol- ume 1322 Folio 352	2 124 m <sup>2</sup>
3.	Norman Bruce Cameron and Judith Sandra Cameron	N. B. and J. S. Cameron	Portion of Cockburn Sound Location 16 and being part of Lot 2 on Diagram 22931 and being part of the land comprised in Certificate of Title Vol- ume 1343 Folio 290	3 240 m <sup>2</sup>
4.	John Shelley Bourne and Lorraine Kay Bourne	J. S. and L. K. Bourne	Portion of Cockburn Sound Location 16 and being part of Lot 1 on Diagram 22931 and being part of the land comprised in Certificate of Title Vol- ume 1274 Folio 731	754 m <sup>2</sup>

Dated this 18th day of December, 1985.

K. F. McIVER, Minister for Works.

L&PB 557/76.

#### Public Works Act 1902 (as amended).

#### NOTICE OF INTENTION TO TAKE OR RESUME LAND.

Road Purposes-Vehicular Access.

THE Minister for Works hereby gives notice in accordance with the provisions of section 17 (2) of the Public Works Act 1902 (as amended) that it is intended to take or resume under section 17 (1) of that Act, the piece or parcel of land described in the Schedule hereto, and being all in the Victoria District, for the purpose of the following public work, namely Road Purposes— Vehicular Access and that the said piece or parcel of land is marked off on Plan L.&S. W.A. 26, which may be inspected at the office of the Minister for Works, Perth. The additional information contained in the Schedule after the land description is to define locality only and in no way degates from the Transfer of Land Act description.

Schedule

No. of Plan L&S., W.A. No. 26	Owner or Reputed Owner	Occupier or Reputed Occupier	Description	Area (approx.)
	The Public Trustee as Executor of the Will of Clive Lyall Thomas, Deceased	The Public Trustee as Executor of the Will of Clive Lyall Thomas, Deceased	Portion of Victoria Location 317 and be- ing Lot 185 on Diagram 68321 and be- ing part of the land in Certificate of Title Volume 138 Folio 14.	28 m²

Dated this 9th day of December, 1985.

K. F. McIVER, Minister for Works.

BUSH FIRES ACT 1954. (Section 8.) Appointment of Board Members.

Bush Fires Board, Perth, 20 December 1985.

Corres. 1/55.

IT is hereby notified that His Excellency the Governor acting with the advice and consent of the Executive Council and pursuant to the powers contained in section 8 of the Bush Fires Act has appointed the following persons to be members of the Bush Fires Board for the periods stated:

- Martin Gebauer Baggott, a person nominated by the Western Australian Railways Commission for the period to 13 March 1986, vice J. F. Hoare.
- George Buel Peet, a person nominated by the Minister of Conservation and Land Management for the period to 31 May 1987 vice Mr. C. Sanders.
- Kenneth Charlton Fowler, a person nominated by the Country Shire Council's Association for a further term of three years from 28 October 1985 to 27 October 1988.
- John Mervyn Allen, a person nominated by the Minister for Agriculture for a further term of three years from 28 October 1985 to 27 October 1988.

J. A. W. ROBLEY, Director.

## BUSH FIRES ACT 1954.

Shire of Irwin.

(Section 38.)

Appointment of Fire Weather Officers.

Bush Fires Board, Perth, 20 December 1985.

Corres. No. 144.

PURSUANT to their powers under section 38 (2) (c) of the Bush Fires Act 1954 the Municipal Council of the Shire of Irwin have appointed Mr. A. C. Gillam as Fire Weather Officer and Mr. N. C. Summers as Deputy Fire Weather Officer for the whole of the Shire of Irwin.

The appointments of Mr. E. J. Edwards and Mr. R. B. Butcher as Fire Weather Officer and Deputy Fire Weather Officer respectively are cancelled.

J. A. W. ROBLEY, Director. BUSH FIRES ACT 1954. Shire of Wickepin. (Section 38.)

Appointment of Fire Weather Officers.

Bush Fires Board, Perth, 20 December 1985.

Corres. No. 258.

PURSUANT to their powers under section 38 (2) (c) of the Bush Fires Act 1954 the Municipal Council of the Shire of Wickepin have appointed Mr. J. C. O. Ernst as Fire Weather Officer for the whole of the Shire of Wickepin.

J. A. W. ROBLEY,

Director.

## BUSH FIRES REGULATIONS 1954.

#### Shire of Victoria Plains.

IT is hereby notified that, within the Shire of Victoria Plains, the following is a public holiday to which Regulation 38C does not apply:

Thursday, 26 December 1985.

F. B. COOPER, Shire Clerk.

WATER AUTHORITY OF WESTERN AUSTRALIA. RIGHTS IN WATER AND IRRIGATION ACT 1914.

Notice for Advertisement of Application for Licence under section 13 of the Act received by the Water Authority of Western Australia.

#### (Regulation 14 (1).)

NOTICE is hereby given that I the undersigned the Manager for the Water Resources Management Branch, have received from the occupiers of land, as set out in the schedule below and whose address is shown in that schedule, an application for the grant of a Licence under section 13 of the abovementioned Act to divert, take and use water from the watercourse known as the Murray River System for their land as described in the schedule below and being contiguous to the said watercourse and that any owner or occupier of land contiguous to such watercourse within the distance of 4.8 kilometres from the said land, who desires to object to the said application may do so by notice in writing addressed to me in accordance with the regulations under the said Act. All objections are to be delivered by certified mail and must be receved by me before 4.30 p.m. on Friday, 10 January 1986. Late objections will be considered only at my discretion.

#### R. E. GREEN, Manager,

## Water Resources Management.

#### Schedule.

Occupier	Postal Address	Description of Land
Worsley Alumina Pty. Ltd.	P.O. Box 344 Collie	Murray District CG530 (34 Mile Brook)
Worsley Alumina Pty Ltd	P.O. Box 344 Collie.	Williams Loc 574 (Hotham River)

## WATER BOARDS ACT 1904. Busselton Water Board.

IN pursuance of the powers conferred on it by the above Act, the Busselton Water Board, makes the following deletion to it's by-laws, published in the Government Gazette on 6 June 1952, and subsequently amended from time to time thereafter:

By the deletion of By-law No. 88 meter Rents.

\*\*\*

The deletion of the by-law herein was made by resolution of the Busselton Water Board at a duly convened meeting of the Board held on 9 December 1985.

## R. P. LOUGHTON,

Chairman.

F. L. COMMINS,

Secretary.

#### WATER BOARDS ACT 1904.

#### HARVEY WATER AREA AMENDMENT BY-LAWS 1985.

MADE by the Harvey Water Board.

Citation.	1. These by-laws may be cited as the Harvey Water Area Amendment By-laws 1985.
Commence-	2. The by-laws shall come into operation on 31 December 1985.
ment. Principal by-laws.	3. The by-laws made by the Harvey Water Board under the Water Boards Act 1904*, are referred to as the principal by-laws.
By-law 44	4. By-law 44 of the principal by-laws is amended—
amended.	(a) by deleting "thirty three dollars" and substituting the following—
	"\$80"; and
	(b) by deleting "fifty dollars" and substituting the following—
	" \$100 ".
By-law 45 amended.	5. By-law 45 of the principal by-laws is amended by deleting "ten dollars" and substituting the following—
	" \$20 ".
Division V	6. Division V of the principal by-laws is amended in Schedule $1-$
amended.	(a) by deleting ".22" and substituting the following—
	" .27 "; and
	(b) by deleting ".16" and substituting the following—
	".27".
	M. W. SMITH,
	Chairman of the Board.
	L. A. VICARY.

Secretary to the Board.

\*Published in the Government Gazette on 2 November 1934 at pp. 1678-1682 and amended from time to time thereafter.

#### TOWN PLANNING AND DEVELOPMENT ACT 1928 (AS AMENDED).

#### Advertisement of Approved Town Planning Scheme Amendment.

#### City of Bunbury Town Planning Scheme No. 6—Amendment No. 16.

S.P.C. 853-6-2-9, Pt. 16.

IT is hereby notified for public information, in accordance with section 7 of the Town Planning and Development Act 1928 (as amended) that the Minister for Planning approved the City of Bunbury Town Planning Scheme Amendment on 5 December 1985 for the purpose of amending the Scheme Text by adding a new Part "e" to the interpretation of Industry in Appendix No 5 as follows:

"(e) the warehousing and wholesaling of goods".

A. G. McKENZIE

V. S. SPALDING Town Clerk.

TOWN PLANNING AND DEVELOPMENT ACT 1928 (AS AMENDED)

Advertisement of Approved Town Planning Scheme Amendment.

City of Canning Town Planning Scheme No. 16—Amendment No. 348.

S.P.C. 853-2-16-18, Pt. 348.

IT is hereby notified for public information, in accordance with section 7 of the Town Planning and Development Act 1928 (as amended) that the Minister for Planning approved the City of Canning Town Planning Scheme Amendment on 5 December 1985 for the purpose of amending the Scheme Text by an amendment to Clause 68(1) (Off Street Parking Provisions) as follows:-

Clause 68 (1)—Offices—Part (B)—Trading and Commercial—delete the figure "10  $m^2$ " and substitute the figure "20  $m^2$ ".

#### E. TACOMA,

Mayor.

N. I. DAWKINS, Town Clerk.

## TOWN PLANNING AND DEVELOPMENT ACT 1928 (AS AMENDED).

Notice that a Town Planning Scheme Amendment has been Prepared and is Available for Inspection.

# City of Canning City Zoning Scheme—Amendment No. 367.

S.P.C. 853/2/16/18, Pt. 367.

NOTICE is hereby given that the City of Canning in pursu-ance of its powers under the Town Planning and Develop-ment Act 1928 (as amended) has prepared a Town Planning Scheme amendment for the purpose of rezoning Lot 95, Canning Location 21, Nos. 47-55 Whaleback Avenue, Lynwood, from "Public Purposes (School Site)" to "S.R.3, Local Park and Recreation and G.R.4 (with Group Housing Criteria as per Appendix 4 to apply)".

All plans and documents setting out and explaining the amendment have been deposited at Council Offices, 1317 Albany Highway, Cannington and will be open for inspec-tion without charge during the hours of 9.00 a.m. to 4.00 .m. on all days of the week except Saturdays, Sundays and Public Holidays until and including 24 January 1986.

The plans and documents have also been deposited at the office of the State Planning Commission, Perth and will similarly be open for inspection for the same period between the hours of 8.00 a.m. and 4.00 p.m.

Any person who desires to make a submission on the amendment should make the submission in writing in the form prescribed by the regulations and lodge it with Town Clerk, City of Canning, Locked Bag No. 8, Cannington W.A. 6107 on or before 24 January 1986.

N. I. DAWKINS, Town Ćlerk.

#### TOWN PLANNING AND DEVELOPMENT ACT 1928 (AS AMENDED).

Advertisement of Approved Town Planning Scheme Amendment.

City of Canning Town Planning Scheme No. 16—Amendment No. 345.

S.P.C. 853-2-16-18, Pt. 345.

IT is hereby notified for public information, in accordance with section 7 of the Town Planning and Development Act 1928 (as amended) that the Minister for Planning approved the City of Canning Town Planning Scheme Amendment on 5 December, 1985 for the purpose of amending the Scheme Text by:

Zoning Tables (which follow Clause 18): against the use class "Public Amusement" and under Column 15 (Light Industry), delete the symbol "X" and substitute the symbols "SA".

E. TACOMA,

Mayor.

N. I. DAWKINS,

## TOWN PLANNING AND DEVELOPMENT ACT 1928 (AS AMENDED).

Advertisement of Approved Town Planning Scheme Amendment.

> City of Canning Town Planning Scheme No. 16—Amendment No. 349.

S.P.C. 853-2-16-18, Pt. 349.

IT is hereby notified for public information, in accordance with section 7 of the Town Planning and Development Act 1928 (as amended) that the Minister for Planning approved the City of Canning Town Planning Scheme Amendment on 5 December 1985 for the purpose of amending the Scheme Text as follows:

#### Schedule

A. Interpretation (Clause 6)

(1) Delete the headings and interpretations of "Car Sales Premises" "Vehicle".

(2) Before the interpretation of "Vehicle Workshop", insert the following new interpretation:

"Vehicle Sales Premises"-means land and/or buildings used for the sale, display, or hire of ve-hicles (including Tractors and Recreation Ve-hicles), but does not include a workshop unless permitted by the Council as incidental to the predominant use

B. Zoning Table (which follows Clause 18)—in the column headed "Use Classes", delete the existing Use Class of "Car Sales Premises" and the symbols shown against it, and substitute the use class "Vehicle Sales Premises", with the following symbols against that Use Class in the Zone Columns listed below:—

Columns 12, 13, 14, 15 and 16-AA.

All other Columns-X.

C. Clause 43 (Area Adjacent to Street)—Delete Clause 43 (2) (6) (V), and substitute the following:

"(V) with the permission of the Council, trade display.

In the case of Vehicle Sales Premises, such trade display may include vehicles, the location of which shall be subject to compliance with the provisions of Clauses 51 and 68 hereof"

D. Clause 44 (Restricted Use of Setback Areas)-delete sub-clause (a) entirely, and renominate sub-clauses (b) and (c) as (a) and (b) respectively.

E. Clause 51 (Car Sales Premises)-delete heading and existing paragraph entirely, and substitute the following:

"51. Vehicle Sales Premises.

(a) Landscaping. Where in the opinion of the Council landscaping in excess of that provided for under Clause 47 hereof is deemed necessary, such shall be installed, but in any case not more than 10% of the area of a site shall be required for the excess landscaping.

(b) Trade Display. Trade display in front of the building line shall not be permitted where, in the opinion of the Council, such display would prevent or detrimentally affect the efficient operation of any vehicle accessway which is intended for use by owners or customers of abutting lots"

F. Clause 68 (Off Street Parking)-after the item headed "Kennel", insert the following:

"Vehicle Sales Premises

(a) Customer Parking—one spare for every  $400 \text{ m}^2$  of site area, or 4 spaces, whichever is the greater. Customer parking spaces are to be situated adjacent to the front of the site, behind the landscaping strip, so as to be easily visible and accessible from the street and the primary access to the site; such spaces to be reserved solely for the use of customers.

(b) Staff Parking-sufficient spaces to accommodate staff vehicles which are not for display, sale or hire.

E. TACOMA,

Mavor.

N. I. DAWKINS, Town Clerk.

TOWN PLANNING AND DEVELOPMENT ACT 1928 (AS AMENDED).

Advertisement of Approved Town Planning Scheme Amendment.

> City of Canning Town Planning Scheme No. 23-Amendment No. 7.

S.P.C. 853-2-16-19, Pt. 7.

IT is hereby notified for public information, in accordance with section 7 of the Town Planning and Development Act 1928 (as amended) that the Minister for Planning approved the City of Canning Town Planning Scheme Amendment on 5 December 1985 for the purpose of amending the Scheme Maps by alterations to the Maps as depicted on the amending Plan adopted by Council on 11 February 1985. E. TACOMA,

N. I. DAWKINS,

Town Clerk.

Mayor.

Town Clerk.

#### TOWN PLANNING AND DEVELOPMENT ACT 1928 (AS AMENDED).

Advertisement of Approved Town Planning Scheme Amendment.

> City of Canning Town Planning Scheme No. 16-Amendment No. 353.

S.P.C. 853-2-16-18, Pt. 353.

IT is hereby notified for public information, in accordance 11 is hereby notified for public information, in accordance with section 7 of the Town Planning and Development Act 1928 (as amended) that the Minister for Planning approved the City of Canning Town Planning Scheme Amendment on 5 December 1985 for the purpose of amending the Scheme Text by deleting the existing Clause 40, and substituting the following new Clause 40:

"40. Averaging of Setbacks: In any of the residential zones, the setback of a building from a street or rear boundary may be reduced, provided the area contained by the boundary and the building projected on to that boundary is not less than would be the case were the minimum setbacks complied with; and provided also that where part of a building is proposed nearer than 6 metres to the street alignment, the consent of Council, to such shall be obtained."

E. TACOMA,

## Mayor.

N. I. DAWKINS, Town Clerk.

## TOWN PLANNING AND DEVELOPMENT ACT 1928 (AS AMENDED).

Notice that a Town Planning Scheme Amendment has been Prepared and is Available for Inspection.

> City of Melville Town Planning Scheme No. 3-Amendment No. 6.

S.P.C. 853-2-17-10, Pt. 6.

NOTICE is hereby given that the City of Melville in pursu-ance of its powers under the Town Planning and Develop-ment Act 1928 (as amended) has prepared a Town Planning Scheme amendment for the purpose of rezoning Lot 13 Kitchener Road, Myaree from Residential B to Public Use Reserve and Lot 54 Kitchener Road, Myaree from Industrial 1 to Public Use Reserve.

All plans and documents setting out and explaining the amendment have been deposited at Council Offices, Almondbury Road, Ardross 6153 and will be open for inspetion without charge during the hours of 9.00 a.m. to 4.00 p.m. on all days of the week except Saturdays, Sundays and Public Holidays until and including 17 January 1986.

The plans and documents have also been deposited at the office of the State Planning Commission, Perth and will similarly be open for inspection for the same period between the hours of 8.00 a.m. and 4.00 p.m.

Any person who desires to make a submission on the amendment should make the submission in writing in the form prescribed by the regulations and lodge it with Town Clerk, City of Melville, P.O. Box 130, Applecross 6153, on or before 17 January 1986.

L. O. DELAHAUNTY, Acting Town Clerk.

#### TOWN PLANNING AND DEVELOPMENT ACT 1928 (AS AMENDED).

Notice that a Town Planning Scheme Amendment has been Prepared and is Available for Inspection.

> City of Subiaco Town Planning Scheme No. 3—Amendment No. 1.

S.P.C. 853-2-12-3, Pt. 1.

NOTICE is hereby given that the City of Subiaco in pursu-ance of its powers under the Town Planning and Develop-ment Act 1928 (as amended) has prepared a Town Planning Scheme Text by including in Appendix 2—Additional and restricted use permits, the additional use of the existing building on Lots 12 and 13, Suburban Lot 187 (No. 11) Hamilton Street, as Office and Consulting Rooms.

All plans and documents setting out and explaining the amendment have been deposited at Council Offices, Rokeby Road, Subiaco 6008 and will be open for inspection without 44611-4

charge during the hours of 9.00 a.m. to 4.00 p.m. on all days of the week except Saturdays, Sundays and Public Holidays until and including 24 January 1986.

The plans and documents have also been deposited at the office of the State Planning Commission, Perth and will similarly be open for inspection for the same period between the hours of 8.00 a.m. and 4.00 p.m.

Any person who desires to make a submission on the amendment should make the submission in writing in the form prescribed by the regulations and lodge it with Town Clerk, City of Subiaco, P.O. Box 270, Subiaco 6008, on or before 24 January 1986.

J. F. R. McGEOUGH, Town Clerk.

## TOWN PLANNING AND DEVELOPMENT ACT 1928 (AS AMENDED).

Notice that a Town Planning Scheme Amendment has been Prepared and is Available for Inspection.

City of Subiaco Town Planning Scheme No. 3—Amendment No. 2.

S.P.C. 853-2-12-3, Pt. 2.

NOTICE is hereby given that the City of Subiaco in pursu-ance of its powers under the Town Planning and Develop-ment Act 1928 (as amended) has prepared a Town Planning Scheme amendment for the purpose of amending the Scheme Text by including in Appendix 2—Additional use and restricted use permits, the additional use of Lot 31, Suburban Lot 284 (No 441 Rokeby Road) for the care, maintenance and treatment of the aged.

All plans and documents setting out and explaining the amendment have been deposited at Council Offices, Rokeby Road, Subiaco 6008 and will be open for inspection without charge during the hours of 9.00 a.m. to 4.00 p.m. on all days of the week except Saturdays, Sundays and Public Holidays until and including 24 January 1986.

The plans and documents have also been deposited at the office of the State Planning Commission, Perth and will similarly be open for inspection for the same period between the hours of 8.00 a.m. and 4.00 p.m.

Any person who desires to make a submission on the amendment should make the submission in writing in the form prescribed by the regulations and lodge it with Town Clerk, City of Subiaco, P.O. Box 270, Subiaco 6008, on or before 24 January, 1986.

J. F. R. McGEOUGH. Town Clerk.

#### TOWN PLANNING AND DEVELOPMENT ACT 1928 (AS AMENDED).

Notice that a Town Planning Scheme Amendment has been Prepared and is Available for Inspection.

> City of Subiaco Town Planning Scheme No. 3-Amendment No. 3.

S.P.C. 853-2-12-3, Pt. 3.

NOTICE is hereby given that the City of Subiaco in pur-suance of its powers under the Town Planning and Develop-ment Act 1928 (as amended) has prepared a Town Planning Scheme amendment for the purpose of amending the Scheme map to include that portion of Lot 2 Suburban Lot A396 (No. 8) Peel Street, which was formerly part of Jolimont Terrace, within the Residential R30 Zone.

All plans and documents setting out and explaining the amendment have been deposited at Council Offices, Rokeby Road, Subiaco, 6008 and will be open for inspection without charge during the hours of 9.00 a.m. to 4.00 p.m. on all days of the week except Saturdays, Sundays and Public Holidays until and including 17 January 1986.

The plans and documents have also been deposited at the office of the State Planning Commission, Perth and will similarly be open for inspection for the same period between the hours of 8.00 a.m. and 4.00 p.m.

Any person who desires to make a submission on the amendment should make the submission in writing in the form prescribed by the regulations and lodge it with Town Clerk, City of Subiaco, P.O. Box 270, Subiaco, 6008, on or before 17 January 1986.

> J. F. R. McGEOUGH, Town Clerk.

#### TOWN PLANNING AND DEVELOPMENT ACT 1928 (AS AMENDED).

Notice that a Town Planning Scheme Amendment has been Prepared and is Available for Inspection.

City of Wanneroo Town Planning Scheme No. 1—Amendment No. 315.

S.P.C. 853-2-30-1, Pt. 315.

NOTICE is hereby given that the City of Wanneroo in pursuance of its powers under the Town Planning and Development Act 1928 (as amended) has prepared a Town Planning Scheme amendment for the purpose of rezoning Lot 5500 Alexander Drive, Alinjarra from Special Zone (Restricted Use) Car Park to Residential Development.

All plans and documents setting out and explaining the amendment have been deposited at Council Offices, Boas Avenue, Joondalup, 6065 and will be open for inspection without charge during the hours of 8.45 a.m. to 4.45 p.m. on all days of the week except Saturdays, Sundays and Public Holidays until and including 20 March 1986.

The plans and documents have also been deposited at the office of the State Planning Commission, Perth and will similarly be open for inspection for the same period between the hours of 8.00 a.m. and 4.00 p.m.

Any person who desires to make a submission on the amendment should make the submission in writing in the form prescribed by the regulations and lodge it with Town Clerk, City of Wanneroo, P.O. Box 21, Wanneroo 6065, on or before 20 March 1986.

> R. F. COFFEY, Town Clerk.

#### TOWN PLANNING AND DEVELOPMENT ACT 1928 (AS AMENDED).

Notice that a Town Planning Scheme Amendment has been Prepared and is Available for Inspection.

Town of Albany Town Planning Scheme No. 1A—Amendment No. 13.

#### S.P.C. 853-5-2-15, Pt. 13.

NOTICE is hereby given that the Town of Albany in pursuance of its powers under the Town Planning and Development Act 1928 (as amended) has prepared a Town Planning Scheme amendment for the purpose of creating Lot 5, Albany Highway as a Special Site with the additional use "Retailing of Primary Produce" and including in the Scheme Text a definition of "Primary Produce".

All plans and documents setting out and explaining the amendment have been deposited at Council Offices, 221 York Street, Albany 6330 and will be open for inspection without charge during the hours of 10.00 a.m. to 4.00 p.m. on all days of the week except Saturdays, Sundays and Public Holidays until and including 31 January 1986.

The plans and documents have also been deposited at the office of the State Planning Commission, Perth and will similarly be open for inspection for the same period between the hours of 8.00 a.m. and 4.00 p.m.

Any person who desires to make a submission on the amendment should make the submission in writing in the form prescribed by the regulations and lodge it with Town Clerk, Town of Albany, P.O. Box 484, Albany 6330 on or before 31 January 1986.

> I. R. HILL, Town Clerk.

#### TOWN PLANNING AND DEVELOPMENT ACT 1928 (AS AMENDED).

Notice that a Town Planning Scheme Amendment has been Prepared and is Available for Inspection.

> Shire of Albany Town Planning Scheme No. 3—Amendment No. 61.

S.P.C. 853-5-4-5, Pt. 61.

NOTICE is hereby given that the Shire of Albany in pursuance of its powers under the Town Planning and Development Act 1928 (as amended) has prepared a Town Planning Scheme amendment for the purpose of rezoning Lot 3 Plantagenet Location 33 on (Diagram 30151) Frenchman Bay Road, Robinson from "Motel" zone to "Residential" zone. All plans and documents setting out and explaining the amendment have been deposited at Council Offices, Mercer Road, Albany 6330 and will be open for inspection without charge during the hours of 9.00 a.m. to 4.00 p.m. on all days of the week except Saturdays, Sundays and Public Holidays until and including 24 January 1986.

The plans and documents have also been deposited at the office of the State Planning Commission, Perth and will similarly be open for inspection for the same period between the hours of 8.00 a.m. and 4.00 p.m.

Any person who desires to make a submission on the amendment should make the submission in writing in the form prescribed by the regulations and lodge it with Shire Clerk, Shire of Albany P.O. Box 809, Albany 6330 on or before 24 January 1986.

> D. J. CUNNINGHAM, Shire Clerk.

#### TOWN PLANNING AND DEVELOPMENT ACT 1928 (AS AMENDED)

Advertisement of Approved Town Planning Scheme Amendment.

Shire of Kalamunda District Planning Scheme No. 2—Amendment No. 7.

S.P.C. 853-2-24-16 Pt. 7.

IT is hereby notified for public information, in accordance with section 7 of the Town Planning and Development Act 1928 (as amended) that the Minister for Planning approved the Shire of Kalamunda Town Planning Scheme Amendment on 5 December 1985 for the purpose of re-classifying Lots 65 and 66 Grove Road, Walliston from Local Reservation—Recreation/Open Space to Residential with a R Code of R10.

P. J. MARJORAM, President.

E. H. KELLY,

Shire Clerk.

#### TOWN PLANNING AND DEVELOPMENT ACT 1928 (AS AMENDED).

Advertisement of Approved Town Planning Scheme Amendment.

Shire of Kalamunda District Planning Scheme No. 2—Amendment No. 12.

S.P.C. 853-2-24-16, Pt. 12.

IT is hereby notified for public information, in accordance with section 7 of the Town Planning and Development Act 1928 (as amended) that the Minister for Planning approved the Shire of Kalamunda Town Planning Scheme Amendment on 5 December 1985 for the purpose of amending the Scheme Text by:

in Appendix "C" Column (b) for special Rural Zone area No. 10 amending sub paragraph No (1) to Subdivision of Special Rural Zone Area No. 10 to be generally in accordance with Subdivisional Guide Plan No. 10-1.

P. J. MARJORAM,

President.

E. H. KELLY, Shire Clerk.

TOWN PLANNING AND DEVELOPMENT ACT 1928 (AS AMENDED).

Notice that a Town Planning Scheme Amendment has been Prepared and is Available for Inspection.

> Shire of Kalamunda Town Planning Scheme No. 2—Amendment No. 23.

S.P.C. 853-2-24-16, Pt. 23.

NOTICE is hereby given that the Shire of Kalamunda in pursuance of its powers under the Town Planning and Development Act 1928 (as amended) has prepared a Town Planning Scheme amendment for the purpose of rezoning the northern portion of Lot 2, Corner Hale Road and Dawson Avenue from Residential R12.5 to Residential R30. All plans and documents setting out and explaining the amendment have been deposited at Council Offices, 2 Rail-way Road, Kalamunda 6076 and will be open for inspection without charge during the hours of 9.00 a.m. to 4.30 p.m. on all days of the week except Saturdays, Sundays and Public Holidays until and including 31 January 1986.

The Plans and documents have also been deposited at the office of the State Planning Commission, Perth and will similarly be open for inspection for the same period between the hours of 8.00 a.m. and 4.00 p.m.

Any person who desires to make a submission on the amendment should make the submission in writing in the form prescribed by the regulations and lodge it with Shire Clerk, Shire of Kalamunda, P.O. Box 42, Kalamunda 6076 on or before 31 January 1986.

E. H. KELLY, Shire Clerk.

\$

\$

## CITY OF GOSNELLS. STATEMENT OF RECEIPTS AND PAYMENTS FOR THE YEAR ENDED 30th JUNE 1985.

Receipts.

	\$
Rates	5 443 093.78
Licences	$100\ 248.39$
Government Grants and Recoups	1444578.72
Statutory Road Grants	$649\ 870.00$
Income from Property	618067.97
Sanitation Charges	$1\ 429\ 829.97$
Town Planning	
Cemetery Receipts	
Fines and Penalties	$13\ 835.16$
Other Fees	6220.55
Addie Mills Senior Citizens' Centre	51926.37
All Other Revenue	$1\ 071\ 661.94$
Contribution to Works	$251 \ 497.19$
Job Creation Projects	$173\ 737.29$
Private Works	226765.25
Liddelow Homestead Arts and Crafts Committee	11977.00
Recouped from Loans	805 255.83
Recouped from Loans Recoup from Reserve Fund	3 126.24
	$$12\ 301\ 691.65$

Payments

Administration-	•
Staff	548 334,58
Members Section	66 927.64
Debt Service	1 684 828.07
Public Works and Services	
Parks, Gardens and Reserves	1 131 193.27
Buildings, Construction and Equipment	532 524.15
Buildings, Maintenance	
Swimming Pool	145 118.36
Swimming Pool Municipal Golf Links	106 831.82
Town Planning	219 767.86
Health Services	162 551.84
Sanitation	
Prevention of Decease	
Other Health Expenses	
Addie Mills Senior Citizens' Centre	
Bushfire Control	173 885.20
Building Control	229 318.89
Building Control Public Works Overhead—Unallocated	36 404.32
Plant Machinery and Tools	432 960.60
Operation Costs	77 432.84
Plant, Machinery and Tools Operation Costs—Unallocated Materials—Unallocated	85 247.99
Donations and Grants	64 909.20
Other Works and Services—	04000.20
Library Service	326 154.15
Library Service Ranger and Pound Control	94 497.64
Recreation and Community Services	43 313.04
Other Services	62 113.92
Transfer to Reserve Fund	109 500.00
Transfer to Trust Fund	52 873.56
All Other Expenditure	
Job Creation Projects	276 859.00
Private Works	256 686.78
Town Planning Capital Expenditure—	200 000.10
T.P.S. No. 10	510.00
T.P.S. No. 9	1 000.00
Liddelow Homestead	
Community Arts Projects	4 996.69 21 631.34
Recoup Loan Funds	644 237.38
Suspense Account	26 899.47
Suspense Account	
	\$11 635 786.00
Summary.	

Credit Balance 1 July 1984 Receipts as per Statement	\$ 266 688.79 12 301 691.65
Payments as per Statement	$\begin{array}{c} 12\ 568\ 380.44\\ 11\ 635\ 786.00\end{array}$
Credit Balance as at 30 June 1985	\$932 594.44

#### BALANCE SHEET AS AT 30 JUNE 1985.

Assets.	
Current Assets	
Non Current Assets	2 295 648.20
Deferred Assets	
Reserve Fund Contra	258 804.59
Fixed Assets	10 994 715.91
	\$15 584 805.90

#### Liabilities.

\$ 135 407.81 Current Liabilities..... Non Current Liabilities.... Deferred Liabilities..... 731 822 74 8 935 601.57 \$10 802 832.12 SUMMARY.

\$ 15 584 805.90 10 802 832.12 Total Assets..... Total Liabilities ..... \$4 781 973.78

We hereby certify that the figures and particulars above are correct. L. G. RICHARDSON,

Mayor.

G. WHITELEY, Town Clerk.

#### Auditors' Report.

We have aufdited the attached accounts of the City of Gosnells for the year ended 30 June 1985, being the Statement of Receipts and Payments, Balance Sheet, Adjustment Account and Municipal Accumulation Account, in accord-ance with Australian Auditing Standards.

In our opinion:---

- (a) The accompanying accounts, being the Statement of Receipts and Payments, Balance Sheet, Adjustment Account and Municipal Accumulation Account, are in accordance with the books of the Council and have been prepared in accordance with the provisions of the Local Government Accounting Directions and the accounting policies stated in Note 1 to the Accounts, so as to give a true and fair view of—
  - (i) the cash receipts and payments of the Council for the year ended 30 June 1985; and
  - (ii) the financial position of the Council as at 30 June 1985.
- The accounting records required by the Local Government Act to be kept by the Council have been properly kept in accordance with the provisions of that Act. (b)

McLAREN & STEWART.

Chartered Accountants. K. R. COOKE,

Partner.

#### SHIRE OF BROOME.

## STATEMENT OF RECEIPTS AND PAYMENTS FOR THE PERIOD ENDED 30 JUNE 1985.

Receipts

	\$
Rates	443 924.50
Licences	8 966.28
Government Grants	1 028 450.78
Income from Property	
Sanitation Charges	
Fines and Penalties	
All other receipts	$1\ 230\ 941.44$
	\$3 972 033.02
Payments.	

\$ 194 708.70 23 128.37 1 310 480.77 951 300.89 65 320.00 118 014.17 162.09 21 108.49 67 344.09 662.00 23 263.93 2 021.92 2 021.92 555 560.83 39 205.00 553 312.65 557 619.30 1055 087.20 Vermin Services Bushfire Control Building Control Cenetery Maintenance Purchase of Plant, Machinery and Tools Donations and Grants Other Works and Services All other expenditure. \$4 055 087.20

#### SUMMARY.

Debit Balance as per bank 1/7/84 Receipts as per Statement	$195\ 497.56\ 3\ 972\ 033.00$
Payments as per Statement	$3\ 776\ 535.46\ 4\ 055\ 087.20$
	$278\ 551.74$

BALANCE SHEET AS AT 30 JUNE 1985

#### Assets.

	\$
Current Assets	46 832.80
Non-Current Assets	$13\ 306.10$
Deferred Assets	6 758.997.57
Fixed Assets	4847830.70
	11 666 967 17

\$

#### Liabilities.

Current Liabilities	278 551.74
Non Current Liabilities	
Deferred Liabilities	10 538 969.87
	10 826 128.87
Total Assets	11 666 967.17
Total Liabilities	10 826 128.87
	840 838.30

We hereby certify that the figures and particulars above are correct.

K. A. S. MALE, President.

D. L. HAYNES, Shire Clerk.

#### Report of the Auditor.

- The accounts of the Shire of Broome are prepared on the basis of historical cost. In preparing its balance sheet it is not the policy of the Council to:-(a) calculate depreciation to write off the cost of each fixed asset over its estimated useful life, and
  - (b) recognise all liabilities which exist at balance date.
- The policy at (a) complies with the requirements of the Local Government Act and the Accounting Directions, although it is not in accordance with gener-ally accepted accounting standards.
- 3. The policy at (b) does not comply with the Local Government Act, which requires an annual statement showing the assets and liabilities of the Coun-cil, not does it comply with generally accepted accounting standards, although it is consistent with previous years.
- autnough it is consistent with previous years.
  4. I have, with the assistance of my staff, audited the books of the Shire of Broome for the year ended 30th June, 1985. In my opinion, the balance sheet, statement of receipts and payments, adjustment account and municipal accumulation account are in agreement with the books and records of the Council, and, subject to my comments in paragraph 3, are prepared on a basis consistent with the Local Government Act and the Accounting Directions.

R. G. HOWARD, Horwath & Horwath, Chartered Accountants.

#### SHIRE OF CARNAMAH.

## STATEMENT OF RECEIPTS AND PAYMENTS FOR THE YEAR ENDED 30 JUNE 1985.

(Abridged Version.) Receipts.

	\$
Rates Income	468 356.29
Licences	1556.72
Government Grants and Recoups	757 004.28
Income from Property	55 788.84
Sanitation Income	16 176.00
Town Planning-Sale of Land	11 850.00
Fines and Penalties	70.00
Cemetery Receipts	498.90
Other Fees-Meat Inspection	1 643.50
All other Revenue	20682.55
Private Works and Contributions	265782.53
Sale of Plant and Other Assets	84 812.00
	\$1 684 221.61

Payments.

r dymento.	
	\$
Administration	117 622.16
Members	17418.74
Debt Service	302 736.63
Public Works and Services:	
Road Construction	314 204.00
Road Maintenance	90 546.02
Recreation Centre Construction	360 000.00
Community Employment Programme	5 113.86
	10 524.89
JOLOR Works Heritage Grant Expenditure	1 326.00
Street Lighting	7 855.92
Street Lighting Parks and Recreation Construction	18 136.31
Parks and Recreation Maintenance	94 489.16
Building Construction	3 195.66
Building Construction Building Furniture and Equipment	32 957.09
Building Maintenance	90 538.16
Water Supplies	14 122.37
Town Planning	15 944.25
Health Services	13 733.77
Sanitation	18 580.66
Other Services	3 656.82
Bush Fire Control	1 036.54
Cemetery	3 012.38
Public Works Overheads Unallocated	524.31
Plant Mashinem Taola	71 865.29
Plant, Machinery, Tools Operation Costs UnallocatedCr.	792.72
Donations and Grants	225.00
Other Works and Services	45 656.71
Uther works and bervices	45 000.00
Transfer to Reserve Funds	17 851.78
Sundry Expenditure	
Refunds and Advances (Nett)	1 322.00
_	\$1 684 404.34
SUMMARY.	
	\$
Relance brought forward 1/7/84	66 226 53

Balance brought forward 1/7/84o/d Add: Payments as per this Statement	$^{\diamond}_{66\ 226.53}$ 1 684 404.34
Less: Receipts as per this Statement	$1\ 750\ 630.87 \\ 1\ 684\ 221.61$
o/d	\$66 409.26

#### BALANCE SHEET AS AT 30 JUNE 1985. Assets.

	\$
Current Assets	45 336.67
Non-Current Assets	51586.12
Deferred Assets	195 266.07
Fixed Assets	2 406 652.22
-	\$2 698 841.08
Liabilities.	
	\$
Current Liabilities	102 057.21
Non-Current Liabilities	18677.46
Deferred Liabilities	$1\ 253\ 612.75$
-	\$1 374 347.42
SUMMARY.	
	\$
Total Assets	2 698 841.08
Total Liabilities	1 374 347.42
Municipal Accumulation Account Surplus	\$1 324 493.66
-	

We hereby certify that the figures and particulars contained in the above are correct.

A. F. GOULD, President.

R. S. DUTCH, Shire Clerk.

I have with the assistance of my staff audited the Shire of Carnamah for the year ended 30 June 1985 in accordance with Australian Auditing Standards. In my opinion, the balance sheet, statement of receipt and payments ad-justment account and municipal accumulation account are prepared on a basis consistent with the Local Government Act Accounting Directions, and are in agreement with the books and records of the Shire.

G. F. BRAYSHAW, Bentley & Co., Chartered Accountants.

\$29 660.11

## SHIRE OF GNOWANGERUP. STATEMENT OF RECEIPTS AND PAYMENTS FOR THE YEAR ENDED 30 JUNE 1985.

Receipts.

	\$
Rates	720 819.46
Licences	194 145.37
Government Grants—Roads	388 802.00
Other Grants	349 102.14
Income from Property	62 867.53
Sanitation Charges	28 981.40
Fines and Penalties	366.95
Cemetery Receipts	521.00
Vermin Šervices	37.50
All Other Receipts	$172\ 535.76$
Refunds	1 267.84
	\$1 919 446.95

Payments.

Administration-	\$
Staff Section	$158\ 042.45$
Members Section	18 847.56
Debt Service	256 067.92
Public Works and Services	805 506.29
Parks, Gardens and Recreation Grounds	66 776.07
Buildings Construction and Equipment	43897.37
Building Maintenance	84 712.10
Town Planning	3944.35
Health Services	13 176.37
Sanitation	40238.38
Vermin Services	
Bush Fire Control	5 464.74
Traffic Control	8171.47
Building Control	18770.71
Cemeteries	5 030.87
Public Works Overheads (over allocated)	Cr. 9 505.38
Plant, Machinery and Tools Plant Operation Costs (under allocated)	59 262.55
Plant Operation Costs (under allocated)	8806.34
Materials (under allocated)	662.29
Payment to MRD Trust Fund	166 483.40
'I'ransfer Fees Remitted	2 4 70.00
Donations and Grants	
Library Operating Expenses	9 954.38
Other Works and Services	
All Other Expenditure	
Transfers and Refunds	5 580.99
	\$1 951 797.45
SUMMARY.	
	\$
Credit Balance 1 July 1984	
Receipts as per Statement	1 919 446.95
receipto ao per boundation	
	1 922 137.34
Payments as per Statement	1 951 797.45

Debit Balance 30 June 1985.....

#### BALANCE SHEET AS AT 30 JUNE 1985 Assets.

	\$
Current Assets	72937.57
Non-Current Assets	17 198.46
Reserve Fund Contra	5826.27
Fixed Assets	1 747 727.20
	\$1 843 689.50
Liabilities.	
	\$
Current Liabilities	34 316.91
Non-Current Liabilities	25 926.82
Deferred Liabilities	$1\ 034\ 622.50$
-	\$1 094 866.23
SUMMARY.	
	\$
Total Assets	1 843 689.50
Total Liabilities	1 094 866.23
Municipal Accumulation Account Surplus	\$748 823.27

We hereby certify that the figures and particulars as shown above are correct.

M. G. HOUSE,	President.
P. A. ANNING,	Shire Clerk.

I have examined the accounts of the Shire of Gnowangerup for the financial year ended 30 June 1985. The accounts are in order and properly kept in accordance with provisions of the Local Government Act and the accounting directions.

The Balance Sheet and related financial reports for the year ended 30 June 1985 are, in my opinion, prepared in a manner which is in substantial compliance with the Local Government Act Accounting Directions and reflect a true and fair view of the affairs of the Shire.

M. J. BREMAN, Local Government Auditor.

\$

\$1 898 473.43

#### SHIRE OF LAKE GRACE. STATEMENT OF RECEIPTS AND PAYMENTS FOR THE YEAR ENDED 30 JUNE 1985.

Receipts.

Rates	723 310.87
Licences	1 466.46
Government Grants	876 330.31
Income from Property	90 611.51
Sanitation	$31\ 403.77$
Fines and Penalties	90.00
Cemetery Receipts	1075.00
Town Planning	7000.00
Vermin	120.00
All Other Revenue	108012.59
All Other Receipts	222 963.69
	\$2 062 384.20

Payments.

	\$
Administration Staff Section	130 677.98
Members Section	21509.01
Debt Service	442 288.76
Public Works and Services	754 086.75
Reserves Construction	52710.78
Reserves Maintenance	89 410.07
Buildings Construction and Equipment	19 497.34
Buildings Maintenance	82 317.86
Town Planning	24.00
Building Control	110.00
Health Services	26 335.27
	37 255.64
Sanitation	
Vermin Services	3 174.70
Bush Fire Control	5427.78
Cemeteries	1 818.62
Public Works Overheads	8 660.31
Plant, Machinery, Tools	143 175.26
Plant Operation CostsCr.	2550.42
Materials	4 691.01
Materials	623.48
Donations and Grants	
Other Works and Services	39 877.70
Transfer to Reserve Funds	46 733.55

#### SUMMARY.

Debit Balance 1/7/84Dr. Receipts for 84/85	\$ 54 359.49 2 062 384.20
Payments for Year 84/85	$\begin{array}{c} 2\ 008\ 024.71\ 1\ 898\ 473.43 \end{array}$
Credit Balance 30/6/85Cr.	\$109 551.28

#### BALANCE SHEET AS AT 30 JUNE 1985.

#### Assets.

	\$
Current Assets	$123 \ 133.75$
Stock on Hand	12 229.57
Non-Current Assets	78 974.80
Deferred Assets	398 994.05
Reserve Fund Contra	
Fixed Assets	2 936 122.84
	\$3 579 293.78

#### Liabilities

Current Liabilities Non-Current Liabilities Deferred Liability	56 340.15
	\$2 044 589.79 \$
Total Assets Total Liabilities	$\begin{array}{c} 3 \ 579 \ 293.78 \\ 2 \ 044 \ 589.79 \end{array}$
Municipal Accumulation Account (Surplus)	\$1 534 703.99

We hereby certify that the figures as detailed are correct.

#### L. H. ELLIOTT,

L. W. GRIFFITHS, Shire Clerk.

President.

I have examined the accounts of the Shire of Lake Grace for the financial year ended 30 June 1985. The accounts are in order and properly kept in accordance with provisions of the Local Government Act and the accounting directions.

The Balance Sheet and related financial reports for the year ended 30 June 1985, are, in my opinion, prepared in a manner which is in substantial compliance with the Local Government Accounting Directions and reflect a true and fair view of the affairs of the Shire.

M. J. BREMAN, Local Government Auditor.

## LOCAL GOVERNMENT ACT 1960.

#### Town of Claremont.

IT is hereby notified for public information that Mr. Brian Keith Wishart is appointed as Parking Inspector/Litter Inspector as from 2 December 1985 under the provisions of the Local Government Act.

The appointment of Collene Longmore is hereby cancelled.

> D. H. TINDALE, Town Clerk.

#### TOWN OF NORTHAM.

IT is hereby notified for general information that Mr. Keith Wayne Beer has been appointed Building Surveyor to the Town of Northam from 16 December to 17 January 1986.

B. H. WITTBER,

Town Ćlerk.

## SHIRE OF DALWALLINU.

#### Acting Shire Clerk.

IT is hereby notified that Lewis Edward Hills has been appointed Acting Shire Clerk from 23 December 1985 to 17 January 1986 inclusive, during the absence of the Shire Clerk on annual leave.

> W. M. DINNIE, President.

#### SHIRE OF DONNYBROOK/BALINGUP.

#### Acting Shire Clerk.

IT is hereby notified for public information that Noel Moir Welsh has been appointed Acting Shire Clerk from 20 December 1985 to 17 January 1986 inclusive during the absence of the Shire Clerk on Annual Leave.

K. C. FOWLER,

President.

#### SHIRE OF GOOMALLING.

IT is hereby notified for public information that Mr. Robert Eric Boardman has been appointed Building Surveyor for the Shire of Goomalling as from 1 April 1985.

The appointment of Mr. Alan Osborne as Building Surveyor for the Shire of Goomalling is cancelled as from 31 March 1985.

By Order of the Council.

G. W. MORRIS, Shire Clerk.

#### SHIRE OF KATANNING.

IT is hereby notified that Mr. Maxwell Louis Lewis has been appointed to the following positions with the Katanning Shire Council, effective from 31 January 1978.

Ranger

Litter Inspector

Parking Inspector

and is an "authorised Person" under section 665B of the Local Government Act, Dog Act, and any Council By-laws which he is directed to act.

> T. S. RULAND, Shire Ćlerk.

## LOCAL GOVERNMENT ACT 1960.

#### Shire of West Pilbara.

IT is hereby notified that Mr. D. I. W. Talbot has been appointed Building Surveyor of the Shire of West Pilbara for the period 20 December 1985 to 6 January 1986 during the absence of the Building Surveyor on Annual Leave.

D. G. McCUTCHEON,

Shire Clerk.

## LOCAL GOVERNMENT ACT 1960. CITY OF PERTH SUPERANNUATION FUND ACT 1934-1979.

#### City of Perth.

NOTICE is hereby given that in pursuance of the powers conferred upon it by the abovementioned Acts and all other powers enabling it, the Council of the City of Perth resolved on 16 December 1985 to approve an amendment to the City of Perth Superannuation Fund Scheme.

The purport of the amendment is to more clearly define the meaning of the word "service" in relation to benefit entitlements.

The proposed amendment is available for inspection by ratepayers for a period of two months from 3 January 1986 at the office of the Town Clerk, Council House, 27 St George's Terrace, Perth, between the hours of 10.00 a.m. and 4.00 p.m., Monday to Friday, excluding public holidays.

Dated this 17th day of December, 1985

M. A. MICHAEL, Lord Mayor.

Town Clerk.

R. F. DAWSON,

#### LOCAL GOVERNMENT ACT 1960.

#### City of Armadale.

#### Notice of Intention to Borrow.

Proposed Loan (No. 229) Construction of Roads \$151 400.

Proposed Loan (No. 231) Construction of Reserves \$40 000.

PURSUANT to section 610 of the Local Government Act 1960 the City of Armadale gives notice that it proposes to borrow by the sale of a debenture or debentures on the following terms and conditions and the following purposes: For a period of 10 years, initially for four years at the current ruling rate of interest to be re-negotiated for four years and then two years at the then ruling rate of interest repayable at the office of the Perth Building Society, 95 William Street, Perth by half-yearly instalments of principal and interest for the purposes of:

Loan 229: Construction of Roads-\$151 400.

Loan 231: Construction of Reserves-\$40 000.

Plans, specifications and estimates of costs thereof and the statement required by section 609 are open for inspection at the office of the Council, Orchard Avenue, Armadale for 35 days after publication of this notice.

Dated this 17th day of December, 1985.

I. K. BLACKBURN,

Mayor

J. W. FLATOW, Town Clerk.

#### LOCAL GOVERNMENT ACT 1960.

Town of Geraldton.

#### Notice of Intention to Borrow.

Proposed Loan (No. 195) of \$20 000.

PURSUANT to section 610 of the Local Government Act 1960, Geraldton Town Council hereby gives notice of its intention to borrow money by the sale of a debenture on the following terms and for the following purpose: \$20 000 repayable over a period of ten (10) years in equal half-yearly instalments of principal and interest. Purpose: Reticulating the Spalding Park Golf Course.

Plans, specifications and estimates as required by section 609 of the Act are open for inspection at the Civic Centre during normal office hours for a period of 35 days following publication of this notice.

Note: All payments of principal and interest will be paid by the Spalding Park Golf Club and there should be no call on the ratepayers.

Dated this 16th day of December, 1985.

P.G.COOPER.

Mayor.

G. K. SIMPSON, Town Clerk.

#### LOCAL GOVERNMENT ACT 1960.

#### Shire of Busselton.

Notice of Intention to Borrow.

Proposed Loan No. 159-\$42 000.

PURSUANT to section 610 of the Local Government Act 1960, the Shire of Busselton hereby gives notice that it proposes to borrow money, by the sale of Debentures, Re-payable at the office of the lender by equal half-yearly instalpurpose: Loan No. 159-\$42 000-Five Year Term (Refinance Loan No. 135 for Rubbish site, Reticulation and Parking).

Plans, Specifications and estimates as required by section 609 are available for inspection at the office of the Council during business hours for thirty-five (35) days after publication of this notice.

Dated this 9th day December, 1985.

T. B. HOUSE,

President.

B. N. CAMERON,

Shire Clerk.

#### LOCAL GOVERNMENT ACT 1960.

Shire of Dowerin.

#### Notice of Intention to Borrow.

#### Proposed Loan No. 83-\$20 000.

PURSUANT to section 610 of the Local Government Act 1960, the Dowerin Shire Council gives notice that it proposes to borrow money by the sale of a debenture or debentures on the following terms for the following purpose: \$20 000 for a period of five years, free of interest repayable at the Grain Pool of W.A., West Perth by 10 equal six-monthly instalments. Purpose: to assist in the construc-tion of two additional Aged Homes Units, in Dowerin.

Plans, specifications and estimates and a statement as required by section 609 of the Act, are open for inspection by ratepayers at the office of the Council during ordinary office hours for thirty-five (35) days after the publication of this Notice.

Note: As the above loan debentures are being repaid by Dowerin Homes (Inc.) there are no costs to Ratepayers.

Dated this 12th day of December, 1985.

S. A. MacNAMARA,

President.

ALEX READ.

Shire Clerk.

Shire of Meekatharra

### Notice of Intention to Borrow.

Proposed Loan (No. 48) of \$27 500.

PURSUANT to section 610 of the Local Government Act 1960 the Shire of Meekatharra gives notice that it proposes to borrow money by the sale of debentures on the following terms and conditions for the following purpose: \$27 500 for a period of five (5) years with interest at ruling Treasury rates, repayable at the office of the Council by 10 equal half-yearly instalments of principal and interest. Purpose—purchase of residence.

Specification and estimates of cost as required by section 609 of the Act are available for inspection at the office of the Council during normal business hours for thirty-five (35) days after publication of this notice.

Dated this 29th day of November, 1985.

R.E.Y.O'CONNOR.

President.

L. P. STRUGNELL

Shire Clerk.

#### LOCAL GOVERNMENT ACT 1960.

City of Bunbury.

#### Sale of Land.

#### Department of Local Government, Perth, 10 December 1985.

LG: BY 4-6 G.

It is hereby notified for public information that His Excel-lency the Governor has directed under the provisions of section 266 of the Local Government Act 1960, that the City of Bunbury may sell Lot 219, being portion of Bunbury Lot 439, on Plan 13974, and being the whole of the land in Certificate of Title Volume 1641 Folio 141 to K. R. and V. J. Sawyer, by private treaty.

M. C. WOOD, Secretary for Local Government.

#### LOCAL GOVERNMENT ACT 1960.

City of Wanneroo.

#### Sale of Land

Department of Local Government, Perth, 10 December 1985.

LG: WN 4-6E<sup>2</sup>.

IT is hereby notified for public information that His Excellency the Governor has directed under the provisions of section 266 of the Local Government Act 1960, of the sale by the City of Wanneroo of the following land by private treaty:

- Lot 217 being portion of Swan Location 1586 on Diagram 52478 and being the whole of the land contained in Certificate of Title Volume 1476 Folio 750 to A. J. and L. G. Yaksich.
- 2. Lot 227 being portion of Swan Location 1586 on Plan 12576 and being the whole of the land contained in Certificate of Title Volume 1517 Folio 557 to W. J., J. W. and A. L. Richardson.

M. C. WOOD, Secretary for Local Government.

## LOCAL GOVERNMENT ACT 1960.

City of Wanneroo.

#### Sale of Land

Department of Local Government, Perth, 10 December 1985.

LG: WN 4-6WI.

IT is hereby notified for public information that His Excellency the Governor has directed under the provisions of section 266 of the Local Government Act 1970 that the City of Wanneroo may sell portion of Swan Location 1370, being Lot 1 on Plan 13488 and being the whole of the land contained in Certificate of Title Volume 1589 Folio 511 to J. J. Abdilla by private treaty.

M. C. WOOD, Secretary for Local Government.

#### LOCAL GOVERNMENT ACT 1960.

City of Wanneroo.

Sale of Land.

Department of Local Government, Perth 10 December 1985.

LG: WN 4-6 B2.

IT is hereby notified for public information that His Excel-lency the Governor has directed under the provisions of section 266 of the Local Government Act 1960, that the City of Wanneroo may sell Lot 146 being portion of Swan Lo-cation 1586 on Plan 12576 and being the whole of the land contained in Certificate of Title Volume 1517 Folio 537 to Adriano Giacomel by private treaty.

> M. C. WOOD, Secretary for Local Government.

#### LOCAL GOVERNMENT ACT 1960.

#### City of Wanneroo.

Sale of Land.

## Department of Local Government, Perth, 10 December 1985.

LG: WN 4-6 C2.

IT is hereby notified for public information that His Excel-lency the Governor has directed under the provisions of section 266 of the Local Government Act 1960, that the City of Wanneroo may sell Lot 125 being portion of Swan Lo-cation 1586 on Plan 14380 and being the whole of the land contained in Certificate of Title Volume 1659 Folio 126 to A. and A. Ricciardo by private treaty.

M. C. WOOD, Secretary for Local Government.

## LOCAL GOVERNMENT ACT 1960.

City of Wanneroo.

Sale of Land.

Department of Local Government, Perth, 10 December 1985.

LG: WN 4-6.

IT is hereby notified for public information that His Excellency the Governor has directed under the provisions of section 266 of the Local Government Act 1960 that the City of Wanneroo may sell Lot 289, being portion of Swan Lo-cation 1586 on Plan 12575 and being the whole of the land contained in Certificate of Title Volume 1517 to Bryric Pty Ltd by private treaty.

> M.C.WOOD. Secretary for Local Government.

LOCAL GOVERNMENT ACT 1960.

## Shire of Swan.

#### Sale of Land.

Department of Local Government, Perth, 10 December 1985.

LG: SW 4-6 G.

IT is hereby notified for public information that His Excellency the Governor has directed under the provisions of section 266 of the Local Government Act 1960, that the Shire of Swan may sell:—

- 1. Lot 417 being portion of Swan Location 14 and 14A on Plan 15164 and being the whole of the land contained in Certificate of Title Volume 1706 Folio 76 to P. G. and D. R. Jones;
- 2. Lot 419 being portion of Swan Location 14 and 14A on Plan 15164 and being the whole of the land contained in Certificate of Title Volume 1669 Folio 78 to R. Tutka;
- 423 being portion of Swan Location 14 and 14A on Plan 15164 and being the whole of the land contained in Certificate of Title Volume 1669 Folio 82 to S. J. and C. Brady;

by private treaty.

M. C. WOOD, Secretary for Local Government.

#### City of Stirling.

#### Lease of Land.

LG: ST 4-4.

IT is hereby notified for public information that His Excellency the Governor has directed under the provisions of section 267 of the Local Government Act 1960, that the City of Stirling may lease the following properties for a period of two years without calling public tender:—

- 1. Lot 487 being portion of Swan Location 1296 on Plan 3697 and being the whole of the land in Cer-tificate of Title Volume 1186 Folio 328 to Steven P. Post and Carole Post.
- 2. Lot 578 being portion of Swan Location 1296 on Plan 3697 and being the whole of the land comprised in Certificate of Title Volume 1154 Folio 698 to Greg Smith and Gail Smith.
- Portion of Lot 183 being portion of Perth Shire Location Au on Diagram 31089 and being the whole of the land comprised in Certificate of Title Volume 1557 Folio 991 to Clinton R. Hill and Mary M. Fernandez.

M.C.WOOD, Secretary for Local Government.

#### LOCAL GOVERNMENT ACT 1960.

Shire of Kalamunda.

Lease of Land.

Department of Local Government, Perth, 10 December 1985.

LG: KM 4-4; V2.

IT is hereby notified for public information that His Excellency the Governor has directed under the provisons of section 267 of the Local Government Act 1960, that the Shire of Kalamunda may lease an additional portion of Reserve 26843 to Wet and Wild Pty Ltd until 10 January 1997, without calling public tender.

M. C. WOOD, Secretary for Local Government.

## LOCAL GOVERNMENT ACT 1960.

Shire of Cunderdin.

Loan.

Department of Local Government, Perth, 10 December 1985.

LG: CD 3-8.

IT is hereby notified for public information that His Excellency the Governor approved of the construction of a Frail Aged Persons Hostel in Cubbine Street, Cunderdin, being declared a work and undertaking for which money may be borrowed under the provisions of Part XXVI of the Local Government Act 1960, by the Shire of Cunderdin.

> M.C.WOOD. Secretary for Local Government.

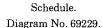
## LOCAL GOVERNMENT ACT 1960. City of Bayswater.

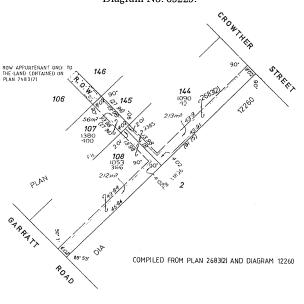
Closure of Private Street. Department of Local Government, Perth, 15 October 1985.

#### LG: BW 4-13.

IT is hereby notified for public information that His Excel-lency the Governor has approved under the provisions of section 297A of the Local Government Act 1960, the resolution passed by the City of Bayswater that the private street which is described as portion of Swan Location V and being portion of the land remaining in Certificate of Title Volume 1613 Folio 616 be closed, and the land contained therein be amalgamated with adjoining Lots 107 and 108 Garratt Road and Lot 144 Crowther Street, Bayswater.

> M.C.WOOD, Secretary for Local Government.





## LOCAL GOVERNMENT ACT 1960. City of South Perth.

Closure of Private Street.

Department of Local Government, Perth, 15 October 1985.


LG: SP 4-12.

IT is hereby notified for public information that His Excellency the Governor has approved under the provisions of section 297A of the Local Government Act the resolution passed by the City of South Perth that the private street passed by the City of South Ferth that the private street which is described as portion of Swan Location 40, being part of the land on Diagram 6053 and being part of the land comprised in Certificate of Title Volume 822 Folio 84 be closed, and the land contained therein be amalgamated with adjoining Lots 1 to 4 Mary Street and Lot 5 Ednah Street, Como.

> M. C. WOOD, Secretary for Local Government.

Schedule.

Diagram No. 69226.



COMPILED FROM DIAGRAM 6053

Building Advisory Committee.

Department of Local Government, Perth, 9 December 1985.

LG: 170/73.

IT is hereby notified for public information that the Minister for Local Government (the Hon. J. Carr, M.L.A.) pursuant to section 435 of the Local Government Act 1960, has appointed P. T. C. Healey as a member and L. S. Summers as deputy member of the Building Advisory Committee.

M. C. WOOD, Secretary for Local Government.

#### LOCAL GOVERNMENT ACT 1960.

Shire of Mundaring.

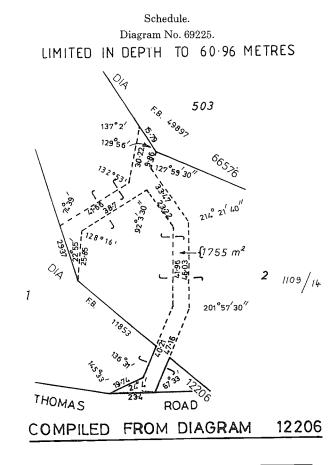
Closure of Private Street.

Department of Local Government, Perth, 15 October 1985.

#### LG: MG 4-12.

IT is hereby notified for public information that His Excellency the Governor has approved under the provisions of section 297A of the Local Government Act 1960, the resolution passed by the Shire of Mundaring that the private street which is described as portion of Parkerville Lot 198, being portion of Lot 2 and the portion coloured brown on Diagram 12206 and contained in Certificate of Title Volume 1109 Folio 114 be closed, and the land contained therein be amalgamated with Lot 2 Thomas Road, Mundaring as shown in the schedule hereunder.

> M. C. WOOD, Secretary for Local Government.



#### LOCAL GOVERNMENT ACT 1960.

#### The Municipality of the City of Bunbury.

#### Repeal of By-laws.

IN pursuance of the powers conferred upon it by the abovementioned Act and all other powers enabling it, the Council of the abovementioned Municipality hereby records having resolved on 23 September 1985 to submit for confirmation of His Excellency the Governor the following by-laws for repeal:—

- 1. By-law regarding Dairies appearing in the *Government Gazette* of 14 October 1898 on page 3011.
- By-law to Restrain the Keeping of Houses of Ill-Fame, Dog-Fights, Prize-Fights etc., within the Municipality of Bunbury appearing in the *Government Gazette* of 14 October 1898 on page 3011.
- 3. By-law for Prohibiting Fires in the Open Air appearing in the *Government Gazette* of 14 October 1898 on page 3012.
- 4. By-law for the Restriction of Goats appearing in the *Government Gazette* of 14 October 1898 on page 3012.
- 5. By-law for the Punishment of Persons Falsely Representing Themselves to be Officers of the Corporation appearing in the *Government Gazette* of 14 October 1898 on page 3012.
- 6. By-law to Prohibit the Erection of Fences with Barbed Wire Abutting on Public Places appearing in the *Government Gazette* of 14 October 1898 on page 3012.
- 7. By-law regarding Park Lands, Reserves and Recreation Grounds appearing in the *Government Gazette* of 14 October 1898 on page 3012.
- 8. By-law to Provide for the Licensing of Carts and Carriages under "The Cart and Carriage Licensing Act 1876" appearing in the *Government Gazette* of 14 October 1898 on page 3012.
- By-law regarding Vehicles to be Licensed appearing in the Government Gazette of 14 October 1898 on page 3013.
- By-law to Prevent Animals or Vehicles being left in the Street or Obstructing Any Portion of the Street appearing in the *Government Gazette* of 14 October 1898 on page 3013.
- 11. By-law for Licensing and Regulating Handcarts appearing in the *Government Gazette* of 14 October 1898 on page 3013.
- 12. By-law for the Preservation of Trees appearing in the *Government Gazette* of 14 October 1898 on page 3013.
- 13. By-law to Regulate Carriage Traffic in the Streets appearing in the *Government Gazette* of 14 October 1898 on page 3013.
- 14. By-law to Provide for the Turning of Any Vehicle, Horse, or other Animal in the Streets of the Town appearing in the *Government Gazette* of 14 October 1898 on page 3013.

- 15. By-law regarding Restrictions as to Furious Driving appearing in the *Government Gazette* of 14 October 1898 on page 3013.
- By-law regarding Regulating the Passing of Advertising Vans in the Streets appearing in the Government Gazette of 14 October 1898 on page 3013.
- By-law for Prohibiting or Regulating Processions in the Streets of the Town appearing in the *Government Gazette* of 14 October 1898 on page 3013.
- By-law to Regulate the Driving of Unyoked Cattle and Unbroken Horses through the Town appearing in the *Government Gazette* of 14 October 1898 on page 3013.
- By-law to Prevent the Danger from the Driving of Vehicles at Night without Lights appearing in the Government Gazette of 14 October 1898 on page 3014.
- 20. By-law regarding the Width of Tires Act 1895 appearing in the *Government Gazette* of 14 October 1898 on page 3014.
- By-law regarding Regulation as to Bill-Posting in the Town of Bunbury appearing in the Government Gazette of 14 October 1898 on page 3014.
- 22. By-law regarding Regulating Signboards, Awnings, Overhanging Lamps etc., appearing in the *Government Gazette* of 14 October 1898 on page 3014.
- 23. By-law to Prevent the Driving of Horses or other Animals attached to Wagons, Drays or Carts at a Faster Pace than a Common Walk appearing in the *Government Gazette* of 14 October 1898 on page 3015.
- 24. By-law regulating the Keeping of Swine appearing in the *Government Gazette* of 14 October 1898 on page 3015.
- 25. By-law regarding Burning of Rubbish appearing in the *Government Gazette* of 14 October 1898 on page 3015.
- By-law to Prevent Accidents from the Riding or Propelling of Bicycles, Tricycles, and other Velocipedes appearing in the *Government Gazette* of 14 October 1898 on page 3015.
- 27. By-law for Providing and Maintaining Suitable Closets and for Prohibiting Cesspits appearing in the *Government Gazette* of 14 October 1898 on page 3015.
- By-law to Compel Use of Disinfectants appearing in the Government Gazette of 14 October 1898 on page 3016.
- 29. By-law for Regulating the Deposit of Rubbish appearing in the *Government Gazette* of 14 October 1898 on page 3016.
- 30. By-law for Preventing the Placing of any Offensive Liquid or other Refuse Matter on Streets or Land etc., appearing in the Government Gazette of 14 October 1898 on page 3016
- 31. By-law regarding the Removal of Nighsoil etc., appearing in the *Government Gazette* of 14 October 1898 on page 3016.
- 32. By-law to Regulate the Erection of Privies appearing in the *Government Gazette* of 14 October 1898 on page 3016.
- 33. By-law regarding Removal of Animals and Vehicles Left on the Streets appearing in the *Government Gazette* of 14 October 1898 on page 3016.
- By-law regarding Lodging Houses appearing in the Government Gazette of 14 October 1898 on page 3016.
- 35. By-law regarding Walls and Fences appearing in the *Government Gazette* of 14 October 1898 on page 3016.
- 36. By-law regarding Encroachments or Obstructions to be Removed appearing in the *Government Gazette* of 14 October 1898 on page 3017.
- 37. By-law regarding Stables, Cowsheds, Goatsheds, Pigsties etc., appearing in the Government Gazette of 14 October 1898 on page 3017.
- 38. By-law for Regulating Hackney Carriages and Vehicles Licensed to Carry Passengers and Plying for Hire, and the Owners and Drivers thereof, Within the Municipality of Bunbury appearing in the *Government Gazette* of 14 October 1898 on page 3017.
- 39. By-law to Provide for the Carting of Rubbish from Houses appearing in the *Government Gazette* of 14 October 1898 on page 3017.
- By-law to Regulate Buildings Within the Municipality of Bunbury appearing in the Government Gazette of 14 October 1898 on page 3017.
- 41. By-law regarding Penalties appearing in the *Government Gazette* of 14 October 1898 on page 3019.
- 42. By-law regarding Interpretation appearing in the *Government Gazette* of 14 October 1898 on page 3019.

Dated this 2nd day of October, 1985.

The Common Seal of the City of Bunbury was hereunto affixed in the presence of:

[L.S.]

A. G. McKENZIE,

Mayor. V. S. SPALDING,

Town Clerk.

Recommended—

JEFF CARR, Minister for Local Government.

Approved by His Excellency the Governor in Executive Council this 10th day of December, 1985.

D. G. BLIGHT, Clerk of the Council.

#### The Municipality of the City of Bunbury.

#### Parking Stations-By-laws.

IN pursuance of the powers conferred on it by the abovementioned Act and of all other powers enabling it, the Municipality of the City of Bunbury hereby records having resolved on 9 September 1985 to make and submit for confirmation by the Governor the following amendment to its by-laws relating to Parking Stations as published in the *Government Gazette* on 19 February 1971 and amended on 9 August 1974, 14 September 1979, 27 March 1981, 15 January 1982 and 29 October 1982:—

The Second Schedule of the Parking Station By-laws be amended by altering the Parking Fee for Car Park 2 from "40c for two (2) hours parking" to "40c for four (4) hours parking."

Dated this 2nd of October, 1985.

The Common Seal of the City of Bunbury was hereunto affixed in the presence of—

[L.S.]

A. G. McKENZIE,

Mayor. V. S. SPALDING,

Town Clerk.

Recommended—

JEFF CARR, Minister for Local Government.

Approved by His Excellency the Governor in Executive Council this 10th day of December, 1985.

D. G. BLIGHT, Clerk of the Council.

#### LOCAL GOVERNMENT ACT 1960.

#### The Municipality of the City of Fremantle.

#### By-law Relating to Parking Facilities.

IN pursuance of the powers conferred upon it by the abovementioned Act and of all other powers enabling it, the Council of the abovementioned Municipality hereby records having resolved on 21 October 1985 to make and submit for confirmation by the Governor the following amendments to the abovementioned by-law as published in the *Government Gazette* on 7 August 1981.

#### PART I—Definition and Operation.

Be amended by the inclusion of the following definition—

'Expired Meter Indicator' means a plate indicator or device on a parking meter which appears in the face thereof and which bears the word expired or a series of flashing lights indicating that the time during which a vehicle may occupy the metered space to which it relates, has expired. "

#### PART II—Metered Zone.

Clause 8 of the by-laws, be amended by the deletion of the words "exhibits the sign" following the words "... appurtenant to such space..." and substituting the word "indicates" so that Clause 8 reads as follows—

Subject to Clause 9 of this by-law no person shall stand a vehicle or shall permit a vehicle to remain standing in a metered space when the parking meter appurtenant to such space indicates 'expired'.

Dated this 14th day of November, 1985.

The Common Seal of the City of Fremantle was hereunto affixed in the presence of—

[L.S.]

J. A. CATTALINI,

Mayor.

I. F. KINNER, City Manager.

Recommended---

JEFF CARR, Minister for Local Government.

Approved by his Excellency the Governor in Executive Council this 10th day of December, 1985.

D. G. BLIGHT, Clerk of the Council.

#### The Municipality of the Town of Claremont.

By-laws relating to signs.

IN pursuance of the powers conferred upon it by the abovementioned Act and of all powers enabling it, the abovementioned Municipality hereby records having resolved on 19 August 1985, to make and submit for confirmation by the Governor the following amendments to the abovementioned by-laws which were published in the *Government Gazette* on 7 October 1983, 6 April 1984 and 25 January 1985.

(1) In Clause 18 (1) (b):---

(a) Substitute the number "2 500" for the number "1 500" in line one and

(b) substitute the number "2.5" for the number "1.25" in line two.

(2) In Clause 18 (4):--

(a) Substitute the number "1.65" for the number "0.825" in line three and
(b) substitute the number "2 500" for the number "1 500" in line four.

(3) In Clause 18 inserting after sub-clause (4) the following:-

<sup>6</sup> (5) Notwithstanding Clause (2) of the By-law, Council may where a lot has a frontage to Stirling Highway that exceeds thirty (30) metres in length and from which only one business is conducted, approve of a maximum of two (2) pylon signs complying with these By-laws.

Dated this 5th day of November, 1985.

The Common Seal of the Municipality of the Town of Claremont was hereto affixed in the presence of—

[L.S.]

P. WEYGERS,

D. H. TINDALE, Town Clerk.

Mayor.

Recommended-

JEFF CARR, Minister for Local Government.

Approved by His Excellency the Administrator in Executive Council this 10th day of December, 1985.

D. G. BLIGHT, Clerk of the Council.

## STATE ENERGY COMMISSION ACT 1979. STATE ENERGY COMMISSION (ELECTRICITY AND GAS CHARGES) AMENDMENT BY-LAWS (No. 4) 1985.

MADE by the State Energy Commission of Western Australia with the approval of His Excellency the Governor in Executive Council.

Citation.	1. These by-laws may be cited as the State Energy Commission (Electricity and Gas Charges) By-laws (No. 4) 1985.
Commence- ment.	2. These by-laws shall come into operation on 1 January 1986.
Principal by-laws.	3. In these by-laws the State Energy Commission (Electricity and Gas Charges) By-laws 1978* are referred to as the principal by-laws.
Second Sched- ule amended,	4. The Second Schedule to the principal by-laws is amended in item 1 under the heading "TARIFF N2" by deleting "21.73" and substituting the following— " 21.45".
Fourth Schedule amended.	<ol> <li>The Fourth Schedule to the principal by-laws is amended in item 2 under the heading "Tariff L3" by deleting "3.87" and substituting the following—</li> <li>3.75 ".</li> </ol>
Fifth Schedule amended.	<ul> <li>6. The Fifth Schedule to the principal by-laws is amended by deleting "3.87" and substituting the following—</li> <li>"3.75".</li> </ul>

Approved by His Excellency the Governor in Executive Council.

D. G. BLIGHT, Clerk of the Council.

<sup>\*</sup>Published in the *Government Gazette* on 23 June 1978 at pp. 2055-2064 and amended from time to time thereafter. This notice supersedes the notice published in the *Government Gazette* No. 125 of Friday 13 December on page 4795.

## ELECTRICITY ACT 1945.

## ELECTRICTY AMENDMENT REGULATIONS 1985.

MADE by His Excellency the Governor in Executive Council on the recommendation of The State Energy Commission of Western Australia.

Citation and principal regu-	1. (1) These regulations may be cited as the Electricity Amendment Regu- lations 1985.
lations.	(2) In these regulations the Electricity Act Regulations 1947* are referred to as the principal regulations.
Commence-	2. These regulations shall come into operation on 1 January 1986.
ment. Regulation 2 repealed. Regulation 3	3. Regulation 2 of the principal regulations is repealed.
	4. Regulation 3 of the principal regulations is amended—
amended.	(a) by deleting the definitions of "Apprentice", "Bench Assembler", Cine- matograph", "Juniors", "Licensed Operator", "Public Building" and "Radio Serviceman"; and
	(b) in the definition of "Electrical Worker", by deleting "The term shall not include any person who is required to hold a license under the Elec- tricity Act Regulations as a cinematograph operator, or a radio worker to the extent of where such electrical work is confined to the operation of the apparatus covered by such license.".
Part III	5. Part III of the principal regulations is repealed.
repealed. Regulation 237 amended.	<ol> <li>Regulation 237 of the principal regulations is amended by deleting "II., III., IV." and substituting the following—</li> <li>"II—".</li> </ol>
Certain forms deleted.	7. Forms Nos. S.E.C. 16, 17, 18, 19, 20, 21, 21A, 34, 35 and 36 in the appendix to the principal regulations are deleted.

Recommended by The State Energy Commission of Western Australia.

N. B. MAY,

Secretary.

By His Excellency's Command, D. G. BLIGHT, Clerk of the Council.

\*Reprinted in the Government Gazette on 21 August 1968 and amended from time to time thereafter.

## FACTORIES AND SHOPS ACT 1963.

Department of Industrial Affairs, Perth, 29 November 1985.

IT is hereby notified for general information that His Excellency the Governor in Executive Council under section 83 of the Factories and Shops Act 1963 has appointed for a term to expire on 19 May 1987 as Member and Deputy Member of the Retail Trade Advisory and Control Committee, the following persons:—

(i) John Joseph Ahern of 7 Corry Lynn Road, Claremont, as Member representing occupiers of shops; and

(ii) Joseph Boros of 19 Fontana Road, Wattle Grove, as Deputy Member representing occupiers of shops.

Dr. B. E. McGUIRK,

Acting Under Secretary for Industrial Affairs.

## INDUSTRIAL TRAINING ACT 1975.

## INDUSTRIAL TRAINING (GENERAL APPRENTICESHIP) AMENDMENT REGULATIONS (No. 3) 1985.

MADE by His Excellency the Governor in Executive Council.

Citation.

Schedule 1 amended. 1. These regulations may be cited as the Industrial Training (General Apprenticeship) Amendment Regulations (No. 3) 1985.

2. Schedule 1 to the Industrial Training (General Apprenticeship) Regulations 1981\* is amended by deleting "Toolmaking and Jigmaking (Iron bedstead)" and substituting the following—

' Toolmaking and Jigmaking (Metal Furniture) "

By His Excellency's Command, G. PEARCE, Clerk of the Council.

\* Published in the Government Gazette 17 July 1981 at pp. 2921-2935 and amended from time to time thereafter.

## INDUSTRIAL TRAINING ACT 1975.

#### INDUSTRIAL TRAINING (APPRENTICESHIP TRAINING) AMENDMENT REGULATIONS (No. 4) 1985.

MADE by His Excellency the Governor in Executive Council.

Clerk of the Council.

\* Published in the Government Gazette on 17 July 1981 at pp. 2935-2940 and amended from time to time thereafter.

## INDUSTRIAL TRAINING ACT 1975.

#### INDUSTRIAL TRAINING (APPRENTICESHIP TRAINING) AMENDMENT REGU-LATIONS (No. 5) 1985.

MADE by His Excellency the Governor in Executive Council.

 These regulations may be cited as the Industrial Training (Apprenticeship Training) Amendment Regulations (No. 5) 1985.
 Schedule 1 to the Industrial Training (Apprenticeship Training) Regu-

Schedule 1 amended.

Citation.

lation 1981\* is amended by—
(a) inserting after "Screen Printing Stencil Preparation" the following—

- " Soft Furnishing Making "; and
- (b) deleting "Soft Furnishing Making".

By His Excellency's Command, G. PEARCE, Clerk of the Council.

\*Published in the Government Gazette on 17 July 1981 at pp. 2935-2940 and amended from time to time thereafter.

## AGRICULTURAL PRODUCE (CHEMICAL RESIDUES) ACT 1983.

Department of Agriculture, South Perth, 13 December, 1985.

Agric. 948/85.

I, THE undersigned Minister for Agriculture, being the Minister charged with the administration of the Agricultural Produce (Chemical Residues) Act 1983, acting in exercise of the power conferred upon me by section 6 (1) of the said Act, do hereby appoint the following as authorised persons for the purposes of the said Act:

Bradley Stuart McCormick. David Ledger. Graham Robert McKenzie.

> H. D. EVANS, Minister for Agriculture.

#### PLANT DISEASES ACT 1914-1981.

Department of Agriculture, South Perth, December 13, 1985.

## Agric. 298/69.

I, THE undersigned Minister for Agriculture, being the Minister charged with the administration of the Plant Diseases Act 1914-1981 acting in exercise of the power in this behalf conferred on me by Regulation 5A of the Compulsory Fruit Fry Baiting Regulations, do hereby appoint Elvira O'Linda May Gibbs as a member of the Committee of the Darkan Compulsory Fruit Fly Baiting Scheme to fill the vacancy created by the resignation of committee member J. W. Steddy.

> H. D. EVANS, Minister for Agriculture.

#### SOIL AND LAND CONSERVATION ACT 1945.

#### Notice of Appointment

UNDER section 23 of the Soil and Land Conservation Act 1945 His Excellency the Governor has been pleased to appoint the following persons to be members of the District Advisory Committee for the Esperance Soil Conservation District, which committee was established by an Order in Council published in the *Government Gazette* on 6 September 1985, the appointments being for a period of three years commencing on the date this notice is published in the Government Gazette:-

- (a) on the nomination of the Shire of Esperance pursuant to section 23 (2b) (b) of the Act-
  - Reginald Stewart Hockey of Gibson;
- (b) on the nomination of the Shire of Dundas pursuant to section 23 (2b) (b) of the Act-

Roger Donald Fletcher of Salmon Gums;

- (c) on the nomination of the Shire of Ravensthorpe pursuant to section 23 (2b) (b) of the Act— Ralph Henry Silburn of Munglinup;
- (d) on the nomination of the Minister, to represent the Primary Industry Association of Western Australia, pursuant to section 23 (2b) (c) of the Western Act

Adrian Geoffrey Phelps of Neridup; and

Phil George D'Eniden of Bedford Harbour (via Esperance);

on the nomination of the Minister, to represent the (e) Pastoralists and Graziers Association of Western Australia pursuant to section 23 (2b) (c) of the Act

David Albert Johnson of Esperance; and

- (f) on the nomination of the Minister, pursuant to section 23 (2b) (d) of the Act, being persons actively engaged in land use—
  - Edward John Southall of Gibson;

Murray James Field of Cascades via Esperance; and

Klaus Dieter Tiedemann of 11 McGlade Street, Esperance.

> D. G. BLIGHT, Clerk of the Council.

#### SOIL AND LAND CONSERVATION ACT 1945.

#### Notice of Appointment.

UNDER section 23 of the Soil and Land Conservation Act 1945 His Excellency the Governor has been pleased to appoint the following persons to be members of the District Advisory Committee for the Wyalkatchem Soil Conser-vation District, which committee was established by an Order in Council published in the Government Gazette on 18 January 1985, the appointments being for a perio1 commencing on the date this notice is published in the Government Gazette:

on the nomination of the Shire of Wyalkatchem pursuant to section 23 (2b) (b) of the Act— (a) Howard Randell Reilly of Benjaberring; and

Laurence John Elsegood of Wyalkatchem;

(b) on the nomination of the Minister, to represent the Primary Industry Association of Western Australia, pursuant to section 23 (2b) (c) of the Western Act-

> Douglas Charles Wyalkatchem; Charles Maitland of South

Montague John Davies of Benjaberring; and Kevin Wallace Jones of Cowcowing; and

- (c) on the nomination of the Minister, pursuant to section 23 (2b) (d) of the Act, being persons actively engaged in land use-
  - David Francis Gamble of Cowcowing;
  - Douglas William Hutchinson of Wyalkatchem; and

Robert Brian Trenorden of Nembudding.

D. G. BLIGHT. Clerk of the Council.

#### SOIL AND LAND CONSERVATION ACT 1945. Notice of Appointment.

UNDER section 23 of the Soil and Land Conservation Act 1945 His Excellency the Governor has been pleased to ap-point the following persons to be members of the District Advisory Committee for the Frankland below Gordon Soil Conservation District, which committee was established by an Order in Council published in the Government Gazette on 6 September 1985, the appointments being for a period of three years commencing on the date this notice is published in the Government Gazette-

- (a) on the nomination of the Shire of Cranbrook pur-suant to section 23 (2b) (b) of the Act— Alistair Donald McNabb of Frankland;
- (b) on the nomination of the Shire of Plantagenet pursuant to section 23 (2b) (b) of the Act— Joan Golda Cameron of Rocky Gully;
- on the nomination of the Minister, to represent the (c) Western Primary Industry Association of Western Australia, pursuant to section 23 (2b) (c) of the Act-

Louis Hendrik Oudman of Rocky Gully; and Allan David Ettridge of Bokerup;

(d) on the nomination of the Minister, to represent the Pastoralists and Graziers Association of Western Australia pursuant to section 23 (2b) (c) of the Act-

Allan David Hunt of Cranbrook; and

(e) on the nomination of the Minister, pursuant to section 23 (2b) (d) of the Act, being persons actively engaged in land use—

Ronald George Watkins of Frankland; Brett McNicol Cameron of Rocky Gully; Edward Thomas Holland of Frankland;

Christopher Quenby Brampton of West Cranbrook; and

Alan William Walker of 26 Brain Street, Manjimup.

D. G. BLÍGHT, Clerk of the Council.

#### SOIL AND LAND CONSERVATION ACT 1945. Notice of Appointment.

UNDER section 23 of the Soil and Land Conservation Act 1945 His Excellency the Governor has been pleased to ap-point the following persons to be members of the District Advisory Committee for the Meekatharra Soil Conservation District, which committee was established by an Order in Council published in the *Government Gazette* on 6 September 1985, the appointments being for a period of three years commencing on the date this notice is published in the Government Gazette:-

on the nomination of the Shire of Meekatharra pursuant to section 23 (2b) (b) of the  $\rm Act-$ 

Geoffrey Ross Forrester of Moorarie Station, Meekatharra;

- on the nomination of the Minister, to represent the (b) Pastoralists and Graziers Association of Western Australia pursuant to section 23 (2b) (c) of the Act
  - John James Bell of Norie Station, Meekatharra; Koonmarra Kevin Mahony of Station. Meekatharra; and
  - Peter Thomas Johns of Munara Station, Meekatharra; and
- (c) on the nomination of the Minister, pursuant to section 23 (2b) (d) of the Act, being persons actively engaged in land use-

Brian Anthony O'Dwyer of Milgun Station, Meekatharra;

- Graham Laurence Forsyth of Three Rivers Station, Meekatharra;
- Harley Lacey of Polele Station, Meekatharra:

Roderick Edward Yelverton O'Connor of Darlot Street, Meekatharra;

Maxwell William Peter Forrest of Meekatharra; and

Robin James Lea of 31 Athel Road, Woodlands.

D. G. BLIGHT,

Clerk of the Council.

## MARKETING OF EGGS ACT 1945-1977.

IT is hereby notified for public information that the Western Australian Egg Marketing Board has fixed the following prices at which first quality eggs will be sold, such prices to apply as from and including Monday, 16 December 1985.

Metropolitan and Country Area.

(South West Land Division of the State.)

Wholesale Prices:—

Delivered into Store (Country areas—subject to freight and cartage.)

Cartoned and Loose

	- \$
65 gram	1.81
60 gram	1.66
55 gram	1.51
50 gram	1.37
45 gram	1.23
Duck (1st Quality)	1.23

Six packs in the above grades will be sold at a premium of five cents per dozen.

Advance Prices to Producers (all areas):— First Quality

	Per/dozen
	\$
65 gram	1.68
60 gram	1.66
55 gram	1.51
50 gram	1.37
45 gram	1.23
Duck (1st quality)	1.23

(All less Charges.)

R. H. FLEMING, Secretary, Western Australian Egg Marketing Board.

## DAIRY INDUSTRY ACT 1973.

DAIRY INDUSTRY AMENDMENT REGULATIONS 1985.

MADE by His Excellency the Governor in Executive Council.

per/dozen

Citation.	1. These regulations may be cited as the Dairy Industry Amendment Regulations 1985.
Principal regu- lations.	2. In these regulations the Dairy Industry Regulations 1977* are referred to as the principal regulations.
Reg. 3 amended.	3. Regulation 3 of the principal regulations is amended by inserting in their appropriate alphabetical positions, the following definitions—
	" "carrier" means a person who merely delivers and does not purchase for resale;
	"consumer" means a domestic consumer who purchases for consumption;
	"manufacturing cream" means cream which is used, or intended to be used, in the manufacture of dairy produce;
	"manufacturing milk" means milk which is used, or intended to be used, in the manufacture of dairy produce;
	"market cream" means cream which is used, or intended to be used, for human consumption as cream;
	"market milk" means milk which is used for human consumption or is intended to be used for human consumption, as milk or cream;
	"milk wholesaler" means an owner or proprietor of a dairy produce fac- tory who supplies milk wholesale. ".
Reg. 7 amended.	
	(a) in subregulation (1) by deleting "common seal" and substituting the following—
	" Common Seal "; and
	(b) in subregulations (2), (3) and (4), by inserting before "Seal", wherever it occurs, the following—
	" Common ".
Reg. 9 amended.	subregulation (1) and substituting the following subregulations-
	" (1) Licences that are required to be obtained in accordance with the Act are specified in Part I of the First Schedule.
	(1a) Applications for licences and the licences shall be in a form approved by the Authority, and in the case of an application for a licence as a milk or dairy produce dealer shall be accompanied by a fee of \$10.
	(1b) Application for consent to the erection or use of premises as a Dairy Produce factory shall be in the form of Form L in Part II of the First Schedule.
	(1c) An invitation to apply for and application for the grant of, a quota for milk for market use or products use shall be in the form of Form M in Part II of the First Schedule. ".
Reg. 9A repealed and substituted.	regulation is substituted—
	" 9A. Where a licence relates to an area or district, described in that licence, the authority of the licence does not apply outside that area or district so described.".
Reg. 9B inserted.	7. After regulation 9A of the principal regulations the following regulation is inserted—
	" 9B. A milk wholesaler shall not supply milk or dairy produce to any person other than—
	(a) the holder of a milk vendor licence or a milk distributor licence; or
	(b) a carrier, for delivery to or on behalf of a milk vendor or milk distributor in a country district. ".

8. Regulation 11 of the principal regulations is repealed.

Reg. 11 repealed.

Reg. 19 amended.	<ul> <li>9. Regulation 19 of the principal regulations is amended by deleting "AS 1151" and substituting the following—</li> <li>" AS 2300.2.5 or AS 2300.2.4".</li> </ul>
Reg. 20 amended.	<ul> <li>10. Regulation 20 of the principal regulations is amended in subregulation (1) by deleting, in paragraph (b), "0.540" and "0.560" and substituting the following, respectively—</li> <li>" 0.522 " and " 0.541 ".</li> </ul>
Reg. 22 amended.	11. Regulation 22 of the principal regulations is amended by repealing subregulation $(1)$ .
Reg. 25 amended.	<ul> <li>12. Regulation 25 of the principal regulations is amended in subregulation</li> <li>(2)—</li> <li>(a) by deleting "shall be in the form of Form A"; and</li> </ul>
	<ul> <li>(b) by deleting "the form of Form 2" and substituting the following—</li> <li>" an approved form. ".</li> </ul>
Reg. 131 amended.	<ul> <li>13. Regulation 131 of the principal regulations is amended— <ul> <li>(a) in subregulation (1)—</li> <li>(i) by deleting "and dairy produce"; and</li> <li>(ii) by deleting "Department, in numerals" and substituting the following— <ul> <li>"Authority, in bold numerals"; and</li> </ul> </li> </ul></li></ul>
	<ul> <li>(b) by repealing subregulation (2) and substituting the following—</li> <li>(c) A vehicle shall not be used to carry milk by any vendor, milk distributor or person unless that vehicle is identified as required under subregulation (1) and a vehicle shall not be used to carry milk or the dairy produce specified in the Eighth Schedule unless it is constructed and equipped in an approved manner. ".</li> </ul>
Reg. 133 amended.	<ul> <li>14. Regulation 133 of the principal regulations is amended— <ul> <li>(a) by inserting in subregulation (1) after paragraph (a) the following paragraph—</li> </ul> </li> </ul>
	<ul> <li>(ab) does not contain any upholstery or absorbent materials; ";</li> <li>(b) by repealing subregulation (2) and substituting the following—</li> <li>(2) The temperature at which milk or dairy produce intended for sale shall be carried in a vehicle shall not exceed the temperature applicable to milk or to that type of dairy produce specified in the Third Schedule, but this regulation shall not apply to a milk vendor delivering milk to consumers. ";</li> </ul>
	<ul> <li>(c) by repealing subregulation (3) and substituting the following—</li> <li>" (3) All doors and openings to the portion of a covered vehicle in which milk or dairy produce is being carried shall be kept closed except that one door may be opened when a delivery is taking place. ";</li> </ul>
	<ul> <li>(d) by repealing subregulation (4) and substituting the following—</li> <li>"(4) A person shall not expose or cause to be exposed to—</li> <li>(a) the direct rays of the sun;</li> </ul>
	<ul> <li>(b) heat;</li> <li>(c) any other factor which may cause deterioration in milk or dairy produce,</li> </ul>
	any milk or dairy produce intended for sale or any bottles, cartons, cans or other containers containing milk or dairy produce intended for sale. "; and
	<ul> <li>(e) in subregulation (5), by deleting "The proprietor of" and substituting the following—</li> <li>" The proprietor, manager or a servant of or in ".</li> </ul>
Reg. 133A	15. After regulation 133 of the principal regulations the following regulation
inserted.	is inserted— " 133A. Notwithstanding regulation 133 (1) (a) and (b) a vehicle which does not conform to the requirements of those paragraphs may be ap- proved, in writing by the manager, for use in the distribution and sale of milk and dairy produce. ".
Reg. 134 amended.	<ul> <li>16. Regulation 134 of the principal regulations is amended by inserting after "or leave" the following—</li> <li>" or cause to be delivered, deposited or left, ".</li> </ul>
Reg. 134A inserted.	17. After regulation 134 of the principal regulations the following regulation is inserted—
	" 134A A person shall not deposit or leave or cause to be deposited or left, any container intended for re-use for containing milk or dairy produce in any place where the container may be exposed to contamination by any means whatever."

Reg. 136 amended.

- 18. Regulation 136 of the principal regulations is amended-
  - (a) by repealing subregulation (1) and substituting the following subregulation-
    - (1) Every person who holds any milk or dairy produce intended, but not currently being offered, for sale shall provide storage facili-ties which can maintain the temperature of the milk or dairy produce at not greater than the temperature applicable to milk or the relevant type of dairy produce specified in the Third Schedule, and shall not hold or keep milk or dairy produce except in those facilities.
- (b) in subregulation (3)-
  - (i) by inserting after "sold" the following
    - either directly or mixed with other matter ";
    - and
  - (ii) by deleting "refrigerated or";
- (c) by repealing subregulation (5);
- (d) by repealing subregulation (6) and substituting the following subregulations
  - (6) A person shall not, except with the written approval of the Authority-
    - (a) deliver or make available for delivery any milk to a milk vendor or milk distributor; or
    - (b) make a delivery of milk except to a registered store,

outside the hours of delivery determined for that area or district by the Authority.

(6a) A milk vendor or milk distributor or a person acting on behalf of a milk vendor or milk distributor shall not except with the written approval of the Authority, take delivery of or remove any milk from any person, cool room, store, dairy produce premises or vehicle outside the hours of delivery determined for that area or district by the Authority. ";

- (e) by repealing subregulation (7);
- in subregulation (8) by deleting paragraph (a) and substituting the (f) following paragraph-
  - (a) shall provide a delivery service on the days of the week specified by the Authority;
- (g) by repealing subregulation (10) and substituting the following subregulation
  - (10) Where the Authority has specified names or addresses or both of the persons to whom a milk vendor or milk distributor may deliver milk within an area or district, the vendor or distributor shall not deliver milk to any other person within that area or district.

Reg. 154 amended.

19. Regulation 154 of the principal regulations is amended-

- (a) in subregulation (2) by inserting, before "post" in paragraph (c) the following-
  - " registered "; and
- (b) in subregulation (4) by deleting "this" and substituting the following-" the ".

Reg. 156 amended.

20. Regulation 156 of the principal regulations is amended in subregulation (2) by deleting "\$250" and "\$20" and substituting the following respectively \$1 000 " and " \$100

First Schedule repealed and substituted.

21. The First Schedule to the principal regulations is repealed and the following Schedule is substituted-

## FIRST SCHEDULE.

#### Part I

s. 52 reg. 9

1. A producer of milk in any area or district requires a licence as a dairyman for that area or district which shall be described in the licence.

2. A milk or dairy produce wholesaler requires a licence as a milk wholesaler.

3. A milk vendor requires a licence as a milk vendor for the area or district, described in the licence, in which he vends milk.

4. A milk distributor requires a licence as a milk distributor for the area or district, described in the licence, in which he distributes milk.

5. For the treatment of milk intended for sale to customers a person requires a licence to operate a dairy produce factory

6. For the manufacture of dairy produce a person requires a licence to operate a dairy produce factory.

7: To carry on the business of packing or storing milk or dairy produce requires one or more of the following licences-

(a) a licence to operate a store;

(b) a licence to operate a cold store:

(c) a licence to operate a depot;

(d) a licence to operate a packing place.

8. A dealer in milk or dairy produce requires a licence as a dealer.

#### PART II

Form L.

## WESTERN AUSTRALIA

DAIRY INDUSTRY ACT, 1973

Application for the consent of the Dairy Industry Authority to erect a Dairy Produce Factory or to utilise an existing premises as a Dairy Produce Factory. TO: The Dairy Industry Authority of Western Australia, 217/219 Stirling Highway (P.O. Box 75), CLAREMONT. W.A. 6010.

Sir,

I/WE hereby make application for the consent of the Authority to erect/utilise existing premises\* as a .....

factory at .....and submit the following particulars and I/WE hereby agree to furnish any other particulars that may be required.

.....

Signature of Applicant
Date
*Name of proposed Company, Association, Firm or Person
*Names, Addresses and Occupations of Members of Provisional Board of Directors
*Situation of Registered Office: UTILISATION OF EXISTING BUILDING Situation of building proposed to be utilised:
For what purposes are the premises utilised at present?
What source of milk or milk products is to be used?
How is it proposed to dispose of or sell the dairy products?
ERECTION OF NEW BUILDING Situation of proposed factory:
Purpose for which it is proposed to utilise the building?
What source of milk or milk products is to be used?
How it is proposed to dispose of or sell the dairy products?

#### \*DELETE IF NOT APPLICABLE

### DAIRY INDUSTRY ACT 1973. DAIRY INDUSTRY REGULATIONS 1977

FORM M

Invitation to Apply for and Application for The Grant of Quota (Market use and Products use)

In accordance with the provisions of sections 26 (1) and 28 (1) of the Dairy Industry Act 1973 you are invited to apply to the Authority in the manner and form set out below for the grant of a quota to supply milk for market use/and products use. MANAGER.

TO: The Dairy Industry Authority of Western Australia.

Name(s) of Licensee(s):

Hereby apply for the grant of a quota by the Authority in accordance with sections 26 (1) and 28 (1) of the Dairy Industry Act 1973 for the supply of:

litres of milk per day for market use;

litres of milk per day for special products use;

to be delivered during the quota year (period) commencing on and ending on both dates inclusive. This milk is to be supplied from registered dairy premises and ending situated---

Reg. No.

The above quotas will be recorded as being associated with the land described below.

Please amend any of the above details that are inaccurate in your view, then sign and return this application to the Authority within 14 days of receipt. Date.....Signed

(If applicant is a company, show capacity of person signing) D.I.A. Business No. Licence No.

D.I.A. Business No.

TO:

"

22.The Second Schedule to the principal regulations is amended by deleting Form 2. 23. The Third Schedule to the principal regulations is repealed and the

Second Sched-ule amended. Third Schedule repealed and substituted.

"

is added-44

following Schedule is substituted-THIRD SCHEDULE

Temperature for Storage or Carriage of Milk and Dairy Produce.

Regulations 104, 133 and 136.

Type of Milk or Dairy Produce	Maximum Temperature during Storage or Carriage
Cream	5 degrees Celsius
Milk	5 degrees Celsius
Skim milk	5 degrees Celsius
Reduced fat milk	5 degrees Celsius
Flavoured milk	5 degrees Celsius
Flavoured skim milk	5 degrees Celsius
Flavoured reduced fat milk	5 degrees Celsius
Butter (except tinned)	5 degrees Celsius
Yoghurt	5 degrees Celsius
Milk custard	5 degrees Celsius
Cottage cheese or cream cheese	5 degrees Celsius
Cheese other than cottage cheese or cream cheese	10 degrees Celsius ".
24. After Schedule Seven to the principal regula	ations the following Schedule

Eighth Schedule added.

#### EIGHTH SCHEDULE

Regulation 131 Types of Dairy Produce that Require an Approved Vehicle for Transport Flavoured Milk Yoghurts of any description Reduced-Fat Milk

By His Excellency's Command, D. G. BLIGHT, Clerk of the Council.

### DAIRY INDUSTRY ACT 1973.

## DAIRY INDUSTRY AMENDMENT REGULATIONS (No. 2) 1985.

MADE by His Excellency the Governor in Executive Council.

1. These regulations may be cited as the Dairy Industry Amendment Regulations (No. 2) 1985. Citation. 2. These regulations shall come into operation on 1 July 1986. Commence ment. Principal regu-lations. 3. In these regulations the Dairy Industry Regulations 1977\* are referred to as the principal regulations. 4. Regulation 135 of the principal regulations is amended in paragraph (b) by Reg. 135 amended Regulation 136 of the principal regulations is amended in subregulation (4) 5 Reg. 136 by deleting "7°" and substituting the following— $\frac{5}{5}$  " amended " 5° By His Excellency's Command, D. G. BLIGHT, Clerk of the Council.

\*Published in the Government Gazette on 31 August 1977 at pp. 3072-3121 and amended from time to time thereafter.

### EDUCATION ACT 1928-1981.

#### Declaration of School Boundaries Pursuant to Paragraph (a) of Subsection (2) of section 21.

THE Honourable Minister for Education has declared that the boundaries for the schools listed hereunder shall be as stated in this notice. Children who live within the areas and boundaries stated shall attend the schools to which such boundaries apply unless directed otherwise or unless an option is provided. Children who live outside the areas and boundaries shall not attend the schools to which such boundaries apply unless written approval for such admission is obtained from the undersigned.

> R. L. VICKERY, Director-General of Education.

#### School Boundaries.

1. Ashburton Drive Primary School:

The boundary for the abovementioned school is as follows:-

From the junction of Verna Street and Ashburton Drive, northwest along Ashburton Drive to Stennett Street, northeast along Stennett Street to Kellerman Way, northeast and east along Kellerman Way to the southerly extension of Rowland Court, north from this point between Rowland Court and Wilkinson Court to Goodall Street, northeast along Goodall Street to Corfield Street, northwest along Corfield Street to Astinal Drive, west along Astinal Drive to a point immediately west of Warren Street, south from this point to the junction of Dionne Place and Prescott Drive, northwest along Prescott Drive to Hood Place,

southwest along Hood Place and its extension to Moonstone Place, southwest along Moonstone Place to Compton Road, west along Compton Road to Anaconda Drive, south and southwest along Anaconda Drive to Greenwood Court, southeast along Greenwood Court and its extension to Southern River Road, southwest along Southern River Road to the Southern River, in a general southerly direction along the Southern River to the extension of Verna Street and northeast along the extension of Verna Street and Verna Street to Ashburton Drive.

The boundary parts of Goodall Street, Prescott Drive, Compton Road and Southern River Road, and the boundary streets of Hood Place and Moonstone Place (both sides in all cases) are included within the area for Ashburton Drive Primary School, while the boundary parts of Ashburton Drive, Stennett Street, Kellerman Way, Corfield Street, Astinal Drive, Anaconda Drive and Verna Street (both sides in all cases) and the boundary street of Greenwood Court are excluded from the area for Ashburton Drive Primary School.

Children attending Government schools and in Years 1 to 6 inclusive in 1986 and living within the boundary for Ashburton Drive Primary School, as provided above, shall attend Ashburton Drive Primary School.

Children in Year 7 in 1986 and living within the boundary for Ashburton Drive Primary School, as provided above, may complete their primary education at their present school or may transfer to Ashburton Drive Primary School.

The following has been declared an optional area between Ashburton Drive and Seaforth Primary Schools:---

The area bounded by Ashburton Drive, Kellerman Way and Stennett Street.

The boundary parts of Ashburton Drive and Stennett Street and the boundary street of Kellerman Way are included within this optional area.

The following has been declared an optional area between Ashburton Drive, Gosnells, Seaforth and Wirrabirra Primary Schools:—

The area bounded by Corfield Street, Goodall Street, Eudoria Street and Stalker Road.

The boundary parts of the four boundary streets are included within this optional area.  $\hfill \hfill \hf$ 

The following has been declared an optional area between Ashburton Drive and Wirrabirra Primary Schools:—

The area bounded by Anaconda Drive, Greenwood Court, Southern River Road, the Southern River and Shearwater Way.

The boundary part of Anaconda Drive and the boundary streets of Greenwood Court and Shearwater Way (both sides in each case) are included within this optional area, while the boundary part of Southern River Road (both sides) is excluded from this optional area.

#### 2. Eddystone Primary School.

The boundary for the abovementioned school is as follows:—

From the junction of Ocean Reef Road and Admiral Grove, north along Admiral Grove to a point opposite the westerly extension of Corona Court, east to and along Corona Court to Strombus Way, north and northeast along Strombus Way to Balanus Way, southeast along Balanus Way to Venosa Court, northeast along Venosa Court and continuing in the same direction to and along Ramose Close to Balanus Way, west along Balanus Way to Chiton Place, northeast along Chiton Place and between Lots 290 and 291 Caridean Street, northwest along Caridean Street to Balmain Way, northeast along Balmain Way and its extension to the proposed alignment of the Mitchell Freeway, southeast and south along the alignment of the proposed Mitchell Freeway to Ocean Reef Road, west along Coyle Road to Craigie Drive, west along Craigie Drive to Eddystone Avenue, north along Eddystone Avenue and its extension to Ocean Reef Road and northwest and west along Ocean Reef Road to Admiral Grove.

The boundary parts of Strombus Way (both sides), Balanus Way (southern arm, both sides), Balmain Way (both sides), Mitchell Freeway (west side), Ocean Reef Road (north side), Craigie Drive (north side), Eddystone Avenue (east side) and the boundary streets of Corona Court (both sides), Venosa Court (both sides), Coyle Road (both sides), Caridean Street (northeast side) and Lot 290 Caridean Street are included within the area for Eddystone Primary School, while the boundary parts of Admiral Grove (both sides), Balanus Way (northern arm, both sides) and the boundary streets of Ramose Close (both sides) and Chiton Place (both sides) and Lot 291 Caridean Street, are excluded from the area for Eddystone Primary School.

Children attending Government schools and in Years 1 to 6 inclusive in 1986 (Years 1 to 7 inclusive thereafter) and living within the boundary for Eddystone Primary School, as provided above, shall attend Eddystone Primary School.

Children in Year 7 in 1986 and living within the boundary for Eddystone Primary School may complete their primary education at their present school or may transfer to Eddystone Primary School.

#### 3. Halidon Primary School.

The boundary for the abovementioned school is as follows:—

From the junction of Montessori Place and Goollelal Drive, east from this point to and across Lake Goollelal to Wanneroo Road, north and northwest along Wanneroo Road to Woodvale Drive, west and southwest along Woodvale Drive and its extension to Whitford Avenue, south from Whitford Avenue to and along the proposed extension of Barridale Drive to the former Robertson Road, east along the alignment of the former Robertson Road to Montessori Place and east along Montessori Place to Goollelal Drive.

The boundary parts of Wanneroo Road (west side), Barridale Drive (east side), Robertson Road (north side) and the boundary streets of Montessori Place and Woodvale Drive (both sides in each case) are included within the area for Halidon Primary School.

Children attending Government schools and in Years 1 to 6 inclusive in 1986 (Years 1 to 7 inclusive thereafter) and living within the boundary for Halidon Primary School, as provided above, shall attend Halidon Primary School.

Children in Year 7 in 1986 and living within the boundary for Halidon Primary School may complete their primary education at their present school or may transfer to Halidon Primary School.

The following has been declared as an optional area between Halidon, Creaney and Goollelal Primary Schools:---

From the junction of Hepburn Avenue and Barridale Drive, north along Barridale Drive to the former Robertson Road, west along the alignment of the former Robertson Road to the proposed extension of the Mitchell Freeway, south along the proposed extension of the Mitchell Freeway to Hepburn Avenue and southeast along Hepburn Avenue to Barridale Drive.

The boundary parts of Hepburn Avenue (north side), Barridale Drive (west side), Robertson Road (south side) and the Mitchell Freeway (east side) are included within the optional area as designated above.

4. Karratha Area.

- (a) Children living west of Broadhurst Road shall have the option of attending any Government primary school in Karratha.
- (b) Children living east of Broadhurst road or at the Light Industrial Area Caravan Park shall have the option of attending either Pegs Creek, Karratha Junior or Karratha Primary Schools.
- (c) Children from the Balmoral and Rosemary Caravan Parks shall attend Pegs Creek Primary School.

5. Mullaloo Beach Primary School.

The boundary for the abovementioned school is as follows:---

The Indian Ocean from a point just south of the southern arm of Merrifield Place, east from this point to West Coast Highway, north along West Coast Highway to Mullaloo Place, east along Mullaloo Place to Mullaloo Drive, in a general easterly direction along Mullaloo Drive to Dampier Avenue, north along Dampier Avenue to Ocean Reef Road, in a general westerly direction along Ocean Reef Road to its junction with West Coast Highway and west from this point to the Indian Ocean.

The boundary parts of West Coast Highway (west side), Mullaloo Drive (north side), Dampier Avenue (west side) and the boundary street of Mullaloo Place (north side) are included within the area for Mullaloo Beach Primary School, while the boundary part of Ocean Reef Road (both sides) is excluded from the area for Mullaloo Beach Primary School. Children attending Government schools and in years 1 to 6 inclusive in 1986 (Years 1 to 7 inclusive thereafter) and living within the boundary for Mullaloo Beach Primary School, as provided above, shall attend Mullaloo Beach Primary School.

Children in Year 7 in 1986 and living within the boundary for Mullaloo Beach Primary School may complete their primary education at their present school.

The following has been declared as an optional area between Mullaloo Beach, Mullaloo Heights and Poseidon Primary Schools:—

The locality of Ocean Reef as delineated in Edition 26 of the Perth Metropolitan Street Directory.

6. Poseidon Primary School.

The boundary for the abovementioned school is as follows:-

From the junction of Hodges Drive and Marmion Avenue, in a general southerly direction along Marmion Avenue to Ocean Reef Road, east along Ocean Reef Road to Poseidon Road, north along Poseidon Road to Channel Drive, northeast along Channel Drive to Kochia Court, north between Kochia Court and Rhagodia Court, continuing north along the eastern boundaries of lots 745 and 773 Grevillea Way to Caridean Street, west and north along Caridean Street to Hodges Drive and west along Hodges Drive to Marmion Avenue.

The boundary parts of Marmion Avenue (both sides), Ocean Reef Road (north side), Poseidon Road (west side), Channel Drive (north side), Caridean Street (south and west sides), Hodges Drive (south side) and lots 745 and 773 Grevillea Way are included within the area for Poseidon Primary School.

Children attending Government schools and in Years 1 to 6 inclusive in 1986 (Years 1 to 7 inclusive thereafter) and living within the boundary for Poseidon Primary School, as provided above, shall attend Poseidon Primary School.

Children in Year 7 in 1986 and living within the boundary for Poseidon Primary School may complete their primary education at their present school or may transfer to Poseidon Primary School.

1. Between Poseidon and Heathridge Primary Schools:

(a) The area bounded by Caridean Street, Roamer Street, Lysander Drive, Centaur Gardens and Hodges Drive.

The boundary parts of Caridean Street (north and east sides), Lysander Drive (both sides), Hodges Drive (south side) and the boundary streets of Roamer Street (both sides) and Centaur Gardens (both sides) are included within this optional area.

(b) The locality of Connolly as delineated in Edition 26 of the Perth Metropolitan Street Directory.

2. Between Poseidon, Mullaloo Beach and Mullaloo Heights Primary Schools:

The locality of Ocean Reef as delineated in Edition 26 of the Perth Metropolitan Street Directory.

7. Samson Primary School.

The boundary for the abovementioned school is as follows:—

From the intersection of South Street and Stock Road, south along Stock Road to Torquil Road, east along Torquil Road to North Lake Road, north along North Lake Road to South Street and in a general westerly direction along South Street to Stock Road.

The boundary parts of Stock Road (east side), Torquil Road (north side), North Lake Road (west side) and South Street (south side) are included within the area for Samson Primary School.

Children attending Government schools and in Year 1 in 1986, and living within the area for Samson Primary School, as provided above, may attend Samson Primary School or any other primary school in the area, whilst children in Years 2 to 4 inclusive in 1986, and living within the defined area, shall have the option of attending Samson Primary School or of remaining at their present (1985) school.

8. South Lake Primary School.

The boundary for the abovementioned school is as follows:---

The locality of South Lake as delineated in the twenty-sixth edition of the Perth Metropolitan Street Directory.

Children attending Government schools and in Years 1 to 4 inclusive in 1986 and living within the boundary for South Lake Primary School as provided above, shall attend South Lake Primary School.

Children attending Government schools and in Years 1 to 4 inclusive in 1986 and living in the locality of Bibra Lake or Jandakot as delineated in the twenty-sixth edition of the Perth Metropolitan Street Directory shall have the option of attending South Lake Primary School.

9. West Leeming Primary School.

The boundary for the abovementioned school is as follows:—

From the junction of South Street and Findlay Road, in a general southerly direction along Findlay Road to Farrington Road, west along Farrington Road and its extension to the proposed extension of the Kwinana Freeway, north along the extension of the Kwinana Freeway to South Street and east along South Street to Findlay Road.

The boundary parts of Findlay Road (west side), Farrington Road (north side), Kwinana Freeway (east side) and South Street (south side) are included within the area for West Leeming Primary School.

Children attending Government schools and in Years 1 to 6 inclusive in 1986 and living within the boundary for West Leeming Primary school, as provided above, shall attend West Leeming Primary School.

Children in Year 7 in 1986 and living within the boundary for West Leeming Primary School, as provided above, may complete their primary education at their present school or may transfer to West Leeming Primary School.

The following have been declared as optional areas between West Leeming and Leeming Primary Schools:—

(1) From the junction of Findlay Road and Farrington Road, east along Farrington Road and its extension to the western boundary of Melville Glades Golf Course, south along this boundary to the proposed Leeming Road, east along the proposed Leeming Road to the proposed Roe Highway, in a general westerly direction along the proposed Roe Highway to the proposed extension of the Kwinana Freeway, north along the extension of the Kwinana Freeway to the proposed extension of Farrington Road, and east along the extension of Farrington Road to Findlay Road.

The boundary parts of Farrington Road (south side), Leeming Road (both sides), Roe Highway (north side) and the Kwinana Freeway (east side) are included within the optional areas as designated above.

(2) From the junction of Findlay Road and South Street, east along South Street to Karel Avenue, south west along Karel Avenue to Hartfield Crescent, in a general westerly direction along Hartfield Crescent to Matthew Avenue, northwest along Matthew Avenue to Collinson Way, west along the northern arm of Collinson Way to the extension of Fox Court, west along Fox Court to Findlay Road, and in a general northerly direction along Findlay Road to South Street.

The boundary parts of South Street (south side), Karel Avenue (west side), Matthew Avenue (both sides), Findlay Road (east side) and the boundary street of Fox Court (both sides) are included within the optional area as designated above, whilst the boundary parts of Collinson Way and Hartfield Crescent (both sides in each case) are excluded from this optional area.

(3) The locality of Bibra Lake as delineated in Edition 26 of the Perth Metropolitan Street Directory.

Until such time as a Government primary school is established in the locality of Bibra Lake, children from that area may attend any of the following primary schools:—

Bateman, Jandakot, Kardinya, Koorilla, Leeming, North Lake, South Lake, West Leeming, Yangebup.

#### EDUCATION ACT 1928-1981.

## Declaration of School Boundaries Pursuant to Paragraph (b) of Subsection (2) of Section 21.

THE Hon. Minister for Education has declared that the children attending in 1985 the Government primary schools listed ' hereunder and proceeding to a Government secondary school in 1986 shall attend the secondary school as directed. The only exceptions shall be those stated in this notice or in cases were pupils have changed their place of residence, or when written approval for attendance elsewhere has been obtained from the undersigned.

R. L. VICKERY, Director-General of Education.

way (both sides) and Meakers Way (both sides) are

excluded from this area.

# SECONDARY SCHOOLS AND THEIR CONTRIBUTORY PRIMARY SCHOOLS FOR WHICH SPECIAL ENROLMENT CONDITIONS APPLY.

\*Indicates that the school has restricted years (grades) in 1985 and thus does not contribute as such in 1986 to the secondary school against which listed.

Secondary Primary Schools	Contributory Primary Schools	Options, Exceptions, if any
Albany Senior High	Albany Flinders Park Mount Monuneaks	
Applecross Senior High	Mount Manypeaks Spencer Park Applecross Ardross Booragoon Brentwood Mt Pleasant	Children from Booragoon Primary School have the option of attending either Applecross Senior High School or Melville Senior High School. Children from Brentwood Primary School have the option of attending either Applecross Senior High School or
Armadale Senior High	Armadale Byford Forrestdale Gwynne Park Jarrahdale Kingsley Mundijong Oakford Serpentine	Rossmoyne Senior High School. Children from Kingsley Primary School living in the area south of Galliers Avenue, on the east side of Albany High- way between Galliers Avenue and Walter Street and east thereof, and south of Walter Street and its extension east- wards, shall attend Armadale Senior High School. Chil- dren from Kingsley Primary School living in Galliers Av- enue (both sides) and north thereof, on the west side of Albany Highway between Galliers Avenue and Walter Street and west thereof, and in Walter Street (both sides) and the extension eastwards and north thereof shall at- tend Kelmscott Senior High School.
Balcatta Senior High	Balcatta Birralee Lake Gwelup Osborne Takari West Balcatta	<ul> <li>Children from Birralee Primary School have the option of attending either Balcatta Senior High School or Scarborough Senior High School.</li> <li>Children from Lake Gwelup Primary School have the option of attending either Balcatta Senior High School or Scarborough Senior High School.</li> <li>Children from Osborne Primary School living in Main Street (both sides) and west thereof shall attend Balcatta Senior High School. Children from Osborne Primary School living in Main Street (both sides) and west thereof shall attend Balcatta Senior High School. Children from Osborne Primary School living in the area east of Main Street have the option of attending either Balcatta Senior High School or Mirraboka Senior High School.</li> </ul>
Balga Senior High	Balga Hainsworth Montrose North Balga Waddington Warriapendi Westminster	Children attending Hainsworth Primary School and living in the area bounded on the north by Casserley Avenue (northern arm) and Salcott Road (southern arm), on the east by Hainsworth Avenue, on the south by Beach Road and on the west by Girrawheen Avenue shall attend Balga Senior High School unless they have, or have had, elder brothers or sisters attending Girrawheen Senior High School unless they have the series articles
		School, in which case they shall have the option of attending either Balga Senior High School or Girrawheer Senior High School. For the purposes of this definition the boundary parts of Salcott Road (south side) Hainsworth Avenue (west side), Beach Road (north side) and Girrawheen Avenue (east side) are included in the area concerned whilst the boundary part of Casserley Av-
		enue (both sides) is excluded from this area. Children attending Montrose Primary School and living in the area bounded on the west by Hainsworth Avenue, or the south by Beach Road, on the east by Mirrabooka Avenue and on the north by an east-west line going from Mirrabooka Avenue between Pannell Way and Meakers
• •		Way on the north and Golders Way and Tendring Way or the south to Hainsworth Avenue shall attend Balga Senior High School unless they have, or have had, elder brothers or sisters attending Girrawheen Senior High School, ir which case they shall have the option of attending eithe Balga Senior High School or Girrawheen Senior High School. For the purposes of this definition, the boundary
		parts of Hainsworth Avenue (east side), Beach Road (north side), Mirrabooka Avenue (west side), Golders Way (both sides) and Tendring Way (both sides) are included in the area concerned whilst the boundary parts of Pannel

## EDUCATION ACT 1928-1981—continued

Secondary Schools	Contributory Primary Schools	Options, Exceptions, if any
		<ul> <li>Children from the area for Waddington Primary School, as defined in "Government Gazette, W.A." of 8 December 1978, page 4662, shall attend Balga Senior High School unless they have, or have had, elder brothers or sisters attending Girrawheen Senior High School, in which case they shall have the option of attending either Balga Senior High School or Girrawheen Senior High School.</li> <li>Children from Westminster Primary School living in Arkana Road (both sides) and north thereof have the option of attending either Balga Senior High School. Children from Westminster Primary School or Mirrabooka Senior High School. Children from Westminster Primary School or Mirrabooka Senior High School.</li> </ul>
Belmont Senior High	Belmay Belmont Cloverdale Redcliffe Tranby Whiteside	tend Mirrabooka Senior High School. Children from Cloverdale Primary School living in Fulham Street (both sides) and southeast thereof have the option of attending either Belmont Senior High School or Kewdale Senior High School. Children from Cloverdale Primary School living in the area to the northwest of Fulham Street shall attend Belmont Senior High School. Children from Tranby Primary School living in the area northeast of Acton Avenue have the option of attending either Belmont Senior High School or Kewdale Senior High School. Children from Tranby Primary School living in Acton Avenue (both sides) and southwest thereof shall attend Kewdale Senior High School.
		Children from Whiteside Primary School living in Keane Street (both sides) and north thereof and in Whiteside Street (both sides) and east thereof shall attend Belmont Senior High School. Children from Whiteside Primary School living in the area south of Keane Street and west of Whiteside Street shall attend Kewdale Senior High School.
Bunbury Senior High	Australind Boyanup Bunbury Burekup Carey Park Cooinda Dardanup Eaton Picton South Bunbury	<ul> <li>Children from Carey Park Primary School living in the area north of (but not including) the boundary parts of Forrest Avenue, Wisbey Street. Yorla Road and Clarke Street have the option of attending either Bunbury Senior High School or Newton Moore Senior High School. Children from Carey Park Primary School living in the boundary parts (both sides) of Forrest Avenue, Wisbey Street, Yorla Road and Clarke Street and south thereof shall attend Newton Moore Senior High School.</li> <li>Children from South Bunbury Primary School living in the area north of (but not including) the boundary parts down Woore Senior High School.</li> <li>Children from South Bunbury Primary School living in the area north of (but not including) the boundary parts of Forrest Avenue, Wisbey Street, Yorla Road, Clarke Street and its extension westward to the Indian Ocean shall attend Bunbury Primary School living in the boundary parts (both sides) of Forrest Avenue, Wisbey Street, Yorla Road, Clarke Street and its extension westward to the Indian Ocean shall attend Road, Clarke Street and its extension westward to the Indian Ocean and South Bunbury Primary School living in the boundary parts (both sides) of Forrest Avenue, Wisbey Street, Yorla Road, Clarke Street and its extension westward to the Indian Ocean and south thereof shall attend Newton</li> </ul>
Cannington Senior High	Beckenham Cannington Gibbs Street Queens Park Wilson	Moore Senior High School. Children from Wilson Primary School living in Leach High- way (southeast side) and southeast thereof shall attend Cannington Senior High School. Children from Wilson Primary School living in Leach Highway (northwest side) and northwest thereof shall attend Como Senior High School.
Carine Senior High	Carine Davallia Marmion North Beach	501001.
Cecil Andrews Senior High	Poynter Challis	
Churchlands Senior High	Neerigen Brook Churchlands Doubleview Kapinara Scarborough Wembley Downs Woodlands	<ul> <li>Children from Churchlands Primary School have the option of attending either Churchlands Senior High School or City Beach Senior High School.</li> <li>Children from Kapinara Primary School living in the area to the east of Weaponess Road shall attend Churchlands Senior High School. Children from Kapinara Primary School living in Weaponess Road (both sides) and west thereof shall attend City Beach Senior High School.</li> <li>Children from Wembley Downs Primary School living in the area north of Hale Road or in the area east of Weaponess Road south of Hale Road (both sides) west of Weaponess Road south of Hale Road (both sides) west of Weaponess Road and south thereof and who live in Weaponess road (both sides) south of Hale Road and west thereof have the option of attending either Churchlands Senior High School or City Beach Senior High School.</li> </ul>

Secondary Schools	Contributory Primary Schools	Options, Exceptions, if any
City Beach Senior High	Churchlands City Beach Floreat Park Kapinara Wandarra Wembley Wembley Downs	<ul> <li>Children from Churchlands Primary School have the option of attending either City Beach Senior High School or Churchlands Senior High School.</li> <li>Children from Kapinara Primary School living in Weaponess Road (both sides) and west thereof shall attend City Beach Senior High School. Children from Kapinara Primary School living in the area to the east of Weaponess Road shall attend Churchlands Senior High School.</li> </ul>
		Children from Wembley Downs Primary School living in Hale Road (both sides) west of Weaponess Road and south thereof and who live in Weaponess Road (both sides) south of Hale Road and west thereof have the option of attending either City Beach Senior High School or Churchlands Senior High School. Children from Wembley Downs Primary School living in the area north of Hale Road or in the area east of Weaponess Road south of Hale Road shall attend Churchlands Senior High School.
Como Senior High	Collier Como Koonawarra Mauning Wilson	Children from Wilson Primary School living in Leach High- way (northwest side) and northwest thereof shall attend Como Senior High School. Children from Wilson Primary School living in Leach Highway (southeast side) and southeast thereof shall attend Cannington Senior High School.
Craigie Senior High	Bambara Camberwarra Craigie Lymburner Springfield	Children from Lymburner Primary School living in Flinders Avenue (north side) and north thereof shall attend Craigie Senior High School. Children from Lymburner Primary School living in Flinders Avenue (south side) and south thereof shall attend Duncraig Senior High School.
		The following shall constitute an optional area between Craigie Senior High School and Ocean Reef Senior High School:—
		From the junction of Koorana Road and Dampier Avenue, east along Koorana Road to the southwest corner of Lot 232 (sump site), north along the western boundary of Lot 232 and continuing north to the southwest corner of Mullaloo Heights Primary School, in a general easterly direction along the southern boundary of Mullaloo Heights Primary School to Charonia Road, across Charonia Road to and through the public access way to Meridian Drive, north along Meridian Drive to Transit Way, east and northeast along Transit Way to Neap Lane, east along Neap Lane to Marmion Avenue, south along Marmion Avenue to Gunter Grove, east along Gunter Grove to Gradient Way, north, northeast and then in a general easterly direction along Gradient Way to a point opposite Wallcliffe Gardens, southeast to and along Wallcliffe Gardens to Berkshire Drive, northeast and east along Berkshire Drive and its extension eastwards to Hartleap Lane, east along Hartleap Lane to Sandalford Drive, southeast along Craigie Drive to Creaigie Drive, northeast along Craigie Drive to Creaigie Drive, northeast along Craigie Drive to Caraigie Drive, northeast along Craigie Drive to Mallaroo Place, southeast along Kallaroo Place to Mullaloo Drive, southwest along Kallaroo Place to Mullaloo Drive, southwest along Kallaroo Place to Mullaloo Drive, southwest along Kallaroo Place (north side), Gunter Grove (south side), Wallcliffe Gardens (both sides), Coyle Road (north side), Kallaroo Place (north side) and the boundary parts of Koorana Road (south side), Meridian Drive (east side), Sandalford Drive (both sides), Ocean Reef Road (south side), Kallaroo Place (north side), Acean Reef Road (south side), Mullaloo Drive (north side), Dampier Avenue (east side) and Craigie Drive (north- and southeast side), Sandalford Drive (both sides), Ocean Reef Road (south side), Mullaloo Drive (north side), Dampier Avenue (north side) are included within the optional area, whilst the boundary parts of Berkshire Drive (both sides) and the boundary parts of Berkshire Drive (both sid
		Children from Camberwarra Primary School living within the optional area defined above may attend either Craigie Senior High School or Ocean Reef Senior High School. Children from Camberwarra Primary School living in the area north of the optional area shall attend Ocean Reef Senior High School.

Secondary Schools	Contributory Primary Schools	Options, Exceptions, if any
Cyril Jackson Senior High	Ashfield Bassendean Bayswater East Maylands Maylands	
Duncraig Senior High	Duncraig Glengarry Lymburner Padbury Sorrento	Children from Lymburner Primary School living in Flinders Avenue (south side) and south thereof shall attend Duncraig Senior High School. Children from Lymburner Primary School living in Flinders Avenue (north side) and north thereof shall attend Craigie Senior High School.
Eastern Hills Senior High	Chidlow Darlington Glen Forrest Mount Helena Mundaring Parkerville Sawyers Valley Wooroloo	<ul> <li>Children from Darlington Primary School have the option of attending either Eastern Hills Senior High School or Swan View Senior High School.</li> <li>Children from Glen Forrest Primary School have the option of attending either Eastern Hills Senior High School or Swan View Senior High School.</li> </ul>
Forrestfield Senior High	Dawson Park Forrestfield High Wycombe Maida Vale Wattle Grove Woodlupine	Children from Wattle Grove Primary School have the option of attending either Forrestfield Senior High School or Lesmurdie Senior High School.
Geraldton Senior High		<ul> <li>There is no system of contributory primary schools operating with Geraldton Senior High School and John Willcock Senior High School.</li> <li>The following constitutes a boundary between Geraldton Senior High School and John Willcock Senior High School:— From the junction of Willcock Drive and Olive Street, northeast and east along Olive Street to Brand Highway, north along Brand Highway to the junction with Durlacher Street, north along Durlacher Street to North West Coastal Highway, east, northeast and north along North West Coastal Highway to the Chapman River, and in a general southeasterly direction along the Chapman River to Ridley Road.</li> <li>Children living in Olive Street (both sides) and north thereof, in the boundary parts of Brand Highway (north and west side only) and west thereof shall attend Geraldton Senior High School.</li> <li>Children living south of Olive Street, in the boundary parts of Brand Highway and Durlacher Street in each case, and in the boundary parts of Brand Highway to North West Coastal Highway (north and west side only) and west thereof shall attend Geraldton Senior High School.</li> <li>Secondary students travelling on the Northampton school bus and other school buses which transport students to Rangeway Primary School shall attend John Willcock Senior High School.</li> </ul>
Girrawheen Senior High	Blackmore Girrawheen Hainsworth Koondoola Montrose Waddington	<ul> <li>Children attending Hainsworth Primary School and living in the area bounded on the north by Casserley Avenue (northern arm) and Salcott Road (southern arm), on the east by Hainsworth Avenue, on the south by Beach Road and on the west by Girrawheen Avenue shall attend Balga Senior High School unless they have, or have had, elder brothers or sisters attending Girrawheen Senior High School, in which case they shall have the option of attending either Girrawheen Senior High School or Balga Senior High School. For the purposes of this definition, the boundary parts of Salcott Road (south side), Hainsworth Avenue (west side), Beach Road (north side) and Girrawheen Avenue (east side) are included in the area concerned whilst the boundary part of Casserley Av- enue (both sides) is excluded from this area.</li> <li>Children attending Montrose Primary School and living in the area bounded on the west by Hainsworth Avenue, on the south by Beach Road, on the east by Mirrabooka Avenue and on the north by an east-west line going from Mirrabooka Avenue between Pannell Way and Meakers Way on the north and Golders Way and Tendring Way on the south to Hainsworth Avenue shall attend Balga Senior High School unless they have, or have had, elder brothers</li> </ul>

Secondary Schools	Contributory Primary Schools	Options, Exceptions, if any
-		or sisters attending Girrawheen Senior High School, in which case they shall have the option of attending either Girrawheen Senior High School or Balga Senior High School. For the purposes of this definition, the boundary parts of Hainsworth Avenue (east side), Beach Road (north side), Mirrabooka Avenue (west side), Golders Way (both sides) and Tendring Way (both sides) are included in the area concerned whilst the boundary parts of Pannell Way (both sides) and Meakers Way (both sides) are excluded from this area. Children from the area for Waddington Primary School, as defined in <i>Government Gazette of W.A.</i> , of 8 December 1978 page 4662, shall attend Balga Senior High School unless they have, or have had, elder brothers or sisters attending Girrawheen Senior High School, in which case they shall have the option of attending either Girrawheen Senior High School or Balga Senior High School.
Gosnells Senior High	Gosnells Huntingdale Seaforth	
Governor Stirling Senior High	Wirrabirra Guildford Herne Hill Middle Swan Midland Midvale Upper Swan *West Midland	Children from Midvale Primary School living in the area west of the Standard Gauge Railway shall attend Governor Stirling Senior High School. Children from Midvale Primary School living in the area east of the Standard Gauge Railway shall attend Swan View Senior High School.
Greenwood Senior High	Allenswood East Greenwood Greenwood West Greenwood	<ul> <li>Children from Allenswood Primary School living in the area bounded by Allenswood Road, Merivale Way, the northern boundary of Allenswood Primary School site, Garfield Way (southern arm), Sherrington Road, Cockman Road and Warwick Road have the option of attending either Greenwood Senior High School or Warwick Senior High School. Children from Allenswood Primary School living in the area to the north of the abovementioned optional area shall attend Greenwood Senior High School.</li> <li>Children from East Greenwood Senior High School.</li> <li>Children from East Greenwood Senior High School or Warwick Senior High School or Warwick Senior High School, except that those children who reside in Wanneroo Road (east side) and east thereof shall attend Girrawheen Senior High School.</li> </ul>
Hamilton Senior High	Coogee East Hamilton Hill Hamilton Hill Jandakot Newton Phoenix South Coogee Southwell Spearwood Spearwood Spearwood Alternative Wattleup Winterfold Yangebup	<ul> <li>Children from Winterfold Primary School living in the area south of Healy Road have the option of attending either Hamilton Senior High School or South Fremantle Senior High School. Children from Winterfold Primary School living in Healy Road (both sides) and north thereof shall attend South Fremantle Senior High School.</li> <li>Children from Jandakot Primary School have the option of attending either Hamilton Senior High School, Leeming High School or North Lake Senior High School.</li> <li>Children from Yangebup Primary School have the option of attending either Hamilton Senior High School.</li> </ul>
Hampton Senior High	Anzac Terrace Eden Hill Embleton Hampton Park Morley Noranda Weld Square	<ul> <li>Children from Eden Hill Primary School living in Walter Road (south side) and south thereof and in May Road and Iolanthe Street north of Walter Road (west side in each case) and west thereof shall attend Hampton Senior High School. Children from Eden Hill Primary School living in Walter Road (north side), east of Iolanthe Street, and north thereof and in May Road and Iolanthe Street, and north thereof and in May Road and Iolanthe Street north of Walter Road (east side in each case) and east thereof shall attend Lockridge Senior High School.</li> <li>Children from Embleton Primary School living in Collier Road (both sides) and east and north thereof shall attend Hampton Senior High School. Children from Embleton Primary School living in the area west and south of Collier Road shall attend John Forrest Senior High School.</li> <li>Children from Morley Primary School living in Collier Road (both sides) and east thereof south of Walter Road shall attend Hampton Senior High School. Children from Morley Primary School living in the area west of Collier Road south of Walter Road shall attend Hampton Senior High School. Children from Morley Primary School living in the area west of Collier Road south of Walter Road (both sides) and north and west thereof shall attend Morley Senior High School.</li> <li>Children from Noranda Primary School living in Crimea Street (east side) and east thereof shall attend Hampton Senior High School. Children from Noranda Primary School living in Crimea Street (west side) and west thereof shall attend Morley Senior High School.</li> </ul>

Secondary Schools	Contributory Primary Schools	Options, Exceptions, if any
Hollywood Senior High	Claremont Dalkeith East Claremont Hollywood Jolimont Nedlands	
John Curtin Senior High	Rosalie Bicton East Fremantle North Fremantle Palmyra Richmond	Children from Palmyra Primary School living in the area east of Stock Road have the option of attending either John Curtin Senior High School or Melville Senior High School. Children from Palmyra Primary School living in Stock Road (both sides) and west thereof shall attend
John Forrest Senior High	Dianella Embleton Hillcrest Morley Inglewood West Morley	John Curtin Senior High School. Children from Embleton Primary School living in the area west and south of Collier Road shall attend John Forrest Senior High School. Children from Embleton Primary School living in Collier Road (both sides) and east and north thereof shall attend Hampton Senior High School. Children from Morley Primary School living in the area west of Collier Road south of Walter Road shall attend John Forrest Senior High School. Children from Morley Pri- mary School living in Collier Road (both sides) and east thereof south of Walter Road shall attend Hampton Senior High School. Children from Morley Primary School living in Walter Road (both sides) and north and west thereof shall attend Morley Senior High School.
John Willcock Senior High		<ul> <li>Children from Inglewood Primary School living in the area northeast of Dundas Road, Eleventh Avenue and Kennedy Street shall attend John Forrest Senior High School. Children from Inglewood Primary School living in Dundas Road (both sides) and southwest thereof, in Eleventh Avenue (both sides) and southwest thereof and in Kennedy Street (both sides) and southwest thereof shall attend Mount Lawley Senior High School.</li> <li>Children from West Morley Primary School living in the area southwest of Light Street (both sides) and northeast thereof shall attend Morley Senior High School.</li> <li>Children from West Morley Primary School living in the area southwest of Light Street (both sides) and northeast thereof shall attend Morley Senior High School.</li> <li>There is no system of contributory primary schools operating with John Willcock Senior High School and Geraldton Senior High School.</li> </ul>
		<ul> <li>The following constitutes a boundary between John Willcock Senior High School and Geraldton Senior High School:—</li> <li>From the junction of Willcock Drive and Olive Street, northeast and east along Olive Street to Brand Highway, north along Brand Highway to the junction with Durlacher Street, north along Durlacher Street to North West Coastal Highway, east, northeast and north along North West Coastal Highway to the Chapman River, and in a general southeasterly direction along the Chapman River to Ridley Road.</li> <li>Children living south of Olive Street, in the boundary parts of Brand Highway and Durlacher Street (east side only) and east thereof in each case, and in the boundary part of North West Coastal Highway (south, southeast and east sides only) and south and east thereof shall attend John Willcock Senior High School.</li> </ul>
		<ul> <li>Children living in Ölive Street (both sides) and north thereof, in the boundary parts of Brand Highway and Durlacher Street (west side only) and west thereof and in the boundary part of North West Coastal Highway (north and west side only) and west thereof shall attend Geraldton Senior High School.</li> <li>Secondary students travelling on the Northampton school bus and other school buses which transport students to Rangeway Primary School shall attend John Willcock Senior High School. Secondary students travelling on all other school buses shall attend John Willcock Senior High School. Secondary students travelling on all other school buses shall attend Geraldton Senior High</li> </ul>
Kalamunda Senior High	Falls Road Gooseberry Hill Kalamunda Walliston	School. Children from Falls Road Primary School living in the area north of Falls Road and the portion of Lesmurdie Road north of Falls Road shall attend Kalamunda Senior High School. Children from Falls Road Primary School living in the area south of Falls Road and south of the portion of Lesmurdie Road north of Falls Road shall attend Lesmurdie Senior High School. Children living in Falls Road and the boundary part of Lesmurdie Road have the option of attending either Kalamunda Senior High School or Lesmurdie Senior High School.

Secondary Schools	Contributory Primary Schools	Options, Exceptions, if any
		Children for Walliston Primary School living in the area north of Lesmurdie Road, Jackson Road, and a line connecting the junction of Jackson Road and Stanhope Road with the junction of Mundaring Weir Road and Aldersyde Road shall attend Kalamunda Senior High School. Children from Walliston Primary School living in the area south of Lesmurdie Road, Jackson Road, and a line connecting the junction of Jackson Road and Stanhope Road with the junction of Mundaring Weir Road and Aldersyde Road shall attend Lesmurdie Senior High School. Children living in the boundary part of Lesmurdie Road and in Jackson Road have the option of attending either Kalamunda Senior High School or Lesmurdie Senior High School.
Kelmscott Senior High	Clifton Hills Grovelands Kelmscott Kingsley Westfield Park	The boundary between Kelmscott Senior High School and Roleystone District High School is the north-south boundary between the localities of Kelmscott and Roleystone, with children living to the east of this bound- ary being directed to Roleystone District High School and those living to the west of this boundary being directed to Kelmscott Senior High School, except that children living in the area bounded on the north by Chevin Road, on the west by Canning Mills Road, on the south by a line drawn due east from Canning Mills Road at a point due west of the southern extremity of Coventry Road to the locality boundary between Kelmscott and Roleystone, and on the east by the aforementioned locality boundary, have the option of attending either Kelmscott Senior High School or Roleystone District High School, with the boundary parts of Chevin Road and Canning Mills Road (both sides in each case) being included in the optional area. Children from Kingsley Primary School living in Galliers Avenue (both sides) and north thereof, west side of Albany Highway between Galliers Avenue and Walter Street and west thereof, and in Walter Street (both sides) and the extension eastwards and north thereof shall at- tend Kelmscott Senior High School. Children from Kingsley Primary School living in the area south of Galliers Avenue, on the east side of Albany Highway be- tween Galliers Avenue and Walter Street and east thereof, and south of Walter Street and its extension eastwards shall attend Armadale Senior High School.
Kent Street Senior High	Bentley East Victoria Park Kensington Millen South Perth Victoria Park	
Kewdale Senior High	Carlisle Cloverdale Kewdale Lathlain Rivervale Tranby Whiteside	<ul> <li>Children from Cloverdale Primary School living in Fulham Street (both sides) and southeast thereof have the option of attending either Kewdale Senior High School or Belmont Senior High School. Children from Cloverdale Primary School living in the area to the northwest of Fulham Street shall attend Belmont Senior High School.</li> <li>Children from Tranby Primary School living in Acton Av- enue (both sides) and southwest thereof shall attend Kewdale Senior High School. Children from Tranby Pri- mary School living in the area northeast of Acton Avenue have the option of attending either Kewdale Senior High . School or Belmont Senior High School.</li> <li>Children from Whiteside Primary School living in the area south of Keane Street and west of Whiteside Street shall attend Kewdale Senior High School. Children from Whiteside Primary School living in Keane Street (both sides) and north thereof, and in Whiteside Street (both sides) and east thereof shall attend Belmont Senior High School.</li> </ul>
Kwinana Senior High	Baldivis Calista Hope Valley Medina North Parmelia Orelia	
Leeming High	Bateman Bull Creek Jandakot Leeming Oberthur	Children from Bateman Primary School living in the follow- ing area shall attend Leeming High School: from the junc- tion of Marsengo Road and Murdoch Drive, east along Marsengo Road to the eastern part of Broadhurst Cres- cent, south along Broadhurst Crescent to Scandrett Way, east along Scandrett Way and its eastward extension to the Kwinana Freeway, south along the Kwinana Freeway

Secondary Schools	Contributory Primary Schools	Options, Exceptions, If any
		to South Street, west along South Street to Murdoc Drive, and north along Murdoch Drive to Marsengo Roa. The boundary parts of Murdoch Drive (east side Marsengo Road (both sides), Broadhurst Crescent (bot sides), Scandrett Way (both sides), the Kwinana Freewa (west side) and South Street (north side) are include within this area.
		The following shall constitute an optional area between Leeming High School and Rossmoyne Senior Hig School: from the junction of Marsengo Road and Murdoo Drive, east along Marsengo Road to the eastern part Broadhurst Crescent, south along Broadhurst Crescent to Scandrett Way, east along Scandrett Way and its eas ward extension to the Kwinana Freeway, north along the
		Kwinana Freeway to Parry Avenue, northwest and we along Parry Avenue to Murdoch Drive, and south alon Murdoch Drive to Marsengo Road. The boundary parts Murdoch Drive (east side), the Kwinana Freeway (we side) and Parry Avenue (south side) are included with this optional area, whilst the boundary parts of Marsen Road (both sides), Broadhurst Crescent (both sides) ar Scandrett Way (both sides) are excluded from the
		optional area. Children from Bull Creek Primary School living in the following area shall attend Leeming High School: from the junction of South Street and the Kwinana Freeway, nor along the Kwinana Freeway to a point opposite the west ern extension of Windich Road, in an easterly direction and along Windich Road and its eastward extension
		Benningfield Road, south along Benningfield Road Henry Bull Drive, east then southeast along Henry Bu Drive to James Street, east along James Street to Har Street, southeast along Hardy Street to Darley Circ south along Darley Circle to More Crescent, northea along More Crescent to Back Close, east along Back Clo
		and the walkway linking Back Close and Darley Circ south along Darley Circle to Vagg Street, east along Va Street to Wheatley Drive, south along Wheatley Drive South Street and west along South Street to the Kwina Freeway. The boundary parts of Windich roc Benningfield Road, Henry Bull Drive, James Stre
		Hardy Street, Darley Circle, More Crescent, Back Clo and Vagg Street (both sides in all cases), South Stre (north side) and the Kwinana Freeway (east side) a included in the above-mentioned area. The following shall constitute an optional area betwee
		Leeming High School and Willetton Senior High Schoo from the intersection of Parry Avenue and the Kwina Freeway, south along the Kwinana Freeway to a po opposite the western extension of Windich Road, in easterly direction to and along Windich Road and its ea ward extension to Benningfield Road, south alo
		Benningfield Road to Henry Bull Drive, east th southeast along Henry Bull Drive to James Street, ea along James Street to Hardy Street, southeast along Dar Hardy Street to Darley Circle, southeast along Dar Circle to More Crescent, northeast along More Cresce
		to Back Close, east along Back Close and the walkw linking Back Close and Darley Circle, south along Darl Circle to Vagg Street, east along Vagg Street to Wheatl Drive, north along Wheatley Drive to Parry Avenue a west along Parry Avenue to the Kwinana Freeway. T boundary parts of Parry Avenue (south side), Wheatl Drive (both sides) and the Kwinana Freeway (east side
		are included within this optional area. The boundary part (both sides) of all other streets are excluded from the optional area. The following shall constitute an optional area betwee Leeming High School and Willetton Senior High Schoo from the junction of South Street and Wheatley Driv
		north along Wheatley Drive to the southern arm Oberthur Crescent, east between Oberthur Crescent a Weeks Way to the walkway linking Weeks Way a Anstie Way, east along this walkway to Anstie Way, non then east along the northern part of Anstie Way
		Hetherington Drive, northeast along Hetherington Drive, to Owgan Place, southeast along Owgan Place to Ka Avenue south along Karel Avenue to South Street a west along South Street to Wheatley Drive. The bounda parts of Wheatley Drive, Anstie Way, Owgan Place (bo sides in all cases), Karel Avenue (west side) and Sou
		Street (north side) are included within this optional are whilst the boundary parts of Hetherington Drive (bo sides) are excluded from this area.

Secondary Schools	Contributory Primary Schools	Options, Exceptions, if any
		Children from Jandakot Primary School have the option of attending either Leeming High School, Hamilton Senior High School or North Lake Senior High School.
Lesmurdie Senior High	*Carmel Falls Road Lesmurdie Pickering Brook Walliston Wattle Grove	<ul> <li>Children from Falls Road Primary School living in the area south of Falls Road and south of the portion of Lesmurdie Road north of Falls Road shall attend Lesmurdie School. Children from Falls Road Primary School living in the area north of Falls Road and the portion of Lesmurdie Road north of Falls Road and the portion of Lesmurdie Road north of Falls Road shall attend Kalamunda Senior High School. Children living in Falls Road and the boundary part of Lesmurdie Road have the option of attending either Lesmurdie Senior High School or Kalamunda Senior High School.</li> <li>Children from Walliston Primary School living in the area south of Lesmurdie Road, Jackson Road, and a line connecting the junction of Jackson Road and Stanhope Road with the junction of Jackson Road and Stanhope Road shall attend Lesmurdie Senior High School. Children from Walliston Primary School living in the area north of Lesmurdie Road, Jackson Road and Stanhope Road with the junction of Jackson Road and Stanhope Road with the junction of Jackson Road and Stanhope Road with the junction of Jackson Road and Stanhope Road with the junction of Jackson Road and Stanhope Road with the junction of Jackson Road and Stanhope Road with the junction of Mundaring Weir Road and Aldersyde Road shall attend Kalamunda Senior High School. Children living in the boundary part of Lesmurdie Road and in Jackson Road have the option of attending either Lesmurdie Senior High School or Kalamunda Senior High School.</li> <li>Children from Wattle Grove Primary School have the option of attending either Lesmurdie Senior High School or Forrestfield Senior High School.</li> </ul>
Lockridge Senior High	Caversham East Beechboro Eden Hill Lockridge	Children from Eden Hill Primary School living in Walter Road (north side) east of Iolanthe Street and north thereof and in May Road and Iolanthe Street north of Walter Road (east side in each case) and east thereof shall attend Lockridge Senior High School. Children from Eden Hill Primary School living in Walter Road (south side) and south thereof and in May Road and Iolanthe Street north of Walter Road (west side in each case) and west thereof shall attend Hampton Senior High School.
Lynwood Senior High	Brookman Canning Vale Ferndale Kinlock Langford Lynwood West Lynwood	Children from Canning Vale Primary School have the option of attending either Lynwood Senior High School or Thornlie Senior High School.
Maddington Senior High	Bramfield Park East Kenwick East Maddington Maddington Orange Grove	Children from East Kenwick Primary School living in Albany Highway (east side) and east thereof shall attend Maddington Senior High School. Children from East Kenwick Primary School living in Albany Highway (west side) and west thereof shall attend Thornlie Senior High School.
Mandurah Senior High	Dudley Park Glencoe Mandurah North Mandurah	<ul> <li>The following constitutes a boundary between Mandurah Senior High School and Pinjarra Senior High School: The Serpentine River from Peel Inlet through to Goegrup Lake.</li> <li>Children living in the area to the west of the Serpentine River shall attend Mandurah Senior High School.</li> <li>Children living in the area to the east of the Serpentine River shall attend Pinjarra Senior High School.</li> <li>Children living in the Stake Hill area have the option of attending either Mandurah Senior High School or Pinjarra Senior High School.</li> </ul>
Melville Senior High	Attadale Booragoon Carawatha Melville Palmyra Willagee	<ul> <li>Children from Booragoon Primary School have the option of attending either Melville Senior High School or Applecross Senior High School.</li> <li>Children from Carawatha Primary School living in the area north of Charsley Street, in Wheyland Street (both sides) and west thereof between Charsley Street and Archibald Street, and in Greig Street (both sides) and west thereof. shall attend Melville Senior High School. Children from Carawatha Primary School living in Charsley Street (both sides) and south thereof, east of Wheyland Street between Charsley Street and Archibald Street, and east of Greig Street and is extension southwards to South Street shall attend North Lake Senior High School.</li> <li>Children from Palmyra Primary School living in the area east of Stock Road have the option of attending either Melville Senior High School or John Curtin Senior High School living in Stock Road (both sides) and west thereof shall attend John Curtin Senior High School.</li> </ul>

Secondary Schools	Contributory Primary Schools	Options, Exceptions, if any
Mirrabooka Senior High	Mirrabooka Mount Hawthorn Nollamara Osborne Sutherland Tuart Hill Westminster Yokine	<ul> <li>Children from Mount Hawthorn Primary School living in Green Street (both sides) and north thereof have the option of attending either Mirrabooka Senior High School or Perth Modern Senior High School. Children from Mount Hawthorn Primary School living in the area south of Green Street shall attend Perth Modern Senior High School.</li> <li>Children from Osborne Primary School living in the area east of Main Street have the option of attending either Mirrabooka Senior High School or Balcatta Senior High School. Children from Osborne Primary School living in Main Street (both sides) and west thereof shall attend Balcatta Senior High School.</li> <li>Children from Tuart Hill Primary School living in Green Street (both sides) and north thereof shall attend Mirrabooka Senior High School. Children from Tuart Hill Primary School living in Green Street (both sides) and north thereof shall attend Mirrabooka Senior High School. Children from Tuart Hill Primary School living in Arkana Road (both sides) and north thereof have the option of attending either Mirrabooka Senior High School.</li> <li>Children from Westminster Primary School living in Arkana Road (both sides) and north thereof have the option of attending either Mirrabooka Senior High School or Balga Senior High School. Children from Westminster Primary School living in the area south of Arkana Road shall attend Mirrabooka Senior High School.</li> <li>Children from Yokine Primary School living in Blythe Avenue and Woodrow Avenue (north side in each case) and north thereof shall attend Mirrabooka Senior High School.</li> </ul>
Morley Senior High	Camboon Dianella Heights Morley Noranda North Morley West Morley	<ul> <li>Children from Morley Primary School living in Walter Road (both sides) and north and west thereof shall attend Morley Senior High School. Children from Morley Pri- mary School living in Collier Road (both sides) and east thereof south of Walter Road shall attend Hampton Senior High School. Children from Morley Primary School living in the area west of Collier Road south of Walter Road shall attend John Forrest Senior High School.</li> <li>Children from Noranda Primary School living in Crimea Street (west side) and west thereof shall attend Morley Senior High School. Children from Noranda Primary School living in Crimea Street (east side) and east thereof shall attend Hampton Senior High School.</li> <li>Children from West Morley Primary School living in Light Street (both sides) and northeast thereof shall attend Morley Senior High School. Children from West Morley Primary School living in the area southwest of Light Street shall attend John Forrest Senior High School.</li> </ul>
Mount Lawley Senior High		The following constitutes the boundary for the Mount Lawley Senior High School:— From the junction of Wanneroo Road and Wiluna Street, northeast along Wiluna Street to Flinders Street, north along Flinders Street to Blythe Avenue, east along Blythe Avenue and Woodrow Avenue to Cresswell Road, southeast along Cresswell Road, Homer Street, Dundas Road, Eleventh Avenue and Kennedy Street to the rail- way line, southwest along the railway line to Summers Street, west along Summers Street to the junction with Lord Street and Bulwer Street, northwest along Bulwer Street to Vincent Street, west along Vincent Street to Charles Street, north and northwest along Charles Street to the junction with Walcott Street and Wanneroo Road, and northwest along Wanneroo Road to Wiluna Street. The boundary parts of Wiluna Street (southeast side), Flin- ders Street (both sides), Woodrow Avenue (south side), and the boundary streets of Blythe Avenue (south sides), Eleventh Avenue (both sides) and Kennedy Street (both sides) are included within the area for Mount Lawley Senior High School, while the boundary parts of Summers Street (both sides) and Charles Street (both sides) are excluded from the area for Mount Lawley Senior High School.

Contributory Primary Schools	Options, Exceptions, if any
	The following primary schools contribute in full or part to the Mount Lawley Senior High School:— Coolbinia Dianella, Highgate, Kyilla, Mount Lawley, Inglewood North Perth and Yokine. Children from these schools living within the area for the Mount Lawley Senior High School, as designated above, shall attend Mount Lawley Senior High School. Children from outside the area for Mount Lawley Senior High School are excluded from at tendance at that school.
Adam Road Capel Carey Park South Bunbury Withers	Children from Carey Park Primary School living in the area north of (but not including) the boundary parts of Forrest Avenue, Wisbey Street, Yorla Road and Clarke Street have the option of attending either Newton Moore Senior High School or Bunbury Senior High School. Childrer from Carey Park Primary School living in the boundary parts (both sides) of Forrest Avenue, Wisbey Street, Yorla Road and Clarke Street and south thereof shall attend Newton Moore Senior High School.
	Children from South Bunbury Primary School living in the boundary parts (both sides) of Forrest Avenue, Wisbey Street, Yorla Road, and Clarke Street and its extension westward to the Indian Ocean and south thereof, shal attend Newton Moore Senior High School. Children from South Bunbury Primary School living in the area north o (but not including) the boundary parts of Forrest Avenue Wisbey Street, Yorla Road, and Clarke Street and its extension westward to the Indian Ocean shall attend Bunbury Senior High School.
Mount Lockyer Yakamia	
Carawatha Coolbellup Jandakot Kardinya Koorilla North Lake Yangebup	Children from Carawatha Primary School living in Charsley Street (both sides) and south thereof, east of Wheyland Street between Charsley Street and Archibald Street, and east of Greig Street and its extension southwards to South Street shall attend North Lake Senior High School. Chil dren from Carawatha Primary School living in the area north of Charsley Street, in Wheyland Street (both sides and west thereof between Charsley Street and Archibald Street, and in Greig Street (both sides) and west thereof shall attend Melville Senior High School.
	Children from Jandakot Primary School have the option o attending either North Lake Senior High School Hamilton Senior High School or Leeming High School.
	Children from Yangebup Primary School have the option of attending either North Lake Senior High School of Hamilton Senior High School.
Mullaloo Heights	The following shall constitute an optional area betweer Ocean Reef Senior High School and Craigie Senior High School:— From the junction of Koorana Road and Dampier Avenue east along Koorana Road to the southwest corner of Lo 232 (sump site), north along the western boundary of Lo 232 and continuing north to the southwest corner o Mullaloo Heights Primary School, in a general easterly direction along the southern boundary of Mullaloo Heights Primary School to Charonia Road, across Charonia Road to and through the public access way to Meridian Drive, north along Meridian Drive to Transii Way, east and northeast along Transit Way to Neap Lane east along Neap Lane to Marmion Avenue, south along Marmion Avenue to Gunter Grove, east along Guntei Grove to Gradient Way, north, northeast and then in a general easterly direction along Gradient Way to a point opposite Wallcliffe Gardens, southeast to and along Wallcliffe Gardens to Berkshire Drive, northeast and eas along Berkshire Drive and its extension eastwards to Hartleap Lane, east along Hartleap Lane to Sandalford Drive, southeast along Sandalford Drive to Craigie Drive northeast along Craigie Drive to Ocean Reef Road southeast along Craigie Drive to Craigie Drive northeast along Craigie Drive to Craigie Drive to and across Marmion Avenue to Kallaroo Place southwest along Kallaroo Place to Mullaloo Drive
	Adam Road         Capel         Carey Park         South Bunbury         Withers         Mount Lockyer         Yakamia         Carawatha         Coolbellup         Jandakot         Kardinya         Koorilla         North Lake         Yangebup         Heathridge

Secondary Schools	Contributory Primary Schools	Options, Exceptions, if any
		The boundary streets of Neap Lane (south side), Gunter Grove (south side), Wallcliffe Gardens (both sides), Coyle Road (north side), Kallaroo Place (north side) and the boundary parts of Koorana Road (south side), Meridian Drive (east side), Transit Way (south and south east sides), Marmion Avenue (west side), Gradient Way (south and southeast sides), Sandalford Drive (both sides), Ocean Reef Road (south side), Mullaloo Drive (north side), Dampier Avenue (east side) and Craigie Drive (northern section, both sides) and between Coyle Road and Marmion Avenue (north side) are included within the optional area, whilst the boundary street of Hartleap Lane (both sides) and the boundary parts of Berkshire Drive (both sides) are excluded from the optional area. Children from Camberwarra Primary School living within the optional area defined above may attend either Ocean Reef Senior High School or Craigie Senior High School. Children from Camberwarra Primary School living in the area north of the optional area shall attend Ocean Reef Senior High School.
Perth Modern Senior High	Highgate Kyilla Leederville Mount Hawthorn North Perth Subiaco Tuart Hill West Leederville	<ul> <li>Children from Highgate Primary School living in Bulwer and Summers Streets (both sides) and south thereof shall attend Perth Modern Senior High School. Children from Highgate Primary School living in the area north of Bulwer and Summers Streets shall attend Mount Lawley Senior High School.</li> <li>Children from Kyilla Primary School living in Charles Street (both sides) and west thereof shall attend Perth Modern Senior High School. Children from Kyilla Pri- mary School living in the area east of Charles Street shall attend Mount Lawley Senior High School.</li> <li>Children from Mount Hawthorn Primary School living in the area south of Green Street shall attend Perth Modern Senior High School. Children from Mount Hawthorn Pri- mary School living in Green Street (both sides) and north thereof have the option of attending either Perth Modern Senior High School or Mirrabooka Senior High School.</li> <li>Children from North Perth Primary School living in Charles Street (both sides) and west thereof shall attend Perth Modern Senior High School. Children from North Perth Primary School living in the area east of Charles Street shall attend Mount Lawley Senior High School.</li> <li>Children from Tuart Hill Primary School living in the area south of Green Street have the option of attending either Perth Modern Senior High School or Mirrabooka Senior High School. Children from Tuart Hill Primary School living in Green Street (both sides) and north thereof shall attend Mount Lawley Senior High School.</li> </ul>
Pinjarra Senior High	Carcoola Dwellingup North Dandalup Pinjarra	<ul> <li>The following constitutes a boundary between Pinjarra Senior High School and Mandurah Senior High School:— The Serpentine River from Peel Inlet through to Goegrup Lake.</li> <li>Children living in the area to the east of the Serpentine River shall attend Pinjarra Senior High School.</li> <li>Children living in the area to the west of the Serpentine River shall attend Mandurah Senior High School.</li> <li>Children living in the Stake Hill area have the option of attending either Pinjarra Senior High School or Mandurah Senior High School.</li> </ul>
Rockingham Senior High	Bungaree Cooloongup Hillman Rockingham Beach	Children from Cooloongup Primary School have the option of attending either Rockingham Senior High School or Safety Bay Senior High School.
Roleystone District High	Karragullen Roleystone	The boundary between Roleystone District High School and Kelmscott Senior High School is the north-south bound- ary between the localities of Kelmscott and Roleystone, with children living to the east of this boundary being directed to Roleystone District High School and those living to the west of this boundary being directed to Kelmscott Senior High School, except that children living in the area bounded on the north by Chevin Road, on the west by Canning Mills Road, on the south by a line drawn due east from Canning Mills Road at a point due west of the southern extremity of Coventry Road to the locality. boundary between Kelmscott and Roleystone, and on the east by the aforementioned locality boundary, have the option of attending either Roleystone District High School or Kelmscott Senior High School, with the bound- ary parts of Chevin Road and Canning Mills Road (both sides in each case) being included in the optional area.

Secondary Schools	Contributory Primary Schools	Options, Exceptions, if any
Rossmoyne Senior High	Bateman Brentwood Bull Creek Oberthur Rossmoyne Shelley Willetton	<ul> <li>Children from Bateman Primary School living in the area bounded by Leach Highway, the Kwinana Freeway, Parry Avenue and Murdoch Drive shall attend Rossmoyne Senior High School. The boundary parts of Leach Highway (south side), the Kwinana Freeway (west side), Parry Avenue (north side) and Murdoch Drive (east side) are included within this area.</li> <li>The following shall constitute an optional area between Rossmoyne Senior High School and Leeming High School: from the junction of Marsengo Road and Murdoch Drive, east along Marsengo Road to the eastern part of Broadhurst Crescent, south along Broadhurst Crescent to Scandrett Way, east along Scandrett Way and its eastward extension to the Kwinana Freeway, north along the Kwinana Freeway to Parry Avenue, northwest and west along Parry Avenue to Murdoch Drive, and south along Murdoch Drive to Marsengo Road. The boundary parts of Murdoch Drive (east side), the Kwinana Freeway (west side) and Parry Avenue (south side) are included within this optional area, whilst the boundary parts of Marsengo Road (both sides), Broadhurst Crescent (both sides) and Scandrett. Way (both sides) are excluded from this optional area.</li> <li>Children from Brentwood Primary School have the option of attending either Applecross Senior High School or Rossmoyne Senior High School.</li> <li>Children from Bull Creek Primary School living in Parry Avenue (north side only) and north thereof shall attend Rossmoyne Senior High School.</li> <li>Children from Shelley Primary School living in the following boundary streets or parts of boundary streets (both sides) and west thereof shall attend Rossmoyne Senior High School.</li> <li>Children from Willetton Primary School living in the following boundary streets on parts of boundary streets (both sides) and west thereof shall attend Rossmoyne Senior High School.</li> <li>Children from Shelley Primary School living in the following boundary streets on parts of boundary streets (both sides) and west thereof shall attend Rossmoyne Senior High</li></ul>
Safety Bay Senior High	Cooloongup Safety Bay Warnbro	Children from Cooloongup Primary School have the option of attending either Rockingham Senior High School or Safety Bay Senior High School.
Scarborough Senior High	Birralee Deanmore Karrinyup Lake Gwelup Newborough North Innaloo	Children from Birralee Primary School have the option of attending either Scarborough Senior High School or Balcatta Senior High School. Children from Lake Gwelup Primary School have the option of attending either Scarborough Senior High School or Balcatta Senior High School
South Fremantle Senior	Beaconsfield Hilton South Terrace White Gum Valley Winterfold	Children from Winterfold Primary School living in Healy Road (both sides) and north thereof shall attend South Fremantle Senior High School. Children from Winterfold Primary School living in the area south of Healy Road have the option of attending either South Fremantle Senior High School or Hamilton Senior High School.
Swan View Senior High	Bellevue Darlington Glen Forrest Greenmount Helena Valley Koongamia Midvale Swan View	<ul> <li>Children from Darlington Primary School have the option of attending either Swan View Senior High School or Eastern Hills Senior High School.</li> <li>Children from Glen Forrest Primary School have the option of attending either Swan View Senior High School or Eastern Hills Senior High School.</li> <li>Children from Midvale Primary School living in the area east of the Standard Gauge Railway shall attend Swan View Senior High School Iving in the area west of the Standard Gauge Railway shall attend Gauge Railway shall attend Governor Stirling Senior High School.</li> </ul>

Secondary Schools	Contributory Primary Schools	Options, Exceptions, if any
Swanbourne Senior High	Cottesloe Graylands Mosman Park North Cottesloe Swanbourne	
Thornlie Senior High	Canning Vale East Kenwick South Thornlie Thornlie Yale	<ul> <li>Children from Canning Vale Primary School have the option of attending either Thornlie Senior High School on Lynwood Senior High School.</li> <li>Children from East Kenwick Primary School living in Albany Highway (west side) and west thereof shall attend Thornlie Senior High School. Children from East Kenwick Primary School living in Albany Highway (east side) and east thereof shall attend Maddington Senior High School.</li> </ul>
Wanneroo Senior High	East Wanneroo Quinns Rocks Wanneroo	Children from Wanneroo Primary School shall attend Wanneroo Senior High School except that children living in the area bounded by Ocean Reef Road, Wanneroo Road, Whitfords Avenue, Duffy Terrace and its extension due north to Ocean Reef Road shall attend Woodvale High School. The boundary parts of Wanneroo Road (both sides), Whitfords Avenue (both sides) and Duffy Terrace (both sides) are included in the above-mentioned area, whilst the boundary parts of Ocean Reef Road (both sides) are excluded from the area.
Warwick Senior High	Allenswood East Greenwood East Hamersley Glendale Hawker Park Warwick	<ul> <li>Children from Allenswood Primary School living in the area bounded by Allenswood Road, Merivale Way, the northern boundary of the Allenswood Primary School site Garfield Way (southern arm), Sherrington Road Cockman Road and Warwick Road have the option of attending either Warwick Senior High School or Greenwood Senior High School. Children from Allenswood Primary School living in the area to the north of the above-mentioned optional area shall attend Greenwood Senior High School.</li> <li>Children from East Greenwood Primary School have the option of attending either Warwick Senior High School or Greenwood Senior High School.</li> <li>Children from East Greenwood Primary School have the option of attending either Warwick Senior High School or Greenwood Senior High School, except that those children who reside in Wanneroo Road (east side) and east</li> </ul>
Willetton Senior High	Bull Creek Burrendah Oberthur Riverton Rostrata Shelley Willetton	<ul> <li>thereof shall attend Girrawheen Senior High School.</li> <li>The following shall constitute an optional area between Willetton Senior High School and Leeming High School: from the intersection of Parry Avenue and the Kwinana Freeway, south along the Kwinana Freeway to a point opposite the western extension of Windich Road, in an easterly direction to and along Windich Road and its east-ward extension to Benningfield Road, south along Benningfield Road to Henry Bull Drive, east then southeast along Henry Bull Drive to James Street, east along James Street to Hardy Street, southeast along Darley Circle to More Crescent, northeast along More Crescent to Back Close and the walkway linking Back Close and Darley Circle, south along Darley Circle to Vagg Street, east along Vagg Street to Wheatley Drive, north along Wheatley Drive to Parry Avenue and west along Parry Avenue to the Kwinana Freeway. The boundary parts of Parry Avenue (south side), Wheatley Drive (both sides) and the Kwinana Freeway (east side) are included within this optional area. The boundary parts (both sides) of all other streets are excluded from this optional area.</li> <li>Children from Oberthur Primary School living in the following area shall attend Willetton Senior High School: from the junction of Wheatley Drive and the southern arm of Oberthur Crescent, east between Oberthur Crescent and Weeks Way to the walkway linking Weeks Way and Anstie Way, east along this walkway to Anstie Way, north then east along the northern part of Anstie Way to the Hetherington Drive, northeast along Owgan Place to Karel Avenue, north along Karel Avenue to Parry Avenue, west along Parry Avenue to Wheatley Drive and south along the northern arm of Oberthur Crescent. The boundary parts of Parry Avenue (south side), Karel Avenue, west side), Hetherington Drive, of Parry Avenue (south side), Karel Avenue (west side), Hetherington Drive (both sides, south of Vagg Street) are included within this area, whilst the boundary parts of Owgan Place (both sides), Ans</li></ul>

Secondary Schools	Contributory Primary Schools	Options, Exceptions, if any
	<ul> <li>The following shall constitute an optional are Leeming High School and Willetton Senior H from the junction of South Street and Whea north along Wheatley Drive to the southe Oberthur Crescent, east between Oberthur Cr Weeks Way to the walkway linking Weeks Anstie Way, east along this walkway to Anstie then east along the northern part of Anst Hetherington Drive, northeast along Hetherin to Owgan Place, southeast along Owgan Plac Avenue, south along Karel Avenue to South west along South Street to Wheatley Drive. Th parts of Wheatley Drive, Anstie Way, Owgan I sides in all cases). Karel Avenue (west side) Street (north side) are included within this op whilst the boundary parts of Hetherington I sides are excluded from this area.</li> <li>Children from Shelley Primary School have the attending either Willetton Senior High Rossmoyne Senior High School.</li> <li>Children from Willetton Primary School living east of the following boundary streets or parts of streets shall attend Willetton Senior High Road and Augu south along Augusta Street to Acanthus Road, Acanthus Road to Darvell Road, south along Juo Karet Avenue (Street, south along Dunald Street to Apsley along Apsley Road to Eagles Walk, south</li> </ul>	
Woodvale High	Creaney Edgewater Goollelal	<ul> <li>Flamingo Way and south along the north-south alignment of Flamingo Way and its extension to Albatross Pass.</li> <li>Children from Willetton Primary School living in the above-mentioned boundary streets or parts of boundary streets and west thereof shall attend Rossmoyne Senior High School.</li> <li>Children from Wanneroo Primary School shall attend Wanneroo Senior High School except that children living in the area bounded by Ocean Reef Road, Wanneroo</li> </ul>
	Wanneroo	Road, Whitfords Avenue, Duffy Terrace and its extension due north to Ocean Reef Road shall attend Woodvale High School. The boundary parts of Wanneroo Road (both sides), Whitfords Avenue (both sides) and Duffy Terrace (both sides) are included in the above-mentioned area, whilst the boundary part of Ocean Reef Road (both sides) is excluded from the area.

## BUILDING MANAGEMENT AUTHORITY

Tenders, closing at West Perth, at 2.30 p.m. on the dates mentioned hereunder, are invited for the following projects. Tenders are to be addressed to:-

The Minister for Works, C/- Contract Office, Dumas House, 2 Havelock Street, West Perth, Western Australia 6005.

and are to be endorsed as being a tender for the relevant project.

The highest, lowest, or any tender will not necessarily be accepted.

Contract No.	Project	Closing Date	Tender Documents now available at
24247	Dumas House, West Perth—Asbestos Management Contract— Phase 1.	21/1/86 (extended)	B.M.A., West Perth
24273	Murray District Hospital (Pinjarra)—Repairs and Renovations Stage 2—Electrical Installation (Nominated Sub Contract)	7/1/86	B.M.A., West Perth B.M.A., Bunbury
24276	Graylands (Urban Lands Council)—7 Houses and 8 Units— Design and Construction	7/1/86	B.M.A., West Perth
24277	Mount Helena Primary School—Covered Assemby Area and Toilets	14/1/86	B.M.A., West Perth
24278 24279	Upper Swan Primary School—Covered Assembly Area Bullsbrook District High School—Covered Assembly Area	14/1/86 14/1/86	B.M.A., West Perth B.M.A., West Perth

M. J. BEGENT, Executive Director, Building Management Authority.

## GOVERNMENT GAZETTE, W.A.

## BUILDING MANAGEMENT AUTHORITY—continued.

Acceptance of Tenders

Contract No.	Project	Contractor	Amount
			\$
24239	Northam Police Complex—Electrical Installation	Zampogna Brothers Co. Pty. Ltd.	50 000
24241	Northam Police Complex—Mechanical Services	J. R. Morgan & Co	81948
24238	Northam Police Complex—Erection	Spadaccini Brothers	798 000
24259	South Hedland Legal Aid Commission—Regional Office—Erec- tion	Geraldton Building Company Pty Ltd.	276 672
24228	Augusta District Hospital—Redevelopment Major Alterations and Additions	DeVaugh	1 075 913
24229	Augusta District Hospital—Redevelopment Major Alterations and Additions—Electrical	Walmar Electrical Services Pty Ltd.	182 244
24192 24254	Albany Regional Hospital—Development—Mechanical Churchlands Senior High School—Music Facility	W. F. Busby & Co Snowline Construction Co	$949\ 144\ 310\ 000$

## MARINE AND HARBOURS ACT 1981.

Mandurah—Peel Inlet Entrance Channel Dredging.

Contract No.	Project	Closing Date	Tender Documents Available from
E. 005	Dredging and disposal of material at Mandurah, Peel Inlet en- trance channel	23/12/85 1430 hrs	Clerk in Charge, Engineering Division, Dept of Marine & Harbours, 6 Short Street, Fremantle 6160 After 1400 hours on Tuesday 3/12/1985
	Hillarys Boat Harbour Earthworks, Reclamation	and Paving.	
Contract	Project	Closing Date	Tender Documents

Contract No.	Project	Date	Tender Documents
E007	Excavation and placement of approx. 300 000 m <sup>3</sup> of sand and construction of approx. 45 500 m <sup>2</sup> of parking area at Hillarys Boat Harbour	28/1/86 1430 hours	Available from: Clerk in Charge, Engineering Division, Dept. of Marine and Harbours, 1st Floor, 6 Short Street, Fremantle 6160 after 1400 hours on 23/12/85.
			J. M. JENKIN, General Manager.

## STATE TENDER BOARD OF WESTERN AUSTRALIA

Tenders for Government Supplies

Date of Advertising	Schedule No.	Supplies Required	Date of Closing
1985			1986
Nov. 29	118A1985	Envelopes (1 year period)—various Government Departments Computer Based Office Automation System—Department of Industrial De-	Jan. 9
Nov. 29	889A1985	velopment	Jan. 9
Nov. 29	890A1985	9.45 m (31ft) Research Vessel, Furuno FSN-70 Satellite Navigation or simi- lar "A" frame with 12 volt winch 300 kg deadweight capacity and Bi-Axle	Jan. 9
N. 00	00041005	Trailer to suit vessel—Department of Conservation and Environment Four-stroke Diesel Water-cooled Engine with Turbo Charger and Intercooler	Jan. J
Nov. 29	892A1985	(650-700 h.p.) one (1) only and Gearbox—Fisheries Department	Jan. 9
Nov. 29	891A1985	Office Automation Facilities for Department of Computing and Information Technology	Jan. 23
Dec. 12	6A1985	Bolts and Nuts (1 year period)—Various Government Departments	Jan. 9
Dec. 12	53A1985	Fresh Fruit and Vegetables (1 year period)—Various Government Depart-	Jan, 9
Dec. 12	119A1985 908A1985	ments Food Packaging Supplies (1 year period)—Various Government Departments Vinyl Cattle Tags; 2 000 000 (Approx.) in a range of colours as specified—	Jan. 9
Dec. 12	900A1900	Department of Agriculture	Jan. 9
Dec. 12	909A1985	Ten (10) Tonne Rubber-tyred Cranes—1 to 3 of—Main Roads Department	Jan. 9
Dec. 12	88A1985	Furniture Group 5 (1 year period)—Various Government Departments	Jan. 16
Dec. 13	5A1985	Face Masks, Drapes and Surgeons Aprons (single use) (1 year period)—	7 10
		various Government Departments	Jan. 16
Dec. 13	44A1985	Needles Luer Injection (1 year period)—various Government Departments	Jan. 16
Dec. 13	47A1985	Paper Ribbon Teletypewriter (one year period)—various Government De- partments	Jan. 16

## STATE TENDER BOARD OF WESTERN AUSTRALIA-continued

## Tenders for Government Supplies—continued

Date of Advertising	Schedule No.	Supplies Required	Date of Closing
1985			1986
Dec. 13	122A1985	Bags Urine Collection (1 year period)—various Government Departments	Jan. 16
Dec. 13	123A1985	Heaters electrical (1 year period)—various Government Departments	Jan. 16
Dec. 13	912A1985	Bread for Agricultural Senior and District High Schools (1 year period)— Education Department	Jan. 16
Dec. 13	913A1985	Spectacles (1 year period)—Prisons Department	Jan. 16
Dec. 13	914A1985	Armoured Car and Security Services (2 year period)—Treasury Department	Jan. 16
Dec. 13	915A1985	108 kW Heavy duty Tandem Drive Graders one (1) off to four (4) off—Main	
Dec. 13	916A1985	Roads Department 92 kW Heavy Duty Tandem Drive Graders one (1) off to three (3) off—Main Roads Department	Jan 16 Jan, 16
Dec. 13	917A1985	Crawler Dozer one (1) off to four (4) off with ancillary equipment—Main Roads Department.	Jan. 16
Dec. 13	918A1985	Crawler Dozer one (1) off to two (2) off with ancillary equipment—Main Roads Department.	Jan. 16
Dec. 13	919A1985	140 kW Four Wheel Drive Rubber-tyred tractors one (1) off to three (3) off— Main Roads Department	Jan. 16
Dec. 13	920A1985	Smooth Drum Vibrating self propelled rollers one (1) off to six (6) off and Sheepsfoot rollers one (1) off to four (4) off—Main Roads Department	Jan. 16 Jan. 16
Dec. 13	22A1986	Fresh Prepared Vegetables (1 year period)—various Government Depart- ments	Jan. 10
Dec. 20	923A1985	Facsimile Network—Department of Community Services	Jan. 16 Jan. 16
Dec. 20	934A1985	Diesel Pile Driving Hammer—Department of Marine and Harbours	Jan. 10
Dec. 20	922A1985	Ultrasound Equipment for the Department of Radiology—Royal Perth Hos-	Jan. 25
Dec. 20	924A1985	pital X-Ray Equipment for Royal Perth (Rehabilitation) Hospital—Royal Perth Hospital	Jan. 30 Jan. 30
Dec. 20	925A1985	X-Ray Equipment for the Emergency Centre—Royal Perth Hospital	Jan. 30
Dec. 20	926A1985	X-Ray Viewing Systems for X-Ray Department—Royal Perth Hospital	Jan. 30
Dec. 20	927A1985	Mobil X-Ray Machine for Royal Perth Rehabilitation Hospital—Royal Perth	
Dec. 20	928A1985	Hospital Mobile "C" Arm Image Intensifier with Television System, Frame storage facility and image camera for the X-Ray Department—Royal Perth Hospi-	Jan. 30
		tal	Jan. 30

#### For Sale by Tender

Date of Advertising	Schedule No.	For Sale	Date of Closing
1985			1986
Dec. 12	894A1985	1979 Toyota HiAce Bus (XQK 938); 1983 Ford Falcon Panel Van (XQR 402); _ 1984 Commodore Sedan (XQZ 476) at Karratha	Jan. 9
Dec. 12	896A1985	Firearms (31) only at Maylands	Jan. 9
Dec. 12	895A1985	1982 Toyota Landcruiser 4 x 4 Utility (XQP 109) 1981 Holden WB Utility (XQL 700) at Kununurra	Jan. 9
Dec. 12	897A1985	Tyres and Tubes at South Perth	Jan. 9
Dec. 12	898A1985	1983 Commodore VH Sedan (XQS 502); 1983 Commodore VH Sedan (XQR 403); 1981 Toyota FJ45 Landcruiser (XQO 627); 1981 Toyota FJ45	
Dec. 12	899A1985	Landcruiser (XQN 804) at Karratha	Jan. 9
Dec. 12	900A1985	IBM Information Processor 6/450 at East Perth	Jan. 9
Dec. 12	901A1985	1965 Caterpillar 12E Grader (UQF 117) at Mundaring Weir 1981 Toyota Landcruiser Trayback Diesel (XQL 547) at Kununurra	Jan. 9
Dec. 12	902A1985	1982 Mitsubishi L200 4 x 2 Utility (XQQ 599) at Ludlow.	Jan. 9
Dec. 12	903A1985	1984 Holden Rodeo Tray Back Utility (MRD 7577); 1984 Holden Shuttle	Jan. 9
Dec. 12	904A1985	S.W.B. Van (MRD 7606) at Kununurra 1981 Toyota FJ45 Landcruiser 4 x 4 Tray Body (XQQ 702) at Mundaring Weir	Jan. 9 Jan. 0
Dec. 12	905A1985	1974 McDonald 618 Tonne NBAB Steel Roller (MRD 764) at Carlisle	Jan. 9 Jan. 9
Dec. 12	906A1985	Ford Falcon XE GL Sedan (MRD 6747) at Port Hedland.	Jan. 9 Jan. 9
Dec. 12	907A1985	1982 Commodore Station Sedan (XQS 041) at Carnarvon	Jan. 9 Jan. 9
Dec. 13	910A1985	1982 Holden Gemini TF Sedan (XQR 256) at Kalgoorlie	Jan. 16
Dec. 13	911A1985	1978 Ford Escort Van (XQF 551) at Mundaring Weir	Jan. 16
Dec. 13	921A1985	1982 Mitsubishi L300 Express Wagon (XQO 306) and Tandem axle trailer (XQT 448) at Ludlow	
Dec. 20	929A1985	1982 Ford Falcon XE Utility (XQH 129) and 1978 Toyota Coaster RB11	Jan. 16
Dec. 20	930A1985	21-seater Bus (XQJ 385) at Derby	Jan. 23
Dec. 20	931A1985	Surplus Equipment at Forrestfield	Jan. 23
Dec. 20	JJIA1305	1981 Toyota Hilux 4 x 4 utility (XQN 378); 1981 Toyota Landcruiser 4 x 4 Tray Top (XOP 019); 1978 Holden HZ Van (XQG 355) at Manjimup	Jan. 23
Dec. 20	932A1985	1981 Toyota 18R Hilux 4 x 4 Utility (XQN 858) at Broome	Jan. 23
Dec. 20	933A1985	Suzukji 185 Motor Cycle (UQ 194) at Ludlow	Jan. 23

Tenders addressed to the Chairman, State Tender Board, 815 Hay Street, Perth, will be received for the abovementioned schedules until 10 a.m. on the dates of closing.

Tenders must be properly endorsed on envelopes otherwise they are liable to rejection.

Tender forms and full particulars may be obtained on application at the Tender Board Office, 815 Hay Street, Perth and at points of inspection.

No Tender necessarily accepted.

B. E. CORBOY, Chairman, Tender Board.

## GOVERNMENT GAZETTE, W.A.

## STATE TENDER BOARD OF WESTERN AUSTRALIA

### ACCEPTED TENDERS

Schedule No.	Particulars	Contractor	Rate
	Supply a	nd Delivery	
31A1985	Scalpel Blades, Scalpel Handles and Stitch Cutters (1 year period)—various Govern- ment Departments	B.D.F. Australia Ltd	Details on Application
87A1985	Steel Office Furniture (Group 2)—various Government Departments	Various	Details on Application
73A1985	Station Intercom Systems (44 only)—Police	Memo Communications Co. P/L .	\$18 960
94A1985	Department Bi-directional 30-channel Microwave Bearer	Amalgamated Wireless (A'asia) Ltd	Details on Application
317A1985	System one (1) only—Police Department Prefabricated Three-bedroom Transportable Building-State Batteries, Mines Depart- ment	Durabuilt Homes	\$45 804
	· ·		
	Purchase	and Removal	
866A1985	Bedford KHL 8 tonne Cab Chassis (MRD 477)	Soltoggio Bros	\$1 626
	Leyland Receiver Albion (MRD 529)	S. M. Eames	\$2 600
	Leyland Series BX8 Boxer (MRD 773)—MRD	Soltoggio Bros	\$2 626
867A1985	Depot, Carlisle 1983 Holden 1 Tonne WB Utility (MRD 7118)	Beaslevs	\$6 150
001110000	1984 Holden 1 Tonne WB Utility (MRD 7152)	Beasleys	\$6 150
	1984 Holden Rodeo Utility (MRD 7512)— M.R.D. Depot, Carlisle	Ray Mack Motors	\$4 451
871A1985	1982 Ford F250 Light Flat Top Truck (MRD 6424)—M.R.D. Depot, Kununurra	Alan Neal Autos	\$5 236
875A1985	1981 Mitsubishi L200 Utility (XQL 406)	J. Nayton	\$4 200
	1982 Toyota Hilux LN46R 4 X 4 Double Cab	Kevin Davis Car World	\$9 510
	Pick-up (XQS 136) 1982 Mitsubishi L200 Utility (XQO 721)—	Kevin Davis Car World	\$3 480
876A1985	C.A.L.M. Depot, Ludlow 1983 Commodore SL Station Sedan	R. Waddingham	\$6 105
	(XQS 855)—Water Authority Depot,		
877A1985	Exmouth 1983 Commodore VH SL Sedan (XQO 990)—	G. Sweeney	\$6 387
879A1985	Water Authority Depot, Derby Commodore VH Sedan (MRD 7203)—M.R.D	J. A. Gerrard	\$6 505
	Depot, South Hedland		
880A1985	1979 Toyota D6000 Diesel Truck (XQH 806)—Dept. of Agriculture, Kununurra	Soltoggio Bros	\$1 228
881A1985	(XQH 188)—Mt. Barker Agriculture High School, Mt. Barker	G. B. Clarke	\$1 250
		of Tenders	
758A1985	Disposal—Surplus Equipment at Carlisle		

758A1985	Disposal—Surplus Equipment at Carlisle
876A1985	Disposal—1981 Toyota FJ45 Landcruiser
	Tray Body (XQM 699)—Water Authority
	Depot-Exmouth

## MAIN ROADS DEPARTMENT.

Tenders.

Tenders are invited for the following projects.

Tender documents are available from the Clerk in Charge, Orders Section, Ground Floor, Main Roads Department, Waterloo Crescent, East Perth.

Tender No.	Description	Closing Date 1986
100/85	Supply and delivery of screened laterite gravel Mitchell Freeway Stage 6	7 January
115/85	Supply and delivery of sign posts	7 January

### GOVERNMENT GAZETTE, W.A.

#### MAIN ROADS DEPARTMENT—continued

#### ACCEPTANCE OF TENDERS.

Tender No.	Description	Successful Tenderer	Amount
72/85 53/85	Fencing on Wubin-Mullewa Road Geraldton Division Internal/External Painting of the Main Roads Department's Office and Compressor Building, Brand Street, South Hedland	H. E. Micican South Hedland Painting & Signwriting Co	\$ 9 999 20 750

D. R. WARNER, Director Administration and Finance.

## APPOINTMENT.

Under Section 6 of the Registration of Births, Deaths and Marriages Act 1961-1979.

> Registrar General's Office, Perth, 13 December 1985

R. G. No. 49/68

It is hereby notified, for general information, that Mr. Richard Wayne Stevenson has been appointed as District Registrar of Births, Deaths and Marriages for the Murray Registry District to maintain an office at Pinjarra during the absence on leave of Mr. R. A. Franchina. This appointment dated from 13 December 1985.

P. R. MANNING, Acting Registrar General.

# DIAMOND (ARGYLE DIAMOND MINES JOINT VENTURE) AGREEMENT ACT 1981. DIAMOND (ARGYLE DIAMOND MINES JOINT VENTURE) (DESIGNATED AREAS) AMENDMENT ORDER 1985.

#### MADE by His Excellency the Governor in Executive Council under section 15.

1. This Order may be cited as the Diamond (Argyle Diamond Mines Joint m. Venture) (Designated Areas) Amendment Order 1985.

The Diamond (Argyle Diamond Mines Joint Venture) (Designated Areas) 2. Designated Area No. 3 revoked order 1982\* is amended in Part 2 of the Schedule thereto by deleting the reference to Designated Area No. 3 (Perth Premises) and the description thereof.

By His Excellency's Command,

G. PEARCE.

Clerk of the Council.

\*Published in the Government Gazette on 31 December 1982 and thereafter amended.

### MINING ACT 1904.

Notice of Intention to Cancel.

Warden's Office,

Perth, 13 December 1985.

TAKE notice that it is the intention of the Warden of the Mineral Fields mentioned hereunder, on the date mentioned, to issue out of the Warden's Court an order mentioned, to issue out of the Warden's Court an order authorising the cancellation of registration of the undermentioned Mining Tenements in accordance with Regulation 180 of the Mining Act 1904. An order may be issued in the absence of the registered holder, but should he desire to object to such order he must, before the date mentioned, lodge at the Warden's Office an objection con-taining the gruph of earth objection and on the dot taining the grounds of such objection, and, on the date mentioned, the Warden will proceed to hear and determine the same, in accordance with the evidence then submitted.

> R. F. RASMUSSEN, Warden.

To be heard in the Warden's Court Perth on Wednesday, 22 January 1986.

## NORTHAMPTON MINERAL FIELD.

Mineral Claims. Number; Name of Registered Holder. 57-N.G.M. Pty. Ltd. 58-N.G.M. Pty. Ltd. 59-N.G.M. Pty. Ltd. 61-N.G.M. Pty. Ltd. 71-N.G.M. Pty. Ltd. 99-N.G.M. Pty. Ltd. 105—Great Mines Ltd. 365-Great Mines Ltd. 366-Great Mines Ltd. 367-Great Mines Ltd. 368-Great Mines Ltd.

PHILLIPS RIVER MINERAL FIELD.	70/3
Mineral Claims.	70/
1786—Walker, Harry Dennis; Walker, Lillian Dorris.	
	70/1
1863—Norseman Gold Mines N.L.	70/1
1864—Norseman Gold Mines N.L.	70/1
1865—Norseman Gold Mines N.L.	70/1
SOUTH WEST MINERAL FIELD.	70/1
	70/1
Dredging Claim.	70/1
Number; Name of Registered Holder.	70/1
121H—Laporte Australia Ltd.	
Mineral Claims.	70/1
	70/1
241H—Bristile Ltd.	70/1
521H—Bell Bros Pty. Ltd.	70/1
684H—Bell Bros Pty. Ltd.	
•	70/1
692H—Bell Bros Pty. Ltd.	70/1
713H—General Bulldozing Co Pty. Ltd.	70/1
788H—Bell Bros Pty. Ltd.	70/1
888H—Laporte Australia Ltd.	
	70/1
889H—Laporte Australia Ltd.	70/1
890H—Laporte Australia Ltd.	70/1
891H—Laporte Australia Ltd.	70/1
892H—Laporte Australia Ltd.	70/1
893H—Laporte Australia Ltd.	
A	70/1
894H—Laporte Australia Ltd.	70/1
895H—Laporte Australia Ltd.	70/1
896H—Laporte Australia Ltd.	70/1
-	
897H—Laporte Australia Ltd.	70/1
898H—Laporte Australia Ltd.	70/1
899H—Laporte Australia Ltd.	70/1
1038H—Laporte Australia Ltd.	70/1
1039H—Laporte Australia Ltd.	10/1
-	
1041H—Laporte Australia Ltd.	<b>=</b> 0./*
1193H—Bell Bros Pty. Ltd.	70/1
1284H—Silicon Quarries Pty. Ltd.	70/1
1239H—Bell Bros Pty. Ltd.	70/1
	70/1
1274H—Cockburn Cement Ltd.	10/1
1354H—Campana, Bruno.	70/1
1355H—Campana, Bruno.	70/1
1356H—Campana, Bruno.	
- · · ·	70/1
1357H—Campana, Bruno.	
1360H—Campana, Bruno.	70/1
1369H—Campana, Bruno.	
1370H—Campana, Bruno.	70/1
1371H—Campana, Bruno.	
	70/1
1372H—Campana, Bruno.	
1527H—Western Titanium Ltd.	70/1
1661H—Bell Bros Pty. Ltd.	70/1
1662H—Bell Bros Pty. Ltd.	70/1
	70/1
2340H—Samedan Oil Corporation.	
2342H—Samedan Oil Corporation.	70/1
2343H—Samedan Oil Corporation.	70/1
7531H—Samedan Oil Corporation.	70/1
-	70/1
7532H—Samedan Oil Corporation.	
7533H—Samedan Oil Corporation.	70/1
7534H—Samedan Oil Corporation.	70/1
7881H—Samedan Oil Corporation.	70/1
•	70/1
7882H—Samedan Oil Corporation.	
7883H—Samedan Oil Corporation.	70/1
7884H—Samedan Oil Corporation.	70/1
7885H—Samedan Oil Corporation.	70/1
	70/1
7886H—Samedan Oil Corporation.	70/1
7887H—Samedan Oil Corporation.	
7889H—Samedan Oil Corporation.	70/1
7890H—Samedan Oil Corporation.	70/1
•	70/1
7891H—Samedan Oil Corporation.	70/1
70/9688—Mallina Holdings Ltd.	
70/10791-Fitzgerald, Collin Kingsley, Fitzgerald, Horace;	70/1
Fitzgerald, Kenneth Robert; Coster, Peter	70/1
George.	70/1
70/11846—Target Minerals N.L.	70/1
-	70/1
70/11847—Target Minerals N.L.	10/1

70/11847—Target Minerals N.L.

70/11848-Target Minerals N.L.

11849—Target Minerals N.L. 11850—Target Minerals N.L. 11851—Target Minerals N.L. 13349—Mallina Holdings Ltd. 13414—Worsley Timber Pty. Ltd. 13415—Worsley Timber Pty. Ltd. 13416-Worsley Timber Pty. Ltd. 13417—Worsley Timber Pty. Ltd. 13418-Worsley Timber Pty. Ltd. 13419—Worsley Timber Pty. Ltd. 13420—Worsley Timber Pty. Ltd. 13421—Worsley Timber Pty. Ltd. 13422—Worsley Timber Pty. Ltd. 13423—Worsley Timber Pty. Ltd. 13424—Worsley Timber Pty. Ltd. 13425-Worsley Timber Pty. Ltd. 13426—Worsley Timber Pty. Ltd. 13428-Worsley Timber Pty. Ltd. 13429—Worsley Timber Pty. Ltd. 13435—Worsley Timber Pty. Ltd. 13436-Worsley Timber Pty. Ltd. 13437—Worsley Timber Pty. Ltd. 13438—Worsley Timber Pty. Ltd. 13439—Worsley Timber Pty. Ltd. 13440—Worsley Timber Pty. Ltd. 13441—Worsley Timber Pty. Ltd. 13442—Worsley Timber Pty. Ltd. 13443—Worsley Timber Pty. Ltd. 13444—Worsley Timber Pty. Ltd. 13445—Worsley Timber Pty. Ltd. 13595—Jackson, Donald Mervyn; Jackson, Keith Edward; Jackson, Hugh Hilliar; Jackson, Hugh Francis; Jackson, Gary James. 13932—Laporte Mining (Australia) Pty. Ltd. 14004—Samedan Oil Corporation. 14005—Samedan Oil Corporation. 15588A—Horton, Henry; Rule, Ian Marc; Rule, James Pearce; Hines, Oliver Maymon. 15589A—Horton, Henry; Rule, Ian Marc; Rule, James Pearce; Hines, Oliver Maymon. 15590A—Horton, Henry; Rule, Ian Marc; Rule, James Pearce; Hines, Oliver Maymon. 15771—Horton, Henry; Rule, Ian Marc; Rule, James Pearce; Hines, Óliver Maymon. –Horton, Henry; Rule, Ian Marc; Rule, James Pearce; Hines, Oliver Maymon. 15774 -16608—Mallina Holdings Ltd. '16610—Mallina Holdings Ltd. 16709-Mallina Holdings Ltd. 16710-Mallina Holdings Ltd. 16712-Mallina Holdings Ltd. 16716-Mallina Holdings Ltd. 16717-Mallina Holdings Ltd. 16718-Mallina Holdings Ltd. 16719-Mallina Holdings Ltd. 16759—Monier Ltd. 16893-Mallina Holdings Ltd. 16894-Mallina Holdings Ltd. 17062—Otter Exploration N.L. 17063—Otter Exploration N.L. 17064—Otter Exploration N.L. 17065—Otter Exploration N.L. 17066—Otter Exploration N.L. 17067—Otter Exploration N.L. 17040—Monier Ltd. 17033—Bekich, Yoze; Bekich, Peter. 17034-Bekich, Yoze; Bekich, Peter. 17243—Henderson, Graham Arthur. 17244—Henderson, Graham Arthur. 17246—Henderson, Graham Arthur. 17247—Henderson, Graham Arthur. 17248—Henderson, Graham Arthur. 70/17249-Henderson, Graham Arthur.

70/17600—Westralian Sands Ltd.

## State of Western Australia. PETROLEUM ACT 1967-1981.

Notice of Grant of First Renewal of Exploration Permit.

Department of Mines. Perth, 20 December 1985.

EXPLORATION PERMIT No. 170, held by Oil Company of Australia N.L. of 25 Bligh Street, Sydney, New South Wales, 2000; Offshore Oil N.L. of 167 Phillip Street, Sydney, New South Wales, 2000; Pan Pacific Petroleum N.L. of 2nd Floor, Norplaza, 169 Miller Street, North Sydney, New South Wales, 2060; Strata Petroleum Pty. Ltd., of 28 The Esplanade, Perth, Western Australia, 6000; ESP Interior Pty. Ltd., of 2nd Floor, 44 Margaret Street, Sydney, New South Wales, 2000; and Santos Limited of 39 Grenfall Street, Adelaide, South Australia, 5000, has been renewed in accordance with the provisions of the above Act for a further period of five (5) years commencing on the day after the day on which the previous permit term ceased to have effect.

D. R. KELLY, Director General and Under Secretary for Mines.

### MINING ACT 1978-1983.

#### Notice of Intention to Forfeit.

Department of Mines, Perth, 11 December 1985.

IN accordance with Regulation 50 (b) of the Mining Act 1978-1983, notice is hereby given that unless the rent due on the undermentioned mining tenements be paid on or before 20 January 1986, it is the intention of the Hon. Minister for Minerals and Energy under the provisions of sections 96A (1) and 97 (1) of the Act, to forfeit such for breach of convenant *viz.* non-payment of rent.

D. R. KELLY, Director General and Under Secretary for Mines.

## WEST KIMBERLEY MINERAL FIELD. Mining Leases.

04/2-Connolly, P. S. 04/44-Metwork Enterprises Pty. Ltd. 04/62-Parry Corporation Ltd. 04/63-Parry Corporation Ltd. ASHBURTON MINERAL FIELD. Exploration Licence. 08/67-MacLeod, M.; Crocker, D. A. Mining Leases. 08/8-The Readymix Group (Australia) Ltd. 08/25-Payne, C. W. COOLGARDIE MINERAL FIELD. Kununalling District. Exploration Licence. 16/18—Frederickson, E. J. Coolgardie District. Mining Leases. 15/51-Hastie, J. W. 15/52-Ivanjah Pty. Ltd. 15/105-Synnot, R. B. BROAD ARROW MINERAL FIELD. Mining Lease. 24/50-Michell, G. R. NORTH EAST COOLGARDIE MINERAL FIELD. Kurnalpi District. Exploration Licence. 28/56-Arcadia Minerals Limited; Clifford Minerals Limited. NORTH COOLGARDIE MINERAL FIELD. Menzies District. Mining Leases. 29/3-Ivey, G. A. 29/12-Mutzig, E. R. 29/17-Gould, R. J.

Ularring District. Exploration Licences.

30/5—Centamin Exploration (W.A.) Pty. Ltd.

30/13—Paramount Gold Mines Pty. Ltd.; Novak, V. J.; Novak, J.

#### MOUNT MARGARET MINERAL FIELD.

Mount Margaret District. Exploration Licences.

38/39-Sanidine, N.L.

Mount Morgans District.

39/2—PNC Exploration (Australia) Pty. Ltd. 39/3—PNC Exploration (Australia) Pty. Ltd. 39/4—PNC Exploration (Australia) Pty. Ltd. 39/5—PNC Exploration (Australia) Pty. Ltd. 39/9—PNC Exploration (Australia) Pty. Ltd. 39/53—PNC Exploration (Australia) Pty. Ltd.

39/55—Monarch Petroleum N.L.

EAST MURCHISON MINERAL FIELD.

Lawlers District.

Mining Lease. 36/4—Seltrust Mining Corporation Pty. Ltd.; Mt. Isa Mines Limited.

> PILBARA MINERAL FIELD. Exploration Licence. Nullagine District.

46/78—Keeble Nominees Pty. Ltd.; Almaretta Pty. Ltd.

## MARBLE BAR DISTRICT.

Mining Leases. 45/17—Borislavsky, G. N.; Nydegger, W. 45/58—Fotios, G. H.; Moriarty, W. R.; Sickerdick, S. A. 45/59—Moriarty, W. R.; Sickerdick, S. A. 45/60—Moriarty, W. R.; Sickerdick, S. A. 45/61—Moriarty, W. R.; Sickerdick, S. A. 45/62—Moriarty, W. R.; Sickerdick, S. A. 45/63—Moriarty, W. R.; Sickerdick, S. A. 45/64—Moriarty, W. R.; Sickerdick, S. A. 45/65—Moriarty, W. R.; Sickerdick, S. A. 45/65—Moriarty, W. R.; Sickerdick, S. A. 45/66—Attwood, R. G.

> MURCHISON MINERAL FIELD. Meekatharra District. Exploration Licence.

51/60—St Joe Australia Pty. Ltd.; Jewell Investments Pty. Ltd.

### PEAK HILL MINERAL FIELD.

Mining Lease. 52/8—Novak, V. J.; Dvorak, V.; Paramount Gold Mines Pty. Ltd.

Wiluna District.

Exploration Licences.

53/22—Creasy, M. G. 53/33—Creasy, M. G. 53/60—Nord Australia Nominees Pty. Ltd.

> EAST MURCHISON MINERAL FIELD. Black Range District. Mining Lease.

57/9—Rogers, F. A.

DUNDAS MINERAL FIELD. Mining Lease. 63/35—Welcome Stranger Mining Company N.L.

PHILLIPS RIVER MINERAL FIELD. Exploration Licence. 74/40—Wanless, R. J.; Locsei, J. Mining Lease. 74/6—Brown, T. J.; Brown, J. R.

## YILGARN MINERAL FIELD.

Exploration Licence.

77/21—Strange, H. J.

Mining Leases.

77/19—Mouritz, R. K. 77/46—Martin, N. E.

## KIMBERLEY MINERAL FIELD.

Mining Leases.

80/26-Driscoll, D. M. J.

80/31-Driscoll, D. M. J.

80/74-Driscoll, D. M. J.

### MINING ACT 1978-1983.

Notice of Application for an Order for Forfeiture.

Department of Mines, Perth, 11 December 1985.

IN accordance with Regulation 49 (2) (c) of the Mining Act 1978-1983, notice is hereby given that unless the rent due on the undermentioned Prospecting Licences is paid before 22 January 1986, the licences are liable to forfeiture under the provisions of section 96 (1) (a) for breach of covenant, viz. non-payment of rent.

R. F. RASMUSSEN, Warden,

To be heard at the Warden's Court, Perth, on Wednesday 22 January 1986.

SOUTH WEST MINERAL FIELD.

Prospecting Licences

70/263—West Australian Kaolin Company Pty. Ltd.; Western Titanium Ltd.; Consolidated Goldfields Australia Ltd.

- 70/264—West Australian Kaolin Company Pty Ltd; Western Titanium Ltd; Consolidated Goldfields Australia Ltd.
- 70/265—West Australian Kaolin Company Pty. Ltd.; Western Titanium Ltd.; Consolidated Goldfields Australia Ltd.

70/266-Yilgumba Nominees Pty. Ltd.

- 70/267—West Australian Kaolin Company Pty. Ltd.; Western Titanium Ltd.; Consolidated Goldfields Australia Ltd.
- 70/329—The Western Australian Winegrowers Association Pty. Ltd.

70/331—Brown, H. O.; Brown, M. A.; Brown, L. A.; Brown, D.

70/354A-Lukin, R. W.

70/386-Lukin, R. W.

70/424-Sprigg, A. B.; Fitzgerald, E. J.; Costeo, P. G.

#### MINING ACT 1978-1983.

#### Department of Mines, Perth, 20 December 1985.

I hereby declare in accordance with the provisions of section 99 (1) (A) of the Mining Act 1978-1983 that the undermentioned Gold Mining Leases are forfeited for breach of covenant, viz; non-compliance with expenditure conditions, and prior right of application granted under section 100.

DAVID PARKER, Minister for Minerals and Energy.

MOUNT MARGARET MINERAL FIELD. Gold Mining Leases. 37/2149—Westralian Mining Corporation Limited. 37/2150—Westralian Mining Corporation Limited.

### MINING ACT 1904.

Department of Mines, Perth, 10 December 1985.

IN accordance with the provisions of the Mining Act 1904, the Governor in Executive Council has been pleased to deal with the following mining tenements.

D. R. KELLY, Director General and Under Secretary for Mines.

#### The undermentioned applications for Coal Mining Leases were refused:-

Mineral Field	District	No. of Leases	
Collie River		12/870, 12/871, 12/876	

### COMPANIES ACT 1961-1982. Section 272 (1)

Notice of Final Meeting of Members and Creditors. Statesman Consolidated Pty. Ltd. (in liquidation).

NOTICE is hereby given that pursuant to the Companies Act 1961-1982 a final meeting of the members and creditors of Statesman Consolidated Pty Ltd (In Liquidation) will be held at the offices of Horwath & Horwath, 11th Floor, Australia Place, 15-17 William Street, Perth W.A. on Tuesday 21 January 1986 at 2.00 p.m.

#### Agenda.

- 2. To discuss any other business which may lawfully be brought forward.
- To resolve the books of the company be destroyed at the expiration of three months from the date of the meeting.

Dated at South Perth this 12th day of December, 1985. A. H. DOUGLAS-BROWN, Joint Liquidator.

#### COMPANIES ACT 1961-1982.

Notice of Final Meeting of Members and Creditors. Douglas Baker Pty Ltd (in Liquidation).

NOTICE is hereby given that pursuant to the Companies Act 1961-1982 a Final Meeting of Members and Creditors of Douglas Baker Pty Ltd (in Liquidation) will be held at the

<sup>1.</sup> To receive a statement of receipts and payments from the liquidator showing how the winding-up of the company has been conducted and how the property was disposed.

4913

offices of Melsom Wilson, Chartered Accountants, 18th Level, AMP Tower, 140 St George's Terrace, Perth 6000 on Thursday 23 January 1986 at 10.30 a.m. to consider the Liquidator's Final Report and Explanation of Realisation of Assets.

Dated at Perth this 13th day of December, 1985.

#### R. M. EVANS Liquidator.

(Melsom Wilson, 18th Level, AMP Tower, 140 St. George's Terrace, Perth W.A. 6000.)

### DISSOLUTION OF PARTNERSHIP.

NOTICE is hereby given that the partnership subsisting between Gary Hok Chin Tan and Veronica Kor Ching Tan and Kenneth Ngock Seong Chang and Tricia Chiew Lan Chang under the style or trading name of "Magic Wok" Chinese Restaurant situate at 3 Fitzgerald Street North Perth was dissolved on 30 November 1985. The "Magic Wok" Chinese Restaurant will continue to be carried on after 30 November 1985 solely by Kenneth Ngock Seong after 30 November 1985 solely by Kenneth Ngock Seong Chang and Tricia Chiew Lan Chang.

> McPHEE & MEYER, Solicitors.

## PARTNERSHIP ACT.

### Moora Newsagency.

NOTICE is hereby given that on 30 June 1985, the partnership between Michael John and Judith Muriel Prunster and Graeme John and Christine Reynolds trading as Moora Newsagency was terminated.

As from 1 July 1985 the business will be continued by Michael John and Judith Muriel Prunster trading as Moora Newsagency.

As from 1 July 1985 Graeme John and Christine Reynolds will no longer be responsible for any debts incurred by the business trading as Moora Newsagency.

#### UNCLAIMED MONEYS ACT 1912.

#### Register of Unclaimed Moneys Held by Gold Producers' Association Limited.

Name and last address of owner; total amount due to owner; description of unclaimed money; date of last claim.

H. A. King, Edjudina Station, via Kalgoorlie 6430; \$234.30; Proceeds of gold; August 1978.

- W. A. Barnett, 10 Hanbury Street, Kalgoorlie 6430; \$257.06; Proceeds of gold; September 1978.
- Schmidt & Sons, Morawa 6623; \$35.34; Proceeds of gold; October 1978.
- T. S. Robinson, P.O. Box 29, Kalgoorlie 6430; \$139.90; Proceeds of gold; November 1978.
- J. Januszkiewicz, 123 Macdonald Street, Kalgoorlie 6430; \$255.28; Proceeds of gold; January 1979.
- J. Tognolini, C/o Post Office, Meekatharra 6642; \$636.67; Proceeds of gold; October 1979.

Gold Producers' Association Limited, 8th Floor, 231 Adelaide Terrace, Perth, W.A. 6000.

#### TRUSTEES ACT 1962.

CREDITORS and other persons having claims (to which section 63 of the Trustees Act 1962 apply) in respect of the undermentioned deceased persons are required to send particulars of their claims to the Executors of care of Kott Gunning, 22 St George's Terrace, Perth, by 17 January 1986 after which date the Trustee may convey or distribute the assets having regard only to the claims of which notice have been given.

Surname; Given Names; Address; Occupation; Date of Death.

- Healy; Anne; 22A Wincanton Road, Karrinyup; Home Duties; 24/10/85.
- Jackson; Royston Arthur; 4 Kanowna Avenue, Redcliffe; Retired Farmer; 24/11/85.

Malkoc; Edhem; 2/112 Goderich Street, East Perth; Mining Foreman; 1/11/85.

Williamson; Benjamin; 5 Harrow Street, Maylands; Retired labourer: 6/5/85.

Cole; Gordon; 295A Young Road, Baldivis; Retired Farmer: 20/7/85.

#### TRUSTEES ACT 1962.

CREDITORS and other persons having claims (to which section 63 of the Trustees Act 1962 relates) in respect of the estate of the undermentioned deceased persons are required by the personal representatives of care of Northmore Hale Davy & Leake of Allendale Square, 77 St. George's Terrace. Perth to send particulars of their claims to them by 1 February 1986 after which date the personal representatives may convey or distribute the assets having regard only to the claims of which they then have notice.

Gillett, Leila Muriel, late of Murlali Lodge, 25 Mount Henry Road, Manning, Spinster. Died 2 October 1985.

Kay, Irene Mary, late of 136 Point Walter Road, Bicton. Widow. Died 24 September 1985.

#### TRUSTEES ACT 1962.

#### Notice to Creditors and Claimants.

CREDITOR and other persons having claims (to which section 63 of the Trustees Act 1962 relates) in respect of the Estate of Aileen Lee Cooper of Unit 468, The Salvation Army Village, Williams Road, Nedlands who died 26 Juiy 1985 are required by the Executors, Leonard Charles James and Elizabeth Evelyn MacDonald of C/o Ernst & Whinney 17th Floor, 140 St. George's Terrace, Perth, W.A. to send particulars of their claims to the Executors by the undermentioned date after which date the said Executors may convey or distribute the assets having regard only to the claims of which the Executors then have notice. Claims expire on month after the date hereof.

Dated at Perth this 20th day of December, 1985.

LEONARD CHARLES JAMES.

ELIZABETH EVELYN MacDONALD.

#### TRUSTEES ACT 1962.

#### Notice to Creditors and Claimants.

CREDITORS and other persons having claims (to which section 63 of the Trustees Act relates) in respect of the Estates of the undermentioned deceased persons are required to send particulars of their claims to me on or before 20 January 1986 after which date I may convey or distribute the assets, having regard only to the claims of which I then have notice.

- Carton, Elizabeth, (also known as Carton, Betty) late of Mt. Henry Hospital, Cloister Avenue, Como, died 17/11/85.
- Cluss, Clara Irene, formerly of 24 Enfield Street, Victoria Park, late of Gwenyfred Nursing Home, 62 Gwenyfred Road, South Perth, died 23/11/85.
- Cronin, Teresa Helena, late of Unit 3/120 Osborne Street. Tuart Hill, died 3/11/85.
- Dale, Winifred Ann, formerly on Unit 7, Warren Gardens. 1 Rookwood Street, Mt Lawley, later of Wearne Hostel. 40 Marine Parade, Mosman Park, died 22/11/85
- Edney, John, late of 49 Fourth Avenue, Wittenoom, died 26/10/85
- Freeman, Thelma, late of 143 Alice Street, Doubleview, died 22/11/85.
- Frost, Norman Alfred, late of Mon Repos Nursing Home. 67 Palmerston Street, Mosman Park, died 31/10/85.
- Gartrell, Archibald, late of West Dale via Beverley, died 15/9/85.
- Gunst, Cyril Gordon, late of Salvation Army Senior Citizens Village, 31 Williams Road, Nedlands, died 25/11/85.
- Kelly, Shane Peter, (also known as Matthews, Clarence Herbert) late of Bay 29 Prospector Caravan Park, Kalgoorlie, died 29/2/84.

- Lasmanis, Reinholds, late of 282A Coventry Road, Roleystone, died 18/10/85.
- McGrath, Victor James, late of 8/12 Wright Street, Highgate, died 29/11/85. Maclean, Winifred May, late of 5 Corbett Street,
- Scarborough, died 20/11/85.
- Murray, Agnes Lee Perrie, late of Homes of Peace, Walter Road, Inglewood, died 18/11/85. Neilson, Beryl Patricia, late of Mt. Henry Hospital, Cloister
- Avenue, Como, died 20/11/85.
- Pitschel, Joseph William Emil, late of 4 Central Road, Rossmoyne, died 26/11/85.
- Reynolds, Doris May, late of 46 Connolly Street, Wembley, died 16/11/85.
- Rigby, Harry, late of 3/4 Justinian Street, Palmyra, died 21/10/85.
  Robinson, Edward Crawford, late of 39 Currie Street,
- Warnbro, died 2/12/85.
- Seal, Jack Chapman, formerly of 46 Leake Street, Bayswater, late of Lemnos Hospital, Stubbs Terrace, Shenton Park, died 22/11/85.
- Shillinglaw, Jack, late of 2B Watson Street, Gosnells, died 7/12/85.
- Skrobotun, Waldyslav, (also known as Skrobotun, Wally) late of Riverview Lodge, 1 River Street, Bassendean, died 24/11/85.
- Warne, Frances Evelyn, formerly of Unit 3, 121 Powell Street, Joondanna, late of 19 Ramu Crescent, Puckapunyal, Victoria, died 19/10/85.
- Wintle, Virgina Lillian, late of 148 Princep Street, Norseman, died 28/10/85.

Dated the 16th day of December, 1985.

S. H. HAYWARD, Public Trustee, 565 Hay Street, Perth, W.A. 6000.

## **DIGEST OF**

# WESTERN AUSTRALIAN

INDUSTRIAL GAZETTES Volumes 1 to 10-1921-1930

Prices:—

Counter Sales—\$5.00 Mailed plus postage on 400 grams

## REPORT 1983 OF THE HONORARY ROYAL COMMISSION INTO THE SUITABILITY OF PRESENT LAWS RELATING TO RACING AND TROTTING IN WESTERN AUSTRALIA

In their application to the allocation of surplus T.A.B. moneys as provided in the Totalisator Agency Betting Board Act 1960-1973 in Particular and other related Acts and Issues.

(Commissioner—Hon. N. E. Baxter)

Prices:----

Counter Sales—\$2.50 Mailed plus postage on 400 grams

### NOTICE TO SUBSCRIBERS. "GOVERNMENT GAZETTE".

#### CHRISTMAS AND NEW YEAR PUBLICATIONS.

IT is hereby notified for public information that the publishing times for the "Government Gazette" during the Christmas and New Year period will be as follows:—

- No publication for the week ending Friday, 27 December 1985.
- First issue of 1986, 3 January at 3.30 p.m. Closing time for copy 3.00 p.m. Monday 23 December 1985.

WILLIAM C. BROWN, Government Printer. (Extract from Government Gazette (No. 20) of 8 March, 1985)

### CREDIT ACT 1984.

## CREDIT REGULATIONS 1985

PRICE-

COUNTER SALES — \$1.10 MAILED PLUS POSTAGE ON 100 GRAMS.

### NOTICE

## GOVERNMENT GAZETTE ADVERTISING CHARGES

Deceased Estate Notices, per Estate— \$9.40

Real Estate and Business Agents and Finance Brokers Licences, Per Notice—\$18.70

All other Notices Per Column Centimetres—\$2.00 Minimum Charge—\$9.40 WESTERN AUSTRALIA 1829-1979 REPORT ON THE CELEBRATIONS TO THE PARLIAMENT OF WESTERN AUSTRALIA BY THE 150th ANNIVERSARY BOARD Executive Chairman—

Slade Drake-Brockman, C.M.G.

Prices:---

Counter Sales—\$10.00 Mailed plus postage on 1 kg

## CURRENT RELEASE



Western Australia

## BUDGET

## OUTLOOK

1985-86

#### BUILDING A HEALTHIER COMMUNITY

Price-

\$0.60, Mailed \$1.25

### EDUCATION FOR THE FUTURE

Price—

\$0.60, Mailed \$1.25

HOUSING— MEETING THE NEED

> NEW HORIZONS FOR SENIOR CITIZENS

> OPPORTUNITIES FOR YOUTH

## OUR CHILDREN-AUSTRALIA'S FUTURE

WOMEN:

AT HOME AND AT WORK

## **REPORT ON THE INQUIRY INTO THE BUILDING INDUSTRY OF WESTERN AUSTRALIA, 1973-74** (Enquirer, Charles Howard Smith, Q.C.)

Prices:----

Counter Sales—\$1.00 Mailed plus postage on 400 grams



# Government Gazette

OF

### WESTERN AUSTRALIA

(Published by Authority at 3.30 p.m.)

No. 9] PERTH: WEDNESDAY, 30 JANUARY [1985

## TOWN PLANNING AND DEVELOP-MENT ACT 1928

STATEMENT OF PLANNING POLICY NO. 1

## **RESIDENTIAL PLANNING CODES**

### ("R" CODES)

## **SPECIAL NOTICE.**

## LOCAL GOVERNMENT ACT No. 84 OF 1960-1984.

The 4th Reprint of the Local Government Act is now available-- in two formats,

- 1. SOFT COVER—as usually supplied with amendments, when necessary. Price \$13.50, plus Postage on 3 kg.
- 2. A NEW VERSION—Loose Leaf System in a fabric four post binder, with replacement amendment pages, when necessary.

The Loose Leaf System, with replacement amendment pages will be available on a "Standing Order" basis, by recording your "Standing Order" in writing with the Government Printer, "Parliamentary Papers", 9 Salvado Road, Wembley, 6014 or P.O. Box 38, Wembley, 6014.

THE "STANDING ORDER" IS APPLI-CABLE ONLY TO ITEM 2 OF THIS NOTICE.

The price of Item 2, Loose Leaf System. Price \$30.20 including replacement amendment pages No. 1 February 1984, amendment pages No. 2 September 1984, amendment pages No. 3 January 1985, amendment pages No. 4 March 1985, amendment pages No. 5, and amendment pages No. 6, August 1985.

Plus Postage on 3 kg.

The replacement amendment pages, when necessary, will be forwarded and the cost, including postage, will be debited to your account under your "Standing Order".

## NOTICE

## **TRADING HOURS**

### WEMBLEY—HEAD OFFICE (Parliamentary Papers)

### GOVERNMENT PRINTER'S PUBLICATION SALES OFFICE SALVADO ROAD, WEMBLEY

Phone 381 3111 Extensions 374 and 376

8.00 a.m. to 5.00 p.m. (Continually Mon. to Fri.)

## PERTH OFFICE

GOVERNMENT PUBLICATIONS CENTRE (Parliamentary Papers) Ground Floor May Holman Centre 32 St. George's Terrace, Perth 6000 Telephone 325 0231 Ext. 375 8.00 a.m. to 5.00 p.m. (Continually Mon. to Fri.)

## WESTERN AUSTRALIA REPORT OF GOVERNMENT REGULATIONS REVIEW COMMITTEE FEBRUARY 1983

An examination of the experience of Western Australian business in dealing with Government at the Federal, State and local levels—the effects of compliance with and constraints imposed by Regulations.

### Prices:---

Counter Sales—\$4.00 Mailed plus postage on 400 grams

> Reprinted under the Reprints Act 1984 as at 9 June 1985

9th Reprint including Amendment No. 19 of 1985

WESTERN AUSTRALIA

## STAMP ACT 1921-1985

Price-\$3.20 Mailed plus postage on 300 grams

### CONTENTS.

### REGULATIONS, BY-LAWS, RULES, DETERMINATIONS, ORDERS.

Page	
Authority for Intellectually Handicapped Persons Regulations 1985 4831	
Dairy Industry Amendment Regulations 1985	
Dental Board Amendment Rules 1985	
Diamond (Argyle Diamond Mines Joint Venture) Agreement	
Act 1981	
Areas) Amendment Order 1985	
Electricity Amendment Regulations 1985	
Fremantle Port Authority Notice 1985	
Harvey Water Area Amendment By-laws 1985	
City of Belmont—Health By-laws regarding Stables	
Shire of Dalwallinu—Amendment of Series "A" By-laws4830	
Industrial Training Act—Regulations	
Land Amendment Regulations (No. 2) 1985	
Local Government Act-By-laws-	
City of Bunbury-Repeal of By-laws	
City of Bunbury—Parking Station By-laws	
City of Fremantle-By-law relating to Parking Facilities4879	
Town of Claremont—By-laws relating to Signs	
Mental Health (Administration) Amendment Regulations (No.	
2) 1985	
Mental Health Order (No. 2) 1985	
Podiatrists Registration Amendment Rules 1985	
Poisons (Scheduled Substances) Amendment Order (No. 7)	
1985	
State Energy Commission (Electricity and Gas Charges) Amendment By-laws (No. 4) 1985	
Transport Amendment Regulations 1985	
Transport Co-ordination Regulations 1985	
Transport (Country Taxi-car) Amendment Regulations 19854856	

### GENERAL CONTENTS

B.M.A. Tenders4905-6Bush Fires.4866Casino Control Act4825Companies Act4912Conservation and Environment4826Cown Law Department4825Dairy Industry Act4884-8Education Department4885Electoral4826Industry Act4884-8Electoral4826Industrial Affairs4826-34Hospitals Act4826Industrial Affairs4826-34Hospitals Act4826Lands Department4826-34Justices Act4821Lands Department4826-44Main Roads4908-9Marine and Harbours4908-9Marine and Harbours4909-12Municipalities4871-80Notices of Intention to Resume Land4864-6Orders in Council4822-4Parliament—Bills Assented to4822-1Partinerships Dissolved4913Proclamations4820-1Taxi-car Control Act4822Taxi-car Control Act4822Trustees Act4913Toulaimed Money4913Water Authority4866-7Western Australia Marine Act4864-7Western Australia Marine Act4864-7Western Componision and Assistance Act4824	Agriculture. Department of	Page 4882-4
Casino Control Act4825Companies Act4912Conservation and Environment4826Crown Law Department4826Dairy Industry Act4884-8Education Department4828Fisheries4858-9Health Department4826-34Hospitals Act4826-34Justices Act4821Lands Department4826-34Hospitals Act4821-3Justices Act4821-66Local Government Department4822-4, 4859-66Local Government Department4908-9Marine and Harbours4908-9Marine and Harbours4909-12Municipalities4871-80Notices of Intention to Resume Land4864-6Orders in Council.4822-4Partinerships Dissolved4913Proclamations4820-1Taxi-car Control Act4822-12Racing and Gaming4820-1Taxi-car Control Act4822Transport4822.4834-57Trustees Act4913Water Authority4867-71Transport4822.4834-57Trustees Act4913Water Authority4867-71Transport4822.4834-57Trustees Act4913	B.M.A. Tenders	
Dairy Industry Act4884-8Education Department4884-905Electoral4825Fisheries4858-9Health Department4826-34Hospitals Act4826-34Industrial Affairs4821Justices Act4821Lands Department4822-4, 4859-60Local Government Department4822-4, 4859-60Main Roads4908-9Marine and Harbours4909-12Municipalities4871-80Notices of Intention to Resume Land4864-6Orders in Council.4822-4Parliament—Bills Assented to4824-5Partnerships Dissolved4913Proclamations4820-1Taxi-car Control Act4822-12Racing and Gaming4820-1Taxi-car Control Act4822Transport4824.5Trustees Act4913-14Unclaimed Money4913Water Authority4864-7	Casino Control Act Companies Act Conservation and Environment	
Education Department4888-4905Electoral4825Fisheries4858-9Health Department4826-34Hospitals Act4826Industrial Affairs4826-34Justices Act4821Lands Department4829-44Main Roads4909Maine and Harbours4906Mines Department4864-6Orders in Council4824-5Partnerships Dissolved4913Proclamations4820Racing and Gaming4822-1Racing and Gaming4820-1Taxi-car Control Act4820-1Taxi-car Control Act4822-1Trustees Act4906-8Town Planning4867-71Transport4822-44913-144913-14Unclaimed Money4913		
Fisheries4858-9Health Department4826-34Hospitals Act4826Industrial Affairs4826Justices Act4821Lands Department4822-4, 4859-66Local Government Department4822-4, 4859-66Local Government Department48271-80Main Roads4908-9Marine and Harbours4909-12Municipalities4871-80Notices of Intention to Resume Land4864-6Orders in Council.4822-4Parliament—Bills Assented to4824-1Parliament—Bills Assented to4821-2Recing and Gaming4820-1Taxi-car Control Act4820-1Taxi-car Control Act4822-1Transport4822-1Transport4822-1Trustees Act4913-14Unclaimed Money4913Water Authority4867Water Authority4863	Education Department	
Hospitals Act		
Justices Act	Health Department Hospitals Act	
Lands Department4822-4, 4859-66Local Government Department4871-80Main Roads4908-9Marine and Harbours4906Mines Department4909-12Municipalities4871-80Notices of Intention to Resume Land4864-6Orders in Council.4822-4Parliament — Bills Assented to4822-4Parliament — Bills Assented to4821-2Racing and Gaming4821Registrar General.4909State Energy Commission4880-1Taxi-car Control Act4822Tender Board.4906-8Town Planning4867-71Transport.4822.4834-57Trustees Act.4913Unclaimed Money.4913Water Authority.4864Water Authority.4864		
Main Roads4908-9Marine and Harbours4909Mines Department4909-12Municipalities4871-80Notices of Intention to Resume Land4864-6Orders in Council.4822-4Parliament—Bills Assented to4824-5Partnerships Dissolved4913Proclamations4822Registrar General.4909State Energy Commission4822Transport4867-71Transport4822Trustees Act.4913-14Unclaimed Money4913Water Authority4863-71		
Marine and Harbours	Local Government Department	.4822-4, 4859-66
Orders in Council	Main Roads Marine and Harbours Mines Department	
Parliament—Bills Assented to		
Partnerships Dissolved		
Registrar General.       4909         State Energy Commission       4880-1         Taxi-car Control Act       4822         Tender Board.       4906-8         Town Planning.       4867-71         Transport.       4834-57         Trustees Act.       4913-14         Unclaimed Money.       4913         Water Authority       4867-71         Western Australia Marine Act       4834	Partnerships Dissolved Proclamations	4913 4821-2
Taxi-car Control Act       4822         Tender Board       4906-8         Town Planning       4867-71         Transport       4822, 4834-57         Trustees Act       4913-14         Unclaimed Money       4913         Water Authority       4866-7         Western Australia Marine Act       4834	Racing and Gaming Registrar General	
Tender Board		
Unclaimed Money	Tender Board Town Planning Transport	
Western Australia Marine Act4834		
	Western Australia Marine Act	