

Government Gazette

OF

WESTERN AUSTRALIA

(Published by Authority at 3.30 pm)

No. 71]

PERTH: FRIDAY, 28 JULY

[1989

Transfer of Land Act 1893 PROCLAMATION

WESTERN AUSTRALIA FRANCIS BURT, Lieutenant-Governor, and Administrator. [L.S.] His Excellency the Honourable Sir Francis Theodore Page Burt, Companion of the Order of Australia, Knight Commander of the Most Distinguished Order of Saint Michael and Saint George, Queen's Counsel, Lieutenant-Governor and Administrator of the State of Western Australia.

File No. 5735/50 V7.

WHEREAS by the Transfer of Land Act 1893, the Governor is empowered by Proclamation in the *Government Gazette* to revest in Her Majesty as of Her former estate all or any lands, whereof Her Majesty may become the registered proprietor, and whereas Her Majesty is now the registered proprietor of the lands described in the Schedules hereto: Now therefore, I, the Lieutenant-Governor and Administrator, with the advice and consent of the Executive Council, do by this my Proclamation revest in Her Majesty, Her Heirs and Successors, the land described in the Schedules hereto as of Her former estate.

Schedule 1

File Number; Description of Land; Certificate of Title; Volume; Folio.

1836/988; portion of each of Avon Locations 27023 and 28402 and being Lot 36 on Plan 16416; 1808; 086.

1661/986; portion of Canning Location 17 and being Lot 472 the subject of Diagram 70045; 1734; 608.

3524/988; portion of Swan Locations 1687 and 1688 and being Lot 215 on Plan 16667; 1819; 865.

2288/988; portion of Canning Location 17 and being Lot 100 on Plan 16495; 1817; 496.

3535/988; portion of Jandakot Agricultural Area Lot 142 and being Lot 120 on Plan 16600; 1819; 62.

3535/988; portion of Jandakot Agricultural Area Lot 142 and being Lot 121 on Plan 16600; 1819; 63.

3306/988; portion of Murray Location 5 and being Lot 2 on Plan 16268; 1820; 392.

3306/988; portion of Murray Location 5 and being Lot 4 on Plan 16268; 1820; 393. 3306/988; portion of Murray Location 5 and being Lot 92 on Plan 16268; 1820; 418.

2633/972; portion of Williams Location 10112; 1826; 826. 669/975; King Location 449; 1808; 954.

Schedule 2

File Number; Description of Land.

- 3412/968; Portion of Kelmscott Suburban Lot 54 and being Lot 34 on Diagram 32652 being portion of the land comprised in Certificate of Title Volume 1310 Folio 349.
- 1168/972; Portion of Hay Location 477 and being Lot 2 on Diagram 43842 and being portion of the land comprised in Certificate of Title Volume 1130 Folio 172.

Given under my hand and the Public Seal of Western Australia, at Perth, this 25th day of July 1989.

By His Excellency's Command,

E. K. HALLAHAN, Minister for Lands.

GOD SAVE THE QUEEN !

Control of Vehicles (Off-road areas) Act 1978 PROCLAMATION

WESTERN AUSTRALIA FRANCIS BURT. Lieutenant-Governor, and Administrator. [L.S.] His Excellency the Honourable Sir Francis Theodore Page Burt, Companion of the Order of Australia, Knight Commander of the Most Distinguished Order of Saint Michael and Saint George, Queen's Counsel, Lieutenant-Governor and Administrator of the State of Western Australia.

UNDER section 4 of the Control of Vehicles (Off-road areas) Act 1978, I, the Lieutenant-Governor and Administrator, acting with the advice and consent of the Executive Council, do hereby vary the proclamation published in the

A70081-1

Government Gazette on 5 October 1979 at pp. 3079-3080 and

varied from time to time thereafter by inserting in the Schedule, after Part 13, the following Parts—

Part 14

All that portion of land bounded by lines starting from the intersection of the low water mark of the Indian Ocean with the prolongation westerly of the northern side of Drummond Cove Road and extending easterly to and along that side to a south-western side of North West Coastal Highway; thence generally southerly along sides of that highway to the northeastern corner of Victoria Location 2114; thence westerly along the northern boundary of that location and onwards to the low water mark of the Indian Ocean and thence generally northerly along that mark to the starting point.

Department of Land Administration Public Plans-Howatharra SW 1:25 000.

Geraldton and Environs 1:2000's 15.22, 15.23, 15.24, 15.25, 15.26 and 15.27.

Part 15

All that portion of land bounded by lines starting from the intersection of the low water mark of the Indian Ocean with the prolongation westerly of the southern boundary of Victoria Location 1298 and extending easterly to and along that boundary to a southwestern side of Brand Highway; thence gener-ally southeasterly along sides of that highway to the southeastern side of Wakeford Road; thence southwesterly along that side and onwards to the low water mark of the Indian Ocean and thence generally northwesterly along that mark to the starting point.

Department of Land Administration Public Plans-

Geraldton SE and NE 1:25 000's

Walkaway SW 1:25 000

Bookara NW 1:25 000

Geraldton and Environs 1:10 000 4.2

Geraldton and Environs 1:2 000's 15.11, 15.12,

16.05, 16.10 and Pt 15.10, and 16.11.

Given under my hand and the Seal of the State, on 25 July 1989.

> By His Excellency's Command, KAY HALLAHAN, Minister for Local Government. GOD SAVE THE QUEEN !

Marine and Harbours Act 1981 PROCLAMATION

WESTERN AUSTRALIA FRANCIS BURT, Lieutenant-Governor, and Administrator. [L.S.]

His Excellency the Honourable Sir Francis Theodore Page Burt, Companion of the Order of Australia, Knight Commander of the Most Dis-tinguished Order of Saint Michael and Saint George, Queen's Counsel, Lieutenant-Governor and Administrator of the State of Western Australia Australia

UNDER section 9 (2) of the Marine and Harbours Act 1981, I, the Lieutenant-Governor and Administrator, acting with the advice and consent of the Executive Council, do hereby vary the proclamation published in the Gazette of 5 of 19 February 1982 at pages 410 to 412 and varied in the *Gazette* of 19 February 1982 at page 584 in the description of the Port Walcott Port Area as set out in the Schedule to that proclamation by deleting Part A of that description and substituting the following Part—

Part A

All that portion of sea bed bounded by lines starting from the High Water Mark of the Indian Ocean at the and extending Easterly to the High Water Mark at the southernmost southern extremity of Legendre Island; thence easterly to the High Water Mark at the southernmost southern extremity of Legendre Island; thence easterly to the High Water Mark at the southern the thermal southern the southern between the northernmost northern extremity of Delambre Island; thence southeasterly to a position 20° 28'. 0 S lati-tude, 117°10'. 0 E longitude; thence Easterly to a position 20° 28'. 0 S latitude, 117° 17'. 0 E longitude; thence South to a position 20° 30'. 9 S latitude, 117' 17'. 0 E longitude; thence south easterly to a position 20° 36' .9 S latitude, 117° 31'.6 E longitude thence south to the intersection of the High Water Mark of the Indian Ocean and the 117°31'.6E meridian of

longitude; thence generally southwesterly, generally northwesterly, generally northeasterly and again gen-erally southwesterly, again generally northeasterly and generally westerly along that mark to the northernmost northwestern extremity of Burrup Peninsula; thence northeasterly crossing the western en-trance to Searipple Passage to the High Water Mark at the Westernmost southwestern extremity of Dolnortheasterly, generally southwesterly and again generally northeasterly along that mark to the starting point (including the beds of all those navigable point (including the beds of all those navigable portions of rivers and creek abutting the area) and excluding De Witt Locations 66 (Special Lease 3116/4624), 67 (Special Lease 3116/4625), 69 (Special Lease 3116/4628), and that part of Locations 63 (Special Lease 3116/4622), 65 (Special Lease 3116/4623), 68 (Special Lease 3116/4629), 106 (Special Lease 3116/4622) an 119 (Special Lease 3116/7394) below the High Water Mark.".

Given under my hand and the Seal of the State on 25th July 1989.

> By His Excellency's Command, BOB PEARCE, Minister for Transport.

GOD SAVE THE QUEEN !

AT a meeting of the Executive Council held in the Executive Council Chambers, Perth this 13th day of June 1989, the following Order in Council was authorised to be issued-

Water Boards Act 1904

Busselton Water Board

ORDER IN COUNCIL

PURSUANT to the Water Board Act 1904 His Excellency the Governor in Executive Council has been pleased to appoint-

William R. Domroe Peter Loughton Antre Trosic

for a term expiring on 31 May 1992.

G. PEARCE. Clerk of the Council.

AT a meeting of the Executive Council held in the Executive Council Chambers, Perth this 11th day of July 1989, the following Order in Council was authorised to be issued.

Water Boards Act 1904

Busselton Water Board

ORDER IN COUNCIL

PURSUANT to the Water Boards Act 1904, the Lieutenant-Governor and Administrator in Executive Council has been pleased to appoint-

Bradley Fraser

for a term expiring on 31 May 1990.

D. G. BLIGHT. Clerk of the Council.

AT a meeting of the Executive Council held in the Executive Council Chambers at Perth on 25 July 1989, the following Orders in Council were authorised to be issued.

Land Act 1933

ORDER IN COUNCIL

File No. 1631/988.

WHEREAS by section 33 of the Land Act 1933, it is made lawful for the Governor to direct that any Reserve shall vest in and be held by any person or persons to be named in the Order, in trust for any designated purpose specified in such Order and with power of leasing; and whereas it is deemed expedient that Reserve No. 41031 (Kalgoorlie Lot 4347) should vest in and be held by the City of Kalgoorlie-Boulder in trust for the designated purpose of "Equestrian Centre". Now, therefore, His Excellency the Lieutenant-Governor and Administrator, by and with the advice and consent of the Executive Council, does hereby direct that the beforementioned Reserve shall vest in and be held by the City of Kalgoorlie-Boulder in trust for "Equestrian Centre" with power to the said City of Kalgoorlie-Boulder subject to the approval in writing of the Minister for Lands to each and every lease or assignment of lease being first obtained, to lease the whole or any portion thereof for any term not exceeding twenty one (21) years from the date of the lease, subject nevertheless to the powers reserved to him by section 37 of the said Act; provided that no such lease or assignment of lease shall be valid or operative until the approval of the Minister for Lands or an officer authorised in that behalf by the Minister, has been endorsed on the Lease Instrument, or Deed of Assignment, as the case may be.

> G. PEARCE, Clerk of the Council.

Land Act 1933

ORDER IN COUNCIL

File No. 1903/989

WHEREAS by section 33 of the Land Act 1933, it is made lawful for the Governor to direct that any Reserve shall vest in and be held by any person or persons to be named in the Order, in trust for any designated purpose specified in such Order and with power of leasing; and whereas it is deemed expedient that Reserve No. 41045 (Boddington Lot 165) should vest in and be held by the Shire of Boddington in trust for the designated purpose of "Housing".

Now, therefore, His Excellency the Lieutenant-Governor and Administrator, by and with the advice and consent of the Executive Council, does hereby direct that the beforementioned Reserve shall vest in and be held by the Shire of Boddington in trust for "Housing" with power to the said Shire of Boddington subject to the approval in writing of the Minister for Lands to each and every lease or assignment of lease being first obtained, to lease the whole or any portion thereof for any term not exceeding ten (10) years from the date of the lease, subject nevertheless to the powers reserved to him by section 37 of the said Act; provided that no such lease or assignment of lease shall be valid or operative until the approval of the Minister for Lands or an officer authorised in that behalf by the Minister, has been endorsed on the Lease Instrument, or Deed or Assignment, as the case may be.

> G. PEARCE, Clerk of the Council.

Land Act 1933 ORDER IN COUNCIL

File No. 999/42.

WHEREAS by section 33 of the Land Act 1933, it is made lawful for the Governor to direct that any Reserve shall vest in and be held by any person or persons to be named in the Order, in trust for any designated purpose specified in such Order and with power of leasing; and whereas it is deemed expedient that Reserve No. 22386 (Boddington Lot 164) should vest in and be held by the Boddington District Hospital Board in trust for the designated purpose of "Hospital and Allied Purposes".

Now, therefore, His Excellency the Lieutenant-Governor and Administrator, by and with the advice and consent of the Executive Council, does hereby direct that the beforementioned Reserve shall vest in and be held by the Boddington District Hospital Board in trust for "Hospital and Allied Purposes" with power to the said Boddington District Hospital Board to lease the whole or any portion thereof for any term, subject nevertheless to the powers reserved to him by section 37 of the said Act.

> G. PEARCE, Clerk of the Council.

Land Act 1933 ORDERS IN COUNCIL

WHEREAS by section 34B (1) of the Land Act 1933, it is made lawful for the Governor to revoke an Order in Council issued pursuant to section 33 of that Act.

File No. 3975/69—And whereas by Order in Council dated 5 June 1974, Reserve No. 32563 was vested in the City of Melville in trust for the designated purpose of "Recreation".

File No. 2710/970—And whereas by Order in Council dated 30 September 1983, Reserve No. 1709 (Jandakot Agricultural Area Lots 187 and 560) was vested in the City of Melville in trust for the designated purpose of "Municipal Depot and Nursery".

File No. 2756/62—And whereas by Order in Council dated 6 June 1963, Reserve No. 26840 was vested in the Town of Northam in trust for the designated purpose of "Quarry Site" with power, subject to the approval in writing of the Minister for Lands being first obtained, to lease the whole or any portion thereof for any term not exceeding 21 years from the date of the lease.

Now therefore, His Excellency the Lieutenant-Governor and Administrator, by and with the advice and consent of the Executive Council, hereby directs that the beforementioned Orders in Council be revoked and the Vesting Orders cancelled accordingly.

> G. PEARCE, Clerk of the Council.

Land Act 1933

ORDERS IN COUNCIL

WHEREAS by section 33 of the Land Act 1933, it is made lawful for the Governor to direct that any Reserve shall vest in and be held by any person or persons to be named in the order in trust for any designated purpose specified in such order; And whereas it is deemed expedient as follows—

File No. 1661/986—That Reserve No. 40134 (Canning Location 3583) should vest in and be held by the City of Gosnells in trust for the designated purpose of "Public Recreation".

File No. 2756/62—That Reserve No. 26840 (Avon Location 28162) should vest in and be held by the Town of Northam in trust for the designated purpose of "Rubbish Disposal".

File No. 3975/69—That Reserve No. 32563 (Canning Location 2435) should vest in and be held by the City of Melville in trust for the designated purpose of "Conservation".

Now, therefore, His Excellency the Lieutenant-Governor and Administrator, by and with the advice and consent of the Executive Council, does hereby direct that the beforementioned Reserves shall vest in and be held by the abovementioned authorities in trust for the purposes aforesaid, subject nevertheless to the powers reserved to him by section 37 of the said Act.

> G. PEARCE, Clerk of the Council.

DECLARATIONS AND ATTESTATIONS ACT 1913

IT is hereby notified for public information that the Hon. Attorney General has approved the appointment of the following persons as Commissioners for Declarations under the Declarations and Attestations Act 1913—

May Carlyle of Wanneroo.

Francis Edward Fallon of Geraldton.

Carle Suzanne Hutchinson of Mt Lawley. Sikim Maria Wan of East Victoria Park.

> D. G. DOIG, Under Secretary for Law.

DECLARATIONS AND ATTESTATIONS ACT 1913 Notice

IT is hereby notified for public information that Jo-Anne Denise Smith of Lathlain whose appointment as a Commissioner for Declarations was notified in the *Government Gazette* of 28 August 1987 on page 3436 is to be known as Jo-Anne Denise Oldfield.

> D. G. DOIG, Under Secretary for Law.

JUSTICES ACT 1902

IT is hereby notified for public information that His Excellency the Governor in Executive Council has approved of the appointment of Barry Roy Blaikie of 152 Geographe Bay Road, Busselton to the Commission of the Peace for the State of Western Australia.

> D. G. DOIG, Under Secretary for Law.

JUSTICES ACT 1902

IT is hereby notified for public information that Lieutenant Governor and Administrator in Executive Council has accepted the resignation of John Philip Gabbedy of 1/20 Baldwin Street, Como, from the office of Justice of the Peace for the State of Western Australia.

> D. G. DOIG, Under Secretary for Law.

EX OFFICIO JUSTICE OF THE PEACE

IT is hereby notified for public information that Wiebe Leendert Tieleman of Loaring Road, Bickley, has been appointed under section 9 of the Justices Act 1902 to be a Justice of the Peace for the Magisterial District of Perth during his term of office as President of the Shire of Kalamunda.

> D. G. DOIG, Under Secretary for Law.

SUPREME COURT ACT 1935 Rule of Court

(Sittings and Winter Vacation for 1990)

PURSUANT to the powers conferred by the Supreme Court Act 1935, and all other powers hereunto enabling, the Judges of the Supreme Court hereby order as follows.

Full Court Sittings

1. (1) Sittings of the Full Court for the year 1990 shall be ten in number, and shall commence on the following days—

Thursday	1 February.
Thursday	1 March.
Monday	2 April.
Tuesday	1 May.
Friday	l June.
Tuesday	10 July.
Wednesday	1 August.
Monday	3 September.
Tuesday	2 October.
Thursday	1 November.

(2) The Full Court may sit on such other days as it shall think fit.

(3) Unless otherwise directed by the Chief Justice, criminal appeals and applications only shall be listed for hearing at the July sittings.

Perth Civil Sittings

2. Civil sittings of the Supreme Court at Perth for the trial of causes and issues of fact during the year 1990 shall commence on Tuesday, 9 January and shall continue except for the Easter and Winter vacations and for Public Service holidays, until Friday, 21 December.

Perth Criminal Sittings

3. Criminal sittings of the Supreme Court to be held at Perth during the year 1990 shall commence on the following days—

Monday	8 January.
Monday	5 February.
Tuesday	6 March.
Monday	2 April.
Tuesday	1 May.
Tuesday	5 June.
Monday	9 July.
Wednesday	1 August.
Monday	3 September.
Tuesday	2 October.
Monday	5 November.
Monday	3 December.

Winter Vacation

4. The Winter vacation for 1990 shall commence on Monday, 25 June and shall terminate on Sunday, 8 July. Dated 17 July 1989.

DAVID K. MALCOLM CJ.
R. WALLACE J.
P. F. BRINSDEN J.
G. A. KENNEDY J.
W. P. PIDGEON J.
B. ROWLAND J.
E. M. FRANKLYN J.
PAUL SEAMAN J.
R. D. NICHOLSON J.
T. A. WALSH J.

Circuit Sittings for 1990

PURSUANT to section 46 of the Supreme Court Act 1935, I hereby appoint the following sittings of the Supreme Court at circuit towns for the year 1990.

Circuit Town	Date of Commencement
Albany	19 March 16 July 10 September 19 November
Bunbury	12 February 14 May 3 September 12 November
Esperance	12 February 14 May 3 September 12 November
Kalgoorlie	12 March 7 May 6 August 5 November
Geraldton Carnarvon Karratha Port Hedland Broome Derby Kununurra	 5 February 2 April 11 June 13 August 8 October 3 December

Dated 17 July 1989.

DAVID KINGSLEY MALCOLM. Chief Justice of Western Australia.

ABORIGINAL COMMUNITIES ACT 1979

NGAANYATJARRA COUNCIL (ABORIGINAL CORPORATION) BY-LAWS

Part A-General

1. These By-laws shall be called the Ngaanyatjarra Council (Aboriginal Corporation) Bylaws and shall come into operation when approved by the Governor and published in the Government Gazette.

2. In these by-laws—

"Act" means the Aboriginal Communities Act, 1979.

- "Community" means Ngaanyatjarra Council (Aboriginal Corporation).
- "Community Land" means that land from time to time declared by the Governor under section 6 of the Act to be the community lands of Ngaanyatjarra Council (Aboriginal Corporation).
- "Member of the Community" means a member for the time being of the Ngaanyatjarra Council (Aboriginal Corporation). Whether a person is or is not a member for the time being of Ngaanyatjarra Council (Aboriginal Corporation) is a question of fact to be determined according to the customs of Ngaanyatjarra Council (Aboriginal Corporation).
- "Committee" means the Governing Committee of the Community.
- "Liquor" means liquor as defined in the Liquor Licensing Act 1988.
- "Deleterious Substance" means glue or any volatile liquid containing hydrocarbons.
- "Road" means the Warburton-Giles Road and includes such parts of the Laverton-Warburton Road and Giles-Docker River Road as lie within the Community Land.

These by-laws shall apply-

- (a) On all Community Land: and
- (b) to all persons on Community Land.

Part B-Land

3. (1) Except as provided in any Act or Regulation to the contrary, no person other than a Member of the Community shall come onto or remain on Community Land without the prior permission of the Committee which may, in its discretion, grant permission subject to such terms and conditions and restrictions as it sees fit, or refuse permission.

(2) The permission referred to in paragraph (1) of this Clause shall be given in writing and may be revoked by the Committee at any time.

4. Except as provided in any Act or Regulation to the contrary, any person who comes onto Community Land without permission of the Committee or who, having been given permission on terms and conditions to come onto Community Land, breaks a term or condition of that permission commits an offence.

5. Subject to the provision of any Act or Regulation to the contrary,

- (a) the Committee may place signs on Community Land for the purpose of prohibiting entry to the part of the land on which the sign is placed or to such part of the Community Land indicated by the inscription on the sign;
- (b) an inscription on such a sign operates and has effect according to its tenor and any person who fails to obey the directions on the inscription on such a sign commits an offence.

Part C-Liquor

6. (1) subject to this Part, no person shall bring liquor onto Community Land without permission of the Committee.

(2) The Committee may, in its discretion and subject to such terms, conditions and restrictions as it sees fit, permit any person to bring, possess, use or supply liquor on Community Land.

(3) In exercising its discretion under paragraph (2) of this Clause, the Committee shall have regard to the welfare of the Community as the paramount consideration.

(4) The permission referred to in paragraph (2) of this Clause shall be given in writing and may be revoked by the Committee at any time.

7. Any person who brings possesses or uses liquor on Community Land without the permission of the Committee, or who supplies it to others on Community Land without the permission of the Committee, or who, having been given permission in relation thereto subject to terms and conditions, breaks such terms or conditions commits an offence.

8. (1) It shall not be an offence under Clause 7 where a person brings, possesses, uses or supplies liquor on Community Land—

- (a) for the purpose of a sacramental or other like observance in the course of constituting part of any religious service; or
- (b) as a medicine or for specific medical purposes and that liquor has been duly prescribed or administered by or pursuant to a direction of a legally qualified medical practitioner, registered nurse or a registered pharmaceutical chemist.

(2) It shall not be an offence under Clause 7 where a person who is travelling through the Community Land on the Road has liquor in his or her possession or under his or her control for the purpose only of transporting the liquor to a destination outside the Community Land.

(3) In any proceedings for an offence under clause 7 the onus of establishing a purpose of a nature referred to in this clause shall be on the accused.

Part D—Deleterious Substance

9. A person shall not be in possession of a deleterious substance on Community Land for the purpose of inhalation.

10. A person shall not sell or supply a deleterious substance to another person on Community Land if there are reasonable grounds for suspecting that the other person—

- (a) intends to use the deleterious substance for the purpose of inhalation; or
- (b) intends to sell or supply the deleterious substance for the purpose of inhalation.

Part E—Confiscation and Proceedings

11. (1) Any liquor bought onto any part of the Community Land by any person contrary to clause 7 is liable to confiscation.

- (2) A member of the police force may-
 - (a) seize any liquor and any receptacle containing such liquor that he or she reasonably suspects to be liable to confiscation under these by-laws;
 - (b) if he or she has a reasonable suspicion the liquor is kept on any premises or vehicle in contravention of these by-laws, enter and search those premises or that vehicle using such force as is reasonably necessary for the purpose;
 - (c) stop any vehicle for the purpose of carrying out a search in pursuance of subparagraph (b);
 - (d) upon confiscating any liquor, decant or dispose of the contents of any receptacle containing such liquor if he or she is of the opinion that such action is necessary or conducive to the preservation of good order on the Community Land or the prevention of any offence under these by-laws or under any law of the State of Western Australia;
 - (e) subject to sub-paragraph (d) of this clause, keep any confiscated liquor in his or her custody or control for such period of time as may be necessary in the interests of the administration of justice;
 - (f) confiscate and dispose of any deleterious substance that he or she reasonably suspects is to be used or has been used for the purpose of inhalation and any container that contains or has contained such deleterious substance.
- 12. A member of the police force may-
- (a) take proceedings against any person for a breach of these by-laws.
- (b) where any person has committed or is committing an offence against these by-laws and it appears likely that injury to persons (including injury to the person committing the offence) or damage to property will be caused by that person, apprehend that person and may remove that person from Community Land.

13. Subject to the Child Welfare Act 1947, proceedings for an offence against a by-law shall be commenced by way of complaint and summons under and in accordance with the Justices Act 1902 and shall be commenced within six months after the offence was committed.

14. (1) Any person who breaks these by-laws is guilty of an offence and is liable to a fine or a term of imprisonment or both, but no fine or term of imprisonment so imposed shall exceed the maximum provided for from time to time in the Act.

(2) In addition to the penalties provided under paragraph (1) of this clause, the Court may order any person convicted of an offence under these by-laws to pay compensation to the Community or other body corporate or person where, in the course of committing the offence, the person convicted has caused damage to property of the Community or of that other body corporate or person, but no compensation so ordered to be paid shall exceed the maximum provided for from time to time in the Act.

Dated 21 June 1989.

The Common Seal of Ngaanyatjarra Council (Aboriginal Corporation) was hereunto affixed pursuant to a resolution of and by authority of its Governing Committee in the presence of—

[L.S.]

INDUSTRIAL RELATIONS ACT 1979

(Section 80X)

I, GAVAN TROY, Minister for Labour, acting pursuant to subsection (5) of section 80X of the Industrial Relations Act 1979, hereby revoke proclamations made in the *Government Gazette* of October 3, 1986 pages 3796 and 3797 under Division 4 of Part IIA of the Industrial Relations Act 1979 Promotion Appeal Board in relation to the following vacancies—

- (a) All classes of office described in Schedule A of the Clerks (Western Australian Coastal Shipping Commission) Award No. 40 of 1975 and being as specified hereunder—
 - (1) Clerks—Automatic Range
 - (2) Clerks-Classified Range
 - (3) Typists, Clerk Typists-Automatic Range
 - (4) Typists, Clerk Typists and Machinists— Classified Range

(5) Telephonists and Clerical Assistants

and

(b) All classes of office referred to in Clause 4— Salaries and Salary Ranges of the Western Australian Coastal Shipping Commission, Administrative, Clerical and General Officers Salaries, Allowances and Conditions Agreement 1983.

GAVAN TROY, Minister for Labour. _____

A. LAWSON. J. BROWN. T. PORTER.

HEALTH ACT 1911

Health Department of WA, Perth, 21 July 1989.

1040/85.

THE cancellation of the appointment of Dr Gregory Michael Caddy as a Medical Officer of Health to the City of Kalgoorlie-Boulder is hereby notified.

P. PSAILA SAVONA, for Executive Director, Public Health and Scientific Support Services.

HEALTH ACT 1911

Health Department of WA, Perth, 18 July 1989.

600/83.

THE appointment of Mr Arthur John Collins as a Health Surveyor (Meat) to the City of Bunbury effective from 10 July 1989 is approved.

P. PSAILA SAVONA, for Executive Director, Public Health and Scientific Support Services.

HEALTH ACT 1911

Health Department of WA, Perth, 18 July 1989.

179/65.

THE appointment of Mr Wayne James Hawkett as a Health Surveyor (Meat) to the Shire of Goomalling effective from 4 July 1989 is approved.

> P. PSAILA SAVONA, for Executive Director, Public Health and Scientific Support Services.

HEALTH ACT 1911

Health Department of WA, Perth, 7 July 1989.

198/86.

 $\hat{T}HE$ appointment of Dr Clifford John Peady as a Medical Officer of Health to the Shire of Wyndham-East Kimberley is approved.

P. PSAILA SAVONA, for Executive Director, Public Health and Scientific Support Services.

HEALTH ACT 1911

Health Department of WA, Perth, 18 July 1989.

62/84.

THE appointment of Mr Ian Kenneth Wilkinson as a Health Surveyor to the City of Canning effective from 17 July 1989 to 1 September 1989 is approved.

P. PSAILA SAVONA, for Executive Director, Public Health and Scientific Support Services.

HEALTH ACT 1911

Anaesthetic Mortality Committee

Health Department of WA, Perth, 17 July 1989.

398/87.

I, KEITH JAMES WILSON, being the Minister administering the Health Act 1911, appoint to the Anaesthetic Mortality Committee Dr S. Burton as provisional member and Dr A. Ong as deputy provisional member to Dr S. Burton for the period ending 15 March 1991, vice Dr G. Emery resigned.

KEITH WILSON, Minister for Health.

HOSPITALS ACT 1927

Health Department of WA, Perth, 27 June 1989.

FM 1.9 Exco No. 1499.

HIS Excellency the Lieutenant-Governor and Administrator in Executive Council has appointed, under the provisions of the Hospitals Act 1927—

1. the following persons as members of the Fremantle Hospital Board for a period of three years from 1 August 1989.

> Mr W. Latter (Chairman) Mrs P. Mulcahy Mr A. J. van Merwyk Mr J. G. M. Fiocco Mrs D. E. Blain Mr L. S. Bickford Mrs J. A. Hobson Mrs L. V. Noonan Professor G. A. German Dr G. M. Galvin.

2. Dr P. J. Shannon as deputy member to Dr G. M. Galvin on the Fremantle Hospital Board for a period of three years from 1 August 1989.

BRUCE K. ARMSTRONG, Commissioner of Health.

HOSPITALS ACT 1927

Health Department of WA, Perth, 25 July 1989.

RP 1.9, Exco No. 1730.

HIS Excellency the Lieutenant-Governor and Administrator in Executive Council has appointed under the provisions of the Hospitals Act 1927-

1. the following persons as members of the Royal Perth Hospital Board for a period of three years from 1 August 1989.

Professor M. Liveris (Chairman)

- Mr P. A. Deschamp
- Ms L. Byrski
- Ms S-A. Macknay
- Dr E. J. Harman
- Mr J. E. Dolin
- Dr S. A. G. Lungley
- Mr W. A. Thornton
- Professor R. M. C. Lourens
- Mr A. I. Low.
- 2. Professor G. A. German as deputy member to Professor R. M. C. Lourens, and

Dr E. G. Stewart-Wynne as deputy member to Mr A. I. Low

on the Royal Perth Hospital Board for a period of three years from 1 August 1989.

BRUCE K. ARMSTRONG, Commissioner of Health.

CHIROPRACTORS ACT 1964

Health Department of WA, Perth, 11 July 1989.

1236/87 Exco No. 1587.

HIS Excellency the Lieutenant-Governor and Administrator in Executive Council has appointed, under the provisions of the Chiropractors Act 1964—

- 1. The following persons as members of the Chiropractors Registration Board for the period ending 20 July 1992.
 - Mr J. M. Walters (Chairman)
 - Mr R. C. Scott
 - Mr B. J. Rose
 - Mr H. P. van de Velde
 - Mr K. J. Spencer.
- 2. The following persons as deputy members of the Chiropractors Registration Board for the period ending 20 July 1992.
 - Mr B. Grant as deputy member to Mr R. C. Scott.
 - Mr M. R. McKibbin as deputy member to Mr B. J. Rose.

Mr G. Papaphotis as deputy member to Mr H. P. van de Velde.

Ms L. Y. A. Hunt as deputy member to Mr K. J. Spencer.

BRUCE K. ARMSTRONG, Commissioner of Health.

RADIATION SAFETY ACT 1975

Health Department of WA, Perth, 18 July 1989.

1618/87.

THE appointment of Mr Ivan George Fetwadjieff and Ms Hazel Upton as authorised officers, under the provision of section 4 (1) of the Radiation Safety Act 1975, is approved.

P. PSAILA SAVONA, for Executive Director, Public Health and Scientific

Support Services.

[28 July 1989

HEALTH ACT 1911 ROTTNEST ISLAND AUTHORITY ACT 1987 EATING HOUSES (ROTTNEST ISLAND) ORDER 1989

MADE by His Excellency the Lieutenant-Governor and Administrator in Executive Council under section 161 of the Health Act 1911.

It is declared that Division 3 of Part V of the Health Act 1911 (relating to the control of eating houses) shall operate in the health district of Rottnest Island Reserve as described in section 4 of the Rottnest Island Authority Act 1987.

By His Excellency's Command,

G. PEARCE, Clerk of the Council.

INQUIRY AGENTS LICENSING ACT 1954

Application for Licence in the First Instance

To the Court of Petty Sessions at Midland: I, STEPHEN GEORGE WEEKS of 5691 West Swan Road, West Swan, occupation Auctioneer and Valuer, having attained the age of twenty-one years, hereby apply on my own behalf for a licence under the abovementioned Act. The principal place of business will be at 5691 West Swan Road. Dated the 18th day of July 1989.

S. G. WEEKS, Signature of Applicant.

Appointment of Hearing

I hereby appoint the 25th day of August 1989 at 10 o'clock in the forenoon as the time for the hearing of the foregoing application at the Court of Petty Sessions at Midland. Dated the 18th day of July 1989.

M. J. BAKER, Clerk of Petty Sessions.

Objection to the granting of the application may be served on the applicant and the Clerk of Petty Sessions at any time prior to seven days before the date appointed for the hearing.

INQUIRY AGENTS LICENSING ACT 1954

Application for Licence in the First Instance

To the Court of Petty Sessions at Midland:

I, GARY JACK McNAMARA of 5 Exeldia Place, Belmont, occupation Inquiry Agent, having attained the age of twenty-one years, hereby apply on my own behalf for a licence under the abovementioned Act. The principal place of business will be at 15 Park Lane, Bassendean.

Dated the 20th day of July 1989.

G. McNAMARA, Signature of Applicant.

Appointment of Hearing

I hereby appoint the 25th day of August 1989 at 9.00 o'clock in the forenoon as the time for the hearing of the foregoing application at the Court of Petty Sessions at Midland

Dated the 20th day of July 1989.

M. J. BAKER, Clerk of Petty Sessions.

Objection to the granting of the application may be served on the applicant and the Clerk of Petty Sessions at any time prior to seven days before the date appointed for the hearing

ROAD TRAFFIC ACT 1974

I, IAN FREDERICK TAYLOR, being the Minister for the Crown for the time being administering the Road Traffic Act 1974, acting pursuant to the powers conferred by section 83 (1) of that Act, hereby approve the suspension of regu-lations made under such Act on the carriageways mentioned hereunder, within the City of Perth and nominated for the purpose of a Triathlon by members/entrants of the Perth Superdrome on 20 August 1989, between the hours of 9.15 am-9.45 am.

Racing to be strictly confined to Brockway Road, Underwood Avenue, Stephenson Road, McGilvray Road. Dated at Perth 17 July 1989.

> IAN TAYLOR. Minister for Police.

ROAD TRAFFIC ACT 1974

I, ROBERT JOHN PEARCE, being the Acting Minister for the Crown for the time being administering the Road Traffic Act 1974, acting pursuant to the powers conferred by section 83 (1) of that Act, hereby approve the suspension of regu-lations made under such Act on the carriageways mentioned hereunder, within the Shire of Collie and nominated for the purpose of a cycle race by members/entrants of the Collie Cycle Club on 12 August 1989, between the hours of 12.30 pm-4.30 pm.

Racing to be strictly confined to Patterson Street, Prinsep Street, Collie to Donnybrook Highway. Dated at Perth 14 July 1989.

R. PEARCE. Acting Minister for Police.

ROAD TRAFFIC ACT 1974

I, IAN FREDERICK TAYLOR, being the Minister for the Crown for the time being administering the Road Traffic Act 1974, acting pursuant to the powers conferred by section 83 (1) of that Act, and the consent of the local auth-ority/authorities having been obtained and nominated for the purpose of the People's Marathon and Half Marathon by members/entrants of the W.A. Marathon Club on 6 August 1989 between the hours of 8.00 am and 1.00 pm, do hereby approve the temporary suspension of regulations made under such Act on the carriageways mentioned hereunder.

Racing to be confined to Labouchere Road, Mends Street, The South Perth Esplanade, Mill Point Road, Narrows Bridge, Riverside Drive, Mounts Bay Road, Hackett Drive, The Avenue, Birdwood Parade, Jutland Parade, Victoria Avenue, Bay View Terrace, Stirling Highway, Andrews Road, Riverside Road, Preston Point Road, Point Walter Road, Honour Avenue, Burke Drive, Melville Beach Road, Dee Beach May and Road Kintaji Road May empan Road Dee Road, McLeod Road, Kintail Road, MacLennan Road, Dunvegan Road, Canning Beach Road, Canning Bridge, Como Cycle Way, Melville Parade, Richardson Road.

Dated at Perth 21 July 1989.

IAN TAYLOR, Minister for Police.

ROAD TRAFFIC ACT 1974

I, IAN FREDERICK TAYLOR, being the Minister for the Crown for the time being administering the Road Traffic Act 1974, acting pursuant to the powers conferred by section 83 (1) of that Act, and the consent of the local authorities having been obtained and nominated for the purpose of a cycle race by members/entrants of the West Coast Veterans Bicycle Club on 30 July 1989, between the hours of 0900 and 1300 hours, do hereby approve the temporary suspension of regulations made under such Act on the carriageways mentioned hereunder.

Racing to be confined to Great Eastern Highway, York Road, York-Northam Road.

Dated at Perth 17 July 1989.

IAN TAYLOR, Minister for Police.

ROAD TRAFFIC ACT 1974

I, ROBERT JOHN PEARCE, being the Acting Minister for the Crown for the time being administering the Road Traffic Act 1974, acting pursuant to the powers conferred by section 83 (1) of that Act, hereby approve the suspension of regulations made under such Act on the carriageways mentioned hereunder, within the City of Armadale and nominated for the purpose of cycle championships by members/entrants of the Western Australian Cycling Federation (Inc.) on 6 August 1989, between the hours of 0900-1500.

Racing to be strictly confined to Heath Road, Chevin Street, Coventry Street, Urch Street, Peet Road, Raeburn Road.

Dated at Perth 14 July 1989.

R. PEARCE, Acting Minister for Police.

ROAD TRAFFIC ACT 1974

I, IAN FREDERICK TAYLOR, being the Minister for the Crown for the time being administering the Road Traffic Act 1974, acting pursuant to the powers conferred by section 83 (1) of that Act, and the consent of the local authority/authorities having been obtained and nominated for the purpose of a relay race by members/entrants of the Scout Association of Australia on 22 July 1989 between the hours of 1.30 pm and 3.00 pm, do hereby approve the temporary suspension of regulations made under such Act on the carriageways mentioned hereunder.

Racing to be strictly confined to Lovekin Drive, Forrest Drive, May Drive, Kings Park.

Dated at Perth 21 July 1989.

IAN TAYLOR, Minister for Police.

ROAD TRAFFIC ACT 1974

I, ROBERT JOHN PEARCE, being the Acting Minister for the Crown for the time being administering the Road Traffic Act 1974, acting pursuant to the powers conferred by section 83 (1) of that Act, hereby approve the suspension of regulations made under such Act on the carriageways mentioned hereunder, within the Shire of Roebourne and nominated for the purpose of cycle races by members/entrants of the Karratha Cycling Club on 5, 6, 13 and 20 August 1989, between the hours of 0730 and 1630.

Racing to be strictly confined to Dampier Road, Central Avenue, Church Road, The Esplanade, Burrup Peninsula Road, Dampier, Searipple Road, Mystery Road, Maitland Road, Millstream Road, Balmoral Road, Warambie Road, Karratha.

Dated at Perth 14 July 1989.

R. PEARCE, Acting Minister for Police.

ROAD TRAFFIC ACT 1974

I, ROBERT JOHN PEARCE, being the Acting Minister for the Crown for the time being administering the Road Traffic Act 1974, acting pursuant to the powers conferred by section 83 (1) of that Act, hereby approve the suspension of regulations made under such Act on the carriageways mentioned hereunder, within the City of Canning and nominated for the purpose of cycle races by members/entrants of the West Australian Veteran Cycling Association Inc. on 6 August and 10 September 1989, between the hours of 0830-1030.

Racing to be strictly confined to Baile Road, Bannister Road.

Dated at Perth 14 July 1989.

R. PEARCE, Acting Minister for Police.

ROAD TRAFFIC ACT 1974

I, ROBERT JOHN PEARCE, being the Acting Minister for the Crown for the time being administering the Road Traffic Act 1974, acting pursuant to the powers conferred by section 83 (1) of that Act, hereby approve the suspension of regulations made under such Act on the carriageways mentioned hereunder, within the Shire of Chittering and nominated for the purpose of cycle races by members/entrants of the Midland Cycle Club on 6 and 20 August 1989, between the hours of 10.00 am-3.00 pm.

Racing to be strictly confined to Lower Chittering Road, Chittering Valley Road.

Dated at Perth 14 July 1989.

R. PEARCE, Acting Minister for Police.

ROAD TRAFFIC ACT 1974

I, ROBERT JOHN PEARCE, being the Acting Minister for the Crown for the time being administering the Road Traffic Act 1974, acting pursuant to the powers conferred by section 83 (1) of that Act, hereby approve the suspension of regulations made under such Act on the carriageways mentioned hereunder, within the City of Wanneroo and nominated for the purpose of cycle races by members/entrants of the Northern Districts Cycle Club on 13 and 20 August 1989, between the hours of 9.00 am-11.00 am.

Racing to be strictly confined to Hunt Street and Montgomery Way, Irvine Drive.

Dated at Perth 14 July 1989.

R. PEARCE, Acting Minister for Police.

ROAD TRAFFIC ACT 1974

I, ROBERT JOHN PEARCE, being the Acting Minister for the Crown for the time being administering the Road Traffic Act 1974, acting pursuant to the powers conferred by section 83 (1) of that Act, hereby approve the suspension of regulations made under such Act on the carriageways mentioned hereunder, within the City of Perth and nominated for the purpose of The City to Surf Fun Run 1989 by members/entrants of the Activ Foundation Incorporated on 27 August 1989, between the hours of 8.00 am-12 noon.

Racing to be strictly confined to St. George's Terrace, Malcolm Street, Kings Park Road, Bagot Road, Railway Road, Hay Street, Underwood Avenue, Perry Lakes Drive, Oceanic Drive.

Dated at Perth 14 July 1989.

R. PEARCE, Acting Minister for Police.

A70081-2

ROAD TRAFFIC ACT 1974

I, ROBERT JOHN PEARCE, being the Acting Minister for the Crown for the time being administering the Road Traffic Act 1974, acting pursuant to the powers conferred by section 83 (1) of that Act, hereby approve the suspension of regulations made under such Act on the carriageways mentioned hereunder, within the Shire of Kalamunda and nominated for the purpose of cycle races by members/entrants of the Southern Districts Cycling Club on 13 and 20 August 1989, between the hours of 9.00 am-11.00 am.

Racing to be strictly confined to Repatriation Road, Pickering Brook Road, Bracken Road, Forrest Road.

Dated at Perth 14 July 1989.

R. PEARCE, Acting Minister for Police.

ROAD TRAFFIC ACT 1974

I, ROBERT JOHN PEARCE, being the Acting Minister for the Crown for the time being administering the Road Traffic Act 1974. acting pursuant to the powers conferred by section 83 (1) of that Act, hereby approve the suspension of regulations made under such Act on the carriageways mentioned hereunder, within the Shire of Chittering and nominated for the purpose of a cycling championship by members/entrants of the W.A. Masters Cycling Council of W.A. on 5 August 1989, between the hours of 9.00 am-5.00 pm.

Racing to be strictly confined to Chittering Road, Lower Chittering Road.

Dated at Perth 14 July 1989.

R. PEARCE, Acting Minister for Police.

ROAD TRAFFIC ACT 1974

I, ROBERT JOHN PEARCE, being the Acting Minister for the Crown for the time being administering the Road Traffic Act 1974, acting pursuant to the powers conferred by section 83 (1) of that Act, hereby approve the suspension of regulations made under such Act on the carriageways mentioned hereunder, within the City of Stirling and nominated for the purpose of the State 30K Road Walks Championships by members/entrants of the Athletic Association of W.A. on 6 August 1989, between the hours of 8.00 am-12 noon.

Racing to be strictly confined to Walters Drive, Gould Street, Hasler Road, Teakle Place.

Dated at Perth 14 July 1989.

R. PEARCE, Acting Minister for Police.

ROAD TRAFFIC ACT 1974

ROAD TRAFFIC (INFRINGEMENTS) AMENDMENT REGULATIONS (No. 2) 1989 MADE by His Excellency the Lieutenant-Governor and Administrator in Executive Council.

Citation

1. These regulations may be cited as the Road Traffic (Infringements) Amendment Regulations (No. 2) 1989.

First Schedule amended

2. The First Schedule to the *Road Traffic (Infringements) Regulations 1975** is amended in item 57 by deleting "50" and substituting the following—

" 100

[*Reprinted in the Gazette of 11 February 1981 at pp. 589-604. For amendments to 22 June 1989 see pp. 349-50 of 1988 Index to Legislation of Western Australia.]

By His Excellency's Command, D. G. BLIGHT, Clerk of the Council.

FISHERIES ACT 1905

Part IIIB—Processing Licence

FD 267/89.

THE Public is hereby notified that I have issued a permit to N. Manstead of Esperance, to establish a processing establishment to process fish in pursuance of the provisions of section 35C of the Fisheries Act 1905 at 5 Kent Place, Esperance, subject to the following conditions.

That the processing establishment-

- 1. Shall comply with the requirements of the Fisheries Act 1905, and all Regulations, Orders in Council, and Notices and Ministerial Directions issued thereunder.
- 2. Shall not be used for processing western rock lobsters, prawns, scallops, abalone, tuna or salmon.
- 3. Shall comply with the requirements of the Health Act 1911.
- 4. Shall comply with the requirements of any town planning scheme or interim development order gazetted under the provisions of the Town Planning and Development Act 1928 or the Metropolitan Region Town Planning Scheme Act 1959.
- 5. Shall be registered as an export establishment pursuant to the provisions of the Parliament of the Commonwealth Export Control Act 1982, and Orders made thereunder, more specifically the Prescribed Goods (General) Orders and the Fish Orders, should it be used to process fish for export.
- 6. Shall not be used for the processing of marron (*Cherax tenuimanus*) unless a licence is held under section 39C of the Fisheries Act 1905.

In accordance with the provisions of section 35K, any person aggrieved by this decision may, within fourteen days after publication of this Notice, appeal against the decision or order by serving on the Minister for Fisheries a statement in writing on the grounds of their appeal.

> B. K. BOWEN, Director of Fisheries.

FISHERIES ACT 1905

Part IIIB—Processing Licence

FD 650/85.

THE Public is hereby notified that I have issued a permit to S. G. Goddard and R. J. Collier of Busselton, to establish a processing establishment to process fish in pursuance of the provisions of Section 35C of the Fisheries Act 1905 at Shop 44 Fig Tree Lane, Busselton, subject to the following conditions.

That the processing establishment-

- 1. Shall comply with the requirements of the Fisheries Act 1905, and all regulations, Orders in Council, and Notices and Ministerial Directions issued thereunder.
- 2. Shall not be used for processing rock lobsters.
- 3. Shall comply with the requirements of the Health Act 1911.
- 4. Shall comply with the requirements of any town planning scheme or interim development order gazetted under the provisions of the Town Planning and Development Act 1928, or the Metropolitan Region Town Planning Scheme Act 1959.

- 5. Shall be registered as an export establishment pur-suant to the provisions of the Parliament of the Commonwealth Export Control Act 1982, and Orders made thereunder, more specifically the Prescribed Goods (General) Orders and the Fish Orders, should it be used to process fish for export.
- 6. Shall not be used for the processing of marron (Cherax tenuimanus) unless a licence is held under section 39C of the Fisheries Act 1905.

In accordance with the provisions of section 35K, any person aggrieved by this decision may, within fourteen days after publication of this Notice, appeal against the decision or order by serving on the Minister for Fisheries a statement in writing on the grounds of their appeal.

> B. K. BOWEN, Director of Fisheries.

LAND ACT 1933

Notice to Remove Unauthorised Structures from Public Land pursuant to Section 164A

To: James Bernard Kelly, Care of Post Office, Derby 6728.

WHEREAS you are a person in apparent occupation and/or control of structures, namely a two-storey dwelling and one shed which are on public land in the vicinity of Mt. Hann And whereas the said structures are on the said public land without lawful authority. Now therefore I hereby give you notice, under section 164A of the Land Act 1933, directing that the said structures be removed together with their contents. And you are hereby informed that in the event of your failing to comply with this notice within three months after service thereof it is my intention to seek a court order under subsection (6) of the said section 164A authorising me to cause or authorise the said structures to be removed together with the contents thereof. In any proceedings for such an order the court may make such order as to the costs of and incidental to the proceedings as the court thinks fit and an order so made is not subject to appeal.

> KAY HALLAHAN. Minister for Lands.

Dated the 28th day of July 1989.

CORRIGENDUM

LOCAL GOVERNMENT ACT 1960

Department of Land Administration, Perth, 26 July 1989.

Land Administration File 620/988.

IN the notice appearing in the *Government Gazette* dated July 14, 1989, page 2157, under the heading Cockburn, part (a) line 2, read "page 25" in lieu of "page 125".

N. J. SMYTH, Executive Director.

LAND ACT 1933

Reserves

Department of Land Administration,

HIS Excellency the Governor in Executive Council has been pleased to set apart as Public Reserves the land described below for the purpose therein set forth.

File No. 1903/989.

BODDINGTON-No. 41045 (1.3778 hectares) (Housing) Lot No. 165 (formerly portion of Williams Location 8016 and being Lot 46 on Plan 5990), Diagram 89053, Public Plan Boddington Townsite 10.11, 1:2 000 (Forrest Street)

File No. 1661/86.

CANNING-No. 40134 (1.7360 hectares) (Public Recreation) Location No. 3583 (formerly portion of Canning Location 17 and being Lot 472 the subject of Diagram 70045) Public Plan Perth 1:2 000 19.11 and 19.12 (Forest Lake Drive, Thornlie)

File No. 1836/988.

AVON-No. 41032 (3905 square metres) (Public Rec-reation) Location No. 28972 (formerly portion of each of Avon Locations 27023 and 28402 and being Lot 36 on Plan 16416) Public Plan Clackline Regional 3.2 1:10 000 (Benrua Road)

File No. 2288/988.

CANNING-No. 41040 (2.6088 hectares) (Public Recreation) Location No. 3668 (formerly portion of Canning Location 17 and being Lot 100 on Plan 16495) Public Plan Perth 19.11, 19.12 1:2 000 (Dampier Court)

File No. 3306/988

MURRAY—No. 41038 (1.3191 hectares) (Public Rec-reation) Location Nos. 1858, 1859 and 1860 (formerly portion of Murray Location 5 and being Lots 2.4 and 92 on Plan 16268) Public Plan Mandurah 3.36 1:2 000, 1.8 1:10 000 (Old Coast Road)

File No. 3535/988.

JANDAKOT AGRICULTURAL AREA-No. 41039 (3.0842 hectares) (Public Recreation) Lot Nos. 604 and 605 (formerly portions of Jandakot Agricultural Area Lot 142 and being Lots 120 and 121 on Plan 16600) Public Plan Perth 12.08, 13.08 1:2000 (Wineberry Loop, Bolderwood Drive.)

File No. 3524/988.

SWAN-No. 41030 (3003 square metres) (Drainage) Location No. 11211 (formerly portion of each of Swan Lo-cations 1687 and 1688 and being Lot 215 on Plan 16667) Public Plan Swan 3.1 1:10 000 (Benmuni Road)

File No. 3233/908V5.

BUNBURY-No. 41046 (10.4008 hectares) (Use and Re-quirements of the City of Bunbury) Lot No. 714, Diagram 89163, Public Plan Bunbury Regional 1.6 1:10 000 (Bussell Highway)

File No. 2988/989.

KALGOORLIE-No. 41050 (1.0706 hectares) (Water Supply) Lot No. 4830, Original Plan 17065, Public Plan Kalgoorlie-Boulder 28.37, 28.38 1:2 000 6.8 1:10 000 (Bourke Street)

File No. 1631/988.

KALGOORLIE—No. 41031 (9.7115 hectares) (Equestrian Centre) Lot No. 4347, Original Plan 17065, Public Plan Kalgoorlie-Boulder 28.37, 28.38, 1:2 000 and Regional 6.8 1:10 000.

> N. J. SMYTH, Executive Director.

AMENDMENT OF RESERVES

Department of Land Administration,

Perth, 28 July 1989.

HIS Excellency the Lieutenant-Governor and Administrator in Executive Council has been pleased to approve, under section 37 of the Land Act 1933 of the amendment of the following Reserves

File No. 3051/883 V7-No. 670 (Bunbury Lots 438, ptn. 439, 640 and 641) "Endowment for the Town of Bunbury Lots 438, ptn. exclude that portion now comprised in Bunbury Lot 714 as surveyed and delineated on Diagram 89163 and of its area being reduced to 489,7120 hectares. (Plan Bunbury Regional 1.6 1:10 000 (Bussell Highway).)

File No. 3051/883 V7-No. 670 (Bunbury Lots 438, ptn. 439, 640 and 641) "Endowment for the Town of Bunbury" to exclude that portion now comprised in Bunbury Lot 714 as surveyed and delineated on Diagram 89163 and of its area being reduced to 489.7120 hectares. (Plan Bunbury Regional 1.6 1:10 000 (Bussell Highway).)

File No. 3233/08 V5—No. 16044 (Wellington Locations 3063, 4174 and 4175) "Rifle Range" to exclude that portion now comprised in Bunbury Lot 714 as surveyed and delineated on Diagram 89163 and of its area being reduced to 142.1125 hectares accordingly. (Plan Bunbury Regional 1.6 1:10 000 (Bussell Highway).)

File No. 3450/09-No. 22726 (Kalgoorlie Townsite) "Public Utility" to comprise Lot 2971 as delineated on Original Plan 17065 and of its area being reduced to 7.6205 hectares accordingly. (Plan Kalgoorlie-Boulder 28.37 hectares accord (Bourke Street).)

File No. 858/73—No. 32809 (Kalgoorlie Townsite) "Recreation" to comprise Lot 4828 as delineated on Original Plan 17065 (in lieu of Lot 3595) and of its area being reduced to 7.8505 hectares accordingly. (Plan Kalgoorlie-Boulder 28.37, 28.38 1:2 000 (Marshall Street).)

File No. 3412/968—No. 30253 (Kelmscott Lots 213 and 216) "Public Recreation" to include Lot 245 (formerly portion of Kelmscott Suburban Area Lot 54 and being Lot 34 on Diagram 32652) and of its area being increased to 3 998 square metres. (Plan Perth 23.05, 24.05 1:2 000.)

File No. 2633/972—No. 33756 (Tincurrin Lot 21) "Railway Purposes" to include Tincurrin Lot 22 as surveyed and shown on Land Administration Diagram 87520 and of its area being increased to 3.4999 hectares accordingly. (Plan Tincurrin Townsite.)

Fincurrin Townsite.) File No. 6187/923—No. 18442 (Tincurrin Lot 18) "Recreation" to exclude that portion now comprised in Tincurrin Lot 22 as surveyed and shown on Land Administration Diagram 87520 and of its area being reduced to 2.9120 hectares accordingly. (Plan Tincurrin Townsite.) File No. 999/42—No. 22386 (Boddington Townsite) "Hospital" to comprise Lot 164 (in lieu of Williams Location 13856) as delineated on Diagram 89053 and of its area being increased to 1.6318 hectares accordingly. (Plan Boddington Townsite 10 11, 1:2 000 (Hotham Avenue).)

Townsite 10.11, 1:2 000 (Hotham Avenue).)

N. J. SMYTH, Executive Director.

CHANGE OF PURPOSE OF RESERVES

Department of Land Administration, Perth, 28 July 1989.

HIS Excellency the Lieutenant-Governor and Administrator in Executive Council has been pleased to approve, under section 37 of the Land Act 1933, of the purpose of the following Reserves-

File No. 2756/62—No. 26840 (Avon Location 28162) being changed from "Quarry Site" to "Rubbish Disposal". (Plan Northam SE, SW 1:25 000, Northam 19.19 1:2 000.)

File No. 3975/69—No. 32563 (Canning Location 2435) being changed from "Recreation" to "Conservation". (Plan Perth 1:2 000 14.14 (Karel Avenue).)

File No. 1019/36—No. 26421 (Boulder Lot 2584) being changed from "Government Requirements (Mines Depart-ment) to "Use and Requirements of the Western Australian Mint". (Plan Kalgoorlie-Boulder 1:2 000 30.35 (Lane Street).)

File No. 999/42—No. 22386 (Boddington Lot 164) being changed from "Hospital" to "Hospital and Allied Purposes". (Plan Boddington Townsite 10.11, 1:2 000 (Hotham Avenue).)

> N. J. SMYTH, Executive Director.

CANCELLATION OF RESERVES

Department of Land Administration, Perth, 28 July 1989.

HIS Excellency the Lieutenant-Governor and Administrator in Executive Council has been pleased to approve, under section 37 of the Land Act 1933 of the cancellation of the following Reserves

File No. 2594/37-No. 22162 (Kalgoorlie Lot 3280) "Railway Water Supply". (Plan Kalgoorlie-Boulder 1:2 000 28.37 (Bourke Street).)

File No. 2710/970—No. 1709 (Jandakot Agricultural Area Lots 187 and 560) "Municipal Depot and Nursery". (Plan Perth 15.12 1:2 000 (Beasley Road).)

N. J. SMYTH. Executive Director

L. & S. 2929/982.

Public Works Act 1902; Local Government Act 1960 NOTICE OF INTENTION TO TAKE OR RESUME LAND

THE Minister for Works hereby gives notice, in accordance with the provisions of section 17 (2) of the Public Works Act 1902, that it is intended to compulsorily acquire on behalf of the Shire of Greenough under section 17 (1) of that Act, the several pieces or parcels of land described in the schedule hereto for Road Purposes, and that the said pieces or parcels of land are marked off on Department of Land Administration Original Plan 16222 copies of which may be inspected at the Office of the Minister for Lands, Perth, and at the office of the Shire of Greenough.

SCHEDULE

No	Owner or Reputed Owner	Occupier or Reputed Occupier	Description	Area (approx.)
1.	Kuniharu Numazaki	Andrew Royce	Portion of Victoria Location 105 being ten undivided one thousand three hundred and seventy fifth shares being the land comprised in Certificate of Title Volume 1579 Folio 215	
2.	Tadakazu Usami	Andrew Royce	Portion of Victoria Location 105 being ten undivided one thousand three hundred and seventy fifth shares being the land comprised in Certificate of Title Volume 1579 Folio 216	
3.	Yutaka Tomita and Naoko Tomita	Andrew Royce	Portion of Victoria Location 105 being ten undivided one thousand three hundred and seventy fifth shares being the land comprised in Certificate of Title Volume 1590 Folio 047	
4.	Tamako Kida	Andrew Royce	Portion of Victoria Location 105 being ten undivided one thousand three hundred and seventy fifth shares being the land comprised in Certificate of Title Volume 1590 Folio 048	
5.	Reiko Takahashi	Andrew Royce	Portion of Victoria Location 105 being	2.2340 hec- tares
6.	Tomiko Takayama	Andrew Royce	Portion of Victoria Location 105 being ten undivided one thousand three hundred and seventy fifth shares being the land comprised in Certificate of Title Volume 1592 Folio 768	2.2340 hec- tares

No.	Owner or Reputed Owner	Occupier or Reputed Occupier	Description	Area (approx.)
7.	Katsuko and Fumiko Fujimoto	Andrew Royce	Portion of Victoria Location 105 being ten undivided one thousand three hundred and seventy fifth shares being the land comprised in Certificate of Title Volume 1592 Folio 769	
3.	Michicko Akaboshi	Andrew Royce	Portion of Victoria Location 105 being ten undivided one thousand three hundred and seventy fifth shares being the land comprised in Certificate of Title Volume 1599 Folio 571	
).	Tsuruko Okado	Andrew Royce	Portion of Victoria Location 105 being ten undivided one thousand three hundred and seventy fifth shares being the land comprised in Certificate of Title Volume 1599 Folio 566	
0.	Kanji Shimada	Andrew Royce	Portion of Victoria Location 105 being ten undivided one thousand three hundred and seventy fifth shares being the land comprised in Certificate of Title Volume 1599 Folio 567	
1.	Jitsuo Taguchi and Fumiyo Maemor	Andrew Royce	Portion of Victoria Location 105 being ten undivided one thousand three hundred and seventy fifth shares being the land comprised in Certificate of Title Volume 1599 Folio 568	
.2.	Miyoshi Yamauchi	Andrew Royce	Portion of Victoria Location 105 being ten undivided one thousand three hundred and seventy fifth shares being the land comprised in Certificate of Title Volume 1599 Folio 569	tares
13.	Seiji Nishizaki	Andrew Royce	Portion of Victoria Location 105 being ten undivided one thousand three hundred and seventy fifth shares being the land comprised in Certificate of Title Volume 1623 Folio 362	
.4.	Seiji Nishizaki	Andrew Royce	Portion of Victoria Location 105 being ten undivided one thousand three hundred and seventy fifth shares being the land comprised in Certificate of Title Volume 1623 Folio 363	
5.	Yuko Wakaki	Andrew Royce	Portion of Victoria Location 105 being ten undivided one thousand three hundred and seventy fifth shares being the land comprised in Certificate of Title Volume 1623 Folio 364	
.6.	Ikuhiro Onoue	Andrew Royce	Portion of Victoria Location 105 being ten undivided one thousand three hundred and seventy fifth shares being the land comprised in Certificate of Title Volume 1623 Folio 365	
7.	Takatsuna Yamamoto	Andrew Royce	Portion of Victoria Location 105 being ten undivided one thousand three hundred and seventy fifth shares being the land comprised in Certificate of	
8.	Shigeru Kawasaki	Andrew Royce	Title Volume 1623 Folio 366 Portion of Victoria Location 105 being ten undivided one thousand three hundred and seventy fifth shares being the land comprised in Certificate of Title Volume 1623 Folio 367	
19.	Masahiro Yuasa	Andrew Royce	Portion of Victoria Location 105 being ten undivided one thousand three hundred and seventy fifth shares being the land comprised in Certificate of	
20.	Satsuki Yamamoto	Andrew Royce	Title Volume 1623 Folio 368 Portion of Victoria Location 105 being ten undivided one thousand three hundred and seventy fifth shares being the land comprised in Certificate of Title Volume 1622 Folio 269	
21.	Kanji Shimada	Andrew Royce	Title Volume 1623 Folio 369 Portion of Victoria Location 105 being ten undivided one thousand three hundred and seventy fifth shares being the land comprised in Certificate of Title Volume 1654 Folio 161	
22.	Yoshiharu Fujinami	Andrew Royce	Title Volume 1654 Folio 161 Portion of Victoria Location 105 being ten undivided one thousand three hundred and seventy fifth shares being the land comprised in Certificate of Title Volume 1654 Folio 162	tares
23.	Toshio Arakawa	Andrew Royce	Portion of Victoria Location 105 being ten undivided one thousand three hundred and seventy fifth shares being the land comprised in Certificate of Title Volume 1654 Folio 163	tares

No.	Owner or Reputed Owner	Occupier or Reputed Occupier	Description	Area (approx.)
24.	Yosuke Oka	Andrew Royce	Portion of Victoria Location 105 being ten undivided one thousand three hundred and seventy fifth shares being the land comprised in Certificate of Title Volume 1654 Folio 164	
25.	Hitoshi Suzuki	Andrew Royce	Portion of Victoria Location 105 being ten undivided one thousand three hundred and seventy fifth shares being the land comprised in Certificate of Title Volume 1654 Folio 165	2.2340 hec tares
26.	Fumiko Yoshida	Andrew Royce	Portion of Victoria Location 105 being ten undivided one thousand three hundred and seventy fifth shares being the land comprised in Certificate of Title Volume 1654 Folio 166	2.2340 hec tares
27.	Kioko Ozeki	Andrew Royce	Portion of Victoria Location 105 being ten undivided one thousand three hundred and seventy fifth shares being the land comprised in Certificate of Title Volume 1654 Folio 167	2.2340 hec tares
28.	Katsumi Tabata	Andrew Royce	Portion of Victoria Location 105 being ten undivided one thousand three hundred and seventy fifth shares being the land comprised in Certificate of Title Volume 1654 Folio 168	
29.	Noboru Fujimura	Andrew Royce	Portion of Victoria Location 105 being ten undivided one thousand three hundred and seventy fifth shares being the land comprised in Certificate of Title Volume 1654 Folio 169	tares
30.	Masa Kaneko	Andrew Royce	Portion of Victoria Location 105 being ten undivided one thousand three hundred and seventy fifth shares being the land comprised in Certificate of Title Volume 1654 Folio 170	
31.	Hideko Kimura	Andrew Royce	Portion of Victoria Location 105 being ten undivided one thousand three hundred and seventy fifth shares being the land comprised in Certificate of Title Volume 1654 Folio 171	
32.	Shuichi Araki	Andrew Royce	Portion of Victoria Location 105 being ten undivided one thousand three hundred and seventy fifth shares being the land comprised in Certificate of	
33.	Tatsumi Kuwasaki	Andrew Royce	Title Volume 1576 Folio 609 Portion of Victoria Location 105 being ten undivided one thousand three hundred and seventy fifth shares being the land comprised in Certificate of	
34.	Mutsuko Namibe	Andrew Royce	Title Volume 1576 Folio 610 Portion of Victoria Location 105 being ten undivided one thousand three hundred and seventy fifth shares being the land comprised in Certificate of	
35.	Hiromi Hirasawa	Andrew Royce	Title Volume 1576 Folio 611 Portion of Victoria Location 105 being ten undivided one thousand three hundred and seventy fifth shares being the land comprised in Certificate of	2.2340 hec- tares
36.	Junji Sugio	Andrew Royce	Title Volume 1576 Folio 612 Portion of Victoria Location 105 being ten undivided one thousand three hundred and seventy fifth shares being the land comprised in Certificate of	
37.	Kazou Aoki	Andrew Royce	Title Volume 1576 Folio 613 Portion of Victoria Location 105 being ten undivided one thousand three hundred and seventy fifth shares being the land comprised in Certificate of	2.2340 hec tares
38.	Fumiko Ochiai	Andrew Royce	Title Volume 1576 Folio 614 Portion of Victoria Location 105 being ten undivided one thousand three hundred and seventy fifth shares being the land comprised in Certificate of	2.2340 hec- tares
39.	Meiko Torigoe	Andrew Royce	Title Volume 1573 Folio 088 Portion of Victoria Location 105 being ten undivided one thousand three hundred and seventy fifth shares being the land comprised in Certificate of	2.2340 hec- tares
40.	Tadashi Yoshimoto	Andrew Royce	Title Volume 1573 Folio 089 Portion of Victoria Location 105 being ten undivided one thousand three hundred and seventy fifth shares being the land comprised in Certificate of Title Volume 1573 Folio 090	2.2340 hec- tares

No	Owner or Reputed Owner	Occupier or Reputed Occupier	Description	Area (approx.)
41.	Hiroyuki Nishizaki	Andrew Royce	Portion of Victoria Location 105 being ten undivided one thousand three hundred and seventy fifth shares being the land comprised in Certificate of Title Volume 1573 Folio 091	
42.	Kazue Okayasu	Andrew Royce	Portion of Victoria Location 105 being ten undivided one thousand three hundred and seventy fifth shares being the land comprised in Certificate of Title Volume 1568 Folio 832	
43.	Mitsunori Sugimoto	Andrew Royce	Portion of Victoria Location 105 being ten undivided one thousand three hundred and seventy fifth shares being the land comprised in Certificate of Title Volume 1568 Folio 833	
14.	Yoshie Machida	Andrew Royce	Portion of Victoria Location 105 being ten undivided one thousand three hundred and seventy fifth shares being the land comprised in Certificate of Title Volume 1568 Folio 834	2.2340 hec- tares
45.	Tomoki Furushima	Andrew Royce	Portion of Victoria Location 105 being ten undivided one thousand three hundred and seventy fifth shares being the land comprised in Certificate of Title Volume 1564 Folio 693	tares
46.	Mitsunori Hamada	Andrew Royce	Portion of Victoria Location 105 being ten undivided one thousand three hundred and seventy fifth shares being the land comprised in Certificate of Title Volume 1564 Folio 694	tares
47.	Keiko Kadonaga	Andrew Royce	Portion of Victoria Location 105 being ten undivided one thousand three hundred and seventy fifth shares being the land comprised in Certificate of Title Volume 1564 Folio 695	tares
48.	Kuzunari Uemura	Andrew Royce	Portion of Victoria Location 105 being ten undivided one thousand three hundred and seventy fifth shares being the land comprised in Certificate of Title Volume 1564 Folio 696	tares
49.	Akira Itoh	Andrew Royce	Portion of Victoria Location 105 being ten undivided one thousand three hundred and seventy fifth shares being the land comprised in Certificate of Title Volume 1564 Folio 697	tares
50.	Takeshi Akata	Andrew Royce	Portion of Victoria Location 105 being ten undivided one thousand three hundred and seventy fifth shares being the land comprised in Certificate of	tares
51.	Tsuyoshi Shiosaki	Andrew Royce	Title Volume 1564 Folio 698 Portion of Victoria Location 105 being ten undivided one thousand three hundred and seventy fifth shares being the land comprised in Certificate of	tares
52.	Rinzo Nishida	Andrew Royce	Title Volume 1561 Folio 941 Portion of Victoria Location 105 being ten undivided one thousand three hundred and seventy fifth shares being the land comprised in Certificate of	tares
53.	Shunroku Tagawa	Andrew Royce	Title Volume 1561 Folio 942 Portion of Victoria Location 105 being ten undivided one thousand three hundred and seventy fifth shares being the land comprised in Certificate of With Victoria 1562 Beilio 040	tares
54.	Hideo Shinmura	Andrew Royce	Title Volume 1561 Folio 943 Portion of Victoria Location 105 being ten undivided one thousand three hundred and seventy fifth shares being the land comprised in Certificate of	tares
55.	Hiroki Matsumoto	Andrew Royce	Title Volume 1555 Folio 698 Portion of Victoria Location 105 being ten undivided one thousand three hundred and seventy fifth shares being the land comprised in Certificate of	e tares ç
56.	Yoshihiro Fuchinoue	Andrew Royce	Title Volume 1544 Folio 501 Portion of Victoria Location 105 being ten undivided one thousand three hundred and seventy fifth shares being the land comprised in Certificate of Title Volume 1519 Folio 096	e tares

Executive Director.

No.	Owner or Reputed Owner	Occupier or Reputed Occupier	Description	Area (approx.)
57.	Tetuo Shime	Andrew Royce	Portion of Victoria Location 105 being ten undivided one thousand three hundred and seventy fifth shares being the land comprised in Certificate of Title Volume 1516 Folio 510	tares
58.	Hitosi Nagano	Andrew Royce	Portion of Victoria Location 105 being ten undivided one thousand three hundred and seventy fifth shares being the land comprised in Certificate of Title Volume 1516 Folio 511	tares
59.	Western Holdings Limited	Andrew Royce	Portion of Victoria Location 105 being ten undivided one thousand three hundred and seventy fifth shares being the land comprised in Certificate of Title Volume 1511 Folio 200	tares

PUBLIC WORKS ACT 1902 Sale of Land

1993/1989.

NOTICE is hereby given that His Excellency the Lieutenant Governor and Administrator has authorised under section 29B (1) (a) (i) of the Public Works Act 1902, the sale by public auction or private contract of the land hereunder described, which was compulsorily taken or resumed under that Act for a public work, namely Beverley-Albany Railway—Additions and Improvements—Railway Barracks at Wagin and has been used for that public work for a period of ten years or more and being no longer required for that work.

Land

Wagin Town Lot 123 being the land remaining in Certificate of Title Volume 1140 Folio 846 as is shown more particularly delineated and coloured green on Plan L.A.,W.A. 492.

Dated this 25th day of July 1989.

N. J. SMYTH, Executive Director, Department of Land Administration.

PUBLIC WORKS ACT 1902 Sale of Land

1874/1989.

NOTICE is hereby given that His Excellency the Lieutenant Governor and Administrator has authorised under section 29 (7) (a) (ii) of the Public Works Act 1902, the sale by public auction or private contract of the land hereunder described, such land being no longer required for the work for which it was acquired.

Land

Morawa Lot 31 being the whole of the land contained in Certificate of Title Volume 1126 Folio 333 as is shown more particularly delineated and coloured green on Plan L.A., W.A. 487.

Dated this 25th day of July 1989.

N. J. SMYTH, Executive Director, Department of Land Administration.

PUBLIC WORKS ACT 1902

Sale of Land

L&PB 679/75.

NOTICE is hereby given that His Excellency the Lieutenant Governor and Administrator has authorised under section 29 (7) (a) (ii) of the Public Works Act 1902, the sale by public auction or private contract of the land hereunder described, such land being no longer required for the work for which it was acquired.

Land

Portion of Victoria Location 317 and being Lot 40 on Diagram 47844 being the whole of the land contained in Certificate of Title Volume 1405 Folio 955 as is shown more particularly delineated and coloured green on Plan L.A.,W.A. 483.

Dated this 25th day of July 1989.

N. J. SMYTH, Executive Director, Department of Land Administration.

CHANGE OF NAME OF LOCALITY

City of South Perth

Department of Land Administration, Perth, 28 July 1989.

File No. 3344/988.

IT is hereby notified for general information of the change of name of the locality of Waterford and Bentley coloured red on miscellaneous Plan 1210 Sheet 20. (Public Plan: Perth 1:2 000 15.18).

> N. J. SMYTH, Executive Director.

CHANGE OF NAME OF STREET

City of Stirling

Department of Land Administration, Perth, 28 July 1989.

File No. 2407/917.

IT is hereby notified for general information that His Excellency the Lieutenant Governor and Administrator has been pleased to approve under section 10 of the Land Act 1933, of the change of name of Street in the City of Stirling as set out in the schedule hereunder.

Schedule

Change of Name of Street—

- (a) Portion of Grindleford Place to Grindleford Drive as shown coloured red on the print at page 558 of Land Administration File 2407/917.
- (b) Portion of Grindleford Place to Sicilia Place as shown coloured yellow on the print at page 559 of the said File.

(Public Plan: Perth 11.32 & 11.33 1:2 000).

N. J. SMYTH, Executive Director.

CHANGE OF NAME OF STREETS

City of Wanneroo

Department of Land Administration, Perth, 28 July 1989.

File No. 1036/71 V2.

IT is hereby notified for general information that His Excellency the Lieutenant Governor and Administrator has been pleased to approve under section 10 of the Land Act 1933, of the change of name of Streets in the City of Wanneroo as set out in the Schedule hereunder.

Schedule

- (a) Pearsall Street to Pearsall Gardens as shown coloured red on the print at page 277 of Land Administration File 1036/71V2.
- (b) Wallcliffe Gardens to Bridgedale Close as shown coloured red on the print at page 281 of the said file.
- (c) Pergoda Place to Pergola Place as shown coloured red on the print at page 287 of the said file.

(Public Plan: Swan 6.03, 7.04, 8.04, 8.05 and 9.04 1:2 000).

N. J. SMYTH, Executive Director.

CHANGE OF NAME OF STREET

Town of Mosman Park

Department of Land Administration, Perth, 28 July 1989.

File No. 1511/984.

IT is hereby notified for general information that His Excellency the Lieutenant Governor and Administrator has been pleased to approve under section 10 of the Land Act 1933, of the change of name of Beagle Street to Beagle Close as shown coloured red on the print at page 11 of Land Administration File No. 1511/984. (Public Plan: Perth 8.17 1:2 000).

> N. J. SMYTH, Executive Director.

CHANGE OF NAME OF STREET

Shire of Bridgetown-Greenbushes

Department of Land Administration, Perth, 28 July 1989.

File No. 991/83.

IT is hereby notified for general information that His Excellency the Lieutenant Governor and Administrator has been pleased to approve under section 10 of the Land Act 1933 of the change of name of street in the Shire of Bridgetown-Greenbushes as set out in the Schedule hereunder.

Schedule

- Change of Name of Street—
 - (a) Portion of Carey Street to Crawford Street as shown coloured red on the print at page 92 of Land Administration File 991/83.
 - (b) Portion of Carey Street to Eedle Terrace as shown coloured yellow on the print at page 92 of the said File.

(Public Plan: Bridgetown Townsite Padbury 1:2000 30.02)

N. J. SMYTH, Executive Director.

CHANGE OF NAME OF STREET

Shire of Capel

Department of Land Administration, Perth, 28 July 1989.

File No. 564/983.

IT is hereby notified for general information that His Excellency the Lieutenant-Governor and Administrator has been pleased to approve under section 10 of the Land Act 1933 of A70081-3 the change of name of Elizabeth Drive to Hampstead Street as shown coloured red on the print at page 43A of Land Administration File No. 564/983. (Public Plan: Bunbury and Environs 1.5 1:10 000)

> N. J. SMYTH, Executive Director.

CHANGE OF NAME OF STREET

Shire of Kulin

Department of Land Administration, Perth, 28 July 1989.

File No. 477/85.

IT is hereby notified for general information that His Excellency the Lieutenant-Governor and Administrator has been pleased to approve under section 10 of the Land Act 1933 of the change of name of streets in the Shire of Kulin as set out in the Schedule hereunder.

Schedule

- (a) Lamont Road to Harvey Road as shown coloured red on the print at page 17 of Land Administration File 477/85.
- (b) Harvey Road to Lamont Road as shown coloured green on the print at page 17 of the Land Administration File of the said file.

(Public Plan: Hurlstone 1:50 000)

N. J. SMYTH, Executive Director.

CHANGE OF NAME OF STREET

Shire of Narrogin

Department of Land Administration, Perth, 28 July 1989.

File No. 2527/985.

IT is hereby notified for general information that His Excellency the Lieutenant-Governor and Administrator has been pleased to approve under section 10 of the Land Act 1933 of the change of name of Locks Road to Kemp Road as shown highlighted yellow on the print at page 1 of Land Administration File No. 2527/985. (Public Plan: Yilliminning SW 1:25 000)

N. J. SMYTH, Executive Director.

CHANGE OF NAME OF STREET

Shire of Narrogin

Department of Land Administration, Perth, 28 July 1989.

File No. 2527/985.

IT is hereby notified for general information that His Excellency the Lieutenant-Governor and Administrator has been pleased to approve under section 10 of the Land Act 1933 of the change of name of Fleay Road to Hyde Road as shown highlighted yellow on the print at page 6 of Land Administration File No. 2527/985. (Public Plan: Highbury NW and SW 1:25 000)

> N. J. SMYTH, Executive Director.

CHANGE OF NAME OF STREET

Shire of Wagin

Department of Land Administration, Perth, 28 July 1989.

File No. 2006/971.

IT is hereby notified for general information that His Excellency the Lieutenant-Governor and Administrator has been pleased to approve under section 10 of the Land Act 1933 of the change of name of Fleays Road to Hyde Road as shown highlighted yellow on the print at page 53 of Land Administration File 2006/971. (Public Plan: Highbury SW 1:25 000.)

> N. J. SMYTH, Executive Director.

LOCAL GOVERNMENT ACT 1960 Closure of Streets

WHEREAS the City of Belmont has requested the closure of the street hereunder described, viz-

Belmont

File No. 2349/986.

B. 1263. The whole of the surveyed way shown bordered blue on Department of Land Administration Survey Diagram 89121. (Public Plan: Perth 1:2 000 17.23)

Whereas the Shire of Goomalling has requested the closure of the street hereunder described, viz-

Goomalling

File No. 2111/984.

G. 748. All that portion of Northam-Pithara Road (Road No. 593) along the northwestern boundary of Avon Location 16654; from the southeastern boundary of the land the subject of Office of Titles Plan 15025 to the southwestern side of Road No. 2011. (Public Plan: Goomalling Regional 1:10 000, Goomalling NW 1:25 000)

Whereas the Shire of Cuballing has requested the closure of the street hereunder described, viz-

Cuballing

File No. 1658/988.

C. 1192.

- (a) All that portion of Langes Road along part of the southern boundary of the western severance of Lot 1 of Avon Location 10421 (Office of Titles Plan 16644), the southwestern and southeastern boundaries of the northwestern severance of Lot 2 of Location 5214 (Office of Titles Plan 16644), part of the southern boundary of the said western sever-ance of Lot 1 of Location 10421 (Office of Titles Plan 16644), the southern boundary of the eastern severance of the said Lot 1 of Location 10421 (Office of Titles Plan 16644) and the southeastern boundary of the northern severance of the said Lot 2 of Location 6871 (Office of Titles Plan 16644); from a line in prolongation southward of the west-ern boundary of the said western severance of Lot 1 of Location 10421 (Office of Titles Plan 16644) to the southwestern side of Great Southern Highway (Road No. 16574).
- (b) The whole of the surveyed road; from the southwestern side of the road described in (a) above to its terminus at the western boundary of Lot 2 of Avon Location 3962 (Office of Titles Plan 16644).

(Public Plan: Pingelly NW, SW 1:25 000)

Whereas the Shire of Carnarvon has requested the closure of the street hereunder described, viz-

Carnarvon

File No. 880/975. C. 1189. All that portion of Olivia Terrace now comprised in Carnarvon Lot 1236 shown bordered green on Depart-ment of Land Administration Survey Plan 16919. (Public Plan: Carnarvon 1:2 000 08.06)

And whereas the Minister has approved these requests, it is hereby declared that the said streets are closed.

> N. J. SMYTH, Executive Director.

LOCAL GOVERNMENT ACT 1960

Orders of the Minister for Lands

L.A. Corres 2345/986 (M.R.D. 42/187-15)

WHEREAS by section 288 of the Local Government Act 1960, it shall be lawful for the Minister for Lands, on request by a Council of a Municipal District, by Order published in the Government Gazette to declare any lands reserved or acquired for use by the public or used by the public as a street. way, public place, bridge or thoroughfare, under the

care, control, and management of the Council,or lands comprised in a private street, constructed and maintained to the satisfaction of the Council, or lands comprised in a private street of which the public has had uninterrupted use for a period of not less than ten years, as a public street and if the Council thinks fit, that the Minister for Lands shall declare the width of the carriageway and footpaths of the public street. And whereas the Shire of Roebourne has requested that certain lands named and described in the schedule hereunder, which have been reserved for a street within its municipal district be declared a public street.

Now, therefore, the Minister for Lands by and with the advice does hereby declare the said lands to be a public street, and such land shall, from the date of this Order, be absolutely dedicated to the public as a street within the meaning of any law now or hereafter in force.

Schedule

Road No. 17821 (Madigan Road) (regazettal) A strip of land varying in width, commencing at a line in prolongation northwestwards of the northwestern boundary of De Witt Location 211 and extending generally northeastward as delineated and shown coloured mid and dark brown on Land Administration Plan 16916 through vacant Crown Land, Reserve No. 36991 and again through vacant Crown Land to terminate at the southern side of Dampier Road (Road No. 15444). (Public Plan: Karratha Regional 1:10 000 6.5 and 6.6; Dampier 4 mile)

> N. J. SMYTH, Executive Director.

LOCAL GOVERNMENT ACT 1960 Department of Land Administration, Perth, 28 July 1989.

IT is hereby declared that, pursuant to the resolution of the Shire of Beverley passed at a meeting of the Council held on or about 14 April 1987 the undermentioned lands have been set apart, taken, or resumed under Section 17 of the Public Works Act 1902, for the purpose of a new road, that is to sav---

Beverlev

872/987.

Road No. 3169 (widening of part) Those portions of Avon Locations 3190 and 3191 as delineated and coloured dark brown on Land Administration Plan 17043.

Road No. 3169 (deviation) A strip of land 20.12 metres kload No. 3109 (ueviation) A strap of land been side of wide, widening at its terminus, leaving the northern side of the present road within Avon Location 3191 and extending as delineated and coloured dark brown on Land as delineated and coloured dark brown on Land Administration Plan 17043 northeasterly through the said Location and Location 4507 to terminate at the southwestern side of a surveyed road.

Road No. 14070 (widening of part) Those portions of Avon Locations 4507 and 5443 as delineated and coloured dark brown on Land Administration Plan 17043, and the portion of vacant Crown Land coloured mid brown on the said plan.

Road No. 1699 (extension) (i) A strip of land 20.12 metres wide, leaving the southern terminus of the present road and extending as surveyed southeastward along the southwestern boundary of Avon Location 6389 to terminate at the northwestern side of Road No. 3169. (ii) (widening of part) That portion of Avon Location 4507 as delineated and coloured dark brown on Land Administration Plan 17043.

Road No. 2818 (Bally Bally-County Peak Road) (deviation) That portion of Avon Location 2878 as delineated and coloured dark brown on Land Administration Diagram 88470

8 376 square metres being resumed from Avon Location 3190.

3 028 square metres being resumed from Avon Location 3191.

296 square metres being resumed from Avon Location 5443.

1922 square metres being resumed from Avon Location 2878.

1.5072 hectares being resumed from Avon Location 4507.

(Public Plan: Quajabin S.E. 1:25 000; 343A/40 Chain)

(This notice hereby supersedes the Notice that appeared in the Government Gazette dated 23 June 1989.)

IT is hereby declared that, pursuant to the resolution of the City of Geraldton passed at a meeting of the Council held on or about 14 May 1987, the undermentioned lands have been set apart, taken or resumed under section 17 of the Public Works Act 1902, for the purpose of a new road, that is to say-

Geraldton

2673/63.

Road No. 18060 (Swan Drive) (i) A strip of land 20.12 metres wide, widening at its terminus, commencing at a line in prolongation southwards of the western boundary of Lot 103 of Victoria Location 394 (Office of Titles Plan 8196(1)) and extending as surveyed eastwards along the southern boundary of the said Lot 103 (Plan 8196(1)) and the southern and southeastern boundaries of Lot 102 of Lo-cation 394 (Plan 8196 (1)) to terminate at a line in prolongation southwards of the western side of a surveyed road (Centaur Street).

(ii) (widening of part) The whole of truncation situate eastward of a line in prolongation southward of the western boundary of Lot 103 of Victoria Location 394 (Office of Titles Plan 8196(1)) as delineated and coloured dark brown on Land Administration Plan 16832

18 square metres being resumed from Victoria Location 394.

(Public Plan: Geraldton 1:2 000 15.20; Geraldton Sheet 4)

IT is hereby declared that, pursuant to the resolution of the Shire of Morawa passed at a meeting of the Council held on or about 20 February 1986, the undermentioned lands have been set apart, taken, or resumed under section 17 of the Public Works Act 1902, for the purpose of a new road, that is to say-

Morawa

1670/67 (MRD 42/98-B2)

Road No. 8372 (Mullewa-Wubin Road) (widening of part) That portion of Victoria Location 8144 (Portion of Reserve No. 29289) as delineated and shown coloured dark brown on Land Administration Plan 17045.

Reserve No. 29289 is hereby reduced by 2.8194 hectares. (Public Plan: 128/80)

IT is hereby declared that, pursuant to the resolution of the Shire of Mundaring passed at a meeting of the Council held on or about 16 August 1989, the undermentioned lands have been set apart, taken, or resumed under section 17 of the Public Works Act 1902, for the purpose of a new road, that is to say-

Mundaring

Road No. 18059 A strip of land 20 metres wide, commencing at the northwestern side of surveyed road Elliot Road and extending as delineated and coloured dark brown through Swan Location 8995 (Reserve No. 32483) and Mount Helena Lot 342 (Portion of Reserve No. 30669) to terminate at the southeastern boundary of Mount Helena Lot 341 (Portion of Reserve No. 22809).

Reserve No. 30669 is hereby reduced by 243 square metres.

Reserve No. 32483 is hereby reduced by 817 square metres

(Public Plans: Perth 1:2 000 34.33; IB/20SE)

IT is hereby declared that, pursuant to the resolution of the Shire of Northampton passed at a meeting of the Council held on or about 24 October and 30 December 1985, the undermentioned lands have been set apart, taken, or resumed under section 17 of the Public Works Act 1902, for the purpose of a new road, that is to say

Northampton

3254/985.

1239/74.

Road No. 1977 (North West Coastal Highway) (widening of part) The whole of Isseka Lot 61 as delineated and coloured dark brown on Land Administration Diagram 88458

(Public Plan: Isseka Townsite: 157A/40 Chain).

IT is hereby declared that, pursuant to the resolution of the Shire of Perenjori passed at a meeting of the Council held on or about 9 February 1989, the undermentioned lands have been set apart, taken, or resumed under section 17 of the Public Works Act 1902, for the purpose of a new road, that is to say-

Pereniori

4900/930 (MRD 42-98-4).

Road No. 5240 (Mullewa-Wubin Road) (widening of Part) The whole of Lot 2 of Victoria Location 7807 as delineated on Office of Titles Diagram 74124.

1 010 square metres being resumed from Victoria Location 7807.

(Public Plan: Bowgada 1:50 000; 122/80 Chain).

IT is hereby declared that, pursuant to the resolution of the Shire of Plantagenet passed at a meeting of the Council held on or about 29 July 1985, the undermentioned lands have been set apart, taken, or resumed under section 17 of the Public Works Act 1902, for the purpose of a new road, that is to sav-

Plantagenet

2251/985.

Road No. 1145 (Woodlands Road) (widening of part) That portion of Plantagenet Location 5413 as delineated and coloured dark brown on Land Administration Diagram 88209

1861 square metres being resumed from Plantagenet Location 5413.

(Public Plan: Porongurup S.W. 1:25 000; 451A/40 Chain).

IT is hereby declared that, pursuant to the resolution of the Shires of West Arthur and Williams passed at a meeting of the Council held on or about 16 July 1987 and June 10, 1987 the undermentioned lands have been set apart, taken, or resumed under section 17 of the Public Works Act 1902, for the purpose of a new road, that is to say—

West Arthur and Williams

3068/88 (M.R.D. 42-9-H).

3063/36 (N.I.L.D. 42-3-11). Road No. 6963 (Albany Highway) (i) (widenings of parts) Those portions of Williams Locations 253, 13911, 338, 915, 95 and 875 as delineated and coloured dark brown on Land Administration Original Plan 8353, portions of Locations 1824, 5735 and 8725 as delineated and coloured dark brown on Original Plan 8352 and portions of Locations 4116, 4117, 4727 and 4721 as delineated and coloured dark brown on 4727 and 4721 as delineated and coloured dark brown on Original Plan 8351.

(ii) (widenings of parts) Those portions of Williams Lo-cations 253 and 13911 as delineated and coloured dark brown on Land Administration Diagram 81425.

(iii) (widenings of parts) Those portions of Williams Locations 253, 21, 24, 84, 875, 2643, 2010, 2500, 2501, 4658, 4659, 4179, 3844, 2583, 2584, 3835, 1824, 13929, 4672, 4221, and 4725 as delineated and marked road widening on Office of Titles Diagrams 74093, 74091, 16435, 74092, 74090, 74089, 74088 and Plan 16434.

1.0927 hectares being resumed from Williams Location 253

9547 square metres being resumed from Williams Location 13911.

5 526 square metres being resumed from Williams Location 21.

9 333 square metres being resumed from Williams Location 338.

1.5505 hectares being resumed from Williams Location 915.

8 119 square metres being resumed from Williams Location 95.

4.602 hectares being resumed from Williams Location 1824.

 $3\,098$ square metres being resumed from Williams Location 13929.

1.2925 hectares being resumed from Williams Location 5735.

1.6137 hectares being resumed from Williams Location 8725.

8 879 square metres being resumed from Williams Location 2500.

5 435 square metres being resumed from Williams Location 2501.

7 734 square metres being resumed from Williams Location 4672.

1.8489 hectares being resumed from Williams Location 4116.

- 1.1964 hectares being resumed from Williams Location 4117.
- 7 096 square metres being resumed from Williams Location 4221.
- $1\,293$ square metres being resumed from Williams Location 4725.
- 1.0016 hectares being resumed from Williams Location 4727.
- 1.5631 hectares being resumed from Williams Location 4721.
- $9\,822$ square metres being resumed from Williams Location 2010.
- 9 562 square metres being resumed from Williams Location 2643.
- 5.7052 hectares being resumed from Williams Location 875.
- 1.5381 hectares being resumed from Williams Location 84. 2 826 square metres being resumed from Williams Location 24.
- $5\,428$ square metres being resumed from Williams Location 3835.
- 4 811 square metres being resumed from Williams Location 2584. 1.0597 hectares being resumed from Williams Location
- 2583. 2.8547 hectares being resumed from Williams Location
- 3844.
- 9 876 square metres being resumed from Williams Location 4179.
- 7 138 square metres being resumed from Williams Location 4659.

9 631 square metres being resumed from Williams Location 4658.

Notice to Intention to Resume gazetted 25 November 1988.

(Public Plans: Highbury S.W., East Arthur N.W. and Williams S.E. 1:25 000; 409A/40 Chain).

And whereas His Excellency the Lieutenant-Governor and Administrator has declared that the said lands have been set apart, taken, or resumed for the purpose of the said roads, and that plans of the said lands might be inspected at the Department of Land Administration, Perth, it is hereby notified that the lands described above are now vested in Her Majesty for an estate in fee simple in possession for the public work herein expressed.

By Order of His Excellency.

Dated 11 July 1989.

E. K. HALLAHAN, Minister for Lands.

Road Dedication

It is hereby notified that the Minister for Lands has approved, pursuant to section 288 of the Local Government Act, the dedication as public street the roads in the various Municipalities as described in the abovementioned resumption notices.

By Order of the Minister for Lands.

Dated 20 July 1989.

N. J. SMYTH, Executive Director.

PUBLIC WORKS ACT

Instrument of Sub-Delegation

Department of Land Administration, Perth, 28 July 1989.

File Nos. L&PB 1220/984 V2.

I, ELSIE KAY HALLAHAN, MLC, Minister for Lands, acting in accordance with section 5B of the Public Works Act 1902 hereby delegate to the Executive Director, Director, Land Operations and the Principal Services Officer, all of whom are officers of the Department of Land Administration, powers and duties under those sections of the Public Works Act listed in the following Schedule—

Section	Subject
15 (3) and (4)	Return of mineral rights as compen
17 (2) (b) and (c)	sation. Causing publication of Notice of In tention to Resume. Administrative
	responsibilities only are sub-delegated Ministerial approval is to be obtained prior to any resumption action being
17 (2) (d) (i)	initiated. Extension of 30 day period for
17 (2) (d) (ii)	objection to resume. Invitation of representatives to sup-
17 (3) (a) and (b)	port objections. Consent to dealings in land subject to
17 (3) (c)	N.O.I.T.R. Withholding of consent to a dealing ir
17 (6)	land the subject of a N.O.I.T.R. Endorsement of consent on an instru- ment.
17A 19	Entry onto land by authorised person. Causing Notice of Resumption to be served.
22 23 (1) (d)	Payment of compensation for damage. Service of Notice on Registrar.
24 25	Service of Notice on Minister for Lands. Inclusion of small severances into ad-
26	joining land. Agreement to purchase. Ministers of
	client departments are to agree before- hand to negotiations being initiated. Purchases by DOLA in its own right
22 (2)	are to be approved by Minister for Lands in the first instance.
29 (2)	Notice in <i>Gazette</i> of proposed sale, and to former owners.
29 (4)	Notice to local authority of granting of option to repurchase.
29A (2)	Advice to former owner of Governor's decision regarding request for option.
29A (3)	Decision and advice to former owner within 12 months.
29A (4)	Publication of Notice in <i>Gazette</i> of de- cision on former owner's request for option to purchase.
31 32	Notice to Registrar of Titles of sale. Letting of land not immediately
Part III	required. Power and duty to act as respondent in compensation cases. (Minister to be
34 (3)	advised of actions commenced, and their outcome.) Agreement to allow lessee, tenant, li-
36 (2)	censee to continue. Extension of period for making claim.
39	Application to Judge in relation to ab- sentee claims.
41 (3)	Receive and give receipt for compen- sation claims.
12 to 49A 50 to 77	Procedure in negotiating claim. Compensation Court hearing.
30	Certification that land is available under section 29 in lieu of compen- sation. Administrative responsibilities only are sub-delegated. Advice to
	Governor remains a Ministerial re-
32	sponsibility. Entry for survey. Temporary occupation for public

Section	Subject
119	Entry onto resumed or acquired land, or associated proceedings. (Minister to be informed of actions commenced, and their outcome.)
120	(Minister to be informed of actions commenced, and their outcome.)

KAY HALLAHAN. Minister for Lands.

PUBLIC WORKS ACT 1902

Instrument of Delegation

Perth, 28 July 1989.

File No. L&PB 1220/984 V2.

I, YVONNE HENDERSON, MLA, Minister for Works, acting in accordance with section 5A of the Public Works Act 1902 hereby delegate to the Hon Minister for Fuel and Energy, for the purpose of administering the State Energy Commission Act, powers and duties under the following Parts

Part II-Taking of lands for public works

Part III-Compensation

Part IV-Surveys

Part VII-General Provisions

YVONNE HENDERSON, Minister for Works.

PUBLIC WORKS ACT 1902

Instrument of Delegation

Department of Land Administration, Perth, 28 July 1989.

File No. L&PB 1220/984 V2.

I, YVONNE HENDERSON, MLA, Minister for Works, acting in accordance with section 5A of the Public Works Act 1902 hereby delegate to the Hon Minister for Water Re-sources, for the purpose of administering the Water Authority Act, powers and duties under the following Parts

Part II—Taking of lands for public works

Part III—Compensation

Part IV—Surveys

Part VII-General Provisions

YVONNE HENDERSON, Minister for Works.

PUBLIC WORKS ACT 1902

Instrument of Delegation

Department of Land Administration,

Perth, 28 July 1989.

File No. L&PB 1220/984 V2.

I, YVONNE HENDERSON, MLA, Minister for Works, acting in accordance with section 5A of the Public Works Act 1902 hereby delegate to the Hon Minister for Lands, for the purpose of administering the Land Act, powers and duties under the following Parts-

Part II-Taking of lands for public works

Part III-Compensation

Part IV-Surveys

Part VII-General Provisions

YVONNE HENDERSON, Minister for Works.

PUBLIC WORKS ACT 1902

Instrument of Delegation

Department of Land Administration,

Perth, 28 July 1989.

File No. L&PB 1220/984 V2.

I, YVONNE HENDERSON, MLA, Minister for Works, act-ing in accordance with section 5A of the Public Works Act 1902 hereby delegate to the Hon Minister for Transport, for the purpose of administering the Main Roads Act, powers and duties under the following Parts

Part II-Taking of lands for public works Part III-Compensation

Part IV-Surveys

Part VII-General Provisions

YVONNE HENDERSON. Minister for Works.

CONSERVATION AND LAND MANAGEMENT ACT 1984

Dampier Archipelago Nature Reserves

Notice of Draft Management Plan

THE National Parks and Nature Conservation Authority Advises that the draft management plan for the Dampier Archipelago Nature Reserves is available for public comment

The Dampier Archipelago comprises 42 islands, islets and rocks lying within a 45km radius of the town of Dampier on the north west coast of Western Australia. Twenty five of these islands are incorporated into four nature reserves which are covered by this management plan.

The draft management plan contains information relevant to the management of the reserves and proposes management prescriptions for adoption in the final plan.

The closing date for submission is 3 November 1989.

Copies of the draft plan may be purchased for \$5 from the following offices of the Department of Conservation and Land Management State Operations Headquarters and the Pilbara Regional Office, Karratha.

Submissions should be directed to:

The Executive Director.

Department of Conservation and Land Management, State Operations Headquarters,

P.O. Box 104,

Como WA 6152.

SYD SHEA, Executive Director.

BUSH FIRES ACT 1954

Shire of Plantagenet

Notice to Owners and Occupiers of Land

PURSUANT to the powers contained in the Bush Fires Act 1954, section 33, you are hereby required to plough, scarify, cultivate, burn, chemically spray or otherwise clear and thereafter maintain free of all inflammable material until 30 April 1990, firebreaks of the following dimensions on all land owned or occupied by you.

(1) Rural Land-

- (1) A firebreak not less than 2 metres wide inside and along and within 20 metres of the boundaries of all the land being used for pasture; and
- (2) A firebreak not less than 3 metres wide inside and along the boundary of the land where natural bush abutts the boundary; and
- A firebreak not less than 3 metres wide immediately adjacent to the perimeter of all grain (3) A producing crops, irrespective of whether such grain producing crops are to be harvested or not; and
- (4) A firebreak not less than 2 metres wide around and within 100 metres of all Buildings, Haystacks and Fuel Ramps; or
- (5) A firebreak not less than 3 metres wide—as an alternative to (1), (2) and (3)—inside and along the boundaries of all land owned or occupied by you.

Department of Land Administration,

Land separated by Public Road/Roads shall be considered as separate land holdings with each holding being subject to the requirements of this notice.

Firebreaks shall only be on the owner/occupiers land and shall not be installed on abutting Road Reserves or other reservations. Any Council authorisation to maintain a 2 metre clearing on a Council controlled Road Reserve, as a boundary fence protection measure, contiguous with the property line, is for that purpose only and shall not be used as a firebreak.

Where harvesting is in progress you are required to have a minimum of 400 litres of water with firefighting equipment immediately adjacent to paddocks being worked.

(2) Townsite Land. A firebreak not less than 2 metres wide around and within the boundaries of each individual Lot or, round and within a combination of Lots where such lots are adjoining and used as one parcel of land for grazing, agricultural or other purposes.

(3) Wansborough Walk Subdivision (Town Planning Scheme No. 1). A firebreak not less than 3 metres wide around and within the boundaries of each individual lot.

All firebreaks as designated above must be prepared on or before 15 November 1989 within that portion of the Shire lying generally east of the dividing line as described in Schedule No. 9 in *Government Gazette* No. 70 of 22

September 1978 and on or before 1 December 1989 within that portion of the Shire lying generally west of the dividing line as described in Schedule No. 9 *Government Gazette* No. 70 of 22 September 1978.

Application to Vary Requirements—If it is considered impractical for any reason to clear firebreaks in accordance with this notice, written approval of the Council shall be obtained at least 21 days before the date by which firebreaks are required by this notice, authorising an alternative to the above requirements.

Penalty for Failing to Comply with this notice is a fine not exceeding \$400, a person in default is also liable, whether prosecuted or not, to pay costs of work directed by this notice if not carried out by owner/occupier by the due date.

Inflammable Material is defined for the purpose of this notice to include bush (as defined by the Bush Fires Act 1954), timber, boxes, cartons, paper and like inflammable material, rubbish and also any combustible matter, but does not include green standing trees, growing bushes or plants in gardens or lawns.

By Order of the Council.

C. E. NICHOLLS, Shire Clerk.

WATER AUTHORITY OF WESTERN AUSTRALIA

Tenders

Tenders are invited for the projects listed below and will be accepted up to 2.30 pm on the closing date specified. Tender documents are available from the Supply Services Branch, Level 2, Entry 4, John Tonkin Water Centre, 629 Newcastle Street, Leederville, WA 6007.

Tender documents must be completed in full, sealed in envelope provided and placed in the Tender Box located at the above Leederville address.

The lowest or any tender may not necessarily be accepted.

Contract No.	Description	Closing Date
AP92033	Supply of rubber seated butterfly valves for Harris Dam Pump Station and surge vessel	1989 8 August

Tender Documents and Enquiries can be obtained by telephoning Mr Adan Kalinowski on 455 0204 or Mr Ron Bennetts on 420 2556

Accepted Tenders

Tender No.	Project	Contractor	Amount
FM90622 .	Boyanup Water Supply Manufacture of fibre reinforced plastics detention chamber installation and maintenance	Hawke Bros Pty Ltd	\$16 515
AM91024 .	Supply of 1 800 mm nominal diamter non pressure reinforced concrete pipes Class Z 359° plastic Quinns Rock	C S R Humes	Schedule of prices
AM91025 .	500 mm nominal diameter centrifugally cast glass fibre reinforced plastics pressure pipes with couplings	James Hardie & Co	Schedule of prices
AM91026 .	Supply 750 mm non pressure pipes with complete coupling for Mindarie Main Sewer	C S R Humes	Schedule of prices

K. WEBSTER, A/Managing Director.

TOWN PLANNING AND DEVELOPMENT ACT 1928

Approved Town Planning Scheme Amendment

City of Canning Town Planning Scheme No. 16—Amendment No. 482

SPC: 853/2/16/18, Pt. 482.

IT is hereby notified for public information, in accordance with section 7 of the Town Planning and Development Act 1928, that the Hon Minister for Planning approved the City of Canning Town Planning Scheme Amendment on 17 July 1989 for the purpose of —

rezoning Nos. 89-91 Barbican Street (Part Lot 896) and Nos. 98-100 Tribute Street East (Lot 914), Riverton, from "G.R.4 (Restricted)" and "G.R.4" respectively, to "Private Clubs and Institutions",

> S. W. CLARKE, Mayor. I. F. KINNER, Town Clerk.

TOWN PLANNING AND DEVELOPMENT ACT 1928

Approved Town Planning Scheme Amendments

City of Fremantle Town Planning Scheme

No. 3—Amendment Nos. 3 and 14

SPC: 853/2/5/6, Pts. 3 and 14.

IT is hereby notified for public information, in accordance with section 7 of the Town Planning and Development Act 1928 that the Hon Minister for Planning has approved the City of Fremantle Town Planning Scheme Amendments on 20 July 1989 for the purpose of-

Amendment No. 3

- (i) Clause 14—delete the words "on land".
 (ii) Clause 15—place a "," after "" the word 'illumination".
- (iii) Clause 21-
 - (a) "Application"-delete reference to Clause 76 and replace it with Clause 78.
 - "Development"—delete the words "Local Government Act" and substitute the words "Town Planning and Development Act". (b)
 - "Non-conforming use"-delete the existing (c) interpretation and replace it with the follow-ing—"means a use of land which, though lawful immediately prior to the coming into operation of this Scheme, is not in conformity with the Scheme".
- (iv) Table 3 Parking Requirements-delete reference to Clauses 44 to 56" and substitute "Clauses 55, 56, 59, 60, 64 and 77"
- (v) Clause 93-delete the heading "Annual Permit".
- (vi) Clause 99 (b)-delete the word "of".
- (vii) Appendix A4—Development Plan No. 4—1.0 (b) (i) add a "," and the word "storage" after the word "professional".

Amendment No. 14

rezoning a portion of Lot 12 Norman Street from "Residence" zone to "Local Centre" zone.

J. CATTALINI,

Mayor. M. CAROSELLA, Town Ćlerk.

TOWN PLANNING AND DEVELOPMENT ACT 1928 Approved Town Planning Scheme Amendment

City of Gosnells Town Planning Scheme No. 1—Amendment No. 304

SPC: 853/2/25/1, Pt. 304.

IT is hereby notified for public information, in accordance with section 7 of the Town Planning and Development Act 1928 that the Hon Minister for Planning approved the City of Gosnells Town Planning Scheme Amendment on 17 July 1989 for the purpose of-

rezoning Lots 11 and 56 Gosnells Road, Maddington from Residential A to Residential B to permit the development of grouped housing at density of R-30.

P. MORRIS,

Mayor.

G. WHITELEY. Town Clerk.

TOWN PLANNING AND DEVELOPMENT ACT 1928 Approved Town Planning Scheme Amendment

City of Stirling District Planning Scheme No. 2—Amendment No. 85

SPC: 853/2/20/34, Pt. 85,

IT is hereby notified for public information, in accordance with section 7 of the Town Planning and Development Act 1928, that the Hon Minister for Planning approved the City of Stirling Town Planning Scheme Amendment on 17 July 1989 for the purpose of-

- "Rezoning Lot 1, Flora Terrace, North Beach from a dual zoning of "Public Amusement" and "Business" to "Special Use Zone—Public Amuse-ment and Office".
- Altering Schedule II of the Scheme by the addition thereto of the following-

Flora Ter-	Portion of Swan Lo-	Public Amusement
race North	cation 548 and being	and Office
Beach	Lot 1 on Plan 4907	

A. SPAGNOLO, Mayor. RALPH FARDON, Town Clerk.

TOWN PLANNING AND DEVELOPMENT ACT 1928

Scheme Amendment Available for Inspection

City of Subiaco Town Planning Scheme No. 3—Amendment No. 9

SPC: 853/2/12/3, Pt. 9.

NOTICE is hereby given that the City of Subiaco has prepared the abovementioned scheme amendment for the purpose of adding the following clause-

"3.18.3 For the purpose of carrying out and completing the Scheme and to ensure its observance, the Council may delegate to an Officer of the Council any of the powers which it is entitled to exercise by virtue of the Scheme.'

Plans and documents setting out and explaining the scheme amendment have been deposited at Council Offices, Rokeby Road, Subiaco and at the State Planning Com-mission, Perth, and will be available for inspection during office hours up to and including 8 September 1989.

Submissions on the scheme amendment should be made in writing on Form No. 4 and lodged with the undersigned on or before 8 September 1989.

This amendment is available for inspection in order to provide an opportunity for public comment and it should not be construed that final approval will be granted.

> J. McGEOUGH, Town Clerk.

TOWN PLANNING AND DEVELOPMENT ACT 1928

Approved Town Planning Scheme Amendment

City of Wanneroo Town Planning Scheme No. 1—Amendment No. 459

SPC: 853/2/30/1, Pt. 459.

IT is hereby notified for public information, in accordance with section 7 of the Town Planning and Development Act 1928 that the Hon Minister for Planning and Development Act 1928 that the Hon Minister for Planning approved the City of Wanneroo Town Planning Scheme Amendment on 17 July 1989 for the purpose of rezoning Lot 503 corner Marangaroo Drive/Templeton Crescent, Girrawheen from "Residential Development" to "Commercial".

B. A. COOPER, Mayor.

R. F. COFFEY, Town Clerk.

TOWN PLANNING AND DEVELOPMENT ACT 1928

Scheme Amendment Available for Inspection

Town of Albany Town Planning Scheme No. 1A-Amendment No. 46

SPC: 853/5/2/15, Pt. 46.

NOTICE is hereby given that the Town of Albany has prepared the abovementioned scheme amendment for the purpose of rezoning Part Lot 10 (15) Young Street, Albany from "Residential" to "Other Commercial". Plans and documents setting out and explaining the scheme amendment have been deposited at Council Offices, 221 York Street, Albany and at the State Planning Commission, Perth, and will be available for inspection during office hours up to and including 8 September 1989.

Submissions on the scheme amendment should be made in writing on Form No. 4 and lodged with the undersigned on or before 8 September 1989.

This amendment is available for inspection in order to provide an opportunity for public comment and it should not be construed that final approval will be granted.

> M. A. JORGENSEN, Town Clerk.

TOWN PLANNING AND DEVELOPMENT ACT 1928 Scheme Amendment Available for Inspection

Town of Bassendean Town Planning Scheme No. 4A—Amendment No. 11

SPC: 853/2/13/4, Pt. 11.

NOTICE is hereby given that the Town of Bassendean has prepared the abovementioned scheme amendment for the purpose of—

- 1. Amending the subdivision design within Area A as it relates to Berry Court;
- 2. Amending the density descriptions in Berry Court by deleting references to "Group Housing" on the existing Scheme and including references to the maximum number of dwelling units permitted on each lot, as shown on the amending plan.
- 3. Amending the Scheme boundary to delete Crown Reserve 31420, and to include all of Lots 487 and 488 Kenny Street.

Plans and documents setting out and explaining the scheme amendment have been deposited at Council Offices, 48 Old Perth Road, Bassendean and at the State Planning Commission, Perth, and will be available for inspection during office hours up to and including 18 August 1989.

Submissions on the scheme amendment should be made in writing on Form No. 4 and lodged with the undersigned on or before 18 August 1989.

This amendment is available for inspection in order to provide an opportunity for public comment and it should not be construed that final approval will be granted.

> S. GOODE, Town Clerk.

TOWN PLANNING AND DEVELOPMENT ACT 1928 Approved Town Planning Scheme Amendment

Town of Mandurah Town Planning Scheme

No. 1A—Amendment No. 85

SPC: 853/6/13/9, Pt. 85.

IT is hereby notified for public information, in accordance with section 7 of the Town Planning and Development Act 1928 that the Hon Minister for Planning approved the Town of Mandurah Town Planning Scheme Amendment on 17 July 1989 for the purpose of rezoning of Lots 137 and 138, corner of Tuckey and Sutton Streets, Mandurah Town Centre from "Showroom" to "Commercial".

B. CRESSWELL,

Mayor. K. W. DONOHOE, Town Clerk.

TOWN PLANNING AND DEVELOPMENT ACT 1928

Approved Town Planning Scheme Amendment

Shire of Capel Town Planning Scheme No. 6—Amendment No. 3

SPC: 853/6/7/6. Pt. 3.

IT is hereby notified for public information, in accordance with section 7 of the Town Planning and Development Act 1928 that the Hon Minister for Planning approved the Shire of Capel Town Planning Scheme Amendment on 17 July 1989 for the purpose of—Amending the Scheme Text by inserting in clause 1.8 definitions and more particularly in the definition "Home Occupation" after the words "curtilage of a house" the words "(and such expression shall include an outbuilding)" and inserting in point (c) after the words "greater than 20 square metres" the words "provided that Council may at its discretion approve of the use of more than 20 square metres of area on a lot which has an area of more than 1 hectare".

> WILLIAM C. SCOTT, President. W. T. ATKINSON, Shire Clerk.

TOWN PLANNING AND DEVELOPMENT ACT 1928

Approved Town Planning Scheme Amendment Shire of Capel Town Planning Scheme No. 2—Amendment No. 22

SPC: 853/6/7/2, Pt. 22.

IT is hereby notified for public information, in accordance with Section 7 of the Town Planning and Development Act 1928 that the Hon Minister for Planning approved the Shire of Capel Town Planning Scheme Amendment on July 17, 1989 for the purpose of—

Amending the Scheme Text by inserting after clause 1.9 a clause 1.10 as follows—

- "home occupation" means a business carried on with the permission of Council within a house or the curtilage of a house (and such expressions shall include an outbuilding) that—
 - (a) does not cause injury to or prejudicially affect the amenity of the neighbourhood including (but without limiting the generality of the foregoing) injury or prejudicial affection due to the emission of noise, vibration, smell, fumes, smoke, vapour, steam, soot, ash, dust, grit, oil, waste water or waste products.
 - (b) does not entail the employment of any person not a member of the occupier's family, except in the case of a professional person.
 - (c) does not occupy an area greater than 20 square metres, provided that Council may at its discretion approve of the use of more than 20 square metres of area on a lot which has an area of more than 1 hectare.
 - (d) does not require the provision of any essential service main of a greater capacity than normally required in the zone in which it is located; and
 - (e) is restricted in advertisement to a sign not exceeding 0.2 m^2 in area.

WILLIAM C. SCOTT, President.

> W. T. ATKINSON, Shire Clerk.

TOWN PLANNING AND DEVELOPMENT ACT 1928

Approved Town Planning Scheme Amendment Shire of Collie Town Planning Scheme No. 1—Amendment No. 73

SPC: 853/6/8/1, Pt. 73.

IT is hereby notified for public information, in accordance with Section 7 of the Town Planning and Development Act 1928 that the Hon Minister for Planning approved the Shire of Collie Town Planning Scheme Amendment on July 20, 1989 for the purpose of rezoning Lots 30 and 31 Deakin Street, Collie from "Civic Community Uses" to "Residential GR5".

> R. PIMM, President. I. MIFFLING, Shire Clerk.

TOWN PLANNING AND DEVELOPMENT ACT 1928

Scheme Amendment Available for Inspection Shire of Collie Town Planning Scheme

No. 1.—Amendment No. 74

SPC: 853/6/8/1, Pt. 74.

NOTICE is hereby given that the Shire of Collie has prepared the abovementioned scheme amendment for the purpose of rezoning Collie Town Lots 39 and 40, Throssell Street, Collie from "Motel" to "Special Use—Residential R50".

Plans and documents setting out and explaining the scheme amendment have been deposited at Council Offices, Throssell Street, Collie and at the State Planning Commission Perth, and will be available for inspection during office hours up to and including September 1, 1989.

Submissions on the scheme amendment should be made in writing on Form No. 4 and lodged with the undersigned on or before September 1, 1989.

This Amendment is available for inspection in order to provide an opportunity for Public Comment and it should not be construed that final approval will be granted.

> I. MIFFLING, Shire Clerk.

TOWN PLANNING AND DEVELOPMENT ACT 1928

Approved Town Planning Scheme Amendment Shire of Cranbrook Town Planning Scheme No. 2—Amendment No. 1

SPC: 853/5/6/2, Pt. 1.

IT is hereby notified for public information, in accordance with Section 7 of the Town Planning and Development Act 1928 that the Hon Minister for Planning approved the Shire of Cranbrook Town Planning Scheme Amendment on July 17, 1989 for the purpose of changing the symbol for Transport Depot in the Zoning Table of the Scheme Text from an "X" to "SA" for the Rural Zone.

R. W. DENNEY, President. P. F. SHEEDY, Shire Clerk.

TOWN PLANNING AND DEVELOPMENT ACT 1928

Approved Town Planning Scheme Amendment

Shire of Kalamunda District Planning Scheme No. 2—Amendment No. 59

SPC: 853/2/24/16, Pt. 59.

IT is hereby notified for public information, in accordance with section 7 of the Town Planning and Development Act 1928, that the Hon Minister for Planning approved the Shire of Kalamunda Town Planning Scheme Amendment on 17 July 1989 for the purpose of rezoning Lot 11 of Swan Location 1442, Hale Road/Coburg Street, Forrestfield, from Residential R12.5 to Residential R.25 to facilitate development of thirty grouped dwelling units; reclassifying Swan Location 9835 from Residential R.12.5 zone to Recreation/Open Space Reserve; reclassifying a small portion of Lot 11 from Residential R.12.5 to Recreation/Open Space Reserve and reclassifying a small portion of Recreation/Open Space Reserve No. 27559 7876 to Road Reserve to facilitate provision of a cul-de-sac turning circle in Cambridge Street.

W. TIELEMAN,

President. E. H. KELLY, Shire Clerk. TOWN PLANNING AND DEVELOPMENT ACT 1928

Shire of Lake Grace Interim Development Order No. 2

SPC: 26/5/12/1, Vol. 2.

NOTICE is hereby given that the Honourable Minister for Planning has approved of the extension for twelve months from August 9, 1989 of the Shire of Lake Grace Interim Development Order No. 2, pursuant to the provisions of section 7B of the Town Planning and Development Act 1928.

> GORDON G. SMITH, Secretary, State Planning Commission.

TOWN PLANNING AND DEVELOPMENT ACT 1928

Scheme Amendment Available for Inspection

Shire of Mundaring Town Planning Scheme No. 1—Amendment No. 326

SPC: 853/2/27/1, Pt. 326.

NOTICE is hereby given that the Shire of Mundaring has prepared the abovementioned scheme amendment for the purpose of rezoning Pt Lot 47 and Lot 1 corner Orchard Avenue and Morrison Road, Midvale from "Residential" to "Special Purpose—Truck Stop/Service Station and Support Commercial Uses" and "Light Industry".

Plans and documents setting out and explaining the scheme amendment have been deposited at Council Offices, 7000 Great Eastern Highway, Mundaring and at the State Planning Commission Perth, and will be available for inspection during office hours up to and including September 8, 1989.

Submissions on the scheme amendment should be made in writing on Form No. 4 and lodged with the undersigned on or before September 8, 1989.

This amendment is available for inspection in order to provide an opportunity for public comment and it should not be construed that final approval will be granted.

> M. N. WILLIAMS, Shire Clerk.

TOWN PLANNING AND DEVELOPMENT ACT 1928

Approved Town Planning Scheme Amendment

Shire of Swan Town Planning Scheme No. 9—Amendment No. 97

SPC: 853/2/21/10, Pt. 97.

IT is hereby notified for public information, in accordance with section 7 of the Town Planning and Development Act 1928 that the Hon Minister for Planning approved the Shire of Swan Town Planning Scheme Amendment on 17 July 1989 for the purpose of rezoning portion of Swan Location 1336 and being Lot 12 on Diagram 56706 Great Northern Highway, Bullsbrook from "Hotel" to "General Commercial".

> C. M. GREGORINI, President. R. S. BLIGHT, Shire Clerk.

TOWN PLANNING AND DEVELOPMENT ACT 1928

Scheme Amendment Available for Inspection Shire of Swan Town Planning Scheme No. 9—Amendment No. 108

SPC: 853/2/21/10, Pt. 108.

NOTICE is hereby given that the Shire of Swan has prepared the abovementioned scheme amendment for the purpose of providing for an additional use of 'Retail Fuel Outlet' on 103 Clayton Street, Bellevue.

Plans and documents setting out and explaining the scheme amendment have been deposited at Council Offices, Administration Centre, Great Northern Highway, Middle Swan and at the State Planning Commission Perth, and will be available for inspection during office hours up to and including September 8, 1989. Submissions on the scheme amendment should be made in writing on Form No. 4 and lodged with the undersigned on or before September 8, 1989.

This Amendment is available for inspection in order to provide an opportunity for Public Comment and it should not be construed that Final Approval will be granted.

> R. S. BLIGHT, Shire Clerk.

TOWN PLANNING AND DEVELOPMENT ACT 1928

Approved Town Planning Scheme Amendment

Shire of Wagin Town Planning Scheme

No. 1—Amendment No. 11

SPC: 853/5/16/1, Pt. 11.

IT is hereby notified for public information, in accordance with Section 7 of the Town Planning and Development Act 1928 that the Hon Minister for Planning approved the Shire of Wagin Town Planning Scheme Amendment on 17 July 1989 for the purpose of—

Rezoning—

- 1. Wagin Town Lot Part 70/71 Sub Lot 1 corner Tudhoe and Ranford Streets from "Motel" to "Commercial 2".
- 2. Wagin Town Lot 293 Sub Lot 2 and Town Lot 1708 from "Private Clubs and Institutions" to "General Residential".

H. PEDRICK, President.

G. P. BRENNAN, Shire Clerk.

TOWN PLANNING AND DEVELOPMENT ACT 1928

Approved Town Planning Scheme Amendment Shire of Williams Town Planning

Scheme No. 2—Amendment No. 5

SPC: 853/4/32/2, Pt. 5.

IT is hereby notified for public information, in accordance with section 7 of the Town Planning and Development Act 1928, that the Hon Minister for Planning approved the Shire of Williams Town Planning Scheme Amendment on 20 July 1989 for the purpose of rezoning Lots 16, 17 and 18 Albany Highway, Williams from Residential to Commercial.

J. A. SATTLER, President. B. L. SPRAGG,

Shire Clerk.

METROPOLITAN REGION TOWN PLANNING SCHEME ACT 1959

Metropolitan Region Scheme

Notice of Proposed Amendment Rezoning Portion of Lot 6 of Perth Town Lot 30 and Portion of Lot 9 of Perth Town Lot 29 from Controlled

Access Highway to Central City Area, City of Perth

Amendment No. 789/33A; File No. 833-2-10-32.

THE State Planning Commission proposes to amend the Metropolitan Region Scheme (the Scheme) in accordance with the provisions of section 33A of the Metropolitan Region Town Planning Scheme Act 1959. A description of the proposed Amendment is contained in the First Schedule hereunder.

Please note that the proposed Amendment does not, in the opinion of the State Planning Commission, constitute a substantial alteration to the Scheme and a certificate to this effect is outlined in the Second Schedule hereunder. Copies of the map sheet(s) depicting that part of the Scheme map which is being amended are available for public inspection during normal business hours at the places listed in the Third Schedule hereunder.

Anyone wishing to make a submission on any aspect of the proposed Amendment (whether in support or against) may do so in writing to the Minister for Planning on the form entitled Submission—Section 33A. Forms are available at the places where the proposed amendment is open for public inspection.

Submissions are to be lodged in duplicate with-

The Town Planning Appeal Committee,

"Hyatt Centre", 87 Adelaide Terrace,

Perth WA 6000.

on or before 4.00 pm Friday, September 29, 1989.

GORDON G. SMITH, Secretary, State Planning Commission.

First Schedule

Proposed Amendment

The Metropolitan Region Scheme is proposed to be amended by substituting the zones and reservations shown on Amending Map Sheet Number 16/104M for the corresponding parts of Metropolitan Region Scheme Map Sheet Number 16.

The effect of the Amendment is to delete portions of Lots 6 and 9 from the Controlled Access Highway Reservation and include them in the Central City Area Zone as the subject land is no longer required for future road widening purposes under the Metropolitan Region Scheme.

The proposed Amendment Number 789/33A is depicted on Plan Number 3.0611 dated July 5, 1989.

Second Schedule Certificate

In accordance with the provisions of section 33A of the Metropolitan Region Town Planning Scheme Act 1959, (as amended), the State Planning Commission hereby certifies that, in the opinion of the Commission, the proposed Amendment to the Metropolitan Region Scheme Map Sheet Number 16 as depicted on Amending Map Sheet Number 16/104M does not constitute a substantial alteration to the Metropolitan Region Scheme.

The Common Seal of the State Planning Commission was hereunto affixed in the presence of—

[L.S.]

W. A. McKENZIE, Chairman. GORDON G. SMITH, Secretary.

Third Schedule

Public Inspection (during normal business hours)-

- Office of the State Planning Commission, 8th Floor, Oakleigh Building, 22 St George's Terrace, Perth WA 6000.
- 2. Office of the Municipality of the City of Perth, 27 St George's Terrace, Perth WA 6000.
- 3. J. S. Battye Library, Alexander Library Building, Cultural Centre, Francis Street, Northbridge WA 6000.

METROPOLITAN REGION TOWN PLANNING SCHEME ACT 1959

Metropolitan Region Scheme

Notice of Proposed Amendment

Rezoning Rural to Urban and Railways Reservation—Land Bounded by Rosehill Golf Course, Great Eastern Highway Bypass, Railway Reserve and West Parade, South Guildford

Amendment No. 779/33A; File No. 833/2/21/69

THE State Planning Commission proposes to amend the Metropolitan Region Scheme (the Scheme) in accordance with the provisions of section 33A of the Metropolitan Region Town Planning Scheme Act 1959. A description of the proposed Amendment is contained in the First Schedule hereunder.

Please note that the proposed Amendment does not, in the opinion of the State Planning Commission, constitute a substantial alteration to the Scheme and a certificate to this effect is outlined in the Second Schedule hereunder.

Copies of the map sheet(s) depicting that part of the Scheme map which is being amended are available for public inspection during normal business hours at the places listed in the Third Schedule hereunder.

Anyone wishing to make a submission on any aspect of the proposed Amendment (whether in support or against) may do so in writing to the Minister for Planning on the form entitled "Submission—Section 33A". Forms are available at the places where the proposed amendment is open for public inspection.

Submissions are to be lodged in duplicate with-

The Town Planning Appeal Committee,

"Hyatt Centre",

87 Adelaide Terrace,

Perth WA 6000.

on or before 4.00 pm Friday, 29 September 1989.

GORDON G. SMITH, Secretary.

State Planning Commission.

First Schedule

Proposed Amendment

The Metropolitan Region Scheme is proposed to be amended by substituting the zones and reservations shown on Amending Map Sheet Number 16/100M for the corre-sponding parts of Metropolitan Region Scheme Map Sheet Ñumber 16.

The purpose of the Amendment is to enable the subdivision and development of the land for residential uses; and to bring the Metropolitan Region Scheme into conformity with designated railway requirements.

The effect of the Amendment is to exclude the land bounded by Rosehill Golf Course, Great Eastern Highway Bypass, Railway Reserve and West Parade, South Guildford from the Rural Zone and include it in the Urban Zone and Railway Reservation.

The proposed Amendment No. 779/33A is depicted on Plan No. 4.1029/1 dated 3 May 1989.

Second Schedule

Certificate

In accordance with the provisions of section 33A of the Metropolitan Region Town Planning Scheme Act 1959, the State Planning Commission hereby certifies that, in the opinion of the Commission, the proposed Amendment to the Metropolitan Region Scheme Map Sheet No. 16 as depicted on Amending Map Sheet No. 16/100M does not constitute a substantial alteration to the Metropolitan Region Scheme.

The Common Seal of the State Plan-

ning Commission was hereunto affixed in the presence of—

[L.S.]

W. A. McKENZIE, Chairman. GORDON G. SMITH,

Secretary.

Third Schedule

Public inspection (during normal business hours)-

- 1. Office of the State Planning Commission, 8th Floor, Oakleigh Building, 22 St. George's Terrace, Perth WA 6000.
- 2. Office of the Municipality of the Shire of Swan, Great Northern Highway, Middle Swan WA 6056.
- 3. J. S. Battye Library Alexander Library Building, Cultural Centre, Francis Street, Northbridge WA 6000.

CITY OF BUNBURY

Ranger's Fees

VARIATIONS to Table of Fees prescribed in the Fifteenth Schedule to the Local Government Act 1960.

Table of fees chargeable by Ranger, Officer or other authorised person in respect of cattle impounded by him.

		If impounded after 6am and before 6 pm	If impounded after 6 pm and before 6 am
		\$	\$
	Entire horses, mules, asses, camels, bulls or boars, per head Mares, geldings, colts, fillies,	20.00	40.00
(2)	foals, oxen, cows, steers,		
(3)	heifers, calves, rams or pigs, per head Wethers, ewes, lambs, goats,	20.00	40.00
(0)	per head	10.00	20.00

No charge is payable in respect of a suckling animal under the age of six months running with its mother.

Where more than five cattle belonging to one owner are impounded at the one time, one half of the sum prescribed in the above Table of Fees will be payable and where more than 20 cattle belonging to one owner are impounded at the one time, one quarter of the sum prescribed in the above Table of Fees will be payable.

The above fees include driving, leading or otherwise transporting the animal or animals no more than a distance of three kilometres. Where the distance is more than three kilometres, an additional charge of one dollar for each 1.5 kilometres or part thereof in excess of three kilometres shall be paid to the ranger in respect of each animal impounded other that a suckling animal as provided.

Table of Poundage Fees for Cattle Impounded.

		First 24 hours or part	Subsequently each 24 hours or part
		\$	\$
(1)	Entire horses, mules, asses, camels, bulls or boars above or apparently above the age of		
	two years, per head	8.00	4.00
(2)	Entire horses, mules, asses, camels, bulls or boars under		
(3)	the age of two years Mares, geldings, colts, fillies, foals, oxen, cows, steers, heifers, calves, rams or pigs,		4.00
(4)	per head	8.00	4.00
(4)	Wethers, ewes, lambs, goats, per head		2.00

No charge is payable in respect of a suckling animal under the age of six months running with its mother.

Where more than five cattle belonging to one owner are impounded at the one time, one half of the sum prescribed in the above Table of Fees will be payable and where more than 20 cattle belonging to one owner are impounded at the one time, one quarter of the sum prescribed in the above Table of Fees will be payable.

1.

'Table of Charges for sustanance of Cattle Impounded.

	For each 24 hours or part
	\$
(1) Entire horses, mules, asses, camels, bulls mares, geldings, colts, fillies, foals, oxen	
cows, steers, heifers, or calves, per head	
(2) Pigs of any description, per head	
(3) Rams, wethers, ewes, lambs or goats, per	r
head	. 2.00

No charge is payable in respect of a suckling animal under the age of six months running with its mother.

> V. S. SPALDING, City Manager/Town Clerk.

CITY OF KALGOORLIE-BOULDER

IT is hereby notified for public information that Paula Jayne Allcock has been authorised by Council to act under the provisions of the following Acts and By-Laws effective from 24 July 1989.

- (i) An "Inspector" for the purposes of administering Council's By-Laws relating to Parking Facilities.
- (ii) An "Authorised Officer" under the Litter Act 1979.(iii) An "Authorised Person" pursuant to the provisions
- (iii) In Antibulation of the Dog Act 1976.
 (iv) An "Authorised Person" and "Authorised Officer" as described in Part XXVIII, Division 2 of the Local Government Act 1960.

M. RUNDLE, Acting Town Clerk.

60.00

12.00

120.00

25.00

SHIRE OF ROEBOURNE

Schedule of Fees

IN accordance with sections 191A and 192 of the Local Government Act 1960, it is hereby notified for public information that the following fees shall apply until further notice.

Karratha Swimming Centre By-laws-

Adults—\$1.50 for each entry to the Centre.

Children, under 18 years—\$0.80 for each entry to the Centre.

Cemetery By-laws-

Schedule A Roebourne Public Cemetery Roebourne/Wickham Public Cemetery Karratha/Dampier Public Cemetery

	Scale of fees and charges payable to Council	
1.	On application for an Order for Burial, the following fees shall be payable in advance—	\$
2.	In Open Ground or Private Ground— 2.1 For digging grave 1.8m deep adults. 2.2 For digging grave 1.2m deep child under seven years	200.00 150.00
3.	Issue of Grant of "Right of Burial"— 3.1 Ordinary land for grave 2.75 x 1.5m where directed 3.2 Ordinary land for grave 2.75 x 3m	20.00
	where directed 3.3 Special land for grave 2.75 x 1.5m where selected by applicant	40.00 30.00
	where selected by applicant	00.00

3.4 Special land for grave 2.75 x 3m selected by applicant For sinking any grave beyond 1.8m—

For sinking any grave beyond 1.8m— 4.1 For each additional 0.3m. For re-opening any grave. For each interment without due notice

9. Re-interment in new grave after exhumation—Child under seven years of

Scale of Fees Aircraft Landing—

- (1) Fixed Wing Aircraft—For each landing at Roebourne or Karratha Aerodromes of a Fixed Wing Aircraft where the maximim take-off weight of such aircraft is—
 - (a) less than 5 700 kilogrammes, the sum of \$3.75 for each 1 000 kilogrammes or part thereof;
 - (b) more than 5 700 kilogrammes and less than 12 000 kilogrammes, the sum of \$4.75 for each 1 000 kilogrammes or part thereof;
 - (c) more than 12 000 kilogrammes, the sum of \$18.00 for each 1 000 kilogrammes or part thereof.
- (2) Rotary Winged Aircraft—For each landing at Roebourne or Karratha Aerodromes of a Rotary Winged Aircraft where the owner of such aircraft—
 - (a) is operating a heliport at Karratha or Roebourne Aerodromes on land leased to the owner of that aircraft by the Shire the sum of \$1.75 for each 1 000 kilogrammes or part thereof of the weight of such Rotary Winged Aircraft;
 - (b) does not operate a heliport at Karratha or Roebourne Aerodromes the sum of \$3.75 for each 1 000 kilogrammes or part thereof of the weight of such Rotary Winged Aircraft.
- (3) Use of Flares or Lights—when provided ten dollars (\$10) per movement.
- (4) Minimum Monthly Charge—Notwithstanding the provisions of sub-items (1), (2), and (3) the owner of any aircraft which lands at either Karratha or Roebourne Aerodromes in any one month shall pay not less than \$15 in landing fees for that month.

B. CONNELL, President. F. GOW,

Shire Clerk.

TOWN OF MANDURAH

IT is hereby notified for public information that the following persons—

Roger Leonard Hobbs,

Wendy Diane Triplett,

have been appointed by the Town of Mandurah as Authorised Officers, to exercise powers under the following Acts, By-Laws and regulations;

- 1. Ranger—Town of Mandurah
- 2. The Local Government Act 1960.
- 3. Bush Fires Act 1954.
- 4. Dog Act 1976.
- 5. Litter Act 1979
- 6. The Control of Vehicles (Off-road Areas) Act 1978.
- 7. All Council By-Laws.

K. W. DONOHOE, Town Clerk.

SHIRE OF ASHBURTON

IT is hereby notified for public information that Mrs Jane Leslie Innes Hudson and Mrs Kylie Jane Price have been appointed Dog/Litter/Parking Control Officers for the Shire of Ashburton, effective from 18 July 1989.

> L. A. VICARY, Shire Clerk.

SHIRE OF CARNAMAH

SHIRE OF CARNAMAH	
BY resolution of the Carnamah Shire Council of 1989, the following fees and charges were adopted	on 21 June
Carnamah Hall— Main Hall only, for any approved use	\$ 6.90/hr
Kitchen— (a) major use per occasion	27.40
(b) minor use per occasion (in con- junction with main hall activity)	6.90/hr
Supper Room— (a) recurring leisure activities	3.40/hr
(b) meetings per occasion	6.90
(c) plus kitchen if required (d) social functions	3.40 5.70/hr
Stage All sections combined	4.00/hr 11.50/hr
Cleaning and maintenance surcharge	16.80/hr
Sale of disposable tablecloths (per table)	3.50
Functions for the benefit of children Functions conducted by or for the benefit of	¹ ⁄4 rate
old-age pensioners	½ rate
External trestle hire— (a) deposit per trestle per occasion	C 50
(b) hire per trestle per occasion	6.50 6.50
External chair hire (steel only)	no charge
Carnamah Recreation Centre—	
Badminton—Season fee covering use of the stadium, function room, kitchen for club	
nights, pennants, juniors and ladies social	
day Note—Does not include fee for Ladies As-	500.00
sociation Badminton (Central West).	
Indoor Cricket—Season fee covering use of	
stadium, function room and kitchen for indoor cricket fixtures	535.00
Football—Season fee covering oval usage	000.00
for home games and training nights;	
changerooms for home games and train- ing sessions; and function room and	
kitchen/kiosk for home games only and	
includes evening functions plus B.B.Q's for after home games	1 630.00
Note—Payable in two moieties—1st begin-	1 030.00
ning of season, the second halfway through season.	
Basketball—Nightly fee per occasion of cas-	
ual use, covering use of the stadium, func-	
tion room and kitchen for basketball games	48.00
Summer Cricket—Season fee covering oval	40.00
usage for home games and training nights; changerooms for home games and train-	
ing sessions; and function room and	
kitchen/kiosk for home games only Agricultural Show—Fee for the annual	208.00
North Midlands Agricultural Show and	
Eneabba Sheepareena covering all facili-	050.00
ties Note—This fee is not inclusive of the hire	276.00
charge for Regupol matting which is to be	
laid on the Carnamah Recreation Centre stadium floor for the duration of the show	
(see later fee).	
Casual Fees-	
Kitchen/kiosk— (a) major occasion, including use of	
coolroom if required	54.60
(b) minor use, excluding the coolroom . Barbecues—per occasion	$10.70 \\ 6.90$
Coolroom—per day or part thereof for indi-	0.50
vidual hire	6.90
Function Room— (a) recurring leisure activities such as	
aerobics, Senior Citizens Keep Fit	3.40/hr
(b) meetings per occasion; plus—(c) kitchen if required	$6.80 \\ 3.40$
(d) social functions—where there is no	
food or drink	5.70/hr
drink is served	8.00/hr
(f) Conferences; sales; seminars Stadium—	8.00/hr
(a) whole stadium	8.00/hr
(b) per badminton court Cleaning surcharge	3.40/hr 16.80/hr
Functions for the benefit of children—on	
casual fees	1⁄4 rate

Functions conducted by or for the benefit of	
old-age pensioners—on casual fees	1/2 rate
Changerooms—per changeroom per night for "bunk" facilities	22.80
for built facilities	22.80
Carnamah Recreation Grounds—	
Hockey Club-season fee for hockey field	
for training sessions and playing days	72.00
Basketball Club-season fee for external	
basketball courts for training sessions and playing nights	276.00
Netball Club—season fee for external	210.00
netball courts for training sessions and	
playing days	56.80
Tennis Club—season fee for tennis pavilion and tennis courts—all activities	829.00
General Ground Hire—	829.00
(a) per half day	13.70
(b) per day	27.40
(c) children	no charge
Eneabba Community Centre—	
All sections—social functions	11.50/hr
Cleaning surcharge	16.80/hr
Bus Tours—seasonal fee	5% of
	annual
Eventions for the houseful of shildness	profit
Functions—for the benefit of children Functions—conducted by or for the benefit	1/4 rate
of old-age pensioners	1/2 rate
Badminton—per club session for hall and	/2 1400
kitchen	16.60
Squash—casual hire for hall	3.40/hr
Basketball—casual hire for indoor training	10.30/hr
sessions Meetings—	10.50/nr
(a) per occasion for meeting room and	
kitchen	6.90
(b) per occasion for meeting room only	4.60
Encebbe Community Contra I D	
Eneabba Community Centre and Recreation Grounds	
Football—season fee for Centre and Grounds for home games, training nights	
and after-game functions	346.00
Association Football—for centre and grounds per match	
grounds per match	50.00
General Ground Hire— (a) per half day	12 70
(b) per day	$13.70 \\ 27.40$
(c) children	no charge
Horseman's Club—ground hire for defined	0
and fenced area in use (per annum)	25.20
Eneabba Golf Club—per annum	25.20
Lake Indoon—Entry and Camping Fees—	
Per motor car per day	5.00
Per motor car per overnight stop	7.00
Per motor car per week	20.00
Per larger vehicles—multiples of above	
rates at Ranger's discretion	
Carnamah Caravan Park—	
Caravan/Campers-	
(a) 2 persons no power/day	5.90
(b) 2 persons with power/day	7.50
(c) 2 persons with power/week	46.00
(d) over 2 persons/day/person (extra charge)	1.20 ea
(e) with airconditioning/day	1.20 ea
(extra charge)	2.40
Showers—(f) itinerants/person	1.20
Duplicating Charges—	
<u>Cost of stencil</u>	1.10
Typing (½ hour per stencil)	6.40
Paper per ream (all colours)	10.70
Duplicating (¼ hour/ream)	3.70
Paper may be charged for by— Ream (500 sheets)	10.70
Half ream (250 sheets)	$10.70 \\ 5.30$
Gestnerboard per sheet	0.20
Supply and cut electronic stencil	5.30
	2100
Hire of Regupol Matting—	
Supply, laying and subsequent removal of	
matting in complex stadium (per oc- casion)	200.00
	200.00

Secretarial-

Dog Control Fees and Charges—	
Poundage—	
(a) 1st 24 hours or part thereof (b) each subsequent 24 hour period or	26.00
part thereof	13.00
Dog destruction at owners request	13.00
Catcher's fee per dog	15.00
"Mat" Advertising—	
Quarter page—Commercial	3.70
Quarter page—private	1.60
Full page—privately produced tack-ons, per	5.40
edition	5.40
Sale of Electoral Rolls—	-
Fee per roll	6.40
Research Fee-	
Per half day—staff time	40.00
Carnamah Swimming Pool—	
Season Ticket—	
(a) Family (including children under	
16 years)	74.00
(b) Adult single (16 years and over)	38.00
(c) Child single (15 years and under)	19.00
Half-season Tickets from 1 February-	97.00
(a) Family	37.00 19.00
(b) Adult single (c) Child single	9.50
Session Admittance Fees—	0.00
Non-swimming Adult/*old-age pen-	
sioners	0.70
Adult	1.00
Children (15 years and under) Babes-	
in-arms/prams/pushers	0.70
School or private hire (per day/occasion)	74.00
Out of hours hire reimbursement	Managers
	salary
	Ruling
	Rate

SHIRE OF COOLGARDIE

Acting Shire Clerk

IT is hereby notified for public information that Alan Bruce Wright has been appointed Acting Shire Clerk from 2 August 1989 until further notice.

The appointment of Leslie Peter Strugnell as Shire Clerk/Supervisor is cancelled from that date.

G. E. LITTLE, President.

LOCAL GOVERNMENT ACT 1960

HEALTH ACT 1911

Shire of Dundas

AT a meeting of the Dundas Shire Council held on 17 July 1989 it was resolved that the various rates and charges specified hereunder should be imposed on all rateable property within the district of the Shire of Dundas in accordance with the provisions of the Local Government Act 1960 and the Health Act 1911 for the year ending 30 June 1990.

Dated 18 July 1989.

A. J. SCOTT, President. E. A. GILBERT Shire Clerk.

Schedule of Rates and Charges

General Rates-

Gross Rental Values—11.88 cents in the dollar. Unimproved Values—4.32 cents in the dollar.

Minimum Rates-\$95.00 per assessment.

Rubbish Charges-

Once weekly service per assessment-\$67.00 per 240L MGB.

Eligible Pensioners-\$15.00 per 240L MGB.

Penalty-a 10% penalty will be charged on all rates, excluding eligible pensioners, outstanding as at 31 January 1990.

LOCAL GOVERNMENT ACT 1960 CEMETERIES ACT 1986

Shire of Pingelly

Fees and Charges—Council Facilities

IT is hereby notified for public information that Council has by resolution on 20 July 1989, adopted the Schedule of Fees and Charges as set out below. Dated 24 July 1989.

N. MITCHELL, Shire Clerk.

Schedule of Fees and Charges

Decretaria	
Photocopies—	
Occasional (per page)	0.20
Bulk (add per 15 min. or part)	3.00
Typing (per 15 min. or part)	3.00
Recreation Ground—	
Season Use—	
Football Club	1 200.00
Hockey Club	300.00
Womens Hockey Club	220.00
Cricket Association	725.00
Agricultural Society	400.00
Casual Use—	400.00
Circus Ground (per day)	140.00
Oval (per half day)	60.00
Swimming Pool—	
Session entry	1.00
Spectator/non swimmer	0.50
Swimming classes (School, V.S.C., etc)	0.50
Book of 10 concession tickets	5.00
Season Tickets—	
Individual	30.00
Individual Family (2 Adults + Dep. Children)	90.00
Hire of pool by arrangement (per hour)	25.00
Maximum	125.00
Caravan Park—	
Caravans (powered sites)—	
2 persons per night	6.00
2 persons per week	36.00
each additional person per day	1.00
with airconditioning per day	1.50
Camping (unpowered sites)—	
2 persons per night	4.00
2 persons per night	24.00
each additional person per day	0.70
Showers—itinerants per person	1.00
Hire of Buildings—Town Hall, Pavilion, C Centre.	Community
Bond (Cleaning/Damage)—	
Non resident	100.00
Shire resident	50.00
Shire resident Category A: Major Functions—	00.00
Balls, Cabarets, Weddings, Steak	
Nights, Shows, Parties	88.00
Category B: Minor Functions— Dance Com., Displays, Exhibitions,	
Dance Com., Displays, Exhibitions,	
Commemorative Dinners	38.00
Category C: Other Functions—	
Charitable, Religious Services	15.00
Category D: Recurrent Users-	
Ballet, Aerobics(hourly)	3.50
Category E: Community Service—	0.00
At Shire Clerk's discretion	Free
Category F: Other Charges—	
Partial useage (At Shire Clerk's dis- cretion)	
Permit where liquor sold or served	5.00
Cutlery/Crockery Hire	30.00
Metal chairs delivered(Flat)	10.00

Notes-

1. Bond to be paid on booking, unless a standing bond held.

Claims for credit/refund will not be considered un-2. less notified by the end of the following month.

Pingelly and Moorumbine Cemeteries-

	Pingelly	Moorumbine
Grave-digging to a depth of 1.8		
metres—		
Persons ten years of age		
and over	130.00	145.00
Child under ten years of age	110.00	125.00
Stillborn child	90.00	105.00
For re-opening any grave	130.00	130.00
Extra depth—each 300 mm		
or part of	30.00	45.00
Land for burial—		
2.4 metres x 1.2 metres		20.00
2.4 metres x 2.4 metres		30.00
2.4 metres x 3.6 metres		40.00
Compartment in Niche Wall—		
Single niche compartment		40.00
Double niche compartment		55.00
Other charges payable—		
For burial without due notice.		20.00
Interment of ashes in a grave.		50.00
Permission to erect any monu		10.00
Erection of grave number plat		10.00
Re-instatement of monumer		10100
stone etc where grave re-ope		20.00
Reservation of land for burial		
compartment		10.00
-		

DOG ACT 1976

Shire of Pingelly

IT is hereby notified for public information that the following persons have been appointed under the provisions of the Dog Act 1976 for the Shire of Pingelly. **Registration Officers**

Mr N. Mitchell, Mr P. S. Jas, Mrs J. L. Pedlar, Mrs J. L. English, Mr P. M. Narducci, Mr R. J. Larkman. Authorised Officers-

Mr M. J. Messenger, Mr P. M. Narducci, Mr R. J. Larkman.

All previous appointments are hereby cancelled.

N. MITCHELL, Shire Ćlerk.

DOG ACT 1987

Shire of Serpentine-Jarrahdale

IT is hereby notified for public information that the following person has been appointed Registration Officer under the provisions of the Dog Act 1987 for the Municipality of the Shire of Serpentine-Jarrahdale-

Miss Jodie Forsyth.

The following persons are no longer Registration Officers

SHIRE OF SERPENTINE-JARRAHDALE

Authorised Officer

IT is hereby notified for public information that Mr Stanley

William Hayes has been appointed by the Shire of Serpen-tine-Jarrahdale as an Authorised Officer to exercise powers

relating to sections 245 (A), (4) and (5) and 646 4(B) of the

Mrs Yvonne Ganfield.

Miss Kerrie Baldwin.

Local Government Act 1960.

N. D. FIMMANO, Shire Clerk

NED FIMMANO,

Shire Clerk.

LOCAL GOVERNMENT ACT 1960

City of Bayswater

Memorandum of Imposing Rates

To whom it may concern.

AT at meeting of the Bayswater City Council held on 4 July 1989, it was resolved that the rates and charges specified hereunder be imposed on all rateable property within the bistrict of the City for the period 1 July 1989 to 30 June 1990, in accordance with the Local Government Act.

In accordance with the provision of section 548B of the Local Government Act 1960, the change to rating on the basis of valuations on gross rental shall, in relation to rate-able land in the district, being the final year of rating of a three year phase-in period.

Differentiating general rates in accordance with section 548 (4b) of the Local Government Act shall be imposed according to the purpose for which the land is zoned and pursuant to section 548 (4c) the approval of the Minister for Local Government has been obtained.

Dated 19 July 1989.

J. B. D'ORAZIO, Mayor. K. B. LANG, Town Clerk.

Schedule of Rates and Charges Levied Differentiating General Rates

Land Zone (District Scheme No. 21)	Rate in the Dollar—Gross Rental Values	Minimum Rates for each separate lo- cation, lot or other piece of rateable land
Land Zone—		\$
Residential	0.093~707	275
Hotel	$0.089\ 022$	
Business	0.062 806	350
Office	0.062 806	350
Show-		
room/Warehouse	0.062 806	_
Public Purpose	0.089 022	365
Service Station		
Light Industry	0.061 953	450
General Industry		450
Special Purpose		595
Reserve—		
Controlled Access		
Highways	0.093 707	275

Rubbish Charges (One service per week)-

\$99.50 per annum-Household.

\$150.00 per annum—Business.

LOCAL GOVERNMENT ACT 1960

City of Fremantle

Memorandum of Imposing Rates

To whom it may concern.

AT a Special Meeting of the Fremantle City Council held on Monday, 10 July 1989, it was resolved that the rates and charges specified hereunder be imposed on all rateable prop-erty within the district of the Municipality in accordance with the provisions of the Local Government Act 1960 for the year ending 30 June 1990.

> J. A. HOBSON. Deputy Mayor.

Schedule Differentiating General Rates-

Zone Group 1-

Residential Land Zone-Rate in dollar: 11.05 cents on Gross Rental Value subject to a minimum rate of \$300 per lot, location or other piece of land.

Residential.

Residential/Development.

Zone Group 2-

- Business and General Land Zone—Rate in dollar: 14.34 cents on Gross Rental Value subject to a minimum rate of \$350 per lot, location or other piece of land. Central Business.
- Inner Urban.

Local Centre.

Lical Centre

Local Reserve.

Local Reserve Open Space

Regional Reserve.

- Zone Group 3—
 - General Industry Land Zone—Rate in dollar: 17.24 cents on Gross Rental Value subject to a minimum rate of \$350 per lot, location or other piece of land.

Industry.

Penalty on overdue rates—10 per cent penalty will be imposed on all outstanding rates as at 31 january 1990 except those rates where persons are entitled to a rabate or deferment under the Pensioners' Rates (Rebates and Deferments) Act 1966.

LOCAL GOVERNMENT ACT 1960 HEALTH ACT 1911

City of Melville

Memorandum of Imposing Rates

To whom it may concern.

AT the meeting of the City of Melville held on 11 July 1989 it was resolved that the rates and charges as specified hereunder should be imposed on all rateable property within the City of Melville in accordance with the provisions of the Local Government Act 1960 and the Health Act 1911 for the year ending 30 June 1989.

> M. J. BARTON, Mayor.

GARRY G. HUNT, City Manager/Town Clerk.

Schedule of Rates and Charges

- Zone Group 1-
 - Residential, Industrial, Commercial and Special Zones—

Improved Land-

7.700 4 cents in the dollar on gross rental values subject to a minimum rate of \$260 per lot, location or other piece of land.

Zone Group 2—

Residential-

Unimproved— 9946.8 cents in th

9.946 8 cents in the dollar on gross rental values subject to a minimum rate of \$300 per lot, location or other piece of land.

Zone Group 3-

Industrial/Commercial, Special Zones-

Unimproved Land—

9.946 8 cents in the dollar on gross rental values subject to a minimum rate of \$380 per lot, location or other piece of land.

Rubbish Service Charge-

Rateable Property-

- \$72 per annum for one standard weekly removal of a 240 litre container.
- Eligible pensioners entitled to a concessional rate of \$36 per annum for one standard weekly removal.

Non-Rateable Properties-

\$145 per annum for one standard weekly removal of a 240 litre container.

Bulk Rubbish Disposal-

\$12 per serivce—one bin of 1.5 cubic metre capacity.

\$18 per service—one bin of 3 cubic metre capacity.

\$48 per service—one bin of 4 cubic metre capacity.

LOCAL GOVERNMENT ACT 1960

City of Perth

Memorandum of Imposing Rates

AT a special meeting of the Council of the City of Perth held on 17 July 1989 it was resolved that the rates and charges specified hereunder should be imposed on all rateable properties within the district of the municipality for the period 1 July 1989 to 30 June 1990 in accordance with the Local Government Act 1960, the City of Perth Endowment Lands Act 1920 and the Health Act 1911.

> CHARLES HOPKINS, Lord Mayor. R. F. DAWSON, Chief Executive/Town Clerk.

Schedule of Rates and Charges Levied

- (a) General rate of 7.929 cents in the dollar on the gross rental value of all the rateable land within the City of Perth with the exception of the land specified in the preamble of the City of Perth Endowment Lands Act 1920. The said rate, other than removals of refuse of a special nature such as tree prunings, abnormal trade or commercial waste.
- (b) General rate of 0.747 cents in the dollar on the unimproved value of all rateable land specified in the preamble to the City of Perth Endowment Lands Act 1920. The said rate, including cost of removal and disposal of refuse, other than removals of refuse of a special nature such as tree prunings, abnormal trade or commercial waste.
- Minimum Rate—A minimum rate of \$175 per annum be imposed, pursuant to section 552 of the Local Government Act 1960 in respect of any rateable land.

Rubbish Charge-Unrated Properties-

- (i) Where the Council supplies carts—\$1.90 per cart clearance, the minimum charge being for one cart clearance per week.
- (ii) Where user supplies carts—\$1.65 per cart clearance, the minimum charge being for one cart clearance per week.
- Penalty for Unpaid Rates—A penalty of 10 per cent of rates owing will be imposed for any rates remaining unpaid at 31 January 1990 in accordance with section 550A of the Local Government Act 1960.

LOCAL GOVERNMENT ACT 1960 HEALTH ACT 1911

Shire of Coolgardie

Memorandum of Imposing Rates

AT a Meeting of the Council of the Shire of Coolgardie held on 13 July 1989 it was resolved that the rates specified hereunder, should be imposed on all rateable property within the District of the Muncipality for the financial year ending 30 June 1990 in accordance with the provisions of the Local Government Act 1960 and the Health Act 1911.

G. E. LITTLE,

President.

L. P. STRUGNELL,

Shire Člerk.

Schedule of Rates and Charges Levied

General Rates—

7.935 cents in the dollar for Gross Rental Value. 9.578 cents in the dollar for Unimproved Values.

Minimum Rate—\$75 per lot or location.

Rubbish Charge-

00101	onango	
(a)	Domestic Rubbish charge—	\$
	240 litres picked up once weekly	75.00
	additional service	73.56
(b)	Commercial Rubbish Charge—	
	240 litre—	
	one service	75.00
	additional service	78.56

Bulk Bins 1.1 m³---

Bin Rental	52.00
One Service	307.00
Two Services	614.00
Three Services	920.00

A 50% discount on rubbish charges to apply to those pensioners who qualify under the Pensioners Rate Rebate Act for a rate rebate.

LOCAL GOVERNMENT ACT 1960

HEALTH ACT 1911

Shire of Coorow

Memorandum of Imposing Rates

To whom it may concern.

AT a meeting of the Coorow Shire Council held on 25 July 1989, it was resolved that rates and charges specified hereunder be imposed on all rateable property within the Municipality in accordance with the provisions of the Local Government Act 1960, and Health Act 1911.

Schedule of Rates and Charges

General Rate—

11.183 7 cents in the dollar on Unimproved Values.

9.24 cents in the dollar on Gross Rental Values.

Minimum Rate-

- Coorow, Greenhead, Leeman and Marchagee Townsites. All Mining Tenements/Leases—two hundred and fifty dollars (\$250) per Lot, location or other piece of land.
- Rural/Agricultural Land and other specific land not within Townsites—one hundred and fifty dollars (\$150) per Lot, location or other piece of land.
- Gunyidi Townsite—fifty dollars (\$50) per Lot, location or other piece of land.

Differential Rate-Loan No. 63-

0.174 9 cents in the dollar on Unimproved Values.

0.53 cents in the dollar on Gross Rental Values.

Discount—Discount of ten per cent allowed on current rates paid in full within thirty days of issue.

Penalty on Overdue Rates—A penalty of ten per cent will be applied to all rates outsanding as at 31 January 1990, except for amounts owed by eligible pensioners.

Rubbish Charges-

Domestic-\$64.00 per annum, weekly service.

Domestic (Pensioners)—\$32.00 per annum, weekly service.

Commercial—\$129.00 per annum, twice weekly service. Coorow Bowling Club, Coorow Golf Club—\$32.00 per annum.

Dated 25 July 1989.

A. C. KAU, President. S. N. HAZELDINE, Shire Clerk.

LOCAL GOVERNMENT ACT 1960 Shire of Dandaragan

Memorandum of Imposing Rates

To whom it may concern.

AT a Meeting of the Dandaragan Shire Council held on 18 July 1989, it was resolved that the rates specified hereunder should be imposed on all rateable property within the District of the Shire of Dandaragan in accordance with the provisions of the Local Government Act 1960.

Dated 19 July 1989.

G. SNOOK, President. B. J. GOLDING, Shire Clerk.

Schedule of Rates Levied

General Rates-

- 1.699 cents in the dollar on Unimproved Value.
- 9.567 cents in the dollar on Gross Rental Value.
- 0.009.86 cents in the dollar on differential rate on the Prescribed Area, Cervantes Townsite.

Minimum Rate-

\$160.00 Lot or Location.

\$200.00 Mineral Claims.

Discount of 10 per cent allowed for payment in full within 30 days of service of the Annual Rate Notice.

Penalty of 10 per cent will be imposed on all rates remaining after 31 January 1990.

LOCAL GOVERNMENT ACT 1960 HEALTH ACT 1911 COUNTRY TOWNS SEWERAGE ACT 1948

Shire of Jerramungup

Memorandum of Imposing Rates and Charges

To whom it may concern.

AT a Meeting of the Shire of Jerramungup held on 19 July 1989, it was resolved that the Rates and Charges specified hereunder should be imposed on all rateable property within the district of the Shire of Jerramungup for the year ended 30 June 1990 in accordance with the provisions of the Local Government Act 1960, the Health Act 1911 and the Country Towns Sewerage Act 1948.

Dated 20 July 1989.

G. L. HOUSTON, President. F. J. PECZKA, Shire Clerk.

Schedule of Rates and Charges 1989-90

General Rate—

- Townsite—12.78 cents in the dollar on the Gross Rental Value of properties.
- Rural Land-5.59 cents in the dollar on the Unimproved Value of properties.
- Minimum Rates—Throughout all Wards—\$150.00 per lot or location.
- Rubbish Charge-\$56.00 per annum for one standard bin removed per week.
- Discount—Ten per cent discount will be allowed on current General Rates only (except Sewerage Rates) and in excess of the minimum rate if paid on full within 35 days from the date of service of the Assessment Notice and closing at 4.00 pm on the expired discount date.
- Penalty—A penalty of 10 per cent will be imposed on all Rates outstanding and in arrears as at 4.00 pm on 31 January 1990. (Eligible pensioners excepted.)

Sewerage Rates-

Jerramungup Townsite (Prescribed Area)-

7.63 cents in the dollar on Gross Rental Values.

Minimum Rates—Vacant Land— \$50.00 for domestic land properties.

\$102.00 for all other properties.

Service Charges for Non-Rated Properties-

Commercial nature-\$515.00 per connection.

Institutional and Recreational type-

\$93.00 first major fixture.

\$41.00 for each additional fixture.

LOCAL GOVERNMENT ACT 1960 HEALTH ACT 1911 Shire of Leonora

Memorandum of Imposing Rates

To whom it may concern.

AT a meeting of Leonora Shire Council held on 18 July 1989, it was resolved that the rates and charges specified hereunder should be imposed on all rateable property within the district of the Municipality of the Shire of Leonora, in accordance with the provisions of the Local Government Act 1960 and Health Act 1911.

Dated 19 July 1989.

W. BIGGS, President. E. B. PEGG, Acting Shire Clerk.

Gross Rental Value—16.4 cents in the dollar. Unimproved Value—16.4 cents in the dollar.

Specified Area—

Gross Rental Value rate-0.012 1 cents in the dollar.

Minimum Rate—

\$75 per assessment.

Rubbish Charges-

Domestic—\$85 per annum. Commercial—\$270 per annum.

LOCAL GOVERNMENT ACT 1960

HEALTH ACT 1911

Shire of Narembeen

Memorandum of Imposing Rates

AT a Meeting of the Narembeen Shire Council held on Friday, 14 July 1989 it was resolved that the rates and charges specified hereunder shall be imposed on all rateable property within the Municipality in accordance with the provision of the Local Government Act 1960 and the Health Act 1911.

> R. B. PARSONS, President. V. EPIRO, Shire Clerk.

Schedule of Rates Levied

Rural Ward General Rate—3 cents in the dollar on unimproved values.

Town Ward General Rate—8.96 cents in the dollar on gross rental values.

Minimum Rate—\$130 per assessment.

Discount—Seven (7) per cent on all current rates paid in full prior to or on 29 September 1989.

Rubbish Removal—\$65 per annum for weekly removal of mobile bin.

LOCAL GOVERNMENT ACT 1960 HEALTH ACT 1911

Shire of Mingenew

Memorandum of Imposing Rates

AT a meeting of the Mingenew Shire Council held on 19 July 1989 it was resolved that the rates and charges specified hereunder should be imposed on all rateable property within the district of the Municipality in accordance with the Local Government Act 1960.

Dated 25 July 1989.

T. WARD, President. L. I. LOOKE, Shire Clerk.

Schedule of Rates

General rate in the rural area—3.04 cents in the dollar on unimproved values.

Townsites—Mingenew and Yandanooka—8.5 cents in the dollar on the gross rental value.

Minimum Rate—

Mingenew and Yandanooka Townsites—\$25 per lot. Rural Areas—\$25 per assessment.

Rubbish Removals—\$47 per annum per standard removal in Mingenew Townsite.

Discount—10 per cent on all current rates excluding minimums paid in full on or before 30 September 1989.

Penalty—10 per cent chargeable on all rates remaining unpaid after 31 January 1990 except for those owed by eligible pensioners.

LOCAL GOVERNMENT ACT 1960 HEALTH ACT 1911

Shire of Merredin

Memorandum of Imposing Rates

To whom it may concern.

AT a meeting of the Merredin Shire Council held on 25 July 1989 it was resolved that the rates and charges specified hereunder should be imposed on all rateable property within the district of the Shire of Merredin in accordance with the provisions of the Local Government Act 1960 and the Health Act 1911.

Dated 26 July 1989.

R. B. HAYES-THOMPSON,

President.

R. LITTLE, Shire Clerk.

Schedule of Rates and Charges Levied

General and Mining Rates—5.8 cents in the dollar on the unimproved value.

Urban Farmland—1.6 cents in the dollar on the unimproved value.

Discount: Five per cent on all current rates paid in full within 35 days of assessment service date.

Penalty: Ten per cent on all rates remaining unpaid after 31 January 1990.

Rubbish Charges-

Domestic one weekly service \$65 per annum.

Commercial twice weekly service \$130 per annum.

LOCAL GOVERNMENT ACT 1960

HEALTH ACT 1911

Shire of Plantagenet

Memorandum of Imposing Rates and Charges

To whom it may concern.

AT a meeting of the Plantagenet Shire Council held on 18 July 1989, it was resolved that all rates and charges specified hereunder be imposed on all rateable property within the Shire in accordance with the provisions of the Local Government Act 1960 and the Health Act 1911.

Dated 19 July 1989.

P. L. SKINNER, President. C. E. NICHOLLS, Shire Clerk.

Schedule of Rates and Charges

General Rate-2.11 cents in the dollar on unimproved values.

Minimum Rates—

\$120.00 per Lot or Location for Mount Barker Townsite.

\$120.00 per Rural Assessment.

\$80.00 per Assessment for the Townsites of Kendenup, Narrikup and Rocky Gully. Discount—A discount of 10 per cent shall be allowed on current rates if received on or before 29 September 1989

Penalty on Overdue Rates—A penalty of 10 per cent will be applied to all rates owing at 31 January 1990, eligible pensioners excepted.

Refuse Services and Rubbish Collections-

- Business Premises—General Health Rate \$54.00 per annum.
- Household (other than Pensioners)—Weekly service \$54.00 per annum.
- Household (eligible Pensioners)—Weekly service \$27.00 per annum.
- Waste Removal (Hospital)—\$840.00 per annum blanket charge.

LOCAL GOVERNMENT ACT 1960 HEALTH ACT 1911

Shire of Pingelly

Memorandum of Imposing Rates

To whom it may concern.

AT a meeting of the Pingelly Shire Council, held on 20 July 1989, it was resolved that the rates and charges specified hereunder should be imposed on all rateable property within the district of the Municipality in accordance with the provisions of the Local Government Act 1960 and the Health Act 1911.

Dated 24 July 1989.

R. F. O'BRIEN,

President. N. MITCHELL.

Shire Ćlerk.

Schedule of Rates and Charges Levied

General Rates—

13.6 cents in the dollar on Gross Rental Valuations.1.9 cents in the dollar on Unimproved Valuations.

Minimum Rates—

\$100.00 in any location, lot or other piece of land.

Rubbish Removal Rates (for Mobile Garbage Bin)-

\$60.00 per annum for existing services, or \$6.00 per month or part thereof for new services.

Discount-

A discount of ten per cent (10%) will be allowed on all rates paid in full within 35 days of the date of issue of the rates notice.

Penalty-

A penalty of ten per cent (10%) will be applied to all rates owing as at 31 January 1990, excluding eligible pensioners.

LOCAL GOVERNMENT ACT 1960 HEALTH ACT 1911

Shire of Roebourne

Memorandum of Imposing Rates for Financial Year 1989-90

AT a meeting of the Roebourne Shire Council, held on 19 July 1989, it was resolved that the rates and charges specified hereunder should be imposed on all rateable property within the district of the municipality, in accordance with the provisions of the Local Government Act 1960 and the Health Act 1911.

B. F. CONNELL, President. F. J. GOW, Shire Clerk.

Schedule of Rates and Charges

General Rate-

- 13.25 cents in the dollar on the gross rental value of rateable property.
- 5.5 cents in the dollar on the unimproved value of pastoral leases, locations and mining tenements.

Minimum Rates-

- \$300.00 on any lot within the townsites of Dampier, Karratha, Roebourne, Wickham and Point Samson and Urban Locations.
- \$10.00 on any lot in the townsite of Cossack and on assessments using unimproved values.
- Penalty—A penalty of 10 per cent will be charged on rates outstanding as at 31 January 1990 or three months after service of the notice, whichever is the latter.
- Rubbish Charges—The following charges are prescribed for the removal of house and trade refuse and other rubbish from premises situate within the aforesaid parts of the said districts of the Shire of Roebourne, namely—
 - (A) Premises within townsites which are not permitted to be rated—
 - \$1.95 for each daily emptying by the Shire of Roebourne of a receptacle provided by an occupier in accordance with By-law 12 hereof.
 - (2) \$11.20 per cubic metre for the removal by the Shire of Roebourne of other trade refuse.
 - (B) Special areas not rateable under the gross rental value system as prescribed by the Local Government Act.
 - A charge set by the Shire taking into account the time taken for travelling, collecting and tip maintenance.

LOCAL GOVERNMENT ACT 1960

Shire of Mundaring

Notice of Intention to Borrow

- 1. Proposed Loan No. 151 of \$330 000
- 2. Proposed Loan No. 152 of \$116 000

PURSUANT to section 610 of the Local Government Act 1960, the Council of the Shire of Mundaring hereby gives notice that it proposes to borrow money by the sale of debenture on the following terms and for the following purposes—

Terms-

- \$330 000.00 for a period of 10 years repayable at the office of the Council by 20 equal halfyearly instalments of principal and interest.
- 2. \$116 000.00 for a period of five years repayable at the office of the Council by 10 equal halfyearly instalments of principal and interest.

Purpose—

- 1. Road construction.
- 2. Recreation Reserve construction.

Plans, specifications and estimates as required by section 609 of the Act are open for inspection by ratepayers at the office of the Council during office hours for 35 days after publication of this notice.

The loans are to be funded by Westpac Banking Corporation in January 1990 and will be renegotiated in four years time and two years time respectively at the interest rates then applicable.

Dated 23 July 1989.

R. F. WAUGH, President.

M. N. WILLIAMS, Shire Clerk.

CONTROL OF VEHICLES (OFF-ROAD AREAS) ACT 1978

Notice Establishing Prohibited Areas

Shire of Greenough

PURSUANT to the powers conferred on me by section 16 of the Control of Vehicles (Off-road areas) Act 1978, and after seeking the advice of the Advisory Committee pursuant to section 18 (1) of that Act and with the consent of the Lieutenant Governor and Administrator, I, Kay Hallahan, being the Minister as defined by section 3 of that Act, hereby establish the land specified in the second column of Schedule A and as depicted in Schedule B of this notice as prohibited areas for the purpose of that Act, in relation to all vehicles.

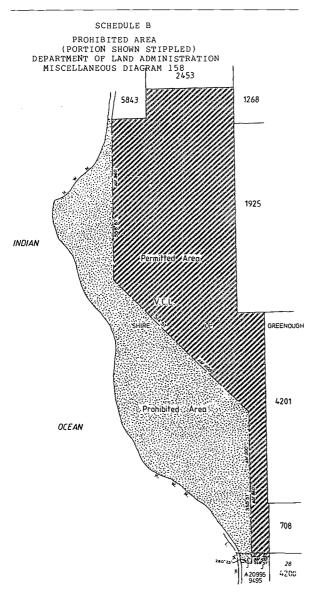
KAY HALLAHAN, Minister for Local Government.

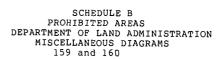
Schedule A Prohibited Areas

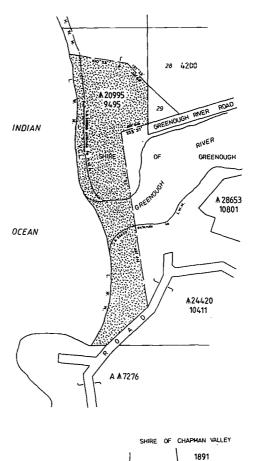
Item Specification of Prohibited Areas

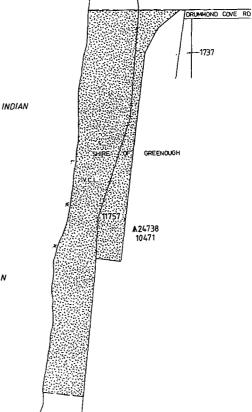
- 1. All that portion of land comprising portion of Victoria Location 9495 (Reserve 20995) and Vacant Crown Land as delineated and shown stippled on Department of Land Administration Miscellaneous Diagram 158.
- All that portion of land comprising portion of Victoria Location 9495 (Reserve 20995), portion of Location 10411 (Reserve 24420), Vacant Crown Land and portion of Greenough River, as delineated and shown stippled on Department of Land Administration Miscellaneous Diagram 159.
 All that prating of land comprising Victoria Location and Statement of Land Administration Miscellaneous Diagram 159.
- All that portion of land comprising Victoria Location 11757 and Vacant Crown Land as delineated and shown stippled on Department of Land Administration Miscellaneous Diagram 160.
- All that portion of land comprising portion of Victoria Location 11687 (Reserve 39738) and Vacant Crown Land as delineated and shown stippled on Department of Land Administration Miscellaneous Diagram 161.

Department of Land Administration Public Plans: Geraldton and Environs 1:10 000 4.2 Geraldton and Environs 1:2 000 16.05 Geraldton and Environs 1:2 000 15.26 Geraldton and Environs 1:2 000 15.27 Geraldton and Environs 1:2 000 Pt 15.10 Geraldton and Environs 1:2 000 15.11 Geraldton and Environs 1:2 000 15.12 Geraldton and Environs 1:2 000 15.12 Geraldton and Environs 1:2 000 16.10

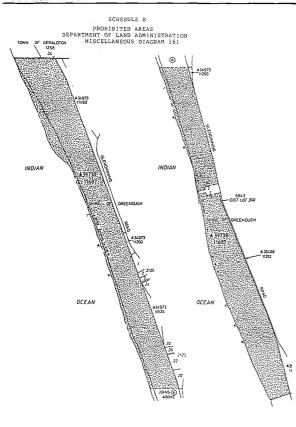


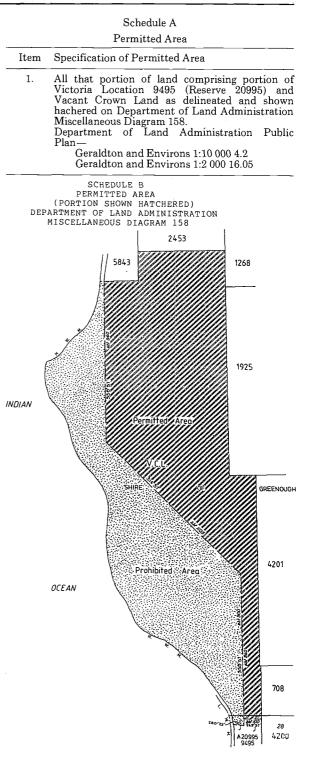






OCEAN





CONTROL OF VEHICLES (OFF-ROAD AREAS) ACT 1978

Notice Declaring Permitted Area Shire of Greenough

PURSUANT to the powers conferred on me by section 12 of the Control of Vehicles (Off-road areas) Act 1978, and after seeking the advice of the Advisory Committee pursuant to section 18 (1) of that Act and with the consent of the Lieutenant Governor and Administrator, I, Kay Hallahan, being the Minister as defined by section 3 of that Act, hereby declare that the land specified in the second column of Schedule A and as depicted in Schedule B of this notice to be a permitted area for the purpose of that Act, in relation to all off-road vehicles.

> KAY HALLAHAN, Minister for Local Government.

LOCAL GOVERNMENT ACT 1960

LOCAL GOVERNMENT REGIONAL DISTRICT ORDER 1989

MADE by His Excellency The Lieutenant Governor and Administrator in Executive Council under section 697 of the Local Government Act.

Citation

1. This Order may be cited as the Local Government Regional District Order 1989.

Western Metropolitan Regional District constituted

2. The Western Metropolitan Regional District proposed in the Constitution Agreement entered into by the municipalities of the City of Subiaco and Towns of Claremont, Mosman Park and Cottesloe and the Shire of Peppermint Grove and approved by the Minister for Local Government is hereby constituted.

By His Excellency's Command,

G. PEARCE, Clerk of the Council.

DOG ACT 1976

Municipality of the City of Fremantle

By-law Relating to the Care and Control of Dogs

IN pursuance of the powers conferred upon it by the abovementioned Act and all other powers enabling it, the Council of the abovementioned Muncipality hereby records having resolved on 2 March 1989 to make and submit for confirmation by the Lieutenant-Governor and Administrator the following amendments to the By-law relating to the Care and Control of Dogs, published in the *Government Gazette* on 28 February 1988.

Clause 2 (ii) is amended by deleting the words "Scott Street" in the third line and replacing them with the words "Douro Road"

The Seventh Schedule: is amended by the addition of the following words-

1586

South Beach Reserve 1247from the prolongation of the southern boundary of Douro Road to the prolongation of the southern boundary of Scott Street.

Dated this 16th day of May 1989.

The Common Seal of the City of Fremantle was hereunto affixed in the presence of-

[L.S.]

JOHN A. CATTALINI, Mayor. M. J. CAROSELLA Town Ćlerk.

Recommended-

KAY HALLAHAN, Minister for Local Government.

Approved by His Excellency The Lieutenant Governor and Administrator in Executive Council this 25th day of July 1989.

G. PEARCE, Clerk of the Council.

LOCAL GOVERNMENT ACT 1960

Municipality of the City of Melville

Bylaws Relating to Signs, Hoardings and Bill Posting

IN pursuance of the powers enabling it by the above mentioned Act and all other powers enabling it, the council of the above mentioned municipality hereby records having resolved on the fourteenth (14th) day of March 1989 to make and submit for confirmation by the Lieutenant Governor and Administrator, the following amendments to the above mentioned bylaws.

1. The fees in the second schedule are amended to-

Scale of Fees

	\$
Pylon or tower sign	25.00
Oversized pylon or tower sign	40.00
Illuminated sign—	
On roof	40.00
Under verandah	10.00
Other	20.00
Development sign	40.00
Development sign Sign panel	5.00
Hoardings (per annum)	50.00
Hoardings (per annum) Any other sign	25.00
Sale signs (per six months)	
1.8 square metres to 4.0 square metres	25.00
4.1 square metres to 10.0 square metres	40.00
10.1 square metres to 18.0 square metres	50.00

2. Inserting of the definition "portable sign" in the interpretation after the definition of "institutional sign"

"portable sign" means a sign-

(a) that is not affixed to a building, post, wall or fence; and

(b) which only advertises a product or service available on the land upon which it is erected or upon land immediately adjacent to its location.

3. By inserting a new bylaw "portable signs" after "institutional sign" and numbered 5.9A.

"portable signs shall–

- (a) not be greater than 1.0 square metre in area; and
- (b) not be placed on any street, way, footpath, verge or private property unless the prior written approval of the council has been obtained; and
- be limited to advertising goods or services available on the land upon which it (c) is erected or land immediately adjacent thereto".

4. By amending clause 5.13 to read—

5.13 sale signs—

- 5.13.1 subject to the issue of a licence pursuant to the provisions of these bylaws, a person may erect a sale sign not exceeding 18.0 square metres in area.
- 5.13.2 signs less than 1.8 square metres in area are exempt from the provisions of this bylaw.

Dated this nineteenth day of April 1989.

The Common Seal of the City of Melville was here to affixed in the presence of—

[L.S.]

J. F. HOWSON, Mayor. GARRY G. HUNT, City Manager/Town Clerk.

Recommended-

KAY HALLAHAN, Minister for Local Government.

Approved by His Excellency the Lieutenant Governor and Administrator in the Executive Council this 25th day of July 1989.

G. PEARCE, Clerk of the Council.

DOG ACT 1976

The Municipality of the Town of Northam

By-laws Relating to Dogs

IN pursuance of the powers conferred upon it by the abovementioned Act and of all other powers enabling it, the Council of the abovementioned Municipality hereby records having resolved on 28th February, 1989 to make and submit for confirmation by the Lieutenant Governor and Administrator the following amendment to the By-laws—

The By-laws of the Town of Northam published in the *Government Gazette* on 12 June 1981 are hereby amended in the following manner—

First Schedule is amended as follows—

- (a) by deleting \$15.00 and inserting \$20.00 for the seizure and impounding of a dog;
- (b) by deleting \$3.00 and inserting \$5.00 for the sustenance and maintenance of a dog in a pound per day or part of a day;
- (c) by deleting \$20.00 and inserting \$50.00 for an approved kennel establishment licence and for the renewal of an approved kennel establishment licence.

Dated this 6th day of April, 1989.

The Common Seal of the Town of Northam was hereunder affixed by authority of a resolution of Council in the presence of—

[L.S.]

V. S. OTTAWAY, Mayor. B. H. WITTBER, Town Clerk.

Recommended—

KAY HALLAHAN, Minister for Local Government.

Approved by His Excellency the Lieutenant Governor and Administrator in Executive Council this 25th day of July 1989.

G. PEARCE, Clerk of the Council.

DOG ACT 1976

Municipality of the Town of Albany By-laws Relating to Dogs (No. 25)

IN pursuance of the powers conferred upon it by the abovementioned Act and all other powers enabling it, the Council of the Town of Albany hereby records having resolved on 28 June 1988 and 24 January 1989 to revoke the adoption of the By-laws Relating to Dogs (No. 25) as published in the *Government Gazette* of 14 October 1977 and amended by notices published in the *Government Gazettes* dated 17 December 1982 and 13 January 1984, and to make and submit for confirmation of the Lieutenant-Governor and Administrator, the following Bylaws—

Part 1—General

Citation

1. These by-laws may be cited as the Town of Albany By-laws Relating to Dogs (No. 25). Interpretation

2. In these by-laws, unless the content otherwise requires-

- "Act" means the Dog Act 1976 as amended;
- "Council" means the Council of the Municipality of the Town of Albany.

3. The land specified in the Second Schedule to these By-laws is designated as dog exercise areas for the purposes of the Dog Act 1976. The exercising of dogs in dog exercise areas shall be subject to the provisions of the Dog Act.

Part II-Regulation of Dog Kennels

4. Where the owner or occupier of any premises wishes to keep more than two dogs over the age of 3 months on the premises at any one time and those premises have not been granted an exemption pursuant to section 26 (3) of the Act, he shall make application to Council for such premises to be licensed as an approved kennel establishment.

- 5. A licensed kennel or kennels shall comply with the following conditions-
 - (a) Each kennel shall have a yard appurtenant thereto.
 - (b) Each kennel and each yard and every part thereof shall not be at any less distance than 2 metres from the boundaries of the land in the occupation of the occupier.
 - (c) Each kennel and each yard and every part thereof shall not be any less distance than 20 metres from any road or street to which the premises has its main frontage provided that in the case of a corner allotment, no part of any kennel or yard shall be at any less distance than 5 metres from the side boundary to which the premises has its secondary frontage.
 - (d) Each kennel and each yard and every part thereof shall not be at any less distance than 10 metres from any dwelling, church, school room, factory, dairy or premises whatsoever wherein food is manufactured, prepared, packed or stored for human consumption.
 - (e) The walls shall be constructed of concrete, brick or stone on all sides and finished with smooth, impervious render.
 - (f) The roof shall be constructed of an approved impervious material.
 - (g) All external surfaces of a kennel shall be painted with good quality paint and repainted when directed by an authorised person of the Council.
 - (h) The lowest internal height shall be at least two metres from the floor.
 - (i) Each yard shall be securely fenced with a fence not less than two metres in height constructed of materials approved by Council.
 - (j) Gates shall be provided and be fitted with proper catch for means of fastening.
 - (k) The upper surface of the floor of each kennel shall be at least ten centimetres above the surface of the surrounding ground and shall be constructed of granolithic cement finished to a smooth surface having a fall of not less than 1 in 100 to a drain which shall be properly laid, ventilated and trapped, and all floor washings shall pass through this drain and shall be disposed of in accordance with the Health requirements of the Council.
 - (l) At least two and one half square metres of the floor of any yard adjacent to the kennel floor shall be constructed in the same manner as the floor of the kennel.
 - (m) For each dog kept therein every kennel shall have not less than two square metres of floor space and every yard not less than 10 square metres.
 - (n) All kennels and yards and all feeding and drinking utensils shall be maintained in a clean condition and cleansed and disinfected when so ordered by an authorised person of the Council.
 - (o) Reticulated water must be available at the kennel via a properly supported stand pipe and hose cock for the hosing down of the kennel and the floored yard.

6. The occupier of any premises shall maintain any area of those premises frequented or occupied by a dog or dogs in a clean condition to the satisfaction of Council. Refuse, dog faeces and food wastes must be disposed of daily in a manner approved by Council. Odours, fleas, flies and other vermin must be effectively controlled.

7. Any dog kennel registered by Council may be inspected by an authorised person of the Council and if the premises are not kept to the standard specified, the Council may not renew registration.

Part III—Impounding of Dogs

8. The Council may establish and maintain a pound or pounds for the impounding of dogs seized pursuant to the provisions of the Act.

9. The poundkeeper and other authorised officers of Council are the only persons permitted to release a dog from any pound.

10. The poundkeeper shall be in attendance at the pound for the release of dogs at such times and on such days of the week as shall be determined by the Council and displayed at the pound.

11. Any person applying for the release of a dog retained and impounded shall prove to the satisfaction of the poundkeeper or other officers authorised by the Council the ownership of the dog and his authority to take delivery of it. The poundkeeper or officer may accept such proof as he considers satisfactory and no person shall have any right of action against him or the Council in respect of the release of a dog in good faith.

12. No dog shall be released from the pound unless it is wearing its current registration disc and all fees pertaining to the seizure and detention of the dog are paid.

13. The payment of fees in respect of the seizure, care, detention or destruction of a dog shall not relieve the owner of liability to a penalty under the Act, Dog Act Regulations or these By-laws.

First Schedule

Fees

For the seizure and/or impounding of a dog—\$40.00. For the sustenance and maintenance of a dog in a pound—\$10.00 per day or part thereof.

Second Schedule

Dog Exercise Areas

1. Part of Reserve No. 14789 (Middleton Beach) in an area delineated between the prolongation of Griffiths Street to the high watermark of Middleton Bay to the north, and the prolongation of the northern boundary of Lot 1340 Reserve 36320 (Middleton Beach Caravan Park) to the high watermark of Middleton Bay to the south.

- 2. Reserve No. 36617, Lot 7457 Orana.
- 3. Reserve No. 25356, Clifton Street, Lockyer.
- 4. Reserve No. 25382, Apex Park (Place of Heritage Value), Lockyer.
- 5. Reserve No. 35088, Lot 7380 bordered by Barnesby Drive and Yakamia Creek, Yakamia.
- 6. Foundation Park, Parade Street.
- 7. Drain Reserve No. 7229 on Lots 312 and 315 Cockburn Road, Mira Mar.

Dated 9 June 1989.

The Common Seal of the Town of Albany was hereunto affixed by authority of the Council in the presence of— [L.S.]

> A. G. KNIGHT, Mayor. M. A. JORGENSEN, Town Clerk.

Recommended for approval—

KAY HALLAHAN, Minister for Local Government.

Approved by His Excellency the Lieutenant-Governor and Administrator in Executive Council, 25 July 1989.

G. PEARCE, Clerk of the Council.

CEMETERIES ACT 1986

Municipality of the Shire of Northampton

By-laws Relating to Northampton Public Cemetery

IN pursuance of the powers conferred upon it by the abovementioned Act, and all other powers enabling it, the Council of the Shire of Northampton, acting as the Northampton Cemetery Board hereby records having resolved on 21 April 1989 to submit to The Lieuten-ant-Governor and Administrator the following amendments to the above by-laws which were published in the *Government Gazette* on 16 March 1961 as amended—

By-law 7

Delete the words "at the first interment"

Add By-law 7A

"7A There shall be only one interment in a grave specified in By-law 7, except where the Board approves otherwise".

Dated this 30th day of May 1989. The Common Seal of The Shire of Northampton was hereunto affixed in the presence of— [L.S.]

R. W. ALLEN, President. C. J. PERRY, Shire Clerk.

Recommended-

KAY HALLAHAN, Minister for Local Government.

Approved by His Excellency The Lieutenant-Governor and Administrator in Executive Council on this 25th day of July 1989.

G. PEARCE, Clerk of the Council.

OCCUPATIONAL HEALTH, SAFETY AND WELFARE ACT 1984 Instrument of Declaration

MADE under section 4 (3).

The Minister for Mines and the Minister for Labour hereby jointly declare that all the provisions of the Occupational Health, Safety and Welfare Act 1984 and the regulations under it, shall apply from the service of the notice until the completion of the work specified in column 4 of the Schedule to and in relation to the mine or part of the mine specified in columns 1, 2 and 3 at which such work is being carried out.

Schedule

Workplace			
Name of Company	Location	Mine or Part of Mine	Description of Work
Column 1	Column 2	Column 3	Column 4
Homestake Australia Limited	150 km North of Meekatharra	Fortnum Gold Project	Construction of CIP gold treat- ment plant and crushing fa- cilities, powerhouse, store, administration, workshop, laboratory and amenities buildings.
			JEFF CARR, Minister for Mines.
Dated this 18th day of July	1020		GAVAN TROY, Minister for Labour.

Dated this 18th day of July 1989.

EMPLOYMENT AGENTS ACT 1976 EMPLOYMENT AGENTS EXEMPTION ORDER 1987

MADE by His Excellency the Lieutenant-Governor and Administrator in Council under section ${\bf 8}$

Citation and commencement

(1) This order may be cited as the Employment Agents Exemption Order No. 9 of 1989.
 (2) This order shall come into operation on the day of its publication in the Government Gazette.

Grant of exemption

2. An exemption is hereby granted to Career People (Perth) Pty Ltd of Durack Centre, 263 Adelaide Terrace, Perth in the State of Western Australia from section 42 (2) of the Employment Agents Act upon the following conditions—

- (a) that the information as to any prospective employment which might be offered to a person seeking employment and which would, but for the exemption, have had to be given in writing to that person shall be given verbally;
- (b) that upon an engagement being made as to a prospective employment in relation to a person seeking that employment, a Notice duly signed shall be given or forwarded to the prospective employee containing the date of booking, date of appointment, client name, address, duration of employment, employer's name, commission, amount received and the nature of work; and
- (c) that an accurate office record be maintained of all information furnished to a person seeking employment whether verbally or by a Notice specifying the details required under the Act.

By His Excellency's Command, D. G. BLIGHT, Clerk of the Council.

CONSUMER AFFAIRS ACT 1971

Order

I, NORMAN RICHARD FLETCHER, Commissioner for Consumer Affairs, in and for the State of Western Australia being satisfied that a Consumer Affairs Authority, namely Nick Bolkus, Minister of State for Consumer Affairs in and for the Commonwealth of Australia, has by notice dated 5 May 1989, published in the *Commonwealth Gazette* on 17 May 1989, prohibited the supply of goods described in the Schedule hereto. Now I, pursuant to the powers vested in me by section 23R (4) of the Consumer Affairs Act prohibit the supply of goods described in the Schedule.

Dated 20 July 1989.

N. R. FLETCHER. Commissioner for Consumer Affairs.

Schedule

Particulars of Goods-

Toys which have been marketed under the names of-"Skateboard Smackup" or "Skateboard

Smackups". "Garbage Pail Kids". "Krazy Kookie Balls". "Weird Balls".

"Foul Ball".

"Mad Ball" or "Mad Balls". "Trash Head Spitballs". "Gross Out Grunkies".

"Kuddlee Uglee".

- "Super Dough Squeezers". "Rude Ralph" or "Rude Ralph Gang".

AGRICULTURE AND RELATED RESOURCES PROTECTION ACT 1976

Agriculture Protection Board, South Perth, 26 July 1989.

NOTICE directing the destruction of a declared plant Arum Lily (Zantedeschia aethiopica).

To all owners and occupiers of private land situated in the Shires and Towns listed in the Schedule below—

The Agriculture Protection Board pursuant to the provisions of Section 50, Subsection (2) of the Agriculture and Related Resources Protection Act, 1976 hereby directs that the declared plant Arum Lily (Zantedeschia aethiopica) if present on private land owned or occupied by you and situated in the Shire or town or listed in the Schedule below, shall be destroyed by using one of the following methods-

- 1. Spraying all plants with a chemical recommended by the Agriculture Protection Board or the Department of Agriculture for the purpose, at the rate recommended.
- Any other effective control method recommended by the Agriculture Protection 2. Any Board.

Note: All spraying must conform with the provisions of the "Restricted Spraying Regulations 1976".

You are required to comply with the provisions of this Notice by commencing the required work on or before the 28th August 1989 and completing the work on or before the 18th September 1989.

> N. J. HALSE, Chairman, Agriculture Protection Board.

Schedule

Shires of Augusta-Margaret River, Busselton

WEIGHTS AND MEASURES ACT 1915 Ministry of Consumer Affairs,

Perth, 2 May 1989.

IT is hereby notified that His Excellency the Lieutenant-Governor and Administrator in Council has approved of the appointment of Mr William Henry Morgan as Chief Inspector of Weights and Measures in accordance with Section 6 of the Weights and Measures Act 1915.

> N. R. FLETCHER, Executive Director.

SEEDS ACT 1981

Department of Agriculture, South Perth, 20 July 1989.

Agric 968/76 V2.

I, the undersigned Minister for Agriculture, being the Minister charged with the administration of the Seeds Act 1981, acting in exercise of the power in his behalf conferred on me by section 14 (1) of the said Act, do hereby appoint Helen Mary Williams as a Seed Analyst under the said Act.

> ERNIE BRIDGE Minister for Agriculture.

SOIL AND LAND CONSERVATION ACT 1945

SERPENTINE-JARRAHDALE LAND CONSERVATION DISTRICT (APPOINTMENT OF MEMBERS OF DISTRICT COMMITTEE) INSTRUMENT 1989

MADE by the Minister for Agriculture.

Citation

1. This Instrument may be cited as the Serpentine-Jarrahdale Conservation District (appointment of Members District Committee) Instrument 1989.

Interpretation

2. In this Instrument-

"Constitution order" means the Soil and Land Conservation (Serpentine-Jarrahdale Land Conservation District) Order 1989*.

"Committee" means the District Committee established by clause 4 of the Constitution Order.

*Published in the Gazette of 17 March 1989, at pp. 795-96 amended in the Gazette of 26 May 1989, at pp. 1580-81.]

Appointment of Members

3. (1) Under clause 5 (1) (b) of the constitution order Ian Atwell of Mundijong is appointed a member of the Committee on the nomination of the Shire of Serpentine-Jarrahdale.

(2) Under clause 5 (1) (c) of the constitution order-

(a) Edward Ernest Love of Mundijong

(b) Peter Bates of Mardella

appointed members of the Committee to represent the Western Australian Farmers Federation

(3) Under clause 5 (1) (d) of the constitution order Alexander Bruce Campbell of Keysbrook is appointed a member of the Committee to represent the Pastoralists & Graziers Association.

- (4) Under clause 5 (1) (e) of the constitution order—
 - (a) Andrew David Sands of Keysbrook
 - (b) Peter John Mason of Serpentine
 - (c) Neil James Kentish of Serpentine
 - (d) Geoffrey Reginald Manning of Mardella
 - (e) Rupert John Richardson of Mundijong
 - Robert Harrington of Armadale (f)
 - (g) District Manager of Department of Conservation and Land Management, Jarrahdale
- (h) District Supervisor of Water Authority of Western Australia, 10 Whitby Street, Mundijong

are appointed members of the Committee being persons actively engaged in or affected by, or associated with land use in the Serpentine-Jarrahdale Land Conservation District.

Term of Office

4. The appointment is made under clause 5 (3) shall be for a term of 3 years commencing on the day that this instrument is published in the Gazette.

> ERNIE BRIDGE. Minister for Agriculture.

POULTRY INDUSTRY (TRUST FUND) ACT 1948

Department of Agriculture, South Perth, 26 July 1989.

Agriculture 491/65.

HIS Excellency the Lieutenant Governor and Administrator has been pleased to appoint under section 5 of the Poultry Industry (Trust Fund) Act 1948 the following persons as members of the Poultry Industry Trust Fund Committee for a term of office expiring on 31 May 1992—

Peter Smetana, representing the Department of Agriculture and nominee of the Minister for Agriculture (Chairman); and

Robert Da Prato of Jandakot and Alma May Wilson of South Coogee, nominees of the Poultry Farmers' Association of W.A. (Inc.).

NORMAN HALSE. Director General of Agriculture.

GRAIN MARKETING ACT 1975

Department of Agriculture, South Perth, 26 July 1989.

Agric. 1166/85 V2. HIS Excellency the Lieutenant Governor and Administrator in Executive Council has been pleased to appoint pursuant to section 9 (2) (a) and 9 (7) of the Grain Marketing Act 1975 Colin Charles Adams and Robert Bruce Hockey as elected Directors of the Grain Pool of Western Australia for zones 6 and 7 respectively, for a term of four years com-mencing on August 1, 1989, the said Colin Charles Adams and Robert Bruce Hockey having been elected in accordance with the said Act and Regulations thereunder.

> N. J. HALSE, Director General of Agriculture.

ABATTOIRS ACT 1909

ABATTOIRS AMENDMENT REGULATIONS 1989

MADE by His Excellency the Lieutenant-Governor and Administrator in Executive Council. Citation

1. These regulations may be cited as the Abattoirs Amendment Regulations 1989.		
Appendix A amended		
2. Appendix A of the Abattoirs Regulations 1980* is amended—		
(a) by deleting items (i) and (ii) and substituting the following items—		
 (i) Cattle (per head) (ii) Calves (per head) 	39.22	
of any weight not exceeding 40 kg of any weight exceeding 40 kg	$15.92 \\ 39.22$	";
and		·
(b) by deleting item (v) and substituting the following item		
" (v) Goats (per head)	7.96	".
[*Published in the Gazette of 20 June 1980 at pp. 1851-1858. For amendments t 1989 see page 174 of 1988 Index to Legislation of Western Australia.]	o 14 J	uly

By His Excellency's Command,

G. PEARCE, Clerk of the Council.

MURDOCH UNIVERSITY

Statute No. 3-Schools of Study

STATUTE No. 3 shall be amended by-

deleting the name "School of Economics and Commerce' and replacing it with the name "School of Economics,

Commerce and Law" Dated 11 May 1989.

The Official Seal of Murdoch University was hereto affixed in ac-

cordance with Senate Resolution

90/85 [L.S.]

> P. J. BOYCE, Vice-Chancellor. M. F. MABER, Registrar.

MURDOCH UNIVERSITY

Statute No. 4-Degrees and Diplomas

STATUTE No. 4 shall be amended by the following changes

- (i) to Clause 1 (a) (i) following the words "Bachelor of Divinity, (B.D.)" the addition of the words "Bachelor of Laws, (LL.B.)"
- (ii) to Clause 1 (b) (iv) the deletion of the title "Diploma in Community Science, (Dip. Comm. Sc.)" and the insertion of the title "Diploma in Science Technology and Society, (Dip. Sc. Tech. Soc.)"
- (iii) to Clause 1 (b) (vii) the deletion of the title "Diploma in Environmental Science, (Dip. Env. Sc.)" and the insertion of the title "Postgraduate

Diploma in Environmental Impact Assessment. (Pg. Dip. Env. Imp. Ass.)".

Dated 11 May 1989.

The Official Seal of Murdoch University was hereto affixed in ac-cordance with Senate Senate Resolution 90/85-

[L.S.]

P. J. BOYCE, Vice-Chancellor. M.F. MABER, Registrar.

MURDOCH UNIVERSITY

Statute No. 22-Fees and Charges

STATUTE No. 22 shall be amended in Clause 1 by deleting the definition-

harge' means higher education administration charge;" "' 'Charge'

and by inserting the definition-

'Charge' means any charge for which the State or Commonwealth Government has legislated;"

Dated 11 May 1989.

The Official Seal of Murdoch University was hereto affixed in accordance with Senate Resolution 90/85-

[L.S.]

P. J. BOYCE, Vice-Chancellor. M. F. MABER, Registrar.

BUILDING MANAGEMENT AUTHORITY

Tenders, closing at West Perth, at 2.30 pm on the dates mentioned hereunder, are invited for the following projects. Tenders are to be addressed to:---

The Minister for Works, c/o Contract Office,

Dumas House,

2 Havelock Street. West Perth, Western Australia 6005

and are to be endorsed as being a tender for the relevant project.

The highest, lowest, or any tender will not necessarily be accepted.

Tender No.	Project	Closing Date	Tender Documents now available from:
24796	Perth Modern School—Upgrade. Builders Categorisation Category C.	2/8/89	BMA West Perth
24801	Australian Broadcasting Corporation, Derby Radio Station & Residence—Erection. Normal Tendering Policies of W.A. State Government do not apply. Contract will be direct between A.B.C. and successful tenderer.	9/8/89	BMA West Perth BMA Derby
24802	Coolgardie Hospital—Redevelopment. Builders Categorisation Category D.	9/8/89 (Extended)	BMA West Perth
24804	Coolgardie Health Facility—New Transportable Building. Nominated Sub Contract.	9/8/89	BMA West Perth
24803	White Gum Valley Primary School—Pre Primary Conversion.	9/8/89	BMA West Perth
24806	W.A.C.A.E. Joondalup Campus-New Lecture Theatre- Erection. Builders Categorisation Category C.	9/8/89	BMA West Perth
24805	Eastern Goldfields (Kalgoorlie) Education Support Centre—Alterations & Additions. Builders Categorisation Category D.	16/8/89	BMA West Perth BMA Kalgoorlie
24807	Subiaco Primary School—Multi-Purpose Facility.	23/8/89	BMA West Perth

C. BURTON, Executive Director Building Management Authority.

GOVERNMENT GAZETTE, WA

STATE TENDER BOARD OF WESTERN AUSTRALIA

Tenders Invited

Date of Advertising	Schedule No.	Description	Date of Closing
1989			1989
July 14	53A1989	Fresh Fruit & Vegetables (1 year period)—various Government Departments	August 3
July 14	441A1989	Supply & Installation of a High Output Plain Paper Plan Printer for the Department of Land Administration	August 3
July 7	439A1989	Cardiac Catheterisation X-Ray Equipment for the Cardio-Vascular Department of Fremantle Hospital	August 10
July 21	446A1989	Crushed Aggregate in the Bunbury Division for the Main Roads Department	August 10
July 21	453A1989	Electrostatic Plotter for Building Management Authority	August 10
July 28	105A1989	Bulk Liquid Gases—Industrial & Medical (4 Year Period)—various Government Departments	August 10
July 21	447A1989	Supply, Installation, Implementation and Maintenance support of a proven Print Industry Management Information System, consisting of computing hardware and software to complement the existing system and requirements for the Department of Services, State Printing Division	August 17
July 21	448A1989	Supply and Installation of an Automatic Wrapper for the Department of Services, State Printing Division	August 17
July 21	454A1989	Two (2) only 4.5 m ³ Tip Trucks for the Main Roads Department's Metropolitan Division	August 17
July 21	455A1989	One only A3 Laser Printer for the Building Management Authority	August 17
July 28	465A1989	Crushed Aggregate in the Carnarvon Division for the Main Roads	-
		Department	August 17
July 28	456A1989	Agricultural Tractors (37kW) and Tractor Mounting Rotary Slasher Mowers (up to 5 units) for the Building Management Authority	August 24
		Service	
July 21	189A1989	Motor Vehicle Transport for Employees (2 year period)—Ministry of Education	August 10
July 28	38A1989	Conduct of funerals of Deceased Indigent Persons in the Metropolitan Area for the Department for Community Services (During the period of October 17, 1989 to October 16, 1990	August 17

For Sale by Tender

Date of Advertising	Schedule No.	For Sale	Date of Closing
1989			1989
July 14	442A1989	1987 Nissan Navara King Cab 4x2 Utility (6QM 365), 1986 Toyota Hilux 4x2 Tray Top (6QH 552), 1987 Toyota Hilux 4x4 Tray Top (6QF 438), 1985 Nissan 4x2 Tray Top Utility (XQY 738), 1987 Nissan Navara 4x4 Tray Top (6QF 435) and 1984 Nissan Patrol Tray Back 4x4 (6QA 803) at Manjimup	August 3
July 14	443A1989	1987 Mitsubishi Pajero SWB 4x4 Station Wagon (6QL 814) and 1985 Nissan Patrol 4x4 Tray Back (6QG 097) at Mundaring	August 3
July 14	444A1989	Secondhand "Brehmer" Folding Machine at Wembley (Recall)	August 3
July 14	445A1989	1972 Henley Forklift Husky 10 (UQL 742) at Broome	August 3
July 21	449A1989	1986 Toyota Hilux 4x2 STD Cab Tray Back (6QG 358) at Mundaring	August 10
July 21	450A1989	Skid mounted Office (MRD 0964) at Welshpool	August 10
July 21	451A1989	1 x BHB Mobile Crane (MRD 3925) at Welshpool	August 10
July 21	452A1989	1987 Nissan Navara Styleside Ute (6QL 640) at Fitzroy Crossing	
		(Recall)	August 10
July 28	457A1989	1987 Ford Falcon XF Sedan 4.1 (6QL 070) at Ludlow	August 17
July 28	458A1989	1974 Caterpillar 966c Log Fork Loader (UQP 224) at Manjimup	August 17
July 28	459A1989	1986 Holden Jackaroo 4x4 Wagon (6QF 684) and 1985 Nissan Patrol SWB	August 17
Tes les 00	460A1989	4x4 Wagon (6QF 507) at Manjimup Sale of Miscellaneous Stores at Forrestfield	August 17 August 17
July 28	461A1989		August 17 August 17
July 28		1984 Suzuki Tray 4WD (XQZ 137) at Kununurra	August 17
July 28	462A1989	Consolidated Pneumatic Trailer Mounted Air Compressor (MRD 1580) at Welshpool	August 17
July 28	463A1989	Pacific Vibrating Roller 1400A (MRD 3767) at Welshpool	August 17
July 28	464A1989	1983 Mazda Bus T3000 (MRD 7159) at Welshpool	August 17
July 28	466A1989	Purchase and Removal of Waste Paper for a one (1) year period with an	
oury 20	100/11000	option exercisable by the Board to extend for a further two (2) twelve	
		(12) month periods	August 17

Tenders, addressed to the Chairman, State Tender Board, 815 Hay Street, Perth 6000 will be received for the abovementioned tenders until 10.00 am on the date of closing.

Tenders must be properly endorsed on envelopes otherwise they are liable to rejection.

Tender forms and full particulars may be obtained on application at the Tender Board Office, 815 Hay Street, Perth and at points of inspection.

No tender necessarily accepted.

L. W. GRAHAM, Chairman, State Tender Board.

STATE TENDER BOARD OF WESTERN AUSTRALIA—continued

Accepted Tenders

Schedule No.	Particulars	Contractor	Rate
	Supply a	and Delivery	
15A1988	Dressings (Two Year Period)—Various Government Departments	Various	Details on Request
29A1989	Bread (One Year Period)—Various Government Departments	Tip Top Bakeries	Details on Request
99A1989	Sterile Fluids-Large Volume-(Two Year Period)-Various Government Depart- ments	Various	Details on Request
61A1989	One (1) only Heavy Duty Tandem Drive Graders for the Main Roads Department	Banbury Engineering	\$165 053
	Se	ervice	
167A1989	Catering at the Ministry of Education Building, 151 Royal Street, East Perth	Silver City Catering Service	\$400/mth
172A1989	Colour Photographic Contact Prints and Colour Enlargements (Two Year Period)—Department of Land Administra- tion	Irvin Data Color	Details on Request
	Purchase	and Removal	
420A1989	1976 Chamberlain C6100 Tractor (UQY 185)	S. Taylor	\$7 355.80
424A1989	1986 Toyota Hilux 4x4 Xtra Cab Utility (6QI 820)	J. J. Archibald & Co	\$10 640.00
426A1989	1982 John Deere 570A Grader (XQQ 514)	CJD Equipment Pty Ltd	\$30 250.00
27A1989	1987 Nissan Navara 4x2 Ute (6QN 371)	Brents Car Mart	Item 1 \$9 100.00
	1987 Nissan Navara 4x4 King Cab Ute (6QM 288)	Brents Car Mart	Item 2 \$10 820.00
	1985 Nissan Pulsar Hatch Sedan (UQE 858)	Drews Carpet & Lounge Suite Services	Item 3 \$7 024.30
428A1989	1978 Massey Ferguson Tractor (XQE 766)	S. Taylor	\$5 250.80
	Decline	of Tenders	
396A1989	1986 Ford Falcon XF Sedan (6QH 299)	All Tenders Declined	

MAIN ROADS DEPARTMENT

Tenders

Tenders are invited for the following projects. Tender documents are available from the Clerk in Charge, Orders Section, Ground Floor, Main Roads Department, Waterloo Crescent, East Perth.

Tender No.	Description	Closing Date
17/89	Sealing and resealing—Kimberley, Pilbara and Carnarvon Divisions. This is a partially federally funded project	1989 11 August

Accepted	Tenders
1	

Contract No.	Description	Successful Tenderer	Amount
227/88	Supply of crushed rockbase & aggregate, Eyre Highway, Kalgoorlie Division.	Quarry Industries Limited	\$ 2 981 900.00

APPOINTMENT

Under Section 6 of the Registration of Births, Deaths and Marriages Act, 1961-1979

Registrar General's Office, Perth, 24 July 1989.

THE following appointments are confirmed—

Mr Leonard John Clark has been appointed as District Registrar of Births, Deaths and Marriages for the Wellington Registry District to maintain an office at Bunbury during the absence on annual leave of Mr R. N. Johnson. This appointment dated from 17 July 1989 to 21 July 1989.

Mr Owen Douglas Deas has been appointed as District Registrar of Births, Deaths and Marriages for the Port Hedland Registry District to maintain an office at Port Hedland during the absence of Mr R. W. Stevenson on 13 July 1989.

Mr Shayne Patrick Wilkinson has been appointed as District Registrar of Births, Deaths and Marriages for the East Coolgardie Registry District to maintain an office at Kalgoorlie during the absence of P. J. Dama on 21 July 1989.

D. G. STOCKINS, Registrar General.

PETROLEUM ACT 1967

Expiry of Exploration Permit No. EP 306

Department of Mines, Perth, 28 July 1989.

NOTICE is hereby given that Exploration Permit EP 306 held by Ultramar Australia Inc., Petroleum Securities Australia Limited and Canning Energy Limited expired on 2 May 1989.

> IAN FRASER, Director, Petroleum Division.

MINING ACT 1978

Notice of application for an Order for Forfeiture Department of Mines,

Carnarvon WA 6701.

IN accordance with Regulations 49 (2) (c) of the Mining Act 1978, notice is hereby given that unless the rent due on the abovementioned Prospecting Licence is paid before 10:00 a.m. on 18th August, 1989 the licence is liable for forfeiture under the provision of Section 96 (1) (a) for breach of covenant, viz. non payment of rent.

S. R. MALLEY, Warden.

To be heard in the Warden's Court Carnarvon on 18/8/1989.

ASHBURTON MINERAL FIELD

P08/307—Leslie Barrie Shultz; Leone Della Bella; Colin Alfred Belovedet.

P08/312—Thomas Edward Osborne.

COMPANIES (WESTERN AUSTRALIA) CODE Section 392 (2) (b)

Frank Harris & Associates Pty Ltd (in voluntary liquidation)

Special Resolution to Wind Up

NOTICE is hereby given that at an Extraordinary General Meeting of the abovenamed company held on 29 June 1989 the following resolution was passed as a Special Resolution.

That the Company be Wound Up Voluntarily.

At the abovementioned meeting Stuart William Ball of 114 Edward Street, Perth, was appointed Liquidator for the purpose of the winding up.

Notice is also given that after 21 days from this date I shall proceed to distribute the assets. All creditors having any claim against the company should forward particulars of same by that date otherwise I shall proceed to distribute the assets without any regard to their claim. Dated 3 July 1989.

> STUART W. BALL, Liquidator.

COMPANIES (WESTERN AUSTRALIA) CODE G. A. & R. Scolari & Co. Pty. Limited (voluntary liquidation)

Special Resolution to wind up.

AT an Extraordinary General Meeting of the abovenamed company duly convened and held at c/o E. & A. Buck, 277 Lord Street, East Perth on 24 July 1989, the following resolution was passed as a Special Resolution.

That the company be wound up voluntarily.

At the abovementioned meeting Giuseppe Scolari was appointed liquidator for the purposes of the winding up.

Notice is also given that after 14 days from this date, I shall proceed to distribute the assets. All creditors having any claim against the company should furnish particulars of same by that date, otherwise I shall proceed to distribute the assets without regard to their claim.

Dated 28 July 1989.

GIUSEPPE SCOLARI, Liquidator.

COMPANIES (CO-OPERATIVE) ACT 1943-1982

Notice of Intention to Declare a Dividend

Blackwood Grain Co-Operative Limited (In Liquidation)

Boyup Seed Processing Pty Ltd (In Liquidation)

A FIRST interim dividend is to be declared on 31 August 1989 in respect of the above companies.

Creditors whose debts or claims have not already been admitted are required on or before 30 August 1989 formally to prove their debts or claims. In default, they will be excluded from the benefit of the dividend.

Dated this 21st day of July 1989.

CHARLES A. FEAR,

Liquidator.

16th Floor, London House, 214 St George's Terrace, Perth WA 6000.

COMPANIES (WESTERN AUSTRALIA) CODE

Blackwood Grain Co-operative Limited (In Liquidation)

Boyup Seed Processing Pty Ltd (In Liquidation)

NOTICE is hereby given that a meeting of the members of the above companies will be held at the Boyup Brook Football Clubrooms, Boyup Brook on 21 August 1989 at 11.00 a.m.

Agenda—

1. To receive a report from the Liquidator upon his administration of the affairs of the company to date.

2. To consider and, if thought fit, approve for payment the Liquidator's remuneration up to a sum of \$30 000.00 to be drawn from time to time.

3. To consider and, if thought fit, approve for payment remuneration of Mr L. H. Moore who assisted in the winding up of the companies.

 $4.\ {\rm To\ consider\ any\ other\ business\ which\ may\ be\ brought\ before the meeting.}$

Dated 28 July 1989.

CHARLES A. FEAR, Peat Marwick Hungerfords, 16th Floor, London House, 214 St George's Terrace, Perth 6000.

TRUSTEES ACT 1962

Notice to Creditors and Claimants

CREDITORS and any other persons having claims (to which section 63 of the Trustees Act relates) in respect of the Estates of the undermentioned deceased persons are required to send particulars of their claims to me on or before 28 August 1989, after which date I may convey or distribute the assets, having regard only to the claims of which I then have notice.

Roberts, Frank Cathness, formerly of 364 Belgravia Street, Belmont, late of 44 Mathieson Road, Belmont, died 10/1/89.

Kerbey, Ernestine Olive Myra, late of 16 South West Highway, Armadale, died 9/4/89.

Dated 20 July 1989.

JOHN H. O'HALLORAN, Executor of the Will of each of the above deceased.

(109 Glengariff Drive, Floreat 6014.)

TRUSTEES ACT 1962

CREDITORS and other persons having claims (to which section 63 of the Trustees Act 1962 and amendments thereto relate) in respect of the estate of the undermentioned deceased person are required by the personal representatives ANZ Executors and Trustee Company Limited of 7th Floor, Allendale Square, 77 St. George's Terrace, Perth to send particulars of their claims to them within one month from the date of publication of this notice at the expiration of which time the personal representatives may convey or distribute the assets having regard only to the claims of which they then have had notice—

Gannon, Frank Lionel, late of 162 Morrison Road, Midvale Retired Goods Stacker, died 23rd January, 1989.

Dated this 20th day of July 1989.

M. N. WOODCOCK, State Manager.

TRUSTEES ACT 1962

Notice to Creditors and Claimants

CREDITORS and other persons having claims (to which section 63 of the Trustees Act relates) in respect of the Estates of the undermentioned deceased persons are required to send particulars of their claims to me on or before 28 August 1989, after which date I may convey or distribute the assets, having regard only to the claims of which I then have notice.

Aley, Dorothy Rose, late of 4 Daglish Street, Wembley, died 10/7/89.

- Atkins, Frederick Stuart, late of 410 Hector Street, Yokine, died 3/7/89.
- Courtney, Alfred Lloyd, late of 116 Victoria Street, Mosman Park, died 12/5/89.
- Dawtrey, Ellen Florence (also known as Dawtry, Ellen Florence), late of Mon Repos Nursing Home, 67 Palmerston Street, Mosman Park, died 25/6/89.

Dougal, Martin, late of Kennedy Hill, Broome, died 24/3/89.

- Finch, Clarice Etheline, late of Unit 52, 45-49 Beckley Circle, Leeming, died 20/5/89.
- Fischer, Margaret Kennedy, late of Braille Nursing Home, 61 Kitchener Avenue, Victoria Park, died 6/4/89.
- Hards, Barbara Ellen, late of Regency Nursing Home, 77 London Road, Tunbridge Wells, England, died 9/11/88.
- Harris, Stanley John, late of 30 Arundel Street, Fremantle, died 10/1/89.
- Henrick, Gustave Bernard, late of 61 Kitchener Avenue, Victoria Park, died 11/7/89.
- Hughes, Florence May, late of 4 Ford Street, Midland, died 12/7/89.
- Maidment, Gertrude Elizabeth Margaret, late of 5 Torrens Court, North Cottesloe, died 21/6/89.

- Marriott, Thomas, late of Unit 15, No. 26 Erpingham Road, Hamilton Hill, died 8/7/89.
- Melville, Donald McKendrick, formerly of 347 North Beach Road, Carine, late of Christies Beach Nursing Home, 50 Gulf View Road, Christies Beach, South Australia, died 13/5/89.
- Moriarty, John Patrick, late of Sunset Hospital, Dalkeith, died 5/7/89.
- Neighbor, James William, late of 101 Thomas Street, Halls Creek, died 7/6/89.
- Parker, Annie Elizabeth, late of 1 Tweeddale Road, Applecross, died 7/6/89.
- Parker, Ethel Muriel, late of 15 Barcombe Way, Gosnells, died 9/7/89.
- Parker, Reginald Walter, late of 7 Brittain Street, Como, died 23/6/89.
- Phillips, Harry, late of 34 Jacaranda Lodge, 55 Belgrade Road, Wanneroo, died 12/7/89.
- Steinberg, Basil Eugene Robert, late of 86 Palmerston Street, Perth, died 9/7/89.
- Turton, Forrest Raymond, formerly of Gordon Lodge, Air Force Memorial Estate, Benningfield Road, Bullcreek, late of Craigwood Nursing Home, 29 Gardner Street, Como, died 11/7/89.
- Wall, Eva Lillian, late of Moline House, Karrinyup, died 24/6/89.
- Walton, Isobel Jane, late of 19A Keemore Way, Balga, died 17/6/89.
- Warn, Hannah Dorothy, late of 56 Riley Road, Dalkeith, died 25/6/89.
- Walters, Dallas Sydney, late of 17 Manning Avenue, Gosnells, died 2/7/89.

Dated 24 July 1989.

A. J. ALLEN, Public Trustee, Public Trust Office, 565 Hay Street, Perth.

PUBLIC TRUSTEE ACT 1941

Section 40: Subsection 4

Public Trust Office, Perth, 25 July 1989.

Common Fund Interest Rates

NOTICE is hereby given that the rate of Interest payable to the respective estates and trusts, the moneys of which are held in the Common Fund have, as from 1 August 1989, been fixed as follows—

- Court Trusts, Minor Trusts, Workers' Compensation, Agency Trusts, Deceased and Uncared-for-Property (in the state of trusteeship or where considered necessary by the Public Trustee) and not otherwise prescribed, Incapable Patients' and Infirm Persons' Estates and Restrained Property; at the rate of 14.5% per annum.
- Deceased and Uncared-for-Property (in course of administration or whilst under investigation); at the rate of 10% per annum.

A. J. ALLEN, Public Trustee.

Approved—

D. L. SMITH, Minister for Justice.

[28 July 1989

TABLE OF SHORT TITLES OF ACTS PASSED IN THE SECOND SESSION OF THE THIRTY-SECOND PARLIAMENT (1987)

- Acts Amendment and Repeal (Gaming) Act 1987 (No. 74)—\$1.80.
- Acts Amendment (Arts Representation) Act 1987 (No. 75)—50 cents.
- Acts Amendment (Building Societies and Credit Unions) Act 1987 (No. 120)—\$1.50.
- Acts Amendment (Casino Control) Act 1987 (No. 44)-50 cents.
- Acts Amendment (Child Care Services) Act 1987 (No. 105)—50 cents.
- Acts Amendment (Corrective Services) Act 1987 (No. 47)—50 cents.
- Acts Amendment (Electoral Reform) Act 1987 (No. 40)—\$1.80.
- Acts Amendment (Financial provisions of regulatory bodies) Act 1987 (No. 77)—50 cents.
- Acts Amendment (Grain Marketing) Act 1987 (No. 112)-50 cents.
- Acts Amendment (Imprisonment and Parole) Act 1987 (No. 129)—\$1.20.
- Acts Amendment (Land Administration) Act 1987 (No. 126)—\$1.20.
- Acts Amendment (Legal Practitioners, Costs and Taxation) Act 1987 (No. 65)-80 cents.
- Acts Amendment (Meat Industry) Act 1987 (No. 110)-50 cents.
- Acts Amendment (Occupational Health, Safety and Welfare) Act 1987 (No. 41)-50 cents.
- Acts Amendment (Parliamentary Superannuation) Act 1987 (No. 103)-50 cents.
- Acts Amendment (Port Authorities) Act 1987 (No. 98)-80 cents.
- Acts Amendment (Public Service) Act 1987 (No. 113)—\$1.50.
- Acts Amendment (Retail Trading Hours) Act 1987 (No. 114)-50 cents.
- Acts Amendment (Totalisator Agency Board Betting) Act 1987 (No. 125)—50 cents.
- Acts Amendment (Water Authority Rates and Charges) Act 1987 (No. 24)—\$1.50.
- Alumina Refinery Agreements (Alcoa) Amendment Act 1987 (No. 86)-80 cents.
- Appropriation (Consolidated Revenue Fund) Act 1987 (No. 118)—80 cents.
- Appropriation (General Loan and Capital Works Fund) Act 1987 (No. 116)-50 cents.
- Associations Incorporation Act 1987 (No. 59)—80 cents.
- Betting Control Amendment Act 1987 (No. 6)-50 cents.
- Betting Control Amendment Act (No. 2) 1987 (No. 78)-50 cents.
- Bills of Sale Amendment Act 1987 (No. 102)—50 cents.
- Blood Donation (Limitation of Liability) Amendment Act 1987 (No. 52)-50 cents.
- Boxing Control Act 1987 (No. 2)-80 cents.
- Bread Amendment Act 1987 (No. 109)-50 cents.
- Bunbury Port Authority Amendment Act 1987 (No. 53)-50 cents.
- Bush Fires Amendment Act 1987 (No. 8)-50 cents.
- Business Franchise (Tobacco) Amendment Act 1987 (No. 39)—50 cents.
- Censorship of Films Amendment Act 1987 (No. 18)— 50 cents.

- Chattel Securities Act 1987 (No. 101)-80 cents.
- Child Welfare Amendment Act (No. 2) 1987 (No. 127)-50 cents. Constitution Act Amendment Act 1987 (No. 51)-50
- cents.
- Criminal Code Amendment Act (No. 2) 1987 (No. 106)-50 cents.
- Criminal Investigation (Extra-territorial Offences) Act 1987 (No. 67)-50 cents.
- Declarations and Attestations Amendment Act 1987 (No. 10)—50 cents.
- Dog Amendment Act 1987 (No. 23)-80 cents.
- Door to Door Trading Act 1987 (No. 7)-50 cents.
- Door to Door Trading Amendment Act 1987 (No. 94)—50 cents.
- Electoral Act (Commencement of Amendments) Act 1987 (No. 1)-50 cents.
- Electoral Distribution (Rottnest Island) Amendment Act 1987 (No. 76)—50 cents.
- Electoral (Procedures) Amendment Act 1987 (No. 79)—\$1.20.
- Evidence Amendment Act 1987 (No. 66)-50 cents.
- Factories and Shops Amendment Act 1987 (No. 81)— 50 cents.
- Fair Trading Act 1987 (No. 108)-\$2.20.
- Family Court Amendment Act 1987 (No. 19)-80 cents.
- Financial Institutions Duty Amendment Act 1987 (No. 31)—50 cents.
- Firearms Amendment Act 1987 (No. 70)-50 cents.
- Fisheries Adjustment Schemes Act 1987 (No. 57)—50 cents.
- Fisheries Amendment Act (No. 2) 1987 (No. 104)—50 cents.
- Gaming Commission Act 1987 (No. 50)—\$2.80.
- Gold Banking Corporation Act 1987 (No. 99)-\$1.50.
- Government Employees' Housing Amendment Act 1987 (No. 62)—50 cents.
- Government Employees' Superannuation Act 1987 (No. 25)—\$1.50.
- Government Railways Amendment Act 1987 (No. 16)—50 cents.
- Great Southern Development Authority Act 1987 (No. 9)—80 cents.
- Health Amendment Act 1987 (No. 80)—\$1.80.
- Housing Loan Guarantee Amendment Act 1987 (No. 85)—50 cents.
- Human Tissue and Transplant Amendment Act 1987 (No. 5)—50 cents.
- Industrial Relations Amendment Act (No. 4) 1987 (No. 119)-50 cents.
- Iron Ore (Channar Joint Venture) Agreement Act 1987 (No. 61)—\$1.20.
- Iron Ore (Cleveland-Cliffs) Agreement Amendment Act 1987 (No. 87)-50 cents.
- Iron Ore (Hamersley Range) Agreement Amendment Act 1987 (No. 27)—50 cents.
- Iron Ore (Hamersley Range) Agreement Amendment Act (No. 2) 1987 (No. 60)-50 cents.
- Iron Ore (Mount Bruce) Agreement Amendment Act 1987 (No. 26)—50 cents.
- Judges' Salaries and Pensions Amendment Act 1987 (No. 82)—50 cents.
- Jurisdiction of Courts (Cross-vesting) Act 1987 (No. 68)—80 cents.
- Legislative Review and Advisory Committee Repeal Act 1987 (No. 45)-50 cents.

Liquor Amendment Act 1987 (No. 34)-80 cents.

- Loan Act 1987 (No. 117)-50 cents.
- Local Courts Amendment Act 1987 (No. 11)—50 cents.

- Local Courts Amendment (No. 2) 1987 (No. 92)-50 cents.
- Local Government Amendment Act 1987 (No. 42)-80 cents.
- Marketing of Eggs Amendment Act 1987 (No. 122)— 50 cents.
- Metropolitan Market Amendment Act 1987 (No. 29)-50 cents.
- Minerals and Energy Research Act 1987 (No. 89)-\$1.20.
- Mines Regulation Amendment Act 1987 (No. 64)—50 cents.
- Mining Amendment Act 1987 (No. 12)-50 cents.
- Motor Vehicle Drivers Instructors Amendment Act 1987 (No. 49)-50 cents.
- Motor Vehicle (Third Party Insurance) Amendment Act 1987 (No. 107)-50 cents.
- Occupational Health, Safety, and Welfare Amendment Act 1987 (No. 43)—\$1.20.
- Occupational Health, Safety, and Welfare Amendment Act (No. 2) 1987 (No. 55)-50 cents.
- Pay-roll Tax Amendment Act 1987 (No. 97)—50 cents.
- Pay-roll Tax Assessment Amendment Act 1987 (No. 96)—50 cents.
- Petroleum Amendment Act 1987 (No. 90)-50 cents.
- Pigment Factory (Australind) Agreement Amendment Act 1987 (No. 28)—50 cents.
- Pollution of Waters by Oil and Noxious Substances Act 1987 (No. 14)—\$5.00.
- Prevention of Cruelty to Animals Amendment Act 1987 (No. 36)—50 cents.
- Public and Bank Holidays Amendment Act 1987 (No. 71)—50 cents.
- Reserves and Land Revestment Act 1987 (No. 46)— 50 cents.
- Reserves and Land Revestment Act (No. 2) 1987 (No. 124)—50 cents.
- Residential Tenancies Act 1987 (No. 128)-\$1.50.
- Retail Trading Hours Act 1987 (No. 123)-80 cents.
- Road Traffic Amendment Act (No. 2) 1987 (No. 121)—50 cents.
- Rottnest Island Authority Act 1987 (No. 91)-80 cents.
- Salaries and Allowances Amendment Act 1987 (No. 13)—50 cents.
- Sheep Lice Eradication Fund Act 1987 (No. 35)—50 cents.
- Silicon (Picton) Agreement Act 1987 (No. 93)-80 cents.
- Small Business Guarantees Amendment Act 1987 (No. 56)—50 cents.
- Soil Fertility Research Amendment Act 1987 (No. 58)-50 cents.
- Solar Energy Research Amendment Act 1987 (No. 88)-80 cents.
- Stamp Amendment Act 1987 (No. 33)—\$1.20
- Stamp Amendment Act (No. 2) 1987 (No. 100)—50 cents.
 State Energy Commission Amendment Act 1987 (No.
- 30)—50 cents. Stock (Brands and Movement) Amendment Act 1987
- (No. 3)—50 cents.
- Superannuation and Family Benefits Amendment Act 1987 (No. 17)-50 cents.
- Supply Act 1987 (No. 38)—50 cents.
- Taxi-car Control Amendment Act 1987 (No. 63)—50 cents.
- Technology Development Amendment Act 1987 (No. 32)—50 cents.
- The Rural and Industries Bank of Western Australia Act 1987 (No. 83)-80 cents.

- Totalisator Regulation Amendment Act 1987 (No. 4)-50 cents.
- Transport Co-ordination Amendment Act 1987 (No. 115)—50 cents.
- Transport Co-ordination Amendment Act (No. 2) 1987 (No. 95)—50 cents.
- Treasurer's Advance Authorization Act 1987 (No. $37){-}50~{\rm cents.}$
- Trustee Companies Act 1987 (No. 111)-\$1.20.
- Trustees Amendment Act 1987 (No. 84)-50 cents.
- Valuation of Land Amendment Act 1987 (No. 20)— 50 cents.
- Video Tapes Classification and Control Act 1987 (No. 73)—80 cents.
- Water Authority Amendment Act 1987 (No. 48)-50 cents.
- Waterfront Workers (Compensation for Asbestos Related Diseases) Amendment Act 1987 (No. 22)— 50 cents.
- Western Australian Marine Amendment Act 1987 (No. 15)-50 cents.
- Western Australian Water Resources Council Amendment Act 1987 (No. 72)—50 cents.
- Wills Amendment Act 1987 (No. 69)-50 cents.
- Workers' Compensation and Assistance Amendment Act 1987 (No. 21)-50 cents.

TABLE OF SHORT TITLES OF ACTS PASSED IN THE THIRD SESSION OF THE THIRTY-SECOND PARLIAMENT (1988)

- Acts Amendment and Repeal (Fair Trading) Act 1988 (No. 17)—50 cents.
- Acts Amendment (Children's Court) Act 1988 (No. 49)—\$1.20.
- Acts Amendment (Community Corrections Centres) Act 1988 (No. 38)—50 cents.
- Acts Amendment (Education) Act 1988 (No. 7)-50 cents.
- Acts Amendment (Events on Roads) Act 1988 (No. 64)-50 cents.
- Acts Amendment (Parliamentary Superannuation) and Transitional Arrangements Act 1988 (No. 6)-50 cents.
- Acts Amendment (Racing Industry) Act 1988 (No. 66)-80 cents.
- Acts Amendment (Spent Convictions) Act 1988 (No. 56)-50 cents.
- Acts Amendment (Stock Diseases) Act 1988 (No. 44)—50 cents.
- Acts Amendment (Swan River Trust) Act 1988 (No. 21)-50 cents.
- Agriculture Act 1988 (No. 24)—50 cents.
- Appropriation (Consolidated Revenue Fund) Act 1988 (No. 71)—50 cents.
- Appropriation (General Loan and Capital Works Fund) Act 1988 (No. 72)-50 cents.
- Art Gallery Amendment Act 1988 (No. 59)—50 cents.
- Artificial Breeding of Stock Amendment Act 1988 (No. 22)—50 cents.
- Bail Amendment Act 1988 (No. 15)-50 cents.

- Children's Court of Western Australia Act (No. 2) 1988 (No. 69)—80 cents.
- Child Support (Adoption) Act 1988 (No. 35)— 50 cents.
- Coal Mine Workers (Pensions) Amendment Act 1988 (No. 63)—50 cents.
- Community Corrections Centres Act 1988 (No. 37)—50 cents.
- Companies and Securities Legislation (Miscellaneous Amendments) Act 1988 (No. 48)—80 cents.
- Conservation and Land Management Amendment Act 1988 (No.76)-50 cents.
- Crimes (Confiscation of Profits) Act 1988 (No. 47)—\$1.50.
- Criminal Law Amendment Act 1988 (No. 70)-50 cents.
- Eastern Goldfields Transport Board Amendment Act 1988 (No. 74)-50 cents.
- Education Amendment Act 1988 (No. 53)-50 cents.
- Electoral Amendment Act 1988 (No. 20)—50 cents.
- Electoral Amendment Act (No. 2) 1988 (No. 58)-50 cents.
- Electricity Amendment Act 1988 (No. 42)-50 cents.
- Equal Opportunity Amendment Act 1988 (No. 40)-80 cents.
- Family Court Amendment Act 1988 (No. 41)-50 cents.
- Geraldton Mid-West Development Authority Act 1988 (No. 4)-80 cents.
- Gold Banking Corporation Amendment Act 1988 (No. 5)—50 cents.
- Horticultural Produce Commission Act 1988 (No. 75)-80 cents.
- Juries Amendment Act 1988 (No. 13)-50 cents.
- Justices Amendment Act 1988 (No. 27)—50 cents.
- Land Tax Assessment Amendment Act 1988 (No. 31)-50 cents.
- Liquor Amendment Act 1988 (No. 26)-50 cents.
- Liquor Licensing Act 1988 (No. 54)—\$5.10.
- Loan Act 1988 (No. 73)-50 cents.
- Local Government Amendment Act 1988 (No. 10)-50 cents.
- Local Government Amendment Act (No. 2) 1988 (No. 39)—50 cents.
- Local Government Grants Amendment Act 1988 (No. 12)-50 cents.
- Medical Amendment Act 1988 (No. 45)—50 cents.
- Mineral Sands (Allied Eneabba) Agreement Amendment Act 1988 (No. 61)-50 cents.
- Mineral Sands (Cooljarloo) Mining and Processing Agreement Act 1988 (No. 68)— 80 cents.
- Motor Vehicle (Third Party Insurance Surcharge) Repeal Act 1988 (No.8)-50 cents.
- National Crime Authority (State Provisions) Amendment Act 1988 (No. 60)-50 cents.
- Offenders Probation and Parole Amendment Act 1988 (No. 34)-50 cents.

- Official Corruption Commission Act 1988 (No. 52)-50 cents.
- Parole Orders (Transfer) Amendment Act 1988 (No. 33)-50 cents.
- Pay-Roll Tax Amendment Act 1988 (No. 28)— 50 cents.
- Pay-Roll Tax Assessment Amendment Act 1988 (No. 29)-50 cents.
- Pay-Roll Tax Assessment Amendment Act (No. 2) 1988 (No. 30)—50 cents.
- Potato Growing Industry Trust Fund Amendment Act 1988 (No. 51)-50 cents.
- Real Estate and Business Agents Amendment Act 1988 (No. 18)-50 cents.
- Reserves and Land Revestment Act 1988 (No. 67)—50 cents.
- Residential Tenancies Amendment Act 1988 (No. 50)-50 cents.
- Road Traffic Amendment Act 1988 (No. 11)-50 cents.
- Road Traffic Amendment Act (No. 2) 1988 (No. 57)-50 cents.
- Road Traffic Amendment Act (No. 3) 1988 (No. 32)-50 cents.
- Road Traffic Amendment (Random Breath Tests) Act 1988 (No. 16)-50 cents.
- Shipping and Pilotage Amendment Act 1988 (No. 65)-50 cents.
- Silicon (Picton) Agreement Amendment Act 1988 (No. 3)-50 cents.
- Skeleton Weed and Resistant Grain Insects (Eradication Funds) Amendment Act 1988 (No. 25)-50 cents.
- Soil and Land Conservation Amendment Act 1988 (No. 46)—\$1.20.
- Spent Convictions Act 1988 (No. 55)-80 cents.
- State Engineering Works Repeal Act 1988 (No. 19)-50 cents.
- Supreme Court Amendment Act 1988 (No. 14)-50 cents.
- Supply Act 1988 (No. 2)-50 cents.
- Swan River Trust Act 1988 (No. 23)-\$1.20.
- Tailings Treatment (Kalgoorlie) Agreement Act 1988 (No. 9)-50 cents.
- Treasurer's Advance Authorization Act 1988 (No. 1)-50 cents.
- Veterinary Surgeons Amendment Act 1988 (No. 43)-50 cents.
- Wesply (Dardanup) Agreement Authorization Amendment Act 1988 (No. 62)-50 cents.
- Workers' Compensation and Assistance Amendment Act 1988 (No. 36)—50 cents.

STATISTICS

1986

GENERAL ELECTIONS

\$4.30 COUNTER SALES

MAILED PLUS POSTAGE ON 500 GRAMS

1986 REPRINTED ACTS

- Optical Dispensers Act, reprinted 21/1/86-50 cents.
- Hire Purchase Act 1959, reprinted 5/2/86— \$1.70.
- Finance Brokers Control Act, reprinted 2/4/86—\$1.70.
- Marine Stores Act 1902, reprinted 7/5/86-50 cents.
- Building Societies Act 1976, reprinted 14/4/86— \$2.30.
- Fisheries Act 1905, reprinted 15/7/86-\$2.30.
- Administration Act 1903, reprinted 17/6/86— \$1.70.
- Aboriginal Affairs Planning Authority Act 1972, reprinted 30/7/86—\$1.30.
- Evidence Act 1906, reprinted 14/8/86-\$2.30.
- W.A. Turf Club Act 1892 P. Act, reprinted 18/8/86-80 cents.
- Community Services Act 1972, reprinted 15/10/86—\$1.00.
- Rights In Water and Irrigation Act 1914, reprinted 23/10/86—\$2.00.
- Fire Brigades Act 1942, reprinted 18/9/86— \$2.00.

Lotteries Control Act, reprinted 24/6/86—\$1.30.

- Parliamentary Papers Act, reprinted 8/8/86—50 cents.
- Poisons Act, reprinted 18/11/86-\$2.80.
- Small Claims Tribunal Act, reprinted 9/6/86– 80 cents.
- Stock Brands and Movement Act. reprinted 16/9/86-\$1.30.
- Supreme Court Act, reprinted 25/7/86—\$2.30.

- State Energy Commission Act, reprinted 21/5/87—\$2.50.
- Roman Catholic Church Property Act 1911, reprinted 28/7/87-50 cents.
- Roman Catholic Church Property Act Amendment Act 1912, reprinted 28/7/87-50 cents.
- Election of Senators Act 1903, reprinted 13/7/87-50 cents.
- Fremantle Prison Site Act 1902, reprinted 20/7/87-50 cents.
- Business Franchise (Tobacco) Act 1975, reprinted 20/8/87-\$1.30.
- Legal Aid Commission Act 1976, reprinted 14/8/87—\$2.00.
- Main Roads Act, reprinted 10/9/87-\$1.70.

1988 REPRINTED ACTS

- Bail Act 1982, \$1.70.
- Curtin University of Technology Act 1966, reprinted 24/8/88, \$1.70.
- Electoral Act 1907, reprinted 1/1/89, \$4.20.
- Marketing of Meat Act 1971, reprinted 22/8/88, \$1.00.
- Mining Act 1978, reprinted 1/8/88, \$3.30.
- Offenders Probation & Parole Act 1963, reprinted 24/8/88, \$2.50.
- Pay-Roll Tax Assessment Act 1971, reprinted 1/6/88, \$2.30.
- Queen Elizabeth II Medical Centre Act 1966, reprinted 8/9/88, 50 cents.
- Roman Catholic Church Property Act 1916, reprinted 13/7/88, 50 cents.
- The Masters and Servants Act 1892, reprinted 22/4/88, \$1.00.

CURRENT RELEASE W.A. LAW ALMANAC 1989

1987 REPRINTED ACTS

- District Court of Western Australia Act 1969, reprinted 12/2/87-\$1.70.
- Financial Administration and Audit Act 1985, reprinted 4/3/87-\$2.00.
- Payroll Tax Act 1971, reprinted 2/2/87-50 cents.
- Sale of Tobacco Act 1917, reprinted 19/2/87-50 cents.
- Workers Compensation and Assistance Act 1981, reprinted 6/2/87—\$3.80.
- Transport Co-ordination Act 1966, reprinted 6/3/87—\$2.30.
- Property Law Act 1969, reprinted 17/3/87-\$2.30.

Prices:—

Counter Sales—\$8.50 Mailed plus postage on 300 grams

Available only from Marine and Harbours Department, 1 Essex Street, Fremantle. Phone 335 0888.

Navigable Waters Regulations, 1958. Regulations for Preventing Collisions at Sea. Regulations for the Examination of Applicants for Masters, Mates, Coxswain, Engineers, Marine Motor Engine Drivers and Marine Surveyors.



22 STATION STREET, WEMBLEY

We are pleased to offer Instant Printing, Photocopying, Collating and Binding with a free Pick-up and Delivery Service

TELEPHONE: 383 8877



THE ABORIGINAL LAND INQUIRY

REPORT BY

PAUL SEAMAN, Q.C.

SEPTEMBER, 1984

Price—

Counter Sales—\$11.30 Mailed plus postage on 600 grams

NOTICE

GOVERNMENT GAZETTE

ADVERTISING CHARGES

Deceased Estate Notices, (per estate)— \$11.10

Real Estate and Business Agents and Finance Brokers Licences, (per notice)—\$22.30

All other Notices Per Column Centimetres—\$2.30 Minimum Charge—\$11.10 Report of an Analytical Study of the proposed Corridor Plan for Perth and possible alternative approach to a regional plan for the Metropolitan area, 4th August, 1971, to 31st January, 1972 by Paul Ritter Prices:—

Counter Sales—\$5.00 Mailed plus postage on 500 grams

AUTHORITY ABORIGINAL AFFAIRS PLANNING

ANNUAL REPORT FOR THE YEAR ENDED 30 JUNE 1987

Prices:---

Counter Sales \$3.00 Mailed plus postage on 300 grams

Reprinted under the Reprints Act 1984 as at 15 April 1985.

WESTERN AUSTRALIA.

LIMITED PARTNERSHIPS ACT 1909.

Including Amendment No. 50 of 1983.

Prices:-

Counter Sales—\$0.80 Mailed plus postage on 50 grams.

RETAIL TRADING HOURS IN W.A.

PREPARED FOR THE MINISTER FOR INDUSTRIAL RELATIONS---EMPLOYMENT AND TRAINING BY (E. R. KELLY) 2 VOLS

COUNTER SALES \$22.50

MAILED PLUS POSTAGE ON 2 KG

BREAK THE SILENCE

REPORT OF THE TASK FORCE ON DOMESTIC VIOLENCE.

TO THE W.A. GOVERNMENT JAN. 1986

COUNTER SALES-\$10.20 MAILED PLUS POSTAGE ON 2 KG

NOTICE TO ALL GOVERNMENT GAZETTE ADVERTISERS

It is requested that all copy received for publication in the *Government Gazette* be in typewritten form.

Furthermore, if it is necessary through isolation or urgency to communicate by facsimile, any confirmation forwarded later must be endorsed to the effect that this copy is only confirmation of previously transmitted facsimile copy already received by the State Printing Division.

This is to alleviate the problem of copy appearing twice.

O.I.C. PUBLICATION SALES STATE PRINTING DIVISION Telephone 383 8851

CONTENTS

REGULATIONS, BY-LAWS, RULES, DETERMINATIONS, ORDERS

Page
Abattoirs Amendment Regulations 1989
Aboriginal Communities Act—Ngaanyatjarra Council (Aboriginal Corporation) By-laws
Cemeteries Act—Shire of Northampton—By-laws Relating to Northampton Public Cemetery
Dog Act-By-laws-
City of Fremantle-By-law Relating to the Care and Con-
trol of Dogs
Town of Northam—By-laws Relating to Dogs
Town of Albany—By-laws Relating to Dogs (No. 25)2352-3
Employment Agents Exemption Order 19872354
Local Government Act-By-laws-City of Melville-By-laws
Relating to Signs, Hoardings and Bill Posting
Local Government Regional District Order 1989
Occupational Health, Safety and Welfare Act-Instrument of Declaration
Road Traffic (Infringements) Amendment Regulations (No. 2)
Rottnest Island Authority Act-Eating Houses (Rottnest
Island) Order 19892320
Soil and Land Conservation Act—Serpentine-Jarrahdale Land Conservation District (Appointment of Members of Dis- trict Committee) Instrument 1989
Abattoirs Act

Aballon's Act	
Aboriginal Communities Act	2317-18
Agriculture and Related Resources Act	
Agriculture, Department of	2355-6
BMA Tenders	
Bush Fires	

Commissioners for Declarations	
Conservation and Land Management	
Consumer Affairs	
Deceased Persons' Estates	
Education Department	
Fisheries	
Grain Marketing Act	
•	
Health Department	
Industrial Relations	
Inquiry Agents Licensing Act2320	
Justices Act	
Justices of the Peace	
Land Administration	
Marine and Harbours2314	
Metropolitan Region Planning Scheme Act	
Mines Department	
Municipalities	
Occupational Health, Safety and Welfare	
Orders in Council	
Petroleum Act	
Police Department	
Proclamations	
Public Trustee	
State Planning Commission	
Tender Board	
Town Planning and Development Act	
Transport	
Trustees Act	
Water Authority of Western Australia	
West Australian Trustees Limited Act	