

PERTH, FRIDAY, 14 DECEMBER 1990 No. 157

PUBLISHED BY AUTHORITY G. L. DUFFIELD, GOVERNMENT PRINTER AT 3.30 PM

Publishing Details

The Western Australian *Government Gazette* is published by the State Print for the State of Western Australia on Friday of each week unless disrupted by Public Holidays or unforeseen circumstances.

Special *Government Gazettes* and Extraordinary *Government Gazettes* are published periodically, only the special gazettes are included in the subscription price.

The following guidelines should be followed to ensure publication in the *Government Gazette*.

- Material submitted to the Executive Council for gazettal will require a copy of the signed Executive Council Minute Paper.
- Advertising should be received by the Manager, Publication Sales no later than 3.00 p.m. on Wednesday.
- Lengthy or complicated notices should be forwarded several days before advertised closing date for copy. This is to ensure inclusion in current edition. Failure to observe this request could result in the notice being held over until the following week.
- Proofs will be supplied only when requested.
- No additions or amendments to material for publication will be accepted by telephone.

Send copy to:

The Manager, Publication Sales State Print Station Street, Wembley, 6014 Telephone: 383 8851 Fax: 382 1079

Advertisers should note:

- All Notices should be written in 'plain English'.
- Signatures (in particular) and proper names must be legible.
- All copy should be typed and double spaced.
- If it is necessary through isolation or urgency to communicate by facsimile, any confirmation forwarded later must be endorsed to the effect that this copy is only confirmation of previously transmitted facsimile copy already received by the State Print. This is to alleviate the problem of copy appearing twice.
- Documents not clearly prepared and in the exact format for gazettal will be returned to the sender unpublished.
- Late copy received at Publication Sales after 3.00 p.m. Wednesday will be placed in the following issue irrespective of any date/s mentioned in the copy (unless otherwise advised).

IMPORTANT COPYRIGHT NOTICE

© State of Western Australia

This work is copyright. Apart from any use as permitted under the Copyright Act 1968, no part may be reproduced by any process without written permission from the Government Printer, State Print. Inquiries should be directed to the Manager, Publication Sales, P.O. Box 38, Wembley, W.A. 6014.

<u>ж</u>яжжжжжжж

PUBLISHING DETAILS FOR CHRISTMAS AND NEW YEAR HOLIDAY PERIOD

For Government Gazette published 3.30 pm Friday 21 December 1990, closing time for copy is 3.00 pm Wednesday 19 December 1990.

For Government Gazette published 3.30 pm Friday 28 December 1990, closing time for copy is 12 noon Friday 21 December 1990.

For Government Gazette published 3.30 pm Friday 4 January 1991, closing time for copy is 3.00 pm Wednesday 2 January 1991.

IMPORTANT NOTICE GOVERNMENT DEPARTMENTS AND STATUTORY AUTHORITIES

As of 1 July 1990 all notices published in the Government Gazette will attract payment as indicated in the circular forwarded to all Chief Executive Officers in March 1990.

The Departmental Officer responsible for forwarding copy to State Print must ensure that it is accompanied by a completed "Authorization to Publish" form showing the authorizing officer and a telephone contact number to enable speedy resolution of any matters that may arise. These forms are available from State Print.

Copy not accompanied by an official order will not be published until the order is received.

Advertisers are asked to become aware of the requirements listed on the front page of all general Government Gazettes as failure to comply may result in copy being returned to the originating Department unpublished.

G. L. DUFFIELD, Director.

PROCLAMATIONS

AA101

GOVERNMENT EMPLOYEES' HOUSING ACT 1964

PROCLAMATION

WESTERN AUSTRALIA DAVID KINGSLEY MALCOLM, Lieutenant-Governor and Deputy of the Governor. [L.S.]

By The Honourable David Kingsley Malcolm, Lieutenant-Governor and Deputy of the Governor of the State of Western Australia.

Under section 7 (1) of the Government Employees' Housing Act 1964, I, the Lieutenant-Governor and Deputy of the Governor, acting with the advice and consent of the Executive Council, do hereby declare the Aboriginal Affairs Planning Authority to be a Department for the purposes of the Government Employees' Housing Act 1964.

Given under my hand and the Seal of the State on 23rd day of October, 1990.

By Command of the Lieutenant-Governor and Deputy of the Governor,

YVONNE HENDERSON, Minister for Housing.

GOD SAVE THE QUEEN !

AA102

ABORIGINAL COMMUNITIES ACT 1979 PROCLAMATION

WESTERN AUSTRALIA FRANCIS BURT, Governor. [L.S.] By His Excellency the Honourable Sir Francis Theodore Page Burt, Companion of the Order of Australia, Knight Commander of the Most Distinguished Order of Saint Michael and Saint George, Queen's Counsel, Governor of the State of Western Australia.

Under section 4 (1) (b) of the Aboriginal Communities Act 1979, I, the Governor, on the advice of the Minister of the Crown to whom the administration of the Aboriginal Communities Act 1979 is for the time being committed by the Governor and with the advice and consent of the Executive Council, declare the incorporated Aboriginal communities specified in the Schedule to be communities to which that Act applies.

Schedule

Mowanjum Aboriginal Corporation The Oombulgurri Association Incorporated Wangkatjungka Community Incorporated Junjuwa Community Incorporated Mindibungu Aboriginal Corporation Woolah Aboriginal Corporation Kalumburu Aboriginal Corporation Mulan Aboriginal Corporation Warmun Community (Turkey Creek) Inc. Looma Community Incorporated Yungngora Association Inc.

Given under my hand and the Seal of the State on 4 December, 1990. By His Excellency's Command,

CARMEN LAWRENCE, Minister for Aboriginal Affairs.

GOD SAVE THE QUEEN !

AA103

ABORIGINAL COMMUNITIES ACT 1979 PROCLAMATION

WESTERN AUSTRALIA FRANCIS BURT, Governor. [L.S.] By His Excellency the Honourable Sir Francis Theodore Page Burt. Companion of the Order of Australia, Knight Commander of the Most Distinguished Order of Saint Michael and Saint George, Queen's Counsel, Governor of the State of Western Australia.

Under section 6 (1) of the Aboriginal Communities Act 1979, I, the Governor, with the advice and consent of the Executive Council, declare the lands specified in Column 2 of the Schedule to be the community lands of the communities to which that Act applies respectively specified in column 1 of the Schedule opposite to the lands so specified.

Schedule

Woolah Aboriginal Corporation

Looma Community Incorporated

Junjuwa Community Incorporated

Mowanjum Aboriginal Corporation

Yungngora Association Inc.

Mindibungu Aboriginal Corporation

Wangkatjungka Community Incorporated

The Oombulgurri Association Incorporated

King Location 703 and Luman Location 64, the subject of Pastoral Lease Plan No. 150 and comprising 387 182 hectares or thereabouts and being all the land in Pastoral Lease 3114/953 (Crown Lease 14/1975), held by the Aboriginal Lands Trust.

Reserve No. 32468, classified as of Class "C" and comprising Fitzroy Location 75, and area of 5 750 hectares or thereabouts as shown on Original Plan 13140, set apart for the purpose of "Use and Benefit of Aboriginal Inhabitants", and vested in and held by the Aboriginal Lands Trust with power to lease the whole or any portion thereof for any term.

Fitzroy Location 257 the subject of Pastoral Lease Plan No. 351 and comprising 94 437 hectares or thereabouts being all the land comprised in Pastoral Lease 3114/480 (Crown Lease 836/1967) held by the Looma Pastoral Company. Reserve No. 23613, classified as of Class "C" and comprising Fitzroy Location 27, an area of .404 7 hectares or thereabouts, set apart for the purpose of "Aborigines Mission" and vested in and held by the United Aborigines Mission with power to lease the whole or any portion thereof for any term.

Reserve No. 9656, classified as of Class "C" and comprising Fitzroy Location 100, an area of 992.759 1 hectares or thereabouts as shown on Diagram 71412, set apart for the purpose of "Use and Benefit of Aboriginal Inhabitants", and vested in and held by the Aboriginal Lands Trust with power to lease the whole or any portion thereof for any term.

Reserve No. 39130, classified as of Class "C" and comprising Fitzroy Location 160, an area of 40.020 2 hectares or thereabouts as shown in Original Plan 16210, set apart for the purpose of "Use and Benefit of Aboriginal Inhabitants", and vested in and held by the Aboriginal Lands Trust with power to lease the whole or any portion thereof for any term.

Fitzroy Location 255, the subject of Pastoral Lease Plan No. 423 and comprising 167 791 hectares or thereabouts, being all the land comprised in Pastoral Lease 3114/576 (Crown Lease 359/1967) held by the Noonkanbah Pastoral Co. Pty. Ltd.

Reserve No. 38974, classified as of Class "C" and comprising Balwina Location 7, an area of 32.079 2 hectares or thereabouts as shown on Original Plan 16229, set apart for the purpose of "Use and Benefit of Aboriginal Inhabitants", and vested in and held by the Aboriginal Lands Trust with power to lease the whole or any portion thereof for any term.

Reserve No. 35196, classified as of Class "C" and comprising Yurabi Location 11, an area of 255.434 9 hectares or thereabouts as shown on Diagram 82543, set apart for the purpose of "Use and Benefit of Aboriginal Inhabitants", and vested in and held by the Aboriginal Lands Trust with power to lease the whole or any portion thereof for any term.

Reserve No. 13873, classified as of Class "A" and comprising an area of 1 073 844 hectares of thereabouts as shown on Miscellaneous Plan 725, set apart for the purpose of "Use and Benefit of Aboriginal Inhabitants", and vested in and held by the Aboriginal Lands Trust with power to lease the whole or any portion thereof for any term. Warmun Community (Turkey Creek) Inc.

Kalumburu Aboriginal Corporation

Mulan Aboriginal Corporation

Reserve No. 34593, classified as of Class "C" and comprising Luman Locations 23, 25 and 34, an area of 1 447.871 0 hectares or thereabouts as shown on Reserve Plan 85, set apart for the purpose of "Use and Benefit of Aboriginal Inhabitants", and vested in and held by the Aboriginal Lands Trust with power to lease the whole or any portion thereof for any term.

Reserve No. 21675, classified as of Class "C" and comprising Doongan Location 21, an area of 166 000 hectares or thereabouts as shown bordered red on Miscellaneous Plan 732, set apart for the purpose of "Use and Benefit of Aboriginal Inhabitants", and vested in and held by the Aboriginal Lands Trust with power to lease the whole or any portion thereof for any term.

Reserve No. 39102, classified as of Class "C" and comprising Balwina Location 8, an area of 96.912 9 hectares or thereabouts as shown on Diagram 86640, set apart for the purpose of "Use and Benefit of Aboriginal Inhabitants", and vested in and held by the Aboriginal Lands Trust with power to lease the whole or any portion thereof for any term.

Given under my hand and the Seal of the State on 4 December, 1990. By His Excellency's Command,

CARMEN LAWRENCE, Minister for Aboriginal Affairs.

GOD SAVE THE QUEEN !

AA104

ERRATUM TRANSFER OF LAND ACT 1893 TRANSFER OF LAND (REVESTMENT) PROCLAMATION

Whereas an error occurred in the notice published under the above heading on page 5518 of *Government Gazette* No. 135 dated 9 November 1990 it is corrected as follows.

In Schedule 2 on page 5519 in the notice relating to File No. 1387/990 in the land description insert "portion of Plantagenet Location 5323 and (secondly)" immediately before "portion of Plantagenet Location 27" on the second line.

AGRICULTURE

AG301

SOIL AND LAND CONSERVATION ACT 1945

SOIL AND LAND CONSERVATION (TAMBELLUP LAND CONSERVATION DISTRICT—ESTABLISHMENT OF COMMITTEE) ORDER 1990

Made by His Excellency the Governor in Executive Council under section 23 of the Soil and Land Conservation Act 1945.

Citation

1. This order may be cited as the Soil and Land Conservation (Tambellup Land Conservation District Establishment of Committee) Order 1990.

Interpretation

2. In this order—

"appointed member" means a person appointed under clause 4 (1) (b), (c) or (d) to be a member of the committee;

"committee" means the Land Conservation District Committee for the Tambellup Land Conservation District;

"member" means a member of the committee"

- "the district" means the Tambellup Land Conservation District constituted under the Soil and Land Conservation (Tambellup Land Conservation District) Order 1989;
- "the producer organizations" means the bodies known respectively as the Western Australian Farmers Federation (Inc.) and the Pastoralists and Graziers Association of Western Australia.

Establishment of the committee

3. Pursuant to section 23 (2) of the *Soil and Land Conservation Act 1945* there is hereby established for the district a land conservation district committee to be known as the Land Conservation District Committee for the Tambellup Land Conservation District.

Constitution of the committee

4. (1) It is hereby determined, on the recommendation of the Minister, after consultation with the Shire of Tambellup and the producer organizations, that the committee shall comprise 11 members of whom—

- (a) one shall be the Commissioner of Soil Conservation or his nominee;
- (b) 2 shall be appointed by the Minister on the nomination of the Shire of Tambellup;
- (c) 3 shall be appointed in accordance with subclause (2); and
- (d) 5 shall be appointed by the Minister, and shall be actively engaged in, or affected by or associated with, land use in the district.

(2) The Western Australian Farmers Federation (Inc.) shall submit to the Minister a panel containing the names of persons willing to be appointed as members of the committee and, where such a panel is submitted in accordance with this order, 3 persons whose names appear on the panel submitted by the Western Australian Farmers Federation (Inc.) shall be appointed by the Minister.

(3) Subject to this clause, each appointed member shall hold office for such period not exceeding 3 years as is specified in the instrument of his appointment and is eligible for reappointment.

(4) The Minister may grant leave of absence to an appointed member on such terms and conditions as the Minister determines.

(5) The Minister may terminate the appointment of an appointed member for inability, inefficiency or misbehaviour.

(6) If an appointed member-

- (a) is or becomes an undischarged bankrupt or person whose property is subject to an order or arrangement under the laws relating to bankruptcy;
- (b) has his appointment terminated by the Minister, pursuant to subclause (5);
- (c) is absent, except on leave duly granted by the Minister, from 3 consecutive meetings of the committee of which he has had notice; or
- (d) resigns his office by written notice addressed to the Minister,

the office of that appointed member becomes vacant.

Proceedings of the committee

5. (1) The committee shall hold its meetings at such place on such days and at such intervals as the committee shall from time to time determine.

(2) At any meeting of the committee—

- (a) a majority of the members constitute a quorum;
- (b) the Chairman shall preside and where he is absent from the meeting the members may appoint one of their number to preside at that meeting;
- (c) each member present is entitled to a deliberative vote; and
- (d) where the votes cast on any question are equally divided the Chairman, or the presiding member in terms of paragraph (b), shall have a casting vote.

(3) The committee shall cause accurate minutes to be kept of the proceedings at its meetings.

(4) To the extent that it is not prescribed, the committee may determine its own procedure.

By His Excellency's Command,

G. PEARCE, Clerk of the Council.

AG302 SOIL AND LAND CONSERVATION ACT 1945

SOIL AND LAND CONSERVATION (BURAKIN-BUNKETCH SOIL CONSER-VATION DISTRICT) AMENDMENT ORDER 1990

Made by His Excellency the Governor in Executive Council under section 23 (2d) of the *Soil and Land Conservation Act 1945* and on the recommendation of the Minister for Agriculture.

Citation

1. This order may be cited as the Soil and Land Conservation (Burakin-Bunketch Soil Conservation District) Amendment Order 1990.

Principal Order

2. In this order the Soil and Land Conservation (Burakin-Bunketch Soil Conservation District) Order 1986* is referred to as the principal Order.

[*Published in the Gazette of 16 May 1986 at pp. 1692-94.]

Clause 1 amended

3. Clause 1 of the principal order is amended by deleting "Soil Conservation District" and substituting the following—

" Land Conservation District".

Clause 2 amended

- 4. Clause 2 of the principal order is amended—
 - (a) in the definition of "committee"-
 - (i) by deleting "District Advisory" and substituting the following-
 - " Land Conservation District "; and
 - (ii) by deleting "Soil" and substituting the following-
 - " Land ";
 - (b) in the definition of "the district" by deleting "Soil" and substituting the following----

" Land "; and

- (c) by inserting after the definition of "the district" the following definition—
 - " "the producer organizations" means the bodies known respectively as the Western Australian Farmers Federation (Inc.) and the Pastoralists and Graziers Association of Western Australia. ".

Clause 3 amended

5. Clause 3 of the principal order is amended by deleting "Soil" and substituting the following—

" Land ".

Clause 4 repealed and a clause substituted

6. Clause 4 of the principal order is repealed and the following clause is substituted—

Establishment of the committee

4. Pursuant to section 23 (2) of the Soil and Land Conservation Act 1945 there is hereby established for the district a land conservation district committee to be known as the Land Conservation District Committee for the Burakin-Bunketch Land Conservation District. ".

Clause 5 amended

- 7. Clause 5 of the principal order is amended—
 - (a) in subclause (1)---
 - (i) in paragraph (a) by deleting "for Soil" and substituting the following—
 - " of Soil ";
 - (ii) in paragraphs (b) and (c) by deleting "Governor" and substituting in each place the following—
 - " Minister "; and
 - (iii) by deleting paragraphs (d), (e) and (f) and substituting the following paragraphs—
 - " (d) 2 shall be appointed in accordance with subclause (2);
 - (e) one shall be appointed in accordance with subclause (2a);
 - and
 - (f) 5 shall be appointed by the Minister and shall be persons actively engaged in, or affected by, or associated with, land use in the district. ";

GOVERNMENT GAZETTE, WA

(b) by repealing subclause (2) and substituting the following subclauses-

" (2) The Western Australian Farmers Federation (Inc.) shall submit to the Minister a panel containing the names of persons willing to be appointed as members of the committee and, where such a panel is submitted in accordance with this order, 2 persons whose names appear on the panel shall be appointed by the Minister.

(2a) The Pastoralists and Graziers Association of Western Australia shall submit to the Minister a panel containing the names of persons willing to be appointed as members of the committee and, where such a panel is submitted in accordance with this order, one person whose name appears on the panel shall be appointed by the Minister. ";

and

(c) in subclauses (5) and (6) by deleting "Governor" and substituting in each place the following—

" Minister ".

Schedule amended

8. The Schedule to the principal order is amended by deleting "Soil" and substituting the following—

" Land ".

By His Excellency's Command,

G. PEARCE, Clerk of the Council.

AG303

SOIL AND LAND CONSERVATION ACT 1945 SOIL AND LAND CONSERVATION (WEST BALLIDU LAND CONSERVATION DISTRICT) ORDER 1990

Made by the Governor in Executive Council under sections 22 and 23 of the Soil and Land Conservation Act 1945 and on the recommendation of the Minister for Agriculture.

Citation

1. This order may be cited as the Soil and Land Conservation (West Ballidu Land Conservation District) Order 1990.

Interpretation

2. In this order—

- "appointed member" means a person appointed under clause 5 (1) (b), (c), (d), (e) or (f) to be a member of the committee;
- "committee" means the Land Conservation District Committee for the West Ballidu Land Conservation District;

"member" means a member of the committee;

- "the district" means the West Ballidu Land Conservation District constituted by clause 3;
- "the producer organizations" means the bodies known respectively as the Western Australian Farmers Federation (Inc.) and the Pastoralists and Graziers Association of Western Australia.

West Ballidu Land Conservation District

3. The land described in the Schedule to this order is hereby constituted the West Ballidu Land Conservation District.

Establishment of the committee

4. Pursuant to section 23 (2) of the *Soil and Land Conservation Act 1945* there is hereby established for the district a land conservation district committee to be known as the Land Conservation District Committee for the West Ballidu Land Conservation District.

Constitution of the committee

5. (1) It is hereby determined, on the recommendation of the Minister, after consultation with the Shires of Moora and Wongan/Ballidu, that the committee shall comprise 14 members of whom—

- (a) one shall be the Commissioner of Soil Conservation or his nominee;
- (b) one shall be appointed by the Minister on the nomination of the Shire of Moora;
- (c) one shall be appointed by the Minister on the nomination of the Shire of Wongan/Ballidu; and
- (d) 2 shall be appointed in accordance with subclause (2);

(e) one shall be appointed in accordance with subclause (3); and

(f) 8 shall be appointed by the Minister and shall be persons actively engaged in, or affected by or associated with, land use in the district.

(2) The Western Australian Farmers Federation (Inc.) shall submit to the Minister a panel containing the names of persons willing to be appointed as members of the committee and, where such a panel is submitted in accordance with this order, 2 persons whose names appear on the panel shall be appointed by the Minister.

(3) The Pastoralists and Graziers Association of Western Australia shall submit to the Minister a panel containing the names of persons willing to be appointed as members of the committee and, where such a panel is submitted in accordance with this order, one person whose name appears on the panel shall be appointed by the Minister.

(4) Subject to this clause, each appointed member shall hold office for such period not exceeding 3 years as is specified in the instrument of his appointment and is eligible for reappointment.

(5) The Minister may grant leave of absence to an appointed member on such terms and conditions as the Minister determines.

(6) The Minister may terminate the appointment of an appointed member for inability, inefficiency or misbehavior.

(7) If an appointed member—

- (a) is or becomes an undischarged bankrupt or person whose property is subject to an order or arrangement under the laws relating to bankruptcy;
- (b) has his appointment terminated by the Minister, pursuant to subclause (6);
- (c) is absent, except on leave duly granted by the Minister, from 3 consecutive meetings of the committee of which he has had notice; or
- (d) resigns his office by written notice addressed to the Minister,

the office of that appointed member becomes vacant.

Proceedings of the committee

6.(1) The committee shall hold its meetings at such place on such days and at such intervals as the committee shall from time to time determine.

(2) At any meeting of the committee-

- (a) a majority of the members constitute a quorum;
- (b) the Chairman shall preside and where he is absent room the meeting the members may appoint one of their number to preside at that meeting;
- (c) each member present is entitled to a deliberative vote; and
- (d) where the votes cast on any question are equally divided the Chairman, or the presiding member in terms of paragraph (b), shall have a casting vote.

(3) The committee shall cause accurate minute to be kept of the proceedings at its meetings.

(4) To the extent that it is not prescribed, the committee may determine its own procedure.

Schedule

(Clause 3)

West Ballidu Land Conservation District

All that portion of land bounded by lines starting from the southwestern corner of Melbourne Location 1774 and extending easterly along the southern boundary of that location and onwards to the centreline of Lloyd Road; thence northeasterly along that centreline to the centreline of Sutherland Road; thence easterly along that centreline and onwards to the centreline of Sheoak Road; thence generally southeasterly along that centreline to the centreline of the undedicated portion of Damboring West Road; thence generally northeasterly along that centreline and generally northeasterly along the centreline of the dedicated portion of Damboring West Road and onwards to a northeastern boundary of the Western severance of Location 2309; thence generally southeasterly and southwesterly along boundaries of that severance to the northeastern corner of Location 3725; thence generally southwesterly along boundaries of that location to its southernmost southeastern corner; thence southwesterly through Location 2175 to the northwestern corner of Location 1746; thence southerly along the western boundary of that location and southerly and easterly along boundaries of Location 857 to the southernmost southwestern

corner of Location 1521; thence northeasterly along the southeastern boundary of that Location and northeasterly and easterly along boundaries of Location 1746 and onwards to the centreline of Cousins Road; thence generally southerly along that centreline and onwards to and generally southerly along the centreline of Brophy Road and onwards to the centreline of Bielby Road, thence westerly along theat centreline to the prolongation northerly of the northernmost eastern boundary of the southern severance of Location 3077; thence southerly to and southerly, generally easterly, again southerly, westerly, again southerly and again westerly along boundaries of that severance to the easternmost southeastern corner of the eastern severance of Location 3076; thence westerly, southerly, again westerly, again southerly, again westerly, generally northwesterly and northerly along boundaries of that severance and onwards to the southern boundary of the eastern severance of Location 3021, thence westerly along that boundary and onwards to and westerly along the southern boundary of the western severance of that location to the easternmost southeastern corner of the northern severance of Location 3055; thence westerly along the northernmost southern boundary of that severance and northwesterly through that location to the southeastern corner of Location 3273; thence westerly and northerly along boundaries of that location to the centreline of a Road passing along the northern and western boundaries of Location 2188 and the northern boundary of Location 2098; thence generally westerly, generally southerly, and westerly along that centreline and onward to the centreline of Jenks Road; thence generally westerly along that centreline and onwards to the centreline of Tootra Fence Road; thence southerly along that centreline to the prolongation easterly of the centreline of Bindi East Road; thence westerly to and generally southwesterly, generally northwesterly and generally northerly along that centreline to the centreline of Jenkins Road; thence generally northerly along that centreline to the centreline of Tootra Road and thence generally northerly along that centreline and onwards to and generally northerly along the centreline of a Road passing along western boundaries of Locations 2182, 3250, 3053, 3200, 1683 and 1775 to the prolongation westerly of the southern boundary of Location 1774 and thence easterly along that prolongation to the starting point.

By His Excellency's Command,

G. PEARCE, Clerk of the Council.

AG304

SHEEP LICE ERADICATION FUND ACT 1987

SHEEP LICE ERADICATION FUND AMENDMENT REGULATIONS 1990 Made by His Excellency the Governor in Executive Council.

Citation

1. These regulations may be cited as the Sheep Lice Eradication Fund Amendment Regulations 1990.

Regulation 2 amended

2. Regulation 2 of the Sheep Lice Eradication Fund Regulations 1987* is amended by deleting "1989-1990" and substituting the following---

"1990-1991 "

[*Published in the Gazette of 7 August 1987 at p. 3126. For amendments to 19 November 1990 see p. 344 of 1989 Index to Legislation of Western Australia.] By His Excellency's Command,

G. PEARCE, Clerk of the Council.

AG401

CARNARVON BANANA INDUSTRY (COMPENSATION TRUST FUND) ACT 1961

Department of Agriculture, South Perth, WA 6151 9 November, 1990.

Agric. 1100/87.

His Excellency the Governor has been pleased to appoint pursuant to section 7 of the Carnarvon Banana Industry (Compensation Trust Fund) Act 1961, Robert Bruce Munro as an elected Growers' Representative on the Carnarvon Banana Industry Compensation Committee for a term of office expiring on September 7, 1993, the said Robert Bruce Munro being a grower and having been duly elected in accordance with the said Act and Regulations thereunder. The result of the election was certified under the hand of the Returning Officer and published in the *Government Gazette* of 17 August, 1990.

M. D. CARROLL, Director General of Agriculture.

AG402

BEEKEEPERS ACT 1963

Agric. 799/88.

Department of Agriculture. South Perth WA 6151, 14 December 1990.

His Excellency the Governor has been pleased to appoint the following persons as Inspectors under section 5 of the Beekeepers Act 1963;

Mervyn John Cousins Hendrick Joannes Lok

Murray John Smalpage

Paul Desmond Clarke

and cancel the appointment of Robert Curtis Burking as an Inspector under Section 5 of the Beekeepers Act 1963.

M. D. CARROLL, Director General of Agriculture.

AG403

HERD IMPROVEMENT SERVICE ACT 1984

Department of Agriculture, South Perth WA 6151, 14 December 1990.

Agric. RM 06207.

His Excellency the Governor has been pleased to appoint pursuant to to section 5 (c) of the Herd Improvement Service Act 1984, Lou Giglia as a member of the Board of Management of the Herd Improvement Service of Western Australia, representing the United Dairy Cattle Breeders Association of Western Australia for a term of office expiring on November 2, 1994.

M. D. CARROLL, Director General of Agriculture.

AG404

SOIL AND LAND CONSERVATION ACT 1945

PORT KENNEDY LAND CONSERVATION DISTRICT (APPOINTMENT OF MEMBERS OF DISTRICT COMMITTEE) INSTRUMENT 1990

Made by the Minister for Agriculture

Citation

This Instrument may be cited as the Port Kennedy Land Conservation District (Appointment of Members District Committee) Instrument 1990.

Interpretation

2 In this Instrument—

"Constitution Order" means the Soil and Land Conservation (Port Kennedy Land Conservation District) Order 1990.

"Committee" means the District Committee established by Clause 4 of the Constitution Order.

[*Published in the Gazette of November 23, 1990 at pp. 5773-5774.]

Appointment of Members

3. (1) Under Clause 5 (1) (b) of the constitution order Richard Smith of Baldivis is appointed a member of the Committee on the nomination of the City of Rockingham.

(2) Under Clause 5 (1) (c) of the constitution order-

(a) Hubert Streuer of Warnbro

- (b) Steven Wilke of Burrendah
- (c) James William Fitzsimons of Carlisle

(d) Robert Ransley of Warnbro(e) Warren Davidson of Willetton

(f) Jeff Anderton of Rockingham

- (g) Gwyn Hitchens of Rockingham
- (h) Planning officer, Metropolitan Regional Office, Department of Conservation and Land Management
- (j) Assistant Regional Manager, Regional Land Operations Section, Department of Land Administration

are appointed members of the Committee being persons actively engaged in or affected by, or associated with land use in the Port Kennedy Land Conservation District.

Term of Office

4. The appointment which is made under Clause 5 (2) shall be for a term of three years commencing on the day that this instrument is published in the Gazette.

CONSERVATION AND LAND MANAGEMENT

CM401

CONSERVATION AND LAND MANAGEMENT ACT 1984 MANAGEMENT PLAN FOR THE LANE POOLE RESERVE

The management plan for the Lane Poole Reserve, prepared in accordance with sections 53 to 61 of the Conservation and Land Management Act, was approved by the Minister for Conservation and Land Management on 30 October, 1990. No modifications were made to the management plan under section 60 (2) of the Act, and it comes into operation with this gazette notice.

Copies of the plan can be inspected or purchased for \$10 and the Summary Public Submission for \$3 at the following offices of the Department of Conservation and Land Management:

State Operation Headquarters, 50 Hayman Road, Como WA 6152

CALM Dwellingup, Banksiadale Road, Dwellingup WA 6213

CALM Harvey, 64 Weir Road, Harvey WA 6220

CALM Collie, 147 Wittenoom Street, Collie WA 6225

Copies of the plan are also available for loan at the Boddington, Collie, Harvey, Murray, Waroona and Williams Shire libraries, and the Environmental Centre Library.

SYD SHEA, Executive Director, Department of Conservation and Land Management.

CM402

WILDLIFE CONSERVATION ACT 1950 (Notice)

Section 14

Open Season on Quail Cancelled

CALM 014833F3802.

Pursuant to the powers conferred by section 14 of the Wildlife Conservation Act 1950, I declare that the notice relating to an open season on Brown Quail (*Coturnix ypsilophora*) and Stubble Quail (*Coturnix pectoralis*) published in the *Government Gazette* (No. 40) of 10 June 1983 is hereby cancelled.

BOB PEARCE, Minister for the Environment.

CONSUMER AFFAIRS

CN301

RETAIL TRADING HOURS ACT 1987

RETAIL TRADING HOURS EXEMPTION ORDER (No. 14) 1990

Made by the Minister for Consumer Affairs under Section 5.

Citation

1. This Order may be cited as the *Retail Trading Hours Exemption Order (No. 14)* 1990.

Extended Trading Hours

2. Section 12 of the *Retail Trading Hours Act 1987* does not apply to the general retail shops specified in Column 1 of the schedule during the periods specified opposite and corresponding to those general retail shops in Column 2 of the schedule for the purpose of Christmas shopping for the disabled.

Schedule

Column 1	Column 2
General Retail Shops	Days & Hours of Exemption
K-Mart—Morley K-Mart—Kardinya	Wednesday 12 December 1990 between the hours of 6.00 pm to 8.00 pm.

CN302

RETAIL TRADING HOURS ACT 1987

RETAIL TRADING HOURS EXEMPTION ORDER (No. 20) 1990

Made by the Minister for Consumer Affairs under section 5.

Citation

1. This order may be cited as the Retail Trading Hours Exemption Order (No. 20) 1990

Extended Trading Hours

2. Section 12 of the *Retail Trading Hours Act 1987* does not apply to the general retail shops specified in Column 1 of the schedule during the periods specified opposite and corresponding to those general retail shops in Column 2 of the schedule for the purpose of Christmas shopping for the disabled.

Schedule

Column 1	Column 2
General Retail Shops	Days & Hours of Exemption
Carousel Shopping Centre	Tuesday 18 December 1990 be- tween the hours of 6.15 pm to 8.15 pm.

YVONNE HENDERSON, Minister for Consumer Affairs.

CN303

RETAIL TRADING HOURS ACT 1987

RETAIL TRADING HOURS ORDER (No. 13) 1990

Made by the Minister for Consumer Affairs under section 5. Citation

1. This Order may be cited as the *Retail Trading Hours Order (No. 13) 1990*. Duration

2. This Order has effect for the period commencing 1 January 1991 and ending on 31 December 1991.

Extended Trading Hours

3. Section 12 of the *Retail Trading Hours Act 1987* does not apply to the general retail shops, other than the specified general retail shops, specified in Column 1 of the Schedule on the days and during the hours specified opposite and corresponding to the those general retail shops in Column 2 of the Schedule.

4. In subclause (3)-

"specified general retail shops" means general retail shops-

- (a) in, on or from which motor vehicles are sold, or
- (b) in, on or from which spare parts for motor vehicles are sold by way of retail sale in conjunction with the sale of motor vehicles.

Schedule

Column 1 General Retail Shops	Column 2 Days & Hours of Exemption
General retails shops in the towns of Dunsborough, Denmark and the townsite of Margaret River.	On Monday, Tuesday, Wednesday and Friday, in each week between 6 pm and 9 pm; on Saturday in each week between 5 pm and 9 pm; and on Sunday in each week between 8 am and 9 pm.
General retail shops on Rottnest Island.	On Monday, Tuesday, Wednes- day, Thursday, Friday and Satur- day in each week between 7.00 am and 8.00 am; on Monday, Tues- day, Wednesday and Friday in each week between 6.00 pm and 8.00pm; on Saturday in each week between 5.00 pm and 8.00 pm; and on Sunday in each week be- tween 7.00 am and 8.00 pm.

CN304

RETAIL TRADING HOURS ACT 1987

RETAIL TRADING HOURS ORDER (No. 12) 1990

Made by the Minister for Consumer Affairs.

Citation

1. This Order may be cited as the Retail Trading Hours Order (No. 12) 1990.

Duration

2. This Order has effect for the period commencing 1 January 1991 and ending on 31 December 1991.

Interpretation

3. In this Order—

- "Public Holiday" means a public holiday under section 5, section 7 or section 8 of the *Public and Bank Holidays Act 1972* but does not include Anzac Day, Christmas Day or Good Friday;
- "School term" means a school term determined by the Minister charged with the administration of the *Education Act 1928* under that Act.

Exemption periods

- 4. (1) In any year during the period commencing on the first-mentioned day in each of the following paragraphs and ending at the close of business
 - on the second-mentioned day in each of those paragraphs, namely-
 - (a) 1 January to the second Sunday in February,
 - (b) the Saturday preceding Labour Day to the following Monday,
 - (c) the Saturday following the end of the first school term to the Sunday preceding the second school term,
 - (d) the Saturday following Good Friday to Easter Monday,
 - (e) the Saturday preceding Foundation Day to Foundation Day,
 - (f) the Saturday following the end of the second school term to the Sunday preceding the third school term,
 - (g) the Saturday following the end of the third school term to the Sunday preceding the fourth school term,
 - (h) the Saturday preceding the Queen's Birthday public holiday to the Queen's Birthday public holiday,
 - (i) the first Monday in December to Christmas Eve, and
 - (j) Boxing Day to the last day of December,

general retail shops other than specified general retail shops in the areas or localities specified in Column 1 of the Schedule are exempted from the *Retail Trading Hours Act 1987* on the days specified in the Schedule subject to the conditions as to hours of closing specified opposite and corresponding to those areas or localities in Column 2 of the Schedule.

(2) In subclause (1)—

"specified general retail shops" means general retail shops-

- (a) in, on or from which motor vehicles are sold, or
- (b) in, on or from which spare parts for motor vehicles are sold by way of retail sale in conjunction with the sale of motor vehicles.

Schedule

Column 1 Areas or Localities	Column 2 Hours of Closing			
 Townsites of Augusta, Cowara- mup, Gracetown, Prevelly Park, Witchcliffe, Mowen Kar- ridale, Dongara, Kalbarri, Port Denison, Port Gregory Pember- ton, localities of Horrocks, Two 	On Monday, Tuesday, Wednes- day, Thursday, Friday, Saturday and Sunday, in each week (includ- ing Public Holidays)—until 8 am and from and after 9 pm.			
Rocks and Yanchep. 2. City of Mandurah	On Wednesday and Sunday in each week and on any Public Hol- iday—until 8 am and from and after 9 pm and on Saturday in Each Week until 8 am and from and after 6 pm.			

Column 1	Column 2		
Areas or Localities	Hours of Closing		
3. Townsite of Busselton.	On Monday, Tuesday, Wednes day, Thursday, Friday and Satur day (including Public Holidays)- until 8 am and from and after 9 pm and on Sunday in each week- all day.		
 City of Rockingham, localities of Rockingham Park, Safety Bay and Shoalwater Bay. 	On Monday, Tuesday, Wednes day, Thursday and Friday (no being a Public Holiday) in each week until 8 am and from and after 9 pm; On Saturday in each week (no being a Public Holiday or Anza Day)—until 8 am and from and after 6 pm; and On Sunday in each week or or any Public Holiday until 10 an and from and after 5 pm.		

YVONNE HENDERSON, Minister for Consumer Affairs.

CN305

TRAVEL AGENTS ACT 1985

TRAVEL AGENTS AMENDMENT REGULATIONS (No. 3) 1990

Made by His Excellency the Governor in Executive Council.

Citation

1. These regulations may be cited as the Travel Agents Amendment Regulations (No. 3) 1990.

Principal regulations

2. In these regulations the *Travel Agents Regulations* 1986^* are referred to as the principal regulations.

[*Published in the Gazette of 19 December 1986 at pp. 4926-38. For amendments to 3 September 1990 see pp. 367-8 of 1989 Index to Legislation of Western Australia and Gazettes of 13 July and 1 August 1990.]

Schedule 1A repealed and

a Schedule substituted

3. Schedule 1A to the principal regulations is repealed and the following Schedule is substituted—

Schedule 1A

(Regulation 8)

QUALIFICATIONS FOR CARRYING ON A BUSINESS OFFERING INTERNATIONAL AIR TRAVEL

The successful completion of a course itemized in column 3, which is conducted by the corresponding institution in column 2, is a qualification for carrying on a business offering international air travel.

Iten	n Institution	Course
1	Ansett	International Fares and Ticketing I.
	Australian Airlines, Mel- bourne	Fares and Ticketing II Course.
3	Australian Business College (Perth)	 (a) Travel and Tourism Diploma— International; or (b) Travel and Tourism Diploma— Management.
	Australian College of Travel and Hospitality Australian Institute of	Travel Consultancy Skills Course.
	Travel and Tourism	Class L Membership.

Item	Institution	Course
	Australian Travel Training Review Panel	The Business of Retail Travel Certif
7	Australian Travel Training	cate. The Advanced Fares and Ticketin
9 10	Bill Healy (TIES) Bill Healy Travel Training . Careers College	Course. Travel Consultant Certificate. Advanced Travel Course. Travel Diploma Course.
11	Careers College (Brisbane), The	 (a) Small Agency Manager Diploma; (b) Fares and Ticketing I; (c) Fares and Ticketing II; or (d) Fares and Ticketing I and II.
12	City Training and Educa-	_
	tion Hales Commercial College .	 Travel and Tourism Training Course. (a) Combination of Fares I and Intern tional Ticketing Course; or (b) Combination of Fares II and Tou ism Diploma Course.
14 15	Hayton Travel Training IATA/UFTAA	 (a) International Travel Agents Training Programme (Standard); or (b) International Travel Agents Training Programme (Standard)
16	Jetset Travel Training	ing Programme (Advanced). (a) Diploma of Travel Fares; (b) Fares and Ticketing I; or (c) Fares and Ticketing II.
17	Prides Business College (Adelaide)	 (a) Travel and Tourism Diploma International; or (b) Travel and Tourism Diploma
	P & D Travel Training Qantas Airways Limited	Management. DM Edwards Fares and Ticketing. (a) Fares and Ticketing Level I; or (b) Fares and Ticketing Level II.
	Queensland Travel Acad- emy	Travel Consultant Certificate.
	St. George Travel Training (formerly Elsa Britton Travel College)	Travel Consultant Certificate.
22	Stott's Correspondence Course	Travel Consultant Certificate.
$\frac{23}{24}$	TAFE, ACT TAFE, NSW TAFE Queensland, College	Travel Consultants Diploma Course. Travel and Tourism Associate Diplom
	of	 (a) Travel Consultant Certificate; (b) Consultants Advanced Certificat or
90		(c) Associate Diploma in Busine (Travel and Tourism).
20	TAFE South Australia, Col- lege	(a) Certificate in Travel Operation Senior Travel Consultant; or
27	TAFE Tasmania, College of	 (b) Associate Diploma in Tourism. (a) Diploma in Travel and Touris (Stage 1); or (b) Diploma in Travel and Touris
28	TAFE Victoria, College of	 (Stage 2). (a) Ticketing I; (b) Ticketing II; or (c) Certificate of Business Studie
29 '	TAFE, Western Australia	(Travel and Tourism).(a) Certificate in Travel Operations;(b) Fares and Ticketing I; or
31 $'$	Thomas Cook Travel Academy Sydney, The	(c) Fares and Ticketing II.Fares and Ticketing I.Travel Consultant Certificate.
00.	Travel Course WA	Travel Consultant Certificate.

Item Institution	Course
34 Travel Performance	(a) Fares and Ticketing I; or (b) Fares and Ticketing II.
35 Travel Training Centre	Travel Consultant Certificate.
36 United Permanent Trave Academy	
37 United Travel Agents Grou	p (a) Fares and Ticketing I; or
38 Williams Business College	(b) Fares and Ticketing II.Travel and Tourism Diploma. ".

Schedule 5 added

"

4. After Schedule 4 to the principal regulations the following Schedule is added---

Schedule 5

(Regulation 15)

RESOLUTION OF THE TRUSTEES

Amendment resolution

The Travel Agents Compensation Trust Fund Deed set out in Schedule 2 and amended in Schedules 3 and 4 is amended in clause 2.2 by deleting paragraph (b) and substituting the following paragraph—

- (b) every person who entrusts money or other valuable consideration to a participant (or an employee or agent of the participant) in the course of the participant's carrying on business as a travel agent in a State where—
 - (i) arising from the act or omission of the participant (or any employee or agent of the participant); or
 - (ii) arising from the act or omission of any other participant (or employee or agent of such participant) who has received all or part of that money or valuable consideration otherwise than as a principal from the first-mentioned principal,

the participant or other participant fails to account for the money or other consideration. ".

Made by resolution of the Trustees on 7 June 1990. ". By His Excellency's Command,

G. PEARCE, Clerk of the Council.

CN306

CONSUMER AFFAIRS ACT 1971

Order

I, Dr Martyn Forrest, Commissioner for Consumer Affairs, in and for the State of Western Australia being satisfied that a Consumer Affairs Authority, namely Gerald Beresford Ponsonby Peacock, Minister of State for Consumer Affairs in and for the Commonwealth of Australia has by notice published in the New South Wales *Government Gazette* on 11 August 1990, restricted the supply of goods described in the Schedule hereto. Now I, pursuant to the powers vested in me by section 23R (4) of the Consumer Affairs Act restrict the supply of goods specified in the Schedule subject to the conditions contained in the Schedule. Dated 7 December 1990.

DR MARTYN FORREST, Commissioner for Consumer Affairs.

Schedule

Division 1: Particulars of Goods.

"Folding laundry trolley" means a wheeled device designed or marketed for the carriage of washed or unwashed clothing and which can be folded or collapsed for ease of storage.

2. The supply of goods being folding laundry trolleys is prohibited unless they incorporate in their design and construction a locking device.

"Locking device" means a mechanism or design feature which will prevent accidental or inadvertent folding or collapse. **CN307**

CONSUMER AFFAIRS ACT 1971

Order

I, Dr Martyn Forrest, Commissioner for Consumer Affairs, in and for the State of Western Australia being satisfied that a Consumer Affairs Authority, namely John Joseph Fahey, Acting Minister for Business and Consumer Affairs in and for the State of NSW has by notice dated 19 June 1990, published in the New South Wales *Government Gazette* on 29 June 1990, prohibited the supply of goods described in the schedule hereto. Now I, pursuant to the powers vested in me by section 23R (4) of the Consumer Affairs Act prohibit the supply of goods described in the schedule.

Dated 7 December 1990.

DR M. FORREST, Commissioner for Consumer Affairs.

Schedule

Particulars of Goods:

Goods known as "Lovely Fork" and "Lovely Spoon", being novelty plastic forks and spoons with small decorative items attached to the handles and made by Shangyih Plastic Industrial Co Ltd.

CN308

CONSUMER AFFAIRS ACT 1971

Order

I, Dr Martyn Forrest, Commissioner for Consumer Affairs, in and for the State of Western Australia being satisfied that a Consumer Affairs Authority namely Gerald Beresford Ponsonby Peacock, Minister for Business and Consumer Affairs, has by notice dated 1 August 1990, published in the New South Wales *Government Gazette* on 24 August 1990, restricted the supply of goods being a baby's dummy known as "Japlo Baby Soother". Now I, pursuant to the powers vested in me by section 23R (4) of the Consumer Affairs Act restrict the supply of goods.

Dated 7 December 1990.

DR M. FORREST, Commissioner for Consumer Affairs.

CN309

RETAIL TRADING HOURS ACT 1987

RETAIL TRADING HOURS EXEMPTION ORDER (No. 19) 1990

Made by the Minister for Consumer Affairs under section 5.

Citation

1. This Order may be cited as the Retail Trading Hours Exemption Order (No. 19) 1990.

Extended trading hours

2. Section 12 of the *Retail Trading Hours Act* does not apply to the general retail shops specified in Column 1 of the schedule on the days or during the hours specified opposite and corresponding to those general retail shops in Column 2 of the schedule.

Sc	hed	lul	e

	C Genera	olumn l Reta	 ops		Days		mn 2 rs of 1	Exemptior	1
4 11				 		 _			

All general retail shops in the Wednesday, 19 December 1990 between town of Moora. Wednesday, 19 December 1990 between the hours of 6.00 pm and 9.00 pm.

CN401

SUNDAY ENTERTAINMENTS ACT 1979

NOTICE

I, Yvonne Henderson, Minister for Consumer Affairs, acting pursuant to section 3 (2) of the Sunday Entertainments Act 1979 do hereby declare that the provisions of section 3 (1) of the Act shall not apply to or in relation to a race meeting to be held by the Esperance Bay Turf Club at the Esperance Racecourse on Sunday, 16 December 1990.

YVONNE HENDERSON, Minister for Consumer Affairs.

CORRECTIVE SERVICES

CS301

JUSTICES ACT 1902 JUSTICES (COMMUNITY CORRECTIONS CENTRES) AMENDMENT REGULATIONS 1990

Made by His Excellency the Governor in Executive Council.

Citation

1. These regulations may be cited as the Justices (Community Corrections Centres) Amendment Regulations 1990.

Principal regulations

2. In these regulations the Justices (Community Corrections Centres) Regulations 1989* are referred to as the principal regulations.

[*Published in the Gazette of 24 February 1989 at pp. 509-510. For amendments to 27 September 1990 see Gazette of 12 January 1990 and Erratum 26 January 1990.]

Regulation 5 repealed and a regulation substituted

3. Regulation 5 of the principal regulations is repealed and the following regulation is substituted—

Form of warrant of commitment

"5. A warrant of commitment shall be in the form set out in Form 1 of Schedule 1. ".

Schedule 1 amended

4. Schedule 1 to the principal regulations is amended by deleting Form 1 and substituting the following form—

Form 1

(Regs 3 and 5)

WARRANT OF COMMITMENT ON CANCELLATION OF A WORK AND DEVELOPMENT ORDER

JUSTICES ACT 1902

Justices (Community Corrections Centres) Regulations 1989 Warrant of Commitment under section 171AG (2) (b)

Court of origin	File No
Warrant No Ch	harge No
Date of Birth	
To all police officers in the State.	
Whereas	(the offender)
of	
in the State was on the day of	
Court off Petty Sessions to forfeit and pay	y the sum of \$
including costs: default of payment	
days imprisonment, and	further fees of \$
having been incurred for the execution of an or 158 of the <i>Justices Act 1902:</i> totalling . And Whereas a work and development ord but that order was cancelled and so the off the amount due except to the extent of This therefore commands you to apprehend to the nearest prison and place the offen	er was issued on default of payment ender is regarded as having not paid the offender and to take the offender

GOVERNMENT GAZETTE, WA charge of the prison, together with this warrant : and I command you the officer in charge of the prison to receive the offender into your custody and to imprison the offender for days, unless the offender is eligible for earlier release under regulation 7 of the Justices (Community Corrections Centres) Regulations 1989. The amount payable under this warrant is \$..... made up as follows-Amount ordered to be paid (including fees of any warrant issued under sections 157 and 158 of the Justices Act 1902) \$. Amount since paid or regarded as having been satisfied Total amount payable \$ Given under my hand at in the State on 19 Chief Executive Officer [or delegate] Department of Corrective Services Community Based Corrections Branch. POLICE USE ONLY DETAILS OF EXECUTION OR SATISFACTION Warrant satisfied by payment Amount by cash \$ Date Receipt No. Amount by cheque \$ Date Receipt No. Cheque No. Bank Branch Offender arrested at Time Date Detained in custody at Name (print)

Rank

Station Date

..... Signature

By His Excellency's Command,

G. PEARCE, Clerk of the Council.

Crown Law

CW401

JUSTICES ACT 1902

It is hereby notified for public information that His Excellency the Governor in Executive Council has:-

Approved of the following appointments to the Commission of the Peace for the State of Western Australia.

Ronald Bolger de Savary Greene of Lot 38 Eldridge Street, Ongerup.

Janet Patricia Savage of Lot 76 Lamont Street, Ongerup and Lot 43 Eldridge Street, Ongerup. Ross Allen Strahan of Gleeson Road, Ongerup.

D. G. DOIG, Under Secretary for Law.

CW402

JUSTICES ACT 1902

It is hereby notified for public information that the Lieutenant-Governor and Deputy of the Governor in Executive Council has approved of the appointment of Frederick George Storer of 96 Robinson Street, Gingin to the Commission of the Peace for the State of Western Australia.

D. G. DOIG, Under Secretary for Law.

CW403

JUSTICES ACT 1902

It is hereby notified for public information that the Lieutenant-Governor and Deputy of the Governor in Executive Council has approved of the appointment of Alwyn George Connell of 26 Oleander Place, Wickham and Robe River Iron and Associates, Cape Lambert to the Commission of the Peace for the Roebourne Magisterial District.

D. G. DOIG, Under Secretary for Law.

EDUCATION

ED402

COLLEGES ACT 1978

Officer of the Minister for Education,

Perth, 14 December 1990.

It is hereby notified for general information that His Excellency the Governor, in Executive Council acting in accordance with the provisions of section 13 (1) (a) of the Colleges Act 1978, has approved of the appointment of Mr Ian Burston of 51 Killarney Street, Kalgoorlie, Western Australia, as a member of the Kalgoorlie College Council for a term expiring on 31 August 1992.

GEOFF GALLOP, Minister for Education.

FIRE BRIGADES

FB401

FIRE BRIGADES ACT 1942

Office of the Minister for Police and Emergency Services, Perth, 14 December 1990.

His Excellency the Governor and Administrator in Executive Council has pursuant to section 36 of the Fire Brigades Act, approved the expenditure programme of \$53 403 000 for the Western Australian Fire Brigades Board for the year 1990-1991.

G. PEARCE, Clerk of the Council.

FISHERIES

FI301

FISHERIES ACT 1905

Notice No. 466

Made by the Minister under section 25.

Citation

1. This notice may be cited as Fisheries Notice No. 466.

Second Schedule to the Act amended

- 2. The Second Schedule to the Fisheries Act 1905 is amended-
 - (a) under the heading "(a) FISH, MARINE OR FLUVIOMARINE SPECIES"—
 - (i) by deleting "Garfish ... Family Hemi rhamphidae ... 23" and substituting the following—
 - " Garfish ... Family Hemirhamphidae ... 23 ";

- (ii) by deleting "Mackerel, Broad-barred Spanish (or grey) Spanish
 ... Scomberomorus semi fasciatus ... 76" and substituting the following—
 - " Mackerel, ... Scomberomorus semifasciatus ... 76 "; Broad-barred Spanish
 - (or grey)
 - Spanish
- (iii) by deleting "Salmon, Australian ... Arripis Trutta ... 30" and substituting the following-
 - " Salmon, Australian ... Arripis truttaceus ... 30 ";
- (iv) by deleting "tailor ... Pomatomus saltator ... 25" and substituting the following-
 - Tailor ... Pomatomus saltatrix ... 25 ";

and

- (v) by deleting "Trevalley" and substituting the following—" Trevally ";
- (b) under the heading "(b) FISH, FRESHWATER SPECIES." by deleting "Trout, Rainbow ... Salmo gairdneri ... 30" and substituting the following---

" Trout, Rainbow ... Oncorhynchus mykiss ... 30"; and

- (c) under the heading "(ca) MOLLUSCS." by deleting "Trochus Shell ... trochus ... 65" and substituting the following—
 - " Trochus Shell ... Tectus niloticus ... 65 ".

GORDON HILL, Minister for Fisheries.

FI401

FISHERIES ACT 1905

WEST COAST ROCK LOBSTER LIMITED ENTRY FISHERY AMENDMENT NOTICE (No. 2) 1990

Notice No. 463

FD 145/75.

Made by the Minister under section 32. Citation

1. This notice may be cited as the West Coast Rock Lobster Limited Entry Fishery Amendment Notice (No. 2) 1990.

Principal Notice

2. In this notice the West Coast Rock Lobster Limited Entry Fishery Notice No. 253* is referred to as the principal notice.

Clause 15 revoked and substituted

- 3. Clause 15 of the principal notice is revoked and substituted as follows— Closure of any part of the Fishery
 - " (1) The Director may close any part of the Fishery and when a part is so closed a person shall not carry, set, leave set use or pull any rock lobster pot in that part of the Fishery during the period of closure unless otherwise authorised by the Director.

(2) Notwithstanding subclause (1) the Director may by public notice published in a newspaper circulating throughout the State authorise a person to carry and place rock lobster pots, without bait, in the waters of the Fishery for the purpose of soaking.

(3) No person, unless otherwise authorised by the Director, shall take, or attempt to take rock lobster during the period commencing at 1200 hours on 1 January in any year and ending at 1200 hours on 10 February next following in the waters described in Schedule 3.

(4) The Director may specify from time to time, dates and times other than those specified in subclause (3).".

Schedule 3 added

4. The principal notice is amended by inserting after Schedule 2 the following—

"Schedule 3

(Clause 15)

The waters of the Indian Ocean bounded by a line commencing at the intersection of 27° south latitude and $113^{\circ}12'30''$ east longitude; thence southeasterly to the intersection of $27^{\circ}30'$ south latitude and $113^{\circ}25'30''$ east longitude; thence west along $27^{\circ}30'$ south latitude to its intersection with $112^{\circ}50'$ east longitude; thence north along $112^{\circ}50'$ east longitude to its intersection with 27° south latitude; thence east along 27° south latitude to its intersection with 27° south latitude; thence east along 27° south latitude to its intersection with 27° south latitude; thence east along 27° south latitude to its intersection with 27° south latitude; thence east along 27° south latitude to the commencing point."

[*Published in the Gazette of 10 April 1987. For amendments to 31 October, 1990 see-

Notice No.	Date Published in Gazette
286	30 October, 1987
292	4 December, 1987
356	27 May, 1988
377	13 January, 1989
385	3 February, 1989
413	15 September, 1989
429	22 December, 1989
456	27 July, 1990.]

Dated this 22nd day of November, 1990.

GORDON HILL, Minister for Fisheries.

GREAT SOUTHERN DEVELOPMENT

GS401

GREAT SOUTHERN DEVELOPMENT AUTHORITY ACT 1987 GREAT SOUTHERN DEVELOPMENT AUTHORITY (APPOINTMENT OF MEMBERS) INSTRUMENT 1990

Citation

1. This instrument may be cited as the Great Southern Development Authority (Appointment of Members) Instrument.

Definitions

2. In this instrument-

"the Act" means the Great Southern Development Authority Act 1987;

"the Board" means the board of management established by the Act.

Appointment of members

3. The following persons are appointed to be members of the Board under section 6 (1) of the Act—

- (a) Ian George Baird of 9 Mills Street, Albany, for a period ceasing on 30 September 1992.
- (a) Kenneth Ernest Pech of Formby Road South Gnowangerup, for a period ceasing on 30 September 1992.
- (a) Annette Knight of 25 Shorts Place Albany, for a period ceasing on 30 September 1992.
- (a) Pam Forbes of Cameron Road Jerramungup for a period ceasing on 30 September 1991.

PAM BUCHANAN, Minister for Regional Development.

HEALTH

HE401

8409/89.

HEALTH ACT 1911

Health Department of WA, Perth, 11 December 1990.

The cancellation of the appointment of Mr Harry Alfred Cooper as a Health Surveyor to the Shire of Donnybrook-Balingup effective from 5 January 1991 is hereby notified.

The appointment of Mr Simon Donald Fraser as a Health Surveyor to the Shire of Donnybrook-Balingup effective from 23 November 1990 is approved.

BRIAN DEVINE, delegate of Acting Executive Director, Public Health.

INDUSTRIAL RELATIONS

IR301

CONSTRUCTION INDUSTRY PORTABLE PAID LONG SERVICE LEAVE ACT 1985

LONG SERVICE LEAVE AMENDMENT REGULATIONS (No. 3) 1990

Made by His Excellency the Governor in Executive Council. Citation

1. These regulations may be cited as the Construction Industry Portable Paid Long Service Leave Amendment Regulations (No. 3) 1990.

Commencement

2. These regulations shall come into operation on 1 January 1991.

Regulation 8 amended

3. Regulation 8 of the Construction Industry Portable Paid Long Service Regulations 1986* is amended by deleting "1.7%" and substituting the following...

" 1.6% ".

[*Published in the Government Gazette of 19 December 1986 at pp. 4924-4925. For amendments to 19 November 1990 see p. 207 of 1989 Index to Legislation of Western Australia and Gazettes of 7 September and 2 November 1990.] By His Excellency's Command,

G. PEARCE, Clerk of the Council.

LAND ADMINISTRATION

LA201

LAND ACT 1933 ORDERS IN COUNCIL

(Revocation of Vestings)

By the direction of His Excellency the Governor under section 34B(1), the following Orders in Council and associated Vesting Orders are revoked.

DOLA File 77/961

Order in Council gazetted on 21 March 1986, vesting Reserve No. 25928 (Nannup Lots 202 to 213 inclusive) in the Shire of Nannup for the designated purpose of "Park".

DOLA File 4099/989

Portion of the Order in Council gazetted on 29 March 1935, vesting Reserve No. 21363 in the Hon. Minister for Water Supply, Sewerage and Drainage for the designated purpose of "Water Tank".

DOLA File 4915/10

Order in Council gazetted on 21 July 1989, vesting Reserve No. 37765 (Avondale Estate Lots 3 and 16) in the Chief Executive Officer of the Department of Agriculture for the designated purpose of "Agricultural Research Station".

DOLA File 517/990

Order in Council gazetted on 28 August 1987, vesting Reserve No. 17438 (Northampton Lots 145 to 149 inclusive, 343 and 318) in the Shire of Northampton for the designated purpose of "Recreation".

DOLA File 968/984

Order in Council gazetted on 14 July 1989, vesting Reserve No. 41018 (Luman Locations 36 and 40) in The Commonwealth of Australia for the designated purpose of "Satellite Ground Station Site".

DOLA File 3834/980

Order in Council gazetted on 16 February 1990, vesting Reserve No. 37418 (Canning Location 3277) in the Water Authority of Western Australia for the designated purpose of "Water Supply".

DOLA File 1251/74

Order in Council gazetted on 25 May 1984, vesting Reserve No. 38762 in the Shire of West Pilbara for the designated purpose of "Caravan Park".

DOLA File 1299/78

Order in Council gazetted on 6 July 1979, vesting Reserve No. 36112 (Eneabba Lot 376) in the Shire of Carnamah for the designated purpose of "Children's Playground".

DOLA File 6987/11

Order in Council gazetted on 2 October 1912, vesting Reserve No. 13717 in the Hon. Minister for Works for the designated purpose of "Agricultural Hall Site".

DOLA File 1949/972

Order in Council gazetted on 6 November 1987, vesting Reserve No. 31665 (Kununurra Lots 982 and 983) in the Water Authority of Western Australia for the designated purpose of "Housing (Water Authority of Western Australia)".

DOLA File 418/984

Order in Council gazetted on 27 February 1987, vesting Reserve No. 39791 (Derby Lot 1222) in the Shire of Derby-West Kimberley for the designated purpose of "Aged Persons Homes".

DOLA File 7710/97

Order in Council gazetted on 21 December 1973, vesting Reserve No. 4698 in the Minister for Water Supply, Sewerage and Drainage for the designated purpose of "Water Supply".

DOLA File 1526/13

Order in Council gazetted on 13 October 1916, vesting Reserve No. 15869 in the Minister for Water Supply, Sewerage and Drainage for the designated purpose of "Water".

DOLA File 5746/919

Order in Council gazetted on 26 September 1980, vesting Reserve No. 17295 (Kukerin Lots 49 and 50) in the Shire of Dumbleyung for the designated purpose of "Pre-Primary Centre and Infant Health Centre".

DOLA File 1064/77 V2

Order in Council gazetted on 31 October 1986, vesting Reserve No. 39635 (Esperance Lot 878) in The Minister for Transport for the designated purpose of "Harbour Purposes".

DOLA File 861/961

Order in Council gazetted on 9 March 1962, vesting Reserve No. 26242 (Dwellingup Lot 106) in Hills Dwellings Incorporated for the designated purpose of "a Site for Homes for Aged People".

DOLA File 1866/962

Order in Council gazetted on 14 August 1987, vesting Reserve No. 26384 (Bremer Bay Lot 649) in the Shire of Jerramungup for the designated purpose of "Hall Site".

DOLA File 575/989

Order in Council gazetted on 5 May 1989, vesting Reserve No. 40926 (Cervantes Lot 852) in the Shire of Dandaragan for the designated purpose of "Recreation".

DOLA File 1481/988

Order in Council gazetted on 23 February 1990, vesting Reserve No. 19910 (Margaret River Lot 95) in the Shire of Augusta-Margaret River for the designated purpose of "Aged Persons Homes".

DOLA File 208/45

Order in Council gazetted on 2 November 1948, vesting Reserve No. 22851 in the Manjimup Road Board for the designated purpose of "Swimming Pool".

DOLA File 691/946 V4

Order in Council gazetted on 10 April 1987, vesting Reserve No. 36721 (Plantagenet Location 7620) in the Shire of Albany for the designated purpose of "Museum and Youth Camp".

G. PEARCE, Clerk of the Council

LA202

LAND ACT 1933

ORDERS IN COUNCIL

(Vesting of Reserves)

By the direction of His Excellency the Governor under section 33 (2), the following reserves have been vested.

DOLA File 2935/981

Reserve No. 41527 (King Location 696) vested in Ningbingi Ningguwung Aboriginal Corporation for the designated purpose of "Use and Benefit of Aboriginal Inhabitants".

DOLA File 5464/898

Reserve No. 5830 (Bridgetown Lots 370 to 373 inclusive) vested in the Minister for Education for the designated purpose of "Recreation (Education Department)".

DOLA File 2118/976

Reserve No. 34158 (Swan Location 9191) vested in City of Wanneroo for the designated purpose of "Drainage Sump".

DOLA File 5148/897

Reserve No. 33509 (Leonora Lot 971) vested in the Shire of Leonora for the designated purpose of "Recreation".

DOLA File 660/959

Reserve No. 33689 (Wellington Location 5172) vested in the Boddington Shire Council for the designated purpose of "Drainage".

DOLA File 1054/987 Reserve No. 41511 (Swan Location 11276) vested in the Water Authority of Western Australia for the designated purpose of "Sewage Pumping Station".

DOLA File 3728/923 Reserve No. 18356 (Williams Locations 12596 and 12921) vested in the Shire of Cuballing for the designated purpose of "Historical Site".

DOLA File 1304/989 Reserve No. 17464 (Plantagenet Locations 3180, 7334 and 7336) vested in the Shire of Albany for the designated purpose of "Common".

DOLA File 1617/990 Reserve No. 41524 (Esperance Lot 753) vested in the Shire of Esperance for the designated purpose of "Drainage".

DOLA File 4099/989 Reserve No. 21363 (Esperance Location 2055) vested in the Shire of Esperance for the designated purpose of "Water Tank".

DOLA File 2923/987

Reserve No. 41525 (Swan Location 11245) vested in the Water Authority of Western Australia for the designated purpose of "Sewage Pumping Station".

DOLA File 1055/987

Reserve No. 41516 (Swan Location 11312) vested in the Water Authority of Western Australia for the designated purpose of "Sewage Pumping Station".

DOLA File 4915/10

Reserve No. 37765 (Avondale Estate Lots 3 and 16) vested in the Chief Executive Officer of the Department of Agriculture for the designated purpose of "Agricultural Research Station and Historical Facilities" with power, to lease the whole or any portion thereof for any term.

DOLA File 517/990

Reserve No. 17438 (Northampton Lots 145 to 149 inclusive and 343 and 318) vested in the Shire of Northampton for the designated purpose of "Use and Requirements of the Shire of Northampton".

DOLA File 968/984

Reserve No. 41018 (Luman Locations 36 and 40) vested in the Civil Aviation Authority for the designated purpose of "Satellite Ground Station Site".

DOLA File 3834/980

Reserve No. 37418 (Canning Location 3277) vested in the Water Authority of Western Australia for the designated purpose of "Drainage".

DOLA File 2848/990

Reserve No. 19874 (Dundas Location 186) vested in the Shire of Esperance for the designated purpose of "Water (Tank)".

DOLA File 2849/990 Reserve No. 19875 (Fitzgerald Location 1213) vested in the Shire of Esperance for the designated purpose of "Water (Tank)".

DOLA File 2852/990

Reserve No. 20113 (Esperance Location 1340) vested in the Shire of Esperance for the designated purpose of "Water (Tank Site)".

DOLA File 2851/990 Reserve No. 20114 (Dundas Location 189) vested in the Shire of Esperance for the designated purpose of "Water (Tank Site)".

DOLA File 2948/73 Reserve No. 35700 (Williams Location 15689) vested in the Shire of Wickepin for the designated purpose of "Drain".

DOLA File 1251/74 Reserve No. 38762 (Gregory Location 34) vested in the Shire of Ashburton for the designated purpose of "Caravan Park and Chalets".

DOLA File 5193/28 Reserve No. 19978 (Victoria Location 11876) vested in the Shire of Coorow for the designated purpose of "Historic Schoolsite". 6146

GOVERNMENT GAZETTE, WA [14 December 1990]

DOLA File 2755/79

Reserve No. 36792 (Collie Lot 2626) vested in the Shire of Collie for the designated purpose of "Drain".

DOLA File 1975/980 Reserve No. 37666 (Augusta Lot 841) vested in the Shire of Augusta-Margaret River for the designated purpose of "Drain".

DOLA File 6987/11

Reserve No. 13717 (Williams Location 15787) vested in the Shire of Narrogin for the designated purpose of "Agricultural Hall".

DOLA File 418/984

Reserve No. 39791 (Derby Lot 1282) vested in the Shire of Derby-West Kimberley for the designated purpose of "Aged Persons Homes" with power, subject to the approval in writing of the Minister for Lands to each and every lease or assignment of lease being first obtained, to lease the whole or any portion thereof for any term not exceeding twenty one (21) years from the date of the lease.

DOLA File 1850/988

Reserve No. 41518 (De Grey Location 90) vested in the Australian Telecommunications Commission for the designated purpose of "Repeater Station Site".

DOLA File 1463/989

Reserve No. 11209 (Avon Location 29008) vested in the Shire of Mukinbudin for the designated purpose of "Picnic and Rest Area".

DOLA File 4587/47V2

Class "A" Reserve No. 22795 (Esperance Locations 191, 209, 661, 688, 692, 880, 1388, 1939, 1941, 1942, 2049, 2058 and Neridup Location 515) vested in the National Parks and Nature Conservation Authority for the designated purpose of "National Park".

DOLA File 4125/989

Reserve No. 41507 (Broome Lot 2552) vested in the Honourable Keith James Wilson, M.L.A., Minister for Health for the time being and his successors in Office for the designated purpose of "Housing (Health Department)".

DOLA File 8955/07 Reserve No. 5271 (Williams Location 15785) vested in the Shire of Cuballing for the designated purpose of "Recreation".

DOLA File 1064/77 V2

Reserve No. 39635 (Esperance Lot 881) vested in the Minister for Transport for the designated purpose of "Harbour Purposes".

DOLA File 1943/989

Class "A" Reserve No. 19960 (Williams Location 12636) vested in the Shire of West Arthur for the designated purpose of "Camping and Recreation".

DOLA File 3629/28

Reserve No. 20004 (Sussex Location 4140) vested in the Shire of Augusta-Margaret River for the designated purpose of "Recreation".

DOLA File 2681/65

Reserve No. 29637 (Bunbury Lot 497) vested in the City of Bunbury for the designated purpose of "Public Recreation".

DOLA File 2599/76

Reserve No. 34738 (Bunbury Lot 610) vested in the City of Bunbury for the designated purpose of "Public Recreation".

DOLA File 1866/962

Reserve No. 26384 (Bremer Bay Lot 649) vested in the Shire of Jerramungup for the designated purpose of "Hall Site".

DOLA File 993/985

Reserve No. 39689 (Margaret River Lot 204, and portion of Sussex Location 941) vested in the Shire of Augusta-Margaret River for the designated purpose of "Park and Recreation".

DOLA File 575/989

Reserve No. 40926 (Cervantes Lots 403 and 852) vested in the Shire of Dandaragan for the designated purpose of "Recreation".

DOLA File 208/45

Reserve No. 22851 (Nelson Location 13351) vested in the National Parks and Nature Conservation Authority for the designated purpose of "Swimming Pool".

DOLA File 2714/984

Reserve No. 41508 (Yurabi Location 24) vested in the Australian Telecommunications Commission for the designated purpose of "Repeater Station Site".

DOLA File 1706/70

Reserve No. 30464 (Corrigin Lot 460) vested in the Shire of Corrigin for the designated purpose of "Park and Recreation".

DOLA File 691/946 V4

Reserve No. 36721 (Plantagenet Location 7620) vested in the Shire of Albany for the designated purpose of "Museum and Marine Interpretive Centre" with power, subject to the approval in writing of the Minister for Lands to each and every lease or assignment of lease being first obtained, to lease the whole or any portion thereof for any term not exceeding thirty-five (35) years from the date of the lease.

DOLA File 1724/990

Reserve No. 41517 (Swan Location 11306) vested in the City of Stirling for the designated purpose of "Recreation and Public Utilities Services" subject to the condition that right of access is granted to the service authorities.

G. PEARCE, Clerk of the Council.

LA401

ESPERANCE TOWNSITE

Amendment of Boundaries

Department of Land Administration, 14 December 1990.

DOLA File 1064/977 V2.

It is hereby notified that His Excellency the Governor in Executive Council has been pleased to approve under Section 10 of the Land Act, 1933 of the amendment of the boundaries of Esperance Townsite, to exclude the land described in the Schedule hereunder.

Schedule

All that portion of land bounded by lines starting at the intersection of a south-western boundary of Esperance Lot 881 (Reserve 39635) as shown on Department of Land Administration Original Plan 17292 and the High Water Mark of Esperance Bay and extending generally south-easterly, A78651-4

GOVERNMENT GAZETTE, WA [14]

generally north-westerly, generally north-easterly, generally south-easterly, generally southwesterly, again gererally north-easterly and generally easterly along that mark to the eastern most south eastern corner of Lot 881, a point on a present Esperance Townsite Boundary thence southerly and generally south-westerly along boundaries of that townsite to the prolongation south-westerly of a south-western boundary of Lot 881 and thence north-westerly along that prolongation to the starting point.

Land Administration Public Plan: Esperance 10 000 4.4.

A. A. SKINNER, Acting Executive Director.

LA402

PARKS AND RESERVES ACT 1895

Revocation of Appointment

Department of Land Administration, Perth, 14 December 1990.

File No. 8955/07.

His Excellency the Governor, by and with the advice and consent of the Executive Council hereby revokes under the provisions of the Parks and Reserves Act 1895 the appointment of W. Hancock, Robert Barkley, Ralph Henderson, Sydney Pix and Henry George Meade as a Board to control and manage Reserve No. 5271 (at Yornaning) "Recreation".

A. A. SKINNER, Acting Executive Director.

LA403

PARKS AND RESERVES ACT 1895 Revocation of Appointment

vocation of Appointment

Department of Land Administration, Perth, 14 December 1990.

File No. 4587/47V2.

His Excellency the Governor, by and with the advice and consent of the Executive Council hereby revokes under the provisions of the Parks and Reserves Act 1895, the appointment of the National Parks Board of Western Australia as a Board to control and manage class "A" Reserve No. 22795 "National Park".

A. A. SKINNER, Acting Executive Director.

LA404

LAND ACT ,1933

Land (Revocation of Control) Order

DOLA File 1304/989.

Made by His Excellency the Governor under Section 34B(2). The Order in Council made under Section 34 gazetted on 3 January 1941 directing that Reserve No. 17464 be placed under the control of the Albany Road Board as a Board of Management for the purpose of "Common" is revoked.

G. PEARCE, Clerk of the Council.

LA405

CORRIGENDUM

File No. 577/987

In the notice appearing in the *Government Gazette* dated 15 June, 1990 on page 2752 with reference to Reserve No. 41358, amend "Malcolm Location" to read "Leonora Lot".

A. A. SKINNER, Acting Executive Director.

LA701

LAND ACT 1933

Reservation Notices

Made by His Excellency the Governor under section 29.

The Crown Land described below has been set apart as public reserves.

DOLA File 2935/981, Reserve No. 41527 comprising King Location 696 with an area of 102.8410 hectares on Land Administration diagram 88947 for the designated purpose of "Use and Benefit of Aboriginal Inhabitants".

Public Plan Cambridge Gulf 1:250 000 on Carleton Hill Station.

DOLA File 1054/987, Reserve No. 41511 comprising Swan Location 11276 with an area of 126 square metres on Land Administration Diagram 89405 for the designated purpose of "Sewage Pumping Station".

Public Plan Perth 1:2 000 13.17 (The Esplanade).

DOLA File 1617/990, Reserve No. 41524 comprising Esperance Lot 753 with an area of 1 316 square metres on Lands and Surveys Plan 14231 for the designated purpose of "Drainage". Public Plan Esperance 1:2 000 18.16 (Walmsley Street).

DOLA File 1963/990, Reserve No. 41521 comprising Broome Lot 2627 with an area of 1 742 square metres on Land Administration Diagram 88896 for the designated purpose of "Use and Requirements of the Shire of Broome".

Public Plan Broome 1:2 000 30.15 (Walcott Street).

DOLA File 2923/987, Reserve No. 41525 comprising Swan Location 11245 with an area of 162 square metres on Land Administration Diagram 89334 for the designated purpose of "Sewage Pumping Station".

Public Plan Perth 1:2 000 8.16 (Blackwall Reach Parade).

DOLA File 1055/987, Reserve No. 41516 comprising Swan Location 11312 with an area of 182 square metres on Land Administration Diagram 89373 for the designated purpose of "Sewage Pumping Station".

Public Plan Perth 1:2 000 13.18 (Canning Beach Road).

DOLA File 2191/990, Reserve No. 41538 comprising Corrigin Lots 158 and 159 with an area of 2 024 square metres on Original Plan 1724 for the designated purpose of "Use and Requirements of the Shire of Corrigin".

Public Plan Corrigin Townsite (Jose Street).

DOLA File 582/987, Reserve No. 41512 comprising Boulder Lot 4512 with an area of 1 808 square metres on Land Administration Diagram 89724 for the designated purpose of "Drainage". Public Plan Kalgoorlie-Boulder 1:2 000 30.35 (Johnston Street).

DOLA File 1850/988, Reserve No. 41518 comprising De Grey Location 90 with an area of 6 400 square metres on Land Administration Diagram 809 for the designated purpose of "Repeater Station Site".

Public Plan Port Hedland 1:250 000 (Eginbah Site).

DOLA File 4215/989, Reserve No. 41507 comprising Broome Lot 2552 with an area of 805 square metres on Land Administration Plan 17611 for the designated purpose of "Housing (Health Department)".

Public Plan Broome 1:2 000 29.15 (Fong Way).

DOLA File 2714/984, Reserve No. 41508 comprising Yurabi Location 24 with an area of 6.779 2 hectares on Land Administration Plan 16000 for the designated purpose of "Repeater Station Site". Public Plan Noonkanbah 1:250 000 (Great Northern Highway).

DOLA File 1724/990, Reserve No. 41517 comprising Swan Location 11306 with an area of 1 680 square metres on Land Administration Diagram 89362 for the designated purpose of "Recreation and Public Utilities Services".

Public Plan Perth 1:2 000 13.22 (Hayes Avenue).

A. A. SKINNER, Acting Executive Director.

LA801

LAND ACT 1933

Amendment of Reserves

Made by His Excellency the Governor under section 37.

The following Reserves have been amended.

DOLA File 3728/923, Reserve No. 18356 (Williams Location 12921) "Recreation" to include Williams Location 12596 on Lands and Surveys Diagram 46308 and of its area being increased to 1.0762 hectares accordingly.

(Public Plan: Dattening S.E. 1:25 000 Wandering-Narrogin Road.)

DOLA File 1304/989, Reserve No. 17464 (Plantagenet Locations 7336 and 3180) "Common" to include Location 7334 and of its area being increased to 812.068 9 hectares accordingly.

(Public Plan: Ratcliffe N.E. and Torbay N.W. 1:25 000 Groones Road.)

DOLA File 2082/895, Reserve No. 3702 (at Busselton) "Aged Persons Homes" to comprise Busselton Lots 382, 401, 402 and 403 as delineated and shown bordered red on Land Administration Reserve Diagram 866 and of its area being recalculated (increased) at 7 664 square metres accordingly.

(Public Plan: Busselton 1:2 000 24.36 Marine Terrace.)

DOLA File 4099/989, Reserve No. 21363 (Esperance District) "Water Tank" to comprise Location 2055 as surveyed and bordered red on Reserve Diagram 870 and of its area being reduced to 10.632 1 hectares accordingly.

(Public Plan: Bostock Swamp 1:50 000.)

DOLA File 1455/990, Reserve No. 27743 (Swan Locations 7766 and 8153) "Recreation and Riverside Improvements" to exclude that portion delineated and shown bordered green on Land Administration Diagram 89626 and of its area being reduced to 2.732 0 hectares accordingly.

(Public Plan: Perth 1:2 000 15.23 Burswood Road.)

DOLA File 456/987, Class "A" Reserve No. 39827 "Recreation and Enjoyment of the Natural Environment and the agreement defined in section 2 of the Alumina Refinery Agreement Act, 1961" to comprise Murray Locations 232, 351, 352, 353, 579, 710, 711, 1012, 1827 and Wellington Locations 1992, 4623, 4624, 4625, 5501, 5502, 5503 and portions of 4621, 4622 and 4993 on Reserve Plan 272 and of its area being recalculated accordingly to about 12 359 hectares.

(Public Plan: Marradong S.W. Nalyerin N.W., Nanga, N.W., S.W., N.E. and S.E. and Tallanalla N.E., 1:25 000.)

DOLA File 3614/964, Reserve No. 27786 (at Salmon Gums) "Recreation" to comprise Salmon Gums Lots 121 and 122 as delineated and shown bordered red on Land Administration Reserve Diagram 864 and of its area being increased to about 8.952 4 hectares accordingly.

(Public Plan: Salmon Gums Townsite.)

DOLA File 5193/28, Reserve No. 19978 (Victoria District) "Schoolsite" to comprise Victoria Location 11876 and of its area remaining unaltered.

(Public Plan: Coorow 1:50 000 Coorow-Latham Road.)

DOLA File 2216/988, Reserve No. 40735 (Port Hedland Lot 5780) "Park" to exclude that portion now comprised in the land surveyed and bordered green on Land Administration Diagram 89705 and of its area being reduced to 7 230 square metres accordingly.

(Public Plan: South Hedland 1:2 000 25.24 Logue Court.)

DOLA File 4259/896, Reserve No. 22630 (at Perth) "Use and Requirements of the Minister for Works" to comprise Perth Lot H143 and Perth Lot 748 on Land Administration Diagram 89632 in lieu of Perth Lot 1014 and of its area remaining unaltered.

(Public Plan: Perth 1:2 000 12.25 Hay Street.)

DOLA File 418/984, Reserve No. 39791 (at Derby) "Aged Persons Homes" to comprise Derby Lot 1282 (in lieu of Lot 1222) as delineated and shown bordered red on Land Administration Diagram 89614 and of its area being increased to 1.833 3 hectares accordingly.

(Public Plan: Derby 1:2000 2.06 pt 2.07 and pt 2.08 Rowan Street.)

DOLA File 1463/989, Reserve No. 11209 (Avon District) "Water" to comprise Avon Location 29008 as surveyed and shown bordered red on Land Administration Diagram 89690 and of its area being increased to 62.253 2 hectares accordingly.

(Public Plan: Calcaling and Lake Campion 1:50 000 Stockton Road.)

DOLA File 4587/947V2, Class "A" Reserve No. 22795 (Esperance and Neridup Districts) "National Park" to comprise Esperance Locations 191, 209, 661, 692, 688, 880, 1388, 1941, 1942, 1939, 2058, 2049 and Neridup Location 515 and of its area remaining unaltered.

(Public Plans Mount Merivale and Pt Mondrain 1:50 000, Hawes and Pt Finger Island 1:50 000, and Orleans 1:50 000.)

DOLA File 8955/07, Reserve No. 5271 (Williams District) "Recreation" to comprise Location 15785 (portion formerly Reserves 4698 and 15869) and of its area being increased to 84.316 3 hectares accordingly.

(Public Plan Pingelly S.E. 1:25 000 Great Southern Highway.)

DOLA File 4894/929, Reserve No. 20356 (Aldersyde Lot 36) "Parklands" to exclude that portion now comprised in Aldersyde Lot 43 as surveyed and shown bordered green on Land Administration Diagram 89740 and of its area being reduced to about 22.764 4 hectares accordingly.

(Pubic Plan Aldersyde Townsite Road No. 4012.)

DOLA File 10644/77 V2, Reserve No. 39635 (at Esperance) "Harbour Purposes" to comprise Lot 881 as surveyed and bordered red on Land Administration Plan 17292 in lieu of Lot 878 and of its area being reduced to 56.636 0 hectares accordingly.

(Public Plan: Esperance 1:10 000 4.4 Bandy Creek Road.)

DOLA File 1866/962, Reserve No. 26384 (at Bremer Bay) "Hall Site" to comprise Bremer Bay Lot 649 as surveyed and shown bordered red on Land Administration Diagram 89638 and of its area being increased to 3 117 square metres accordingly.

(Public Plan: Bremer Bay 1:2 000 17.32 and Pt 18.32 Mary Street.)

DOLA File 575/989, Reserve No. 40926 (Cervantes Lot 852) "Recreation" to include Cervantes Lot 403 on Lands and Surveys Plan 14114 and of its area being increased to 8 105 square metres accordingly.

(Public Plan: Cervantes 1:2 000 04.24 Cordoba Way.)

DOLA File 4109/989, Reserve No. 8307 (Nannup Lots 62, 81 and 88) "Government Requirements" to exclude Nannup Lot 62 and of its area being reduced to 2 023 square metres accordingly.

(Public Plan: Nannup Townsite Wilson and Walter Streets.)

DOLA File 11164/902, Reserve No. 8767 (Hampton Locations 148 and 199) "Common" to exclude that portion now comprised in Hampton Location 246 as delineated on Land Administration Miscellaneous Diagram 234 and of its area being reduced to 12 498.498 0 hectares accordingly. (Public Plan: 50/80.)

DOLA File 1845/972, Reserve No. 31560 (Yealering Lot 99) "Park" to exclude that portion shown bordered green on Land Administration Diagram 89682 and of its area being reduced to 4 762 square metres accordingly.

(Public Plan: Yealering Townsite Connor Street.)

DOLA File 1997/987, Reserve No. 40196 (Karratha Lots 1976, 2607 and 2606) "Park and Drainage" to exclude that portion now comprised in the land bordered green on Land Administration Diagram 89755 and of its area being reduced to 2 224 square metres accordingly.

(Public Plan: Karratha 1:2 000 30.28 Warambie Road.)

A. A. SKINNER, Acting Executive Director.

LA901

LAND ACT 1933

CHANGE OF PURPOSE OF RESERVES

Made by His Excellency the Governor under section 37.

The purpose of the following reserves have been changed.

DOLA File 3728/923.

Reserve No. 18356 (Williams Locations 12596 and 12921) being changed from "Recreation" to "Historical Site".

(Public Plan Dattening S.E. 1:25 000 (Wandering-Narrogin Road).)

DOLA File 77/961. Reserve No. 25928 (Nannup Lots 202 to 213 inclusive) being changed from "Park" to "Use and Requirements of the Shire of Nannup". (Public Plan Nannup 1:2 000 09.39 (Monaghan Street).)

DOLA File 2960/954. Reserve No. 24017 (Lancelin Lot 84) being changed from "Water Supply" to "Use and Requirements of the Water Authority of Western Australia". (Public Plan Lancelin 1:2 000 21.07 (Cray Street).) DOLA File 4915/10. Reserve No. 37765 (Avondale Estate Lots 3 and 16) being changed from "Agricultural Research Station" to "Agricultural Research Station and Historical Facilities". (Public Plan Beverley N.W., N.E. and S.W. 1:25 000 (Waterhatch Road).) DOLA File 517/990. Reserve No. 17438 (Northampton Lots 145 to 149 inclusive 343 and 318) being changed from "Recreation" to "Use and Requirements of the Shire of Northampton". (Public Plan Northampton 1:2 000 12.17 and 12.18 (Robinson Street).) DOLA File 3834/980. Reserve No. 37418 (Canning Location 3277) being changed from "Water Supply" to "Drainage". (Public Plan Perth 1:2 000 22.15 (Eva Street).) DOLA File 1251/74. Reserve No. 38762 (Gregory Location 34) being changed from "Caravan Park" to "Caravan Park and Chalets" (Public Plan Mt. Bruce 1:250 000 (Paraburdoo-Tom Price Road).) DOLA File 5193/28. Reserve No. 19978 (Victoria Location 11876) being changed from "Schoolsite" to "Historic Schoolsite". (Public Plan Coorow 1:50 000 (Coorow-Latham Road).) DOLA File 1463/989. Reserve No. 11209 (Avon Location 29008) being changed from "Water" to "Picnic and Rest Area". (Public Plan Calcaling and Lake Campion 1:50 000 (Stockton Road).) DOLA File 6582/949. Reserve No. 31169 (Avon Location 28352) being changed from "Gravel" to "Use and Requirements of the Shire of Wandering" (Public Plan Wandering S.E. 1:25 000 (Moramocking Road).) DOLA File 1481/988. Reserve No. 19910 (Margaret River Lot 95) being changed from "Aged Persons Homes" to "Use and Requirements of the Minister for Works". (Public Plan Margaret River 1:2 000 9.02 (Stewart Street).) DOLA File 1706/70. Reserve No. 30464 (Corrigin Lot 460) being changed from "Parkland Recreation" to "Park and Recreation" (Public Plan Corrigin 1:2 000 12.24 (Adams Street).) DOLA File 691/946, V4. Reserve No. 36721 (Plantagenet Location 7620) being changed from "Museum and Youth Camp" to "Museum and Marine Interpretive Centre". (Public Plan Albany and Environs 1:10 000 3.8 (Murray Road).) A. A. SKINNER, Acting Executive Director. LB101 NAMING OF BICTON QUARANTINE PARK Reserve No. 40200

File No. 1876/971.

Department of Land Administration, Perth, 14 December 1990.

It is hereby notified for general information that the name of "Bicton Quarantine Park" has been applied to the land contained in Reserve No. 40200 being set apart for the purpose of "Public Recreation" and located in the City of Melville.

Public Plans: Perth (02) 8.16.

A. A. SKINNER, Acting Executive Director.

LB102

NAMING OF RESERVES

For Department of Conservation and Land Management

Department of Land Administration Perth 14 December 1990.

File No. 2354/75V5

It is hereby notified for general information that the following names have been applied to appropriate reserves-

The Forty Four Mile Nature Reserve 1017 Clear and Muddy Lakes Nature Reserve 7634 Rugged Hills Nature Reserve 21429 Galena Nature Reserve 27083 Mount Byroomanning Nature Reserve 32807 Whistler Nature Reserve 33192 Mungilli Claypan Nature Reserve 34604 Plumridge Lakes Nature Reserve 34605 Gibson Desert Nature Reserve 34606 Neale Junction Nature Reserve 34720 Mount Manning Range Nature Reserve 36208 Yeo Lake Nature Reserve 36271 Cardunia Rocks Nature Reserve 39148 Wallaby Hills Nature Reserve 39149 Strathmore Hill Nature Reserve 40933

A. A. SKINNER, Acting Executive Director.

LB201

LAND ACT 1933

CANCELLATION OF RESERVES

Made by His Excellency the Governor under section 37.

The following reserves have been cancelled.

DOLA File 942/962

Reserve No. 26401 (Halls Creek Lot 121) "Use and Requirements of the Commissioner of Main Roads".

Public Plan: Halls Creek 1:2 000 32.25 Roberta Avenue.

DOLA File 1829/981 Reserve No. 37793 (Kalgoorlie Lot 3917) "Isolated Children's Hostel Site". Public Plan: Kalgoorlie Boulder 1:2 000 29.36 Salisbury Street.

DOLA File 1618/990

Reserve No. 41337 (Cockburn Sound Locations 3033 and 3034) "Use and Requirements of the Department of Planning and Urban Development". Public Plan: Peel 1:10 000 5.7 Nettleton and Admiral Roads.

DOLA File 4036/921 Reserve No. 17839 (Williams Location 12596) "Churchsite (Methodist)". Public Plan: Dattening S.E. 1:25 000 Wandering-Narrogin Road.

DOLA File 2616/990

Reserve No. 41526 (North Fremantle Lot 452) "Use and Requirements of the Minister for Works". Public Plan: Perth 1:2 000 7.15 and 7.16 Irene Street.

DOLA File 1257/912 Reserve No. 11374 (Beverley Lots 56 to 58 inclusive and 61 to 79 inclusive) "Educational Endowment".

Public Plan: Beverley 1:2 000 37.08, 36.09 and 37.09 Brooking and Hamersley Streets.

DOLA File 2834/967 Reserve No. 41368 (Kwinana Lot C647) "Use and Requirements of the Minister for Works". Public Plan: Peel 1:2 000 10.31 Rhodes Crescent. DOLA File 3085/53 Reserve No. 23927 (Northam Lot 326) "Use and Requirements of the Municipality of Northam". Public Plan: Northam 1:2 000 21.18 Duke Street. DOLA File 5455/08 Reserve No. 26295 (Cottesloe Lot 330) "Use and Requirements of the Minister for Works". Public Plan: Perth 1:2 000 07.19 Stirling Highway. DOLA File 2036/990 Reserve No. 25326 (Wyndham Lot 646) "Use and Requirements of the Government Employees Housing Authority". Public Plan: Wyndham 1:2 000 21.08 Flinders Street. DOLA File 1299/978 Reserve No. 36112 (Eneabba Lot 376) "Childrens Playground". Public Plan: Eneabba 1:2 000 16.20 McGowan Place. DOLA File 4998/05 Reserve No. 9772 (Wagin Lot 652) "Use and Requirements of the State Energy Commission". Public Plan: Wagin 1:2 000 20.34 and 20.35 Scaddan Street. DOLA File 9633/11 Reserve No. 13897 (Nelson Location 4245) "Timber". Public Plan: 442/80. DOLA File 2065/09 Reserve No. 14716 (Nelson Location 1726) "Timber". Public Plan: 442B/40. DOLA File 8614/09 Reserve No. 15131 (Hay Locations 514 and 675) "Timber". Public Plan: 452/80, 456/80. DOLA File 5225/14 Reserve No. 15666 (Nelson Location 6353) "Timber". Public Plan: 442/80. DOLA File 1571/961 Reserve No. 26034 (Eneabba Lot 7) "Public Utility". Public Plan: Eneabba 1:2 000 16.20 Dewar Street.

DOLA File 3556/65 Reserve No. 34760 (Eneabba Lots 328 and 330) "Use and Requirements of the Industrial and Commercial Employees Housing Authority". Public Plan: Eneabba 1:2 000 16.20.

6154

DOLA File 1949/972

Reserve No. 31665 (Kununurra Lots 982 and 983) "Housing (Water Authority of Western Australia)".

Public Plan: Kununurra 1:2 000 23.16 Bandicoot Drive.

DOLA File 7710/97 Reserve No. 4698 (Williams District) "Water Supply". Public Plan: Pingelly S.E. 1:25 000, Yornaning Townsite.

DOLA File 1526/13 Reserve No. 15869 (Williams Location 11635) "Water". Public Plan: Pingelly S.E. 1:25 000.

DOLA File 5746/919 Reserve No. 17295 (Kukerin Lots 49 and 50) "Pre-Primary Centre and Infant Health Centre". Public Plan: Kukerin Townsite Manser Street.

DOLA File 2309/959 Reserve No. 25411 (Jerramungup Lot 3) "Use and Requirements of the Shire of Jerramungup". Public Plan: Jerramungup 1:2 000 31.03 Kokoda Road.

DOLA File 2430/963 Reserve No. 27824 (Borden Lot 77) "Railway Depot". Public Plan: Borden 1:2 000 32.29 Moir Street.

DOLA File 270/968 Reserve No. 28985 (Swan Location 8235) "Use and Requirements of the University of Western Australia". Public Plan: Perth 1:2 000 10.22 Gordon Road.

A. A. SKINNER, Acting Executive Director.

LB601

LAND ACT 1933

Additional Special Lease Purposes

Department of Land Administration, 14 December 1990.

DOLA File 12656/902.

His Excellency the Governor in Executive Council has been pleased to approve under section 116(14) of the "Land Act 1933" of "Office" and "Office and Employee Accommodation" being additional purposes for which a Special Lease may be granted.

A. A. SKINNER, Acting Executive Director.

LOCAL GOVERNMENT

LG401

Town of Mosman Park CANCELLATION OF APPOINTMENT

It is hereby notified for public information that the appointment of Courtney J. Harwood to the position of Building Surveyor with the Town of Mosman Park is cancelled. This cancellation is effective from and including December 1, 1990.

T. J. HARKEN, Town Clerk.

GOVERNMENT GAZETTE, WA [14 December 1990]

LG402

BUSH FIRES ACT 1954

City of Armadale

Pursuant to the provisions of section 38 of the Bush Fires Act, notice is given that Council has appointed Mr N. Plowman as a Bush Fire Control Officer for the City of Armadale. The appointment of Mr G. Brockman as a Bush Fire Control Officer is hereby cancelled.

J. W. FLATOW, City Manager/Town Clerk.

LG403

Shire of Goomalling

It is notified for public information that Mr Henry Van der Ende has been appointed Acting Shire Clerk during the absence of the Shire Clerk on annual leave from 8 December 1990 to 6 January 1991.

G. W. MORRIS, Shire Clerk.

LG404

LOCAL GOVERNMENT ACT 1960

Shire of Laverton

It is hereby notified for public information that Council has resolved to set the following fees and charges in accordance with section 191A of the Local Government Act. 1990/91 Swimming Pool Season

Fees:

 Adult Child Family - Season Adult - Season Child - Season Adult Concession (Book of 50) . Children Concession (Book of 50) 	\$2.00 \$1.00 \$125.00 \$50.00 \$25.00 \$50.00 \$25.00
Aerodrome:	
Landing Fees	
- Per Passenger	\$10.00
- Half Fare	\$5.00
- Night Landing (Lights)	\$100.00
Photocopying	
- Cash Sales (Per copy)	\$0.30

tocopying	-	-		
Cash Sa Sundry	les (Per debtors (1	copy) Per Copy) er Supplied)	\$0.35	

- Main Hall	\$100.00
- Sports Events	\$20.00
- Lesser Hall	,
- Charged Events	\$20.00
- No Charge Events	Free
- Sports Events	Free
- Multi Purpose Room	\$5.00
- Kitchen	\$50.00

Caravan Park

Hall Hire:

- Rental (Per Week)	\$40.00
- Electricity (Per Unit)	\$0.17
- Overnight Accommodation (Per	
Persòn)	\$5.00

ĽG405

DOG ACT 1976

Shire of Laverton

It is hereby notified for public notification that the following persons have been appointed under the Provisions of the Dog Act 1976 for the Municipality of the Shire of Laverton:

Registration Officers:

Mr N. Mason Mr K. Anderson Mrs K. Crooks Mrs W. Prisk Authorised Officers:

Mr N. Mason

- Mr K. Anderson
- Mr L. Holberton

All previous appointments are hereby cancelled.

LG406

TOWN OF BASSENDEAN

Ranger

It is hereby noted for public information that Ronald Hay has been appointed from the 11th November, 1990 as an authorised Ranger pursuant to the following----

(i) Local Government Act 1960 Ranger Poundkeeper

rounukeeper

(ii) Dog Act 1976 for the purpose of

Registering

Seizing, impounding, detaining and destroying of dogs

(iii) Control of Vehicles (Off Road Area) Act 1978

(iv) Litter Act 1979

and effecting General Ranger duties within the district.

The cancellation of the appointment of Mr Bruce Henderson as a Ranger effective from the 14th October, 1990 is hereby notified.

5 December, 1990.

STEPHEN GOODE, Town Clerk/General Manager.

LG407

LOCAL GOVERNMENT ACT 1960 Form No. 1

Municipality of the Shire of Koorda

Notice Requiring Payment of Rates Prior to Sale

The several registered proprietors or owners in fee simple or persons appearing by the last memorial in the Office of the Registrar of Deeds to be seized of the fee simple respectively of the several pieces of land described in the third column of the Appendix to this notice and persons appearing in the Register Book or by memorial in the Office of the Registrar of Deeds to have respectively an estate or interest in the land and whose names appear in the first column of the Appendix to this notice. Take notice that—

- Default has been made in the payment to the Council of the abovenamed Municipality of a rate charged on the several pieces of land described in the third column of the Appendix to this notice; and the default has continued in respect of each separate piece of land for a period greater than three years;
- (2) The total amount owing to the Council in respect of rates and other amounts charged on each piece of land is shown in the second column of the Appendix set opposite the description of that piece of land;
- (3) Payment of these amounts representing rates, or legal fees is hereby required; and
- (4) In default of payment the pieces of land will be offered for sale by public auction after the expiration of one hundred and five days from the date of service of this notice at a time appointed by the Council.

The piece of land in respect of which the rates specified in the second column of the Appendix are owing by those severally described in the third column of the Appendix and set up opposite the respective amount so specified.

Names of Registered Propri- etors or Owners and also of all other persons having an estate or interest in the land	separately the amount owing as rates and any				e several pieces of land nd in townsite Koorda
Carol Margaret Jones of 63 Allenby Street, Koorda	Rates \$657.43 Sewerage \$688.26 Water Rates \$510.77 Television Levy \$128.50 Rubbish Service \$175.91	-	Fol 788	Area m ² 1 012	Portion of Avon Loca- tion 16386 being Lot 3 on Plan 5333 Koorda Allenby Street Koorda

Dated the 21st day of November 1990.

LG408

City of Canning

Statement of Income and Expenditure for the Year Ended 30 June 1990

	-		
INCOME		Expenditure 1989/90 \$24 301 345	
General Purpose Income	\$13 348 560	Less: Depreciation	
General Administration	\$59 314.	Written Back \$166 009	
Law, Order and Public Safety	\$100 999	Plus: Bad Debts Written	#04 144 000
Education	\$11 013	Off	\$24 144 988
Health	\$46 099	Surplus 30 June 1990	\$1 848 240
Welfare	\$681 056	•	·
Housing	\$238 119	BALANCE SHEET	
Community Amenities	\$3 091 066	As at 30 June 1990	
Recreation and Culture	\$1 707 942		
Transport	\$1 606 173	ASSETS	
Economic Services	\$173 497	Current Assets	
Other Property and Services	$2598\ 801$	Municipal	\$3 755 728
Fund Transfers		Non Current Assets	
Finance and Borrowing	\$1 417 516	Municipal	\$63 037
	\$25 080 155	Trust	\$2 148 927
		Loan	\$320 896
EXPENDITURE		Reserve	\$965 315
		Overdraft Fund	\$85 412
General Administration	\$2 636 331	Deferred Assets	\$1 811 830
Law, Order and Public Safety	\$599 137	Fixed Assets	\$43 966 630
Education	\$12 291	Total Assets	\$53 117 775
Health Welfare	\$535 794 \$1 026 853		
Housing	\$165 592	LIABILITIES	
Community Amenities	\$2 851 741		
Recreation and Culture	\$6 017 498	Current Liabilities	#1 00F 40F
Transport	\$4 071 066	Municipal	\$1 907 485
Economic Services	\$352 073	Non Current Liabilities	
Other Property and Services	\$2 380 591	Overdraft Fund	\$34 180
Fund Transfers	\$571 361	Trust Fund	\$2 148 927
Finance and Borrowing	\$3 081 017	Municipal Fund	\$324 529
-	#04.001.04F	Deferred Liabilities	\$9 624 200
	\$24 301 345	Total Liabilities	¢14 020 201
	· ·		\$14 039 321
SUMMARY		SUMMARY	
Credit Balance			
1 July 1989	\$913 073	Total Assets	\$53 117 775
Income 1989/90	\$25 080 155	Less: Total Liabilities	\$14 039 321
	\$95 002 000		\$39 078 454
	\$25 993 228		

A. FINANCIAL STATEMENTS

- (i) I have audited the accompanying accounts of the City of Canning set out on Schedules 1 to 25 for the year ended June 30 1990, in accordance with the requirements of the Local Government Audit Directions and the Australian Auditing Standards.
- (ii) In my opinion, the accompanying accounts are drawn up in accordance with the books of the Council and fairly present the requirements of the Local Government Act and the Local Government Accounting Directions which are to be dealt with in preparing the accounts.

B. STATUTORY COMPLIANCE

Subject to my management report, I did not during the course of the audit, become aware of any instances where the Council did not comply with the statutory requirements of the Local Government Act and the Local Government Accounting Directions.

T. G. WALLACE, Registered Local Government Auditor, Partner, Hendry, Rae & Court, Chartered Accountants.

LG409

DOG ACT 1976

Shire of Busselton

Appointment of Registration Officer

It is hereby notified for public information that Mr Kenneth Rex Pember has been appointed registration officer in accordance with the Dog Act 1976 and is authorised by Council to effect the registration of dogs within the Municipality of the Shire of Busselton.

I. W. STUBBS, Shire Clerk.

LG410

LOCAL GOVERNMENT ACT 1960

Town of Port Hedland

ADMINISTRATION OF ACTS & BY-LAWS

It is hereby notified for public information that Bryan Keith White has been appointed by the Town to act as Ranger throughout the whole of the Town of Port Hedland and to be authorised officer for the following purposes effective from 12 December 1990-

Local Government Act 1960 Dog Act 1976 Litter Act 1979 Bush Fires Act 1954

Control of Vehicles (Off-road areas) Act 1979

and for the purpose of control and supervision of any of the By-laws of the Council.

The appointment of Raymond Fischer as Ranger is cancelled from 20 October 1990. The appointment of Percy John Lawson as Ranger is cancelled from 7 December 1990.

T. P. O'CONNOR, Town Clerk.

LG411

LOCAL GOVERNMENT ACT 1960

Town of Port Hedland

Notification of Authorised Officers

It is hereby notified for public information that Town Ranger Bryan Keith White is authorised under section 646 of the Local Government Act 1960 to carry out prosecutions generally for the Port Hedland Town Council.

T. P. O'CONNOR, Town Clerk.

LG412

LOCAL GOVERNMENT ACT 1960

Town of Port Hedland

Appointment of Town Clerk

It is hereby notified for public information that Gary Peter Brennan has been appointed as Town Clerk from 7 January 1991.

The appointment of Thomas Patrick O'Connor as Town Clerk is cancelled from 7 January 1991. For the period 21 December 1990 to 6 January 1991 inclusive, Peter Michael Voros has been appointed as Acting Town Clerk during the absence of the Town Clerk on annual leave.

K. M. MERRIN, Mayor.

LG413

BUSH FIRES ACT 1954

Shire of Laverton

Fire Control Officers

It is hereby notified for public information that the following persons have been appointed as Bush Fire Control Officers for the Shire of Laverton.

Chief Bush Fire Control Officer	Mr Noel L. Mason	(090) 31 1021 (H)
Deputy Bush Fire Control Officer	Murray G. Thomas Station Control Officers	(090) 31 1202 (W) (090) 37 5966
Bandya Station Korong Station Lake Wells Station Laverton Downs Merolia Station Mertondale Station Mt. Weld Station Prenti Downs Station White Cliffs Station Wonganoo Station Yamarna Station Cosmo Newberry Community	Mr M. Boladeros Mr M. G. Thomas Mr P. A. Hill Mr M. Abbott Mr S. Argus Mr V. R. Taylor Mr L. K. Polmear Mr W. R. Linke Mr M. Abbott Mr M. Boladeros Mr T. J. McCudden Mr H. Murray	(090) 37 5957 (090) 37 5966 (090) 31 1272 (090) 31 1009 (090) 37 5952 (099) 81 1202 (090) 31 1009 (090) 37 5957 (090) 37 5963

All other appointments not listed above are hereby cancelled.

[14 December 1990 GOVERNMENT GAZETTE, WA

LG901

LOCAL GOVERNMENT ACT 1960

City of Armadale

Notice of Intention to Borrow

Proposed Loan Nos. 264 of \$367 500, 265 of \$219 700, 266 of \$237 800

Pursuant to section 610 of the Local Government Act 1960 the City of Armadale hereby gives notice that it proposes to borrow money by sale of debentures repayable by 14 half-yearly instalments of principal and interest over a period of 7 years incorporating four-yearly interest rate reviews from the day of issue at the office of the Council for the following purposes:

Loan 264 Roadworks \$367 500

Loan 265 Drainage works \$219 700

Loan 266 Road resurfacing \$237 800

Details of the proposed expenditure as required in accordance with section 609 of the Act will be available for inspection at the office of the Council (7 Orchard Avenue, Armadale), for a period of 35 days from the date of publication hereof between the hours of 8.45 am and 4.00 pm Monday to Friday, Public Holidays excluded.

Dated this 14th day of December, 1990.

I. K. BLACKBURN, Mayor. J. W. FLATOW, Town Clerk.

LG902

LOCAL GOVERNMENT ACT 1960

City of Gosnells

Notice of Intention to Borrow

Proposed Loan No. 301 of \$250 000

Pursuant to section 610 of the Local Government Act 1960, the Council of the City of Gosnells hereby gives notice that it proposes to borrow money by the sale of a debenture for a period of 10 years, repayable at the office of the lender by 20 half-yearly instalments of principal and interest, with the interest rate to be renegotiated after 4 years.

Purpose: Construction of roads.

Plans, specifications, estimates of costs and statements, as required by section 609 of the Act, are available for inspection by ratepayers, during business hours, at the Administration Centre, 2120 Albany Highway, Gosnells, for 35 days after the publication of this notice.

Dated 10th December, 1990.

P. M. MORRIS, Mayor. G. WHITELEY, Town Clerk.

LG903

LOCAL GOVERNMENT ACT 1960

City of Bunbury

Notice of Intention to Borrow Proposed Loan Nos. 247 of \$65 000

248 of \$50 000

Pursuant to section 610 of the Local Government Act 1960 as amended the City of Bunbury hereby gives notice of its intention to borrow money by the sale of debentures on the following terms for the following purposes-

Loan 247 of \$65 000 for a period of three years with interest at ruling Treasury Rates repayable at the Office of the Council, by six equal half-yearly instalments of Principal and Interest. Purpose: Graphic Design and Printing of History of Bunbury book.

Loan 248 of \$50 000 for a period of five years with interest at ruling Treasury Rates repayable at the Office of the Council, by ten equal half-yearly instalments of Principal and Interest. Purpose: Bunbury Townscape Plan.

Plans, specifications and estimates of the costs thereof are open for inspection at the Office of the Council, Stephen Street, Bunbury, during normal office hours for a period of 35 days after the publication of this notice.

Dated this 4th day of December, 1990.

E. C. MANEA, Mayor. V. S. SPALDING, Town Clerk/City Manager.

MAIN ROADS

MA401

PUBLIC WORKS ACT 1902 SALE OF LAND

MRD 41-387-2VB.

Notice is hereby given that His Excellency the Governor has authorised under section 29 (7) (a) (ii) of the Public Works Act 1902, the sale by public auction or private contract of the land hereunder described, such land being no longer required for the work for which it was acquired.

Land

Portion of Helena Location 20 and being part of Lot 73 on Plan 1541 and being part of the land comprised in Certificate of Title Volume 1339 Folio 233 as is shown more particularly delineated and coloured green on Plan MRD 89-5 (Queens Road, South Guildford).

Portion of Helena Location 20 and being Lots 74 and 75 on Plan 1541 and being part of the land comprised in Certificate of Title Volume 1246 Folio 416 as is shown more particularly delineated and coloured green on Plan MRD 89-5 (Queens Road, South Guildford).

Dated this 12th day of December 1990.

D. R. WARNER, Director Administration and Finance, Main Roads Department.

MA402

PUBLIC WORKS ACT 1902 SALE OF LAND

MRD 41-780-7.

Notice is hereby given that His Excellency the Governor has authorised under section 29 (7) (a) (ii) of the Public Works Act 1902, the sale by public auction or private contract of the land hereunder described, such land being no longer required for the work for which it was acquired.

Land

Portion of Swan Location L and being part of Lot 55 on Diagram 73781 and being part of the land comprised in Certificate of Title Volume 1805 Folio 156 as is shown more particularly delineated and coloured green on Plan MRD 90-65 (Malaga Road, Malaga).

Dated this 12th day of December 1990.

D. R. WARNER, Director Administration and Finance, Main Roads Department.

MA403

PUBLIC WORKS ACT 1902 SALE OF LAND

MRD 42-85-31.

Notice is hereby given that His Excellency the Governor has authorised under section 29 (7) (a) (ii) of the Public Works Act 1902, the sale by public auction or private contract of the land hereunder described, such land being no longer required for the work for which it was acquired.

Land

Portion of East Location 23 and being part of the land on Plan 9505 (Sheet 1) and being the land remaining in Certificate of Title Volume 1449 Folio 929 (Harbour Road, Esperance). Dated this 12th day of December 1990.

D. R. WARNER, Director Administration and Finance, Main Roads Department.

MA404

PUBLIC WORKS ACT 1902 SALE OF LAND

MRD 41-660-11.

Notice is hereby given that His Excellency the Governor has authorised under section 29 (7) (a) (ii) of the Public Works Act 1902 (as amended) the sale by public auction or private contract of the land hereunder described, such land being no longer required for the work for which it was acquired.

Land

Portion of Swan Location W and being Lots 10 and 11 on Plan 1768 and being the whole of the land comprised in Certificate of Title Volume 1147 Folio 701 less portion resumed (Garratt Road, Bayswater).

Portion of Swan Location W and being Lots 12, 13 and part of Lot 16 on Plan 1768 and being the whole of the land comprised in Certificate of Title Volume 110 Folio 27A less portion resumed (Garratt Road, Bayswater).

Portion of Swan Location W and being Lots 14, 15 and part of Lot 16 on Plan 1768 and being the whole of the land comprised in Certificate of Title Volume 1147 Folio 697 less portion resumed (Garratt Road, Bayswater).

Portion of Swan Location W and being Lot 20 on Plan 1768 and being the whole of the land comprised in Certificate of Title Volume 1144 Folio 817 less portion resumed (Garratt Road, Bayswater).

Portion of Swan Location W and being Lot 19 and Plan 1768 and being the whole of the land comprised in Certificate of Title Volume 1037 Folio 517 less portion resumed (Garratt Road, Bayswater).

Dated this 12th day of December 1990.

D. R. WARNER, Director Administration and Finance, Main Roads Department.

PUBLIC WORKS ACT 1902 SALE OF LAND

MRD 41-541-9.

Notice is hereby given that His Excellency the Governor has authorised under section 29 (7) (a) (ii) of the Public Works Act 1902 (as amended) the sale by public auction or private contract of the land hereunder described, such land being no longer required for the work for which it was acquired.

Land

Portion of Swan Location V and being part of Lot 460 on Plan 2683 (Sheet 2) and being the whole of the land comprised in Certificate of Title Volume 1206 Folio 871 (Neville Street, Bayswater).

Portion of Swan Location V and being part of Lot 459 on Plan 2683 (Sheet 2) and being the whole of the land comprised in Certificate of Title Volume 1249 Folio 657 (Neville Street, Bayswater).

Portion of Swan Location T and being Lot 3 the subject of Diagram 36641 and being the whole of the land comprised in Certificate of Title Volume 247 Folio 140A (Wright Crescent, Bayswater).

Portion of Swan Location T and being part of Lot 1189 on Plan 4382 and being the whole of the land comprised in Certificate of Title Volume 247 Folio 141A (Wright Crescent, Bayswater).

Portion of Swan Location T and being part of Lot 1187 on Plan 4382 and being the whole of the land comprised in Certificate of Title Volume 1096 Folio 583 (Wright Crescent, Bayswater). Portion of Swan Location T and being Lot 1186 on Plan 4382 and being the whole of the land comprised in Certificate of Title Volume 1079 Folio 413 (Wright Crescent, Bayswater).

Portion of Swan Location T and being Lots 1184 and 1185 on Plan 4382 and being the whole of the land comprised in Certificate of Title Volume 1131 Folio 740 (Wright Crescent, Bayswater).

Dated this 12th day of December 1990.

D. R. WARNER, Director Administration and Finance, Main Roads Department.

PUBLIC WORKS ACT 1902 SALE OF LAND

MRD 41-13-7.

Notice is hereby given that His Excellency the Governor has authorised under section 29 (7) (a) (ii) of the Public Works Act 1902 (as amended) the sale by public auction or private contract of the land hereunder described, such land being no longer required for the work for which it was acquired.

Land

Portion of Swan Location T and being Lot 1182 on Plan 4382 and being the whole of the land comprised in Certificate of Title Volume 1134 Folio 139 (Wright Crescent, Bayswater).

Portion of Swan Location T and being Lot 1183 on Plan 4382 and being the whole of the land comprised in Certificate of Title Volume 1129 Folio 760 (Wright Crescent, Bayswater).

Portion of Swan Location T and being Lot 1191 on Plan 4382 and being the whole of the land comprised in Certificate of Title Volume 1080 Folio 276 (Wright Crescent, Bayswater).

Portion of Swan Location T and being the portion coloured brown and marked R.O.W. on Diagram 24773 and being the whole of the land comprised in Certificate of Title Volume 556 Folio 45A (Pall Mall, Bayswater).

Dated this 12th day of December 1990.

D. R. WARNER, Director Administration and Finance, Main Roads Department.

PUBLIC WORKS ACT 1902 SALE OF LAND

MRD 41-14-18.

Notice is hereby given that His Excellency the Governor has authorised under section 29 (7) (a) (ii) of the Public Works Act 1902 (as amended) the sale by public auction or private contract of the land hereunder described, such land being no longer required for the work for which it was acquired.

Land

Portion of Swan Location S and being Lot 5 on Plan 5223 and being the whole of the land comprised in Certificate of Title Volume 1248 Folio 489 (River Road, Bayswater).

Portion of Swan Location S and being Lots 6, 7, 8, 9, 10 and 26 on Plan 5223 and being the whole of the land comprised in Certificate of Title Volume 1125 Folio 605 (River Road and Constance Street, Bayswater).

Portion of Swan Location S and being Lots 11, 12, 13, 14, 23 and 24 on Plan 5223 and being the whole of the land comprised in Certificate of Title Volume 1081 Folio 101 (River Road and Constance Street, Bayswater).

Portion of Swan Location S and being Lot 22 on Plan 5223 and being the whole of the land comprised in Certificate of Title Volume 1041 Folio 437 (Constance Street, Bayswater).

Portion of Swan Location S and being Lot 25 on Plan 5223 and being the whole of the land comprised in Certificate of Title Volume 1129 Folio 978 (Constance Street, Bayswater).

Portion of Swan Location S and being Lot 27 on Plan 5223 and being the whole of the land comprised in Certificate of Title Volume 1270 Folio 707 (Constance Street, Bayswater).

Portion of Swan Location S and being Lot 28 on Plan 5223 and being the whole of the land comprised in Certificate of Title Volume 1121 Folio 342 (Constance Street, Bayswater).

Portion of Swan Location S and being Lots 29 and 30 on Plan 5223 and being the whole of the land comprised in Certificate of Title Volume 1108 Folio 89 (Constance Street, Bayswater).

Dated this 12th day of December 1990.

D. R. WARNER, Director Administration and Finance, Main Roads Department.

PUBLIC WORKS ACT 1902 SALE OF LAND

MRD 41-9-20.

Notice is hereby given that His Excellency the Governor has authorised under section 29 (7) (a) (ii) of the Public Works Act 1902 (as amended) the sale by public auction or private contract of the land hereunder described, such land being no longer required for the work for which it was acquired.

Land

Portion of Swan Location S and being Lots 42 and 43 on Plan 5223 and being the whole of the land comprised in Certificate of Title Volume 1186 Folio 146 (Constance Street, Bayswater). Portion of Swan Location S and being Lots 44, 45, 46 and 47 on Plan 5223 and being the whole of the land comprised in Certificate of Title Volume 1369 Folio 128 (Constance Street, Bayswater).

Dated this 12th day of December 1990.

D. R. WARNER, Director Administration and Finance, Main Roads Department.

PUBLIC WORKS ACT 1902

SALE OF LAND

MRD 41-14-20.

Notice is hereby given that His Excellency the Governor has authorised under section 29 (7) (a) (ii) of the Public Works Act 1902 (as amended) the sale by public auction or private contract of the land hereunder described, such land being no longer required for the work for which it was acquired.

Land

Portion of Swan Location S and being Lot 1 on Plan 5223 and being the whole of the land comprised in Certificate of Title Volume 1205 Folio 991 (Kenmure Avenue, Bayswater).

Portion of Swan Location S and being Lot 34 on Plan 5223 and being the whole of the land comprised in Certificate of Title Volume 1190 Folio 355 (Kenmure Avenue, Bayswater).

Portion of Swan Location S and being Lot 35 on Plan 5223 and being the whole of the land comprised in Certificate of Title Volume 1089 Folio 540 (Kenmure Avenue, Bayswater).

Portion of Swan Location S and being Lot 36 on Plan 5223 and being the whole of the land comprised in Certificate of Title Volume 1190 Folio 356 (Kenmure Avenue, Bayswater).

Portion of Swan Location S and being Lot 37 on Plan 5223 and being the whole of the land comprised in Certificate of Title Volume 302 Folio 168A (Kenmure Avenue, Bayswater).

Portion of Swan Location S and being Lot 950 on Plan 4978 and being the whole of the land comprised in Certificate of Title Volume 1140 Folio 188 (Kenmure Avenue, Bayswater).

Portion of Swan Location S and being Lot 951 on Plan 4978 and being the whole of the land comprised in Certificate of Title Volume 1167 Folio 26 (Kenmure Avenue, Bayswater).

Dated this 12th day of December 1990.

D. R. WARNER, Director Administration and Finance, Main Roads Department.

PUBLIC WORKS ACT 1902 SALE OF LAND

MRD 41-13-35.

· . .

Notice is hereby given that His Excellency the Governor has authorised under section 29 (7) (a) (ii) of the Public Works Act 1902 (as amended) the sale by public auction or private contract of the land hereunder described, such land being no longer required for the work for which it was acquired.

Land

Portion of Swan Location T and being Lot 4 on Diagram 28954 and being the whole of the land comprised in Certificate of Title Volume 1301 Folio 338 (River Road, Bayswater).

Portion of Swan Location T and being Lot 5 on Diagram 28954 and being the whole of the land comprised in Certificate of Title Volume 73 Folio 165A (River Road, Bayswater).

Portion of Swan Location T and being lot 7 on Diagram 28954 and being the whole of the land comprised in Certificate of Title Volume 1276 Folio 269 (River Road, Bayswater).

Portion of Swan Location T and being Lot 12 on Diagram 23624 and being the whole of the land comprised in Certificate of Title Volume 1220 Folio 43 (Hardy Road, Bayswater).

Portion of Swan Location T and being Lot 233 on Plan 3405 and being the whole of the land in Certificate of Title Volume 11 Folio 84A (Kenmure Avenue, Bayswater).

Dated this 12th day of December 1990.

D. R. WARNER, Director Administration and Finance, Main Roads Department.

PUBLIC WORKS ACT 1902 SALE OF LAND

MRD 41-424-4.

Notice is hereby given that His Excellency the Governor has authorised under section 29 (7) (a) (ii) of the Public Works Act 1902 (as amended) the sale by public auction or private contract of the land hereunder described, such land being no longer required for the work for which it was acquired.

Land

Portion of Swan Location X and being Lot 19 on Plan 1727 and being the whole of the land comprised in Certificate of Title Volume 1132 Folio 970 (Caledonian Avenue, Maylands).

Portion of Swan Location X and being Lot 17 on Plan 1727 and being the whole of the land comprised in Certificate of Title Volume 1325 Folio 778 (Caledonian Avenue, Maylands).

Portion of Swan Location 2039 and being Lot 337 on Plan 2646 (Sheet 2) and being the whole of the land comprised in Certificate of Title Volume 1857 Folio 88 (Peninsula Road, Maylands). Portion of Swan Location 2039 and being Lot 338 on Plan 2646 and being the whole of the land comprised in Certificate of Title Volume 1041 Folio 367 (Peninsula Road, Maylands).

Portion of Swan Location 2039 and being Lot 370 on Plan 2646 and being the whole of the land comprised in Certificate of Title Volume 1171 Folio 737 (Hillside Crescent, Maylands).

Dated this 12th day of December 1990.

D. R. WARNER, Director Administration and Finance, Main Roads Department.

PUBLIC WORKS ACT 1902 SALE OF LAND

MRD 41-424-5.

Notice is hereby given that His Excellency the Governor has authorised under section 29 (7) (a) (ii) of the Public Works Act 1902 (as amended) the sale by public auction or private contract of the land hereunder described, such land being no longer required for the work for which it was acquired.

Land

Portion of Swan Location 2039 and being Lot 315 on Plan 2610 (Sheet 3) and being the whole of the land comprised in Certificate of Title Volume 1848 Folio 753 (Mary Street, Maylands). Portion of Swan Location 2039 and being Lots 316 and 317 on Plan 2610 (Sheet 2) and being the whole of the land comprised Certificate of Title Volume 1212 Folio 948 (Mary Street, Maylands).

Portion of Swan Location 2039 and being Lots 318 and 319 on Plan 2610 (Sheet 2) and being the whole of the land comprised in Certificate of Title Volume 1201 Folio 394 (Swan Bank Road, Maylands).

Portion of Swan Location 2039 and being Lot 320 on Plan 2610 (Sheet 3) and being the whole of the land comprised in Certificate of Title Volume 1845 Folio 441 (Peninsula Road, Maylands). Portion of Swan Location 2039 and being Lots 321 and 322 on Plan 2610 (Sheet 2) and being the whole of the land comprised in Certificate of Title Volume 1175 Folio 103 (Peninsula Road, Maylands).

Dated this 12th day of December 1990.

D. R. WARNER, Director Administration and Finance, Main Roads Department.

MA501

MAIN ROADS ACT 1930; PUBLIC WORKS ACT 1902 NOTICE OF INTENTION TO TAKE OR RESUME LAND

The Minister for Works hereby gives notice, in accordance with the provisions of section 17 (2) of the Public Works Act 1902, that it is intended to take or resume under section 17 (1) of that Act the pieces or parcels of land described in the Schedule hereto and being all in the Capel District, for the purpose of the following public works namely, widening and realignment of the Bunbury-Augusta Road (SLK Sections 25.69-30.87) and that the said pieces or parcels of land are marked off on Plan MRD WA 8902-69-2 and 8902-0070 which may be inspected at the office of the Commissioner of Main Roads, Waterloo Crescent, East Perth.

Schedule

No.	Owner or Reputed Owner	Occupier or Reputed Occupier	Description Area (Approx)
1.	Lawrence Herbert Bow- den and Michelle Son- dra Bowden	LH & MS Bowden	Portion of Leschenault Loca- tion 46 and being part of Lot 4 on Diagram 17159 and being part of the land contained in Certificate of Title Volume 1865 Folio 416.
2.	Kenneth James McCal- lum and Janet Maria McCallum	KJ & JM McCallum	Portion of Leschenault Loca- tion 46 and being part of Part Lot 3 on Plan 2195 and being part of the land contained in Certificate of Title Volume 1403 Folio 954.
3.	Cable Sands Pty. Ltd.	Cable Sands Pty. Ltd.	Portion of Leschenault Loca-13.4140 ha tion 46 and being part of Lot 174 on Diagram 54577 and being part of the land con- tained in Certificate of Title Volume 1806 Folio 611.

Dated this 12th day of December 1990.

D. R. WARNER, Director Administration and Finance, Main Roads Department. GOVERNMENT GAZETTE, WA [14

MA502

MAIN ROADS ACT 1930; PUBLIC WORKS ACT 1902

NOTICE OF INTENTION TO TAKE OR RESUME LAND

The Minister for Works hereby gives notice, in accordance with the provisions of section 17 (2) of the Public Works Act 1902, that it is intended to take or resume under section 17 (1) of that Act the pieces or parcels of land described in the Schedule hereto and being all in the Rockingham District, for the purpose of the following public works namely, the widening and realignment of the Bunbury Highway and that the said pieces or parcels of land are marked off on Plan MRD WA 9025-69 which may be inspected at the office of the Commissioner of Main Roads, Waterloo Crescent, East Perth.

Sal	hed	111	0
00	ucu	u	

No.	Owner or Reputed Owner	Occupier or Reputed Occupier	Description	Area (Approx)
1.	APB Pty. Ltd.	APB Pty. Ltd	Portion of Cockburn Sound Lo- cation 16 and being part of Lot 492 on Diagram 24839 and being part of the land con- tained in Certificate of Title Volume 120 Folio 3A.	

Dated this 12th day of December 1990.

D. R. WARNER, Director Administration and Finance, Main Roads Department.

MA503

MAIN ROADS ACT 1930; PUBLIC WORKS ACT 1902 NOTICE OF INTENTION TO TAKE OR RESUME LAND

The Minister for Works hereby gives notice, in accordance with the provisions of section 17 (2) of the Public Works Act 1902, that it is intended to take or resume under section 17 (1) of that Act the pieces or parcels of land described in the Schedule hereto and being all in the Waroona District, for the purpose of the following public works namely, the widening and realignment of the Armadale-Bunbury Road and that the said pieces or parcels of land are marked off on Plan MRD WA 9025-86 which may be inspected at the office of the Commissioner of Main Roads, Waterloo Crescent, East Perth.

Schedule

No.	Owner or Reputed Owner	Occupier or Reputed Occupier	Description	Area (Approx)
1.	Antonio Rizzi	A. Rizzi	Part or portion of Waroona Suburban Lot 38 and being part of the land contained in Certificate of Title Volume 1213 Folio 144.	

Dated this 12th day of December 1990.

D. R. WARNER, Director Administration and Finance, Main Roads Department. 14 December 1990]

MARINE AND HARBOURS

MH401

CLOSURE OF NAVIGABLE WATERS AND RESTRICTIONS ON BOATING

Swan River

Acting pursuant to sections 66 and 67 of the Western Australian Marine Act 1982 the Department of Marine and Harbours by this notice closes the following navigable waters to all vessels and restricts the movement of vessels in the following navigable waters during the stated times.

Swan River-closed to all vessels between 0630 and 0900 and again between 1100 and 1400 hours on Thursday 10 January 1991 from the western extremity of Barrack Street Jetty to the western side of Bunbury Railway Bridge.

Swan River-the movement of all vessels will be restricted between the hours of 0630 and 1430 in the area from Bunbury Railway Bridge to Point Resolution. No vessel will be permitted to proceed between a line of buoys marking the course of the World Long Distance Swimming Championships and the northern foreshore unless prior approval to do so has been obtained from the Inspector onboard the official Department Patrol Vessel in the immediate vicinity.

Swan River—a maximum speed limit of 5 knots will be applicable to any vessel approaching within 100 metres of the course area or any official boat, competitor or spectator craft.

Providing however, that these restrictions will not apply to authorised or bona fide official vessels involved in the control and conducting of the World Swimming Championships-Long Distance Swim. Spectator craft wishing to observe the start or finish of the event are to be moored as directed prior to the closure times.

J. M. JENKIN, Executive Director.

MUNDS

MN401

ERRATUM COMMONWEALTH OF AUSTRALIA PETROLEUM (SUBMERGED LANDS) ACT 1967

NOTICE OF INVITATION FOR APPLICATIONS FOR EXPLORATION PERMITS

Whereas an error occurred in the notice published under the above heading on page 5820 of Government Gazette No. 142 dated 23 November 1990 it is corrected as follows. Under the heading "Area W90-14 Map Sheet SG-49 (Carnarvon)" on page 5822 delete "3732" in the last column and insert "2732".

MN402

MINING ACT 1978

Department of Mines, Perth WA 6000. I hereby declare in accordance with the provisions of section 97 (1) of the Mining Act 1978 that the undermentioned mining tenements are forfeited for breach of covenant viz; non-payment of rent. JEFF CARR, Minister for Mines.

Number	Holder	Mineral Field
	Mining Leases	
15/324 15/356 -	Lubbock Nominees Pty Ltd Premier Gold NL Sanders, Thomas Stephen	Coolgardie Coolgardie
20/95 45/286 51/169	Guise, Anthony John Belford, Neil Allon, Claudia Jane Gold Mining Leases	Murchison Pilbara Murchison
15/6362 20/2540 47/381 47/393 47/400 52/687 77/5015	Lubbock Nominees Pty Ltd Guise, Anthony John Standard Goldmines of Australia NL Standard Goldmines of Australia NL Standard Goldmines of Australia NL Forsyth, Graham Laurence; Forsyth, Dianne Elaine Bessell, Faye Lynette	Coolgardie Murchison West Pilbara West Pilbara West Pilbara Peak Hill Yilgarn

MN403

MINING ACT 1978

NOTICE OF APPLICATION FOR AN ORDER FOR FORFEITURE

Department of Mines, Coolgardie, 4 December 1990.

In accordance with Regulation 49 (2) (c) of the Mining Act 1978, notice is hereby given that the licences are liable to forfeiture under the provisions of section 96 (2) (b) for breach of covenant, viz. failure to comply with the conditions to which the mining tenements are subject.

B. A. LANE, Warden.

To be heard in the Warden's Court Coolgardie on 6 February 1991. COOLGARDIE MINERAL FIELD

Coolgardie District

Prospecting Licence

15/2222-Symphony Exploration Pty Ltd.

MN404

MINING ACT 1978

NOTICE OF APPLICATION FOR AN ORDER FOR FORFEITURE

Department of Mines,

Meekatharra.

In accordance with Regulation 49 (2) (c) of the Mining Act 1978, notice is hereby given that the licences are liable to forfeiture under the provisions of section 96 (1) (a) for breach of covenant, viz. non payment of rent.

P. G. COCKRAM, Warden.

To be heard in the Warden's Court Meekatharra on the 15th January 1991.

MURCHISON MINERAL FIELD

Murchison District

P51/1385-Nord Australex Nominees Pty Ltd.

PEAK HILL MINERAL FIELD

P52/217-Atkins, Colin Ross.

P52/218—Atkins, Colin Ross. P52/222—Atkins, Colin Ross.

P52/334-Luckie, Brian Robert.

P52/463-Flint, Warwick John; Renee, Neeltje Elizabeth.

EAST MURCHISON MINERAL FIELD

L53/2-Western Alluvials Pty Ltd. L53/20-Asarco Gold Pty Ltd.

MN405

MINING ACT 1978

NOTICE OF APPLICATION FOR AN ORDER FOR FORFEITURE

Department of Mines,

Coolgardie, 4 December 1990.

In accordance with Regulation 49 (2) (c) of the Mining Act 1978, notice is hereby given that the licences are liable to forfeiture under the provisions of section 96 (1) (a) for breach of covenant, viz. non payment of rent.

B. A. LANE, Warden.

To be heard in the Warden's Court Coolgardie on the 6th day of February 1991. COOLGARDIE MINERAL FIELD

> Coolgardie District Miscellaneous Licences

15/20—Metals Exploration Ltd. 15/21-Metals Exploration Ltd. 15/22-Metals Exploration Ltd. 15/113-Doutch, Gary William.

Prospecting Licence

15/2610-Meiklejohn, Gordon.

Kunanalling District Prospecting Licence

					riospec	une n
				Australian		
16/937-El	ectrum	NL;	Pan	Australian	Mining	Ltd.
16/938-El	ectrum	NL;	Pan	Australian	Mining	Ltd.
				Australian		
16/940 - El	ectrum	NL;	Pan	Australian	Mining	Ltd.
				Australian		
16/942-El	ectrum	NL;	Pan	Australian	Mining	Ltd.
				Australian		
				Australian		
16/945 - Ele	ectrum	NL;	Pan	Australian	Mining	Ltd.

MN406

MINING ACT 1978

NOTICE OF APPLICATION FOR AN ORDER FOR FORFEITURE

Department of Mines, 26th November, 1990.

In accordance with Regulation 49 (2) (c) of the Mining Act 1978, notice is hereby given that the licences are liable to forfeiture under the provisions of section 96 (1) (a) for breach of covenant, *viz.* non payment of rent.

P. G. COCKRAM, Warden.

To be heard in the Warden's Court Mt Magnet on the 29th January 1991.

MURCHISON MINERAL FIELD

Cue District

P20/996—Mowana Holdings Pty Ltd.
P20/999—Standard Gold Mines of Australia N.L.
P20/1004—Standard Gold Mines of Australia N.L.
P20/1274—Bone, William Henry; Harapeet, Errol Vivian.
P20/1277—Bettesworth, Nelly; Bone, William Henry; Harapeet, Errol Vivian.
P20/1278—McLarty, Peter Richard; McLarty, William James; Radovanovic, Jefto.
P20/1280—McLarty, Peter Richard; McLarty, William James; Radovanovic, Jefto.
P20/1280—McLarty, Peter Richard; McLarty, William James; Radovanovic, Jefto.
P21/196—Civil and International (Aust) Pty Ltd; Martin, Ian Douglas.
P21/199—White, Elizabeth; White, Geoffrey Harold.
P21/423—McLarty, Peter Richard; McLarty, William James; Radovanovic, Jefto.
P21/424—McLarty, Peter Richard; McLarty, William James; Radovanovic, Jefto.
P21/425—McLarty, Peter Richard; McLarty, William James; Radovanovic, Jefto.

EAST MURCHISON MINERAL FIELD

P57/364—Woolgrove, John Christian. P57/507—Great Victoria Gold Ltd. P57/575—Kjellgren, Gary Herbert. P57/585—NVA Pty Ltd.

MURCHISON MINERAL FIELD

Mt Magnet District

P58/600-Humberston, Leslie; Humberston, Wayne Brett.

Yalgoo Mineral Field

P59/530—Roebuck Resources N.L. P59/532—Roebuck Resources N.L. P59/532A—Roebuck Resources N.L. P59/533—Roebuck Resources N.L. P59/534—Roebuck Resources N.L. P59/535—Roebuck Resources N.L. GOVERNMENT GAZETTE, WA [14 Dece

OCCUPATIONAL HEALTH SAFETY AND WELFARE

OA401

OCCUPATIONAL HEALTH, SAFETY AND WELFARE ACT 1984 OCCUPATIONAL HEALTH, SAFETY AND WELFARE REGULATIONS 1988 EXEMPTION CERTIFICATE UNDER REGULATION 213

(No. 17 of 1990)

I, Neil Bartholomaeus, Commissioner for Occupational Health, Safety and Welfare, hereby grant a general exemption from the requirements of Regulation 944 (2) (c) of the Occupational Health, Safety and Welare Regulations 1988, in relation to the use of extension cords exceeding 50 metres in length for providing power to winches used on false cars and light duty suspended stages, subject to the following conditions being met:

- (i) the electric cord used shall be of sufficient size to deliver 240 volts, minus a maximum fall in voltage of 5 per cent at the winch; and
- (ii) any loading shall be relieved from the connection plugs by using a catenary wire; OR if a catenary wire is not used, then the extension cord shall be manufactured in accordance with AS1802-1985.

Dated this 6th day of December, 1990.

NEIL BARTHOLOMAEUS,

Commissioner for Occupational Health, Safety and Welfare.

PLANNING AND URBAN DEVELOPMENT

PD401

METROPOLITAN REGION TOWN PLANING SCHEME ACT 1959 METROPOLITAN REGION SCHEME—S.33A AMENDMENT

Proposed Amendment for Exhibition and Comment

Deletion of Canning Highway Deviation, Town of East Fremantle and City of Fremantle No. 832/33A.

File: 833-2-4-4.

Proposal

The purpose of the amendment is to implement a Government announcement in May 1990 to delete the Canning Highway Deviation Controlled Access Highway (CAH) based on a number of recent traffic forecast studies.

Description

The effect of the amendment is exclude land for the proposed Canning Highway deviation from the Controlled Access Highway Reservation and include it in the Urban Zone and Parks and Recreation. Reservation as shown on Plan No. 4.1152.

Future MRS Amendment

It is advised that a future amendment to the existing Canning Highway reservation (Other Major Highway from Stirling Bridge to Osborne Road, and Important Regional Road from Stirling Bridge to East Street) will follow after further consultations between DPUD, MRD, Town of East Fremantle and City of Fremantle.

Certificate

The State Planning Commission has certified that, in its opinioin, the proposed amendment does not constitute a substantial alteration to the Metropolitan Region Scheme.

Exhibition

The proposed amendment will be exhibited for public comment during normal office hours at:

- 1. Office of the Department of Planning and Urban Development, Albert Facey House, 469-489 Wellington Street, Perth WA 6000.
- 2. J. S. Battye Library, Alexander Library Building, Cultural Centre, Francis Street, Northbridge WA 6000.
- 3. Office of the Municipality of the Town of East Fremantle, 135 Canning Highway, East Fremantle WA 6158.
- 4. Office of the Municipality of the City of Fremantle, William Street (cnr Newman Street), Fremantle WA 6160.

Submissions

Submissions on the proposal are invited and may be made (in duplicate) on submission forms available at the offices listed above and lodged at:

The Town Planning Appeal Committee,

Hyatt Centre, 87 Adelaide Terrace,

Perth WA 6000.

Submissions must be lodged by 4.00 pm Friday March 1, 1991.

GORDON G. SMITH, Secretary.

PD402

METROPOLITAN REGION TOWN PLANING SCHEME ACT 1959 METROPOLITAN REGION SCHEME—S.33A AMENDMENT

Proposed Amendment for Exhibition and Comment

Deletion of Roe Highway Controlled Access Highway Reservation West of Hampton Road; and Marine Terrace Important Regional Road, City of Fremantle

No. 835/33A.

File: 833-2-5-18.

Proposal

The purpose of the amendment is to delete the Roe Highway Controlled Access Highway Reservation west of Hampton Road and the Important Regional Road designation relating to Marine Terrace.

Description

The effect of the proposed amendment on the Metropolitan Region Scheme is to rationalise the land use zoning associated with the above proposal as shown on Plan No. 4.1150 and in more detail on Supporting Plan No. 2.0670.

Certificate

The State Planning Commission has certified that, in its opinion, the proposed amendment does not constitute a substantial alteration to the Metropolitan Region Scheme.

Exhibition

The proposed amendment will be exhibited for public comment during normal office hours at:

- 1. Office of the Department of Planning and Urban Development, Albert Facey House, 469-489 Wellington Street, Perth WA 6000.
- 2. J. S. Battye Library, Alexander Library Building, Cultural Centre, Francis Street, Northbridge WA 6000.
- 3. Office of the Municipality of the City of Fremantle, William Street (cnr Newman Street), Fremantle WA 6160.

Submissions

Submissions on the proposal are invited and may be made (in duplicate) on submission forms available at the offices listed above and lodged at:

The Town Planning Appeal Committee,

Hyatt Centre, 87 Adelaide Terrace,

Perth WA 6000.

Submissions must be lodged by 4.00 pm Friday March 1, 1991.

GORDON G. SMITH, Secretary.

PD403

CORRIGENDUM

METROPOLITAN REGION TOWN PLANNING SCHEME ACT 1959

Amendment No. 817/33A. File No. 833-2-21-74.

The Notice of Approved Amendment pertaining to the above subject published in the *Government Gazette* on 30 November 1990 is hereby amended as follows—

The amendment, as shown on Plan No. 2.0656/1... to read "The amendment, as shown on Plan No. 4.1124/1 and in more detail on Supporting Plan No. 2.0656/1...".

GORDON G. SMITH, Secretary.

PD404

TOWN PLANNING AND DEVELOPMENT ACT 1928

Scheme Amendments Available for Inspection

City of Armadale

Town Planning Scheme No. 1-Amendment No. 241

Town Planning Scheme No. 2—Amendment No. 61

Ref: 853/2/22/1, Pt. 241, 853/2/22/4, Pt. 61.

Notice is hereby given that the City of Armadale has prepared the abovementioned scheme amendments for the purpose of:

Town Planning Scheme No. 1

Amendment No. 241

Modifying existing interpretation of "Home Occupation" and adding additional clauses (f) to (j).

Town Planning Scheme No. 2

Amendment No. 61

Modifying existing interpretation of "Home Occupation" and adding additional clauses (f) to (j).

Plans and documents setting out and explaining the scheme amendments have been deposited at Council Offices, 7 Orchard Avenue, Armadale and at the Department of Planning and Urban Development, Albert Facey House, 469-489 Wellington Street, Perth, and will be available for inspection during office hours up to and including 25 January 1991.

Submissions on the scheme amendments should be made in writing on Form No. 4 and lodged with the undersigned on or before 25 January 1991.

These amendments are available for inspection in order to provide an opportunity for public comment and it should not be construed that final approval will be granted.

A. F. MAXWELL, Acting Town Clerk.

PD405

TOWN PLANNING AND DEVELOPMENT ACT 1928 SCHEME AMENDMENT AVAILABLE FOR INSPECTION City of Gosnells

Town Planning Scheme No. 1-Amendment No. 348

Ref: 853/2/25/1, Pt. 348.

Notice is hereby given that the City of Gosnells has prepared the abovementioned scheme amendment for the purpose of adding Part of Lot 288 Kelvin Road, Maddington to the Fifth Schedule of the Scheme Text with the Additional Use Required—Indoor Recreation Centre.

Plans and documents setting out and explaining the scheme amendment have been deposited at Council Offices, 2120 Albany Highway, Gosnells and at the Department of Planning and Urban Development, Albert Facey House, 469-489 Wellington Street, Perth, and will be available for inspection during office hours up to and including 25 January 1991.

Submissions on the scheme amendment should be made in writing on Form No. 4 and lodged with the undersigned on or before January 25, 1991.

This amendment is available for inspection in order to provide an opportunity for public comment and it should not be construed that final approval will be granted.

G. WHITELEY, Town Clerk.

PD406

TOWN PLANNING AND DEVELOPMENT ACT 1928

Scheme Amendment Available for Inspection

City of Mandurah

Town Planning Scheme No. 1A-Amendment No. 159

Ref: 853/6/13/9, Pt. 159.

Notice is hereby given that the City of Mandurah has prepared the abovementioned scheme amendment for the purpose of:

- (1) Rezoning Lot 69 Southern Estuary (Off Tarlee Road) from "Tourist" to "Residential 1 (R 2.5)".
- (2) Rezoning Lot 73 Southern Estuary (Off Tarlee Road) from "Rural" to "Residential 1 (R 2.5)".

(3) Extending the Overall Planning Area to include Lot 73 Southern Estuary (Off Tarlee Road).

(4) Amending the Overall Planning Area No. 9 (Appendix 7).

(5) Extending the Landscape Protection Area to include Lot 73.

Plans and documents setting out and explaining the scheme amendment have been deposited at Council Offices, Mandurah Terrace, Mandurah and at the Department of Planning and Urban Development, Albert Facey House, 469-489 Wellington Street, Perth, and will be available for inspection during office hours up to and including 25 January 1991.

Submissions on the scheme amendment should be made in writing on Form No. 4 and lodged with the undersigned on or before 25 January 1991.

This amendment is available for inspection in order to provide an opportunity for public comment and it should not be construed that final approval will be granted.

K. W. DONOHOE, Town Clerk.

PD407

TOWN PLANNING AND DEVELOPMENT ACT 1928 SCHEME AMENDMENT AVAILABLE FOR INSPECTION Shire of Chittering

Town Planning Scheme No. 5-Amendment No. 14

Ref: 853/3/4/5, Pt. 14.

Notice is hereby given that the Shire of Chittering has prepared the abovementioned scheme amendment for the purpose of adding to Schedule 2 reference to Special Uses on Lot 2 and Lot 100 of Location 1351, ie, Winery and Restaurant and Residential Building/Guest House (respectively). Plans and documents setting out and explaining the scheme amendment have been deposited at Council Offices, Great Northern Highway, Bindoon and at the Department of Planning and Urban Development, Albert Facey House, 469-489 Wellington Street, Perth, and will be available for inspection during office hours up to and including January 25, 1991.

Submissions on the scheme amendment should be made in writing on Form No. 4 and lodged with the undersigned on or before January 25, 1991.

This Amendment is available for inspection in order to provide an opportunity for Public Comment and it should not be construed that final approval will be granted.

R. W. HERBERT, Shire Clerk.

PD408

TOWN PLANNING AND DEVELOPMENT ACT 1928 SCHEME AMENDMENT AVAILABLE FOR INSPECTION

Shire of Kalamunda

District Planning Scheme No. 2-Amendment No. 85

Ref: 853/2/24/16, Pt. 85.

Notice is hereby given that the Shire of Kalamunda has prepared the abovementioned scheme amendment for the purpose of rezoning Lot 202 Crystal Brook Road, corner Gavour Road, Wattle Grove from "Rural" to "Special Rural" and including appropriate provisions in the Scheme Text.

Plans and documents setting out and explaining the scheme amendment have been deposited at Council Offices, 2 Railway Road, Kalamunda and at the Department of Planning and Urban Development, Albert Facey House, 469-489 Wellington Street, Perth, and will be available for inspection during office hours up to and including January 25, 1991.

Submissions on the scheme amendment should be made in writing on Form No. 4 and lodged with the undersigned on or before January 25, 1991.

This Amendment is available for inspection in order to provide an opportunity for Public Comment and it should not be construed that final approval will be granted.

E. H. KELLY, Shire Clerk.

PD409

TOWN PLANNING AND DEVELOPMENT ACT 1928 SCHEME AMENDMENT AVAILABLE FOR INSPECTION City of Melville

Town Planning Scheme No. 3-Amendment No. 88

Ref: 853/2/17/10, Pt. 88.

Notice is hereby given that the City of Melville has prepared the abovementioned scheme amendment for the purpose of:

- 1. Rezoning Canning Location 2434 Brockman Avenue, Bull Creek from Public Use Reserve to Residential B.
- 2. Extending the Bull Creek 1 Planning Precinct to include Canning Location 2434 thereby placing an R20 density designation on the area.

GOVERNMENT GAZETTE, WA

3. Including additional Policy Statements to Clause 4.5.10 to provide for subdivisional design that protects the adjacent Bull Creek area.

Plans and documents setting out and explaining the scheme amendment have been deposited at Council Offices, Almondbury Road, Ardross and at the Department of Planning and Urban Development, Albert Facey House, 469-489 Wellington Street, Perth, and will be available for inspection during office hours up to and including January 25, 1991.

Submissions on the scheme amendment should be made in writing on Form No. 4 and lodged with the undersigned on or before January 25, 1991.

This amendment is available for inspection in order to provide an opportunity for Public Comment and it should not be construed that final approval will be granted.

G. G. HUNT, Town Clerk.

PD410

TOWN PLANNING AND DEVELOPMENT ACT 1928 SCHEME AMENDMENT AVAILABLE FOR INSPECTION

Shire of Swan

Town Planning Scheme No. 9-Amendment No. 132

Ref: 853/2/21/10, Pt. 132.

Notice is hereby given that the Shire of Swan has prepared the abovementioned scheme amendment for the purpose of amending the provisions in the Scheme relating to conservation and preservation of places of cultural heritage significance.

Plans and documents setting out and explaining the scheme amendment have been deposited at Council Offices, Great Northern Highway, Middle Swan and at the Department of Planning and Urban Development, Albert Facey House, 469-489 Wellington Street, Perth, and will be available for inspection during office hours up to and including 25 January 1991.

Submissions on the scheme amendment should be made in writing on Form No. 4 and lodged with the undersigned on or before 25 January 1991.

This amendment is available for inspection in order to provide an opportunity for public comment and it should not be construed that final approval will be granted.

E. W. LUMSDEN, Shire Clerk.

PD501

METROPOLITAN REGION TOWN PLANNING SCHEME ACT 1959 METROPOLITAN REGION SCHEME—SECTION 33A AMENDMENT APPROVED AMENDMENT

Green Street, Cities of Perth and Stirling

No. 812/33A, File No. 833-2-10-28.

The Hon Minister for Planning has approved, without modification, the abovementioned amendment to the Metropolitan Region Scheme.

The amendment, as shown on Plan No. 4.1119, shall have effect from the date of publication of this notice in the *Gazette*.

The plan as approved can be viewed at:

- 1. Department of Planning and Urban Development, 469 Wellington Street, Perth, 6000.
- 2. J. S. Battye Library, Alexander Library Building, Francis Street, Northbridge, 6000.

3. Office of the Municipality of the City of Perth, 27 St. George's Terrace, Perth, 6000.

4. Office of the Municipality of the City of Stirling, Civic Place, Stirling, 6021.

GORDON G. SMITH, Secretary.

PD502

METROPOLITAN REGION TOWN PLANNING SCHEME ACT 1959 METROPOLITAN REGION SCHEME—SECTION 33A AMENDMENT APPROVED AMENDMENT

Albany Highway, Other Major Highway (Welshpool Road to Nicholson Road) City of Canning No. 781/33A, File No. 833-2-16-27.

The Hon Minister for Planning has approved, with modification, the abovementioned amendment to the Metropolitan Region Scheme.

The amendment, as shown on Plan No. 3.0596/1, shall have effect from the date of publication of this notice in the *Gazette*.

The Plan as approved can be viewed at:

- 1. Department of Planning and Urban Development, 469 Wellington Street, Perth, 6000.
- 2. J. S. Battye Library, Alexander Library Building, Cultural Centre, Francis Street, Northbridge, 6000.
- 3. Office of the Municipality of the City of Perth, 27 St. George's Terrace, Perth, 6000.
- 4. Office of the Municipality of the City of Canning, 1317 Albany Highway, Cannington WA 6107.
- 5. Office of the Municipality of the City of Gosnells, 2120 Albany Highway, Gosnells WA 6110.

6. Main Roads Department, Waterloo Crescent, East Perth WA 6000.

GORDON G. SMITH, Secretary.

PD503

TOWN PLANNING AND DEVELOPMENT ACT 1928

APPROVED TOWN PLANNING SCHEME AMENDMENT

Town of Albany

Town Planning Scheme No. 1A-Amendment No. 52

Ref: 853/5/2/15, Pt. 52.

It is hereby notified for public information, in accordance with section 7 of the Town Planning and Development Act 1928 that the Hon Minister for Planning approved the Town of Albany Town Planning Scheme Amendment on December 3, 1990 for the purpose of:

- 1. Including the following definition in Appendix IX—Interpretations of the Scheme Text: Restricted Premises: means any premises, part or parts thereof, used or designed to be used primarily for the sale by retail or wholesale, or the offer for hire, loan or exchange, or the exhibition, display or delivery of:
 - (a) publications that are classified as restricted publications pursuant to the Indecent Publications and Articles Act 1902; or
 - (b) materials, compounds, preparations, or articles which are used or intended to be used primarily in or in connection with any form of sexual behaviour or activity;
- 2. Include "Restricted Premises" as an "AA" use in the Industry zone and "X" use in all other zones in the Zoning Table in Appendix I of the Scheme Text by inserting it in the list of use classes after "Restaurant" and re-numbering succeeding uses thereafter.
- 3. Include a new use "Restricted Premises" in the Use Development Table in Appendix IV in the manner shown below and insert in the table after Restaurant and re-number succeeding uses thereafter.

			USE	DEVELC	PMENT	TABLE			
Uses	Minimum Lot Area	Minimum Effect. Frontage	Maximum Plot		num Bou Setbacks		Minimum Car Parking	Minimum Landscaping	Other
. <u> </u>	(Sq.m)	(Metres)	Ratio	Front	Rear	Sides	Spaces	(% of site)	Requirements
26 Restricted Premises				As per	Industry	zone	1 per 20 sq.m floor area		Compliance with Council's adopted policy

A. G. KNIGHT, Mayor. M. A. JORGENSEN, Town Clerk.

[14 December 1990

PD504

TOWN PLANNING AND DEVELOPMENT ACT 1928 APPROVED TOWN PLANNING SCHEME AMENDMENT

City of Kalgoorlie-Boulder

Joint Town Planning Scheme-Amendment No. 77

Ref: 853/11/3/2, Pt. 77.

It is hereby notified for public information, in accordance with section 7 of the Town Planning and Development Act 1928 that the Hon Minister for Planning approved the City of Kalgoorlie-Boulder Town Planning Scheme Amendment on December 3, 1990 for the purpose of rezoning Kalgoorlie Lot 500 Hannan Street, together with a portion of the adjoining right-of-way, from the Residential B Zone to the Tourist Development Zone.

> M. R. FINLAYSON, Mayor. L. P. STRUGNELL, Town Clerk.

PD505

TOWN PLANNING AND DEVELOPMENT ACT 1928 APPROVED TOWN PLANNING SCHEME AMENDMENT

City of Canning

Town Planning Scheme No. 16-Amendment No. 568

Ref: 853/2/16/18, Pt. 568.

It is hereby notified for public information, in accordance with Section 7 of the Town Planning and Development Act 1928 that the Hon. Minister for Planning approved the City of Canning Town Planning Scheme Amendment on December 3, 1990 for the purpose of making the following text alterations:

- 1. Arrangement of Sections: Part V-General Provisions:
 - Delete "Side/Rear Setbacks 39".
- 2. Clause 6 (Interpretations):
 - (a) Add "and any room not having a major opening" to Part (b) of the existing interpretation of "Habitable Room".
 - (b) Delete part (c) of the existing interpretation of "Height".
- 3. Tables S.R.2, S.R.3, G.R.4, G.R.4(R) and G.R.5 (which follow Clause 31):
 - (a) Tables S.R.2, S.R.3, G.R.4 and G.R.5—delete the existing footnote which reads:

"Where the floor level of the storey of a building is more than the 1 830mm above the natural ground level at that point, that storey is determined to be a second storey for the purposes of the Scheme",

and substitute the following footnote:

"Where the floor level of a storey of a building is more than 1 830mm above the average natural ground level at the nearest boundary other than the street boundary, that storey is determined to be a second storey for the purposes of this Scheme."

(b) Table G.R.4(R)—add the following new footnote to the existing footnotes:

"Where the floor level of a storey of a building is no more than 1 830mm above the average natural ground level at the nearest boundary other than the street boundary, that storey is determined to be a second storey for the purposes of this Scheme."

4. Clause 39-delete.

S. W. CLARKE, Mayor. I. F. KINNER, Town Clerk.

POLICE

PE301

ROAD TRAFFIC ACT 1974

ROAD TRAFFIC CODE AMENDMENT REGULATIONS (No. 4) 1990

Made by the Lieutenant-Governor and Deputy of the Governor in Executive Council.

Citation

1. These regulations may be cited as the Road Traffic Code Amendment Regulations (No. 4) 1990.

Regulation 1603 amended

2. Regulation 1603 of the Road Traffic Code 1975* is amended in subregulation (1a)—

- (a) in paragraph (d) by deleting "or";
- (b) in paragraph (e) by deleting the full stop and substituting the following—

" ; or "; and

- (c) by inserting after paragraph (e) the following paragraph-
 - (f) an employee of the Australian Postal Corporation who in the course of his or her employment is riding a bicycle or motorcycle while engaged in the delivery of postal articles, if—
 - (i) the footway is not less than 5 metres from a shop, kindergarten, pre-school centre, senior citizens' centre, or disabled persons' centre;
 - (ii) the footway is not more than 100 metres from the next delivery point;
 - (iii) the employee takes adequate precautions to avoid colliding with, endangering or obstructing any person or vehicle on the footway; and
 - (iv) the employee is riding the bicycle or motorcycle at a speed not exceeding 10 kilometres per hour. ".

[*Reprinted in the Gazette of 25 October 1983 at pp. 4315-58. For amendments to 8 October 1990 see pp. 335-36 of 1989 Index to Legislation of Western Australia and Gazettes of 16 February and 9 March 1990.]

By Command of the Lieutenant-Governor and Deputy of the Governor,

G. PEARCE, Clerk of the Council.

Port Authorities

PH301

FREMANTLE PORT AUTHORITY ACT 1902 FREMANTLE PORT AUTHORITY (ALTERATION OF BOUNDARIES) NOTICE (No. 2) 1990

Given by His Excellency the Governor in Executive Council under section 22. Citation

1. This notice may be cited as the Fremantle Port Authority (Alteration of Boundaries) Notice (No. 2) 1990.

Alteration of port boundaries

2. The boundaries of the port of Fremantle described in the First Schedule to the *Fremantle Port Authority Act 1902*, as altered from time to time by notices published in the *Gazette*^{*}, are further altered by the withdrawal from the Outer Harbour of all that portion of land referred to in the Schedule.

Schedule

(Clause 2)

All that portion of land and seabed bounded by lines starting from the intersection of the High Water Mark of the Indian Ocean with South Latitude 31 degrees 56 minutes 22 seconds, a present northeastern corner of the Fremantle Port Authority (Outer Harbour) Boundary and extending northwesterly to the intersection of South Latitude 31 degrees 52 minutes 38 seconds with East Longitude 115 degrees 41 minutes 41 seconds; thence northerly to the intersection of South Latitude 31 degrees 46 minutes with East Longitude 115 degrees 39 minutes 57 seconds, a point on a present northern boundary of the Fremantle Port Authority (Outer Harbour) and thence west, south, east, again south, generally south, again east and generally northerly along boundaries of that Authority to the starting point.

[*For notices published to 15 November 1990 see pp. 243-244 of 1989 Index to Legislation of Western Australia and Gazette of 27 July 1990.]

By His Excellency's Command,

G. PEARCE, Clerk of the Council.

PH302

FREMANTLE PORT AUTHORITY ACT 1902

FREMANTLE PORT AUTHORITY (ALTERATION OF BOUNDARIES) NOTICE (No. 3) 1990

Given by His Excellency the Governor in Executive Council under section 22.

1. This notice may be cited as the Fremantle Port Authority (Alteration of Boundaries) Notice (No. 3) 1990.

Alteration of port boundaries

2. The boundaries of the port of Fremantle described in the First Schedule to the *Fremantle Port Authority Act 1902*, as altered from time to time by notices published in the *Gazette*^{*}, are further altered by the withdrawal from the Inner Harbour of all that portion of land referred to in the Schedule.

Schedule

(Clause 2)

All that portion of land as delineated and shown bordered red on Department of Land Administration Diagram 88615.

Department of Land Administration Public Plan:

Perth 2000 Pts 06.13 & 05.13.

[*For notices published to 16 November 1990 see pp. 243-244 of 1989 Index to Legislation of Western Australia and Gazette of 27 July 1990.]

By His Excellency's Command,

G. PEARCE, Clerk of the Council.

PREMIER AND CABINET

PR401

TEMPORARY ALLOCATION OF PORTFOLIOS

It is hereby notified for public information that His Excellency the Governor has approved the following temporary allocation of portfolios during the absence of the Hon P. A. Buchanan, MLA for the period 17 December 1990-11 January 1991 inclusive.

Acting Minister for Works; Services-Hon Y. D. Henderson, MLA.

Acting Minister for Regional Development-Hon J. P. Carr, MLA.

G. C. PEARCE, Chief Executive.

PR402

TEMPORARY ALLOCATION OF PORTFOLIOS

It is hereby notified for public information that His Excellency the Governor has approved the following temporary allocation of portfolios during the absence of the Hon P. A. Beggs, MLA for the period 2-29 January 1991 inclusive.

Acting Minister for Transport-Hon R. J. Pearce, MLA.

Acting Minister for Racing and Gaming; Tourism-Hon J. M. Berinson, MLC.

G. C. PEARCE, Chief Executive.

Public Service

PS301

PUBLIC SERVICE ACT 1978

PUBLIC SERVICE AMENDMENT REGULATIONS 1990

Made by His Excellency the Governor in Executive Council on the recommendation of the Public Service Commissioner.

Citation

1. These regulations may be cited as the Public Service Amendment Regulations 1990.

Regulation 10 amended

2. Regulation 10 of the Public Service Regulations 1988* is amended-

(a) by repealing subregulations (2) and (3); and

- (b) by repealing subregulation (5) and substituting the following subregulation—
 - (5) Where the Commissioner is satisfied that in the interests of the Public Service it is desirable that an officer should continue in office in the Public Service after attaining the age of 65 years and the officer is able and willing to do so, the Commissioner may approve of that officer continuing in the Public Service for such time as the Commissioner directs and the officer may continue in office accordingly. ".

[*Published in the Gazette of 16 March 1988 at pp. 815-8.]

By His Excellency's Command,

"

G. PEARCE, Clerk of the Council.

RACING AND GAMING

RA401

SUMMARY OF LIQUOR LICENSING APPLICATIONS

The following is a summary of applications received under the Liquor Licensing Act 1988 and required to be advertised. Any person wishing to obtain more details about any application, or about the objection process, should contact the Liquor Licensing Division, 1st Floor, Hyatt Centre, 87 Adelaide Terrace, Perth (telephone: 425 1888), or consult a solicitor or relevant industry organisation.

App No.	Applicant	Nature of Application	Last Day for Objections
Transfer	of Licence		
140	Basket Holdings P/L	Application for transfer of a restaurant licence for premises known as Yacht Club situated in North Beach from Tol- mar P/L	19/12/90
141	Scerni P/L	Application for transfer of a hotel li- cence for premises known as Waikiki Hotel-Motel from Bank of Melbourne (S87).	19/12/90
142	Prem P/L	Application for transfer of a liquor store licence for premises known as Liquor Unlimited situated in Morley from Comford Liquor P/L.	19/12/90
143	Matthew Morris & Wendy Ann Kimpton	Application for transfer of a restaurant licence for premises known as Neptunes Restaurant situated in Kalbarri from Harold Douglas White.	21/12/90
144	Probark P/L A/T/F/T Paterson Family Trust	Application for transfer of a hotel li- cence for premises known as Pingelly Hotel from Forest Glade P/L.	20/12/90
145	Spotless Catering P/L	Application for transfer of a restaurant licence for premises known as Greenough River Country Club Restau- rant.	24/12/90
New Lice	nce		
33A/90	Baden William Bant	Cabaret Strata Lot 9, 22 Walter Road, Morley	10/1/91
78B/90	Olympic Fine Foods P/L	Wholesale Olympic Fine Foods 163 Bal- catta Road, Balcatta	2/1/91
79B/90	IR & MA Lewis	Exempted Producer Cape Clairault Wines Sussex Location 698 Willyabrup	
80B/90	John Austin James	Exempted Producer Ribbon Vale Estate Lot 5 Location 653 Willyabrup	
81B/90	Campbell John McGready & Annette Mavis McGready	Exempted Producer Karrivale Wines Woodlands Road	

This notice is published under section 67 (5) of the Liquor Licensing Act 1988. Dated 12 December 1990. GOVERNMENT GAZETTE, WA

m ()

STATE TAXATION

SX401

LAND TAX ASSESSMENT ACT 1976

(NOTICE PURSUANT TO SECTION 50)

To: Donald Richard Ashby, Lot 206 Gordon Road, Mandurah.

Being the owner of all that land being portion of Cockburn Sound Location 16 and being Lot 5 on Plan 8565 being the whole of the land contained in Certificate of Title Volume 1315 Folio 413, and all that land being portion of Cockburn Sound Location 16 and being Lot 6 on Plan 8565 being the whole of the land contained in Certificate of Title Volume 169 Folio 32A, and all that land being portion of Cockburn Sound Location 16 and being Lot 11 on Diagram 35288 being the whole of the land contained in Certificate of Title Volume 202 Folio 86A.

Take Notice: the amount of land tax due and owing by yourself as the owner of the abovementioned land is as follows—

	Amount	Total
1986/87 Assessment	\$	\$
Land Tax	923.21	
M.R.I.T	118.13	
A.T.L.P	15.43	
Memorial	18.00	
Less Payment	1 074.77	
	761.33	313.44
1987/88 Assessment		
Land Tax	1 389.00	
M.R.I.T.	135.00	
A.T.L.P.	76.20	
Memorial	35.00	1 635.20
1988/89 Assessment		
Land Tax	2 690.00	
M.R.I.T.	151.88	
A.T.L.P.	142.09	
Memorial	35.00	3 018.97
1989/90 Assessment		
Land Tax	3 350.00	
M.R.I.T.	168.75	
A.T.L.P.	175.94	3 694.69
		8 622.30
Total .		0 022.30

And further take notice that if the amount of \$1 948.64, being the amount of land tax unpaid for a period of two years, is not paid within one year from the first publication of this notice, the Commissioner of State Taxation intends to apply to the Supreme Court for an Order for the sale of the land. Upon such sale, the Commissioner shall be entitled to retain proceeds of the said sale sufficient to pay all arrears of land tax due up to the time of sale and all costs of attending the application, and of attending the sale of the land.

PAUL FELLOWES, Commissioner of State Taxation.

TRANSPORT

TR401

. . . .

DEPARTMENT OF TRANSPORT

It is hereby notified for general information that His Excellency the Governor, in Executive Council, has approved the appointment of Mrs Kerry Sanderson as a Commissioner of the Western Australian Coastal Shipping Commission for a period expiring on 14 November 1994. This appointment is in accordance with the Act.

6 December 1990.

STUART HICKS, Director General of Transport.

WATER AUTHORITY

WA401

PUBLIC WORKS ACT 1902 LAND ACQUISITION

Bickley Brook Main Drain

File No. A10779, Ex.Co. No. 2517.

Notice is hereby given, and it is hereby declared, that the land described in the Schedule hereto being all in the Canning District have, in pursuance of the written consent to under the Water Authority Act 1984 and under section 17 (1) of the Public Works Act 1902 of His Excellency the Governor, acting by and with the advice of the Executive Council, dated the 4th day of December 1990, been compulsorily taken and set apart for the purposes of the following public work, namely:—Bickley Brook Main Drain.

And further notice is hereby given that the said pieces or parcels of land so taken and set apart are shown marked off on Plan L.A., W.A. Water Authority Plan A10779 which may be inspected at the Department of Land Administration, Perth. The additional information contained in the Schedule after the land descriptions is to define locality only and in no way derogates from the Transfer of Land Act description.

And it is hereby directed that the said lands shall vest in the Water Authority of Western Australia of 629 Newcastle Street, Leederville for an estate in fee simple in possession for the public work herein expressed, freed and discharged from all trusts, mortgages, charges, obligations, estates, interests, rights-of-way, or other easements whatsoever.

Schedule

No. on Plan L.A. W.A. No. A10779		Occupier or Reputed Occupier	Description	Area (approx.)
	Hollister Develop- ments Pty. Ltd. care of D. J. Gordon and Associates	Hollister Develop- ments Pty. Ltd. care of D. J. Gordon and Associates	That portion of Canning Loca- tion 12 and part of Lot 5 on Diagram 66202 and being part of the Land Comprised in Cer- tificate of Title Volume 1666 Folio 148.	1 435 m ²

Certified correct this 15th day of December 1990.

Dated this 4th day of December 1990.

E. K. HALLAHAN, Minister for Lands.

FRANCIS BURT, Governor in Executive Council.

WA402

COUNTRY AREAS WATER SUPPLY ACT 1947

COUNTRY AREAS WATER SUPPLY (CONTROLLED LAND) NOTICE 1990 Made by the Minister under section 12A (1a).

Citation

1. This notice may be cited as the Country Areas Water Supply (Controlled Land) Notice 1990.

Commencement

2. This order shall come into operation on the day that it is published in the *Government Gazette*.

Second Schedule Amended

3. The Second Schedule to the *Country Areas Water Supply Act 1947*^{*} is amended by inserting after paragraph (a) the following paragraph—

" (aa) the Harris River Dam Catchment Area; ".

[*Reprinted 18 April 1980. For amendments to 19 October 1990 see pp. 35-36 of 1989 Index to Legislation of Western Australia.]

ERNIE BRIDGE, Minister for Water Resources.

WORKERS COMPENSATION AND REHABILITATION

WC301 WORKERS COMPENSATION AND ASSISTANCE ACT 1981 WORKERS COMPENSATION BOARD AMENDMENT RULES 1990

Made by the Chairman of the Workers' Compensation Board.

Citation

1. These rules may be cited as the Workers' Compensation Board Amendment Rules 1990 (3) and shall come into effect on 1 January 1991.

Principal Rules

2. In these rules the Workers' Compensation Board Rules 1982* are referred to as the principal rules.

[*Published in the Government Gazette on 8 April 1982 at pp. 1250-1275 with Corrigendum published on 7 May 1982 at p. 1463. Amendments published on 11 June 1982 at pp. 1937 and 1938, 12 August 1983 at pp. 2951 and 2952, 6 January 1984 at p. 19, 7 September 1984 at p. 2887, 4 August 1989 at p. 2496, 11 August 1989 at pp. 2678 and 2679 with Corrigenda published on 1 September 1989 at p. 3071 and 1 December 1989 at pp. 4430 and 4431, 16 February 1990 at pp. 1118 and 1119 and 27 April 1990 at pp. 2095-2108.]

Rule 50 amended

3. The principal rules are amended by substituting for Rule 50 a new rule in the following terms—

Review of Registrars' or taxing officer's orders

50. Any party seeking to have an order or direction of the Registrar, including an order made by the Registrar by virtue of a direction of the Chairman or Deputy Chairman of the Board pursuant to subsection 30 of section 112 of the Act, or of a taxing officer of the Board reviewed by the Board or by the Chairman or Deputy Chairman as the case may be shall apply within 14 days of the order or direction concerned. "

J. GOTJAMANOS, Chairman, Workers' Compensation Board.

TENDERS

ZT101

BUILDING MANAGEMENT AUTHORITY

Acceptance of Tenders

Tender No.	Project	Contractor	Amount
			\$
24909	East Perth Lockup—Alterations	Geo A. Esslemont & Son	327 761
			Dinastan

C. BURTON, Executive Director, Building Management Authority.

ZT201

MAIN ROADS DEPARTMENT

Tenders

Tenders are invited for the following projects. Tender documents are available from the Contracts Clerk, Ground Floor, Main Roads Department, Waterloo Crescent, East Perth.

Tender No	D. Description	Closing Date
150/90 139/90	Internal painting of Main Roads Department Offices, Narrogin Asphalt Surfacing, Canning Highway and Kwinana Highway	15 January, 1991
	Metropolitan Division.	20 December, 1990
86/90	Road Construction on Great Northern Highway (Paynes Find Deviation) Geraldton Division.	22 January, 1991
17/90	Supply and erection of a general purpose shed at Main Roads Department Depot, Bunbury.	16 January, 1991
146/90	Complete cleaning of Main Roads Department Offices and Buildings, Planet Street, Carlisle.	9 January, 1991

Acceptance of Tenders

ZT202

Contract No.	Description	Successful Tenderer	Amount
			\$
124/90	Supply and delivery of One only Skid Steer four wheel drive loader	Clarklift (WA) Pty. Ltd.	37 933.00
135/90	Supply and delivery of One only Single Berth Caravan Sleeper and Kitchen	Commercial Body Build- ers	15 800.00
103/90	Supply and spray of bitumen emulsion Narrogin Division	Boral Asphalt	224 040.44
80/90	Cold planing—Various Highways and roads, Metropolitan Division	Hot Mix	116 603.90
105/90	Routine Testing for Metropolitan Division to June 30 1991	SRC Laboratories Western Geotechnics	As required

D. R. WARNER, Director, Administration and Finance.

ZT301

STATE TENDER BOARD OF WESTERN AUSTRALIA

Tenders Invited

Tender forms and full particulars of the Schedule hereunder may be obtained on application at the State Tender Board, 815 Hay Street, Perth, 6000. TELEPHONE No. 222 8491 or 222 8241

FACSIMILE No. 321 7918

Date of Advertising		Description	Date of Closing
Nov 30	77A1990	Calculating Machines to various Government Departments for an initial period of one (1)	
Nov 30	130A1990	year—Group Class No. 7420 Medical X-Ray Film & Processing Chemicals—A Whole of Health Requirement (for a one or two year period)—Group Class No. 6525	December 20 December 20
November 30	233A1990	Washing Ingredients to Hospital Laundry & Linen Service for a period of eighteen (18) months from 1/1/91 to 30/6/92—Service Code: 7930	December 20
December 7	226A1990	Electronic Home Detention Monitoring Equipment for the Department of Corrective Services—ASIC Code: 5810	December 20
December 14	631A1990	Inductively Coupled Plasma Mass Spectrometer with Laser Ablation Accessory for the Chemistry Centre of WA—Group Class No. 6650	January 17
December 14	639A1990	Supply, Delivery, Installation and Maintenance of Computing Equipment and Associated Software and Services for the Crown Law	·
December 14	640A1990	Department—SECWA Code: ACAE Supply, Delivery, Installation and Maintenance of Computing Equipment and Associated Software and Services for the Supreme, District and Magistrates Courts of Western Australia—	January 31
December 14	107A1990	Crown Law Department—SECWA Code: ACAE. Furniture—School Desks and Chairs for various Government Departments—One year period with the option of a further one year period—Group Class No. 7110	January 31 February 7
		For Service	1 obruury 1
Nov 30	223A1990	Provision of Security Services for the Ministry of Education for an initial period of twelve (12) months with an option exercisable by the Board, for extensions in increments of twelve (12) months up to a maximum of five (5) years—SECWA Code: ALAA	December 20

GOVERNMENT GAZETTE, WA [14 December 1990

STATE TENDER BOARD OF WESTERN AUSTRALIA—continued

Tenders Invited—continued

Date of Advertising		Description	Date of Closing
December 7	227A1990	Home Detention Security Services for the Department of Corrective Services—SECWA Code: ALAC	December 20
December 14	229A1990	Service of Sanitary Napkin Disposal Bins—Ministry of Education—12 months initially with two successive options to extend—Service Code: ABAA	January 10
Nov 30	620A1990	For Sale 1989 Mitsubishi Triton Utility (MRD A758), 1988 Ford Falcon Panel Van (MRD 2796), 1988 Ford	-
N. aa		Falcon Panel Van 4.1 (MRD 2702) & 1988 Ford Falcon Panel Van (MRD 2134) for the Main Roads Department—Welshpool	December 20
Nov 30	621A1990	1986 Toyota Hilux Utility LN65R (6QI 118) for the Department of Agriculture—Kununurra	December 20
Nov 30	622A1990	1987 Ford Falcon Sedan XF (6QL 889) & 1985 Toyota Landcruiser 4x4 Personnel Carrier (6QH 844) for the Dept of Conservation and Land Management—Mundaring	December 20
Nov 30	623A1990	1989 Ford Falcon Station Wagon (6QU 262) for the Dept of Conservation and Land Management—Mundaring	December 20
Nov 30	624A1990	1987 Mitsubishi Pajero 4x4 7 Seater Station Wagon (6QP 354), 1989 Mitsubishi Triton 4x2 Utility (6QW 110), 1986 Toyota Landcruiser 4x4 Diesel Tray Back (6QJ 195), 1987 Nissan MQ Patrol 4x4 Tray Back (6QJ 546), 1987 Toyota Hilux 4x4 Xtra Cab Utility (6QN 931) & 1985 Nissan 4x2 Diesel Tray Back Utility (6QG 103) for the Dept of Conservation and Land Management—Mundaring	December 20
Nov 30	625A1990	1976 John Deere 4x2 Tractor (6QY 585) for the Dept of Conservation and Land Management—Mundaring	December 20
Nov 30	626A1990	1986 Toyota Landcruiser Tray Back HJ75 (6QJ 088) and 1986 Toyota Landcruiser HJ75RP (6QJ 083) for the Dept of Agriculture—Derby	December 20
Nov 30	627A1990	1988 Nissan Navara King Cab Utility (MRD A391), 1989 Ford Falcon Panel Van (MRD A673) & 1989 Ford Falcon Panel Van (MRD B021) for the Main Roads Dept—Welshpool	December 20
December 7	628A1990	1980 Chamberlain Tractor MK4 (MRD 4631)—Recall for the Main Roads Department—Welshpool	January 10
December 7	629A1990	1980 Mercedes Benz Prime Mover (MRD 5303) for the Main Roads Department—Welshpool	January 10
December 7	630A1990	1973 McDonald Steel Wheel Roller (MRD 0738) & 1982 John Deere Grader (MRD 5954) for the Main Roads Department—Welshpool	January 10
December 14	632A1990	Six (6) Tonnes (approximately) of Scrapped Aluminium Plates for the Department of State Services, State Print—Wembley	January 10
December 14	633A1990	1979 McDonald 400 Series Johnson Suction Sweeper (MRD 4460) for the Main Roads Department—Welshpool	January 10
December 14	635A1990	1982 Leyland Flat Top Truck with Tico 2.5 Tonne Crane (MRD 6694 and MRD 3935) for the Main Roads Department—Welshpool	January 10
December 14	636A1990	1978 Fiat Rubber Tyred Tractor Four Wheel Drive (MRD 3198) for the Main Roads Department—Welshpool	January 10
December 14	637A1990	Three (3) only Secondhand 3 Point Linkage Mounted Fibreglass Tanks for the Department of Conservation and Land Management—Nannup.	January 10

GOVERNMENT GAZETTE, WA

STATE TENDER BOARD OF WESTERN AUSTRALIA—continued

For Sale—continued

Date of Advertising		For Sale	Date of Closing
December 14	638A1990	Three (3) only Secondhand Stihl 024 Chainsaws for the Department of Conservation and Land Management—Nannup	January 10

Tenders, addressed to the Chairman, State Tender Board, 815 Hay Street, Perth 6000 will be received for the abovementioned tenders until 10.00 am on the date of closing.

Tenders must be properly endorsed on envelopes otherwise they are liable to rejection. No tender necessarily accepted.

L. W. GRAHAM, Chairman, State Tender Board.

ZT302

	Accepted Ten	eders	
Schedule No.	Particulars	Contractor	Rate
	Supply and D	elivery	
218A1990	Supply and Delivery of Major Household Appliances both Gas and Electric to Homeswest for a One (1) Year Period (With an Option to Extend for a Further One Year) Group Class No 4520		Details on Request
565A1990	Supply and Delivery of One (1) Bus to Westrail Group Class No. 2310	Wentworth Motors (1977) Pty Ltd	\$197 000.00
	Purchase and R	emoval	
612A1990	One (1) Only Secondhand Mercedes Benz Prime Mover (MRD 4174) (Re-call)—Welshpool		\$6 660.00
613A1990	Surplus Unisys Mainframe Equipment	Hitechnology Metal Recy- clers	\$1 400.00
614A1990	One (1) Only Secondhand Napier Land Conditioner LC260 Mower (MRD 6711)—Carnarvon		\$610.00

ZT401

WATER AUTHORITY OF WESTERN AUSTRALIA

Tenders

Tenders are invited for the projects listed below and will be accepted up to 2.30 pm on the closing date specified.

Tender documents are available from the Supply Services Branch, Level 2, Entry 4, John Tonkin Water Centre, 629 Newcastle Street, Leederville, WA 6007.

Tender documents must be completed in full, sealed in the envelope provided and placed in the Tender Box located at the above Leederville address.

The lowest or any tender may not necessarily be accepted.

Closing Date	Contract No.
1990	
18 December	AM 900219 (
18 December	AP 902054 S
18 December	AP 902055 S
18 December	AP 902057 S
18 December 1991	
29 January	AM 900623 (
29	AM 900623 (

ZT402

WATER AUTHORITY OF WESTERN AUSTRALIA-continued

Accepted Tenders

Contract	Particulars	Contractor	Price
AM 901049	Supply of 450mm nominal diameter centrifugally cast glass fibre reinforced plastics composite pressure pipes, complete with necessary couplings and/or rings for Homestead Road Pumping Station Rising Main	Hardie Iplex Pipeline Systems	Schedule of Rates
AV 903321	Supply of one (1) 15000 kg G.V.M. Tipping Tray Truck in accordance with specification 90VZ8	Prestige Toyota	Schedule of Rates

W. COX, Managing Director.

PUBLIC NOTICES

ZZ201

TRUSTEES ACT 1962 NOTICE TO CREDITORS AND CLAIMANTS

Creditors and other persons having claims (to which section 63 of the Trustees Act relates) in respect of the Estates of the undermentioned deceased persons are required to send particulars of their claims to me on or before the 14th day of January 1991, after which date I may convey or distribute the assets, having regard only to the claims of which I then have notice.

Appleby, Lillian Coral, formerly of 103 Abbett Street, Scarborough, late of 336 Hawtin Road, Forrestfield, died 26/7/90.

Atkins, Desmond Reuben, late of Lemnos Hospital, 227 Stubbs Terrace, Shenton Park, died 19/11/90.

Autio, Stella May Florence, late of Unit 7/12 Cargill Street, Victoria Park, died 16/11/90.

Baldwin, Sheila, late of Seaforth Gardens, 2452 Albany Highway, Gosnells, died 4/10/90.

Baldwin, Margaret Ellen, late of St Georges Nursing Home, Pinaster Street, Mount Lawley, died 2/10/90.

Bradshaw, Dorothy Edith, late of Air Force Memorial, Bull Creek Road, Bull Creek, died 26/11/90. Brockwell, Fiona Maree, late of Maya East Road, Maya, died 22/4/90.

Chapman, Lawrence Herbert, also known as Chapman, Laurence Herbert, late of 39 Manning Street, Mosman Park, died 1/11/90.

Creagh, Florence Lucy, formerly of 240 Ninth Avenue, Inglewood, late of Thomas Scott Village, 63 Ypres Road, Kelmscott, died 15/11/90.

Frost, Edna Mary, late of 359 Bussell Highway, Busselton, died 25/11/90.

Gibb, Margaret, late of Nazareth House, Larmenier Hostel, Collick Road, Hilton, died 19/10/90.

Grant, Robert Gordon, late of Cabrini Nursing Home, 111 Guildford Road, Maylands, died 24/11/90.

Hay, Ellen Edith, late of 130 Acton Avenue, Rivervale, died 15/11/90.

King, Vera, late of 14 Gold Street, South Fremantle, died 15/10/90. Kucera, Charles, late of Unit 11/4 Bulwer Street, Perth, died 6/11/90. Palgrave, Joyce Norma, late of 27 Flinders Street, Yokine, died 16/9/90.

Pullella, Maria Concetta, formerly of Unit 25, 73/87 Leake Street, Bayswater, late of 59 Hawkesbury Drive, Willetton, died 5/11/90.

Pyke, Roderick, late of 33 Hutton Street, Collie, died 9/11/90.

Rosam, Noel Hamilton, late of 7 Chester Street, Subiaco, died 15/11/90.

Ryan, Ethel Kate, late of Leighton Nursing Home, 40 Florence Street, West Perth, died 18/11/90. Short, Carl, late of Moline House, Jeanes Road, Karrinyup, died 20/11/90. Symmons, Wilfrid Cecil, late of 171 Harborne Street, Wembley, died 9/10/90.

Ulrich, John Alfred Waldemar, late of 159 Manning Road, Manning, died 11/11/90.

Zuvela, Raymond Mark, late of Unit 4/4 Woodman Street, Cook Point, died 20/9/90.

Dated this 10th day of December 1990.

J. A. MACK, Deputy Public Trustee,

Public Trust Office, 565 Hay Street, Perth 6000.

ZZ202

TRUSTEES ACT 1962

NOTICE TO CREDITORS AND CLAIMANTS

Creditors and other persons having claims (to which section 63 of the Trustees Act 1962, relates) in respect of the Estates of the undermentioned deceased persons, are required by Perpetual Trustees W.A. Ltd. of 89 St. George's Terrace, Perth, to send particulars of their claims to the Company, by the undermentioned date, after which date the said Company may convey or distribute the assets, having regard only to the claims of which the Company then has notice.

Claims for the following expire one month after the date of publication hereof.

Bray, Frank Clifton, late of 22 Graeme Street, Kalgoorlie, Retired Business Proprietor, died 14/10/90.

Gibbney, William Taylor, late of 54 Essex Street, Wembley, Retired School Teacher, died 30/10/90. Hornel, Jessie Muriel, late of 91 Empire Avenue, City Beach, Married Woman, died 9/11/90.

McCullough, Sexton Herbert, late of 20 Birdwood Avenue, Como, Retired Security Officer, died 31/10/90.

Shugg, Thomas Leslie, 14 Douglas Street, Carnarvon, Retired Baker, 14/11/90.

Whyte, Jean Inglis, 99 Trafalgar Road, Lesmurdie, Widow, died 20/11/90.

Dated this 12th day of December, 1990.

J. KMIECIK, Manager Trusts and Estates Administration.

ZZ401

COMPANIES (W.A.) CODE

Notice of Voluntary Liquidation—Section 392 (2) ASI HOLDINGS PTY LTD (In Liquidation)

At a General Meeting of the abovenamed company, duly convened and held at 252 Stirling Street Perth on the 6th of December 1990 the following Special Resolution was passed—

"That the company be wound up as a Members Voluntary Liquidation and that the assets of the company may be distributed in whole or in part to the members in specie should the liquidators so desire".

Dated this 6th day of December 1990.

C. J. TIMMS, Timms & Timms, 252 Stirling Street, Perth 6000.

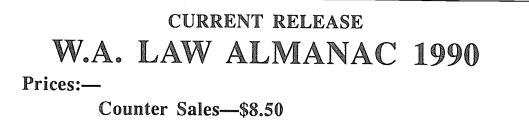
ZZ402

PARTNERSHIP ACT

Notice of Dissolution of Partnership

Colin Nelson Custom Motorcycle Spraypainting


Nola Miriam Nelson of 60 Mirrabooka Avenue, Koondoola in the State of Western Australia hereby gives notice that the partnership subsisting between her and Colin Frederick Nelson carrying on the business of Motorcycle Repairs and Painting under the firm name of Colin Nelson Custom Motorcycle Spraypainting is and was dissolved as from the 8th day of December 1989. The firm will be carried on from that date under the same name from 16 Ruse Street, Osborne Park in the said State by Colin Frederick Nelson.



Mailed plus postage on 300 grams

GOVERNMENT GAZETTE, WA [14 I

[14 December 1990



CURRENT RELEASE W.A. LAW ALMANAC 1990

Prices:-

Counter Sales—\$8.50 Mailed plus postage on 300 grams

BREAK THE SILENCE

REPORT OF THE TASK FORCE ON DOMESTIC VIOLENCE.

TO THE W.A. GOVERNMENT JAN. 1986

COUNTER SALES—\$10.20 MAILED PLUS POSTAGE ON 2 KG



Department of State Services 22 STATION STREET WEMBLEY 6014 WESTERN AUSTRALIA TELEPHONE 383 8811 FAX 382 1079


AVAILABLE FOR SALE ...

LIST OF REGISTERED LICENCE HOLDERS, WA —GOVERNMENT GAZETTE (SPECIAL) No. 7

Credit Providers—Employment Agents—Finance Brokers—Land Valuers—Motor Vehicle Dealers—Car Market Operators—Motor Vehicle Sales Persons—Motor Vehicle Yard Managers—Real Estate & Business Agents—Business Agents— Real Estate Developers—Real Estate & Business Sales Representatives— Settlement Agents

> THIS COMPREHENSIVE LISTING IS AVAILABLE AT \$7.00 PLUS \$3.20 POSTAGE (LOCAL) FROM

PUBLICATION SALES BRANCH 22 STATION ST, WEMBLEY 6014 PHONE 383 8854 or 383 8855 DEPARTMENT OF STATE SERVICES INFORMATION CENTRE GROUND FLOOR SUPPLY HOUSE 815 HAY ST, PERTH 6000 PHONE 327 0716 or 327 0727



Page

CONTENTS

REGULATIONS, BY-LAWS, RULES, DETERMINATIONS, ORDERS

Construction Industry Portable Paid Long Service Leave Amendment Regulations	40
(No. 3) 1990	
(No. 3) 1990	
Fisheries Act_Notice No. 46h	40
Fisheries Act—West Coast Rock Lobster Limited Entry Fishery Amendment Notice	
Fremantle Port Authority (Alteration of Boundaries) Notice (No. 2) 1990	77
Fremantle Port Authority (Alteration of Boundaries) Notice (No. 3) 1990	78
Great Southern Development Authority (Appointment of Members) Instrument 1990	41
Justices (Community Corrections Centres) Amendment Regulations 1990	-8
Public Service Amendment Regulations 1990	9-9
Retail Trading Hours Order (No. 12) 1990	-3
Retail Trading Hours Order (No. 12) 1990	31
Retail Trading Hours Order (No. 13) 1990	
Retail Trading Hours Exemption Order (No. 14) 1990	
Retail Trading Hours Exemption Order (10, 13) 1000	
Retail Frading Hours Exemption Order (No. 20) 1000	
LOAD I FAILE CODE AMENUMENT REEMANDING (NO. 4) 1000	
Sheen Lice Francation find Amendment regulations 1000	20
Soil and Land Conservation Act—Port Kennedy Land Conservation District (Appointment of	າດ
	25
Soil and Land Conservation Act—Soil and Land Conservation (Burakin-Bunketch Soil	. c
Concompation District) Amendment (Order 1990)	J-0
Soil and Land Conservation Act—Soil and Land Conservation (Tambellup Land Conservation District First Soil and Conservation (Tambellup Land Conservation (Tambellup Land Conservation 6125)	
Instrict mericial for the contributed of the contribution of the c)-4
Soil and Land Conservation Act—Soil and Land Conservation (West Ballidu Land Conserva-	. 0
LION EDISTRICT UTGER 1990	
Travel Agents Amendment Regulations (No. 3) 1990	
Workers Compensation Board Amendment Rules 1990	0 2

GENERAL CONTENTS

	Page
Agriculture	6123-9
Conservation and Land Management	6130
Consumer Affairs	6130-7
Corrective Services	6137-8
Crown Law	6138-9
Education	6139
Fire Brigades	6139
Fisheries	6139-41
Great Southern Development	6141
Health	6141
Industrial Relations	6142
Land Administration—	
General Information	6147-55
Orders in Council	6142-7
Local Government	6155-60
Main Roads	6161-6
Main Roads	6167
Marine and Harbours	6167-9
Occupational Health, Safety and Welfare	6170
Planning and Urban Development	6170-6
Planning and Orban Development	6176-7
Police	6177-8
Port Authonoides	6178
Proclamations	6121-3
	0121 0
Public Notices— Companies	6187
Deceased Persons Estates	6186-7
Deceased Persons Estates	6187
Partnerships	6178-9
Public Service	6179
Racing and Gaming State Taxation	6180
	0100
Tenders-	6182
Building Management Authority	6182-3
Main Roads Department	6183-5
Tender Board	6185-6
Water Authority	6180
Transport	6181
Water Authority	6182
Workers Compensation	0102

A78651/12/90-1350