

# Government

O F

## WESTERN AUSTRALIA.

[Published by Authority.]

No. 49.]

## PERTH: THURSDAY, OCTOBER 15.

[1891.

No. 4745.-C.S.O.

Western Australia, to wit.

ALEX. C. ONSLOW.

(L.S.)

By His Excellency ALEXANDER CAMPBELL ONSLOW, Administrator of the Government in and over the Colony of Western Australia and its Dependencies, &c., &c.

HEREAS under the provisions of "The Constitution Act, 1889," it is made lawful for the Governor of Western Australia for the time being to fix the place and time for holding the first and every other Session of the Legislative Council and Legislative Assembly: Now THEREFORE I, ALEXANDER CAMPBELL ÖNSLOW, being Administrator as aforesaid, in exercise of the powers so in me vested as aforesaid and of all other powers me enabling in that behalf, do by this my Proclamation announce and proclaim that THE SECOND SESSION OF THE LEGISLATIVE COUNCIL AND THE LEGISLATIVE Assembly, to be holden under the provisions of the said Act, shall be holden, for the despatch of business, on Monday, the seventh day of Decem-BER NEXT, at the hour of three of the clock, p.m.: the session of the Legislative Council to be holden in the Legislative Council Chambers, in St. George's Terrace, in the CITY OF PERTH, in the said Colony; and the session of the Legislative Assembly to be holden in the Legislative Assembly Chambers, in Howick Street, in the CITY OF PERTH, in the said Colony; and the Members of the Legislative Council and the Members of the Legislative Assembly are hereby required to give their attendance at the said time and places accordingly.

Given under my hand and the Public Seal of the said Colony, at Perth, this 24th day of September, One thousand eight hundred and ninety-one.

> By His Excellency's Command, GEORGE SHENTON, Colonial Secretary.

GOD SAVE THE QUEEN !!!!

No. 4762.-C.S.O.

Bank Holiday.

## <sup>195</sup>/<sub>91</sub> PROCLAMATION

Bazette

Mestern Australia, to wit. ALEX. C. ONSLOW

(L.S.)

By His Excellency ALEXANDER CAMPBELL ONSLOW, Administrator of the Government in and over the Colony of Western Australia and its Dependencies, &c., &c.

IN pursuance of the provisions contained in the fifth section of "The Bank Holidays Act, 1884," I, ALEXANDER CAMPBELL ONSLOW, Administrator of the Government of the said Colony, with the advice of the Executive Council, do by this my Proclamation appoint

Wednesday, the 21st October, instant,

a special day to be observed as a Bank Holiday throughout the Colony.

Given at Perth, under my hand and the Public Seal of the said Colony, this 14th day of October, 1891.

> By His Excellency's Command, GEORGE SHENTON,

Colonial Secretary.

GOD SAVE THE QUEEN!!!

No. 4763.—C.S.O.

Bank Holiday.

## 1975 PROCLAMATION

Western Australia, to wit. ALEX. C. ONSLOW.

(L.S.)

 By His Excellency ALEXANDER.
 CAMPBELL ONSLOW, Administrator of the Government in and over the Colony of Western Australia and its Dependencies, &c., &c.

IN pursuance of the provisions contained in the fifth section of "The Bank Holidays Act, 1884," I, ALEXANDER CAMPBELL ONSLOW, Administrator of the Government of the said Colony, with the advice of the Executive Council, do by this my Proclamation appoint

Thursday, the 22nd October, instant,

a special day to be observed as a Bank Holiday in the Town of York.

Given at Perth, under my hand and the Public Seal of the said Colony, this 14th day of October, 1891.

By His Excellency's Command,

GEORGE SHENTON,

Colonial Secretary.

GOD SAVE THE QUEEN!!!

No. 4760.—C.S.O.  $\frac{1220}{910}$ 

Colonial Secretary's Office, Perth, 12th October, 1891.

IS Excellency the Administrator directs it to be notified that the Queen's Exequatur, empowering J. W. BATEMAN to act as German Consul for Western Australia, to reside at Fremantle, has received Her Majesty's signature.

> GEORGE SHENTON, Colonial Secretary.

No. 4761.--C.S.O.

Colonial Secretary's Office, Perth, 12th October, 1891.

III IS Excellency the Administrator has been pleased to approve of the appointments of the following persons to witness Contracts made with Aboriginal Natives, in the Murray District:—

> Police Constable Lee. George Paterson. Samuel D. Buckley.

> > GEORGE SHENTON, Colonial Secretary.

No. 4764.—C.S.O.  $\frac{1513}{913}$ 

Colonial Secretary's Office, Perth, 14th October, 1891.

HYMUS to be District Registrar of Births, Deaths, and Marriages for the Murray District, vice Mrs. Sutcliffe, resigned.

> GEORGE SHENTON, Colonial Secretary.

No. 4765.-C.S.O.

 $1\frac{904}{91}$ 

Colonial Secretary's Office, Perth, 14th October, 1891.

HIS Excellency the Administrator in Executive Council has been pleased to appoint CARTNEY WOOD, Lance-Corporal of Police, to be Clerk to Magistrates, Clerk of Local Court, at Dongara, and Landing Waiter at Port Irwin.

> GEORGE SHENTON, Colonial Secretary.

No. 4766.—C.S.O.

Colonial Secretary's Office, Perth, 14th October, 1891.

THE Government Offices throughout the Colony will be closed on Wednesday, the 21st October, the Anniversary of the Proclamation of Responsible Government.

> GEORGE SHENTON, Colonial Secretary.

Crown Lands' Office, Perth, 12th October, 1891.

II S Excellency the Administrator directs it to be notified that he has received a Return of the Election of the following gentleman to serve on the undermentioned Roads Board during the current year :--

ROEBOURNE ROADS BOARD.

Mr. HENRY OSBORN, vice Mr. R. J. Wilson, resigned.

W. E. MARMION, Commissioner of Crown Lands.

> Crown Lands' Office, Perth, 10th October, 1891.

IS Excellency the Administrator in Executive Council has been pleased, on the recom-mendation of the Perth Roads Board, to approve of the following deviation in the road from Perth to Wanneroo, viz.:-That portion from the North boundary of Location K to the Western boundary of Location 132 is closed, and the following line of road substituted therefor: the West side being a line starting from a spot situate 51 chains 98 links West, from the South-West corner of Swan Location I, and extending 9 degrees 46 minutes, 28 chains 20 links, 350 degrees 1 minute, 69 chains 86 links, 42 minutes, 11 chains 57 links, along the East boundary of Swan Location 741; then 356 degrees 8 minutes, 50 chains, 355 degrees 22 minutes, 13 chains 3 links, 360 degrees 36 minutes, 20 chains 2 links, 355 degrees 34 minutes, 58 chains 58 links, to the North-East corner of Perthshire Location 114, and the South-East corner of Perthshire Location 103, and along its Eastern boundary 336 degrees 57 minutes, 154 chains 28 links, to the Southern corner of Perthshire Location 102, and along its South-East boundary 21 degrees 47 minutes, 62 chains 92 links, to its Eastern corner; then 239 degrees 52 minutes, 73 chains 68 links, 331 degrees 59 minutes, 84 chains 42 links, through the North-East corner of Swan Location 839; then 332 degrees 53 minutes, 136 chains 37 links, to the Eastern boundary of Swan Location 132, and North 5 minutes East, 7 chains 77 links, to its North-East corner.

> W. E. MARMION, Commissioner of Crown Lands.

> > Crown Lands' Office, Perth, 7th September, 1891.

**HIS** Excellency the Governor in Executive Council has been pleased to direct that on and after the 1st November next, the following portions of the Sharks Bay Pearling Grounds shall be closed until further notice :—

No. 1.—All that portion of Denham Sound lying between the shore of Dirk Hartog Island and a line drawn from Quoin Bluff to a headland lying South by West half South from Cape Bellefin.

No. 2.—All that portion of Useless Inlet and Freyeinet Reach which lies inshore of a line extending Northwards from Cape Bellefin to the edge of the Three-fathom Bank on the 26th parallel South latitude, and along it East to a point about  $1\frac{1}{2}$  miles North-North-East from Cape Heirisson, and thence about South-South-East half South in direction of Lefevre Island to a spot  $1\frac{1}{2}$  miles East from a headland lying about 5 miles North-Westerly from said island, and thence West to that headland.

No. 3.- All that portion of Denham Sound lying inshore of a line extending West from Cape Lesueur 2 miles, then South-South-Easterly to a spot 2 miles West from Lagoon Point, and then East to said Point.

No. 4.—All that portion of Hopeless Reach, Sharks Bay, lying between the shores of Faure Island, Peron Peninsula, and lines drawn from the North-Eastern shore of Faure Island to Cape Peron, and from the South end of Faure Island to the end of the Cliffs about 1½ miles South from Dubaut Point.

W. E. MARMION, Commissioner of Crown Lands.

Colonial Secretary's Office,

Perth, 12th October, 1891.

IS Excellency the Administrator directs the publication, for general information, of the following Circular Despatch and Imperial Act 54 and 55 Vict., cap. 31, intituled "Mail Ships Act, 1891."

GEORGE SHENTON,

Colonial Secretary.

#### CIRCULAR.

SIR,

No. 4759.-C.S.O.

1947

Downing Street, 12th August, 1891.

With reference to my Circular Despatch of the 9th of May last, I have the honor to transmit to you, for publication in the Colony under your Government, a copy of the Imperial Act 54 and 55 Vict., cap. 31, "to enable Her Majesty in Council to carry into effect Conventions which may be made with "Foreign Countries respecting Ships engaged in Postal Service."

The Officer Administering

the Government of Western Australia.

54 & 55 VICT., CHAPTER 31.

An Act to enable Her Majesty in Council to carry into effect Conventions which may be made with Foreign Countries respecting Ships engaged A.D. 1891. in Postal Service.

[21st July, 1891.]

B E it enacted by the Queen's most Excellent Majesty, by and with the advice and consent of the Lords Spiritual and Temporal and Commons in the of the Lords Spiritual and Temporal, and Commons, in this present Parliament assembled, and by the authority of the same, as follows :--

1.-(1.) Where Her Majesty the Queen has made a Convention with a Foreign State respecting the postal service between such Foreign State and the United Kingdom, or respect-Act by Order in ing the privileges of mail ships, that is to say, ships engaged in any postal service of such Council. Foreign State or of any part of Her Majesty's dominions, it shall be lawful for Her Majesty in Council to Order that this Act shall, and this Act shall accordingly, subject to any con-ditions, exceptions, and qualifications contained in the Order, apply, during the continuance of the Order, as regards such Convention and Foreign State, and the postal service and mail ships described in the Convention; and where by virtue of any such Order this Act or any section thereof applies as regards any Convention, Foreign State, postal service, or mail ship, the same is in this Act referred to as a Convention, Foreign State, postal service, or mail ship to which this Act or section applies.

(2.) The Order shall recite or embody the terms of the Convention, and may be varied or revoked by Order in Council, but shall not continue in force for any longer period than the Convention.

(3.) Every Order in Council under this Act shall be laid before both Houses of Parliament forthwith after it is made, or, if Parliament be not then sitting, after the then next meeting of Parliament, and shall also be notified in the London Gazette and published under the authority of Her Majesty's Stationery Office.

2.-(1.) Where this section applies to a Convention with a Foreign State, the master of 2.—(1.) Where this section applies to a Convention with a Foreign State, the matter of Conveyance of a British mail ship to which this section applies when carrying mails to or from any port of letters by crew the Foreign State, and the master of a mail ship of the Foreign State to which this section or passengers of applies when carrying mails to or from any port of the United Kingdom, shall not, nor shall bidden. appress when carrying mains to or from any port of the United Kingdom, shall hot, hot shall any person on board the ship, whether a passenger or belonging to the ship or any other person, convey in the ship for delivery to another person in the Foreign State or United Kingdom, as the case may be, any letter, other than the letters contained in mail bags entrusted to the master by a postal officer of the United Kingdom or of any Foreign State, or than the despatches sent by the Government either of the United Kingdom or of any Foreign State.

(2.) If a person on board such ship acts in contravention of this section, or refuses or fails on demand to give up to a postal officer, or, if such person is not the master, to the master, any letter so conveyed by him, he shall be liable, on summary conviction, to a fine not exceeding five pounds.

(8.) It shall be the duty of the master of the ship to secure the observance of this section by all persons on board the ship, and to inform the proper authorities at the port at which the ship arrives of any breach of this section by any of those persons, and if he wilfully fails to perform that duty he shall be liable to a fine not exceeding five pounds.

(4.) Provided that a person shall not be liable under this section to a fine for any offence for which he has been punished by the law of the Foreign State.

(5.) Nothing in this section shall apply to any letters which if sent from the United Kingdom would be exempted from the exclusive privilege of the Postmaster General under the Act of the session of the seventh year of King William the Fourth and the first of Her 7 Will. IV. present Majesty, chapter thirty-three, initialed "An Act for the management of the Post & 1 Vict., c. 33. Office."

I have, &c.,

KNUTSFORD.

3.-(1.) Where the owner of any ships, British or foreign, applies to the High Court in England, and

- (a.) produces a certificate of a Secretary of State that such owner is subsidised for the execution of any postal service within the meaning of a Convention with a Foreign State to which this Act applies, by reason of receiving from the Foreign State, or from the Government of the United Kingdom or of a British possession, a bonâ fide subsidy for the postal service mentioned in the certificate, and
- (b.) produces sufficient evidence of the nature of the said service and the number of and the prescribed particulars respecting the ships engaged therein, and
- (c.) gives notice of the application to the Board of Trade,

the High Court, after hearing the owner, and the Board of Trade if they wish to be heard, shall fix the nature and amount of the security which the owner ought to place under the control of the court for the purposes of this Act as respects the ships engaged in that postal service, and fix the maximum number and tonnage of the ships to which the security is to apply.

- (2.) The security shall be the bond of the owner guaranteed either-
  - (a.) by the personal security of a surety, accompanied by an adequate real security given by the surety; or,
  - (b.) by the payment or transfer into court of cash, or of securities of the Government of the United Kingdom.

(3.) If the owner gives such security to the satisfaction of the High Court, then so long as the security is maintained and is sufficient to the satisfaction of the Court, and the number and tonnage of the ships for the time being actually engaged in carrying mails for the postal service in respect of which the security is given does not exceed the number and tonnage of the ships to which the security applies, the ships actually engaged in carrying mails for the said service shall be deemed to be exempted mail ships, and be entitled to the exemptions and privileges given by this Act to exempted mail ships; and the Board of Trade shall give the prescribed notices for informing the arresting authorities that the ships actually engaged in carrying the mails for the said postal service are exempted mail ships.

(4.) Notice of every application respecting any security given in pursuance of this section shall be given to the Board of Trade.

(5.) If at any time it appears to the Board of Trade that a security given as respects ships engaged in any postal service is from any cause (whether pending claims, variation of the conditions of the service, or otherwise) insufficient, the Board of Trade shall apply to the High Court, and that Court, if satisfied of such insufficiency, shall require the security to be made sufficient to the satisfaction of the Court within a reasonable time, and direct that in default the ships engaged in the postal service shall cease to be exempted mail ships, and that the Board of Trade shall give the prescribed notices for informing the arresting authorities of such cesser.

(6.) The amount and nature of the security may be varied and the whole security may be withdrawn, and the income of the security may be disposed of, by order of the High Court from time to time on such application either of the shipowners, or of the Board of Trade, or of any person appearing to be interested, and in such manner, and after such notice, and upon such terms and conditions as may be prescribed by rules of court, or, so far as the rules do not extend, as the Court may think just.

(7.) Provided that before the security is actually withdrawn, the High Court shall be satisfied-

- (a.) that the prescribed notice of the order for withdrawal has been given to the arresting authorities; and
- (b.) that there is no pending claim for the purposes of which the security may be required;

and upon the prescribed notice of the order for withdrawal being given to an arresting authority, the ships shall, as respects that authority, cease, after the date specified in the notice, to be exempted ships.

(8.) Rules of court may be made for carrying this section into effect, and in particular for regulating the nature, amount, and value of the security to be given, and the mode of giving security, and of giving notices to the arresting authorities, and for providing for the evidence of the exemption of ships under this section, and for the information to be given from time to time to the High Court respecting the ships to which the security applies, and for the jurisdiction of the High Court under this Act being exercised in chambers.

Arrest and exships.

4.-(1.) Where this section applies to a convention with a foreign state, and an ecution of pro-ecution of pro-ecution of pro-exempted mail ship to which this section applies is in a port in the United Kingdom, no exempted mail person shall be arrested without warrant on board such ship, and before any process civil or exempted mail ship to which this section applies is in a port in the United Kingdom, no

762

criminal authorising the arrest of any person who is on board such ship is executed against that person the following provisions of this section shall be observed; that is to say,

- (a.) written notice of the intention to arrest a person who is, or is suspected to be, on board the ship, stating the hour at which, if necessary, the ship will be searched, shall, if it is a ship of a Foreign State and there is at the port a consulate of that State, be left at the consulate, addressed to the consular officer;
- (b.) it shall be the duty of the master upon demand, if the said person is on board his ship, to enable the proper officer to arrest him;
- (c.) if the officer is unable to arrest the said person he may, but if it is a foreign ship only after the expiration of such time after notice was left at the consulate as is specified in the convention, search the ship for such person, and if he is found may arrest him.

(2.) The ship may be delayed for the purposes of this section for the time specified in the Convention, but not for any longer time.

(3.) If the master of a ship refuses to permit a search of the ship in accordance with this section, any officer of Customs may detain the ship, and such master shall be liable to a fine of five hundred pounds.

(4) This section shall apply to the arrest of the master in like manner as in the case of any other person.

5.—(1.) An exempted mail ship to which this section applies shall not, subject as in this Act mentioned, be liable to be arrested or detained by any arresting authority either for the purpose of founding jurisdiction in any Court of Admiralty, or of enforcing the payment of any damages, fine, debt, or other claim or sum, or enforcing any forfeiture, whether arising from the misconduct of the master or any of the crew or otherwise, but every court of the United Kingdom by the process of which the ship could have been under the circumstances arrested or detained shall have the same jurisdiction as if the ship had been so arrested or detained, and any legal proceeding in relation to any such matter as aforesaid may be com-menced by such service in the United Kingdom of any writ or process as may be prescribed by rules of court, and the High Court, on application, shall, in accordance with rules of court, cause the security to be applied in discharge of any such damages, fine, debt, claim, sum, or forfeiture.

(2.) Provided that nothing in this section shall render invalid the arrest or detention of a ship before the prescribed notice has been given to the arresting authority, but such authority, on proof that the ship is an exempted mail ship, shall release the ship. Where the Commissioners of Customs in pursuance of any Act or as a condition of waiving any forfeiture, require a deposit to be made by any exempted mail ship to which this section applies, the amount of such deposit shall, on notice from the Commissioners of Customs, and without any further proceeding, be set apart out of the security as money belonging to the said Commissioners, and shall be paid and applied as they direct, and any rules of court relating to such notice, payment, or application shall be made with the consent of the Treasury.

6.-(1.) Where the convention with a Foreign State provides that any provisions of the convention similar to those contained in this Act shall in any cases apply to a public ship of a Foreign State when employed as a mail ship, it shall be lawful for Her Majesty the Queen to agree that the like provisions shall apply to a public ship of Her Majesty in the like cases when employed as a mail ship, and to give effect to such agreement.

(2.) An Order in Council applying this Act as regards a Convention with a Foreign State may, if it seems to Her Majesty in Council to be consistent with the Convention so to do, apply this Act as regards a public ship of that Foreign State when employed as a mail ship in the cases authorised by the Convention, and this Act shall apply accordingly, as if such ship were an exempted mail ship belonging to a private owner, and any person may be arrested on board such ship accordingly.

7.—(1.) Every fine under this Act, if exceeding fifty pounds, may be recovered by action in the High Court in England or Ireland or in the Court of Session in Scotland, and the court in which it is recovered may reduce the amount of such fine, and a fine under this Act not exceeding fifty pounds may be recovered on summary conviction, provided that every offence for which a fine exceeding fifty pounds can be imposed under this Act may be prose-cuted on summary conviction, but the fine imposed on such conviction shall not exceed fifty pounds.

(2.) In the case of a summary conviction, any person who thinks himself aggrieved by such conviction may appeal to quarter sessions. In Scotland such person may appeal in  $^{33 \& 39}_{c, 62}$ ,  $^{30 Vict.}_{c, 62}$ . manner provided by the Summary Prosecutions Appeals (Scotland) Act, 1875.

(3.) Service of any summons or other matter in any legal proceeding under this Act shall be good service if made by leaving the summons for the person to be served on board the ship to which he belongs with the person being or appearing to be master of the ship.

(4.) If a fine under this Act imposed on the master of a ship is not paid, and cannot be recovered out of any security given in pursuance of this Act, the Court may, in addition to any other power for enforcing payment of the fine, direct the amount to be levied by distress or poinding and sale of the ship, her tackle, furniture, or apparel. An officer of Customs in

Exemption from seizure of exempted mail ship.

Application of Act to public ships.

Legal

detaining a ship or releasing a ship after detention in pursuance of this Act shall act upon such requisition or authority and under such regulations as the Commissioners of Customs may make with the consent of the Treasury.

Application of Act to British Possessions. 8.—(1.) An Order in Council may for the purpose of a Convention with a Foreign State apply this Act, subject to any exceptions or modifications not inconsistent with the provisions of this Act, to any British Possession, and this Act when so applied shall, subject to those exceptions and modifications, and subject as hereinafter mentioned, have effect as if it were re-enacted with the substitution of such British Possession for the United Kingdom;

Provided that before it is applied to any British Possession named in the schedule to this Act the Government of such possession shall have adhered to the Convention.

(2.) Where this Act applies to a British possession, it shall not be necessary for the owner of any mail ship to give security in any court in that possession, and the provisions of this Act with respect to the jurisdiction of any court of the United Kingdom, other than any jurisdiction relating to the application of the security, shall apply as if a court in the British Possession were substituted for a court of the United Kingdom.

(3.) It shall be lawful for Her Majesty in Council to make rules for carrying into effect, as respects British Possessions, the provisions of this Act with respect to the security given by mail ships, and in particular with respect to the commencement of a legal proceeding by service of a writ or process in the Possession, and to the notices to be given to arresting authorities in the Possession, and the evidence to be receivable by such authorities of the security having been given or withdrawn, and the application of the security in discharge of any damages, fine, debt, claim, sum, or forfeiture, where the same are or is recovered or payable either in the British Possession, or under proceedings pending concurrently in that British Possession and in any other British Possession or the United Kingdom.

(4.) If by any law made either before or after the passing of this Act by the Legislature of any British Possession provision is made for carrying into effect within such Possession any convention to which this Act applies, Her Majesty in Council may suspend the operation within such Possession of this Act or of any part thereof so far as it relates to such convention, and so long as such law continues in force there, or direct that such law or any part thereof shall have effect in such British Possession with or without modifications and alterations as if it were part of this Act.

9.—In this Act—

The expression "mail bag" means a mail of letters, or a box, or parcel, or any other envelope in which post letters within the meaning of the Acts relating to the Post Office, are conveyed;

The expression "subsidy" includes a payment for the performance of a contract;

The expression "master of a ship" includes any person in charge of a ship, whether commander, mate, or any other person;

The expression "ship of a Foreign State" means a ship entitled to sail under the flag of a Foreign State;

The expression "arresting authority" means any court, authority, or officer having power to arrest or detain a ship, or to arrest a person on board a ship, or to order such arrest or detention, or to order the execution of any process, civil or criminal, for the arrest of a person on board any ship;

The expression "postal officer" means any person employed in the business of the Post Office of the United Kingdom or a British Possession or Foreign State, as the case may be, whether employed by the Postmaster General, or the chief of the Post Office of the British Possession, or the chief of the Post Office of the Foreign State, or by any person under him, or on behalf of any such Post Office.

Short title.

Definitions.

#### SCHEDULE.

BRITISH POSSESSIONS TO WHICH ACT IS APPLICABLE ONLY UPON THE GOVERNMENT ADHERING TO CONVENTION.

> British India. Dominion of Canada. Newfoundland. New South Wales. Victoria. South Australia.

10.—This Act may be cited as the Mail Ships Act, 1891.

Western Australia. Queensland. Tasmania. New Zealand. Cape of Good Hope. Natal. No. 4758.—C.S.O.

Colonial Secretary's Office, Perth, 12th October, 1891.

THE following Hydrographic particulars, supplied by Commander Moore, of H.M.S. "Penguin," are

published for the information of Mariners.

GEORGE SHENTON, Colonial Secretary.

#### HYDROGRAPHIC REMARKS.

H.M.S. "Penguin," 1891.

THE following hydrographic information affects Chart No. 1047, VIII., 90, Cape Ford to Buccaneer Archipelago:---

(Bearings given are Magnetic. Soundings reduced to Low-water Spring Tide.)

GEOGRAPHICAL POSITIONS OF SALIENT POINTS AROUND CAPE BOUGAINVILLE.

Name of Place.	Exact Description of Locality fixed.	Geographical Positions.								
		Latitude.	Longitude.							
Jones Island	Beacon of Tanks on the West Coast	13° 45′ 29″ S.	126° 21′ 17″ E.							
Troughton Island	A spot 450 yds. South of the North point ) of the Island	13° 45′ 01″ S.	126° 08' 46" E.							
Eclipse Hill	Summit	13° 56′ 30″ S.	126° 17′ 03″ E.							
Cape Bougainville	{ Highest part of the flat-topped hill over } the Cape }	13° 53′ 54″ S.	126° 05′ 26″ E.							
Hat Point	Summit of the hat-shaped hill	13° 55′ 38″ S.	126° 00′ 41″ E.							
Long Reef	Sand Islet	13° 50′ 58″ S.	125° 48′ 30″ E.							
Cassini Island	Beacon on S.E. point	$13^{\circ} 57' 07'' S.$	125° 38′ 45″ E.							
Low Rocks	Highest point	14° 03′ 50″ S.	125° 52′ 32″ E.							
Pascal Island	Summit	14° 04′ 04″ S.	125° 39′ 08″ E.							
Condillac Island	{ Conspicuous bush Eastern edge of table- } { topped summit }	$14^{\circ}$ 06' 22" S.	125° 33′ 26″ E.							
Baudin Island	Summit	14° 07′ 45″ S.	125° 36′ 21″ E.							
Cape Voltaire	Sharp Peak	14° 17′ 25″ S.	125° 35′ 56″ E.							
Bird Islet (the North islet of ) Montesquieu Group	Summit	14° 05′ 07″ S.	125° 42′ 50″ E.							
Oyster Rock (the N.E. islet of Montesquieu Group }	Summit	14° 04′ 20″ S.	125° 46′ 20″ E.							

The rock marked awash in latitude 14° 00′ 30″ S., longitude 125° 35′ 00″ E. does not exist.

The following dangers have been found in the track of ships bound from Roebuck Bay or Derby to Wyndham or Port Darwin around Cape Bougainville:—

#### OUTER ROUTE.

Oliver Rock is a coral head with 9 feet of water over it and 25 fathoms close around, in latitude 13° 58′ 29″ S., longitude 125° 33′ 23″ E. From it the South extreme of Cassini Island bears N. 80° E., distant 4.3 miles. The water has never been seen to break over it. H.M.S. "Penguin" passed over this rock without discovering any sign of shoal water.

**Bassett-Smith Shoal** is about one mile in diameter, and has a general depth of 5 to 6 fathoms with 50 fathoms around. The shallowest part, which is near the Western edge of the shoal, has 20 feet of water over it. It is in latitude  $13^{\circ} 17' 56''$  S., longitude  $125^{\circ} 44' 54''$  E. The water over this shoal has never been seen to break, and there is nothing in the appearance of the sea to indicate danger.

Penguin Shoal reported last year in latitude  $13^{\circ}$  07' S., longitude  $125^{\circ}$  59' E., has 6 fathoms over it on the shallowest part.

Warn Rock is a small coral head with 6 fathoms over it, situated at the Northern edge of the Holothuria banks, in latitude  $13^{\circ}$  09' 18" S., longitude  $126^{\circ}$  06' 00" E.

#### INNER ROUTE.

Lee Rock.—In the fairway of the smooth-water channel between the Montesquieu Islets and Long Reef, a coral pinnacle has been found which has 3 feet of water over it, and 10 to 17 fathoms close around. It is in latitude 14° 03′ 30″ S., longitude 125° 46′ 28″ E. From it Oyster Rock bears S. 9° W., distant 8 cables; Pascal Island summit S. 83° W., distant 7.2 miles; Low Rocks, highest part S. 89° E., distant 5.9 miles; Bird Islet, S. 63° W., distant 4 miles. When over the rock, the summit of Baudin Island shows just to the right of Bird Islet, which latter is in line with the next islet to the W.S.W. of it. There is a ship channel 1.8 miles broad between Lee Rock and Long Reef. H.M.S. "Penguin" has passed twice within a few feet of this rock, sounding rapidly, and seen nothing to indicate danger.

Tancred Shoal is a coral bank, 7 cables in diameter, in latitude  $14^{\circ}$  05' 11'' S., longitude  $125^{\circ}$  54' 15'' E. The general depth over it is 3 to 7 fathoms, with 16 to 22 fathoms around. From the Western part of the bank, where there is 18 feet of water, the highest part of Low Rocks bears N. 56° W., distant 2 miles.

Fury Rock.—The extensive reef of rocks, marked in the existing published chart North of Gibson Point and also North of Hat Point, does not exist; but there is a rock awash at high water, from which the island North of Gibson Point bears East, distant 1.2 miles. From this rock, a reef dry at low water extends to the North-West for a distance of 4 cables, and North of this again there is foul ground, one patch of 5 fathoms being situated 1.2 miles N.  $\frac{1}{2}$  E. from Fury Rock.

**Bougainville Reef** is a coral patch off Cape Bougainville about 300 yards in diameter, in latitude 13° 52′ 04″ S., longitude 126° 04′ 12″ E., with 4 feet of water over it. From it the conspicuous hill upon Hat Point bears S.  $42^{\circ}$  W., distance 4.9 miles, and the South Point of Troughton Island bears N.  $34^{\circ}$  E., distant 8.1 miles. It has never been seen to break. There is a large reef to the East of it.

Bishop Rocks are a small group of coral heads in latitude 13° 44' 18" S., longitude 126° 06' 50" E., which show 2 feet above low water springs. From these rocks the North extreme of Troughton Island bears S. 75° E., distant 2.1 miles, and the reef North of Troughton is distant 7 cables.

Guichen Reef.—No reef exists in the position assigned to this danger on the published chart; but there is a large detached coral reef, the nearest part of which is 1.3 miles North-West of Troughton Island. It dries at half-tide. Probably it was upon this reef that the "Guichen" struck. Vessels passing through the channel North of Troughton should not approach the island nearer than 3 miles.

A Coral Bank with 2 fathoms over it has been found N.  $50^{\circ}$  W., distant 6.9 miles from the North Point of Troughton Island; separated by a deep channel from the South Point of the East Holothuria Reef; and in the fairway of vessels making for the passage North of Troughton Island from the North end of Long Reef. It is in latitude  $13^{\circ} 40' \ 00''$  S., longitude  $126^{\circ} 03' \ 45'' \text{ E}$ .

Branch Banks consist of 2 coral shoals with 6 and 7 fathoms over them, situated N.N.E. of Troughton Island, in the fairway of vessels making a course out from the passage North of Troughton Island. From the nearest 6 fathoms the North Point of the Island bears S. 18° W., distant 8.1 miles; and is in latitude 13° 37' 10" S., longitude 126° 11' 50" E. Soundings of 6 fathoms were obtained for a distance of one mile East of this position.

**Caution.**—The water around Cape Bougainville for a radius of 50 miles is thickly impregnated with lime, apparently washed off the decaying portions of the coral reefs, which are exposed for many hours at spring tides. Great caution is required in navigating, as there is nothing in the appearance of the sea which indicates danger when approaching the shoals and rocks. The water is usually smooth, the lead gives no warning; and the tidal streams run at times with a velocity of 2 to 3 knots an hour. The accidental manner in which some of the above dangers have been discovered points to the probability that, owing to the thickness of the water, others have escaped detection, notwithstanding a careful examination extending over ten months.

H.M.S. "Penguin," Baudin Island, 8th September, 1891. W. U. MOORE, Commander.

#### HYDROGRAPHIC INFORMATION.

H.M.S. "PENGUIN," 1891.

The area of magnetic disturbance near Cossack has been again examined. It exhibits the characteristics of red magnetism, as if there was a congestion or concentration of the magnetic elements due to the Southern Hemisphere. It seems appropriate, therefore, to call it a "magnetic shoal," and to treat it graphically as if it were an elevation of the bottom of the sea or area of "shoal water," the "soundings" being the deflections of the compass needle.

Worked out thus it was found that the magnetic shoal developed the following features :----

An area 4 miles long, North-East and South-West, by 2 miles broad, with a depth of 8 to 9 fathoms at low-water spring-tide; bottom quartz sand, over which compasses are deflected more than one degree.

Within the above,—An area 3 miles long North-East and South-West by half-a-mile to  $1\frac{1}{2}$  miles broad, over which compasses are disturbed half-a-point or more.

Within the above,---

- (1.) A line of maximum Easterly repulsion about  $2\frac{1}{4}$  miles long, over which the North-seeking end of the needle is violently repelled to the East—in several places as much as  $40^{\circ}$ ; in one place  $56^{\circ}$ .
- (2.) A line of maximum Westerly repulsion about  $2\frac{1}{4}$  miles long, over which the North-seeking end of the needle is repelled to the West to the extent of about one-half the Easterly repulsion.
- (3.) Between these two lines—which lie one to three cables apart—a line of no repulsion  $2\frac{1}{4}$  miles long, over which the magnetic needle points to the true North, and where the directive force is very small. This is called the "Axis," or "Line of vanished repulsion."
- (4.) A point on this line, about one mile from the South-West end of the magnetic shoal, where the "intensity," or "total force," is greatest, which is called the "Focus."

The axis, or line of vanished repulsion, is inclined to the true meridian, at an angle of  $56^{\circ}$ , in the neighborhood of the Focus. This angle coincides with the angle of maximum Easterly repulsion.

A vessel passing, in a straight line, across the magnetic shoal, at the Focus, on a North-Westerly course, would find the North-seeking end of the needle behave in the following manner:—When about one mile from the Focus, a slight disturbance would be observed, the North-seeking end of the needle being repelled to the East; but this disturbance would not amount to more than half-a-point until she had run to within two and a-half cables of the Focus. The needle would then be more and more repelled until 300 feet from the Focus, when it would be deflected as much as 56° from the true North. It would then quickly resume its correct position, and over the Focus, the needle would "be repelled to the West; and at 200 feet from it would be deflected as much as 26°. It would now begin to return again to its proper position, and at three cables from the Focus, on the North-West side, would not deviate

from the normal more than half-a-point. At one mile from the Focus all signs of disturbance would disappear.

Crossing the shoal rectangularly elsewhere than at the Focus, similar but less powerful repulsion would be observed. The distance between the largest East and the largest West repulsion would be greater.

In a wooden ship, or composite vessel, such as the "Penguin," the compasses would act as usual after leaving the shoal; and it is believed that no induction would take place in iron vessels. At present there is no evidence that any danger accrues to navigation except that a vessel steering by compass across the shoal would be set out of her course, more or less, according as to whether she cut across it at the narrowest part or obliquely.

The Focus is in latitude  $20^{\circ} 32' 35''$  S., longitude  $117^{\circ} 13' 2''$  E. From it Bezout Island summit bears S. 78° 49' W., distant 2.17 miles.

The greatest range in deflection of the compass needle was  $82^{\circ}$ , after applying the deviation for the apparent position of the ship's head. The actual traverse of the Penguin's compass card was  $86^{\circ}$ .

The greatest inclination or dip of the needle found on this occasion was  $81^{\circ} 10'$ .

The greatest intensity or total force was 18.808 (British units), or nearly double the intensity which, in this locality, is due to the earth considered as a magnet—*i.e.*, the force of magnetic attraction is such as to draw a weight of one grain 18.808 feet, in one second, in opposition to the force of gravity. This is the greatest known intensity generated by an invisible cause. The largest recorded intensity in the world, due to the earth considered as a magnet, is 15.2 (B.U.), in the neighborhood of the South Magnetic Pole.

The statement made to the Royal Society by Captain E. Creak, R.N., F.R.S., Superintendent of Admiralty Compasses, that, in cases of local magnetic disturbance in the Southern Hemisphere, the Northseeking end of the magnetic needle is repelled from the disturbing cause, is fully borne out by this investigation.

It is requested that the precise positions of all places where local magnetic disturbance is observed be forwarded to the Hydrographer of the Admiralty.

> W. U. MOORE, Commander.

"Penguin," Roebuck Bay, 17th September, 1891.

## HYDROGRAPHIC INFORMATION,

Affecting Chart No. 1047, VIII., 90.

#### CAPE FORD TO BUCCANEER ARCHIPELAGO.

#### (Bearings given are Magnetic. Depths given are reduced to Low-water Spring Tide.)

Ingram Reef.—Owing to information received from Captain Henry Lee, of the Adelaide Steamship Company's vessel "Rob Roy," who discovered it, a reef has been fixed by the officers of the "Penguin," which is in the track of ships bound from Roebuck Bay or Derby to Wyndham or Port Darwin. It is one mile long North-West and South-East, and 3 cables broad, with a depth of 28 to 30 fathoms close around. The shallowest part, which is a coral patch at the North-West end of the reef, is awash at lowwater spring tide, and is 3 cables long by one cable broad. The centre of this patch is in latitude 14° 7' 32" S. longitude 125° 16' 0" E. From it the flat-topped summit of Condillac bears N. 84° E., distant 17 miles, and the highest bushes to the right of the centre of the top of the West Montalivet Island bear S. 11° W., distant 11 miles.

As a rule, the sea does not break upon this reef except near low water. The "Penguin" has passed within a mile of this reef on two occasions when engaged in special search for new dangers; and though the weather was favorable, nothing was seen to indicate her proximity to shallow water. The water is thick with lime washings from the reefs. The lead gives no warning.

Albert Reef, marked on the existing published chart West of the West Montalivet Island, appears to be detached from the island; but vessels should not attempt to pass between. The North-West part of this reef is dry at low-water spring tide. The outer edge is in latitude 14° 15′ 30″ S., longitude 125° 9′ 45″ E. From it the highest bushes to the right of the centre of the summit of West Montalivet Island bear S. 52° E., distant  $4\frac{1}{2}$  miles; and the North breaker of the Rob Roy Reefs bears S. 59° W., distant  $19\frac{1}{2}$  miles.

Rob Roy Reefs, marked on the existing published chart to the North of a group of five islands, are dry in parts at low-water spring tide. The Western breakers of these reefs are in longitude 124° 50′ 35″ E. The Northern breaker is in latitude 14° 24′ 45″ S., longitude 124° 52′ 0″ E. About half-amile South-East of this Northern breaker, there is a sand cay which is awash at half-tide. The Northern breaker is 4 or 5 miles to the North-West of the nearest Maret Islands.

Adele Island is 4 miles to the West and 1 mile to the North of the position assigned to it on the existing published chart.

H.M.S. "Penguin," Roebuck Bay, 18th September, 1891. W. U. MOORE, Commander.

#### PERTH-BUNBURY RAILWAY.

#### PINJARRAH CONTRACT.

Construction complete with Permanent Way and Stations (including the providing of all Materials except the Rails and Fastenings for the Permanent Way), Length about 52 miles.

ENDERS will be received at this Office up to noon on Monday, the 16th November, 1891, for the Pinjarrah Contract of the Perth-Bunbury Railway.

They are to be addressed to The Hon. The Director of Public Works, and marked outside, "Tender—Pinjarrah Contract."

Plans and specifications may be seen at this Office after end of September instant, and a limited number of same may also thereafter be obtained on payment of Five pounds per set.

The lowest or any tender will not necessarily be accepted.

(By order of The Hon. The Director of Public Works),

Public Works Office, Perth, Western Australia, 7th September, 1891.

A further length of about 60 miles of same Railway will probably be advertised for tender about end of December next. Tenders to be in about six weeks later.

TENDERS will be received at this Office up to noon on Tuesday, 20th October, 1891, for 358 chains (more or less) of wire and split post Fencing and slip-panels on York-Yilgarn Road.

They are to be addressed to the Honorable the Director of Public Works, and marked outside "Tender for Fencing, York-Yilgarn Road."

Specification and conditions, &c., may be seen at this Office, and at the Court House, York.

The lowest or any tender will not necessarily be accepted.

(By order of The Honorable The Director of Public Works),

C. Y. O'CONNOR, Engineer-in-Chief.

Public Works Office, Perth, 29th September, 1891.

Public Works Office, Perth, W. A., 6th October, 1891.

#### Albany.

#### INFANT SCHOOL ROOM.

Addition to Government School in Stirling Terrace.

TENDERS will be received at this Office up to noon on Tuesday, 20th October, for the above work.

They are to be addressed to The Hon. The Director of Public Works, and marked outside, "Tender—Addition to School, Albany."

Plans and specification may be seen at this Office and at the Office of the Government Resident, Albany.

The lowest or any tender not necessarily accepted. (By order of The Hon. The Director of Public Works),

> GEORGE T. POOLE, for Engineer-in-Chief.

#### Northam.

Re-roofing Post and Telegraph Offices and Quarters.

TENDERS will be received at this Office up to noon on Tuesday, 20th October, for the above work.

They are to be addressed to the Hon. the Director of Public Works, and marked outside, "Tender— Re-roofing Post Office, Northam."

Plans and specifications may be seen at this Office and at the Court House, Northam.

The lowest or any tender not necessarily accepted. (By order of The Hon. the Director of Public Works),

Public Works Office, Perth, W.A., 6th October, 1891. GEORGE T. POOLE, for Engineer-in-Chief.

#### Albany.

#### Erection of Latrine on Jetty.

**TENDERS** will be received at this Office up to noon on Tuesday, 20th October instant, for the above work.

They are to be addressed to the Hon. the Director of Public Works, and marked outside, "Tender— Latrine on Jetty, Albany."

Plans and specification may be seen at this Office and at the Office of the Government Resident, Albany.

The lowest or any tender not necessarily accepted.

(By order of The Hon. The Director of Public Works),

Public Works Office, Perth, W.A., 6th October, 1891. GEORGE T. POOLE, for Engineer-in-Chief.

## Appointment.

#### (Under Act 35th Vict., No. 3.)

IS Honor the Chief Justice has been pleased to appoint ALFRED WILLIAM HALL, of 2 Gresham Buildings, Basinghall Street, in the City of London, England, Solicitor, a Commissioner to administer Oaths, and to take and receive Affidavits, Declarations, &c., within the City and County of London, to be used in the Supreme Court of Western Australia; also to take acknowledgments of Deeds executed by Married Women within the City and County of London aforesaid.

> F. A. MOSELEY, Registrar.

Supreme Court Office, Perth, 7th October, 1891.

## Educational.

Central Board of Education, Perth, 10th October, 1891.

UNDER the provisions of Section 15 of "The Elementary Education Act, 1871," the Central Board has been pleased to appoint Mr. HERBERT GULL as a member of the Swan District Board of Education, vice Mr. Sydney Chester, resigned.

> O. P. STABLES, Secretary Central Board of Education.

## Tenders for Annual Contracts for the Year 1892.

No. 4747.-C.S.O.

Colonial Secretary's Office, Perth, 28th September, 1891.

TENDERS FOR COLONIAL SERVICE (endorsed "Tender for..... as the case may be) will be received at this Office until noon of WEDNESDAY, the 11th NOVEMBER, 1891, from persons willing to contract for the performance of the following Services during the year 1892:-

#### 1.-GENERAL SUPPLIES

Of the following articles at the undermentioned Stations; to be delivered in such quantities and at such times as may be required :-

At Perth, Fremantle, Albany, Bunbury, York, Newcastle, Geraldton, Guildford, Busselton, Williams, Rottnest Island :

Fresh Meat, @ per lb.

Salt Beef, @ per lb.

20 per cent. Flour @ per lb., and at per ton of 2000lbs.

Fine Flour, @ per lb.

Bread made from 20 per cent. Flour, @ per lb.

Ditto from fine Flour, @ per 1b.

Tea, Sago, Blue, Soda, Candles, Sugar, Oatmeal, Linseed Meal, Starch, Potatoes, Rice, Soap, Tobacco, Salt, Bran, Coffee, Coffee ground, Hops, Arrowroot, Butter, Pepper, Mustard, Cheese, Vegetables, and Raisins, at per fb.; Cotton wick, Kerosene wick, @ per doz., §in., lin., 1½in.

Sheeting Calico, @ per yard.

Separate Samples of all but Meat and Vegetables must accompany tenders for each service.

Gin, Brandy; Wine, Port, Sherry, or Colonial; English or Colonial Porter (Bottled), Vinegar, Lime Juice; Colza, Paraffine, and 150° test Kerosene Oil, @ per gallon.

Pipes, @ per dozen.

Eggs, @ per dozen.

Leeches, @ per dozen.

Coir for beds, @ per cwt.

Milk, @ per gallon.

- Firewood for Rottnest to be Banksia wood, in billets of 9 inches diameter and three feet in length.
- Firewood @ per cord of 128ft., or Coal @ per ton, for Breaksea Island, King George's Sound, delivered on the Island.
- Firewood for Fremantle to be @ per cord of 128ft., delivered at the Gaol and Asylum.

The whole of the supply to be of unexceptional quality, and subject to approval or rejection by officers or persons duly deputed by the Government.

The Flour to be warranted to keep good for six months after delivery.

Fresh meat to be delivered daily, when the Government or its representative may consider it practicable, and in proportion of three days' supply of Mutton to four days' supply of Beef per week, or alternate days of each. When Beef is issued, fore and hind quarters, or portions thereof, are to be delivered alternately; six inches at least to be cut off the hough and neck bones. Mutton to be exclusive of heads, necks, shanks below the knee, and hough joints.

The ordinary ration of Vegetables to consist of 11b of Potatoes; but when demanded by the Government, and in season, the following equivalents must be supplied twice a week: Pumpkins, 21bs.; or Turnips, Carrots, or Cabbage, 141b.; or Onions, 41b., for every pound of Potatoes.

All supplies must be delivered in good and sound packages; Flour sacks will be returned to the Contractors; other packages will be retained free of charge.

Tender to be endorsed "Tender for General Supplies for 1892."

#### 2.-WATER TRANSPORT

Between the undermentioned places during the year 1892:

Fremantle and Rottnest, and vice versâ Perth and Rottnest, and vice versâ Albany and Breaksea, and vice versâ ) at \$\$ trip  $\int$  and per ton.

Tender to be endorsed "Tender for Transport."

#### 3.-TRUCKING.

To undertake the Trucking on the undermentioned Jetties during the year 1892, in accordance with the undermentioned terms and conditions. Any necessary explanation will be afforded by the Collector of Customs, Fremantle, the Government Residents Albany and Geraldton, and the Resident Magistrate at Busselton :-

> Albany, Busselton. Dongara.

Tender to be endorsed "Tender for Trucking at ......" (as the case may be).

Conditions of the Work to be performed, and Rates to be charged by Contractor for Trucking.

1. The Contractor to perform all the trucking to and from the shore end of the Jettics, and to find labor for loading and discharging the trucks. Trucks will be found by the Government, and kept in repair except when damaged through carelessness. 2. The Contractor to be responsible for all loss or damage during transit, and in loading or discharging goods

from the trucks.

3. The Contractor to place and stow all goods as directed by the Customs Officer in charge of the sea and shore end of the Jetty.

4. All the trucking to be charged per ton and be com-puted in accordance with the scale published in the Government Gazette of the 8th November, 1881.

5. When the trucking is ordered by the Principal Officer of Customs after the usual hours, during holidays, and on Sundays, the work must be performed by the Contractor.

6. Preference to be given to bonded goods so that none of such goods remain on the Jetties after 3 p.m. on all days except Saturdays, when they must be removed by noon. 7. The Contractor and his servants to be amenable to

 The Contractor and his servants to be amenable to the existing Jetty Regulations.
 The Contractor not to be compelled to load trucks with goods placed more than three yards from the rails, nor to place goods discharged from trucks more than three yards from the rails; if a further distance is required, a special arrangement may be made with the owner of the goods.

9. For performing the above services the Contractor will be permitted to charge one shilling and sixpence per ton, as per scale published in the *Government Gazette* of the 8th November, 1881, on all goods trucked to and from the sea and shore end of Jetties.

sea and shore end of Jetties. 10. For goods trucked after hours, on holidays (on per-mission being obtained for so doing from the Principal Officer of Customs or Officers in charge of Jetties) the Con-tractor will not be allowed to charge more than 2s. 6d. per ton, but he will be permitted to make special arrangements with parties requiring his services.

11. A bond of £300 for Albany, and £100 for all other jetties, with two sureties in similar amounts, will be required for the due performance of the Contract, and the Contract to terminate at any time on the Government giving one month's notice.

12.When a Jetty needs repair such as to interfere with the traffic, the trucking must be done in a way most advantageous under the circumstances, and no remission of

rent will be made. 13. The Principal Officer of Customs to have the right The Principal Officer of Customs to have the right to settle all disputes between truckers and owners of goods, and to fix and determine charges for trucking such goods on which dispute may hereafter arise, whether fixed or not by any previous scale for calculating tonnage.
 14. The Principal Officer of Customs' decision in all such matters to be final, so far as they do not interfere with the laws existing in the Colony.
 15. That any tender accepted for the service during 1892 will not commence until these conditions are signed by the tenderer and his sureties.

by the tenderer and his sureties.

Tenders for Annual Contracts for the year 1892 .- Continued.

#### 4.—BURIAL OF PAUPERS.

To undertake the Burial of Paupers at Perth, York, Bunbury, Albany, Newcastle, Vasse, Guildford, Fremantle, Champion Bay, Roebourne, and Northam, during the year 1892. Tenders must state the price for the burial of an adult or child, respectively.

Tenders for Perth to state the price of any extra coffins that may be required.

Contractors to find pall and everything necessary for properly conducting the funeral.

Tender to be endorsed "Tender for Burial of Paupers."

#### 5.-BOOTS AND SHOES.

To contract for the performance of the following service during the year 1892 :---

To supply boots and shoes for inmates of Gaols, Poor Houses, and Lunatic Asylum, and any other branches of the service that may require them, to be delivered in such quantities and at such times as may be required, at Perth, Fremantle, Albany, Bunbury, York, Newcastle, Geraldton, Guildford, Busselton, Williams, Roebourne, Rottnest Island.

Tender to be endorsed "Tender for supply of Boots and Shoes."

The Government does not bind itself to accept the lowest or any tender for any of the abovenamed services, and reserves to itself the right of accepting a portion of a tender.

The supplies to be delivered at such places and times as may be required by the Government or person deputed by it.

The Contractors will be liable for any expense which may be incurred by the Government in consequence of the non-performance of their contracts.

Payments to be made monthly, and for general supplies for the quantities actually consumed in the month.

No transfer of any Contract will be permitted, without the previous consent of the Government.

Each Tender must bear the bonû fide signatures of two responsible and approved sureties, who will be required to be bound for the due performance of the Contract, under a penalty of about one-fourth of the estimated sum to be paid under each contract. Parties are requested to be careful in drawing up their Tenders, which should be in strict conformity with this Notice.

Forms of Tender may be had on application to the various Resident Magistrates, and at the Public Offices, Perth; and no tender will be entertained unless rendered on the prescribed form.

GEORGE SHENTON, Colonial Secretary.

# Tenders for Annual Contracts for the Year 1892.

No. 4748.-C.S.O.

A

Colonial Secretary's Office, Perth, 28th September, 1891.

TENDERS FOR POLICE SERVICE (endorsed "Tender for.....," as the case may be) will be received at the Office of the Commissioner of Police until noon of FRIDAY, the 27th NOVEMBER, 1891, from persons willing to contract for the performance of the following Services during the year 1892:—

		1.—SHOEING	POLICE	HORSES	
At th	e undermentioned Polic	e Stations, during the g	7ear 1892 :—		
•	Albany Bunbury Bridgetown Beverley Busselton Broome	Carnarvon Derby Dongara Esperance Bay Geraldton Gingin	Greenough Jarrahdale Katanning Kojonup Northampton	Northam Newcastle Onslow Perth Pinjarrah	Victoria Plains Williams River York Southern Cross Roebourne

Tenders to state the rate per set, and for removes.

Police Horses to be shod to the satisfaction of the Officer in charge of the District.

Horses not in the Police Force, but the property of the Local Government, must be shod at the same rate as Police Horses.

Tenders to be endorsed "Tender for Shoeing Horses."

## 2.—BARLEY or OATS for POLICE HORSES for 1892.

To be supplied and delivered, as required, at the several Police Stations named, at per bushel of 50lbs.

				Prob	able quantity ired : bushels.
				regu	irea : busileis.
Albany					264
Albany Road,	36-mil	е			132
Jarrahdale					132
Bunbury		••••			264
Bridgetown					150
Broome					132
Beverley				• • •	200
Busselton	•••				132
Carnarvon					300
Champion Bay	v				200
Derby					300
Dongara	•••		•••		264
Esperance Bay	v				300
Fremantle				•••	300
Guildford					132
Gingin					132
Greenough				•••	132
Hamelin					132
Katanning					132
Kojonup					132
Lyons and Ga	scoyne	Junct	ion		200
Northampton				• • • •	132
Northam					200
Newcastle				•••	264
Onslow		•••		•••	132
Perth					1000
Pinjarrah					132
Rockingham					132
Victoria Plain					200
Williams Rive	er				132
Wyndham					200
York					330
Southern Cros					250
	ss				200

The Barley or Oats to be of first-rate quality, and delivered at the respective Stations at the Contractor's expense on or after the 1st January, 1892, in such quantities and at such times only at the above-named Stations as may be demanded in writing by the Officer in charge of such Stations, and to be subject to approval on delivery.

The Government does not bind itself to take from the Contractor the whole quantity tendered to be supplied, unless demanded in writing as above.

Tender to be endorsed "Tender for Barley or Oats for Police Horses."

#### 3.-HAY for POLICE HORSES for 1892.

Good Sown Wheat or Oat Hay, to be supplied and delivered at the several Police Stations named, at per ton of 2,240 lbs.

•			Probab requi	le quantity red : tons,
Albany			 	10
Jarrahdale			 	6
Bunbury			 	10
Bridgetown	•••		 	6
Beverley			 	9
Broome			 	$6^{*}$
Busselton			 	6
Carnarvon			 	$12^{*}$
Champion Bay	•••		 	9
Derby			 	$15^{*}$
Dongara			 	12
Esperance Bay			 	12
Fremantle	•••		 	12
Guildford		•••	 •••	9
Gingin			 	6
Greenough		•••	 	6
Hamelin			 	6
Katanning	•••	•••	 	6
Kojonup			 	6
Northampton			 	6
Northam			 	9
Newcastle			 	12
Onslow			 	$6^{*}$
Perth			 	60
Pinjarrah		•••	 	6
Rockingham			 	6
Victoria Plains			 	9
Williams River			 	6
Wyndham			 	$9^{*}$
York			 	15
Southern Cross			 	9*
Roebourne			 	$25^{*}$
	~~~		 	

\* Chaff pressed in bags.

The Hay to be of first-rate quality, and delivered at the respective Stations at the Contractor's expense on or after January 1st, 1892, in such quantities and at such times only at the above-named Stations as may be demanded in writing by the Officer in charge of such Stations, and to be subject to approval on delivery.

The Government does not bind itself to take from the Contractor the whole quantity tendered to be supplied, unless demanded in writing as above.

Tender to be endorsed "Tender for Hay for Police Horses."

4.—For the Supply of Bedding to the above Stations, and (with the exception of the Perth and Fremantle Stations) the removal of the Manure therefrom.

The Government does not bind itself to accept the lowest or any tender for any of the above-named services, and reserves to itself the right of accepting a portion of the tender.

The whole of the supplies to be of unexceptional quality, and subject to approval or rejection by officers or persons duly deputed by the Government.

The supplies to be delivered at such places and times as may be required by the Government or persons deputed by it.

No transfer of any Contract will be permitted, without the previous consent of the Government.

Each Tender must bear the bona fide signatures of two responsible and approved surveives, who will be required to be bound for the due performance of the Contract, under a penalty of about one-fourth of the estimated sum to be paid under each contract. Parties are requested to be careful in drawing up their Tenders, which should be in strict conformity with this Notice.

Forms of Tender may be had on application to the various Resident Magistrates, and at the Public Offices, Perth; and no tender will be entertained unless rendered on the prescribed form. It is not necessary to forward *duplicate* tenders; *one* tender form properly filled up and witnessed, both as regards the Contractor and his sureties, will suffice.

## GOVERNMENT GAZETTE.

Crown Lands' Office, Perth, 10th October, 1891.

III Excellency the Administrator in Executive Council has been pleased to set apart, as Public Reserves, the land described in the Schedule below, for the purposes herein set forth :---

#### RESERVES.

Recorded Number.		onter r.		Town or District, and Description of Boundaries.	Purpose for which made.
1891	100	0	0	Avon.—Bounded on the East and South by lines extending North 40 chains and West 25 chains, from a point situate 2 chains East and 15 chains South from the broad-arrow on a large white-gum tree marked broad-arrow over J, the said mark being situate 147 chains 88 links West and 78 chains 7 links South from the West corner of Avon Location 1208; the opposite boundaries being parallel and equal. All bearings being true.	Public utility.
1892	100	0	0	Avon.—Bounded on the East and West by lines extending South from the centre of the Hotham River, passing through points situate 10 chains East, and 10 chains West, respectively, from the centre of "Merwauga" Pool in the aforesaid river; on the North by the centre of the aforesaid river; and on the South by an East and West line of 20 chains, so situate as to include 100 acres. All bearings being true.	Public utility.

#### W. E. MARMION, Commissioner of Crown Lands.

## LAND SALES.

Crown Lands' Office, Perth, 14th October, 1891.

THE undermentioned Allotments of Land will be offered for Sale, at Public Auction, on the dates and at the places specified in the Schedule below; at 11 o'clock, a.m.

SCHEDULE.
-----------

Dates of	Sale.	Places of Sale	h.	Description	1 of Lots.	Numb	pers of I	Lots.	·	uanti		- Upset Prices.
									a.	r.	p.	
1891	L.											-
Nov.	4	Carnarvon		Carnarvon	Sub.	33			3	1	19	£6 per acre.
Do.	4	Roebourne		Cossack	Town	161			0	1	36	£30.
Do.	4	Busselton		Augusta	Sub.	135			1	0	0	Ŋ
Do.	4	Do	•••	Do,.	Do	136			1	0	0	£3 per acre.
Do.	4	Do		Do	Do	137			1	0	0	and her were.
Do.	4	Do		Do	Do	140			0	<b>3</b>	0	J
Do.	4	Pinjarrah		Pinjarrah	Do	21			7	<b>2</b>	23	£3 per acre.
Do.	5	Beverley		Beverley	Do	111			1	0	0	£30 each.
Do.	<b>5</b>	Do		Do	Do	112			1	0	0	
Do.	6	Perth		Clarence	Do	5			3	<b>2</b>	5	l)
Do.	6	Do		Do	Do	6			3	$\frac{2}{1}$	10	
Do.	6	Do		Do	Do	7			3	1	37	
Do.	6	Do		Do	Do	8			3	<b>2</b>	13	
Do.	6	Do		Do	Do	4	• • •		4	1	14	
Do.	6	Do		Do	Do	2			4	1	15	${}_{\text{\pounds3}}$ per acre.
Do.	6	Do		Do	Do	49	•••		4	1	7	per dere.
Do.	6	Do		Do	Do	51			4	0	15	
Do.	6	Do		Do	Do	14			- 3	<b>2</b>	22	
Do.	6	Do		Do	Do	16	•••		3	<b>2</b>	<b>22</b>	
Do.	6	Do		Do	Do	47	•••		4	1	33	
Do.	<b>6</b>	Do		Do	Do	55	•••		4	1	15	IJ
Do.	6	Do		Melville	Do	69			1	0	38	£50.
Do.	6	Do		Mahogany Cr		29			27	0	28	$\pounds 2$ per acre.
Dec.	<b>2</b>	Carnarvon		Carnarvon	Town	157			0	1	10	£30.
Do.	<b>2</b>	Do		[ Do	Sub.	78	•••		3	0	0	£6 per acre.
									ļ			1

W. E. MARMION, Commissioner of Crown Lands.

ndorm

#### General Post Office,

Perth, 10th October, 1891. THE undermentioned Telephone Regulations, which have been approved in Executive Council, are published for general information.

R. A. SHOLL,

e

Postmaster General and General Superintendent of Telegraphs.

## TELEPHONE REGULATIONS.

#### I.—TELEPHONE EXCHANGE.

1. Persons may become members of the Telephone Exchange, at Perth or Fremantle, on payment of the following annual subscriptions, viz. :---

COMMERCIAL SUBSCRIBERS, INCLUDING ALL PLACES OF BUSINESS, AND LEGAL PRACTITIONERS, &C.

	, ~~
Within half-a-mile radius of t	he
Telephone Exchange	10
One-mile radius	12
Every additional quarter of a m	ile 1

#### DOMESTIC SUBSCRIBERS, INCLUDING ALL PRIVATE HOUSES AT WHICH NO BUSINESS IS CARRIED ON (EXCEPTING THE MEDICAL).

£ Within half-a-mile radius of the Telephone Exchange ... 6 One-mile radius ... 8 Every additional quarter of a mile 1

2. Each Subscriber will be provided with one complete set of instruments connected by a special wire with the Telephone Exchange to which he subscribes. An extra charge will be made for extension bells, switches, and any additional instruments at rates to be fixed by the Postmaster General.

3. If a Subscriber wishes to connect a second office or residence with the Telephone Exchange, under the same Exchange number, he will have to pay (in addition to the ordinary subscription) a yearly rental for any extension of wire exceeding one mile, of 20s. for every quarter of a mile or fraction thereof of wire required for such additional connection, besides the annual charge for extra instruments, switches, &c. If, however, no additional wire is required, or if the total length of wire from the Exchange does not exceed one mile, then the Subscriber shall only be required to pay the workmen's time, or such other sum for effecting the connection as the Postmaster General may determine, besides the annual rental of additional instruments, &c.

4. Persons occupying offices in the same building can jointly subscribe to the Telephone Exchange under the same Exchange number, on paying, in addition to one ordinary subscription, £3 a year for each additional set of instruments fixed in the several offices of the said joint Subscribers, who will have to provide an attendant for their own local switchboard.

5. A Subscriber to the Perth or Fremantle Telephone Exchange will be able to communicate with any other Subscriber to the same or other Exchange, or with any person attending at the Telephone Offices.

6. The use of a wire between the Perth and Fremantle Exchanges must not, as a rule, exceed five minutes at any one time, and may be limited in the aggregate to one hour in any one day.

7. Subscribers will be liable for all damage to instruments, beyond ordinary wear and tear.

8. The Perth and Fremantle Telephone Exchanges will be open from 8 a.m. to 11 p.m. every day. 9. Should a Subscriber change his residence, or wish the instruments to be shifted, he will be required to pay the cost or such proportion of the cost of the work as the Postmaster General may determine. The subscription to be adjusted according to altered length of line.

10. All telephones, instruments, batteries, &c., are the exclusive property of the Postmaster General, and may be removed by him upon the determination of the contract, for which purpose he or his officers are to have free access to the premises of the Subscriber or lessee. The Postmaster General or any officer appointed by him is also to have free access for inspection purposes whenever required.

11. The first year's rent to be paid in advance, and all subsequent subscriptions to be paid half-yearly in advance.

12. Should any Subscriber or lessee be six months or more in arrears with his subscription or rent, and fail to pay the same on being required to do so, the Postmaster General shall have power to cancel the agreement, remove the name of the Subscriber from the list, and enter upon the premises for the purpose of removing all instruments, wires, &c., without prejudice to the right of the Postmaster General to claim the subscription and rent due.

#### II.—PRIVATE LINES.

13. Any person can be supplied with a private line on the following terms and conditions :—

#### If within a radial distance of twenty miles of Perth or Fremantle—

#### ANNUAL RENTAL.

	£	s.	d.	
Not exceeding a quarter of a				
mile	1	10	0	
Half-a-mile	<b>2</b>	10	0	
Three-quarters of a mile	3	15	0	
One mile	5	0	0	
Every additional quarter of a				
mile	1	0	0	

In any other part of the Colony beyond the twentymile radius, at rates to be fixed by the Postmaster General.

14. Instruments and batteries will be supplied and maintained in working order by the Post and Telegraph Department on payment of yearly rental, as under:—

- For a set comprising two telephone receivers, one transmitter, one call-bell and battery, £2 10s.; or outside the twenty-mile radius £3 per set, or such other sum as may be fixed by the Postmaster General.
- An extra charge will be made for Berthon-Ader, Berliner telephone sets, extension bells, switches, and any additional instruments, at rates to be fixed by the Postmaster General.

15. The lessee of any private line will not be allowed to permit the use of such line for any other than his own business. Any breach of this rule may involve the removal of the line and instruments, without prejudice to the right of the Postmaster General to claim the rent for the remainder of the term.

16. Should a lessee of a private line change his residence or office, he will be required to pay such proportion of the cost of altering the line, &c., as may be determined by the Postmaster General: the annual rental will be adjusted to altered length of line.

17. The lessee will be required to pay for all damage to instruments beyond ordinary wear and tear.

18. All telephones, instruments, batteries, &c., are the exclusive property of the Postmaster General, and may be removed by him upon the determination of the contract, for which purpose he or his officers are to have free access to the premises of the lessee. The Postmaster General, or any officer appointed by him, is also to have free access for inspection purposes whenever required.

19. The first year's rent to be paid in advance, and all subsequent rentals to be paid half-yearly in advance.

20. Should any lessee be six months or more in arrears with his rent, and fail to pay the same on being required to do so, the Postmaster General shall have power to cancel the agreement, and enter upon the premises for the purpose of removing all instruments, wires, &c., without prejudice to the right of the Postmaster General to claim the rent due.

21. Except where a shorter term is specially arranged for, the agreement to be for a period of one year; but the Postmaster General may, in special cases, determine the agreement before the one year has expired. A lessee can discontinue to rent the line at the end of the one year, and at any time thereafter, on giving three months' notice.

#### EXTRAS.

ANNUAL RENTALS.

Switch Boards, 10s. for each number.

*Bells*, for switch boards, 2in., 10s.; 2in. to 4in., 15s.; 4in. to 6in., 20s.

Annunciators, 5s. each.

*Extension Bells* (small), 5s.; (large), 7s. 6d. each. Alarm, with battery, 15s. to 30s. each (according to size and battery power).

Whispering Trumpets, 5s. each.

Berthon-Ader and Berliner Telephones,  $\pounds 3$  per set.

The above rates include up to fifty yards of wire; any in excess of that will have to be paid for.

R. A. SHOLL,

Postmaster General and General Superintendent of Telegraphs.

General Post Office, Perth, 23rd September, 1891.

#### NOTICE.

INTERCOLONIAL PARCEL POST.

General Post Office,

Perth, 13th October, 1891.

 $\mathbf{I}$  is hereby notified that the Parcel Post Rates on Intercolonial Parcels will, from the 1st instant, be as follows:—

For each parcel not exceeding 11b. ... 8d. For every additional lb. or fraction thereof... 6d.

> R. A. SHOLL, Postmaster General and General Superintendent of Telegraphs.

#### General Post Office, Perth, 16th September, 1891.

**DENDERS** (endorsed "Tender for [as the case may be] Mail") will be received at this Office until noon of Saturday, 21st November, 1891, for the conveyance of the undermentioned Mails, for one, two, or three years, viz. :—

- 1. Albany-Broome Hill.—From the Albany Post Office to the Post Office at Broome Hill, vid Woodburn, Tackalarup, Warrenup, Mongup, Glengarry, and Martinup, and vice versa, on horseback, once a fortnight.
- 2. Albany—Town Jetty and Mail Steamers.—For the conveyance of Mails, when required, in a steam launch, from the Albany Town Jetty to the steamers of the Peninsular & Oriental, and Orient Steam Navigation Companies, and from the said steamers to the said Town Jetty.

Full particulars as to this contract can be obtained upon application to the Postmaster, Albany.

- 3. Albany—Railway Station and Town Jetty.—For the conveyance of the Post Office Mails, letters and letter bags, as often as required, from the Post Office at Albany to the Railway Station, and from the Railway Station to the Albany Post Office. Also, for the conveyance of all mails from the Post Office to the Town Jetty, and vice versâ, as often as required, in a spring vehicle.
- 4. Balbarrup-Deeside.—From the Post Office at Balbarrup to Deeside, viâ Warren Road, by Thomas Giblett's and Walter Blechynden's, and vice versâ, on horseback, once a week.
- 5. Boyanup-Balbarrup.—From the Railway terminus at Boyanup to the Post Office at Bridgetown, vià Preston, Balingup, and Greenbushes, twice a week, and thence to Balbarrup, once a week, and vice versâ, in a spring vehicle.
- 6. Bridgetown-Jayes.—From the Post Office at Bridgetown to the Post Office at Jayes, and vice verså, once a week, on horseback.
- 6A. Dongara-Railway Station.—From the Dongara Post Office to the Railway Station and vice versâ, as often as required, in a spring vehicle.
- 7. Fremantle—Railway Station, Sea Jetties; and clearance of Letter Receivers.—Between the Fremantle Post Office, the Railway Station, and Sea Jetties, and vice versit; and for the clearance of Letter Receivers in Fremantle, as often as required, in a spring vehicle.
- 8. Guildford Upper Swan.—From the Post Office at Guildford to the Post Office at Upper Swan, and vice verså, once a week, in a spring vehicle.
- 9. Guildford—Railway Station.—From the Guildford Post Office to the Railway Station, and vice verså, as often as required, in a spring vehicle.
- 9A. Guildford-Chittering.—From the Post Office at Guildford to Chittering, and vice verså, visiting the various homesteads and letter boxes en route, for the purpose of receiving and delivering letters, once a fortnight, in a spring vehicle.
- 10. Geraldton-Walkaway.—From the Post Office to Geraldton to the Walkaway Railway Station, viâ Newmarricarra, Tibradden, Sand-springs, Ellendale, Minnanooka, Glengarry, and Greenough, once a week, on horseback.

- 11. Geraldton-Narra Tarra.—From the Geraldton Post Office to the Post Office at Narra Tarra, and vice verså, viå Messrs. Mills' and Morrissey's homesteads, once a week, on horseback.
- 12. Kojonup-Broome Hill.—From the Kojonup Post Office to the Post Office at Broome Hill, viâ Eticup, and vice versâ, once a week, in a spring vehicle.
- 12A. Kojonup-Yerriminup.--From the Post Office at Kojonup to Yerriminup, viå Balgarrup and Gordon, and vice verså, once a fortnight, on horseback.
- 13. Katanning M. Cronin's.—From the Katanning Post Office to the Post Office at M. Cronin's, calling at the various homesteads *en route*, and *vice versâ*, once a week, on horseback.
- 14. Newcastle Goomalling. From the Newcastle Post Office to Goomalling, viâ Culham, Bejording, and Mombekine, returning by main line of road to Newcastle, once a week, on horseback; the Mail Carrier visiting the various homesteads en route, for the purpose of delivering and receiving letters.
- 15. Newcastle-Railway Station. From the Newcastle Post Office to the Railway Station, and vice versa, as often as required, in a spring vehicle.
- 16. Pinjarrah Mandurah. From the Pinjarrah Post Office to the Post Office at Mandurah, and vice verså, once a week, in a spring vehicle.
- 17. Pilbarra-Nullagine. From the Pilbarra Post Office to the Post Office at Nullagine, viâ Messrs. Must & McKenzie's, Wagina, Messrs. Look's, the Western Shaw, Messrs. G. & J. Withnell's, and McKay Bros.' Upper Station, and vice versâ, once a month, on horseback.
- Serpentine-Mr. A. R. Richardson's (Lowlands).— From the Post Office at Serpentine to Mr. A. R. Richardson's (Lowlands), and vice versâ, calling at the various homesteads en route on both sides of the river, twice a week, on horseback.
- 19. Vasse-Quindalup.—From the Post Office at Vasse to the Post Office at Quindalup, viâ Newtown, and vice versâ, twice a week, on horseback.
- 20. Vasse-Augusta.—From the Vasse Post Office to Augusta, viâ Newtown and Quindalup, and vice versâ, once a week, on horseback.
- 21. Vasse-Lockeville.—From the Vasse Post Office to the Post Office at Lockeville, and vice versâ, twice a week, on horseback.
- 22. Vasse-Lower Blackwood.—From the Vasse Post Office to Lower Blackwood, and vice verså, once a week, on horseback.
- 23. York-Railway Station.—From the York Post Office to the Railway Station, and vice versâ, once daily or as often as required, in a fourwheeled spring vehicle.
- 24. York-Boyadine.—From the York Post Office to the Post Office at Boyadine, vid Qualen, Talbot, and Annandale, returning vid Andrew Strange's and Talbot, once a week, on horseback.
- 25. York-Coombley's.—From the York Post Office to Coombley's, viâ Quelinton, Carter's, and Meekering, and vice versâ, once a fortnight, on horseback.
- 26. York-Southern Cross.—From the York Post Office to the Post Office at Southern Cross viâ Malebelling, Youndegin, and Moranoppin, and vice versâ, once a week, in a fourwheeled spring vehicle.

- 27. Gingin-Long's.—Between Gingin and Walebing, in a spring vehicle, and thence to Long's Station, on horseback, viâ Bindoon, New Norcia, Walebing, Berkshire Valley, and Marah, and vice verså, once a week.
- 28. Long's-Yandenooka.—From Long's Station to the Railway terminus of the Midland Railway at Yandenooka, and vice versâ, once a week, on horseback.
- 29. Gingin-Yandenooka. Between Gingin and Walebing, in a spring vehicle, and thence to Yandenooka, on horseback, viâ Bindoon, New Norcia, Walebing, Berkshire Valley, Marah, and Long's, and vice versâ, once a week.

The arrival and departure of Mails will be subject to instructions from the Postmaster General, and liable to alterations at any time during the year.

Every tender must bear the *boná fide* signatures, duly witnessed, of the tenderer, and of two responsible persons willing to become bound for the due fulfilment of the Contract, in a sum not exceeding the gross amount of the Contract for the whole period over which it extends.

Every tender must be accompanied by the written consent, duly witnessed, of persons proposed as bondsmen as hereinbefore provided, to execute the bonds as aforesaid for the due performance of the Contract, in the event of such Tender being accepted.

When mails are conveyed in wheeled vehicles, a free passage must be provided for any officer of the Postal and Telegraph Department travelling on duty.

The Government reserves the right of terminating the Contract at any time, by giving three months notice to the Contractor.

Special forms of Tender, with conditions attached, may be obtained on application to the various Postmasters, and at the General Post Office, Perth; and no Tender will be entertained unless rendered on the prescribed form.

The Government does not bind itself to accept the lowest or any tender.

R. A. SHOLL, Postmaster General and General Superintendent of Telegraphs.

#### AMENDED NOTICE.

A S this Colony will enter the Universal Postal Union on the 1st of October next, the Postage on correspondence to all countries (except Australasia and Polynesia, which remains as at present) will be as follows :---

Letters Post Cards Newspapers, each	<ul> <li>2<sup>1</sup>/<sub>2</sub>d. per <sup>1</sup>/<sub>2</sub> oz.</li> <li>1d. each.</li> <li>1d. per 4 oz. and under, and <sup>1</sup>/<sub>2</sub>d.for every additional 2 oz. or fraction thereof.</li> </ul>
Printed Papers of every kind Commercial Papers	<ul> <li>1d. per 2 oz.</li> <li>2<sup>1</sup>/<sub>2</sub>d. per 4 oz. and under, and</li> <li>1d. for every additional 2oz. or fraction thereof.</li> </ul>
Patterns and Samples of Merchandise * Registration fee	1d. per 2 oz. 3d.

The sender of a registered article to any foreign country \* in the Postal Union may obtain an acknowledgment of its receipt by the addressee, upon payment of a fee of  $2\frac{1}{2}d$ . in addition to the ordinary registration fee.

\* Including Australasia and Polynesia.

R. A. SHOLL, Postmaster General and General Superintendent of Telegraphs.

General Post Office, 22nd September, 1891.

#### WESTERN AUSTRALIA.

#### METEOROLOGICAL OBSERVATIONS for the week ending 21st of September, 1891.

			1	Baro	meter con sea level	rrected a	nd reduc eg. Fah.	ed to			Temperature in Shade.							of Satu- 100.	R	adiation	ı Thern	ometer	s expos	ed.		Wind.		Rainfall.				unt		ä
	Lat.	Long.	Ending		1					Dry Bulb. Extramo Boodings Wet Bulb.					Extreme Readings.					;8.	Horizon- General direction.				1	ches	Total	amo 0 100,	Ozone.	ratio				
		-	Entring	Mean.	r	sxtreme	Reading	8.	Max.	Min.	Mean.		Extreme	Readin	gs.	Wet	1	Degree Humidity, ration-1	Solar.	Terrestrial.	Max. Solar,	Date.	Min. erres- trial.	Date.	locity in miles per hour.	9a.m.	8 p.m.	Inches.	Days.	Total inches to date	No. of days to	Cloud, amount 0 to 100.	0Z	Evaporation.
	South	East,		*	Highes	t. Date.	Lowest.	Date.	1			Max.	Date.	Min.	Date.	Max.	Min.	H	l x	Tei	Solar,		198 Har		Mean.			Ë I	A	[ 22 ]	date.			
)	17 18 ]	$123 \ 40$	21st Sept.	29.89	29.96	20th	29.79	16th	92	69	80	96	16, 21	65	15th		]	] <sub>48</sub>		l	]	]	]		† 4	S.E.	N.W.	]		15.33	2	8		
						M	ETE(	ORO	LOG:	ICAI	OB8	SERV	ATI	ons	for th	le we	ek e	ndin	1g 28	3th c	of Se	pten	ber,	189	1.	•								
	$\begin{array}{c} 20 \ 40 \\ 21 \ 43 \\ 24 \ 52 \\ 28 \ 46 \\ 31 \ 53 \\ 31 \ 57 \\ 31 \ 59 \\ 32 \ 03 \\ 33 \ 18 \end{array}$	$\begin{array}{c} 123 \ 40 \\ 117 \ 08 \\ 114 \ 57 \\ 113 \ 39 \\ 114 \ 36 \\ 116 \ 47 \\ 115 \ 52 \\ 115 \ 33 \\ 115 \ 45 \\ 115 \ 38 \\ 121 \ 55 \end{array}$	28th Sept. do. do. do. do. do. do. do. do. do. do	29.98 30.07 30.13 30.11  30.04 30.08 30.08 30.04 29.99 30.08	$\begin{array}{c} 30{\cdot}13\\ 30{\cdot}19\\ 30{\cdot}21\\ 30{\cdot}17\\ \\ \\ \\ \\ 30{\cdot}31\\ 30{\cdot}28\\ 30{\cdot}28\\ 30{\cdot}27\\ 30{\cdot}24\\ 30{\cdot}39 \end{array}$	24th do. 25th do. 22nd do. do. do. do.	29.87 29.94 30.03 30.01  29.81 29.90 29.88 29.88 29.88 29.87 29.82 29.76	27th 28th do. do.  do. do. do. do. do.	94 84 84 76 73 70 71 63 76 76	$\begin{array}{c} 68\\ 59\\ 52\\ 48\\\\ 45\\ 51\\ 52\\ 55\\ 45\\ 49\\ \end{array}$	$\begin{array}{c} 81\\ 71\\ 68\\ 66\\ \dots\\ 61\\ 62\\ 61\\ 63\\ 54\\ 63\\ 63\\ 63\\ \end{array}$	96 93 90 92  87 80 72 78 69 88	24, 27 25th 26th 25th  do. 23, 25 23rd 24th 23rd 24th 23rd 26th	$65 \\ 56 \\ 51 \\ 43 \\ \\ 35 \\ 45 \\ 50 \\ 48 \\ 41 \\ 42$	26th 25th 22, 28 24th 22nd do. 25th 22nd 26th 22nd	$\begin{array}{c} \\ 78 \\ 65 \\ \\ 64 \\ 63 \\ 61 \\ 59 \\ 64 \end{array}$	$\begin{array}{c} \\ 48 \\ 49 \\ \\ 44 \\ 49 \\ 51 \\ 50 \\ 40 \\ 46 \end{array}$	30 73 56  66 70 82 59 77 62	122  	  43 	···· ··· 123 ··· ···	  23rd  	   35 	  22nd  	+ 4 17 + 4 12 12 + 1 12 + 1 12 7	E. S. Var. N.N.W. N.N.W. N.W. N.W.	N.W. N.E. S.W. S.W. S.W. Var. W. W. W. S.E.	  0.13 0.76 1.09 0.70 2.38 0.01		$\begin{array}{c} 15 \cdot 33 \\ 0 \cdot 34 \\ 2 \cdot 60 \\ 2 \cdot 59 \\ \\ 13 \cdot 98 \\ 27 \cdot 77 \\ 29 \cdot 14 \\ 29 \cdot 05 \\ 34 \cdot 21 \\ 13 \cdot 76 \end{array}$	$2 \\ 4 \\ 6 \\ 12 \\ \\ 66 \\ 81 \\ 80 \\ 100 \\ 92 \\ 95$	8 1 59 75 54 62 71 37	··· ··· ··· ··· ··· ··· ··· ···	0.87
	260' 00' 01' 110' 01' 00' 00' 00' 00' 00'																																	
··· ··· ···	$\begin{array}{c} 20 \ 40 \\ 21 \ 43 \\ 24 \ 52 \end{array}$	$\begin{array}{c} 123 \ 40 \\ 117 \ 08 \\ 114 \ 57 \\ 113 \ 39 \\ 114 \ 36 \end{array}$	30th Sept. do. do. do. do.	$\begin{array}{c c} 29.93 \\ 29.98 \\ 30.09 \\ 30.09 \end{array}$	$\begin{array}{c} 29.99\\ 30.03\\ 30.15\\ 30.12\end{array}$	do. do.	$\begin{array}{c} 29.86 \\ 29.91 \\ 30.02 \\ 30.07 \end{array}$	29th 30th do. do.		$     \begin{array}{c}       64 \\       59 \\       54 \\       50     \end{array} $	78 72 67 64	94 88 83 78	30th 29th do. 30th	$ \begin{array}{c c} 61 \\ 56 \\ 50 \\ 49 \\ \end{array} $	29th 30th do. do.	78 73 60	67 47 49	53 64 51	   	···· ···· ···	···· ····	···· ····	•••• ••• •••	···· ···	$+\frac{12}{31}$ + 7	Calm S.W. S. S.	N.W. W. S.W. S.,S.W.	0.01	     1	$\begin{vmatrix} 15.33 \\ 0.34 \\ 2.60 \\ 2.60 \end{vmatrix}$	$     \begin{array}{c}       28 \\       4 \\       6 \\       13     \end{array} $	 62	···· ···· ···	··· ··· ···
   3ay	$\begin{array}{c} 31\ 53\\ 31\ 57\\ 31\ 59\\ 32\ 03\\ 33\ 18\\ 33\ 50 \end{array}$	$\begin{array}{c} 1116 \ 47 \\ 1115 \ 52 \\ 1115 \ 33 \\ 1115 \ 45 \\ 1115 \ 38 \\ 121 \ 55 \\ 1117 \ 54 \end{array}$	do. do. do. do. do. do. do.	29·84 29·88 29·88 29·87 29·87 29·82 29·81 29·79	$\begin{array}{ c c c c c c c c c c c c c c c c c c c$	do. do. do. 30th do.	$\left \begin{array}{c} 29 \cdot 80\\ 29 \cdot 85\\ 29 \cdot 83\\ 29 \cdot 83\\ 29 \cdot 81\\ 29 \cdot 80\\ 29 \cdot 72\\ 29 \cdot 72\\ 29 \cdot 70\end{array}\right $		$ \begin{array}{c} 65\\ 60\\ 64\\ 59\\ 63\\ 75\\ 63\\ \end{array} $	$ \begin{array}{c c} 44\\ 47\\ 44\\ 46\\ 48\\ 49\\ 48\\ 49\\ 48\\ \end{array} $	$55 \\ 53 \\ 54 \\ 52 \\ 55 \\ 62 \\ 55 \\ 55 \\ 62 \\ 55 \\ 62 \\ 55 \\ 62 \\ 55 \\ 62 \\ 55 \\ 62 \\ 55 \\ 62 \\ 55 \\ 62 \\ 55 \\ 62 \\ 55 \\ 62 \\ 55 \\ 62 \\ 55 \\ 62 \\ 55 \\ 62 \\ 55 \\ 55$	$ \begin{array}{c ccccccccccccccccccccccccccccccccccc$	29th do. do. do. do. do. do. do.	$\begin{array}{c} 42 \\ 45 \\ 43 \\ 44 \\ 48 \\ 42 \\ 47 \end{array}$	do. do. do. do. do. do. do. do.	59 57 59 54 60 62 55	$ \begin{array}{c}     43 \\     45 \\     43 \\     44 \\     44 \\     46 \\     47 \\   \end{array} $	$     \begin{array}{r}       78 \\       83 \\       80 \\       77 \\       81 \\       62 \\       72 \\       72       \end{array} $	108   	42   	111  	29th   	40   	30th   	$ \begin{array}{c} 13\\ 13\\ +2\\ 9\\ 6\\ 5 \end{array} $	N.W. Var. E. S.S.E. W. Var. Var.	N.W. Var. E. S. W. Var. Var.	0.59 1.75 0.87 1.83 0.84 0.48 0.63	2 2 2 2 1	$\begin{array}{c} 14 \cdot 57 \\ 29 \cdot 52 \\ 30 \cdot 01 \\ 30 \cdot 88 \\ 35 \cdot 05 \\ 14 \cdot 24 \\ 22 \cdot 30 \end{array}$	$\begin{array}{c} 67\\ 83\\ 82\\ 102\\ 94\\ 96\\ 94\\ 94\\ \end{array}$	100 87 87 81 68 71 75	] ]	0.09
							MEI	EOI	ROLO	OGIC	AL O	BSE	RVA	TIO	NS for	the	weel	k en	nding	g 7th	ı of (	Octo	ber,	1891										
  Bay	$\left \begin{array}{c} 17 \ 18 \\ 20 \ 40 \\ 21 \ 43 \\ 24 \ 52 \\ 28 \ 46 \\ 31 \ 53 \\ 31 \ 57 \\ 31 \ 59 \\ 33 \ 18 \\ 33 \ 50 \\ 35 \ 02 \end{array}\right $	$\begin{array}{c} 117 \ 08 \\ 114 \ 57 \\ 113 \ 39 \\ 114 \ 36 \\ 116 \ 47 \\ 115 \ 52 \\ 115 \ 33 \\ 115 \ 38 \end{array}$	3         do.           40.         do.	$\left(\begin{array}{c} 29{\cdot}94\\ 29{\cdot}98\\ 30{\cdot}06\\ 30{\cdot}08\\ 30{\cdot}19\\ 30{\cdot}05\\ 30{\cdot}11\\ 30{\cdot}11\\ 30{\cdot}04\\ 30{\cdot}05\\ 30{\cdot}04\end{array}\right)$	30.05 30.08 30.19 30.22 30.25 30.25 30.26 30.26 30.26 30.26 30.29 30.20	3         1st           9         1st           2         2nd           2         2nd           5         3rd           3         3rd           3         3rd           3         3rd           3         3rd           3         3rd           3         3rd	$\left[\begin{array}{c} 29.83\\ -29.87\\ 29.97\\ 30.01\\ 30.06\\ 29.77\\ 29.88\\ 29.90\\ 29.81\\ 29.77\\ 29.84\end{array}\right]$	6th 4th do. 5th do. do. 4th 6th		$\left \begin{array}{c} 70\\ 60\\ 56\\ 49\\ 51\\ 41\\ 49\\ 49\\\\ 49\\ 51\\ 51\\ \end{array}\right.$	$ \begin{vmatrix} 81 \\ 71 \\ 69 \\ 64 \\ 59 \\ 56 \\ 59 \\ 58 \\ 41 \\ 57 \\ 55 \end{vmatrix} $	$ \begin{array}{c cccc} 95 \\ 90 \\ 85 \\ 80 \\ 75 \\ 82 \\ 78 \\ 71 \\ 68 \\ 72 \\ 66 \\ 72 \\ 66 \\ \end{array} $	6th 7th 14, 6 3rd 4th 5, 6 5th do. 6th do. do.	$\begin{array}{c c} 68 \\ 57 \\ 52 \\ 46 \\ 45 \\ 35 \\ 42 \\ 44 \\ 34 \\ 44 \\ 44 \\ 47 \\ \end{array}$	2nd do. 1st do. 3rd 1st do. do. do. 1, 4 1st	$\begin{array}{c} \dots \\ 73 \\ 62 \\ 60 \\ 65 \\ 60 \\ 63 \\ 58 \\ 59 \\ 55 \end{array}$	$\begin{array}{c c} & \cdots \\ & & & \\ & & & \\ & & & \\ & & & \\ & & & \\ & & & \\ & & & \\ & & & \\ & & & \\ & & & \\ & & & \\ & & & \\ & & & \\ & & & \\ & & & \\ & & & \\ & & & \\ & & & \\ & & & \\ & & & \\ & & & \\ & & & \\ & & & \\ & & & \\ & & & \\ & & & \\ & & & \\ & & & \\ & & & \\ & & & \\ & & & \\ & & & \\ & & & \\ & & & \\ & & & \\ & & & \\ & & & \\ & & & \\ & & & \\ & & & \\ & & & \\ & & & \\ & & & \\ & & & \\ & & & \\ & & & \\ & & & \\ & & & \\ & & & \\ & & & \\ & & & \\ & & & \\ & & & \\ & & & \\ & & & \\ & & & \\ & & & \\ & & & \\ & & & \\ & & & \\ & & & \\ & & & \\ & & & \\ & & & \\ & & & \\ & & & \\ & & & \\ & & & \\ & & & \\ & & & \\ & & & \\ & & & \\ & & & \\ & & & \\ & & & \\ & & & \\ & & & \\ & & & \\ & & & \\ & & & \\ & & & \\ & & & \\ & & & \\ & & & \\ & & & \\ & & & \\ & & & \\ & & & \\ & & & \\ & & & \\ & & & \\ & & & \\ & & & \\ & & & \\ & & & \\ & & & \\ & & & \\ & & & \\ & & & \\ & & & \\ & & & \\ & & & \\ & & & \\ & & & \\ & & & \\ & & & \\ & & & \\ & & & \\ & & & \\ & & & \\ & & & \\ & & & \\ & & & \\ & & & \\ & & & \\ & & & \\ & & & \\ & & & \\ & & & \\ & & & \\ & & & \\ & & & \\ & & & \\ & & & \\ & & & \\ & & & \\ & & & \\ & & & \\ & & & \\ & & & \\ & & & \\ & & & \\ & & & \\ & & & \\ & & & \\ & & & \\ & & & \\ & & & \\ & & & \\ & & & \\ & & & \\ & & & \\ & & & \\ & & & \\ & & & \\ & & & \\ & & & \\ & & & \\ & & & \\ & & & \\ & & & \\ & & & \\ & & & \\ & & & \\ & & & \\ & & & \\ & & & \\ & & & \\ & & & \\ & & & \\ & & & \\ & & & \\ & & & \\ & & & \\ & & & \\ & & & \\ & & & \\ & & & \\ & & & \\ & & & \\ & & & \\ & & & \\ & & & \\ & & & \\ & & & \\ & & & \\ & & & \\ & & & \\ & & & \\ & & & \\ & & & \\ & & & \\ & & & \\ & & & \\ & & & \\ & & & \\ & & & \\ & & & \\ & & & \\ & & & \\ & & & \\ & & & \\ & & & \\ & & & \\ & & & \\ & & & \\ & & & \\ & & & \\ & & & \\ & & & \\ & & & \\ & & & \\ & & & \\ & & & \\ & & & \\ & & & \\ & & & \\ & & & \\ & & & \\ & & & \\ & & & \\ & & & \\ & & & \\ & & & \\ & & & \\ & & & \\ & & & \\ & & & \\ & & & \\ & & & \\ & & & \\ & & & \\ & & & \\ & & & \\ & & & \\ & & & \\ & & & \\ & & & \\ & & & \\ & & & \\ & & & \\ & & & \\ & & & \\ & & & \\ & & & \\ & & & \\ & & & \\ & & & \\ & & & \\ & & & \\ & & & \\ & & & \\ & & & \\ & & & \\ & & & \\ & & & \\ & & & \\ & & & \\ & & & \\ & & & \\ & & & \\ & & & \\ & & & \\ & & & \\$	$\left \begin{array}{c} 50\\\\ 60\\ 59\\ 72\\ 77\\ 68\\ 81\\ 74\\ 76\\ 77\\ 77\\ 76\\ 77\\ \end{array}\right $	127	···· ··· ··· ··· ··· ··· ··· ···	 131 	5th 	···· ··· 338 ··· ···	  1st 	$ \left(\begin{array}{c} +1\\ +2\\ 21\\ +5\\\\ 14\\\\ 12\\ 9\\ 9\\ 8\end{array}\right) $	Calm Var. S. S., S.E. S.E. Calm S.E. S.E. Var Var.	N.W. W. S.W. S., S.E S.W. S.W. S.E. W. S.W. S.W. Var.	$\begin{array}{c c} & \cdots \\ & \cdots \\ & 0.02 \\ & 0.04 \\ & 0.10 \\ & 0.38 \\ & 0.43 \\ & 0.43 \\ & 0.18 \\ & 0.65 \\ & 1.46 \end{array}$		$\begin{array}{ c c c c c c c c c c c c c c c c c c c$	$     \begin{array}{c c}       16 \\       69 \\       87 \\       86 \\       98 \\       100     \end{array} $	$\begin{array}{c} \\ 17 \\ 41 \\ 40 \\ 42 \\ 41 \\ 33 \\ 30 \\ 54 \end{array}$	···· ···· ··· ··· ··· ··· ··· ··· ···	0·74

The Observations are taken at 9 a.m.; the Barometer is also registered at 3 p.m., the Mean of the two readings being here \* taken. + Force by Beaufort's scale. MALCOLM A. C. FRASER, Meteorological Reporter.

GOVERNMENT

GAZETTE.

## PERTH BOND.

## NOTICE.

Custom House, Fremantle, 21st September, 1891.

O<sup>N</sup> and after Thursday, the 1st October next, a Warehouse for the reception of Goods under Bond will be opened to the Public, at Dalgety's Buildings, William Street, Perth.

> CLAYTON T. MASON, Collector of Customs.

#### Customs Bonded Warehouse, Perth.

**THIS** Bond will be open daily for the transaction of business from 10 a.m. to 1 p.m., and from 2 p.m. till 3 p.m., excepting Saturdays, when the official hours will be from 10 a.m. till 12 noon.

CLAYTON T. MASON,

Collector of Customs.

Custom House, Fremantle, 6th October, 1891.

#### NOTICE.

ERCHANTS and others presenting their Entries for payment of Duty on goods per train from Albany or Fremantle must produce Railway receipt before delivery can be made.

> CLAYTON T. MASON, Collector of Customs.

Custom House, Fremantle, 6th October, 1891.

#### NOTICE.

Custom House, Fremantle, 21st September, 1891.

THE List of Goods sold at the various Customs Stores, at Public Auction, on 7th July last, is now lying at the Custom House, Fremantle, for inspection.

If balances due to owners are not claimed before the expiration of one month from this date they will be carried to credit of Revenue.

> CLAYTON T. MASON, Collector of Customs.

#### DEPARTMENT OF LAND TITLES.

<sup>2</sup>/<sub>91</sub> Transfer of Land Act, 1874, Section 51.

TAKE NOTICE that Anthony O'Grady Lefroy Francis Lochée and Rowley Crozier Loftie the executors and trustees of the will of John Bruce executor of the will of Bartholomew Urban Vigors deceased have made application to be registered as the proprietors of the one undivided moiety of the said Bartholomew Urban Vigors of an estate in fee simple in possession in the following parcel of land situate in Fremantle viz :--

#### Town Lot 65

as comprised in Certificate of Title Volume XVIII. folium 385.

AND FURTHER TAKE NOTICE that all persons other than the applicants claiming to have any estate right title or interest in the above parcel of land ARE HEREBY REQUIRED to lodge in this Office on or before the 31st day of October instant a *caveat* forbidding the same from being registered accordingly.

ALFRED E. BURT,

Registrar of Titles.

Land Titles' Office, Perth, 9th October, 1891.

Stone & Burt, Perth, Applicants' Solicitors.

## <sup>137</sup><sub>91</sub> Transfer of Land Act, 1874.

TAKE NOTICE that Ann Hollis of Perth widow has made application to be registered as the proprietor of an estate in fee simple in possession in the following parcels of land situate in the town of Guildford viz. ---

#### Allotments 4 and 6.

Allotment 4 (2a. 1r. 27p.)

Bounded on the North-East by 1 chain 75 links of Market Street

On the North-West by Allotment 5 measuring 13 chains 50 links

On the South-East by Allotment 3 measuring 14 chains  $15^{-1}$  links and

On the West by the left bank of Swan River between the North-West and South-East boundaries.

Allotment 6 (2a. 0r. 24p.)

Bounded on the North by 1 chain  $24\frac{1}{2}$  links of a public street

On the North-East by 92 links of Market Street On the South-East by Allotment 5 measuring 12 chains 80

links On the North-West by Allotment 7 measuring about 11 chains 80 links at the distance of 1 chain 75 links from the South-East boundary and

On the South-West by left bank of the Swan River between the South-East and North-West boundaries.

AND FURTHER TAKE NOTICE that all persons other than the applicant claiming to have any estate right title or interest in the above parcels of land ARE HEREBY REQUIRED to lodge in this Office on or before the 17th day of October next a caveat forbidding the same from being brought under the operation of the Act.

ALFRED E. BURT,

Registrar of Titles.

Land Titles' Office, Perth, 22nd September, 1891.

Parker & Parker, Perth, Applicant's Solicitors.

#### $\frac{188}{91}$ Transfer of Land Act, 1874.

TAKE NOTICE that The Intercolonial Investment Land and Building Company Limited of 309 Pitt Street Sydney in the Colony of New South Wales has made application to be registered as the proprietor of an estate in fee simple in possession in the following parcels of land situate in the town of Perth viz :--

#### Town Lots V 96 V 97 V 98 V 99 V 100 V 101 V 102 V 103 V 108 and V 109

containing in the aggregate 8a. Ir. 33p. and having frontages of 8 chains 25 links to Dyer Street 11 chains 49 links to Marquis Street and 12 chains 95 links to Douro Street.

AND FURTHER TAKE NOTICE that all persons other than the applicant claiming to have any estate right title or interest in the above parcels of land ARE HEREBY REQUIRED to lodge in this Office on or before the 31st day of October instant a *caveat* forbidding the same from being brought under the operation of the Act.

ALFRED E. BURT, Registrar of Titles.

Land Titles' Office, Perth, 7th October, 1891.

E. Sholl, Perth, Applicant's Solicitor.

#### Transfer of Land Act, 1874.

TAKE NOTICE that John Charles Mews of Perth householder has made application to be registered as the proprietor of an estate in fee simple in possession in the following parcel of land situate in Perth aforesaid viz:--

#### So much of Town Lot G 14 as is

Bounded on the Southward by  $71\frac{1}{2}$  links of Hay Street On the Westward by 1 chain 40 links of King Street the opposite boundaries being parallel and equal.

AND FURTHER TAKE NOTICE that all persons other than the applicant claiming to have any estate right title or interest in the above parcel of land ARE HEREFY REQUIRED to lodge in this Office on or before the 31st day of October instant a caveat forbidding the same from being brought under the operation of the Act.

> ALFRED E. BURT, Registrar of Titles.

Land Titles' Office, Perth, 9th October, 1891.

 $\frac{153}{91}$ 

#### <sup>165</sup>/<sub>91</sub> Transfer of Land Act, 1874, Section 51.

TAKE NOTICE that Caroline Wetherall of Spring Valley widow administratrix of the estate of Esau Wetherall deceased has made application to be registered as the proprietor of an estate in fee simple in possession in the following parcel of land situate in the Avon District viz :---

Avon Location 1561 (100 acres) as comprised in Certificate of Title Volume XXV. folium 45.

AND FURTHER TAKE NOTICE that all persons other than the applicant claiming to have any estate right title or interest in the above parcel of land ARE HEREBY REQUIRED to lodge in this Office on or before the 17th day of October next a caveat forbidding the same from being registered accordingly.

ALFRED E. BURT Registrar of Titles.

Land Titles' Office, Perth, 24th September, 1891.

Stone & Burt, Perth, Applicant's Solicitors.

#### Transfer of Land Act, 1874. $\frac{16}{91}$

TAKE NOTICE that George Throssell of Northam mer-L chant has made application to be registered as the proprietor of an estate in fee simple in possession in the following parcel of land situate in Northam aforesaid viz. :

Northam Town Lot 89 (0a. 3r. 24p.)

Bounded on the West by 1 chain 50 links of Merivale Street.

On the East by 1 chain 50 links of Herman Street. On the North by Town Lot 88 and On the South by Town Lot 90 each measuring 6 chains.

AND FURTHER TAKE NOTICE that all persons other than the applicant claiming to have any estate right title or interest in the above parcel of land ARE HEREBY REQUIRED to lodge in this Office on or before the 17th day of Octo-ber next a *caveat* forbidding the same from being brought under the operation of the Act.

> ALFRED E. BURT, Registrar of Titles.

Land Titles' Office, Perth, ¿ 23rd September, 1891.

#### Transfer of Land Act, 1874. $\frac{128}{91}$

TAKE NOTICE that Thomas James Long of Perth iron-L monger has made application to be registered as the proprietor of an estate in fee simple in possession in the following parcels of land situate in the Canning District viz. :-

CANNING LOCATIONS 44 AND 56.

Location 44 (10 acres). Bounded on the East by left bank of Canning River On the South by a West line of 11 chains 42 links from said bank through a squared post 41 links West from it to a similar post 20 chains North from North boundary of Location 28

On the West by a North line of 10 chains to another

squared post and On the North by an East line 8 chains 53 links to bank aforesaid through a similar post 38 links West from it.

Location 56 (40 acres).

Bounded on the East by the Canning River between Locations 61 and 44 and by said Location 44 extending 8 chains 53 links West from river aforesaid through centre of a squared post near its left bank to another squared post and then South 10 chains to another post on the South by a West line of 9 chains 80 links to a

similar post

On the West by a North line of 24 chains 95 links to a squared post and

On the North by an East line of 25 chains 59 links to river aforesaid through centre of another squared post 1 chain 10 links West from its left bank at South-East corner of Location 61 aforesaid.

AND FURTHER TAKE NOTICE that all persons other than the applicant claiming to have any estate right title or interest in the above parcels of land ARE HEREBY REQUIRED to lodge in this Office on or before the 17th day of October next a caveat forbidding the same from being brought under the operation of the Act.

ALFRED E. BURT,

## Registrar of Titles.

Land Titles' Office, Perth, ¿ 24th September, 1891.

E. Sholl, Perth, Applicant's Solicitor.

#### Transfer of Land Act, 1874.

**AKE NOTICE that James Broun Roe of Perth esquire** L has made application to be registered as the pro-prietor of an estate in fee simple in possession in the following parcel of land situate in the Swan District viz. :-

#### Swan Location L (3,100 acres).

Bounded on the South by a due West line from right bank of the Swan River 643 chains 20 links in length passing through centre of the stem of a banksia tree about half-way up the steep right bank of the river aforesaid and marked with four notches around it.

On the North by a due West line measuring 704 chains 31 links from right bank of the Swan River passing through centre of the stem of a gum tree close to the water's edge opposite to Fowler's Creek said tree being marked with a long notch on the riverside of its stem and with another notch on its land side.

On the East by right bank of the Swan River between the North and South boundaries and

On the West by a due North and South line 44 chains 69 links in length.

Save and except an area of 200 acres at the West end surrendered to the Government.

AND FURTHER TAKE NOTICE that all persons other than the applicant claiming to have any estate right title or interest in the above parcel of land ARE HEREBY REQUIRED to lodge in this Office on or before the 24th day of October instant a caveat forbidding the same from being brought under the operation of the Act.

ALFRED E. BURT,

Registrar of Titles.

Land Titles' Office, Perth, 5th October, 1891.

#### 182 Transfer of Land Act, 1874, Section 116.

TAKE NOTICE that the Commissioner of Titles having been satisfied of the truth of certain declarations setting forth that the following Certificates of Title have been lost viz. :-

Volume XIX. folium 192 comprising Sub-divisions 34 and 35 of Perth Suburban Lot 162. Perth,

- Volume XX. folium 207 comprising Sub-divisions 1 2 and 3 of North Fremantle Suburban Lots 8 Ъ, and 17
- Volume XX. folium 293 comprising Sub-divisions 59 and 60 of Avon Location T.
- d Brodrick, civil engine Volume XXI. folium 101 comprising Sub-division 14 of Swan Location 624.

Volume XXI. folium 102 comprising Sub-divisions 49 52 and 53 of Swan Location 624. Volume XXI. folium 103 comprising Sub-division 45

Harold of Swan Location 624.

I shall on the 24th day of October 1891 instant issue fresh Certificates in lieu thereof.

#### ALFRED E. BURT,

Registrar of Titles.

engineer

Land Titles' Office, Perth, } 5th October, 1891.

Land Titles' Office, Perth,

5th October, 1891.

Leake, James, & Kidson, Perth, Applicant's Solicitors.

#### $\frac{178}{91}$ Transfer of Land Act, 1874, Sect. 51.

TAKE NOTICE that Thomas Peel of Rockingham gentleman the executor of the will of Sarah Ann Eyles Mayo (otherwise Spencer) deceased has made application to be registered as the proprietor of an estate in fee simple in possession in the following parcels of land situate in the Cockburn Sound District viz.:--

		Volume.	Folium.
Location 378	(120 acres)	 XXIV.	 309
Location 314		 XXVII.	 313
Location 337	(12 acres)	 XXVIII.	 142
Location 317	(64 acres)	 XXXV.	 216

AND FURTHER TAKE NOTICE that all persons other than the applicant claiming to have any estate right title or interest in the above parcels of land ARE HEREBY REQUIRED to lodge in this Office on or before the 24th day of October instant a caveat forbidding the same from being registered accordingly.

> ALFRED E. BURT, Registrar of Titles.

Parker & Parker, Perth, Applicant's Solicitors.

## <sup>132</sup> Transfer of Land Act, 1874.

Avon Locations 168 and 441.

Location 168 (10 acres.)

Bounded on the South by a line of about 10 chains extending East-North-East to a spot about 27 chains West-South-West and 33 chains 31 links North-North-West from North corner of Avon Location e.

On the East by a North-North-West line of same length from spot aforesaid and by opposite boundaries parallel and equal.

Location 441 (50 acres.)

Bounded on the West by a North-North-West line of 20 chains from a spot 4 chains South-South-East from the North corner of Location 168.

On the South by an East-North-East line of 25 chains from spot aforesaid opposite boundaries being parallel and equal.

AND FURTHER TAKE NOTICE that all persons other than the applicant claiming to have any estate right title or interest in the above parcels of land ARE HEREBY REQUIRED to lodge in this Office on or before the 17th day of October next a *caveat* forbidding the same from being brought under the operation of the Act.

Land Titles' Office, Perth, 24th September, 1891.

Edward Sholl, Perth, Applicant's Solicitor.

Transfer of Land Act, 1874.

TAKE NOTICE that James Pratt Dempster Charles Edward Dempster Andrew Dempster and William Simon Dempster all of the Eastern Districts farmers and graziers have made application to be registered as the proprietors of an estate in fee simple in possession in the following parcel of land situate in the townsite of Bejoording viz.:--

Bejoording Suburban Lot 62 (10 acres).

Bounded on the North by 10 chains of First Road.

On the East by Suburban Lot 61

 $\frac{155}{91}$ 

On the West by Suburban Lot 63 each measuring 10 chains and

On the South by Suburban Lot 59 measuring 10 chains.

AND FURTHER TAKE NOTICE that all persons other than the applicants claiming to have any estate right title or interest in the above parcel of land ARE HEREBY REQUIRED to lodge in this Office on or before the 17th day of October next a *caveat* forbidding the same from being brought under the operation of the Act.

ALFRED E. BURT,

Registrar of Titles.

Land Titles' Office, Perth, 23rd September, 1891.

 $\frac{159}{91}$  Transfer of Land Act, 1874.

TAKE NOTICE that Ellen Belinda Nicolson the wife of Peter Hay Nicolson of Albany master mariner has made application to be registered as the proprietor of an estate in fee simple in possession in the following parcel of land situate in Albany aforesaid viz. :--

Town Lot S 16 (0a. 2r. 0p.)

Bounded on the North-West by 2 chains 35 links of Spencer Street.

On the South-West by Town Lot S 15 measuring 2 chains 15 links.

On the South-East by 1 chain 74 links of Town Lot S 14 and

On the North-East by 2 chains 84 links of a public highway.

AND FURTHER TAKE NOTICE that all persons other than the applicant claiming to have any estate right title or interest in the above parcel of land ARE HEREBY REQUIRED to lodge in this Office on or before the 17th day of October next a *caveat* forbidding the same from being brought under the operation of the Act.

ALFRED E. BURT,

Registrar of Titles.

Land Titles' Office, Perth, 28th September, 1891.

Haynes & Robinson, Albany, Applicant's Solicitors.

#### $\frac{17.2}{91}$ Transfer of Land Act, 1874, Section 51.

TAKE NOTICE that William Spencer and Robert Forrest both of Bunbury executors and devisees in trust of and under the will of John Wenn of Bunbury cooper deceased have made application to be registered as the proprietors of an estate in fee simple in possession in the following parcel of land situate in Bunbury aforesaid viz. :--

#### Building Lot 3

as comprised in Certificate of Title Volume X. folium 315.

AND FURTHER TAKE NOTICE that all persons other than the applicants claiming to have any estate right title or interest in the above parcel of land ARE HEREBY REQUIRED to lodge in this Office on or before the 17th day of October next a caveat forbidding the same from being registered accordingly.

> ALFRED E. BURT, Registrar of Titles.

Land Titles' Office, Perth, 28th September, 1891.

Henry Stanley, Bunbury, Applicants' Solicitor.

<sup>17</sup>/<sub>91</sub> Transfer of Land Act, 1874, Section 116.

**T**AKE NOTICE that the Commissioner of Titles having been satisfied of the truth of certain Declarations setting forth that Certificate of Title Volume II. folium 274 comprising Guildford Town Lot 14 John Thomas Woods of Guildford carpenter has been destroyed: I shall on the 17th day of October next issue a fresh Certificate in lieu thereof.

ALFRED E. BURT,

Registrar of Titles.

Land Titles' Office, Perth, 28th September, 1891.

E. Sholl, Perth, Applicant's Solicitor.

#### <sup>175</sup><sub>91</sub> Transfer of Land Act, 1874, Section 51.

TAKE NOTICE that Mary Jane Leach of Fremantle widow administratrix of the estate of William Leach deceased has made application to be registered as the proprietor of an estate in fee simple in possession in the following parcels of land situate in Fremantle aforesaid viz. :--

 Town Lot 349 (0a. 1r. 8p.)
 ...
 XI.
 Folium XI.

 Town Lots 404 & 413 (0a. 1r. 0p.)
 ...
 XII.
 ...
 340

AND FURTHER TAKE NOTICE that all persons other than the applicant claiming to have any estate right title or interest in the above parcels of land ARE HEREBY REQUIRED to lodge in this Office on or before the 17th day of October next a *caveat* forbidding the same from being registered accordingly.

#### ALFRED E. BURT,

Registrar of Titles.

Land Titles' Office, Perth, 28th September, 1891.

Leake, James, & Kidson, Fremantle, Applicant's Solicitors.

#### $\frac{17.9}{91}$ Transfer of Land Act, 1874, Section 51.

**I**AKE NOTICE that Mary Guilfoyle the elder of Perth widow administratrix of the estate of Denis Guilfoyle deceased has made application to be registered as the proprietor of an estate in fee simple in possession in the following parcels of land viz:---

Sub-division 13 of		Volume,		Folium.	
Perth Town Lot V. 53	 	XVI.		152	
Sub-division 18 of					

Plantagenet Location 24 ... ... XIV. ... 371

AND FURTHER TAKE NOTICE that all persons other than the applicant claiming to have any estate right title or interest in the above parcels of land ARE HEREBY REQUIRED to lodge in this Office on or before the 24th day of October next a *caveat* forbidding the same from being registered accordingly.

#### ALFRED E. BURT,

Registrar of Titles.

Land Titles' Office, Perth, 29th September, 1891. Transfer of Land Act, 1874.

TAKE NOTICE that Alfred William Moullin of Guild-ford station mester has not in the station of Guildford station master has made application to be registered as the proprietor of an estate in fee simple in possession in the following parcels of land situate in Perth viz. :-

#### Town Lots V 104 V 105 V 106 and V 107.

#### Lot V 104 (0a. 2r. 23p.)

Bounded on the Northward by Lot V 107 measuring 2 chains 6 links

On the Southward by 2 chains of Douro Street

On the Eastward by Lot V 103 measuring 3 chains  $47\frac{1}{2}$ links and

On the Westward by Lot V 105 measuring 2 chains 98 links.

Lot V 105 (0a. 2r. 20p.)

Bounded on the Northward by Lot V 106 measuring 2 chains 50 links

On the Southward by 2 chains 50 links of Douro Street On the Eastward by 2 chains 50 links of Lot V 104 and On the Westward by a line parallel and equal to the Eastern boundary.

#### Lot V 106 (0a. 3r. Sp.)

Bounded on the Northward by 1 chain 21 links of a public highway

On the Southward by Lot V 105 measuring 2 chains 50 links

On the Eastward by Lot V 107 measuring 2 chains 98 links and by 48 links of Lot V 104 and On the Westward by 2 chains 56 links of a public high-

way.

#### Lot V 107 (0a. 2r. 23p.)

Bounded on the Northward by 2 chains of a public high-

way On the Southward by Lot V 104 measuring 2 chains 6

On the Eastward by Lot V 108 measuring 3 chains  $47\frac{1}{2}$ links and

On the Westward by Lot V 106 measuring 2 chains 98 links.

AND FURTHER TAKE NOTICE that all persons other than the applicant claiming to have any estate right title or interest in the above parcels of land ARE HEREBY REGURED to lodge in this Office on or before the 24th day of October instant a caveat forbidding the same from being brought under the operation of the Act.

#### ALFRED E. BURT, Registrar of Titles.

Land Titles' Office, Perth,

1st October, 1891.

1.9.3

E. Sholl, Perth, Applicant's Solicitor.

#### Transfer of Land Act, 1874.

TAKE NOTICE that Mark Henry Edward Currie of Albany gentleman has made application to be registered as the proprietor of an estate in fee simple in posses-sion in the following parcel of land situate in the Plantagenet District viz. :-

Location 15 (2560 acres).

Bounded on the South by a due East and West line drawn through a spot 400 chains North from the summit of Mount Barrow and measuring in length 160 chains.

On the North by a line parallel and equal to the Southern boundary.

On the East by a due North and South line drawn through a spot 260 chains West from the summit of Mount Barrow and measuring in length 160 chains and

On the West by a line parallel and equal to the Eastern boundary.

AND FURTHER TAKE NOTICE that all persons other than the applicant claiming to have any estate right title or interest in the above parcel of land ARE HEREBY REQUIRED to lodge in this Office on or before the 31st day of October instant a caveat forbidding the same from being brought under the operation of the Act.

#### ALFRED E. BURT, Registrar of Titles.

Land Titles' Office, Perth, ) 6th October, 1891. Haynes & Robinson, Albany, Applicant's Solicitors.

#### $\frac{134}{91}$ Transfer of Land Act, 1874.

TAKE NOTICE that John Frederick Tasman Hassell of Albany shipping agent Albert Young Hassell of the same place grazier and Arthur Wollaston Hassell of Perth gentleman have made application to be registered as the proprietors of an estate in fee simple in possession in the following parcels of land situate in Albany aforesaid viz. :--

On the South-West by 3 chains of Stirling Terrace

On the North-East by 3 chains of Frederick Street

On the South-East by Town Lot S 4 measuring 5 chains and

On the North-West by Town Lot S 8 measuring 5 chains.

AND FURTHER TAKE NOTICE that all persons other than the applicants claiming to have any estate right title or interest in the above parcels of land ARE HEREBY REQUIRED to lodge in this Office on or before the 24th day of October instant a *caveat* forbidding the same from being brought under the operation of the Act.

ALFRED E. BURT,

Registrar of Titles.

Land Titles' Office, Perth, ? 1st October, 1891.

Haynes & Robinson, Albany, Applicants' Solicitors.

#### Transfer of Land Act, 1874. $\frac{117}{97}$

**TAKE** NOTICE that Edward William Alfred Austin Mayhew of Fremantle chemist has made application to be registered as the proprietor of an estate in fee simple in possession in the following parcels of land situate in the Swan District viz. :-

PORTIONS OF SWAN LOCATION 653 (known as "Woodville Estate") as hereunder :---

Subdivision 3 (Oa. 2r. Op.) having a frontage of 1 chain 50 links to Fitzgerald Street with a depth of 3 chains 34 links.

Subdivision 6 (0a. 3r. 39p.) having a frontage of 1 chain 66 links to View Street with a depth of 6 chains.

Subdivision 100 (0a. 2r. 1p.) having a frontage of 1 chain 50 links to Wanneroo Road with a depth of about 3 chains 40 links.

AND FURTHER TAKE NOTICE that all persons other than the applicant claiming to have any estate right title or in-terest in the above parcels of land ARE HEREBY REQUIRED to lodge in this Office on or before the 17th day of October next a *caveat* forbidding the same from being brought under the operation of the Act.

ALFRED E. BURT,

Registrar of Titles.

Land Titles' Office, Perth, ? 30th September, 1891.

5

Burnside & Gawler, Fremantle, Applicant's Solicitors.

#### $\frac{1}{9}$ Transfer of Land Act, 1874.

TAKE NOTICE that Frederick Mason of North Fre-<u>1</u> mantle jeweller has made application to be registered as the proprietor of an estate in fee simple in possession in the following parcel of land situate in the Swan District viz. :-

## Location 116 (10 acres).

Bounded on the East by a line about 10 chains in length extending South through a spot about 19 chains 31 links West from the South-West corner of Location 86.

On the North by a line about 10 chains in length extend-ing West and passing through a spot 1 chain 10 links North from South-West corner aforesaid.

On the West by a South line about 10 chains in length" and

On the South by an East line about 10 chains in length.

AND FURTHER TAKE NOTICE that all persons other than AND FURTHER TAKE NOTICE that an persons other than the applicant claiming to have any estate right title or interest in the above parcel of land ARE HEREBY REQUIRED to lodge in this Office on or before the 24th day of October instant a caveat forbidding the same from being brought under the operation of the Act.

#### ALFRED E. BURT,

Registrar of Titles.

Land Titles' Office, Perth, 6th October, 1891.

#### $\frac{157}{81}$ Transfer of Land Act, 1874, Sect. 51.

LAKE NOTICE that Robert Newton Waldeck of Fre-mantle merchant sole devisee under the will and codicil of William Leach deceased has made application to be registered as the proprietor of an estate in fee simple in possession in the following parcels of land situate in Fremantle aforesaid viz. :-

Fremantle Town Lots 724 and 725 and portions of Town Lots 706 and 726

as comprised in Certificate of Title Volume VII. folium 190

AND FURTHER TAKE NOTICE that all persons other than the applicant claiming to have any estate right title or interest in the above parcels of land ARE HEREBY REQUIRED to lodge in this Office on or before the 17th day of October next a caveat forbidding the same from being registered accordingly.

> ALFRED E. BURT Registrar of Titles.

Land Titles' Office, Perth,

30th September, 1891.

Leake, James, & Kidson, Fremantle, Applicant's Solicitors.

#### Transfer of Land Act, 1874. 185

TAKE NOTICE that James Lilly of Fremantle esquire and Robert Howson of the same place ship-builder have made application to be registered as the proprietors of an estate in fee simple in possession in the following parcels of land situate in Fremantle aforesaid viz. :

Town Lots 684 and 685 containing together 1a. 2r. 16p. and forming an entirety bounded as follows :-

On the North-Westward by 6 chains 38 links of Howard Street.

On the South-Eastward by 2 chains 52 links of a public highway.

On the South-Westward by 6 chains 24 links of Hampton Street.

On the North-Eastward by 2 chains 61 links of a public highway.

AND FURTHER TAKE NOTICE that all persons other than the applicants claiming to have any estate right title or interest in the above parcels of land ARE HEREBY REQUIRED to lodge in this Office on or before the 24th day of October instant a caveat forbidding the same from being brought under the operation of the Act.

> ALFRED E. BURT, Registrar of Titles.

Land Titles' Office, Perth, 2nd October, 1891.

#### Transfer of Land Act, 1874, Section 51. $\frac{60}{91}$

TAKE NOTICE that Julia Emma Morrell the wife of David Thomas Morrell devisee under the will of William Chidlow deceased has made application to be registered as the proprietor of an estate in fee simple in possession in the following parcels of land situate in the Avon District viz. :-

Fol Avon Location 701 (250 acres) ... Avon Location 1371 (100 acres) ... VIII 147XVI 44

AND FURTHER TAKE NOTICE that all persons other than the applicant claiming to have any estate right title or interest in the above parcels of land ARE HEREBY REQURED to lodge in this Office on or before the 24th day of October instant a caveat forbidding the same from being registered accordingly.

> ALFRED E. BURT, Registrar of Titles.

Land Titles' Office, Perth, ¿ 5th October, 1891. Stone & Burt, Perth, Applicant's Solicitors.

 $\frac{180}{91}$ Transfer of Land Act, 1874, Section 51.

TAKE NOTICE that Edward Keenan of Albany laborer administrator of the estate of Patrick Keenan of the same place deceased has made application to be registered as the proprietor of an estate in fee simple in possession in the following parcel of land situate in the Plantagenet District viz. :-

#### Location 208

as comprised in Certificate of Title Volume XVIII. folium 307.

AND FURTHER TAKE NOTICE that all persons other than the applicant claiming to have any estate right title or interest in the above parcel of land ARE HEREBY REQUIRED to lodge in this Office on or before the 24th day of October next a caveat forbidding the same from being registered accordingly.

> ALFRED E. BURT Registrar of Titles.

Land Titles' Office, Perth, } 30th September, 1891.

Haynes & Robinson, Albany, Applicant's Solicitors.

#### 195 Transfer of Land Act, 1874.

TAKE NOTICE that Thomas William Mews the elder of Fremantle boatbuilder has made application to be registered as the proprietor of an estate in fee simple in possession in the following parcels of land situate in the Ävon District viz :-

LOCATIONS 145 AND 262.

Location 145 (10 acres)

Bounded on the East by about 12 chains 45 links of the road from Northam to Toodyay

On the South by a West-South-West line of 10 chains 47 links along the North boundary of Location X

On the West by a North-North-West line of 11 chains 95 links and

On the North by an East-North-East line of 7 chains 15 links to road aforesaid.

Location 262 (10 acres)

Bounded on the South by a West-South-West line of 10 chains from a spot 10 chains West-South-West from the South corner of Location 145 along the North boundary of Location X

On the East by a North-North-West line of 10 chains from spot aforesaid the opposite boundaries being parallel and equal.

AND FURTHER TAKE NOTICE that all persons other than the applicant claiming to have any estate right title or interest in the above parcels of land ARE MEREBY REQUIRED to lodge in this Office on or before the 31st day of October instant a caveat forbidding the same from being brought under the operation of the Act.

> ALFRED E. BURT Registrar of Titles.

Land Titles' Office, Perth, ) 9th October, 1891.

#### Transfer of Land Act, 1874. $\frac{191}{91}$

TAKE NOTICE that William Harris of Yayeetup I farmer has made application to beregistered as the proprietor of an estate in fee simple in possession in the following parcel of land situate in the Williams District viz :--

#### Location 38 (40 acres).

Bounded on the South by a West line of 20 chains 91 links from spot on the Perth-Albany road about 6 chains 20 links South and 2 chains 40 links East from Woaging Spring

On the East by said road extending North 3 degrees East 3 chains then North 5 degrees 30 minutes West 2 chains 34 links then by the South-West and North boundaries of reserve around said spring extending respectively West 3 chains 44 links North 3 chains and East 3 chains 22 links and then by 11 chains 75 links of aforesaid road extending North 5 degrees 30 minutes West extending North 5 degrees 30 minutes West

On the West by a North line of 20 chains and

On the North by an East line of 19 chains 73 links to aforesaid river.

AND FURTHER TAKE NOTICE that all persons other than the applicant claiming to have any estate right title or interest in the above parcel of land ARE HEREBY REQUIRED to lodge in this Office on or before the 31st day of October instant a *caveat* forbidding the same from being brought under the operation of the Act.

ALFRED E. BURT,

Registrar of Titles.

Land Titles' Office, Perth, 7th October, 1891.

Horgan and Moorhead, Perth, Applicant's Solicitors.

#### Transfer of Land Act, 1874. $\frac{133}{91}$

TAKE NOTICE that Albert Young Hassell of Albany esquire has made application to be registered as the proprietor of an estate in fee simple in possession in the following parcel of land situate in the Plantagenet District viz. :--

#### Plantagenet Location 92 (40 acres.)

Bounded on the North by the Kalgan River and part of Woogendup Pool in that River.

On the East by a South line of 20 chains (from a spot on the said river situate South  $49\frac{1}{2}$  degrees West from Toolbrunup Hill) passing through a post 2 chains South from said river's right bank to a squared post.

On the South by a West line of 17 chains 30 links to a squared post.

On the West by a North line of 32 chains 57 links to pool aforesaid through a post 57 links South from its left bank.

AND FURTHER TAKE NOTICE that all persons other than the applicant claiming to have any estate right title or interest in the above parcel of land ARE HEREBY REQUIRED to lodge in this Office on or before the 17th day of October next a caveat forbidding the same from being brought under the operation of the Act.

> ALFRED E. BURT. Registrar of Titles.

Land Titles' Office, Perth, 21st September, 1891.

Haynes & Robinson, Albany, Applicant's Solicitors.

#### $\frac{186}{91}$ Transfer of Land Act, 1874, Sect. 51,

TAKE NOTICE that Ellen Rotaheche the adminis-tratrix of the estate of Demir Barrier Barrier tratrix of the estate of Domingo Rotaheche deceased has made application to be registered as the proprietor of an estate in fee simple in possession in the following parcel of land situate in Perth viz. :--

Portion of Perth Town Lot Y 44

as comprised in Certificate of Title Volume XIX. Folium 222.

AND FURTHER TAKE NOTICE that all persons other than the applicant claiming to have any estate right title or interest in the above parcel of land ARE HEREBY REQUIRED to lodge in this Office on or before the 24th day of October instant a caveat forbidding the same from being registered accordingly.

> ALFRED E. BURT Registrar of Titles.

Land Titles' Office, Perth, )

5th October, 1891.

E. Sholl, Perth, Applicant's Solicitor.

#### $\frac{135}{91}$ Transfer of Land Act, 1874.

TAKE NOTICE that John Arbuthnot Evans of Locke-ville near Vasse timber station ville near Vasse timber station manager executor of the will of Joseph Strelly Harris deceased has made application to be registered as the proprietor of an estate in fee simple in possession in the following parcels of land viz.:

BUSSELTON BUILDING LOT 75 AND SUSSEX LOCATION 72. Busselton Building Lot 75 (0a. 2r. 0p.)

Bounded on the North by 1 chain of Adelaide Street.

On the South by 1 chain of Duchess Street. On the East by Building Lot 76 measuring 5 chains and On the West by Building Lots 73 and 74 measuring together 5 chains.

Sussex Location 72 (40 acres).

Bounded on the North by a West line of 16 chains from a spot 4 chains 20 links North from the North-West corner of Location 33.

On the East by a South line of 25 chains from said spot passing through the North-West and South-West corners of aforesaid Location and by opposite boundaries parallel and equal.

AND FURTHER TAKE NOTICE that all persons other than the applicant claiming to have any estate right title or interest in the above parcels of land ARE HEREBY REQUIRED to lodge in this Office on or before the 17th day of October next a caveat forbidding the same from being brought under the operation of the Act.

ALFRED E. BURT,

Land Titles' Office, Perth, ) 22nd September, 1891. Registrar of Titles.

Stone & Burt, Perth, Applicant's Solicitors.

#### $\frac{52}{91}$ Transfer of Land Act, 1874.

TAKE NOTICE that Henry Briggs of Fremantle school-master has made application to be registered as the proprietor of an estate in fee simple in possession in the following parcels of land situate in the Swan District viz. :-

SUB-DIVISIONS 4 48 AND 49 OF LOCATION 653.

Sub-division 4 (0a. 2r. 0p.)

Bounded by lines situate 4 chains 50 links North from the North-East corner of Location 816 thence West 3 chains 34 links thence North 1 chain 50 links thence East 3 chains 34 links thence South 1 chain 50 links to the starting point.

Sub-divisions 48 and 49 (1a. 3r. 11p.)

Bounded by lines starting from the North-East corner of Location 647 thence West along the North-Last corner of said Location 647 3 chains 42 links thence North 4 chains 50 links thence East 4 chains 22 links thence South 3 chains 50 links thence West 80 links thence South 1 chain to the starting point.

AND FURTHER TAKE NOTICE that all persons other than the applicant claiming to have any estate right title or interest in the above parcel of land ARE HEREBY REQUIRED to lodge in this Office on or before the 17th day of Octo-ber next a *caveat* forbidding the same from being brought under the operation of the Act.

ALFRED E. BURT

Registrar of Titles.

Land Titles' Office, Perth, ) 30th September, 1891.

Leake, James, & Kidson, Fremantle, Applicant's Solicitors.

#### Transfer of Land Act, 1874. 184

TAKE NOTICE that Hannah Hosken of Geraldton widow has made application to be registered as the proprietor of an estate in fee simple in possession in the following parcels of land situate in Northampton viz. :--

Town Lots 11 41 and 42.

#### Town Lot 11 (1 acre).

Bounded on the North by Lot 10 measuring 6 chains

On the South by 6 chains of Mary Street On the West by 1 chain 67 links of Lot 12 and

On the East by 1 chain 67 links of Hampton Road.

Town Lots 41 and 42 (1a. 2r. 12p.) Bounded on the North by Lot 40 measuring 5 chains 1 link

On the East by 3 chains 50 links of Hampton Road On the South by Lot 43 measuring 5 chains 15 links On the West by Lot 51 and parts of Lots 48 and 52 measuring together 3 chains 71 links.

AND FURTHER TAKE NOTICE that all persons other than AND FURTHER TAKE NOTICE that all persons other than the applicant claiming to have any estate right title or interest in the above parcels of land ARE HEREBY REQUIRED to lodge in this Office on or before the 24th day of October instant a *caveat* forbidding the same from being brought under the operation of the Act.

ALFRED E. BURT,

Registrar of Titles.

Land Titles' Office, Perth, ) 1st October, 1891.

Stone & Burt, Perth, Applicant's Solicitors.

#### Transfer of Land Act, 1874, Sect. 51. $\frac{187}{91}$

**T**AKE NOTICE that Mary Jane Monger of York widow and Herbert Monger of the same place householder executrix executor and trustees of and under the will of Joseph Taylor Monger deceased have made application to be registered as the proprietors of an estate in fee simple in possession in the following parcel of land situate in the Avon District viz. :-

Portion of Avon Locations X and Y U and V

as comprised in Certificate of Title Volume XIII. folium 92. AND FURTHER TAKE NOTICE that all persons other than the applicants claiming to have any estate right title or interest in the above parcel of land ARE HEREBY REQUIRED to lodge in this Office on or before the 24th day of October instant a caveat forbidding the same from being registered accordingly.

ALFRED E. BURT, Registrar of Titles.

Land Titles' Office, Perth, 5th October, 1891.

E. Sholl, Perth, Applicants' Solicitor.

782

## <sup>204</sup> Transfer of Land Act, 1874, Section 116.

TAKE NOTICE that the Commissioner of Titles having been satisfied of the truth of certain declarations setting forth that Certificate of Title Volume XVII. folium 349 comprising Sub-division 20 of Swan Location U Patrick Bourke of Perth gardener has been lost:

I shall on the 31st day of October instant issue a fresh Certificate in lieu thereof.

ALFRED E. BURT. Registrar of Titles.

I Land Titles Office, Perth, 2 9th October, 1891.

Parker & Parker, Perth, Applicant's Solicitors.

#### Designs and Trade Marks Act, 1884.

No. P.  $\frac{91}{155}$ .

TT is hereby notified that "Gabriel Sedlmayr, Brauerei L Zum Spaten" (consisting of the partnership of Anton Sedlmayr, Karl Sedlmayr, and Johann Sedlmayr, Munich, in the Kingdom of Bavaria, Empire of Germany, Brewers) have applied to register the Trade Mark represented below:

In Class 43, in respect of Beer :



Notice is hereby given that, unless it be shown to my satisfaction before the expiration of two months from the publication hereof that such Trade Mark has been previously registered, or that such Trade Mark has been pro-viously registered, or that some other person is entitled to such Trade Mark, or that such Trade Mark is so like some other Trade Mark that it may be mistaken for the same, a certificate will be issued to the applicants, certify-ing that they are entitled to the use of the same.

MALCOLM A. C. FRASER, Registrar of Designs and Trade Marks. Designs and Trade Marks Office,


Perth, 13th October, 1891.

Designs and Trade Marks Act, 1884.

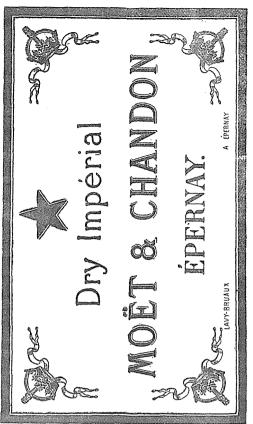
No. P  $\frac{91}{150}$  **T** is hereby notified that Chandon & Co., of Epernay, France, have applied to register the (5) Trade Marks represented below :—


In Class 43, in respect of Champagne:

(1.)



(2.)





such Trade Marks, or that such Trade Marks are so like some other Trade Marks that they may be mistaken for the same, a certificate will be issued to the applicants, certifying that they are entitled to the use of the same.

> MALCOLM A. C. FRASER, Registrar of Designs and Trade Marks.


Designs and Trade Marks Office, Perth, 13th October, 1891.

#### Designs and Trade Marks Act, 1884.

No.  $P_{\frac{91}{154}}$ .

T is hereby notified that Duminy & Co., of Ay, Marne, France, have applied to register ithe Trade Mark represented below :---

In Class [43, in respect of Champagne:



MAISON FONDÉE EN 1814

# DUMINY & C°. AY(Champagn

# EXTRA QUALITY

Notice is hereby given that, unless it be shown to my satisfaction before the expiration of two months from the publication hereof that such Trade Mark has been previously registered, or that some other person is entitled to such Trade Mark, or that such Trade Mark is so like some other Trade Mark that it may be mistaken for the same, a certificate will be issued to the applicants, certifying that they are entitled to the use of the same.

MALCOLM A. C. FRASER,

Registrar of Designs and Trade Marks.

Designs and Trade Marks Office, Perth, 13th October, 1891.


Western Australia.

Inspector of Prisons' Office, Fremantle, 12th October, 1891.

CERTIFICATE of Freedom has been issued for the undernamed Convict, whose unexpired sentences have been remitted :---

Reg. No. 10342, James Mann.

JAMES B. ROE, Inspector of Prisons.



Notice is hereby given that, unless it be shown to my satisfaction before the expiration of two months from the publication hereof that such Trade Marks have been previously registered, or that some other person is entitled to

(4.)

HEREBY notify that I have applied to the Swan Roads Board to close a Road running from the Southern boundary of Swan Location P through Locations OI, N, and O, to North boundary of MI.

8-10-91.

#### S. R. HAMERSLEY.

## The Mining Companies Act, 1888.

#### The Coongan Amalgamated Gold Mining and Crushing Company (No-Liability).

THE UNDERSIGNED hereby make application to register "The Coongan Amalgamated Gold Mining and Crushing Company (No-Liability)," as a "No-Liability Company," under the provisions of "The Mining Companies Act, 1888."

1. The name of the Company is to be "The Coongan Amalgamated Gold Mining and Crushing Company (No-Liability)."

2. The place of operations is at the Coongan River, in the Pilbarra Goldfield, Western Australia.

3. The registered office of the company will be situate in Roe Street, Roebourne, in the said Colony.

4. The value of the company's property, including claim and machinery, is £25,000.

5. The number of shares in the Company is 25,000 of £1 each.

6. The number of shares subscribed for is 10,000.

7. The name of the manager is John Herbert Church.

8. The names, and addresses, and occupations of the shareholders, and number of shares held by each at this date, are as below :-

LIST OF SHAREHOLDERS.

Emil Haaben				Engineer, Roebourne			4500
J. F. Greene				Contractor, Roebourne			500
Hy. Greene				Contractor, Roebourne		••	500
Augustus S. Roe				Solicitor, Roebourne	•••	•••	750
J. H. Chnrch				Agent, Roebourne	•••	•••	375
H. F. Keep				Shipping Agent, Roebou	rne	•••	375
H. T. Kelsall, M.	D.		• • •	Roebourne	•••	•••	375
Fredk. Pearse	•••		•••	Grazier, Roebourne	•••	•••	375
S. Davis	•••			Lady, Geraldton	•••	•••	375
C. Wookey		•••	• • •	Store Manager, Cossack	•••	•••	375
G. McRae	•••		•••	Grazier, Ashburton		•••	375
A. Hicks			•••	Grazier, Ashburton	•••	•••	$375 \\ 375$
N. Galbraith				Merchant, Singapore	•••	•••	375 375
N. W. Cooke			• • •	Grazier, Roebourne	•••	•••	373
						-	.0000
							.0000

Dated this 8th day of September, 1891.

Witness to signature-

#### J. H. CHURCH,

Manager.

## H. W. SHOLL, J.P.

I, JOHN HERBERT CHURCH, of Roebourne, in the Colony of Western Australia, Agent, do solemnly and sincerely declare that-

1. I am the manager of the said intended company.

2. The above statement is, to the best of my belief and knowledge, true in every particular. And I make this solemn declaration, conscientiously believing the same to be true, and by virtue of the provisions of an Act of Parliament of Western Australia rendering persons making a false declaration punishable for wilful and corrupt perjury.

Taken before me this 8th day of September, 1891.J. H. CHURCH. H. W. SHOLL, A Justice of the Peace for the said Colony.

# Parker's Gold Mining Company (No-Liability).

OTICE is hereby given that a call (the third) of Threepence per share has been made, and will be payable at the Registered Office of the Company, Adelaide, on or before Wednesday, the 14th day of October, 1891.

For the convenience of Shareholders in Western Australia, Mr. R. H. Bateson, Exchange Buildings, Perth, Managing Director, will receive calls.

#### JOHN WYLES, Manager.

Adelaide, October 5th, 1891.

In the matter of the Marine Insurance Company of Western Australia, Limited.

OTICE is hereby given that at an Extraordinary General Meeting of the Shareholders of the above-named Company, held at the Offices of the Company, Henry Street, Fremantle, on the twentyfourth day of August, 1891, it was resolved :-

"That for enabling the purchase of the lease "of the premises and goodwill of the Com-"pany to be carried into effect, the said "Marine Insurance Company of Western "Australia, Limited, should be wound up " voluntarily."

And that at a further meeting of the Shareholders of the said Company, held at the Offices of the Company on the twenty-eighth day of September, 1891, the above-mentioned Resolution was confirmed.

Dated this third day of October, One thousand eight hundred and ninety-one.

> W. S. PEARSE, J. W. BATEMAN, Directors.

Leake, James, & Kidson, Fremantle, Solicitors for the Company.

#### **Dissolution of Partnership.**

TAKE Notice that the Partnership heretofore existing between the undersigned, THOMAS WAND, of Albany, licensed victualler, and THOMAS SORENSEN, of the same place, gentleman, carrying on the trade or business of Hotelkeepers, at the Freemasons' Hotel, Albany, aforesaid, under the style of "Thomas Wand," has been dissolved by effluxion of time. And take further notice that the aforesaid trade or business will in future be carried on at the aforesaid Hotel and place by the said Thomas Wand, on his own account.

Dated this twenty-ninth day of September, One thousand eight hundred and ninety-one.

> THOMAS WAND, THOMAS SORENSEN.

Witness-S. J. HAYNES, Solicitor, Albany.

In the matter of "A Bill to enable the Members of the Western Australian Turf Club to sue and be sued, in the name of the Chairman for the time being of the Committee of the said Club, and for other purposes."

OTICE is hereby given that it is the intention of the Committee of the Western Australian Turf Club to apply at the next Session of the Par-

liament of Western Australia for leave to bring in a Private Bill having the following objects, viz. :-

- a. To provide for the bringing of actions, suits, and proceedings by the said Club.
- b. To vest the Racecourse and other lands in the Chairman for the time being of the Committee.
- c. To enable the Committee to frame and enforce By-laws.
- d. To provide for offences against By-laws, and for the recovery of penalties thereunder.
- e. To enable the Committee to fix tolls and charges.
- f. To empower the Chairman to let lands, buildings, or tolls.
- g. To enable the Committee to borrow moneys, and to provide for the security to be given therefor.
- h. To provide for the inspection of Racecourse and buildings.
- i. To provide for the proper keeping of the accounts of the Club, and for the annual audit thereof.

Copies of the said Bill will be deposited in the Office of the Clerk of the Legislative Assembly, on the 23rd day of November, 1891.

#### EDWARD HARE,

#### Secretary W. A. Turf Club.

#### Notice to Creditors.

#### William Knott, deceased.

DURSUANT to an Act of the Imperial Parliament, made and passed in the 22nd and 23rd years of the Reign of Her present Majesty, cap. 35, intituled: "An Act to amend the law of property, and to relieve Trustees" (adopted by the Local Ordinance 31st Victoria, No. 8): Notice is hereby given that all Creditors and persons having any claims or demands upon or against the estate of William Knott, late of Gunmalling, Arthur River, Western Australia, farmer, deceased (and whose Will was proved by Charles Austin Piesse, merchant, of Arthur River, the Executor therein named, on the 31st day of August, 1891, in the Supreme Court of the said Colony, in its Ecclesiastical jurisdiction), are hereby required to send in the particulars of their claims or debts to the said Executor, c/o F. & C. Piesse, Arthur River, on or before the 8th day of November, 1891; and notice is hereby also given that after that date the said Executor will proceed to distribute the assets of the said William Knott, deceased, among the parties entitled thereto, having regard only to the claims of which he shall then have received notice, and that he will not be liable for the assets, or any part thereof, so distributed to any person, of whose debt or claim he shall not then have received notice.

Dated this 9th day of October, 1891. CHARLES AUSTIN PIESSE,

Executor to the Will of the late William Knott, Arthur River.