

Gazette Government

WESTERN AUSTRALIA

(Published by Authority at 3.30 p.m.)

(REGISTERED AT THE GENERAL POST OFFICE, PERTH, FOR TRANSMISSION BY POST AS A NEWSPAPER)

No. 110]

PERTH: FRIDAY, 3rd DECEMBER

[1965

Fauna Protection Act, 1950-1954.

PROCLAMATION

WESTERN AUSTRALIA, By His Excellency Major-General Sir Douglas
TO WIT,
DOUGLAS ANTHONY
KENDREW,
Governor.
EL.S.] Most Distinguished Order of Saint Michael and
Saint George, Companion of the Most Honourable Order of the Bath, Commander of the
Most Excellent Order of the British Empire,
Companion of the Distinguished Service Order,
Governor in and over the State of Western
Australia and its Dependencies in the Commonwealth of Australia.

F.D. 49/48; Ex. Co. No. 2510.

IN pursuance of the provisions of section 14 of the Fauna Protection Act, 1950-1954, I, the Governor of the State of Western Australia, acting with the advice and consent of the Executive Council, do hereby declare as follows:-

- (1) That the period from six o'clock in the afternoon of December 18, 1965, to April 30, 1966, shall be an open season in respect of those species of wild ducks defined in the Third Schedule hereto in that part of the State which lies within the boundaries of the shires specified in the First Schedule hereto, with the exception of those areas defined in the Second Schedule hereto.
- (2) That from five o'clock in the forenoon of December 19, 1965, to seven o'clock in the afternoon of April 30, 1966, shall be an open season in respect of those species of wild ducks defined in the Third Schedule hereto in those parts of the State which lie within the boundaries of the South-West and Eucla Divisions as defined in section 28 of the Land Act, 1933, with the exceptions of those areas defined in the First and Second Schedules hereto.
- (3) That a person shall not take any wild duck or the egg of any wild duck for the purpose of keeping it in captivity, or for the purpose of aviculture, or for the purpose of sale.

- (4) That a person shall not sell any wild duck.
- (5) That a person shall not take any wild duck by any means other than a shot-gun, provided that this restriction shall not prohibit a person who is a native. within the meaning of the Native Welfare Act, 1905-1954, from using any native artifact in the taking of wild ducks.

First Schedule.

Harvey, Dardanup, Collie, Donnybrook, Capel, usselton, Augusta-Margaret River, Nannup, Busselton, Augusta-Margaret River, Nannup, Balingup, Greenbushes, Bridgetown and Manjimup Shires.

Second Schedule.

General Areas.

- (1) All municipalities and townsites in the South-West Land Division.
- (2) All State Forests, timber reserves, town reservoirs and other areas where shooting is prohibited under the provisions of any other Act, regulation or by-law.
- (3) The whole of the area within a radius of 20 miles of the General Post Office, Perth.
 - (4) The whole of the Rockingham Shire.

Specific Areas.

Albany Shire.

- (5) The whole of the waters of Lake Seppings and all land within 20 chains of its shores.
- (6) The whole of the waters of Nannarup (or Taylor) Inlet and all the land within 20 chains of its shores.
- (7) The whole of the waters of the King and Kalgan Rivers and all land within 20 chains of their banks.

(8) The whole of the waters of Oyster and Princess Royal Harbours and all land within 20 chains of their shores.

Balingup Shire.

(9) The whole of the area within a radius of one and one-half miles from the Post Office at Balingup.

Busselton Shire

- (10) The whole of the waters of the Vasse and Wonnerup Estuaries and all land within 20 chains of their shores.
- (11) The whole of the waters of the Vasse River and all land within 20 chains of its banks.
- (12) The whole of reserves 3872 and 3876 (Public Utilities) in the Broadwater.

Capel Shire.

(13) All that portion of the Capel River between the Capel and Stirling Bridges and all land within 20 chains of the river's bank.

Dandaragan Shire.

(14) The whole of Caro Swamp and all land within 80 chains of its shores.

Dumbleyung Shire.

(15) All that portion of the Coblinine River downstream from the eastern side of the bridge at the junction of road 3375 and road 323 (Oxley Road) to its mouth at the highwater mark of Dumbleyung Lake and all land within 20 chains of that part of the river's banks.

Gingin Shire.

- (16) The whole of the waters of Lakes Nambung, Bambun, Mungala and all land within 20 chains of their shores.
- (17) The whole of Swan Location 2340 including Wallering Swamp.

Gnowangerup Shire.

(18) The whole of the land and waters contained within reserves 21646 and 21647 in the Wellstead and Beaufort Estuaries, respectively.

Manjimup Shire.

- (22) All that part of the waters of Lake Muir lying north and east of a line drawn from the north-eastern corner of Nelson Location 1330, to the northernmost point of Nelson Location 9246, and all land within 80 chains of the north-western, northern and eastern shores of the said lake between the said locations.
- (23) The whole of the waters of Byenup Lagoon and all land and waters within 3 miles of its shores, including the whole of the waters of Tordit-Gurrup Lagoon, and Poorginup, Neeranup and Coorinup Swamps and all land within 80 chains of their shores.

Mundaring Shire.

(24) The whole of the waters of Lake Leschenaultia and all the land within 20 chains of its shores.

Murray Shire.

(25) All that portion of the Serpentine River from road 8629 at the southern end of Goegrup (Willies) Lake to Peel Inlet near the Old Mill and all the land within 20 chains of the river banks.

Rockingham Shire.

(26) The whole of the Shire of Rockingham.

Toodyay Shire

- (27) All that portion of the Avon River in the Toodyay District between the northern boundary of Avon Location 3 and a point opposite road number 2069, and all land within 20 chains of the river banks.
- (28) All that portion of the Avon River from Dumbarton Bridge to the Railway Bridge north of Toodyay, and all land within 20 chains of the river banks.

Upper Blackwood.

(29) The whole of the area within a radius of $2\frac{1}{2}$ miles of the Post Office at Boyup Brook.

Wanneroo Shire.

- (30) The whole of the Yanchep Caves Reserve.
- (31) The whole of the waters of Lake Yealering and all land within 20 chains of its shores.

Woodanilling Shire.

(32) The whole of the waters of Wardering Lake and all land within 20 chains of its shores.

Third Schedule,

Whistling Tree-Duck (Dendrocygna arcuata).
Plumed Tree-Duck (Dendrocygna eytoni).
Mountain Duck (Tadorna tadornoides).
Black Duck (Anas superciliosa).
Chestnut Teal (Anas castanea).
Grey Teal (Anas gibberifrons).
Blue-winged Shoveler (Anas rhynchotis).
Pink-eared Duck (Malacorhynchus membranaceus).
Freckled Duck (Stictonetta naevosa).
White-eyed Duck (Aythya australis).
Blue-billed Duck (Oxyura australis).
Musk Duck (Biziura lobata).
White-headed Shelduck (Tadorna radjah).
Wood Duck or Maned Goose (Chenonetta jubata).
Pied or Magpie Goose (Anseranas semipalmata).
Green Pygmy Goose (Nettapus pulchellus).

Given under my hand and the Public Seal of the said State, at Perth, the 24th day of November, 1965.

By His Excellency's Command,

G. C. MacKINNON, Minister for Fisheries and Fauna.

GOD SAVE THE QUEEN !!!

AT a meeting of the Executive Council held in the Executive Council Chamber at Perth on this 24th day of November, 1965, the following Orders in Council were authorised to be issued:—

Health Act, 1911-1965.

ORDER IN COUNCIL.

WHEREAS in accordance with section 60 of the Health Act, 1911-1965, His Excellency the Governor has received details of a plan by the Gnowangerup Shire Council for the collection and disposal of liquid wastes by means of an effiuent sewer, from premises within the townsite of Ongerup, and is satisfied that the scheme is formulated in accordance with the provisions of the Health Act, 1911-1965, and that the cost and provisions for repayment justify the undertaking and that the works, if carried out in the manner designed, will be of benefit to that portion of the district of the local authority which the works are designed to serve: Now, therefore, His Excellency the Governor by and with the advice of the Executive Council doth hereby order that the Gnowangerup Shire Council, being the Local Health Authority for the Gnowangerup Health District, is hereby empowered to undertake the construction of the said works.

W. S. LONNIE, Clerk to the Council.

Land Act, 1933-1965.

ORDERS IN COUNCIL.

WHEREAS by section 33 of the Land Act, 1933-1965, it is made lawful for the Governor to direct that any reserve shall vest in and be held by any municipality, body corporate, or other person or persons to be named in the order in trust for the like or other public purposes to be specified in such order: And whereas it is deemed expedient, as follows:—

Corres. 6362/97, V2.—That Reserve No. 339 (Kojonup District) should vest in and be held by the Shire of Katanning in trust for the purpose of Quarry (Sand).

Corres. 2520/34.—That Reserve No. 21317 (Williams Location 13508) should vest in and be held by the Shire of Narrogin in trust for the purpose of Gravel.

Corres. 4797/01.—That Reserve No. 27897 Williams Location 15351 should vest in and be held by the Shire of Wagin in trust for the purpose of "Recreation".

Corres. 1201/63.—That Reserve No. 27905 (Piawaning Lot 50) should vest in and be held by the Shire of Victoria Plains in trust for the purpose of "Rubbish Disposal Site".

Now, therefore, His Excellency the Governor, by and with the advice and consent of the Executive Council, doth hereby direct that the beforementioned reserves shall vest in and be held by the abovementioned bodies, in trust for the purposes aforesaid, subject nevertheless to the powers reserved to him by section 37 of the said Act.

W. S. LONNIE, Clerk of the Council.

Land Act, 1933-1965.

ORDERS IN COUNCIL.

WHEREAS by section 33 of the Land Act, 1933-1965, it is made lawful for the Governor to direct that any reserve shall vest in and be held by any municipality, body corporate, or other person or persons to be named in the order in trust for any of the purposes set forth in section 29 of the said Act, or for the like or other public purposes to be specified in such Order and with power of subleasing; and whereas it is deemed expedient, as follows:—

Corres. 4360/99, V2.—That Reserve No. 27092 (at Katanning) should vest in and be held by the Shire of Katanning in trust for the purpose of "Recreation".

Corres. 2176/65.—That Reserve No. 27839 Pingelly Lot 827 should vest in and be held by Pingelly Shire Council in trust for the purpose of Drive-In Theatre.

Now, therefore, His Excellency the Governor, by and with the advice and consent of the Executive Council, doth hereby direct that the beforementioned reserves shall vest in and be held by the abovementioned bodies in trust for the purposes aforesaid, with power to the said bodies, subject to the approval in writing of the Minister for Lands being first obtained, to lease the whole or any portion of the said reserves for any term not exceeding twenty-one (21) years from the date of the lease.

W. S. LONNIE, Clerk of the Council.

Local Government Act, 1960.

ORDER IN COUNCIL.

L. & S. 1105/65 (MR343) (M.R.D. 599/64).

WHEREAS by section 288 of the Local Government Act, 1960, it shall be lawful for the Governor, on request of the Council by notice in the Government Gazette to declare any land reserved, or acquired, for use by the public or used by the public as a street, way, public place, bridge or thoroughfare, under the care, control and management of a Council, or land comprised in a private street, constructed and maintained to the satisfaction of a Council as a public street, and if the Council thinks fit, that the Governor shall declare the width of the carriage way and footpaths of the public street; and whereas the Town of Claremont has requested that certain lands named and described in the schedule hereunder, which have been reserved for a street within the Town of Claremont be declared a public street: Now, therefore, His Excellency the Governor by and with the advice and consent of the Executive Council, doth hereby declare the said lands to be a public street, and such lands shall, from the date of this Order, be absolutely dedicated to the public as a street within the meaning of any law now or hereafter in force.

Schedule.

Road No. 12905 (Stirling Highway—widening of part). That portion of lot 1 of Swan Location 702 as surveyed and shown coloured brown on Land Titles Office Diagram 8005. (Public Plan Cottesloe—Mosman Park.)

W. S. LONNIE, Clerk of the Council.

Local Government Act, 1960.

ORDER IN COUNCIL.

L. & S. 3039/63 (R1161).

WHEREAS by section 288 of the Local Government Act, 1960, it shall be lawful for the Governor, on request of the Council by notice in the Government Gazette to declare any land reserved, or acquired, for use by the public or used by the public as a street, way, public place, bridge or thorough-fare, under the care, control and management of a Council, of land comprised in a private street, constructed and maintained to the satisfaction of a Council as a public street, and if the Council thinks fit, that the Governor shall declare the width of the carriage way and footpaths of the public street; and whereas the City of Perth has requested that certain lands named and described in the schedule hereunder, which have been reserved for a street within the City of Perth be declared a public street: Now, therefore, His Excellency the Governor, by and with the advice and consent of the Executive Council, doth hereby declare the said lands to be a public street, and such lands shall, from the date of this Order, be absolutely dedicated to the public as a street within the meaning of any law now or hereafter in force.

Schedule.

Road No. 12875 (O'Dea Street—extension). A strip of land one chain wide, narrowing to 50 links, leaving the south-eastern terminus of the present road at the western corner of lot 37 of Swan Location 35 and extending, as surveyed and shown coloured brown on Land Titles Office Diagrams 31757 to 31764, inclusive, south-eastward along the south-western boundaries of the said lot 37 and lots 38, 39 and 40 to the southernmost corner of the last mentioned lot. (Public Plan Carlisle No. 129)

W. S. LONNIE, Clerk of the Council.

Local Government Act, 1960.

ORDER IN COUNCIL.

Corres. 3372/65 (R1333).

WHEREAS by section 288 of the Local Government Act, 1960, it shall be lawful for the Governor, on request of the Council by notice in the Government Gazette to declare any land reserved, or acquired, for use by the public or used by the public as a street, way, public place, bridge or thoroughfare, under the care, control and management of a Council, or land comprised in a private street constructed and maintained to the satisfaction of a Council as a public street, and if the Council thinks fit, that the Governor shall declare the width of the carriage way and footpaths of the public street; and whereas the Shire of Busselton has requested that certain lands named and described in the schedule hereunder, which have been reserved for a street within the Shire of Busselton be declared a public street: Now, therefore, His Excellency the Governor by and with the advice and consent of the Executive Council doth hereby declare the said lands to be a public street, and such lands shall, from the date of this Order, be absolutely dedicated to the public as a street within the meaning of any law now or hereafter in force.

Schedule.

Road No. 12925 (Peake Street). The whole of lot 94 of Sussex Location 6 as surveyed and shown on Land Titles Office Diagram 13236. (Public Plan: Busselton.)

W. S. LONNIE, Clerk of the Council.

Metropolitan Water Supply, Sewerage and Drainage Act, 1909-1963.

ORDER IN COUNCIL.

M.W.S. 819082/65.

WHEREAS by the Metropolitan Water Supply, Sewerage and Drainage Act, 1909-1963, it is provided that, subject to the provisions of the Act, the Metropolitan Water Supply, Sewerage and Drainage Board shall, with the approval of the Governor, have power to construct, provide and extend Water Works, Sewerage Works and Metropolitan Main Drainage Works; and whereas the preliminary requirements of the said Act have been complied with, and plans, sections and estimates in respect of the works hereinafter mentioned have been submitted to and approved by the Governor in Council: Now, therefore, His Excellency the Governor, with the advice and consent of the Executive Council, does hereby empower the Metropolitan Water Supply, Sewerage and Drainage Board to undertake the construction of the following works under the said Act, namely:—

Metropolitan Water Supply.

Shire of Rockingham.

The construction of an eighteen inch diameter water main approximately three thousand seven hundred and fifty feet in length, complete with valves and all necessary apparatus as shown on plan M.W.S.S. and D.B., W.A., No. 9340.

This Order in Council shall take effect from the 3rd day of December, 1965.

W. S. LONNIE, Clerk of the Executive Council.

Metropolitan Water Supply, Sewerage and Drainage Act, 1909-1963.

ORDER IN COUNCIL.

M.W.S. 673764/65.

WHEREAS by the Metropolitan Water Supply, Sewerage and Drainage Act, 1909-1963, it is provided that, subject to the provisions of the Act, the Metropolitan Water Supply, Sewerage and Drainage Board shall, with the approval of the Governor, have power to construct, provide and extend Water Works, Sewerage Works and Metropolitan Main Drainage Works; and whereas the preliminary requirements of the said Act have been complied with, and plans, sections and estimates in respect of the works hereinafter mentioned have been submitted to and approved by the Governor in Council: Now, therefore, His Excellency the Governor, with the advice and consent of the Executive Council, does hereby empower the Metropolitan Water Supply, Sewerage and Drainage Board to undertake the construction of the following works under the said Act, namely:—

Metropolitan Sewerage.

Town of Melville.

The construction of a brick and concrete pumping station and a reinforced concrete well together with a four inch diameter concrete Rising Main and all other apparatus connected therewith and nine inch, six inch and four inch diameter reticulation pipe sewers together with manholes and all other apparatus connected therewith, and as shown on plan M.W.S.S. and D.B., W.A., No. 9342.

This Order in Council shall take effect from the 3rd day of December, 1965.

W. S. LONNIE, Clerk of the Executive Council.

Country Areas Water Supply Act, 1947-1964.

Kukerin Country Water Area.

ORDER IN COUNCIL.

P.W.W.S. 902/65.

WHEREAS it is enacted under section 8 of the Country Areas Water Supply Act, 1947-1964, that the Governor may by Order in Council constitute a Country Water Area: Now, therefore, His Excellency the Governor by and with the consent of the Executive Council doth hereby constitute the Kukerin Country Water Area as defined in the schedule hereunder, and assign the name of Kukerin Country Water Area thereto.

Schedule.

Kukerin Country Water Area.

All that portion of land bounded by lines starting from a point on the southern boundary of Williams location 9185 situate in prolongation northerly of the eastern boundary of location 9186 and extending generally easterly, generally northeasterly and easterly along that boundary, southeastern boundaries of locations 9642, 9885 and 9886 and southern boundaries of locations 9644 and 9645 to a point situate in prolongation northerly of the western boundary of location 9648, thence southerly to and along that boundary and the western boundary of location 13982 to the westernmost south-western corner of the last mentioned location; thence southerly to the north-eastern corner of location 10752; thence southerly and westerly along boundaries of that location and the southern boundary of location 12971 to the eastern boundary of location 13174; thence north-eastern boundary and onwards to the north-eastern boundary of location 13174; thence north-westerly along that boundary of that location and onwards to the western boundary of that location and onwards to the western boundary of that location and onwards to the western side of a one chain road passing along the western boundary of that location; thence northerly along that side, the eastern boundaries of locations 10756 and 11631 to the north-eastern corner of the lastmentioned location; thence westerly along the northern boundary of location 9640 to a point situate in prolongation southerly of the eastern boundary of location 9186 aforesaid and thence northerly to and along that boundary and onwards to the starting point, as shown bordered blue on Plan P.W.D., W.A. 42365, Drawing No. 1, Sheet No. 1.

W. S. LONNIE, Clerk of the Council.

Country Areas Water Supply Act, 1947-1964.

Construction of Albany Water Supply.

Reticulation to South Coast Area.

ORDER IN COUNCIL.

P.W.W.S. 1465/64.

WHEREAS by the Country Areas Water Supply Act, 1947-1964, it is provided that before undertaking the construction of water works, the Minister shall submit plans, description, books of reference and estimates of the proposed works to the Governor for approval; and that if they are approved, the Governor may forthwith by Order in Council, empower the Minister to undertake the construction of the proposed works: Now, therefore, His Excellency the Governor with the advice of the Executive Council hereby approves of the plans, descriptions, books of reference and estimates marked on Plan P.W.D. W.A. 41676, Drawing No. 1, Sheet No. 1, for the construction of the Albany Water Supply, Reticulation to South Coast Area, which was duly submitted for approval, and hereby empowers the Minister to undertake the construction of the said works.

W. S. LONNIE, Clerk of the Council. Country Areas Water Supply Act, 1947-1964. Kirup Country Water Area.

ORDER IN COUNCIL.

P.W.W.S. 733/65.

WHEREAS it is enacted under section 8 of the Country Areas Water Supply Act, 1947-1964, that the Governor may by order in Council constitute a Country Water Area: Now, therefore, His Excellency the Governor by and with the consent of the Executive Council doth hereby constitute the Kirup Country Water Area as defined in the schedule hereunder, and assign the name of Kirup Country Water Area thereto.

Schedule.

Kirup Country Water Area.

All that portion of land bounded by lines starting from the westernmost north-western corner of Nelson Location 3785 and extending southerly and easterly along boundaries of that location to the north-western corner of location 10457; thence southerly along the western boundary of that location and the eastern boundary of Reserve 7703 and onwards to a southern boundary of State Forest No. 49; thence westerly along that boundary and the northern boundary of Wellington Location 2215 and westerly and southerly along boundaries of location 2909 to a point situate in prolongation easterly of the northern boundary of Nelson Location 11228, thence westerly to and along that cation 11228, thence westerly to and along that boundary to the north-western corner of that location; thence north-westerly to the south-western corner of location 4357; thence northerly about 5 corner of location 435%; thence northerly about 5 chains along the western boundary of that location; thence west to a point situate in prolongation southerly of the eastern boundary of Wellington Location 901; thence northerly to the south-eastern corner of that location; thence northerly and westerly along boundaries of that location to be about the south-eastern corner of the south-eastern corner of the south-eastern corner of the south-eastern corner of the south-eastern that the south-eastern corner of the south-eastern cor location to a point situate in prolongation southerly of the eastern boundary of location 1849; thence northerly to and along that boundary and the eastern boundary of location 2219 to a point situate in prolongation westerly of the northern boundary of location 2223; thence easterly to and along that boundary to the north-eastern corner of that location; thence easterly to the north-western corner of location 2233; thence easterly along the northern boundary of that location and onwards to the eastern boundary of Nelson Lo-cation 3497; thence southerly along that boundary to the northern side of road number 3093; thence easterly along that side to a point situate in proeasterly along that side to a point situate in pro-longation northerly of the westernmost western boundary of location 3785 aforesaid and thence southerly along that prolongation to the starting point, as shown bordered red on Plan P.W.D., W.A. 42160, Drawing No. 1, Sheet No. 1.

> W. S. LONNIE, Clerk of the Council.

Water Boards Act, 1904-1954.
Bunbury Water Board.
ORDER IN COUNCIL.

P.W.W.S. 939/56.

WHEREAS by the Water Boards Act, 1904-1954, it is provided that before undertaking the construction of works in the Water Area the Minister shall submit the plans, descriptions, books of reference, and estimates of the proposed works to the Governor he may forthwith make an Order empowering the Water Board to undertake the construction of the works: Now, therefore, His Excellency the Governor with the advice and consent of the Executive Council hereby approves of the Bunbury Water Board Plan No. 136, description, books of reference and estimates for the laying of new mains, provision of pumping equipment and the construction of a 200,000 gallon reinforced concrete reservoir within the Bunbury Water Board Area, which were duly submitted for

approval and hereby empowers the Bunbury Water Board to undertake the construction of the said

> W. S. LONNIE, Clerk of the Council.

Local Government Act, 1960. Shire of Cuballing.

ORDER IN COUNCIL.

L.G. 295/60.

WHEREAS it is enacted by subsection (3) of section 614 of the Local Government Act, 1960, that where in accordance with subsection (1) of that section a Council has determined and included a different amount in the general rate to be imposed under section 548 of that Act, the Governor, may, notwithstanding that subsection, by Order direct (inter alia) that the Council may be relieved from the obligation to determine and include a different amount in the general rate; and whereas the Council of the Shire of Cuballing did impose differential rating in respect of Loans numbered 7, 9 and 11 raised by it for the purpose of providing works and undertakings in the North West-North East, South West-South East and Central West-Central East Wards within its district and it is now deemed expedient that such council be relieved from the obligation to differentiate in rating in respect of these loans: Now, therefore, His Excellency the Governor, with the advice and consent of the Executive Council and acting in exercise of the powers conferred by subsection (3) of Section 614 of the said Act, doth hereby direct that the Council of the Shire of Cuballing be relieved from the obligation to determine and include a different amount in the general rate in respect of Loans numbered 7, 9 and 11 raised for the purpose of providing works and undertakings in the North West-North East, South West-South East and Central West-Central East Wards respectively within its district.

W. S. LONNIE, Clerk of the Council.

Local Government Act, 1960. Shire of Harvey.

Declaration of the Extension of the Boundaries of the Townsite of Harvey.

ORDER IN COUNCIL.

L.G. 398/64.

WHEREAS it is enacted, inter alia, by section six hundred and eighty-six of the Local Government Act, 1960, that the Governor may by Order declare land, including land which is privately owned and subdivided, to be a townsite, and may vary the boundaries of a townsite; and whereas the boundaries of the Townsite of Harvey were declared by Order in Council published in the Government Gazette of the 31st August, 1962; and whereas it is deemed expedient that the boundaries of the said townsite should be varied: Now, therefore, His Excellency the Governor, acting by and with the advice and consent of the Executive Council, and in exercise of the power conferred by the said section six hundred and eighty-six, doth hereby declare the land described in the Schedule hereto to be an extension of the boundaries of the Townsite of Harvey.

W. S. LONNIE, Clerk of the Council.

Schedule.

Extension of Harvey Townsite.

All that portion of land bounded by lines starting from the intersection of the northern boundary of lot 2 of Wellington location 50A as shown on Land Titles Office plan 883 with the western side of the Harvey River Diversion Reserve as shown coloured green on Land Titles Office plan 5634, a point on the present boundary of Harvey Townsite and extending generally south-westerly along

that side to the southern boundary of lot 2 aforesaid; thence westerly along that boundary and westerly and north-easterly along boundaries of lot 9 to a point situate in prolongation easterly of the northern side of Herbert Road; thence westerly to and along that side to the south-eastern corner of lot 12; thence northerly along the eastern boundary of that lot to the southern side of Peet Street, a point on the present boundary of Harvey Townsite aforesaid and thence generally south-easterly along that boundary to the starting point. (Public Plans Harvey Townsite, 383 D/40.)

Local Government Act, 1960.

Shires of Kojonup and Upper Blackwood.

Alteration and Adjustment of Boundaries.

ORDER IN COUNCIL.

L.G. 18/53.

WHEREAS it is provided in subsection 2 of Section 12 of the Local Government Act, 1960, that the Governor may, upon effective presentation of a Petition under the Common Seal of each Municipality which will be directly affected by an Order, alter and adjust the boundaries of adjoining districts; and whereas, the Municipalities of the Shires of Kojonup and Upper Blackwood respectively, have submitted a joint petition praying that the boundaries between the two said adjoining districts should be altered and adjusted as annexing the land specified in the Schedules hereto; and whereas it is considered expedient that the prayer of the Petition should be granted: Now, therefore, His Excellency the Governor, acting by and with the advice and consent of the Executive Council, doth hereby alter and adjust the boundaries of the districts of the Municipalities of the Shires of Kojonup and Upper Blackwood by transferring from the district of the Shire of Kojonup and annexing to the district of the Shire of Kojonup and annexing to the land specified in Schedule "A" hereto, and by transferring from the district of the Shire of Upper Blackwood and annexing to the district of the Shire of Kojonup to form portion of the Ongerup Ward thereof the land specified in Schedule "B" hereto.

W. S. LONNIE, Clerk of the Council.

Schedule "A".

Transfer of Territory from the Shire of Kojonup to the Shire of Upper Blackwood.

All that portion of land containing about 4,000 acres starting from the south-eastern corner of Nelson location 7357, a point on the present boundary of the Shire of Upper Blackwood and extending generally south-easterly to and along south-western boundaries of Kojonup locations 6564 and 9134 to a point situate in prolongation northerly of the western boundary of location 6574; thence southerly to and along that boundary and the western boundary of the north-western severance of Nelson location 8148 to the south-western corner of that severance; thence westerly along the southern boundary of late location 710 to a point situate in prolongation northerly of the western boundary of late pastoral lease 2195/93, a point on the present boundary of the Shire of Upper Blackwood aforesaid and thence westerly and generally northerly along that boundary to the starting point. (Public Plan 438 C/40.)

Schedule "B".

Transfer of Territory from the Shire of Upper Blackwood to the Shire of Kojonup.

- (a) The whole of Nelson Location 12722 containing 76 acres 2 roods 9 perches.
- (b) All that portion of land containing about 3,700 acres starting from the south-eastern corner of Nelson Location 7870, a point on the present boundary of the Shire of Upper Blackwood and extending westerly and northerly along boundaries of that location to its north-western corner; thence northerly and westerly along boundaries of

location 8252 and onwards to the western side of Road Number 4997; thence northerly along that side to a point situate in prolongation westerly of the southern boundary of location 4432; a point on the present boundary of the Shire of Upper Blackwood aforesaid and thence easterly and generally southerly along that boundary to the starting point. (Public Plan 438 B/40.)

Local Government Act, 1960.

Shires of Belmont, Kalamunda and Canning.

ORDER IN COUNCIL.

L.G. 357/65.

WHEREAS is it provided by section 19 and subsection 2 of section 13 of the Local Government Act, 1960, that where a portion of a municipal District is severed from that district an annexed to the district of another Municipality, the latter district assumes such proportion of the liabilities whether ascertained or contingent and so much of the property of the other Municipality as the Governor by order directs and if the Municipality agree upon the division of liabilities and property, the Governor shall give effect to the agreement by order; and whereas by notice published in the Government Gazette of the 14th day of May, 1965, portion of the district of the Shires of Belmont and Kalamunda were transferred to the district of the Shire of Canning; and whereas the Municipalities have agreed upon the division of liabiliites and property; and whereas it is desired to give effect to that agreement: Now therefore, His Excellency the Governor acting by and with the advice and consent of the Executive Council pursuant to the provisions of the Local Government Act, 1960, doth hereby Order that the Property of the Shires of Belmont and Kalamunda shall be divided and the portions set out in the attached Schedule shall be allotted to the Shire of Canning.

> W. S. LONNIE, Clerk of the Council.

Schedule.

LOCAL GOVERNMENT ACT, 1960.

Canning Shire Council, Belmont Shire Council and Kalamunda Shire Council.

Adjustment of assets and liabilities arising out of the transfer of portions of the districts of the Shires of Belmont and Kalamunda to the district of the Shire of Canning on 1st July, 1965.

Assets transferred to the Shire of Canning:-Sundry Debtors for Rates-£ s. d. From Shire of Belmont 8 2 From Shire of Kalamunda 2276 3 Assets transferred from the Shire of Canning-£ s. d. Cash-To Shire of Belmont 8 2 To Shire of Kalamunda 227 6 Liabilities transferred Nil

Approved by the Shire of Canning:—

E. CLARK,

President.

N. DAWKINS,

Shire Clerk.

Approved by the Shire of Belmont:—

J. G. SISSONS,

President.

W. G. KLENK,

Shire Clerk.

Approved by the Shire of Kalamunda:—

F. R. WHITE,

President.

P. A. MORAN,

Shire Clerk.

Premier's Department, Perth, 2nd December, 1965.

IT is hereby notified for public information that His Excellency the Governor in Executive Council has been pleased to approve of the following appointments to the Commission of the Peace for the State of Western Australia—

Harry Blackburn, of "Trev-a-Burn", Brock-man Road, Cookernup.

William Anthony Carson, of 20 Monash Avenue, Hollywood, and The Hospital Benefit Fund, Murray and Pier Streets, Perth.

Deage Norris Farmer, of "Gladseen", Boddington.

> W. S. LONNIE, Under Secretary, Premier's Department.

AUDIT ACT, 1904. (Section 33.)

The Treasury, Perth, 22nd November, 1965.

Tr. 293/55.

IT is hereby published for general information the appointment of E. A. Brown as Authorising and Certifying Officer for the Railway Department from 19th November, 1965, to 3rd December, 1965.

Tr 15/50.

IT is hereby published for general information the appointment of Mr. Lawrence Aubrey Bell, *vice* Mr. Harry Wood, as Certifying Officer for the Child Welfare Department as from 9th November, 1965.

K. J. TOWNSING, Under Treasurer.

Public Service Commissioner's Office, Perth. 1st December, 1965.

Perth, 1st December, 1965. THE following promotions have been approved:—

- D. N. Enston, Clerk, C-II-1, Northam Water Supply, District Offices, Accounting Division, Public Works Department, to be Clerk, C-II-1, Clerical Section, Supreme Court, Crown Law Department, as from 20th August, 1965.
- G. Samuel, District Officer, G-II-1/3, to be Assistant Superintendent, G-II-4/5, Field Division, Native Welfare Department, as from 19th November, 1965.
- D. G. Doig, Clerk, C-II-1, Fremantle, to be Clerk Assistant, C-II-1/2, Northam, Court Offices, Crown Law Department, as from 26th November, 1965.
- R. J. Gething, Relieving Clerk of Courts, C-II-3/4, Inspecting and Relieving Clerks of Courts Section, to be Clerk of Courts, C-II-4/5, Moora, Court Offices, Crown Law Department, as from 26th November, 1965.
- J. B. Christie, Clerk, C-II-2, Police Court, Perth, to be Relieving Clerk of Courts, C-II-3/4, Inspecting and Relieving Clerks of Courts Section, Court Offices, Crown Law Department, as from 19th November, 1965.
- F. V. McL. Hammersley, Supervising Examiner, P-II-8/9, to be Chief Examiner (Lands), P-II-10, Survey Examination Branch, Department of Lands and Surveys, as from 19th November, 1965.
- B. J. Hodge, Clerk, C-IV, Land Settlement Section, to be Clerk (Relieving), C-II-1, Accounts Branch, Department of Lands and Surveys, as from 19th November, 1965.
- L. V. Fitzgerald, Clerk, C-IV, Local Court, Perth, to be Clerk, C-II-1, Police Court, Perth, Court Offices, Crown Law Department, as from 19th November, 1965.
- M. E. C. Lewis, Typist, C-V, to be Senior Typist, C-III-1/2, Correspondence and Records Section, Clerical Branch, Public Works Department, as from 19th November, 1965.

- D. Morrison, Clerk, C-IV, Registrar General's Office, Chief Secretary's Department, to be Clerk, C-II-1, Assessing Section, Accounts Branch, Police Department, as from 19th November, 1965.
- K. I. Morgan, Assistant Superintendent, G-II-4/5, to be Superintendent, G-II-7/8, Field Division, Native Welfare Department, as from 19th November, 1965.
- N. R. Greaves, Collector, C-IV, Collections Section, Accounts Branch, to be Clerk, C-II-1, Records Section, State Housing Commission, as from 26th November, 1965.
- P. M. Crowe, Staff Surveyor, Grade 2, P-II-3/8, to be Staff Surveyor, Grade 1, P-II-9/11, Surveys Branch, Surveyor General's Division, Department of Lands and Surveys, as from 3rd December, 1965.
- W. A. Johnston-Lingham, Clerk (General Ledger-keeper), C-II-4, Accounting Division, Metropolitan Water Supply Board, to be Senior Clerk, C-II-4, Water Supply, Revenue and Rating Section, Accounting Division, Public Works Department, as from 3rd December, 1965.
- J. M. Carmody, Sub Accountant, C-II-9, Accounts Branch, to be Administrative Officer, C-II-10, Administrative—General Branch, State Housing Commission, as from 26th November, 1965.
- H. A. Hurren, Inspector, G-II-4, to be Inspector (City Area), G-II-5, Plumbing Inspection and Testing Section, Sewerage and Drainage Branch, Engineering Division, Metropolitan Water Supply Board, as from 5th November, 1965.
- G. W. Dunn, Clerk, C-II-1, School Transport Section, Education Department, to be Cashier (Titles Office), C-II-2, Accounts Branch, Crown Law Department, as from 5th November, 1965.

The following resignations have been accepted:—
Name: Department: Date.

- J. Martin; Audit; 14/1/66.
- R. M. Hibble; Public Works; 10/9/65.
- K. E. Willis; Mines; 17/12/65.
- F. A. Boord; Police; 8/12/65.
- S. J. Walkerden; Native Welfare; 26/11/65.
- P. Carroll; Fisheries and Fauna; 19/10/65.
- V. E. Combes; Agriculture; 14/1/66.
- A. M. James; Agriculture; 17/11/65.
- J. M. Turner; Forests; 26/11/65.
- C. H. Leslie; Premier's; 3/12/65.

The following retirement has been approved:—M. E. V. Clarke; Medical; 1/2/66.

The following offices have been created:—
Item 29 5733, District Officer, Drainage, Wilson/
Torbay, G-II-4, Irrigation and Drainage Branch,
Engineering Division, Public Works Department.

Item 14 3713, Clerk, C-II-1, Clerical Section, Technical Education Division, Education Department

Item 14 3717, Clerk, C-IV, Clerical Section, Technical Education Division, Education Department.

Items 20 3655 and 3657, Staff Surveyor, Grade 1, P-II-9/11 Surveys Branch, Surveyor General's Division, Department of Lands and Surveys.

Item 09 0182, Senior Clinical Psychologist, P-I-2, Professional Branch, Mental Health Services.

The title and/or classification of the following offices have been amended:—

Item 20 7400, vacant, Senior Warden, Bush Fires Board, Department of Lands and Surveys, amended from G-II-4/5 to G-II-4, with effect from the 1st December, 1965.

Item 14 3700, occupied by W. L. Marshall, Clerk, Clerical Section, Technical Education Division, Education Department, amended from C-II-2 to C-II-3, with effect from the 24th November, 1965.

Item 08 3120, occupied by W. Laurie, Public Health Laboratories, Public Health Department, amended from Director to Director and Chief Government Pathologist, with effect from the 1st December, 1965.

Item 08 3130, vacant, Public Health Laboratories, Public Health Department, amended from Bacteriologist (Medical) to Microbiologist-in-Charge, with effect from the 1st December, 1965.

Item 08 3140, occupied by L. O. C. Cookson, Public Health Laboratories, Public Health Department, amended from Microbiologist to Pathologist, with effect from the 1st December, 1965.

Item 08 5160, occupied by B. G. T. Elmes, Public Health Laboratories, Public Health Department, amended from Pathologist to Pathologist-in-Charge, with effect from the 1st December, 1965.

Item 12 0162, Trust Officer (Special Duties), C-II-5, Trust Section, Public Trust Office, Crown Law Department.

Item 12 0317, Trust Officer, Grade 4, C-II-1, Trust Section, Public Trust Office, Crown Law Department.

Item 21 0125, Typist, C-III-1/2, Minister's Office, Local Government Department.

R. H. DOIG, Public Service Commissioner.

VACANCIES IN THE PUBLIC SERVICE

Department	Position	Class	Salary	Date Returnable
_				1965
Premier's	Tourist Officer, Sydney, Branch Offices (Item 27/1150) (a)	C-IV	Margin £245 (21 years)-£538	10th December
Mental Health Services (3	Social Worker (Items 09/0380, 0390 and 2760)	P-II-2/5	Margin £770-£1152	do.
positions)	(a) (r)	P-II-2/5		
Metropolitan Water Supply	Inspector, Plumbing Inspection and Testing	G-II-4	Margin £959-£1022	do.
Board (2 positions)	Section, Sewerage and Drainage Branch,			
	Engineering Division (Items $22/5620$ and $22/5730$) (a) (i)			
Public Works (3 positions)	Plumbing Inspector, Country Towns Sewerage Branch, Engineering Division (Items	G-II-4	Margin £959-£1022	do.
T)	29/2780, $29/2795$ and $29/2810$) (a) (i)	C TT 9/4	Manain 6022 61000	a -
Do	Engineering Assistant, Grade 2, Construction Major Hydraulic Undertakings Branch	G-II-3/4	Margin £833-£1022	do.
Do	(Item 29/5091) (a) (j) Supervisor, Construction Major Hydraulic	G-II-4	Margin £959-£1022	do.
	Undertakings Branch (Item 29/5086) (a) (l)			
Agriculture	Field Assistant (Merredin). Advisory Services Branch, Wheat and Sheep Division (Item	G-VI	78% (17 years)— Margin £538	do.
Do	01/5716) (a) (d) Field Assistant, Salmon Gums, Research Sta-	G-VI	78% (17 years)—	do.
100	tions, Wheat and Sheep Division (Item	, , <u>, , , , , , , , , , , , , , , , , </u>	Margin £538	40.
Do. (2 positions)	01/6401) (a) (d) Field Technician, Grade 3, Seed Certification	G-II-1/2	Margin £596-£770	do.
	and Weed Control Branch, Biological Services Division (Items 01/8505 and 8593)			
	(a) (e)			
	Field Assistant (a) (d)	G-VI	54½% (15 years)—	do.
Mines	Laboratory Assistant, School of Mines, Kal-	G-X	Margin £538 78% (17 years)—	do.
	goorlie (Item 23/1973) (a) (t)		Margin £538 Margin £743-£1576	
Do	Geologist, Grade 2, Geological Survey Branch (Item 23/5650) (a) (b)	P-II-2/8		
Native Welfare (4 positions)	Welfare Officer, Field Division (new Items to be created) (a)	G-III-1/3	Margin £461-£694	do.
State Housing Commission	Sub-Accountant, Accounts Branch (Item	C-II-9	Margin £1672-£1737	do.
Treasury	32/2710) (c) Clerk (Relieving), Accounts Branch (Item	C/II/2	Margin £712-£770	do.
Chief Secretary's	34/0610) Clerk, Expenditure Section, Accounts Branch	C-II-1	Margin £596-£654	đo.
Public Works	(Item 03/0790) Estimator, Drawing Office, Architectural Di-	G-II-4	Margin £959-£1022	do.
	vision (Item 29/7540)		_	
Lands and Surveys	Regional Surveyor, Surveyor General's Division (Item 20/3555)	P-I-6	Margin £2779	do.
Do. do. (2 positions)	Staff Surveyor, Grade 1, Surveyor General's Division (Items 20/3655 and 3657)	P-II-9/11	Margin £1641-£1962	do.
Do. do.	Senior Warden, Bush Fires Board (Item	G-II-4	Margin £959-£1022	17th December
Public Health	20/7400) Forensic Pathologist, Public Health Labor-	P-S-l	Gross £4,074 (f)	do.
Do	atories (new Item to be created) (a) Pathologist, Public Health Laboratories	P-I-8	Margin £3,071 (f)	do.
	(new Item to be created) (a)	P-S-2		
Do	Pathologist-in-Charge, Public Health Laboratories (Item 08/5160) (a)		Gross £4,224 (f)	do.
Mental Health Services	Senior Clinical Psychologist, Professional Branch (Item 09/0182)	P-I-2	Margin £2,218	do.
Do. do	Deputy Head Male Nurse, Grade 1, Clare-	G-II-4	Margin £959-£1022	do.
Do. do	mont Hospital (Item 09/1460) Librarian, Administrative Branch (new Item	P-II-2/3	Margin £712-£896	do.
	to be created) (a) (m)	(F)	**************************************	
Outros Tara	Library Assistant-in-Charge	C-III-2/3		do
Crown Law	Trust Officer (Special Duties), Trust Section, Public Trust Office (Item 12/0162)	C-II-5	Margin £1087-£1152	
Do	Trust Officer, Grade 4, Trust Section, Public	C-II-1	Margin £596-£654	do.

VACANCIES IN THE PUBLIC SERVICE-continued

Department			Position	Class	Salary	Date Returnable
					25 1 0000 01000	1965
Crown Law	••••		Inspector, Trust Section, Public Trust Office (Item 12/0210)	C-II-3/4	Margin £833-£1022	17th December
Agriculture		•	Field Assistant, Wongan Hills, Research Stations, Wheat and Sheep Division (Item 01/6230) (a) (d)	G-VI	78% (17 years)— Margin £538	do.
Public Works	••		Engineering Surveyor, Grade 2, Surveys Section, Planning, Design and Investiga- tion Branch, Engineering Division (Item 29/5515) (a) (k)	P-II-4/5	Margin £959–£1152	do.
Do.	•	••••	Clerk, Northam Water Supply, District Offices, Accounting Division (Item 29/ 1765)	C-II-1	Margin £596–£654	do.
Do.		••	District Officer, Drainage, Wilson-Torbay, Irrigation and Drainage Branch, Engineer- ing Division (Item 29/5733)	G-II-4	Margin £959-£1022	do.
Mines		****	Clerk-Typist, School of Mines, Kalgoorlie (Item 23/2030) (a)	C-V	74% (15 years)— Margin £374	do.
Local Governme	nt	••••	Anditor and Inspector, Grade 1, Inspection Branch (Item 21/0440) (c)	C-II-5/6	Margin £1087-£1282	do.
Do.	••••	••••	Typist, Minister's Office (Item 21/0125)	C-III-1/2	Margin £461-£572	do.

(a) Applications also called outside the Service under section 24.
(b) University degree with Geology as a major subject. Some experience desirable, but not essential.
(c) The possession of an academic qualification acceptable for Membership of the Australian Society of Accountants, or equivalent Institution, will be regarded as an important factor when judging efficiency under section 34 of the Public Service

(d) Junior Certificate, including English and Mathematics A, essential, with Science subjects desirable.
(e) Diploma of recognised agricultural college or approved equivalent. Considerable experience essential.
(f) Allowances will be considered for appointee with appropriate qualifications and experience.
(i) Applicants must hold certificates of competency in Sanitary Plumbing and Drainage.
(j) Leaving Certificate or equivalent preferred. General knowledge of Surveying, Material Testing and Drafting.
(k) W.A. School of Mines Surveyor's Certificate or the Perth Technical College Diploma in Engineering Surveying, or reversed equivalent. approved equivalent.

(b) Sound knowledge and wide experience in construction of earth and concrete dams, major irrigation and water supply projects, with ability to supervise and control large work gangs.

(m) Registration Certificate of the Library Association of Australia, or such qualifications and experience considered Consideration will be given to persons studying for the Registration Certificate. equivalent. (r) Diploma of a recognised school of social studies.

(t) Junior Certificate, including English and Mathematics A essential, with preference for Leaving Certificate with Science subjects desirable. Preference given to those studying the Associateship Course in Mining Geology.

Applications are called under section 34 of the Public Service Act, 1904-1963, and are to be addressed to the Public Service Commissioner and should be made on the prescribed form, obtainable from the offices of the various Permanent Heads of Departments.

3rd December, 1965.

R. H. DOIG. Public Service Commissioner.

Crown Law Department, Perth, 1st December, 1965.

THE Hon. the Minister for Justice has appointed the following persons as Commissioners for De-clarations under the Declarations and Attestations Act, 1913-1962:-

Raymond Harvey Bairstow—Kamballup. Stuart John Bray—Nedlands. Leon Aylesbury Crook—Morawa. Lance Edward Freeman—Hollywood. William Bishop Freeman—Kunnunurra. Desmond John Gaines—Scarborough. Jack Fingal Howson-Mount Pleasant. John Horton Seymour-Nedlands. Mercer William Ward-Mount Barker. Jacob Zufi-Wilson.

> R. C. GREEN, Under Secretary for Law.

COURTS OF SESSION ACT, 1921.

Crown Law Department, 25th November, 1965.

HIS Excellency the Governor in Executive Council, acting pursuant to the powers conferred by the above Act, has been pleased to appoint Howard William Olney, S.M., to be Deputy Chairman of the East Kimberley, West Kimberley and Broome Courts of Session.

Dated this 25th day of November, 1965.

R. C. GREEN, Under Secretary for Law. Chief Secretary's Department Perth, 24th November, 1965.

C.S.D. 7/62.

HIS Excellency the Governor in Council has approved of the appointment pursuant to section 5 of the Mental Treatment Act, 1927, of Dr. J. H. Leavesley to be a member of the Board of Visitors to Heathcote Reception Home for the period 1st December, 1965, to 30th November, 1967, vice Dr. A. G. S. Wallace, retired.

J. DEVEREUX, Under Secretary.

NURSES' REGISTRATION ACT, 1921-1959.

Department of Public Health, Perth, 25th November, 1965.

P.H.D. 1132/63.

HIS Excellency the Governor in Council, pursuant to section 16 (a) of the Nurses' Registration Act, 1921-59 has-

- (1) Cancelled the following appointments:-
 - Dr. J. D. Martin, Dr. A. G. Mathew, Dr. A. Murray, as examiners for the Midwifery Nursing Certificate;
 - Dr. F. Bell, Dr. A. J. Stubley, Dr. R. M. Ellison, Sister F. Wells, as examiners for the Mental Health Nursing Certificate.
- (2) Approved of the following appointments:-Dr. John Alexander Campbell Bamford, Dr. Archibald Roy Edmonds, Dr. Ian Calder Lewis, Professor William Bowie MacDonald, Dr. Gabriel Thomas Dadour, Dr. Erwin Haberfeld, Sister Dorothy Kerr, Sister

Catherine Green, Sister Mary Alice McGaffin, Sister Hazel Ruth Craig, Sister Jessie Frances Terry, as examiners for the Infant Health and Mothercraft Nursing Certificates;

- Dr. Mercy Sadka, Dr. Alan Fortune, as examiners for the General Nursing Certificate;
- Dr. Neville Francis Hills, Dr. Colin Morse Harrold, Mr. Paul Headley, as examiners for the Mental Health Nursing Certificate.

W. S. DAVIDSON, Commission or Public Health.

POLICE ACT, 1892-1952.

THE following unclaimed Stolen and Found Property will be sold by Public Auction at Central Police Station, Perth, on Tuesday, 14th December, 1965, at 9.30 a.m.

R. T. NAPIER, Commissioner of Police.

```
Stolen Property,
64/515—Lady's cycle.
64/280—Blanket, kettle, 10 drinking glasses, 2 pairs
       pliers.
piters.
65/357—3 gent's cycles.
65/395—Lady's cycle.
65/485—3 gent's cycles.
64/701—Transistor radio.
64/702—Car radio.
64/709—3 pkts. toothpaste, 1 pkt. Barrier Cream, 2 paint brushes, 1 bottle cool drink, 3 pkts. sweets.
64/712—Gent's cycle
64/712—Gent's cycle.
64/720—Gent's shirt, pr. gent's shoes, part pkt.
       cigarettes.
64/724—2 damaged car radios, 1 damaged speaker.
64/726—1 carton of cigarettes, 75 x 20 cigarettes,
14 x 10 cigarettes, 1 x 2oz. tobacco, 5 pkts.
chewing gum, 8 boxes matches, 2 pkts. cigar-
        ette papers.
 64/727—6 x 10 cigarettes.
 64/739—Brownie camera.
 64/741—1 playing record.
64/761—Transistor radio.
 64/789-4 tumblers, 2 rail fittings, car key ring.
 64/793—Gent's cycle.
 64/811—Sheath knife, pr. opera glasses.
 64/816—2 gent's singlets, 1 pr. briefs, 1 pr. bathers, 2 prs. gent's shoes, 1 jar honey, 2 x 10 cigar-
         ettes, 2 pkts. biscuits, 8 torch batteries.
 64/820—2 x 4 gal. drums petrol. 64/832—2 pkts. steel electrodes.
 64/837—1 motor car spare wheel, 1 tyre, 2 rear vision mirrors, 1 rear light reflector.
 64/840—Hacksaw, 1 wheel trim.
64/841—2 mudflaps, 2 tail lights, 2 petrol caps, 1
        rear vision mirror, 1 mascot.
 64/842—1 tyre.
64/844—1 torch.
64/863—Transistor radio.
 64/864—Blanket.
  64/867-1 pr. shorts.
 64/870—Gent's cycle.
 64/872-Lady's cycle.
  64/880—White metal bracelet, white metal ring.
  64/887—Wrecking bar.
  64/890—Gent's yellow metal wrist watch.
  64/902-1 carton of little cigars.
 64/906—5 tins hair spray.
64/907—3 x 20 cigarettes, 2 pkts. sweets.
64/911—118 pkts. cigarettes, 10 films, 6 pkts. flash bulbs, 4 bots. nail polish, 2 spark plugs, 8 pkts. cigarette papers, 6 tumbles, 1 box photo corpor
 ners, 2 cigarette lighters, 3 batteries (torch).
64/913—1 pr. leather gloves, 1 torch, shaving set, transistor radio, 2 small clocks, gent's white metal wrist watch, 2 cigarette lighters, 2 key
```

rings, 2 transistor ear-pieces, car coat.
64/917—Lady's cycle.
64/933—Small set socket spanners, hand torch.
64/939—Gent's overcoat, tin billy, 3 oil tins, 1 x ½
gal. plastic bottle funnel, key ring, 2 x 4 gal.

64/941—Piece of rope, torch, knife and fork.

drums

```
64/942—Dashboard panel, grass catcher, 1 x 5 gal.
drum of oil, oil lantern.
64/953—1 pr. bathers, 1 frock.
64/963—1 pr. lady's shoes, 1 dress.
64/966-2 rugs.
64/973—8 prs. stockings, 5 balls of wool, 3 combs, 1 pr. hand clippers.
64/977—3 hand drills, 1 slide projector.
64/978—Overnight bag, 4 prs. stockings.
64/979—Transistor radio.
 64/980-Blanket.
64/981—1 pr. gloves.
64/991—5 dresses, 5 blouses, 2 skirts, cardigan,
scarf, pr. bathers, belt, pr. lady's shoes, lady's
        umbrella.
 64/1001—8 fluorescent lamp tubes, 3 torch batteries.
 64/1002—Transistor radio.
 64/1010—car aerial.
64/1019—gent's cycle.
64/1020—Transistor radio, shaving kit, 1 pr. gloves,
 torch, travelling clock (damaged).
64/1021—Gent's cycle.
64/1022—Gent's cycle.
 64/1023—Gent's cycle.
 64/1024—Gent's cycle.
64/1025—1 x 20 cigarettes
 64/1030—2 spare wheels (590 x 15).
64/1041—Weather shield, 4 hub caps, 3 wheel
         trims, 4 rear vision mirrors, car aerial, mascot,
         mascot.
 64/1052—Gent's cycle.
64/1053—Gent's cycle.
 64/1056—30 x 20 cigarettes, 6 pkts. biscuits, 2 pkts. sweets, 3 pkts. nuts, 3 pkts. chewing guin, 2 pkts. band aids, 1 pkt. cigarettes papers, 1 x 2
 oz. tobacco.
64/1057—Approx. 4 gals. petrol.
64/1065—Transistor radio.
  64/1072—Gent's cardigan, gent's singlet, 1 knife.
  64/1077—Lady's cycle.
 64/1085—Gent's cycle.
64/1086—2 part tins of paint.
 64/1088—Car jack and handle.
64/1096—1 x 20 cigarettes, 1 pkt. chocolate, 1 tin
         fruit, 2 pkts. razor blades, 1 pkt. biscuits.
  64/1097—1 pick handle, tyre lever, rubber stamp.
  64/1099—Car mascot.
  65/589—6 gent's cycles, 1 boy's cycle, 2 ladies' cycles, 2 incomplete cycles, transistor radio.
 65/637—Gent's cycle frame.
65/645—Gent's cycle.
65/650—Transistor radio.
65/676—1 pr. binoculars.
 65/676—1 pr. binoculars.
65/680—Gent's cycle.
65/690—Safety razor, dog chain, first aid kit, torch, small tool roll, key case, W/M pocket watch, 2 door handles, leather satchel, telescope, 3 sets boxing gloves.
65/691—4 gent's cycles, lady's cycle.
65/692—Gent's cycle.
  65/693—Gent's cycle.
65/699—5 gent's cycles.
  65/704-5 gent's cycles, wheel barrow, 2 cycle rims,
  cycle frame, transistor radio, gent's yellow metal wrist watch, screwdriver.

65/716—7 gent's cycles, 2 ladies' cycles, 2 lengths curtain material, 2 novels, child's tricycle.

65/722—2 gent's cycles, 1 lady's cycle.

65/740—6 gent's cycles, 2 cycle wheels, sundry
          cycle parts.
  65/755—2 gent's cycles, 1 pair oars. 65/776—3 gent's cycles.
   65/794-2 gent's cycles, 1 lady's cycle.
   65/814—Cycle frame, 4 gent's cycles.
65/822—6 spare wheels (worn condition), boy's
           cycle, 1 spare wheel
   65/833-Rear vision mirror.
   65/855—4 cycle wheels, child's cycle.
65/857—Lady's yellow metal wrist watch.
   65/867—3 gent's cycles, 1 lady's cycle. 65/869—Boy's cycle, 4 gent's cycles.
   65/915-
                 -Boy's cycle, gent's cycle.
   65/926—Lady's cycle
   65/926—Lady's cycle.
65/943—3 gent's cycles, lady's cycle.
65/993—Hand torch, hand lantern.
65/1010—2 part cycles, cycle frame, cycle wheel, sundry cycle parts.
65/1011—1 pr. gum boots, blanket.
65/1012—White metal cigarette lighter, 1 pr. brassieres, half petticoat.
```

65/272—Roll of flex and plug.

65/280—Money purse.

65/275—Handbag, pr. leather shoes, umbrella.

```
65/283—Key ring.
65/284—Yellow metal locket.
65/285—Transistor radio.
65/1013—4 gent's cycles.
65/1014—Gent's shirt, gent's suit coat, 2 gent's
          wrist watches (damaged), 15 radiator hose clamps, 4 battery leads, 2 x 44 gal. drums, 1 x
                                                                                                                                             65/287-Money purse.
4 gal. drum, small quantity of petrol. 6/1016—Boy's cycle.
                                                                                                                                             65/289-2 towels.
                                                                                                                                            65/289—2 towels.
65/292—Pr. spectacles.
65/294—Box car tools.
65/300—Wallet.
65/301—Transistor radio (damaged).
65/302—Gladstone bag and gent's clothing.
65/304—Yellow metal dress ring.
65/306—Lady's yellow metal wrist watch.
65/311—Pr. spectacles.
65/313—White metal cigarette lighter.
65/330—Wallet.
                                          Found Property.
64/456-Kodak Retinette camera in case.
64/456—Kodak Retinette camera in case.
65/102—1 pr. spectacles.
65/104—Money purse.
65/105—Leather key-holder.
65/108—Money purse.
65/109—Purse-wallet.
65/116—Sundry clothing, saucepan, 15 umbrellas, small beach umbrella, 4 prs. spectacles, sundry footwear, 3 small blankets, 2 cigarette lighters, etc.
                                                                                                                                             65/334—Gent's white metal wrist watch.
                                                                                                                                            65/334—Gent's white metal wrist watch.
65/335—Pr. spectacles.
65/337—1 x 4 gal. jerry can.
65/342—Mattock head.
65/346—Key ring.
65/351—Cycle pump.
65/357—Money purse.
65/360—2 suitcases containing gent's clothing,
alarm clock tyre gauge, tie pin, toilet acces-
65/117—Wallet.
65/118—Pick and shovel.
65/119—Child's tricycle.
65/120—Quantity of books, sundry clothing, sundry
                                                                                                                                                        alarm clock, tyre gauge, tie pin, toilet acces-
 notebooks, 1 pr. spectacles, etc. 65/123—Key ring. 65/127—Yellow metal dress ring set with three
                                                                                                                                                        sories, cigarette lighter, etc.
                                                                                                                                             65/363—Money purse.
65/365—Money purse.
65/366—Fire extinguisher.
65/367—Money purse.
65/368—Safety razor.
           white stones.
 65/128—Handbag.
65/130—Handbag.
65/140—Small case, 8 table knives, plastic brush,
                                                                                                                                              65/368—Salety 1azol.
65/370—5 bottles beer.
65/371—2 air line gauges.
65/374—Suitcase, small camera, doll and sundries.
65/375—Gent's yellow metal wrist watch.
65/376—Money purse.
           lunch box.
 65/141—4 imitation dress rings, 1 imitation brace-
           let.
 65/146-Money purse.
 65/146—Money purse.
65/151—Lady's yellow metal ring (broken).
65/154—Key ring and wrist watch band.
65/156—1 pr. G. slippers.
65/162—Money purse.
65/163—Lady's yellow metal wrist watch.
65/165—6 beauty cases.
65/169—Transistor radio.
                                                                                                                                               65/379—Car jack and horn.
                                                                                                                                               65/380—Airways bag.
                                                                                                                                               65/381—Beer extractor.
65/382—Gent's yellow metal wrist watch, transistor
                                                                                                                                              radio.
65/382—Gent's yellow metal wrist watch, transistor radio.
65/386—Gladstone bag and gent's clothing.
65/387—Old suitcase and gent's clothing.
65/391—Smoking pipe.
65/395—Lady's yellow metal wrist watch.
65/399—Lady's marcasite wrist watch, 1 pr. spec-
  65/172—Money purse.
  65/172—Money purse.
65/173—Fountain pen.
65/175—Crash helmet.
65/178—Yellow metal chain and pendant.
65/180—Gent's overcoat.
                                                                                                                                               65/405—Handbag, cane chair, pr. sunglasses.
65/406—Key wallet, singlet, cycle repair kit, 1 pr.
  65/181—Money purse.
65/184—Gent's white metal wrist watch.
65/185—Money purse.
65/187—Cement mixer minus motor.
65/190—Sundry clothing and purses, 5 umbrellas,
                                                                                                                                               thongs, pr. sunglasses, pr. spectacles.
65/407—2 only 20 ft. x 3 ft. tarpaulins, 2 coat hangers, hair brush, money purse, harmonica, cardigan, 7 prs. thongs, pr. oilskin pants, 1
            Kodak camera, etc.
  65/191—Money purse.
65/195—Mantel radio.
65/201—White stone necklace.
                                                                                                                                                          bottle beer.
                                                                                                                                               65/419—1 pr. spectacles.
65/434—27 tins of cool drink.
65/438—Lady's white metal wrist watch, plastic raincoat, gear wheel, hand saw, 2 yellow metal
  65/202—Money purse and 1 pr. ear rings. 65/204—1 pr. spectacles. 65/205—Child's stroller.
                                                                                                                                                          rings, 1 pr. bathers, pr. sunglasses, canvas
  65/209—Key ring.
65/215—Fruit knife.
                                                                                                                                                          roll, pr. spectacles.
                                                                                                                                               65/441—Money purse, mosquito net, pr. sunglasses. 65/464—2 blankets, tea towel, sportscoat, 2 prs. trousers, pr. braces, knife, fork and tin opener. 65/474—Shelton projector and transformer, part louvre frame, bottle wine, pr. sunglasses, shop-
   65/216—Wallet.
65/217—1 pr. football boots.
  65/217—1 pr. football boots.
65/220—Money purse.
65/223—Wallet.
65/224—Yellow metal brooch.
65/227—Roll of carpet tape.
65/232—Gent's white metal wrist watch.
65/234—Key ring.
65/236—Suitcase of gent's clothing.
65/238—Money purse.
65/240—2 spanners, hub cap remover.
                                                                                                                                                           ping bag and clothing, spare wheel, 2 bottles
                                                                                                                                                           beer, ½ gal. wine.
                                                                                                                                                 65/477—Tool-box containing sundry carpenter's
                                                                                                                                                           tools.
                                                                                                                                                65/486—Handbag, playing record, compact, books. 65/496—School-case, 2 key rings, suitcase and clothing, pr. spectacles, 24 tins jam. 65/520—Gladstone bag and car parts, quantity of purses, gent's yellow metal wrist watch, 3 blankets, sheet, gladstone bag, cutlery, darts, quantity of clothing, doll, 5 bottles beer, cigarette lighter, gent's white metal wrist watch, 1 x 12 gal drum of dieseline prespectacles 2
   65/238—Money purse.
65/240—2 spanners, hub cap remover.
65/241—Gent's yellow metal wrist watch.
65/248—Handbag and clothing.
65/249—Gent's white metal wrist watch.
65/250—Lady's umbrella.
   65/251—Rug.
65/252—Money purse.
65/253—Money purse.
                                                                                                                                                1 x 12 gal. drum of dieseline, pr. spectacles, 2 umbrellas, 4 flippers, 1 face mask, 5 bottles beer, 1 bottle wine, blanket, etc. 65/526—Gent's white metal wrist watch, 3 bottles
    65/256—Fan, sundry purses and handbags, 17 prs.
              sunglasses, sundry clothing, 3 pens, 2 vases,
              5 bottles soda water, 2 tins spaghetti, 1 pkt.
tea, lampshade, small suitcase, 4 umbrellas,
                                                                                                                                                           beer.
                                                                                                                                                 65/527-Pr. mocassins, pr. sunglasses, car jack,
                                                                                                                                                           pr. spectacles.
               yellow metal bracelet.
                                                                                                                                                65/532—Transistor radio.
65/540—Gladstone bag and clothing, shirt, pr. socks, fuel pump, gent's coat.
65/544—2 money purses.
65/545—Overnight bag and clothing, plate, set
   65/258—Kitbag and gent's clothing.
65/260—Tyre pressure gauge.
65/261—Money purse.
65/262—2 crash helmets.
```

beakers, mug, etc.

65/588-Metal medicine chest.

65/589-9 bottles beer, 12 tins beer, 1 bottle wine, 2 prs. trousers, jacket, leg iron caliper, lady's clothing, bed cover, rabbit trap.

65/601—Shovel. 65/602—Cuff-link, 4 prs. spectacles, money purse, pr. sunglasses, lady's clothing, cycle pump, plastic raincoat.

65/603—7 lengths $1\frac{1}{2}$ in. galvanised piping, 1 length $1\frac{1}{2}$ in. copper piping.

65/608—2 money purses. 65/609—Pr. sandals. 65/613—2 cycle pumps, money purse, 2 prs. spectacles, suitcase.

65/615—Door and glass panel for electric range. 65/616—Pkt. metal nuts, 66 ft. tape, 3 money purses, small piece of carpet, Falcon hub-cap,

swimming pool filter.
65/617—Hub-cap, pr. leather gloves, lady's yellow metal wrist watch, gent's white metal wrist watch watch.

65/622-Pr. spectacles.

65/636—Wooden crutch. 65/637—Hearing aid.

65/639—Gent's white metal wrist watch, money

65/639—Gent's white metal wrist watch, money purse, tennis racquet.
65/640—5 handbags, white metal dress ring, Brownie camera and case, sundry clothing, Kodak camera, 4 purses, 2 toy bears, rhinestone brooch, 2 umbrellas, etc.
65/641—6 purses, 4 prs. spectacles, 5 bottles beer, sundry clothing, yellow metal pendant and chain, violin (damaged), 1 x ½ gal. wine, spanner, lady's yellow metal ring, spare wheel, 2 langths dress material headlight rim plastic 2 lengths dress material, headlight rim, plastic football, etc.

65/642-60 bottles beer, 3 bottles wine.

65/643—Esky cooler, 2 bottles beer, child's scooter.

GOVERNMENT LAND SALES.

THE undermentioned allotments of land will be offered for sale by public auction on the dates and at the places specified hereunder, under the provisions of the Land Act, 1933-1965, and its regulations.

PAKINGTON.—Lots (A) (B) (C) 91, 1r., up-set price £50. 97, 39.3p.; 98, 1r. 4p.; upset price £55 each. 99, 100 and 101, set price £50. 31, 55.39., 36, 11. 49., upset price £55 each. 99, 100 and 101, 1r. each, upset price £60 each. 102, 1r., upset price £65. 105, 1r.; 106, 39.3p.; upset price £70 each. 107, 108, 1r. each, upset price £65 each. 109, 110, 111, 1r. each, upset price £60 each. 112, 1r. 4p.; upset price £55. £60 each. 112, 1r. 4p.; upset price £55.

Tuesday, 11th January, 1966, at 2.30 p.m. at the Court House, Geraldton.

- (A) Residential building conditions.
- (B) Subject to examination of survey.
- (C) Limit of one lot per person

All improvements on the land offered for sale are the property of the Crown and shall be paid for as the Minister may direct, whose valuation shall be final and binding on the purchaser.

Plans and further particulars of this sale may be obtained from the Lands Department, Perth.

> C. R. GIBSON. Under Secretary for Lands.

FORFEITURES.

THE undermentioned leases have been forfeited under the Land Act, 1933-1963 for the reasons stated.

> C. R. GIBSON. Under Secretary for Lands.

Name; Lease; District; Reason; Corres.; Plan. Brickwood, T. P.; 338/750; Norseman Lot 727; Non-compliance with conditions; 2907/47; Townsite.

Farrant, F. A. L.; 347/15615; Nelson Location 12651; Non-compliance with conditions; 3423/63; 443/80 E.2.

Houston, M. H. and A. B.; 338/8650; Jerramungup Lot 130; Non-payment of rent; 2897/64; Townsite.

McManus, W. J.; 392/601; Ninghan; Non-compliwith conditions; 2521/48; 96/80 and ance 97/80.

Oates, T. G.; 997/88; Meekatharra Lot 239; Noncompliance with conditions; 10402/09; Town-

Robertson, J. and B. D.; 3117/1017; Norseman Lot 894; Non-compliance with conditions; 563/35; Townsite.

RESERVES.

Department of Lands and Surveys, Perth, 3rd December, 1965.

HIS Excellency the Governor in Executive Council has been pleased to set apart as Reserves the land described in the Schedule below for the purpose therein set forth.

Corres. 2823/65.

CARNARVON.—No. 27893 (Departmental Housing (Medical Department)), Lot Nos. 995 and 999 (3 roods 1.2 perches). (Plan Carnarvon Sheet 1.)

Corres. 4031/65.

CONDINGUP.—No. 27891 (Native Housing), Lot Nos. 41, 42, 45, 46 and 55 to 58, inclusive (2 acres). (Plan Condingup Townsite.)

Corres. 3093/15.

DERBY.—No. 27862 (Arboretum), Lot No. 655 (2 acres). (Plan Derby Townsite.)

Corres. 3352/64.

ESPERANCE.—No. 27888 (Conservation of Flora) Location No. 1889 (about 10,750 acres). (Plan 422/80 E.F. 3, 4.)

Corres. 3308/65.

FRANKLAND.—No. 27894 (Church Site (Seventh Day Adventists)), Lot No. 31 (2 acres). (Plan Frankland Townsite.)

Corres 1799/23

GERALDTON .-- No. 27896 (Hall Site), Lot No. 1773 (0.7 perches). (Diagram 68029, Plan Geraldton Townsite, Sheet 2.)

Corres. 3255/62.

HALLS CREEK.—No. 27840 (Native Housing), Lots Nos. 116, 147, 149, 152 and 154 (3 roods 18.4 perches). (Plan Halls Creek Townsite.)

Corres. 4524/65.

KALAMUNDA.—No. 27899 (Parkland) Lot No. 224 (1 acre 3 roods 7 perches). (Plan M.210-4.)

NINGHAN.—No. 27863 (Water, Camping and Resting Place for Travellers), Location No. 3083 (320 acres 0 roods 23 perches). (Plan 67/80C. 3, 4.)

Corres. 1201/63.

PIAWANING.—No. 27905 (Rubbish Disposal Site), Lot No. 50 (7 acres 0 roods 23 perches). (Diagram 70654, Plan Piawaning Townsite.)

Corres. 2176/65.

PINGELLY.—No. 27839 (Drive-In Theatre), Lot No. 827 (about 4 acres 0 roods 31 perches). (Diagram 70759, Plan Pingelly Townsite.)

Corres. 2926/65.

PORT HEDLAND.—No. 27892 (Native Housing), Lots Nos. 474, 475 and 479 (2 roods 4.3 perches). (Plan Port Hedland, Sheet 1.)

Corres. 3307/65.

ROCKY GULLY.—No. 27895 (Church Site (Seventh Day Adventists)), Lot No. 125 (1 rood 38.4 perches). (Plan Rocky Gully Townsite.)

Corres. 1968/55.

WILLIAMS.—No. 27887 (Conservation of Flora), Locations Nos. 15501 and 11729 (about 925 acres). (Plan 387/80 D.1.)

Corres. 4797/01.

WILLIAMS.—No. 27897 (Recreation), Location No. 15351 (3 acres 2 roods 20 perches). (Diagram 69386, Plan 409 C/40 D.3.)

Corres. 3354/64.

WILLIAMS.— No. 27902 (Conservation of Flora), Location No. 13843 (880 acres 2 roods 24 perches). (Plan 387/80 C.D., 2.)

C. R. GIBSON, Under Secretary for Lands.

RESERVE No. 339.

Department of Lands and Surveys, Perth, 3rd December, 1965.

Corres. 6362/97, V2.

IT is hereby notified for general information that His Excellency the Governor in Executive Council has been pleased to revoke the Order in Council issued under Executive Council Minute No. 3974 dated 28th September, 1921, whereby Reserve No. 339 "Recreation" was placed under the control and management of the Katanning Road Board. (Plan 377 A/40 A.2.)

C. R. GIBSON, Under Secretary for Lands.

RESERVE No. 25296.

Department of Lands and Surveys, Perth, 3rd December, 1965.

Corres. 523/59.

IT is hereby notified for general information that His Excellency the Governor in Executive Council has been pleased to revoke the Order in Council issued under Executive Council Minute No. 516 dated the 20th March, 1959, whereby Reserve No. 25296 (Mullewa Lots 190 and 191) was vested in The Federation of Western Australian Police and Citizens Boys Clubs Incorporated in trust for the purpose of "Police Boys Club Site" and approve of the cancellation of the relevant Vesting Order accordingly.

C. R. GIBSON, Under Secretary for Lands.

CHANGE OF PURPOSES OF RESERVES.

Department of Lands and Surveys, Perth, 3rd December, 1965.

HIS Excellency the Governor in Executive Council has been pleased to approve, under section 37 of the Land Act, 1933-1965 as follows:—

Corres. 6362/97, V2.—Of the purpose of Reserve No. 339 (Kojonup District) being changed from "Recreation" to "Quarry (Sand)". (Plan Katanning 40, Sheet 3.)

Corres. 316/00.—Of the purpose of Reserve No. 7095 (Nuyts District), being changed from "Post and Telegraph" to "Water". (Plan 13/300.)

Corres. 706/02, V3.—Of the purpose of Reserve No. 9474 (Avon District) being changed from "Water Supply (Rabbit Department)" to "Water." (Plan 54/80 C.3.)

Corres. 2877/11.—Of the purpose of Reserve No. 13515 (Meekatharra Lots 377 and 378) being changed from "Public Buildings (State)" to "Native Welfare". (Plan Meekatharra Townsite.)

Corres. 2520/34.—Of the purpose of Reserve No. 21317 (Williams Location 13508) being changed from "Timber (Mallet Growing)" to "Gravel." (Plan 385A/40 C.2.)

Corres. 523/59.—Of the purpose of Reserve No. 25296 (Mullewa Lots 190 and 191), being changed from "Police Boys Club Site" to "Government Requirements (Native Welfare Department)" (Plan Mullewa Townsite.)

C. R. GIBSON, Under Secretary for Lands.

AMENDMENTS OF RESERVES.

Department of Lands and Surveys, Perth, 3rd December, 1965.

HIS Excellency the Governor in Executive Council has been pleased to approve, under section 37 of the Land Act, 1933-1965, as follows:—

Corres. 4797/01.—Of the amendment of the boundaries of Reserve No. 7803 (Williams District) "Excepted from Sale or Occupation" to exclude Williams Locations 15350 and 15351 as surveyed and shown on diagram 69386 and of its area being reduced by 12 acres 1 rood 36 perches accordingly. (Plan 409 C/40 D.3.)

Corres. 12791/04.—Of the amendment of the boundaries of Reserve No. 10069 (Kalamunda Lots 189, 216, 217 and 224) "Excepted from Sale" to exclude Kalamunda Lot 224 and of its area being decreased by 1 acre 3 roods 7 perches accordingly. (Plan M.210-4.)

Corres. 3525/05.—Of the amendment of the boundaries of Reserve No. 10336 (Darkan Lots 13, 61, 73, 81) "Excepted from Sale" to exclude Darkan Lot 73 and of its area being decreased by 1 rood accordingly. (Plan Darkan Townsite.)

Corres. 3093/15.—Of the amendment of the boundaries of Reserve No. 16140 (Derby Lot 485) "Caravan Park" to exclude the land now designated as Derby Lot 655 and of its area being reduced to 3 acres 0 roods 21 perches accordingly. (Plan Derby Townsite.)

Corres. 3122/29.—Of the amendment of the boundaries of Reserve No. 20831 (Kulin Lot 165) "Aerial Landing Ground" to include Kulin Lots 253 and 254 and of its area being increased to about 217 acres accordingly. (Plan Kulin Townsite.)

Corres. 357/56.—Of the amendment of the boundaries of Reserve No. 24423 (Wongan Hills Lot 350) "Water Supply" to comprise Wongan Hills 477 only and of its area being increased to about 1 acre 2 roods 16 perches accordingly. (Plan Wongan Hills Townsite.)

Corres. 4360/99.—Of the amendment of the boundaries of Reserve No. 27092 (Katanning Lot 965) "Recreation" to include Katanning Lot 967 and of its area being increased to 156 acres 3 roods 24 perches accordingly. (Plan Katanning Townsite (South Sheet).)

C. R. GIBSON, Under Secretary for Lands.

CANCELLATIONS OF RESERVES.

Department of Lands and Surveys, Perth, 3rd December, 1965.

HIS Excellency the Governor in Executive Council has been pleased to approve under section 37 of the Land Act, 1933-1965, as follows:—

Corres. 2962/14.—Of the cancellation of Reserve No. 15690 (Babakin Lot 17) "Public Buildings (Commonwealth)." (Plan Babakin Townsite.)

Corres. 2607/64.—Of the cancellation of Reserve No. 27299 (Carnarvon Lots 972 to 977, inclusive, 979, 988, 989, 991, 992 and 994) "Use and Requirements of the Town of Carnarvon". (Plan 377D/40 C.3.)

C. R. GIBSON, Under Secretary for Lands.

SALE OF UNIVERSITY ENDOWMENT LANDS. Department of Lands and Surveys, Perth, 3rd December, 1965.

Corres. 7605/04, V2.

IT is hereby notified for general information that His Excellency the Governor in Executive Council has been pleased to approve under the provisions of the University Endowment Act Amendment Act, 1927, of the sale of the undermentioned land:—

(i) Portion of Swan Location 2103 and being lots 216, 217, 218, 225, 229, 230, 231, 232, 233 and 234 on Plan 7468 and being portion of the land comprised in Certificate of Title Volume 1243, folio 297.

(ii) Portion of Swan Location 2103 and being lots 6, 7, 8, 9, 16 and 17 on Diagram 31175 and being portion of the land comprised in Certificate of Title Volume 1243, folio 297.

C. R. GIBSON, Under Secretary for Lands.

PIAWANING TOWNSITE.

Amendment of Boundaries.

Department of Lands and Surveys, Perth, 3rd December, 1965.

Corres. 4494/13.

HIS Excellency the Governor in Executive Council has been pleased to approve, under section 10 of the Land Act, 1933-1965, of the amendment of the boundaries of Piawaning Townsite to include the whole of Piawaning Lot 50 as surveyed and shown on Diagram 70654. (Plan Piawaning Townsite and 57/80, A.3.)

C. R. GIBSON, Under Secretary for Lands.

COLLIE TOWNSITE.

Amendment and Redescription of Boundaries.

Department of Lands and Surveys, Perth, 3rd December, 1965.

Corres. 1076/97, Vol. 6.

IT is hereby notified that His Excellency the Governor in Executive Council has been pleased to approve, under section 10 of the Land Act, 1933-1965, of the amendment and redescription of the boundaries of Collie Townsite, to comprise the area described in the schedule hereto.

Schedule.

(a) All that portion of land bounded by lines starting from the western corner of Collie Town Lot 345 and extending north-easterly along the south-eastern side of Hull Road and onwards to the right bank of the Collie River; thence generally south-easterly downwards along that bank to a point situate in prolongation westerly of the southern boundary of Wellington Location 752; thence easterly to and along that boundary to the north-western corner of location 1394; thence south-westerly along the north-western boundary of that location and onwards to and along the north-western boundary of Coal Mining Lease 549 to the north-eastern corner of Coal Mining Lease 337; thence north-westerly along the north-eastern boundary of that lease and the north-eastern side of Christie Street to the south-eastern alignment of Wilson Street, thence south-westerly along that alignment to the north-eastern side of Coombs Street; thence south-easterly along that side to the south-western side of the Collie-Bowelling Railway Reserve; thence south-easterly along that side to a point situate in prolongation north-easterly of the south-eastern side of Gaven Street; thence generally south-westerly to and along that side and onwards to the southern side of Gibbs Street; thence generally north-westerly along that side to a point situate in prolongation north-easterly of the north-western boundary of late Coal Mining Lease 339; thence south-westerly to and along that boundary to a point situate in prolongation south-easterly of the north-eastern boundary of Collie Town Lot 1356; thence northwesterly to the eastern corner of that lot; thence south-westerly along the south-eastern boundary of that lot and onwards to the south-western side of McVee Road; thence north-westerly along that side to the south-western side of Chapman Street; thence south-easterly along that side to the eastern corner of lot 1360; thence south-westerly along the south-eastern boundary of that lot to the northern corner of lot 1367; thence south-easterly and southwesterly along boundaries of that lot and onwards to the north-eastern alignment of Dransfield Road; thence north-westerly along that alignment to the western corner of lot 1460; thence north-easterly

along north-western boundaries of that lot and lots 1459, 1458 and 1457 and onwards to the northeastern side of Preston Road; thence generally north-westerly along that side to the north-west-ern corner of lot 1446; thence north-westerly to and along the south-western boundary of lot 325 and the south-western side of Crampton Street to the south-eastern side of Mungalup Road; thence south-westerly along that side to the northwestern corner of the western severance of location 4515; thence south-westerly along the western boundary of that severance to the easternmost north-eastern corner of location 4344; thence westerly along the northern boundary of that location to its intersection with a line 50 links southeasterly from and parallel to the centre-line of the Griffin Mine Railway, thence generally northeasterly along that line to a point situate in prolongation north-westerly of the north-eastern boundary of location 2808; thence south-easterly to the north-western corner of that location; thence south-westerly and south-easterly along boundaries of that location to the north-western side of Atkinson Street; thence north-easterly along that side to the south-western side of Wittenoom Street; thence north-westerly along that side to the north-western side of a one chain road passing along the north-western boundaries of lots 1271 and 1270; thence generally north-easterly along that side to the south-western alignment of Throssell Street; thence south-easterly along that alignment to the north-western alignment of Atkinson Street aforesaid; thence north-easterly along that alignment to a point situate in pro-longation south-easterly of the south-western boundary of lot 1465; thence north-westerly to and along that boundary and onwards to a point situate in prolongation south-westerly of the north-western boundary of lot 1220; thence northeasterly to and along that boundary to the southwestern side of Hutton Street; thence north-westerly along that side to the north-western side of Newbold Street; thence north-easterly along that side to the south-western side of Jones Street; thence north-westerly along that side to the east-ern corner of lot 1347; thence south-westerly, north-westerly, north-easterly and south-easterly along boundaries of that lot to the north-western side of Clune Street; thence north-easterly along state of orthe sides, whence north-eastern side of McKinley Street; thence south-easterly along that side to the north-eastern side of Mornington Road; thence north-westerly along that side to a point situate in prolongation north-easterly of the south-western houndary of lot 1886; thence south-westerly eastern boundary of lot 1886; thence south-westerly to and along that boundary and south-westerly, generally north-easterly and generally easterly along boundaries of lot 1898 to the north-western corner of lot 1893; thence easterly along the northern boundary of that lot and onwards to the northeastern side of Mornington Road aforesaid; thence north-westerly along that side to the south-western corner of location 3932 and thence generally north-easterly and north-westerly along boundaries of that location to the starting point.

(b) Collie Town Lot 1348.

(Public Plans Collie Central and Collie Regional.)

C. R. GIBSON, Under Secretary for Lands.

LOTS OPEN FOR SALE.

Department of Lands and Surveys, Perth, 3rd December, 1965.

IT is hereby notified, for general information, that the undermentioned lots are now open for sale under the conditions specified, by public auction, as provided by the Land Act, 1933-1965, at the following upset prices:—

Applications to be Lodged at Perth.

Corres. 3638/65.

DARKAN.—Town Lot 73; £65; business only. Subject to the following conditions:—

The purchaser of the lot shall erect thereon business premises to comply with local authority by-laws within two years from the

date of sale. Failure to comply with this condition will render the license forfeitable. A transfer of the license will not be approved and a Crown Grant of the lot will not be issued until the purchaser has complied with the building condition, or has produced evidence that foundations for a building approved by the local authority have been erected and, also, that evidence has been produced to the local authority that it is intended to complete the building without delay.

The purchaser shall when erecting premises install a Septic Sewerage system acceptable to and approved by the Department of Public Health.

Corres. 2327/62.

DUNSBOROUGH.-Town Lot 163: £200.

Subject to the following conditions:—

The purchaser of the lot shall erect thereon a residence to comply with local authority bylaws within two years from the date of sale. Failure to comply with this condition will render the license forfeitable. A transfer of the license will not be approved and a Crown Grant of the lot will not be issued until the purchaser has complied with the building condition, or has produced evidence that foundations for a building approved by the local authority have been erected and, also, that evidence has been produced to the local authority that it is intended to complete the building without delay.

The purchaser shall when erecting premises install a Septic Sewerage system acceptable to and approved by the Department of Public Health.

Corres, 3784/65.

JERRAMUNGUP.—Town Lots 60 and 61, £60 each; 97, £65; residential only.

Subject to the following conditions:-

The purchaser of each lot shall erect thereon a reidence to comply with local authority by-laws within two years from the date of sale. Failure to comply with this condition will render the license forfeitable. A transfer of the license will not be approved and a Crown Grant of the lot will not be issued until the purchaser has complied with the building condition, or has produced evidence that foundations for a building approved by the local authority have been erected and, also, that evidence has been produced to the local authority that it is intended to complete the building without delay.

Corres. 3869/65.

KUNUNURRA.—Town Lots 254 to 257 (inclusive), £90 each; 259 and 311, £100 each; residential purposes only.

Subject to the following conditions:-

The purchaser of each lot shall erect thereon a residence to comply with local authority by-laws within two years from the date of sale. Failure to comply with this condition will render the license forfeitable. A transfer of the license will not be approved and a Crown Grant of the lot will not be issued until the purchaser has complied with the building condition, or has produced evidence that foundations for a building approved by the local authority have been erected and, also, that evidence has been produced to the local authority that it is intended to complete the building without delay.

Such buildings shall comply with the standards laid down by the Kununurra Inter Departmental Committee. All plans and specifications shall be passed by the above Committee before building commences.

Corres. 1535/58.

LANCELIN.—Town Lot 95; £150.

Subject to the following conditions:-

(a) The purchaser of the lot shall erect thereon a residence to comply with local authority by-laws within two years from the

date of sale. Failure to comply with this condition will render the license forfeitable. A transfer of the license will not be approved and a Crown Grant of the lot will not be issued until the purchaser has complied with the building condition, or has produced evidence that foundations for a building approved by the local authority have been erected and, also, that evidence has been produced to the local authority that it is intended to complete the building without delay.

(b) Subject to payment for improvements should the purchaser be other than the owner of same.

Corres. 514/60.

LEEMAN.—Town Lots 69, £110; 72, 90 and 103, £100 each; 70, 71, 87, 104, 124, £90 each; 73 to 86 (inclusive), 88, 89, 91 to 100 (inclusive), 102, 125 to 136 (inclusive), 123, £80 each; residential purposes.

Subject to the following conditions:-

The purchaser of each lot shall erect thereon a residence to comply with local authority by-laws within two years from the date of sale. Fallure to comply with this condition will render the license forfeitable. A transfer of the license will not be approved and a Crown Grant of the lot will not be issued until the purchaser has complied with the building condition, or has produced evidence that foundations for a building approved by the local authority have been erected and, also, that evidence has been produced to the local authority that it is intended to complete the building without delay.

Corres. 2677/64.

WONGAN HILLS.—Suburban Lot 469; £50. Plans showing the arrangement of the lots referred to are now obtainable at this office.

C. R. GIBSON, Under Secretary for Lands.

TENDERS FOR GRAZING LEASE.

Dundas District—Near Norseman.

Department of Lands and Surveys, Perth, 3rd December, 1965.

Corres. 2781/63.

TENDERS are hereby invited under section 116 of the Land Act, 1933-1965, for the leasing for "Grazing Purposes Only" of the land described in the schedule hereto for a term of seven (7) years, at a minimum annual rental of £52, subject to the following conditions:—

- (a) No standing timber or vegetation shall be interfered with in any way except by the process of natural grazing.
- (b) All existing roads and tracks shall remain open for unrestricted use by the public.
- (c) The lessee shall pay the full cost of survey if called upon, should such survey be found necessary to define the lease boundaries.
- (d) Compensation will not be payable at the expiration or earlier determination of the lease for any improvements effected on the demised land.
- (e) Any person holding a Forest Produce License shall be entitled to access over the subject land should they have need to enter the land in connection with the purpose of the License.

Schedule.

All that portion of land containing about 20,798 acres bounded by lines starting from the intersection of the south-eastern side of the Norseman-Esperance Railway Reserve with the southern boundary of P.L. 393/519 and extending easterly along the southern boundary of that lease to the western side of the Coolgardie-Esperance Highway; thence southerly about 324 chains 3 links

along that side; thence southerly to the northwestern corner of Reserve 4508; thence southerly along the western boundary of that Reserve to the northern side of a three chain road passing along the northern boundaries of Dundas Locations 160, 153 and 199; thence generally westerly along that side to the south-eastern side of the Norseman-Esperance Railway Reserve aforesaid and thence generally north-easterly along that side to the starting point.

Tenderers must state the annual rental which they are prepared to pay and tenders accompanied by one half year's tendered rental plus £1 lease and registration fees must be submitted in a sealed envelope endorsed "Tender for Grazing Lease, Eucla Division, Correspondence No. 2781/63", and must be lodged at the Department of Lands and Surveys on or before Wednesday, 29th December, 1965.

The highest or any other tender will not necessarily be accepted.

(Plans 350/80 and 371/80.)

C. R. GIBSON, Under Secretary for Lands.

CANCELLATION OF DEDICATION.

Department of Lands and Surveys,

Perth, 3rd December, 1965.

Corres. 1795/59.

HIS Excellency the Governor in Executive Council has been pleased to cancel, under the provisions of the State Housing Act, 1946-1964, the dedication of Wellington Location 4859 to the purpose of the said Act. (Plan Bunbury, sheets 3 and 4.)

C. R. GIBSON, Under Secretary for Lands.

LAND OPEN FOR SELECTION

Perth Land Agency

Department of Lands and Surveys, Perth, 3rd December, 1965.

IT is hereby notified, for general information, that the areas scheduled hereunder are available for selection under Part V of the Land Act. 1933–1965, and the regulations appertaining thereto, subject to the provisions of the said Act.

Applications must be lodged at the Department of Lands and Surveys, Perth, not later than the date specified but may be lodged before such date if so desired.

All applications lodged on or before such date will be treated as having been received on the closing day, and if there are more applicants than one for any block, the application to be granted will be determined by the Land Board. Any lands remaining unselected will continue available until applied for or otherwise dealt with.

If a Land Board sitting becomes necessary, the applicants for the blocks will be duly notified of the date, time, and place of the meeting of the Board, and there shall be an interval of at least seven days between the closing date and the sitting of the Board.

All indigenous marketable timber, including sandalwood and mallet, is reserved to the Crown, subject to the provisions of Clause 14 of the Regulations.

OPEN ON AND AFTER WEDNESDAY, 29th DECEMBER, 1965

SCHEDULE I

District and Location No.	Area		Price per Acre	Plan	Corres. No.	Locality and Classification
Esperance 1577 (c) (j) (m)	a. 1,581	r. p. 0 30	£ s. d. 19 0	422/80 F. 3	3363/59	About 25 miles west of Esperance, p. 115 of Corres. 4714/54, V. 2
Nelson 12725 (c) (j) (m)	abt. 1,020	0 0	16 0	438B/40 E. 1, 2	2590/61	15 miles south of Qualeup
,, 12724 (c) (j) (m)	,, 825		1 4 6	,,,	,,	,, ,, ,,
Victoria 10589 (h) (j) (k) (m)	363	2 0	,	191/80 D. E. 4	3692/65	About 25 miles east of Ajana.
Wellington 3960 (j) (k) (m)	197	0 5	18 0	384C/40 D. 4	1236/24	About 13 miles south-west of Williams.
Williams 15350 (i) (j) (k)	8	3 16	30 0 0 (Purchase price)	409C/40 D. 3	4797/01	6 miles west of Lime Lake Siding.

SCHEDULE II

District	Description	Plan	Corres. No.
Williams (12 miles south-west of Popanyinning) (i) (j) (k)	That portion of Crown land containing about 16 acres, bounded on the north by part of the south boundary of Location 3415; on the east by a road along the west boundary of Location 1740; and on the south-west by Road No. 3431. Purchase price, £35	378D/40 A. B. 4	2840/62

- (c) Subject to payment for improvements. (In cash.)
- (h) Subject to pricing.
- (i) Available under section 53 of the Land Act, 1933.
- (j) Subject to mining conditions.
- (k) Available to adjoining holders only.
- (m) Not available under the provisions of section 53 of the Land Act, 1933.

LAND OPEN FOR PASTORAL LEASING. Under Part VI of the Land Act, 1933-1965. OPEN WEDNESDAY, 12th JANUARY, 1966.

Eastern Division—Buningonia District. Corres. 4595/65.

IT is hereby notified for general information that the area of approximately 12,920 acres, as described in the schedule below, will be available for selection as from Wednesday, 12th January, 1966, subject to the condition that a Pastoral Lease of this land may only be granted to a lessee of land in the same locality.

Applications for this land may be lodged at the Department of Lands and Surveys, not later than Wednesday, 12th January, 1966, and must be accompanied by a deposit of £2 12s. 6d.

Schedule.

All that area of Crown land bounded on the north by Pastoral Lease No. 395/773, on the east by lease 3114/481, on the south by lease 395/932 and on the west by lease 395/772.

(Plan 26/300.)

Perth, 3rd December, 1965.

C. R. GIBSON, Under Secretary for Lands.

STATE HOUSING ACT, 1946-1961.

Cancellation of Dedication.

Corres. 8747/44.

IT is hereby notified that His Excellency the Governor in Executive Council has been pleased to cancel the dedication under the provisions of the State Housing Act, 1946-1961, of the lands described in the following schedule:—

Lot or Location No.; Lands and Surveys Department File No.

Bruce Rock Lot 317; 3708/65. Collie Lot 760; 3875/65. Mosman Park Lot 270; 3849/65. Mosman Park Lot 307; 4246/65. Mosman Park Lot 337; 4170/65. Swan Location 5642; 3974/65. Swan Location 5673; 4169/65. Swan Location 6522; 3873/65. Wellington Location 4832; 3795/65.

> C. R. GIBSON, Under Secretary for Lands.

LOCAL GOVERNMENT ACT, 1960.

Closure of Roads.

WHEREAS Ivan Victor Bowron, Augustus Warren Marwick and Gordon Francis Barlow, being the owners of the land over or along which the undermentioned road extends have applied to the Shire of Brookton to close the said road which is more particularly described hereunder, that is to say:—

Brookton.

Corres. 4693/11, V2.

B.686. The surveyed road along the easternmost boundary of Avon Location 15763; from the northeast corner of the Location to its most eastern south-east corner. (Plan 343 C/40 D.3.)

WHEREAS The Minister for Lands, being the owner of the land over or along which the undermentioned roads extend has applied to the Shire of Esperance to close the said roads which are more particularly described hereunder, that is to say:—

Esperance.

Corres. 4714/54.

E.63. (a) That portion of the surveyed road along the northern boundary of Esperance Location 671 (Diagram 45464) now surveyed and shown as portion of location 1577 on Original Plan 7745.

(b) The whole of the surveyed road through Esperance Locations 496 and 597 as delineated and coloured brown on Original Plan 2894.

(Plan 422/80 F.4.)

WHEREAS James Geoffrey Shaw, Frank Roy Whitford, Geoffrey Vincent Ilich, John Ilich and Thomas Ilich, being the owners of the land over or along which the undermentioned road extends have applied to the Shire of Gingin to close the said road which is more particularly described hereunder, that is to say:—

Gingin.

Corres. 7323/50.

G.445. The road adjoining the easternmost boundary of Swan location 5382; from the north-eastern corner of the said location, to the north-eastern corner of location 7837. (Plan 31/80 B.2.)

WHEREAS we, Wilfred Ernest Whyatt, Ethel Rose Whyatt, George Pinney, and Jessie Gertrude Pinney, being the owners of the land over or along which the undermentioned roads extend have applied to the Shire of Gnowangerup to close the said roads which are more particularly described hereunder, that is to say:—

Gnowangerup.

Corres. 1378/26.

G.454. (a) That portion of Road No. 7524 along the north eastern boundary of Plantagenet Location 4592 and the north eastern and eastern boundaries of location 3409; from the north west corner of location 4592 to the western alignment of Road No. 12210.

(b) That portion of Road No. 8586 along the southern boundary of Kojonup Location 7572, from the road described in paragraph (a) above to the western alignment of Road No. 12210.

(Plan 435/80 A.B.I.)

WHEREAS The Minister for Lands, being the owner of the land over or along which the undermentioned roads extend has applied to the Shire of Kulin to close the said roads which are more particularly described hereunder, that is to say:—

Kulin.

Corres. 4969/20.

K.565. (a) The whole of West Street, plus widenings, Kulin; from the south-eastern alignment of Bullock Street to the north-western alignment of the road along the south-eastern boundaries of lots 125 to 132, inclusive.

(b) The whole of Bullock Street, plus widenings, Kulin; from the prolongation north-westward of the north-eastern boundary of lot 132 to the north-eastern alignment of the surveyed road along the south-western boundaries of lots 122 and 125.

(Plan Kulin Townsite.)

WHEREAS The Minister for Lands, being the owner of the land over or along which the undermentioned road extends has applied to the Shire of Morawa to close the said road which is more particularly described hereunder, that is to say:—

Morawa.

Corres. 1028/27.

M.654. That portion of Croot Street (plus widening) Morawa now surveyed and shown as part of Morawa Lot 346 on Lands and Surveys diagram 70315. (Plan Morawa Townsite.)

WHEREAS Rarriwell and Meda Pty. Limited and Napier Downs Pty. Ltd., being the lessees of the land over or along which the undermentioned road extends have applied to the Shire of West Kimberley to close the said road which is more particularly described hereunder, that is to say:—

West Kimberley.

Corres. 2022/12.

W.831. The whole of Road No. 4357 extending through Pastoral Leases 3114/594, 396/496 and 396/495. (Plans Derby 4 mile, Yampi 4 mile and 139/300.)

WHEREAS The Minister for Lands, being the owner of the land over or along which the undermentioned road extends has applied to the Shire of Wongan-Ballidu to close the said road which is more particularly described hereunder, that is to say:—

Wongan Ballidu.

Corres. 3394/65.

W.837. That portion of Wallis Street, Ballidu, plus widenings, along the south-western boundary of lot 63; from the south-eastern alignment of Baroota Street to the north-western alignment of Alpha Street. (Plan Ballidu Townsite.)

And whereas the Council has assented to the said application.

And whereas the Governor in Executive Council has approved this request:

It is hereby notified that the said roads are hereby closed.

C. R. GIBSON, Under Secretary for Lands.

LOCAL GOVERNMENT ACT, 1960.

Department of Lands and Surveys, Perth, 3rd December, 1965.

IT is hereby declared that, pursuant to the resolution of the Shire of Albany passed at a meeting of the Council held on or about 14th December, 1964, the undermentioned lands have been set apart, taken, or resumed under section 17 of the Public Works Act, 1902, for the purpose of a new road, that is to say:—

Albany.

 $L. \& S. \ 1145/65 \ (MR368), \ M.R.D. \ 933/64.$

Road No. 991 (widening of part). That portion of Plantagenet Location 4951 as delineated and coloured dark brown on lands and Surveys Diagram 70859.

Road No. 992 (widening of part). That portion of Plantagenet Location 401 as delineated and coloured dark brown on Lands and Surveys Diagram 70859.

1 rood 23.5 perches and 15.8 perches, being resumed from Plantagenet Locations 401 and 4951, respectively.

(Notice of intention to resume gazetted 4th December, 1964.) Public Plan 451C/40, D.4.)

IT is hereby declared that, pursuant to the resolution of the Shire of Albany passed at a meeting of the Council held on or about 12th March, 1964, the undermentioned lands have been set apart, taken, or resumed under section 17 of the Public Works Act, 1902, for the purpose of a new road, that is to say:—

Albany.

1199/16 (R1253).

Road No. 1079 (widening of part). That portion of Plantagenet Location 51 as delineated and coloured dark brown on Lands and Surveys Diagram 70560, 24.7 perches being resumed from Plantagenet Location 51. (Notice of intention to resume gazetted 9th July, 1965.) (Public Plan 451C/40, E.4.)

IT is hereby declared that, pursuant to the resolution of the Shire of Armadale-Kelmscott passed at a meeting of the Council held on or about 4th February, 1964, the undermentioned lands have been set apart, taken, or resumed under section 17 of the Public Works Act, 1902 for the purpose of a new road, that is to say—

Armadale-Kelmscott.

2386/63 (R1148).

Road No. 3828 (Streich Avenue—extension). A strip of land one chain wide leaving the northern terminus of the present road at the south-western corner of lot 5 of Canning Location 31 (L.T.O. Diagram 15629) and extending, as delineated and

coloured dark brown on Lands and Surveys Diagram 70327, north-westward along the south-western boundaries of the said lot and lot 6 (L.T.O. Diagram 16039) to Road No. 1288 at the north-western corner of the latter lot, 3 roods being resumed from Canning Location 31. (Notice of Intention to resume gazetted 9th July, 1965.) (Public Plan 341B/40, D.1.)

IT is hereby declared that, pursuant to the resolution of the Shire of Boddington passed at a meeting of the Council held on or about 11th August, 1960, the undermentioned lands have been set apart, taken, or resumed under section 17 of the Public Works Act, 1902, for the purpose of a new road, that is to say:—

Boddington.

1745/25 (R937).

Road No. 7417 (widening of parts). Those portions of Williams Locations 7290 and 15245 (Reserve 25034) as delineated and coloured dark brown on Lands and Surveys Diagram 69770.

Road No. 8445 (widening of parts and deviation of part). Those portions of Williams Locations 7290 and 11840 as delineated and coloured dark brown on Lands and Surveys Diagrams 69771 and 69772.

1 acre 0 roods 30.6 perches and 2 acres 1 rood 17 perches, being resumed from Williams Locations 7290 and 11840, respectively.

(Notice of intention to resume gazetted 6th August, 1965.) The area of Reserve 25034 is hereby reduced by 11.3 perches. (Public Plan 384A/40, C1.)

IT is hereby declared that, pursuant to the resolution of the Shire of Bridgetown passed at a meeting of the Council held on or about 11th October, 1962, the undermentioned lands have been set apart, taken, or resumed under section 17 of the Public Works Act, 1902, for the purpose of a new road, that is to say:—

Bridgetown.

9509/00, V.3 (R1152).

Road No. 1848 (deviation of part). That portion of Nelson Location 930 as delineated and coloured dark brown on Lands and Surveys Diagram 70374, 2 acres 2 roods 4 perches being resumed from Nelson Location 930. (Notice of intention to resume gazetted 16th July, 1965.) (Public Plan 439B/40, F2.)

IT is hereby declared that, pursuant to the resolution of the Shire of Bruce Rock passed at a meeting of the Council held on or about 18th September, 1963, the undermentioned lands have been set apart, taken, or resumed under section 17 of the Public Works Act, 1902, for the purpose of a new road, that is to say:—

Bruce Rock.

1465/29 (R1198).

Road No. 8417 (deviation of part). A strip of land one chain wide leaving the present road within Avon Location 14515 and extending, as delineated and coloured dark brown on Lands and Surveys Diagram 70463, generally westward through the said location to a surveyed road on its western boundary, four acres 1 rood 29 perches being resumed from Avon Location 14515. (Notice of intention to resume gazetted 16th July, 1965.) (Public Plan 4/80, E4.)

IT is hereby declared that, pursuant to the resolution of the Shire of Busselton passed at a meeting of the Council held on or about 16th February, 1961, the undermentioned lands have been set apart, taken, or resumed under section 17 of the Public Works Act, 1902, for the purpose of a new road, that is to say:—

Busselton.

2130/90, V.2 (R973).

Road No. 1291 (widening of part). These portions of Sussex Location 11 as delineated and coloured dark brown on Lands and Surveys Diagram

68493, 4 acres 1 rood 27 perches being resumed from Sussex Location 11. (Notice of intention to resume gazetted 23rd July, 1965.) (Public Plan 413B/40, E1.)

IT is hereby declared that, pursuant to the resolution of the Shire of Busselton passed at a meeting of the Council held on or about 13th July, 1961, the undermentioned lands have been set apart, taken, or resumed under section 17 of the Public Works Act, 1902, for the purpose of a new road, that is to say:-

Busselton.

3630/23 (R1114).

Road No. 10014 (widening of parts). Those portions of Sussex Location 393 containing an aggregate of 1 acre 0 roods 2.3 perches and that portion of location 1354 all as delineated and coloured dark brown on Original Plan 9660.

Road No. 12979. A strip of land varying in width leaving Road No. 10014 at a south-eastern corner of Sussex Location 393 and extending, as delineated and coloured dark brown on Original Plan 9660, northward inside and along part of the eastern boundary of the said location.

4 acres 3 roods 21 perches and 1 rood 12.7 perches being resumed from Sussex Locations 393 and 1354, respectively.

(Notice of intention to resume gazetted 27th August, 1965.) (Public Plan 413A/40 A.2.)

IT is hereby declared that, pursuant to the resolution of the Shire of Carnamah passed at a meeting of the Council held on or about 15th March, 1965, the undermentioned lands have been set apart, taken, or resumed under section 17 of the Public Works Act, 1902, for the purpose of a new road, that is to say:--

Carnamah.

L. & S. 2050/65 (MR364), M.R.D. 181/65.

Road No. 12970. A strip of land three chains wide, widening as delineated and coloured dark brown on Lands and Surveys Diagram 70867, commencing at the south-western corner of toria Location 10234 and extending, as surveyed, northward along the western boundary of said location to its north-eastern corner; 1 acre 0 rood 1.4 perches being resumed from Victoria Location 10234. (Notice of intention to resume gazetted 26th February, 1965.) 94/80 A.4.) (Public Plans 91/80 A.1.,

IT is hereby declared that, pursuant to the resolution of the Shire of Chittering passed at a meeting of the Council held on or about 20th September, 1962, the undermentioned lands have been set apart, taken, or resumed under section 17 of the Public Works Act, 1902, for the purpose of a new road, that is to say:

Chittering.

2967/62 (R1150).

Road No. 2062 (widening of parts). Those portions of Swan Locations 1436, 2099, 2448 and 1858 as delineated and coloured dark brown on Lands and Surveys Diagrams 70235 and 70236. 2 acres rood 10 perches, 2 roods 34.4 perches, 3 roods 32.5 perches and 1 rood 0.2 perches, being resumed from Swan Locations 1436, 1858, 2099 and 2448, respectively. (Notice of intention to resume gazetted 23rd July, 1965.) (Public Plan 31/80 D.3.

IT is hereby declared that, pursuant to the resolution of the Shire of Collie passed at a meeting of the Council held on or about 8th December, 1964, the undermentioned lands have been set apart, taken, or resumed under section 17 of the Public Works Act, 1902, for the purpose of a new road, that is to say:-

Collie.

L. & S. 1104/65 (MR365), M.R.D. 939/64.

Road No. 3509 (widening of part). That portion of Wellington Location 1892 as delineated and coloured dark brown on Lands and Surveys Diagram 70854, 4 acres 3 roods 13 perches being resumed from Wellington Location 1892. (Notice of intention to resume gazetted 4th December, (Public Plan 410D/40A.4.)

IT is hereby declared that, pursuant to the resolu-tion of the Shire of Cranbrook passed at a meeting of the Council held on or about 8th April, 1965, the undermentioned lands have been set apart, taken, or resumed under section 17 of the Public Works Act, 1902, for the purpose of a new road, that is to say:-

Cranbrook. 358/63 (R1035).

Road No. 12957. A strip of land one chain wide leaving a surveyed road at a south-eastern corner Kojonup Location 7214 opposite the southwestern corner of location 5190 and extending as western corner of location 5190 and extending as surveyed and as delineated and coloured dark brown on Lands and Surveys Diagram 68918 northward along the eastern boundary of said location 7214 to its north-eastern corner, 4 perches being resumed from Kojonup Location 7214. (Notice of intention to resume gazetted 16th July, 1965 (Public Plan 437D/40 B4)

IT is hereby declared that, pursuant to the resolutions of the Shires of Cuballing and Narrogin passed at meetings of the Councils held on or about 25th January, 1962, and 10th November, 1964, respectively the undermentioned lands have been set apart, taken, or resumed under section 17 of the Public Works Act, 1902, for the purpose of a new road, that is to say:-

(Public Plan 437D/40 B4,)

Cuballing and Narrogin.

431/62 (R867).

Road No. 1633 (widening of parts). Those portions of Williams Locations 4199, 1057 and 7828 as delineated and coloured dark brown on Lands and Surveys Diagrams 69702 and 69703. 33.5 perches, 3 roods 12.4 perches and 31.8 perches, being resumed from Williams Locations 1057, 4199 and 7828, respectively. (Notice of intention to resume gazetted 16th July, 1965.) (Public Plan 385A/40,

IT is hereby declared that, pursuant to the resolution of the Shire of Dumbleyung passed at a meeting of the Council held on or about 11th February, 1965, the undermentioned lands have been set apart, taken, or resumed under section 17 of the Public Works Act, 1902, for the purpose of a new road, that is to say:

Dumblevung.

L. & S. 1455/65 (MR367), M.R.D. 1040/64.

Road No. 3375 (widening of parts). Those portions of Williams Locations 939 and 5909 as delineated and coloured dark brown on Lands and lineated and Surveys Diagram 70851. 1 acre 1 rood 29.9 perches and 2 roods 16.4 perches, being resumed from Williams Locations 939 and 5909, respectively. (Notice of intention to resume gazetted 8th January, 1965.) (Public Plan 408 D/40, B3.)

IT is hereby declared that, pursuant to the resolution of the Shire of Exmouth passed at a meeting of the Council held on or about 5th November, 1965, the undermentioned lands have been set apart, taken, or resumed under section 17 of the Public Works Act, 1902, for the purpose of a new road, that is to say:-

Exmouth.

L. & S. 923/46 (MR369), M.R.D. 1089/63.

Road No. 12976. A strip of land one chain wide commencing on the north-western boundary of Lyndon Location 30 and extending, as surveyed (Original Plan 5429), generally southward through the said location to a south-eastern boundary of

Road No. 12076 (deviation of part). A strip of land one chain wide leaving the present road within Lyndon Location 30 and extending, as surveyed and shown on L.T.O. Diagram 31058, northwestward through the said location to its northwestern boundary.

(Public Plan 95/300.)

IT is hereby declared that, pursuant to the resolution of the Shire of Gingin passed at a meeting of the Council held on or about 29th July, 1963, the undermentioned lands have been set apart, taken, or resumed under section 17 of the Public Works Act, 1902, for the purpose of a new road, that is to say:-

Gingin.

3763/60 (R1306).

Road No. 11172 (a) Extension. A strip of land one chain wide leaving the southern terminus of the present road within Swan Location 885 and extending, as surveyed generally south-eastward through the said location and location 551 to the southern boundary of the latter location; thence eastward along the southern boundary of said location 551 and through location 1098 to a line in prolongation southerly of the eastern boundary of the northern severance of lot 1 of said location 1098 (L.T.O. Diagram 22548). Portion of Road No. 2140 is hereby superseded.

(b) Deviation. A strip of land 150 links, widening in parts, leaving the present road within Swan Location 1098 and extending, as delineated and coloured dark brown on Original Plan 9615 and as surveyed, north-westward through the said location and locations 551, 545 and 885 and to and through location 1373 to Road No. 2140.

2 roods 29 perches, 3 acres 0 roods 30 perches, 3 acres 2 roods 17 perches, 3 roods 12.9 perches and 3 roods 19 perches, being resumed from Swan Locations 545, 551, 885, 1098 and 1373, respectively.

(Notice of intention to resume gazetted 15th October, 1965.) (Public Plan Gingin 40, Sheet 1,

IT is hereby declared that, pursuant to the resolution of the Shire of Gnowangerup passed at a meeting of the Council held on or about 19th December, 1962, the undermentioned lands have been set apart, taken, or resumed under section 17 of the Public Works Act, 1902, for the purpose of a new road, that is to say:

Gnowangerup.

3226/62 (R1000).

Road No. 12975. A strip of land two chains wide leaving a surveyed road at a south-western corner of Kent Location 1340 and extending as delineated and coloured dark brown on Lands and Surveys diagram 69943, eastward inside and along a southern boundary of and through the said location to a surveyed road on its north-eastern boundary, 20 acres 2 roods, 37 perches being resumed from Kent Location 1340. (Notice of intention to resume gazetted 23rd July, 1965.) (Public Plan 435/80 C3.)

IT is hereby declared that, pursuant to the resolution of the Shire of Greenbushes passed at a meeting of the Council held on or about 23rd March, 1964, the undermentioned lands have been set apart, taken, or resumed under section 17 of the Public Works Act, 1902, for the purpose of a new road, that is to say:-

Greenbushes.

2428/19 (R1223).

Road No. 12974. A strip of land one chain wide, its eastern side commencing at a point on the eastern boundary of Nelson Location 7972 situate ten chains north of the south-eastern corner of the location and extending, as delineated and coloured dark brown on Lands and Surveys Diagram 70520, northward inside and along the eastern boundary of the said location to its north-eastern corner, 3 acres 3 roods 32 perches being resumed from Nelson Location 7972. (Notice of intention to resume gazetted 9th July, 1965.) (Public Plan 414C/40 E.4.)

IT is hereby declared that, pursuant to the resolution of the Shire of Irwin passed at a meeting of the Council held on or about 30th April, 1962, the undermentioned lands have been set apart, taken, or resumed under section 17 of the Public Works Act, 1902, for the purpose of a new road, that is to say:-

Irwin.

1275/62 (R1072).

Road No. 12836 (widening of part). That portion of Victoria Location 2764 as delineated and coloured dark brown on Lands and Surveys Diagram 70140, 8 perches being resumed from Victoria Location 2764. (Notice of intention to resume gazetted 16th July, 1965.) (Public Plan 124B/40

IT is hereby declared that, pursant to the resolution of the Shire of Kojonup passed at a meeting of the Council held on or about 22nd November, 1962, the undermentioned lands have been set apart, taken, or resumed under section 17 of the Public Works Act, 1902, for the purpose of a new road, that is to say:-

Kojonup.

2527/60 (R1101).

Road No. 351 (Widening of part). That portion of Kojonup Location 7310 as delineated and coloured dark brown on Lands and Surveys Diagram 70232, 1 rood 33.3 perches being resumed from Kojonup Location 7310. (Notice of intention to resume gazetted 30th July, 1965.) (Public Plan Kojonup, 40 Sheet 1, C.2.)

IT is hereby declared that, pursuant to the resolib hereby declared that, pursuant to the resolution of the Shire of Kondinin passed at a meeting of the Council held on or about 23rd October, 1964, the undermentioned lands have been set apart, taken, or resumed under section 17 of the Public Works Act, 1902, for the purpose of a new road, that is to say:—

Kondinin.

1723/35 (R1256).

Road No. 9585 (widening of part). That portion of Roe Location 580 as delineated and coloured dark brown on Lands and Surveys Diagram 70581, 2 roods 28.8 perches being resumed from Roe Location 580. (Notice of Intention to resume gazetted 16th July, 1965.) (Public Plan 375/80 A.1.)

IT is hereby declared that, pursuant to the resolution of the Shire of Koorda passed at a meeting of the Council held on or about 9th May, 1963, the undermentioned lands have been set apart, taken, or resumed under section 17 of the Public Works Act, 1902, for the purpose of a new road, that is to say:-

Koorda.

1204/63 (R1173).

Road No. 12968. A strip of land one chain wide leaving Road No. 8940 on the eastern boundary of Ninghan Location 2783 and extending, as surveyed, generally southward along the said boundary to a surveyed road at the south-eastern corner of the location.

Road No. 12968 (deviation of part). A strip of land one chain wide, widening at its terminus, leaving the present road on the eastern boundary of Ninghan Location 2783 and extending as de-lineated and coloured dark brown on Lands and Surveys Diagram 70404, south-westward through the said location to a surveyed road on its southern boundary, 5 acres 2 roods 20 perches being re-sumed from Ninghan Location 2783.

(Notice of intention to resume gazetted 23rd July, 1965.) (Public Plan 65/80 D.3.)

IT is hereby declared that, pursuant to the resolution of the Shire of Manjimup passed at a meeting of the Council held on or about 22nd April, 1965, the undermentioned lands have been set apart, taken, or resumed under section 17 of the Public Works Act, 1902, for the purpose of a new road, that is to say:—

Manjimup.

L. & S. 1127/63 (MR358), M.R.D. 400/63.

Road No. 3329 (widening of parts). Those portions of Nelson Location 166, Crown land and these portions of Location 1216 containing an aggregate of 2 roods 35.8 perches all as delineated and coloured dark brown on Original Plan 9947.

Road No. 4568 (widening of part). That portion of Nelson Location 1216 containing 29.5 perches as delineated and coloured dark brown on Original Plan 9947. 27.9 perches and 3 roods 25.3 perches, being resumed from Nelson Locations 166 and 1216, respectively.

(Notice of intention to resume gazetted 9th April, 1965.) (Public Plan 442C/40 D3.)

IT is hereby declared that, pursuant to the resolution of the Shire of Manjimup passed at a meeting of the Council held on or about 10th October, 1956, the undermentioned lands have been set apart, taken, or resumed under section 17 of the Public Works Act, 1902, for the purpose of a new road, that is to say:—

Manjimup.

1677/29 (R337).

Road No. 7845 (Rose Street). (a) Extension. A strip of land one chain wide, widening as surveyed, leaving the southern terminus of the present road at the southernmost corner of Manjimup Lot 169 (Reserve 22447) and extending, as surveyed, south-westward along the south-eastern boundary of Lot 550 and inwards to and along the south-eastern boundary of Lot 559 (Reserve 23674) to Plunkett Street at the southernmost corner of said Lot 559.

(b) Deviation of part. Those portions of Manjimup Lot 447 railway reserve and Crown land as delineated and coloured dark brown on Original Plan 9013, 1.3 perches being resumed from Manjimup Lot 447. (Notice of intention to resume gazetted 10th September, 1965.) The area of Reserve 23674 is hereby reduced to 2 roods 26.9 perches. (Public Plan Manjimup.)

IT is hereby declared that, pursuant to the resolution of the Shire of Perth passed at a meeting of the Council held on or about 13th September, 1963, the undermentioned lands have been set apart, taken, or resumed under section 17 of the Public Works Act, 1902, for the purpose of a new road, that is to say:—

Mingenew.

1476/22 (R1003).

Road No. 12429 (extensions). A strip of land one chain wide, widening at its terminus as delineated and coloured dark brown on Lands and Surveys Diagram 70021, leaving the eastern terminus of the present road at the south-eastern corner of Yandanooka Estate Lot 101 and extending, as surveyed, eastward to and along the southern boundary of lot 48 to a surveyed road at its southeastern corner, 2 acres 1 rood 37 perches being resumed from Yandanooka Estate Lot 48. (Notice of intention to resume gazetted 16th July, 1965.) (Public Plan 123/80 E.2.)

IT is hereby declared that, pursuant to the resolution of the Shire of Morawa passed at a meeting of the Council held on or about 16th April, 1964, the undermentioned lands have been set apart, taken, or resumed under section 17 of the Public Works Act, 1902, for the purpose of a new road, that is to say:—

Morawa.

L. & S. 4547/49 (MR363), M.R.D. 279/64.

Road No. 4141 (widening of parts). Those portions of Victoria Locations 2018, 2019 and 4537 as delineated and coloured dark brown on Lands

and Surveys Diagrams 70798 and 70799. 3 acres 0 roods 17 perches, 2 roods 20.5 perches and 35.7 perches, being resumed from Victoria Locations 2018, 2019 and 4537, respectively. (Notice of intention to resume gazetted 30th April, 1965.) (Public Plan 122/80 B.2.)

IT is hereby declared that, pursuant to the resolution of the Shire of Morawa passed at a meeting of the Council held on or about 28th March, 1963, the undermentioned lands have been set apart, taken, or resumed under section 17 of the Public Works Act, 1902, for the purpose of a new road, that is to say:—

Morawa.

887/63 (R907).

Road No. 12956. A strip of land one chain wide, widening as delineated and coloured dark brown on Lands and Surveys Diagram 69822, leaving a surveyed road at the north-western corner of Victoria Location 8843 and extending, as surveyed, south-eastward and southward along the south-western boundary of the said location and the western boundary of the said location and the western boundary of location 8403 to the south-western corner of the latter location, 1 acre, 2 roods, 26.8 perches being resumed from Victoria Location 8403. (Notice of intention to resume gazetted 9th July, 1965.) (Public Plan 128/80 B.C.1.)

IT is hereby declared that, pursuant to the resolution of the Shire of Mount Marshall passed at a meeting of the Council held on or about 27th July, 1964 the undermentioned lands have been set apart, taken, or resumed under Section 17 of the Public Works Act, 1902, for the purpose of a new road, that is to say:—

Mount Marshall.

7459/20, V3 (R1290).

Road No. 6208 (widening of part). That portion of Avon Location 25535 as delineated and coloured dark brown on Lands and Surveys Diagram 58691, 2 roods 37.1 perches being resumed from Avon Location 25535. (Notice of intention to resume gazetted 9th July, 1965). (Public Plan 55/80 B.4.)

IT is hereby declared that, pursuant to the resolution of the Shire of Mount Marshall passed at a meeting of the Council held on or about 21st April, 1961, the undermentioned lands have been set apart, taken, or resumed under section 17 of the Public Works Act, 1902, for the purpose of a new road, that is to say:—

Mount Marshall.

1072/61 (R700).

Road No. 8564 (widening of parts). Those portions of Ninghan Locations 1570 and 1569 as delineated and coloured dark brown on Lands and Surveys Diagrams 69351 and 69352 respectively.

Road No. 12965. A strip of land one chain wide, widening at its termini, leaving Road No. 8564 on the western boundary of Ninghan Location 1590 and extending, as delineated and coloured dark brown on Original Plan 9365, south-eastward through the said location and location 376 (Reserve 17772) to a surveyed road on the southern boundary of said location 1590.

Road No. 12966. A strip of land one chain wide, widening in parts, leaving a surveyed road at the north-western corner of Gabbin Lot 34 (Reserve 18561) and extending, as delineated and coloured dark brown on Original Plan 9365 and as surveyed, southward inside and along the western boundary of said lot and through the Wyalkatchem-Mukinbudin Railway reserve to the northern alignment of Hammond Street (Road No. 6127).

2 acres 2 roods 18 perches, being resumed from Avon Location 15144; 1 acre 1 rood 15.3 perches, 1 acre 1 rood 16.7 perches and 3 acres 1 rood 34 perches, being resumed from Ninghan Locations 1569, 1570 and 1590, respectively.

(Notice of intention to resume gazetted 16th July, 1965.) The areas of Reserves 17772 and 18561 are hereby reduced by 0.2 perches and 2 acres 0 roods 33 perches respectively. (Public Plans 55/80 A.1.2., Gabbin.)

IT is hereby declared that, pursuant to the resolution of the Shire of Mundaring passed at meetings of the Council held on or about 13th July, 1950 and 15th July, 1954, the undermentioned lands have been set apart, taken, or resumed under section 17 of the Public Works Act, 1902, for the purpose of a new road, that is to say:—

Mundaring.

L. & S. 2839/03, V5 (MR373), M.R.D. 654/64.

Road No. 28 (Great Eastern Highway—widening of part). That portion of Glen Forrest Lot 158 as delineated and colcured dark brown on Original Plan 8091, 1 rood 4.1 perches being resumed from Glen Forrest Lot 158. (Notice of intention to resume gazetted 29th October, 1965.) (Public Plan Glen Forrest.)

IT is hereby declared that, pursuant to the resolution of the City of Nedlands passed at a meeting of the Council held on or about 6th June, 1963, the undermentioned lands have been set apart, taken, or resumed under section 17 of the Public Works Act, 1902, for the purpose of a new road, that is to say:—

City of Nedlands.

1781/62 (R1272).

Road No. 12977. A strip of land 150 links wide widening at its commencement leaving a surveyed road on a northern boundary of Swan Location 2103 and extending as delineated and coloured dark brown on Original Plan 9376, generally southward through the said location to and along the eastern boundary of Location 7718 and an eastern boundary of and through Reserve 8636 to Brockway Road on the easternmost boundary of said Reserve 8636.

Road No. 12978 (Lemnos Street). A strip of land one chain wide leaving Road No. 1941 at the south-eastern corner of Swan Location 6815 (Reserve 18747) and extending, as delineated and coloured dark brown on Original Plan 9376 westward along the southern boundary of the said location to Road No. 12977 at is south-western corner.

Road No. 10105 (extension). A strip of land one chain wide widening at its terminus as delineated and coloured dark brown on Original Plan 9376, leaving the present road at the northwestern corner of Swan Location 2121 and extending, as surveyed, westward to and along the northern boundaries of Locations 3150 and 5286 to Road No. 12977 at the north-western corner of the lastmentioned location.

An area of 4 acres 0 roods 37 perches is hereby resumed from Swan Location 2103.

(Public Plans Shenton Park No. 113. P.218-4.)

IT is hereby declared that, pursuant to the resolution of the Shire of Northampton passed at a meeting of the Council held on or about 5th February, 1963, the undermentioned lands have been set apart, taken, or resumed under section 17 of the Public Works Act, 1902, for the purpose of a new road, that is to say:—

Northampton.

11191/12 (R1001).

Road No. 4896 (widening of part). That portion of Victoria Location 932 as delineated and coloured dark brown on Lands and Surveys Diagram 70020, 4 acres 1 rood 19 perches being resumed from Victoria Location 932. (Notice of intention to resume gazetted 6th August 1965.) (Public Plan 160 D/40 B.4.)

IT is hereby declared that, pursuant to the resolution of the Shire of Nungarin passed at a meeting of the Council held on or about 5th March, 1964, the undermentioned lands have been set apart, taken, or resumed under section 17 of the Public Works Act, 1902, for the purpose of a new road, that is to say:—

Nungarin.

2797/33 (R1293).

Road No. 9292 (widening of part). Those portions of Avon Locations 14161 and 26030 as delineated and coloured dark brown on Lands and Surveys

Diagram 70528. 2 roods 20.6 perches and 1 rood 11.8 perches, being resumed from Avon Locations 14161 and 26030, respectively. (Notice of intention to resume gazetted 10th September, 1965.) (Public Plan 34/80 F.2.)

IT is hereby declared that, pursuant to the resolution of the Shire of Nungarin passed at a meeting of the Council held on or about 22nd January, 1964, the undermentioned lands have been set apart, taken, or resumed under section 17 of the Public Works Act, 1902, for the purpose of a new road, that is to say:—

Nungarin.

320/64 (R1283).

Road No. 9552 (extension). A strip of land one chain wide, widening within Avon Locations 26076, 14966, 14975 and 14976 as delineated and coloured dark brown on Lands and Surveys Diagrams 70567, 70568 and 70569, leaving the western terminus of the present road at the south-western corner of Location 24115 and extending, as surveyed, generally westward along the southern boundaries of locations 14189, 14976 and 26076 to a surveyed road at the south-western corner of the lastmentioned location. 3 roods 4 perches, 1 rood 20 perches, 1 rood 20.7 perches and 26.1 perches, being resumed from Avon Locations 14966, 14975, 14976 and 26076, respectively. (Notice of intention to resume gazetted 16th July, 1965.) (Public Plan 34/80, E2.)

IT is hereby declared that, pursuant to the resolution of the Shire of Nungarin passed at a meeting of the Council held on or about 5th March, 1965, the undermentioned lands have been set apart, taken, or resumed under section 17 of the Public Works Act, 1902, for the purpose of a new road, that is to say:—

Nungarin.

646/64 (R1145).

Road No. 12963. A strip of land one chain wide, widening within Avon Locations 11102, 11145 and 11087 as delineated and coloured dark brown on Lands and Surveys Diagrams 70340 and 70341, leaving a surveyed road at the north-western corner of location 11102 and extending, as surveyed, generally southward along the western boundaries of said location 1102 and locations 11088, 9387 and 11087 to a surveyed road at the south-western corner of the lastmentioned location. 4 acres 0 roods 21 perches, 3 roods 0.7 perches and 1 acre, being resumed from Avon Locations 11087, 11102 and 11145, respectively. (Notice of intention to resume gazetted 23rd July, 1965.) (Public Plan 34/80, E3.4.)

IT is hereby declared that, pursuant to the resolution of the Shire of Pingelly passed at a meeting of the Council held on or about 23rd January, 1963, the undermentioned lands have been set apart, taken, or resumed under section 17 of the Public Works Act, 1902, for the purpose of a new road, that is to say:—

Pingelly.

295/63 (R1144).

Road No. 1500 (a) Extension. A strip of land of irregular width at its commencement narrowing to one chain wide, widening within Avon Locations 5247, 25862 and Reserve 9714 as delineated and coloured dark brown on Original Plan 9607, leaving the eastern terminus of the present road at the north-eastern corner of location 5457 and extending as surveyed, southward along the eastern boundary of said location 5457 to a point on that boundary situate 623.4 links from the north-eastern corner of the location; thence generally south-eastward to and through location 25862 and Reserve 9714 to and along part of the southern boundary of the said reserve and the southern boundary of location 953 to the south-eastern corner of the lastmentioned location; thence southward and eastward along part of the western boundary and part of the southern boundary of location 5247 to a line in prolongation north-westerly of the southwestern boundary of location 6357.

(b) Deviation of part. A strip of land varying in width leaving the present road on the northern boundary of Avon Location 5457 and extending, as delineated and coloured dark brown on Original Plan 9607 and as surveyed, south-eastward through the said location to its eastern boundary and onward to rejoin the present road on a south-western boundary of location 25862.

Road No. 12958. A strip of land one chain wide leaving Road No. 1500 at the north-western corner of Reserve 10142 and extending, as delineated and coloured dark brown on Original Plan 9607, south-eastward through the said reserve and through Avon Location 9389 to Road No. 1500 on the eastern boundary of the latter location.

14.1 perches, 1 acre 2 roods 14.9 perches, 3 roods 2.8 perches and 2 roods 27.8 perches, being resumed from Avon Locations 5247, 5457, 9389 and 25862, respectively.

(Notice of intention to resume gazetted 25th June, 1965.)

The areas of Reserves 9714 and 10142 are hereby reduced by 2 acres 0 roods 31 perches and 1 acre 0 roods 37.3 perches respectively.

(Public Plan 378B/40, E1.)

IT is hereby declared that, pursuant to the resolution of the Shire of Tambellup passed at a meeting of the Council held on or about 5th November, 1962, the undermentioned lands have been set apart, taken, or resumed under section 17 of the Public Works Act, 1902, for the purpose of a new road, that is to say:

Tambellup.

3467/62 (R1020).

Road No. 12959. A strip of land one chain wide, widening at its terminus, leaving Great Southern Highway (Road No. 1227) at the south-eastern corner of Plantagenet Location 1318 and extending, as delineated and coloured dark brown on Lands and Surveys Diagram 70025, inside and along the southern boundaries of the said location and Location 1386 and through Location 1503 to Road No. 3969 on the south-western boundary of the lastmentioned location. 4 acres 1 rood 15 perches, 2 acres 0 roods 23 perches and 3 roods 39.4 perches, being resumed from Plantagenet Locations 1318, 1386 and 1503, respectively. (Notice of intention to resume gazetted 16th July, 1965.) (Public Plan 436D/40 B.3.)

IT is hereby declared that, pursuant to the resolution of the Shire of Toodyay passed at a meeting the Council held on or about 27th February, 1963, the undermentioned lands have been set apart, taken, or resumed under section 17 of the Public Works Act, 1902, for the purpose of a new road, that is to say:—

Toodyay.

1146/63 (R949).

Road No. 1156 (widening of part). That portion of Avon Location 463 as delineated and coloured dark brown on Lands and Surveys Diagram 69900, 3 acres 2 roods 37 perches being resumed from Avon Location 463. (Notice of intention to resume gazetted 23rd July, 1965.) (Public Plan Toodyay 40, Sheet 2. D.1.)

IT is hereby declared that, pursuant to the resolution of the Shire of Upper Blackwood passed at a meeting of the Council held on or about 15th November, 1963, the undermentioned lands have been set apart, taken, or resumed under section 17 of the Public Works Act, 1902, for the purpose of a new road, that is to say:—

Upper Blackwood.

7646/11 (R1231).

Road No. 4209 (widening of parts). Those portions of Nelson Locations 1786, 9701, 3966, 3967, 10874, 3613 and Crown land as delineated and coloured dark brown on Original Plan 9867. perches, 5 perches, 1 rood 2.7 perches, 12.6 perches, 2.7 perches and 3.9 perches, being resumed from Nelson Locations 1786, 3613, 3966, 3967, 9701 and 10874, respectively. (Notice of intention to resume gazetted 6th August, 1965.) (Public Plan 415C/40 D.4., 438 A/40 A.1.)

IT is hereby declared that, pursuant to the resolution of the Shire of Upper Blackwood passed at October, 1963, the undermentioned lands have been set apart, taken, or resumed under section 17 of the Public Works Act, 1902, for the purpose of a new road, that is to say:-

Upper Blackwood.

1628/63 (R1156).

Road No. 12971. A strip of land one chain wide, widening in parts, leaving Road No. 1489 within Nelson Location 1133 and extending as delineated and coloured dark brown on Original Plan 9775, generally southward through the said location to and along an extensive boundary of and through and along an eastern boundary of and through Reserve 23754 to the northern boundary of location 1356, 1 acre 1 rood 18.1 perches being resumed from Nelson Location 1133. (Notice of intention to resume gazetted 18th June, 1965.) The area of Reserve 23754 is hereby reduced by 14 acres 2 roods 6 perches. (Public Plans 415C/40 D.4.)

IT is hereby declared that, pursuant to the resolution of the Shire of Victoria Plains passed at a meeting of the Council held on or about 12th December, 1960, the undermentioned lands have been set apart, taken, or resumed under section 17 of the Public Works Act, 1902, for the purpose of a new read that is to say: of a new road, that is to say:-

Victoria Plains.

3894/60 (R972).

Road No. 4291 (deviation of part). A strip of land one chain wide leaving the present road within Melbourne Location 3590 and extending as delineated and coloured dark brown on Lands and Surveys Diagram 69267, westward through the said location and location 365 to Great Northern Highway on the north-western boundary of the latter location, 2 acres, 2 roods being resumed from Melbourne Location 365. (Notice of intention to resume gazetted 18th June, 1965.) (Public Plan 58/80 E.4.)

IT is hereby declared that, pursuant to the resolution of the Shire of Wandering passed at a meeting of the Council held on or about 19th July, 1961, the undermentioned lands have been set apart, taken, or resumed under section 17 of the Public Works Act, 1902, for the purpose of a new road, that is to say:-

Wandering.

1955/61 (R1080).

Road No. 1141 (widening of parts). Those portions of Avon Locations 3414 and 27206 as delineated and coloured dark brown on Lands and Surveys Diagrams 70179 and 70180 respectively. 3.5 perches and 37.3 perches, being resumed from Avon Locations 3414 and 27206, respectively. (Notice of intention to resume gazetted 16th July, 1965.) (Public Plan 379B/40 E.2.).

IT is hereby declared that, pursuant to the resoluof the Council held on or about 28th September, 1962, the undermentioned lands have been set apart, taken, or resumed under section 17 of the Public Works Act, 1902, for the purpose of a new read that is to say. road, that is to say:-

Wandering.

4190/57 (R1176).

Road No. 11865 (extension). A strip of land one chain wide, widening within Williams Locations 12524, 12149 and 12140 as delineated and coloured dark brown on Lands and Surveys Diagrams 70350 and 70351, leaving the eastern terminus of the present road at the north-eastern corner of location 12147 and extending, as surveyed, generally eastward to and along the northern boundary of location 12140 and to and along the northern boundary of location 13570 to the northeastern corner of the lastmentioned location. 1 rood 22 perches, 1.8 perches and 1.5 perches, being rood 22 perches, 1.8 perches and 1.5 perches, being resumed from Williams Locations 12140, 12149 and 12524, respectively. (Notice of Intention to resume gazetted 16th July, 1965.) (Public Plan 379C/40

IT is hereby declared that, pursuant to the resolution of the Shire of Waroona passed at a meeting of the Council held on or about 14th November, 1963 the undermentioned lands have been set apart, taken, or resumed under section 17 of the Public Works Act, 1902, for the purpose of a new road, that is to say:

Waroona.

3433/63 (R 1257).

Road No. 11649 (widening of part). That portion of Murray Location 1033 as delineated and coloured dark brown on Lands and Surveys Diagram 70587, 1 acre 2 roods 28.7 perches being resumed from Murray Location 1033. (Notice of intention to resume gazetted 16th July, 1965.) (Public Plan 383A/40 B.1.)

IT is hereby declared that, pursuant to the resolution of the Shire of West Arthur passed at a meeting of the Council held on or about 16th December, 1963, the undermentioned lands have been set apart, taken, or resumed under section 17 of the Public Works Act, 1902, for the purpose of a new road, that is to say:—

West Arthur.

3523/63 (R1225).

Road No. 3250 (widening of part). That portion of Wellington Location 3438 as delineated and coloured dark brown on Lands and Surveys Diagram 70534, 3 acres 0 roods 5 perches being resumed from Wellington Location 3438. (Notice of intention to resume gazetted 16th July, 1965.) (Public Plan 410C/40 E.4.)

IT is hereby declared that, pursuant to the resolution of the Shire of West Kimberley passed at a meeting of the Council held on or about 14th January, 1963, the undermentioned lands have been set apart, taken, or resumed under section 17 of the Public Works Act, 1902, for the purpose of a new road, that is to say:—

West Kimberley.

L. & S. 370/63 (MR 344, M.R.D. 672/63).

Road No. 11052 (widening of parts). Those portions of Fitzroy Locations 16 (Reserve 21953), 21 and 24 (Reserve 18292) as delineated and coloured dark brown on Lands and Surveys Diagram 70310, 10.2 perches being resumed from Fitzroy Location 16. (Notice of intention to resume gazetted 1st October, 1965.) The areas of Reserves 18292 and 21953 are hereby reduced by 1 acre 1 rood 11.4 perches and 10.2 perches respectively. (Public Plan Fitzroy Crossing Regional.)

IT is hereby declared that, pursuant to the resolution of the Shire of Wickepin passed at a meeting of the Council held on or about 15th April, 1964, the undermentioned lands have been set apart, taken, or resumed under section 17 of the Public Works Act, 1902, for the purpose of a new road, that is to say:—

Wickepin.

5586/13 (R1258).

Road No. 4086 (widening of part). That portion of Williams Location 6908 as delineated and coloured dark brown on Lands and Surveys Diagram 70585.

Road No. 12962. A strip of land one chain wide leaving Road No. 4086 on the southern boundary of Williams Location 13320 and extending, as delineated and coloured dark brown on Lands and Surveys Diagram 70585, north-eastward through the said location to its eastern boundary.

3 acres 3 roods 36 perches and 1 acre 1 rood 25.8 perches, being resumed from Williams Locations 6908 and 13320, respectively.

(Notice of intention to resume gazetted 16th July, 1965.) (Public Plan 386A/80, B2.)

TT is hereby declared that, pursuant to the resolution of the Shire of Williams passed at a meeting of the Council held on or about 13th November, 1962, the undermentioned lands have been set apart, taken, or resumed under section 17 of the Public Works Act, 1902, for the purpose of a new road, that is to say:—

Williams.

12611/08 (R1136).

Road No. 9562. (a) Widening of part. That portion of Williams Location 2871 as delineated and coloured dark brown on Lands and Surveys Diagram 70308.

(b) Extension. A strip of land one chain wide leaving the present road at the north-eastern corner of Williams Location 2872 and extending, as surveyed, westward along part of the northern boundary of location 9466 to a line in prolongation south-easterly of the north-eastern boundary of location 15107; thence widening as surveyed and within locations 11614 (Reserve 16156), 9814, 14123 (Reserve 18856) and 10410 as delineated and coloured dark brown on Lands and Surveys Diagrams 70307, 65839 and 70308, north-westward and westward along the north-eastern boundaries of said location 15107 and locations 14123 and 7552 and the north-eastern and northern boundaries of said locations 9814 and 11614 to the north-western corner of said location 9814.

3 roods 32.3 perches and 2 roods 2.4 perches, being resumed from Williams Locations 2871 and 10410, respectively.

(Notice of intention to resume gazetted 2nd July, 1965.)

The areas of Reserve 16156 and 18856 are hereby reduced by 1 acre 1 rood 10.9 perches and 2 acres 1 rood 7 perches, respectively.

(Public Plan 384 B/40, F1.)

IT is hereby declared that, pursuant to the resolution of the Shire of Wongan-Ballidu passed at a meeting of the Council held on or about 18th March, 1964, the undermentioned lands have been set apart, taken, or resumed under section 17 of the Public Works Act, 1902, for the purpose of a new road that is to say:—

Wongan-Ballidu.

696/64 (R1240).

Road No. 12964. A strip of land one chain wide, widening at its terminus leaving Road No. 8178 at the south-eastern corner of Ninghan Location 1549 and extending as delineated and coloured dark brown on Lands and Surveys Diagram 70435, northward inside and along the western boundary of location 1300 to the north-western corner of that location. 1 rood 24 perches and 8 perches, being resumed from Ninghan Locations 1300 and 1549, respectively. (Notice of intention to resume gazetted 16th July, 1965.) (Public Plan 56/80 A.1.)

IT is hereby declared that, pursuant to the resolution of the Shire of Woodanilling passed at a meeting of the Council held on or about 13th September, 1963, the undermentioned lands have been set apart, taken, or resumed under section 17 of the Public Works Act, 1902, for the purpose of a new road, that is say:—

Woodanilling.

2549/63 (R1117).

Road No. 12961. A strip of land one chain wide, widening as delineated and coloured dark brown on Lands and Surveys Diagram 70296, leaving a surveyed road at the south-western corner of Katanning Agricultural Area Lot 173 and extending, as surveyed, eastward and north-eastward along the southern boundary of the said lot and the southern and south-eastern boundaries of lot 174 to a surveyed road at the south-eastern corner of the latter lot. 17.7 perches and 25.5 perches, being resumed from Katanning Agricultural Area Lots 173 and 174, respectively. (Notice of intention to resume gazetted 9th July, 1965.) (Public Plan Woodanilling 40, Sheet 2, E.2.)

IT is hereby declared that, pursuant of the resolution of the Shire of Woodanilling passed at a meeting of the Council held on or about 11th March, 1964, the undermentioned lands have been set apart, taken, or resumed under section 17 of the Public Works Act, 1902 for the purpose of a new road that is to say:—

Woodanilling.

680/64 (R1143).

Road No. 12960. A strip of land one chain wide, widening at its terminus as delineated and coloured dark brown on Lands and Surveys Diagram 70339 leaving a surveyed road at the south-western corner of Kojonup Location 7387 and extending, as surveyed, south-eastward along the south-western boundaries of the said location and location 3044 to a surveyed road at the southernmost south-western corner of the latter location, 12.8 perches being resumed from Kojonup Location 3044 (Notice of intention to resume gazetted 9th July, 1965.) (Public Plan Woodanilling 40, Sheet 4, D.3.)

IT is hereby declared that, pursuant to the resolution of the Shire of Woodanilling passed at a meeting of the Council held on or about 9th May, 1963, the undermentioned lands have been set apart, taken, or resumed under section 17 of the Public Works Act, 1902, for the purpose of a new road, that is to say:—

Woodanilling.

2485/13 (R1271).

Road No. 12017 (extension). A strip of land two chains wide widening within Kojonup Location 7502 as delineated and coloured dark brown on Lands and Surveys Diagram 70609, leaving the northern terminus of the present road at the westernmost corner of location 7503 and extending, as surveyed, northwestward to and along the north-eastern boundaries of Reserves 10143 and 10151 to Albany Highway (Road No. 6963) at the northernmost corner of the latter reserve.

Road No. 12067. A strip of land two chains wide, widening at its terminus, leaving Road No. 12017 on the north-eastern boundary of Reserve 10143 and extending, as delineated and coloured dark brown on Lands and Surveys Diagram 70609, northwestward through the said reserve to Albany Highway (Road No. 6963) on its western boundary. The area of Reserve 10143 is hereby reduced by 5 acres 1 rood 12 perches.

An area of 2 acres 3 roods 34 perches is hereby resumed from Kojonup Location 7502. (Notice of intention to resume gazetted 9th July, 1965.) (Public Plan Woodanilling 40, Sheet 1 B.1.)

And whereas His Excellency the Governor, has declared that the said lands have been set apart, taken, or resumed for the purpose of the said Roads and that plans of the said lands might be inspected at the Department of Lands and Surveys, Perth, it is hereby notified that the lands described above are roads within the meaning of the Local Government Act, 1960, subject to the provisions of the said Act.

By Order of His Excellency, Dated this 24th day of November, 1965.

> STEWART BOVELL, Minister for Lands.

STATE HOUSING ACT, 1946-1964.

The State Housing Commission, Perth, 3rd December, 1965.

S.H.C. 1/62, Vol. 2.

HIS Excellency the Governor, acting pursuant to the provisions of section 9, subsection (4) of the State Housing Act, 1946-1964, has been pleased to appoint Mr. K. M. McKenna, M.A., B.Sc., Dip. P.T.C., Accountancy, as a member of The State Housing Commission, on and from the 13th day of December, 1965, vice Mr. Frederick Gregson, B.E., A.M.I.E.A., retired.

R. B. MacKENZIE, General Manager. BUSH FIRES ACT, 1954-1965. (Section 17 (4) (a).)

Postponement of Commencement Date of Prohibited Burning Times.

Bush Fires Board, West Perth, 30th November, 1965.

Corres. 51.

IT is hereby notified that the Hon. Minister administering the Bush Fires Act has approved of the further postponement to the 14th December, 1965, of the commencement of the prohibited burning times declared for that part of the Shire of Albany situated in the north eastern section of the Shire. All relevant provisions of the Bush Fires Act must be complied with in connection with any fires lit during the period resulting from the postponement.

A. SUTHERLAND, Secretary, Bush Fires Board.

BUSH FIRES ACT, 1954-1965. (Section 17 (4) (a).)

Postponement of Commencement Date of Prohibited Burning Times.

Bush Fires Board, West Perth, 30th November, 1965.

Corres. 226.

IT is hereby notified that the Hon. Minister administering the Bush Fires Act has approved of the further postponement to the 3rd December, 1965, of the commencement of the prohibited burning times declared for the Shire of Goomalling. All relevant provisions of the Bush Fires Act must be complied with in connection with any fires lit during the period resulting from the postponement.

A. SUTHERLAND, Secretary, Bush Fires Board.

BUSH FIRES ACT, 1954-1965. (Section 17.)

Suspension of Prohibited Burning Times.

Bush Fires Board, West Perth, 30th November, 1965.

Corres. 371.

IT is hereby notified that the Hon. Minister administering the Bush Fires Act has approved of the suspension until the 20th December, 1965, of the prohibited burning times declared for the Shire of Northam so far as the declaration relates to all surveyed roads in the Shire. All burning under this suspension is to be under the control of the Northam Shire Council and must comply with all provisions of the Bush Fires Act, 1954-1965.

A. SUTHERLAND, Secretary, Bush Fires Board.

BUSH FIRES ACT, 1954-1965. (Section 17.)

Suspension of Prohibited Burning Times.

Bush Fires Board, West Perth, 30th November, 1965.

Corres. 371.

TT is hereby notified that the Hon. Minister administering the Bush Fires Act has approved of the suspension on the 4th, 5th, 11th and 12th December, 1965, of the prohibited burning time declared for the Shire of Northam, so far as the declaration relates to the Northam Military Camp and Rifie Range.

All burning carried out under the suspension must be under the control of the Northam Volunteer Fire Brigade.

> A. SUTHERLAND, Secretary, Bush Fires Board.

BUSH FIRES ACT, 1954-1965. Appointment of Bush Fire Control Officers.

> Bush Fires Board, West Perth, 30th November, 1965.

IT is hereby notified that the Woodanilling Shire Council has appointed Mr. M. Crossley as a bush fire control officer for its Shire.

A. SUTHERLAND, Secretary Bush Fires Board. BUSH FIRES ACT, 1954-1965.

(Section 17.)

Suspension of Prohibited Burning Times. Bush Fires Board, West Perth, 30th November, 1965.

Corres. 416.

IT is hereby notified that the Hon. Minister administering the Bush Fires Act has approved of the suspension of the prohibited burning times de-clared for the Shire of Rockingham from the 15th December, 1965, to the 22nd December, 1965, so far as the declaration relates to the townsites of Rockingham and Safety Bay. All burning carried out under the terms of this suspension must be authorised by and under the control of the Shire of Rockingham.

A. SUTHERLAND, Secretary, Bush Fires Board.

BUSH FIRES ACT, 1954-1965. (Section 17 (4) (a).)

Postponement of Commencement Date of Prohibited Burning Times.

Bush Fires Board, West Perth, 2nd December, 1965.

Corres. 401.

Tis hereby notified that the Hon. Minister administering the Bush Fires Act has approved of the further postponement to the 13th December, 1965, of the commencement of the prohibited burning times declared for that part of the Shire of Plantagenet situated in Prohibited Buring Time Zone No. 1. All relevant provisions of the Bush Fires Act must be complied with in connection with any fires lit during the period resulting from the postponement.

A. SUTHERLAND, Secretary, Bush Fires Board.

BUSH FIRES ACT, 1954-1965.

(Section 17.)

Suspension of Prohibited Burning Time.

Bush Fires Board, West Perth, 2nd December, 1965.

IT is hereby notified that the Hon. Minister administering the Bush Fires Act has approved of the suspension from the 1st December, 1965, to the 3rd December, 1965, both dates inclusive, of the prohibited burning time declared for the Shire of Irwin so far as the declaration relates to Recreation Reserve No. 9518 Dongara Town Site.

Burning to be carried out under the suspension is for protective purposes and must be under the control of the Irwin Shire Council.

> A. SUTHERLAND, Secretary, Bush Fires Board.

BUSH FIRES ACT, 1954-1965.

(Section 18.)

Restricted Burning Times—Order of Suspension.

Bush Fires Board,

West Perth, 3rd Decmber, 1965.

Corres. 131.

IT is hereby notified that the suspension is ordered of the provisions of paragraphs (a), (b), (c) (d), (e) and (f), subsection (2) of section 18 of the Act, in respect of the whole of the Shire of Collie for the period 13th November, 1965, to 30th November, 1965, both dates inclusive. All other provisions of the Puck Fires Act must be complied. provisions of the Bush Fires Act must be complied

This order is issued subject to the conditions that a Bush Fire Control Officer appointed by the Council may, subject to the directions, if any, of the Council, require a person or the owner or occupier of any land to take any precautions he considers necessary before lighting any fire during the period of this suspension and where a fire has already been lit, may direct that all reasonable steps be taken by the owner or occupier or person who lit the fire to extinguish the fire or to prevent the fire from spreading.

A. SUTHERLAND, Secretary, Bush Fires Board. BUSH FIRES ACT, 1954-1965.

(Section 17.)

Suspension of Prohibited Burning Times.

Bush Fires Board, West Perth, 2nd December, 1965.

Corres. 391.

IT is hereby notified that the Hon. Minister administering the Bush Fires Act has approved of the suspension of the prohibited burning times declared for the Shire of Ravensthorpe, so far as the declaration relates to the Townsites of Ravensthorpe and Hopetoun and public roads throughout the Shire from the 11th December, 1965, to the 24th December, 1965, both dates inclusive.

The suspension is for protective burning approved by the Shire Council, under control of registered bush fire control officers or brigade officers.

> A. SUTHERLAND, Secretary, Bush Fires Board.

BUSH FIRES ACT, 1954-1964. (Section 33.)

Shire of Carnaryon.

Notice to Owners and Occupiers. Plantation Areas.

PURSUANT to the powers contained in section 33 of the above Act, you are hereby required, on or before the 15th day of December, 1965, to plough and scarify, cultivate or otherwise clear, and there-after maintain free of all inflammable material, until the 15th day of April, 1966, firebreaks of not less than 10 feet in width in the following posi-tions on the land owned or occupied by you:—

- (1) Inside and along the whole of the external boundaries of the property or properties owned or occupied by you.
- (2) Where buildings are situated on the property, additional firebreaks, not less than 10 feet in width, must be provided within five chains of the perimeter of such buildings. in such a manner as to completely encircle the buildings.

If for any reason it is considered impracticable to provide firebreaks in the position required by the notice, the approval of the Shire Council must be obtained to construct such firebreaks in an alternative position. Approval to any such variation will only be granted where the bush fire control officer for the area has first signified his approval to the variation.

The penalty for failing to comply with this notice is a fine of not less than £5, nor more than £100, and a person in default is also liable, whether prosecuted or not, to pay the costs of performing the work directed in this notice if it is not carried out by the owner or occupier by the date required by this notice.

Townsites

On or before the 15th December, 1965, all town lots within the Shire of Carnarvon area are required to be cleared of all debris of an inflammable nature, and maintained free of such material up to the 15th day of April, 1966.

Dated this 26th day of November, 1965.

By order of the Council.

S. J. DELLAR, Acting Shire Clerk.

BUSH FIRES ACT, 1954-1965. Town of Narrogin.

PURSUANT to the powers contained in section 33 of the above Act, owners and occupiers of land within the Municipal District of the Town of Narrogin are required on or before the 18th day of December, 1965, to remove from the land owned or occupied, all inflammable material, or to clear firebreaks in accordance with the following and thereafter to maintain the land or firebreaks clear of infiammable material:-

(1) Where the area of the land is one-third of an acre or less, all inflammable materials on the land shall be removed from the whole of the land.

(2) Where the land exceeds one third of an acre in area, firebreaks at least three feet wide shall be cleared immediately inside and along the whole of the boundaries of the land and any buildings erected thereon shall be immediately surrounded by a fire break cleared of all infiammable material to a width of at least three feet.

If it is considered to be impracticable for any reason to clear or remove infiammable material from land as required by this notice, the owner or occupier may apply to the Council or it's duly authorised officer, for permission to provide fire breaks in alternative positions or to take alternative action to abate fire hazards on the land.

G. STEWART, Town Clerk.

BUSH FIRES ACT, 1954-1965. (Section 33.)

Shire of Waroona.

Notice to Owners and Occupiers of Land in the Shire of Waroona.

Firebreaks.

PURSUANT to the powers contained in section 33 of the above Act, you are hereby required, on or before the 15th day of December, 1965, to clear firebreaks not less than 6 ft. wide in the following positions on the land owned or occupied by you:—

- (1) Inside and along the boundaries of all land used for pasture;
- (2) immediately surrounding all land under crop;
- (3) within five chains of the perimeter of all buildings on the land;

And thereafter to maintain such firebreaks clear of all infiammable material until the 30th day of April, 1966. If it is impracticable for any reason

to clear firebreaks in the position required by this notice the approval of the Council must be obtained to provide them in an alternative situation.

Firebreaks in the situations described hereunder will be accepted as complying with the requirements of this notice so far as it applies to the common boundary between the land of any owner or occupier and the abutting lands referred to hereunder:—

- (a) Where the land of an owner or occupier abuts on a declared road and the owner or occupier has burned or cleared the bush between the road formation and the common boundary.
- (b) Where the land of an owner or occupier abuts on Crown Land on a reserve and the owner or occupier has cleared a firebreak not less than 6 ft. wide on Crown land or reserve along the common boundary.

Townsites.

Owners and occupiers of townsite lots in the district are required to clear them or any accumulation of infiammable material.

Spark Arrestors.

The attention of tractor owners is drawn to the provisions of the Act regarding efficient spark arrestors.

Prohibited Burning Times—all dates inclusive. Zone 2—From 15th December, 1965, to 28th February, 1966.

Zone 2—From 1st January, 1966, to 28th February, 1966, coastal strip only.

Note.—The normal commencing date for Zone 2 is 1st November, 1965.

Zone 3—From 15th December, 1965, to 14th March, 1966.

Dated this 26th day of November, 1965.

By order of the Council of the Shire of Waroona,

M. D. GASTON, Shire Clerk.

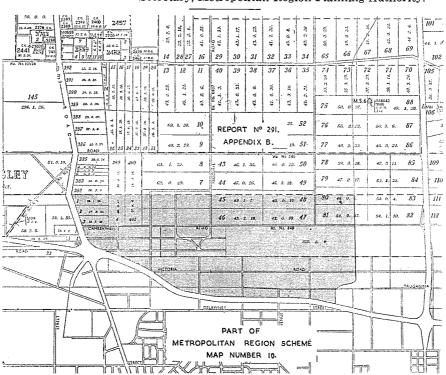
METROPOLITAN REGION SCHEME.

Notice.

File 812/2/20/1, Pt. "A".

NOTICE is hereby given in accordance with the provisions of clause 27 of the Metropolitan Region Scheme that the Metropolitan Region Planning Authority on the 6th day of October, 1965, by resolution of that Authority transferred from urban deferred zone to the urban zone the subject land being the area stippled as shown on the plan in the Schedule hereto.

A. A. SWAN, Secretary, Metropolitan Region Planning Authority.



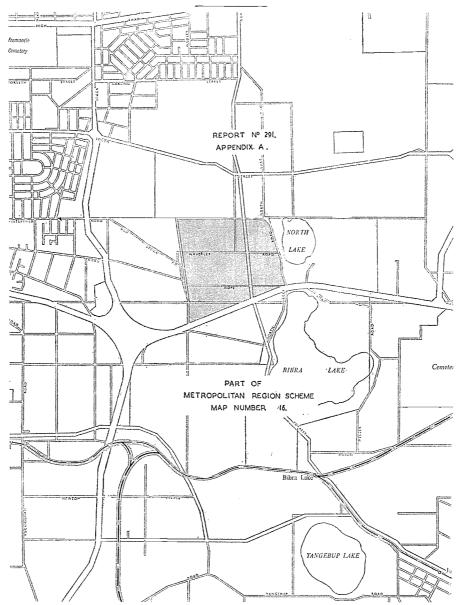
METROPOLITAN REGION SCHEME.

Notice.

File 812/2/23/1, Pt. "B".

NOTICE is hereby given in accordance with the provisions of clause 27 of the Metropolitan Region Scheme that the Metropolitan Region Planning Authority on the 6th day of October, 1965, by resolution of that Authority transferred from urban deferred zone to the urban zone the subject land bounded by Coolbellup Avenue, Torquil and North Lake Roads and Roe Freeway, being the area stippled as shown on the plan in the Schedule hereto.

A. A. SWAN, Secretary, Metropolitan Region Planning Authority.



TOWN PLANNING AND DEVELOPMENT ACT, 1928-1962.

Advertisement of Approved Scheme Amendment. Town of Melville Town Planning Scheme. T.P.B. 853/2/17/1, Pt. "M".

IT is hereby notified for public information, in accordance with section 7 of the Town Planning and Development Act, 1928-1962, that the Hon. Minister for Town Planning approved the Town of Melville Town Planning Scheme Amendment on the 30th day of November, 1965.

THE Town of Melville hereby amends its Town Planning Scheme insofar as it applies business areas, in accordance with the schedule enumerated hereunder:—

Addition: Business. Item No. 1—the whole of lots 14, 15 and 16, Swan Location 73, Diagram 22430, situated in Troytown Way, Melville. (Purpose—Reception Lodge and Parking.)

Alteration: Business. Item No. 2—Lot 103, Swan Location 61, corner of Canning Highway and Riseley Street, Applecross, is zoned for office purposes, subject to no new building development being undertaken on the land and no advertising on the property except with the prior written consent of the Melville Town Council. (T.P. Regs. 1963—Zoning approval 18th January, 1963.)

Conditions: Item No. 1—No building to be closer than 30 feet from either Rome Road or Troytown Way. Parking area to be in accordance with hatched portion of lot 14 (Plan No. 1).

Adopted by resolution of the Town of Melville at a meeting held on the 23rd day of November, 1965.

S. F. CARROLL,
Mayor.
P. J. HANLEY,
Acting Town Clerk.

TOWN PLANNING AND DEVELOPMENT ACT, 1928-1962.

Shire of Katanning Interim Development Order No. 1.

T.P.B. 853/5/10/1.

HIS Excellency the Governor in Executive Council has approved of the extension for twelve months of the Shire of Katanning Interim Development Order No. 1 pursuant to the provisions of section 7B of the Town Planning and Development Act, 1928-1962.

D. W. SEXTON, Secretary, Town Planning Board.

TOWN PLANNING AND DEVELOPMENT ACT, 1928-1962.

Notice that a Planning Scheme has been Prepared and is Available for Inspection.

Shire of Bayswater Town Planning Scheme, No. 9—Stone Street.

T.P.B. 853/2/14/12.

NOTICE is hereby given that the Shire of Bayswater in pursuance of its powers under the Town Planning and Development Act, 1928-1962, has prepared a Planning Scheme for the general area bounded by Stone Street, Percy Road, Queen Street, and Garratt Road, being that area enclosed within the inner edge of a blue border on maps produced to the Shire Council and marked and certified as Plan No. 1 and Plan No. 2, for the purpose of improving and developing the scheme area to the best possible advantage.

All maps, plans, descriptions and other data fully setting out and explaining the Planning Scheme have been deposited at the office of the Shire of Bayswater and at the office of the Town Planning Department, Perth, and will be open for inspection without payment of any fee by all persons affected, between the hours of 10 a.m. and 4 p.m. on all days of the week except Saturdays, Sundays and Public Holidays, until and including the 24th day of December, 1965.

Any persons affected by the Planning Scheme are required to set forth in writing all objections they may have, addressed to the Shire Clerk, Bayswater Shire Council, Slade Street, Bayswater, on or before the 24th day of December, 1965.

A. A. PATERSON, Shire Clerk.

TOWN PLANNING AND DEVELOPMENT ACT, 1928-1962.

Notice that a Planning Scheme has been Amended and is Available for Inspection.

Manjimup Town Planning Scheme No. 3, Amendment No. 1.

T.P.B. 853/6/14/17.

NOTICE is hereby given that the Manjimup Shire Council in pursuance of its powers under the Town Planning and Development Act, 1928-1962, has prepared a Planning Scheme Amendment for the purpose of—

- (1) rezoning lots 121 and 122 Leman Street, from "Residential" to "Civic and Cultural";
- (2) rezoning Nelson Location 827 from "Rural" to "Special Site—Brickyards and Concrete Products".

All maps, plans, descriptions and other data fully setting out and explaining the Planning Scheme have been deposited at the office of the Shire of Manjimup and at the office of the Town Planning Department, Perth, and will be open for inspection without payment of any fee by all persons affected, between the hours of 10 a.m. and

4 p.m. on all days of the week except Saturdays, Sundays and Public Holidays, until and including the 24th day of December, 1965.

Any persons affected by the Planning Scheme are required to set forth in writing all objections they may have, addressed to the Shire Clerk, Manjimup Shire Council, Manjimup, on or before the 24th day of December, 1965.

M. DUNN, Shire Clerk.

TOWN PLANNING AND DEVELOPMENT ACT, 1928-1962.

Advertisement of Approved Scheme Amendment. Town of Bunbury Town Planning Scheme No. 3, Amendment No. 10.

T.P.B. 853/6/2/7, Pt. "J".

IT is hereby notified for public information, in accordance with section 7 of the Town Planning Act, 1928-1962, that the Hon. the Minister for Town Planning approved the Town of Bunbury Town Planning Scheme Amendment on the 23rd day of November, 1965.

- (1) Lot 8, South-West Highway, Picton, is rezoned from "Local Shopping" to "Light Industry".
- (2) Lot 43, Minninup Road, is rezoned from "Residential" to "Business Development".

E. A. COOKE, Mayor.

A. L. SCOTT, Town Clerk.

TOWN PLANNING AND DEVELOPMENT ACT, 1928-1962.

Notice that a Planning Scheme has been Amended and is Available for Inspection.

Belmont Shire Council Town Planning Scheme No. 4.

T.P.B. 854/2/15/4 Pt. "F"; 854/2/15/4 Pt. "R". NOTICE is hereby given that the Belmont Shire Council in pursuance of its powers under the Town Planning and Development Act, 1928-1962, has prepared Planning Scheme Amendments for the purpose of—

- (1) rezoning from "Residential" to "Business" that portion of Swan Location 32, being the whole of lot 89 on Diagram 17427 having a frontage to Heymer Street;
- (2) altering the zoning of lots in the general area of Forbes Street, Davis Street, Great Eastern Highway, Fauntleroy Avenue and the Swan River, being the area shown on maps produced to the Shire Council and marked and designated as the Scheme Maps.

All maps, plans, descriptions and other data fully setting out and explaining the Planning Scheme have been deposited at the Belmont Shire Office and at the office of the Town Planning Department, Perth, and will be open for inspection without payment of any fee by all persons affected, between the hours of 10 a.m. and 4 p.m. on all days of the week except Saturdays, Sundays and Public Holidays, until and including 3rd day of March, 1966.

Any persons affected by the Planning Scheme are required to set forth in writing all objections they may have, addressed to The Shire Clerk, Belmont Shire Council, 211 Great Eastern Highway, Belmont, on or before the 3rd day of March, 1966.

W. G. KLENK, Shire Clerk.

TOWN PLANNING AND DEVELOPMENT ACT, 1928-1962.

Advertisement of Approved Scheme Amendment. Shire of Busselton Town Planning Scheme.

T.P.B. 853/6/6/1, Vol. 2, Pt. "E".

IT is hereby notified for public information, in accordance with section 7 of the Town Planning and Development Act, 1928-1962, that the Hon. the Minister for Town Planning approved the Shire of Busselton Town Planning Scheme Amendment on the 23rd day of November, 1965-

- rezoning lot 18 of Part Sussex Location 269, Valley Road, Yallingup, from "Residential";
- (2) rezoning lots 57 and 58, Carter Street, Beachlands, from "Residential" to "Public Buildings";
- (3) rezoning part lot 250, corner of Brown and Adelaide Streets, Busselton, from "Residential" to "Business";
- (4) rezoning lots 137, 138 and 141 to 147, inclusive, of part lot 49, Gibney Street and Naturaliste Terrace, Dunsborough, from "Public Buildings" to "Residential".

F. H. JOLLIFFE, President.

T. McCULLOCH, Shire Clerk.

WESTERN AUSTRALIAN MARINE ACT, 1948.

Public Works Department, Perth, 3rd December, 1965.

H. and L. 394/50.

HIS Excellency the Governor in Executive Council has been pleased to approve the appointment of Arthur William Frederick Cooper as an Inspector in accordance with section 14 (1) of the Western Australian Marine Act, 1948, and approved the cancellation of appointment of Frederic James Campbell as an Inspector in accordance with section 14 (1) of the Western Australian Marine Act, 1948.

> J. McCONNELL Under Secretary for Works.

PUBLIC WORKS DEPARTMENT.

Tenders, closing at Perth at 2.30 p.m. on the dates mentioned hereunder, are invited for the following works.

Tenders are to be addressed to "The Hon. Minister for Works, c/o Contract Office, The Barracks, St. George's Place, Perth," and are to be endorsed "Tender."

The highest, lowest, or any tender will not necessarily be accepted.

Contract No.	Project	Closing Date	Conditions now Available at		
15989	Derby Junior High School —Additions, 1965-66	1965 Dec. 7	P.W.D., Perth P.W.D., Derby P.W.D., Port Hed- land P.W.D., Geraldton		
15998	York Junior High School —Howiek Street Sce- tion—Repairs and Reno- vations	Dee. 7	P.W.D., Perth P.W.D., Northam Clerk of Courts, York		
15999	Manjimup High Sehool— Repairs and Renova- tions, 1965-66	Dee. 7	P.W.D., Perth P.W.D., Bunbury Police Station, Man- jimup		

Contract No.	Project	Closing Date	Conditions now Available at
16000	Carnamah Police Station and Quarters—Repairs and Renovations	1965 Dec. 7	P.W.D., Perth P.W.D., Geraldton Police Station, Car- namah
16002	Dalwallinu Water Supply —Two 50,000 gallon R.C. Circular Tanks	Dec. 7	P.W.D., Perth
16004	Bunbury Senior High Sehool and Caretaker's Quarters—Repairs and Renovations	Dec. 14	P.W.D., Perth P.W.D., Bunbury
†16005	Kojonup Sewerage—Con- struction of Sewage Treatment Works and Creek Crossing	Dee. 14	P.W.D., Perth
†16006	Wooroloo Hospital—Sew- age Treatment Works	Dec. 14	P.W.D., Perth
16007	Donnelly River Mill School —Repairs and Renova- tions	Dec. 14	P.W.D., Perth P.W.D., Bunbury
16008	Nannup Sehool—Addi- tions 1965	Dee. 21	P.W.D., Perth P.W.D., Bunbury Police Station, Nan- nup
16009	Merredin Primary Sehool— Coronation Street—Re- pairs and Renovations	Dec. 21	P.W.D., Perth P.W.D., Merredin P.W.D., Northam
16010	Baldivis Sehool and Quar- ters—Repairs and Reno- vations	Dee. 21	P.W.D., Perth
16011	Ardath Sehool—Repairs and Renovations	Dec. 21	P.W.D., Perth P.W.D., Merredin P.W.D., Northam
16012	Wongan Hills School— Additions 1965/66	Dec. 21	P.W.D., Perth P.W.D., Northam P.W.D., Geraldton
*16013	Kirup Water Supply— Construction of Kirup Dam	Dec. 21	P.W.D., Pertli
16015	Vietoria Park—163 Great Eastern Highway—Pur- ehase and Removal of Improvements	Dee. 21	P.W.D., Perth
16016	Wagin Police Station, Cell Block and Quarters— Repairs and Renova- tions	Dec. 21	P.W.D., Perth P.W.D., Narrogin Clerk of Courts, Wagin
16017	Maylands Police Transport Depot—Electrical In- stallation	Dec. 21	P.W.D., Perth
16019	Subiaco—King Edward Memorial Hospital— Laboratory Extensions —Supply and Installa- tion of 2 Service Lifts	Dee. 21	P.W.D., Perth
16020	Kalgoorlie Sehool of Mines —Meehanieal Services	1966 Jan. 18	P.W.D., Pertli P.W.D., Kalgoorlie
‡16021	Roebourne Electricity Supply—Two (2) 100 KVÅ Diesel Generating Sets at Roebourne Power Station	Jan. 18	P.W.D., Perth
16022	Geraldton Harbour, Pages Beach—Construction of Groyne	Jan. 11	P.W.D., Perth Harbour Works, No. 3 Berth, Geraldton
16023	Narrogin Native Reserve —Connection to Town Sewer	Jan. 11	P.W.D., Perth P.W.D., Narrogin
16024	Perth—P.W.D. Barracks, St. George's Place— Pureliase and Removal of portion of Buildings	1965 Dec. 21	P.W.D., Perth
16025	Perth — Superannuation Board Building, St. George's Terrace—Sus- pended Metal Pan Ceil- ings	Dec. 21	P.W.D., Perth

By order of the Hon. Minister for Works,

J. McCONNELL Under Secretary for Works.

[‡] Non-refundable fee of £2 on documents.

PUBLIC WORKS DEPARTMENT

Acceptance of Tenders

Contract No.	Particulars	Contractor	Amour	Amount	
				s.	
15976	Leonora Police Station and Quarters—Repairs and Renovations	M. J. McLean	2,454		
15970	Moora—Main Roads Department—Additions to Store Building	Moora Building Co	2,975		
16014	South Merredin Primary School—Additions	W. De Boer	5,184	0	- (
15966	Serpentine Dam Restaurant—Additions and Alterations	C. Scalise & Son	3,100	0	- (
15891	Serpentine Dan Restaurant—Supply and Installation of Pre- fabricated Cool Room and Refrigeration Equipment	Max Dalby	869	0	(
15961	Boulder Police Station and Quarters—Repairs and Renovations	John Alman	2,309	0	
15984	Kondinin Police Station and Quarters—Repairs and Renovations	B. Gabriel & Co	1.768	0	
15968	Royal Perth Hospital—Shenton Park Annexe—New Ward and Therapy Block—Aluminium Windows and Doors	J. Connolly (W.A.) Pty. Ltd.	10,095	0	•

P.W. 748/59

Public Works Act, 1902-1961

NOTICE OF INTENTION TO RESUME LAND

Midland Junction New Police Station and Court House Site

THE Minister for Works hereby gives notice, in accordance with the provisions of section 17 (2) of the Public Works Act, 1902–1961, that it is intended to take or resume, under section 17 (1) of that Act, the pieces or parcels of land described in the Schedule hereto, and being all in the Swan District, for the purpose of the following public work, namely, Midland Junction New Police Station and Court House Site, and that the said pieces or parcels of land are marked off on Plan P.W.D., W.A. 42384, which may be inspected at the Office of the Minister for Works, Perth.

SCHEDULE

No.	Owner or Reputed Owner	Occupier or Reputed Occupier	Description		Area (approx.)		
1 2 3	Jean Kathleen Collins Denis Edgar Norriss Gilbert George Trefry (Lessor) and Consolidated Theatres Pty. Ltd. (Lessee)	G. F. Hammond and E. Boreski E. Skinn and W. H. Birt Consolidated Theatres Pty. Ltd.	Portion of Swan Location 7, being Lot 1 on L.T.O. Diagram 6271 (Certificate of Title Volume 1260, Folio 926) Portion of Swan Location 7, being Lot 2 on L.T.O. Diagram 6271 (Certificate of Title Volume 840, Folio 102) Portion of Swan Location 7, being part of Lot 5 on L.T.O. Diagram 14285, and being part of the land contained in Certificate of Title Volume 1120, Folio 49	a. 0 0	0	p. 39·3 35·8 24·0	

Dated this 26th day of November, 1965.

ROSS HUTCHINSON, Minister for Works.

M.R.D. 315/65

Main Roads Act, 1930-1961; Public Works Act, 1902-1961

NOTICE OF INTENTION TO TAKE OR RESUME LAND

THE Minister for Works hereby gives notice, in accordance with the provisions of section 17 (2) of the Public Works Act, 1902–1961, that it is intended to take or resume, under section 17 (1) of that Act, the piece or parcel of land described in the Schedule hereto, and being in the Ningham District, for the purpose of the following public work, namely, deviating Kalaunie North Road, and that the said piece or parcel of land is marked off on Plan M.R.D., W.A. 1274, which may be inspected at the Office of the Commissioner of Main Roads, Malcolm Street, Perth.

SCHEDULE

No.	Owner or Reputed Owner	Occupier or Reputed Occupier	Description	Area
1	Peter Robert Warren	P. R. Warren	Portion of Ningham Location 2717 (Certicate of Title Volume 1091, Folio 186)	a. r. p. 32 0 0 (approx.)

This Notice supersedes Item 2 of the Notice of Intention to Resume published in the Government Gazette of the 3rd September, 1965.

Dated this 1st day of December, 1965.

F. PARRICK, Secretary, Main Roads. Main Roads Act, 1930-1961; Public Works Act, 1902-1961

M.R.D. 1071/65

NOTICE OF INTENTION TO TAKE OR RESUME LAND

THE Minister for Works hereby gives notice, in accordance with the provisions of section 17 (2) of the Public Works Act, 1902–1961, that it is intended to take or resume, under section 17 (1) of that Act, the piece or parcel of land described in the Schedule hereto, and being in the Swan District, for the purpose of the following public work, namely, widening Midland-Meekatharra Road, and that the said piece or parcel of land is marked off on Plan M.R.D., W.A. 2628, which may be inspected at the Office of the Commissioner of Main Roads, Malcolm Street, Perth.

SCHEDULE

No.	Owner or Reputed Owner	Occupier or Reputed Occupier	Description	Area
1	D. B. Dease Studios Pty. Limited	D. B. Dease Studios Pty. Limited	Portion of Swan Location 1371 and being part of Lot M1910 on Diagram 11299 (Cer- tificate of Title Volume 1077, Folio 881)	a. r. p. 0 1 8 (approx.)

Dated this 29th day of November, 1965.

F. PARRICK,

Secretary, Main Roads.

Main Roads Act, 1930-1961; Public Works Act, 1902-1961

M.R.D. 620/64

NOTICE OF INTENTION TO TAKE OR RESUME LAND

THE Minister for Works hereby gives notice, in accordance with the provisions of section 17 (2) of the Public Works Act, 1902–1961, that it is intended to take or resume, under section 17 (1) of that Act, the pieces or parcels of land described in the Schedule hereto, and being all in the Sussex District, for the purpose of the following public work, namely, widening Newtown-Augusta Road, and that the said pieces or parcels of land are marked off on Plan M.R.D., W.A. 1839, which may be inspected at the Office of the Commissioner of Main Roads, Malcolm Street, Perth.

SCHEDULE

No.	Owner or Reputed Owner	Occupier or Reputed Occupier	Description	Area
1 2 3 4 5 6	Florence Ruby Armstrong Florence Ruby Armstrong Ernest Henry Franklin John Graham Taylor Peter Graydon Buckenara Thomas Carter Clifford Paul Carter	F. R. Armstrong E. H. Franklin J. G. Taylor P. G. Buckenara	Portion of Sussex Location 657 (Certificate of Title Volume 1037, Folio 959) Portion of Sussex Location 3974 (Certificate of Title Volume 1189, Folio 479) Portion of Sussex Location 248 (Certificate of Title Volume 1094, Folio 504) Portion of Sussex Location 12 (Certificate of Title Volume 384, Folio 115) Portion of Sussex Location 344 (Certificate of Title Volume 1066, Folio 818) Portion of Sussex Location 252 (Certificate of Title Volume 1289, Folio 711) Portion of Sussex Location 253 (Certificate of Title Volume 1289, Folio 710)	a. r. p. 0 0 2 (approx.) 0 3 0 (approx.) 0 1 10 (approx.) 0 0 31 (approx.) 0 1 6 (approx.) 1 3 3 (approx.) 1 2 38 (approx.)

Dated this 30th day of November, 1965.

F. PARRICK, Secretary, Main Roads.

Public Works Act, 1902; Local Government Act, 1960

L. & S. 5416/12 (R. 1395)

NOTICE OF INTENTION TO TAKE OR RESUME LAND

THE Minister for Works hereby gives notice, in accordance with the provisions of section 17 (2) of the Public Works Act, 1902, that it is intended to compulsorily acquire on behalf of the Shire of Esperance, under section 17 (1) of that Act, the piece or parcel of land described in the Schedule hereto for Road Purposes, and that the said piece or parcel of land is marked off on L. & S. Diagram 70858, copies of which may be inspected at the Office of the Minister for Lands, Perth, and at the Office of the Shire of Esperance.

SCHEDULE

No.	Owner or Reputed Owner	Occupier or Reputed Occupier	Description		Area	
	Francis David Freeman	F. D. Freeman	Portion of Fitzgerald Location 24 (Certificate of Title Volume 1111, Folio 684)	a. 1	r. 0 2	p. 20

L. & S. 942/61 (R. 186)

Public Works Act, 1902; Local Government Act, 1960

NOTICE OF INTENTION TO TAKE OR RESUME LAND

THE Minister for Works hereby gives notice, in accordance with the provisions of section 17 (2) of the Public Works Act, 1902, that it is intended to compulsorily acquire on behalf of the Shire of Williams, under section 17 (1) of that Act, the piece or parcel of land described in the Schedule hereto for Road Purposes, and that the said piece or parcel of land is marked off on L. & S. Diagram 68248, copies of which may be inspected at the Office of the Minister for Lands, Perth, and at the Office of the Shire of Williams.

SCHEDULE

No.	Owner or Reputed Owner	Occupier or Reputed Occupier	Description	Area
	William John Ashburton Higham	H. N. Higham	Portion of Williams Location N. (Certificate of Title Volume 1248, Folio 33)	a, r, p. 0 0 8.8

Notice of Intention published in the Government Gazette dated 3rd September, 1965, in respect to Williams Location 4646, is hereby cancelled.

Dated this 3rd day of December, 1965.

C. R. GIBSON, Under Secretary for Lands.

L. & S. 12582/09 (R. 1388)

Public Works Act, 1902; Local Government Act, 1960

NOTICE OF INTENTION TO TAKE OR RESUME LAND

THE Minister for Works hereby gives notice, in accordance with the provisions of section 17 (2) of the Public Works Act, 1902, that it is intended to compulsorily acquire on behalf of the Shire of Busselton, under section 17 (1) of that Act, the several pieces or parcels of land described in the Schedule hereto for Road Purposes, and that the said pieces or parcels of land are marked off on L. & S. Diagrams 70861 and 70862, copies of which may be inspected at the Office of the Minister for Lands, Perth, and at the Office of the Shire of Busselton.

SCHEDULE

No.	Owner or Reputed Owner	Occupier or Reputed Occupier	Description		Are	a
1 2	Albert William Higgins and Elsie Alice Higgins Amy Isabella Beers	A. W. and E. A. Higgins A. I. Beers	Portion of Sussex location 1351 (Certificate of Title Volume 1021, Folio 438) Portion of Sussex location 462 and being part of lot 2 on Diagram 19737 (Certificate of of Title Volume 1184, Folio 143)	a. 0	r. 3	p. 39 4·3

Dated this 3rd day of December, 1965.

C. R. GIBSON, Under Secretary for Lands.

L. & S. 14649/02 (R. 988)

Public Works Act, 1902; Local Government Act, 1960

NOTICE OF INTENTION TO TAKE OR RESUME LAND

THE Minister for Works hereby gives notice, in accordance with the provisions of section 17 (2) of the Public Works Act, 1902, that it is intended to compulsorily acquire on behalf of the Shire of Northampton, under section 17 (1) of that Act, the piece or parcel of land described in the Schedule hereto for Road Purposes, and that the said piece or parcel of land is marked off on L. & S. Diagram 69985, copies of which may be inspected at the Office of the Minister for Lands, Perth, and at the Office of the Shire of Northampton.

SCHEDULE

No.	Owner or Reputed Owner	Occupier or Reputed Occupie	Description	Area
	John Lockier Burges	J. L. Burges	Portion of Victoria Location 521 (Memorial Book 25, Folio 821)	a. r. p. 0 2 36·6

Item No. 7 in respect to Victoria Location 521 published in the Government Gazette dated 6th August, 1965 is hereby superseded.

Dated this 3rd day of December, 1965.

C. R. GIBSON, Under Secretary for Lands.

L. & S. 397/62 (R. 1371)

Public Works Act, 1902; Local Government Act, 1960

NOTICE OF INTENTION TO TAKE OR RESUME LAND

THE Minister for Works hereby gives notice, in accordance with the provisions of section 17 (2) of the Public Works Act, 1902, that it is intended to compulsorily acquire on behalf of the Shire of Gnowangerup, under section 17 (1) of that Act, the several pieces or parcels of land described in the Schedule hereto for Road Purposes, and that the said pieces or parcels of land are marked off on L. & S. Diagrams 70794, 70795 and 70796, copies of which may be inspected at the Office of the Minister for Lands, Perth, and at the Office of the Shire of Gnowangerup.

SCHEDULE

No.	Owner or Reputed Owner Occupier or Reputed Occupier		Description	A		
1 2 3	Vernon Clement Moir George Moir and Sybil Mary Moir Robert Galloway	V. C. Moir L. A. and D. W. King R. Galloway	Portion of Kent Location 1181 (Crown Lease 531/1950) Portion of Kent Location 1234 (Crown Lease 308/1956) Portion of each of Kent Locations 879 and 1071 (Certificate of Title Volume 1208, Folio 103)	a. 1 10 3 2 3	3 2	p. 12 28 13·8

Dated this 3rd day of December, 1965.

C. R. GIBSON, Under Secretary for Lands.

Public Works Act, 1902; Local Government Act, 1960

NOTICE OF INTENTION TO TAKE OR RESUME LAND

THE Minister for Works hereby gives notice, in accordance with the provisions of section 17 (2) of the Public Works Act, 1902, that it is intended to compulsorily acquire on behalf of the Shire of Wickepin, under section 17 (1) of that Act, the several pieces or parcels of land described in the schedule hereto for Road Purposes, and that the said pieces or parcels of land are marked off on Plans as noted, copies of which may be inspected at the Office of the Minister for Lands, Perth, and at the Office of the Shire of Wickepin.

SCHEDULE

No.	Owner or Reputed Owner	Occupier or Reputed	d Occupier	Description		Ar	·ea
1	William Andrew Hemley			S. Diagram 70767 Portion of Williams Location 5238 (Certificate		ı. r. 2 2	p.
9	Gerald William Jordan	, ,	 	of Title Volume 1058, Folio 368) S. Diagram 70807 Portion of Williams Location 6274 (Contificate)	ا) 1	23.5
3	Gerald William Jordan	1	•···	Portion of Williams Location 6374 (Certificate of Title Volume 1042, Folio 341) Portion of Williams Location 7355 (Certificate of Title Volume 976, Folio 120)) 1	5.5
				of Title Volume 976, Fono 120)			

Dated this 3rd day of December, 1965.

C. R. GIBSON, Under Secretary for Lands.

METROPOLITAN WATER SUPPLY, SEWERAGE AND DRAINAGE BOARD.

M.W.S. 878092/65.

NOTICE is hereby given in pursuance of section 96 of the Metropolitan Water Supply, Sewerage and Drainage Act, 1909-1963, that water mains have been laid in the undermentioned streets in the districts indicated.

City of Perth.

858568/65—Kalari Drive, from lot 540 to lot 534—easterly.

Shire of Belmont.

863152/65—Surrey Road, from Kew Street, to unnamed street—north-westerly; unnamed street, from Surrey Road to lot 10—north-easterly.

Shire of Canning.

869396/65—Maplin Place, from First Avenue to lot 17—westerly.

869397/65—Shelley Street, from lot 13 to Barbican Street—southerly and easterly.

869398/65—Massey Way, from lot 730 to lot 733—southerly.

Shire of Perth.

862333/65—Freedman Road—from lot 6826 to Plantation Street—northerly; Plantation Street, from Freedman Road to lot 2215—westerly.

869875/65—Lalor Street, from lot 43 to Deanmore Road—easterly.

And the Metropolitan Water Supply, Sewerage and Drainage Board is, subject to the provisions of the Act, prepared to supply water from such mains to land within rateable distance thereof.

Dated this 3rd day of December, 1965.

G. SAMUEL, General Manager and Secretary.

WATER BOARDS ACT, 1904-1954. (Sections 41-45.)

Busselton Water Board.

NOTICE is hereby given of the intention of the Busselton Water Board to undertake the construction of the works hereinafter described by virtue of the powers contained under the provisions of the Water Boards Act, 1904-1954.

Description of Proposed Works.

- (a) Construction of a concrete filter tank, concrete storage tank and roof, extension of brick pump house, installation of an additional pumping unit, sand filling and concrete pad at the No. 2 Pumping Station.
- (b) Construction of concrete pads at the No. 1 Pumping Station.
- (c) The laying of various lengths of six-inch, four-inch and three-inch diameter fibro reticulation mains within the townsite, together with all necessary valves and appurtenances.
- (d) Purchase of spare pumps, motor and pulleys.
- All as shown in red on Busselton Water Board Plan No. 18. Sheet Nos. 1, 2, 3, 4 and 5.

The Purposes for which the Proposed Works are to be Constructed.

For the supply of water to the town of Busselton.

The Times and Places at which Plans, Sections and Specifications may be Inspected.

At the office of the Busselton Water Board, Prince Street, Busselton, for one month on and after the 26th day of November, 1965, between the hours of 10 a.m. and 3.30 p.m.

Dated this 22nd day of November, 1965.

J. G. EVANS, Chairman.

T. McCULLOCH, Secretary.

WATER BOARDS ACT, 1904-1954.

Harvey Water Board.

Notice of Intention.

NOTICE is hereby given of the intention of the Harvey Water Board to undertake the construction of works hereinafter described by virtue of the powers contained under the provisions of the Water Board Act, 1904-1954.

Description of Proposed Works.

- (a) Replacement of old reticulation mains.
- (b) Laying new reticulation mains.

All as shown dotted in red on the Harvey Water Board Plan No. 11, Sheet No. 1.

The Localities at which the Proposed Works will be Constructed.

- (a) Centennial Avenue, Harvey Street and Grieves Street.
- (b) Herbert Road and proposed roads, $\boldsymbol{J} e f f e ries$ Subdivision.

All as shown dotted in red on Harvey Water Board Plan No. 11 Sheet No. 1.

The Purpose for which the Proposed Works are to be Constructed.

To extend and improve the supply of water to the Town of Harvey.

The Times when, and the Places at which, the Plans, Sections and Specifications may be Inspected.

At the office of the Harvey Water Board, Uduc Road, Harvey, for one month on and after the third day of December, 1965, between the hours of 9 a.m. and 4 p.m.

W. K. BARNES, Chairman.

L. A. VICARY, Secretary.

WATER BOARDS ACT, 1904-1953.
Bunbury Water Board.

Notice of Striking of Rate in the Bunbury Water Area.

IN accordance with the provisions of section 94 of the Water Boards Act, the Bunbury Water Board hereby gives notice that a rate of 2s, in the pound on the annual rental value of all land within the Bunbury Water Area, has been levied for the year ending 30th September, 1966, subject to a minimum rate of £1 in respect of each separate assessed parcel of land. The full amount of such rate is payable forthwith in advance.

E. A. COOKE, Acting Chairman.

RIGHTS IN WATER AND IRRIGATION ACT, 1914-1962.

Harvey Irrigation District Sub-areas Nos. 1 and 4. Irrigation Rate for the Year ending 31st August, 1966.

P.W.W.S. 1267/63.

NOTICE is hereby given that the ratebook for the year ending 31st August, 1966, in respect of all irrigable lands in the Harvey Irrigation District Sub-areas Nos. 1 and 4 now liable to be rated under the abovementioned Act has been made up, and that such ratebook may be inspected at the Office of the Minister at Harvey.

By order of the Minister for Water Supply, Sewerage and Drainage.

> J. McCONNELL, Under Secretary for Water Supply.

Notice of Rate in the Harvey Irrigation District Sub-areas Nos. 1 and 4.

NOTICE is hereby given that, under the powers conferred by the abovementioned Act, the Minister for Water Supply, Sewerage and Drainage has ordered that a rate of £2 10s. per acre be made and levied for the year ending 31st August, 1966, upon all irrigable land within the Harvey Irrigation District Sub-areas Nos. 1 and 4 liable to be rated, and rated area of any holding not to exceed the area allotted for irrigation watering; that the minimum rate during the abovementioned period for each separately assessed holding the annual rate of which at £2 10s. per acre rated would not exceed £11 17s. 6d. shall be £11 17s. 6d. and a memorandum of such order has been entered in the ratebook and signed by the Minister and the said rates are now payable under the abovementioned Act.

Appeals against the entries in the ratebook must be lodged within one month after the publication of this notice.

By order of the Minister for Water Supply, Sewerage and Drainage.

J. McCONNELL, Under Secretary for Water Supply. 10th November, 1965.

RIGHTS IN WATER AND IRRIGATION ACT, 1914-1962.

Collie Irrigation District.

Harvey Irrigation District Sub-areas Nos. 2 and 3. Waroona Irrigation District.

Irrigation Rates for the Year ending 31st August, 1966.

P.W.W.S. 1267/63.

NOTICE is hereby given that the ratebooks for the year ending the 31st August, 1966, in respect of all irrigable land in the Collie Irrigation District, the Harvey Irrigation District, Sub-areas Nos. 2 and 3, and the Waroona Irrigation District, now liable to be rated under the abovementioned Act have been made up, and that such ratebooks may be inspected at the Office of the Minister at Harvey.

By order of the Minister for Water Supply, Sewerage and Drainage.

J. McCONNELL, Under Secretary for Water Supply. Notice of Rate in the Collie Irrigation District, the Harvey Irrigation District Sub-areas Nos. 2 and 3, and the Waroona Irrigation District.

NOTICE is hereby given that, under the powers conferred by the abovementioned Act, the Minister for Water Supply, Sewerage and Drainage has ordered that a rate of £2 10s. per acre shall be made and levied for the year ending the 31st August, 1966, upon all irrigable land within the Collie Irrigation District, the Harvey Irrigation District Sub-areas Nos. 2 and 3, and the Waroona Irrigation District assessed in the proportion of one acre in three of each holding if irrigable, the rated area of any holding not to exceed the area allotted for irrigation watering; that the minimum rate during the abovementioned period for each separately assessed holding the annual rate of which at £2 10s. per acre rated would not exceed £11 17s. 6d. shall be £11 17s. 6d. and that a memorandum of such order has been entered in the ratebooks and signed by the Minister and the said rates are now payable in accordance with the By-laws made under the abovementioned Act.

Appeals against the entries in the ratebooks must be lodged within one month after the publication of this notice.

By order of the Minister for Water Supply, Sewerage and Drainage.

J. McCONNELL,

£ s, d. 13,963 6 1

Under Secretary for Water Supply.

10th November, 1965.

Rates

SHIRE OF TOODYAY.

Municipal Accounts
STATEMENT OF RECEIPTS AND PAYMENTS
FOR THE YEAR ENDED 30th JUNE, 1965
Receipts

Ticences								• • • •	11,800	4	10
Licenses Loan Repay								•••	736	õ	3
Government			_							ŏ	ŏ
CRT Fund	de							••••	17,126		ő
C.R.T. Fund Sale of Wat	lor -				••••				84	13	ŏ
Income from	n Proi	nerty							2,602	3	4
Income from Sanitary an Vermin Rec	d Bub	high	Charges			• • • • • • • • • • • • • • • • • • • •		••••	566	4	9
Vermin Per	u Ivu	101911	Onarges	• ••••				••••	30		
								• • • • •	132		3
Comotory B	oggint	.C.S						••••	120	2	ŏ
Cemetery R Other Fees Sale of Plan All other R	ecerbe	· ····	••••					••••	130		ŏ
Colo of Dio	٠							••••		10	ŏ
All other D	ць		••••					••••	475		
An omer n	evenu	e	••••					••••	229	11	0
									62 001	0	
Definada Aa									63,201	.8	4
Refunds Ac								••••	355	17	2
Sundry Cre Materials A Newcastle I	uits				••••				7	īβ	0
materials A	ajustu	тепт							82	3	4
Newcastie 1	Teann	Sche							3,052	0	0
Bank Trans	siers							••••	3,983	3	0
								-			
To	tal Re	ceipts							£70,682	7	10
				_	_			-			_
				Payme	ents						-
Administrat	10n					£	s.	đ.	£	S.	đ.
Staff Section Members'	tion								4,486	.0	2
Members'	Section	on							373		6
Dent per	1100								8,071	9	6
C.R.T. P	aymen	t							6,461	0	0
Water Su Public W	ipply		:						.92	- 6	6
Public W	orks a	and S	ervices						28,287	13	3
Health S	ervices	3							567	4	4
Sanitary				ices					728		4
Preventic	on of]	Diseas	es						70	3	2
Vermin S	Service								377	7	4
Vermin S	Service								377 245	2	4
Vermin S	Service								377 245 825	2 11	$\frac{4}{2}$
Vermin S Bush Fir Traffic Co Cemetery	Service e Cont ontrol	trol 							377 245	2 11	4
Vermin S Bush Fir Traffic C	Service e Cont ontrol	trol 					16	0	377 245 825	2 11	$\frac{4}{2}$
Vermin S Bush Fir Traffic Co Cemetery	Service e Cont ontrol Torks (trol Overh	 ead				16 16	0	377 245 825	2 11	$\frac{4}{2}$
Vermin S Bush Fir Traffic C Cemetery Public W Allocated	Service e Cont ontrol orks (to W	trol Overh orks	 ead			2,516	16 16		377 245 825 216	2 11	$\frac{4}{2}$
Vermin S Bush Fir Traffic C Cemetery Public W Allocated	Service e Conf ontrol orks (to W	trol Overh orks	ead and Se			2,516	16 16		377 245 825 216	11 15	$\frac{4}{2}$
Vermin S Bush Fir Traffic Co Cemetery Public W Allocated Plant Pu Plant Op	Service e Cont ontrol orks (to W trchase	trol Overhors orks n Cos	ead and Se	 rvices		2,516 2,516 5,346	16		377 245 825 216 	1 15 1	4 2 2 7
Vermin S Bush Fir Traffic Co Cemetery Public W Allocated Plant Pu Plant Op	Service e Cont ontrol orks (to W trchase	trol Overhors orks n Cos	ead and Se	 rvices		2,516 2,516 5,346	16		377 245 825 216 	11 15	4 2 2 7
Vermin S Bush Fir Traffic C Cemetery Public W Allocated	Service e Cont ontrol orks (to W trchase	trol Overhors orks n Cos	ead and Se	 rvices		2,516 2,516	16	0 4 8	377 245 825 216 	1 15 1	4 2 2 7
Vermin S Bush Fir Traffic Co Cemetery Public W Allocated Plant Pu Plant Op Allocated Materials	Service e Contontrol Forks (to Warchase peration to Warch	trol Overhorks n Cos orks	ead and Se	 rvices rvices		2,516 2,516 5,346	18 7	0 4	377 245 825 216 10,100	1 15 10	4 2 2 7
Vermin S Bush Fir Traffic Co Cemetery Public W Allocated Plant Pu Plant Op Allocated	Service e Contontrol Forks (to Warchase peration to Warch	trol Overhorks n Cos orks	ead and Se	 rvices rvices		2,516 2,516 2,516 5,346 5,309	18 7	0 4 8	377 245 825 216 10,100	1 15 1	4 2 2 7
Vermin S Bush Fir Traffic Co Cemetery Public W Allocated Plant Pu Plant Or Allocated Materials Allocated	Service e Control ontrol Torks (to W erchase peration to W Purch to W	overhoorks Corks Corks Corks Corks Corks	ead and Se t and Se and Se	rvices		2,516 2,516 5,346 5,309	18 7	0 4 8 	377 245 825 216 10,100 37	1 15 1 10 16	4 2 2 7 11 8 0
Vermin S Bush Fir Traffic Cometery Public W Allocated Plant Pu Plant Op Allocated Materials Allocated	Service e Confontrol Forks (to Warchase eration to W Purcl to W	overhororks Costorks and Costorks	ead and Se	rvices		2,516 2,516 5,346 5,309	18 7	0 4 8 	377 245 825 216 10,100 37 4 277	1 1 10 16 17	4 2 2 7 11 8 0 0
Vermin S Bush Fir Traffic Cometery Public W Allocated Plant Pu Plant Op Allocated Materials Allocated	Service e Confontrol Forks (to Warchase eration to W Purcl to W	overhororks Costorks and Costorks	ead and Se	rvices		2,516 2,516 5,346 5,309	18 7	0 4 8 	377 245 825 216 10,100 37 4 277 1,154	1 1 10 16 17 5	4 2 2 7 11 8 0 0 11
Vermin S Bush Fir Traffic Cometery Public W Allocated Plant Pu Plant Op Allocated Materials Allocated	Service e Confontrol Forks (to Warchase eration to W Purcl to W	overhororks Costorks and Costorks	ead and Se	rvices		2,516 2,516 5,346 5,309	18 7	0 4 8 	377 245 825 216 10,100 37 4 277 1,154 918	1 1 10 16 17 5 0	4 2 2 7 11 8 0 0 11 0
Vermin S Bush Fir Traffic Cometery Public W Allocated Plant Pu Plant Op Allocated Materials Allocated	Service e Confontrol Forks (to Warchase eration to W Purcl to W	overhororks Costorks and Costorks	ead and Se	rvices		2,516 2,516 5,346 5,309	18 7	0 4 8 	377 245 825 825 216 10,100 37 4 277 1,154 918	1 1 10 16 17 5 0 4	4 2 2 7 11 8 0 0 11 0 0
Vermin S Bush Fir Traffic Cometery Public W Allocated Plant Pu Plant Op Allocated Materials Allocated	Service e Confontrol Forks (to Warchase eration to W Purcl to W	overhororks Costorks and Costorks	ead and Se	rvices		2,516 2,516 5,346 5,309	18 7	0 4 8 	377 245 825 826 216 10,100 37 4 277 1,154 918 24 355	1 10 16 17 5 0 4 17	4 2 2 7 11 8 0 0 11 0 0 2
Vermin S Bush Fir Traffic Cometery Public W Allocated Plant Pu Plant Op Allocated Materials Allocated	Service e Confontrol Forks (to Warchase eration to W Purcl to W	overhororks Costorks and Costorks	ead and Se	rvices		2,516 2,516 5,346 5,309	18 7	0 4 8 	377 245 825 216 10,100 37 4 277 1,154 24 355 350	1 1 10 16 17 5 0 4	4 2 2 7 11 8 0 0 11 0 0 2 0
Vermin S Bush Fir Traffic C Cemetery Public W Allocated Plant Pu Plant Op Allocated Materials Allocated W.A. Fir Other w Sundry 1 All other Refunds Purchase Newcastl	Fervice e Conformation Forks (Torks	trol Overhorks n Cos orks nased orks gade J nd ser nditur nt and	ead and Se	rvices		2,516 2,516 5,346 5,309	18 7	0 4 8 	377 245 825 216 10,100 37 4 277 1,154 918 24 24 255 2,947	1 11 15 1 10 16 17 5 0 4 17 0 4 17 0 4	4 2 2 7 11 8 0 0 11 0 0 2 0
Vermin S Bush Fir Traffic C Cemetery Public W Allocated Plant Pu Plant Op Allocated Materials Allocated W.A. Fir Other w Sundry I All other Refunds Purchase	Fervice e Conformation Forks (Torks	trol Overhorks orks ased orks gade Ind ser nditur nt	ead and Second S	rvices rvices		2,516 2,516 5,346 5,309	18 7	0 4 8 	377 245 825 216 10,100 37 4 277 1,154 24 355 350	1 11 15 1 10 16 17 5 0 4 17 0 4 17 0 4	4 2 2 7 11 8 0 0 11 0 0 2 0
Vermin S Bush Fir Traffic C Cemetery Public W Allocated Plant Pu Plant Op Allocated Materials Allocated W.A. Fir Other w Sundry 1 All other Refunds Purchase Newcastl	Fervice e Conformation Forks (Torks	trol Overhorks orks ased orks gade Ind ser nditur nt	ead and Se	rvices		2,516 2,516 5,346 5,309	18 7	0 4 8 	377 245 825 216 10,100 37 4 277 1,154 918 24 24 255 2,947	1 11 15 1 10 16 17 5 0 4 17 0 4 17 0 4	4 2 2 7 11 8 0 0 0 11 0 0 2 0 5 5 5
Vermin S Bush Fir Traffic Co Cemetery Public W Allocated Plant Pu Plant Op Allocated Materials Allocated W.A. Fir Other w Sundry 1 All other Refunds Purchase Newcastl Bank Tr	Fervice e Conforted for the Warchase peration to Warchase peration to Warchase and Purchase and Purchase Account of Laacansfers	overherorks n Costorks nased orks gade Ind ser miditurent and string s	ead and Ser and Ser and Ser s	rvices		2,516 2,516 5,346 5,309 1,361 1,356	18 7	0 4 8 	377 245 825 216 10,100 37 4 277 1,154 918 24 355 3500 2,947 2,198	1 1 10 16 17 5 0 4 17 0 4 14	4 2 2 7 11 8 0 0 11 0 0 2 0
Vermin S Bush Fir Traffic Co Cemetery Public W Allocated Plant Pu Plant Op Allocated Materials Allocated W.A. Fir Other w Sundry 1 All other Refunds Purchase Newcastl Bank Tr	Fervice e Conformation Forks (Torks	overherorks n Costorks nased orks gade Ind ser miditurent and string s	ead and Ser and Ser and Ser s	rvices rvices		2,516 2,516 5,346 5,309	18 7	0 4 8 	377 245 825 216 10,100 37 4 277 1,154 918 24 24 255 2,947	1 1 10 16 17 5 0 4 17 0 4 14	4 2 7 11 8 0 0 11 0 0 2 0 5 7
Vermin S Bush Fir Traffic Co Cemetery Public W Allocated Plant Pu Plant Op Allocated Materials Allocated W.A. Fir Other w Sundry 1 All other Refunds Purchase Newcastl Bank Tr	Fervice e Conforted for the Warchase peration to Warchase peration to Warchase and Purchase and Purchase Account of Laacansfers	overherorks n Costorks nased orks gade Ind ser miditurent and string s	ead and Ser and Ser and Ser s	rvices		2,516 2,516 5,346 5,309 1,361 1,356	18 7	0 4 8 	377 245 825 216 10,100 37 4 277 1,154 918 24 355 350 2,947 2,198	1 10 16 17 5 0 4 17 0 4 14	4 2 2 7 11 8 0 0 11 0 0 2 0 5 7
Vermin S Bush Fir Traffic C Cemetery Public W Allocated Plant Pu Plant Op Allocated Materials Allocated W.A. Fir Other w Sundry I All other Refunds Purchase Newcastl Bank Tr	Fervice e Contontrol Forks (overhivorks Cost of C	ead and Set an	rvices rvices		2,516 2,516 5,346 5,309 1,361 1,356	18 7	0 4 8 	377 245 825 216 10,100 37 4 277 1,154 918 24 355 350 2,947 2,198 £70,038	1 15 1 10 16 17 5 0 4 17 0 4 14 14	4 2 2 7 7 111 8 0 0 11 1 0 0 2 0 5 7 10 10 d.
Vermin S Bush Fir Traffic Co Cemetery Public W Allocated Plant Pu Plant Op Allocated Materials Allocated W.A. Fir Other w Sundry 1 All other Refunds Purchase Newcastl Bank Tr	Fervice e Contontrol Forks (overhivorks Cost of C	ead and Set an	rvices rvices	 	2,516 2,516 5,346 5,309 1,361 1,356	18 7	0 4 8 	377 245 825 216 10,100 37 4 277 1,154 918 24 355 350 2,947 2,198 £70,038	1 10 16 17 5 0 4 17 0 4 14 14	4 2 2 7 7 11 8 0 0 11 1 0 0 2 0 5 7 7 10 10 . d., 0
Vermin S Bush Fir Traffic Co Cemetery Public W Allocated Plant Pu Plant Or Allocated Materials Allocated W.A. Fir Other w Sundry 1 All other Refunds Purchase Newcastl Bank Tr Co Debit Bala	Gervice e Contontrol Torks (Torks and To	Overhorks Overhorks Cossession of Coss Coss	ead and Second S	rvices rvices rvices summ		2,516 2,516 5,346 5,309 1,361 1,356	18 7	0 4 8 5 5	377 245 825 216 10,100 37 4 277 1,154 918 24 355 350 2,947 2,198 £70,038	1 10 16 17 5 0 4 17 0 4 14 14	4 2 2 7 7 111 8 0 0 11 1 0 0 2 0 5 7 10 10 d.
Vermin S Bush Fir Traffic C Cemetery Public W Allocated Plant Pu Plant Op Allocated Materials Allocated W.A. Fir Other w Sundry I All other Refunds Purchase Newcastl Bank Tr	Gervice e Contontrol Torks (Torks and To	Overhorks Overhorks Cossession of Coss Coss	ead and Second S	rvices rvices rvices summ	 	2,516 2,516 5,346 5,309 1,361 1,356	18 7	0 4 8 5 5 5	377 245 825 216 10,100 37 4 277 1,154 918 24 355 350 2,947 2,198 £70,038	1 10 16 17 5 0 4 17 0 4 14 14	4 2 2 7 7 11 8 0 0 11 0 0 0 5 7 10
Vermin & Bush Fir Traffic Cometery Public W Allocated Plant Pu Plant Or Allocated W.A. Fir Other W Sundry I All other Refunds Purchase Newcastl Bank Tr	Gervice e Contontrol Torks (Torks and To	Overhorks Overhorks Cossession of Coss Coss	ead and Second S	rvices rvices rvices summ	 	2,516 2,516 5,346 5,309 1,361 1,356	18 7	0 4 8 5 5 5	377 245 825 216 10,100 37 4 277 1,154 918 24 355 350 2,947 2,198 £70,038 £ 1,689 70,038 71,727	1 10 16 17 5 0 4 17 0 4 14 14 19 0	4 2 2 7 11 8 0 0 11 0 0 5 7 10 10
Vermin S Bush Fir Traffic Co Cemetery Public W Allocated Plant Pu Plant Or Allocated Materials Allocated W.A. Fir Other w Sundry 1 All other Refunds Purchase Newcastl Bank Tr Co Debit Bala	Gervice e Contontrol Torks (Torks and To	Overhorks Overhorks Cossession of Coss Coss	ead and Second S	rvices rvices rvices summ	 	2,516 2,516 5,346 5,309 1,361 1,356	18 7	0 4 8 5 5 5	377 245 825 216 10,100 37 4 277 1,154 918 24 350 2,947 2,198 £70,038 £1,689 70,038	1 10 16 17 5 0 4 17 0 4 14 14 19 0	4 2 2 7 7 11 8 0 0 11 0 0 0 5 7 10
Vermin S Bush Fir Traffic C Cemetery Public W Allocated Plant Pu Plant Or Allocated Materials Allocated W.A. Fir Other W Sundry I All other Refunds Purchase Newcastil Bank Tr To Debit Bala Payments Receipts	service e Control forks (to W trchase tratio	overhier of the control of the contr	ead and Ser an	rvices rvices rvices rvices		2,616 2,516 5,346 5,309 1,361 1,356	18 7	0 4 8 5 5 5	377 245 825 216 10,100 37 4 277 1,154 918 24 355 350 2,947 2,198 £70,038 71,727 70,682	111 15 10 16 17 5 0 4 17 0 4 14 19 0	11 8 0 0 11 0 0 5 5 7 10 10 10 10 10
Vermin & Bush Fir Traffic Cometery Public W Allocated Plant Pu Plant Or Allocated W.A. Fir Other W Sundry I All other Refunds Purchase Newcastl Bank Tr	service e Control forks (to W trchase tratio	overhier of the control of the contr	ead and Ser an	rvices rvices rvices rvices		2,616 2,516 5,346 5,309 1,361 1,356	18 7	0 4 8 5 5 5	377 245 825 216 10,100 37 4 277 1,154 918 24 355 350 2,947 2,198 £70,038 71,727 70,682	111 15 10 16 17 5 0 4 17 0 4 14 19 0	11 8 0 0 11 0 0 5 5 7 10 10 10 10 10

MUNICIPAL ACCUMULATION ACCOUNT

		£	s.	d.
Balance as at 1st July, 1964	 	 34,299	6	8
Asset Ajustment Account	 	 1,200	0	0
Municipal Accumulation Account	 	 10,044	8	0
Credit Balance at 30th June, 1965	 	 £45,543	14	8

BALANCE SHEET AS AT 30th JUNE, 1965

						-,	••			
			Assets	;						
Current Assets—							£	g.	d.	
Trust Fund							284	1	3	
Loan Capital Fu Prepayments				• • • •	••••	,	54 38	7 16	$\frac{1}{2}$	
Sundry Debtors			••••	•	••••	• • • • •	4,909	10	8	
Regional Health		 ne					110	16	ŏ	
Stock in hand							539	īŏ	ĭ	
Deferred Assets-	Sundry	Debtor	s-Lo	oan			6,570	5	6	
Fixed Assets							77,518	0	0	
Total Ass	ets						£90,025	6	9	
Liabilities £ 8.										
Current Liabilities	_							~.		
Bank Overdraft							1,045		0	
Sundry Creditor	s						197		ŏ	
Accrued Wages			••••				188		10	
Deferred Liabilitie Trust Account		Credit		••••			42,765 9	18 15	0	
Trust Fund	оинш у	Oleun.					274	8	3	
Trust rund										
Total Lis	bilities						£44,481	12	1	
		SU	MMA	RY						
							£	s.		
Total Assets							90,025		9	
Total Liabilities							44,481	12	1	
Municipal Accum	ılation	Accoun	ıt Sur	plus			£45,543	14	8	
						-				

Contingent Liability.—The amount of Interest included in Loan Debentures issued, payable over the life of the Loans, and not shown under the heading of Loan Liability, is approximately £11,281, which includes Interest accrued to 30th June, 1965 and shown in Balance Sheet as Deferred Liability, £462 17s. 11d.

We hereby certify that the figures and particulars above are correct.

D. E. LUDEMANN, President.

R. PRESTON, Shire Clerk.

I certify having examined the books and accounts of the Shire of Toodyay, also compared the Statements of Receipts and Payments, Working Account and Balance Sheet, also supporting Statements, numbered Forms 6 to 8B, both inclusive, and found same to be correct in accordance with the books, accounts and documents produced.

R. MARSHALL, Local Government Auditor and Inspector.

SHIRE OF NORTHAMPTON.

STATEMENT OF RECEIPTS AND PAYMENTS FOR THE YEAR ENDED 30th JUNE, 1965

			neceip	us				
						£	8,	d.
Rates					 	28,207	0	6
Licenses					 	11,697	8	8
Government Gran	ts				 	13,392	18	11
C.R.T. Fund					 	6,899	5	0
Income Property					 	3,074	12	6
Sanitation Charge	s				 		14	0
Health Services					 		19	1
Fines and Penalti	es				 	31	11	6
Cemetery					 	114	0	0
Vermin Control	••••				 	333	.8	6
Other Fees			• • • • •	••••	 	104	11	
All other Receipts		99			 	4,228 244	4 9	0
W.A. Government	Loan	23			 	244	9	U
Total Re	ceipts				 	£69,588	2	8
			D		_			_

vermin Control						000	Ö	U
Other Fees						104	11	6
All other Receipts						4,228	4	0
W.A. Government						244	9	0
Total Re	ceipts					£69,588	2	8
		T			-			_
		Payme	nts			•		
						£	S.	d.
Administration						4,672	9	3
Membership			****			412	18	3
Debt Service						14,071	11	6
Public Works and	Services					37,454	7	6
Construction Build	dings					820	17	6
Maintenance Build						1,342	-6	7
Health Services						521	12	3
Sanitation						878	ī	9
Other Health Equ	inmont			••••	••••	79	6	6
				• • • •		1,592	2	11
Vermin and Weed			****	****		1,092	ล์	
Bush Fire Control	٠							3
Traffic Control				****		617	13	3
Building Control			****	•		40	0	0
Cemeteries						202	10	9
Plant and Tools						2,416	5	9
Materials						56	18	6
Payment to C.R.	r. Fund					3,406	3	8
Donations and Gr						138	5	0
Other Works and						877	7	0
Other works and	DOI 11003							
Total Pa	yments					£69,793	4	2
	-	CITACAC	D 37		-		_	
		SUMMA	IKY				_	
						£	S.	
Debit Balance at						2,671	16	10
Receipts as per s					•	69,588	2	8
Payments as per	statement					69,793	4	2
Debit Balance at	30th June.	1965				2,876	18	4
ZUZZ Dalahou au	occas o uno					_,		

BALANCE SHEET AS AT 30th JUNE, 1965

	Asset	8					
					£	s.	d.
• ••	••••	•••	••••	• • • • •	11,830	15	0
****	****	****	****	****			6
	****	****	••••	••••		3	7
	••••	••••	••••	••••	88,649	11	0
•	••••	••••			£102,433	12	1
1	iabilit	ies		_			
					£	s.	d.
	•				5,623	1	10
	**					- 8	8
•					76,399	18	9
lopment		••••			1,320	8	6
ties			••••		£89,530	17	9
		Liabilit	Liabilities es	Liabilities es	Liabilities Significant Control of the Control of	$\begin{array}{cccccccccccccccccccccccccccccccccccc$	£ s. 11,830 15 22 2 2 2 2 2 2 2 2 2 2 2 2 2 2 2 2 2

We hereby certify that the figures and particulars above are correct.

ERN E. TEAKLE, President.

R. CHARLTON, Shire Clerk.

I certify having examined the books and accounts of the Shire of Northampton and found same to be correct in accordance with the books, accounts and documents produced, and are in my opinion correct subject to my report.

R. MARSHALL, Government Inspector of Municipalities.

SHIRE OF GOOMALLING.

Declaration of Poll.

Declaration of Poll held on 20th November, 1965.

Loan (No. 37) of £25,000—Administration
Building and Public Library.

The Proposition submitted to the Ratepayers was: THAT the Council proceed to borrow the sum of twenty-five thousand pounds (£25,000) Loan No. 37, for the construction of an Administration Building and Public Library in the terms of the Notice which appeared in the Government Gazette published on the 20th day of August, 1965.

"Yes" votes			• • • • •	234
"No" votes		• • • •	• • • •	178
Informal		•••	•	14
				426
Majority o	f "Yes	" vote:	S	56

I declare that the Council may proceed to raise this loan.

Loan (No. 38) of £14,000—Doctor's Surgery and Residence.

The proposition submitted to the Ratepayers was: THAT the Council proceed to borrow the sum of fourteen thousand pounds (£14,000) Loan No. 38 for the construction of a Doctor's Surgery and Residence in the terms of the notice which appeared in the Government Gazette published on the 20th day of August, 1965.

"Ye	s" votes			 295
"No	" votes		• · • ·	 120
	Informal	****	••••	 11
				426
	Majority of	"Yes"	votes	 175

I declare that the Council may proceed to raise this Loan.

Dated this 20th day of November, 1965.

G. W. MORRIS, Returning Officer.

SHIRE OF MERREDIN. Notice of Intention to Borrow. Proposed Loan (No. 88) of £7,000.

PURSUANT to section 610 of the Local Government Act, 1960, the Merredin Shire Council hereby gives notice of its intention to borrow money, by the sale of a debenture or debentures, on the following terms and for the following purposes: £7,000 for a period of 7 years, at a rate of interest not exceeding £5 15s. per cent. per annum, payable at the office of the Council in 14 half-yearly instalments of principal and interest. Purpose: Sealing of Town Streets.

Plans, specifications, estimates and the statement required by section 609 of the Local Government Act are open for inspection at the office of the Council, during business hours, for the next 35 days after publication of this notice.

Dated this 26th day of November, 1965.

G. F. TELFER,
President.
R. LITTLE,

Shire Clerk.

SHIRE OF MERREDIN.

Notice of Intention to Borrow.

Proposed Loan (No. 89) of £7,000.

PURSUANT to section 610 of the Local Government Act, 1960, the Merredin Shire Council hereby gives notice of its intention to borrow money, by the sale of a debenture or debentures, on the following terms and for the following puurpose: £7,000, for a period of 20 years, at a rate of interest not exceeding £6 per cent. per annum, payable at the office of the Council in 40 half-yearly instalments of principal and interest. Purpose: Erection of Staff Housing.

Plans, specifications, estimates and the statement required by section 609 of the Local Government Act are open for inspection at the Office of the Council, during business hours, for the next 35 days after publication of this notice.

Dated this 26th day of November, 1965.

G. F. TELFER,
President.
R. LITTLE,
Shire Clerk.

SHIRE OF MERREDIN.

Notice of Intention to Borrow. Proposed Loan (No. 90) of £4,000.

PURSUANT to section 610 of the Local Government Act, 1960, the Merredin Shire Council hereby gives notice of its intention to borrow money, by the sale of a debenture or debentures, on the following terms and for the following purposes: £4,000, for a period of 15 years at a rate of interest not exceeding £6 per cent. per annum, payable at the office of the Council in 30 half-yearly instalments of principal and interest. Purpose: Additions to Council Office.

Plans, specifications, estimates and the statement required by section 609 of the Local Government Act are open for inspection at the office of the Council, during business hours, for the next 35 days after publication of this notice.

Dated this 26th day of November, 1965.

G. F. TELFER,
President.
R. LITTLE,
Shire Clerk.

SHIRE OF PINGELLY.

Notice of Intention to Borrow. Proposed Loan (No. 26) of £3,000.

PURSUANT to section 610 of the Local Government Act, 1960, the Pingelly Shire Council hereby gives notice that it proposes to borrow money by the Sale of Debentures on the following terms and for the following purpose: £3,000 for 10 years at a rate of interest of £5 15s. per cent. per annum, repayable at the Bank of New South Wales Savings Bank Ltd., Pingelly, by 20 equal half-yearly instalments of principal and interest. Purpose: To purchase a Doctor's Surgery situated on Pingelly Town Lot 819.

Plan, specifications and estimates of cost thereof and statement required by section 609 of the Act are open for inspection at the Office of the Council during Office hours for 35 days after publication of this notice.

Dated this 23rd day of November, 1965.

I. A. C. STEWART, President. W. C. ROBINSON, Shire Clerk. LOCAL GOVERNMENT ACT, 1960. Shire of Perth.

Notice of Intention to Borrow. Proposed Loan (No. 136) of £125,000.

PURSUANT to section 610 of the Local Government Act, 1960, the Perth Shire Council hereby gives notice that it proposes to borrow by the sale of debenture or debentures, money on the following terms and for the following purpose: £125,000 for 15 years with interest at the rate of not exceeding £6 per cent. per annum repayable at the office of the Shire of Perth by 30 equal half-yearly instalments of principal and interest. Purpose: Development of Reserves, contruction of buildings and furnishing and footpath construction and re-construction.

Schedule and an estimate of the cost thereof and statement required by section 609 are open for inspection by ratepayers of the Municipality at the office of the Council, Cedric Street, Osborne Park, between the hours of 10 a.m. and 4 p.m. on week days except Saturdays for 35 days after publication of this notice.

Dated this 23rd day of November, 1965.

Dr. M. STARKE,
President.

LLOYD P. KNUCKEY,
Shire Clerk.

SHIRE OF CANNING.

Notice of Intention to Borrow. Proposed Loan (No. 64) of £40,000.

PURSUANT to section 610 of the Local Government Act, 1960, the Canning Shire Council hereby gives notice that it proposes to borrow money by the sale of debentures on the following terms and for the following purposes: £40,000 for a period of 20 years at an interest rate not exceeding 6 per cent. per annum payable at the office of the Superannuation Board, Perth, in 40 equal half-yearly instalments of Principal and Interest.

Purpose:

- (i) Purchase of land, Riverton Community Centre, £15,000.
- (ii) Bentley Library, erection of Building, £25,000.

Plans and estimates of cost, as required by section 609 are open for inspection at the office of the Council during business hours for 35 days after publication of this notice.

Dated this 29th day of November, 1965,

E. CLARK,

President.

N. I. DAWKINS, Shire Clerk.

LOCAL GOVERNMENT ACT, 1960-1965. Shire of Wagin.

Notice of Intention to Borrow. Proposed Loan (No. 55) of £6,000.

PURSUANT to section 610 of the Local Government Act, 1960-1965, the Wagin Shire Council hereby gives notice of its intention to borrow money, by the sale of debentures, on the following terms, and for the following purpose: £6,000 for 20 years, at an interest rate not exceeding £6 per cent. per annum, repayable at the State Government Insurance Office in 40 equal half-yearly instalments of principal and interest. Purpose: Provision of employees housing.

The estimates and statements required by section 609 of the Local Government Act, 1960, are open for inspection of Ratepayers at the office of the Council during office hours for 35 days after the last publication of this notice.

J. S. HEBITON, President.

F. B. MASON, Shire Clerk. LOCAL GOVERNMENT ACT, 1960.

Beverley Shire Council.

Notice of Intention to Borrow. Proposed Loan (No. 42) of £9,000.

PURSUANT to section 610 of the Local Government Act, 1960, the Beverley Shire Council hereby gives notice that it proposes to borrow, by sale of debentures, on the following terms and for the following purposes: £9,000 for 15 years at a rate not exceeding £6 per cent. per annum, payable at the Bank of New South Wales, Beverley by 30 half-yearly instalments of princpal and interest.

Purpose:

- (1) Alterations and additions to the Beverley Town Hall to provide new toilet facilities.
- (2) Alterations and additions to dwelling adjacent to the Town Hall to convert it to Shire Offices and Council Chambers.

Plans, specifications and estimates of the cost thereof and statements required by section 609 of the Act, are open for inspection at the office of the Council during the usual business hours for 35 days after the publication of this notice.

Dated this 1st day of December, 1965.

W. E. A. HEAL, President.

D. RIGOLL, Shire Clerk.

LOCAL GOVERNMENT ACT, 1960-1963. Memorandum of Imposing Rates. (Section 550.)

Municipality of the Shire of Morawa. To Whom it May Concern:

AT a meeting of the Morawa Shire Council held on the 30th day of July, 1965, it was resolved that the rates specified hereunder should be imposed on all rateable property within the district of the Municipality in accordance with the provisions of the Local Government Act, 1960-1963.

Schedule of Rates Levied.

On Unimproved Capital Values, 5\frac{3}{4}d. in the £. On Annual Rental Values, 3s. 9d. in the £ (Minimum Rate £5).

Dated this 30th day of July, 1965.

NICHOL C. CROOT, President.

SHIRE OF KELLERBERRIN.

NOTICE is hereby given that Mr. Leslie R. Float has been appointed Health Inspector, under the provisions of the Health Act, to the Shire of Kellerberrin. The appointment to take effect from 29th November, 1965.

T. R. BENNETT, Shire Clerk.

TRAFFIC ACT, 1919. Shire of Dalwallinu.

IT is hereby notified for general information that Robert James Moorhead has been duly appointed Traffic Inspector, under the provisions of the Traffic Act, 1919 (as amended), for the Shire of Dalwallini.

Dated this 24th day of November, 1965.

R. A. L. BROOMHALL, Shire Clerk.

TRAFFIC ACT, 1919-1965.

Shire of Exmouth.

IT is hereby notified for general information that Mr. Vernon Buchanan has been appointed Traffic Inspector, Shire of Exmouth, as from 9th December, 1965.

J. K. MURDOCH, Commissioner.

SHIRE OF MANDURAH.

Appointment of Building Inspector.

NOTICE is hereby given that Mr. Mervyn Frederick Christiansen has by resolution of the Council dated 16th November, 1965, been appointed as Building Inspector of the Shire of Mandurah.

> K. W. DONOHOE Shire Clerk.

TOWN OF MOSMAN PARK.

Building Surveyor.

IT is hereby notified for public information that the Council of the Town of Mosman Park has appointed Mr. John William O'Byrne as Building

The appointment of John Alfred Smallman is hereby cancelled.

Dated this 26th day of November, 1965.

E. G. SMITH.

Mayor.

SHIRE OF WYNDHAM-EAST KIMBERLEY IT is hereby notified for general information that Messrs. G. Gaunt and K. B. Spry have been appointed Traffic Inspectors to this Council.

> C. T. CASSIDY, Shire Clerk.

SHIRE OF DANDARAGAN.

IT is hereby notified for public information that the Dandaragan Shire Council intends to temporarily close the section of road joining the western boundary of the Eneabba Highway in lot 1 of lot M2088 to the junction with a road on the southern boundary of lot M2089.

Objection to the proposal must be made within 35 days of the publication of this notice.

Dated this 3rd day of December, 1965.

A. D. CAMERON, Shire Clerk.

LOCAL GOVERNMENT ACT, 1960.

Town of East Fremantle.

Lease of Land.

Department of Local Government, Perth, 29th November, 1965.

L.G. 2284/52.

IT is hereby notified for public information that His Excellency the Governor has directed, under the provisions of section 267 of the Local Government Act, 1960, that the East Fremantle Town Council may lease reserves numbered 27376 and 27377 without calling public tenders.

 $\begin{array}{c} & \text{R. C. PAUST,} \\ \text{Secretary for Local Government.} \end{array}$

LOCAL GOVERNMENT ACT, 1960. Shire of Canning.

Overdraft.

Department of Local Government, Perth, 29th November, 1965.

L.G. 715/65.

IT is hereby notified for general information that His Excellency the Governor, has approved, pur-suant to the provisions of section 600 of the Local Government Act, 1960, the Canning Shire Council obtaining advances from a Bank, by means of a special overdraft as follows:

- (a) £90,000 for the purchase and resubdivision of part of Canning Location 320.
- (b) £70,000 for the purchase of implementing its Town Planning Scheme No. 6A.

R. C. PAUST, Secretary for Local Government.

LOCAL GOVERNMENT ACT, 1960.

Shire of Narembeen.

Lease of Land.

Department of Local Government, Perth, 29th November, 1965.

L.G. 911/63.

IT is hereby notified for public information that His Excellency the Governor has directed, under the provisions of section 267 of the Local Government Act, 1960, that the Narembeen Shire Council may lease reserve 13759 without calling public tenders.

 $\begin{array}{c} & \text{R. C. PAUST,} \\ \text{Secretary for Local Government.} \end{array}$

LOCAL GOVERNMENT ACT, 1960.

Shire of Cockburn. Loans.

Department of Local Government, Perth, 29th November, 1965.

L.G. 286/64.

IT is hereby notified for public information that His Excellency the Governor has approved of the Construction of a Clubhouse and improvements on Lot 1, Cockburn Sound Location 400, as a work and undertaking for which money may be borrowed under Part XXVI of the Local Government Act, by the Cockburn Shire Council.

R. C. PAUST, Secretary for Local Government.

LOCAL GOVERNMENT ACT, 1960.

Shire of Esperance.

Sale of Land.

Department of Local Government, Perth, 29th November, 1965.

IT is hereby notified for public information that His Excellency the Governor has directed, under the provisions of section 266 of the Local Government Act, 1960, that the Esperance Shire Council may sell Lot 29 of Esperance Location 56, Certificate of Title Volume 1174, folio 365, without calling public tenders.

R. C. PAUST, Secretary for Local Government.

LOCAL GOVERNMENT ACT, 1960.

Shire of Trayning.

Lease of Land.

Department of Local Government, Perth, 29th November, 1965.

L.G. 379/64.

IT is hereby notified for public information that His Excellency the Governor has directed, under the provisions of section 267 of the Local Gov-ernment Act, 1960, that the Trayning Shire Council may lease Reserve 24850 without calling public tenders.

R. C. PAUST, Secretary for Local Government.

MINING ACT, 1904.

Appointments.

Department of Mines, Perth, 29th November, 1965.

HIS Excellency the Governor in Executive Council has been pleased to make the following appointments:

- -Police Constable Leo Michael Dwyer as Mining Registrar, Northampton and Bailiff of the Wardens Court, Northampton, vice Police Constable Jack Purkiss, to date from the 7th day of October, 1965.
- 901/56—Police Constable Lawrence Rinaldi as Acting Deputy Mining Registrar, Yalgoo and Acting Bailiff of the Wardens Court, Mount Magnet during the absence of the Deputy Mining Registrar and Bailiff on leave, to date from the 12th day of November, 1965.

I. R. BERRY, Under Secretary for Mines.

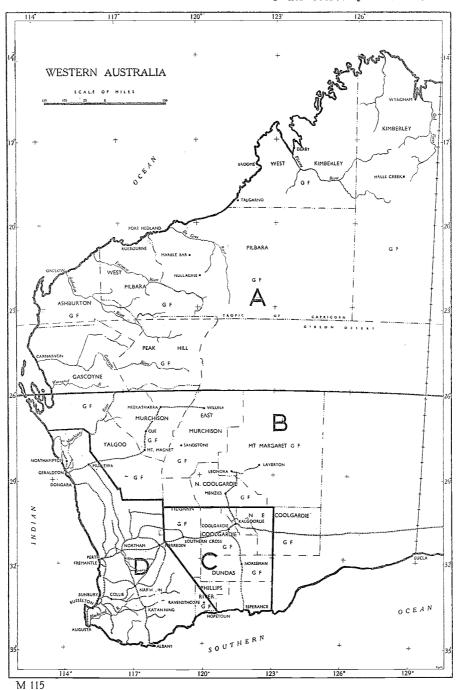
CHRISTMAS EXEMPTION.

Department of Mines, Perth, 2nd November, 1965.

IT is hereby notified for public information that general exemption from conditions of work, use and occupation has been granted on all mining tenements throughout this State as follows:—

- On those tenements in areas "A" and "B" as shown on the plan below—six weeks from the 20th of December, 1965, to the 31st January, 1966 (inclusive).
- On those tenements in areas "C" and "D" as shown on the plan below —four weeks from the 20th December, 1965, to the 17th January, 1966 (inclusive).

I. R. BERRY, Under Secretary for Mines.



COAL MINERS' WELFARE ACT, 1947. Appointment.

Department of Mines, Perth, 29th November, 1965.

IT is hereby notified for public information that His Excellency the Governor in Executive Council

has been pleased to approve, under the provisions of sections 9 and 12 of the Coal Mines' Welfare Act, 1947, of the appointment of Joseph Mitchell as a member of the Coal Miners' Welfare Board to date from the 4th day of October, 1965.

I. R. BERRY, Under Secretary for Mines.

MINING ACT, 1904

Department of Mines, Perth, 24th November, 1965

IT is hereby notified that, in accordance with the Mining Act, 1904, His Excellency the Governor in Executive Council has been pleased to deal with the undermentioned applications for renewal of Licenses to Treat Tailings and Authority to Mine as shown below.

(Sgd.) I. R. BERRY, Under Secretary for Mines.

The undermentioned applications for Renewal of Licenses to Treat Tailings were approved :-

No.	Corres. No.	Licensee	Goldfield	Locality
4/1964 (1574H) 5/1964 (1575H) 6/1964 (1576H) 7/1964 (1577H) 1/1965 (1580H)	1701/64 1702/64 1703/64 1704/64 224/65	Ravensthorpe Copper Mines—No Liability Ravensthorpe Copper Mines—No Liability Ravensthorpe Copper Mines—No Liability Ravensthorpe Copper Mines—No Liability Ravensthorpe Copper Mines—No Liability	 Phillips River Phillips River Phillips River Phillips River Phillips River	Ravensthorpe

The undermentioned application for an Authority to Mine on reserved and exempted land was approved conditionally :-

No.	Corres. No.	Occupant	Authorised Holding	Goldfield	Locality
3/1965 (1355H)	1205/65	Wilton, James Arthur	Prospecting Area No. 7989	Coolgardie	1½ miles South of Bonnievale

PLANT DISEASES ACT, 1914-1962. Department of Agriculture, South Perth, 25th October, 1965.

Agric. 2151/64.

IT is hereby notified for general information that the Hon. Minister for Agriculture has approved of the appointment of Mr. Thomas Oswald Chambers of "Lymwood Farm," Kellerberrin, as an Inspector under section 7 (2) of the Plant Diseases Act for a period ending 31st August, 1966.

T. C. DUNNE, Director of Agriculture.

PLANT DISEASES ACT, 1914-1962. Department of Agriculture, South Perth, 28th October, 1965.

Agric. 545/65.

IT is notified for general information, that a committee to be known as the Kellerberrin Fruit Fly Foliage Baiting Scheme Committee is hereby appointed under Section 12C of the Plant Diseases Act, 1914-1962 to administer, subject to the said Act, the fruit fly foliage baiting scheme within the whole of the Kellerberrin Townsite and to control and prevent the fruit fly pest therein for a minimum period of three years from the date of publication of this notice in the Government Gazette.

The undermentioned persons are hereby appointed to be members of the committee under and for the purposes of the said Act:—

- Mr. Alan Schroder, of Sewell Street, Kellerberrin,
- Mr. Robert James Galvin, of 41 Leake Street, Kellerberrin,
- Mr. Michael John Flint, of 22 Gregory Street, Kellerberrin,
- Mr. George William Tiller, of Kellerberrin,
 (all of whom have been nominated by the
 Kellerberrin Shire Council)
 and
- Mr. Thomas Oswald Chambers, of "Lymwood Farm", Kellerberrin, (an Inspector under the Plant Diseases Act) who shall be Chairman of the Committee.

C. D. NALDER, Minister for Agriculture. Department of Agriculture, South Perth, 24th November, 1965.

Agric. 1812/64.

HIS Excellency the Governor in Executive Council has been pleased to approve of the appointment of the undermentioned police officers as Honorary Inspectors under the Brands Act, 1904-1956, and Stock Diseases Act, 1895-1960:—

Detective Sergeant John Pearson Wiley, No. 2153.

Detective Sergeant Kenneth Fred Markham, No. 2353.

Detective Constable George Charles Atkinson, No. 2623

Detective Constable John Hilton Chadwick, No. 3103.

Constable Bryer Walter Benjamin Ballantyne, No. 2537.

Detective Constable Ronald Arthur Sing, No. 2597.

T. C. DUNNE, Director of Agriculture.

AGRICULTURAL PRODUCTS ACT, 1929-1965.

Department of Agriculture, South Perth, 24th November, 1965.

Agric. 2028/64.

HIS Excellency the Governor in Council has been pleased to approve the appointment of the undermentioned persons as inspectors under the Agricultural Products Act, 1929-1965:—

John Frederick Robinson.

Ernest George McKenzie.

Bernard David Hooper.

T. C. DUNNE, Director of Agriculture.

COMPANIES ACT, 1961-1964.

E. S. Lazarus & Co. (W.A.) Ltd. (In Liquidation.)

IN accordance with section 272 of the W.A. Companies Act, 1961-1964, a General Meeting of the above Company will be held on Thursday, 30th December, 1965, at the Offices of Melsom, Wilson & Partners, 3rd Floor, 104 St. George's Terrace, Perth, at 2.15 p.m.

Business:

- (1) The consideration of the Liquidator's Accounts showing how the winding up has been conducted and the property of the Company has been disposed of and the answering of any questions relating thereto.
- (2) The fixing of the Liquidator's remuneration.

E. L. WILSON, Liquidator.

WESTERN AUSTRALIAN GOVERNMENT TENDER BOARD. Accepted Tenders

	_	Accepted Tenders			
Schedule No. Contractor		Particulars	Department Concerned	Rate	
754A, 1965	Spicers (Aust.) Pty. Ltd.	Supply of School Exercise Books, as follows:	P.W.D.	100	
		Item 5		166s. per gross 241s. per gross	
692A, 19 6 5	Kodak (Aust.) Pty.	Supply of Automatic Roller Type X-ray Film Processors, as per Item 1	R.P.H	Details on application	
651A, 19 6 5	Attwood Motors Pty. Ltd.	Supply of Motor Vehicles as specified, as follows:—	P.W.D.		
		Item 2 Item 3		£2,380 each £1,990 each	
651A, 1965	International Har-	Item 4 Supply of Motor Vehicles as specified, as	P.W.D.	£2,200 each	
001A, 1900	vester Co. of Aust. Pty. Ltd.	follows : Item 1		£1,789 10s. 5d.	
		Item 5 Item 6		£5,279 15s. 3d. £5,963 8s.	
790A, 1965	Wrights Ltd	Supply of F.A.Q. to Prime Wheaten Chaff,	Various	Details on application	
790A, 1965	W. E. Sainsbury & Co.	as per Item 1 (a) Supply of F.A.Q. to Prime Wheaten Chaff, as per Items 1 (b) and 1 (d)	do	do. do.	
••••	The West Australian Funeral Directors' Association	Burials throughout the Metropolitan Area	do	do. do.	
7 3 2A, 1965	Stanton Pipes of Aust. Pty. Ltd.	Supply of Steel Pipes as specified under Items 15-21	P.W.D	do. do.	
7 3 2A, 1965	Humes Ltd	Supply of Steel Pipes as specified under Items 1-14	do	do. do.	
235A, 1965	George Wills & Co.	Supply of Cables for Flashlight Signals and Boom Gates at Level Crossings, as per Items 1 and 3	W.A.G.R	do. do.	
235A, 1965	G.E.C. (Aust.) Pty. Ltd.	Supply of Cables for Flashlight Signals and Boom Gates at Level Crossings, as per Item 4	do	do. do.	
235A, 1965	Harris Scarfe & Sand- overs Ltd.	Supply of Cables for Flashlight Signals and Boom Gates at Level Crossings, as per	do	do. do.	
648A, 1965	H. J. Greenacre	Item 2 Supply of End Treated Jarrah or Wandoo Crossing Timbers, as per Item 1	P.W.D	do. do.	
645A, 1965 698A, 1965	Westrailers Pty. Ltd. John W. Sturg (Aust.)	Supply of 2 only Portable Residences Supply of Dewatering Pump, as follows:—	do M.W.S.S.	£3,111 each	
	Pty. Ltd.	Item 1		£1,125 £112	
669A, 1965	E.M.S. Holdings Pty. Ltd.	Supply of 1 only Stalker Three-stage 3 in. Centrifugal Pump, powered by Deutz	M.W.S.S	£1,402	
754A, 1965	Government Printer	Air-cooled Diesel Engine Supply of School Exercise Books, as follows:—	P.W.D.		
		Items 1, 2 and 3	1	£3 11s. 1d. per gross	
751A, 19 6 5	Estate of late H. Campbell	Item 4	M.R.D	£4 9s. 8d. per gross £750	
750A, 1965	N. K. & G. M. Brad- ford	Carnaryon Purchase and Removal of Model HD11 Allis Chalmers Cable-operated Angle	do	£1,350	
740A, 1965	Tropical Road Con- struction	Dozer (MRD 527) Purchase and Removal of No. 12 Cater- pillar Grader (MRD 431) ex M.R.D.,	do	£1,600 12s.	
7 3 9A, 1965	H. R. Young	Wyndham Purchase and Removal of No. 12 Cater- pillar Grader (MRD 479) ex M.R.D.,	do	£860	
760A, 1965	Soltoggio Bros	Wyndham Purchase and Removal of 1957 Ford Main- line Utility (WAG 4553)	P.W.D	£82	
752A, 1965	T. C. McCoy	Purchase and Removal of "Dunlite" 2A D.A.P. Lighting Plant (MRD 402), driven by Lister 3.6 h.p. Engine, ex P.W.D., Derby	M.R.D	£31 1.0s.	
792A, 1965	Soltoggio Bros	Purchase and Removal of 7.7 litre A.E.C. Passenger Freighter about 1945 Model (WAG 9476) ex Railway Road Services Garage, Perth	W.A.G.R	£171	

WESTERN AUSTRALIAN GOVERNMENT TENDER BOARD—continued. Tenders for Government Supplies

Date of Advertising	Schedule No.	Supplies or Services Required	Date of Closing
Adversing			01001119
1965			1965
Oct. 5	708A, 1965†*	Standard Gauge Brakevans	Dec. 9
Nov. 19	867A, 1965	Mobile Freight Containers (Trailer Type)	Dec. 9
Nov. 16	870A, 1965	Standard Gauge Railway—Bogies	Dec. 9
Nov. 23	879A, 1965	Pole Hole Borer and Erector (comprising Tractor and accessory equipment)	Dec. 9
Nov. 26	880A, 1965	Manufacture of Public Address—Radio—Record Playing and Tape Recording	
2101. 20	00012, 1000	Equipment for Zoological Gardens	Dec. 9
Nov. 26	882A, 1965	Limestone Sub-Base Material	Dec. 9
Nov. 26	883A, 1965	Firewood (in 1 ft. Lengths) for Kalgoorlie District Hospital	Dec. 9
Nov. 26	884A, 1965	Four-Wheel Drive Station Wagon	Dec. 9
Nov. 26	885A, 1965	Car Type Utilities for M.W.S.S. & D.B.	Dec. 9
Nov. 26	886A, 1965	Laundry Drying Tumbler	Dec. 9
Nov. 26	893A, 1965	Laundry Drying Tumbler	Dec. 9
Nov. 26		Automatic Oil-fired Hot Water Boiler and Fuel Oil Storage Tank to City Beach	DCC. 0
NOV. 20	894A, 1965		Dec. 9
NT. 90	0014 1065	High School	Dec. 9
Nov. 30	901A, 1965	2 and Cheery (Mixed) and Conec Essence	Dec. 9
Oct. 8	712A, 1965	2 only 3,300/440 volt Indoor Transformers. Documents chargeable at £1 ls.	D 10
0.4	719 A 1005	for the first issue and 5s. 3d. each subsequent issue	Dec. 16
Oct. 8	713A, 1965	2 only 6MVA, 11·8kV/3·3kV Outdoor Transformers. Documents chargeable	D 10
NT 10	2024 10074	at £1 ls. first issue and 5s. 3d. each subsequent issue	Dec. 16
Nov. 19	868A, 1965†	Fishbolts	Dec. 16
Nov. 19	869A, 1965†	Standard Gauge Railway—Bogies Standard Gauge Wheels and Axles	Dec. 16
Nov. 16	871A, 1965†	Standard Gauge Wheels and Axles	Dec. 16
Nov. 26	881A, 1965	Vehicle Actuated Signal Equipment	Dec. 16
Nov. 26	887A, 1965	Rotary Drill (Two-wheeled Trailer-mounted Top Drive)	Dec. 16
Nov. 26	898A, 1965	Automatic Couplers and Draft Gear for Iron Ore Wagons	Dec. 16
Nov. 26	899A, 1965	Multi Head Flame Profiling Machine	Dec. 16
Nov. 30	900A, 1965	Fork Lift Truck, 4,000 lb. capacity	Dec. 16
Nov. 30	905A, 1965	Low Loader	Dec. 16
Nov. 30	906A, 1965	30 ton Self-propelled, Multi-tyred Road Roller	Dec. 16
Dec. 3	911A, 1965	2 only Hot Water Calorifiers to K.E.M.H. New Laboratories, Subiaco	Dec. 16
Dec. 3	912A, 1965	Supply of Building	Dec. 16
Nov. 12	855A, 1965	Roller Bearing Axle Boxes—Standard Guage Railway Project	Dec. 23
Nov. 30	903A, 1965	Automatic Oil-fired Packaged Fire Tube Steam Boilers	Dec. 23
Nov. 30	904A, 1965	Self-contained Refrigerator Units	Dec. 23
Dec. 3	913A, 1965	Water Binding Gravel for M.W.S., 1966	Dec. 23
2000.	01311, 1000		1966
Dec. 3	914A, 1965	Small Activated Sludge Plant for Westfield Treatment Works	Jan. 6
Nov. 30	902A, 1965†	3 only H.T. Panel Switchboards, 11/6. 6kV	Jan. 13
Nov. 30	907A, 1965	Light Diesel Fuel Oil for Wyndham Meatworks	Jan. 20
Sept. 14	650A, 1965†*	Supply of 2 only 120,000 KW Turbo-Alternator Units for Kwinana Generating	5 terr. 20
ocpt. 14		Station. Documents chargeable at £2 2s. first issue and 10s. 6d. each	Ext. to
		i ,	Jan. 27
Oct. 29	814A, 1965	0 0 1 777 3 0 1 77 0 1 1 0 70 11	Jan. 27
		Open Goods Wagons and Covered Vans—Standard Gauge Railway Steam Generating Plant Nos. 1 and 2 for Kwinana Generating Station. Docu-	Extended to
Sept. 28	700A, 1965†*	monta Chargeable at 49 2g and 10g 64	Feb. 3
Dec. 3	915A, 1965	ments Chargeable at £2 2s. and 10s. 6d	Feb. 3
	915A, 1965 916A, 1965		Feb. 3
Dec. 3	910M, 1909	Mainline Diesel Electric Locomotives, 3 ft. 6 in. Gauge	гев. з

C/o The Manager, W.A. Government Tourist Bureau, 22 Martin Place, Sydney. Agent General for W.A.—
115 The Strand, London, W.C. 2.

For Sale by Tender

Date of Advertising Schedule No.		No.	For Sale		
1965				196	35
Nov. 26	873A, 1965		Secondhand Caravans (5 only)	Dec.	9
Nov. 26	874A, 1965		Secondhand Furniture	Dec.	9
Nov. 26	875A, 1965		Secondhand 1962 Landrover L.W.B. Utility (WAG 7162)	Dec.	9
Nov. 26	888A, 1965		Miscellaneous Secondhand Vehicles and Surplus Equipment	Dec.	9
Nov. 26	889A, 1965		Secondhand Zettlemeyer Drawn Double Drum Vibrator Roller (MRD 478)	Dec.	9
Nov. 26	890A, 1965		Secondhand Zettlemeyer Drawn Double Drum Vibrator Roller (MRD 474)	Dec.	9
Nov. 26	895A, 1965		Secondhand Furniture, Lawn Mower, Assorted Bolts, Cycle Parts and Tange		
			Lathe	Dec.	9
Nov. 26	896A, 1965		Miscellaneous Surplus Equipment (International Engine Parts, Ford V8		
			Engines, Fire Pumper Units and 5½ in. Centre Lathe)	Dec.	9
Nov. 26	897A, 1965		Secondhand Typewriters, Tape Recorder and Bookkeeping Machine	Dec.	9
Nov. 19	865A, 1965		Secondhand Southern Cross Model 160 Air Compressor at Wyndham	Dec.	16
Nov. 26	876A, 1965		Secondhaud CP 32 Jackhammer at Wyndham	Dec.	16
Nov. 26	877A, 1965		Secondhand 1960 FB Model Holden Utility (WAG 5908) at Mt. Barker	Dec.	16
Nov. 26	878A, 1965		Secondhand 1957 De Soto Utihty (WAG 4316)	Dec.	16
Nov. 26	891A, 1965		Secondhand Zettlemeyer, Model VA3, Vibrating Roller (MRD 476) at Carnaryon	Dec.	16
Nov. 26	892A, 1965	•	Secondhand 1961 model Bedford Truck at Derby	Dec.	16
Nov. 30	908A, 1965		Secondhand 1961 L.W.B. Landrover Timber Tray Utility (WAG 6546)	Dec.	16
Dec. 3	909A, 1965		Gahon Drive Road Grader (MRD 429) (re-called)	Dec.	16
Dec. 3	910A, 1965		Floating and Land Pipeline and Ancillaries ex Dredger "Sir James Mitchell"		
			at Bunbury Harbour Works	Dec.	16

Tenders addressed to the Chairman, Government Tender Board, 74 Murray Street, Perth, will be received for the above-mentioned supplies until 10 a.m. on the dates of closing.

Tenders must be properly indorsed on envelopes otherwise they are liable to rejection.

Tender forms and full particulars may be obtained on application at the Tender Board Office, 74 Murray Street, Perth.

No Tender necessarily accepted.

^{*} Documents available from Agent General for W.A., 115 The Strand, London, W.C. 2.
† Documents available for inspection only at W.A. Government Tourist Bureau Offices, Melbourne and Sydney. Addresses-Liaison Offices-

W.A. Government Tourist Bureau, No. 10 Royal Arcade, Melbourne, C1.

IN THE SUPREME COURT OF WESTERN AUSTRALIA.

Probate Jurisdiction.

IN the matter of the Will of Murray Julius Gerloff, late of 371 Beaufort Street, Perth, in the State of Western Australia Solicitor deceased.

All claims or demands agains the estate of the abovenamed deceased must be sent in writing to the Executors care of Parker and Parker Solicitors of 164 St. George's Terrace, Perth, on or before the 7th day of January, 1966, after which date the said executors will proceed to distribute the assets of the said deceased amongst the persons entitled thereto having regard only to the claims and demands of which they shall then have had notice. Dated the 30th day of November, 1965.

PARKER & PARKER, 164 St. George's Terrace, Perth, Solicitors for the Executors.

The Schedule.

Gerloff, Murray Julius, late of 371 Beaufort Street, Perth, in the State of Western Australia, Solicitor, deceased died on 26th June, 1965, particulars to Parker & Parker, Solicitors, 164 St. George's Terrace, Perth, on or before 7th day of January, 1966.

TRUSTEES ACT, 1962.

Notice to Creditors and Claimants.

CREDITORS and other persons having claims (to which section 63 of the Trustees Act relates) in respect of the estates of the undermentioned deceased persons are required to send particulars of their claims to me on or before the respective dates shown hereunder after which dates I may convey or distribute the assets having regard only to the claims of which I then have notice.

> W. J. ROBINSON, Public Trustee, Public Trust Office 555 Hay Street, Perth.

Name; Address; Occupation; Date of Death.

Last Date for Claims, 3rd January, 1966.

Filby, Abe; Rawlinna; Commonwealth Railways Employee; 18/8/65.

Last Date for Claims, 10th January, 1966.

Jenkins, Trevor Evan; formerly of 3 Kelby Close, Morley Park, but late of Merredin; Postal

Clerk; 25/9/65. Evans Elsie May; formerly of 99 Todd Street, Merredin, but late of 32 Marmion Street, East Fremantle; Widow; 3/11/65.

La Mont, Norman Thomas; late of La Mont Street, Ongerup; Retired Farmer; 22/10/65.

Last Date for Claims, 17th January, 1966.

Widdeson, Walter; 166 Wharf Street, Queens Park; Retired Painter; 27/10/65.

Cargill, Harry Gallagher; 81 Third Avenue, Mount

Lawley; Retired Accountant; 12/10/65.

Bush, Marguerite; formerly of Brazier Street,
Denmark, but late of 201 Marine Terrace,
Busselton; Widow; 2610/65.

Pearson, Clarence Hubert; formerly of 10A Victoria Street, Mosman Park, but late of 20 Victoria Street, Mosman Park; Waterside Worker; 14/10/65.

Cullen, John Joseph; late of 26 Cobden Street, Bayswater; Retired S.E.C. Employee; 21/10/65.

Quinn, John Stephen; formerly of Canning Road, Bicton, late of 16 Swan Road, Attadale; Clerk; 22/9/65.

William Isaac; late of 4 Warwick Street, Claremont; Retired Water Supply Employee;

Bramley, Una Rose; 7 Gibney Avenue, Mount Hawthorn; Married Woman; 30/10/65.

Dated the 30th day of November, 1965.

SPECIAL NOTICE.

ADVERTISEMENTS.—Notices for insertion must be received by the Government Printer at the Government Printing Office, Station Street, Government Printing Office, Station Street, Wembley, or at the Main Hall, Treasury Buildings, Street. St. George's Terrace, Perth, BEFORE TEN O'CLOCK a.m. on THURSDAY, or the day preceding the day of publication, and are charged at the following rates:—

For the first eight lines, 15s.

For every additional line, 1s. 6d.

and half-price for each subsequent insertion.

To estimate the cost of an advertisement, count nine words to a line; heading, signature and date being reckoned as separate lines.

All fees are payable in advance. Remittances should be made by money order, postal note, or

Where signatures are appended to copy for publication in the Government Gazette they must appear in typewritten or block characters below the written signature. Unless this is done, no responsibility will be accepted by this office for any error in the initials or names as printed.

The office at the Treasury Buildings, Perth, will be closed each day between 1 p.m. and 1.45 p.m.

All communications should be addressed to "The Government Printer, Station Street, Wembley."

GOVERNMENT GAZETTE.

NOTICE.

Subscriptions are required to commence and terminate with a quarter.

The Government Gazette is published on Friday in each week, unless interfered with by public holidays or other unforeseen circumstances.

SUBSCRIPTIONS.—The subscription to Government Gazette is as follows: -£4 per annum, £2 5s. per half year, and £1 5s. per quarter, including postage. Single copies current year, 2s.; previous years, up to ten years, 4s.; over ten years, 7s.;

	CONT	ENTS.				Page.
Agricultural Products	Act					4103
Agriculture, Departmen						4103
Appointments			4071-2,			
Bush Fires Act						4087-9
Chief Secretary's Depa			****			4071
Coal Miners' Welfare A	.ct		****	****	****	4102
Commissioners for Decl	aratio	ns				4071
Companies						4104
Country Areas Water S	Supply	Act				4066-7
Courts of Session Act						4071
Crown Law Departmen	ıt					4071
Deceased Persons' Estat	es					4106
Fauna Protection Act	****					4063-4
Health Department					406	4, 4071
Justices of the Peace						4069
Lands Department	• • • • • • • • • • • • • • • • • • • •		4064	-5, 40'	74-87,	4094-6
Local Government Depa	artmer	ıt				98-4101
Main Roads			••••		.,	4093-4
Metropolitan Planning	Schen	1e				4089-90
Metropolitan Water Su	pply.		****			6, 4096
Mines Department		· · · · · · · · · · · · · · · · · · ·				4101-3
Municipalities					-8. 40	98-4101
Notices of Intention to		ıme L				4093-6
	ct				****	4071-2
Open Season for Wild		ζS				4063-4
Orders in Council						4064-8
Plant Diseases Act						4103
Police Department						4072-4
Premier's Department						4069
Proclamations		****				
Public Service Commis						4069-71
Public Trustee						4106
Public Works Departm	ent.					4092-3
Rights in Water and						4097-8
Sale of Unclaimed For				erty		4072-4
State Housing Act						4087
Tender Board						4104-5
Tenders Accepted					400	3, 4104
Tenders Invited						$\frac{1}{2}$, $\frac{1}{4}$ 105
Town Planning		••••	••••			4090-2
PP		••••		••••		4090-2
			••••	••••		4106
			••••			
	arine	Λ at	••••	••••		37, 4097
Western Australian IV.	ailli	ACL	••••	••••	••••	4092