

Government Mazette

WESTERN AUSTRALIA

(Published by Authority at 3.30 p.m.)

(REGISTERED AT THE GENERAL POST OFFICE, PERTH, FOR TRANSMISSION BY POST AS A NEWSPAPER)

No. 33]

PERTH: FRIDAY, 14th APRIL

[1967

Bank Holidays Act, 1884 (as amended). PROCLAMATION

WESTERN AUSTRALIA, By His Excellency Major-General Sir Douglas
TO WIT,
DOUGLAS ANTHONY
KENDREW,
Governor.
[L.S.] Most Distinguished Order of Saint Michael and
Saint George, Companion of the Most HonourMost Excellent Order of the British Empire,
Companion of the Distinguished Service Order,
Governor in and over the State of Western
Australia and its Dependencies in the Commonwealth of Australia.

PURSUANT to section 6 of the Bank Holidays Act 1884, I, the said Governor with the advice and consent of the Executive Council do hereby proconsent of the Executive Council do hereby pro-claim and declare that it is inexpedient that the day appointed by the Bank Holidays Amendment Act, 1899, as a Bank Holiday (that is to say the 26th day of April, 1967) for the observance of the birthday of Her Majesty Queen Elizabeth the Second, which falls on the 21st day of April, 1967) should be observed on the first mentioned date, and I appoint the 9th day of October, 1967 as a Bank Holiday instead of such first-mentioned day.

Given under my hand and the Public Seal of the said State of Perth, this 5th day of April, 1967.

By His Excellency's Command,

J. F. CRAIG, Chief Secretary.

GOD SAVE THE QUEEN !!!

Charitable Collections Act, 1946-1949. PROCLAMATION

WESTERN AUSTRALIA, By His Excellency Major-General Sir Douglas
TO WIT,
DOUGLAS ANTHONY
KENDREW,
Governor.
IL.S.1 Most Distinguished Order of Saint Michael and
Saint George, Companion of the Most Honourable Order of the Bath, Commander of the
Most Excellent Order of the British Empire,
Companion of the Distinguished Service Order,
Governor in and over the State of Western
Australia and its Dependencies in the Commonwealth of Australia.

WHEREAS it is provided by section 17 of the Charitable Collections Act, 1946-1949 (inter alia) that the Governor may by proclamation vest in the Minister the moneys held for any charitable purpose by or on behalf of any association on being satisfied (inter alia) that a majority of at least three-fourths in number of the persons who are

trustees or who have the control of the moneys have consented thereto; and whereas the Trustees of the Collie and Districts Patrictic Fund Commitee being the persons who have the control of moneys for a charitable purpose have satisfied me that at least three-fourths of them consent to the sum of two thousand two hundred and eighty dollars (\$2,280.00) and interest payable thereon being the whole of the fund held by the Trustees of the Collie and Districts Patriotic Fund Committee, for the charitable purpose of meeting applications made to it from time to time being vested under and for the purposes of the said Act in James Frederick Craig, the Minister of the Crown to whom for the time being the said Act is committed: now, therefore, I, the Governor, acting under the provisions contained in that section and with the advice and consent of the Executive Council do hereby vest the said sum of two thousand two hundred and eighty dollars (\$2,280.00) and interest payable thereon in the said James Frederick Craig to be held upon the trusts upon which they were held prior to their being so vested.

Given under my hand and the Public Seal of the said State, at Perth, this 5th day of April, 1967.

By His Excellency's Command,

J. F. CRAIG, Chief Secretary.

GOD SAVE THE QUEEN !!!

Main Roads Act, 1930-1966. Declaration of Controlled Access Road.

PROCLAMATION.

WESTERN AUSTRALIA, By His Excellency, Major-General Sir Douglas
TO WIT, Athony Kendrew, Knight Commander of the
DOUGLAS ANTHONY
KENDREW,
Governor.
[L.S.] Most Distinguished Order of Saint Michael and
Saint George, Companion of the Most Honourable Order of the Bath, Commander of the
Most Excellent Order of the British Empire,
Companion of the Distinguished Service Order,
Governor in and over the State of Western
Australia and its Dependancies in the Commonwealth of Australia.

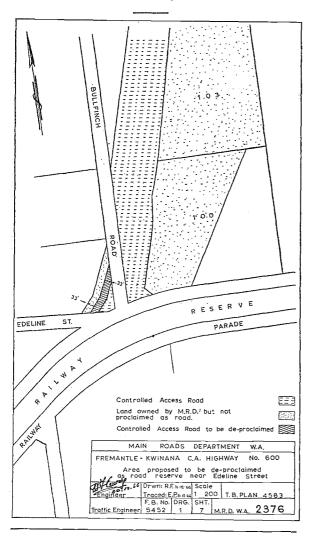
M.R.D. 992/53.

WHEREAS by paragraphs (c) and (d) of section 28A of the Main Roads Act, 1930-1966, it is provided that where the Commissioner is of the opinion that a proclamation made pursuant to section 28A of the Main Roads Act, 1930-1966, should be varied or cancelled he shall make a recommendation to the Governor accordingly and that if of the opinion that the recommendation should be given effect the Governor may by sub-sequent proclamation vary or cancel a former proclamation; and whereas the Commissioner is of the opinion that a proclamation made pursuant to section 28A of the said Act should be varied as hereinafter described and has made recommendation to the Governor accordingly; and whereas I, the Governor of the said State am of the opinion that such recommendation should be given effect: Now, therefore, I, the said Governor, acting with the advice and consent of the Executive Council and in exercise of the powers conferred by the said Act, do proclaim that the land shown hachured in Plan M.R.D. WA 2376 (T.B. Plan 4583) affixed hereto shall cease to be Controlled Access Road.

Given under my hand and the Public Seal of the said State, at Perth, this 5th day of April, 1967.

By His Excellency's Command, ROSS HUTCHINSON, Minister for Works.

GOD SAVE THE QUEEN !!!



Clean Air Act, 1964. PROCLAMATION.

WHEREAS it is enacted by section two of the Clean Air Act, 1964, that the Act shall come into operation on a date to be fixed by proclamation:

now, therefore, I, the Governor, acting with the advice and consent of the Excutive Council, do hereby fix the date on which this proclamation is published in the Government Gazette as the date on which the Clean Air Act, 1964, shall come into operation.

Given under my hand and the Public Seal of the said State, at Perth, this fifth day of April, 1967.

By His Excellency's Command,

G. C. MacKINNON, Minister for Public Health.

GOD SAVE THE QUEEN !!

Land Act, 1933-1965.

PROCLAMATION

WESTERN AUSTRALIA, By His Excellency Major-General Sir Douglas TO WIT, DOUGLAS ANTHONY KENDREW, Governor.

EL.S.J Santhony Kendrew, Knight Commander of the Most Distinguished Order of Saint Michael and Saint George, Companion of the Most Honouries able Order of the Bath, Commander of the Most Excellent Order of the British Empire, Companion of the Distinguished Service Order, Governor in and over the State of Western Australia and its Dependencies in the Commonwealth of Australia.

Corres. 7062/04.

WHEREAS by section 31 of the Land Act, 1933-1965, the Governor may by proclamation and subject to such conditions as may be expressed therein, classify as of Class "A" any land of the Crown reserved to Her Majesty for any of the purposes specified in the said section; and whereas it is deemed expedient that Passarve No. 0622 purposes specified in the said section; and whereas it is deemed expedient that Reserve No. 9633 should be classified as of Class "A": Now, therefore, I, the Governor with the advice and consent of Executive Council do by this my Proclamation classify as of Class "A" Reserve No. 9633 (Cockburn Sound Location 2047) "Recreation".

Given under my hand and the Public Seal of the said State, at Perth, this 5th day of April, 1967.

By His Excellency's Command,

STEWART BOVELL, Minister for Lands.

GOD SAVE THE QUEEN !!!

Land Act, 1933-1965.

PROCLAMATION (Resumption)

WESTERN AUSTRALIA, By His Excellency Major-General Sir Douglas
TO WIT,
DOUGLAS ANTHONY
KENDREW,
Governor.
[L.S.] Most Distinguished Order of Saint Michael and
Saint George, Companion of the Most Honourable Order of the Bath, Commander of the
Most Excellent Order of the British Empire,
Companion of the Distinguished Service Order,
Governor in and over the State of Western
Australia and its Dependencies in the Commonwealth of Australia.

Corres. 1664/60, V.2.

WHEREAS by section 109 of the Land Act, 1933-1965, the Governor may resume, for any purpose as in the public interest he may think fit any portion of land held as a pastoral lease; and whereas it is deemed expedient that Pastoral Leases Nos. 3114/633. 3114/526 and portion of 3114/703 described in the schedules hereto should be resumed for the purpose of "Regeneration of eroded areas in the Ord River Dam Catchment Area": Now, therefore, I, the Governor, with the advice and consent of the Executive Council, do by this my proclamation resume Pastoral Leases 3114/633, 2114/636, and portion of 2114/636 for the purpose of 2114/636 for the purpose. 3114/526 and portion of 3114/703 for the purpose aforesaid.

Schedule 1.

The whole of Pastoral Lease No. 3114/633. (Plan Lissadell, Dixon Range 4M.)

Schedule 2.

The whole of Pastoral Lease No. 3114/526. (Plan Dixon Range, Gordon Downs 4M.)

Schedule 3.

All that portion of Pastoral Lease 3114/703 bounded by lines starting from the northernmost northeastern corner of that lease, a point on the western boundary of lease 398/436 and extending 232 degrees 38 minutes a distance of 2024 chains and 56 links, thence 180 degrees 0 minutes a distance of 1150 chains to a southeastern corner of lease 3114/703 aforesaid and thence generally westerly, generally northerly and generally easterly along boundaries of that lease to the starting point. (Plan Gordon Downs 4M.)

Given under my hand and the Public Seal of the said State, at Perth, this fifth day of April, 1967.

By His Excellency's Command,

STEWART BOVELL, Minister for Lands.

GOD SAVE THE QUEEN !!!

AT a meeting of the Executive Council held in the Executive Council Chamber at Perth, this 5th day of April, 1967, the following Orders in Council were authorised to be issued:—

Health Act, 1911-1966.

ORDER IN COUNCIL.

WHEREAS it is provided in section 161 (c) of the Health Act, 1911-1966, that the provisions of Division 3 of Part V of the said Act shall operate in certain districts which the Governor may declare by Order in Council to be districts within which the provisions of the said Division 3 of Part V shall apply: Now, therefore, His Excellency the Governor with the advice of Executive Council, hereby declares that the provisions of Division 3 of Part V of the Health Act, 1911-1966, shall operate and have effect in the health district of the Shire of Dundas.

W. S. LONNIE, Clerk of the Council.

Health Act, 1911-1966. ORDER IN COUNCIL.

WHEREAS it is provided in section 161 (c) of the Health Act, 1911-1966, that the provisions of Division 3 of Part V of the said Act shall operate in certain districts which the Governor may declare by Order in Council to be districts within which the provisions of the said Division 3 of Part V shall apply: Now, therefore, His Excellency the Governor with the advice of Executive Council, hereby declares that the provisions of Division 3 of Part V of the Health Act, 1911-1966, shall operate and have effect in the health district of the Town of Albany.

W. S. LONNIE, Clerk of the Council.

Land Act, 1933-1965. ORDER IN COUNCIL.

Corres. 1540/65.

WHEREAS by section 33 of the Land Act, 1933-1965, it is inter alia, made lawful for the Governor by Order in Council, to direct that any land reserved pursuant to the provisions of this Act shall be granted in fee simple to any person (as defined in the said section) subject to the conditions that the person shall not lease or mortgage the whole or any part of the land without the consent of the Governor and subject to such other conditions and limitations as the Governor shall deem necessary to ensure that the land is used for the purpose for which the land is reserved as aforesaid; and whereas it is deemed expedient that Reserve No. 28472 (Cockburn Sound Location 2034) should, subject as aforesaid be granted in fee simple to the Shire of Mandurah, to be held in trust for the purpose of an "Administrative and Civic Centre": Now, therefore, His Excellency the Governor by and with the advice and consent of the Executive Council doth hereby direct that the beforementioned reserve shall be granted in fee simple to the aforesaid body,

to be held in trust for the aforesaid purpose, subject to the conditions that the land shall not be leased or mortgaged in whole or in part without the consent of the Governor.

W. S. LONNIE, Clerk of the Council.

Land Act, 1933-1965. ORDER IN COUNCIL.

Corres. 2105/66.

WHEREAS by section 33 of the Land Act, 1933-1965, it is made lawful for the Governor to direct that any Reserve shall vest in and be held by any municipality, body corporate, or other person or persons to be named in the order, in trust for any of the purposes set forth in section 29 of the said Act, or for the like or other public purposes to be specified in such order and with power of subleasing; and whereas it is deemed expedient that Reserve No. 28511 (Kwinana C Lot 133), should vest in and be held by the Shire of Kwinana, in trust for the purpose of a "Kindergarten Site": Now, therefore, His Excellency the Governor, by and with the advice and consent of the Executive Council, doth hereby direct that the beforementioned Reserve shall vest in and be held by the Shire of Kwinana, in trust for a "Kindergarten Site", with power to the said Shire of Kwinana, subject to the approval in writing of the Minister for Lands being first obtained, to lease the whole or any portion of the said Reserve for any term not exceeding 21 years from the date of the lease.

W. S. LONNIE, Clerk of the Council.

Land Act, 1933-1965.

ORDERS IN COUNCIL.

WHEREAS by section 33 of the Land Act, 1933-1965, it is made lawful for the Governor to direct that any Reserve shall vest in and be held by any municipality, body corporate, or other person or persons to be named in the order in trust for the like or other public purposes to be specified in such order; and whereas it is deemed expedient, as follows:—

Corres. 650/64.—That Reserve No. 28505 should vest in and be held by the Minister for Water Supply, in trust for the purpose of "Water Supply Purposes."

Corres. 983/66.—That Reserve No. 28514 should vest in and be held by the Minister for Water Supply Sewerage and Drainage, in trust for the purpose of "an Ejector Station Site."

Corres. 2648/33.—That Reserve No. 28522 should vest in and be held by the Shire of West Arthur, in trust for the purpose of "Gravel, Sanitation Site and Rubbish Depot."

Corres. 2675/66.—That Reserve No. 28528 should vest in and be held by the Mullewa Shire Council, in trust for the purpose of "Gravel."

Corres. 2702/37.—That Reserve No. 28531 should vest in and be held by the Shire of Collie, in trust for the purpose of "a Landing Ground."

Now, therefore, His Excellency the Governor, by and with the advice and consent of the Executive Council, doth hereby direct that the beforementioned Reserves shall vest in and be held by the abovementioned bodies, in trust for the purposes aforesaid, subject nevertheless to the powers reserved to him by section 37 of the said Act.

W. S. LONNIE, Clerk of the Council.

Local Government Act, 1960.

ORDERS IN COUNCIL.

WHEREAS by section 288 of the Local Government Act, 1960, it shall be lawful for the Governor, on request by a Council of a Municipal District, by Order published in the Government Gazette to declare any lands reserved or acquired for use by the public or used by the public as a street, way,

public place, bridge or thoroughfare, under the care, control, and management of the Council, or lands comprised in a private street, constructed and maintained to the satisfaction of the Council, or lands comprised in a private street of which the public has had uninterrupted use for a period of not less than ten years, as a public street and if the Council thinks fit, that the Governor shall declare the width of the carriageway and footpaths of the public street; and whereas the Councils mentioned in the schedule hereunder have requested that certain lands named and described in the said schedule, which have been reserved for streets within the said Councils, be declared public streets: Now, therefore, His Excellency the Governor by and with the advice and consent of the Executive Council, doth hereby declare the said lands to be a public streets, and such lands shall, from the date of this Order, be absolutely dedicated to the public as streets within the meaning of any law now or hereafter in force.

W. S. LONNIE, Clerk of the Council.

Schedule.

Shire of Canning.

L. & S. Corres. 1014/58 (R. 1826).

Road No. 13317. A strip of land of irregular width and being those portions of lots 887 and 888 of Canning Location 25 (Land Titles Office Plan 4386) as delineated and coloured blue on Land Titles Office Plan 7280. (Public Plan 1 D/20 S.E.)

City of Nedlands. L. & S. Corres. 7351/22 (R. 1830).

Road No. 13316—Betty Street (formerly Elizabeth Street). A strip of land one chain wide, widening at its termini, commencing on the northern alignment of Melvista Avenue at the south western corner of lot 13 of Melville sub-lot 109 and extending as surveyed and shown on Land Titles Office Plans 569 and 5386, to and along the western boundaries of the said lot and lots 12, 11, 10, 9, 8, 7, 6, 5 and 4 of the said Sub Lot 109 to the southern alignment of Princess Road at the northwestern corner of the lastmentioned lot. (Public Plan P250-4.)

Shire of Perth.

L. & S. Corres. 1772/60 (R. 1757).

Road No. 13311 (Pola Street). A strip of land one chain wide, commencing at the south corner of lot 5 of Swan Location V (L.T.O. Diagram 23893) and extending as surveyed and shown coloured brown on the said diagram and Land Titles Office Plan 7578, outside and along the southwestern boundaries of the said lot and lots 145, 144, 143, 142, 141 140 and 139 (said Plan 7578) and onward as shown on Land Titles Office Diagrams 25307, 26184 to and through Lot 8 (L.T.O. Diagram 26184) of said Swan Location V to the northwestern boundary of the lastmentioned lot. (Public Plan Morley No. 8A.)

Shire of Perth.

L. & S. Corres. 3405/61 (R. 1814).

Road No. 12788—Renmark Street (extension). A strip of land one chain wide, leaving the western terminus of the present road at the southeastern corner of lot 4 of Perthshire Location Au (L.T.O. Diagram 33887) and extending, as surveyed and shown coloured brown on the said Diagram and Diagrams 31088 and 31089, westward outside and along the southern boundaries of the said Lot 4 and Lots 5-8 inclusive (L.T.O. Diagram 33887) and onward to the prolongation northward of the western boundary of Lot 182 of Perthshire Location Au (L.T.O. Diagram 31089). (Public Plan P. 139-4.)

Forests Act, 1918-1954. ORDER IN COUNCIL.

Forests 485/60; L. & S. 4796/14, V.2.

WHEREAS by the Forests Act, 1918-1954, it is provided that the Governor may by an Order in Council revoke in whole or part the reservation of land as a Timber Reserve within the meaning and for the purpose of that Act: Now, therefore the Governor with the advice and consent of the Executive

Council doth hereby revoke the reservation of that portion of Timber Reserve No. 161/25 described in the Schedule hereto.

Schedule.

That portion as delineated and shown coloured dark brown on Lands and Surveys Diagram No. 71777 comprising an area of 1 acre 2 roods 14.8 perches. (Plan 439 B40 E2.)

W. S. LONNIE, Clerk of the Council.

Public Works Act, 1902-1966. Greenough River Drainage.

Construct and Provide the Public Work of Improving the Course of, and Constructing a Levee on the North Bank of Greenough River.

ORDER IN COUNCIL.

P.W.W.S. 125/67.

IN pursuance of the powers conferred in section 11 of the Public Works Act, 1902-1966, His Excellency the Governor acting by and with the advice and consent of the Executive Council doth hereby authorise the Hon. Minister for Works to undertake, construct and provide the Public Work of Improving the Course of and Constructing a Levee on the North Bank of the Greenough River on the land coloured blue on Plan P.W.D., W.A. 43930, which may be inspected at the office of the Minister for Works, Perth.

W. S. LONNIE, Clerk of the Council.

Land Drainage Act, 1925-1954. Preston Drainage District.

ORDER IN COUNCIL.

P.W.W.S. 660/47.

WHEREAS by section 12 of the Land Drainage Act, 1925-1954, the Governor may, at any time, by Order in Council, inter alia, excise any portion of a district, extend any district by the addition thereto of any land that has not theretofore formed part of a district and repeal, vary or amend any of the provisions of any previous order relating to any district: Now, therefore, His Excellency the Governor with the advice and the consent of the Executive Council doth hereby extend the boundaries of the Preston Drainage District as defined in the Schedules hereunder.

Schedules. Preston Drainage. Extension of Preston Drainage District. Schedule "A".

All that portion of land bounded by lines starting from a point on the Low Water Mark of the southern shore of Leschenault Inlet situate in prolongation northerly of the eastern side of King Road a point on the present boundary and extendand a point on the present boundary and extending southerly along that boundary to a point situate in prolongation northeasterly of the northwestern side of Hennessy Road (Road No. 163); thence southwesterly, northerly and again southwesterly to and along that side to the northeastern side of the Bunbury to Picton Junction Railway Reserve; thence generally northwesterly along that side to the southern side of Armitage Street; thence westerly to the southern side of Higgins Street; thence southwesterly along that side to the eastern side of Castle Street; thence northerly along that side and onwards to the northern side of Strickland Street; thence generally westerly along that side to the eastern side of Bourke Street; thence northerly along that side to the southern side of Rose Street; thence northwesterly to the intersection of the northern side of that road and the western side of Bourke Street of Popular than the western side of Bourke Street aforesaid; thence northerly along the lastmentioned side to the northern side of Stuart Street; thence westerly along that side to the eastern side of George Street; thence northerly along that side and onwards to the northern side of Ramsay Street; thence westerly along that side to the eastern side of Zoe Street; thence northwesterly along that side to the southeastern side of Cornwall Street; thence northeasterly along that side and onwards to the northeastern side of the Bunbury to Picton Junction Railway Reserve aforesaid; thence northwesterly along that side to the northern side of Stirling Street; thence easterly, southerly and again easterly along that side and onwards to the Low Water Mark of the southern shore of Leschenault Inlet aforesaid and thence generally easterly along that mark to the starting point as shown delineated and coloured green on Plan P.W.D., W.A 43519, Drawing 1, Sheet 1.

Schedule "B".

All that portion of land bounded by lines starting from a point on the right bank of the Preston River situate in prolongation easterly of the northern side of Rodsted Street (Road Number 1678) a point on the present boundary and extending generally southerly upwards along that bank to a point situate in prolongation easterly of the southern side of a Drain Reserve as shown on Land Titles Office Diagram 23148; thence generally westerly, northwesterly and southwesterly to and along that side and onwards to a point situate in prolongation southeasterly of the northeastern side of the Bunbury to Picton Junction Railway Reserve; thence northwesterly to and along that side to the southern boundary of Leschenault Location 26 a point on the present boundary and thence easterly, generally northeasterly and again easterly along that boundary to the starting point, as shown delineated and coloured green on Plan P.W.D., W.A. 43519, Drawing 1, Sheet 1.

W. S. LONNIE, Clerk of the Council.

Metropolitan Water Supply, Sewerage and Drainage Act, 1909-1965.

ORDER IN COUNCIL.

M.W.B. 581911/66.

WHEREAS by the Metropolitan Water Supply, Sewerage and Drainage Act, 1909-1965, it is provided that subject to the provisions of the Act, the Metropolitan Water Supply, Sewerage and Drainage Board shall, with the approval of the Governor, have power to construct, provide and extend Water Works, Sewerage Works and Metropolitan Main Drainage Works; and whereas the preliminary requirements of the said Act have been complied with, and plans, sections and estimates in respect of the works hereinafter mentioned have been submitted to and approved by the Governor in Council: Now, therefore, His Excellency the Governor, with the advice and consent of the Executive Council, does hereby empower the Metropolitan Water Supply, Sewerage and Drainage Board to undertake the construction of the following works under the said Act, namely:—

Metropolitan Water Supply.
Shire of Kalamunda.
Victoria Reservoir Pumping Station.

The construction of a pumping station and the installation of pumping equipment, complete with valves and all necessary apparatus and as shown in red on plan M.W.B. 9491.

This Order in Council shall take effect from the 14th day of April, 1967.

W. S. LONNIE, Clerk of the Executive Council.

Explosives and Dangerous Goods Act, 1961-1966.

ORDER IN COUNCIL.

WHEREAS it is enacted, inter alia, by section 14 of the Explosives and Dangerous Goods Act, 1961-1966, that the Governor may from time to time by Order in Council, classify explosives and declare any specified explosive to be an authorised explosive for the purposes of that Act and that the Governor shall not so classify or declare any explosive until he has defined the composition, quality and character of that explosive; but such definition in

respect of the explosive is not required to be published in the Order in Council classifying that explosive; and whereas it is further enacted that an Order in Council made under the said section may be cancelled or from time to time varied by a subsequent Order in Council; and whereas the Governor has defined the composition, quality and character of the explosive hereinafter mentioned and it is now expedient that the Order in Council made by the Governor on the 22nd day of July, 1964, and published in the Government Gazette on the 31st day of July, 1964, be varied accordingly: Now, therefore, His Excellency the Governor acting with the advice and consent of the Executive Council, and in exercise of the powers aforesaid, doth hereby vary the abovementioned Order in Council by adding thereto under the heading CLASS 3—NITRO COMPOUND, Division 2, the explosive, Procore Boosters (ZZ), and declare it to be an authorised explosive for the purposes of the said Act, with effect from and including the Government Gazette.

W. S. LONNIE, Clerk of the Council.

Premier's Department, Perth, 12th April, 1967.

IT is hereby notified for public information that His Excellency the Governor in Executive Council has been pleased to approve of the appointment of John Arthur Robottom of 8 Humbert Street, Woodlands, as a Justice of the Peace for the State of Western Australia.

W. S. LONNIE, Under Secretary, Premier's Department.

> Premier's Department, Perth, 13th April, 1967.

IT is hereby notified for public information that His Excellency the Governor has approved of the following temporary allocation of portfolios during the absence in the Eastern States of the Hon. R. J. O'Connor, M.L.A., from 19th April, 1967:—

The Honourable Charles Walter Michael Court, O.B.E., M.L.A., to be Acting Minister for Transport and Railways.

W. S. LONNIE, Under Secretary, Premier's Department.

AUDIT ACT, 1904. (Section 33.)

The Treasury, Perth, 5th April, 1967.

Tsy 93/62.

IT is hereby published for general information that Mr W. J. Matcham has been appointed as a Certifying Officer for the Department of Industrial Development as from 29th March, 1967, and Mr C. G. Adam's appointment has been cancelled from the same date

Tsy 2/61, Pt 1.

IT is hereby published for general information the appointment of the following as Certifying Officers for the State Government Insurance Office:—

From 6/4/67—Mr E. Baker vice Mr U. Paino. From 13/4/67—Mr J. Hubble to 21/4/67.

From 13/4/67—Mr F. Staples vice Mr J. Hamilton.

From 18/4/67—Mr K. O'Regan vice Mr F. Staples.

Tsy 293/55.

IT is hereby published for general information that the appointments of Messrs E. Lankester and J. P. D. Tuke as Certifying Officers and Mr J. N. Turner as an Authorising and Certifying Officer for the Western Australian Government Railways have been cancelled as from 23rd March, 1967,

Tsy 178/60.

IT is hereby published for general information that Mr B. Johnson has been appointed as a Certifying Officer for the Department of Public Works as from 10th March, 1967, and also that the appointment of Mr R. Hughes has been cancelled from the same date.

Tsy 94/66.

IT is hereby published for general information that Mr S. C. Campbell has been appointed as Certifying Officer for the Main Roads Department as from 16th January, 1967, and also that the appointment of Mr A. G. McGavin has been cancelled from the same date.

Tsy 2/61.

IT is hereby published for general information that Mr J. Hubble has been appointed as Certifying Officer for the State Government Insurance Office as from 16th March, 1967, to 12th April, 1967.

Tsy 203/60.

IT is hereby published for general information that Messrs P. E. M. Turner and A. J. Merton have been appointed as Certifying Officers for the Department of Native Welfare and also that the appointments of Messrs F. Scullin and J. W. Woods have been cancelled as from 3rd April, 1967.

K. J. TOWNSING, Under Treasurer.

STAMP ACT, 1921-1966. (Section 76A.)

The Treasury, Perth, 30th March, 1967.

Tsy 279/59.

NOTICE is hereby given under the provision of the above Act of the revocation of the following as an "Approved Vendor":—

Australian Blue Asbestos Pty. Ltd., Wittenoom Gorge, Western Australia.

K. J. TOWNSING, Under Treasurer.

LAND AGENTS ACT, 1921.

Application for Transfer of a License.

To the Court of Petty Sessions at Perth:
I, GERALD WILLIAM GILLETT, of 28 Williams Road, Dianella, hereby apply as nominee of Gilletts Agency Pty Ltd, for the license currently issued to Gerald William Gillett, on his own behalf trading as Gilletts Agency, to be transferred to me to carry on business as a Land Agent at 49 Saint George's Terrace, Perth.

Dated the 17th day of March, 1967.

G. M. GILLETT, Signature of Applicant (Transferee).

I, Gerald William Gillett, concur in this application.

G. M. GILLETT, Signature of Transferor.

Appointment of Hearing.

I hereby appoint the 9th day of May, 1967, at 2.15 o'clock in the afternoon as the time for the hearing of the foregoing application at the Court of Petty Sessions at Perth.

Dated the 22nd day of March, 1967.

R. LANGER, for Clerk of Petty Sessions.

Objection to the granting of the license may be served on the applicant and the Clerk of Petty Sessions at any time prior to seven days before the date appointed for the hearing.

Public Service Commissioner's Office, Perth, 12th April, 1967.

The following promotions have been approved:—C. B. Tilbury, Clerk, C-IV, School Buildings Section, Clerical Branch, Education Department, to be Clerk, C-II-1, Clerical Branch, Architectural Division, Public Works Department, as from the 20th January, 1967.

- R. B. Howell, Clerk Assistant, C-II-3, Revenue Section, Consumers' Ledgers Branch, to be Clerk-in-Charge, C-II-4, Fremantle Office, Accounting Division, Metropolitan Water Supply Board, as from 6th January, 1967.
- R. H. Bishop, Clerk, C-II-2, Records Section, Crown Law Department, to be Clerk, C-II-3, Salaries, Accounts Section, Department of Mines, as from 17th February, 1967.
- L. V. Fitzgerald, Clerk, C-II-1, Court of Petty Sessions, Perth, Court Offices Branch, Crown Law Department, to be Clerk, C-II-1, Public Service Arbitrator's Office, Premier's Department, as from 24th March, 1967.
- A. N. Chinnery, Architectural Draftsman, P-II-1/6, to be Senior Draftsman, P-II-7/8, Drawing Office, Architectural Division, Public Works Department, as from 10th March, 1967.
- F. M. Scott, Clerk, C-II-2, Enquiries and Correspondence Section, Clerical Branch, to be Clerk, C-II-3, Tenancy Section, Sales and Tenancy Branch, State Housing Commission, as from 7th October, 1966.
- W. R. Lethlean, Laboratory Assistant, G-X, to be Assayer, P-II-1/5, School of Mines, Kalgoorlie, Department of Mines, as from 14th April, 1967.
- R. E. Baker, Clerk, C-II-3, Clerical Branch, Fisheries and Fauna Department, to be Mining Registrar, C-II-4/5, Mount Magnet, Outstations Branch, Department of Mines, as from 10th March, 1967.
- F. J. O'Reilly, Clerk, C-II-2, Records Section, Clerical Branch, Police Department, to be Programmer, Grade 3, C-II-3/4, Programming Section, Data Processing Centre, Treasury Department, as from 10th March, 1967.
- R. L. Cornell, Clerk to Commissioner, C-II-3, Industrial Commission, Department of Labour, to be Research Officer, C-II-4, Industrial Branch, Department of Labour, as from 10th March, 1967.
- W. J. Matcham, Clerk, C-II-3, to be Investigations Officer, C-II-4, Industries Investigation and Accounts Branch, Department of Industrial Development, as from 24th March, 1967.
- E. C. Hicks, Clerk C-II-1, Fire and Marine Section, to be Clerk, C-II-2, Workers' Compensation Section, Claims and Clerical Branch, State Government Insurance Office, as from 10th March, 1967
- W. N. Groom, Senior Clerk (Legal), C-II-7, Solicitor General's Office, to be Clerk-in-Charge, C-II-10, Conveyancing Section, Solicitor General's Office, Crown Law Department, as from 10th March, 1967.
- G. D. Reid, Clerk, C-II-1, Applications and Enquiries Section, Revenue Branch, to be Clerk (Staff), C-II-2, Administrative Branch, Metropolitan Water Supply Board, as from 20th January, 1967.
- S. J. Lewis, Investigations Officer, C-II-5, Attached Pending Allocation, to be Regional Promotion Officer, C-II-6, Industries Promotion Section, Department of Industrial Development, as from 30th December, 1966.
- H. K. Mackay, Clerk, C-II-1, Local Court, Perth, to be Clerk Assistant, C-II-1/2, Midland, Court Offices Branch, Crown Law Department, as from 6th January, 1967.
- K. J. Gibson, Trust Officer, Grade 4, C-II-1, to be Trust Officer, Grade 3, C-II-2, Trust Section, Public Trust Office, Crown Law Department, as from 10th March, 1967.
- P. Fellowes, Auditor and Inspector, Grade 3, C-II-3/4, to be Auditor and Inspector, Grade 2, C-II-4/5, Inspection Section, Local Government Department, as from 16th December, 1966.

The following resignations have been accepted:— Name; Department; Date.

N. R. Garratt; Agriculture; 31/3/67.
J. C. Clune; Crown Law; 24/2/67.
A. Puccio; Metropolitan Water Supply Board; 21/4/67.

W. D. Vose; Crown Law; 3/3/67.
S. L. Coles; Education; 16/3/67.
I. D. Bewsher; Metropolitan Water Supply Board; 23/3/67.

R. J. Meadows; Agriculture; 2/3/67. R. W. Liddell; Agriculture; 15/2/67. B. Hegney; Education; 2/3/67. I. Nesina; Agriculture; 10/3/67.

I. Nesina; Agriculture; 10/3/67.
V. J. Wilson; Agriculture; 3/3/67.
J. Hill; State Housing Commission; 31/3/67.
H. J. Froyland; Agriculture; 6/4/67.
R. M. Preshaw; Public Works; 10/2/67.
J. M. McGrath; Public Works; 15/2/67.
D. N. Palmer; Chief Secretary's; 7/4/67.
A. R. Ward; Public Works; 6/2/67.
B. J. Vose; Forests; 31/3/67.
C. E. Meyer; Police; 28/2/67.
F. P. Burns; Crown Law; 10/2/67.
P. Thorpe; Premier's; 17/3/67.
R. K. Palmer; Lands and Surveys; 23/3/67.
R. J. Hadaway; Lands and Surveys; 31/3/67.

N. Worthington; Crown Law; 17/3/67. N. Worthington; Crown Law; 17/3/67. J. S. Mathieson; Public Works; 24/2/67. D. Blake; Public Health; 23/3/67.

The following retirements have been approved:-Name; Department; Date.

M. T. Conroy; Crown Law; 31/3/67.

H. B. Thomson; Public Works; 6/4/67.

A. E. Maskell; Crown Law; 22/3/67.

G. Clift; Labour; 9/5/67.

The following offices have been created:-

Item 09 0645, Clerk Typist (Rehabilitation), C-V, Clerical Section, Mental Health Services, Public Health Department.

Item 14 0033, Training Officer, C-II-5, Administrative Branch, Education Department.

Item 32 1420, Clerk (Medina), C-IV, Country Administrative—General Branch, Offices. Housing Commission.

Item 32 1410, Clerk (Bunbury), C-IV, Country ffices, Administrative—General Branch, State Housing Commission.

Item 32 1415, Clerk (Geraldton), C-IV, Country Offices, Administrative—General Branch, State Housing Commission.

Item 12 0895, Typist, C-V, Records Section, Public Trust Office, Crown Law Department.

Item 14 0035 Clerk (Internal Audit), C-II-2, Administrative Branch, Education Department.

Item 01 6705, Adviser, Grade 3, P-II-3/8, Soil Conservation Service, Soils Division, Department of Agriculture.

The following appointments have been confirmed:-

Name; Position; Department; Date.

Earl, Kathleen Leslie; Typist, C-V, Correspondence and Staff Branch; Agriculture; 24/6/66.

Greep, Dianne Lesley; Typist, C-V, Correspondence and Staff Branch; Agriculture; 15/6/65.

Rowe, Elizabeth Ann; Laboratory Assistant, G-VIII, Plant Research Division; Agriculture; 1/3/66.

Dean, Kenneth Richard; Weed Control Officer, G-II-1, Seed Certification and Weed Con-

trol Branch; Agriculture; 11/10/65. Doney, Graeme Thomas; Field Assistant, G-VI, Wheat and Sheep Division, Salmon Gums;

Agriculture; 16/5/66.
Mitchell, Franklin Leonard; Clerk, C-IV; Audit; 20/8/66.

Brown, Ruth Shirley; Telephonist, G-IX, Clerical Division; Chief Secretary's 8/8/66. Budd, Cathryn Claire; Typist, C-V, Correspondence and Staff Branch; Crown Law;

20/9/66.

Picknoll, Robert John; Draftsman, P-II-1/5, Land Titles Office; Crown Law; 15/3/66.

Smith, Yvonne Lillian; Assistant, G-IX, Land Titles Office; Crown Law; 2/11/65.

Lamb, Albert; Supervisor of Licensed Premises, G-II-4, Licensing Court; Crown Law; 22/8/66.

O'Neill, Bryan Arthur; Probation and Parole Officer, P-II-2/6, Probation and Parole Office; Crown Law; 22/2/66.

Redding, Peter James Robert; Probation and Patrole Officer, P-II-2/8, Probation and Parole Office; Crown Law; 8/8/66.

Arnold, Gregory Lawrence; Clerk, C-IV, Accounts Branch; Education; 9/9/66.

Davis, Diana Michele; Assistant, G-IX, Commonwealth Activities Section; Education;

Tuia, Mary; Assistant, G-IX, Commonwealth Activities Section; Education; 30/12/65. Edmett, Terence Allen; Laboratory Technician, Grade 3, G-II-1/2, Perth Technical College, Technical Education Division; Education: 5/5/66 cation; 5/5/66.

Marzo, Diana Noemi; Assistant, G-IX, Perth Technical College, Technical Education Division; Education; 12/7/65.
Garman, Robert John; Clerk, C-IV, Records Branch; Education; 23/8/66.

Briso, Chling, Charmaine, Murick, Assistant

Price-Catling, Charmaine Muriel; Assistant, G-IX, Records Branch; Education; 1/6/66. Assistant, Willshire, Dalys June; Assistant, G-IX, Records

Willshire, Dalys June; Assistant, G-IX, Records Branch; Education; 3/3/66.
Hudson, Glenys Joan; Assistant, G-IX, Technical Extension Service, Technical Education Division; Education; 30/9/66.
Jolob, Marija; Assistant, G-IX, Clerical Branch; Fisheries and Fauna; 8/9/66.
Simnett, Joseph Kenneth; Mate, Research Vessel, G-II-2, Research Branch; Fisheries and Fauna; 20/12/65.
Whitfield, Margaret Jean; Accounting Machinist, C-V, Accounts Branch; Forests; 31/8/65.

31/8/65.

Barry, Elaine June; Typist, C-V, Clerical Branch; Industrial Development; 5/8/66. Jones, Raymond John; Warden, G-II-2/3, Bush

Fires Board; Lands and Surveys; 2/8/66. Hartree, John Bradshaw; Clerk, C-IV, Immigration; Lands and Surveys; 7/7/66.

Bonner, William Ernest; Drafting Assistant, G-XI, Drawing Office, Survey Drafting Section; Metropolitan Water Supply Board; 1/9/65

Mooney, Royston John; General Assistant, G-VII-1, Drawing Office; Metropolitan Water Supply Board; 1/7/66.

Tucker, Clifford Charles Leslie; Drafting Assistant (Elec.), G-XI, Drawing Office; Metropolitan Water Supply Board; 24/7/66.

Olds, Harold Leslie; Engineer, Grade 3, P-II-3/8, Construction Branch, Engineering Division; Metropolitan Water Supply Board; 29/8/66.

Fawcett, Sheila Macdonald; Library Assistant, C-III-1/2, Geological Survey Branch; Mines: 9/5/66.

Irene; Assistant, G-IX, Mines and Machinery Hammersley, Joan Inspection of Branch; Mines; 6/8/66. Knott, Roderick Donald; District Officer,

G-II-1/3, Field Division; Native Welfare; 21/3/66.

Worsley, Peter Thomas; District Officer, G-II-1/3, Field Division; Native Welfare; 20/6/66.

Burnett, Maureen Anne; Typist, C-V, Traffic

Branch; Police; 8/6/66. Letch, Jack; Tourist Officer, C-IV, Adelaide Branch, Tourist Development Authority;

Branch, Tourist Development Authority; Premier's; 25/7/66.

Halbedl, Alois Karl; Tourist Officer, C-IV, Melbourne Branch, Tourist Development Authority; Premier's 21/3/66.

Harwood, Kenneth William; Tourist Officer, C-IV, Tourist Bureau; Premier's 3/6/66.

Thorpe, Peter George; Tourist Officer, C-IV, Tourist Bureau; Premier's; 30/8/66.

Doria, Catena; Clerk-Typist, C-V, Epidemiology and Special Services; Public Health; 15/5/65.

15/5/65.

Gordon, Margaret; Laboratory Technologist, PII-1/5(F), Public Health Laboratories; Public Health; 26/4/66.

Freeman, Helen Mary; Assistant, G-IX, Accounting Division; Public Works; 4/7/66.
Gould, Lynette Anne; Accounting Machinist, C-V, Accounting Division; Public Works; 6/12/65.

6/12/65.

Pymont, Irene Joan; Assistant, G-IX, Architectural Division; Public Works; 2/8/66.

Green Kenneth George; Supervisor, G-II-4, Construction Major Hydraulic Undertakings Branch; Public Works; 1/2/66.

Moffiin, Owen Walter; Plant Inspector, G-II-4, Mechanical and Plant Engineer's Branch, Engineering Division; Public Works; 9/5/66.

Regan, Vincent Thomas; Electrical Supervisor (Kununurra), G-II-4, Mechanical and Plant Engineer's Branch, Engineering Division; Public Works; 12/8/66.

Gravenall, Valerie Jean; Assistant, G-IX, Accounting Machinists' Section; State Government Insurance Office; 30/7/66.

Waddell, Betty; Accounting Machinist, C-V, Accounting Machinists' Section; State Government Insurance Office; 9/8/66.

Brown, Lesley Jean; Assistant, G-IX, Motor Vehicle Policy Section; State Government

Vehicle Policy Section; State Government

Insurance Office; 8/9/66.
Locke, Robert Thomas; Clerk, C-IV, Records Branch; State Government Insurance Office; 1/6/66.

O'Brien, Pamela Joan; Assistant, G-IX, Records Branch; State Government Insurance Office; 13/7/66.

Schorer, Gerald Roy; Clerk, C-IV, Statistical and Machine Tabulation Branch; State

and Macnine Tabulation Branch; State Government Insurance Office; 28/5/66.
Gibbs, Norman Ross; Clerk, C-IV, Correspondence and Staff Branch; State Housing Commission; 11/8/66.
Barrington, Lillian Grace; Assistant, G-IX, Records Branch; State Housing Commission; 4/7/66

sion; 4/7/66.

Heaton, Robert David; Clerk, C-IV, Records Branch; State Housing Commission; Branch; 4/7/66.

Arnold, Gregory Bennett; Clerk, C-IV, Accounts Branch; Treasury; 15/5/66.

Alford, Lynette Patricia; Clerk-Typist, C-V, Government Printing Office; Treasury, 21/2/66.

Cockcroft, Pamela Ruth; Assistant, G-IX, Gov-Printing Office; Treasury; ernment 21/5/66.

Williams, Lynette Cowling; Typist, C-V, Government Printing Office; Treasury; 21/5/66.

Peter, Robert Graham; Principal, P-E-3, Teachers' College, Graylands, Professional Branch; Education; 18/5/66.

The classification of the following office has been amended:-

Item 28 0400 occupied by N. R. Greaves, Training Branch, Public Service Commissioner's Office, amended from C-II-1 to C-II-1/2, with effect from 1st April, 1967.

> J. B. CROOKS, Deputy Public Service Commissioner.

VACANCIES IN THE PUBLIC SERVICE

Department	Position	Class	Gross Salary	Date Returnabl
D 11: G . G				1967
Public Service Commissioner's Office	Clerk, Personnel and Clerical Branch (Item 28/0520)	C–II–2	\$3,335-\$3,465	21st April
Agriculture	Chief Veterinary Pathologist, Animal Health Laboratory, Animal Division (Item 01/2450) (a) (m)	P-S-I	\$8,820	do.
Metropolitan Water Supply Board	Senior Engineering Draftsman, Water Supply Design and Reticulation Section, Drawing Office, Engineering Division (Item 22/7335)	P-II-7/8	\$4,563-\$5,083	do.
Mines	Chemist and Research Officer, Grade 1, Foods, Drugs and Toxicological Division, Government Chemical Laboratories (Item 23/3440)	P-I-1/3	\$6,193-\$6,743	do.
Crown Law	Trust Officer, Grade 4, Public Trust Office (Item 12/0300)	C-II-1	\$3,075-\$3,205	do.
Do	Trust Officer, Grade 4, Public Trust Office (Item 12/0317)	C-II-1	\$3,075-\$3,205	do.
Do	Clerk, Court of Petty Sessions, Perth, Court Offices Branch (Item 11/3120)	C-II-1	\$3,075-\$3,205	do.
Do	Clerk, Records Branch (Item 11/0400)	C-II-2	\$3,335-\$3,465	do.
Police	Clerk, Records Section, Clerical Branch (Item 25/0550)	C-II-2	\$3,335-\$3,465	do.
State Government Insurance Office	Clerk, Payments Section, Accounts and Policies Branch (Item 31/1740)	C-II-2	\$3,335–\$3,465	do.
Metropolitan Water Supply Board	Recovery Clerk, Recovery Section, Accounting Division (Item 22/3120)	C–II–1	\$3,075-\$3,205	do.
Labour	Clerk, Weights and Measures Branch (Item 19/0430)	C-II-1	\$3,075–\$3,205	do.
State Housing Commission	Estimator, Architectural Division (Item 32/5645) (a) (n)	G-II-3	\$3,605-\$3,745	do.
Do. do. do.	Clerk, Lands and Securities Branch (Item 32/2330)	C-II-1/2	\$3,075-\$3,465	do.
Industrial Development	Assistant Research Officer, Economic Research Section (Item 18/0495) (y)	C-II-1/2	\$3,075-\$3,465	do.
Public Works	Clerk (Internal Audit), Kalgoorlie Water Supply, District Offices Branch, Account- ing Division (Item 29/1950)	C-II-2	\$3,335–\$3,465	do.
Do	Electrical Supervisor, Architectural Division (Item 29/8700) (a) (o)	G-II-4	\$3,885-\$4,025	do.
Do. (2 positions)	Structural Engineering Draftsman, Architectural Division (Items 29/7112 and 29/7122) (a) (p)	P-II-1/6	\$3,061-\$4,433	do.
Agriculture	Field Technician (a) (r) or	G-II-1/2	\$3,075-\$3,465	do.
	Field Assistant, Soils Division (Item 01/7025) (a) (s)	G-VI	\$1,005 (15 years)- \$2,945	

VACANCIES IN THE PUBLIC SERVICE—continued

Depa	rtme	nt	CONT.	Position	Class	Gross Salary	Date Returnable
Agriculture				Field Technician (a) (r)	G-II-1/2	\$3,075-\$3,465	1967 21st April
				or	,		
				Field Assistant, Kununurra, Kimberley Research Station (Item 01/8985) (a) (t)	G-VI	\$1,437 (17 years)- \$2,945	
Do	••		••••	Field Assistant, Katanning District Office, Wheat and Sheep Division (Item 01/	G-VI	\$1,991 (19 years)- \$2,945	đo.
Do				5705) (a) (t) Research Officer, Grade 2, Plant Research	P-II-9/11	\$5,223-\$5,923	do.
			****	Division (Item 01/7360) (a) (u)	F-11-9/11	\$9,22 3 -\$5,925	ao.
Public Works	3	****	•	Plumbing Inspector, Country Towns Sewerage Branch (a) (w)	G-II-4	\$3,885-\$4,025	do.
Agriculture	••	••••		Clerk-Typist, Kimberley Research Station	CV	\$1,431 (18 years)-	do.
Do			.	(Item $01/9232$) (a) (d) (e) Liaison Officer, Information Section (Item $01/0382$) (a) (c)	P-II-9/11	\$2,177 \$5,223–\$5,923	28th April
Do		••••		Senior Poultry Pathologist, Animal Health Laboratory, Animal Division (Item 01/	P-I-6	\$7,643	do.
Education		****		2495) (a) (f) Training Officer, Administrative Branch (Item 14/0033) (b)	C-II-5	\$4,175-\$4,325	do.
Medical		••••		Clerk Assistant, Finance Section, Clerical Branch (Item 07/0550) (q)	C-II-4	\$3,885-\$4,025	do.
Public Works	3	••••	••••	Cashier, Kalgoorlie Water Supply, District Offices (Item 29/1955)	C-II-1	\$3,075-\$3,205	do.
Do.				District Officer, Port Hedland, Country Water Supply Branch (Item 29/3518) (h)	G-II-4	\$3,885-\$4,025	do.
Chief Secreta	ry's	•…•	•…	Supervisor of Industries, Prisons Department (Item 05/0015) (a) (i)	G-II-4/5	\$3,885-\$4,325	do.
Public Works	s	****	•	General Assistant, Mechanical and Plant Engineer's Branch (Item 29/3940) (a) (j)	G-VII-1/3	\$2,341-\$2,945	do.
Agriculture	•••		••••	Field Assistant, Badgingarra, Research Stations Branch, Wheat and Sheep Divi- sion (Item 01/6425) (a) (k)	G-VI	\$1,991 (19 years)- \$2,945	do.
Agriculture (2 pos	itions)	Library Assistant, Library (Items 01/0210 and 0220) (a) (l)	C-V	\$1,256 (17 years)- \$2,177	do.
Fisheries and (3 posi				Assistant Inspector, Inspection Branch (Items 16/0900, 0910 and 0880) (a) (q)	G-VII-1/2	\$2,199 (20 years)- \$2,765	do.

(a) Applications also called outside the Service under section 24.
(b) The possession of a Diploma in Public Administration, or approved equivalent, will be regarded as an important factor when judging efficiency under section 34 of the Public Service Act.
(c) Degree in Agricultural Science or equivalent. Experience in technical writing and production of publications and

an interest in the communication of technical information.

(d) Junior Certificate in five subjects, including English, Typewriting, Bookkeeping or Shorthand.

(e) Plus district allowance of \$250.

(f) Basic University degree in Veterinary Science registrable in Western Australia. Higher degree in the field of avian disease or very considerable experience with disease investigations in the poultry industry essential.

(g) The possession of an academic qualification acceptable for membership of the Australian Society of Accountants, or convenience to the field of accountants, or convenience to the field of accountants.

equivalent Institution, will be regarded as an important factor when judging efficiency under section 34 of the Public Service Act.

(h) Partly furnished departmental house available for rental.

(a) Partiy furnished departmental nouse available for remail.

(i) Prison service will be taken into consideration in assessing the claims of applicants.

(j) Good general experience of motor vehicle and/or construction, plant spare parts supply and purchasing.

(k) Junior Certificate with English and Maths A essential, Science subjects desirable. Preference for Leaving Certificate. (l) Leaving Certificate with matriculation. Library qualifications desirable but not essential. Applicants must be

(l) Leaving Certificate with matriculation. Library qualifications desirable but not essential. Applicants must be prepared to study at Perth Technical College for professional qualification. Ability to type desirable (m) Basic Veterinary qualification registrable in Australia. Considerable graduate training required in Veterinary Pathology in the broadest sense including Parasitology, Biochemistry, Microbiology and Serology. Written proof of ability in research highly desirable. Experience in the administration of a laboratory highly desirable. Consideration will be given to a person of lesser qualification who would, however, be able to perform the duties of a Senior Veterinary Pathologist with a view to qualifying after one or two years for Chief Veterinary Pathologist.

(n) Sound knowledge of Building Construction. Capable of taking out quantities and estimating costs.

(o) Must possess an "A" or "B" Grade Electrical Worker's Licence issued by the State Electricity Commission of Western Australia, and a current Driver's Licence.

(p) Certificate in Structural Drafting, Perth Technical College, or equivalent, plus at least four years' practical drawing office experience.

office experience.

(q) Junior Certificate, good physique, not more than thirty years of age, with experience of fish and fisheries.

(r) Diploma of recognised agricultural college or approved equivalent. Considerable experience essential.

(s) Junior Certificate, including English and Mathematics A, essential, with Science subjects desirable. Preference for Leaving Certificate or Diploma of recognised agricultural college. Allowance paid for Diploma.

(t) Junior Certificate, including English and Mathematics A, essential, with Science subjects desirable. Preference for Leaving Certificate or Diploma of recognised agricultural college. Allowance paid for a Diploma. Promotion to Field Technician dependent on academic qualifications and satisfactory service.

(a) University degree in Agriculture with extensive most graduate expensions in Plant Nutrition. Proference for applications.

(w) University degree in Agriculture with extensive post-graduate experience in Plant Nutrition. Preference for applicant with higher degree obtained for work in this field.

(w) Certificate of Water and Sanitary Plumbing and Drainage, issued by the Plumbers' Examination Board. Full licence as a Water and Sanitary Plumber issued by the Hon. Minister for either the Country Towns Sewerage, Public Works Department or Metropolitan Water Supply, Sewerage and Drainage Board. Ability to read plans, prepare sewerage house connection diagrams and estimates of work desired.

(y) Progress towards University degree in Economics, Commerce or Arts (Economics) will be regarded as an important

factor in judging efficiency under section 34 of the Public Service Act.

Applications are called under section 34 of the Public Service Act, 1904-1966, and are to be addressed to the Public Service Commissioner and should be made on the prescribed form, obtainable from the offices of the various Permanent Heads of Departments.

WESTERN AUSTRALIAN INSTITUTE OF TECHNOLOGY.

APPLICATIONS are invited for the following new positions:—

	Salary Range
	\$
Administrative Secretary	 5,905-6,415
Accountant	 5,235-5,735
Chief Clerk	 4,175-4,625
Accounts and Budget Clerk	 3,885-4,325
Clerk of Examinations	 3,885-4,025
Staff Clerk	 3,605-4,025
Supplies Clerk	 3,605-4,025
Clerks to Assistant Directors	 3,075-3,205

Salary on appointment will be within the ranges quoted according to experience and qualifications.

Conditions of service will be similar to those of the State Public Service and this will also apply to female rates for any of the above positions.

Further details of the nature of the positions together with forms of application are available from:—

The Chairman,
Interim Council,
Western Australian Institute of Technology,
C/o Perth Technical College,
St George's Terrace,
PERTH.

with whom applications will close on 28th April, 1967.

Successful applicants from the State Public Service will be required to resign because the Western Australian Institute of Technology is an autonomous organisation.

Crown Law Department, Perth, 12th April, 1967.

C.L.D. 481/66.

THE Hon. Minister for Justice has appointed the following persons as Commissioners for Declarations under the Declarations and Attestations Act, 1913-1962:—

Herbert Ian Anson—Pemberton.
Ernest William Digby—Ashfield.
William Tannahill Fleming—Bicton.
Kenneth James Gordon—Nollamara.
Raymond Haythornthwaite—Applecross.
Colin Reginald Heath—South Perth.
Thomas Hodgson—Nedlands.
John Eric George Lewis—Ardross.
Thomas William North—Shenton Park.
Clifford Raymond Rowe—Hilton Park.
Michael James Ryan—Morley.
Thomas Samuel Stone—Como.
Francis Hampton Thomas—South Perth.
Kenneth Dudley Tucker—Victoria Park.
William Ronald Winchester—Wagin.
Raymond Bramwell Winterburn—Nollamara.

R. C. GREEN, Under Secretary for Law.

LICENSING ACT, 1911 (AS AMENDED).

Application for a Gallon License,

To the Licensing Court for the Wellington District in Western Australia:

I, PERCIVAL GEORGE SLATER, now residing at the corner of Australind and Ennis Roads, Eaton do hereby give notice that it is my intention to apply at the next quarterly sitting of the Licensing Court for the said District for a Gallon License, for the shop premises which I now occupy situated at the corner of Australind and Ennis Roads, Eaton, which said premises are not now licensed.

Dated the 3rd day of April, 1967.

P. G. SLATER, Signature of Applicant.

(Lavan & Walsh, Solicitors, 12 Howard Street, Perth.)

ELECTORAL ACT, 1907-1964.

Electoral Department, Perth, 10th April, 1967.

THE Hon. Minister for Justice, pursuant to section 7 of the Electoral Act, 1907-1964, and the authority delegated to him by the Governor thereunder, has approved of the appointment of James Tomlinson as substitute to discharge the duties of Electoral Registrar for the Darling Range, Mount Hawthorn, Mount Lawley, Perth and Swan Electoral Districts, during the absence of Mr J. E. Dermer on annual leave as from the 10th April, 1967, to the 1st May, 1967, inclusive.

S. E. WHEELER, Chief Electoral Officer.

Chief Secretary's Department, Perth, 5th April, 1967.

C.S.D. 116.

HIS Excellency the Governor in Executive Council appointed Dr W. B. C. Gray, Physician Superintendent, Havelock Clinic as Acting Director of Mental Health Services for the period 7th April to 16th April, 1967, both dates inclusive.

J. DEVEREUX, Under Secretary.

Chief Secretary's Department, Perth, 5th April, 1967.

C.S.D. 34.

HIS Excellency the Governor in Executive Council appointed Prison Officer Alexander Grant Black, of the Prisons Department as Principal Officer, subject to six months probation as from the 21st March, 1967.

J. DEVEREUX, Under Secretary.

Chief Secretary's Department, Perth, 5th April, 1967.

C.S.D. 238.

HIS Excellency the Governor in Executive Council appointed Prison Officer Robert McLellan of the Prisons Department as Principal Officer, subject to six months probation as from the 21st March, 1967.

J. DEVEREUX, Under Secretary.

Chief Secretary's Department, Perth, 5th April, 1967.

C.S.D. 695.

HIS Excellency the Governor in Executive Council approved of three months long service leave due under the regulations, being granted to Prison Officer J. Loot, Prisons Department.

J. DEVEREUX, Under Secretary.

Chief Secretary's Department, Perth, 5th April, 1967.

C.S.D. 306.

HIS Excellency the Governor in Executive Council approved of three months long service leave due under the regulations, being granted to Prison Officer S. D. Sinclair, Prisons Department.

J. DEVEREUX, Under Secretary.

Chief Secretary's Department, Perth, 5th April, 1967.

C.S.D. 338.

HIS Excellency the Governor in Executive Council approved of three months long service leave due under the Regulations, being granted to Prison Officer J. W. Milliken, Prisons Department.

J. DEVEREUX, Under Secretary.

HEALTH ACT, 1911-1966.

Department of Public Health, Perth, 10th April, 1967.

P.H.D. 1746/62.

THE appointment of Mr V. E. Underwood as Health Inspector to the Shire of Gosnells during the absence on recreation leave of Mr A. F. Marsh is hereby approved for the period 22nd May to 16th June, 1967, inclusive.

W. S. DAVIDSON, Commissioner of Public Health.

HOSPITALS ACT, 1927-1955.

Medical Department, Perth, 5th April, 1967.

M. 5420/57.

HIS Excellency the Governor in Executive Council has been pleased to appoint under the provisions of the Hospitals Act, 1927-1955, Messrs A. Ward and M. Charlesworth to be members of the Mt Magnet Hospital Board for the period ending 31st July, 1967, vice Mr H. R. Schultz and Mrs F. W. Moses, resigned.

J. DEVEREUX, Under Secretary.

FISHERIES ACT, 1905-1966.

Department of Fisheries and Fauna, Perth, 7th April, 1967.

F.D. 151/53.

THE Minister for Fisheries and Fauna pursuant to the powers conferred by Section 10 of the Fisheries Act, 1905-1966, doth hereby prohibit all persons from taking any fish whatsoever by means of fishing nets in that portion of Western Australian waters specified in the schedule hereto, from the date of publication of this notice in the Government Gazette.

G. C. MacKINNON, Minister for Fisheries and Fauna.

Schedule.

All that portion of Geographe Bay west of a line joining the easternmost extremity of Point Dalling and the easternmost extremity of Point Daking. (Public Plan 413A/40.)

FISHERIES ACT, 1905-1966.

Department of Fisheries and Fauna, Perth, 7th April, 1967.

F.D. 68/33.

THE Minister for Fisheries and Fauna pursuant to the powers conferred by section 10 of the Fisheries Act, 1905-1966, doth hereby prohibit all persons from taking any fish whatsoever by means of fishing nets in that portion of Western Australian waters specified in the schedule hereto, from the date of publication of this notice in the Government Gazette.

G. C. MacKINNON, Minister for Fisheries and Fauna.

Schedule.

All those portions of Warnbro Sound, the Indian Ocean and Shoalwater Bay bounded by lines starting from a point on the high water mark of Warnbro Sound situate in prolongation southerly of the eastern side of June Road, and extending southerly along that prolongation to a line parallel to and half a mile from the high water mark of Warnbro Sound aforesaid; thence generally westerly along that line to its intersection with a line parallel to and one mile from the high water mark of Penguin Island; thence generally southerly, generally westerly, generally northerly and generally easterly along that line to a point situate south from Cape Peron; thence north to that Cape, and thence generally southeasterly along the high water mark of Shoalwater Bay and Warnbro Sound aforesaid to the starting point.

RESERVE.

Department of Lands and Surveys, Perth, 14th April, 1967.

HIS Excellency the Governor in Executive Council has been pleased to set apart as a Reserve the land described in the Schedule below for the purpose therein set forth, for a period of twenty (20) years and no longer.

Corres. 2702/37.

COLLIE.—No. 28531 (Landing Ground), Lot No. 2029 about 33 acres). (Plan Collie Regional.)

C. R. GIBSON, Under Secretary for Lands.

RESERVES.

Department of Lands and Surveys, Perth, 14th April, 1967.

HIS Excellency the Governor in Executive Council has been pleased to set apart as a Reserve the land described in the Schedule below for the purpose therein set forth.

Corres. 983/66.

CANNING.—No. 28514 (Ejector Station Site), Location No. 2026 (10.4 perches). (Diagram 71463; Plan F28-4.)

Corres. 1540/65.

COCKBURN SOUND.—No. 28472 (Administrative and Civic Centre), Location No. 2034 (1 acre 0 roods 34.9 perches). (Original Plan 10010, Plan Mandurah Townsite.)

Corres. 1731/51.

ESPERANCE.—No. 28517 (Use and Requirements of the Shire of Esperance), Lots Nos. 483-488 inclusive (1 acre 30.9 perches). Diagram 71352, Plan E94-4.)

Corres. 1618/63.

GERALTON.—No. 28510 (Drainage), Lot No. 2341 (1 rood 11.7 perches), Original Plan 10157; Plan Geraldton, Sheet 2.)

Corres. 2025/65.

GREENMOUNT.—No. 28530 (Schoolsite), Lot No. 509 (8 acres 2 roods 32 perches). (Diagram 71720. Plan Greenmount Suburban.)

Corres, 535/67.

JERDACUTTUP.—No. 28523 (Government Requirements), Lot No. 16 (2 acres 2 roods 7 perches), (Plan Jerdacuttup Townsite.)

Corres. 534/67.

JERDACUTTUP.—No. 28524 (Recreation), Lot No. 1 (65 acres 1 rood 3 perches). (Plan Jerdacuttup Townsite.)

Corres. 650/64.

JERRAMUNGUP.—No. 28505 (Water Supply Purposes), Lots Nos. 159 and 161 (about 75 acres 2 roods 18 perches). (Plan Jerramungup Townsite.)

Corres. 2105/66.

KWINANA.—No. 28511 (Kindergarten Site), Lot No. C.133 (1 rood 30.4 perches). (Plan F250-4.)

Corres. 72/66

LAKE GRACE.—No. 28515 (Government Requirements (main Roads Department)), Lot No. 251 (2 roods 16.2 perches). (Diagram 71784, Plan Lake Grace Townsite.)

Corres. 662/67.

LAKE GRACE.—No. 28516 (Workshop and Repair Depot Lake Grace Shire Council), Lot No. 252 (1 acre 1 rood 39.4 perches). (Diagram 71784, Plan Lake Grace Townsite.)

Corres. 1664/60, V.2.

LUMAN.—No. 28538 (Regeneration of eroded areas in the Ord River Dam Catchment Area), Location No. 10 (2,161,335 acres). (Plan Dixon Range, Gordon Downs.)

Corres. 1158/65.

MULLEWA.—No. 28520 (Fire Station Site), Lot No. 196 (37.6 perches). (Diagram 71337, Plan Mullewa Townsite.)

Corres. 3936/62.

PITHARA.—No. 28521 (Railway Purposes), Lot No. 105 (3 roods 31.4 perches). (Plan Pithara Townsite.)

Corres. 2005/59.

PLANTAGENET.—No. 28509 (Government Requirements), Location No. 4227 (160 acres). (Plan 452D/40 C.3.)

Corres. 1381/15.

SCADDAN.—No. 28513 (Agricultural Hallsite), Lot No. 33 (1 rood). (Plan Scaddan Townsite.)

Corres. 2675/66.

VICTORIA.—No. 28528 (Gravel), Location No. 5896 (8 acres). (Plan 161/80 B.4.)

Corres. 2648/33

WELLINGTON.—No. 28522 (Gravel, Sanitation Site and Rubbish Depot), Location No. 4559 (34 acres 3 roods 1 perch). (Plan 410C40 E.4.)

Corres. 152/67.

YALGOO.—No. 28450 (Use and Requirements of the Shire of Yalgoo), Lots Nos. 30 and 31 (2 roods). (Plan Yalgoo Townsite.)

C. R. GIBSON, Under Secretary for Lands.

AMENDMENTS OF RESERVES. Department of Lands and Surveys, Perth, 14th April, 1967.

HIS Excellency the Governor in Executive Council has been pleased to approve, under section 37 of the Land Act, 1933-1965, as follows:—

Corres. 987/05.—Of the amendment of the boundaries of Reserve No. 2091 to comprise Wagin Agricultural Area Lot 120 in lieu of lot 80.

Corres. 5850/96.—Of the amendment of the boundaries of Reserve No. 3553 (at Yalgoo) "Church Site (Wesleyan)" to comprise Yalgoo Lots 45 and 46 in lieu of lots 30 and 31, its area being unaltered. (Plan Yalgoo Townsite.)

Corres. 13508/01.—Of the amendment of the boundaries of Reserve No. 9243 (Sussex Location 1376) "Camping" to include Sussex Location 1296 and of its area being increased to 444 acres 3 roods 5 perches, accordingly. (Plan 441/80 DE1.)

Corres. 7062/04.—Of the amendment of the boundaries of Reserve No. 9633 (Cockburn Sound Location 2047) "Recreation" to comprise the area as surveyed and shown on Original Plan 10010 and of its area being increased to 17 acres, accordingly. (Plan Mandurah Townsite.)

Corres. 12319/11.—Of the amendment of the boundaries of Reserve No. 13877 (Mullewa Lots 83 and 87) "Police" to exclude the portion now designated as Mullewa Lot 196 and of its area being reduced to 3 acres 0 roods 19 perches accordingly. (Plan Mullewa Townsite.)

Corres. 1536/25.—Of the amendment of the boundaries of Reserve No. 19597 (at Wandering) "Road Board Office Site" to comprise the area now designated as Wandering Lot 48 and of its area being increased to 1 acre 1 rood 4 perches, accordingly. (Plan Wandering Townsite.)

Corres. 2209/58.—Of the amendment of the boundaries of Reserve No. 25104 (Dumbleyung Lots 187-190) "Water Supply" to include the areas now designated as Dumbleyung Lots 267 and 268 and of its area being increased to 24 acres and 15 perches, accordingly. (Plan Dumbleyung Townsite.)

Corres. 1090/59.—Of the amendment of the boundaries of Reserve No. 25325 (Sussex Location 4200) "Gravel" to exclude that portion delineated and coloured dark brown on Lands and Surveys Diagram No. 71424 its area being reduced to 271 acres 2 roods 28 perches, accordingly. (Public Plan 413D/40 C.3.)

Corres. 1553/63.—Of the amendment of the boundaries of Reserve No. 27494 (Jerramungup Lot 149) "Recreation" to exclude the area now designated as Jerramungup Lot 161 and of its area being decreased to 18 acres 0 roods and 26 perches, accordingly. (Plan Jerramungup Townsite.)

Corres. 2390/65.—Of the amendment of the boundaries of Reserve No. 27759 (Wannamal Lot 54) "Schoolsite" to comprise an area of 10 acres 3 roods 0 perches as surveyed and shown on Lands and Surveys Diagram No. 71303 and of its area being increased accordingly. (Plan Wannamal Townsite)

Corres. 2546/65.—Of the amendment of the boundaries of Reserve No. 27808 (Laverton Lot 4) "Government Purposes (Native Welfare)" to include Laverton Lot 5 and of its area being increased to 1 rood 33.7 perches, accordingly. (Plan Laverton Townsite.)

Corres. 955/62.—Of the amendment of the boundaries of Reserve No. 27956 to comprise Plantagenet Locations 7065, 6744, 5394, 3985, 5368, 7068, 7069, 5409 and 7070 and of its area being increased to about 11,460 acres, accordingly.

C. R. GIBSON, Under Secretary for Lands.

CANCELLATIONS OF RESERVES.

Department of Lands and Surveys, Perth, 14th April, 1967.

HIS Excellency the Governor in Executive Council has been pleased to approve, under section 37 of the Land Act, 1933-1965, as follows:—

Corres. 782/90.—Of the cancellation of Reserve No. 2015 Plantagenet Location 5409 "Defence Purposes" (Plan 451C40 F.4.)

poses". (Plan 451C40 F.4.) Corres. 12713/99, V.3.—Of the cancellation of Reserve No. 8063 (Victoria District) "Water". (Plan 157 D/40 A.3.)

Corres. 7149/05.—Of the cancellation of Reserve No. 9823 "Drainage". (Plan Mandurah Townsite.)

Corres. 7798/12.—Of the cancellation of Reserve No. 14312 (Ongerup Lot 39) "Public Buildings". (Plan Ongerup.)

Corres. 669/12, V.2.—Of the cancellation of Reserve No. 14449 (Yilgarn Location 53) "Rifle Range". (Plan 53/80 C.4.)

Corres. 13305/10.—Of the cancellation of Reserve No. 17900 (Plantagenet Location 5368) "Common". (Plan 451C40 F.4.)

Corres. 4300/24.—Of the cancellation of Reserve No. 18761 (Yilgarn Location 493) "Hallsite and Sports Ground". (Plan 36/80 AB.3.)

Corres. 1193/20.—Of the cancellation of Reserve No. 18886 (Plantagenet Location 3985) "Common". (Plan 451C40 F.4.)

Corres. 2770/25.—Of the cancellation of Reserve No. 18931 (Plantagenet Location 5396) "Drainage". (Plan 451 B/40 D.2.)

Corres. 2690/59.—Of the cancellation of Reserve No. 25547 (Plantagenet Location 6744) "Public Utility". (Plan 451C40.)

Corres. 2280/59.—Of the cancellation of Reserve No. 27843 (Jurien Lots 114 to 117, inclusive) "Use and Requirements of the Shire of Dandaragan". (Plan Jurien.)

Corres. 1088/66.—Of the cancellation of Reserve No. 28106 (Swan Locations 7369 to 7384 inclusive) "Use and Requirements of the Rural and Industries Bank". (Plan Mount Lawley 91.)

C. R. GIBSON, Under Secretary for Lands.

CHANGE OF PURPOSES OF RESERVES.

Department of Lands and Surveys, Perth, 14th April, 1967.

HIS Excellency the Governor in Executive Council has been pleased to approve, under section 37 of the Land Act, 1933-1965, as follows:—

Corres. 987/05.—Of the purpose of Reserve No. 2091 being changed from "Public Utility" to "Government Requirements". (Plan 409C40 F.3.)

Corres. 5850/96.—Of the purpose of Reserve No. 3553 (at Yalgoo) being changed from "Church Site (Wesleyan)" to "Church Site (Methodist Church of Australasia)". (Plan Yalgoo Townsite.)

Corres. 8716/07.—Of the purpose of Reserve No. 11188 (Nelson District) being changed from "Camping" to "Camping and Water". (Plan 438B/40~D.1.)

Corres. 1536/25.—Of the purpose of Reserve No. 19597 being changed from "Road Board Office" to "Municipal Depot". (Plan Wandering Townsite.)

Corres. 5160/49.—Of the purpose of Reserve No. 23029 being changed from "Common for Travellers and Stock" to "Conservation of Flora". (Plan 65/ 80 F.2.)

> C. R. GIBSON, Under Secretary for Lands.

REVOCATION OF RESERVE No. 19597. Department of Lands and Surveys Perth, 14th April, 1967.

Corres. 1536/25.

IT is hereby notified for general information that His Excellency the Governor in Executive Council has been pleased to revoke the Order in Council issued under Executive Council Minute No. 613 dated 22nd March, 1933, whereby Reserve No. 19597 (at Wandering) was vested in the Wandering Road Board in trust for the purpose of "Road Board Office Site" and to approve of the cancellation of the relevant vesting order, accordingly.

> C. R. GIBSON, Under Secretary for Lands.

LAND OPEN FOR SELECTION Perth Land Agency

Department of Lands and Surveys, Perth, 14th April, 1967.

IT is hereby notified, for general information, that the areas scheduled hereunder are available for selection under Part V of the Land Act, 1933-1965, and the regulations appertaining thereto, subject to the provisions of the said Act.

Applications must be lodged at the Department of Lands and Surveys, Perth, not later than the date specified but may be lodged before such date if so desired.

All applications lodged on or before such date will be treated as having been received on the closing day, and if there are more applicants than one for any block, the application to be granted will be determined by the Land Board. Any lands remaining unselected will continue available until applied for or otherwise dealt with.

If a Land Board sitting becomes necessary, the applicants for the blocks will be duly notified of the date, time, and place of the meeting of the Board, and there shall be an interval of at least seven days between the closing date and the sitting of the Board.

All indigenous marketable timber, including sandalwood and mallet, is reserved to the Crown, subject to the provisions of Clause 14 of the Regulations.

OPEN ON AND AFTER WEDNESDAY, 10th MAY, 1967

SCHEDULE

District and Location No.	Area			Price per Acre	Plan	Corres. No.	Locality and Classification	
	a.	r.	p.	\$				
Plantagenet 5396 (i) (j) (k)	3	1	1	30.00 (Purchase price)	451B/40 D. 2	2770/25	About 10 miles northwest of Kalgan and about 2 miles west of Chester Pass Road	
Victoria 10786 (i) (j) (k)	1	0	0	20.00 (Purchase price)	157D/40 A. 3	12713/99, V. 3	About 7 miles north of Ger- aldton and about 2 miles northeast of Drummond Cove	
Yilgarn 493 (i) (j) (k)	25	0	0	100.00 (Purchase price)	36/80 A. B. 3	4300/24	About 2 miles west of Moorine Rock	

Available under section 53 of the Land Act, 1933.

Subject to mining conditions.

(j) Subject to mining conditions.
 (k) Available to adjoining holders only.

C. R. GIBSON, Under Secretary for Lands.

LOCAL GOVERNMENT ACT, 1960. Closure of Roads.

WHEREAS James Seddon Charteris, Ernest Neil Charteris and Leslie Ivan Meredith, being the owners of the land over or along which undermentioned roads extend have applied to the Shire of Balingup and Upper Blackwood to close the said roads, which are more particularly described hereunder, that is to say:-

Balingup and Upper Blackwood.

Corres. 435/59.

B.708. (a) The surveyed road through Nelson Locations 9708 and 9434; from the northern boundary of location 9708 to the northern boundary of location 11815.

(b) The unsurveyed road extending southeastward through Wilga Townsite; from the southern boundary of location 8971 to the northern terminus of the road described in paragraph (a) above. (Plan 414 B/40 F2, 414 C/40 F3.)

WHEREAS Frederick Lawrence Tuckett, being the owner of the land over or along which the undermentioned road extends has applied to the Shire of Upper Blackwood to close the said road, which is more particularly described hereunder, trat is to sav:-

Corres. 3653/14.

Upper Blackwood.

B.716. The surveyed road along the northern boundary of Nelson Location 7780 as surveyed and shown on Lands and Surveys Diagram 40344. (Plan 438 B.40 E.2.)

WHEREAS Frederick George Charles Nichols, being the owner of the land over or along which the undermentioned road extends has applied to the Shire of Boddington to close the said road, which is more particularly described hereunder, that is to say:—

Boddington.

Corres. 3221/60.

B.710. The surveyed road along the eastern and part of the northern boundary of Murray Location 1374; from the southeastern corner of the said location to a point 100 links westward of the eastern boundary of location 634. (Plan 384 A/40 B.1.)

WHEREAS Ronald Allen Stephens, Maurine Annie Stephens, Brian John Stephens, Alan Conrad George Bode and Gwenyth Nora Bode, being the owners of the land over or along which the undermentioned road extends have applied to the Shire of Bridgetown to close the said road, which is more particularly described hereunder, that is to say:—

Bridgetown.

Corres. 412/59.

B.714. The surveyed road extending from the Western boundary of Nelson Location 8104 northwestward through location 8103 to the Southern side of Road No. 497 through said location 8103. (Plan 439 B/40 F.2.)

WHEREAS Auto Motels Ltd, the Public Trustee, Shirley Joan Dempsey and James Dempsey, being the owners of the land over or along which the undermentioned road extends have applied to the Shire of Collie to close the said road, which is more particularly described hereunder, that is to say:—

Collie.

Corres. 1958/66.

C.672. The surveyed way along the southeastern boundary of Collie Town Lot 127; from the east corner of the said lot to its south corner. (Plan Collie Central.)

WHEREAS Horace Oliver Ball, Robert Neil McLachlan (Senior), Robert Neil McLachlan (Junior), Ian Carl Bain and John Mervyn Smith, being the owners of the land over or along which the undermentioned road extends have applied to the Shire of Dumbleyung to close the said road, which is more particularly described hereunder, that is to say:—

Dumbleyung.

Corres. 3009/59.

D.461. The surveyed road through Williams Location 4109, through and along part of a Western boundary of location 10391, the western and southern boundaries of location 14013, a southern and eastern and again a southern boundary of location 10391 ,part of the western and the southern boundary of location 14207; from the south-eastern corner of Reserve No. 26005 to the southeastern corner of location 14207. (Plan 386D/40 C.4.)

WHEREAS Ethel Rita Leathard, Arnold Leathard and John Frederick Leathard, being the owners of the land over or along which the undermentioned road extends have applied to the Shire of Dumbleyung to close the said road, which is more particularly described hereunder, that is to say:—

Dumbleyung.

Corres. 4359/02.

D.465. The surveyed road along the southern boundaries of Williams Locations 5357 and 2439 and the souternmost boundary of Location 6074; from Road No. 5000 at the southwest corner of location 5357 to the southeast corner of location 6074. (Plan 408 D/40 A.2.)

WHEREAS Kevin Malcolm Oberg, being the owner of the land over or along which the undermentioned road extends has applied to the Shire of Dundas to close the said road, which is more particularly described hereunder, that is to say:—

Dundas.

Corres. 5891/25.

D.462. The whole of Road No. 7486. (Plan $392/80\ A.2.)$

WHEREAS Emile Cardell-Oliver, Marie Ray Cullen and Maida Winsome Lefroy, being the owners of the land over or along which the undermentioned road extends have applied to the Shire of Esperance to close the said road, which is more particularly described hereunder, that is to say:—

Esperance.

Corres. 4263/57.

E.84. All that portion of Moir Street, Esperance, through part of Esperance Location 79 and through locations 12 and 13; from the prolongation northwestward of the northeastern alignment of Hughes Road (Road No. 12682) to the prolongation northward of the western alignment of Hearne Street. (Plan E.141-4.)

WHEREAS the Minister for Lands, being the owner of the land over or along which the undermentioned roads extend has applied to the Shire of Gnowangerup to close the said roads, which are more particularly described hereunder, that is to say:—

Gnowangerup.

Corres. 2735/66.

G.488 (a) The surveyed way (plus widenings) along the southern boundary of Jerramungup Lot 2 as surveyed and shown on Original Plan No. 6685; from the southeastern corner of lot 2 to the prolongation southward of the western boundary of the said lot.

(b) The surveyed way (plus widening) along the northern and eastern boundaries of Jerramungup Lot 5, the eastern boundaries of lots 6, 7, 8 and the eastern and southern boundaries of lot 9 as surveyed and shown on Original Plan No. 6685; from the northwestern corner of Lot 5 to the southwestern corner of lot 9. (Plan Jerramungup Townsite.)

WHEREAS Thomas Walter Jackson, being the owner of the land over or along which the undermentioned road extends has applied to the Shire of Harvey to close the said road, which is more particularly described hereunder, that is to say:—

Harvey.

/16

Corres. 2906/16.

H.63. All that portion of Road No. 5646 through Wellington Location 2841 and location 4778 (Reserve No. 12632); from the southern alignment of the surveyed road along the northern boundary of location 2841 to the northern alignment of Road No. 488. (Plans 383 A/40 B.2., 383 D/40 B.3.)

WHEREAS Tennisdale Pty. Ltd., George Alphonsus Norrish, Norman George Norrish, Daniel James Sullivan, John Banbury Palmer, Joy Palmer and Keith Edward Cameron, being the owners of the land over or along which the undermentioned roads extend have applied to the Shire of Kojonup to close the said roads which are more particularly described hereunder, that is to say:—

Kojonup.

Corres. 1064/62.

K.573. (a). The surveyed road and the whole of Road No. 3453; from the eastern alignment of the surveyed road at the southwestern corner of Kojonup Location 1171 to the southeastern corner of location 2630.

(b) The surveyed road along part of the southern boundary of Kojonup Location 3280; from the eastern boundary of Reserve 9241 to the southwestern alignment of Road No. 3453, described in paragraph (a) above.

(Plan Kojonup 40, Sheet 2.)

WHEREAS John Norrish Tunney, being the owner of the land over or along which the undermentioned road extends has applied to the Shire of Kojonup to close the said road which is more particularly described hereunder, that is to say:—

Kojonup.

Corres. 2356/63.

K. 535. James Road, Kojonup; from the southern alignment of Tunney Road to the prolongation of the southern alignment of Kojonup Lot 200. (Plan Kojonup Townsite.)

WHEREAS the Minister for Lands, being the owner of the land over or along which the undermentioned roads extend has applied to the Shire of Kulin to close the said roads, which are more particularly described hereunder, that is to say:—

Kulin.

Corres, 2888/64.

K. 586. The surveyed roads as surveyed and shown bordered blue on Original Plan No. 10378. (Plan Kulin Townsite.)

WHEREAS Walter Barton Orchard and John Maunix Clayton, being the owners of the land over or along which the undermentioned road extends have applied to the Shire of Kulin to close the said road which is more particularly described hereunder, that is to say:—

Kulin.

Corres. 9870/8.

K. 581. All that portion of public road abutting the western boundary of Williams Location 9481, commencing at a point on the east side of the said road situate 169 degrees 59 minutes 107 chains 52 links from the northwestern corner of the said location and extending 124 degrees 59 minutes 7 chains 7 links thence 214 degrees 59 minutes 7 chains 7 links and thence 349 degrees 59 minutes 10 chains to the starting point. (Plan 377/80 D3.)

WHEREAS the Minister for Lands, being the owner of the land over or along which the undermentioned road extends has applied to the Shire of Leonora to close the said road which is more particularly described hereunder, that is to say:—

Leonora.

Corres. 4165/66.

L. 56. That portion of Stuart Street, Leonora, along the southern boundary of Lot 728; from the southwestern corner of the said lot to its southeastern corner. (Plan Leonora Townsite.)

WHEREAS Keith Alexander Killen, Elder Smith Goldsbrough Mort Limited, Dalgety and New Zealand Loan Limited, Westralian Farmers Cooperative Limited, being the owners of the land over or along which the undermentioned road extends have applied to the Shire of Moora to close the said road, which is more particularly described hereunder, that is to say:—

Moora.

Corres. 4028/65.

M.679. The surveyed road 1 chain wide commencing at the southwest corner of Lot 10 of Melbourne Location 908 (Lands Titles Office Diagram 31961), and extending northerly along the western boundary of the said Lot, and along part of the western boundary of Lot 2 of the said location a distance of 12 chains. (Plan Moora Regional.)

WHEREAS the Minister for Lands, being the owner of the land over or along which the undermentioned roads extend has applied to the Shire of Mount Marshall to close the said roads, which are more particularly described hereunder, that is to say:—

Mount Marshall.

Corres. 2660/64.

M.680. (a) That portion of Road No. 8822 extending from the northern boundary of Beacon Townsite southward to the northern side of the Kulja Eastward Railway Reserve. (Lands and Surveys Diagram 54961.)

- (b) That portion of Road No. 7649 extending from the southern boundary of Beacon Townsite northward to the southern side of the Kulja Eastward Railway Reserve. (Lands and Surveys Diagrams 54961 and 54960.)
- (c) That portion of Road No. 9134 extending from a line in prolongation northward of the most western eastern boundary of Ninghan Location 541 eastward through Beacon Townsite to its eastern boundary—including the widenings adjoining its southern and northern sides as surveyed and shown on Lands and Surveys Diagrams 66991 and 67957 respectively.
- (d) The unsurveyed road through Beacon Townsite and being the extension south westward of Hamilton Street.
- (e) All that portion of road, plus widening, along the western boundaries of Beacon Lots 84 to 86, inclusive, as shown on Lands and Surveys Diagram 68135; extending from the prolongation westward of the southern boundary of lot 84 to the prolongation westward of the southern boundary of lot 86.
- (f) The surveyed way, plus widening, along the southern boundary of Beacon Lot 86 from the prolongation southward of the eastern boundary of the lot to its southwest corner.

(Plan Beacon Townsite.)

WHEREAS Simeon Francis Viveash, Ernest Lionel Viveash and N.Z.L. Holdings (Australia) Proprietary Limited, being the owners of the land over or along which the undermentioned road extends have applied to the Town of Northam to close the said road, which is more particularly described hereunder, that is to say:—

Northam.

Corres. 69/53.

N.434. That portion of Railway Avenue, Northam, along the southwestern boundary of lot 7 of Northam Town Lot 70 (Lands Titles Office Plan 2436); from the western corner of the said lot to its south corner. (Plan Northam Townsite, Sheet 5.)

WHEREAS the Minister for Lands, being the owner of the land over or along which the undermentioned road extends has applied to the City of Perth to close the said road, which is more particularly described hereunder, that is to say:—

City of Perth.

Corres. 1649/62.

P.561. All that portion of McKay Street (plus widening), Collier, situated northwestward of the prolongation south-eastward of the northeastern alignment of the surveyed road along the south-western boundary of Canning Location 1884 (Reserve 27142) as shown on Original Plan No. 9190. (Plan F13-4.)

WHEREAS the Metropolitan Water Supply, Sewerage and Drainage Board, being the owners of the land over or along which the undermentioned road extends have applied to the Shire of Perth to close the said road, which is more particularly described hereunder, that is to say:—

Perth.

Corres. 4168/65.

P.564. That portion of Hancock Street, Yokine, now surveyed and shown as Swan Location 8002 on Lands and Surveys Diagram 71574. (Plan Nollamara, Sheet 4.)

WHEREAS Carl Gimbel, being the owner of the land over or along which the undermentioned road extends has applied to the Shire of Quairading to close the said road which is more particularly described hereunder, that is to say:—

Quairading.

Corres, 1255/28.

Q.93. The surveyed road through Avon Location 13246; from the southeastern alignment of Road No. 4978 along the northwestern boundary of the said location, to its southeastern boundary. (Plan 3B/40 D2.)

WHEREAS Edmond John Bramwell Morgan, Ray Neil St. Jack, Patrick Henry St. Jack, Brian Jordan St. Jack, Ronald Dennison Veitch and Thomas Edison Hawksley, being the owners of the land over or along which the undermentioned road extends have applied to the Shires of Quairading and York to close the said road, which is more particularly described hereunder, that is to say:—

Quairading and York.

Corres. 7405/03.

Q.94. The surveyed road, (plus widening), along a southwestern boundary of Avon Location 10774, part of the northwestern boundary of location 13081, the northwestern boundary of location 7601, the northwesternmost boundary of location 10374 and the northwestern boundaries of locations 8522 and 4159; from the southeastern alignment of the surveyed road at the north corner of location 10774 to the northeastern alignment of Road No. 36. (Plan 3D/40 B.3.)

WHEREAS the Minister for Lands, being the owner of the land over or along which the undermentioned roads extend has applied to the Shire of Ravensthorpe to close the said roads which are more particularly described hereunder, that is to say:—

Ravensthorpe.

Corres. 2519/65.

R.54. (a) The surveyed road through Oldfield Locations 407 (Reserve No. 26662) and 455; from the northwestern boundary of location 440 (portion of Reserve No. 20100) to the northern boundary of location 455. (Lands and Surveys Diagrams 51738 and 55129.)

- (b) The unsurveyed road extending generally northerly from the northern terminus of the road described in paragraph (a) above, through Crown land to the western side of the 5 chain road shown on Original Plan No. 8808.
- (c) The surveyed road abutting part of the westernmost boundary of Oldfield Location 80 situate between the prolongation westward of the northern boundary of location 853 and the southern alignment of the surveyed road along the southern boundary of location 724.

(Plan 421/80 A.3 and 4.)

WHEREAS Ernest Joseph Green, John Patrick Shanley O'Connell and Alvin Aubrey Draper, being the owners of the land over or along which the undermentioned road extends have applied to the Shire of West Arthur to close the said road which is more particularly described hereunder, that is to say:—

West Arthur.

Corres. 411/66.

W.859. The surveyed road along the eastern boundaries of and through Wellington Location 3438; from Road No. 6387 at the most eastern corner of location 3438 to the eastern side of Road No. 3250 through the said location. (Plan 410 C/40 E.4.)

WHEREAS David Edward Jones, Roma Marjorie Jones, The State Housing Commission and Derby Boab Inn Pty Ltd, being the owners of the land over or along which the undermentioned road extends have applied to the Shire of West Kimberley to close the said road which is more particularly described hereunder, that is to say:—

West Kimberley.

Corres. 3002/62.

W.787. That portion of Heytesbury Street, Derby, (plus widenings) along the western boundary of lot 520 of Derby Lot 488 (Lands Titles Office Diagram 20401); from the southwestern alignment of Loch Street to the northern alignment of Delawarr Street. (Plan Derby Townsite.)

And whereas the Council has assented to the said application; and whereas the Governor in Executive Council has approved this request; it is hereby notified that the said roads are hereby closed.

C. R. GIBSON, Under Secretary for Lands.

LOCAL GOVERNMENT ACT. 1960.

Department of Lands and Surveys, Perth, 14th April, 1967.

IT is hereby declared that, pursuant to the resolution of the Shire of Armadale-Kelmscott, passed at a meeting of the Council held on or about the 19th August, 1963, the undermentioned lands have been set apart, taken, or resumed under section 17 of the Public Works Act, 1902, for the purpose of a new road, that is to say:—

Armadale-Kelmscott.

L. & S. 579/66 (MR 460), M.R.D. 964/65.

Road No. 2105 (widening of part). Those portions of Forrestdale Lots 358, 357, and 394, and the portion of Reserve No. 27950 containing 3 roods 19.2 perches and as delineated and coloured dark brown on Lands and Surveys Diagram 71604 including that portion of the intersecting part of Railway Parade.

0.8 perches being resumed from Forresdale Lot 358.

17.4 perches being resumed from Forrestdale Lot 357.

23.8 perches being resumed from Forrestdale Lot 394.

The area of Reserve No. 27950 is hereby reduced by 3 roods 19.2 perches.

(Notice of intention to resume gazetted 18th November, 1966.)

(Public Plan Forrestdale Townsite.)

IT is hereby declared that, pursuant to the resolution of the Shire of Augusta-Margaret River, passed at a meeting of the Council held on or about 23rd February, 1967, the undermentioned lands have been set apart, taken, or resumed under section 17 of the Public Works Act, 1902, for the purpose of a new road, that is to say:—

Augusta-Margaret River.

1512/19 (R.1773).

Road No. 13309. A strip of land one chain wide, widening at its terminus, commencing on the southeastern boundary of Sussex Location 4365 and extending as delineated and coloured dark brown on Original Plan 9845, easterly through State Forest No. 32 to the south-western alignment of Road No. 1180. (Public Plan 413 C/40 D.E.-4.)

IT is hereby declared that, pursuant to the resolution of the Shire of Beverley passed at a meeting of the Council held on or about the 22nd June, 1962 the undermentioned lands have been set apart, taken, or resumed under Section 17 of the Public Works Act, 1902, for the purpose of a new road, that is to say:

Beverley.

1906/62 (R.1612).

Road No. 5376 (widening and deviation). Those portions of Beverley Lots 257 (Reserve No. 2633) and 333 (Reserve No. 25531) as delineated and coloured dark brown on Original Plan 10056.

Road No. 7612—DeLisle Street part). A strip of land one chain wide, leaving the present road on the southeastern boundary of Beverley Lot 99 and extending as delineated and coloured dark brown on Original Plan 10056 northeasterly through the said lot and lot 119 (portion "A" Class Reserve No. 24033) to the southwestern alignment of Blanchard Street; commencing again on the northeastern alignment of the said Blanchard Street and extending as delineated and coloured dark brown on the said Plan, generally northeasterly through Lots 128 and 127 (portions of "A" Class Reserve No. 24033) to the western alignment of Mann Street; commencing again on the eastern side of the Great Southern Railway Reserve and extending as delineated and coloured dark brown on the said Plan, easterly, through Lot 282 (Reserve No. 16190) to the western alignment of Road No. 5376. 4.2 perches being resumed from Beverley Lot 99.

The areas of Reserves Nos. 2633, 16190, 25531 and "A" Class Reserve No. 24033 are hereby reduced by 2 acres 1 rood 38 perches, 17.4 perches, 9.4 perches, 2 roods 13.5 perches, respectively.

(Notice of intention to resume gazetted 20th January, 1967.)

(Public Plan Beverley Townsite.)

IT is hereby declared that, pursuant to the resolution of the Shire of Coorow, passed at a meeting of the Council held on or about 26th July, 1966, the undermentioned lands have been set apart, taken, or resumed under section 17 of the Public Works Act, 1902, for the purpose of a new road, that is to say:—

Coorow.

560/66 (R. 1689).

Road No. 13292 (Rudduck Street). A strip of land one chain wide, widening at its termini, leaving Thomas Street at the south-western corner of Leeman Lot 27 and extending, as surveyed, eastward along the southern boundary of the said lot to and along the southern boundary of lot 50 to Nairn Street.

Road No. 13292. (Rudduck Street—widening of parts). The whole of Leeman Lots 12 and 13 and those portions of lots 11, 14 and 50 as delineated and coloured dark brown on Original Plan 9726, 2 perches being resumed from Leeman Lot 14.

The area of Reserve 25946 (Leeman Lot 50) is hereby reduced by 1.3 perches.

(Notice of intention to resume gazetted 9th December, 1966.)

(Public Plan Leeman.)

IT is hereby declared that, pursuant to the resolution of the Shire of Cranbrook, passed at a meeting of the Council held on or about 7th December, 1966, the undermentioned lands have been set apart, taken, or resumed under section 17 of the Public Works Act, 1902, for the purpose of a new road, that is to say:—

Cranbrook.

1054/41 (R.1740).

Road No. 10458—Climie Street (widening of part). Those portions of Cranbrook Lots 44 to 48, inclusive, and Cranbrook Town Lot A22 as delineated and coloured dark brown on Lands and Surveys Diagram 71804.

9.5 perches being resumed from Cranbrook Town Lot A22.

- 9.4 perches being resumed from Cranbrook Town Lot 44.
- 9.5 perches being resumed from Cranbrook Town Lot 46.
- 9.5 perches being resumed from Cranbrook Town Lot 47.
- 9.5 perches being resumed from Cranbrook Town Lot 48.

The area of Reserve No. 18933 is hereby reduced by 9.5 perches.

(Notice of intention to resume gazetted 20th January, 1967.)

(Public Plan Cranbrook Townsite.)

IT is hereby declared that, pursuant to the resolution of the Shire of Dandaragan, passed at a meeting of the Council held on or about the 20th October, 1964 the undermentioned lands have been set apart, taken, or resumed under section 17 of the Public Works Act, 1902, for the purpose of a new road, that is to say:—

Dandaragan.

6201/28 (R.1597).

Road No. 13302. A strip of land three chains wide, commencing on the western alignment of Road No. 320 at the northernmost north west corner of Lot 4 of Melbourne Location 939 (L.T.O. Plan 7797) and extending, as delineated and coloured dark brown on Original Plan 10211 and

as surveyed, generally southwestward through the said lot and Melbourne Location 3805 and onward to the northeastern corner of location 3385.

56 acres 2 roods 28 perches being resumed from Melbourne Location 939.

22 acres 2 roods 1 perch being resumed from Melbourne Location 3805.

(Notice of intention to resume gazetted 20th January, 1967.)

(Public Plan 62/80 E.F. 4.)

IT is hereby declared that pursuant to the resolution of the Shire of Donnybrook, passed at a meeting of the Council held on or about the 23rd March, 1964, the undermentioned lands have been set apart, taken, or resumed under section 17 of the Public Works Act, 1902, for the purpose of a new road, that is to say:—

Donnybrook.

131/64 (R.1424).

Road No. 13296. A strip of land two chains wide commencing on the western alignment of Road No. 745 (Station Street) and extending westerly through the Donnybrook-Katanning Railway Reserve as delineated and coloured dark brown on Lands and Surveys Diagram 71266, to the eastern alignment of Bligh Street.

(Public Plan Noggerup Townsite.)

IT is hereby declared that, pursuant to the resolution of the Shire of Donnybrook passed at a meeting of the Council held on or about the 17th March, 1952, the undermentioned lands have been set apart, taken, or resumed under section 17 of the Public Works Act, 1902, for the purpose of a new road, that is to say:—

Donnybrook.

344/52 (R,1424).

Road No. 13294. A strip of land one chain wide, widening as delineated and coloured mid brown on Lands and Surveys Diagram 71266, commencing at the southwestern corner of Noggerup Lot 58, and extending outside and along the western boundaries of the said lot and lots 59, 60 and 89 and onward to the southern alignment of Nelson Street (including the intersecting portion of the surveyed way along the western boundary of lot 52 and its extension northward).

(Public Plan Noggerup Townsite.)

IT is hereby declared that, pursuant to the resolution of the Shires of Donnybrook and Balingup, passed at a meeting of the Councils held on or about the 17th and 19th March, 1952, respectively, the undermentioned lands have been set apart, taken, or resumed under section 17 of the Public Works Act, 1902, for the purpose of a new road, that is to say:—

Donnybrook and Balingup.

344/52 (R.1424).

Road No. 13111. (a) (Widening of part). All that portion of State Forest No. 29 situated westward of the present road and southward of the prolongation westward of the northern boundary of Nelson Location 6463 as delineated and coloured dark brown on Original Plan 10034.

(b) (Extension). A strip of land of irregular width, leaving the northern terminus of the present road at the northwestern corner of Nelson Location 6463 and extending, as delineated and coloured dark brown on Original Plans 10034 and 10047, generally northeasterly through State Forests Nos. 29 and 11, Reserve No. 17114, and Noggerup Townsite to the western alignment of a surveyed road on the western boundaries of Noggerup Lots 58 to 60 and 89.

The area of Reserve No. 17114 is hereby reduced by 12 acres 3 roods 24 perches.

(Public Plan 414B/40 EF-1.)

IT is hereby declared that pursuant to the resolution of the Shire of Esperance passed at a meeting of the Council held on or about the 17th June 1966, the undermentioned lands have been set apart, taken, or resumed under section 17 of the Public Works Act, 1902, for the purpose of a new road, that is to say:—

Esperance.

L. & S. 2301/63 (MR253), M.R.D. 579/63.

Road No. 7681 (widening of parts). Those portions of Esperance Locations 1036 and 1466 as delineated and coloured dark brown on Lands and Surveys Diagrams 71638 and 71639, respectively.

1 acre 0 roods 30.6 perches being resumed from Esperance Location 1036.

2 acres 3 roods 26 perches being resumed from Esperance Location 1466.

(Notice of intention to resume gazetted 22nd April, 1966.)

(Public Plans 423/80 C1; 402/80 C4.)

IT is hereby declared that, pursuant to the resolution of the Shire of Gingin, passed at a meeting of the Council held on or about the 8th July, 1964, the undermentioned lands have been set apart, taken, or resumed under section 17 of the Public Works Act, 1902, for tthe purpose of a new road, that is to say:—

Gingin.

L. & S. 752/66 (MR461), M.R.D. 590/63.

Road No. 13308. A strip of land 5 chains wide, widening in parts, commencing on the northern boundary of Lancelin Lot 32 (Reserve No. 23092) and extending, as delineated and coloured dark brown on Original Plan 10360, generally southeasterly through the said lot to the northeastern alignment of Road No. 11328.

Road No. 11328 (widening of part). That portion of Swan Location 7268 as delineated and coloured mid brown on Original Plan 10360.

The area of Reserve No. 23092 is hereby reduced by 44 acres 1 rood 6 perches.

(Public Plans Lancelin Townsite and 30/80 C-1.)

IT is hereby declared that, pursuant to the resolution of the Shire of Gnowangerup, passed at a meeting of the Council held on or about the 3rd August, 1964, the undermentioned lands have been set apart, taken, or resumed under section 17 of the Public Works Act, 1902, for the purpose of a new road, that is to say:—

Gnowangerup.

8604/05 (R.1654).

Road No. 2300 (a) Extension. A strip of land one chain wide leaving the eastern terminus of the present road at the southwestern corner of Kojonup Location 1629, and extending as surveyed, northward outside and along the eastern boundary of the said location to the southwestern corner of Plantagenet Location 1570.

- (b) Deviation of Parts. A strip of land one chain wide, widening in part, leaving the present road on the western boundary of Kojonup Location 5480 and extending as delineated and coloured dark brown on Lands and Surveys Diagram 70969, northeasterly through the said location and to and through location 1629 to rejoin the present road on the eastern boundary of said location 1629.
- 1 acre 2 roods 20.5 perches being resumed from Kojonup Location 1629.
- 1 acre 1 rood 28.5 perches being resumed from Kojonup Location 5480.

(Notice of intention to resume gazetted 20th January, 1967.)

(Public Plan 436 B/40 E-2.)

It is hereby declared that, pursuant to the resolution of the Shire of Gnowangerup, passed at a meeting of the Council held on or about the 15th March, 1965 the undermentioned lands have been set apart, taken, or resumed under section 17 of the Public Works Act, 1902, for the purpose of a new road, that is to say:—

Gnowangerup.

1918/65 (R.1669).

Road No. 13304. (a) A strip of land two chains wide, widening in parts, commencing at the southeastern corner of Kent Location 1509 and extending, as surveyed, northward, eastward and again northward outside and along the eastern and part of the northern boundary of the said location and the western boundary of location 1489 to the southern alignment of a surveyed road along its northern boundary.

- (b) Widening of parts. Those portions of Kent Locations 1489 and 1509 as delineated and coloured dark brown on Lands and Surveys Diagram 70980.
- 7 acres 1 rood 8 perches and 6 acres 2 roods 33 perches being resumed from Kent Locations 1489 and 1509, respectively.

(Notice of intention to resume gazetted the 20th January. 1967.)

(Public Plan 434/80 B-4.)

IT is hereby declared that, pursuant to the resolution of the Shire of Kalamunda, passed at a meeting of the Council held on or about the 19th May, 1966, the undermentioned lands have been set apart, taken, or resumed under section 17 of the Public Works Act, 1902, for the purpose of a new road, that is to say:—

Kalamunda.

1272/12 (R.1682).

Road No. 3476 (re-gazettal to agree with survey). A strip of land one chain wide, widening at its termini, commencing at the southwestern corner of Kalamunda Lot 150 and extending as delineated and coloured mid brown on Lands and Surveys Diagram 71447, northward, outside and along the eastern boundaries of Lots 156 and 157 to the southern alignment of Gilcrest Road.

- 1 perch being resumed from Kalamunda Lot 150. 0.5 perches being resumed from Kalamunda Lot 156.
- 0.7 perches being resumed from Kalamunda Lot 157.

The area of Class "A" Reserve No. 12083 is hereby reduced by 2.2 perches.

(Notice of intention to resume gazetted the 20th January, 1967.)

(Public Plan Kalamunda Regional, Sheet 2.)

IT is hereby declared that, pursuant to the resolution of the Shire of Lake Grace, passed at a meeting of the Council held on or about the 11th August, 1965, the undermentioned lands have been set apart, taken, or resumed under section 17 of the Public Works Act, 1902, for the purpose of a new road, that is to say:—

Lake Grace.

L. & S. 3674/65 (MR463), M.R.D. 706/65.

Road No. 13025 (extension). A strip of land two chains wide, widening as delineated and coloured dark brown on Lands and Surveys Diagram 71541, leaving the northern terminus of the present road at the northeastern corner of Roe Location 1596 and extending, as surveyed, northwesterly to and outside and along the southwestern boundaries of Locations 1600, 1601 and 1602 to the westernmost corner of the lastmentioned location.

8.5 perches being resumed from Roe Location 1526.

(Notice of intention to resume gazetted 12th August, 1966.)

(Public Plan 389/80 A.B.3.)

IT is hereby declared that, pursuant to the resolution of the Shire of Manjimup, passed at a meeting of the Council held on or about the 31st May, 1963, the undermentioned lands have been set apart, taken, or resumed under section 17 of the Public Works Act, 1902, for the purpose of a new road, that is to say:—

Manjimup.

3110/62 (R.1405).

Road No. 13147 (regazettal of deviation of part). Those portions of Nelson Location 9774 containing 1 acre 1 rood 10.9 perches and 1 acre 2 roods 14.5 perches as delineated and coloured dark brown on Original Plan 9740 2 acres 3 roods 25.4 perches being resumed from Nelson Location 9774.

(Notice of intention to resume gazetted 20th January, 1967.)

(Public Plan 439C/40 E.4.)

IT is hereby declared that, pursuant to the resolution of the Shire of Moora. passed at a meeting of the Council held on or about the 26th January, 1965, the undermentioned lands have been set apart, taken, or resumed under section 17 of the Public Works Act, 1902, for the purpose of a new road, that is to say:—

Moora.

766/28 (R.1692).

Road No. 8457 (widening of part). That portion of Lot M1409 of Melbourne Location 929 (L.T.O. Diagram 6180) as delineated and coloured dark brown on Lands and Surveys Diagram 71594, 3 acres 0 roods and 16 perches being resumed from Melbourne Location 929.

(Notice of intention to resume gazetted $20 \, \mathrm{th}$ January, 1967.)

(Public Plan 63/80 F.3.)

IT is hereby declared that, pursuant to the resolution of the Shire of Mukinbudin, passed at a meeting of the Council held on or about the 24th June, 1966, the undermentioned lands have been set apart, taken, or resumed under section 17 of the Public Works Act, 1902, for the purpose of a new road, that is to say:—

Mukinbudin.

2053/61 (R.1653).

Road No. 13299. A strip of land two chains wide, widening in parts, commencing at the southwestern corner of Ninghan Location 4074 and extending as delineated and coloured dark brown on Original Plan 9330, northward, outside and along the eastern boundary of location 4073, inside and along part of the eastern boundary of location 3110 and thence outside and along that boundary to the southwestern corner of location 4075; thence outside and along the southern and eastern boundaries of the lastmentioned location to its northeastern corner.

II acres 0 roods 34 perches being resumed from Ninghan Location 3110.

(Notice of intention to resume gazetted 20th January, 1967.)

(Public Plan 67/80 A-4.)

IT is hereby declared that, pursuant to the resolution of the Town of Narrogin, passed at a meeting of the Council held on or about the 17th September, 1965, the undermentioned lands have been set apart, taken, or resumed under section 17 of the Public Works Act, 1902, for the purpose of a new road, that is to say:—

Narrogin.

3457/65 (R.1701).

Road No. 13303 (William Kennedy Way). A strip of land 50 links wide, commencing at the north eastern corner of Narrogin Lot 47 (Reserve No. 6988) and extending, as delineated and coloured dark brown on Lands and Surveys Diagram 71649, southward, inside and along the the eastern boundary of the said lot to its southeastern corner.

16 perches being resumed from Narrogin Lot 47.

(Reserve 6988 is hereby reduced by 16 perches.) (Notice of intention to resume gazetted 20th January, 1967.)

(Public Plan Narrogin Townsite.)

IT is hereby declared that, pursuant to the resolution of the Shire of Northampton, passed at a meeting of the Council held on or about the 22nd February, 1965, the undermentioned lands have been set apart, taken, or resumed under section 17 of the Public Works Act, 1902, for the purpose of a new road, that is to say:—

Northampton.

14089/05 (R.1709).

Road No. 13300. A strip of land one chain wide, widening as delineated and coloured dark brown on Lands and Surveys Diagram 71249, commencing at the southwestern corner of Victoria Location 1159 on the eastern alignment of Road No. 1977 (North West Coastal Highway) and extending as surveyed, eastward, outside and along the southern boundary of the said location to a surveyed road at its southeastern corner.

7.6 perches being resumed from Victoria Location 1159.

(Notice of intention to resume gazetted 20th January, 1967.)

(Public Plan 157 A/40 A-1.)

IT is hereby declared that, pursuant to the resolution of the Shire of Nyabing-Pingrup, passed at a meeting of the Council held on or about the 28th July, 1964, the undermentioned lands have been set apart, taken, or resumed under section 17 of the Public Works Act, 1902, for the purpose of a new road, that is to say:—

Nyabing-Pingrup.

256/63 (R.1724).

Road No. 8156 (Deviation). A strip of land one chain wide leaving the presnt road within Kent Location 958 and extending, as delineated and coloured dark brown on Lands and Surveys Diagram 71519, southward through the said location to the north-eastern corner of Kent Location 951.

1 acre 3 roods 2.3 perches being resumed from Kent Location 958.

(Notice of intention to resume gazetted 20th January, 1967.)

(Public Plan 418/80 D-1.)

IT is hereby declared that, pursuant to the resolution of the City of Perth, passed at a meeting of the Council held on or about the 21st November, 1966, the undermentioned lands have been set apart, taken, or resumed under section 17 of the Public Works Act, 1902, for the purpose of a new road, that is to say:—

Perth.

2182/57 (R.1720).

Road No. 122 (Albany Highway, widening of part). That portion of Reserve No. 22529 as delineated and coloured dark brown on Lands and Surveys Diagram 70313.

The area of Reserve No. 22529 is hereby reduced by 38.2 perches.

(Public Plan: 1 D/20 SE.)

IT is hereby declared that, pursuant to the resolution of the Shire of Rockingham, passed at a meeting of the Council held on or about the 17th June, 1965, the undermentioned lands have been set apart, taken, or resumed under section 17 of the Public Works Act, 1902, for the purpose of a new road, that is to say:—

Rockingham.

2570/63 (R.1727).

Road No. 13297. A strip of land one chain wide, commencing at the southeastern corner of Peel Estate Lot 596 and extending, as surveyed, generally westward outside and along the southern boundary of the said lot to the eastern alignment of Road No. 6104.

Road No. 13297 (deviation of Part). Those portions of Peel Estate Lots 596 and 893 as delineated and coloured dark brown on Lands and Surveys Diagram 71719 and including the road widening as surveyed and shown coloured brown on Land Titles Office Diagram 27078.

21.8 perches being resumed from Peel Estate Lot

18.2 perches being resumed from Peel Estate Lot 883.

(Notice of intention to resume gazetted 20th January, 1967.)

(Public Plan 341D/40 A.B.-4.)

It is hereby declared that, pursuant to the resolution of the Shire of Victoria Plains, passed at a meeting of the Council held on or about the 28th October, 1964, the undermentioned lands have been set apart, taken, or resumed under section 17 of the Public Works Act, 1902, for the purpose of a new road, that is to say:—

Victoria Plains.

236/92 (R.1423).

Road No. 8532 (extension). A strip of land one chain wide, widening in part leaving the western terminus of the present road at the southwestern corner of Lot 2 of Avon Location 1829 (L.T.O. Plan 4901) and extending as delineated and coloured dark brown on Original Plan 10016, generally westerly inside and along part of the southeastern boundary of and through Reserve No. 2391 to the eastern alignment of Road No. 3051.

Road No. 13293. A strip of land one chain wide, commencing at the easternmost corner of Reserve No. 2391 on the northern alignment of Road No. 8532, and extending northwesterly as delineated and coloured dark brown on Original Plan 10016, inside and along the northeastern boundaries of the said Reserve and part of lot 1 of Avon Location 1829 (L.T.O. Plan 4901) to the eastern alignment of Road No. 3051.

6 acres and 22 perches being resumed from Avon Location 1829.

29.3 perches being resumed from Avon Location

The area of Reserve No. 2391 is hereby reduced by 7 acres and 15 perches.

(Notice of intention to resume gazetted 9th December, 1966.)

(Public Plan 32/80 A.3-4.)

IT is hereby declared that, pursuant to the resolution of the Shire of West Arthur, passed at a meeting of the Council held on or about the 27th February, 1962, the undermentioned lands have been set apart, taken, or resumed under section 17 of the Public Works Act, 1902, for the purpose of a new road, that is to say:

West Arthur.

900/61 (R.1625).

Road No. 13301. A strip of land one chain wide, widening in parts, commencing at the westernmost northwest corner of Kojonup Location 5777 and extending, as surveyed, generally easterly along part of the northern boundary of the said location; thence onward as delineated and coloured dark brown on Original Plan 10189, inside and along part of the northern boundary of that location and through locations 8831 and 8832 and thence through and along the southern side of the Bowelling-Wagin Railway Reserve to Road No. 6177 at the north corner of Location 3353.

Road No. 9678 (deviation and addition). A strip of land one chain wide, widening in parts, leaving the southwestern side of the present road within Kojonup Location 5144 and extending, as delineated and coloured dark brown and mid brown on Original Plan 10188, generally northwesterly through the said location and location 5143 to and through locations 5639 and 3551; thence northeasterly again through location 5639 and location 5460 to the northeastern corner of the lastmentioned location.

Road No. 6261 (widening of part). That portion of Kojonup Location 5777 as delineated and coloured dark brown on Original Plan 10188.

- 3 roods 25.8 perches being resumed from Kojonup Location 3551.
- 3 acres 3 roods 5 perches being resumed from Kojonup Location 3553.
- 2 roods 1.2 perches being resumed from Kojonup Location 5143.
- 1 acre 3 roods 15.5 perches being resumed from Kojonup Location 5144.
- 4 acres 1 rood 5 perches being resumed from Kojonup Location 5639.
- 3 acres 3 roods 14 perches being resumed from Kojonup Location 5640.
- 5 acres 2 roods 11 perches being resumed from Kojonup Location 5777.
- 1 acre and 7.6 perches being resumed from Kojonup Location 8831.
- 8 acres 1 rood 1 perch being resumed from Kojonup Location 8832.

(Notice of intention to resume gazetted 20th January, 1967.)

(Public Plan 409D/40 A-4.)

IT is hereby declared that, pursuant to the resolution of the Shire of Wyalkatchem, passed at a meeting of the Council held on or about the 24th July, 1964, the undermentioned lands have been set apart, taken, or resumed under section 17 of the Public Works Act, 1902, for the purpose of a new road, that is to say:—

Wyalkatchem.

L. & S. 2569/64 (MR422), M.R.D. 528/64.

Road No. 13306. A strip of land of irregular width, commencing on the northern alignment of Road No. 3660 on the southern boundary of Avon Location 13377 and extending as delineated and coloured dark brown on Lands and Surveys Diagram 71507 generally northeasterly through the said location to the western alignment of Road No. 3945.

Road No. 13305. A strip of land of irregular width, commencing on the eastern alignment of Road No. 3945 on the western boundary of Avon Location 10057, and extending as delineated and coloured dark brown on Lands and Surveys Diagram 71508, generally northeasterly through the said location to the southern alignment of Road No. 3945.

Road No. 13307. A strip of land of irregular width, commencing on the northern alignment of Road No. 3945 on the southern boundary of Avon Location 12000, extending as delineated and coloured dark brown on Lands and Surveys Diagram 71509 generally northeasterly through the said location to the western alignment of Road No. 4880.

Road No. 6884 (widening of parts). Those portions of Avon Location 22643 as delineated and coloured dark brown on Lands and Surveys Diagram 71510.

- 2 acres 2 roods 27 perches being resumed from Avon Location 10057.
- 2 acres 2 roods 32 perches being resumed from Avon Location 12000.
- 2 acres 2 roods 35 perches being resumed from Avon Location 13377.
- 9 acres and 5 perches being resumed from Avon Location 22643.

(Notice of intention to resume gazetted 29th July, 1966.)

(Public Plan 33C/40 D.4.)

And whereas His Excellency the Governor has declared that the said lands have been set apart, taken or resumed for the purpose of the said roads, and that plans of the said lands might be inspected at the Department of Lands and Surveys, Perth, it is hereby notified that the lands described above are roads within the meaning of the Local Government Act, 1960, subject to the provisions of the said Act.

Dated this 14th day of April, 1967.

By Order of His Excellency, STEWART BOVELL. Minister for Lands.

CHANGE OF NAME OF STREET. Shire of Narembeen.

Department of Lands and Surveys, Perth, 14/4/67.

Corres. No. 5340/24.

IT is hereby notified for general information that His Excellency the Governor in Executive Council has been pleased to approve under Section 10 of the "Land Act, 1933-1965," of the name of "Rose Street" from Coyne Street to Barr Street in the Shire of Narembeen being changed to "Pinker Road."

Public Plan: Wadderin Townsite.

C. R. GIBSON, Under Secretary for Lands.

STATE HOUSING ACT, 1946-1964.

Cancellation of Dedications.

Department of Lands and Surveys, Perth, 14th April, 1967.

HIS Excellency the Governor in Executive Council has been pleased to cancel, under the provisions of the State Housing Act, 1946-1964, as follows:—

Corres. 608/67.—The dedication of Wongan Hills Lot 411 to the purposes of the said Act. (Plan Wongan Hills Townsite.)

Corres. 4260/56.—The dedication of Swan Location 6174 to the purposes of the said Act. (Plan 1C/20 NW.)

C. R. GIBSON, Under Secretary for Lands.

Forests Department. Perth, 7th April, 1967.

HIS Excellency the Governor in Council has confirmed the following appointments:—

Name; Position; Date.

Prien, William John; Technical Assistant F-IV; 24/5/67.

Brody, Brian Edward; Forest Assistant F-II-1/3; 21/9/67.

HIS Excellency the Governor in Council has approved the following reclassification:—

Name; Position; Date.

Popham, Edward George; Reclassified from Technical Assistant F-IV to F-II-1/2; 3/3/67.

A. C. HARRIS, Conservator of Forests.

BUSH FIRES ACT, 1954-1965. (Section 18.)

Restricted Burning Times-Order of Suspension.

Bush Fires Board, West Perth, 14th April, 1967.

Corres. 456.

IT is hereby notified that the suspension is ordered of the provisions of paragraph (c) of subsection 2 of section 18 of the Act, in respect of burning of grass and stubble only in the Shire of Wagin for the period 10th April, 1967, to 31st May, 1967, both dates inclusive. All other provisions of the Bush Fires Act must be complied with.

This order is issued subject to the conditions that a Bush Fire Control Officer appointed by the Council, may subject to the directions, if any, of the Council, require a person or the owner or occupier of any land to take any precautions he considers necessary before lighting any fire during the period of the suspension and where a fire has already been lit, may direct that all reasonable steps be taken by the owner or occupier or person who lit the fire to extinguish the fire or to prevent the fire from spreading.

A. SUTHERLAND, Secretary, Bush Fires Board.

BUSH FIRES ACT, 1954-1965. (Section 18.)

Restricted Burning Times-Order of Suspension.

Bush Fires Board, West Perth, 14th April, 1967.

Corres. 51.

IT is hereby notified that the suspension is ordered of the provisions of paragraph (c), subsection (2) of section 18 of the Act, in respect of the whole of the Shire of Albany for the period 5th April, 1967, to the 31st May, 1967, both dates inclusive. All other provisions of the Bush Fires Act must be complied with.

This order is issued subject to the conditions that a Bush Fire Control Officer must be notified of the intention to light a fire before burning is commenced and a Bush Fire Control Officer appointed by the Council may, subject to the directions, if any, of the Council, require a person or the owner or occupier of any land to take any precautions he considers necessary before lighting any fire during the period of this suspension and where a fire has already been lit may direct that all reasonable steps be taken by the owner or occupier or person who lit the fire to extinguish the fire or to prevent the fire from spreading.

A. SUTHERLAND, Secretary, Bush Fires Board.

BUSH FIRES ACT, 1954-1965. (Section 18.)

Restricted Burning Times—Order of Suspension.

Bush Fires Board, West Perth, 14th April, 1967.

Corres. 396.

IT is hereby notified that the suspension is ordered of the provisions of paragraph (c) of subsection (2) of section 18 of the Act, in respect of burning of grass and stubble only in the Shire of Pingelly for the period 5th April, 1967, to the 31st May, 1967, both dates inclusive. All other provisions of the Bush Fires Act must be complied with.

This order is issued subject to the conditions that a Bush Fire Control Officer appointed by the Council, may subject to the directions, if any, of the Council, require a person or the owner or occupier of any land to take any precautions he considers necessary before lighting any fire during the period of the suspension and where a fire has already been lit, may direct that all reasonable steps be taken by the owner or occupier or person who lit the fire to extinguish the fire or to prevent the fire from spreading.

A. SUTHERLAND, Secretary, Bush Fires Board.

BUSH FIRES ACT, 1954-1965. (Section 18.)

Restricted Burning Times — Order of Suspension.

Bush Fires Board,
West Perth, 14th April, 1967.

Corres. 406.

IT is hereby notified that the suspension is ordered of the provisions of paragraph (c), subsection (2) of section 18 of the Act, in respect of the whole of the Shire of Donnybrook for the Period from 11th April, 1967, till 31st May, 1967, both dates inclusive. All other provisions of the Bush Fires Act must be complied with.

This order is issued subject to the conditions that a Bush Fire Control Officer appointed by the Council, may subject to the directions, if any, of the Council, require a person or the owner or occupier of any land to take any precautions he considers necessary before lighting any fire during the period of this suspension and where a fire has already been lit, may direct that all reasonable steps be taken by the owner or occupier or person who lit the fire to extinguish the fire or to prevent the fire from spreading.

A. SUTHERLAND, Secretary, Bush Fires Board.

BUSH FIRES ACT, 1954-1965. (Section 18.)

Restricted Burning Times-Order of Suspension.

Bush Fires Board, West Perth, 14th April, 1967.

Corres. 136.

IT is hereby notified that the suspension is ordered of the provisions of paragraph (c) of subsection (2) of section 18 of the Act, in respect of burning of grass and stubble only in the Shire of Corrigin for the period 7th April, 1967, till the 31st May, 1967, both dates inclusive. All other provisions of the Bush Fires Act must be complied with.

This order is issued subject to the conditions that a Bush Fire Control Officer appointed by the Council, may subject to the directions, if any, of the Council, require a person or the owner or occupier of any land to take any precautions he considers necessary before lighting any fire during the period of the suspension and where a fire has already been lit, may direct that all reasonable steps be taken by the owner or occupier or person who lit the fire to extinguish the fire or to prevent the fire from spreading.

A. SUTHERLAND, Secretary, Bush Fires Board.

BUSH FIRES ACT, 1954-1965. (Section 38.)

Appointment of Bush Fire Control Officers.

Bush Fires Board, West Perth, 14th April, 1967.

IT is hereby notified that the following Shire Councils have appointed the following persons as bush fire control officers for their respective Shires:—

Chapman Valley: M. J. Gray. Cockburn: E. L. Edwards. Waroona: R. A. R. Slee.

> A. SUTHERLAND, Secretary, Bush Fires Board.

BUSH FIRES ACT, 1954-1965. (Section 24; Regulation 16.)

Authorised Officers.

Bush Fires Board, West Perth, 14th April, 1967.

IT is hereby notified that the Bush Fires Board has appointed A. C. Ness under the provisions of the Bush Fires Act and regulations made thereunder, to issue permits for the purpose of burning clover in the Shire of West Arthur.

A. SUTHERLAND, Secretary, Bush Fires Board.

BUSH FIRES ACT, 1954-1965. (Section 18.)

Restricted Burning Times-Order of Suspension.

Bush Fires Board, West Perth, 14th April, 1967.

Corres. 446.

IT is hereby notified that the suspension is ordered of the provisions of paragraph (c) subsection (2) of section 18 of the Act, in respect of the whole of the Shire of Chapman Valley for the period 15th April, 1967, till the 31st May, 1967, both dates inclusive. All other provisions of the Bush Fires Act must be complied with.

This order is issued subject to the conditions that a Bush Fire Control Officer appointed by the Council, may subject to the directions, if any, of the Council, require a person or the owner or occupier of any land to take any precautions he considers necessary before lighting any fire during the period of this suspension and where a fire has already been lit, may direct that all reasonable steps be taken by the owner or occupier or person who lit the fire to extinguish the fire or to prevent the fire from spreading.

A. SUTHERLAND, Secretary, Bush Fires Board.

ERRATUM.

TOWN PLANNING AND DEVELOPMENT ACT, 1928-1965.

Town of Claremont Town Planning Scheme.

IN Government Gazette (No. 30) of 7th April, 1967, on page 857, under the heading "GENERAL RESIDENTIAL ZONE G.R. 4," delete the item "Minimum Setbacks from Boundaries" and insert the following:—

Minimum Setbacks from Bound-30 ft Front 25 ft 25 ft 30 ft 30 ft 30 ft 30 ft 30 ft 10 foot per storey each side. Side 13 ft. combined 8 ft. minimum one side (i). 30 ft 30 ft 30 ft 25 ft 25 ft 30 ft 30 ft

(i) and where a garage is incorporated in the side of the structure five feet on each side.

E. H. MILNER,

Mayor.

D. E. JEFFERYS, Town Clerk.

ERRATUM.

TOWN PLANNING AND DEVELOPMENT ACT, 1928-1965.

Shire of Bayswater Town Planning Scheme No. 8—Weld Square.

T.P.B. 853/2/14/11.

IN Government Gazette (No. 26) of 17th March, 1967, page 762 under The Schedule, Clause 17(a),

North of Walter Road, "Lot 28—No Replacement" should read "Lot 28—Diag. 30731—No replacement."

R. A. COOK,

President.

A. A. PATTERSON, Shire Clerk.

(This notice supersedes that published on page 863 of Government Gazette (No. 30) of 7th April,

TOWN PLANNING AND DEVELOPMENT ACT, 1928-1965.

Advertisement of Resolution Deciding to Prepare a Town Planning Scheme.

Shire of Perth—Town Planning Scheme No. 24. Swan River Foreshore Improvements.

T.P.B. 853/2/20/24.

NOTICE is hereby given that the Council of the Shire of Perth on 14th March, 1967, passed the following Resolution:—

Resolved that the Council, in pursuance of section 7 of the Town Planning and Development Act, 1928 (as amended) prepare the above Town Planning Scheme with reference to an area situate partly within the Shire of Perth and partly within outlying land and enclosed within the inner edge of a blue border on a plan now produced to the Council and marked and certified by the Shire Clerk under his hand dated the 17th day of January, 1967, and the 14th day of March, 1967, as "Scheme area Map."

and that such resolution has been approved by the Hon. Minister for Town Planning.

Dated this 7th day of April, 1967.

M. K. McAULIFFE, Acting Secretary, Town Planning Board.

TOWN PLANNING AND DEVELOPMENT ACT, 1928-1965.

Advertisement of Resolution Deciding to Prepare a Town Planning Scheme.

Midland Town Planning Scheme.

T.P.B. 853/2/7/1, Vol. 2.

NOTICE is hereby given that the Town Council of Midland on 17th January, 1967, passed the following Resolution:—

Resolved that the Council, in pursuance of section 7 of the Town Planning and Development Act, 1928 (as amended), prepare the above Town Planning Scheme with reference to an area situate wholly within the Town of Midland and enclosed within the inner edge of red border on a plan now produced to the Council and marked and certified Town Clerk to Council under his hand dated the seventeenth day of January, 1967, as "Map No. 1", and that such resolution has been approved by the Hon. Minister for Town Planning.

Dated this 6th day of April, 1967.

M. K. McAULIFFE, Acting Secretary, Town Planning Board.

TOWN PLANNING AND DEVELOPMENT ACT, 1928-1965.

Advertisement of Approved Scheme Amendment. Town of Bunbury Town Planning Scheme No. 3.

T.P.B. 853/6/2/7, Pt 7.

IT is hereby notified for public information, in accordance with section 7 of the Town Planning and Development Act, 1928-1965, that the Hon. Minister for Town Planning approved the Town of Bunbury Town Planning Scheme Amendment on the 3rd day of April, 1967.

Amendment No. 34.

- (a) Rezoning Lot 1, Beach Road from "Residential" to "Special Use—Laundromat;" and
- (b) Rezoning Lot 2, Beach Road from "Residential" to "Local Shopping."

I. M. ROBERTSON, Acting Mayor.

W. J. CARMODY, Town Clerk.

TOWN PLANNING AND DEVELOPMENT ACT, 1928-1965.

Townsite of Lancelin.

IN accordance with the provisions of subsection (2) of section 7B of the Town Planning and Development Act, 1928-1965, and by direction of the Minister for Town Planning, a summary as set out hereunder of the Shire of Gingin Interim Development Order No. 1 made pursuant to the provisions of section 7B of that Act is hereby published for general information

Summary.

- 1. The Shire of Gingin Interim Development Order No. 1 contains provisions, inter alia—
 - (a) That the order applies to that part of the Shire of Gingin specified in the order.
 - (b) That, subject as therein stated, the Gingin Shire Council is the authority responsible for its administration.
 - (c) That the carrying out of certain development on land within the scope of the order without approval as stated therein is prohibited.
 - (d) Relating to the application for, and grant of approval for, development other than development permitted by the order.
 - (e) Relating to development by a public authority.
 - (f) Relating to certain development permitted by this order.
 - (g) Relating to the continuance of the lawful use of land and buildings.
 - (h) Relating to appeals against refusal of approval for development or against conditions subject to which approval to carry out development is granted.
- 2. Copies of the order are available for inspection by any person free of charge, at the offices of the Gingin Shire Council and at the office of the Town Planning Board, 33 Mount Street, Perth, during the ordinary hours of business.
- 3. The order has effect from and after the publication of the summary in the Government Gazette.

N. H. V. WALLACE, Shire Clerk.

TOWN PLANNING AND DEVELOPMENT ACT, 1928-1965.

Advertisement of Approved Scheme Amendment Shire of Busselton—Town Planning Scheme.

T.P.B. 853/6/6/1, Vol. 2, Pt "I".

IT is hereby notified for public information, in accordance with section 7 of the Town Planning and Development Act, 1928-1965, that the Hon. Minister for Town Planning approved the Shire of Busselton Town Planning Scheme Amendment on the 11th April, 1967.

Amendment No. 8.

- (a) Rezoning Part Lot 1 of Sussex Location 13, Marybrook, from "Rural" to "Residential".
- (b) Rezoning Lot 72 of Part Lot 2 of Sussex Location 256, Abbey, from "Residential" to "Group Residential".
- (c) Rezoning Part Lot 5, Bussell Highway, Busselton, from "Residential" to "Business".

F. H. JOLLIFFE, President.

T. McCULLOCH, Shire Clerk.

TOWN PLANNING AND DEVELOPMENT ACT, 1928-1965.

Advertisement of Approved Scheme Amendment. City of South Perth Town Planning Scheme No. 1. T.P.B. 853/2/11/3.

IT is hereby notified for public information, in accordance with section 7 of the Town Planning and Development Act, 1928-1965, that the Hon. Minister for Town Planning approved the City of South Perth Town Planning Scheme Amendment on the 11th day of April, 1967.

CITY OF SOUTH PERTH.

Amendments to City of South Perth Town Planning Scheme No. 1.

A. The Planning Scheme Map (Annotated Map No. 3) contained in the Second Schedule to the City of South Perth Town Planning Scheme No. 1 is amended in manner following:

By colouring that portion of Lot 4 of Perth Suburban Lot 53 Esplanade immediately South of Sewerage Easement Brown with a Blue border and by colouring that portion of the said Lot immediately North of such Easement

B. The text of City of South Perth Town Planning Scheme No. 1 is amended in the following manner:

1. Clause 15 is amended by adding after sub-

clause (ii) (g) new subclauses-

- (h) Private hotels and motels provided that at least 50 per cent. of the ground floor is used or reserved for use solely for the purpose of shops as in sub-clause (a) hereof, offices, hotels, registered clubs, service stations, or service industries as in subclause (f) hereof.
- (i) Swimming Pools.
- (j) Outbuildings.(k) Tennis Courts.
- 2. Clause 36 (a) is amended by deleting the words "special business zone, residential zone" in lines 1 and 2 thereof.
- 3. After the end of clause 38 a new clause 38A is added-
 - 38A Garages, Carports and Outbuildings. Notwithstanding the provisions of Clause 38 hereof the responsible authority may in its
 - discretion give permission —

 (a) For the erection of carports in front of the building set back line where the configuration of the ground or other special features render it impossible or impracticable to erect such carport in any other position.
 - (b) For the erection of garages or outbuildings on adjoining sites so that the same immediately abut on divisional boundaries and or share a common wall.
 - (c) For the erection of garages or out-buildings in the following zones:— Multi Storey Zone A, Multi Storey Zone B,

Residential Zone A,

on the rear boundary of a site where such rear boundary also forms the rear boundary of an adjoining site.

- (d) For the erection of a carport with completely open sides to within 2 ft. 6 in., of side or rear boundaries.
- 4. Clause 40 is amended by adding a new

paragraph at the end of subclause (e)—
Provided that names and numbers of buildings may be fixed to the facades of the building in letters or numbers up to 12 in. in width and height with the permission of the responsible authority.

Adopted by resolution of the Council of City of South Perth at an ordinary meeting of the Council held on 22nd day of February, 1967.

W. C. G. THOMAS, Mayor.

J. HARRINGTON, Town Clerk.

PUBLIC WORKS DEPARTMENT.

Tenders, closing at Perth at 2.30 p.m. on the dates mentioned hereunder, are invited for the following works.

Tenders are to be addressed to "The Hon. Minister for Works, c/o Contract Office, Public Works Department, corner King's Park Road and Havelock Street, West Perth," and are to be endorsed

The highest, lowest, or any tender will not necessarily he accented

Contract No.	Project	Closing Date	Conditions now Available at
16384	Port Hedland Harbour— Land Backed Berth	1967 Apr. 18	P.W.D., Perth
16411	Mount Magnet Hospital— Minor Additions	Apr. 18	P.W.D., Perth P.W.D., Geraldton Mining Registrar, Mount Magnet
16412	Brunswick Junction Primary School—Efflu- ent Disposal Scheme	Apr. 18	P.W.D., Perth P.W.D., Bunbury
16413	Bunbury—Parkfield Hospital—Re-roofing	Apr. 18	P.W.D., Perth P.W.D., Bunbury
16414	Bentley—W.A. Institute of Technology—Stage 3 —Vinyl Floor Tiles	Apr. 18	P.W.D., Perth
16415	Albany Court House—In- ternal Repairs and Reno- vations, 1967	Мау 2	P.W.D., Perth P.W.D., Albany
16416	Carnarvon Hospital— Nurses' Quarters—Ad- ditions	May. 9	P.W.D., Perth P.W.D., Carnarvon P.W.D., Geraldton
16417	Jardee School—Repairs and Renovations, 1967	May 2	P.W.D., Perth P.W.DA.D., Bur bury Court House, Manj mup
16418	Wiluna Agricultural Re- search Station (Lake Way Hotel)—Additional Flat Accommodation and Repairs and Reno- vations	May 2	P.W.D., Perth P.W.D., Geraldton Police Station, Wilun
16419	Wokalup Research Sta- tion—Repairs and Reno- vations	May 9	P.W.D., Perth P.W.D., Bunbury Clerk of Courts, Har vey
16420	Cunderdin Junior High School—Fepairs and Renovations	Мау 9	P.W.D., Perth P.W.D., Northam Police Station, Cur derdin
16421	Medina Vegetable Re- search Station — New Amenities Block	May 2	P.W.D., Perth
16422	Merredin Senior High School — Repairs and Renovations	May 9	P.W.D., Perth P.W.D., Merredin
16423	Bentley—W.A. Institute of Technology—Stage III—Main and Sub- Main Switchboards	Мау 2	P.W.D., Perth
16424	Bentley—W.A. Institute of Technology—Stage III—Suspended Metal Pan Ceilings	May 2	P.W.D., Pertli
16425	Bentley—W.A. Institute of Technology—Stage III—Demountable Par- titions and Joinery Items	May 2	P.W.D., Perth
16426	North-West Division— Government Dwellings —Solar Hot Water Installation	May 16	P.W.D., Perth P.W.D., Geraldton P.W.D., Port Hed land
16427	Wongan Hills Hospital— Regional Maintenance Officers' Quarters—New Laundry, Bathroom, Toilet, and Repairs and Renovations	Мау 9	P.W.D., Perth P.W.D., Northam Police Station, Won gan Hills
16428	Wongan Hills Hospital— New External Fire Ser- vice	May 9	P.W.D., Perth P.W.D., Northam Police Station, Wongan Hills

^{* \$50} deposit on documents.

By order of the Hon. Minister for Works,

J. McCONNELL. Under Secretary for Works.

PUBLIC WORKS ACT, 1902-1966.

Notice of Intention to Sell Resumed Land.

L.R. 821/66; Ex. Co. 687.

NOTICE is hereby given that the pieces or parcels of land described in the schedule hereto are no longer required for the purpose for which they were resumed and are available for sale under the provisions of section 29 of the Public Works Act, 1902-1966.

A person who immediately prior to the taking of the land referred to, had an estate in fee simple in that land may, within 3 months after the publication of this notice in the Gazette and in accordance with the provisions of section 29 (3) of the Public Works Act, 1902-1966 apply to the Minister for Works at the Office of the Department of Public Works, for an option to purchase the land, but such application shall be subject to the provisions of section 29 (3) (ca) of that Act.

Dated this 5th day of April, 1967.

J. McCONNELL, Under Secretary for Works.

Schedule.

Portion of Canning Location 2 being part of Lot 12 on Diagram 15789 (as is now contained in Plan 7655) and being part of the land contained in Certificate of Title Volume 1136, Folio 989.

Portion of Canning Location 2 being part of Lot 17 on Diagram 19456 (as is now contained in Plan 7655) being the balance of land remaining in Certificate of Title Volume 1180, folio 573.

PUBLIC WORKS ACT, 1902-1966.

Sale of Land.

L.R.O. 2070/66; Ex. Co. 686.

NOTICE is hereby given that His Excellency the Governor has authorised under section 29 (7) of the Public Works Act, 1902-1966, the sale by private contract of the land hereinafter described, such land being no longer required for the purpose for which it is held.

Land.

Portion of Swan Location 1419 being Lot 191 on Plan 3670 Certificate of Title Volume 689, folio 72.

Dated this 5th day of April, 1967.

J. McCONNELL, Under Secretary for Works.

PUBLIC WORKS ACT, 1902-1966.

Sale of Land.

L.R.O. 1481/66; Ex. Co. 684.

NOTICE is hereby given that His Excellency the Governor has authorised under section 29 (7) of the Public Works Act, 1902-1966, the sale by private contract of the land hereinafter described, such land being no longer required for the purpose for which it is held.

Land.

Portion of Canning Location 2 being the balance of Lot 248 on Plan 3510 contained in Certificate of Title Volume 679, folio 6.

Dated this 5th day of April, 1967.

J. McCONNELL, Under Secretary for Works.

M.R.D. 67/65

Main Roads Act, 1930-1966; Public Works Act, 1902-1966

NOTICE OF INTENTION TO TAKE OR RESUME LAND

THE Minister for Works hereby gives notice, in accordance with the provisions of section 17 (2) of the Public Works Act, 1902–1966, that it is intended to take or resume, under section 17 (1) of that Act, the piece or parcel of land described in the Schedule hereto, and being all in the Williams District, for the purpose of the following public work, namely, deviating Toolibin-Narrogin Road, and that the said piece or parcel of land is marked off on Plan M.R.D., W.A. 1262, which may be inspected at the Office of the Commissioner of Main Roads, Malcolm Street, Perth.

SCHEDULE

No.	Owner or Reputed Owner	Occupier or Reputed Occupi	Description	Area
1	Ronald Leslie Shaddick	R. L. Shaddick	Portion of Williams Location 13873 (Certificate of Title Volume 1222, Folio 821)	a. r. p. 1 2 16 (approx.)

This notice supersedes Item 1 of the Notice of Intention to Resume which appeared in the Government Gazette dated 17th March, 1967, on page 770.

Dated this 12th day of April, 1967.

F. PARRICK,

Secretary, Main Roads.

M.R.D. 920/62-2

Main Roads Act, 1930-1966; Public Works Act, 1902-1966

NOTICE OF INTENTION TO TAKE OR RESUME LAND

THE Minister for Works hereby gives notice, in accordance with the provisions of section 17 (2) of the Public Works Act, 1902–1966, that it is intended to take or resume, under section 17 (1) of that Act, the piece or parcel of land described in the Schedule hereto, and being in the Wilson District, for the purpose of the following public work, namely, truncation of Riverton Street at Wendourie Road, and that the said piece or parcel of land is marked off on Plan M.R.D., W.A. 2540, which may be inspected at the Office of the Commissioner of Main Roads, Malcolm Street, Perth.

SCHEDULE

No.	Owner or Reputed Owner	Occupier or Reputed Occupier	Description	Area
1	John Henry Roy Trestrail	J. H. R. Trestrail	Portion of Canning Location 1, being Part Lot 115 as on Diagram 23802 (Certificate of Title Volume 1218, Folio 516)	a. r. p. 0 0 1.26 (approx.)

Dated this 12th day of April, 1967.

F. PARRICK,

Secretary, Main Roads.

M.R.D. 668/67

Main Roads Act, 1930-1966; Public Works Act, 1902-1966

NOTICE OF INTENTION TO TAKE OR RESUME LAND

THE Minister for Works hereby gives notice, in accordance with the provisions of section 17 (2) of the Public Works Act, 1902–1966, that it is intended to take or resume, under section 17 (1) of that Act, the pieces or parcels of land described in the Schedule hereto, and being all in the Coorow District, for the purpose of the following public work, namely, widening Moora-Geraldton Road, and that the said pieces or parcels of land are marked off on Plan M.R.D., W.A. 2803, which may be inspected at the Office of the Commissioner of Main Roads, Malcolm Street, Perth.

SCHEDULE

No.	Owner or Reputed Owner	Occupier or Reputed Occupier	Description	Area
1	Crown	Vacant	Portion of Coorow Town Lot, being Part Lot 89 (Certificate of Title Volume 1282, Folio 552)	a. r. p. 0 3 19 (approx.)
2	Carnamah Road Board	Carnamah Road Board	Portion of Victoria Location 2023, being Part of Lot M1640 as on Diagram 7223	0 2 4 (approx.)
3	Leo August Croft	L. A. Croft	(Certificate of Title Volume 959, Folio 106) Part of Victoria Location 2023, being Part Lot M1958 as on Diagram 11551 (Certificate of Title Volume 1100, Folio 582)	0 0 11 (approx.)
4	Blanche Amelia Bothe and Richard Baxter Bothe	B. A. Bothe and R. B. Bothe	Portion of Victoria Location 2023, being part of Lot M1068 as on Plan 4113 (Certificate of Title Volume 1265, Folio 570)	1 3 31 (approx.)

Dated this 12th day of April, 1967.

F. PARRICK, Secretary, Main Roads.

M.R.D. 874/67

Main Roads Act, 1930-1966; Public Works Act, 1902-1966

NOTICE OF INTENTION TO TAKE OR RESUME LAND

THE Minister for Works hereby gives notice, in accordance with the provisions of section 17 (1) of the Public Works Act, 1902–1966, that it is intended to take or resume, under section 17 (1) of that Act, the piece or parcel of land described in the Schedule hereto, and being in the Canning District, for the purpose of the following public work, namely, truncation of Welshpool Road at Railway Crescent, and that the said piece or parcel of land is marked off on Plan M.R.D., W.A. 2721, which may be inspected at the Office of the Commissioner of Main Roads, Malcolm Street, Perth.

SCHEDULE

No.	Owner or Reputed Owner	Occupier or Reputed Occupier	Description	Area
1	The Public Trustee in and for the State of Western Australia, the Executor of the Estate of Godfrey John Dixon (deceased)	The Public Trustee in and for the State of Western Australia, the Executor of the Estate of Godfrey John Dixon (deceased)	Portion of Canning Location 2, being Part Lot 429 as on Plan 2132 (Certificate of Title Volume 1085, Folio 731)	a. r. p. 0 0 0.21 (approx.)

Dated this 12th day of April, 1967.

F. PARRICK, Secretary, Main Roads.

METROPOLITAN WATER SUPPLY, SEWERAGE AND DRAINAGE BOARD.

Notice of Intention.

M.W.B. 819081/67.

NOTICE is hereby given of the intention of the Metropolitan Water Supply, Sewerage and Drainage Board to undertake the construction of the works hereinafter described by virtue of the powers contained under the provisions of the Metropolitan Water Supply, Sewerage and Drainage Act, 1909-1965.

Metropolitan Water Supply.
Shire of Perth.

Proposed eighteen inch reinforced concrete northern outlet main from the North Scarborough High Level Tower. Description of Proposed Works.

The construction of an eighteen inch reinforced concrete main approximately two thousand three hundred feet in length.

The Localities in which the Proposed Works will be Constructed or Provided.

Commencing at the North Scarborough High Level Tank and proceeding in a northeasterly direction along the twenty-five link reserve (Swan Location 7444) to and across Karrinyup Road; thence in a northwesterly direction along Karrinyup Road to and across Burroughs Road; thence in a northeasterly direction along Burroughs Road to Elsworthy Place and terminating thereat. The above works and localities are shown on the plan M.W.B. 9713.

The Purposes for which the Proposed Works are to be Constructed or Provided.

To supply additional housing development in the North Scarborough High Level System. The Times when and place at which Plans, Sections and Specifications may be Inspected.

At the office of the Metropolitan Water Supply, Sewerage and Drainage Board, corner King's Park Road and Havelock Street, West Perth, for one month on and after the 14th day of April, 1967, between the hours of 9 a.m. and 3.30 p.m.

G. SAMUEL, General Manager and Secretary.

METROPOLITAN WATER SUPPLY, SEWERAGE AND DRAINAGE BOARD.

Notice of Intention.

M.W.B. 489341/67.

NOTICE is hereby given of the intention of the Metropolitan Water Supply, Sewerage and Drainage Board to undertake the construction of the works hereinafter described by virtue of the powers contained under the provisions of The Metropolitan Water Supply, Sewerage and Drainage Act, 1909-1965.

Metropolitan Main Drainage. Riverton Drainage Area.

Beatrice Avenue Main Drain—Section 3. Description of Proposed Works.

Construction of a compensating basin, open channel and pipe drains approximately 3700 feet in length betwen Apsley Road, Sixth Avenue, Acanthus Road and Aster Avenue. The above works together with all other apparatus necessary for the undertaking.

The Localities in which the Proposed Works will be Constructed or Provided.

Portion of the Shire of Canning as more particularly described hereunder and shown on plan M.W.B. 9732. Commencing at the northern boundary of Apsley Road near the western boundary of lot 1217 Apsley Road and proceeding in a northerly direction through the said lot 1217 and the drain reserve between lot 1217 and lot 68 Apsley Road, for a distance of approximately 125 feet; thence proceeding in a northwesterly and northerly direction along the drainage reserve situate in the said lot 68 and adjacent to lots 64 to 67, inclusive, Morrison Way; thence continuing northerly through the said reserve through lot 61, Jilgy Road, to the southern boundary of lot 50 Rhonda Avenue; thence continuing in an easterly direction within the drain reserve adjacent to the southern boundary of lots 50, 49 and 48 Rhonda Avenue and continuing through lot 1208 Acanthus Road and across a right of way into the proposed compensating basin site—within the northwestern corner of lot 27 Appley Road: thence continuing in an exterior Apsley Road; thence continuing in an easterly direction through the drain reserve adjacent to the northern boundary of the said lot 27 and a right of way; thence continuing across a further right of way into and through lot 1 Acanthus Road, to a drain reserve situate between lots 1 and 2 Acanthus Road; thence proceeding along the said drain reserve in a northerly direction to and into Acanthus Road; thence easterly along Acanthus Road to the boundary of lots 1149 and 1150 on the northern side of Acanthus Road to join the existing Beatrice Avenue Main Drain, Section 2.

The Purpose for which the Proposed Works are to be Construced or Provided.

To provide main outlet drainage for the area through which the drain passes.

The Times when and Place at which Plans, Sections, and Specifications may be Inspected.

At the office of the Metropolitan Water Supply, Sewerage and Drainage Board, corner of Havelock Street and Kings Park Road, Perth, for one month on and after the 14th day of April, 1967, between the hours of 9 a.m. and 3.30 p.m.

G. SAMUEL, General Manager and Secretary.

SHIRE OF MANJIMUP.

STATEMENT OF RECEIPTS AND PAYMENTS FOR THE YEAR ENDED 30th JUNE, 1966 Receipts

			Rec	eipts				•
70 . 1								00.007.00
Rates		••••	••••	••••	••••	••••	••••	89,237.38
		••••	••••	••••	••••	••••	••••	104,644.95 47,707.62 67,192.50
Government Gr	ants	····	••••	••••	••••	••••	••••	87 109 50
Central Road I	Tust r	una -	••••	••••	••••	••••	••••	4,980.85
Sonitation Char	roberri		••••	••••	••••	••••	••••	4.347.47
Sanitation Char Fines and Pena	lties		••••	••••	••••			4,347.47 2,419.76
Cemeteries Rec	eints		••••					495.15
Vermin Receipt	ts.							876.14
								2,494.08
All Other Reve								5,821.76
Other Receipts								9,981.60
Other Receipts Fund Transfers				••••				52,066.00
							-	
Total	Receip	ts						\$392,265.26
							-	
			Pay	ments				
Administration-								\$
Staff								20,131.76
								1,984.09
Debt Service								20,131.76 1,984.09 64,278.64 163,285.38
Public Works a Town Planning	and Se	rvices						163,285.38
Town Planning	Contr	ol		****	••••	••••		17.00
Health Services		••••			••••	••••		4.665.26
Sanitation				••••		••••	••••	6,307.99 60.62
Other Health I	Paymer	ıts	••••	••••	••••	••••	••••	60.62
Vermin Service	S	••••	••••		••••	••••	••••	2,588.89
Bush Fire Con	trol	••••	••••	••••	••••	••••	••••	
Traffic Control	••••	••••	••••	••••	••••	••••	••••	13,916.16
Licence Plates Traffic Summon			••••	••••	••••	••••	••••	1,149.49
Crance Summon	us Cosi	aS	••••	••••	••••	••••	••••	1,241.15
Cemeteries	Orrowho	odo /T	 nolloos	(Fo.t.	••••	••••	••••	449.51
Public Works Plant, Machine Fuels and Oils Materials (Una	ew and	us (U	папоса	itea)	••••	••••	••••	
Trole and Oile	1 J 2 11000	tions		••••	••••	••••	••••	10,048.92 Cr. 1,250.48
Motorials (Tina	High ter	illons		••••	••••	••••		
Payment to C.	RTF	hind				••••		40 147 00
Donations and	Grants	unu		••••		••••		40,147.00 6,326.32
Other Works a	nd Ser	vices						6,899.00
Other Works a Transfers to R	eserves							
TIGHTOTO TO TO	ke and	Sarvie			••••			
All Other Wor			es					239.28
All Other Wor	enditur	e per viv	es					239.28
All Other Wor All Other Exp	enditur	e						239.28 813.51
	enditur Payme							239.28 813.51
								239.28
				••••				\$369,672.21
Total	Payme	ents	 SUM					\$369,672.21
Total Credit Balance	Payme	ents	 SUM					\$369,672.21
Total Credit Balance Receipts	Payme	nts July,	 SUM	 MARY 				\$369,672.21 \$369,672.21 \$5,472.84 \$92,265.26
Total Credit Balance	Payme	nts July,	 SUM 1965	 MARY 	 7			\$369,672.21
Total Credit Balance Receipts Payments	at 1st	onts July,	 SUM 1965 	 MARY 	 7 			\$39.28 813.51 \$369,672.21 \$ 5,472.84 392,265.26 369,672.21
Total Credit Balance Receipts	at 1st	onts July,	 SUM 1965 	 MARY 	 7			\$39.28 813.51 \$369,672.21 \$5,472.84 392,265.26 369,672.21
Total Credit Balance Receipts Payments Credit Balance	at 1st	July, th Jun	 SUM 1965 e, 1960	 MARY 3	 7			\$ 813.51 \$869,672.21 \$ 5,472.84 \$ 392,265.26 \$69,672.21 \$28,065.89
Total Credit Balance Receipts Payments Credit Balance	at 1st	July, th Jun	 SUM 1965 e, 1960 EET A	 MARY 3	 7			\$ 813.51 \$869,672.21 \$ 5,472.84 \$ 392,265.26 \$69,672.21 \$28,065.89
Total Credit Balance Receipts Payments Credit Balance	at 1st	July, th Jun	 SUM 1965 e, 1960 EET A	 MARY 3	 7			\$39.28 813.51 \$869,672.21 \$5,472.84 \$92,265.26 \$69,672.21 \$28,065.89
Total Credit Balance Receipts Payments Credit Balance	at 1st at 30t	ents July, th Jun E SH	SUM 1965 e, 1966 EET A	MARY 3 S AT ssets	 7 30th	 JUNE,		\$ 813.51 \$869,672.21 \$ 5,472.84 \$92,265.26 \$69,672.21 \$28,065.89
Total Credit Balance Receipts Payments Credit Balance BA	at 1st at 30t ALANC	ents July, th Jun E SHI	 SUM 1965 e, 1966 EET A	MARY 3 S AT ssets	7 30th	 JUNE,		\$39.28 813.51 \$369,672.21 \$5,472.84 392,265.26 369,672.21 \$28,065.89 6 \$44,403.95
Total Credit Balance Receipts Payments Credit Balance BA Current Non-current	at 1st at 30t ALANC	ents July, th Jun E SH	SUM 1965 e, 1966 EET A	MARY 3 S AT ssets	 7 30th	 JUNE,	196	\$ 813.51 \$869,672.21 \$ 5,472.84 \$ 922,265.26 \$ 69,672.21 \$ 28,065.89 6 \$ 84,403.95 \$ 69,816.54
Current Non-current Deferred Asset	at 1st at 30t ALANC	ents July, th Jun E SHI	 SUM 1965 e, 1966 EET AA 	 MARY 3 ssets 	 7 30th	 JUNE,	196	\$39.28 813.51 \$369,672.21 \$5,472.84 392,265.26 369,672.21 \$28,065.89 6 \$4,403.95 69,816.54 38,023.60
Total Credit Balance Receipts Payments Credit Balance BA Current Non-current	at 1st at 30t ALANC	ents July, th Jun E SH	SUM 1965 e, 1966 EET A	MARY 3 S AT ssets	 7 30th	 JUNE,	196	\$ 813.51 \$869,672.21 \$ 5,472.84 \$92,265.26 \$69,672.21 \$28,065.89 6 \$ 84,403.95 \$ 69,816.54 \$8,023.60
Credit Balance Receipts Payments Credit Balance BA Current Non-current Deferred Asset Fixed Assets	at 1st at 30t ALANC	ents July, th Jun E SHI	SUM 1965 e, 1966 EET A A	MARY 3 S AT ssets	 7 30th	 JUNE,	196	\$39.28 813.51 \$869,672.21 \$5,472.84 392,265.26 369,672.21 \$28,065.89 6 \$4,403.95 69,816.54 38,023.60 363,229.73
Credit Balance Receipts Payments Credit Balance BA Current Non-current Deferred Asset Fixed Assets	at 1st at 30t ALANC	ents July, th Jun E SHI	 SUM 1965 e, 1966 EET AA 	 MARY 3 ssets 	 7 30th	 JUNE,	196	\$39.28 813.51 \$869,672.21 \$5,472.84 392,265.26 369,672.21 \$28,065.89 6 \$4,403.95 69,816.54 38,023.60 363,229.73
Credit Balance Receipts Payments Credit Balance BA Current Non-current Deferred Asset Fixed Assets	at 1st at 30t ALANC	ents July, th Jun E SHI	 SUM 1965 e, 1966 EET A A 	 MARY 8 s AT ssets 	 7 30th	 JUNE,	196	\$39.28 813.51 \$869,672.21 \$5,472.84 392,265.26 369,672.21 \$28,065.89 6 \$4,403.95 69,816.54 38,023.60 363,229.73
Credit Balance Receipts Payments Credit Balance BA Current Non-current Deferred Asset Fixed Assets	at 1st at 30t ALANC	ents July, th Jun E SHI	SUM 1965 e, 1966 EET A A	 MARY 8 s AT ssets 	 7 30th	 JUNE,	196	\$139.28 \$13.51 \$869,672.21 \$5,472.84 \$92,265.26 \$69,672.21 \$28,065.89 6 \$4,403.95 69,816.54 38,023.60 363,229.73 \$555,473.82
Total Credit Balance Receipts Payments Credit Balance BA Current Non-current Deferred Asset Fixed Assets Total	at 1st at 30t ALANC s Assets	ents July, bh Jun E SH	SUM 1965 e, 1966 EET A Liabil	 MARY 8 s AT ssets 	30th	 JUNE,	196	\$139.28 \$13.51 \$869,672.21 \$5,472.84 \$92,265.26 \$69,672.21 \$28,065.89 6 \$4,403.95 69,816.54 38,023.60 363,229.73 \$555,473.82
Credit Balance Receipts Payments Credit Balance BA Current Non-current Deferred Assets Fixed Assets Total	at 1st at 30t ALANC s Assets	ents July, th Jun E SHI	 SUM 1965 e, 1966 EET A A 	MARY 3 S. AT ssets	30th	 JUNE, 	196	\$139.28 \$13.51 \$369,672.21 \$392,265.26 \$69,672.21 \$28,065.89 6 \$4,403.95 69,816.54 38,023.60 \$69,816.54 38,023.60 \$69,816.54 38,023.60 \$69,816.54 \$69,816.54 \$69,816.54 \$69,816.54 \$69,816.54 \$69,816.55 \$
Current Non-current Non-current Non-current Unspent C.R.T	at 1st at 300 ALANC S Assets	ents July, Lunch Jun E SHI	SUM 1965 e, 1966 EET A Liabil	MARY 38 S AT ssets	30th	JUNE,	196	\$39.28 \$13.51 \$869,672.21 \$5,472.84 \$92,265.26 \$69,672.21 \$28,065.89 6 \$4,403.95 69,816.54 38,023.60 363,229.73 \$555,473.82 \$20,533.14 10,552.11 23,228.28
Credit Balance Receipts Payments Credit Balance BA Current Non-current Deferred Assets Total Current	at 1st at 300 ALANC S Assets	ents July, Lunch Jun E SHI	SUM 1965 e, 1966 Liabil	MARY 3 S AT ssets itties	30th	 JUNE,	196	\$13.51 \$369,672.21 \$5,472.84 \$92,265.26 \$69,672.21 \$28,065.89 6 \$4,403.95 69,816.54 88,023.60 363,229.73 \$555,473.82
Credit Balance Receipts Payments Credit Balance BA Current Non-current Deferred Assets Total Current Non-current Unspent C.R.T Deferred Liabi	at 1st at 30t ALANC S Assets	ents July, th Jun E SHI bntra)	SUM 1965 e, 1966 Liabil	MARY 3 S AT ssets itties	30th	JUNE,	196	\$139.28 \$13.51 \$369,672.21 \$5,472.84 \$92,265.26 \$69,672.21 \$28,065.89 6 \$4,403.95 69,816.54 38,023.60 \$69,816.54 38,023.60 \$69,816.54 38,023.60 \$69,816.54 38,023.60 \$69,816.54 38,023.60 \$69,816.54 38,023.60 \$69,816.54 38,023.60 \$69,816.54 38,023.60 \$69,816.54 38,023.60 \$69,816.54 38,023.60 \$69,816.54
Credit Balance Receipts Payments Credit Balance BA Current Non-current Deferred Assets Total Current Non-current Unspent C.R.T Deferred Liabi	at 1st at 300 ALANC S Assets	ents July, th Jun E SHI bntra)	SUM 1965 e, 1966 Liabil	MARY 3 S AT ssets itties	30th	JUNE,	196	\$39.28 \$13.51 \$869,672.21 \$5,472.84 \$92,265.26 \$69,672.21 \$28,065.89 6 \$4,403.95 69,816.54 38,023.60 363,229.73 \$555,473.82 \$20,533.14 10,552.11 23,228.28
Credit Balance Receipts Payments Credit Balance BA Current Non-current Deferred Assets Total Current Non-current Unspent C.R.T Deferred Liabi	at 1st at 30t ALANC S Assets	ents July, th Jun E SHI bntra)	SUM 1965	MARY 3 3 S AT	77 30th	 JUNE,	196	\$139.28 \$13.51 \$369,672.21 \$5,472.84 \$92,265.26 \$69,672.21 \$28,065.89 6 \$4,403.95 69,816.54 38,023.60 \$69,816.54 38,023.60 \$69,816.54 38,023.60 \$69,816.54 38,023.60 \$69,816.54 38,023.60 \$69,816.54 38,023.60 \$69,816.54 38,023.60 \$69,816.54 38,023.60 \$69,816.54 38,023.60 \$69,816.54 38,023.60 \$69,816.54
Credit Balance Receipts Payments Credit Balance BA Current Non-current Deferred Assets Total Current Non-current Unspent C.R.T Deferred Liabi	at 1st at 30t ALANC S Assets	ents July, th Jun E SHI bntra)	SUM 1965		77 30th	 JUNE,	196	\$13.51 \$369,672.21 \$5,472.84 \$92,265.26 \$69,672.21 \$28,065.89 6 \$4,403.95 69,816.54 38,023.60 363,229.73 \$555,473.82 \$20,533.14 10,552.11 23,228.28 486,679.28 \$540,992.81
Credit Balance Receipts Payments Credit Balance BA Current Non-current Deferred Assets Total Current Non-current Unspent C.R.T Deferred Liabi Total	at 1st at 30t ALANC S Assets	ents July, th Jun E SHI Loan tties	SUM 1965 6, 1966 Liabil SUM		30th	JUNE,	196	\$139.28 \$13.51 \$369,672.21 \$392,265.26 \$69,672.21 \$28,065.89 6 \$4,403.95 69,816.54 38,023.60 363,229.73 \$555,473.82 20,533.14 10,552.11 23,228.28 486,679.28 \$540,992.81
Current Non-current Deferred Assets Current Total Current Total Current Total Current Total Current Total	at 1st at 30t LANC s Assets Ef. (Cilities—Liabili	ents July, th Jun th Jun	SUM SUM SUM SUM	MARY 3 S AT Sssets	77 30th	JUNE,	196	\$13.51 \$13.51 \$13.51 \$13.51 \$13.51 \$13.60,672.21 \$13.60,672.21 \$13.60,672.21 \$13.60,672.21 \$13.60,672.21 \$13.60,816.54 \$13.60,81
Credit Balance Receipts Payments Credit Balance BA Current Non-current Deferred Assets Total Current Non-current Unspent C.R.T Deferred Liabi Total	at 1st at 30t LANC s Assets Ef. (Cilities—Liabili	ents July, th Jun E SHI Loan tties	SUM 1965 6, 1966 Liabil SUM		30th	JUNE,	196	\$13.51 \$13.51 \$13.51 \$13.51 \$13.51 \$13.60,672.21 \$13.60,672.21 \$13.60,672.21 \$13.60,672.21 \$13.60,672.21 \$13.60,816.54 \$13.60,81
Credit Balance Receipts Payments Credit Balance BA Current Non-current Deferred Assets Total Current Non-current Unspent C.R.D Deferred Liabi Total Total Assets Total Liabilitie	at 1st at 30t LANC S Assets Liabili	ents July, th Jun th Jun	SUM 1965 A Liabil SUM	MARY 3 S. S. AT	30th	JUNE,	196	\$139.28 \$13.51 \$369,672.21 \$5,472.84 \$92,265.26 \$69,672.21 \$28,065.89 6 \$4,403.95 69,816.54 38,023.60 \$69,816.54 38,023.60 \$63,229.73 \$555,473.82 \$20,533.14 10,552.11 23,228.28 486,679.28 \$540,992.81
Current Non-current Deferred Assets Current Total Current Total Current Total Current Total Current Total	at 1st at 30t LANC S Assets Liabili	ents July, th Jun th Jun	SUM 1965 A Liabil SUM	MARY 3 S AT Sssets	77 30th	JUNE,	196	\$13.28 \$13.51 \$369,672.21 \$5,472.84 \$92,265.26 \$69,672.21 \$28,065.89 6 \$4,403.95 69,816.54 88,023.60 363,229.73 \$555,473.82 \$0,533.14 10,552.11 23,228.28 486,679.28 \$540,992.81
Credit Balance Receipts Payments Credit Balance BA Current Non-current Deferred Assets Total Current Non-current Unspent C.R. Total Total Total Assets Total Liabilitie Municipal Acce	at 1st at 30th LANC Assets F. (Cities—Liabili	ents July, Loan Loan Loan Action Action	SUM SUM SUM SUM SUM	MARY	30th	JUNE,	196	\$139.28 \$13.51 \$369,672.21 \$5,472.84 \$92,265.26 \$69,672.21 \$28,065.89 6 \$4,403.95 69,816.54 38,023.60 \$69,816.54 38,023.60 \$63,229.73 \$555,473.82 \$20,533.14 10,552.11 23,228.28 486,679.28 \$540,992.81
Credit Balance Receipts Payments Credit Balance BA Current Non-current Deferred Assets Total Current Non-current Unspent C.R.D Deferred Liabi Total Total Assets Total Liabilitie	at 1st at 30th LANC Assets F. (Cities—Liabili	ents July, Loan Loan Loan Action Action	SUM SUM SUM SUM SUM	MARY	30th	JUNE,	196	\$13.51 \$13.51 \$13.51 \$13.51 \$13.51 \$13.60,672.21 \$13.605.89 \$13.605.89 \$14.403.95 \$13.605.89 \$13.605.89 \$13.605.89 \$13.605.89 \$13.605.89 \$13.605.89 \$13.605.89 \$13.605.89 \$13.605.89 \$13.605.89 \$13.605.89 \$13.605.89 \$13.605.89 \$14.481.01
Credit Balance Receipts Payments Credit Balance BA Current Non-current Deferred Assets Total Current Non-current Unspent C.R. Total Total Total Assets Total Liabilitie Municipal Acce	at 1st at 30th LANC Assets F. (Cities—Liabili	ents July, Loan Loan Loan Action Action	SUM SUM SUM SUM SUM	MARY	30th	JUNE,	196	\$139.28 \$13.51 \$369,672.21 \$5,472.84 \$92,265.26 \$69,672.21 \$28,065.89 6 \$4,403.95 69,816.54 38,023.60 \$69,816.54 38,023.60 \$63,229.73 \$555,473.82 \$20,533.14 10,552.11 23,228.28 486,679.28 \$540,992.81

m. DUNN, Shire Clerk.

I certify having examined the books and accounts of the Shire of Manjimup; also compared the Statement of Receipts and Payments, Adjustment Account, and Balance Sheet also supporting Statements, numbered Forms 6 to 8, both inclusive, and found same to be correct, in accordance with the books, accounts and documents produced, subject to my report.

J. L. AHERN, Government Inspector of Municipalities.

SHIRE OF KONDININ.

STATEMENT OF RECEIPTS AND PAYMENTS FOR THE YEAR ENDED 30th JUNE, 1966

Receipts										
								\$		
Rates			••••	••••	••••	••••		74,655.35		
Licences					••••	••••		24,258.41		
Government								61,152.29		
Central Road	l Trust	Fun	d-Grants					14,838.35		
Income from	Proper	ty						6,131.38		
Sanitation C	harges	٠						2,000.57		
Fines and P	enalties						****	512.98		
Cemetery Re	ceints							44.00		
Vermin Rece								86.78		
Other Fees			••••					301.45		
Transfers fro			Concerns-			••••		001.10		
Kondinin								13.838.32		
Hyden Ele			••••	••••	••••	••••	••••	813.69		
All Other R			••••	••••	••••	••••	••••	21,805.19		
An Other R	evenue	••••	••••	• • • •		••••	••••	21,805.19		
m							-	2000 100 70		
Tota	al Recei	ıpts	••••	••••	••••	••••	••••	\$ 220 , 438.7 6		

	Pay	ments				
Administration—						\$
Staff Section	••••	••••		****	••••	10,938.72
Membership Section	••••	••••	••••	••••	••••	1,634.99
Debt Service	••••	••••		••••		28,929.96
Public Works and Services			····	••••		89,956.37
Buildings—Construction, Eq	uipmer	it and	Mainte	enance	••••	39,806.03
Town Planning		••••			••••	122.10
Sanitation		••••			••••	2,648.29
Vermin Services						675.32
Bushfire Control		••••				610.48
Traffic Control						1,917.46
Cemeteries						370.41
Purchase of Plant, etc.						12,496.69
Payment to C.R.T. Fund						10,590.91
Donations and Grants-						,
Statutory						20.00
Non-Statutory						276.32
Trading Undertaking Inves	tment (Capita	al Adv	ances)-	_	
Kondinin Electricity	••••					2,529.99
Karlgarin Electricity						1,426.20
All Other Expenditure						4,179.30
Total Payments						\$209,129.54
· · · · · · · · · · · · ·					_	4
	SUM	MARY	-			
						S
Debit Balance at 1st July,	1965					24,626.01
Payments as per Statement						209,129.54
- and amounts are box someonesses	• • • • • • • • • • • • • • • • • • • •					
						233,755.55
Receipts as per Statement						220,438.76
200001pts do por Statement	••••	••••		••••		220,200.70
Debit Balance at 30th June	e. 1966					\$13,316.79
Debit Datanee at ooth ban	0, 1000	••••		••••		010,010.10
BALANCE SHI	וא מזיטרים	e am	2047 1	TTATE	1000	:
DALANUE SH.		O A T	auna a	LI IN BL.	1 24131	

BALANCE SHEET AS AT 30th JUNE, 1966

	£	i <i>ssets</i>				
Current Assets-Sundr	T Dobtors					\$ 6,141.80
**	•		****			1,212.33
	••••	••••	••••	****	••••	5,711.04
		••••		••••	••••	
		••••	••••	••••	••••	2,500.70
		••••	****	••••		268,367.76
Electricity Concern As	ssets	••••	••••	••••	••••	70,563.13
Total Assets .						\$354,496.76
	Lia	ibilitie	8			
Current Liabilities—						S
Bank Overdraft .						13,316.79
0 1 0 311			••••			5,602.79
Accrued Loan Interes		••••	••••			3,681.49
Non-current Liabilities		- d-	••••		••••	1,212.33
			••••	••••		
Deferred Liabilities—L	оап Liabiii	ty	••••	••••		230,329.64
Total Liabiliti	ies					254,143.04
	SUN	IMAR	v			
						8
Total Assets						354,496.76
Total Liabilities		••••	••••	••••		254,143.04
Total manifiles .		••••	••••	••••		201,210.01

Contingent Liability.—The amount of Interest included in Loan Debentures issued, payable over the life of the Loans, and not shown under the heading of Loan Liability, is approximately \$95,758.

Municipal Accumulation Account (Surplus)

We hereby certify that the figures and particulars above are correct.

W. G. YOUNG, President.

.... \$100,353.72

S. A. GIESE, Shire Clerk

I certify having examined the books and accounts of the Shire of Kondinin; also compared the Statements of Receipts and Payments, Working Account, and Balance Sheet, also supporting Statements, numbered from 6 to 8B inclusive, and found same to be correct, in accordance with the books, accounts and documents produced.

E. B. PEGG, Government Inspector of Municipalities.

LOCAL GOVERNMENT ACT, 1960. Shire of Bayswater

Notice of Intention to Borrow. Proposed Loan (No. 475) of \$40,000.

PURSUANT to to section 610 of the Local Government Act, 1960, the Bayswater Shire Council hereby gives notice that it proposes to borrow money, by the sale of a debenture or debentures, on the fol-lowing terms and for the following purposes: \$40,000 for a period of 25 years, at a rate of interest not exceeding 6 per cent. per annum, repayable at the office of the A.M.P. Society, Perth, in 50 equal half-yearly instalments of principal and interest. Purpose: Library building.

Plans, specifications and estimate of costs, as required by section 609, are open for inspection at the Office of the Council during business hours, for 35 days after publication of this notice.

Dated the 10th day of April, 1967.

R. A. COOK, President.

A. A. PATERSON, Shire Clerk. LOCAL GOVERNMENT ACT, 1960. Shire of Hall's Creek. Notice of Intention to Borrow Proposed Loan (No. 4) of \$12,500.

PURSUANT to section 610 of the Local Government Act, 1960, Hall's Creek Shire Council gives notice that it proposes to borrow money by the sale of a debenture or debentures, on the following terms and for the following purpose: \$12,500 for three years at the rate not exceeding 5.75 per cent. per annum, repayable by six equal payments of principal and interest. Purpose: Purchase of 7 ton tip truck and suitable loader.

Plans, specifications, estimates and a statement, etc., required by section 609 of the Act, are open for inspection at the offices of the Council during ordinary office hours, for 35 days after publication of this notice.

Dated this 31st day of March, 1967.

E. F. BRIDGE, President.

G. R. APPELBEE, Shire Clerk.

LOCAL GOVERNMENT ACT, 1960. Shire of Cunderdin. Notice of Intention to Borrow. Proposed Loan (No. 42) of \$5,000.

PURSUANT to section 610 of the Local Government Act, 1960, the Cunderdin Shire Council hereby gives notice that it is proposed to borrow money, by the sale of debentures on the following terms and for the following purpose: \$5,000, for ten (10) years at a rate of interest of \$5.75 per cent. per annum, repayable at the Bank of New South Wales Savings Bank Ltd, Cunderdin, by twenty (20) equal

half-yearly instalments of principal and interest. Purpose: Air conditioning of Shire Offices and

A statement showing details of the proposed expenditure of the money to be borrowed is open for the inspection of ratepayers at the office of the Council during normal business hours for a period of 35 days after the publication of this notice.

Dated the 10th day of April, 1967.

A. J. JASPER President.

A. S. ANDREW, Shire Clerk.

LOCAL GOVERNMENT ACT, 1960. Shire of Nyabing-Pingrup. Notice of Intention to Borrow. Proposed Loan (No. 30) of \$12,500.

PURSUANT to section 610 of the Local Government Act, 1960, the Nyabing-Pingrup Shire Council hereby gives notice that it proposes to borrow money, by the sale of a debenture or debentures, on the following terms and for the following purpose: \$12,500 for fifteen (15) years at a rate of interest of 5.875 per cent. per annum, repayable at the Commonwealth Savings Bank of Australia, Perth, by 30 equal half-yearly instalments of principal and interest. Purpose: The establishment of a municipal electricity scheme (power station) for the town of Nyabing.

Plans, specifications and estimates of cost as required by section 609 are open for inspection at the office of the Council, during normal business hours, for a period of 35 days after publication of this notice.

The half-yearly payments are to be met from a rate proposed to be levied over the Kuringup, Nyabing, Kwobrup and Badgeminup Wards of the

Dated this 14th day of April, 1967.

P. H. WEBSE,

President.

R. HOWARD SMITH, Shire Clerk.

LOCAL GOVERNMENT ACT, 1960 (Section 584)

Town of Kalgoorlie

Sale of Land for Rates

NOTICE is hereby given that default in the payment of rates for a period of not less than three years having occurred, the Town of Kalgoorlie, acting under the powers conferred by sub-section C of Division 6 of Part XXV of the Local Government Act, 1960, will offer for sale, by Public Auction, at the Banqueting Room, Kalgoorlie Town Hall, on the fifteenth day of April, 1967, at 10.30 a.m., the pieces of land specified in the Schedule hereto.

D. R. MORRISON, Town Clerk.

Schedule

Description of Land and Lot or Location Number	Street Number		tle ef.		Are	ea 	Street	Description of Improvements, if any	Name of Registered Proprietor	Name of Other Persons appearing to have an Interest	Rates Out- standing	Other Charges due on the Land
		Vol.	Fol.	a.	r.	р.					\$	
Kalgoorlie Town Lot 1398 pt	32	528	88	0	0	20	Campbell	Dwelling at present con- demned for human habi- tation. Re- serve Price, \$600	Philip John Lance of 32 Campbell Street, Kalgoorlie. Electrical Fitter	Mortgage 13463/1955 to William Thomas Perriman of 63 Lewis Street, Kalgoorlie. Plumber. Town of Kalgoorlie Caveats 60103/65 and 60104/	183.09	Septic, \$192.78
Kalgoorlie Town Lot 795	99	1034	504	0	1	0	Varden	Dwelling. Re- serve Price,	Edward Thomas James O'Connor of Se Clancy	65 Australia & New Zea- land Bank Limited	122.96	Septic, \$268.04
Kalgoorlie Town Lot R283	251	1103	156	0	0	39.6	Forrest	\$600 Vacant Land	Street, Boulder. Miner John William Green of 520 Hannan Street, Kalgoorlie. Labor-	Mortgage 2739/1962	17.57	Water Rates, \$23
Northeastern Moiety of Kal- goorlie Town Lot R680	297	1102	339	0	0	19.8	Piccadilly	Vacant Land	atory Assistant Frederick George Strauch of 13 Han- bury Street, Kal- goorlie. Carrier		14.85	Water Rates, \$25
Kalgoorlie Town Lot R278	241	179	197	0	0	39.6	Forrest	Vacant Land	Margarette McDonald of Kalgoorlie. Married		13.78	Water Rates,
Kalgoorlie Town Lot 500 pt. Northeastern Moiety	14	823	19	0	0	14	Outridge Terrace	Dwelling. Reserve Price, \$600	Woman James McKechnie Col- Ins of Walton Farm, Williams. Farmer		157.95	\$21
Kalgoorlie Town Lot R297 pt.	182	701	166	0	0	19.8	Dugan	Vacant Land	Lily Bryan of 238 Dug- an Street, Kalgoorlie.		54.09	
Kalgoorlie Town Lot R624	234	196	14	0	0	39.6	Dugan	Vacant Land	an Street, Kalgoorlie. Married Woman Thomas Willie Simpson of 320 Dugan Street, Kalgoorlie. Dairyman		25.22	Water Rates,
Kalgoorlie Town Lot R344	233	1135	436	0	0	39.6	Dugan	Vacant Land	James William Hawk- ins of 397 Hannan Street, Kalgoorlie.		6.32	\$31 Water Rates, \$13
Kalgoorlie Town Lot R350	282	1135	435	0	0	39.6	Нау	Vacant Land	Chemist James William Hawk- ins of 397 Hannan Street, Kalgoorlie. Chemist		6.32	Water Rates, \$13
Kalgoorlie Town Lot R568	297	1103	824	0	0	39.6	Hay	Vacant Land	Norman William Ham- pel, Electrician, and Gleneath Gwenieth Fay Hampel, Married Woman, both of 24 Federal Road, Kal- goorlie, as tenants in		26.95	Water Rates, \$38
Kalgoorlie Town Lot R570	293	1098	450	0	0	39.6	Hay	Vacant Land	common John Denis Treacy of 69 Bourke Street, Leederville, Scholastic Pupil, a minor born on the 20th November,		25.82	Water Rates, \$27
Kalgoorlie Town Lot R383 pt. Northeastern Moiety	207	826	121	0	0	22.6	Нау	Vacant Land	1936 Carmel Rose May Kennedy of 125 Brookman Street, Kalgoorlie. Married Woman		62.23	Water Rates, \$57.71
Northeastern Moiety of Kal- goorlie Town Lot R460	529	254	15	0	0	19.8	Hannan	Vacant Land	Catherine Danson of Kalgoorlie. Married Woman		15.70	Water Rates, \$31
Kalgoorlie Town Lot 496	406	1242	12	0	0	39.6	Egan	Dwelling. Reserve Price, \$600	Ronald Maxwell Addi- son of 406 Egan Street, Kalgoorlie. Timberman	F. E. Compton & Co. Warrant 129/66. Francis Edgar Daw, Jnr., Clarence Charles Daw and Lionel Edwin Daw as F. E. Daw & Sons, Ravensthorpe, War- rant 137/66. Bisie Marion Keevil, War- rant 138/66	97.76	Water Rates, \$23.75
Kalgoorlie Town Lot 567	243	209	80	0	0	38.5	Egan	Vacant Land	Denis Spero Kallinicos of Boulder. Green-	Commissioner of Taxa- tion, Caveat 755/	16.49	Water Rates,
Southwestern Moiety of Kal- goorlie Town Lot 674	58	225	40	0	0	20.0	Hanbury	Vacant Land	grocer Jean Boyd Beel, Widow, and John William Fimister, Merchant, both of Kalgoorlie, as Executors of the Will of John Ernest Beel, deceased	1949	6.32	\$19 Water Rates, \$14.17

TOWN OF ALBANY.

IT is hereby notified for general information that the appointment of Mr R. R. Unger as Building Surveyor for the Town of Albany has been cancelled as from Monday 3rd April, 1967.

Mr. W. A. Scott has been duly appointed Building Surveyor to the Town of Albany as from 3rd April, 1967.

F. R. BRAND, Town Clerk.

TOWN AND SHIRE OF ALBANY.

IT is hereby notified for general information that Eric Klahn has been appointed Traffic Inspector for the Town and Shire of Albany, as from 10th April, 1967.

S. H. KNIGHT, Mayor, Town of Albany. B. LANGE, President, Shire of Albany.

SHIRE OF WOODANILLING.

Local Government Model By-Laws (Removal and Disposal of Obstructing Animals and Vehicles).

IT is hereby notified that Mr E. W. Thompson, Traffic Inspector, is appointed as "Authorised Person" for the purposes of the abovementioned bylaw.

D. McCUTCHEON, Shire Clerk.

LOCAL GOVERNMENT ACT, 1960. Shire of Mandurah. Model By-law No. 7.

Removal and Disposal of Obstructing Animals or Vehicles.

IT is hereby notified for general information that for the purpose of the above by-law:—

The "appointed place" means the Council Works Depot of the Shire of Mandurah.

The "authorised person" shall be the duly appointed Engineer of the Shire of Mandurah.

K. W. DONOHOE, Shire Clerk.

SHIRE OF CAPEL.

Traffic Inspectors.

IT is hereby notified for general information that the following Bunbury Traffic Inspectors have also been appointed as Traffic Inspectors for the Shire of Capel:—

Traffic Superintendent: D. A. Trinder.

Traffic Inspectors: H. Turnor, C. Impson, T. Bowers, J. Moon, M. McCamish and T. Cavanough.

W. M. WRIGHT, Shire Clerk.

SHIRE OF PORT HEDLAND.

Dog Catcher.

IT is hereby notified for public information that Mr Peter George Hardie has been appointed Dog Catcher for the Shire of Port Hedland. The appointment to take effect from 14th April, 1967.

L. S. ROGERS, Shire Clerk.

SHIRE OF MANDURAH.

Traffic Inspector.

IT is hereby notified for general information that at a Council meeting held on the 17th January, 1967, Mr Felix Winton Timothy was appointed as a Traffic Inspector to the Shire of Mandurah.

K. W. DONOHOE, Shire Clerk.

LOCAL GOVERNMENT ACT, 1960.

Shire of Augusta-Margaret River.

Sale of Land.

Department of Local Government, Perth, 7th April, 1967.

L.G.D. 181/65.

IT is hereby notified for public information that His Excellency the Governor has directed, under the provisions of section 266 of the Local Government Act, 1960, that the Augusta-Margaret River Shire Council may sell Gracetown Lot 33, Certificate of Title Volume 1259, folio 942 and Gracetown Lot 34, Certificate of Title 1259, folio 943, by public auction and—

Gracetown Lot 7, Certificate of Title Volume 1259, folio 956;

Gracetown Lot 8, Certificate of Title Volume 1259, folio 957;

Gracetown Lot 9, Certificate of Title Volume 1259, folio 958;

Gracetown Lot 10, Certificate of Title Volume 1259, folio 959;

Gracetown Lot 11, Certificate of Title Volume 1259, folio 960; Gracetown Lot 12, Certificate of Title Volume

1259, folio 961; Gracetown Lot 13, Certificate of Title Volume

1259, folio 962; Gracetown Lot 14, Certificate of Title Volume

1259, folio 963; Gracetown Lot 15, Certificate of Title Volume

1259, folio 964; Gracetown Lot 16, Certificate of Title Volume

1259, folio 965; Gracetown Lot 20, Certificate of Title Volume 1259, folio 966;

Gracetown Lot 2, Certificate of Title Volume 1259, folio 938;

Gracetown Lot 22, Certificate of Title Volume 1259, folio 939;

Gracetown Lot 31, Certificate of Title Volume 1259, folio 940;

Gracetown Lot 32, Certificate of Title Volume 1259, folio 941; by private treaty.

R. C. PAUST, Secretary for Local Government.

LOCAL GOVERNMENT ACT, 1960.

City of Subiaco.

Closure of Private Street.

Department of Local Government, Perth, 10th April, 1967.

L.G.D. 368/65.

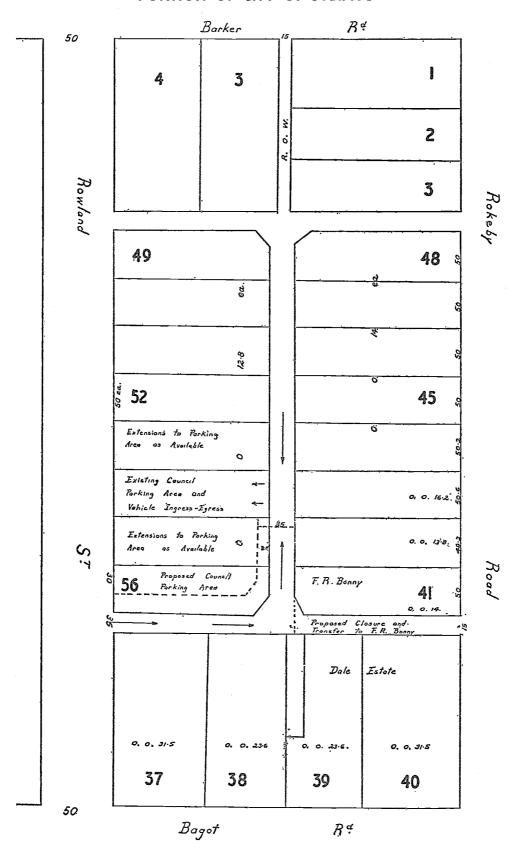
NOTICE is hereby given in pursuance of the provisions of section 297A of the Local Government Act, 1960, that His Excellency the Governor has approved of the closing of the private street shown on the plan in the Schedule hereunder, in accordance with a resolution, passed by the Subiaco City Council on the 16th March, 1966 "that portion of the private street being part of

lot 225 on Plan 1178, Certificate of Title Volume 75, folio 78, which runs along the Southern boundary of lot 41 Rokeby Road and the Northern boundaries of lots 39 and 40 Bagot Road be closed in accordance with the plan and that the portions be incorporated with and form part of those lots."

R. C. PAUST, Secretary for Local Government.

Schedule.

PORTION OF CITY OF SUBIACO



LOCAL GOVERNMENT ACT, 1960.

City of Perth.

Closure of Private Street.

Department of Local Government, Perth, 10th April, 1967.

L.G.D. 92/58.

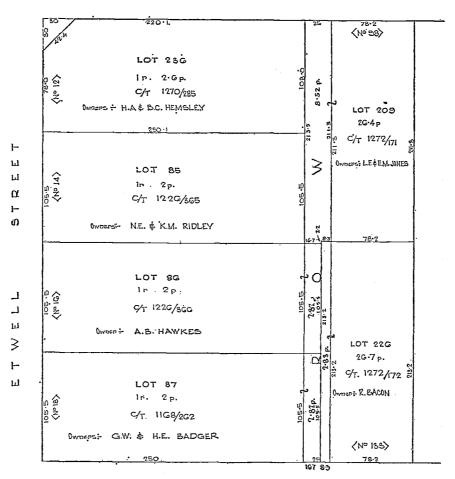
NOTICE is hereby given in pursuance of the provisions of section 297A of the Local Government Act, 1960, that His Excellency the Governor has approved of the closing of the private street shown on the plan in the Schedule hereunder, in accordance with a resolution passed by the Perth City Council on the 21st March, 1966 "that the private street abutting lots 85, 86, 87, 209, 226 and 236 between Sussex Street and Ashburton Street be closed and divided between the owners of Lots 85, 86, 87, 209, 226 and 236 as shown on City of Perth Plan 3316A."

R. C. PAUST, Secretary for Local Government.

Schedule.

ASHBURTON

STREET



SUSSEX

STREET



Note: Subject to licensed survey.

City of Perth.

Proposed closure of R.O.W. abutting lots 85, 86, 87, 209, 226 and 236 of Canning Location 2, between Sussex Street and Ashburton Street near Etwell Street, Victoria Park.

Scale—1 in. = 40 lks.

Description of R.O.W.—The land being portion of Canning Location 2 and being part of the land on Plan 2823, and being part of the land remaining in Certificate of Title, Vol. 1008, Fol. 979 and being more particularly that part of the right-of-way abutting lots 85, 86, 87, 209, 226 and 236 of Canning Location 2.

STATE TENDER BOARD OF WESTERN AUSTRALIA.

Tenders for Government Supplies

Date Advert		Schedule No) .	Supplies Required	Da te Closi	
196 Jan.	66 24	57A, 1967		Direct Lift Sluice Gates—Kwinana Generating Station. Documents charge-	196	67
0 4421		0.11, 1001	••••	able at \$9 first issue and 50e anch subsequent issue	Apr.	20
Mar.	17	101		Oils and Greases	Apr.	20
Mar.	23	180A, 1967		Y-Ray Film	Apr.	20
Mar.	23	186A, 1967		Hot Water Roller for Kununuma DWD	Apr.	20
Mar.	31	200A, 1967		Fork Lift Truels and Bag Florator	Apr.	20
Apr.	4	206A, 1967		Crossing Timbers Standard Cauge Pailway	Apr.	20
Apr.	7	208A, 1967		Ara Welding Floatrodes	Apr.	20
Apr.	$1\dot{4}$	234A, 1967		Motor rehigles Trueles Hilities Vans and Station Sedans	Apr.	20
Mar.	23	188A, 1967		Sodium Silica Elucatida Chamical 1067/69	Apr.	27
Apr.	4	209A, 1967		10 ' C ' T TS' 300	Apr.	$\frac{27}{27}$
Apr.	7	107, 1967–68		Tame Condiment Honey and Vincear	Apr.	27
Apr.	11	218A, 1967		Uniforms for Sisters D.D.U.		27
Apr.	îî	219A, 1967		Uniforms for Student Names P.D.H.	Apr.	27
Apr.	îî	220A, 1967		Uniform Dresses for Domestics, Ward Assistants, Kitchen and Pantry Staff—	Apr.	41
npr.	11	220A, 1901		DDH	A	27
Apr.	11	221A, 1967		Uniforms for Naming Aides P. D. H.	Apr.	
Apr.	14	221A, 1967 223A, 1967	••••	1 Ti A O 4 - Their - 1771 - 4 Cl - C	Apr.	27
Apr.	11	224A, 1967	••••	1.A.V. to Prime wheaten Chair	Apr.	27
Feb.	7	80A, 1967*†	••••	4,000 gallon Water Tanker Trailer	Apr.	27
ren.	•	OUA, 1907	••••	2 only 144 MVA 13.8/142kV Step-up Transformers. Documents chargeable	3.5	
Mar.	23	1004 1000		at \$4 first issue and \$1 each subsequent issue	May	4
	$\frac{25}{14}$	187A, 1967	••••	Fluoridation Equipment	May	
Apr. Mar.	14 17	222A, 1967		Acetylene Gas	May	4
mar.	17	172A, 1967*†	••••	Two sets of 120,000 KW Turbo Alternators, complete with Surface Con-		
				densing Plants, Deaerators and Feed Heaters for Stages 3 and 4, Kwinana		
				Generating Station, Specification No. 16K. Documents chargeable at \$4 for		
				first issue and \$1 each subsequent issue	July	20
	_	2224 2225				
Apr.	7	211A, 1967*†	••••	Steam Generating Plant—Nos. 3 and 4 Units for Stage 2 Extensions Specifica-		
				tion 17/K. Documents chargeable at \$4 first issue and \$1 subsequent issues	Aug.	10

Addresses—Liaison Offices—

W.A. Government Tourist Bureau, No. 2 Royal Arcade, Melbourne, Cl. C/o The Manager, W.A. Government Tourist Bureau, 22 Martin Place, Sydney. Agent General for W.A., 115 The Strand, London, W.C. 2.

For Sale by Tender

Date of Advertising Schedule No.			For Sale						
1967									1967
Mar. 21	178A, 1967	•	75 ft. Boat—Wooden Hull		•			•	Apr. 20
Mar. 31	203A, 1967		Water Tanks at Ongerup						Apr. 20
Apr. 7	210A, 1967	:	1962 Holden Utility (WAG 7215)						Apr. 20
Apr. 7	213A, 1967		J1 Bedford Table Top Truck (WAG 5900)						Apr. 20
Apr. 7	214A, 1967		Surplus Materials						Apr. 20
Apr. 7	215A, 1967		1954-55 Ford V8 15 cwt. Utility (WAG 344	(1)					Apr. 20
Apr. 7	216A, 1967		1959 FC Holden Utility (WAG 4645)	,					Apr. 20
Apr. 7	207A, 1967		Holden Utility (WAG 9973) at Derby (re-	-called)					Apr. 27
Apr. 7	212A, 1967		Bridle Draught Combine at Merredin	,					Apr. 27
Apr. 13	217A, 1967		Heavy and Light Drums						Apr. 27
Apr. 14	225A, 1967		Bedford 5 ton Truck (WAG 7290)						Apr. 27
Apr. 14	226A, 1967		Bedford 3 ton Truck (WAG 5951)						Apr. 27
Apr. 14	227A, 1967		Ditch Wytch Trench Cutter						Apr. 27
Apr. 14	228A, 1967		AA110 International Utility (WAG 6151)						Apr. 27
Apr. 14	229A, 1967		Secondhand Hand Tools						Apr. 27
Apr. 14	230A, 1967		Welding Plant at Albany (WAG 1630)						Apr. 27

Tenders addressed to the Chairman, State Tender Board, 74 Murray Street, Perth, will be received for the abovementioned supplies until 10 a.m. on the dates of closing.

^{*} Documents available from Agent General for W.A., 115 The Strand, London, W.C. 2. † Documents available for inspection only at W.A. Government Tourist Bureau Offices, Melbourne and Sydney.

Tenders must be properly indorsed on envelopes otherwise they are liable to rejection.

Tender forms and full particulars may be obtained on application at the Tender Board Office, 74 Murray Street, Perth. No Tender necessarily accepted.

STATE TENDER BOARD OF WESTERN AUSTRALIA

Accepted Tenders

132A, 1967 140A, 1967 139A, 1967 115A, 1967	A. & N. Medica do. do	Purchase and Removal of Bedford 5 ton	1	1
139A, 1967	do. do	(11	P.W.D	\$1,235
		Truck (WAG 5962) Purchase and Removal of 1957 Bedford	do	\$720
115A, 1967	J. R. Sharp	3 ton Truck (WAG 4350) Purchase and Removal of 1963 Falcon	do	\$554
552A, 1966	Various Bradford Kendall Ltd	Utility (WAG 7956) Purchase and Removal of Materials Supply and Delivery of 470 Sets Automatic Couplers complete with Yokes, Front	G.S W.A.G.R	Details on application \$166.16 per Set
52A, 1967	J. O. Clough & Son Pty Ltd	Followers and Coupler to Yoke Pins Manufacture and Supply of Precast Pre- stressed Deck Units, as follows:—	M.R.D.	
		Item 1 Item 2		\$109.30 each \$75 each
22A, 1967	Shell Co. of Aust. Ltd	Item 3 Supply and Delivery of Diesel Fuel in such quantities and at such times as may be ordered during the period from date	P.W.D	\$168 each \$37 per ton (duty free)
68A, 1967	Caravan Industries Pty	hereof to 31/12/69 Supply and Delivery of 1 only Caravan, as	M.R.D	\$6,650
552A, 1966	Ltd Hadfield Steel Works	specified Supply F.O.W. Fremantle of 420 Sets	W.A.G.R	\$100.33 per Set
137A, 1967	Ltd Sheridan's Engraving & Metal Stamping Co.	Friction Rubber Draft Gears, as specified Supply and Delivery of Metal Badges for the Nurses' Registration Board, as follows:—	Medical	
	00.	Item 1		65c each
		$\begin{array}{cccccccccccccccccccccccccccccccccccc$		65c each
		Item 4		65c each
		Item 5		65c each
118A, 1967	J. Martino	Purchase and Removal of Secondhand Vehicles, as follows:— Item 1	P.W.D.	\$1,149
		Item 2		\$1,240
82A, 1967	Various	Item 3 Purchase and Removal of Secondhand	Forests	\$1,179 Details on application
83A, 1967	Hiway Trading Co	Motor Vehicles Purchase and Removal of 1954 Dodge Utility—Item 2	do	\$29
	V. Parin	and Purchase and Removal of 1958 Inter-	do	\$620
1058A, 1966 121A, 1967	ES-ME Pty Ltd Chidlow Bakery	national Truck—Item 1 Supply of 2 only 1,000 ton Oil Tanks Supply Bread to the Wooroloo Hospital during the period from 6/4/67 to 31/3/68, as follows:— Item 1a	S.E.C Medical	\$33,410
		Item 1a Item 2a		\$0.06 per lb. \$0.15 per loaf
1059A, 1966 99A, 1967	Various do	Supply Railway Sleepers, as specified Supply Tinned Fruit and Fruit Juices from 1/4/66 to 31/3/68	W.A.G.R Various	Details on application do. do.
18A, 1967	do	Supply Phase Comparison Carrier Protection, Distance Protection and Pilot Wire Protection for 132kV Transmission Lines, as specified	S.E.C	do. do.
959A, 1966	Astor Electronics Pty Ltd	Supply, Delivery and Installation at the Bunbury Regional Hospital of Television Receiving Equipment, as follows:—	P.W.D.	
124A, 1967	Hotel & Cafe Supplies	Item 1 Items 2 and 3 Supply and Delivery of 1 only Eswood	 P.W.D	\$539.70 \$797.20 \$995
854A, 1966	Pty Ltd Elliott-Automation Pty	Rotary Commercial Dishwasher Supply and Delivery of 1 only Single Pen	M.W.S.S. & D.	\$142.50
41A, 1967	Ltd S. W. Hart & Co. Pty Ltd	Pressure Recorder Supply and Delivery of Calorifiers, as specified, as follows:—	Board P.W.D.	·
	13.00	Item 1		\$454
141A, 1967	Snaden's Pianos Pty	Item 2 Supply and Delivery of 1 only Piano	P.W.D	\$508 \$575
736A, 1966	Ltd Taubman's W.A. Pty Ltd	Supply and Delivery of White Road-marking Paint and Thinners in such quantities as may be required from 1/5/67 to 30/4/69, as follows:—	M.R.D.	
		Item 1a <td></td> <td>\$2.044 per gallon \$0.78 per gallon</td>		\$2.044 per gallon \$0.78 per gallon

Department of Agriculture, South Perth, 5th April, 1967.

Agric. 1243/63.

HIS Excellency the Governor in Executive Council has been pleased to approve the appointment of Gordon Ross Murphy as an Inspector under the Brands Act, 1904-1964, and the Stock Diseases Act, 1895-1960, and the appointment of Kenneth John Austen as an Inspector under the Stock Diseases Act, 1895-1960.

> C. D. NALDER, Minister for Agriculture.

PLANT DISEASES ACT, 1914-1962.

Department of Agriculture, South Perth, 5th April, 1967.

Agric. 298/67.

HIS Excellency the Governor in Executive Council has been pleased to appoint Francis Henry Herbert as an Inspector under section 7 (1) of the Plant Diseases Act, 1914-1962.

> C. D. NALDER, Minister for Agriculture.

PLANT DISEASES ACT, 1914-1962.

Department of Agriculture, South Perth, 5th April, 1967.

Agric. 298/67.

HIS Excellency the Governor in Executive Council has been pleased to appoint the following employees of the Department of Civil Aviation as honorary Inspectors under section 7 (1) of the Plant Diseases Act, 1914-1962:-

Joseph Murray Gilmour and Peter Denis Luke, and has cancelled the appointments as honorary Inspectors under the said Act of the following

Fred Watson and Edward Reginald Connolly.

C. D. NALDER Minister for Agriculture.

LIBRARY BOARD OF WESTERN AUSTRALIA ACT, 1951-1955.

The Library Board of Western Australia, Perth, 6th April, 1967.

HIS Excellency the Governor in Executive Council under the provisions of section 4 of the Library Board of Western Australia Act, 1951-1955 has been pleased to declare the following local authority to be a participating body for the purposes of the

Canning Shire Council.

F. A. SHARR, State Librarian.

Western Australia.

BUILDING SOCIETIES ACT, 1920 (AS AMENDED).

NOTICE is hereby given that a Building Society called The Cockburn Sound No. 1 Building Society is duly registered under the provisions of the above Act.

Dated the 11th day of April, 1967.

B. S. BROTHERSON, Registrar of Building Societies.

MINING ACT, 1904. (Regulation 180.)

Warden's Office, Kalgoorlie, 3rd April, 1967.

TAKE notice that it is the intention of the Warden of the Goldfield or Mineral Field mentioned hereunder, on the date mentioned, to issue out of the Warden's Court an order authorising the cancellation of registration of the undermentioned Mining Tenements in accordance with Regulation 180 of the Mining Act, 1904. An order may issue in the absence of the registered holder, but should he desire to object to such order he must, before the date mentioned, lodge at the Warden's Office an objection containing the grounds of such objection, and, on the date mentioned, the Warden will proceed to hear and determine the same in accordance ceed to hear and determine the same, in accordance with the evidence then submitted.

> A. E. KAY, Warden.

To be heard at the Warden's Court, Kalgoorlie, on Monday the 12th day of June, 1967.

Name of Registered Holder; Address: No.; Reason for Cancellation.

EAST COOLGARDIE GOLDFIELD.

East Coolgardie District. Quarrying Areas.

4E—Kalgoorlie Road Board; Porter Street, Kalgoorlie; non-payment of rent and no Miner's Right.

5E-Kalgoorlie Road Board; Porter Street, Kalgoorlie; non-payment of rent and no Miner's Right.

6E-Shire of Kalgoorlie; Porter Street, Kalgoorlie; non-payment of rent and no Miner's Right.

Water Rights.

179E—Patroni, Olimpio; Patroni, Renato; Patroni, Guidi; Box 329, Post Office, Kalgoorlie (Somerville); non-payment of rent.

Mineral Claims.

39E-Dawes, Clarence Albert; c/o P.O. Box 13, Boulder; non-payment of rent. Rowe, George Thomas; 21 Hamilton Street, Boulder; non-payment of rent.

Garden Areas.

185E—Passarelli, Maria; P.O. Box 271, Kalgoorlie; No Miner's Right.

187E—Firle Dairy Pty Ltd; Firle Dairy Pty Ltd, Maritana Street, Kalgoorlie (C. P. Bird

& Associates); non-payment of rent.

188E—Firle Dairy Pty Ltd; Firle Dairy Pty Ltd,
Maritana Street, Kalgoorlie; non-payment of rent.

189E—Patroni, Guiseppe Renato; Box 329, Post Office Kalgoorlie (Somerville); non-payment of rent.

Bulong District.

Mineral Claims.

15Y-Jones, Barton Cecil; c/o Hampton Hill Station, Bulong; non-payment of rent.

NORTH EAST COOLGARDIE GOLDFIELD.

Kanowna District.

Mineral Claims.

Mineral Claims.

20X—Smith, Urwin Theodore; 6 Whitlock Street,
Kalgoorlie; non-payment of rent.
Dix, Roy Albert; 6 Whitlock Street, Kalgoorlie; non-payment of rent.

21X—Smith, Urwin Theodore; 6 Whitlock Street,
Kalgoorlie; non-payment of rent.
Dix, Roy Albert; 6 Whitlock Street, Kalgoorlie; non-payment of rent.

22X—Smith, Urwin Theodore: 6 Whitlock Street

22X—Smith, Urwin Theodore; 6 Whitlock Street,
Kalgoorlie; non-payment of rent.
Dix, Roy Albert; 6 Whitlock Street, Kalgoorlie; non-payment of rent.

23X—Smith, Urwin Theodore; 6 Whitlock Street,
Kalgoorlie; non-payment of rent.

Kalgoorlie; non-payment of rent.

24X-Smith, Urwin Theodore; 6 Whitlock Street, Kalgoorlie; non-payment of rent.

Dix, Roy Albert; 6 Whitlock Street, Kalgoorlie; non-payment of rent.

Water Rights.

arter, Wesley Wallace; Mount Vetters Station Bardoc (private mail bag); nonpayment of rent and no Miner's Right.

Garden Areas.

52X—Naismith, Bernard Thomas Clive; P.O. Box 206, Kalgoorlie; non-payment of rent. 57X—Taylor, George; c/o B. Naismith, P.O. Box 206, Kalgoorlie; non-payment of rent. Taylor, Lindsay George; c/o B. Naismith. P.O. Box 206, Kalgoorlie; non-payment of rent.

of rent.

$Kurnalpi\ District.$

Mineral Claims.

3K—Jones, Charles Barton Cecil; Hampton Hill Station, Bulong, W.A.; non-payment of rent.

Jones, Barton Cecil; Hampton Hill Station,

Bulong, W.A.; non-payment of rent.

Jones, Robert Arthur Cecil; Hampton Hill
Station, Bulong, W.A.; non-payment of

ones, John Load Cecil; Hampton Hill Station, Bulong, W.A.; non-payment of Jones.

rent. Jones, Burchell Francis Cecil; Hampton Hill Station, Bulong, W.A.; non-payment of rent.

7K—Walls, John; 382 Egan Street, Kalgoorlie; non-payment of rent.
8K—Jones. Charles Barton Cecil; Hampton Hill Station, Bulong, W.A.; non-payment of rent.

Jones, Barton Cecil; Hampton Hill Station,

Bulong, W.A.; non-payment of rent. Jones, Robert Arthur Cecil; Hampton Hill Station, Bulong, W.A.; non-payment of

Jones, John Load Cecil; Hampton Hill Station, Bulong, W.A.; non-payment of rent. Jones, Burchell Francis Cecil; Hampton Hill Station, Bulong, W.A.; non-payment of

rent. 9K—Jones, Charles Barton Cecil; Hampton Hill Station, Bulong, W.A.; non-payment of rent.

Jones, Barton Cecil: Hampton Hill Station,

Bulong, W.A.; non-payment of rent.

Jones, Robert Arthur Cecil; Hampton Hill
Station, Bulong, W.A.; non-payment of

Jones, John Load Cecil; Hampton Hill Station, Bulong, W.A.; non-payment of rent. Jones, Burchell Francis Cecil; Hampton Hill

Station, Bulong, W.A.; non-payment of rent.

10K—Jones, Charles Barton Cecil; Hampton Hill Station, Bulong, W.A.; non-payment of rent.
Jones, Barton Cecil; Hampton Hill Station.

Bulong, W.A.; non-payment of rent.

Jones, Robert Arthur Cecil; Hampton Hill

Station, Bulong, W.A.; non-payment of rent.

Jones, John Load Cecil; Hampton Hill Station, Bulong, W.A.; non-payment of rent Jones, Burchell Francis Cecil; Hampton Hill Station, Bulong, W.A.; non-payment of rent.

23K—Jones, Charles Barton Cecil; Hampton Hill Station, Bulong, W.A.; non-payment of rent.

Jones, Barton Cecil; Hampton Hill Station, Bulong, W.A.; non-payment of rent. Jones, Robert Arthur Cecil; Hampton Hill

Station, Bulong, W.A.; non-payment of rent.

ones, John Load Cecil; Hampton Hill Station, Bulong, W.A.; non-payment of Jones. rent.

Jones, Burchell Francis Cecil; Hampton Hill Station, Bulong, W.A.; non-payment of rent.

24K-Jones, Charles Barton Cecil; Hampton Hill Station, Bulong, W.A.; non-payment of rent.

Jones, Barton Cecil; Hampton Hill Station,

Bulong, W.A.; non-payment of rent. Jones, Robert Arthur Cecil; Hampton Hill Station, Bulong, W.A.; non-payment of rent.

Jones, John Load Cecil; Hampton Hill Station, Bulong, W.A.; non-payment of rent.

Jones, Burchell Francis Cecil; Hampton Hill Station, Bulong, W.A.; non-payment of

rent.
25K—Jones, Charles Barton Cecil; Hampton Hill
Station, Bulong, W.A.; non-payment of

Jones, Barton Cecil; Hampton Hill Station,

Bulong, W.A.; non-payment of rent.

Jones, Robert Arthur Cecil; Hampton Hill Station, Bulong, W.A.; non-payment of

Jones, John Load Cecil; Hampton Hill Station, Bulong, W.A.; non-payment of

rent.
Jones, Burchell Francis Cecil; Hampton Hill Station, Bulong, W.A.; non-payment of rent.

Spicer, Aubrey Murray Desmond; c/o C. B. C. Jones, Hampton Hill Station, Bulong; non-payment of rent.

BROAD ARROW GOLDFIELD.

Water Rights.

76W-Argus, John; Ora Banda; non-payment of rent.

102W—Carter, Wesley Wallace; Mount Vetters
Station, Bardoc (private mail bag); nonpayment of rent and no Miner's Right.

108W—Carter, Wesley Wallace; Mount Vetters
Station, Bardoc (private mail bag); nonpayment of rent and no Miner's Right payment of rent and no Miner's Right.

Business Areas.

70W—Finlayson, Mattie Carveth; c/o Tower Service Station, Maritana Street, Kalgoorlie; non-payment of rent and no Miner's Right.

Mineral Claims.

6W—Boucher, Harold; c/o Post Office, Coolgardie; non-payment of rent.

McMahon, Herman Gerald; 145 Boulder

Road, Kalgoorlie; non-payment of rent. McMahon, Enid Mary; 145 Boulder Road, Kalgoorlie; non-payment of rent.

NORTH COOLGARDIE GOLDFIELD.

Menzies District.

Mineral Claims.

14Z-Evans, John Stewart; c/o 85 Ward Street, Kalgoorlie; non-payment of rent.

15Z—Donovan, Alice Ellen; c/o 85 Ward Street,

Kalgoorlie; non-payment of rent.

16Z—Donovan, Robert James (jnr.); c/o 85 Ward

Street, Kalgoorlie; non-payment of rent.

17Z-Evans, Margaret Lynette; c/o 85 Ward Street, Kalgoorlie; non-payment of rent.

Water Rights.

per, Harold Ernest; Draper, Peter Harold; Draper, Brian John; Draper, Bruce Patrick; c/o Post Office, Menzies, W.A.; non-payment of rent and no Miner's Rights for H. E., B. J. and B. P. 386Z—Draper, Draper.

Garden Areas.

67Z—Crisp, John Simpson; Esperance, W.A.; non-payment of rent and no Miner's Right.

Crisp, Heather; Lane Cove, N.S.W.; nonpayment of rent and no Miner's Right. Simpson, William Kenneth; Menzies, W.A.; non-payment of rent and no Miner's

Right. 77Z—Shephard, Charles; 190 Hay Street, East Perth; non-payment of rent.

Ularring District.

Water Rights.

25U-Halford, William Charles; c/o P.O. Box 81, Kalgoorlie; non-payment of rent and no Miner's Right.

Halford, Maurice Holman; c/o P.O. Box 81, Kalgoorlie; non-payment of rent and no Miner's Right. 39U—Halford, William Charles; c/o P.O. Box 81,

Kalgoorlie; non-payment of rent and no Miner's Right.

Halford, Maurice Holman, c/o P.O. Box 81, Kalgoorlie; non-payment of rent and no

Miner's Right.

40U-Halford, William Charles; c/o P.O. Box 81, Kalgoorlie; non-payment of rent and no Miners' Right.

Halford, Maurice Holman; c/o P.O. Box 81, Kalgoorlie; non-payment of rent and no Miners' Right.

47U—Cock, William Alfred; Agnew, W.A.; non-payment of rent.

Cock, Frederick John; Agnew, W.A.; non-payment of rent.

50U—Cock, William Alfred; Agnew, W.A.; non-payment of rent.

Cock, Frederick John; Agnew, W.A.; nonpayment of rent.

Yerilla District.

Mineral Claims.

2R—Ridd, John Studley; Menangina Station,

via Kalgoorlie; non-payment of rent. 3R—Tonkin, Stephen John; Menangina Station, via Kalgoorlie; non-payment of rent. 4R—Gilmore, Ernest James; of Leonora; non-

payment of rent.
Chalwell, Francis Norman; of Leonora;
non-payment of rent.

5R-Gilmore, Ernest James; of Leonora; non-

payment of rent.
Chalwell, Francis Norman; of Leonora;
non-payment of rent.
6R—McBride, Peter Field; Gindalbie Station,

via Kalgoorlie; non-payment of rent.
7R—McBride, Peter Field; Gindalbie Station,
via Kalgoorlie; non-payment of rent.

MINING ACT, 1904. (Regulation 180.)

Warden's Office. Carnarvon, 29th March, 1967.

TAKE notice that it is the intention of the Warden of the Goldfield or Mineral Field mentioned hereunder, on the date mentioned, to issue out of the Warden's Court an order authorising the cancellation of registration of the undermentioned Mining Tenements in accordance with Regulation 180 of the Mining Act, 1904. An order may issue in the absence of the registered holder, but should he desire to object to such order he must, before the date mentioned, lodge at the Warden's Office an objection containing the grounds of such objection, and, on the date mentioned, the Warden will proceed to hear and determine the same, in accordance with the evidence then submitted.

H. J. RYAN, Warden.

To be heard at the Warden's Court, Carnarvon, on Monday, the 5th day of June, 1967.

No.; Name of Registered Holder; Address; Reason for Cancellation.

ASHBURTON GOLDFIELD.

Mineral Claim.

2—Ibbotson, George Ross; 42 Mill Pt Road, South Perth; non-payment rent.

Ashburton Mining Co. Pty. Ltd; c/o Edwin V. Nixon & Partners, 401 Collins Street,

Melbourne; non-payment rent.

29—Ashburton Mining Co. Pty Ltd; c/o Edwin V.
Nixon & Partners, 401 Collins Street, Melbourne; non-payment rent.

- 54-Camp, Frederick John; Wonthella; nonpayment rent.
 - Atkinson, David James; Onslow; non-payment rent.
 - Sheppard, Leonard Wesely; Wonthella; nonpayment rent.
 - Camp, Stanley George; Onslow; non-payment
- 55—Heinsen, Jules; Onslow; non-payment rent.
- 57—Ashburton Mining Co. Pty. Ltd; c/o Edwin V. Nixon & Partners, 401 Collins Street, Melbourne; non-payment rent.
- 58—Ashburton Mining Co. Pty. Ltd; c/o Edwin V. Nixon & Partners, 401 Collins Street, Melbourne; non-payment rent.
- 60-Roberts, Dennis; c/o V. K. Taylor, Box 96,
 - Carnarvon; non-payment rent. Roberts, George; c/o V. K. Taylor, Box 96, Carnaryon; non-payment rent. Taylor, Victor Kenneth; c/o V. K. Taylor, Box

 - 96, Carnarvon; non-payment rent. Taylor, Dorothy Mavis; c/o V. K. Taylor, Box 96, Carnarvon; non-payment rent.
- 61—Ashburton Mining Co. Pty. Ltd; c/o Edwin V. Nixon & Partners, 401 Collins Street, Mel-
- bourne; non-payment rent. 66—Brindal, Allan Edmund; 47 Searle Road, Ar-
- dross; non-payment rent.

 67—Stubbs, Kenneth William; 51 Phelp Street,
 Geraldton; non-payment rent.
- Geraldton; non-payment rent.
 68—Westfield Minerals (WA)NL; 44 St George's
 Terrace, Perth; non-payment rent.
 69—Westfield Minerals (WA)NL; 44 St. George's
 Terrace, Perth; non-payment rent.
 70—Westfield Minerals (WA)NL; 44 St. George's

- 70—Westfield Minerals (WA)NL; 44 St. George's Terrace, Perth; non-payment rent.
 71—Westfield Minerals (WA)NL; 44 St George's Terrace, Perth; non-payment rent.
 72—Westfield Minerals (WA)NL; 44 St. George's Terrace, Perth; non-payment rent.
 73—Garrick Agnew Pty Ltd; 167 St George's Terrace, Perth; non-payment rent.
 74—Garrick Agnew Pty Ltd; 167 St George's Terrace, Perth; non-payment rent.
 75—Garrick Agnew Pty Ltd: 167 St George's Terrace, Perth; non-payment rent.

- race, Perth; non-payment rent.
 75—Garrick Agnew Pty Ltd; 167 St George's Terrace, Perth; non-payment rent.
 76—Garrick Agnew Pty Ltd; 167 St George's Terrace, Perth; non-payment rent.
- 77—Garrick Agnew Pty Ltd; 167 St George's Terrace, Perth; non-payment rent.
 78—Garrick Agnew Pty Ltd; 167 St George's Terrace Porth; non-payment rent.
- race, Perth; non-payment rent.
- race, Perth; non-payment rent.

 79—Garrick Agnew Pty Ltd; 167 St George's Terrace, Perth; non-payment rent.

 80—Westfield Minerals (WA)NL; 44 St George's Terrace, Perth; non-payment rent.

 81—Westfield Minerals (WA)NL; 44 St George's Terrace, Perth; non-payment rent.

 82—Westfield Minerals (WA)NL; 44 St George's Terrace. Perth; non-payment rent.

- o2—wesoned Minerals (WA)NL; 44 St George's
 Terrace, Perth; non-payment rent.
 83—Westfield Minerals (WA)NL; 44 St George's
 Terrace, Perth; non-payment rent.
 84—Casley, Leonard George; 10 Lockhart Street,
 Como; non-payment rent.
 Casley, George William; 4 Comer Street, Como;
 non-payment rent.
 86—Brindal Allen Edmund: 47 Secolo Book Andersone
- 86—Brindal, Allen Edmund; 47 Searle Road, Ar-
- dross; non-payment rent. 87-Brindal, Allen Edmund; 47 Searle Road, Ar
 - dross; non-payment rent. tubbs, William Kenneth; 51 Phelp Street, Geraldton; non-payment rent. Stubbs,
- Rose, William; Box 163, Carnarvon; non-payment rent. 88-Brindal, Allen Edmund; 47 Searle Road, Ar
 - dross; non-payment rent. Stubbs, William Kenneth; 51 Geraldton; non-payment rent. 51 Phelp Street,
 - Rose, William; Box 163, Carnarvon; nonpayment rent.
- 89-Brindal, Allen Edmund; 47 Searle Road, Ar
 - dross; non-payment rent. tubbs, William Kenneth; 51 Phelp Street, Stubbs, William Kenneth; 51
 Geraldton; non-payment rent.
 - Rose, William; Box 163, Carnaryon; non-payment rent.
- 90-Westfield Minerals (WA)NL; 44 St George's Terrace, Perth; non-payment rent.

GASCOYNE GOLDFIELD.

Mineral Claim.

- 24—Shark Bay Gypsum Pty Ltd; 167 St George's Terrace, Perth; non-payment rent.
- 25—Shark Bay Gypsum Pty Ltd; 167 St George's Terrace, Perth; non-payment rent.
- 29—Rumble Percy Robert; Mt Magnet; non-payment rent. Rumble Robert William; Mt Magnet; non
 - payment rent.
- 30—Rumble Percy Robert; Mt Magnet; non-payment rent.
 - Rumble Robert William; Mt. Magnet; nonpayment rent. —Kirwan James; Esperance; non-payment rent.
- Kirwan William; Esperance; non-payment rent.
- 35—Shark Bay Gipsom Pty Ltd; 167 St George's Terrace, Perth; non payment rent.
- 36—Shark Bay Gipsom Pty Ltd; 167 St George's Terrace, Perth; non-payment rent. 37—Garrick Agnew Pty Ltd; 167 St. George's
- 37—Garrick Agnew Pty Ltd; 167 St. George's Terrace, Perth; non-payment rent.
 38—Garrick Agnew Pty Ltd; 167 St George's
- 38—Garrick Agnew Pty Ltd; 167 St George's Terrace, Perth; non-payment rent.
 39—Garrick Agnew Pty Ltd; 167 St George's
- 39—Garrick Agnew Pty Ltd; 167 St George's Terrace, Perth; non-payment rent. 40—Garrick Agnew Pty Ltd; 167 St George's
- 40—Garrick Agnew Pty Ltd; 167 St George's Terrace, Perth; non-payment rent.
- 41—Garrick Agnew Pty Ltd; 167 St George's Terrace, Perth; non-payment rent.
- 42—Garrick Agnew Pty Ltd; 167 St George's Terrace, Perth; non-payment rent.
- 43—Garrick Agnew Pty Ltd; 167 St George's Terrace, Perth; non-payment rent.
- 44—Garrick Agnew Pty Ltd; 167 St George's Terrace, Perth; non-payment rent.
- 45—Metallic Mineral Explorations Pty Ltd; 75
 King William Street, Bayswater; nonpayment rent.
- 46—Metallic Mineral Explorations Pty Ltd; 75 King William Street, Bayswater; nonpayment rent.
- 49—Garrick Agnew Pty Ltd; 167 St. George's Terrace, Perth; non-payment rent.
- 50—Garrick Agnew Pty Ltd; 167 St George's Terrace, Perth; non-payment rent.
- 51—Hazlett James Edward; 301 Cape Street, Tuart Hill; non-payment rent.
- 52—Metallic Minerals Explorations Pty Ltd; 75 King William Street, Bayswater; nonpayment rent.

- 53—Metallic Minerals Explorations Pty Ltd; 75 King William Street, Bayswater; nonpayment rent.
- 54—Higgins Desmond Roy; Lot 7 Hutchinson Street, Geraldton; non-payment rent.
 - Higgins Timothy Smiddy; Lot 7 Hutchinson Street, Geraldton; non-payment rent.
 - Higgins Marleen Edith; Lot 7 Hutchinson Street, Geraldton; non-payment rent.
- 55—Pantall Desmond Henry; 67 Caledonian Avenue, Maylands; non-payment rent.
- 56—Butler Ronald George; Mooka Station, Carnarvon; non-payment rent.
 - Demarz Herbert, 39 Belmont Road, Kenwick; non-payment rent.
- 57—McDonald Allan Patrick; c/- Mangaroon, Station, Carnarvon; non-payment rent. Munns Ernest Arthur, c/- Mangaroon Station, Carnarvon; non-payment rent.

MINING ACT, 1904. Appointment.

Department of Mines, Perth, 5th April, 1967.

HIS Excellency the Governor in Executive Council has been pleased to make the following appointments:—

- 740/60—Bernard Murchison Rogers as Acting Under Secretary for Mines, during the absence of the Under Secretary for Mines on leave, to date from the 7th March, 1967.
- 659/51—John Kenneth Neil Lloyd as Acting State Mining Engineer and Acting Chief Coal Mining Engineer, vice Edgar Ebenezer Brisbane retired, to date from the 23rd February, 1967.
- 1628/63—Ross James Bremner as Acting Mining Registrar, Norseman, during the absence of the Mining Registrar, to date from the 27th February, 1967.
- 901/56—Police Constable Kevin Dawson as Acting Deputy Mining Registrar, Yalgoo and Acting Bailiff of the Mount Magnet Warden's Court at Yalgoo, during the absence of the Deputy Mining Registrar and Bailiff on leave, to date from the 13th March, 1967.

I. R. BERRY, Under Secretary for Mines.

MINING ACT, 1904

Department of Mines, Perth, 5th April, 1967.

IT is hereby notified that, in accordance with the provisions of the Mining Act, 1904, His Excellency the Governor in Executive Council has been pleased to deal with the undermentioned Leases, Licenses to Treat Tailings, Authority to Mine and Temporary Reserves, as shown below.

(Sgd.) I. R. BERRY, Under Secretary for Mines.

The undermentioned applications for Mineral Leases were approved conditionally :-

Goldfield	District	No. of Application		
North Coolgardie Yilgarn	Yerilla	1348R. 4524, 4525, 4526.		

The undermentioned Miner's Homestead Leases were declared forfeited for breach of covenant, viz., non-payment of rent:-

Goldfield	District	No. of Lease	Name of Lease		Lessee
East Coolgardie Yilgarn	East Coolgardie	84E 79	Avondale Rosebank	••••	Harvey, David Henry. Lane, Hannah Jemims

MINING ACT, 1904—continued.

The undermentioned applications for Licenses to Treat Tailings were approved conditionally:—

No.	Corres. No.	Licensee	Goldfield	Locality	Period
1Z/1967 (1643H) 2Z/1967 (1643H)	253/67 254/67	Crowe, Kevin John and Lar- combe, James Joseph Crowe, Kevin John and Lar- combe, James Joseph		Comet Vale	Twelve months from 1st April, 1967. Twelve months from 1st April, 1967.

The undermentioned application for Authority to Mine on reserved and exempted land was approved conditionally:—

No.	Corres. No.	Occupant	Authorised Holding	Goldfield	Locality
3/1965 (1332H)	227/65	J. A. Johnston & Sons Pty. Ltd.	Dredging Claim No. 554	Pilbara	Wodgina.

The undermentioned Temporary Reserves have been confirmed and the rights of occupancy approved conditionally:-

No.	Corres. No.	Occupier	Term	Locality
4073H	371/67	Pilbara Minerals Pty. Ltd	Two years expiring on 7th March, 1969	Cooke Bluff Hill in the Pilbara Goldfield.

The Rights of Occupancy for the undermentioned Temporary Reserves have been renewed:-

No.	Corres. No.	Occupant	Term	Locality
2904H	798/65	Geotechnics (Aust.) Pty. Ltd.	Six months expiring on 21st July, 1967	Gabanintha in the Murchison Gold-field.
3133H	1755/64	Geotechnics (Aust.) Pty. Ltd.	Six months expiring on 21st July, 1967	Gabanintha in the Murchison Gold-field.
3500H, 3501H, 3502H, 3503H	476/65	United States Metals Refining Company	Twelve months expiring on 20th April, 1968	Admiralty Gulf, Couchman Range, Meealoyoo Hill and Mount Connor respectively in the West Kimberley and Kimberley Goldfields.
3734H	894/66	Western Nickel Pty. Ltd	Period expiring on 30th June, 1967	Corsair in the East Coolgardie Gold-field.
3736H	894/66	Western Nickel Pty. Ltd	Period expiring on 30th June, 1967	Meekatharra in the Murchison Gold- field.

COMPANIES ACT, 1961.

Centre Holdings Pty Ltd.

Notice of Resolution of Voluntary Winding-up. AT an extraordinary general meeting of the members held on the 31st March, 1967, at 5 p.m., a special resolution was passed to effect a voluntary winding-up by the members of Centre Holdings Pty Ltd and Mr D. A. McGuigan of 6 Milligan Street, Perth was appointed liquidator.

Dated this 7th day of April, 1967.

By Order of the Board,

R. A. S. O'CALLAGHAN, Director.

COMPANIES ACT, 1961.

Welshpool Investments Pty Ltd.

AT a general meeting of the members of Welshpool Investments Pty Ltd duly convened and held at 52 Salvado Road, Wembley, on the 5th day of April, 1967, the special resolution set out below was duly passed:—

It was unanimously resolved as a Special Resolution that the Company be wound up voluntarily and that Mr William Eric Aspinal be appointed Liquidator for the purpose of such winding up and the Liquidator's Remuneration was fixed at approximately \$200.

Dated this 5th day of April, 1967.

B. STEIN, Director.

COMPANIES ACT, 1961. (Section 254 (2).)

Chipper Investments Pty Ltd.

Notice of Resolution.

To the Registrar of Companies:

AT an extraordinary general meeting of share-holders of Chipper Investments Pty Ltd duly convened and held at No. 6 Haig Road, Dalkeith, Western Australia, on 31st March, 1967, the Special Resolution set out below was duly passed:—

That the Company be wound up voluntarily and that Leslie Francis Luff of 66 Thomas Street, West Perth, be appointed liquidator and that shareholders agree to accept their proportion of distribution in kind other than cash.

Dated this 31st day of March, 1967.

M. CHIPPER, Director.

DISSOLUTION OF PARTNERSHIP.

TAKE notice that the partnership between George Kenneth Moyle, Anne Moyle (both of 13 Balga Road, Wembley Downs), Kenneth Robert Gardner Sears and Joan Eliza Sears (both of 40 Ellam Street, Bentley), carrying on business under the name "Moyle & Sears" at 13 Balga Road, Wembley Downs, was dissolved on 28th February, 1967.

PARTNERSHIP ACT, 1895.

Notice of Dissolution of Partnership.

NOTICE is hereby given that the partnership heretofore subsisting between Peter Edward Cryer and Maxwell Peter Matutinovich, carrying on business as Toolmakers at lot 139, Roberts Street, Osborne Park, under the style or firm of "Toolmasters" has been dissolved as from the 6th day of February, 1967.

All debts due and owing by the said firm will be received and paid respectively by Maxwell Peter Matutinovich who will continue to carry on the said business at the same address under the style or firm of "Toolmasters".

Dated the 4th day of April, 1967.

Signed by the said Peter Edward Cryer in the presence

M. Matutinovich.

P. E. CRYER.

Signed by the said Maxwell Peter Matutinovich in the presence of—

> P. E. Cryer, 20 Napier Street, Claremont (Toolmaker).

M. MATUTINOVICH.

(John H. O'Halloran & Co., Solicitors, of 89 St George's Terrace, Perth.)

TRUSTEES ACT, 1962.

Notice to Creditors and Claimants.

In the matter of the Estate of John Carruthers Thom, late of 164 Leake Street, Belmont, in the State of Western Australia, Hospital Orderly, deceased intestate.

CREDITORS and other persons having claims (to which section 63 of the Trustees Act, 1962, relates) in respect of the estate of the abovenamed deceased who died on the 4th day of October, 1966, are required by the Administratrices Patricia Judith Carruthers Thom, Beverley Lorraine Bury and Mavis Evaleen Renshaw, care of Messrs Lavan & Walsh, Solicitors, of 12 Howard Street, Perth, in the said State to send particulars of their claims to them by the 11th day of May, 1967, after which date the said Administratrices may convey or distribute the assets having regard only to the claims of which they then have notice.

Dated this 7th day of April, 1967.

(Lavan & Walsh of 12 Howard Street, Perth, Solicitors for the Administratrices.)

TRUSTEES ACT, 1962.

Notice to Creditors and Claimants.

In the matter of the will of Brian Reginald Gliddon, late of 50 Comer Street, Como, in the State of Western Australia, Business Manager and Company Director, deceased.

CREDITORS and other persons having claims (to which section 63 of the Trustees Act, 1962, relates) in respect of the estate of the abovenamed deceased who died on the 27th day of August, 1966, are required by the Executors John Edward Victor Murdoch and Robert Henry Stowe, care of Messrs Lavan & Walsh, Solicitors, of 12 Howard Street, Perth, in the said State to send particulars of their claims to them by the 20th day of May, 1967, after which date the said John Edward Victor Murdoch and Robert Henry Stowe may convey or distribute the assets having regard only to the claims of which they then have notice.

Dated this 10th day of April, 1967

(Lavan & Walsh of 12 Howard Street, Perth, Solicitors for the Executors.)

TRUSTEES ACT, 1967.

Notice to Creditors and Claimants.

THE WEST AUSTRALIAN TRUSTEE EXECUTOR AND AGENCY COMPANY LIMITED, of 135 St. George's Terrace, Perth, requires creditors and other persons having claims (to which section 63 of the Trustees Act, 1962, relates) in respect of the estates of the undermentioned deceased persons, to send particulars of their claims to it by the date stated hereunder, after which date the company may convey or distribute the assets, having regard only to the claims of which it then has notice.

Last Day for Claims, 14th May, 1967.

Trenaman, Cuthbert Claude, formerly of Mary Street, Watermans Bay, but late of Rowethorpe, Hillview Terrace, Bentley, retired engineer, died 20/9/66.

Loveridge, Florence Irene, formerly of 35 Labouchere Road, South Perth, but late of the Home of Peace Subiaco, widow, died 5/9/66.

Ledden, Esther Emily Maude, late of Maurice Zeffert Home, Yokine, widow, died 10/12/66.

Reidy-Crofts, Alma Kate, formerly of 54 Mill Point Road, South Perth, but late of Ferndale Home, 15 Rheola Street, West Perth, widow, died 3/2/67.

Glance, Nellie Elizabeth, formerly of 17 Kishorn Road, but late of 149a Ardross Street, Mount Pleasant, widow, died 23/11/66.

Rowe, Mary Violet, late of 11 Stone Street, South Perth, widow, died 8/2/67.

Last Day for Claims, 21st May, 1967. Holtzman, Victor Richard, late of 60 Davis Street, Boulder, miner, died 17/11/66.

Dated at Perth this 13th day of April, 1967.

W. H. N. COOMBS, Manager.

TRUSTEES ACT, 1962.

Notice to Creditors and Claimants.

CREDITORS and other persons having claims (to which section 63 of the Trustees Act, 1962, relates) in respect of the Estates of the undermentioned deceased persons are required by The Perpetual Executors Trustees and Agency Company (W.A.) Limited, of 89 St George's Terrace, Perth, to send particulars of their claims to the Company by the undermentioned date after which date the said Company may convey or distribute the assets having regard only to the claims of which the Company then has notice.

North, Frank Wilfred, late of 162 Vincent Street, North Perth, retired business manager, died 31/12/66. Last day for claims, 19/5/67.

Beveridge, James Abner, late of 5 Leslie Street, Mount Lawley, railway employee, died 16/1/67. Last day for claims, 19/5/67.

Chipper, John Maley, late of 19 Kildare Road, Floreat Park, company director, died 2/2/67. Last day for claims, 19/5/67.

Dated at Perth this 11th day of April, 1967.

The Perpetual Executors Trustees and Agency Company (W.A.) Limited,

F. T. RODDA, Manager.

TRUSTEES ACT, 1962.

Notice to Creditors and Claimants.

CREDITORS and other persons having claims (to which section 63 of the Trustees Act relates) in respect of the estates of the undermentioned deceased persons are required to send particulars of their claims to me on or before the respective

dates shown hereunder after which dates I may convey or distribute the assets, having regard only to the claims of which I then have notice.	Acts of Parliament, etc.—continued.					
Dated at Perth this 10th day of April, 1967.	Dog Act 0.20					
W. J. ROBINSON,	Dried Fruits Act 0.20					
Public Trustee, 555 Hay Street, Perth.	Droving Act 0.15					
Job Hay Surces, 1 et al.	Egg Marketing Act 0.20					
Name Address Committee Date of Docth	Tilestonel Ast					
Name; Address; Occupation; Date of Death.						
Last Date for Claims, 14th May, 1967. Godden, Henry, also known as Goden, Henry; 29	Electricity Act 0.30					
Richmond Street, North Perth; retired lifter;	Evidence Act 0.40					
8/2/67. Thompson, Arthur Charles; Tudhoe Street, Wagin;	Factories and Shops Act 0.40					
retired shearing contractor; 20/1/67.	Feeding Stuffs Act 0.10					
Last Date for Claims, 21st May, 1967.	Fertilisers Act 0.15					
Hammond, Henry Robert; 7 Woodward Street,	Firearms and Guns Act 0.15					
Harvey; retired Public Works Department employee; 16/2/67.	This begins and					
Harding, Annie; 11 Hackett Street, Mandurah;						
married woman; 18/2/67. Proctor, John Steven; 310 Egan Street, Kalgoorlie;	Forests Act 0.20					
miner; 22/2/67.	Fremantle Harbour Trust Act 0.30					
Dornan, Charles William; 191 Augustus Street, Geraldton: retired clerk and caretaker;	Friendly Societies Act and Amendments 0.30					
Geraldton; retired clerk and caretaker; 25/1/67.	Gold Buyers Act 0.20					
Last Date for Claims, 28th May, 1967.	Hawkers and Pedlars Act 0.05					
Whitford, Percy Russell; 88 Goodwood Parade,	TT141- A-/					
Rivervale: retired railway clerk; 27/2/67.	Health Act 1.00					
Curwood, Florence; 27 Caledonian Avenue, Maylands; widow; 25/1/67.	Hire Purchase Act 0.30					
Dyson, Herbert George; Flat 12, 7 Burtway, Adelaide Terrace, Perth; retired civil servant;	Illicit Sale of Liquor Act \dots 0.10					
24/3/67.	Industrial Arbitration Act 1.00					
Buckingham, Edna Muriel; 568 William Street, Mount Lawley; widow; 17/2/67.	Inebriates Act 0.15					
Martin, William George; 56 Watkins Street,	Infants, Guardianship of, Act 0.15					
White Gum Valley; marine dealer; 16/1/67. Hills, Ethel; Braille Hospital, Victoria Park;	Inspection of Machinery Act with Regula-					
widow; 21/11/66.	tions 0.40					
Weston, Nellie Lane; 14 Schruth Street, Kelmscott; married woman; 16/2/67.	Inspection of Scaffolding Act 0.20					
Smyth, John; 32 Central Avenue, Swanbourne;	Interpretation Act 0.30					
pensioner; 6/11/66. McIntosh, George Charles Berslum, also known	Tuning tion and Dights in Titates Act					
as McIntosh, George Charles and Harris,	Tustices Act					
George Charles; 28 Guildford Road, Mount Lawley, retired steward; 2/9/66.	Justices Act 0.40					
Tapper, Phyllis Ada, also known as Tapper, Phyllis	Legal Practitioners Act 0.30					
Ann; formerly of 46 Fourth Avenue, Mount Lawley, but late of Claremont; married	Land Act 0.50					
woman; 26/1/67.	Licensed Surveyors Act \dots \dots 0.20					
	Licensing Act 0.70					
	Limitation Act 0.20					
ACTS OF PARLIAMENT, ETC., FOR SALE AT	Limited Partnerships Act 0.10					
GOVERNMENT PRINTING OFFICE.	Local Covernment Act					
In every case postage is additional to the printed price.						
princea price.	Marine Stores Dealers Act 0.15					
Abattoirs Act 0.20	Marriage Act 0.30					
Administration Act 0.40	Married Women's Property Act 0.10					
Adoption of Children Act 0.15	Medical Practitioners Act 0.20					
Associations Incorporation Act and Regulations 0.20	Metropolitan Water Supply, Sewerage and Drainage Act 0.40					
Auctioneers Act 0.15	Wills Act					
Bills of Sale Act 0.30	Mine Workers' Relief Fund Act and Regu-					
Brands Act 0.20	lations 0.35					
Bush Fires Act 0.40	Mines Regulation Act 0.50					
Carriers Act 0.05	Money Lenders Act					
Child Welfare Act 0.40						
Companies Act 2.00	Native Welfare Act 0.20					
Dairy Industry Act 0.20	$Partnership Act \qquad \qquad \qquad \qquad 0.15$					
Dairy Products Marketing Regulation Act 0.20	Pawnbrokers Act 0.15					
Declarations and Attestations Act 0.05	Pearling Act 0.30					
Dentists Act 0.30	Petroleum Act 0.35					

Acts of Parliam	ent, e	etcc	ontinu	ed.	
					\$
Pharmacy Act					0.30
Prevention of Cruelty t	o Ani	imals .	Act -		0.20
Plant Diseases Act					0.20
Poisons Act					0.40
Public Service Act					0.35
Public Works Act					0.40
Purchasers' Protection					0.10
Sale of Goods Act					0.20
Second-hand Dealers A					0.10
Seeds Act					0.15
Stamp Act					0.40
State Housing Act					0.40
State Transport Co-or	dinati	ion Ac	t	:	0.30
State Trading Concern	ns Act	t			0.20
Superannuation and Fa					0.40
Supreme Court Act					0.40
Timber Industry Regul					
lations					0.35
Town Planning and D	evelop	ment	Act .		0.30
Traffic Act					0.50
Truck Act					0.15
Trustee Act					0.50
Unclaimed Moneys Ac	t				0.10
Vermin Act					0.40
Veterinary Act					0.20
Water Boards Act .					0.30
Weights and Measures					0.30
Workers' Compensation	n Act				0.50
	age E				

SPECIAL NOTICE.

ADVERTISEMENTS.—Notices for insertion must be received by the Government Printer at the Government Printing Office, Station Street, Wembley, or at the Main Hall, Treasury Buildings, St. George's Terrace, Perth, BEFORE TEN O'CLOCK a.m. on THURSDAY, or the day preceding the day of publication, and are charged at the following rates:—

For the first eight lines, \$1.50.

For every additional line, 15c

and half-price for each subsequent insertion.

To estimate the cost of an advertisement, count eight words to a line; heading, signature and date being reckoned as separate lines.

All fees are payable in advance. Remittances should be made by money order, postal note, or cheque.

Where signatures are appended to copy for publication in the *Government Gazette* they must appear in typewritten or block characters below the written signature. Unless this is done, no responsibility will be accepted by this office for any error in the initials or names as printed.

The office at the Treasury Buildings, Perth, will be closed each day between 1 p.m. and 1.45 p.m.

All communications should be addressed to "The Government Printer, Station Street, Wembley."

GOVERNMENT GAZETTE.

NOTICE.

Subscriptions are required to commence and terminate with a quarter.

The Government Gazette is published on Friday in each week, unless interfered with by public holidays or other unforeseen circumstances.

SUBSCRIPTIONS.—The subscription to the Government Gazette is as follows:—\$8 per annum, \$4.50 per half year, and \$2.50 per quarter, including postage. Single copies current year, 20c; previous years, up to ten years, 40c; over ten years, 70c, postage extra.

CONTENTS. Page.
Agriculture, Department of 975
Appointments 945, 946-8, 950, 951, 961, 962, 970, 975, 978
Bank Holidays Proclaimed 941
Building Societies Act 975
5 -
Bush Fires Act
office acceptance of the contract of the contr
Clean Air Act, 1964—Day of coming into operation 942
Commissioners for Declarations 950
Companies Act 979
Crown Law Department 950
Deceased Persons' Estates 980-1
Electoral
Explosives and Dangerous Goods Act 945
Fisheries
Forestry 944, 961
Health Department 943, 951
Hospitals Act
Land Agents Act 946
Land Drainage 944-5
Lands Department 942-3, 943-4, 951-61
Library Board 975
Licensing 950
Local Government Department 967-72
Main Roads 941-2, 950, 965-6
Metropolitan Water Supply, etc 945, 966-7
Mines Department 945, 975-9
Municipalities 967-72
Notices of Intention to Resume Land 965-6
Notice of Intention to Sell Resumed Land 965
Orders in Council 943-5
Partnerships Dissolved 979-80
Plant Diseases Act 975
Portfolios—Temporary allocation of 945
Premier's Department 945
Proclamations
Public Service Commissioner 946-9
Public Trustee 980-1
Public Works Department 944-5, 964-5
Sale of Land 965
Stamp Act 946
State Housing Act 961
Stock Diseases Act 975
Tender Board
Tenders Accepted
Tenders Invited
Town Planning 962-4
Treasury 945-6
Trustees Act 980-1
11400000 ACC