

Governmen

OF

WESTERN AUSTRAIIA

(Published by Authority at 3.30 p.m.)

(REGISTERED AT THE GENERAL POST OFFICE, PERTH, FOR TRANSMISSION BY POST AS A NEWSPAPER)

[1968 No. 25] PERTH: FRIDAY, 29th MARCH

Legal Contribution Trust Act, 1967.

PROCLAMATION

WESTERN AUSTRALIA, TO WIT, DOUGLAS ANTHONY KENDREW, Governor. EL.S.J WHYPEFAS if is opported by section 2, of the Legral

WHEREAS it is enacted by section 2 of the Legal Contribution Trust Act, 1967 that that Act shall come into operation on a date to be fixed by proclamation, and that it is not necessary that the whole of the Act be proclaimed to come into operawhole of the Act be proclaimed to come into opera-tion on one day, and the several Parts or sections may be proclaimed to come into operation on such respective days as are fixed by proclamation: Now, therefore, I, the Governor, acting with the advice and consent of the Executive Council do hereby fix the date on which this proclamation is pub-lished in the *Government Gazette* as the date on which Parts I to IV (inclusive) and Part VI of the Legal Contribution Trust Act, 1967 shall come into operation. operation.

Given under my hand and the Public Seal of the said State at Perth, this 28th day of March, Nineteen hundred and sixty-eight. By His Excellency's Command,

ARTHUR GRIFFITH, Minister for Justice.

GOD SAVE THE QUEEN ! ! !

Prisons Act, 1903-1964.

PROCLAMATION

WESTERN AUSTRALIA, By His Excellency Major-General Sir Douglas TO WIT, DOUGLAS ANTHONY KENDREW, Governor. [L.S.] WITEREAS it is enacted by contained of the Most Honour-able Order of the Bath, Commander of the Most Distinguished Order of Saint Michael and Saint George, Companion of the Most Honour-able Order of the Bath, Commander of the Most Excellent Order of the British Empire, Companion of the Distinguished Service Order, Governor in and over the State of Western Australia and Its Dependencies in the Com-monwealth of Australia.

WHEREAS it is enacted by section 8 of the Prisons Act, 1903-1964, *inter alia*, that the Governor may, by proclamation in the Government Gazette declare any building, enclosure or place to be a gaol and any police station or lock-up to be a police and may in like manner discontinue and close any such gaol or police gaol; and whereas—

Gazette

- by a proclamation made the 26th May, 1931, and published in the Government Gazette on the 29th May, 1931, the lock-up (a) by at Meekatharra was declared to be a police gael within the meaning of the Prisons Act. 1903:
- (b) the police gaol at Kalgoorlie, being established before the commencement of the said Act was declared by section 7 thereof to be a police gaol within the meaning and for the purpose of the Act; and
- (c) the gaol at Geraldton, being established before the commencement of the said Act was declared by section 7 thereof to be a gaol within the meaning and for the purposes of the Act.

And whereas it is now expedient-

- (d) to discontinue and close the police gaol at Meekatharra;
- (e) to discontinue and close the police gaol at Kalgoorlie and to declare the buildings and enclosures of that police gaol to be a gaol to be known as the Kalgoorlie Regional Gaol; and
- (f) to extend the gaol at Geraldton by adding thereto the buildings and enclosures form-erly known as the Victoria District Hospital:

Now, therefore, I, the Governor acting with the advice and consent of the Executive Council, do hereby-

- (g) discontinue and close the police gaol at Meekatharra:
- (h) discontinue and close the police gaol at Kalgoorlie and declare the buildings and enclosures of that police gaol to be a gaol to be known as the Kalgoorlie Regional Gaol; and

(i) declare the gaol at Geraldton to be ex-tended by adding thereto the buildings and enclosures formerly known as the Victoria District Hospital,

with effect from the date of publication of this proclamation in the Government Gazette.

Given under my hand and the Public Seal of the said State, at Perth, this 21st day of February, 1968.

By His Excellency's Command,

J. F. CRAIG,

Chief Secretary.

GOD SAVE THE QUEEN 1 1 1

> Land Act, 1933. PROCLAMATION

 WESTERN AUSTRALIA, TO WIT, DOUGLAS ANTHONY KENDREW, Governor. EL.S.J
 By His Excellency Major-General Sir Douglas (Anthony Kendrew, Knight Commander of the Most Distinguished Order of Saint Michael and Saint George, Companion of the Most Honour-able Order of the Bath, Commander of the Most Excellent Order of the British Empire, Companion of the Distinguished Service Order, Governor In and over the State of Western Australia and its Dependencies In the Com-monwealth of Australia.

Corres. 3954/67.

WHEREAS by section 31 of the Land Act, 1933, the Governor may by proclamation and subject to such conditions as may be expressed therein, classify as of Class A any be expressed therein, classify as of Class A any lands of the Crown reserved to Her Majesty for any of the purposes specified in the said section; and whereas it is deemed exped-ient that Reserve No. 29057 for the purpose of "Camping, Caravan Park and Water" as described hereunder, should be classified as of Class A: Now, therefore I the Governor with the advice of therefore, I, the Governor with the advice of Executive Council do by this my Proclamation classify as of Class A the reserve described hereunder.

Schedule.

Reserve No. 29057 (Tunney Lot 33). Area 165 acres 1 rood 9 perches. (Plan Tunney Townsite.) Given under my hand and the Public Seal of the said State, at Perth, this 21st day of March, 1968.

By His Excellency's Command, STEWART BOVELL, Minister for Lands.

GOD SAVE THE QUEEN !!!

Land Act. 1933. PROCLAMATION

| WESTERN AUSTRALIA, | By His Excellency Major-General Sir Douglas |
|--------------------|---|
| TO WIT, | Anthony Kendrew, Knight Commander of the |
| DOUGLAS ANTHONY | Most Distinguished Order of Saint Michael and |
| KENDREW, | Saint George, Companion of the Most Honour- |
| Governor. | able Order of the Bath, Commander of the |
| [L.S.] | Most Excellent Order of the British Empire, |
| | Companion of the Distinguished Service Order, |
| | Governor in and over the State of Western |
| | Australia and its Dependencies in the Com- |
| | monwealth of Australia. |

Corres. 3953/67.

WHEREAS by section 31 of the Land Act, 1933, the Governor may by proclamation and subject to such conditions as may be expressed therein, classify as of Class A any lands of the Crown reserved to Her Majesty for any of the purposes specified in the said section; and whereas it is deemed expedient that Reserve No. 29056 for the purpose of "National Pork" Park" as described hereunder, should be classified as of Class A: Now, therefore, I, the Governor with the advice of Executive Council do by this my Proclamation classify as of Class A the reserve described hereunder.

Schedule.

Reserve No. 29056 (Tunney Lot 32). Area 134 acres 2 roods 10 perches. (Plan Tunney Townsite.) Given under my hand and the Public Seal of the said State, at Perth, this 21st day of March, 1968. By His Excellency's Command,

STEWART BOVELL,

Minister for Lands.

GOD SAVE THE QUEEN !!!

Transfer of Land Act, 1893-1959. PROCLAMATION

WESTERN AUSTRALIA, By His Excellency Major-General Sir Douglas TO WIT, DOUGLAS ANTHONY KENDREW, Governor. IL.S.] Mothony Kendrew, Knight Commander of the Most Distinguished Order of Saint Michael and Saint George, Companion of the Most Honour-able Order of the Bath, Commander of the Most Excellent Order of the British Empire, Companion of the Distinguished Service Order, Governor in and over the State of Western Australia and its Dependencies in the Com-monwealth of Australia.

Corres. 5735/50, V.4.

WHEREAS by the Transfer of the Land Act, 1893-1959, the Governor is empowered by Proclamation in the Government Gazette to revest in Her Majesty as of Her former estate all or any lands, whereof Her Majesty may become the registered whereof Her Majesty may become the registered proprietor, and whereas Her Majesty is now the registered proprietor of the lands described in the schedules hereto: Now, therefore, I, the Governor with the advice and consent of the Executive Coun-cil, do by this my Proclamation revest in Her Majesty, Her heirs, and successors, the land described in the schedules hereto as of Her former estate.

Given under my hand and the Public Seal of the said State, at Perth, this 21st day of March, 1968.

By His Excellency's Command,

STEWART BOVELL,

Minister for Lands.

GOD SAVE THE QUEEN !!!

Schedule 1.

- Corres.; Description of Land; Certificate of Title: Volume; Folio.
- 3294/65—Portion of Dampier Location 19 and being lot 1 on Diagram 32584; 27; 129A.
- 2742/67—Portion of Plantagenet Location 24 and being lot 3, the subject of Diagram 34253; 37; 158A.

Schedule 2.

Corres.; Description of Land.

- 104/66-Portion of Swan Locations 14 and 14A and being Lots 3 and 4 on Diagram 33901 and being the balance of the land comprised in Certificates of Title Volume 1258, folios 112 and 113.
- 771/67—Portion of Cockburn Sound Location 552 and being Lot 1, subject of Diagram 34249 and being part of the land com-prised in Certificate of Title Volume 1286, folio 868.
- 771/67—Portion of Cockburn Sound Location 552 and being Lot 2 subject of Diagram 34250 and being part of the land com-prised in Certificate of Title Volume 1286, folio 868.
- 1693/66-Portion of Swan Location 2039 and being Lot 18 on Diagram 29684, and being portion of the land comprised in Cer-tificate of Title Volume 1303, folio 149.
- 3500/66—Portion of Kelmscott Sub-Lot 51 and being Lot 25 on Diagram 33883 and being part of the land comprised in Certificate of Title Volume 32, folio 375A.
- 3893/66—Portion of Perthshire Location At and being Lot 107 on Plan 8831 and being part of the land comprised in Certificate of Title Volume 41, folio 36A.
- 3501/66—Portion of Kelmscott Sub-Lot 52 and be-ing Lot 18 on Diagram 33883 and being part of the land comprised in Certificate of Title Volume 32, folio 375A.
- 5039/65-Portion of Canning Location 21 and being portion coloured blue and marked Drain Reserve on Plan 8728 and being part of the land comprised in Certifi-cate of Title Volume 20, folio 40A.
- 772/66-Portion of Swan Location 1214 and being Lot 42 on Diagram 32588 and being part of the land comprised in Certi-ficate of Title Volume 20, folio 333A.

- 658/67-Portion of Swan Location 30 and being Portion coloured blue and marked Drain Reserve on Diagram 34174 and being part of the land comprised in Certificate of Title Volume 33, folio 342A.
- 1692/67-Portion of Perthshire Location Au and being Lot 344 on Plan 8907 and being part of the land comprised in Certifi-cate of Title Volume 27, folio 57A.

Factories and Shops Act, 1963-1965.

PROCLAMATION

| | PROU |
|--------------------|--------|
| WESTERN AUSTRALIA, | By H |
| TO WIT, | ∫Antho |
| DOUGLAS ANTHONY | Most |
| KENDREW, | Saint |
| Governor. | able |
| [L.S.] | Most |
| | Compa |
| | Govern |

ROCLAMATION By His Excellency Major-General Sir Douglas Anthony Kendrew, Knight Commander of the Most Distinguished Order of Saint Michael and Saint George, Companion of the Most Honour-able Order of the Bath, Commander of the Most Excellent Order of the British Empire, Companion of the Distinguished Service Order, Governor in and over the State of Western Australia and its Dependencies in the Com-monwealth of Australia.

F. and S. 84/62.

WHEREAS it is provided (inter alia), by section 5 of the Factories and Shops Act, 1963-1965, that "public holiday" means (in addition to the days therein specified) any day appointed by the Governor by proclamation to be a public holiday throughout the State and in relation to a district or locality includes any day so appointed to be a public holiday in the district or locality specified in the proclamation; and whereas it appears to me, in the proclamation; and whereas it appears to me, the Governor, expedient that the day hereinafter mentioned should be appointed a public holiday and a half-holiday, respectively, in the parts of the State set forth hereunder: Now, therefore, I, the Governor, acting with the advice and consent of the Executive Council, do hereby appoint the 13th day of April, One thousand nine hundred and sixty-eight to be a public holiday in every part of the State, except the municipality of the Shire of Mandurah and to be a half-holiday in the muni-cipality of the Shire of Mandurah; and all shops (except small shops and exempted shops) and ware-(except small shops and exempted shops) and warehouses, shall according to the area in which they are situated, be kept shut on that day or after the hour of one o'clock in the afternoon on that day.

Given under my hand and the Public Seal of the said State, at Perth, this 21st day of March, 1968.

By His Excellency's Command,

D. H. O'NEIL,

Minister for Labour. GOD SAVE THE QUEEN !!!

Petroleum (Submerged Lands) Act, 1967. Petroleum (Submerged Lands) Registration Fees Act, 1967.

PROCLAMATION

PROCLAMATION WESTERN AUSTRALIA, By His Excellency Major-General Sir Douglas TO WIT, DOUGLAS ANTHONY KENDREW, Governor. IL.S.] Most Distinguished Order of Saint Michael and Saint George, Companion of the Most Honour-able Order of the Bath, Commander of the Most Excellent Order of the British Empire, Companion of the Distinguished Service Order, Governor in and over the State of Western Australia and its Dependencies in the Com-monwealth of Australia.

WHEREAS it is enacted by section 2 of the Petro-leum (Submerged Lands) Act, 1967, that that Act or any provision thereof shall come into operation on such date or such dates as are respectively fixed by proclamation; and whereas it is enacted by section 2 of the Petroleum (Submerged Lands) Registration Fees Act, 1967, that that Act shall come into operation on a date to be fixed by proc-lamation: Now therefore I, the Governor, acting with the advice and consent of the Executive Counwith the advice and consent of the Executive Coun-cil do hereby fix the 1st day of April, Nineteen hundred and sixty-eight as the date on which the Petroleum (Submerged Lands) Act, 1967, and the Petroleum (Submerged Lands) Registration Fees Act, 1967, shall come into operation.

Given under my hand and the Public Seal of the said State at Perth this 28th day of March, 1968.

By His Excellency's Command, A. F. GRIFFITH,

Minister for Mines. GOD SAVE THE QUEEN ! ! !

At a meeting of the Executive Council held in the Executive Council Chambers at Perth, this 21st day of March, 1968, the following Orders in Council were authorised to be issued:

Land Act, 1933-1967.

ORDER IN COUNCIL.

Corres. 6329/07, V.3.

WHEREAS by section 33 of the Land Act, 1933-1967, it is made lawful for the Governor to direct that any Reserve shall vest in and be held by any Municipality, Body Corporate, or other person or persons to be named in the order in trust for the the life or other public puperson to be Specified the like or other public purposes to be specified in such order; and whereas it is deemed expedi-ent that Reserve No. 29082 shall vest in and be held by the Minister for Works in trust for the fol-lowing objects and purposes (that is to say) namely Harbour and Port, and purposes ancillary to or in connection therewith (but subject to the provisions of the Leslie Solar Salt Industry Agreement Act, 1966) or other the purposes for which the land is reserved, with power to the said the Minister for Works to lease the whole or any por-tion thereof for any term subject nevertheless to the powers reserved to me by section 37 of the said Act.

> W. S. LONNIE, Clrk of the Council.

Land Act, 1933-1967. ORDERS IN COUNCIL.

WHEREAS by section 33 of the Land Act, 1933-1967, it is made lawful for the Governor to direct that any Reserve shall vest in and be held by any municipality, body corporate, or other person or persons to be named in the order in trust for the like or other public purposes to be specified in such order; and whereas it is deemed expedient, as follows:

Corres. 4388/97, V.4.—That Reserve No. 4091 should vest in and be held by the Town of Kal-goorlie in trust for the purpose of "Recreation".

(The Order in Council dated the 1st April, 1903, is hereby superseded.)

Corres. 2257/32.—That Reserve No. 20951 should vest in and be held by the Shire of Mundaring in trust for the purpose of a "Kindergarten".

Corres. 1308/67.--That Reserve No. 29064 should vest in and be held by the Shire of Exmouth in trust for the purpose of "Community Youth Centre".

Now, therefore, His Excellency the Governor, by and with the advice and consent of the Executive Council, doth hereby direct that the beforemen-tioned Reserves shall vest in and be held by the abovementioned bodies, in trust for the purposes aforesaid, subject nevertheless to the powers reserved to him by section 37 of the said Act.

W. S. LONNIE, Clerk of the Council.

Land Act, 1933-1967. ORDER IN COUNCIL.

Corres. 3691/07.

WHEREAS by section 33 of the Land Act, 1933-1967, it is made lawful for the Governor to direct that any Reserve shall vest in and be held by any municipality, body corporate, or other person or persons to be named in the Order, in trust for any of the purposes set forth in section 29 of the roid Act on for the life or other in the section 29 of the said Act, or for the like or other public purposes to be specified in such Order and with power of to be specified in such Order and with power of subleasing; and whereas it is deemed expedient that Reserve No. 11078 should vest in and be held by Messrs. N. Clifton, J. Tyrrell, P. J. Edwards, T. D. Tyrrell, C. Hynes and J. Depiazzi, in trust for the purpose of "Recreation": Now, therefore, His Excellency the Governor, by and with the odvice and expert of the Eventium Council data advice and consent of the Executive Council, doth hereby direct that the beforementioned Reserve

shall vest in and be held by Messrs. N. Clifton, J. Tyrrell, P. J. Edwards, T. D. Tyrrell, C. Hynes and J. Depiazzi, in trust for Recreation, with power to the said Messrs. N. Clifton, J. Tyrrell, P. J. Edwards, T. D. Tyrrell, C. Hynes and J. Depiazzi, subject to the approval in writing of the Minister for Lands being first obtained, to lease the whole or any portion of the said Reserve for any term not exceeding five (5) years from the date of the lease subject nevertheless to the powers reserved to him by section 37 of the said Act.

(The Order in Council dated the 22nd May, 1952, is hereby superseded.)

W. S. LONNIE, Clerk of the Council.

Land Act, 1933-1967. ORDERS IN COUNCIL.

WHEREAS by section 33 of the Land Act, 1933-1967, it is made lawful for the Governor to direct that any Reserve shall vest in and be held by any municipality, body corporate, or other person or persons to be named in the Order, in trust for any of the purposes set forth in section 29 of the said Act, or for the like or other public purposes to be specified in such Order and with power of subleasing; and whereas it is deemed expedient, as follows:—

Corres. 774/67.—That Reserve No. 29044 should vest in and be held by the Shire of Port Hedland, in trust for the purpose of a "Caravan Park".

Corres. 3547/65.—That Reserve No. 29069 should vest in and be held by the Shire of Port Hedland, in trust for the purpose of "Public Recreation".

Now, therefore, His Excellency the Governor, by and with the advice and consent of the Executive Council, doth hereby direct that the beforementioned Reserves shall vest in and be held by the abovementioned bodies, in trust for the purposes aforesaid, with power to the said bodies, subject to the approval in writing of the Minister for Lands being first obtained, to lease the whole or any portion of the said Reserves for any term not exceeding 21 years from the date of the lease subject nevertheless to the powers reserved to him by section 37 of the said Act.

> W. S. LONNIE, Clerk of the Council.

Land Act, 1933-1967. ORDER IN COUNCIL.

Corres. 104/66.

WHEREAS by section 33 of the Land Act, 1933-1967, it is made lawful for the Governor to direct that any Reserve shall vest in and be held by any municipality, body corporate, or other person or persons to be named in the Order, in trust for any of the purposes set forth in section 29 of the said Act, or for the like or other public purposes to be specified in such Order and with power of subleasing; and whereas it is deemed expedient that Reserve No. 29036 should vest in and be held by the Shire of Swan-Guildford for a period of ten years, in trust for the purpose of "Quarry (Clay)". Now, therefore, His Excellency the Governor, by and with the advice and consent of the Executive Council, doth hereby direct that the beforementioned Reserve shall vest in and be held by the Shire of Swan-Guildford for a period of ten years, in trust for "Quarry Clay)", with power to the said Shire of Swan-Guildford, subject to the approval in writing of the Minister for Lands being first obtained, to lease the whole or any portion of the said Reserve for any term not exceding 10 years from the date of the Order subject nevertheless to the powers reserved to him by section 37 of the said Act, subject to the condition that at the expiration of a period of ten years from the date of gazettal the Reserve will be cancelled and the subject land will be reserved for the purpose of a Park.

W. S. LONNIE, Clerk of the Council.

Land Act, 1933-1967.

ORDER IN COUNCIL.

Corres. 1708/01, V.2.

WHEREAS by section 33 of the Land Act, 1933-1967, it is *inter alia*, made lawful for the Governor by Order in Council to direct that any land reserved pursuant to the provisions of that Act shall be granted in fee simple to any person (as defined in the said section) subject to the conditions that the person shall not lease or mortgage the whole or any part of the land without the consent of the Governor and subject to such other conditions and limitations as the Governor shall deem necessary to ensure that the land is used for the purpose for which the land is reserved as aforesaid; and whereas it is deemed expedient that Reserve No. 7735 (Fremantle Lots 1432 and 1469) should, subject as aforesaid, be granted in fee simple to the Fremantle Hospital Board to be held in trust for "Hospital Purposes". Now, therefore, His Excellency the Governor by and with the advice and consent of the Executive Council doth hereby direct that the beforementioned reserve shall be granted in fee simple to the aforesaid body, to be held in trust for the aforesaid purpose, subject to the conditions that the land shall not be leased or mortgaged in whole or in part without the consent of the Governor.

> W. S. LONNIE, Clerk of the Council.

Local Government Act, 1960.

ORDER IN COUNCIL.

WHEREAS by section 288 of the Local Government Act, 1960, it shall be lawful for the Governor, on request by a Council of a Municipal District, by Order published in the Government Gazette to declare any lands reserved or acquired for use by the public or used by the public as a street, way, public place, bridge or thoroughfare, under the care, control, and management of the Council, or lands comprised in a private street, constructed and maintained to the satisfaction of the Council, or lands comprised in a private street of which the public has had uninterrupted use for a period of not less than ten years, as a public street and if the Council thinks fit, that the Governor shall declare the width of the carriageway and footpaths of the public street; and whereas Councils mentioned in the schedule hereto said have requested that certain lands named and described in the said schedule, which have been reserved for streets: Now, therefore, His Excellency the Governor by and with the advice and consent of the Executive Council, doth hereby declare the said lands to be public streets, and such land shall, from the date of this Order, be absolutely dedicated to the public as streets within the meaning of any law now or hereafter in force.

Schedule.

Town of Bunbury.

L. & S. Corres. 3284/59 (R.2156).

Road No. 1957 (Clarke Street—extension, portion formerly Gibson Street). A strip of land one chain wide, leaving the western terminus of Road No. 1957 (Clarke Street) on the eastern alignment of Gibson Street and extending, as surveyed and as coloured brown on Land Titles Office Diagram 25683 and green on Diagram 1113, westward to and through Lot 285 of Leschenault Location 41 (Plan 2138 Sheet 1) to its western boundary.

Road No. 13600. Gibson Street as surveyed and shown on Land Titles Office Plan 2138 Sheet 1, from Mangles Street to Clarke Street, including the widening shown on Diagram 25683.

(Public Plans Bunbury Townsite Sheets 1 and 3.)

Road No. 13597. Waltham Way (portion formerly Josephine Street) A strip of land irregular in width, leaving Ardagh Street at the north western corner of Lot 61 of Swan Location 1216 (Land Titles Office Plan 8368) and extending as surveyed and shown coloured brown and marked "Josephine Street" on Plan 2478 and "R.O.W." on Plan 8868 and Diagram 29710, eastward and northward along the northern boundaries of Lots 61, 60, 59, 58, 57 and 56 on Plan 8868 and the western boundaries of Lots 55, 54, 53, 52 and 51 (Plan 8868) to a line in prolongation westward of the northern boundary of said lot 51. (Public Plan P142-4.)

Shire of Mandurah.

L. & S. Corres. 2887/65 (R.2152).

Road No. 13599 (Park Road). A strip of land one chain wide, widening at its commencement and terminus, leaving Cooper Street at the south-western corner of Lot 1 of Cockburn Sound Loca-tion 16 (Land Titles Office Diagram 20749) and extending, as surveyed and coloured brown on the said diagram and Diagram 20252 and Plans 6819 said diagram and Diagram 20252 and Plans 6819 and 7141, northward along the western boundary of said Lot 1 to Allnut Street at its northwestern corner. (Public Plan Mandurah Townsite.)

Shire of Perth.

L. & S. Corres. 1991/67 (R.2151).

Road No. 13598 (Norman Place). A strip of land one chain wide, widening at its commencement and terminus, commencing at the north western corner of Lot 108 of Perthshire Location At (Land Titles Office Plan 8331) and extending as surveyed and marked "Norman Place" and "R.O.W." on said plan and Diagram 25083 southward along the western boundaries of the said Lot and Lots 108 to 112 inclusive to the northern alignment of Norman Struct (Diag Place 4) Norman Street. (Plan P138-4.)

Shire of Swan-Guildford. L. & S. Corres. 100/68 (R.2149).

Road No. 13596 (Riverview Avenue). A strip of land one chain wide, widening at its commence-ment, leaving the south western alignment of Kingsley Drive (Land Titles Office Plan 5847) and extending as surveyed and as shown on the said plan south westward along the north western boundaries of Lot 60 and Lots 59 to 52 on the said plan, to the western corner of the last mentioned lot and anyword through Grown Land to the south lot and onward, through Crown Land to the south western boundary of Swan Location 23. (Public Plan 1D/20 NE.)

W. S. LONNIE, Clerk of the Council.

Forests Act, 1918-1964.

ORDER IN COUNCIL.

F.D. 289/66; L. & S. 6073/99, V.9. WHEREAS by the Forests Act, 1918-1964 it is provided that a dedication under the said Act of Crown land as a State Forest may be revoked in whole or in part in the following manner—

- (a) the Governor shall cause to be laid on the Table of each House of Parliament a proposal for such revocation,
- (b) after such proposal has been laid before Parliament the Governor, on a resolution being passed by both houses that such proposal be carried out, shall by Order in Council revoke such dedication;

And whereas His Excellency the Governor did cause to be laid on the Table of each House, of Parliament his proposal dated the Nineteenth day of October, 1966, for the revocation in part of the dedication of Crown lands as State Forest: And whereas after such proposal had been laid before Parliament a resolution was passed by both

Houses that such proposal should be carried out: Now, therefore, His Excellency the Governor with the advice and consent of the Executive Council doth hereby revoke in part the dedication of Crown land as State Forest No. 20 by excising that portion of such State Forest as is described in the schedule hereto.

> W. S. LONNIE, Clerk of the Council.

Schedule.

State Forest 20: Area of approximately 1 acre situate on the southern boundary of Greenbushes Townsite. Bounded by lines commencing at a Townsite. Bounded by lines commencing at a point on the southeastern side of Road Number 2954 situate in prolongation southeasterly of the eastern side of George Street and extending southeasterly along that prolongation to its intersec-tion with the prolongation northeasterly of the southeastern side of a one chain road passing along the southeastern boundary of Greenbushes Town lot 188, thence southwesterly along that prolonga-tion to the eastern side of the South Western Highway; hence northwesterly along that side to the southern side of Road Number 2954 aforesaid and thence generally northeasterly along that side to the starting point.

(On plan 414C/40E.4.)

Public Works Act, 1902-1967.

Public Water Supply Hopetoun and Access.

ORDER IN COUNCIL.

W. S. 348/66; Ex. Co. No. 663.

IN pursuance of the powers conferred in section 11 of the Public Works Act, 1902-1967, His Excellency the Governor, acting by and with the advice and consent of the Executive Council doth hereby authorise the Honourable Minister for Works to undertake, construct or provide Public Water Supply Hopetoun and Access on the land shown coloured green on Plan P.W.D., W.A. 44584 which may be inspected at the office of the Minister for Works, Perth.

> W. S. LONNIE, Clerk of the Council.

Metropolitan Water Supply, Sewerage and Drainage Act, 1909-1965.

Metropolitan Water Supply.

ORDER IN COUNCIL.

M.W.B. 819081/68.

M.W.B. 819081/68. WHEREAS by the Metropolitan Water Supply, Sewerage and Drainage Act, 1909-1965, it is pro-vided that, subject to the provisions of the Act, the Metropolitan Water Supply, Sewerage and Drainage Board shall, with the approval of the Governor, have power to construct, provide and extend Water Works, Sewerage Works and Metro-politan Main Drainage Works; and whereas the preliminary requirements of the said Act have been complied with and plans sections and estibeen complied with and plans sections and esti-mates in respect of the works hereinafter mentioned have been submitted to and approved by the Governor in Council: Now therefore, His Excellency the Governor, by and with the advice and consent of the Executive Council, does hereby empower the Metropolitan Water Supply, Sewerage and Drainage Board to undertake the construction of the following works under the said Act, namely:---

Shire of Rockingham.

The construction of an eighteen inch diameter water main about six thousand seven hundred feet in length, as shown on plan M.W.B. No. 9915.

This Order in Council shall take effect from the 29th day of March, 1968. W. S. LONNIE,

Clerk of the Executive Council.

Metropolitan Water Supply, Sewerage and Drainage Act, 1909-1965. Metropolitan Water Supply. ORDER IN COUNCIL.

M.W.B. 825831/68.

WHEREAS by the Metropolitan Water Supply, Sewerage and Drainage Act, 1909-1965, it is pro-vided that, subject to the provisions of the Act, the Metropolitan Water Supply, Sewerage and Drainage Board shall, with the approval of the Governor, have power to construct, provide and extend Water Works, Sewerage Works and Metro-politan Main Drainage Works; and whereas the preliminary requirements of the said Act have been complied with and plaus sections and estimates in complied with and plans sections and estimates in respect of the works hereinafter mentioned have been submitted to and approved by the Governor in Council: Now, therefore, His Excellency the Governor, by and with the advice and consent of the Executive Council, does hereby empower the Metropolitan Water Supply, Sewerage and Drainage Board to undertake the construction of the following works under the said Act, namely:-

Shire of Perth.

The construction of a twelve inch diameter water main about two thousand, five hundred and twenty feet in length complete with valves and all other necessary apparatus and as shown on plan M.W.B. No. 9917.

This Order in Council shall take effect from the 29th day of March, 1968.

> W. S. LONNIE. Clerk of the Executive Council.

Country Towns Sewerage Act, 1948-1964. Bunbury Sewerage. Reticulation Area No. 9. ORDER IN COUNCIL.

P.W.W.S. 509/67.

WHEREAS by the Country Towns Sewerage Act, 1948-1964, it is provided that before undertaking the construction of Water Works, the Minister shall the construction of Water Works, the Minister shall submit plans, descriptions, books of reference and estimates of the proposed works to the Governor for approval; and that if they are approved, the Governor may forthwith by Order in Council, em-power the Minister to undertake the construction of the proposed works: Now, therefore, His Excel-lency the Governor with the advice of the Execu-tive Council doth hereby approve of the plans, des-criptions, books of reference and estimates marked criptions, books of reference and estimates marked on Plan P.W.D., W.A. 44418-1-1 for the construc-tion of Bunbury Sewerage Reticulation Area No. 9 which was duly submited for approval and hereby empowers the Minister to undertake the construction of the said works.

W. S. LONNIE, Clerk of the Council.

Country Areas Water Supply Act, 1947-1964. Metropolitan Water Supply, Sewerage and Drainage Act, 1909-1967. ORDER IN COUNCIL

P.W.W.S. 507/67; M.W.S.S. 60891/65, Vol. 3.

WHEREAS by section 8 of the Country Areas Water Supply Act, 1947-1964, and by section 7 of the Metropolitan Water Supply, Sewerage and the Metropolitan Water Supply, Sewerage and Drainage Act, 1909-1967, it is enacted that the Governor may, by Order in Council constitute a Country Water area, and from time to time alter or extend the boundaries of a Country Water Area, and of the Metropolitan Water, Sewerage and Drainage Area, or of any District thereof; and whereas it is desirable to alter the boundaries of and constitute the soid errors as hereinefter dea and constitute the said areas as hereinafter described: Now, therefore, His Excellency the Gover-nor, by and with the advice and consent of the Executive Council, and in exercise of the powers conferred by the said Acts, doth hereby order and declare as follows:-

That the boundaries of the Metropolitan Water, Sewerage and Drainage Areas are hereby altered by excising therefrom, and

that the Jarrahdale Country Water Area is hereby constituted by including therein the land as defined in the schedule hereunder, and the name Jarrahdale Country Water Area is assigned thereto.

Schedule.

Excision from Metropolitan Water, Sewerage and Drainage Area and Constitution of Jarrahdale Country Water Area.

All that portion of land bounded by lines starting from the northwestern corner of Cockburn Sound Location 303 and extending easterly along the northern boundary of that location and onwards to the northeastern side of Jarrahdale Road; thence southeasterly along that side to the north-ern side of Nettleton Road (Road No. 1730); thence easterly along that side to a point situate in proeasterly along that side to a point situate in pro-longation northerly of the eastern boundary of Location 273; then southerly to and along that boundary and onwards to the northern boundary of Location 86; thence easterly along that boundary of Location 282 to the northwestern corner of the northern severance of Location 663; thence 55 degrees 6 minutes 6 chains 21 and five-tenths links, 98 degrees 56 minutes 9 chains 43 and eight-tenths links and 129 degrees 37 minutes 8 chains 91 and seven-tenths links along boundaries of that severance; thence southwesterly to a southern corner of the northern severance of location 663 aforesaid situate 279 degrees 42 minutes 10 chains 85 and four-tenths links and 304 degrees 24 minutes 10 chains 73 and three-tenths links from the southeastern corner of that severance; thence 201 degrees 22 minutes 1 chain 2 and six-tenths links; thence 278 degrees 20 minutes about 4 chains 50 links; thence south to the southwestern side of Day Road (Road No. 1825); thence generally northwesterly along that side to the southeastern corner of Jarrahdale that side to the southeastern corner of Jarrahdale Lot 45; thence westerly along the southern bound-ary of that lot and westerly along the southern side of Sladden Street to a point situate south of the southwestern corner of lot 75; thence southerly to a point situate 5 chains east of the southeastern corner of Cockburn Sound Location 324; thence south-southwesterly to a point situate 7 chains east of the easternmost southeastern corner of Loca-tion 440; thence southwesterly through a point situate 10 chains east of the southeastern corner of situate 10 chains east of the southeastern corner of Location 171 and onwards to a line 31 feet 6 inches parallel to the centre line of the 54 inch Serpentine Main; thence northwesterly 15 chains along that line; thence northeasterly to the northeastern cor-ner of Location 171 aforesaid; thence northeasterly to the northeastern corner of location 440 aforesaid; thence north-northeasterly to a point on the southern boundary of location 324 aforesaid situate 5 chains westerly of its southeastern corner; thence northerly parallel to a line joining a point situate 5 chains east of the southeastern corner of location 324 aforesaid and a point on the southern side of Sladden Street aforesaid situate south of the south-Stadden Street aforesaid stuate south of the south-western corner of Jarrahdale Lot 75 aforesaid, to the southern side of Sladden Street aforesaid; thence westerly along that side to the western side of Cousens Street; thence northerly along that side to the southeastern corner of Cockburn Sound Loca-tion 48; thence westerly along the southern bound-ary of that location and westerly and northerly along boundaries of location 293 and onwards to the southern boundary of Location 26 aforesaid the southern boundary of Location 86 aforesaid; thence westerly and northerly along boundaries of that location and onwards to and along the western boundary of location 372 to the northeastern corner boundary of location 372 to the northeastern corner of location 1009; thence westerly along the north-ern boundary of that location to the southernmost southwestern corner of location 277; thence nor-therly, westerly and again northerly along bound-aries of that location to the southern boundary of location 303 aforesaid and thence westerly and northerly along boundaries of that location to the starting point being the lend delinested and shown starting point, being the land delineated and shown bordered blue on Plan M.W.B. 9909 and on Plan P.W.D., W.A., 44558-1-1.

> W. S. LONNIE, Clerk of the Council.

Local Government Act. 1960. Shire of Carnarvon.

ORDER IN COUNCIL.

L.G. 394/65.

WHEREAS it is enacted by section 433A of the Local Government Act. 1960, that the Governor may, inter alia, make and publish in the Government Gazette uniform general by-laws for all of any of the purposes for which by-laws may be made by a Council under Part XV of that Act, and, by order, declare that all or any such uniform general by-laws as are specified in the Order shall apply to the whole or any portion of a district so specified; and whereas the Governor has district so specified; and whereas the Governor has so made and published the uniform general by-laws hereinafter in this Order appearing; now, therefore, His Excellency the Governor acting with the advice and consent of the Executive Council and in exercise of the powers aforesaid, doth hereby declare that the whole of each of the uni-form general by-laws published in the *Govern-ment Gazette* on the 15th October, 1965, and amendments thereto, published in the *Government Gazette* from time to time thereafter shall apply to that portion of the district of the Shire of Car-naryon as described in the schedule hereto. narvon as described in the schedule hereto.

W. S. LONNIE,

Clerk of the Council.

Schedule.

All that portion of land bounded by lines starting from the northwestern corner of Gascoyne Location 8 and extending easterly along the north-Location 8 and extending easterly along the north-ern boundary of that location to the western boundary of location 11; thence northerly and easterly along boundaries of that location to the western boundary of location North 79; thence northerly along that boundary and the western boundary of location 16 to the northwestern corner of the last mentioned location; thence generally easterly along the northern boundaries of that loca-tion and locations 10. North 81 and North 82 to tion and locations 10, North 81 and North 82 to the western boundary of location 5; thence north-erly, easterly and southerly along boundaries of that location to the northwestern corner of location 203 (Reserve 24053); thence generally north-east-erly along the northwestern boundary of that loca-tion to the northwestern corner of location 24; thence easterly and southerly along boundaries of westerly of the northern boundary of location 69; thence easterly to and along that boundary to the northwestern corner of location 70; thence easterly and northeasterly along the northern boundaries of that location and location 71 to the north-eastern corner of the lastmentioned location; thence southerly along the eastern boundary of that loca-tion and onwards to the southern side of North West Coastal Highway; thence westerly along that side and onwards to the eastern boundary of loca-tion 199; thence southerly along that boundary and onwards to a point situate in prolongation easterly of the southern boundary of location 231; thence westerly to and along that boundary and the southern boundaries of locations 123, 122 and 4 to the eastern boundary of location 22; thence southerly and westerly along boundaries of that location and onwards to the northeastern corner of location 33; thence generally southerly and west-southwesterly along boundaries of that location 4 southwesterly along boundaries of that location to a point situate in prolongation northerly of the eastern boundary of location 34; thence southerly to and along that boundary and the eastern bounto and along that boundary and the eastern boun-dary of location 42 to the southeastern corner of the lastmentioned location; thence westerly along that southern boundary of location 42 aforesaid to the eastern boundary of location 38; thence southerly along that boundary and the eastern boundary of location 47 to the southeastern corner of the lastmentioned location; thence westerly and northerly along boundaries of that location to the southeastern corner of location 40; thence westerly and northerly along boundaries of that location to the southeastern corner of location 36; thence the southeastern corner of location 36; thence westerly along the southern boundary of that location to the eastern boundary of location 41; thence

southerly, westerly and northerly along boundaries of that location to the southeastern corner of location 46; thence westerly and northerly along boundaries of that location to the southern side of a one chain road passing along the southern boundary of location 27; thence westerly along that ide to the portheastern of location 32: side to the northeastern corner of location 32; thence southerly and westerly along boundaries of that location to its southwestern corner and thence northerly along the western boundaries of that location and locations 27, 9, North 74 and 8 to the starting point. (Public Plan Carnarvon Regional.)

AUDIT' ACT, 1904. (Section 33.)

The Treasury, Perth, 8th March, 1968.

Tsy. 672/46.

IT is hereby published for general information that Mr. J. L. Healy has been appointed as Certifying Officer for the Police Department as from the 14th December, 1967 to 9th February, 1968, inclusive.

> K. J. TOWNSING, Under Treasurer.

Public Service Commissioner's Office, Perth, 27th March, 1968.

THE following resignations have been accepted:----

- Name; Department; Date.
- J. H. Green; Crown Law; 20/3/68.
- H. F. Rettig; Mines; 15/3/68.
- G. K. Taylor; Police; 29/2/68.
- M. Ponnusamy; Crown Law; 27/2/68.
- K. C. Pollard; Agriculture; 1/3/68.
- R. Peers; Mines; 15/3/68.
- W. J. Lathbury; Police; 29/2/68.
- M. A. Keating; Local Government; 22/3/68.
- L. Allen; State Government Insurance Office; 1/3/68. D. Τ.
- T. McAtee; State Housing Commission; 8/3/68.
- L. M. Hamilton; Police; 8/3/68.
- J. M. Kay; Agriculture; 15/3/68.
- J. A. Kinsella; Police; 8/3/68.
- E. R. Walker; Lands and Surveys; 11/4/68.
- R. E. Page; Lands and Surveys; 18/3/68.
- T. L. S. J. Kennedy; Public Health; 24/1/68.
- J. F. Kenworthy; Child Welfare; 22/3/68.
- M. H. Merkel; Mines; 22/3/68.
- B. A. Buck; Mines; 22/3/68.
- B. J. Fort; Premier's; 5/4/68.
- D. H. Probert; Mines; 22/3/68.
- D. J. McRae; Government Stores; 5/4/68.
- E. Roberts; Native Welfare; 19/4/68. Scanlon; State Government Insurance в.
- Office; 19/3/68.
- E. Smart; Labour; 29/3/68.
- L. R. Colombera; Labour; 18/4/68.
- J. M. Sherlock; Agriculture; 23/2/68.
- J. A. Tonkin; Crown Law; 17/4/68.
- A. J. Haslett; Native Welfare; 1/3/68.
- N. Wiley; Crown Law; 17/4/68.
- S. D. Tanner; Government Stores; 8/3/68.
- C. L. Sidgwick; Treasury; 14/3/68.
- K. Cvibelis; Police; 8/3/68.
- J. M. Huggins; Police; 8/3/68.G. H. Malone; Government Stores; 22/3/68.
- The following retirements have been approved:-M. F. Jack; Metropolitan Water Supply Board; 26/4/68.
 - A. J. Bateman; Fisheries and Fauna; 24/7/68.
 - J. D. L. McLean; Mines; 22/5/68.
 - J. R. Dinning; State Housing Commission; 19/4/68.

The following offices have been created:-

Item 01 4785, Laboratory Assistant, G-VIII, Dairy Laboratory, Dairy Products Supervision, Dairying Division, Department of Agriculture. Item 01 8325, Botanist, Grade 3, P-II-3/8, Botany

Item 01 8325, Botanist, Grade 3, P-II-3/8, Botany Branch, Biological Services Division, Department of Agriculture.

The following office has been abolished:-

Item 01 4940, Laboratory Technician, Grade 3, G-II-1/2, Wokalup Research Station, Department of Agriculture, as from 29th March, 1968.

The title and classification of the following offices have been amended:----

Item 22 0038, occupied by D. C. Bevan, Administrative Branch, Metropolitan Water Supply Board, amended from Library Assistant, C-V, to Assistant Librarian, P-II-1/2(F), with effect from the 1st December, 1967.

Item 01 4420, vacant, Advisory Services Branch, Dairying Division, Department of Agriculture, amended from Field Assistant, G-VI, to Field Technician, Grade 3, G-II-1/2, item 01 4413, with effect from the 13th January, 1968.

IT is hereby notified for general information that Thursday, 25th April, 1968 (Anzac Day) will be observed as a holiday throughout the Public Service.

> R. H. DOIG, Public Service Commissioner.

DEPARTMENT OF NATIVE WELFARE.

Assistant District Officer.

(An interesting career for a youth in native welfare work.)

THE opportunity exists to commence at 17 years of age and progress to the senior positions in the Department.

The duties cover a wide range of activities associated with the promotion of the welfare of natives in Western Australia.

- Qualifications: Single, 17 to 19 years of age; Leaving Certificate or approved equivalent; current driver's licence.
- Salary Range: \$1,482-\$2,292 (gross) per annum, according to age. At 21, after satisfactory service, an Assistant will be appointed as a District Officer—salary \$3,292-\$4,662.
- General: Selection made by aptitude testing. A free course of study is provided. Initial appointment is to one of the six Divisional Offices throughout the State.

Further enquiries to the Department of Native Welfare, 638 Murray Street, Perth. For appointments, telephone 21 8424, extension 248.

Applications stating age, qualifications and experience should be addressed by 11th APRIL, 1968, to the undersigned.

R. H. DOIG, Public Service Commissioner.

VACANCIES IN THE PUBLIC SERVICE

| Department | | Position | Class | Gross Salary | Date Returnable |
|--------------------------------|----------|---|---------------------|------------------------------------|-------------------|
| Town Planning | | Planning Officer, Grade 3, Statutory Plan- ning Section (Item 33/0325) (a) (c) | P-II-2/8 | \$3,427-\$5,262 | 1968 5th April |
| Mines | | | G-II-1/2 | \$3,204-\$3,604 | do. |
| Do | | Petrologist, Grade 2, Geological Survey Branch (Item 23/4824) (a) (e) | P-II-2/8 | \$3,546-\$5,262 | do. |
| Do | | Geologist, Grade I, Geological Survey Branch (Item 23/5180) (a) (f) | P-II-9/11 | \$5,406-\$6,123 | do. |
| Child Welfare | | District Officer, Field Division (Item 10/1711) | G-II-1/5 | \$3,292-\$4,662 | do. |
| Mental Health Ser | vices | | P-I-3/5 | 6,964-7,568 (q) | do. |
| Education | | | C-II-3 | \$3,910-\$4,060 | do. |
| Agriculture | | | C-II-4 | \$4,220-\$4,380 | do. |
| Child Welfare | •••• ••• | Clerk, Records and Correspondence Section, Clerical Branch (Item 10/0250) | C-11-2 | \$3,620-\$3,760 | do. |
| Do. | | Clerk Assistant, Maintenance and Relief Section, Clerical Branch (Item 10/0900) | C-II-3 | \$3,910-\$4,060 | do. |
| Crown Law | | | C-II-1 | \$3,340\$3,480 | do. |
| Do | | | CII1 | \$3,340-\$3,480 | do. |
| Do | | | P-II-7/8 | \$4,729-\$5,262 | do. |
| Chief Secretary's | | Clerk, Internal Audit Section, Accounts Branch (Item 03/0690) | C-II-1 | \$3,340-\$3,480 | do. |
| Do. | | Clerk, Staff and Salaries Section, Accounts Branch (Item 03/1510) | C-II-1 | \$3,340-\$3,480 | do. |
| Electoral Lands and Surveys | 3 | Clerk (Item 15/0130) | C–II–1 P–II–9/10 | \$3,340-\$3,480 \$5,406-\$5,836 | do. do. |
| Do. | | Same D'C AL DI (T) | P-II-7/8 | \$4,729-\$5,262 | do. |
| Agriculture | | Plant Breeder, Grade 1, General Services Section, Wheat and Sheep Division (Item 01/5115) | P-I-1/4 | \$6,400-\$7,261 | do. |
| Do | | Adviser, Grade 1, General Services Section, Wheat and Sheep Division (Items 01/ 5116 and 5117) | P-I-1/4 | \$6,400-\$7,261 | do. |
| Do | | Adviser, Grade 1 (Katanning), Advisory Services Section, Wheat and Sheep Di- vision (Item 01/5515) | P-I-1/4 | \$6,400-\$7,261 | do. |
| Do | | Entomologist, Grade 1, Biological Services Division (Item 01/7727) | P-I-1/4 | \$6,400-\$7,261 | do. |
| Do | •••• ••• | Adviser, Grade 1, Seed Certification and Weed Control Branch, Biological Ser- vices Division (Item 01/8465) | P-I-1/4 | \$6,400-\$7,261 | do. |
| Do | ••••• | | P-I-1/4 | \$6,400-\$7,261 | do. |
| Do | | Adviser, Grade 1 (Carnarvon), North-West Division (Item 01/8835) | P-I-1/4 | \$6,400-\$7,261 | do. |

| Department | Position | Class | Gross Salary | Date Returnable |
|------------------------------------|--|---------------------|--|--------------------|
| Treasury | Senior Finance Officer, Accounting and Budgeting Section (Item 34/0420) (b) | C-II-10 | \$6,450-\$6,640 | 1968 11th April |
| Public Works | District Officer, Water Supply, Southern Cross, Country Water Supply Branch, | G–II–4 | \$4,182-\$4,342 | do. |
| Metropolitan Water Supply Board | Engineering Division (Item 29/3080) Engineer, Grade 2, Mechanical and Elec- trical Services Branch, Engineering Di- vision (Item 22/5850) (g) | P-II-10/11 P-I-1 | \$5,693-\$6,400 | do. |
| Education | Laboratory Assistant, Fremantle Technical School, Technical Education Division (Item 14/4455) (a) (h) | G–X or G–VIII | \$1,482 (17 years)- \$3,152 \$1,274 (17 years)- \$2,321 | do. |
| Public Works | Electrical Supervisor, Electrical Engineer- ing Design and Construction Section, Engineering Branches, Architectural Di- | G-II-4 | \$2,321 \$4,182–\$4, 342 | do. |
| Do | vision (Item 29/9037) (a) (i) Mechanical Supervisor, Mechanical Design and Construction Section, Engineering Branches, Architectural Divisiou (Item | G-II-4 | \$4,182-\$4,342 | do. |
| Do | 29/8772) (a) (j) Electrical Supervisor (Geraldton), Me- chanical and Plant Engineer's Branch, Engineering Division (Item 29/4103) (a) | G-II-4 | \$4,182-\$4,342 | do. |
| Do | (k) Engineering Draftsman, State Engineering Works, Engineering Division (Item 29/ 4635) (a) (l) | P-II-1-6 | \$3,190-\$4,596 | do. |
| Native Welfare (3 positions) | Welfare Officer, Field Division (Items 24/ 1070, 1102 and 1095) (a) (m) | G-III-1/3 | \$2,535-\$3,100 (o) | do. |
| Crown Law | Clerk-in-Charge, Strong Room, and Junior Assistant Registrar, Office of Titles (Item 13/0640) | C-II-7 | \$5,190\$5,530 | do. |
| Agriculture | Assistant Manager, Newdegate Research Station, Wheat and Sheep Division (Item 01/6440) | G-II-2/3 | \$3,577-\$4,022 | do. |
| State Housing Commission | Supervisor, Grade 1, Supervision Section, Architectural Division (Item 32/6770) (n) | G-II-4 | \$4,182-\$4,342 | do. |

VACANCIES IN THE PUBLIC SERVICE-continued

(a) Applications also called outside the Service under section 24.

(b) The possession of an academic qualification acceptable for Membership of the Australian Society of Accountants, or equivalent Institution, will be regarded as an important factor when judging efficiency under section 34 of the Public Service Act.

(c) Applicants should be Members of the Australian Planning Institute or hold a degree or diploma giving eligibility for such Membership.

(d) Progress towards a Certificate at the School of Mines or an equivalent course elsewhere or an Associateship Course in Engineering or Mining Engineering. Applicants will be considered with lesser qualifications if they have had mine experience and some association with wire ropes.

(e) University degree, preferably with honours, and training or post-graduate experience in Petrology.

(f) University degree, preferably with honours, with Geology as a major subject, and seven years' experience in Field Geology applied to engineering projects.

(g) The successful applicant is required to be an experienced Engineer. In assessing efficiency, consideration will be given to the applicant's detailed knowledge of and experience in the operation and maintenance of construction plant and equipment associated with sewage pumping stations and treatment works.

(h) Junior Certificate, including English and Mathematics; Science subjects desirable. Preference will be given to applicants with a Leaving Certificate or substantial progress towards a Certificate in Applied Science and a knowledge of physics, chemistry, biology, photography, microscopy and simple electronic work. Experience in the use of hand and power tools desirable.

(i) Applicants must possess an A or B Grade Electrical Worker's licence as issued by the State Electricity Commission of Western Australia, and current motor vehicle driver's licence.

(j) Applicants must have served an apprenticeship in a trade associated with Mechanical Engineering Services and should have held a responsible trade position at least equivalent to a sub-foreman. It is essential that applicants have a sound knowledge and experience (in the field) on installations associated with Mechanical Engineering Services such as steam, hot water, mechanical ventilation, refrigeration plants, air conditioning plants, pumping plants, kitchen and laundry equipment.
(k) Applicants should hold an A or B grade licence from the State Electricity Commission of Western Australia in Electrical Installing, and a current driver's licence. Preference will be given to applicants who have completed or partially completed the Diploma Course in Electrical Engineering at Perth Technical College. House at a reasonable rental will be available to a sub-foreman.

to a married man.

(1) Three years of Diploma Course in Mechanical Engineering at the Perth Technical College or an approved equivalent. Four years' drawing office experience essential. Applicants should have completed an apprenticeship in an engineering trade.

(m) Women over 21 years of age and preferably under 45. Minimum requirement, Junior Certificate or equivalent. Current driver's licence essential.

(n) Builder's Registration or entitlement to be registered will be considered an important factor in determining relative efficiency of applicant.

(o) Plus special allowance by annual increments through the range to a gross salary of \$3,690 p.a. District allowance payable in certain areas.

(p) Medical degree registrable in Western Australia. Preference given to applicants under 40 years of age and with some experience in Psychiatry.

(q) Plus \$171 p.a.

Applications are called under section 34 of the Public Service Act, 1904-1967, and are to be addressed to the Public Service Commissioner and should be made on the prescribed form, obtainable from the offices of the various Permauent Heads of Departments.

Crown Law Department, Perth, 27th March, 1968.

C.L.D. 481/66, V.2.

THE Hon. Minister for Justice has appointed the following persons as Commissioners for Declarations under the Declarations and Attestations Act, 1913-1962:—

Brian Anthony Joseph Banting-Rivervale. Raymond John Cochrane-Bedford, Matt Comparti-Kalamunda. David Charles Cooper-Riverton. Martin Dickhart-Dianella. Ivor Eric Ferguson-Mount Pleasant. John Arthur Francks-Melville. Roderick Henry Fullerton-Melville. Malcolm Joseph Gooch-Wembley Downs. James Arthur Hoffman-Balcatta. Bruce Maxwell Hutchinson-Wembley Downs. Frederick Arthur Jackson-Dianella. Barry Kendle-Dianella. June Kendle (Mrs.)-Dianella. Brian John Moore—Applecross. John Lawrence Morgan-East Victoria Park. Kevin Leslie Nash-Waterman's Bay. David Harold Pyett-Nedlands. Ian Reed-Medina. Rev. James Reid-South Perth. Roy Edward Schofield-Balcatta. Ralph Anderson Sparkes-Glen Forrest. John William Thornton-Mosman Park. Murray Clement West-Scarborough. Lorna Willcock (Mrs.)-Geraldton.

W. J. ROBINSON, Under Secretary for Law.

COMPANIES CO-OPERATIVE ACT, 1943-1959. Crown Law Department, Perth, 21st February, 1968.

C.L.D. 58/1968.

HIS Excellency the Governor in Executive Council, acting under the provisions of section 176 of the Companies (Co-operative) Act, 1943-1959, has been pleased to declare The Breweries Union Co-operative Credit Society Limited of which the registered office will be at Room 25, Trades Hall, Beaufort Street, Perth, to be a consumers' society within the meaning of that section.

> W. J. ROBINSON, Under Secretary for Law.

PUBLIC TRUSTEE ACT, 1941-1964. Crown Law Department,

Perth, 25th March, 1968.

HIS Excellency the Governor has been pleased to appoint Aaron Elms Marshall to the office of Public Trustee, subject to the Public Service Act, as from and including the 25th March, 1968.

> W. J. ROBINSON, Under Secretary for Law.

THE BARRISTERS' BOARD. Annual Election.

IT is hereby notified for general information, in accordance with Rule 10 of the Rules of the Board, that at a duly convened meeting of The Barristers' Board held on Friday, the 15th day of March, 1968, Messrs. J. S. C. Dewar, J. M. Lavan, I. G. Medcalf, H. V. Reilly and A. R. A. Wallace were declared to be duly elected members of The Barristers' Board.

25th March, 1968.

G. M. HICKEY, Secretary of The Barristers' Board, Supreme Court Building, Perth.

APPOINTMENT.

(35th Victoria, No. 3.)

HIS Honour the Chief Justice has been pleased to appoint Daryl Robert Williams, of 15 Wingfield Avenue, Crawley, in the State of Western Australia, Solicitor, a Commissioner of the Supreme Court of Western Australia, to administer or take within the State of Western Australia, any oath, affidavit, affirmation, declaration, or acknowledgment by a married woman to be used in the Supreme Court of Western Australia. The Commission to remain in force until the said Daryl Robert Williams ceases to reside in the State of Western Australia, aforesaid, or until he ceases to be a Solicitor of the Supreme Court of Western Australia, or until he ceases to be entitled to practise as such, or until revoked.

D. H. MORRIS, Deputy Registrar Supreme Court.

Supreme Court Office, Perth, 21st March, 1968.

> LICENSING ACT, 1911-1967. (Section 25.)

> > State Licensing Court, Perth, 22nd March, 1968.

THE Licensing Court for the Mount Marshall District has appointed Thursday, 18th April, 1968, as the day for a sitting of the Mount Marshall Licensing Court at Perth.

> J. P. McEWAN, Clerk of State Licensing Court, Perth.

LICENSING ACT, 1911. Application for Gallon License.

To the Licensing Court for the District of Murray in Western Australia:

I, ALLAN STANLEY DAWE, now residing at Estuary Road, Florida, in the said District of Murray, do hereby give notice that it is my intention to apply at the next Quarterly Sitting of the Licensing Court for the said District for a Gallon License, for the premises which I now occupy, situated at Estuary Road, Florida.

Dated the 19th day of February, 1968.

A. S. DAWE, Signature of Applicant.

LICENSING ACT, 1911 (AS AMENDED). (Section 61.)

Notice of Application for a Provisional Certificate for a Publican's General License, a Wayside House License, a Limited Hotel or an Australian Wine License.

To the Licensing Court for the Warren Licensing District:

I, JAMES ALEXANDER WEST, of 891 Canning Highway, Applecross, in the State of Western Australia, Company Director, hereby give notice that I intend to apply, at the next Sitting of the Licensing Court, for the said District, for a Provisional Certificate for a Publican's General license, in respect of premises to be erected, or to be situated on land described as all that piece of land being portion of Nelson Location 6221 and being lot 1 on Diagram 34783 and being the whole of the land comprised in Certificate of Title Volume 43, folio 294A on South Western Highway in Manjimup in accordance with the plans and specifications which (in duplicate) are lodged herewith.

Dated this 25th day of March, 1968.

JAS. WEST, Signature of Applicant.

(Lavan & Walsh of 12 Howard Street, Perth, Solicitors for the Applicant.)

Chief Secretary's Office, Perth, 21st March, 1968.

C.S.D. 1281.

HIS Excellency the Governor in Executive Council appointed Egon Sievers to the disciplinary staff, Prisons Department as from 17th March, 1967.

> J. J. DEVEREUX, Under Secretary.

Chief Secretary's Office, Perth, 21st March, 1968.

C.S.D. 109/64.

HIS Excellency the Governor in Executive Council appointed, pursuant to Section II of the Mental Health Act, 1962-1965, Mr. J. D. Day to be a member of the Board of visitors to the Claremont Hospital, Greenplace Hostel and Whitby Falls Hostel for the purposes of the Mental Health Act, 1962/65, for the period ending 30th April, 1970, vice Mr. L. G. Severn (deceased).

> J. DEVEREUX, Under Secretary,

HEALTH ACT, 1911-1966. Department of Public Health, Perth, 27th March, 1968.

P.H.D. 208/60; Ex. Co. 674.

HIS Excellency the Governor in Council has approved, pursuant to Section 119 of the Health Act, 1911-1966, of the use by the Dardanup Shire Council of all that land being:—

- (1) Burekup Area: Portion of Leschenault Location and containing approximately 8 acres; also
- (2) Dardanup Area: Portion of Lot 302 adjacent to cemetery. Situated on Dardanup Common near the South West Highway, to the back of the Commonage with an access from Garvey Road;

as sites for the disposal of rubbish by the Sanitary Landfill method of disposal, subject to review in twelve months from the date of gazettal.

> W. S. DAVIDSON, Commissioner of Public Health.

HEALTH ACT, 1911-1966. Department of Public Health, Perth, 20th March, 1968.

P.H.D. 294/67.

THE appointment of Dr. J. M. Duncan as Medical Officer of Health for the Wagin Shire Council is hereby approved

> W. S. DAVIDSON, Commissioner of Public Health.

HEALTH ACT, 1911-1966.

Department of Public Health, Perth, 20th March, 1968.

P.H.D. 1630/62.

THE appointment of Dr. I. L. Carr as Medical Officer of Health for the Merredin Shire Council is hereby approved.

W. S. DAVIDSON, Commissioner of Public Health. HEALTH ACT, 1911-1966.

Department of Public Health, Perth, 21st March, 1968.

P.H.D. 1643/62.

THE appointment of Dr. J. C. B. O'Connor as Medical Officer of Health for the Kondinin Shire Council is hereby approved.

> W. S. DAVIDSON, Commissioner of Public Health.

HEALTH ACT, 1911-1966.

Department of Public Health, Perth, 27th March, 1968.

P.H.D. 1594/62; Ex. Co. 676.

HIS Excellency the Governor in Executive Council has appointed the following persons to be members of the Advisory Committee, pursuant to Section 216 of the Health Act, 1911-1966, for a term of one year commencing 1st January, 1963:—

Dr. E. M. Mackay-Scollay-Bacteriologist.

Mr. J. W. Kirkham-Trade Representative.

Mr. M. Muggleton-Trade Representative.

W. S. DAVIDSON, Commissioner of Public Health.

HOSPITALS ACT, 1927-1955.

Medical Department, Perth, 21st March, 1968.

M.5057/61.

HIS Excellency the Governor in Executive Council has been pleased to appoint under the provisions of the Hospitals Act, 1927-1955, Mr. G. H. Chessell and Mr. J. W. Rawlinson to be members of the Board of Management of the King Edward Memorial Hospital for Women for the period ending 9th April, 1970, vice Mr. F. T. Boan and Mr. L. G. Severn, deceased.

> J. J. DEVEREUX, Under Secretary.

HOSPITALS ACT, 1927-1955.

Medical Department, Perth, 21st March, 1968.

M.5023/62.

HIS Excellency the Governor in Executive Council has been pleased to appoint under the provisions of the Hospitals Act, 1927-1955, the following to be members of the Board of Management of the Sir Charles Gairdner Hospital for the period ending 31st December, 1970:—

Mr. F. T. Burt, Q.C.

Mr. Hector H. Stewart.

Mr. L. G. Cox.

Mr. F. D. Beames.

Professor G. G. Lennon.

Professor B. N. Catchpole.

- Commissioner of Public Health (Dr. W. S. Davidson) or his deputy.
- Under Secretary for Health (Mr. J. J. Devereux) or his deputy.

Dr. W. G. Smith.

J. J. DEVEREUX, Under Secretary.

LIST OF REGISTERED DENTISTS

LIST of Registered Dentists (under the Dentists Act, 1939-63, and Rules framed thereunder) :--

| No. | Name | Address | Date of Regis- tration | Qualification |
|-----------|--|--|------------------------------|---|
| 56 | Abbott, Cecil Edward George, Dip.D.S. (W.A.) | Gledden Buildings, 731 Hay Street, Perth | 14/3/34 | Admitted under sec. 3 (c) Amendment |
| 87 | Adler, Edmond Arthur, B.D.Sc. (W.A.), M.D.Sc. (W.A.), F.A.C.D.S. | Padbury House, 170 St. George's Terrace, Perth | 4/9/50 | Act, 1920; by examination. Admitted under sec. 44 (1) (iii) Dentists Act, 1939-47 (Oral Surgeon). |
| 98 | Albuquerque, Anthony Aloysius, | 42 Browne Avenue, Dalkeith | 4/9/59 | Admitted under sec. 44 (1) (iii) Dentists |
| 156 | B.D.Sc. (W.A.) Alcock, Jock Broderick, Dip.D.S. | Perth Dental Hospital, Goderich | 2/4/37 | Act, 1939-1954. Admitted under sec. 3 (c) Amendment |
| 320 | (W.A.) Alderdice, Ian St. Clair, L.D.S. (Queens) | Street, Perth Three Springs, P.O. Box 103 | 6/4/64 | Act, 1920; by examination. Admitted under sec. 44 (1) (i) Dentists |
| 336 | Alexander, Iris, B.D.Sc. (W.A.) | 5 Mitcham Street, Wembley Downs | 1/1/65 | Act, 1939–1963. Admitted under sec. 44 (1) (iii) Dentists |
| 26 | Anderson, Sidney Arthur | 12 Dempster Road, Safety Bay | 7/1/49 | Act, 1939-1963. Admitted under sec. 44 (1) (g) (iv) |
| 242 | Armanasco, John Angelo Joseph, Dip.D.S. (W.A.), L.D.S.R.C.S. (England) | 64 Nicholson Road, Subiaco | 1/2/48 | Dentists Act, 1939. Admitted under sec. 44 (1) (f) Dentists Act, 1939; by examination. |
| 117 | Arnold, Frederick John Gardiner, B.D.S. (Sydney) | 124 Hobart Street, Mt. Haw- thorn | 2/9/55 | Admitted under sec. 44 (1) (i) Dentists |
| 301 | Atkinson, Brian Austin, B.D.Se. (W.A.) | 26 Queen Street, Fremantle | 6/12/63 | Act, 1939–1954. Admitted under sec. 44 (1) (iii) Dentists Act, 1939–1954. |
| 105 | Atkinson, Cyril Austin, Dip.D.S. (W.A.) | 26 Queen Street, Fremantle | 3/1/28 | Admitted under sec. 3 (c) Amendment Act, 1920; by examination. |
| 88 | Atlas, Samuel Kevin, B.D.Sc. (W.A.) | 695 Beaufort Street, Mt. Lawley | 7/3/58 | Admitted under sec. 44 (1) (iii) Dentists Act, 1939–1954. |
| 25 | Baggaridge, James Bryan | 399 Wellington Street, Perth | 16/4/25 | Admitted under sec. 3 (c) Amendment Act, 1920; by examination. |
| 53 | Bahen, John Clement, Dip.D.S. (W.A.) | 103 High Street, Fremantle | 14/3/49 | Admitted under sec. 44 (1) (f) Dentists Act, 1939; by examination. |
| 2 | Baker, Dudley Charles, Dip.D.S. (W.A.) | 490 Hay Street, Perth | 31/3/33 | Admitted under sec. 3 (c) Amendment Act, 1920; by examination. |
| 302 | Baker, Dudley Lawrence, B.D.Sc. (W.A.) | 490 Hay Street, Perth | 6/12/63 | Admitted under sec. 44 (1) (iii) Dentists Act, 1939–1954. |
| 171 | Balodis, Zenta, B.D.Sc. (W.A.) | 23 Ungaroo-Road, Balga | 7/9/56 | Admitted under sec. 44 (1) (iii) Dentists Act, 1939–1954. |
| 350 | Balson, Peter Montague, B.D.S. (London), L.D.S.R.C.S. (Eng- land) | 254 St. George's Terrace, Perth, | 18/8/65 | Admitted under sec. 44 (l) (i) Dentists Act, 1939–1963. |
| 390 | Bamford, Brian Maurice John, B.D.Sc. (W.A.) | 110 Shakespeare Avenue, Mt. Yokine | 2/12/66 | Admitted under sec. 44 (1) (iii) Dentists Act, 1939-1963. |
| 196 | Banks, William Frederick, Dip.D.S. (W.A.) | 231 Guildford Road, Bassendean | 10/3/48 | Admitted under sec. 44 (1) (f) Dentists Act, 1939; by examination. |
| 27 | Bannan, Norman Edward, L.D.S. (Vict.), B.D.Sc. (Melb.) | 8 Storthes Street, Mt. Lawley | 2/3/23 | Admitted under sec. 3 (b) Amendment Act, 1920. |
| 44 | Barblett, Gerard Bruce, B.D.Sc. (W.A.) | 478 Stirling Highway, Cottesloe, and 6 Stuart Street, Mosman Park | 2/9/55 | Admitted under sec. 44 (1) (iii) Dentists Act, 1939–1954. |
| 400 | Barcham, Cyril Bernard, B.D.Sc. (Melb.), L.D.S. (Vict.) | 31 Stirling Highway, Nedlands | 3/2/67 | Admitted under sec. 44 (1) (i) Dentists Act, 1939-1963. |
| 256 | Barham, Edward Anthony, B.D.Sc. (Melb.), L.D.S. (Viet.) | 254 St. George's Terrace, Perth, and 124 Hobart Street, Mt. Hawthorn | 1/6/56 | Admitted under sec. 44 (1) (i) Dentists Act, 1939–1954 (Orthodontist). |
| 150 | Barnett, Frank Isadore | 54 Ensign Street, Narrogin | 11/6/21 | Admitted under sec. 4 (d) Amendment Act, 1920. |
| 118 | Bartlett, Lawrence Graeme, B.D.Sc. (W.A.) | 139 Weaponess Road, Wembley Downs | 2/9/60 | Admitted under sec. 44 (l) (iii) Dentists Act, 1939-1954 |
| 403 | Bell, Neville Mathew, B.D.S. (Sydney) | 713 Hay Street, Perth | 13/6/67 | Admitted under sec. 44 (1) (i) Dentists Act, 1939-1963. |
| 388 | Bennett, David Norman, B.D.Sc. (Melb.), L.D.S. (Vict.) | 731 Hay Street, Perth | 25/11/66 | Admitted under sec. 44 (1) (i) Dentists Act, 1939-1963. |
| 218 | Bennett, Robert Lindsay, Dip.D.S. (W.A.) | A.M.P. Chambers, 25 William Street, Perth | 4/3/35 | Admitted under sec. 3 (c) Amendment Act, 1920; by examination. |
| 243 | Bevan, George Edmund, Dip.D.S. (W.A.) | 36 Scarborough Beach Road, Scarborough | 7/5/27 | Admitted under sec. 3 (c) Amendment Act, 1920; by examination. |
| 304 | Bevan, Margaret Jean, B.D.Sc. (Melb.), L.D.S. (Viet.) | 14 Kingsway, Nedlands | 2/2/62 | Admitted under sec. 44 (1) (i) Dentists Act, 1939-1954. |
| 1 | Bible, Francis Arnold, Dip.D.S. (W.A.) | Royal Insurance Buildings. 133 St. George's Terrace, Perth | 18/3/29 | Admitted under sec. 3 (c) Amendment Act, 1920; by examination. |
| 244 | Bickford, Norman Goodrich, Dip.D.S. (W.A.) | 102 Bussell Highway, Margaret River | 6/1/30 | Admitted under sec. 3 (c) Amendment Act, 1920; by examination. |
| 397 | Birch, John David, B.D.Sc. (Melb.), L.D.S. (Vict.) | Floreat Forum, Floreat Park | 2/12/66 | Admitted under sec. 44 (1) (i) Dentists Act, 1939-1963. |
| 355 | Bird, Malcolm, B.D.Sc. (W.A.) | 42 Albert Street, Busselton | 6/12/65 | Admitted under sec. 44 (1) (iii) Dentists Act, 1939-1963. |
| 409 | Bishop, Roger Geoffrey, B.D.S. (Bristol) | Perth Dental Hospital, Perth | 3/11/67 | Admitted under sec. 44 (1) (i) Dentists Act, 1939–1963. |
| 28 | Blenkhorn, William Reginald Bernard | 449 Fitzgerald Street, North Perth | 8/1/41 | Admitted under sec. 44 (1) (g) (ii) Dentists Act, 1939. |
| 89 | Blitz, Dudley Wolf | 57B Walter Road, Dianella | 31/1/40 | Admitted under sec. 44 (1) (e) Dentists Act, 1939; by examination. |
| 257 | Blitz, Leon Allan, Dip.D.S. (W.A.) | 764 Hay Street, Perth | 14/3/42 | Admitted under sec. 44 (1) (e) Dentists Act, 1939; by examination. |

| No. | Name | Address | Date of Regis- tration | Qualification |
|-----|--|--|------------------------------|---|
| 410 | Bolto, Donald James, B.D.Se. | Perth Dental Hospital, Perth | 1/12/67 | Admitted under sec. 44 (1) (iii) Dentists Act, 1939–1963. |
| 258 | (W.A.) Bonney, Colin Haig, B.D.Sc. (W.A.) | Perth Dental Hospital, Goderich | 3/9/51 | Admitted under sec 44 (1) (iii) Dentists Act, 1939–1947. |
| 164 | Booth, David Robert, B.D.Sc. | Street, Perth 17 Leonora Street, Como | 4/9/59 | Admitted under sec. 44 (1) (iii) Dentists |
| 263 | (W.A.) Bott, Cecil Lloyd Harrold, Dip. | 22 Storthes Street, Mt. Lawley | 14/3/39 | Act, 1939-1954. Admitted under sec. 3 (c) Amendment |
| 172 | D.S. (W.A.) Bower, Courtney Dundas | Gledden Buildings, 731 Hay | 12/4/40 | Act, 1920; by examination. Admitted under sec. 44 (1) (c) Dentists |
| 356 | Bower, Robert Courtney, B.D.Sc. | Street, Perth 179 Wellington Street, Perth | 6/12/65 | Act, 1939; by examination. Admitted under sec. 44 (1) (iii) Dentists |
| 411 | (W.A.) Boycott, Bernard Michael, B.D.Sc. | 113 Gill Street, Morley | 1/12/67 | Act, 1939–1963. Admitted under sec. 44 (1) (iii) Dentists |
| 187 | (W.A.) Boyd, Trevor Paul, B.D.S. (N.Z.) | P.O. Box 111, Merredin | 3/3/61 | Act, 1939–1963. Admitted under sec. 44 (1) (i) Dentists |
| 77 | Boyton, Ivan Montgomery, Dip. | 864 Beaufort Street, Inglewood | 24/2/42 | Act, 1939–1954. Admitted under sec. 44 (1) (e) Dentists |
| 367 | D.S. (W.A.) Bremner, Sinclair, B.D.Sc. (Melb.), | Box 4, Wyndham | 5/1/66 | Act, 1939; by examination. Admitted under sec. 44 (1) (i) Dentists |
| 47 | L.D.S. (Viet.) Bridson, William Bevis, Dip.D.S. | 325 Albany Highway, Victoria | 10/3/47 | Act, 1939-1963. Admitted under sec. 44 (1) (f) Dentists |
| 238 | (W.A.) Brogan, William Francis, L.D.S. | Park 81 Glengarrif Drive, Floreat | 2/3/62 | Act, 1939; by examination. Admitted under sec. 44 (1) (i) Dentists |
| 200 | (Liverpool), D.D.O.R.F.P.S. (Glasgow), F.A.C.D.S. | Park | | Act, 1939–1954. |
| 412 | Bryden, Donald David, B.D.Sc. (W.A.) | 20 Elstree Avenue, Mt. Lawley | 1/12/67 | Admitted under sec. 44 (1) (iii) Dentists Act, 1939–1963. |
| 55 | Brzezinski, Marian Wlodzimierz Ludomir, B.D.Sc. (W.A.) | 109 Federal Street, Narrogin | 4/9/59 | Admitted under sec. 44 (1) (iii) Dentists Act, 1939–1954. |
| 8 | Burke, Frederick Walter | 179 St. George's Terrace, Perth | 8/1/26 | Admitted under sec. 3 (c) Amendment Act, 1920; by examination. |
| 396 | Burndred, William Hugh, L.D.S. R.C.S. (England) | 33 Spencer Street, Bunbury | 14/12/66 | Admitted under sec. 44 (1) (i) Dentists Act, 1939-1963. |
| 380 | Butt, Harry Cecil John, B.D.S. (Sydney) | 3 Corinthian Road, Rossmoyne | 5/8/66 | Admitted under sec. 44 (1) (i) Dentists Act, 1939-1963. |
| 406 | Cahif, Geoffrey, B.D.S. (Glasgow) | Perth Dental Hospital, Perth | 7/8/67 | Admitted under sec. 44 (1) (i) Dentists Act, 1939-1963. |
| 111 | Campbell, George McClelland, | P.O. Box 29, Geraldton | 6/9/57 | Admitted under sec. 44 (1) (i) Dentists Act, 1939–1954. |
| 228 | B.D.S. (Adel.), B.Sc. (Melb.) Campbell, Maisie Abbott, Dip.D.S. | 21 Avonmore Terrace, Mosman | 11/3/30 | Admitted under sec. 3 (c) Amendment |
| 84 | (W.A.) Carr, Richard John, Dip.D.S. | Park 790 Hay Street, Perth | 7/2/41 | Act, 1920; by examination. Admitted under sec. 44 (1) (e) Dentists |
| 407 | (W.A.) Carreras, Estrella Carlota Ada, | 5/50 Kingston Avenue, West | 25/9/67 | Act, 1939; by examination. Admitted under sec. 44 (1) (i) Dentists |
| 354 | L.D.S. (Durham) Carroll, John Francis, B.D.Sc. | Perth 478 Stirling Highway, Cottesloe | 6/9/57 | Act, 1939–1963. Admitted under sec. 44 (1) (iii) Dentist |
| 253 | (W.A.) Carroll, Peter Joseph, B.D.Sc. | 1121 Albany Highway, Bentley | 7/12/62 | Act, 1939–1954. Admitted under sec. 44 (1) (iii) Dentists |
| 136 | (W.A.) Chambers, Kenneth William Frank | Gledden Buildings, Cnr. Hay | 5/9/52 | Act, 1939–1954. Admitted under sec. 44 (1) (iii) Dentists |
| 181 | B.D.Sc. (W.A.) Chambers, Terence Charles | and William Streets, Perth Sheffield House, 713 Hay Street, | 18/3/40 | Act, 1939–1947. Admitted under sec. 44 (1) (e) Dentista |
| 246 | Charlesworth, Lester, Dip.D.S. | Perth 156 Rokeby Road, Subiaco | 21/3/38 | Act, 1939; by examination. Admitted under sec. 3 (c) Amendmen |
| 382 | (W.A.) Clark, Eldred Robert Wraighte, | 170 St. George's Terrace, Perth | 21/11/66 | Act, 1920; by examination. Admitted under sec. 44 (1) (i) Dentist |
| 264 | L.D.S. (Liverpool) Cock, David John, L.D.S. (Vic.), B.D.Sc., M.D.Sc. (Melb.) | Dental School, University of Western Australia, 179 Wel- | 7/2/58 | Act, 1939–1963. Admitted under sec. 44 (1) (i) Dentists Act, 1939–1954. |
| 15 | Cockerill, Ray Charles, B.D.Sc. | lington Street, Perth St. George's Buildings, Geraldton | 5/9/52 | Admitted under sec. 44 (1) (iii) Dentista |
| 392 | (W.A.) Cohen, Anthony Charles, B.D.Sc. | 254 St. George's Terrace, Perth | 2/12/66 | Act, 1939–1947. Admitted under sec. 44 (1) (iii) Dentist |
| 62 | (W.A.) Cole, David John, Dip.D.S. (W.A.) | 890 Albany Highway, East Vic- | 1/2/49 | Act, 1939-1963. Admitted under sec. 44 (1) (f) Dentist |
| 254 | Cole, David Joseph, B.D.Sc. (W.A.) | toria Park | 7/12/62 | Act, 1939; by examination. Admitted under sec. 44 (1) (iii) Dentist |
| 40 | Cole, Joseph William, Dip.D.S. | 439 Riverton Drive, Riverton | 3/2/37 | Act, 1939-1954. Admitted under sec. 3 (c) Amendmen |
| 197 | (W.A.) Coleman, Cyril Marcus Clifton, | Bridge 156 Hay Street, Subiaco | 7/2/30 | Act, 1920; by examination. Admitted under sec. 3 (c) Amendmen |
| 383 | Dip.D.S. (W.A.) Colgan, Patrick John Michael, | P.O. Box 80, Broome | 2/12/66 | Act, 1920; by examination. Admitted under sec. 44 (1) (iii) Dentist |
| 328 | B.D.Sc. (W.A.) Connor, James Norman Esson, | Dental School, 179 Wellington | 4/12/64 | Act, 1939-1963. Admitted under sec. 44 (1) (iii) Dentist |
| 353 | B.D.Sc. (W.A.) Cooper, Geoffrey Norman, | Street, Perth 6B Wellington Road, Morley | 20/10/65 | Act, 1939–1963. Admitted under sec. 44 (1) (i) Dentist |
| 293 | L.D.S.R.C.S. (England) Corbett, Andrew Neville, B.D.Sc. | Park P.O. Box 295, Manjimup | 1/3/63 | Act, 1939–1963. Admitted under sec. 44 (1) (i) Dentist |
| | (Qld.) Coutts, Cecil Allan, B.D.S. (Otago) | Perth Dental Hospital, Perth | 6/2/68 | Act, 1939–1954. Admitted under sec. 44 (1) (i) Dentist |
| 421 | | |] | Act, 1939–1963. Admitted under sec. 44 (1) (e) Dentist |
| 198 | Craig, Stephen, Dip.D.S. (W.A.), L.D.S.R.C.S. (Eng.) | 31 Stirling Highway, Nedlands | 25/2/42 | Admitted under sec. 44 (1) (e) Dentist Act, 1939. |

GOVERNMENT GAZETTE, W.A.

| No. | Name | Address | Date of Regis- tration | Qualification |
|-------------|---|---|------------------------------|---|
| 240 | Crawford, Ian Douglas, B.D.Sc. | 43 Sulman Avenue, Salter Point | 1/1/51 | Admitted under sec. 44 (1) (iii) Dentists |
| 85 | (W.A.) Cross, Reginald Hedley | 10 Heath Road, Kalamunda | 4/1/24 | Act, 1939-1947. Admitted under sec. 4 (a), (b) and (c) Amendment Act, 1920. |
| 140 | Crossing, Noel, Dip.D.S. (W.A.) | 36 The Avenue, Nedlands | 10/1/29 | Admitted under sec. 3 (c) Amendment Act, 1920; by examination. |
| 331 | Cumming, Kenneth Francis, B.D.Sc. (W.A.) | 478 Stirling Highway, Cottesloe | 4/12/64 | Admitted under sec. 44 (1) (iii) Dentists Act, 1939–1963. |
| 106 | Cummins, Ambrose Hamilton, Dip.D.S. (W.A.) | Martalup, 254 St. George's Ter- race, Perth | 19/3/28 | Admitted under sec. 3 (c) Amendment Act, 1920; by examination. |
| 34 | Currie, Richard Leroy, B.D.Sc. (W.A.) | 184 Scarborough Beach Road, Doubleview | 5/9/52 | Admitted under sec. 44 (1) (iii) Dentists Act, 1939–1947. |
| 148 | Dale, Rex Warren Hedges, B.D.Sc. (W.A.) | 24 McDonald Street, Gnow- angerup | 7/12/62 | Admitted under sec. 44 (1) (iii) Dentists Act, 1939–1954. |
| 161 | Dale, Stanley Hedges | 39 Adam Street, Katanning | 11/4/21 | Admitted under sec. 3 (c) Amendment Act, 1920; by examination. |
| 29 | Dallimore, John William (Jnr.), Dip.D.S. (W.A.) | 428 Cambridge Street, Floreat Park | 3/2/48 | Admitted under sec. 44 (1) (f) Dentists Act, 1939; by examination. |
| 212 | Davis, Alan Raymond, Dip.D.S. (W.A.) | Furniss Buildings, 43 Bay View Terrace, Claremont | 1/3/34 | Admitted under sec. 3 (c) Amendment Act, 1920; by examination. |
| 259 | Davis, Gary Bevelin George, B.D.Sc. (W.A.) | 89A Whatley Crescent, Bays- water | 2/9/60 | Admitted under sec. 44 (1) (iii) Dentists Act, 1939–1954. |
| 64 | Davis, Gregory Thomas, B.D.S. (Sydney) | 156 Rokeby Road, Subiaco | 2/2/62 | Admitted under sec. 44 (1) (i) Dentists Act, 1939–1954. |
| 327 | Dawson, Donald Campbell, L.D.S.R.C.S. (Eng.) | 101 Vincent Street, Beverley | 20/11/64 | Admitted under sec. 44 (1) (i) Dentists Act, 1939-1963. |
| 265 | Dean, James, L.D.S. (Vict.), B.D.Sc. (Melb.) | Hands Buildings, Wellington Street, Bunbury | 25/5/31 | Admitted under sec. 3 (b) Amendment Act, 1920. |
| 63 | Denney, Brian John, B.D.Sc. (W.A.) | 10 Uduc Road, Harvey | 3/9/54 | Admitted under sec. 44 (1) (iii) Dentists Act, 1939-1947. |
| 321 | Dennis, Frederic Ronald, B.D.Sc. (W.A.) | 32 John Street, Cottesloe | 1/5/64 | Admitted under sec. 44 (1) (iii) Dentists Act, 1939–1963. |
| 45 | Dermer, William Masters Conduit, Dip.D.S. (W.A.) | Atwell Arcade, Fremantle | 4/2/49 | Admitted under sec. 44 (1) (f) Dentists Act, 1939; by examination. |
| 307 | Devlin, Christopher Grant, B.D.Sc. (W.A.) | 7 Kinsella Street, Joondanna | 1/1/64 | Admitted under sec. 44 (1) (iii) Dentists Act, 1939–1954. |
| 182 | Dignam, Peter Francis Beresford, B.D.S. (Syd.), M.D.Sc. (W.A.) | Perth Dental Hospital, Goderich Street, Perth | 6/9/57 | Admitted under sec. 44 (1) (i) Dentists Act, 1939–1954 (Orthodontist). |
| 129 | Digwood, Frank Jordan, B.D.Sc. (W.A.) | Sheffield House, 713 Hay Street, Perth | 20/8/51 | Admitted under sec. 44 (1) (iii) Dentists Act, 1939-1947. |
| 138 | Dodd, Lindsay Foster Gilmore, Dip.D.S. (W.A.) | 20 Mount Street, Perth | 8/4/29 | Admitted under sec. 3 (c) Amendment Act, 1920; by examination. |
| 357 | Doran, Gregory Alwyn, B.D.Sc. (W.A.) | 123 Barbican Street, Riverton | 6/12/65 | Admitted under sec. 44 (1) (iii) Dentists Act, 1939-1963. |
| 66 | Duckham, Richard Hylton, L.D.S.R.F.P.S. (Glas.) | 15 Archer Street, Carlisle | 4/7/58 | Admitted under sec. 44 (1) (i) Dentists Act, 1939-1954. |
| 90 | Dunn, Frank Henry Gribble | 17 Glenelg Street, Applecross | 21/4/42 | Admitted under sec. 43 (2) Dentists Act, 1939. |
| 329 | Dwyer, Bryan John, B.D.Sc. (W.A.) | Port Hedland | 4/12/64 | Admitted under sec. 44 (1) (iii) Dentists Act, 1939–1963. |
| 65 | Dyson, Leslie Louis, Dip.D.S. (W.A.) | 10 Adelaide Street, Fremantle | 1/4/32 | Admitted under sec. 3 (c) Amendment Act, 1920; by examination. |
| 120 | Eagleton, George Spencer | 134 Broome Street, Cottesloe | 12/3/47 | Admitted under sec. 44 (1) (giii) Dentists Act, 1939. |
| 135 | Edmondson, Edward Henry, Dip. D.S. (W.A.) | Gledden Buildings, Cnr. Hay and William Streets, Perth | 1/2/35 | Admitted under sec. 3 (c) Amendment Act, 1920; by examination. |
| 322 | Edmunds (nee Wagner), Barbara Joan, B.D.S. (Adel.) | 116 Rockdale Road, Mt. Clare- mont | 5/6/64 | Admitted under sec. 44 (1) (i) Dentists Act, 1939-1963. |
| 3 58 | Edwards, Hartley William, B.D.Sc (W.A.) | 18 Genesta Crescent, Dalkeith | 6/12/65 | Admitted under sec. 44 (1) (iii) Dentists Act, 1939-1963. |
| 2 19 | Ellies, Arlis Clement, B.D.Sc. (W.A.) | 394 Walcott Street, Mt. Lawley | 7/9/56 | Admitted under sec. 44 (1) (iii) Dentists Act, 1939–1954. |
| 220 | Ellies, Simon Thomas, B.D.Sc. (W.A.) | 394 Walcott Street, Mt. Lawley | 21/8/53 | Admitted under sec. 44 (1) (iii) Dentists Act, 1939–1954. |
| 266 | Elliott, Bailey, Dip.D.S. (W.A.) | Queen Street, Busselton | 1/4/27 | Admitted under sec. 3 (c) Amendment Act, 1920; by examination. |
| 39 | Evans, William John, Dip.D.S. (W.A.) | 260 Hay Street, East Perth | 6/1/50 | Admitted under sec. 44 (1) (f) Dentists Act, 1939; by examination. |
| 413 | Ewers, Graeme John, B.D.Sc. (W.A.) | 39 Roscommon Road, Floreat Park | 1/12/67 | Admitted under sec. 44 (1) (iii) Dentists Act, 1939–1963. |
| 208 | Farrington, Frederick William | 69 Fortescue Street, East Fre- mantle | 1/1/43 | Admitted under sec. 44 (1) (giv) Dentists Act, 1939. |
| 191 | Felton, George Robert Charles | Post Office, Barraghup | 15/3/47 | Admitted under sec. 44 (1) (giv) Dentists Act, 1939. |
| 199 | Fethers, Lloyd Edward, B.D.Sc. (W.A.) | 31 Stirling Highway, Nedlands | 30/8/50 | Admitted under sec. 44 (1) (iii) Dentists Act, 1939–1947. |
| 173 | Finch, Frederick William Stewart, L.D.S.R.C.S. (Edin.) | Royal Insurance Buildings, 133 St. George's Terrace, Perth | 1/6/23 | Admitted under sec. 3 (b) Amendment Act, 1920. |
| 154 | Fitzgerald, Desmond James, B.D.Sc. (W.A.) | National House, 49 William Street, Perth | 7/12/62 | Admitted under sec. 44 (1) (iii) Dentists Act, 1939–1954. |
| 247 | Flintoff, Thomas Wickliffe, L.D.S. (Vict.), B.D.Sc. (Melb.) | 179 St. George's Terrace, Perth | 5/3/26 | Admitted under sec. 3 (b) Amendment Act, 1920. |
| 41 | Fornero, William Jeffrey, Dip.D.S. (W.A.) | 187 Guildford Road, Maylands | 6/1/50 | Admitted under sec. 44 (1) (f) Dentists Act, 1939; by examination. |

| No. | Name | Address | Date of Regis- tration | Qualification |
|-------------|--|--|------------------------------|--|
| 343 | Frayne, Robert John, B.D.S. | Perth Dental Hospital, Goderich | 2/3/65 | Admitted under sec. 44 (1) (i) Dentists |
| 30 | (Bristol) Freedman, Claude N | Street, Perth Perth Dental Hospital, Perth | 13/3/28 | Act, 1939-1963. Admitted under sec. 3 (c) Amendment |
| 174 | Gargett, Frederick Keith Dunelm, | R. and I. Bank Chambers, | 12/5/36 | Act, 1920; by examination. Admitted under sec. 3 (c) Amendment |
| 11 | Dip.D.S. (W.A.) Gargett, Reginald Stanley Dunelm | Northam Bible House, 167 St. George's Terrace, Perth | 3/5/38 | Act, 1920; by examination. Admitted under sec. 3 (c) Amendment Act, 1920; by examination. (Ortho- dontist.) |
| 57 | Garraty, Ronald James, B.D.Sc. | 73 Great Eastern Highway, | 1/2/57 | Admitted under sec. 44 (1) (iii) Dentists |
| 112 | (W.A.) Gelle, Louis Cyril, Dip.D.S. (W.A.) | Rivervale 9 Sleat Road, Applecross | 10/3/48 | Act, 1939–1954. Admitted under sec. 44 (1) (f) Dentists |
| 151 | George, Naomi June, B.D.S. (Adel.) | Princess Margaret Hospital, Subiaco | 4/2/55 | Act, 1939; by examination. Admitted under sec. 44 (1) (i) Dentists Act, 1939-1954. |
| 49 | George, Rowland Francis, B.D.S. | Box 201, Manjimup | 4/2/55 | Admitted under sec. 44 (1) (i) Dentists Act, 1939-1954. |
| 378 | (Adel.) George, Thomas David Bevan, B.D.S. (Bristel) | 97A Forrest Road, Hamilton Hill | 6/7/66 | Admitted under sec. 44 (1) (i) Dentists Act, 1939–1963. |
| 124 | B.D.S. (Bristol) Gild, Lily, L.D.S.R.C.S. (Eng.) | 270A Walcott Street, Mt. Lawley | 5/9/47 | Admitted under sec. 44 (1) (i) Dentists Act, 1939. |
| 166 | Gilmour, James Smillie, L.D.S. | 14 Edward Street, Bunbury | 3/1/61 | Admitted under sec. 44 (1) (i) Dentists Act, 1939–1954. |
| 125 | (Leeds) Gillies, John Neil, Dip.D.S. (W.A.) | 194 St. George's Terrace, Perth | 12/3/36 | Admitted under sec. 3 (c) Amendment Act, 1920; by examination. |
| 279 | Glaskin, Leonard Bruce, Dip.D.S. (W.A.) | 478 Stirling Highway, Cottesloe | 10/3/47 | Admitted under sec. 44 (1) (f) Dentists Act, 1939 ; by examination. |
| 23 | Glowrey, Leith James, L.D.S.R.C.S. (England) | 9 Imperial Square, Cheltenham, Gloucestershire, England | 6/5/55 | Admitted under sec. 44 (1) (i) Dentists Act, 1939–1954. |
| 48 | Goldberg, Joseph, B.D.Sc. (W.A.) | 325 Albany Highway, Victoria Park | 6/1/56 | Admitted under sec. 44 (1) (iii) Dentists Act, 1939-1954. |
| 282 | Goodall, Thomas George, B.D.Sc. (W.A.) | Dental School, University of Western Australia, and 179 Wellington Street, Perth | 5/9/52 | Admitted under sec. 44 (1) (iii) Dentists Act, 1939-1947. |
| 73 | Graebner, Andrew Frederick Hugo, B.D.Sc. (W.A.) | 44 Central Road, Kalamunda | 1/9/50 | Admitted under sec. 44 (1) (iii) Dentists Act, 1939-1947. |
| 110 | Green, Daniel Kevin, B.D.Sc. (W.A.) | 254 St. George's Terrace, Perth | 17/8/51 | Admitted under sec. 44 (1) (iii) Dentists Act, 1939–1947. |
| 297 | (i.e., (nee Weiss), Eleonore, L.D.S.R.C.S. (Eng.), B.D.S. (Lond.), F.D.S.R.C.S. (Eng.) | 133 Claremont Crescent, Swan- bourne | 7/6/63 | Admitted under sec. 44 (1) (i) Dentists Act, 1939–1954. |
| 75 | Grose, Ian John, B.D.Sc. (W.A.) | 150 Douglas Avenue, South Perth | 7/12/62 | Admitted under sec. 44 (1) (iii) Dentists Act, 1939-1954. |
| 203 | Hadlow, Clive Ian, Dip.D.S. (W.A.), L.D.S.R.C.S. (Eng.), D.D.S. (Northwestern), F.A.C.D.S. | Am er ica | 8/1/29 | Admitted under sec. 3 (c) Amendment Act, 1920; by examination. |
| 2 29 | Halikis, Spyros Émanuel, B.D.Sc. (Qld.) | 6 Hale Street, North Beach | 6/3/53 | Admitted under sec. 44 (1) (i) Dentists Act, 1939-1947. |
| 419 | Hall, Reginald William, B.D.S. (Sydney) | 9a Harvey Street, Victoria Park | 5/2/68 | Admitted under sec. 44 (1) (i) Dentists Act, 1939-1963. |
| 78 | Hammond, Frederick William | Duke Street, Busselton | 2/5/24 | Admitted under sec. 3 (c) Amendment Act, 1920; by examination. |
| 365 | Hardy, Richard Roger, B.D.Sc. (W.A.) | 63 Great Eastern Highway, Mundaring | 3/1/66 | Admitted under sec. 44 (1) (iii) Dentists Act, 1939-1963. |
| 211 | Harms, Wilfrid Arthur, L.D.S. (Vict.), B.D.Sc. (Melb.), D.D.Sc. (Melb.) | 17 Jarrad Street, Cottesloe | 4/4/24 | Admitted under sec. 3 (b) Amendment Act, 1920. |
| 6 | Harrold, Keith Ives, B.D.Sc. (W.A.) | 67 Wanneroo Road, Tuart Hill | 28/8/50 | Admitted under sec. 44 (1) (iii) Dentists Act, 1939–1947. |
| 76 | Harrold, Shirley Morse, Dip.D.S. (W.A.) | 9 Cliff Road, Claremont | 19/3/47 | Admitted under sec. 44 (1) (f) Dentists Act, 1939 ; by examination. |
| 315 | Hay, Ian David Conrad, B.D.Sc. (W.A.), M.B., B.S. (London) | London, England | 2/9/55 | Admitted under sec. 44 (1) (iii) Dentists Act, 1939–1954. |
| 92 | Hazelhurst, Arthur Millwood, Dip. D.S. (W.A.) | 20 Servetus Street, Swanbourne | 16/5/27 | Admitted under sec. 3 (c) Amendment Act, 1920; by examination. |
| 359 | Heady, Robert George, B.D.Sc. (W.A.) | Dental Clinic, Dampier | 6/12/65 | Admitted under sec. 44 (1) (iii) Dentists Act, 1939-1963. |
| 145 | Heagney, Peter Anthony, B.D.Sc. (W.A.) | 106 Point Walter Road, Bicton | 1/9/61 | Admitted under sec. 44 (1) (iii) Dentists Act, 1939–1954. |
| 131 | Hellen, John B.D.Sc. (Qld.) | McKenzie Building, Hannan Street, Kalgoorlie | 11/4/58 | Admitted under sec. 44 (1) (i) Dentists Act, 1939-1954 |
| 42 | Henderson, Brian Martindale, B.D.Sc. (W.A.), M.D.Sc. (W.A.), F.A.C.D.S. | 224 St. George's Terrace, Perth | 26/8/53 | Admitted under sec. 44 (1) (iii) Dentists Act, 1939–1947 (Oral Surgeon). |
| 213 | Henderson, Gilbert Dowling, F.I.C.D., F.D.S.R.C.S. (Edin.) | Padbury House, 170 St. George's Terrace, Perth | 4/10/15 | Admitted under sec. 10 (c) Dentists Act, 1894; by examination (Oral Surgeon). |
| 167 | Henderson, Kevin Francis, Dip. D.S. (W.A.), F.I.C.D. | Walmer House, 242 St. George's Terrace, Perth | 11/2/42 | Admitted under sec. 44 (1) (e) Dentists Act, 1939; by examination (Ortho- dontist). |
| 3 09 | Henderson, Lyle James, B.D.Sc. (W.A.) | 92 Flora Terrace, North Beach | 6/12/63 | Admitted under sec. 44 (1) (iii) Dentists Act, 1939–1954. |
| 393 | Henderson, Margaret Ainslie, B.D.Sc. (W.A.) | 5 Parker Street, South Perth | 2/12/66 | Admitted under sec. 44 (1) (iii) Dentists Act, 1939–1963. |

GOVERNMENT GAZETTE, W.A.

| No. | Name | Address | Date of Regis- tration | Qualification |
|-----|---|---|------------------------------|---|
| 6 | Henderson, Peter John, Dip.D.S. | 170 St. George's Terrace, Perth | 4/2/48 | Admitted under sec. 44 (1) (f) Dentists |
| 992 | (W.A.) Henry, Patrick Joseph, B.D.Sc. (W.A.), M.Sc.D. (Indiana), | 254 St. George's Terrace, Perth | 2/9/60 | Act, 1939; by examination. Admitted under Sec. 44 (1) (iii) Dentists Act, 1939–1954 (Prosthodontist). |
| 338 | F.A.C.D.S. Herd, John Ross, L.D.S. (Vic.), B.D.Sc., M.D.Sc. (Melb.), | Dental School, University of W.A., 179 Wellington Street, | 12/1/65 | Admitted under sec. 44 (1) (i) Dentists Act, 1939–1963 (Oral Surgeon). |
| 58 | F.A.C.D.S. Hill, Gregory Charles, Dip.D.S. (W.A.) | Perth 29 Adelaide Street, Fremantle | 2/2/42 | Admitted under sec. 44 (1) (e) Dentists Act, 1939; by examination. |
| 414 | Hill, Murray William, B.D.Sc. (W.A.) | 15 Douglas Avenue, South Perth | 1/12/67 | Admitted under sec. 44 (1) (iii) Dentists Act, 1939–1963. |
| 54 | Hilton, Douglas, L.D.S. (Liverpool) | 17 Hillway, Nedlands | 24/2/49 | Admitted under sec. 44 (1) (i) Dentists Act, 1939. |
| 360 | Hodby, David Wellesley, B.D.Sc. (W.A.) | 133 Broadway, Nedlands | 6/12/65 | Admitted under sec. 44 (1) (iii) Dentists Act, 1939-1963. |
| 190 | Holmes, John Durant, L.D.S. (Vict.), B.D.Sc. (Melb.) | 194 St. George's Terrace, Perth | 6/3/25 | Admitted under sec. 3 (b) Amendment Act, 1920. |
| 306 | Hopkins, Michael Lacey, B.D.Sc. (W.A.) | 325 Albany Highway, Victoria Park | 6/12/63 | Admitted under sec. 44 (1) (iii) Dentists Act, 1939-1954. |
| 152 | Howlett, Trevor, B.D.Sc. (Melb.), L.D.S. (Vict.) | 80 Barrack Street, Perth | 7/11/62 | Admitted under sec. 44 (1) (i) Dentists Act, 1939–1947. |
| 319 | Hubbard, William Bryan, L.D.S.R.C.S. (Eng.) | 5 Hensman Street, South Perth | 6/3/64 | Admitted under sec. 44 (1) (i) Dentists Act, 1939-1963. |
| 93 | Humphry, Frank Frederick, Dip. D.S. (W.A.) | 85 Angelo Street, South Perth | 21/5/37 | Admitted under sec. 3 (c) Amendment Act, 1920; by examination. |
| 176 | Hussey, Basil Francis, B.D.Sc. (Melb.), L.D.S. (Vic.) | 4 Benwee Road, Floreat Park | 22/6/53 | Admitted under sec. 44 (1) (i) Dentists Act, 1939-1947 |
| 399 | Italiano, John Anthony, B.D.Sc. (Queensland) | P.O. Box 295, Manjimup | 3/2/67 | Admitted under sec. 44 (1) (i) Dentists Act, 1939–1963. |
| 79 | Jacobs, William Humphrey, B.D.Sc. (W.A.) | 63 Market Street, Fremantle | 4/9/53 | Admitted under sec. 44 (1) (iii) Dentists Act, 1939–1947. |
| 230 | James, Kenueth John, Dip.D.S. (W.A.) | 52 Prospect Road, Armadale | 17/5/33 | Admitted under sec. 3 (c) Amendment Act, 1920; by examination. |
| 260 | Johnson, Jessie Ellen, Dip.D.S. (W.A.) | 9 Altona Street, West Perth | 15/4/32 | Admitted under sec. 3 (c) Amendment Act, 1920; by examination. |
| 3 | Johnson, Reginald Vernon, Dip. D.S. (W.A.) | 348 Oxford Street, Leederville | 3/4/31 | Admitted under sec. 3 (c) Amendment Act, 1920; by examination. |
| 294 | Johnston, Lyndon Harold, B.D.S. (Syd.), D.D.S. (Toronto) | 101 Central Grey Street, Albany | 5/4/63 | Admitted under sec. 44 (1) (i) Dentists Act, 1939-1954. |
| 159 | Jones, Ernest William, Dip.D.S. (W.A.) | 9 Daniel Street, Attadale | 16/12/30 | Admitted under sec. 3 (c) Amendment Act, 1920; by examination. |
| 262 | Kailis, Diamantis George, B.D.Sc. (W.A.), M.P.H. (Michigan) | Dental School, University of W.A., 179 Wellington Street, Perth | 6/9/57 | Admitted under sec. 44 (1) (iii) Dentists Act, 1939–1954. |
| 305 | Keirle, Ross Alfred, B.D.Sc. (W.A.) | 10 Ozone Parade, Scarborough | 6/12/63 | Admitted under sec. 44 (1) (iii) Dentists Act, 1939-1954. |
| 7 | Kelly, Frederick Fulford, Dip. D.S. (W.A.) | Cnr. The Crescent and Stafford Street, Midland, and 171 Rock- ingham Road, Rockingham | $14/2/40 \\ 14/2/40$ | Admitted under sec. 44 (1) (e) Dentists Act, 1939; by examination. |
| 177 | Kelly, Kevin Bowden | Bible House, 167 St. George's Terrace, Perth | 9/4/26 | Admitted under sec. 3 (c) Amendment Act, 1920; by examination. |
| 308 | Kennedy, Thomas Leigh St. John, B.D.Sc. (W.A.) | 4 Elveden Street, Double View | 6/12/63 | Admitted under sec. 44 (1) (iii) Dentists Act, 1939–1954. |
| 155 | Kennon, Roger Ernest, B.D.Sc. (W.A.) | 56 Clive Street, Katanning | 1/9/61 | Admitted under sec. 44 (1) (iii) Dentists Act, 1939–1954. |
| 326 | Kinghorn, Alexander Malcolm, L.D.S.R.C.S. (Edin.) | 3/101 Mill Point Road, South Perth | 12/10/64 | Admitted under sec. 44 (1) (i) Dentists Act, 1939–1963. |
| 346 | Kirkness, Gordon Dunlop, B.D.S. (Syduey), F.D.S.R.C.S. (Eng- land), D.Orth.R.C.S. (England) | Perth Dental Hospital, Goderich Street, Perth | 15/4/65 | Admitted under sec. 44 (1) (i) Dentists Act, 1939-1963 (Orthodontist). |
| 100 | Koser, Harold, Dip.D.S. (W.A.) | 269 Scarborough Beach Road, Doubleview | 1/2/41 | Admitted under sec. 44 (1) (e) Dentists Act, 1939; by examination. |
| 376 | Kovesi, Julianna, B.D.Sc. (W.A.) | 33 Princess Road, Claremont | 6/9/57 | Admitted under sec. 44 (1) (iii) Dentists Act, 1939–1954. |
| 405 | Lake, Jeffrey Theodore, B.D.S. (Sydney) | 33 Oakdale Street, Floreat Park | 4/8/67 | Admitted under sec. 44 (1) (i) Dentists Act, 1939-1963. |
| 417 | Lam, Timothy Yat-Wah, B.D.Sc. (Melb.), L.D.S. (Vict.), F.D.S.R.C.S. (Edin.), D.Orth. | Perth Dental Hospital, Perth | 2/1/68 | Admitted under sec. 44 (1) (i) Dentists Act, 1939-1963. |
| 175 | R.C.S. (Eng.) Lamplough, Henry Gordon, L.D.S. | 39 Colin Street, West Perth | 2/5/52 | Admitted under sec. 44 (1) (i) Dentists |
| 333 | (Liverpool) Lander, Ian Donald, B.D.Sc. | 179 Wellington Street, Porth | 4/12/64 | Act, 1939–1947. Admitted under sec. 44 (1) (iii) Dentists |
| 51 | (W.A.) Lane, John James, B.D.Sc. (W.A.) | 282 Canning Highway, Conio | 6/9/57 | Act, 1939–1963. Admitted under sec. 44 (1) (iii) Dentists |
| 401 | Lebert, Heikky, B.D.S. (Sydney) | H.M.A.S. Leeuwin, Fremantle | 3/2/67 | Act, 1939–1954. Admitted under sec. 44 (1) (i) Dentists |
| 149 | Lee, John Hamley, Dip.D.S. | 194 St. George's Terrace, Perth | 5/1/35 | Act, 1939–1963. Admitted under sec. 3 (c) Amendment Act, 1920 : by examination |
| 168 | (W.A.), L.D.S.R.C.S. (Eng.) Lee, Kwok Paul, B.D.S. (Adel.) | 262A St. George's Terrace, Perth | 11/4/58 | Act, 1920; by examination. Admitted under sec. 44 (1) (i) Dentists |
| 249 | Lee, William Douglas, B.D.Sc. (W.A.) | 478 Stirling Highway, Cottesloe | 14/8/51 | Act, 1939–1954 (Orthodontist). Admitted under sec. 44 (1) (iii) Dentists Act, 1939–1947. |

| No. | Name | Address | Date of Regis- tration | Qualification |
|-----|--|---|------------------------------|--|
| 121 | Leedman, Harry, Dip.D.S. (W.A.) | 21 Colin Street, Nedlands | 9/3/31 | Admitted under sec. 3 (c) Amendment Act, 1920; by examination. |
| 381 | Lehmann, Benedykt, B.D.S. | 53 Spencer Street, Bunbury | 17/10/66 | Admitted under sec. 44 (1) (i) Dentists |
| 398 | (National) Leigh, Graeme Charles, B.D.S. | Blackwood Road, Kojonup | 2/1/67 | Act, 1939–1963. Admitted under sec. 44 (1) (i) Dentists |
| 267 | (N.Z.) Lewis, Arthur John, B.D.Sc. (W.A.), D.D.S. (Northwestern) F.A.C.D.S. | Dental School, University of W.A., 179 Wellington Street, Perth | 6/9/50 | Act, 1939–1963. Admitted under sec. 44 (1) (iii) Dentists Act, 1939–1947. |
| 205 | Lewis, Norman E | 84 Holland Street, Wembley | 5/3/26 | Admitted under sec. 3 (c) Amendment Act. 1920; by examinatiou. |
| 241 | Liddle, Ronald George | Commonwealth Bank Build- ings, 55 William Street, Perth | 4/3/44 | Admitted under sec. 44 (1) (e) Dentists Act, 1939; by examination. |
| 332 | Ling, Rung Hui Philip, B.D.Sc. (W.A.) | Dental Clinic, Boulder | 4/12/64 | Admitted under sec. 44 (1) (iii) Dentists Act, 1939-1963. |
| 404 | Lloyd (nee Jones), Alice Joyce, L.D.S.R.F.P.S. (Glasgow) | 4 Winfield Street, Lynwood | 4/7/67 | Admitted under sec. 44 (1) (i) Dentists Act, 1939-1963. |
| 337 | Lloyd, Donald Graham, B.D.Sc. (W.A.) | Atwell Arcade, Fremantle | 4/9/59 | Admitted under sec. 44 (1) (iii) Dentists Act, 1939–1954. |
| 68 | Longmore, Wilfred Roy, B.D.S. (Syd.) | 890 Beaufort Street, Inglewood | 1/7/55 | Admitted under sec. 44 (1) (i) Dentists Act. 1939-1954. |
| 250 | Lynch, Harold George | Moana Chambers, 618 Hay Street, Perth | 5/1/23 | Admitted under sec. 3 (c) Amendment Act, 1920; by examination. |
| 415 | McAuliffe, Peter David, B.D.Sc. | Dental Clinic, Boulder | 1/12/67 | Admitted under sec. 44 (1) (iii) Dentists Act, 1939–1963. |
| 372 | (W.A.) McCarthy, Beatrice Ada Carey, B.D.S. (Sydney) | 3 Corinthian Road, Rossmoyne | 17/2/66 | Admitted under sec. 44 (1) (i) Dentists Act, 1939–1963. |
| 316 | McCarthy, Justin Anthony, B.D.Sc. (W.A.) | 364 Fitzgerald Street, North Perth | 4/9/59 | Admitted under sec. 44 (1) (iii) Dentists Act, 1939–1954. |
| 59 | McGavin, Clarence George | 230 Carrington Street, Hilton | 13/12/45 | Admitted under sec. 44 (1) (g) (iii) Dentists Act, 1939. |
| 288 | McGeachie, John Kerridge, | Park 140 Holland Street, Wembley | 1/2/63 | Admitted under sec. 44 (1) (iii) Dentists Act, 1939–1954. |
| 12 | B.D.Sc. (W.A.) McGibbon, John Francis Sinclair, B.D.S. (Malka) M.D.S. (W.A.) | Bible House, 167 St. George's | 10/11/50 | Admitted under sec. 44 (1) (i) Dentists Act, 1939–1947 (Orthodontist) |
| 295 | B.D.Sc. (Melb.), M.D.Sc. (W.A.) McKechnie, Ian Edward, L.D.S. | Terrace, Perth 16 Alpine Road, Kalamunda | 5/4/63 | Admitted under sec. 44 (1) (i) Dentists |
| 374 | R.C.S. (Éngland) McKendrick, Ian Weir, L.D.S. | 790 Hay Street, Perth | 1/4/66 | Act, 1939–1954. Admitted under sec. 44 (1) (i) Dentists |
| 206 | R.C.S. (England) McManus, Clarence Stuart | 5 Taylor Road, Claremont | 13/1/31 | Act, 1939-1963. Admitted under sec. 3 (c) Amendment |
| 163 | McNamara, David Colin, B.D.Sc. | 150 Douglas Avenue, South Perth | 7/12/62 | Act, 1920; by examination. Admitted under sec. 44 (1) (iii) Dentists |
| 311 | (W.A.) McNeil, Geoffry Stuart, B.D.Sc. | 18 Ryrie Avenue, Como | 6/12/63 | Act, 1939–1954. Admitted under sec. 44 (1) (iii) Dentists Act, 1939–1954. |
| 194 | (W.A.) Mancewicz, Brigitte Renate, | 4 Ramshaw Street, Scarborough | 2/9/60 | Admitted under sec. 44 (1) (iii) Dentists Act, 1939–1954. |
| 232 | B.D.Sc. (W.A.) Mann, Kenneth Joseph Henry, B.D.Sc. (Melb.), L.D.S. (Vict.), D.D.S. (North-western), | 42 Dumfries Road, Floreat Park | 7/3/39 | Admitted under sec. 3 (b) Amendment Act, 1920. |
| 391 | F.A.C.D.S., M.C.D.S. (B.C.) Marinovich, Michael George, | 69 Barrington Road, Spearwood | 2/12/66 | Admitted under sec. 44(1) (iii) Dentists |
| 361 | B.D.Sc. (W.A.) Marsell, William John, B.D.Sc. | Flat 3, 22 Ryrie Avenue, Como | 6/12/65 | Act, 1939–1963. Admitted under sec. 44 (1) (iii) Dentists |
| 52 | (W.A.) Matheson, Alexander Jack, B.D.Sc. | 575 Canning Highway, Alfred | 14/8/51 | Act, 1939–1963. Admitted under sec. 44 (1) (iii) Dentists |
| 366 | (W.A.) Mathieson, John Bryan, B.D.Sc. | 6 Spencer Street, Bunbury | 3/1/66 | Act, 1939–1954. Admitted under sec. 44 (1) (iii) Dentists |
| 200 | (W.A.) Matthews, Keith James, Dip.D.S. | 47 Forrest Street, Collie | 1/5/36 | Act, 1939-1963. Admitted under sec. 3 (c) Amendment |
| 371 | (W.A.) Mayo, Peter Douglas, B.D.S. (Singupore) | 231 Guildford Road, Bassendean | 24/1/66 | Act, 1920; by examination. Admitted under sec. 44 (1) (ii) Dentists |
| 81 | (Singapore) Meadly, Gainer Ernest, Dip.D.S. | Commercial Bank Buildings, | 1/8/29 | Act, 1939-1963. Admitted under sec. 3 (c) Amendment |
| 141 | (W.A.) Medcalf, Gordon Warwick, B.D.Sc. | Hannan Street, Kalgoorlie 133 Hale Road, Wembley Downs | 21/8/53 | Act, 1920; by examination. Admitted under sec. 44 (1) (iii) Dentists |
| 207 | (W.A.) Medcalf, Joseph Gordon, | 333 Stirling Highway, Claremont | 30/5/29 | Act, 1939–1947. Admitted under sec. 3 (b) Amendment |
| 334 | L.D.S.R.C.S. (Edin.) Medina, Edward Flavio, B.D.Sc. | Flat 203, 3 Bowman Street, | 4/12/64 | Act, 1920. Admitted under sec. 44 (1) (iii) Dentists |
| 370 | (W.A.) Middleton, David, L.D.S.R.C.S. | South Perth 9 Stafford Street, Midland | 17/1/66 | Act, 1939–1963. Admitted under sec. 44 (1) (i) Dentists |
| 420 | (England) Miller, John Anthony, B.D.Sc. | 2239 Albany Highway, Gosnells | 5/2/68 | Act, 1939–1963. Admitted under sec. 44 (1) (iii) Dentists |
| 286 | (W.A.) Mills, John Barry, B.D.Sc. (Melb.), | 118 Clive Street, Katanning | 4/11/57 | Act, 1939-1963. Admitted under sec. 44 (1) (i) Dentists |
| 287 | L.D.S. (Vict.) Mora, John Nino, B.D.Sc. (W.A.) | P.O. Box 166, Mt. Barker | 3/9/54 | Act, 1939–1954. Admitted under sec. 44 (1) (iii) Dentists |
| 375 | Morgan, Thomas Tudor Aston, L.D.S.R.C.S. (Edinburgh) | 605 High Road, Lynwood | 6/5/66 | Act, 1939–1947. Admitted under sec. 44 (1) (i) Dentists Act, 1939–1963. |
| 157 | Mummery, Allan Sydney, Dip.D.S. (W.A.) | High View Road, Greenmount | 4/5/28 | Act, 1939-1965. Admitted under sec. 3 (c) Amendment Act, 1920; by examination. |
| 283 | (W.A.) Murphy, John, Dip.D.S. (W.A.) | 10 Ord Street, West Perth | 2/2/42 | Admitted under sec. 44 (1) (e) Dentists Act, 1939; by examination. |

GOVERNMENT GAZETTE, W.A.

| No. | Name | Address | Date of Regis- tration | Qualification | | |
|------------------|---|---|--------------------------------------|--|--|--|
| 162 | Nathan, Arthur David, Dip.D.S. | Gledden Buildings, 731 Hay | 4/1/29 | Admitted under sec. 3 (c) Amendment | | |
| 31 | (W.A.) Nathan, Frederick Joseph, Dip.D.S. | Street, Perth 133 Scarborough Beach Road, | 7/5/37 | Act, 1920; by examination. Admitted under sec. 3 (c) Amendment | | |
| 103 | (W.A.) Neumann, George, B.D.Sc. (W.A.) | Mt. Hawthorn 285 Canning Highway, Palmyra | 5/9/58 | Act, 1920; by examination. Admitted under sec. 44 (1) (iii) Dentists | | |
| 251 | Newnham, Nellie Tayler, Dip.D.S. (W.A.) | Perth Dental Hospital, Perth | 7/2/33 | Act, 1939-1954. Admitted under sec. 3 (c) Amendment Act, 1920; by examination. | | |
| 24 | Newton, Peter Desmond, B.D.Sc. (W.A.) | Shopping Centre, Claremont | 6/9/57 | Admitted under sec. 44 (1) (iii) Dentists Act, 1939–1954. | | |
| 86 | O'Halloran, Sidney John Patrick, Dip.D.S. (W.A.) | Padbury Buildings, Forrest Place, Perth | 2/3/28 | Admitted under sec. 3 (c) Amendment Act, 1920; by examination. | | |
| 142 | O'Keefe, Bernard James, D.D.S. (Minnesota), F.A.C.D.S. | Apartment 6, 22 Avonmore Terrace, Mosman Park | 2/5/24 | Admitted under sec. 3 (c) Amendment Act, 1920; by examination (Pedo- dontist). | | |
| 201 | Ogg, Alexander Ramsay, B.D.Sc. (Qld.) | 1041 Albany Highway, Bentley | 6/4/56 | Admitted under sec. 44 (1) (i) Dentists Act, 1939–1954. | | |
| 133 | Old, Sydney James, Dip.D.S. (W.A.) | 197 York Street, Albany | 26/2/40 | Admitted under sec. 44 (1) (e) Dentists Act, 1939; by examination. | | |
| 122 | Orgill, George | 30 Lowther Road, Barnes, London, England | 5/1/23 | Admitted under sec. 4 (a), (b) and (c) Amendment Act, 1920. | | |
| 268 | Owen, Charles Lawrence, Dip.D.S. (W.A.) | 308 Fitzgerald Street, Perth | 1/4/27 | Admitted under sec. 3 (c) Amendment Act, 1920; by examination. | | |
| 236 | Owen, Raymond Charles, Dip. D.S. (W.A.) | 7 Spring Park Road, Midland | 11/3/49 | Admitted under sec. 44 (1) (f) Dentists Act, 1939; by examination. | | |
| 389 | Palmer, Bruce Anthony, B.D.Sc. (W.A.) Parks, Stirling John, B.D.Sc. | 23 Hynes Road, Dalkeith | 2/12/66 | Admitted under sec. 44 (1) (iii) Dentists Act, 1939–1963. | | |
| 33 408 | (W.A.) Parmeshwar, Rabindra Nath, | 19 Montgomery Road, Bunbury Perth Dental Hospital, Perth | 2/9/60 2/11/67 | Admitted under sec. 44 (1) (iii) Dentists Act, 1939–1954. Admitted under sec. 44 (1) (i) Dentists | | |
| 183 | B.D.S. (Otago) Paterson, Jocelyn Emily, B.D.Sc. | 58 Warnbro Beach Road, | 4/9/53 | Act, 1939–1963. Admitted under sec. 44 (1) (iii) Dentists | | |
| 252 | (W.A.) Pearse, Graham Drummond, | Waikiki 194 St. George's Terrace, Perth | 27/10/52 | Act, 1939–1947. Admitted under sec. 44 (1) (iii) Dentists | | |
| 418 | B.D.Sc. (W.A.) Perry, William Bruce, B.D.S. | Perth Dental Hospital, Perth | 4/1/68 | Act, 1939–1947. Admitted under sec. 44 (1) (i) Dentists | | |
| 107 | (Otago) Peverill, Ralph Noel, B.D.Sc. (Melb.), L.D.S. (Vict.), D.D.S. | Perth Dental Hospital, Goderich Street, Perth | 6/5/60 | Act, 1939–1963. Admitted under sec. 44 (1) (i) Dentists Act, 1939–1954. | | |
| 324 | (North-western), F.A.C.D.S. Pickburn, Robert James, B.D.S. | E.S. & A. Bank, cnr. George | 10/8/64 | Admitted under sec. 44 (1) (i) Dentists | | |
| 373 | (Syd.) Pollock, William Thomas, B.D.Sc. | and King Streets, Sydney 194 St. George's Terrace, Perth | 14/2/66 | Act, 1939–1963. Admitted under sec. 44 (1) (i) Dentists | | |
| 385 | (Dublin) Poon, Edmund Bing Leung, BDSc (WA) | 8/11 Melville Parade, South Perth | 2/12/66 | Act, 1939–1963. Admitted under sec. 44 (1) (iii) Dentists | | |
| 416 | B.D.Sc. (W.A.) Pope, John Edward Campbell, B.D.Sc. (W.A.) | 58 Victoria Avenue, Claremont | 1/12/67 | Act, 1939-1963. Admitted under sec. 44 (1) (iii) Dentists Act, 1939-1963. | | |
| 275 | Powell, Michael Phillip, Dip.D.S. (W.A.) | Riley Road, Stoneville | 1/2/49 | Admitted under sec. 44 (1) (f) Dentists Act, 1939; by examination. | | |
| 10 | Prichard, Campbell Raymond, B.D.Sc. (W.A.) | 6 Spencer Street, Bunbury | 5/9/52 | Admitted under sec. 44 (1) (iii) Dentists Act, 1939–1947. | | |
| 261 | Prichard, John Lewis, L.D.S. (Vict.), B.D.Sc. (Melb.) | 10 Turner Street, Bunbury | 12/5/16 | Admitted under sec. 2 (d) Amendment Act, 1899. | | |
| 5 | Prichard, John Lauden, Dip.D.S. (W.A.), B.D.Sc. (W.A.) | Public Health Department, Perth | 1/2/43 | Admitted under sec. 44 (1) (e) Dentists Act, 1939; by examination. | | |
| 352 | Prichard, Keith John, B.D.Sc. (Melb.), L.D.S. (Vict.) | 124 Hobart Street, Mt. Haw- thorn | 20/10/65 | Admitted under sec. 44 (1) (i) Dentists Act, 1939–1963. | | |
| $\frac{215}{14}$ | Prichard, Kenneth William, Dip. D.S. (W.A.) Prior, Thomas Patrick | 198 Jersey Street, Wembley St. George's Buildings, Gerald- | 2/3/45 $6/3/25$ | Admitted under sec. 44 (1) (f) Dentists Act, 1939. | | |
| 14 | Prior, Thomas Patrick Purchas, Athol George, B.D.Sc. | ton 79 Mandurah Terrace, Man- | $\frac{0}{3}/25$ $\frac{4}{9}/59$ | Admitted under sec. 3 (c) Amendment Act, 1920; by examination. Admitted under sec. 44 (1) (iii) Dentists | | |
| 233 | (W.A.) Randell, Eleanor May, Dip.D.S. | durah 21 Beach Street, Mosman Park | $\frac{4}{3}$ | Act, 1939–1954. Admitted under sec. 44 (1) (f) Dentists | | |
| 96 | (W.A.) Rankine-Wilson, Ronald William, | 49 William Street, Perth | 2/1/52 | Act, 1939; by examination. Admitted under sec. 44 (1) (iii) Dentists | | |
| 255 | B.D.Sc. (W.A.) Raphael, Alan Norman, Dip.D.S. | 55 Colin Street, West Perth | 7/3/45 | Act, 1939–1947. Admitted under sec. 44 (1) (f) Dentists | | |
| 139 | (W.A.) Read, Victor Albert, L.D.S. (Vict.), B.D.Sc. (Melb.), D.D.S. (North- | 170 St. George's Terrace, Perth | 1/10/26 | Act, 1939; by examination. Admitted under sec. 3 (b) Amendment Act, 1920. | | |
| 362 | western) Robson, Norman Russell, B.D.Sc. | 8 Orrell Avenue, Floreat Park | 6/12/65 | Admitted under sec. 44 (1) (iii) Dentists | | |
| 270 | (W.A.) Rodoreda, Leslie John | 374 Canning Highway, Como | 9/3/42 | Act, 1939–1963. Admitted under sec. 44 (1) (g) (ii) Dentiite Act 1920 | | |
| 83 | Rogers, Alfred Lipman, Dip.D.S. (W.A.) | 790 Hay Street, Perth | 18/12/29 | Dentists Act, 1939. Admitted under sec. 3 (c) Amendment Act. 1920 : by examination | | |
| 82 | Rogers, Joseph Lipman | 790 Hay Street, Perth | 6/6/24 | Act, 1920; by examination. Admitted under sec. 3 (c) Amendment Act, 1920; by examination. | | |
| 178 | Ross, John Alexander, B.D.Sc. (W.A.) | 890 Canning Highway, Apple- cross | 29/9/52 | Admitted under sec. 44 (1) (iii) Dentists Act, 1939–1947. | | |
| 195 | Rout, Kenneth Cameron Edward | Park Buildings, 143 Hannan Street, Kalgoorlie | 14/1/27 | Admitted under sec. 3 (c) Amendment Act, 1920; by examination. | | |

| No. | Name | Address | Date of Regis- tration | Qualification |
|-----|---|---|------------------------------|---|
| 192 | Roydhouse, Noel Herbert | Perth Dental Hospital, Perth | 4/7/24 | Admitted under sec. 3 (c) Amendment |
| 221 | Russell, Harry Ralph, Dip.D.S. | 52 Broome Street, Cottesloe | 8/2/27 | Act, 1920; by exemination. Admitted under sec. 3 (c) Amendment |
| 271 | (W.A.) Ryan, Patrick Francis Philip, | 75 Florence Road, Nedlands | 3/1/41 | Act, 1920; by examination. Admitted under sec. 44 (1) (e) Dentists Act, 1939; by examination. |
| 335 | Dip.D.S. (W.A.) Ryan, Peter Westhoven, B.D.Sc. | 80 Barrack Street, Perth | 1/1/65 | Admitted under sec. 44 (1) (iii) Dentists Act, 1939–1963. |
| 36 | (W.A.) Samuels, Charles Robert Gray, Dip.D.S. (W.A.), L.D.S.R.C.S. | Yorkshire House, 194 St. George's Terrace, Perth | 2/2/44 | Admitted under sec. 44 (1) (f) Dentists Act, 1939 ; by examination. |
| 284 | (Eng.) Schruth, Fredrick, Dip.D.S. (W.A.) | 10 Ord Street, West Perth | 14/6/38 | Admitted under sec. 3 (c) Amendment Act, 1920; by examination. |
| 285 | Schwarz, Francis Joseph, Dip.D.S. (W.A.) | 189 Fitzgerald Street, Northam | 16/3/49 | Admitted under sec. 44 (1) (f) Dentists Act, 1939; by examination. |
| 16 | (W.A.) Scurlock, John Edward, Dip.D.S. (W.A.) | 508 Beaufort Street, Perth | 9/3/39 | Admitted under sec. 3 (c) Amendment Act, 1920; by examination. |
| 17 | Seward, John McCarthy Joseph, B.D.Sc. (Melb.), F.I.C.D. | 55 Colin Street, West Perth | 9/1/42 | Admitted under sec. 44 (1) (i) Dentists Act, 1939. |
| 60 | Sexton, Graham Charles, B.D.Sc. (W.A.) | 10 Ord Street, West Perth | 5/9/52 | Admitted under sec. 44 (1) (iii) Dentists Act, 1939-1947. |
| 369 | Shanahan, Patrick John, B.D.Sc. (W.A.) | 13 Morris Place, North Innaloo | 2/9/60 | Admitted under sec. 44 (1) (iii) Dentists Act, 1939-1954. |
| 224 | Silverstone, Squire George | Padbury House, 170 St. George's Terrace, Perth | 7/5/26 | Admitted under sec. 3 (c) Amendment Act, 1920; by examination. |
| 115 | Simpson, Darrall Moore, B.D.Sc. (W.A.) | 70 Middleton Road, Albany | 3/9/51 | Admitted under sec. 44 (1) (iii) Dentists Act, 1939–1947. |
| 153 | Simpson, Henry Pierce Samuel, Dip.D.S. (W.A.) | Perth Dental Hospital, Goderich Street, Perth | 12/2/29 | Admitted under sec. 3 (c) Amendment Act, 1920; by examination. |
| 71 | Smith, Alfred Thomas Claude, Dip.D.S. (W.A.) | 78A Petra Street, Bicton | 16/3/45 | Admitted under sec. 44 (1) (f) Dentists Act, 1939; by examination. |
| 222 | Smith, Claude Henry Herman | 180 Hampden Road, Hollywood | 28/1/41 | Admitted under sec. 44 (1) (g) (iii) Dentists Act, 1939. |
| 32 | Smith, Frederick George Charles, Dip.D.S. (W.A.) | 11 Johnstone Street, Collie | 18/3/32 | Admitted under sec. 3 (c) Amendment Act, 1920; by examination. |
| 101 | Smith, Jocelyn Marion, B.D.S. (N.Z.) | 22 Purdie Avenue, Ardross | 3/6/60 | Admitted under sec. 44 (1) (i) Dentists Act, 1939-1954. |
| 38 | Smith, John Drawbridge, B.D.Sc. (W.A.) | 349 Scarborough Beaclı Road, Innaloo | 25/8/53 | Admitted under sec. 44 (1) (iii) Dentists Act, 1939–1947. |
| 128 | Smith, Walter Alexander | Sheffield House, 713 Hay Street, Perth | 16/1/40 | Admitted under sec. 44 (1) (e) Dentists Act, 1939; by examination. |
| 209 | Soltau, Han's John, L.D.S.R.C.S. (Eng.) | 55 Colin Street, West Perth | 29/9/52 | Admitted under sec. 44 (1) (i) Dentists Act, 1939–1947. |
| 342 | Southwell, Albert, L.D.S.R.C.S. (England) | Moore Street, Kellerberrin | 24/2/65 | Admitted under sec. 44 (1) (i) Dentists Act, 1939-1963. |
| 18 | Starke, Samuel, Dip.D.S. (W.A.) | Padbury House, 170 St. George's Terrace, Perth | 24/2/40 | Admitted under sec. 44 (1) (e) Dentists Act, 1939; by examination. |
| 21 | Stevenson, Thomas Sydney, Dip. D.S. (W.A.), B.D.Sc., M.D.Sc. (W.A.) | Dental School, University of W.A., 179 Wellington Street, Perth | 16/2/38 | Admitted under sec. 3 (c) Amendment Act, 1920; by examination. |
| 37 | Stinton, Lionel Chase, Dip.D.S. (W.A.) | A.M.P. Chambers, William Street, Perth | 3/3/37 | Admitted under sec. 3 (c) Amendment Act, 1920; by examination. |
| 351 | Stockwell, Rodney Francis, B.D.S. | Dental School, 179 Wellington Street, Perth | 26/8/65 | Admitted under sec. 44 (1) (i) Dentists Act, 1939-1963. |
| 184 | Stone, Athol Blair, Dip.D.S. (W.A.) | 45 Market Street, Fremantle | 16/3/40 | Admitted under sec. 44 (1) (e) Dentists Act, 1939; by examination. |
| 143 | Stone, Bruce Frank, B.D.Sc. (W.A.), F.D.S.R.C.S. (Eng.), F.A.C.D.S. | Gledden Buildings, 731 Hay Street, Perth | 2/9/55 | Admitted under sec. 44 (1) (iii) Dentists Act, 1939–1954. |
| 234 | Stott, Gregory Martin, Dip.D.S. (W.A.) | Padbury Honse, 170 St. George's Terrace, Perth | 1/3/44 | Admitted under sec. 44 (1) (f) Dentists Act, 1939; by examination. |
| 61 | Stott, Philip Charles Sherman, L.D.S. (Vict.), B.D.Sc. (Melb.) | 8 Spencer Street, Bunbury | 1/4/27 | Admitted under sec. 3 (b) Amendment Act, 1920. |
| 97 | Sullivan, James Kevin, B.D.Sc. (Melb.), L.D.S. (Vict.) | National House, 49 William Street, Perth | 29/1/54 | Admitted under sec. 44 (1) (i) Dentists Act, 1939–1947. |
| 179 | Summers, Horace Bernard | Bible House, 167 St. George's Terrace, Perth | 4/1/24 | Admitted under sec. 3 (c) Amendment Act, 1920; by examination. |
| 19 | Summers, John Philip Bernard, B.D.Sc. (W.A.) | Bible House, 167 St. George's Terrace, Perth | 6/9/57 | Admitted under sec. 44 (1) (iii) Dentists Act, 1939–1954. |
| 102 | Surman, Claude Bertram, B.D.Sc. (W.A.) | 124 Alexander Drive, Dianella | 4/9/59 | Admitted under sec. 44 (1) (iii) Dentists Act, 1939–1954. |
| 330 | Sutherland, Ian Gordon, B.D.Sc. (W.A.) | 82 Viking Road, Dalkeith | 4/12/64 | Admitted under sec. 44 (1) (iii) Dentists Act, 1939–1963. |
| 4 | Sutherland, Kenneth Joseph George, L.D.S. (Vict.), B.D.Sc. (Melb.), M.D.Sc. (Melb.), M.B., B.S. (Melb.), F.D.S.R.C.S. (Edin.), F.I.C.D., F.D.S.R.C.S. (Eng.), F.A.C.D.S. | Dental School, University of W.A., 179 Wellington Street, Perth | 3/7/53 | Admitted under sec. 44 (1) (i) Dentists Act, 1939–1947. |
| 185 | Taylor, Ross Lawton, B.D.S. (Syd.), M.D.S. (Syd.), F.I.C.D., F.A.C. D.S. | Dental School, University of W.A., 179 Wellington Street, Perth | 8/8/47 | Admitted under sec. 44 (1) (i) Dentists Act, 1939. |
| 108 | Taylor, Sidney Russell, Dip.D.S. (W.A.) | 775 Albany Highway, East Victoria Park | 8/3/45 | Admitted under sec. 44 (1) (f) Dentists Act, 1939; by examination. |

GOVERNMENT GAZETTE, W.A.

| No. | Name | Address | Date of Regis- tration | Qualifications |
|------------|---|--|--------------------------------------|---|
| 134 | Teasdale, Reginald Grant | Gledden Buildings, Cnr. Hay, | 5/1/23 | Admitted under sec. 4 (a), (b) and (c |
| 235 | Terry, Alan James, Dip.D.S. (W.A.) | and William Streets, Perth Perth Dental Hospital, Goderich | 14/1/29 | Amendment Act, 1920. Admitted under sec. 3 (c) Aniendmen |
| 312 | Thompson, Paul Albert, B.D.Sc. | Street, Perth 249 Albany Highway, Victoria | 6/12/63 | Act, 1920; by examination. Admitted under sec. 44 (1) (iii) Dentist |
| 186 | (W.A.) Thornbury, Sidney Frank, B.D.Sc. | Park 113 Medina Avenue, Medina | 1/9/50 | Act, 1939-1954. Admitted under sec. 44 (1) (iii) Dentist |
| 169 | (W.A.) Thornton, Frederic George Henry, L.D.S.R.F.P.S. (Glas.) | Perth Dental Hospital, Perth | 5/10/56 | Act, 1939–1947. Admitted under sec. 44 (1) (i) Dentist |
| 35 | Throssell, Jack Edwin, Dip.D.S. (W.A.), L.D.S.R.C.S. (Eng.) | Yorkshire House, 194 St. George's Terrace, Perth | 10/1/30 | Act, 1939–1954. Admitted under sec. 3 (c) Amendmen Act, 1920; by examination. |
| 281 | Toohey, Alan, B.D.Sc. (Qld.) | 674 Beaufort Street, Mt. Lawley | 2/9/49 | Admitted under sec. 44 (1) (i) Dentist Act, 1939. |
| 193 | Townsend, Ronald McPhail, B.D.Sc. (W.A.) | 349 Scarborough Beach Road, Innaloo | 17/8/51 | Admitted under sec. 44 (1) (iii) Dentist Act, 1939-1947. |
| 144 | Treby, Thomas Handel, Dip.D.S. (W.A.) | 404 Albany Highway, Victoria Park | 2/1/29 | Admitted under sec. 3 (c) Amendmen Act, 1920; by examination. |
| 394 | Trott, Maxwell Alan, B.D.Sc. (W.A.) | 478 Stirling Highway, Cottesloe | 2/12/66 | Admitted under sec. 44 (1) (iii) Dentist Act, 1939–1963. |
| 13 | Trotter, Lloyd Alfred, B.D.Sc. (W.A.), D.Orth., R.C.S. (Eng.), F.A.C.D.S. | Bible House, 167 St. George's Terrace, Perth | 4/9/53 | Admitted under sec. 44 (1) (iii) Dentist Act, 1939–1947 (Orthodontist). |
| 95 | Turnbull, Eric John, Dip.D.S. (W.A.) | Public Health Department, Perth | 2/1/31 | Admitted under sec. 3 (c) Amendiuen Act, 1920; by examination. |
| 170 | Turner, Horace Melvin L.D.S.R.C.S. (Eng.) | 38 Great Eastern Highway, Rivervale | 1/10/54 | Admitted under sec. 44 (1) (i) Dentists Act, 1939-1947. |
| 74 | Turner, Robert Bruce, B.D.Sc. (W.A.), F.D.S.R.C.S. (Eng.), F.A.C.D.S. | 150 Douglas Avenue, South Perth | 6/8/54 | Admitted under sec. 44 (1) (iii) Dentist Act, 1939-1947. |
| 300 | Uksi, Rein, B.D.Sc. (Qld.) | Leake Street, Wagin | 1/11/63 | Admitted under sec. 44 (1) (i) Dentist Act, 1939-1954. |
| 104 | Uusna, Gita Gali, B.D.Sc. (W.A.) | 285 Canning Highway, Palmyra | 5/9/58 | Admitted under sec. 44 (1) (iii) Dentist Act, 1939–1954. |
| 363 | Van Duren, Peter Marian Hubert, B.D.Sc. (W.A.) | 26 Queen Street, Fremantle | 6/12/65 | Admitted under sec. 44 (1) (iii) Dentist Act. 1939-1963. |
| 20 | Varnavides, George Constantine, B.D.Sc. (W.A.) | 83 Hillsborough Drive, Nolla- mara | 3/1/61 | Admitted under sec. 44 (1) (iii) Dentist Act, 1939-1954. |
| 72 | Verschuer, Ivan Barnes | 20 Market Street, Guildford | 18/3/41 | Admitted under sec. 44 (1) (e) Dentist Act, 1939; by examination. |
| 395 | Waldon, Leslie Alan, B.D.Sc. (W.A.) | Ackland Street, Wongan Hills | 2/12/66 | Admitted under sec. 44 (1) (iii) Dentist Act, 1939-1963. |
| 364 | Wall, Christopher David, B.D.Sc. (W.A.) | 42 Albert Street, Busselton | 6/12/65 | Admitted under sec. 44 (1) (iii) Dentist Act, 1939-1963. |
| 160 | Warman, Ross Albert, B.D.Sc. (W.A.) | 60 Sulman Avenue, Salter Point | 4/9/59 | Admitted under sec. 44 (1) (iii) Dentist Act, 1939-1954. |
| 202 180 | Watson, Donald Charles, B.D.Sc. (W.A.), D.Orth., R.C.S. (Eng.) Werrell, Alwyn William | Bible House, 167 St. George's Terrace, Perth 216 Nicholson Road, Subiaco | $\frac{4}{5}/62$ $\frac{4}{3}/46$ | Admitted under sec. 44 (1) (iii) Dentist Act, 1939–1954. (Orthodontist.) Admitted under sec. 44 (1) (g) (iv |
| 313 | Wheatley, Eric, B.D.Sc. (W.A.) | 9 Sleat Road, Attadale | 6/12/63 | Dentists Act, 1939. Admitted under sec. 44 (1) (iii) Dentist |
| 292 | Wheeler, Leouard Michael, B.D.S. | 768 Canning Highway, Apple- | 1/2/63 | Act, 1939–1954. Admitted under sec. 44 (1) (i) Deutist |
| 277 | (Syd.) White, Cecil Herbert, B.D.Sc. | cross Cnr. Bradshaw Crescent and | 17/8/51 | Act, 1939-1954. Admitted under sec. 44 (1) (iii) Dentist |
| 239 | (W.A.) White, Dorothy Joyce, Dip.D.S. | Welwyn Avenue, Manning 7 Allenby Road, Dalkeith | 6/10/39 | Act, 1939–1947. Admitted under sec. 3 (c) Amendmen |
| 347 | (W.A.) Wigley, Harold William, B.D.Sc. (Melb.), L.D.S. (Vict.), D.D.S. | 90 The Boulevard, Floreat Park | 7/5/65 | Act, 1920; by examination. Admitted under sec. 44 (1) (i) Deutist Act, 1939-1963. |
| 386 | (Toronto), L.D.S. (Ontario) Wilkie, Neil Austin, B.D.Sc. (W.A.) | 1 Kingsway, Nedlands | 2/12/66 | Admitted under sec. 44 (1) (iii) Dentist |
| 217 | Williams, Horace | 259 Cambridge Street, Wembley | 14/1/27 | Act, 1939–1963. Admitted under sec. 3 (c) Amendmen |
| 387 | Williams, Vincent Walter, B.D.Sc. (W.A.) | 6 Anderson Street, Mt. Hawthorn | 2/12/66 | Act, 1920; by examination. Admitted under sec. 44 (1) (iii) Dentist |
| 109 | Willington, Alan David, B.D.S. (Syd.), D.D.S. (Toronto), L.D.S., | 764 Hay Street, Perth | 2/5/52 | Act, 1939–1963. Admitted under sec. 44 (1) (i) Dentist Act, 1939–1947. |
| 132 | R.C.D.S. (Ontario), F.A.C.D.S. Wilson, Geoffrey Beith, Dip.D.S. | 197 York Street, Albany | 27/4/37 | Admitted under sec. 3 (c) Amendmen |
| 296 | (W.A.) Wilson, Thomas, L.D.S.R.F.P.S. (Glasgow) | Dental Clinic, 120 Spencer Street, Bunbury | 3/5/63 | Act, 1920; by examination. Admitted under sec. 44 (1) (i) Dentist |
| 278 | Woods, Brian Stanley, Dip.D.S. (W.A.) | Padbury House, 170 St. George's Terrace, Perth | 10/3/48 | Act, 1939–1954. Admitted under sec. 44 (1) (f) Dentist Act, 1939; by examination. |
| 4 6 | Woods, Norman James, B.D.Sc. (W.A.) | Atwell Arcade, Fremantle | 12/9/51 | Admitted under sec. 44 (1) (iii) Dentist Act, 1939–1947. |
| 273 | Wren, Kevin Francis, B.D.S. (Syd.) | Perth Dental Hospital, Perth | 4/2/55 | Act, 1939-1947. Admitted under sec. 44 (1) (i) Dentist Act, 1939-1954. |
| 274 | Wyatt, Kenneth George, Dip.D.S. (W.A.) | London Court, St. George's Terrace, Perth | 4/3/40 | Admitted under sec. 44 (1) (e) Dentist Act, 1939; by examination. |
| 210 | (W.A.) Wyatt, William Franklin, Dip.D.S. (W.A.) | 49 William Street, Perth | 11/3/37 | Act, 1939; by examination. Admitted under sec. 3 (c) Amendmen Act, 1920; by examination. |

| No. | Name | Address | Date of Regis- tration | Qualification |
|-----|--|--|------------------------------|--|
| 344 | Yiu, See Yu Eric, B.D.S. (Adel- aide) | Perth Dental Hospital, Goderich Street, Perth | 5/3/65 | Admitted under sec. 44 (1) (i) Dentists Act, 1939–1963. |

36 Outram Street, West Perth, 28th February, 1968. WYNN NEEDHAM, Registrar, Dental Board of Western Australia.

DENTISTS ACT, 1939–1963

List of Recognised Assistants

LIST of Recognised Assistants (under the Dentists Act, 1939-1963, and the Rules framed thereunder) :--

| Name | Address | Date of Recog- nition | Qualification | | |
|---------------|---|-----------------------------|--|--|--|
| Martin, Hønry | Flat 4, Swan Homes, Jarrah Road, Bentley | 9/3/40 | Admitted under sec. 34 (1) (b) Dentists Act, 1939. | | |

36 Outram Street, West Perth. 28th February, 1968. WYNN NEEDHAM, Registrar, Dental Board of Western Australia.

DENTISTS ACT, 1939-1963

THE names of the following Dentists have been removed from the Registrar of Dentists :---

| No. | Name | Address | Reason for Removal |
|-------------|---|-----------------------------|---|
| 227 | Campbell, Alexander Bruce | Boyup Brook | Deceased, name removed under sec. 25 Dentists Act, 1939–1963. |
| 368 | Cheetham, Kenneth, L.D.S. (Manchester) | 26 Queen Street, Fremantle | Name withdrawn under sec. 23 Dentists Act, 1939–1963. |
| 384 | Gong, Chin Yong Rena, B.D.Sc. (W.A.) | 78 Heytesbury Road, Subiaco | Deceased, name removed under sec. 25 Dentists Act, 1939-1963. |
| 339 | Hellen, Constantine, B.D.Sc. (Queensland) | Kalgoorlie | Name withdrawn under sec. 23 Dentists Act, 1939–1963. |
| 4 02 | Heys, Keith, L.D.S. (Manchester) | 26 Queen Street, Fremantle | Licence not renewed, name removed under sec. 47 Dentists Act, 1939-1963. |
| 248 | Hodge, Gordon Frederick Charles | Forrest Place, Perth | Deceased, name removed under sec. 25 Dentists Act, 1939-1963. |
| 126 | Luscombe, Ernest Sylvester | Arnott Street, Wagin | Deceased, name removed under sec. 25 Dentists Act, 1939–1963. |
| 377 | Mackay, Stuart James, L.D.S.R.C.S. (England) | Perth Dental Hospital | Licence not renewed, name removed under sec. 47 Dentists Act, 1939-1963. |
| 69 | Ross, Arthur William Lawley | 144 William Street, Perth | Deceased, name removed under sec. 25 Dentists Act, 1939-1963. |
| 70 | Rutter, Ian Strathearn, L.D.S.R.C.S. (England) | Keane Street, Wembley | Licence not renewed, name removed under sec. 47 Dentists Act, 1939-1963. |
| 340 | Skinner, Donald Campbell, B.D.Sc. (Queensland) | Pearce | Name withdrawn under sec. 23 Dentists Act, 1939–1963. |

GOVERNMENT LAND SALES.

THE undermentioned allotments of land will be offered for sale by public auction on the dates and at the places specified hereunder, under the provisions of the Land Act, 1933-1965, and its regulations.

Westonia, Lot 408; 1 rood; \$70 (a).

Wednesday, 17th April, 1968, at 10.00 a.m. at the Court House, Merredin.

Mukinbudin:

- Lot 103; 1 rood 28.2 perches; \$100 (b). Lot 104; 1 rood 28.9 perches; \$100 (b). Lot 109; 1 rood 0.3 perches; \$100 (b). Lot 110; 1 rood 0.3 perches; \$80 (b). Lot 120; 1 rood 39.2 perches; \$160 (b). Lot 121; 1 rood 39.2 perches; \$160 (b).
- Tuesday, 23rd April, 1968, at 3 p.m. at the R. &
- I. Bank, Mukinbudin.
 - (a) Building—Residential only.
 - (b) Industrial Site only.

All improvements on the land offered for sale are the property of the Crown and shall be paid for as the Minister may direct, whose valuation shall be final and binding on the purchaser.

A limit of one lot per person will apply and for the purpose of this condition, husband wife are deemed to be one.

Plans and further particulars of this sale may be obtained from the Lands Department, Perth.

> C. R. GIBSON, Under Secretary for Lands.

FORFEITURES.

THE following leases have been forfeited under the Land Act, 1933-1967, for the reasons stated. Dated this 29th day of March, 1968.

> C. R. GIBSON, Under Secretary for Lands.

Name; Leases; District Reason; Corres.; Plan. Anderson, R. J.; 338/8025; Leeman Lot 17; non-compliance with conditions; 3724/62; Townsite.

De-Vincentis, S. & P. E.; 3117/775; Norseman Lot 1013; non-payment of rent; 2307/34; Townsite.

- Rossi, P. J.; 338/8826; Ongerup Lot 166; non-
- compliance with conditions; 3483/65; Townsite.

RESERVES ACT, 1967.

IT is notified for general information that pursuant Act No. 66 of 1967 assented to 5th December, 1967, the undermentioned reserves have been dealt with in the manner shown.

Cancellation of Reserves.

- Class A Reserve No. 3355 (Serpentine)-Public Recreation.
- Class A Reserve No. 8615 (Serpentine A.A. Lot 84)—Park Lands.
- Class A Reserve No. 8650 (Serpentine)-Park Lands.
- Class A Reserve No. 8651 (Serpentine)-Park Lands.
- Class A Reserve No. 20357 (Cockburn Sound Locations 515, 516, 517 and 520)-Park, Recreation and Conservation of Flora and Fauna.
- Class A Reserve No. 21904 (Cockburn Sound Location 627)-Park, Recreation and Conservation of Flora and Fauna.
- Class A Reserve No. 23894 (Cockburn Sound Location 1727)—Park, Recreation and Conservation of Flora and Fauna.

Declaration and Classification of Reserve.

Reserve No. 28862 at Serpentine (Serpentine Agri-cultural Area Lot 84 and Cockburn Sound Locations 515, 516, 517, 520, 627, 1727, 2117, 2118 and 2119) is set apart as a reserve for the purpose of "National Park" and classified as of Class A; being a consolidation of the group of reserves cancelled by the operation of Clause

18 (1) of the said Act. Plan 341C/40 D3 and (Lands and Surveys Department file No. 4189/95 Vol. 2.)

Alteration of Classification and Change of Purpose of Reserve.

Class A Reserve No. 2077 (Mosman Park Suburban Lots 69, 70, and 71) at Mosman Park is re-classified as of Class C and its purpose changed from "Recreation" to "Housing".

Alteration of Classification of Reserve.

Class A Reserve No. 8519 (Broome Lots 135, 138, 139, 140, 142 and 472—Recreation) is re-classified as of Class C.

Amendment of Reserves.

The undermentioned reserves have been amended as described:-

- Class A Reserve No. 6862 (Protection of Boronia) near Albany to exclude that por-tion surveyed as part of Albany Lot 1180 on Lands and Surveys Original Plan No. 10269, its area being reduced to 112a. 1r. 33p., accordingly.
- (2) Reserve No. 22698 (Residence and Business Areas and Public Utility) at Emu Point to include Albany Lot 1180; and of its area being increased to 1,132a. 2r. 26p., accordingly.
- (3) Class A Reserve No. 24364 (Wellington Location 4719—Water Supply) to exclude the portion containing seventeen and nine tenths perches and situate between Lots 95 and 96 on Land Titles Office Plan No. 6522; and of its area being reduced to 1a. 1r. 28.7p., accordingly.
- (4) Class A Reserve No. 22674 (Sussex Location 3860—Camping and Recreation at Locke Estate) to exclude an area of one rood twenty seven and three tenths perches as surveyed and shown on Lands and Surveys Diagram No. 71990; and of its area being reduced to 131a. 2r. 12p., accordingly.
- (5) Class A Reserve No. 11379 (Public Educa-tion Endowment) at Collie to exclude Col-lie Lot 973, its area being reduced to 11a. 2r. 37p., accordingly.
- (6) Class A Reserve No. 20195 (Park and Recreation—Geraldton Lot 1142) to exclude that portion surveyed as part of Geraldton Lot 2332 on Lands and Surveys Diagram No. 72336, its area being reduced to 61a. 3r. 12p., accordingly.
- (7) Reserve No. 27530 (Geraldton Lot 2332-Caravan Park) to comprise the area of 9a. 1r. 17p. as surveyed on Lands and Sur-veys Diagram No. 72336.
- (8) Class A Reserve No. 1759 (Hay District-Water) at Nuniup Lake to exclude an area of 39a. 1r. 9p. as surveyed and shown on Lands and Surveys Diagram No. 72365; and of its area being reduced to about 243 acres, accordingly.
- (9) Class A Reserve No. 15962 (Quairading Lots 132 and 180—Park Lands and Recrea-tion) to exclude the area surveyed as Quairading Lot 298, its area being reduced to 2a. 0r. 6p., accordingly.
- (10) Class A Reserve No. 12071 (Educational Endowment at Roebourne) to exclude Roe-bourne Lots 278 to 289 inclusive, its area being reduced to 16a. 3r. 28p., accordingly.
- (11) Class A Reserve No. 9868 (Protection and Preservation of Caves and Flora, and for Health and Pleasure Resort at Yanchep) to exclude Swan Location 8240, its area being reduced to 6254a. 1r. 31p., accordingly.
- (12) Class A Reserve No. 11290 (Camping Ground and Resting Place for Travellers and Conservation of Indigenous Timber and Flora near Rocky Gully) to exclude those portions surveyed and shown as Hay Location 2285 and road access on Lands and Surveys Diagram No. 72375, its area being reduced to 167a. 2r. 7p., accordingly.

- (13) Class A Reserve No. 3412 (Resting Place for Travellers and Stock at Powlalup) to exclude an area of about 8 acres, its area being reduced to about 60 acres, accordingly.
- (14) Class A Reserve No. 25446 (Conservation of Flora and Fauna at Powlalup) to ex-clude an area of about 55 acres, its area being reduced to about 37 acres, accordingly.
- (15) Class A Reserve No. 22240 (Perth Lot S36 —Public Buildings) to exclude the area of 2 roods twenty-five and four-tenths perches to be surveyed as Perth Lot 842, its area being reduced to 4a. 0r. 6.6p., coordinate. accordingly.
- (16) Class A Reserve No. 12083 (Public Education Endowment-Kalamunda) to exclude part of Kalamunda Lot 111 as surveyed and shown on Lands and Surveys Diagram No. 72379, its area being reduced to 372a. 1r. 10p., accordingly.
- (17) Class A Reserve No. 1203 (Cottesloe Lot 14—Recreation) to exclude the area of 5 perches surveyed as Cottesloe Lot 341, its area being reduced to 4a. 2r. 14.1p., accordingly.

C. R. GIBSON, Under Secretary for Lands.

RESERVE.

Department of Lands and Surveys, Perth, 29th March, 1968.

HIS Excellency the Governor in Executive Council has been pleased to set apart as Reserves the land described in the Schedule below for the purpose therein set forth, subject to the condition that at the expiration of a period of ten years from the date of Gazettal, the Reserve will be cancelled and the subject land will be reserved for the pur-pose of a "Park".

Corres. 104/66.

SWAN.—No. 29036 (Quarry (Clay)), Location No. 8293, formerly portion of Swan Location 14 and being lot 4 on Diagram 33901 (15 acres 3 roods 7 perches). (Plan 1 B/20 S.W.)

C. R. GIBSON, Under Secretary for Lands.

RESERVES.

Department of Lands and Surveys, Perth, 29th March, 1968.

HIS Excellency the Governor in Executive Council has been pleased to set apart as Reserves the land described in the Schedule below for the purpose therein set forth.

Corres. 2404/67.

AVON.—No. 29039 (Water), Location No. 19127 (200 acres). (Plan 5/80 C.1.)

Corres. 32/15.

BILBARIN.—No. 29067 (Use and Requirements of the Government Employees' Housing Authority), Lot No. 56 (1 rood 0.1 perches). (Diagram 72507, Plan Bilbarin Townsite.)

Corres. 2854/66.

BULLARING.—No. 29042 (Water Supply), Lot No. 71 (1 rood 24.6 perches). (Diagram 72019, Plan Bullaring Townsite.)

Corres. 5039/65.

CANNING.—No. 29048 (Drainage), Location Nos. 2136 and 2137, formerly portion of Canning Loca-tion 21 and being portions coloured blue and marked Drain Reserve on Plan 8728 (3 roods 35.4 perches). (Plan 1 D/20 S.E.)

Corres. 771/67.

CANNING.—No. 29049 (Drainage), Location No. 2115, formerly portion of Cockburn Sound Location 552 and being Lot 1, subject of Diagram 34249 (31.9 perches). (Plan F.90-4.)

Corres. 771/67.

COCKBURN SOUND.—No. 29050 (Drainage), Location No. 2116, formerly portion of Cockburn Sound Location 552 and being Lot 2, subject of Diagram 34250 (31.7 perches). (Plan F.90-4.)

Corres. 3591/67.

CRANBROOK.—No. 28872 (Use and Require-ments of the Shire of Cranbrook), Lot Nos. 233 and 234 (1 rood 32.9 perches). (Diagram 72321, Plan Cranbrook Townsite.)

Corres. 1308/67.

EXMOUTH.-No. 29064 (Community Youth Centre), Lot No. 312 (1 rood 20.9 perches). (Plan Exmouth Townsite.)

Corres. 636/68.

EXMOUTH.-No. 29065 (Drainage), Lot No. 713 (3 roods 25.4 perches). (Diagram 72378, Plan Exmouth.)

Corres. 3585/65.

FITZROY.—No. 29060 (Cemetery), Location No. 50 (10 acres). (Diagram 72399, Plan 129/300.)

Corres. 1142/61.

GERALDTON.—No. 29029 (Technical School Site), Lot No. 2346 (10 acres). (Original Plan 10568, Plan Geraldton, Sheet 1.)

Corres. 1829/67.

KALGOORLIE.—No. 29031 (Homes for the Frail Aged), Lot No. 3453 (about 4 acres 0 roods 4 perches). (Plan Kalgoorlie-Boulder, Sheet 1.)

Corres. 3500/66.

KELMSCOTT .-- No. 29052 (Public Recreation), Lot No. 207, formerly portion of Kelmscott Sub-Lot 51 and being Lot 25 on Diagram 33883 (1 acre 0 roods 19.9 perches). (Plan K130-4.)

Corres. 3501/66.

KELMSCOTT.—No. 29054 (Public Recreation), Lot No. 206, portion of Kelmscott Sub-Lot 52 and being lot 18 on Diagram 33883 (3 roods 22.4 perches). (Plan K129-4.)

Corres. 266/66.

NELSON.—No. 29058 (Schoolsite), Location No. 12943 (5 acres 0 roods 14 perches). (Diagram 72334, Plan 443 D/40 B4.)

Corres. 2742/67.

PLANTAGENET.—No. 28915 (Water Supply), Location No. 7089, formerly portion of Plantagenet Location 24 and being Lot 3, the subject of Dia-gram 34253 (1 acre). (Plan 457B/40.)

Corres. 774/67.

PORT HEDLAND.—No. 29044 (Caravan Park), Lot No. 1382 (7 acres 2 roods 30 perches). (Plan Port Hedland, Sheet 3.)

Corres. 3547/65. PORT HEDLAND.—No. 29069 (Public Recrea-tion), Lot No. 1483 (about 5 acres). (Plan Port Hedland, Sheet 2.)

Corres. 501/68.

PORT HEDLAND.—No. 29074 (Use and Require-ments of the Shire of Port Hedland), Lot No's 469, 555, 562, 1411, 1412, 1413, 1415, 1416, 1421, 1422, 1423, 1430, 1431, 1432, 1433, 1434, 1435, 1436, 1437, 1440, 1441, and 1442 (12 acres 2 roods 6 perches). (Original Plan 10784, Plan Port Hedland, Sheet 1.)

Corres. 6329/07, V.3.

PORT HEDLAND.-No. 29082 (Harbour and Port and purpose ancillary to or in connection therewith), being all that portion of land as delineated Machine and shown bordered in red on Lands and Surveys Miscellaneous Plan 417, excluding Reserve Nos. 17006, 24636, 25109 and 27758 (about 129 acres). (Plan Port Hedland, Sheet 1.)

Corres. 772/66.

SWAN.—No. 28995 (Public Recreation), Location No. 8274, formerly portion of Swan Location 1214 and being Lot 42 on Diagram 32588 (2 roods 13.7 perches). (Plan 1 A/40.)

Corres. 104/66.

SWAN.—No. 29037 (Public Recreation), Location No. 8294, portion of Swan Locations 14 and 14A and being lot 3 on Diagram 33901 (12 acres 1 rood 28 perches) (Plan 1 P/20 SW) 28 perches). (Plan 1 B/20 S.W.)

Corres. 1692/67.

SWAN.--No. 29046 (Drainage), Location No. 8280, formerly portion of Perthshire Location Au and being lot 344 on Plan 8907 (32.6 perches). (Plan P 123-4.)

Corres. 658/67.

SWAN.--No. 29047 (Drainage), Location No. 8288, formerly portion of Swan Location 30 and being portion coloured blue and marked Drain Reserve on Diagram 34174 (11 acres 0 roods 5 perches). (Plan 1 D/20 N.E.)

Corres. 1693/66.

SWAN.—No. 29051 (Public Recreation), Location No. 8029, formerly portion of Swan Location 2039 and being Lot 18 on Diagram 29684 (1 rood 20.3 perches). (Plan Maylands 104.)

Corres. 3893/66.

SWAN.—No. 29053 (Public Recreation), Location No. 8291, formerly portion of Perthshire Location At and being Lot 107 on Plan 8831 (1 rood 36 perches). (Plan P138-4.)

Corres. 3953/67.

TUNNEY.-No. 29056 (National Park), Lot No. 32 (134 acres 2 roods 10 perches). (Plan Tunney Townsite.)

Corres. 3954/67.

TUNNEY.—Class "A" Reserve No. 29057 (Camp-ing, Caravan Park and Water), Lot No. 33 (165 acres 1 rood 9 perches). (Plan Tunney Townsite.)

C. R. GIBSON. Under Secretary for Lands.

AMENDMENT OF RESERVES.

Department of Lands and Surveys,

Perth, 29th March, 1968.

HIS Excellency the Governor in Executive Council has been pleased to approve, under section 37 of the Land Act, 1933-1967, as follows:-

Corres. 1892/88.—Of the amendment of the boundaries of Reserve No. 1326 (Fitzroy District) "Commonage" to exclude Fitzroy Location 54 as surveyed and shown on Lands and Surveys Diagram 72492 and of its area being reduced to about 7,806 acres, accordingly. (Plan Knowsley AA.)

Corres. 4388/97, V.4.—Of the amendment of the boundaries of Reserve No. 4091 (Kalgoorlie Lot 468) "Recreation" to exclude Kalgoorlie Lot 3453 and of its area being reduced to about 1 rood 4 perches, accordingly. (Plan Kalgoorlie-Boulder, Sheet 1.)

Corres. 32/15 .- Of the amendment of the boundaries of Reserve No. 15998 (Bilbarin Lot 46) "Schoolsite" to exclude Bilbarin Lot 56 as surveyed and shown on Lands and Surveys Diagram 72507 and of its area being reduced to 3 acres 3 roods 32 perches, accordingly. (Plan Bilbarin Townsite.)

Corres. 3249/65.—Of the amendment of the boundaries of Reserve No. 20927 (Dampier Location 29) "For the Use of Aboriginals" to include Dampier Location 76 and of its area being increased to about 35,717 acres 1 rood 0 perches accordingly. (Plan Pender 4 Mile.)

Corres. 8673/07.-Of the amendment of the boundaries of Reserve No. 23010 (Geraldton Lot 1254) "Hospital", to include Geraldton Lot 2345 as sur-veyed and shown on Lands and Surveys Original Plan 10568 and of its area being increased to 39 acres 0 roods 19 perches accordingly. (Plan Geraldton, Sheet 1.)

Corres. 6810/49, V.2.—Of the amendment of the boundaries of Reserve No. 23226 "Stock Route (Fitzroy Crossing to Nobby's Well)" to exclude Fitzroy Location 50 as surveyed and shown on Lands and Surveys Diagram 72399 and of its area being reduced to about 112,198 acres accordingly. (Plan 129/300.)

Corres. 4005/55.—Of the amendment of the boundaries of Reserve No. 24520 (Bullaring Lot 70) "Golf Links" to exclude Bullaring Lot 71 as sur-veyed and shown on Lands and Surveys Depart-ment Diagram 72019 and of its area being reduced to about 209 acres accordingly. (Plan Bullaring to about 209 acres accordingly. Townsite.)

Corres. 3163/61.—Of the amendment of the boundaries of Reserve No. 26268 (Forrest Location 30) "Recreation" to exclude Port Hedland Lot 1382 and of its area being reduced to about 212 acres accordingly. (Plan Port Hedland, Sheet 3.)

Corres. 2950/62.—Of the amendment of the boundaries of Reserve No. 27094 (King Location 247) "Use and Requirements of the Government" to exclude King Location 294 as surveyed and shown on Lands and Surveys Diagram 72162 and of its area being reduced to 7 acres 0 roods 16 perches accordingly. (Plan Kununurra Regional South.)

> C. R. GIBSON, Under Secretary for Lands.

CHANGE OF PURPOSE OF RESERVES.

Department of Lands and Surveys, Perth, 29th March, 1968.

HIS Excellency the Governor in Executive Council has been pleased to approve, under section 37 of the Land Act, 1933-1967, as follows:----

Corres. 1708/01, V.2.—Of the purpose of Re-serve No. 7735 (Fremantle Lots 1432 and 1469) being changed from "Schoolsite" to "Hospital Purposes". (Plan Beaconsfield 187.)

Corres. 2257/32.—Of the purpose of Reserve No. 20951 (Mundaring Lot 61) being changed from "Pound Site" to "Kindergarten". (Plan Mundaring Townsite.)

> C. R. GIBSON, Under Secretary for Lands.

REVOCATION OF RESERVES.

Department of Lands and Surveys, Perth, 29th March, 1968.

IT is hereby notified for general information that His Excellency the Governor in Executive Council has been pleased, as follows:-

Corres. 2980/04 .--- To revoke the Order in Council issued under Executive Council Minute No. 805 dated 11th March, 1914, whereby Reserve No. 15232 (Port Hedland Lots 221 and 316) was vested in the Shire of Port Hedland in trust for the purpose of "Recreation" and to approve of the cancellation of the relevant vesting order, accordingly.

Corres. 6329/07, V.3 .- To revoke the Order in Council issued under Executive Council Minute No. 865 dated 15th May, 1957, whereby Reserve No. 24711 (Port Hedland Lot 335) was vested in the Minister for Works in trust for the purpose of a "Public Works" and to approve of the cancellation of the relevant vesting order, accordingly.

Corres. 1265/63.-To revoke the Order in Council issued under Executive Council Minute No. 3043 dated 10th October, 1963, whereby Reserve No. 26990 (Port Hedland Lot 576) was vested in the Shire of Port Hedland in trust for the purpose of a "Pensioners' Home Site" and to approve of the cancellation of the relevant vesting order, accordingly.

Corres. 3284/63.—To revoke the Order in Council issued under Executive Council Minute No. 1925 dated 2nd September, 1964, whereby Reserve No. 27274 (Port Hedland Lot 553) was vested in the Shire of Port Hedland in trust for the purpose of "Kindergarten Site" and to approve of the cancellation of the relevant vesting order, accordingly.

Corres. 3285/63.—To revoke the Order, accordingly. Corres. 3285/63.—To revoke the Order in Council issued under Executive Council Minute No. 1927 dated 2nd September, 1964, whereby Reserve No. 27275 (Port Hedland Lot 554) was vested in the Shire of Port Hedland in trust for the purpose of an "Infant Health Clinic Site" and to approve of the cancellation of the relevant vesting order, accordingly accordingly.

Corres. 1210/62.—To revoke the Order in Council issued under Executive Council Minute No. 1930 dated 2nd September, 1964, whereby Reserve No. 27276 (Port Hedland Lot 575) was vested in the Shire of Port Hedland in trust for the purpose of a "Truck Parking Area" and to approve of the cancellation of the relevant vesting order, accordingly.

Corres. 1433/64.—To revoke the Order in Council issued under Executive Council Minute No. 2374 dated 11th November, 1964, whereby Reserve No. 27324 (Port Hedland Lot 464) was vested in the Shire of Port Hedland in trust for "Training Purposes (Volunteer Fire Brigade)" and to approve of the cancellation of the relevant vesting order, accordingly.

> C. R. GIBSON, Under Secretary for Lands.

CANCELLATION OF RESERVES.

Department of Lands and Surveys, Perth, 29th March, 1968.

HIS Excellency the Governor in Executive Council has been pleased to approve, under section 37 of the Land Act, 1933-1967, as follows:—

Corres. 8673/07.—Of the cancellation of Reserve No. 5267 (Geraldton Lot 808) "Water Supply." (Plan Geraldton, Sheet 1.)

Corres. 1526/11.—Of the cancellation of Reserve No. 13305 (Nelson Location 6542) "Townsite— (Shannon River)". (Plan 443 D/40 B4.)

Corres. 2786/63.—Of the cancellation of Reserve No. 13746 (Geraldton Lots 880 and 881) "Excepted from Sale." (Plan Geraldton, Sheet 1.)

Corres. 2980/04.—Of the cancellation of Reserve No. 15232 (Port Hedland Lots 221 and 316) "Recreation." (Plan Port Hedland, Sheet 1.)

Corres. 3683/09.—Of the cancellation of Reserve No. 18824 (Torbay Lot 213) "Excepted from Sale." (Plan Torbay Townsite.)

Corres. 1771/30.—Of the cancellation of Reserve No. 20466 (Carnamah) "Police Purposes." (Plan Carnamah Townsite.)

Corres. 345/53.—Of the cancellation of Reserve No. 23790 (Port Hedland Lots 469, 470, 471) "Government Purposes (Departmental Housing)". (Plan Port Hedland, Sheet 1.)

Corres. 6329/07, V.3.—Of the cancellation of Reserve No. 24711 (Port Hedland Lot 335) "Public Works." (Plan Port Hedland, Sheet 1.)

Corres. 2937/61.—Of the cancellation of Reserve No. 26192 (Port Hedland Lot 463) "Hallsite (Boy Scouts' Association)". (Plan Port Hedland, Sheet 1.)

Corres. 617/60.—Of the cancellation of Reserve No. 26446 (Marble Bar Lot 189) "Use and Requirements of the Department of Native Welfare." (Plan Marble Bar Townsite.)

Corres. 1265/63.—Of the cancellation of Reserve No. 26990 (Port Hedland Lot 576) "Pensioners' Home Site." (Plan Port Hedland, Sheet 1.)

Corres. 3284/63.—Of the cancellation of Reserve No. 27274 (Port Hedland Lot 553) "Kindergarten." (Plan Port Hedland, Sheet 1.)

Corres. 3285/63—Of the cancellation of Reserve No. 27275 (Port Hedland Lot 554) "Infant Health Clinic Site." (Plan Port Hedland, Sheet 1.)

Corres. 1210/62.—Of the cancellation of Reserve No. 27276 (Port Hedland Lot 575) "Truck Parking Area." (Plan Port Hedland, Sheet 1.)

Corres. 1433/64.—Of the cancellation of Reserve No. 27324 (Port Hedland Lot 464) "Training Purposes (Volunteer Fire Brigade)". (Plan Port Hedland, Sheet 1.)

Corres. 1790/64.—Of the cancellation of Reserve No. 27390 (Corrigin Lots 395 and 396) "Use and Requirements of the Totalisator Agency Board." (Plan Corrigin Townsite.)

Corres. 69/53.—Of the cancellation of Reserve No. 28671 (Northam Lot 349) "Use and Requirements of the Town of Northam." (Plan Northam, Sheet 5.) Corres. 607/66.—Of the cancellation of Reserve No. 28694 (Bunbury Lot 471) "Use and Requirements of the Town of Bunbury." (Plan Bunbury, Sheet 3.)

Corres. 606/66.—Of the cancellation of Reserve No. 28695 (Bunbury Lot 470) "Use and Requirements of the Town of Bunbury." (Plan Bunbury, Sheet 3.)

Corres. 2060/67.—Of the cancellation of Reserve No. 28777 (Bunbury Lots 453 and 454) "Use and Requirements of the Town of Bunbury." (Plan Bunbury, Sheet 4.)

Corres. 11722/00.--Of the cancellation of Reserve No. 28542 (Gingin Lot 143) "Use and Requirements of the Shire of Gingin." (Plan Gingin Townsite.)

Corres. 336/67.—Of the cancellation of Reserve No. 28631 (Port Hedland Lot 967) "Use and Requirements of the State Electricity Commission." (Plan Port Hedland, Sheet 2.)

Corres. 1907/67.—Of the cancellation of Reserve No. 28780 (Kalannie Lot 52) "Use of Requirements of the Shire of Dalwallinu." (Plan Kalannie.)

Corres. 336/67.—Of the cancellation of Reserve No. 28783 (Port Hedland Lots 963, 964 and 966) "Use and Requirements of the State Electricity Commission." (Plan Port Hedland, Sheet 2.)

Corres. 3172/66.—Of the cancellation of Reserve No. 28828 (Wongan Hills Lots 273 and 275) "Use and Requirements of the Shire of Wongan-Ballidu." (Plan Wongan Hills Townsite.)

Corres. 3957/67.—Of the cancellation of Reserve No. 28895 (Guilderton Lots 101, 102, 103, 104, 105, 106, 107, 108, 109, 110, 111, 112, 113, 114, 122, 123, 124, 125, 126, 127, 128, 150, 151, 152, 153 and 154) "Use and Requirements of the Shire of Gingin." (Plan Guilderton Townsite.)

> C. R. GIBSON, Under Secretary for Lands.

LOT OPEN FOR SALE.

Department of Lands and Surveys, Perth, 29th March, 1968.

IT is hereby notified, for general information, that the undermentioned lot is now open for sale under the conditions specified, by public auction, as provided by the Land Act, 1933-1967, at the following upset price:—

Applications to be lodged at Perth.

Corres. No. 3683/09.

TORBAY:—Suburban Lot 213; \$150; Suburban conditions.

Plans showing the arrangement of the lots referred to are now obtainable at this office.

C. R. GIBSON,

Under Secretary for Lands.

NEW TOWNSITE-SEABIRD.

Department of Lands and Surveys, Perth, 29th March, 1968.

Corres. 1826/65.

HIS Excellency the Governor in Executive Council has been pleased to approve, under section 10 of the Land Act, 1933-1967, of the area described in the Schedule hereto being defined and set apart as "Town and Suburban Lands", and of such lands being hereafter known and distinguished as "Seabird" Townsite.

C. R. GIBSON, Under Secretary for Lands.

Schedule.

All that portion of land bounded by lines starting from a point on the high water mark of the Indian Ocean situate in prolongation westerly of the southern boundary of Swan Location 1741 and extending easterly to and along the southern boundary of that location to its southeastern corner; thence 359 degrees 59 minutes, 4 chains 4 and threetenths links; thence 74 degrees 1 minute, 2 chains 80 and three-tenths links to a point on an eastern boundary of Pastoral Lease 392/592; thence 179 degrees 59 minutes, 109 chains 78 and three-tenths links to a point on the northern boundary of Pastoral Lease 392/428; thence westerly along that boundary to the high water mark of the Indian Ocean aforesaid; thence generally northwesterly along that high water mark to the starting point, as delineated and bordered red on Lands and Surveys Original Plan 10139. (Public Plan Leschenault 40, Sheet 2.)

STATE HOUSING ACT, 1946-1964.

Cancellation of Dedication.

Department of Lands and Surveys, Perth, 29th March, 1968.

Corres. 847/44,V2.

IT is hereby notified that His Excellency the Governor in Executive Council has been pleased to cancel under the provisions of the State Housing Act, 1946-1964, the dedication of the lands described in the following schedule:—

Schedule.

Lot or Location No.; Corres. No. Canning Location 1565; 3807/56. Cockburn Sound Location 1854; 1563/56. Mosman Park Lot 258; 4898/99, V1. Canning Location 1369; 3415/56. Collie Lot 1939; 5863/52. Swan Location 6097; 3806/56. Canning Location 1513; 3415/56. Swan Location 6214; 4260/56. Swan Location 6232; 4260/56. Swan Location 6780; 2506/58. Swan Location 7182; 2506/58. Swan Location 7644; 1205/60. Swan Location 7644; 1205/60. Swan Location 7645; 4480/55. Swan Location 7291; 794/61. Canning Location 1335; 3875/55. Canning Location 1680; 745/56. Merredin Lot 696; 8900/12.

> C. R. GIBSON, Under Secretary for Lands.

STATE HOUSING ACT, 1945-1964. Cancellation of Dedications. Department of Lands and Surveys, Perth, 29th March, 1968.

HIS Excellency the Governor in Executive Council has been pleased to cancel, under the provisions of the State Housing Act, 1945-1964, as follows:----

Corres. 3967/67.—The dedication of Canning Location 1490 to the purposes of the said Act.

Corres. 479/68.—The dedication of Halls Creek Lot 111 to be the purposes of the said Act. (Plan Halls Creek Townsite.)

Corres. 473/68.—The dedication of Halls Creek Lot 112 to the purposes of the said Act. (Plan Halls Creek Townsite.)

> C. R. GIBSON, Under Secretary for Lands.

LOCAL GOVERNMENT ACT, 1960.

Closure of Roads.

WHEREAS the State Electricity Commission of Western Australia and The Trustees of the Public Education Endowment, being the owners of the land over or along which the undermentioned road extends have applied to the City of Fremantle to close the said road which is more particularly described hereunder, that is to say:—

City of Fremantle.

Corres. 2804/66.

F. 16. That portion of Fothergill Street, Beaconsfield, along the northern boundaries of Fremantle Lots 1228 and 1229; from the eastern alignment of Edmund Street to the western alignment of Amherst Street. (Plan Beaconsfield 187.) WHEREAS the City of Nedlands and Gordon Oswald Sherlock Law, being the occupier/owner of the land over or along which the undermentioned road extends has applied to the City of Nedlands to close the said road which is more particularly described hereunder, that is to say:—

City of Nedlands.

Corres. 3887/15, V.2.

N. 449. That portion of Dalkeith Road (plus truncation) along the northeastern boundary of Melville Suburban Lot 130 and the northeastern boundaries of lot 9 of Suburban Lot 116 (Land Titles Office Plan 5277); from the northern alignment of Gallop Road to the prolongation north-eastward of the northwestern boundary of said lot 9. (Plan P250-4.)

WHEREAS the Town of Northam, being the owner of the land over or along which the undermentioned road extends has applied to the Town of Northam to close the said road which is more particularly described hereunder, that is to say:—

Town of Northam.

Corres. 3691/66.

N. 455 (regazettal). That portion of Henry Street, Northam, along the northwestern boundary of Northam Suburban Lot N.74 and the northwestern boundaries of lots 21, 19 and 17 of Suburban Lot N.73, (Lands Titles Office Plan 279); from the southern alignment of Peel Terrace to the prolongation northwestward of the southwestern boundary of Lot 17. This notice supersedes the notice published in *Government Gazette* of the 1st March, 1968, page No. 586. (Plan Northam, Sheet 5.)

WHEREAS Nicholas Lach and Patricia Ruth Lach, being the owners of the land over or along which the undermentioned road extends have applied to the Shire of Albany to close the said road which is more particularly described hereunder, that is to say:—

Albany.

Corres. 1074/63.

A. 234. The surveyed road plus widening along part of the southern boundary of Plantagenet Location 394 and through location 367; from the prolongation northward of the eastern boundary of lot 1 of location 199 (Lands Titles Office Plan 109) to the western alignment of the surveyed road along the eastern boundary of location 367. (Plan Redmond 4, Sheet 235.)

WHEREAS Vincenzo Gentile, being the owner of the land over or along which the undermentioned road extends has applied to the Shire of Beverley to close the said road which is more particularly described hereunder, that is to say:—

Beverley.

Corres. 255/28. B. 737. The whole of Leeming Street, Beverley, along the northwestern boundaries of Beverley Sub lots 148 and 149; from the northeastern alignment of Brooking Street to the southwestern alignment of Richardson Street. (Plan Beverley Townsite.)

WHEREAS Kimberley Meats (1964) Pty. Ltd., being the owner of the land over or along which the undermentioned roads extend has applied to the Shire of Broome to close the said roads which are more particularly described hereunder, that is to say:—

Broome.

Corres. 831/39.

B. 689. (a) That portion of Forrest Street, Broome along the eastern boundaries of lots 364 and 365; from the southwestern alignment of Scott Street to the northwestern alignment of the road along the southeastern boundaries of lots 365 and 464.

N. 455

(b) The unsurveyed road along the southeastern boundaries of lots 464, 365, 366, 368 and Special Lease 3116/2588; from the prolongation southeastward of the northeastern boundary of lot 464 to the western alignment of Dora Street.

(Plan Broome, Sheet 1.)

WHEREAS John Clement Hill, being the owner of the land over or along which the undermentioned road extends has applied to the Shire of Cunderdin, to close the said road which is more particularly described hereunder, that is to say:—

Cunderdin.

Corres. 2605/64. C. 689. That portion of Road No. 12865 at the southern corner of Avon Location 10254 now surveyed and shown bordered blue on Lands and Surveys Diagram 72073. (Plan 3A/40 B.1.)

WHEREAS the Minister for Lands and Hunts Canning Company Pty. Ltd., being the owners of the land over or along which the undermentioned roads extend have applied to the Shire of Denmark to close the said roads which are more particularly described hereunder, that is to say:—

Denmark,

Corres. 3127/67.

D. 472. (a) The surveyed road along the western boundaries of former Plantagenet locations 5555, 5550 and 5547 and the northern boundaries of former location 5546; from the southwestern alignment of Road No. 5467 to the west corner of said location 5546.

(b) The surveyed road leaving the southwestern alignment of Road 5467 and extending to and along the eastern and southeastern boundaries of former Plantagenet Location 4101 the southeastern boundaries of former location 4103 the southern boundaries of former location 4102 and onward to the right bank of the Kent River.

(c) The surveyed roads, plus widenings, along part of the northwestern side of the northeastern end and part of the southeastern side of the former Kent River Railway Station Yard, from the eastern alignment of the surveyed road along the western boundary of Plantagenet location 2319 to the prolongation northwestward of the northeastern boundary of location 7036—Original Plan 10587.

(d) The surveyed road and that portion of Road No. 5468 along part of the southeastern boundary of Plantagenet location 2319 to and through location 2176 along the western and southern boundaries of former location 4100 the southern boundaries of former location 4101 and onward; from the road described in paragraph (c) above at the northern end of the former Kent River Railway Station Yard to the northeastern alignment of said Road No. 5468 along the northeastern boundary of location 5569.

(e) The whole of Road No. 11639; from the road described in paragraph (c) above to the southern boundary of former Plantagenet location 1894.

(Plans 452 D/40 B.C. 4; 456A/40 B.C. 1.)

WHEREAS D. S. Hunt Pty. Ltd., Hunts Canning Co. Pty. Ltd., Daniel William Hunt and Rodney Laurence Hunt, being the owners of the land over or along which the undermentioned roads extend have applied to the Shire of Denmark to close the said roads which are more particularly described hereunder, that is to say:—

Denmark.

Corres. 891/67.

D. 473. (a) The surveyed road along the eastern boundary of Plantagenet Location 4264 and to and along the eastern boundary of Location 4265, and the eastern boundaries of Location 7060; from the north-eastern corner of Location 4264 to the northern alignment of the road at the southernmost corner of Location 7060. (b) The surveyed road commencing at the northeastern corner of Location 4265, extending westward along the northern boundary of Location 4265 and through vacant Crown Land to the eastern alignment of Road No. 8676.

(Plan 452 D/40 B4.)

WHEREAS Maxwell Archie Irvine, being the owner of the land over or along which the undermentioned roads extend has applied to the Shire of Dowerin to close the said roads which are more particularly described hereunder, that is to say:—

Dowerin.

Corres. 1485/66.

D. 464. (a) The surveyed road along the northwestern boundary of Dowerin Agricultural Area Lot 114, the northern boundary of lot 109, the northern and part of the northwestern boundary of Lot 9 and through the Goomalling-Dowerin Railway Reserve; from the Northern corner of Lot 114 to the southeastern side of Road No. 9820 along the northwestern side of the said Railway Reserve.

(b) That portion of Road No. 9821 comprising an area of 3 roods 20 perches, adjoining the northwestern side of the road described in paragraph (a) above as surveyed and shown on Original Plan No. 9714.

(Plan 33D/40 A3.)

WHEREAS the Minister for Lands, being the owner of the land over or along which the undermentioned road extends has applied to the Shire of Esperance to close the said road which is more particularly described hereunder, that is to say:—

Esperance.

Corres. 695/62.

E. 88. The unsurveyed road commencing at a point on the western alignment of Road No. 3784 opposite the southwest corner of Esperance Location 1043 and extending westward to the eastern alignment of the surveyed road along the eastern side of the Coolgardie-Esperance Railway Reserve. (Plan Shark Lake Townsite; 423/80.)

WHEREAS the Minister for Lands, being the owner of the land over or along which the undermentioned roads extend has applied to the Shire of Exmouth to close the said roads which are more particularly described hereunder, that is to say:--

Exmouth.

Corres. 2680/67.

E. 87. (a) The whole of Payne Street, Exmouth (plus widenings); from a northeastern alignment of Maidstone Crescent to a southeastern alignment of that street as shown on Original Plan 9501.

(b) The surveyed way (plus widening) along the southwestern boundary of Exmouth Lot 143; from the westernmost corner of lot 143 to a northwestern alignment of Payne Street as shown on Original Plan 9501.

(c) All that portion of road abutting the northern boundary of lot 312 and the portion of Maidstone Crescent surveyed and shown on Original Plan 9501 as is now comprised in the land the subject of Original Plan 10127.

(d) That portion of Ningaloo and Falls Street surveyed on Original Plan 9502 as is now comprised in the land the subject of Lands and Surveys Diagram 71046.

(Plan Exmouth Townsite.)

WHEREAS the Minister for Lands, being the owner of the land over or along which the undermentioned road extends has applied to the Shire of Exmouth to close the said road which is more particularly described hereunder, that is to say:—

Exmouth.

Corres. 4233/67.

E. 89. All that portion of Maidstone Crescent, Exmouth, bounded by lines commencing at the northeast corner of lot 383 (Original Plan 10127) and extending eastward to a point situate in prolongation southeastward of the northeastern boundary of lot 375; thence southeastward along that prolongation to a point situate in prolongation eastward of the south boundary of said lot 383; thence westward and northward along that prolongation and the eastern boundary of the latter lot to the starting point. (Plan Exmouth Townsite.)

WHEREAS Edward Robert Phillips and Frank Edward Green, being the owners of the land over or along which the undermentioned road extends have applied to the Shire of Greenough to close the said road which is more particularly described hereunder, that is to say:—

Greenough.

Corres. 1505/61.

G. 502. That portion of Road No. 172 along the northern boundaries of Narra Tarra Estate Lots 9 and 37 as is now comprised in the land the subject of Lands and Surveys Diagram 71404. (Plan 157D/40 C.3-4.)

WHEREAS the Minister for Lands, being the owner of the land over or along which the undermentioned road has applied to the Shire of Harvey to close the said road which is more particularly described hereunder, that is to say:—

Harvey.

Corres. 1638/67. H. 64. The whole of Road No. 13243; from the southern boundary of Korijekup Estate Lot 259 to the eastern alignment of South Western Highway. (Plan 383 D/40 C.4.)

WHEREAS the Minister for Lands, being the owner of the land over or along which the undermentioned roads extend has applied to the Shires of Kulin and Lake Grace to close the said roads which are more particularly described hereunder, that is to say:—

Kulin and Lake Grace.

Corres. 197/62.

K. 599. (a) The surveyed road through former Roe Location 1215; from the northern boundary of the said location to the northern alignment of the surveyed road along its southern boundary.

(b) The unsurveyed road extending from the easternmost southeast corner of location 1197 along its southeastern boundary and onward to the northeastern alignment of the surveyed road along the southwestern boundary of location 2797 on Original Plan 10458.

(c) The protected road through locations 2799 and 2800 (Original Plans 10458 and 10456); from the western boundary of location 2799 to the No. 1 Rabbit Proof Fence.

(d) The protected road through location 2797 (Original Plan 10458); from the road described in paragraph (b) above to the No. 1 Rabbit Proof Fence.

(Plan 374/80 A.B. 2, 3 and 4.)

WHEREAS Western Aluminium No Liability, being the owner of the land over or along which the undermentioned road extends has applied to the Shire of Kwinana to close the said road which is more particularly described hereunder, that is to say:—

Kwinana.

Corres. 201/67.

K. 601. The whole of Road No. 12330. (Plan F201-4.)

[29 March, 1968.

WHEREAS the Minister for Lands, being the owner of the land over or along which the undermentioned road extends has applied to the Shire of Kwinana to close the said road which is more particularly described hereunder, that is to say:— Kwinana.

Corres. 1828/66.

K. 602. That portion of Bickley Street, along the southern boundaries of lots 130 to 134 (inclusive) of Cockburn Sound Location 508 (Lands Titles Office Plan 3638); from the western terminus of that portion of the said street closed by notice published in the Government Gazette dated 24th January, 1958, to the eastern alignment of Morley Street. (Plan F217-4.)

WHEREAS John William Littlefair and Joseph James Littlefair, being the owners of the land over or along which the undermentioned road extends have applied to the Shire of Manjimup to close the said road which is more particularly described hereunder, that is to say:—

Manjimup.

Corres. 204/67.

M. 705. The surveyed road along the eastern boundaries of Nelson Locations 10902, 11045 and 9159; from the northwestern corner of location 10902 to the southeastern corner of location 9159. (Plan 442 B/40 E2.)

WHEREAS the Minister for Lands, being the owner of the land over or along which the undermentioned roads extend has applied to the Shire of Manjimup to close the said roads which are more particularly described hereunder, that is to say:—

Manjimup.

Corres. 3037/65.

M. 708. (a) All that portion of Railway Parade, Jardee, situated northward of the southern alignment of former Carter Street, shown on Lands and Surveys diagram 40893 and 69656 as is now comprised in Lot 23 on diagram 71986.

(b) That portion of Bloxsome Street, Jardee, extending from the road described in paragraph (a) above, eastward to the prolongation southward of the western boundary of Lot 20 on Original Plan 9368.

(Plan Jardee Townsite.)

WHEREAS Allan John Septimus McKay, Olive Ida McKay and Watson Alexander Wilson, being the owners of the land over or along which the undermentioned road extends have applied to the Shire of Northampton to close the said road which is more particularly described hereunder, that is to say:—

Northampton.

Corres. 70/64.

N. 442 (regazettal of part). The surveyed road along the southern boundaries of Victoria Locations 4706, 8335, 4705 and 4704; from the southwestern corner of location 4706 to the southeastern corner of location 4704. Part (a) of the notice published in the Government Gazette of the 1st March, 1968, page 586, is hereby superseded. (Plan 160/80 C.1.)

WHEREAS Owen Phillips Spencer, Colin Russell Spencer, Minnipa Pty. Ltd., Ernest Frederick Barwick and Henry Joseph Watters, being the owners of the land over or along which the undermentioned road extends have applied to the Shire of Perenjori to close the said road which is more particularly described hereunder, that is to say:—

Perenjori. Corres. 4108/66.

P. 568. The surveyed road extending along the eastern boundary of Victoria Location 8539, part of the northern and the eastern boundaries of location 8500; from the northeastern corner of location 8539 to the southeastern corner of location 8500. (Plans 95/80 E.1., 122/80 E.4.) WHEREAS the Minister for Lands, being the owner of the land over or along which the undermentioned road extends has applied to the Shire

Perenjori.

Corres. 3568/21.

P. 574. The surveyed road along part of the northwestern boundary of Victoria Location 6280 and its extension northward as is now comprised in Location 10788 the subject of Lands and Surveys Diagram 72096. (Plan 96/80 A1, 121/80 A4.)

WHEREAS Ernest Frederick Barwick, being the owner of the land over or along which the under-mentioned road extends has applied to the Shire of Perenjori to close the said road which is more particularly described hereunder, that is to say:----

Perenjori.

Corres. 1111/12.

P. 575. That portion of Road No. 4617 bounded by lines commencing at a point on the eastern boundary of Victoria Location 4745, situate 91 chains 3 links southward of its northeastern corner and extending 201 degrees, 47 minutes, 16 chains 15.4 links; thence 158 degrees, 11 minutes, 16 chains 15.4 links and thence northward to the starting point. (Lands and Surveys Diagram starting point. (Lands G.570). (Plan 122/80 F.3.)

WHEREAS Drusilla Florence Owen-Daintrey, Hazel Thompson, John Thompson and Alan Thompson, being the owners of the land over or along which the undermentioned road extends have applied to the Shire of Perenjori to close the said road which is more particularly described hereunder, that is to say:-

Pereniori.

Corres. 540/62.

P. 577. The surveyed road along the southern boundaries of Victoria Location 7112 and the southeastern boundary of location 6119; from the northeastern alignment of the surveyed road along the southwestern boundary of location 7112 to the western alignment of Road No. 7830 at the south-east corner of location 6119. (Plan 96/80 AB.2.)

WHEREAS William Anthony Smith and John Cecil Spencer, being the owners of the land over or along which the undermentioned road extends have applied to the Shire of Perenjori to close the said road which is more particularly described hereunder, that is to say:

Perenjori.

Corres. 258/16. P. 578. The surveyed road along the eastern

boundary of Victoria Location 5955; from the northeastern corner of the said location to its southeastern corner. (Plan 96/80 A.1.)

WHEREAS Alan Featherby, Robert Lionel McIlrick, Ross Alexander Patterson, Robert Charles Dunster and Arthur Keith Pearse, being the owners of the land over or along which the undermentioned road extends have applied to the Shire of Roebourne to close the said road which is more particularly described hereunder, that is to say:—

Roebourne.

Corres. 2110/65. R. 58. That portion of the surveyed road shown coloured dark brown on Original Plan 8934, as is now comprised in the land the subject of Lands and Surveys Diagram 69827. (Plan Point Samson Townsite.)

WHEREAS the Minister for Lands, being the owner of the land over or along which the undermentioned roads extend has applied to the Shire of West Kimberley to close the said roads which are more particularly described hereunder, that is to say:---

West Kimberley.

Corres. 3331/21.

W. 877. Those portions of Rowan and Stanley Streets, Derby, as are now comprised in Lot 658 surveyed and shown on Diagram 72495. (Plan Derby Townsite.)

Lancelot Barrett-Leonard and WHEREAS stLeonards Holdings Pty Ltd, being the owners of the land over or along which the undermentioned road extends have applied to the Shire of Wongan Hills to close the said road which is more particularly described hereunder, that is to say:---

Wongan Hills.

Corres. 176/25.

W. 874. The surveyed road along part of the western boundary of Melbourne Location 3094 and the northern boundary of location 3277; from the southern alignment of Road No. 7507 to the north-western corner of location 3277. (Plan 57/80 C2.)

And whereas the Council has assented to the said application; and whereas the Governor in Executive Council has approved this request; it is hereby notified that the said roads are hereby closed.

> C. R. GIBSON, Under Secretary for Lands.

LOCAL GOVERNMENT ACT, 1960.

Department of Lands and Surveys, Perth, 29th March, 1968.

IT is hereby declared that, pursuant to the resolution of the Town of Bunbury, passed at a meeting of the Council held on or about 7th March, 1967, the undermentioned lands have been set apart, taken, or resumed under section 17 of the Public Works Act, 1902, for the purpose of a new road, that is to say:-

Town of Bunbury.

3491/66 (R.2013).

Road No. 48 (Spencer Street—widening of part). Those portions of Leschenault Location 26 as shown coloured green on Land Titles Office Diagram 20224 and as delineated and coloured dark brown on Lands and Surveys Diagram 72086.

1.9 perch being resumed from Leschenault Location 26.

(Notice of intention to resume gazetted 15th December, 1967.)

(Public Plan Bunbury Townsite, Sheet 1.)

IT is hereby declared that, pursuant to the resolu-tion of the Shire of Armadale-Kelmscott, passed at a meeting of the Council held on or about 9th September, 1966, the undermentioned lands have been set apart, taken, or resumed under section 17 of the Public Works Act, 1902, for the purpose of a new road, that is to say:—

Armadale-Kelmscott.

4754/04 (R.2091).

Road No. 13593 (Chevin Road). A strip of land ne chain wide, leaving the western alignment of Road No. 6628 at the southeastern corner of Can-ning Location 617 and extending, as surveyed and shown coloured brown on Land Titles Office Diagram 9478, generally westward through the said location and through Lot 44 of Location 32 (Plan 2533) to the eastern alignment of Road No. 1319 at the northwestern corner of the said lot. 1 acre and 20.6 perches and 1 acre 3 roods 39.8 perches being resumed from Canning Locations 32 and 617, respectively.

(Notice of intention to resume gazetted 19th January, 1968.)

(Public Plan 341B/40 D.1.)

[29 March, 1968.

IT is hereby declared that, pursuant to the resolution of the Shire of Capel, passed at a meeting of the Council held on or about 13th January, 1967, the undermentioned lands have been set apart, taken, or resumed under section 17 of the Public Works Act, 1902, for the purpose of a new road, that is to say:—

Capel.

L. & S. 1726/67 (MR534), M.R.D. 1429/66.

Road No. 60 (wideing of parts). Those portions of Wellington Locations 708 and 2630 as delineated and coloured dark brown on Lands and Surveys Diagram 72584. 1 rood 36.8 perches and 1 rood 21.9 perches being resumed from Wellington Locations 708 and 2630, respectively.

(Notice of intention to resume gazetted 5th May, 1967.)

(Public Plans 411D/40A4 and 413B/40D1.)

IT is hereby declared that, pursuant to the resolution of the Shire of Carnarvon, passed at a meeting of the Council held on or about 15th February, 1967, the undermentioned lands have been set apart, taken, or resumed under section 17 of the Public Works Act, 1902, for the purpose of a new road, that is to say:—

Carnarvon.

10536/10 (R.2039.)

Road No. 13596. A strip of land one chain wide, unsurveyed, its centre line starting from a point situate 50 links westerly of the north-eastern corner of Gascoyne Location 255 ("A" Class Reserve 25933) and extending, through Pastoral Lease 3114/ 560, 0 degrees about 7 chains; thence 41 degrees about 4 chains; thence 18 degrees about 7 chains; thence 78 degrees about 28 chains; thence 105 degrees about 8 chains; thence 40 degrees about 8 chains and thence 105 degrees to the western side of Road Number 3901. About 17 acres being resumed from Pastoral Lease 3114/560.

(Notice of intention to resume gazetted 10th November, 1967.)

(Public Plan 76/300.)

IT is hereby declared that, pursuant to the resolution of the Shire of Cranbrook, passed at a meeting of the Council held on or about 7th December, 1965, the undermentioned lands have been set apart, taken, or resumed under section 17 of the Public Works Act, 1902, for the purpose of a new road, that is to say:—

Cranbrook.

1546/15 (R.1389).

Road No. 2080 (deviation of part). A strip of land one chain wide, leaving the northern alignment of the present road on the southern boundary of Hay Location 503 and extending, as delineated and coloured dark brown on Lands and Surveys Diagram 72095, generally easterly through the said location to rejoin the northern alignment of the present road on the southern boundary of that location.

3 acres 1 rood 1 perch being resumed from Hay Location 503.

(Notice of intention to resume gazetted 12th January, 1968.)

(Public Plan 444/80 F.1.)

•

IT is hereby declared that, pursuant to the resolution of the Shire of Cunderdin, passed at a meting of the Council held on or about 21st November, 1966, the undermentioned lands have been set apart, taken, or resumed under section 17 of the Public Works Act, 1902, for the purpose of a new road, that is to say:—

Cunderdin.

2420/37 (R.2104).

Road No. 13594. A strip of land one chain wide, widening at its commencement and terminus, leaving a surveyed road at the southwestern corner of Avon Location 19351 and extending, as delineated and coloured dark brown on Original Plan 10610, northward inside and along the western boundaries of the said location and Location 22875 to a surveyed road at the northwestern corner of the latter location.

10 acres 1 rood 15 perches, being resumed from Avon Location 19351.

4 acres 1 rood 1 perch, being resumed from Avon Location 22875.

 $1\ acre.\ 36.7$ perches, being resumed from Avon Location 25272.

(Notice of intention to resume gazetted $19\,\mathrm{th}$ January, 1968.)

(Public Plan 26A/40 A.B.1.)

IT is hereby declared that, pursuant to the resolution of the Shire of Dardanup, passed at a meeting of the Council held on or about 20th October, 1966, the undermentioned lands have been set apart, taken, or resumed under section 17 of the Public Works Act, 1902, for the purpose of a new road, that is to say:—

Dardanup.

5361/50 (R.2097.)

Road No. 13592. A strip of land one chain wide, widening as delineated and coloured dark brown on Lands and Surveys Diagram 72260, leaving Road No. 10716 at the southwestern corner of Wellington Location 3550 and extending, as surveyed, generally northward along the western boundaries of the said location and locations 3565, 3563 and 3559 to Road No. 5003 at the northern corner of the lastmentioned location. 3.7 perches and 3.9 perches being resumed from Wellington Locations 3549 and 3550, respectively.

(Notice of intention to resume gazetted 12th January, 1968.)

(Public Plans: 411A/40 B.2, 411D/40 B.3.)

IT is hereby declared that, pursuant to the resolution of the Shire of Kojonup, passed at a meeting of the Council held on or about 22nd November, 1961, the undermentioned lands have been set apart, taken, or resumed under section 17 of the Public Works Act, 1902, for the purpose of a new road, that is to say:—

Kojonup.

3375/61 (R.2035).

Road No. 3254 (widening of parts). Those portions of Kojonup Locations 1643, 6475 and 6854 as delineated and coloured dark brown on Lands and Surveys Diagram 68832.

6.8 perches, being resumed from Kojonup Location 1643.

6.2 perches, being resumed from Kojonup Location 6475.

39.2 perches, being resumed from Kojonup Location 6854.

(Notice of intention to resume gazetted 12th January, 1967.)

(Public Plan Kojonup 40, Sheet 4.)

IT is hereby declared that, pursuant to the resolution of the Shire of Northam, passed at a meeting of the Council held on or about 14th July, 1966, the undermentioned lands have been set apart, taken, or resumed under section 17 of the Public Works Act, 1902, for the purpose of a new road, that is to say:—

Northam.

3036/53 (R.2139).

Road No. 13590. A strip of land one chain wide, widening as surveyed and as delineated and coloured dark brown on Lands and Surveys Diagram 72183, leaving the western alignment of Road No. 10982 on the northern boundary of Lot 4 of Avon Location 6649 (Land Titles Office Plan 4744) and extending, as surveyed, generally southwestward along part of the northwestern boundary

of the said lot and the northwestern boundaries of Lots 3 and 1 and to and along the northwestern boundary of Lot 2 to the western boundary of the lastmentioned lot; commencing again on a line in prolongation northward of the eastern boundary of location 3023, widening as shown on said Diagram 72183 and extending southwestward, as surveyed, to and along part of the north-western boundary of soid location 3023 to its western bound boundary of said location 3023 to its western boundary.

The area of Reserve No. 7889 is hereby reduced by 2 acres 1 rood 21 perches.

(Public Plan 2A/40A-1.)

IT is hereby declared that, pursuant to the resolu-tion of the Shire of Ravensthorpe, passed at a meeting of the Council held on or about 18th December, 1967, the undermentioned lands have been set apart, taken, or resumed under section 17 of the Public Works Act, 1902, for the purpose of a new road, that is to say:

Ravensthorpe.

728/34 (R.2143).

Road No. 1290 (regazettal of part to agree with survey). A strip of land ten chains wide, widening at its terminus, commencing at the southeastern corner of Reserve No. 9559 and extending, as delineated and coloured mid-brown and dark brown on Original Plan 10369, generally northward along the eastern boundary of the said reserve and through Crown land and Reserve No. 16091, to ter-minate within the latter Reserve.

Road No. 9340 (deviation and widening to agree ith survey). A strip of land ten chains wide, with survey). widening at its commencement, commencing on the eastern boundary of Oldfield Location 979 and extending, as delineated and coloured mid-brown and dark brown on Original Plan 10369, and north-westerly along the north eastern boundary of the said location and through Crown Land and Reserve 16091 to the eastern alignment of Road No. No. 1290.

The area of Reserve No. 16091 is hereby reduced by about 205 acres 2 roods.

(Public Plan 421/80 A.2.)

IT is hereby declared that, pursuant to the resolu-tion of the Shire of Victoria Plains, passed at a meeting of the Council held on or about 19th Sep-tember, 1964, the undermentioned lands have been set apart, taken, or resumed under section 17 of the Public Works Act, 1902, for the purpose of a new road, that is to say:

Victoria Plains.

L. & S. 2707/64 (MR535), M.R.D. 586/64.

Road No. 67 (Great Northern Highway—widen-ing of part). That portion of Melbourne Location 3509 as delineated and coloured dark brown on Lands and Surveys Diagram 71528. 1 rood, 7.4 perches being resumed from Melbourne Location 3509

(Notice of intention to resume gazetted 22nd December, 1967.)

(Public Plan 31/80 E.1.)

And whereas His Excellency the Governor has declared that the said lands have been set apart, taken, or resumed for the purpose of the said roads, and that plans of the said lands might be inspected at the Department of Lands and Surveys, Perth, it is hereby notified that the lands described above are roads within the meaning of the Local Government Act, 1960, subject to the provisions of the said Act.

Dated this 21st day of March, 1968.

By Order of His Excellency, STEWART BOVELL, Minister for Lands.

BUSH FIRES ACT, 1954. (Section 18.)

Restricted Burning Times-Order of Suspension.

Bush Fires Board, West Perth, 29th March, 1968.

Corres. 451.

IT is hereby notified that the suspension is ordered of the provisions of paragraphs (a) (b) (c) (d) (e) (f) and (g), subsection (2) of section 18 of the Act, in respect of the whole of the Shire of Victoria Plains for the period from 1st April to the 31st May, 1968, both dates inclusive. All other provisions of the Bush Fires Act must be complied with.

This order is issued subject to the conditions that a Bush Fire Control Officer appointed by the Council may, subject to the directions, if any, of pier of any land to take any precautions he considers necessary before lighting any fire during the period of this suspension and where a fire has already been lit, may direct that all reasonable steps be taken by the owner or occupier or person who lit the fire to extinguish the fire or to prevent the fire from spreading.

> A. SUTHERLAND, Secretary, Bush Fires Board.

BUSH FIRES ACT, 1954. (Section 18.)

Restricted Burning Times-Order of Suspension.

Bush Fires Board, West Perth, 29th March, 1968.

Corres. 476.

IT is hereby notified that the suspension is ordered of the provisions of paragraph (c) of subsection 2 of section 18 of the Bush Fires Act, in respect of burning of grass and stubble only in the Shire of Williams for the period 1st April, 1968, to the 31st May, 1968, both dates inclusive. All other provisions of the Bush Fires Act must be complied with.

This order is issued subject to the conditions that a bush fire control officer appointed by the Coun-mil may, subject to the directions, if any, of the Council, require a person or the owner or occupier of any land to take any precautions he considers necessary before lighting any fire during the period of the suspension and where a fire has already been by the owner or occupier or person who lit the fire to extinguish the fire or to prevent the fire from spreading.

> A. SUTHERLAND, Secretary, Bush Fires Board.

BUSH FIRES ACT, 1954. (Section 18.)

Restricted Burning Times-Order of Suspension.

Bush Fires Board, West Perth, 29th March, 1968.

Corres. 456.

IT is hereby notified that the suspension is ordered of the provisions of paragraph (c) of subsection 2 of section 18 of the Bush Fires Act, in respect of burning of grass and stubble only in the Shire of Wagin for the period 1st April, 1968, to 31st May, 1968, both dates inclusive. All other provisions of the Bush Fires Act must be complied with.

This order is issued subject to the conditions that bush fire control officer appointed by the Council may, subject to the directions, if any, of the Council, require a person or the owner or occupier of any land to take any precautions he considers necessary before lighting any fire during the period of the suspension and where a fire has already been lit, may direct that all reasonable steps be taken by the owner or occupier or person who lit the fire to extinguish the fire or to prevent the fire from spreading.

> A. SUTHERLAND, Secretary, Bush Fires Board.

BUSH FIRES ACT, 1954. (Section 38.)

Appointment of Bush Fire Control Officers.

Bush Fires Board, West Perth, 29th March, 1968.

IT is hereby notified that the following Shire Councils have appointed the following persons as bush fire control officers for their respective municipalities:

Augusta-Margaret River: E. G. Noakes. Three Springs: K. R. Logan.

The following appointments have been cancelied:-

Swan-Guildford: G. A. Powell.

Swall-Guillordt, G. A. Fowen, Three Springs: W. N. Stokes, G. Stokes, J. J. Turner, K. Stokes, A. R. Mutter, N. H. Stokes, T. H. Sweetman, A. E. Thomas, K. King, A. Hunt, D. Hunt, D. C. Weir, A. P. Candido, K. Hunter, C. T. O'Brien, R. F. Schwartz, N. B. Keating, A. J. McAleer, R. Newman, A. Charlton, D. R. Stonehouse, B. A. Buwey, J. B. Adamson, H. A. Lovo, R. A. Bunney, J. R. Adamson, H. A. Lovegrove, T. P. Lovegrove and B. Money.

A. SUTHERLAND, Secretary, Bush Fires Board.

TOWN PLANNING AND DEVELOPMENT ACT, 1928 (AS AMENDED).

Resolution deciding to prepare a Town Planning Scheme. Lands Wholly within the Municipality of the Shire of Bassendean.

Town Planning Scheme No. 4-Broun Park Scheme.

RESOLVED that the Council, in pursuance of Section 7 of the Town Planning and Development Act, 1928 (as amended) prepare the above Town Planning Scheme with reference to an area situated wholly within the Shire of Bassendean and enclosed within the inner edge of blue border on a plan now produced to the Council and marked and certified by the Shire Clerk under his hand dated the 13th March, 1968, as "Scheme Area Map".

Dated this 13th day of March, 1968.

C. MCCREED Shire Clerk.

TOWN PLANNING AND DEVELOPMENT ACT, 1928 (AS AMENDED).

Advertisement of Resolution Deciding to Prepare a Town Planning Scheme.

No. 6 Town Planning Scheme.

NOTICE is hereby given that the Kalamunda Shire Council on the 18th March, 1968, passed the following Resolution:-

Resolved that the Council, in pursuance of section 7 of the Town Planning and Development Act, 1928 (as amended), prepare the

above Town Planning Scheme with reference to an area situated wholly within the Shire of Kalamunda and enclosed within the inner edge of a blue border on a plan now produced to the Council and marked and certified by P. A. Moran under his hand dated the 18th March, 1968, as "Scheme Area Map."

Dated this 21st day of March, 1968.

P. A. MORAN, Shire Clerk.

PUBLIC WORKS ACT, 1902-1967.

Notice of Intention to Sell Resumed Land.

L.R.O. 1326/66; Ex. Co. 666.

NOTICE is hereby given that the piece or parcel of land described in the schedule hereto is no longer required for the purpose for which it was resumed and is available for sale under the provisions of section 29 of the Public Works Act, 1902-1967.

A person who immediately prior to the taking of the land referred to, had an estate in fee simple in that land may, within 3 months after the pub-lication of this notice in the Government Gazette and in accordance with the provisions of section 29 (3) of the Public Works Act, 1902-1967, apply to the Minister for Works at the Office of the Department of Public Works, for an option to purchase the land.

Schedule.

Portion Swan Location 36 and being Lot 307 on plan 2916, now the subject of diagram 11073, Certificate of Title Volume 1065, folio 19.

Dated this 25th day of March, 1968

J. MCCONNELL, Under Secretary for Works.

PUBLIC WORKS ACT, 1902-1967.

Sale of Land.

L.R.O. 1007/66A; Ex. Co. 668.

NOTICE is hereby given that His Excellency the Governor has authorised under Section 29 (7) of the Public Works Act, 1902-1967, the sale by Public Auction or Private Contract of the land hereinafter described, such land being no longer required for the purpose for which it is held.

Land.

Portion of each of Cockburn Sound Locations 342 and 435 and being part of Lot 3 on diagram 3783 as is more particularly delineated coloured green on plan P.W.D., W.A. 44600 and being part of the land contained in Certificate of Title Volume 1154, folio 880.

Dated this 25th day of March, 1968.

J. MCCONNELL. Under Secretary for Works.

PUBLIC WORKS DEPARTMENT

Acceptance of Tenders

| Contract No. | Particulars | Contractor | Amount |
|-----------------|---|--|--------------------|
| | | | \$ |
| 16719 | Wyalkatchem Junior High School-Repairs and Renovations | Szczepanik Bros | 8,890 |
| 16721 | Narrogin Agricultural High School-Caretaker's Quarters- | Norm Brown & Co | 751 |
| | Repairs and Renovations | | |
| 16729 | Pinjarra High School Science Block, 1967 | Woodland Constructions Pty. Ltd., in lieu of S. & M. Wojcik, withdrawn | 61,880 |
| 16722 | Boddington Police Station and Quarters-Repairs and Renova- tions | W. B. Duffield | 2,294 |
| 16761 P.A. | Balingup School—Additions 1967/68, Stage II | T. D. Scott Pty. Ltd G. N. Marston Pty. Ltd | $18,721 \\ 13,567$ |
| | | | |

PUBLIC WORKS DEPARTMENT.

Tenders, closing at Perth at 2.30 p.m. on the dates mentioned hereunder, are invited for the following works.

Tenders are to be addressed to "The Hon. Minister for Works, c/o Contract Office, Public Works Department, corner King's Park Road and Havelock Street, West Perth," and are to be endorsed "Tender."

The highest, lowest, or any tender will not necessarily be accepted.

| Contract No. | Project | Closing Date | Conditions now Available at |
|-----------------|--|-----------------------------|--|
| *16710 | Northam Regional Hos- pital—Mechanical Ser- vices Sub-contract | 1968 Apr. 4 (10 a.m.) | P.W.D., Perth P.W.D., Northam |
| 16733 | Onslow School—Additions | Apr. 2 | P.W.D., Perth P.W.D., Port Hed- land P.W.D., Geraldton Police Station, Ons- low |
| 16739 | Muresk Agricultural Col- lege—Repairs and Reno- vations to four Cottages and Farm Store | Apr. 2 | P.W.D., Perth P.W.D., A.D., Nor- tham |
| 16741 | Pardelup Prison Farm— New Kitchen and Din- ing Facilities—Mechan- ical Services | Apr. 2 | P.W.D., Perth P.W D., A.D., Albany |
| 16742 | Northam Police Station— Alterations and Addi- tions | Apr. 2 | P.W.D, Perth P.W D., Northam |
| 16743 | Como—Forests Depart- ment—New Extensions to Offices | Apr. 9 | P.W.D., Perth |
| †16746 | Claremont Hospital — Grounds Reticulation for No. 8 Bore | Apr. 11 | P.W.D., Perth |
| 16747 | Claremont Hospital—Bore No. 8 | Apr. 9 | P.W.D., Perth |
| †16748 | Claremont Hospital — Ground Reticulation for No. 5 Bore | Apr. 11 | P.W.D., Perth |
| 16749 | Gnowangerup Old Police Quarters, Station and Lock-up—Repairs and Renovations | Apr. 9 | P.W.D., Perth P.W.D., Albany Police Station, Gnow- angerup |
| 16750 | Moora-Agricultural De- partment-Depot Site- Storage Shed | Apr. 9 | P.W.D., Perth P.W.D., Geraldton Clerk of Courts, Moora |
| 16751 | Gascoyne Research Sta- tion—Additions to Office and New Ablutions Building | Apr. 23 | P.W.D., Perth P.W.D., Carnarvon P.W.D., Geraldton |
| 16752 | City Beach Primary School —New Sunscreening | Apr. 9 | P.W.D., Perth |
| 16753 | Wilma Nursing Post— New Factory-built Pre- fabricated Building and Construction of an Effluent Disposal Scheme | Apr. 23 | P.W.D., Perth P.W.D., Geraldton |
| 16754 | Cloud Physics Research Programme — Aircraft Charter No. 3 | Apr. 9 | P.W.D., Perth |
| ‡ 16755 | Bentley—W.A. Institute of Technology—Depart- ment of Architecture— Electrical Installation | Apr. 23 | P.W.D., Perth |
| 16756 | Gnowangerup Hospital— Renewal of Sewerage and Water Supply Ser- vices and Minor Repairs and Renovations | Apr. 23 | P.W.D., Perth P.W.D., Albany Clerk of Courts, Kat- anning Police Station, Gnow- angerup |
| 16757 | Jarrahdale Water Supply —2/50,000 gallon R.C.C. Tanks | Apr. 23 | P.W.D., Perth |
| 16758 | Marble Bar Police Station —New Cell Block | Apr. 23 | P.W.D., Perth P.W.D., A.D., Car- naryon P.W.D., A.D., Port Hedland |
| 16759 | Gascoyne Junction—New Police Station | Apr. 23 | P.W.D., Perth P.W.D., Port Hed- land P.W.D., A.D., Car- narvon P.W.D., Geraldton |
| 16760 | Southern Cross Hospital Mechanical Services Anaesthetic Gases | Apr. 23 | P.W.D., Perth P.W.D., Merredin |

| Contract No. | Project | Closing Date | Conditions now Available at |
|-----------------|---|-----------------|---|
| 16762 | Derby Junior High School —Additions, 1968 | 1968 Apr. 30 | P.W.D., Perth P.W.D., A.D., Derby P.W.D., A.D., Por Hedland |
| 16763 | Fremantle Hospital—New Children's Block—Sup- ply, Installation and Maintenance of One Passenger Lift | Apr. 23 | P.W.D., Perth |
| 16764 | Jerramungup—R. & I. Bank—Supply and In- stallation of Evaporative Coolers | Apr. 23 | P.W.D., Perth P.W.D., A.D., Albany |
| 16765 | Broome Gaol—Quarters and Court House—New Effluent Line | Apr. 30 | P.W.D., Perth P.W.D., A.D., Por Hedland P.W.D., A.D., Derby Police Station, Broome |
| §16766 | Nedlands Teachers' Col- lege—Stage 2—Erection (Prestressed Post Ten- sioned Flat Plate Con- struction specified for certain sections of the building) | Apr. 30 | P.W.D., Perth |

• At Tender Board ; closing date will be adhered to. \$50 deposit on documents.

† Tenders close at W.A. Government Tender Board, 74 Murray Street, Perth, at 10 a.m.
‡ \$50 deposit on documents.

§ \$100 deposit on documents.

By order of the Hon. Minister for Works, J. McCONNELL,

Under Secretary for Works.

COUNTRY AREAS WATER SUPPLY ACT, 1947-1964.

Jarrahdale Water Supply.

Preliminaries to Construction.

Notice of Intention.

P.W.W.S. 778/65.

NOTICE is hereby given of the intention of the Minister for Water Supply, Sewerage, and Drainage, to undertake the construction of the works hereinafter described by virtue of the powers contained under the provisions of the Country Areas Water Supply Act, 1947-1964.

Description of the Proposed Works.

The laying of approximately 1 mile 50 chains of supply main.

The erection of two 50,000 gallon reinforced concrete, circular roofed tanks.

The laying of approximately 3 miles of reticulation mains.

The erection of a pumping station.

All with necessary valves and appurtenances.

The Localities in the Country Water Area in which they will be Constructed.

Within the boundaries of the Serpentine-Jarrahdale Shire. All as shown in blue on plan P.W.D. W.A., 44551-1-1.

The Purposes for which they are to be Constructed and the Parts of the Country Water Area which are to be Supplied with Water. To supply water to Jarrahdale.

The Times when and the Places at which Plans, Sections and Specifications may be Inspected.

At the office of the Minister for Water Supply, Sewerage and Drainage, 2 Havelock Street, West Perth and at the office of the Serpentine-Jarrahdale Shire Council, Mundijong for one month on and after the 1st day of April, 1968, between the hours of 10 a.m. and 3.30 p.m.

> ROSS HUTCHINSON, Minister for Water Supply, Sewerage and Drainage.

]

1

ŝ

NOTE:

Section 17 of the Country Areas Water Supply Act 1947-1964 provides that-

- (1) Any local authority or person interested may object in writing to the construction of the proposed waterworks.
- (2) Every objection shall be lodged with the Minister within one month from the date of the publication of the advertisement in the Government Gazette.

Section 63 empowers the Minister to make and levy water rates on land whether actually occupied or not and whether actually supplied with water or not where such land is within the prescribed dis-tance of any water main laid in pursuance of the advertisement.

SHIRE OF BRUCE ROCK.

STATEMENT OF RECEIPTS AND PAYMENTS FOR THE YEAR ENDED 30th JUNE, 1967. Receipts.

| | 11 | ecerpi | з. | | | \$ |
|--|--|--|-------------------------------|----------------------------------|---------------|--|
| D - 4 | | | | | | 98,113.22 |
| Rates | •••• | | | | | |
| | | | | | | 48,870.12 |
| Government Grants | •••• | | •••• | | | 38,640.00 |
| C.R.T. Fund | | | | | | 28,022.75 |
| Income from Property | | | | | | 7,072.73 |
| Government Grants C.R.T. Fund Income from Property Leases Sanitation Charges Fines and Penalties Cemetery Soll Conservation Vermin | | | | | | 4,732.30 |
| Sanitation Charges | | | | | | 1,162.84 |
| Fines and Penalties | | | | | | 932.05 |
| Cemetery | | | | | | 90.50 |
| Soil Conservation | | | | | | 665.00 |
| Vormin | | | | | | 00 50 |
| Vermin Private Works | | | | | | 9,082.73 |
| Private works | | | | •••• | | |
| Transfers from fraum | | ncerm | 5 | •••• | | 19,234.66 |
| Sale of Plant | | | | | | 6,372.00 |
| All other Receipts | •••• | | | | | 7,359.60 |
| | | | | | - | |
| | | | | | | \$270,377.28 |
| | | | | | - | |
| | Pa | ymen | ts. | | | |
| | | <i>g</i> | 1 | | | \$ |
| Administraion: | | | | | | Ψ |
| | | | | | | 17,138.28 |
| Staff | | | •••• | | | |
| Members | | | | | | 1,786.59 |
| Debt Service | | •••• | | •••• | • • • • | 67,894.90 |
| Works and Services | s s vice | | ••••• | | | 113,193.82 |
| Construction Building | s | | | | | 73.25 |
| Maintenance Building | s | | | | | 4,830.65 |
| Health Services | | | | •••• | | 4,828.72 |
| Vermin Services | | | | | | 1,653.25 |
| Soil Conservation Ser | vice | | | | | 4,091.72 |
| Bush Fire Control | 100 | | | | | 724.58 |
| Norious Woods | | •••• | •••• | •••• | •••• | |
| Noxious Weeds | •••• | | •••• | | • • • • | 181.96 |
| Traffic | | | •••• | | | 3,793.38 |
| Cemetery Plant and Tools Purc Plant Operation Surp | | | •••• | •••• | •••• | $161.73 \\ 11,132.71$ |
| Plant and Tools Pure | cnase | 3 | | • • • • | | 11,132.71 |
| Plant Operation Surp | lus | | | | | 24.26 |
| Materials Purchased | | | • • • • | | | 538.18 |
| C.R.T. Fund | | | | | | 25,429.43 |
| | | | | | | 20.00 |
| Railway Crossing Fu Trading Concerns Ad | nd | | | | | 170.50 |
| Trading Concerns Adv | vance | s | | | | 333.69 |
| | | | | | | 15,318.03 |
| Trading Concerns In | | ent | | | | |
| Trading Concerns In | | ent | | | | 0 202 71 |
| Trading Concerns In Other Expenses | vestm | ent | •••• | | | 8,392.71 |
| | | ent | | | | 8,392.71 |
| | | ent | | | | \$281,712.34 |
| | | ent | | | | 8,392.71 |
| Other Expenses | | | | | - - | 8,392.71 \$281,712.34 |
| | EET 4 | AS AT | C 30tł | | - - | 8,392.71 \$281,712.34 |
| Other Expenses | EET 4 | | C 30tł | | - - | 8,392.71 \$281,712.34 967. |
| Other Expenses BALANCE SHI | EET 4 | AS AT | C 30tł | | - - | 8,392.71 \$281,712.34 |
| Other Expenses BALANCE SHI Current Assets: | EET | AS AT | C 30tł | | - - | 8,392.71 \$281,712.34 967. \$ |
| Other Expenses BALANCE SHI Current Assets: | EET | AS AT | C 30tł | | - - | 8,392.71 \$281,712.34 967. \$ 122.00 |
| Other Expenses BALANCE SHI Current Assets: | EET | AS AT | C 30tł | JUN | E, 1 | 8,392.71 \$281,712.34 967. \$ 122.00 |
| Other Expenses BALANCE SHI Current Assets: | EET | AS AT AS AT | F 30tř | JUN | - E, 1 | 8,392.71 \$281,712.34 967. \$ 122.00 17,461.28 |
| Other Expenses BALANCE SHI Current Assets: | EET | AS AT AS AT | C 30tł | JUN | E, 1 | 8,392.71 \$281,712.34 967. \$ 122.00 17,461.28 5,792.59 |
| Other Expenses BALANCE SHI Current Assets: | EET | AS AT AS AT | C 30tř | JUN | E, 1 | 8,392.71 \$281,712.34 967. \$ 122.00 17,461.28 5,792.59 19,846.23 |
| Other Expenses BALANCE SHI Current Assets: | EET | AS AT AS AT | G 30t £ | JUN | E, 1 | 8,392.71 \$281,712.34 967. \$ 122.00 17,461.28 5,792.59 19,846.23 3,186.46 |
| Other Expenses BALANCE SHI Current Assets: Cash and Deposit Sundry Debtors Stock in Hand Non-current Assets Deferred Assets | s | AS AT AS AT Assets | G 30th | JUN | E, 1 | 8,392.71 \$281,712.34 967. \$ 122.00 17.461.28 5,792.59 19,846.23 3,186.46 280,396.88 |
| Other Expenses BALANCE SHI Current Assets: Cash and Deposit Sundry Debtors Stock in Hand Non-current Assets Deferred Assets | s | AS AT AS AT Assets | | 1 JUN | E, 1 | 8,392.71 \$281,712.34 967. \$ 122.00 17,461.28 5,792.59 19,846.23 3,186.46 280,396.88 104,752.07 |
| Other Expenses BALANCE SHI Current Assets: | s | AS AT AS AT Assets | G 30th | JUN | E, 1 | 8,392.71 \$281,712.34 967. \$ 122.00 17.461.28 5,792.59 19,846.23 3,186.46 280,396.88 |
| Other Expenses BALANCE SHI Current Assets: Cash and Deposit Sundry Debtors Stock in Hand Non-current Assets Deferred Assets | s | AS AT AS AT Assets | | 1 JUN | E, 1 | 8,392.71 \$281,712.34 967. \$ 122.00 17,461.28 5,792.59 19,846.23 3,186.46 280,396.88 104,752.07 57,327.06 |
| Other Expenses BALANCE SHI Current Assets: Cash and Deposit Sundry Debtors Stock in Hand Non-current Assets Deferred Assets | s | AS AT AS AT Assets | | 1 JUN | E, 1 | 8,392.71 \$281,712.34 967. \$ 122.00 17,461.28 5,792.59 19,846.23 3,186.46 280,396.88 104,752.07 |
| Other Expenses BALANCE SHI Current Assets: Cash and Deposit Sundry Debtors Stock in Hand Non-current Assets Deferred Assets | s s hent | AS AT AS AT Assets | | 1 JUN | E, 1 | 8,392.71 \$281,712.34 967. \$ 122.00 17,461.28 5,792.59 19,846.23 3,186.46 280,396.88 104,752.07 57,327.06 |
| Other Expenses BALANCE SHI Current Assets: Cash and Deposit Sundry Debtors Stock in Hand Non-current Assets Deferred Assets | s s hent | AS AT AS AT Assets | | 1 JUN | E, 1 | 8,392.71 \$281,712.34 967. \$ 122.00 17,461.28 5,792.59 19,846.23 3,186.46 280,396.88 104,752.07 57,327.06 |
| Other Expenses BALANCE SHI Current Assets: Cash and Deposit Sundry Debtors Stock in Hand Non-current Assets Deferred Assets Fixed Assets Electric Light Investm Quarry Investment | s s hent | AS AT AS AT Assets | | 1 JUN | E, 1 | 8,392.71 \$281,712.34 967. \$ 122.00 17,461.28 5,792.59 19,846.23 3,186.46 280,396.88 104,752.07 57,327.06 |
| Other Expenses BALANCE SHI Current Assets: Cash and Deposit Sundry Debtors Stock in Hand Non-current Assets Deferred Assets | s s hent | AS A. AS A. Assets | | 1 JUN | E, 1 | 8,392.71 \$281,712.34 967. \$ 122.00 17,461.28 5,792.59 19,846.23 3,186.46 280,396.82 104,752.07 57,327.06 \$488,996.82 \$ |
| Other Expenses BALANCE SHI Current Assets: Cash and Deposit Sundry Debtors Stock in Hand Non-current Assets Deferred Assets Fixed Assets Electric Light Investm Quarry Investment | s Lie | AS A7 Assets abiliti | es. | ···· | E, 1 | 8,392.71 \$281,712.34 967. \$ 122.00 17,461.28 5,792.59 19,846.23 3,186.46 280.396.88 104,752.07 57,327.06 \$488,996.82 \$ 40,446.56 |
| Other Expenses BALANCE SHI Current Assets: Cash and Deposit Stock in Hand Non-current Assets Deferred Assets Fixed Assets Electric Light Investm Quarry Investment Current Liabilities Non-current Liabilities | s s nent Lie | AS AT Assets abiliti | es. | ···· | E, 1 | 8,392.71 \$281,712.34 967. \$ 122.00 17,461.28 5,792.59 19,846.23 3,166.46 280.396.88 104,752.07 57,327.06 \$488,996.82 \$ 40,446.56 10,028.34 |
| Other Expenses BALANCE SHI Current Assets: Cash and Deposit Sundry Debtors Stock in Hand Non-current Assets Deferred Assets Deferred Assets Electric Light Investm Quarry Investment Current Liabilities | s s nent Lie | AS A7 Assets abiliti | es. | ···· | E, 1 | 8,392.71 \$281,712.34 967. \$ 122.00 17,461.28 5,792.59 19,846.23 3,186.46 280.396.88 104,752.07 57,327.06 \$488,996.82 \$ 40,446.56 |
| Other Expenses BALANCE SHI Current Assets: Cash and Deposit Stock in Hand Non-current Assets Deferred Assets Fixed Assets Electric Light Investm Quarry Investment Current Liabilities Non-current Liabilities | s s nent Lie | AS AT Assets abiliti | es. | ···· | E, 1 | 8,392.71 \$281,712.34 967. \$ 122.00 17,461.28 5,792.59 19,846.23 3,186.46 280.396.82 104,752.07 57,327.06 \$488,996.82 \$ 40,446.56 10,028.34 341,624.34 |
| Other Expenses BALANCE SHI Current Assets: Cash and Deposit Stock in Hand Non-current Assets Deferred Assets Fixed Assets Electric Light Investm Quarry Investment Current Liabilities Non-current Liabilities | s s nent Lie | AS AT Assets abiliti | es. | ···· | E, 1 | 8,392.71 \$281,712.34 967. \$ 122.00 17,461.28 5,792.59 19,846.23 3,166.46 280.396.88 104,752.07 57,327.06 \$488,996.82 \$ 40,446.56 10,028.34 |
| Other Expenses BALANCE SHI Current Assets: Cash and Deposit Stock in Hand Non-current Assets Deferred Assets Fixed Assets Electric Light Investm Quarry Investment Current Liabilities Non-current Liabilities | s | AS AS Assets | | ···· | E, 1 | 8,392.71 \$281,712.34 967. \$ 122.00 17,461.28 5,792.59 19,846.23 3,186.46 280.396.82 104,752.07 57,327.06 \$488,996.82 \$ 40,446.56 10,028.34 341,624.34 |
| Other Expenses BALANCE SHI Current Assets: Cash and Deposit Stock in Hand Non-current Assets Deferred Assets Fixed Assets Electric Light Investm Quarry Investment Current Liabilities Non-current Liabilities | s | AS AT Assets abiliti | | ···· | E, 1 | 8,392.71 \$281,712.34 967. \$ 122.00 17.461.28 5,792.59 19,846.23 3,186.46 280.396.88 104,752.07 57,327.06 \$488,996.82 \$ 40,446.56 10,028.34 341,624.34 \$392,089,24 |
| Other Expenses BALANCE SHI Current Assets: Cash and Deposit Stock in Hand Non-current Assets Deferred Assets Fixed Assets Electric Light Investm Quarry Investment Current Liabilities Non-current Liabilities | s | AS AS Assets | | ···· | E, 1 | 8,392.71 \$281,712.34 967. \$ 122.00 17,461.28 5,792.59 19,846.23 3,186.46 280.396.82 104,752.07 57,327.06 \$488,996.82 \$ 40,446.56 10,028.34 341,624.34 |
| Other Expenses BALANCE SHI Current Assets: Cash and Deposit Sundry Debtors Stock in Hand Non-current Assets Deferred Assets Electric Light Investm Quarry Investment Current Liabilities Non-current Liabilities Deferred Liabilities | s s hent s SU | AS A | | | E, 1 | 8,392.71 \$281,712.34 967. \$ 122.00 17,461.28 5,792.59 19,846.23 3,166.46 280.396.82 104,752.07 57,327.06 \$488,996.82 \$ 40,446.56 10,028.34 341,624.34 \$392,089.24 \$ |
| Other Expenses BALANCE SHI Current Assets: Cash and Deposit Sundry Debtors Stock in Hand Non-current Assets Deferred Assets Fixed Assets Electric Light Investm Quarry Investment Current Liabilities Non-current Liabilities Deferred Liabilities | EET 2 s eent s SU | AS AS Assets ubiliti MMAH | | | | 8,392.71 \$281,712.34 967. \$ 122.00 17,461.28 5,792.59 19,846.23 3,186.46 280.396.88 104,752.07 57,327.06 \$488,996.82 \$ 40,446.56 10,028.34 \$392,089.24 \$ 488,996.82 |
| Other Expenses BALANCE SHI Current Assets: Cash and Deposit Sundry Debtors Stock in Hand Non-current Assets Deferred Assets Electric Light Investm Quarry Investment Current Liabilities Non-current Liabilities Deferred Liabilities | s s hent s SU | AS A | | | E, 1 | 8,392.71 \$281,712.34 967. \$ 122.00 17,461.28 5,792.59 19,846.23 3,166.46 280.396.82 104,752.07 57,327.06 \$488,996.82 \$ 40,446.56 10,028.34 341,624.34 \$392,089.24 \$ |
| Other Expenses BALANCE SHI Current Assets: Cash and Deposit Sundry Debtors Stock in Hand Non-current Assets Deferred Assets Electric Light Investm Quarry Investment Current Liabilities Non-current Liabilities Deferred Liabilities Total Assets | EET 2 s Liu SU | AS A? Assets ubiliti MMAH | | | E, 1 | 8,392.71 \$281,712.34 967. \$ 122.00 17,461.28 5,792.59 19,846.23 3,166.46 280.396.82 104,752.07 57,327.06 \$488,996.82 \$ 40,446.56 10,028.34 341,624.34 \$392,089.24 \$ 488,996.82 392,089.24 |
| Other Expenses BALANCE SHI Current Assets: Cash and Deposit Sundry Debtors Stock in Hand Non-current Assets Deferred Assets Fixed Assets Electric Light Investm Quarry Investment Current Liabilities Non-current Liabilities Deferred Liabilities | EET 2 s Liu SU | AS A? Assets ubiliti MMAH | | | | 8,392.71 \$281,712.34 967. \$ 122.00 17,461.28 5,792.59 19,846.23 3,166.46 280.396.82 104,752.07 57,327.06 \$488,996.82 \$ 40,446.56 10,028.34 341,624.34 \$392,089.24 \$ 488,996.82 392,089.24 |
| Other Expenses BALANCE SHI Current Assets: Cash and Deposit Sundry Debtors Stock in Hand Non-current Assets Deferred Assets Electric Light Investm Quarry Investment Current Liabilities Non-current Liabilities Deferred Liabilities Total Assets Total Assets | EET 2 s nent SU. SU. on A | AS A | es. t (Su | | E, 1 | 8,392.71 \$281,712.34 967. \$ 122.00 17,461.28 5,792.59 19,846.23 3,186.46 280.396.82 104,752.07 57,327.06 \$488,996.82 \$ 40,446.56 10,028.34 341,624.34 \$392,089.24 \$ 488,996.82 302,089.24 \$ \$ \$ \$ \$ \$ \$ \$ \$ \$ \$ \$ \$ |
| Other Expenses BALANCE SHI Current Assets: Cash and Deposit Sundry Debtors Stock in Hand Non-current Assets Deferred Assets Electric Light Investm Quarry Investment Current Liabilities Non-current Liabilities Deferred Liabilities Total Assets Total Assets | EET 2 s nent SU. SU. on A | AS A | es. t (Su | | E, 1 | 8,392.71 \$281,712.34 967. \$ 122.00 17,461.28 5,792.59 19,846.23 3,186.46 280.396.82 104,752.07 57,327.06 \$488,996.82 \$ 40,446.56 10,028.34 341,624.34 \$392,089.24 \$ 488,996.82 302,089.24 \$ \$ \$ \$ \$ \$ \$ \$ \$ \$ \$ \$ \$ |
| Other Expenses BALANCE SHI Current Assets: Cash and Deposit Sundry Debtors Stock in Hand Non-current Assets Deferred Assets Electric Light Investm Quarry Investment Current Liabilities Non-current Liabilities Deferred Liabilities Total Assets Total Assets | EET 2 s nent SU. SU. on A | AS A | es. t (Su | | E, 1 | 8,392.71 \$281,712.34 967. \$ 122.00 17,461.28 5,792.59 19,846.23 3,186.46 280.396.82 104,752.07 57,327.06 \$488,996.82 \$ 40,446.56 10,028.34 341,624.34 \$392,089.24 \$ 488,996.82 302,089.24 \$ \$ \$ \$ \$ \$ \$ \$ \$ \$ \$ \$ \$ |
| Other Expenses BALANCE SHI Current Assets: Cash and Deposit Sundry Debtors Stock in Hand Non-current Assets Deferred Assets Electric Light Investm Quarry Investment Current Liabilities Non-current Liabilities Deferred Liabilities Total Assets Total Assets | s nent SU SU AFRAD YMEN | AS AT Assets ubiliti MMAH ccoun UING TTS I | es. | | E, 1 | 8,392.71 \$281,712.34 967. \$ 122.00 17,461.28 5,792.59 19,846.23 3,166.46 280.396.82 104,752.07 57,327.06 \$488,996.82 \$ 40,446.56 10,028.34 341,624.34 \$392,089.24 \$ 488,996.82 392,089.24 |
| Other Expenses BALANCE SHI Current Assets: Cash and Deposit Sundry Debtors Stock in Hand Non-current Assets Deferred Assets Electric Light Investm Quarry Investment Current Liabilities Non-current Liabilities Deferred Liabilities Total Assets Total Assets | EET 2 s nent SU on A FRAD JUI | AS AT Assets ubiliti MMAH ccoun ING 115 1 NE, 15 | C 30th | | E, 1 | 8,392.71 \$281,712.34 967. \$ 122.00 17,461.28 5,792.59 19,846.23 3,186.46 280.396.82 104,752.07 57,327.06 \$488,996.82 \$ 40,446.56 10,028.34 341,624.34 \$392,089.24 \$ 488,996.82 302,089.24 \$ \$ \$ \$ \$ \$ \$ \$ \$ \$ \$ \$ \$ |
| Other Expenses BALANCE SHI Current Assets: Cash and Deposit Sundry Debtors Stock in Hand Non-current Assets Deferred Assets Electric Light Investm Quarry Investment Current Liabilities Non-current Liabilities Deferred Liabilities Total Assets Total Assets | EET 2 s nent SU on A FRAD JUI | AS AT Assets ubiliti MMAH ccoun UING TTS I | C 30th | | E, 1 | 8,392.71 \$281,712.34 967. \$ 122.00 17,461.28 5,792.59 19,846.23 3,186.46 280.396.82 104,752.07 57,327.06 \$488,996.82 \$ 40,446.56 10,028.34 341,624.34 \$392,089.24 \$ 488,996.82 392,089.24 \$ 488,996.82 392,089.24 \$ 488,996.82 392,089.24 \$ 488,996.82 392,089.24 \$ 488,996.82 392,089.24 \$ 488,996.82 392,089.24 \$ 488,996.82 392,089.24 \$ 488,996.82 392,089.24 \$ 488,996.82 392,089.24 \$ \$ 488,996.82 392,089.24 \$ \$ 488,996.82 392,089.24 \$ \$ 488,996.82 392,089.24 \$ \$ \$ \$ \$ \$ \$ \$ \$ \$ \$ \$ \$ |
| Other Expenses BALANCE SHI Current Assets: Cash and Deposit Sundry Debtors Stock in Hand Non-current Assets Deferred Assets Fixed Assets Electric Light Investm Quarry Investment Current Liabilities Non-current Liabilities Deferred Liabilities Total Assets Total Assets Total Assets Total Assets Total Assets Municipal Accumulati ELECTRIC LIGHT | EET 2 s nent SU on A FRAD JUI | AS AT Assets ubiliti MMAH ccoun ING 115 1 NE, 15 | C 30th | | E, 1 | 8,392.71 \$281,712.34 967. \$ 122.00 17,461.28 5,792.59 19,846.23 3,186.46 280.396.82 104,752.07 57,327.06 \$488,996.82 \$ 40,446.56 10,028.34 341,624.34 \$392,089.24 \$ 488,996.82 392,089.24 \$ 488,996.82 392,089.24 \$ 488,996.82 392,089.24 \$ 488,996.82 392,089.24 \$ 488,996.82 392,089.24 \$ 488,996.82 392,089.24 \$ 488,996.82 392,089.24 \$ 488,996.82 392,089.24 \$ 488,996.82 392,089.24 \$ 488,996.82 392,089.24 \$ 488,996.82 392,089.24 \$ 488,996.80 392,089.24 \$ 488,996.82 392,089.24 \$ 488,996.82 392,089.24 \$ 488,996.82 392,089.24 \$ 392,089.24 \$ 392,089.24 \$ 392,089.24 392,089.24 392,089.24 392,089.24 392,089.24 392,089.24 392,089.24 392,089.24 392,089.24 392,089.24 392,089.24 392,089.24 392,089.24 392,089.24 392,089.24 392,089.24 392,089.24 392,089.24 392,089.24 392,089.24 392,089.24 392,089.24 392,089.24 392,089.24 392,089.24 392,089.24 392,089.24 392,089.24 392,089.24 392,089.24 392,089.24 392,089.24 392,089.24 392,089.24 392,089.24 392,089.24 392,089.24 392,089.24 392,089.24 392,089.24 392,089.24 392,089.24 392,089.24 392,089.24 392,089.24 392,089.24 392,089.24 392,089.24 392,089.24 392,089.24 392,089.24 392,089.24 392,089.24 392,089.24 392,089.24 392,089.24 392,089.24 392,089.24 392,089.24 392,089.24 392,089.24 392,089.24 392,089.24 392,089.24 392,089.24 392,089.24 392,089.24 392,089.24 392,089.24 392,089.24 392,089.24 392,089.24 392,089.24 392,089.24 392,089.24 392,089.24 392,089.24 392,089.24 392,089.24 392,089.24 392,089.24 392,089.24 392,089.24 392,089.24 392,089.24 392,089.24 392,089.24 392,089.24 392,089.24 392,089.24 392,089.24 392,089.24 392,089.24 392,089.24 392,089.24 394,08 394,09 394,09 394,09 395,09 395,09 39 |
| Other Expenses BALANCE SHI Current Assets: Cash and Deposit Sundry Debtors Stock in Hand Non-current Assets Deferred Assets Fixed Assets Electric Light Investm Quarry Investment Current Liabilities Non-current Liabilities Deferred Liabilities Total Assets Total Assets Total Assets Total Assets Total Assets ELECTRIC LIGHT ' RECEIPTS AND PA' Credit Balance 1/7/66 | EET 2 s nent SU. on A FRAD JUI | AS AT Assets ubiliti MMAH ccoun ING 115 1 NE, 15 | C 30th | | E, 1 | 8,392.71 \$281,712.34 967. \$ 122.00 17,461.28 5,792.59 19,846.23 3,186.46 280.396.82 104,752.07 57,327.06 \$488,996.82 \$ 40,446.56 10,028.34 341,624.34 \$392,089.24 \$ 488,996.82 392,089.24 \$ 488,996.82 392,089.24 \$ 488,996.82 392,089.24 \$ 488,996.82 392,089.24 \$ 488,996.82 392,089.24 \$ 488,996.82 392,089.24 \$ 488,996.82 392,089.24 \$ 488,996.82 392,089.24 \$ 488,996.82 392,089.24 \$ 488,996.82 392,089.24 \$ 488,996.82 392,089.24 \$ 488,996.80 392,089.24 \$ 488,996.82 392,089.24 \$ 488,996.82 392,089.24 \$ 488,996.82 392,089.24 \$ 392,089.24 \$ 392,089.24 \$ 392,089.24 392,089.24 392,089.24 392,089.24 392,089.24 392,089.24 392,089.24 392,089.24 392,089.24 392,089.24 392,089.24 392,089.24 392,089.24 392,089.24 392,089.24 392,089.24 392,089.24 392,089.24 392,089.24 392,089.24 392,089.24 392,089.24 392,089.24 392,089.24 392,089.24 392,089.24 392,089.24 392,089.24 392,089.24 392,089.24 392,089.24 392,089.24 392,089.24 392,089.24 392,089.24 392,089.24 392,089.24 392,089.24 392,089.24 392,089.24 392,089.24 392,089.24 392,089.24 392,089.24 392,089.24 392,089.24 392,089.24 392,089.24 392,089.24 392,089.24 392,089.24 392,089.24 392,089.24 392,089.24 392,089.24 392,089.24 392,089.24 392,089.24 392,089.24 392,089.24 392,089.24 392,089.24 392,089.24 392,089.24 392,089.24 392,089.24 392,089.24 392,089.24 392,089.24 392,089.24 392,089.24 392,089.24 392,089.24 392,089.24 392,089.24 392,089.24 392,089.24 392,089.24 392,089.24 392,089.24 392,089.24 392,089.24 392,089.24 392,089.24 392,089.24 392,089.24 392,089.24 392,089.24 392,089.24 392,089.24 392,089.24 392,089.24 392,089.24 392,089.24 392,089.24 394,08 394,09 394,09 394,09 395,09 395,09 39 |
| Other Expenses BALANCE SHI Current Assets: Cash and Deposit Sundry Debtors Stock in Hand Non-current Assets Deferred Assets Electric Light Investm Quarry Investment Current Liabilities Non-current Liabilities Non-current Liabilities Deferred Liabilities Total Assets Total Assets Total Liabilities Municipal Accumulati ELECTRIC LIGHT RECEIPTS AND PA | SU S S S S SU SU SU SU SU SU SU SU SU SU | AS A? Assets abiliti MMAH Ccoun ING ITS I INE, IS | | | E, 1 | 8,392.71 \$281,712.34 967. \$ 122.00 17.461.28 5,792.59 19,846.23 3,186.46 280.396.82 104,752.07 57,327.06 \$488,996.82 40,446.56 10,028.34 341,624.34 \$392,089.24 \$ 488,996.82 392,089.24 \$ 488,996.82 392,089.24 \$ 488,996.82 392,089.24 \$ 20,977.48 |
| Other Expenses BALANCE SHI Current Assets: Cash and Deposit Sundry Debtors Stock in Hand Non-current Assets Deferred Assets Fixed Assets Electric Light Investm Quarry Investment Current Liabilities Non-current Liabilities Deferred Liabilities Total Assets Total Assets Total Assets Total Assets Total Assets ELECTRIC LIGHT ' RECEIPTS AND PA' Credit Balance 1/7/66 | SU S S S S S S S S S S S S S S S S S S | AS AT Assets ubiliti MMAH cccoun ING Scoupt | C 30th | JUN | | 8,392.71 \$281,712.34 967. \$ 122.00 17,461.28 5,792.59 19,846.23 3,186.46 280.396.82 104,752.07 57,327.06 \$488,996.82 \$ 40,446.56 10,028.34 341,624.34 \$392,089.24 \$ 488,996.82 392,089.24 \$ 488,996.82 392,089.24 \$ 488,996.82 392,089.24 \$ 488,996.82 392,089.24 \$ 488,996.82 392,089.24 \$ 488,996.82 392,089.24 \$ 488,996.82 392,089.24 \$ 488,996.82 392,089.24 \$ 488,996.82 392,089.24 \$ 488,996.82 392,089.24 \$ 488,996.82 392,089.24 \$ 488,996.80 392,089.24 \$ 488,996.82 392,089.24 \$ 488,996.82 392,089.24 \$ 488,996.82 392,089.24 \$ 392,089.24 \$ 392,089.24 \$ 392,089.24 392,089.24 392,089.24 392,089.24 392,089.24 392,089.24 392,089.24 392,089.24 392,089.24 392,089.24 392,089.24 392,089.24 392,089.24 392,089.24 392,089.24 392,089.24 392,089.24 392,089.24 392,089.24 392,089.24 392,089.24 392,089.24 392,089.24 392,089.24 392,089.24 392,089.24 392,089.24 392,089.24 392,089.24 392,089.24 392,089.24 392,089.24 392,089.24 392,089.24 392,089.24 392,089.24 392,089.24 392,089.24 392,089.24 392,089.24 392,089.24 392,089.24 392,089.24 392,089.24 392,089.24 392,089.24 392,089.24 392,089.24 392,089.24 392,089.24 392,089.24 392,089.24 392,089.24 392,089.24 392,089.24 392,089.24 392,089.24 392,089.24 392,089.24 392,089.24 392,089.24 392,089.24 392,089.24 392,089.24 392,089.24 392,089.24 392,089.24 392,089.24 392,089.24 392,089.24 392,089.24 392,089.24 392,089.24 392,089.24 392,089.24 392,089.24 392,089.24 392,089.24 392,089.24 392,089.24 392,089.24 392,089.24 392,089.24 392,089.24 392,089.24 392,089.24 392,089.24 392,089.24 392,089.24 392,089.24 392,089.24 392,089.24 392,089.24 392,089.24 392,089.24 394,08 394,09 394,09 394,09 395,09 395,09 39 |

| Decimal Adjust | ment | | | | ې 01. |
|-----------------|--------|------|----------|------|--------------|
| Goods and Ins | tallat | | | | 5,290.75 |
| Capital Advance | es | | | | 759.78 |
| Reserves | | •••• | | | 2,550.00 |
| Bank Interest | | | •••• | | 511.13 |
| | | | | _ | \$106,872.38 |

| Payments. | | | | | | | |
|-------------------|-------------|------|------|--|------|------|-----------|
| | | | | | | | \$ |
| Generation | | | | | | | 32,945.57 |
| Distribution | | | | | | | 2,819.03 |
| Administration | | | | | | | 2,315.04 |
| Capital Expendit | ure | | | | | | 759.78 |
| | allatic | ons | • | | | | 9.842.06 |
| Other | | | | | | | 144.61 |
| Reserves | | | N.17 | | | | 2.550.00 |
| Transfer to Mur | nicipal | l Fu | | | | | 13,157,52 |
| Credit Balance 30 | | | | | | | 42,338.77 |
| | , , , , , , | | | | **** | **** | 12,000.11 |

\$106,872.38

TRADING FUND-ELECTRIC LIGHT UNDERTAKING FOR YEAR ENDED 30th JUNE, 1967. REVENUE ACCOUNT. Expenditure.

| | | - | | | \$ |
|-----------------|-------|---------|-----------|------|-----------|
| Administration | | | •···· | | 2,304.01 |
| Operating Costs | | | | | 39,380.25 |
| Depreciation | | • • • • | | | 9,769.13 |
| Building Mainte | | | | | 142.01 |
| Surplus to Net | Reven | iue | | | 22,513.65 |

Revenue.

| Sales of Current | | | | \$ |
|---------------------|------|------|------|-----------|
| | | | | 68,255.02 |
| Rents | | | | 130.00 |
| Sale of Goods, etc. | | | | 319.62 |
| Meter Rents | | | | 460.40 |
| H.T. Line Charge | •••• | | | 4,944.00 |
| | | | | |

\$74.109.05

\$74.109.05

NET REVENUE ACCOUNT. Expenditure. Interest of Loans

| | - | | | \$ |
|-----------------------|----|------|------|-------------|
| Interest of Loans | | | | 5.033.25 |
| Loan Repayment | | | | 8.027.35 |
| Bad Debts Provision | | | | 500.00 |
| Balance forward 30/6/ | 67 | | | 22,685.59 |
| | | | _ | |
| | | | | \$36 246 19 |

Revenue.

| | | | | <i>'</i> | \$ |
|---------|--------------|--------|--------|----------|-----------|
| | brought down | | | | 13,221,40 |
| | of Reserves | | | | 511.13 |
| | Adjustment | | | | .01 |
| Surplus | brought down | from R | evenue | | 22,513.65 |
| | | | | | |

\$36,246.19

\$17,332.92

\$17,332.92

\$9,708.59

QUARRY TRADING ACCOUNT. STATEMENT OF RECEIPTS AND PAYMENTS FOR THE YEAR ENDED 30th JUNE, 1967.

| | | ne | cerpis | • | | |
|------------------|-------|----|--------|---|------|-----------|
| | | | | | | \$ |
| Credit Balance 1 | /7/66 | | | | | 1,369.30 |
| Sundry Debtors | | | | | | 15,639.32 |
| Cash Sales | | | | | | 181.15 |
| Other Receipts | | | | | | .65 |
| Bank Interest | | | | | | 135.50 |

Payments.

| | | | | | | \$ |
|------------|---------|--------|--------|------|----------|--------------|
| Operation | Costs | | | | | 7,781.57 |
| Refunds | | | | | | 15.75 |
| Stocks | | | | ···· | | 937.87 |
| Transfers | to Mu | inicig | oal Fu | nd | •••• | 6,077.14 |
| Other | | | | | | 1,684.24 |
| Credit Bal | lance 3 | 0/6/6 | W | | | 836.35 |
| | | | | | | |

REVENUE ACCOUNT.

| • | ~ | | | | | | | \$ |
|------------|----------|--------|-------|-------|------|------|------|-------------|
| Operation | Costs | | | | | | | 7,743.50 |
| Cartage | | | | | | | | 22.40 |
| Depreciati | 011 | •••• | •••• | | •••• | | •••• | 2,963.37 |
| Royalty | 0 XT++ | | | | | | | 117.90 |
| Surplus t | o Net | Reven | ue | | •••• | •••• | •••• | 4,056.79 |
| | | | | | | | | \$14,903.96 |
| Sales | | | | | | | | \$14,903.96 |
| | | N | IET F | REVEN | UE. | | | |
| | | | | | | | | \$ |
| | Down 1 | | | | | | | 3,631.45 |
| | on Loai | | | | | | | 2,538.42 |
| Loan Rep | ayment | 5 | | | | | | 3,538.72 |
| | | | | | | | | \$9,708.59 |
| | | | | | | | | \$ |
| Surplus f | | et Rev | enue | | | | | 4.056.79 |
| Bank Int | | | | | | | | 135.50 |
| Balance f | orward | 30/6/6 | 7 | | | | | 5,516.30 |
| | | | | | | | | |

SHIRE OF CANNING.

STATEMENT OF RECEIPTS AND PAYMENTS FOR YEAR ENDED 30th JUNE, 1967. Receints

| | | | Rec | ceipts | | | | <u>^</u> |
|---|--|---|--|---|--|--|--|--|
| Rates | | | | | | | | \$ 402,698.59 |
| Licenses | | | | | | | | 52,492.85 |
| Governmen Central R | nt Gra | rust | Fund | | ···· | ···· | | 23,464.56 111.163.50 |
| Income fro | om Pro | perty | | | | •••• | | 111,163.50 28,735,40 |
| Sanitation Town Pla | | ges | •••• | ••••• •••• | | | | 46,699.87 277,862.79 |
| Fines and | Penal | ties | | | | | | 99.00 |
| | Rever ceipts | nue | ···· | | | ···· | •••• | 24,649.20 170,213.57 |
| Contributi | | Worl | | | | | | 18,810.05 |
| Suspense Refunds | | | •••• | •••• | •••• | | •••• | $234.37 \\ 22.90$ |
| | | | | •••• | •••• | •••• | •••• | |
| Total | Receip | pts | | •••• | •••• | •••• | ···· 4 | \$1,157,146.65 |
| | | | - | | | | | |
| | | | Pay | ment | 5. | | | \$ |
| Administra | | | | | | | | |
| Office Membe | Sectio | | •••• | ···· | | | ···· | 51,020.85 4.448.96 |
| Other | Sectio | | | | | | | 4,448.96 2,763.00 |
| Debt Serv Public Wo | ice orks au | nd Se | rvices | •••• | •••• | | | 140,096.04 239,028.94 |
| Building | and 3 | Equip | | Con | struc | | and | |
| Mainte Town Pla | nning | | | •••• •••• | | ···· | | 36,962.38 287,835.71 |
| Health Se | rvices | | | | | | | 77,535.63 |
| Vermin C Fire Cont | ontrol | | | | | | | 232.00 10,938.65 |
| Building (| Contro | 1 | | ••••• •••• | | | ···· | 10,314.68 |
| Library S Public We | ervice | | ad no | + abs | orbod | | | 5,811.53 2,591.72 |
| Plant and | . Tools | Purc | hased | | | | | 58,705.74 |
| Plant Ope | ration | not | alloca | ted | | •••• | | 5,077.30 12,941.00 |
| Materials Donations | | | | | | | | 1,998.91 |
| Other Wo | rks ar | nd Se | rvices | | •••• | •••• | •••• | 192,430.91 7,797.93 |
| All Other Refunds | Exper | ises | | ···· | | ···· | | 6,100.77 |
| | | | | | | | - | |
| Total | Expen | aiture | ···· | | •••• | •••• | •••• | \$1,154,632.65 |
| | | | SUN | IMAR | Y. | | | |
| D .144 D .1 | | | | | | | | 51 749 00 |
| Debit Bal Expenditu | | 1/7/19 per 8 | | ent | ···· | | | 51,742.00 1,154,632.65 |
| | | | | | | | | |
| Receipts : | as per | State | ement | | | | | 1,206,374.65 1,157,146.65 |
| | | | | | | | | \$49,228.00 |
| Debit Bal | ance : | | | | | | | |
| | <i>a</i> | 50/0/1 | 901 | | | •••• | | |
| | | | | | | | | |
| | ALAN | | IEET A | AS AI | 30th | | | |
| | | | IEET A | | 30th | JUN | | |
| B Current | ALAN(| CE SH | IEET A | AS AT Assets | 30th 3. | JUN | E, 19 \$ | 67. \$ |
| B Current | ALAN(Assets: y Deb | CE SH | ЕЕТ <i>А</i> | AS AI | 30th | JUN 5 67,3 | E, 19 | 67. \$ |
| E Current A Sundr Stocks | ALANG Assets: y Deb s on | CE SH tors Hand | ЕЕТ <i>А</i> | AS AT Assets | 30th 3. | JUN 5 67,3 | E, 19 \$ \$55.13 | 67. \$ |
| E Current A Sundr Stocks | ALANC Assets: y Deb s on ent Ass | tors Hand | IEET # | AS AT Assets | 30th 3. | JUN 67,3 11,1 | E, 19 \$ \$55.13 62.54 | 67. \$ |
| E Current A Sundr Stocks | ALANC Assets: y Deb s on ent Ass | tors Hand | IEET # | AS AT Assets | 30th | JUN 67,3 11,1 92,0 120,1 | E, 19 \$ 555.13 62.54 10.29 45.47 | 67. \$ 78,517.67 |
| E Current A Sundr Stocks Non-curre Trust Loan | ALANC Assets: y Deb s on ent Ass Fund Capita Capita | tors Hand sets: Banl 1 Ban 1 Bon | c A/c. k A/c. ids | AS AT Assets | 30th | JUN 67,3 11,1 92,0 120,1 20,0 | E, 19 \$ 555.13 62.54 10.29 45.47 00.00 | 67. \$ 78,517.67 |
| E Current A Sundr Stocks Non-curre Trust Loan Dant Plant Town | ALANG Assets: y Deb on ent Ass Fund Capita Capita Reser Plann | tors Hand sets: Banl 1 Ban 1 Bon | c A/c. k A/c. ids | AS AT Assets | 30th | JUN 67,3 11,1 92,0 120,1 20,0 7,5 | E, 19 55.13 62.54 10.29 45.47 00.00 57.22 | 67. \$ 78,517.67 |
| E Current A Sundr Stocks Non-curres Trust Loan Loan Plant Town Wor | ALANG Assets: y Deb s on ent Ass Fund Capita Capita Reser Plann ks | tors Hand sets: Banl 1 Ban 1 Bon ve Ba ing S | LEET A x A/c. k A/c. k A/c. ds nk A/ chemes | AS AT Assets | 30th 3. | JUN 67,3 11,1 92,0 120,1 20,0 7,5 | E, 19 \$ 555.13 62.54 10.29 45.47 00.00 | 67. \$ 78,517.67 |
| E Current J Sundr Stocks Non-curre Trust Loan Plant Town Wor Town A/c. | ALANG Assets: y Deb on ent Ass Fund Capita Capita Reser Plann ks Plann | tors Hand Banl Banl Ban Ban Ban Ban Ban Ban Ban Ban Ban Ban | LEET A x A/c. k A/c. ds nk A/c. chemes chemes | AS AT Assets | 30th 3. lous | JUN 67,3 11,1 92,0 120,1 20,0 7,5 20,5 | E, 19 55.13 62.54 10.29 45.47 00.00 57.22 | 67. \$ 78,517.67 |
| E Current A Sundr Stockr Trust Loan Loan Plant Town Mor Town A/c. Town | ALANG Assets: y Deb s on Fund Capita Capita Reser Plann ks Plann Plann Plann | tors Hand Sets: Banl Ban Ban Ban Ban Son Son Son Son Son Son Son Son Son So | EET A k A/c. k A/c. ds nk A/c. chemes cheme cheme | AS AT Assets | or 30th | JUN 67,3 11,1 92,0 120,1 20,0 7,5 20,5 11,2 | E, 19 \$ 555.13 62.54 10.29 45.47 000.00 57.22 518.36 254.60 | 67. \$ 78,517.67 |
| E Current A Sundr Stocks Non-curre Trust Loan Plant Town A/c. Town A/c. Town | ALANG Assets: y Deb on Fund Capita Capita Capita Reser Plann ks Plann Plann Plann Plann | tors Hand sets: Ban 1 Ban 1 Bon ve Ba ing Se ing Se | LEET A k A/c. k A/c. k A/c. ds nk A/ chemes cheme | AS AI Assets c. s Var 6 W 6A W | 7 30th 3. ious Vork Vork | JUN 67,3 11,1 92,0 120,1 20,0 7,5 20,5 11,2 5,1 | E, 19 55.13 62.54 10.29 45.47 900.00 57.22 518.36 254.60 49.12 | 67. \$ 78,517.67 |
| E Current A Sundr Stocks Non-curre Loan Loan Plant Town Mor Town A/c. Town A/c. | ALANG Assets: y Deb s on ent Ass Fund Capita Capita Reser Plann ks Plann """ Plann """ | tors Hand Banl Ban Ban Ban Ban San San San San San San San San San S | x A/c. k A/c. ds nk A/c. ds cheme cheme cheme | AS AI Assets c. s Var 6 W 6A W 9 W | 30th 3. Jous Vork Vork | JUN 67,3 11,1 92,0 120,1 20,0 7,5 20,5 11,2 5,1 | E, 19 \$ 555.13 62.54 10.29 45.47 000.00 57.22 518.36 254.60 | 67. \$ 78,517.67 |
| E Current A Sundr Stocks Non-curre Trust Loan Plant Town A/c. Town A/c. Town A/c. Town | ALANG Assets: y Deb on Fund Capita Capita Capita Reser Plann ks Plann Plann Plann Plann | tors Hand Banl Ban Ban Ban Ban San San San San San San San San San S | x A/c. k A/c. ds nk A/c. ds cheme cheme cheme | AS AI Assets c. s Var 6 W 6A W 9 W | 30th 3. Jous Vork Vork | JUN 67,3 11,1 92,0 120,1 20,0 7,5 20,5 11,2 5,1 13,4 | E, 19 55.13 62.54 10.29 45.47 900.00 57.22 518.36 254.60 49.12 | 67. \$ 78,517.67 |
| E Current A Sundr Stocks Non-curre Trust Loan Loan Plant Town A/c. Town A/c. Town A/c. Town A/c. Town Park | ALANC Assets: y Deb on Fund Capita Capita Reser Plann Plann Plann Plann Plann | tors Hand sets: Banh 1 Ban 1 Bon ve Ba ing S ing S ing S ing S ing S | x A/c. k A/c. k A/c. ds nk A/c. cheme cheme scheme scheme scheme | AS AI Assets \vdots \vdots \vdots \vdots \vdots \vdots \vdots \vdots \vdots \vdots | 30th 3. Jous Jork Jork Jork | JUN 67,3 11,1 92,0 120,1 20,0 7,5 20,5 11,2 5,1 13,4 | E, 19 \$ 555.13 62.54 10.29 45.47 00.00 57.22 518.36 254.60 49.12 490.55 | 67. \$ 78,517.67 |
| E Current A Sundr Stocks Non-curre Trust Loan Plant Town A/c. Town A/c. Town A/c. Town A/c. Town A/c. | ALANC Assets: y Deb s on Fund Capita Capita Reser Plann Plann Plann Plann Plann Plann | tors Hand Banl Banl Ban Ban Ban Ban Ban Saing S Constant Saing Saing S | CEET A | AS AT Assets c. s Var 6 W 6A W 6A W 9 W 2 Adv | 30th 3. Jous Jork Jork Jork | JUN 67,3 11,1 92,0 120,1 20,0 7,5 20,5 11,2 5,1 13,4 135,7 | E, 19 55.13 62.54 10.29 45.47 00.00 57.22 518.366 254.60 254.60 190.55 254.60 | 67. \$ 78,517.67 425,880.21 |
| E Current 2 Sundr Stocks Non-curre Trust Loan Plant Town Wor Town A/c. Town A/c. Town A/c. Town Parl Deferred Pensid Sundr | ALANC Assets: y Deb on Fund Capita Capita Reser Plann Plann Plann Plann Plann | tors Hand Sets: Banh I Ban I Ban I Ban I Ban I Ban Sen Septio | CA/C. k A/C. ds A/C. the second s | AS AT Assets c. c. c. c. c. c. c. c. c. c. c. c | or 30th 3. lous Vork Vork Vork Vork | 92,0 120,1 20,0 7,5 20,5 11,2 5,1 13,4 135,7 2,3 | E, 19 \$ 355.13 62.54 10.29 45.47 000.00 57.22 518.36 254.60 49.12 49.12 490.55 754.60 49.55 754.60 63.68 | 67. \$ 78,517.67 425,880.21 |
| E Current A Sundr Stocks Non-curre Trust Loan Loan Plant Town A/c. Town A/c. Town Parl Deferred Pensic Sundt | ALANC Assets: y Deb on Fund Capita Capita Reser Plann Plann Plann Plann Plann Capita Reser Superser Superser y Deb | tors Hand sets: Banh l Ban l Bon ing S ing S ing S ing S ing S Septic tors S | C A/c. k A/c. k A/c. ds nk A/c. cheme cheme scheme Scheme Scheme scheme cheme scheme scheme scheme | AS AT Assets c. s Var. e 6 W 6A W e Adv | 30th 3. lous 7ork 7ork 7ork rent ain- | 92,0 120,1 20,0 7,5 20,5 11,2 5,1 13,4 135,7 2,3 | E, 19 55.13 62.54 10.29 45.47 00.00 57.22 518.366 254.60 254.60 190.55 190. | 67. \$ 78,517.67 425,880.21 |
| E Current 1 Sundr Stocks Non-curre Trust Loan Plant Town A/c. Town A/c. Town A/c. Town A/c. Town Parl Deferred Pensid Sundr age | ALANC Assets: y Deb on Fund Capita Capita Reser Plann Plann Plann Plann Plann Sumers' y Deb y Deb | tors Hand sets: Banh l Ban l Bon ing S ing S ing S ing S ing S Septic tors S | CA/C. k A/C. ds A/C. the second s | AS AT Assets c. s Var. e 6 W 6A W e Adv | or 30th 3. lous Vork Vork Vork Vork | 5 JUN 67,3 11,1 92,0 120,1 20,0 7,5 11,2 20,5 11,2 5,1 13,4 135,7 2,3 6 | E, 19 \$ 355.13 62.54 10.29 45.47 000.00 57.22 518.36 254.60 49.12 49.12 490.55 754.60 49.55 754.60 63.68 | 67. \$ 78,517.67 425,880.21 |
| E Current A Sundr Stocks Non-curre Trust Loan Plant Town A/c. Town A/c. Town A/c. Town A/c. Town Parl Deferred Pensic Sundi age Sundr | ALANC Assets: y Deb s on Fund Capita Capita Reser Plann Plann Plann Plann Plann Plann Plann Soners' y Deb y Deb nage | tors Hand sets: Banl 1 Ban Ve Ba ing S ing S in | C A/c. k A/c. k A/c. ds nk A/c. chemes cheme che | AS AT Assets s Var. c. s Var. s Var. v Var. s Var. s Var. s Var. s Var. s Var. s Var. | 30th 3. Jous York York York Rdin- Rd. | 5 JUN 67,3 11,1 92,0 120,1 20,0 7,5 11,2 20,5 11,2 5,1 13,4 135,7 2,3 6 | E, 19 55.13 62.54 10.29 45.47 10.29 45.47 254.60 254.60 49.12 190.55 54.60 63.68 555.88 | 67. \$ 78,517.67 425,880.21 |
| E Current 1 Sundr Stocks Non-curre Trust Loan Plant Town A/c. Town A/c. Town A/c. Town A/c. Town Parl Deferred Pensid Sundr age | ALANC Assets: y Deb s on Fund Capita Capita Reser Plann Plann Plann Plann Plann Plann Plann Soners' y Deb y Deb nage | tors Hand sets: Banl 1 Ban Ve Ba ing S ing S in | C A/c. k A/c. k A/c. ds nk A/c. chemes cheme che | AS AT Assets s Var. c. s Var. s Var. v Var. s Var. s Var. s Var. s Var. s Var. s Var. | 30th 3. Jous York York York Rdin- Rd. | 5 JUN 67,3 11,1 92,0 120,1 20,0 7,5 11,2 20,5 11,2 5,1 13,4 135,7 2,3 6 | E, 19 55.13 62.54 10.29 45.47 10.29 45.47 254.60 254.60 49.12 190.55 54.60 63.68 555.88 | 67. \$ 78,517.67 425,880.21 |
| E Current A Sundr Stocks Non-curre Trust Loan Plant Town A/c. Town A/c. Town A/c. Town A/c. Town Parl Deferred Pensic Sundt Draf Reserve F Fund Fixed Ass | ALANC Assets: y Deb s on Fund Capita Capita Capita Reser Plann Plann Plann Plann Plann Plann Y Deb y Deb y Deb nage y Deb nage | tors Hand sets: Banl 1 Ban 1 Bon ve Ba ing S ing S ing S ing S ing S Septic tors S septic tors ing sources tors ing sources ing sources ing S ing S in | CA/C. k A/c. k A/c. ds nk A/c. cheme | AS AT Assets c. s. Var: e. 6 W 6A W e. Ad t. Dr; nson t. Res | 30th 3. Jous York York York Rdn. Rd. | JUN 67,3 11,1 92,0 120,1 20,0 5,1 13,4 135,7 2,3 6 6,6 | E, 19 \$ 555.13 62.54 45.47 45.47 254.60 49.12 490.55 754.60 63.68 555.88 557.82 10.29 49.12 10.55 54.60 10.55 55.460 10.55 10.55 10.29 10.55 10.29 10.55 10.55 10.55 10.55 10.59 | 67. \$ 78,517.67 425,880.21 9,637.55 7,557.22 |
| E Current A Sundr Stocks Non-curre Trust Loan Plant Town Wor A/c. Town A/c. Town A/c. Town A/c. Town Pari Deferred Pensid Sundr age Sundr Beserve F Fund Fixed Ass Freeh | ALANG Assets: y Deb s on Fund Capita Capita Reser Plann Plann Plann Plann Plann Plann Ylann Ylann Plann Sumers' y Deb thage | tors Hand sets: Banl 1 Ban 1 Bon ve Ba ing S ing S ing S ing S ing S Septic tors S septic tors ing sources tors ing sources ing sources ing S ing S in | LEET A c A/c. k A/c. ds nk A/c. chemes scheme scheme scheme scheme | AS AT Assets c. s. Var.: c. s. Var.: c. c. c. c. c. s. Var.: c. c. s. Var.: t. Dr. s. t. Dr. t. Dr. t. Dr. t. Dr. t. Dr. t. Dr. t. Dr. t. Dr. t. Dr. t. | 3 30th 5. | JUN (67,3) 11,1 92,0 7,5 20,5 11,2 5,1 13,4 135,7 2,3 6 6,6,6 138,8 | E, 19 \$ 555.13 62.54 10.29 45.47 00.00 254.60 49.12 190.55 754.60 663.68 355.88 355.88 317.99 003.57 | 67. \$ 78,517.67 425,880.21 9,637.55 7,557.22 |
| E Current 1 Sundr Stock: Non-curre Trust Loan Plant Town A/c. Town A/c. Town A/c. Town A/c. Town Part Deferred Pensid Sundr age Sundr Draf Fund Fixed Ass Freeh Buildi Furni | ALANC Assets: y Deb s on Fund Capita Capita Reser Plann Plann Plann Plann Plann Plann Y Deb y Deb y Deb und C ets old Lan ng | CE SH tors Hand sets: Banl l Banl ve Ba ing S ing S ing S ing S ing S septid tors S tors S ing S | LEET A t A/c. k A/c. ds nk A/c. ds chemes scheme scheme scheme t Tank hort S Tomllin | AS AT Assets s Var: c. s Var: e 6 W 6A W e Adv son t. Drn t Res. | 3 30th 3. | JUN \$ 67,3 11,1 92,0 7,5 20,5 11,2 5,1 13,4 135,7 2,3 6 6,6 138,9 208,4 47,9 | E, 19 \$ 555.13 555.13 555.13 555.13 555.13 602.54 40.00 57.22 518.366 254.600 49.12 190.55 555.88 555.8 | 67. \$ 78,517.67 425,880.21 9,637.55 7,557.22 |
| E Current A Sundr Trust Loan Plant Town A/c. Town A/c. Town A/c. Town A/c. Town Part Deferred Sundr age Sundr Jral Fixed Ass Freud Fund | ALANG Assets: y Deb s on Fund Capita Capita Reser Plann Plann Plann Plann Plann Plann Sum Plann Cum Plann Cum Plann Cum tassets: y Deb Inage und C Sum tassets: y Deb Inage und C Sum tassets: y Deb Inage Sum tassets: and Capita Plann Cum tassets: y Deb Inage Sum tassets: and Cum tassets: y Deb Sum tassets: y Deb Sum | tors Hand sets: Banl l Ban l Ban ye Ba ing S ing S in | EET A c A/c. k A/c. ds nk A/c. chemes scheme | AS AT Assets c. s. Var. c. s. Var. c. c. c. c. c. c. c. s. var. t. Dra son t. t. Dra son t. t. Res. | 3 30th 5. Lous Vork Vork Vork rent ain- Rd. erve | JUN (67,3) 11,1 20,0 7,5 20,5 11,2 5,1 13,4 135,7 (6,6 6,6,6 138,9,8 286,4 47,9,9 190,2 | E, 19 555.13 555.13 555.13 62.54 45.47 10.29 45.47 251.60 254.60 49.12 290.55 754.60 63.68 555.88 317.99 903.57 88.73 806.18 90.25 90.55 | 67. \$ 78,517.67 425,880.21 9,637.55 7,557.22 |
| E Current 1 Sundr Stock: Non-curre Trust Loan Plant Town A/c. Town A/c. Town A/c. Town A/c. Town Part Deferred Pensid Sundr age Sundr Draf Fund Fixed Ass Freeh Buildi Furni | ALANC Assets: y Deb s on Fund Capita Capita Reser Plann Plann Plann Plann Plann Plann Y Deb y Deb y Deb und C ets old Lan ng | CE SH tors Hand sets: Banl l Banl ve Ba ing S ing S ing S ing S ing S septid tors S tors S ing S | LEET A t A/c. k A/c. ds nk A/c. ds chemes scheme scheme scheme t Tank hort S Tomllin | AS AT Assets s Var c. s Var 6 W 6A W e Adv t Reson t Reson | 3 30th 3. | JUN (67,3) 11,1 20,0 7,5 20,5 11,2 5,1 13,4 135,7 (6,6 6,6,6 138,9,8 286,4 47,9,9 190,2 | E, 19 \$ 555.13 555.13 555.13 555.13 555.13 602.54 40.00 57.22 518.366 254.600 49.12 190.55 555.88 555.8 | 67. \$ 78,517.67 425,880.21 9,637.55 7,557.22 |
| E Current J Sundr Trust Loan Plant Town A/c. Town A/c. Town A/c. Town A/c. Town A/c. Town Parl Deferred Pensid Sundr Drai Beserve F Frund Fixed Ass Freeh Buildi Furni Plant Tools | ALANC Assets: y Deb s on Fund Capita Capita Capita Reser Plann Plann Plann Plann Plann Plann Plann Plann Plann Control Plann Plann Plann Plann Plann Capita | tors Hand sets: Banl 1 Ban 1 Ban ve Ba ing S ing S in | EET A c A/c. k A/c. ds nk A/c. chemes scheme | AS AT Assets c. s. Var. c. s. Var. c. c. c. c. c. c. c. s. var. t. Dra son t. t. Dra son t. t. Res. | 3 30th 5. Lous Vork Vork Vork rent ain- Rd. erve | JUN (67,3) 11,1 20,0 7,5 20,5 11,2 5,1 13,4 135,7 (6,6 6,6,6 138,9,8 286,4 47,9,9 190,2 | E, 19 555.13 555.13 555.13 62.54 45.47 10.29 45.47 251.60 254.60 49.12 290.55 754.60 63.68 555.88 317.99 903.57 88.73 806.18 90.25 90.55 | 67. \$ 78,517.67 425,880.21 9,637.55 7,557.22 |
| E Current J Sundr Trust Loan Plant Town A/c. Town A/c. Town A/c. Town A/c. Town A/c. Town Parl Deferred Pensid Sundr Drai Beserve F Frund Fixed Ass Freeh Buildi Furni Plant Tools | ALANG Assets: y Deb s on Fund Capita Capita Reser Plann Plann Plann Plann Plann Plann Sum Plann Cum Plann Cum Plann Cum tassets: y Deb Inage und C Sum tassets: y Deb Inage und C Sum tassets: y Deb Inage Sum tassets: and Capita Plann Cum tassets: y Deb Inage Sum tassets: and Cum tassets: y Deb Sum tassets: y Deb Sum | tors Hand sets: Banl 1 Ban 1 Ban ve Ba ing S ing S in | C A/c. k A/c. k A/c. chemes cheme cheme scheme scheme scheme scheme cheme scheme scheme scheme uipme nery | AS AT Assets c. s Var: c & 6 W 6 A W e Adv t. Dr; t. Ress. | 30th 3. lous York York York Rd erve | JUN (67,3) 11,1 20,0 7,5 20,5 11,2 5,1 13,4 135,7 (6,6 6,6,6 138,9,8 286,4 47,9,9 190,2 | E, 19 555.13 555.13 555.13 62.54 45.47 10.29 45.47 251.60 254.60 49.12 290.55 754.60 63.68 555.88 317.99 903.57 88.73 806.18 90.25 90.55 | 67. \$ 78,517.67 425,880.21 9,637.55 7,557.22 648,213.38 |
| E Current J Sundr Trust Loan Plant Town A/c. Town A/c. Town A/c. Town A/c. Town A/c. Town Parl Deferred Pensid Sundr Drai Beserve F Frund Fixed Ass Freeh Buildi Furni Plant Tools | ALANC Assets: y Deb s on Fund Capita Capita Capita Reser Plann Plann Plann Plann Plann Plann Plann Plann Plann Control Plann Plann Plann Plann Plann Capita | tors Hand sets: Banl 1 Ban 1 Ban ve Ba ing S ing S in | EET A t A/c. k A/c. chemes scheme scheme Scheme Tank hort S Tomllin : Plant uipme nery | AS AT Assets c. s Var: c & 6 W 6 A W e Adv t. Dr; t. Ress. | 3 30th 5. Lous Vork Vork Vork Rd. erve | JUN (67,3) 11,1 120,1 20,0 7,5 20,5 11,2 5,1 13,4 135,7 (6,6,6 (6,6,6 (138,9) 208,4 47,9 190,2 2,6 (138,9) 2,0,5 (138,9) 2,0,5 (14,1) (15,1) (| E, 19 555.13 555.13 62.54 45.47 62.54 45.47 54.60 49.12 190.55 54.60 49.12 190.55 555.88 63.68 555.88 617.99 903.57 88.73 906.18 903.57 88.73 906.18 90.25 555.88 903.57 907.88 199.99 199 | 67. \$ 78,517.67 425,880.21 9,637.55 7,557.22 648,213.38 \$1,169,806.03 |
| E Current 1 Sundr Stock: Non-curre Trust Loan Plant Town A/c. Town A/c. Town A/c. Town Part Deferred Fensid Sundr age Sundr Toral | ALANC Assets: y Deb s on Fund Capita Capita Reser Plann Plann Plann Plann Plann Plann Plann Y Deb y Deb y Deb ners' y Deb ners' s on ets ond Capita Assets | CE SH tors Hand sets: Banl l Ban ve Ba ing S ing S ing S ing S ing S septid tors S ing S i | EET A t A/c. k A/c. chemes scheme scheme Scheme Tank hort S Tomllin : Plant uipme nery | AS AT Assets c. s. Var: c. c. c. c. c. c. c. c. c. c. c. c. c. | 3 30th 5. Lous Vork Vork Vork Rd. erve | JUN (67,3) 11,1 20,0 7,5 20,5 11,2 5,1 13,4 135,7 2,3 6 6,6 6,6 (138,6 286,4 47,9 190,2 2,6 (190,1) 190,2 1 | E, 19 555.13 555.13 555.13 62.54 45.47 10.29 45.47 20.00 10.29 45.47 20.00 10.29 45.4 20.40 49.12 20.15 554.60 49.12 20.15 554.60 663.68 555.88 817.99 003.577 88.73 006.18 20.56 555.68 | 67. \$ 78,517.67 425,880.21 9,637.55 7,557.22 648,213.38 \$1,169,806.03 \$ |
| E Current J Sundr Stocks Non-curre Trust Loan Plant Town A/c. Town A/c. Town A/c. Town A/c. Town Corred Pensid Sundr Deferred Pensid Sundr Draf Reserve F Fund Fixed Ass Freeh Buildi Furni Plant Tools Total | ALANG Assets: y Deb s on Fund Capita Capita Capita Reser Plann Plann Plann Plann Plann Plann Plann Plann Plann Capita Cap | CE SH tors Hand Banl I Ban I Bon ve Ba ing S ing S in | Lia Bank | AS AT Assets S Var. S Var. S Var. S Var. S Var. T. Dra S Var. T. Dra S Var. S Var | 30th | JUN (67,3) 11,1 20,0 7,5 20,5 11,2 5,1 13,4 135,7 2,3 6 6,6 (138,5 268,4 47,9 190,2 2,6 (138,5) 20,5 (138,5) 20,5 (14,1) (15,2) (15,1) (15,2) | E, 19 \$ 10.29 45.47.22 518.366 554.60 49.12 49.0.55 554.60 663.68 555.88 55 | 67. \$ 78,517.67 425,880.21 9,637.55 7,557.22 648,213.38 \$1,169,806.03 \$ |
| E Current 1 Sundr Stocks Non-curre Trust Loan Plant Town A/c. Town A/c. Town A/c. Town A/c. Town Part Deferred Fensid Sundr age Sundr Drai Reserve F Fund Fixed Ass Freeh Buildi Furni [†] Plant Tools Total | ALANC Assets: y Deb s on Capita Capita Capita Reser Plann Plann Plann Plann Plann Plann Plann Plann Cones Plann Assets: y Deb y Deb nage und C mets and Lang ture an and I Assets | CE SH tors Hand sets: Banl l Ban ve Ba ing S ing S ing S ing S ing S ing S sets Septic tors S ing S in | EET A c A/c. k A/c. chemes scheme | AS AT Assets c. s. Var: c. s. Var: c. c. s. Var: c. de Var: c. de Var: c. de Var: c. de Var: c. de Var: c. de var: de var: c. de var: c. de var: c. de var: c. de var: c. de var: c. de var: c. de var: c. de var: c. de var: c. de var: c. de var: de var: de var: de var: de var: de var: de var: de var: de var: de var: de var de var: de var: de var: de var: de var: de var: de var: de var: de var: de var: de var de var: de var: de var: de var: de var: de var: de var: de var: de var de var: de var: de var: de var: de var de var: de var de var de var de var de var: de var de var: de var de var de var de var de var de var de var de var de var de var de var de var de var de var de var de var de va de var de var de var de var de var de var de var de va de var de va de va va de va de va va de va de va va v de va va v de va va v de va va v de va va v de va v de va v v de va v v v v v v v v v v v v v v v v v v | 3 30th 5. Lous Vork Vork Vork rent Rd. erve ess. | JUN (67,3) 11,1 120,1 20,0 7,5 20,5 11,2 5,1 13,4 135,7 2,3 6 6,6 138,9 208,4 47,9 190,2 2,6 49,2 2,4 | E, 19 \$ 155.13 155.13 155.13 155.13 155.13 155.13 155.13 155.13 155.13 155.13 100.29 145.45 100.29 100.55 100. | 67. \$ 78,517.67 425,880.21 9,637.55 7,557.22 648,213.38 \$1,169,806.03 \$ |
| E Current 1 Sundr Stocks Non-curre Trust Loan Plant Town A/c. Town A/c. Town A/c. Town A/c. Town Part Deferred Pensid Sundr age Sundr Toral Fixed Ass Freeh Buildi Fund Fixed Ass Freeh Sundr Tools | ALANC Assets: y Deb on Fund Capita Capita Reser Plann Plann Plann Plann Plann Plann Plann Plann Plann Curr Plann Plann Curr Plann Plann Curr Plann Plann Curr Plann Curr Plann Assets Duers' y Deb tann Assets Curr Curr Plann Curr Plann Plann Curr Plann Plann Curr Plann Curr Plann Curr Plann Curr Plann Assets Curr Curr Curr Plann Curr Plann Curr Plann Curr Plann Curr Plann Curr Curr Curr Plann Curr Plann Curr Plann Curr Plann Curr Plann Curr Curr Curr Curr Curr Curr Curr Cu | CE SH tors Hand sets: Banl 1 Ban ve Ba ing S ing | Lia Bank Bank | AS AT Assets c. s. Var.: c. s. Var.: v. s. v. s. v. v. v. v. v. v. v. v. v. v. v. v. v. | 3 30th 5. | JUN (67,3) 11,1 120,1 20,0 7,5 20,5 11,2 5,1 13,4 135,7 2,3 6 6,6 138,9 208,4 47,9 190,2 2,6 49,2 2,4 | E, 19 \$ 155.13 155.13 155.13 155.13 155.13 155.13 155.13 155.13 155.13 155.13 100.29 145.45 100.29 100.55 100. | 67. \$ 78,517.67 425,880.21 9,637.55 7,557.22 648,213.38 \$1,169,806.03 \$ |
| E Current A Sundr Trust Loan Plant Town Wor Town A/c. Town A/c. Town A/c. Town Part Deferred Fund Fired Ass Sundr age Sundr Freah Fund Fixed Ass Freah Buildi Furni Plant Tools Total | ALANG Assets: y Deb s on Fund Capita Capita Capita Reser Plann Plann Plann Plann Plann Plann Plann Plann Plann Plann Capita Capi | tors Hand sets: Banl Banl Ban Ban Ban Septic tors S Septic tors S Septic tors S and Contra Co | EET A c A/c. k A/c. k A/c. chemes scheme | AS AT Assets c. s Var. c S Var. c | 3 30th 5. Lous Vork Vork Vork Rd. erve | JUN (67,3) 11,1 92,0 120,1 20,0 7,5 20,5 11,2 5,1 13,4 135,7 2,3 6 6,6 6,6 (138,6,8 47,9 2,2,6 (199,2 2,4 49,2 2,4 110,1 110,1 100,2 10,2 100,2 | E, 19 555.13 555.13 555.13 555.13 555.13 555.13 555.13 10.29 45.47 57.22 518.366 254.60 49.12 490.55 754.60 754.60 754.60 754.60 663.68 555.88 517.99 903.577 903.577 903.577 887.73 877.74 | 67. \$ 78,517.67 425,880.21 9,637.55 7,557.22 648,213.38 \$1,169,806.03 \$ |

Non-current Liabilities: Trust Funds Held Plant Reserve Fund Town Planning Scheme No. 6 O/D Cash A/c.

| | | | | \$ | | \$ |
|--|--------------|--------------------------|---------------|----------------------------|-------------------|----------------------------------|
| Town Planning S Town Planning S Advent Park | Schem | e No. le No | . 9 | 5,149 13,490 135,754 | .12 .55 .60 | |
| Deferred Liability: Los | an Lie | ability | | | | 265.216.38 1,277,431.88 |
| Total Liabilities | | | | | - | \$1,615,958.78 |
| | | | | | - | |
| | SUA | IMAR | Y. | | | \$ |
| Total Liabilities Total Assets | ···· | | •••• •••• | , ž | | |
| Debit Balance to Mu | nicipa | d Acc | | | | 446,152.7 |
| ~ | - | | , | | | \$487,990.6 |
| | | | | | | |
| | | ST FU | | | | |
| · · · · · · · · · · · · · · · · · · · | | ceipts | | | | \$ |
| Bank Balance 1/7/196 Sundry Group Collec | etions | | | | | 32,948.3 17,136.9 |
| Deposits Unclaimed Wages | •••• •••• | | | ···· | | 3,300.0 341.6 |
| Tenders Sale of Land Town Planning Scher | ne 14 | Sale | Land | | | 2,060.0 3,168.0 |
| Unclaimed Wages Tenders Sale of Land Town Planning Scher Dept. of Public Works Prepaid Private Works Subdivisionel Bood W | -Con | t. to | Road | 5 | ···· | 4,300.0 41,081.9 |
| Subdivisional Road V Sundry amounts paid | VULKS | | | | | 207,978.5 347.3 |
| Total Receipts | | | | | | +010 000 0 |
| 10tal Leccipta | | | | | | |
| | Pay | yment | 5. | | | \$ |
| Sundry Group Collect Deposits Recouped Unclaimed Wages Pai | tion | •••• | | | ···· | 17,136.8 |
| Unclaimed Wages Pai | id Dof | | | | | 76.3 |
| Sale of Land Tenders Town Planning Scher | ne 14 | Sub. | Land | | | 3,168.0 |
| Dept. Public Works C Private Work inc. Apr Subdivisional Boad | proach | ies | aα C | onst. | •••• | 41,494.7 |
| Subdivisional Road V Sundry amounts recou | 11 01 100 | | | | | 149,980.0 1,361.4 |
| Bank Balance as at | 30/6/ | 1067 | | | | \$220,652.5 92, 0 10.2 |
| | | | | | | \$312,662.8 |
| Total Payments | •••• | | | | | |
| LOAN | CAPI | TAL 4 | ACCO | UNT. | | |
| | | eceipts | 5. | | | \$ |
| Bank Balance as at Cash and Bonds | 1/7/19 | 66: | | | | 75,746.7 |
| Loans Raised—65 | •••• | •••• | | | | 70,000.0 |
| 66 67 | 7272 | | | ···· | ···· | 48,000.0 |
| 68 68 | $(1) \\ (2)$ | ···· | | | | 100,000.0 |
| 69 | | •••• | | | | 10,000.0 |
| Total Receipts | •••• | | | | | \$435,746.7 |
| | Pa | yment | s. | | | ¢ |
| Loan moneys spent Balance as at 30/6/19 | during | | | | | \$ 295,601.2 140,145.4 |
| Total Payments | | | | •••• | | |
| 10tai 1 ayiileinta | •••• | •••• | | | •••• | φ100,110. |
| OVERDRAFT ADVA | SCHE | ACCO EME N eccipts | o. 6. | town | ΡL | ANNING |
| Contributions to Ope | | - | | | | \$ 60,876.0 |
| Contributions to Dra | linage | • . | | ···· ···· | | 111.6 |
| Total Receipts | | | | | | \$60,987.6 |
| | Pa | yment | s. | | | |
| Bank Balance 1/7/196 | 56 | | | | | 65,451.8 |
| Bank Balance 1/7/196 Works Bank Charges and Ir Sundry Expenses | iterest | t | | | | 3,129.3 |
| Sundry Expenses | | | | | | |
| Total Expenditure Less Receipts | e | •••• | | | | |
| Overdraft as at 30/6/ | /1967 | | | | | \$11,254.6 |
| OVERDRAFT ADVA | ANCE | ACCO ME No | UNT 0. 6A. | town | PI | ANNING |
| Contribution to Sche | \mathbf{R} | eceipts | | | | \$144,501.3 |
| COMULTINGUIOII IO SCILE | | | | | | φετη,001.c |
| | | yment | | | | \$ |
| Balance as at 1/7/1966 Legal Expenses | j | | | | | 25.2 |
| Bank Charges and In Taxation Dent Fees | iterest | t | | | | 4,655.7 |
| Balance as at 1/7/1966 Legal Expenses Bank Charges and Ir Taxation Dept. Fees Survey Fees Title Office Fees | | | | ····· ····· ····· | ···· | 3,467.4 |
| Road Construction an | na Dr | ainage | | ···· | | 96,227.0 |
| Sundry Expenses | | | | | | |
| | | | | | | 140 650 5 |

....

.....

....

....

....

....

....

....

149,650.51 144,501.39

\$5,149.12

Total Expenditure Less Receipts

Overdraft as at 30/6/1967

92,010.29 7,557.22

11,254.60

OVERDRAFT ADVANCE ACCOUNT TOWN PLANNING

| | COLLE | ME NO | J. 9. | | | | | |
|--|---|---------------|----------------|---------------|-------|--|--|--|
| Sale of Lot 76 | | ceipts | | | | \$2,660.00 | | |
| Payments. | | | | | | | | |
| Balance as at 1/7/1966 Bank Fees and Intere | st | | | | | \$ 14,972.13 825.62 | | |
| Half cost Vahland A Sundry Expenses | venue | •••• | | •••• | | 236.00 116.80 | | |
| Total Expenditure Less Receipts | | | ···· | | | 16,150.55 2,660.00 | | |
| Overdraft as at 30/6/ | 1967 | | | | | \$13,490.55 | | |
| OVERDRAFT ADV | OVERDRAFT ADVANCE ACCOUNT ADVENT PARK ACCOUNT. | | | | | | | |
| | Re | ceipts | | | | | | |
| and the second second | | | • | | | | | |
| Gross Receipts for Sa | | | | | | \$106,950.00 | | |
| Gross Receipts for Sa | le of | | | | | | | |
| Balance as at 1/7/1966 | le of Pay | Land | | | | \$ 92,373.36 | | |
| Balance as at 1/7/1966 Land Purchase | le of Pay | Land ments | 5. | •••• | | \$ 92,373.36 120,000.00 | | |
| Balance as at 1/7/1966 Land Purchase Survey Fees Road Construction | le of Pay | Land ments | 3. | | | \$ 92,373.36 | | |
| Balance as at 1/7/1966 Land Purchase Survey Fees Road Construction Metro. Water Supply | le of Pay | Land ments | 3. | | | \$ 92,373.36 120,000.00 265.30 16,186.89 1,879.00 | | |
| Balance as at 1/7/1966 Land Purchase Survey Fees Road Construction Metro. Water Supply Bank Charges and In | le of Pay terest | Land ments | 5. | ···· ···· | | \$ 92,373.36 120,000.00 265.30 16,186.89 1,879.00 7,938.99 | | |
| Balance as at 1/7/1966 Land Purchase Survey Fees Road Construction Metro. Water Supply | le of Pay terest | Land ments | 3. | | | \$ 92,373.36 120,000.00 265.30 16,186.89 1,879.00 | | |
| Balance as at 1/7/1966 Land Purchase Survey Fees Road Construction Metro. Water Supply Bank Charges and In Costs on Sale of Land | le of Pay terest | Land ments | 3. | ····· ···· | ····· | \$ 92,373.36 120,000.00 265.30 16,186.89 1,879.00 7,938.99 4,025.26 | | |

certify that the figures and particulars above are We correct.

E. CLARK, President.

N. I. DAWKINS, Shire Clerk.

Dated this 31st day of October, 1967.

I certify having examined the Books and Accounts of the Shire of Canning; also compared the Statement of Re-ceipts and Payments, and the Assets and Liabilities, also supporting statements, and found same to be correct, in accordance with the Books, Accounts and Documents pro-duced.

J. PARROTT, Government Auditor and Inspector.

SHIRE OF COLLIE.

STATEMENT OF RECEIPTS AND PAYMENTS FOR THE YEAR ENDED 30th JUNE, 1967.

| Receipts. |
|-----------|
|-----------|

| 1000000000 | | • |
|-----------------------------------|---|--------------|
| Rates | | \$ |
| | • •••• •••• | 68,052.60 |
| Licenses | | 92,868.45 |
| Government Grants and Recoups | | 30,252.78 |
| Central Road Trust Fund | | 41,063.75 |
| Income from Property | | 16,573.73 |
| Sanitation Charges | | 25,053.35 |
| Fines and Penalties | | 3,892.30 |
| Comotory Bossints | | 762.30 |
| Vormin Dessints | | |
| Othor Haar | • •••• •••• | 3.65 |
| | • •••• •••• | 1,359.96 |
| All Other Revenue | | 7,098.68 |
| | - | |
| Total Receipts | | \$286,981.55 |
| | - | |
| | | |
| Payments. | | |
| | \$ | \$ |
| Administration: | | , |
| Staff Section | | 29.545.63 |
| Enquiry Expenses | | 1,072.71 |
| Members' Section | • | 5,034.18 |
| Debt Section | • | |
| | | 27,894.65 |
| | , | |
| Roads and Bridges, etc | | 94,655.95 |
| River Improvements | | 1,787.91 |
| Health Services | - · · · · · · · · · · · · · · · · · · · | 4,913.33 |
| Sanitation | | 22,328.19 |
| Prevention of Diseases: Immuniza- | - | - |
| tion Clinic | | 209.51 |
| All Other Expenditure | | 467.80 |
| Vermin Services | | 807.14 |
| | | |
| m | | 839.33 |
| A | • | 12,013.88 |
| Cemetery | | 961.68 |
| Public Works Overhead | | |
| Less Allocated to Works | 17,508.95 | |
| | | |
| Plant, Machinery and Tools Pur- | - | |
| chased | | 5,512.50 |
| Plant and Machinery Operating | g | |
| Costs | 15 094 70 | |
| Less Allocated to Works and Ser- | | |
| | 15 004 80 | |
| vices | 10,034.70 | |
| Mataniala Dumahasad | 0.010.00 | |
| Materials Purchased | | |
| Less Allocated to Works | 8,207.06 | |
| | | 411.17 |
| Payment to C.R.T. Fund | | 24,988.00 |
| Payment to Railway Crossing Pro- | - | |
| tection Fund | | 439.50 |
| Donations and Grants | | 2.103.77 |
| All Oth an Ermon ditamo | | 5,241.36 |
| All Other Expenditure | • | 0,211.00 |
| Total Baymonts | - | ¢9/1 998 10 |
| Total Payments | | \$241,228.19 |
| | - | |

SUMMARY.

| DOWININIT. | | ¢ |
|-----------------------------------|------|------------------------------|
| Debit Balance 1/7/66 | | 39,161.07 |
| Add Payments as per Statement | | 241,228.19 |
| Less Receipts as per Statement | | 280,389.26 286,981.55 |
| Balance 30th June, 1967 (Surplus) | •••• | \$6,592.29 |
| | | |

BALANCE SHEET AS AT 30th JUNE, 1967. Assets

| - | л | | | | | \$ |
|------------------------------------|-------|---------|------------|-------|------|-------------------------|
| Current Assets: Cash and Bank B | alanc | esM | unici | pal F | und | 6,592.29 |
| Sundry Debtors | | | | | | 19,050.98 |
| | •••• | | | | | 14,395.12 |
| Non-current Assets | | | | | | 15,470.42 |
| Deferred Assets | •••• | | •••• | | •••• | 33,567.05 |
| Other Assets Fixed Assets | •••• | | | •••• | •••• | 58,339.18 376,514,50 |
| Fixed Assets | | •••• | | | | 370,314.30 |
| | | | | | - | \$523,929.54 |
| | Lia | bilitie | s . | | | |
| | | | | | | \$ |
| Current Liabilities | | | | | | 62,985.25 |
| Non-current Liabilities | S | | | | | 6,774.06 |
| Deferred Liabilities | •••• | | | | | 148,565.25 |
| | | | | | | \$218,324.56 |
| | SUN | MAR. | Y. | | | |
| Total Assets | | | | | | 523,929.54 |
| Total Liabilities | | | | | | 218.324.56 |
| Municipal Accumulatio | on Ae | ccount | ; Sur | plus | | \$305,604.98 |

Contingent Liability.—The amount of interest included in Loan Debentures issued payable over the life of the Loans, and not shown under the heading of Loan Liability is approximately \$33,486, of which \$424 relates to a Govern-ment guaranteed loan.

We hereby certify that the figures and particulars above are correct.

ROBERT G. PIKE, President.

R. C. H. HOUGH, Shire Clerk.

I have examined the books and accounts of the Shire of Collie for the year ended 30th June, 1967. I certify that the Annual Statements mentioned above correspond to the books of account, vouchers, and docu-ments submitted for audit and are in my opinion correct, subject to my report.

R. R. MARTIN, Government Inspector of Municipalities.

SHIRE OF RAVENSTHORPE. STATEMENT OF RECEIPTS AND PAYMENTS FOR THE YEAR ENDED 30th JUNE, 1967. Receints

| Receipts. | | | | | | | |
|-------------------------|---------|------------|--------|------|--------|-------|--------------|
| | | | | | | | \$ |
| Rates | | | | | | | 29,149.55 |
| . . | | | | | | | 17,301.75 |
| Government | | | coups | | | | 30,190.91 |
| Central Road | d Tru | st Fund G | rants | | | | 11,646.25 |
| Income from | | | | | | | 2,443.65 |
| | Charg | | | | | | 3,774.94 |
| | | | | | | | 14.00 |
| ** · · · | | | | | | | 49.80 |
| | | | | | | | 260.00 |
| | Receip | te | | | | | 1.723.22 |
| An Oblier 1 | recerb | ts | •••• | | | | |
| ٩۵ | | | | | | | 96,554.07 |
| Electric Light Suspense | | | | | | | 11,960.03 |
| Electric Ligi | n su | spense | •••• | •••• | | | 11,000.00 |
| mate | 1 10 00 | ainte | | | | | \$108,514.10 |
| Tota | I Reco | eipts | •••• | ···· | | •••• | \$100,014.10 |
| | | | | | | | |
| Payments. | | | | | | | |
| Administrati | ion: | | | | \$ | | \$ |
| Staff Se | ction | | | | | | 8,459.23 |
| Members | | ection | | | | | 1,117.52 |
| Debt Servic | | | | | | | 18,589.12 |
| Public Work | čs and | 1 Services | | | | | 45,378.58 |
| Health Serv | | | | | | | 3,397.44 |
| Vermin Serv | | | | | | | 557.59 |
| Bush Fire | | | | | | | 1,021.38 |
| Traffic Cont | | | | | | | 820.00 |
| | | | | | | | 153.45 |
| Cemetery Public Work | ··· 070 | | | | 5,60 | 79 | |
| Public Work | | Works | | | 5,60 | | |
| Less Allocat | ea ic | WOIKS | •••• | | 0,00 | | |
| Discussion of D | Teela | Purchased | | | | | 627.58 |
| | | Furchaseu | •••• • | | 34,210 | 1 20 | 011.00 |
| Operation C | OSTS . | Worling | | •••• | 34,210 | | |
| Less allocat | ed to | Works | | •••• | 04,210 | 0.20 | |
| | | | | - | 1.423 | 2 1 5 | |
| | urcha | | •••• | | 1.01 | | |
| Less allocat | ed to | works | •••• | •••• | 1,01. | 1.15 | 412.00 |
| | ~ | | a m- | | | | 412.00 |
| Payment to | o Cei | ntral Roa | α 11 | ust | | | 10,630.00 |
| | | | | •••• | | | |
| Donations a: | | | | •••• | | | 1,253.57 |
| All oher Ex | pendi | ture | | •••• | | | 1,281.43 |
| | | | | | | - | |
| | | | | | | | 93,698.89 |
| Electric Ligh | at Su | spense | | | | | 9,970.36 |
| - | | | | | | - | |
| | rotal | Payments | | | | | \$103,669.25 |
| | | - | | | | - | |

| SUMMARY. | | | | | | | | | | | | |
|---|--------|---------|---------|---------|----------------|---|--|--|--|--|--|--|
| Balance 1st July, 1966 Electric Light Fund Municipal Fund | | ···· | | ···· | Cr. Dr | \$ 5,808.03 5,321.57 | | | | | | |
| Plus Receipts | | | | | Cr. | 486.46 108,514.10 | | | | | | |
| Less Payments | | •••• | | | | 109,000.56 103,669.25 | | | | | | |
| | | | | | Cr. | \$5,331.31 | | | | | | |
| Consisting of— Electric Light Fun Municipal Fund | .d | | | | Cr. Dr. | 7,797.70 2,466.39 | | | | | | |
| Credit Balance 30th J | une, 1 | 967 | | | Cr. | \$5,331.31 | | | | | | |
| BALANCE SH | | S AT | 30th | JUN | E, 196 | 7. | | | | | | |
| Current Assets: Cash at Bank Sundry Debtors Stock in Hand Non-current Assets: | | | ····· | | \$ | \$ 5,331.31 5,116.38 524.96 | | | | | | |
| Trust Fund Loan Capital Fun | d | ···· | | | 80.60 08.05 | 17,188.65 | | | | | | |
| Deferred Assets: W.A Loan No. 6 Fixed Assets: | | •···· | • | | | 3,682.38 | | | | | | |
| Land, Buildings, I Equipment | | | | | | 96,601.43 | | | | | | |
| Electricity undert | aking | | st- | | | 4,397.35 | | | | | | |
| Total Assets | ···· | | | | | \$132,842.46 | | | | | | |
| A | Lia | bilitie | 8. | | | | | | | | | |
| Current Liabilities: Sundry Creditors Deposits Electric Light Sus Deferred Liabilities: I | pense | | Char | ges | and | \$ 3,239.31 7,797.70 81,552.18 | | | | | | |
| Total Liabiliti | ies | •···· | •••• | •••• | | \$92,589.19 | | | | | | |
| | SUM | IMAR | Y. | | | ¢ | | | | | | |

 State
 <th

Municipal Accumulation Account (Surplus) Cr. \$40,253.27

Contingent Liability: Interest on Loans \$24,162 (including \$1,192 relating to a Government guaranteed Loan).

We certify the above figures to be correct.

CHAS. R. GIBSON, President.

A. J. PEDDER, Shire Clerk.

I have examined the books and accounts of the Shire of Ravensthorpe for the year ended 30th June, 1967. I certify that the Annual Statements mentioned above correspond with the books of account, vouchers and documents submitted for audit and are, in my opinion, correct subject to my report.

R. MARSHALL, Government Inspector of Municipalities.

LOCAL GOVERNMENT ACT, 1960. Town of East Fremantle. Notice of Intention to Borrow. Proposed Loan (No. 66) of \$35,000.

PURSUANT to section 610 of the Local Government Act, 1960, the Town of East Fremantle hereby gives notice that it proposes to borrow, by the sale of debentures, money on the following terms and for the following purposes: \$35,000 for 20 years with interest not exceeding \$6.25 per cent. per annum, repayable at the Commonwealth Trading Bank, Palmyra, by 40 equal half-yearly instalments of principal and interest. Purpose: Building additions to premises leased by the Swan Yacht Club at Riverside Road, East Fremantle.

Plans, specifications, an estimate of the cost thereof, and statement required by section 609 are open for inspection of ratepayers at the office of the Council, East Fremantle, between the hours of 9 a.m. and 4 p.m. Mondays to Fridays, and for 35 days after publication of this notice.

The Swan Yacht Club has undertaken to pay sufficient rent to meet the half-yearly instalments of principal and interest; therefore no loan rate will be struck in connection with this loan.

Dated this 25th day of March, 1968.

V. ULRICH,

Mayor. M. G. COWAN, Town Clerk.

LOCAL GOVERNMENT ACT, 1960.

Town of East Fremantle.

Notice of Intention to Borrow.

Proposed Loan (No. 67) of \$15,000.

PURSUANT to section 610 of the Local Government Act, 1960, the Town of East Fremantle hereby gives notice that it proposes to borrow, by the sale of debentures, money on the following terms and for the following purposes: \$15,000 for 20 years with interest not exceding \$6.25 per cent. per annum, repayable at the Commonwealth Trading Bank, Palmyra, by 40 equal half-yearly instalments of principal and interest. Purpose: Alterations and additions to the Town Hall, Canning Highway, East Fremantle.

Plans, specifications, an estimate of the cost thereof, and statement required by section 609 are open for inspection of ratepayers at the office of the Council, East Fremantle, between the hours of 9 a.m. and 4 p.m. Mondays to Fridays, and for 35 days after publication of this notice.

Dated this 25th day of March, 1968.

V. ULRICH, Mayor. M. G. COWAN,

Town Clerk.

LOCAL GOVERNMENT ACT, 1960. Shire of Irwin. Notice of Intention to Borrow. Proposed Loan (No. 19) of \$11,000.

PURSUANT to section 610 of the Local Government Act, 1960, the Shire of Irwin hereby gives notice that it proposes to borrow by the sale of debentures, on the following terms and for the following purposes: 11,000 for a period of 15 years at a rate of interest not exceeding 6 per cent. per annum, repayable at the Bank of New South Wales, Geraldton by 30 half-yearly instalments of principal and interest. Purpose: Townsite, roads, kerbing, and drainage construction.

Plans and specifications and estimates of cost as required by section 609 of the Act are open for inspection at the Office of the Council during business hours for 35 days from the publication of this notice.

Dated this 20th day of March, 1968.

A. J. GILLAM, President. J. PICKERING, Shire Clerk.

LOCAL GOVERNMENT ACT, 1960. Shire of Merredin. Notice of Intention to Borrow.

Proposed Loan (No. 110) of \$7,000.

PURSUANT to section 610 of the Local Government Act, 1960, the Merredin Shire Council hereby gives notice of its intention to borrow money, by the sale of a debenture or debentures on the following terms and for the following purposes: \$7,000 for a term of 15 years at a rate of interest not exceeding 6 per cent. per annum, repayable at the office of the Superannuation Board, Perth, by 30 half-yearly instalments of principal and interest. Purpose: erection of Exhibition Building Recreation Ground.

Plans, specifications and the estimates of cost, as required by section 609 of the Local Government Act, are available for inspection at the office of the Council, during ordinary office hours for 35 days after publication of this notice.

Dated this 29th day of March, 1968.

J. M. BROWN, President.

R. LITTLE, Shire Clerk.

LOCAL GOVERNMENT ACT, 1960. Shire of Mingenew. Notice of Intention to Borrow. Proposed Loan (No. 67) of \$11,500.

PURSUANT to section 610 of the Local Government Act, 1960, the Shire of Mingenew hereby gives notice that it proposes to borrow, by debentures, money on the following terms, and for the following purpose: \$11,500 for twenty years at a rate of interest not exceeding 6 per cent. per annum, repayable at the Superannuation Board, Perth, by 40 equal half-yearly instalments of principal and interest: Purpose: To erect a staff residence.

Plans, specifications, estimates and statement required by section 609 are open for inspection of ratepayers at the Office of the Shire of Mingenew between 9 a.m. and 5 p.m. Mondays to Fridays, for 35 days after the publication of this notice.

Dated this 22nd day of March, 1968.

W. C. K. PEARSE, President.

G. O. MCCRACKEN, Shire Clerk.

LOCAL GOVERNMENT ACT, 1960. Shire of Mingenew. Notice of Intention to Borrow. Proposed Loan (No. 68) of \$10,500.

Pursuant to section 610 of the Local Government Act, 1960, the Shire of Mingenew hereby gives notice that it proposes to borrow, by debentures, money on the following terms, and for the following purpose:—\$10,500 for twenty years at a rate of interest not exceeding 6 per cent. per annum, repayable at the Superannuation Board, Perth, by 40 equal half-yearly instalments of principal and interest: Purpose: To erect a residence for Weed Control Officer.

Plans, specifications, estimates and statement required by section 609 are open for inspection of ratepayers at the Office of the Shire of Mingenew between 9 a.m. and 5 p.m. Mondays to Fridays, for 35 days after the publication of this notice.

Dated this 22nd day of March, 1968.

The Agriculture Protection Board will be responsible for 50 per cent. of the Loan Repayment Costs.

W. C. K. PEARSE, President. G. O. McCRACKEN, Shire Clerk.

LOCAL GOVERNMENT ACT, 1960. Shire of Mukinbudin. Notice of Intention to Borrow. Proposed Loan (No. 40) of \$11,000.

PURSUANT to section 610 of the Local Government Act, 1960, the Municipality of the Shire of Mukinbudin hereby gives notice that it proposes to borrow money, by the sale of debentures, on the following terms and for the following purpose. The sum of \$11,000, for a period of 20 years at a rate of interest not exceeding \$6 per cent. per annum, payable at the Bank of New South Wales, Mukinbudin, in 40 equal half-yearly instalments of principal and interest. Purpose. Employee's residence.

Plans, specifications and estimates of the proposed works are available for inspection at the Office of the Council, during usual office hours, for a period of 35 days after the publication of this notice.

Dated 27th day March, 1968.

H. WILLIAMS, President. A. K. EARL, Shire Clerk.

LOCAL GOVERNMENT ACT, 1960.

Shire of Nannup.

Notice of Intention to Borrow.

Proposed Loan (No. 16) of \$3,000.

PURSUANT to section 610 of the Local Government Act, 1960, the Nannup Shire Council hereby gives notice that it proposes to borrow money, by the sale of debentures, on the following terms, and for the following purpose: \$3,000, repayable at the Commercial Bank of Australia Ltd., Bridgetown, over a period of 10 years at a rate of interest not exceeding 6 per cent. per annum, by 20 half-yearly instalments of principal and interest. Purpose: The installation of private septic systems.

Plans, specifications and estimated costs are open for inspection at the Council's office during normal office hours, for a period of 35 days after the publication of this notice.

As repayment of principal and interest of this loan is to be met by property owners to be served by the installations, no additional rating will be required to be levied.

Dated this 25th day of March, 1968.

R. H. BROCKMAN, President.

C. GILBERT, Shire Clerk.

LOCAL GOVERNMENT ACT, 1960. Quairading Shire Council.

Notice of Intention to Borrow.

Proposed Loan (No. 62) of \$8,000.

PURSUANT to section 610 of the Local Government Act, 1960, the Quairading Shire Council hereby gives notice that it proposes to borrow money by the sale of debentures on the following terms and for the following purpose: \$8,000 for a period of 5 years at a rate of interest not exceeding 5.75 per cent. per annum, repayable at the Bank of New South Wales, Quairading by 10 halfyearly instalments of principal and interest. Purpose: Purchase of plant.

Full details of the proposal with costs etc., are open for inspection at the Office of the Council during a period of 35 days following this notice.

Dated this 19th day of March, 1968.

A. C. KELLY, President.
C. J. SPRAGG, Shire Clerk.

LOCAL GOVERNMENT ACT, 1960.

Shire of West Arthur.

Proposed Loan (No. 24) \$1,500.

PURSUANT to section 610 of the Local Government Act, 1960, the Shire of West Arthur hereby gives notice that it proposes to borrow money by the sale of a debenture or debentures, on the following terms and for the following purpose: an amount not exceeding \$1,500 for four (4) years at a rate of interest not exceeding $5\frac{1}{2}$ per cent. per annum, repayable at the National Bank Savings Bank, Darkan, by 8 half-yearly instalments of principal and interest. Purpose: Electrical rewiring of Council's buildings and depot, and purchase of electrical equipment.

Plans, specifications, and estimate of costs as required by section 609 are open for inspection at the office of the Council during normal working hours for 35 days after the publication of this notice.

Dated this 26th day of March, 1968.

E. A. G. WATKINS, President.

R. G. TONKIN, Shire Clerk.

CITY OF PERTH SUPERANNUATION FUND. ACT, 1934.

LOCAL GOVERNMENT ACT, 1960. City of Perth.

NOTICE is hereby given that in pursuance of the powers conferred upon it by the abovementioned Acts and all other powers enabling it, the Council of the abovementioned Municipality resolved on the 18th day of December, 1967, to approve and make available for inspection by ratepayers, amendments to the City of Perth Superannuation Fund Scheme.

The purport of the proposed amendments may be inspected during a period of two months from 1st March, 1968, by ratepayers, free of charge, at the office of the Town Clerk, 5th Floor, Council House, St. George's Terrace, Perth, during ordinary office hours.

Dated this 21st day of February, 1968. G. O. EDWARDS,

Town Clerk.

TOWN OF BUNBURY

THE following is the result of the Loan Poll conducted on Saturday, 16th day of March, 1968, of ratepayers to decide whether or not the Council will proceed with the raising of a loan of \$150,000 for the purpose of an Olympic type Swimming Pool in the Town of Bunbury.

The Loan proposal was published in the Government Gazette of 15th December, 1967.

| | | 1,202 |
|----------------|------------|--------------|
| | | 2,432 |
| | •••• | 139 |
| | | 3,773 |
| •···· | | 1,230 |
| favour | favour | ···· ··· ··· |

The raising of the loan is therefore forbidden. W. J. CARMODY,

Returning Officer.

SHIRE OF QUAIRADING.

Model By-laws (Removal and Disposal of Obstructing Animals or Vehicles) No. 7. IT is hereby notified that Mr. Thomas Henry Price has been appointed an Authorised person pursuant to these Bylaws and that the Council depot is the appointed place for the holding of seized animals or vehicles.

> C. J. SPRAGG, Shire Clerk.

SHIRE OF MT. MARSHALL. Traffic Inspector.

NOTICE is hereby given that Mr John D. Reidy-Crofts has been appointed Traffic Inspector for the Shire of Mt. Marshall as from 19th March, 1968. The appointment of Mr Christopher G. Ellis is

hereby cancelled.

B. M. GILLETT, President.

WOODANILLING SHIRE COUNCIL.

IT is hereby notified that, under the provisions of section 665A of the Local Government Act, Mr. Lloyd Kitchener French Treloar has been appointed Honorary Litter Officer for the Shire of Woodanilling.

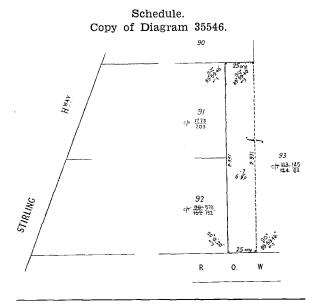
> D. G. McCUTCHEON, Shire Clerk.

LOCAL GOVERNMENT ACT, 1960. Town of Mosman Park. Closure of Private Street. Department of Local Government, Perth, 26th March, 1968.

L.G.D. 265/63B.

NOTICE is hereby given in pursuance of the provisions of section 297A of the Local Government Act, 1960, that His Excellency the Governor has approved of the closing of the private street shown on the plan in the Schedule hereunder, in accordance with a resolution, passed by the Mosman Park Town Council on the 24th day of August, 1967, "that the private street abutting the western boundary of lot 93, the eastern boundary of lot 91 and lot 92 and portion of the southern boundary of lot 90 Swan Location 267 contained within Land Titles Office plan 1341 being the land contained in Certificate of Title Volume 183 Folio 35 be closed and the portion of such private street abutting lot 93 be incorporated with and form part of that lot".

> R. C. PAUST, Secretary for Local Government.



LOCAL GOVERNMENT ACT, 1960.

Shire of Perth.

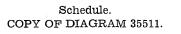
Closure of Private Street.

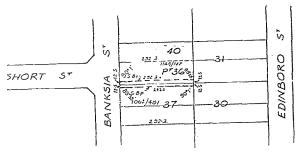
Department of Local Government, Perth, 20th March, 1968.

L.G. 517/66A.

NOTICE is hereby given in pursuance of the provisions of section 297A of the Local Government Act, 1960, that His Excellency the Governor has approved of the closing of the private street shown on the plan in the Schedule hereunder, in accordance with a resolution, passed by the Perth Shire Council on the 14th day of November, 1967, "that the whole of the private street off Banksia Street, Osborne, on L.T.O. Plan 3000 (25 links in width) contained in Certificate of Title Volume 38, folio 307, be closed, and that portion of the private street abutting the side of Lot Pt. 36 on the plan be incorporated with and form part of the said Lot Pt. 36 and that portion of the private street remaining and abutting the side of Lot Pt. 37 Banksia Street be allocated to the owner of Pt. Lot 37 Banksia Street to form part of that lot".

> R. C. PAUST, Secretary for Local Government.





L.R.O. 18/67; Ex. Co. 628.

Kewdale Lands Development Act, 1966; Metropolitan Region Town Planning Scheme Act, 1959-1966; Public Works Act, 1902-1967.

LAND RESUMPTION.

Metropolitan Region Town Planning Scheme Improvement Plan No. 1 (Kewdale Lands Development).

NOTICE is hereby given, and it is hereby declared, that the several pieces or parcels of land described in the Schedule hereto—being all in the Swan District have, in pursuance of the written approval and consent of His Excellency the Governor, acting by and with the advice of the Executive Council dated the 21st day of March, 1968, been set apart, taken, or resumed for the purposes of Metropolitan Region Town Planning Scheme Improvement Plan No. 1 (Kewdale Lands Development).

And further notice is hereby given that the said pieces or parcels of land so set apart, taken, or resumed are marked off and more particularly described on Plan P.W.D. W.A. 44655, which may be inspected at the Office of the Minister for Town Planning, Perth.

And it is hereby directed that the said lands shall vest in the Metropolitan Region Planning Authority for an estate in fee simple in possession for the purpose herein expressed, freed and discharged from all trusts, mortgages, charges, obligations, estates, interests, rights-of-way or other easements whatsoever.

| No. on Plan P.W.D., W.A. No. 44655 | Owner or Reputed Owner | Description | Area |
|--|--|--|--------------------|
| 1 and 2 | James Boulder Lyon Johnston and Lillias Marian McComish | Portion of Swan Location 34 and being Lots 5 and 7 on Plan 6391 (Certificate of Title Volume 1272, folio 225) | a. r. p. 1 2 30 |
| 3 and 4 | Alan Frederic Matthews and Joan Helen Matthews | Portion of Swan Location 34 and being part of each of Lots 6 and 13 on Plan 6391 (Certificate of Title Volume 2, folio 285A) | 2 26 |
| 5 | Maria Catharina Zwaan and Tetye Van Duyn | Portion of Swan Location 34 and being part of Lot 2 on Diagram 14109 (Certificate of Title Volume 1283, folio 982) | 1 0 1.5 |
| 6 | Ruth Tipping | Portion of Swan Location 34 and being part of Lot 64 on Plan 2101 and the portion marked R.O.W. and coloured brown on Diagram 16290 (Certificate of Title Volume 1174, folio 542) | 3 3 14.9 |
| 7 | Reginald Gordon Coles and Joan Isobel Coles | Portion of Swan Location 34 and being Lot 65 on Plan 2101 (Certificate of Title Volume 1181, folio 745) | 10 2 0 |
| 8 | Louisa Selena Lewis | Portion of Swan Location 34 and being part of Lot 3 on Diagram 14109 (Certificate of Title Volume 1109, folio 588) | 2 3 29 |
| 9 | Metropolitan Water Supply, Sewerage and Drainage Board | Portion of Swan Location 34 and being Lot 4, the subject of Diagram 34157 (Certificate of Title Volume 35, folio 207A) | 4 3 24 |
| 10 | James Vincent Reagan | Portion of Swan Location, 34 and being part of Lot 72 on Plan 2101 (Certificate of Title Volume 35, folio 208A) | 5 2 20 |
| 11 | Odee Ludwig Schruth, Olive Ivy Schruth and Mylee Maude Van Ooran | Portion of Swan Location 33 and being Lot 34 on Plan 2799 (Certificate of Title Volume 809, folio 195) | 8 2 15 |
| 12 | Jakob Daljac and Katharina Daljac | Portion of Swan Location 33 and being part of Lot 32 on Diagram 18027 (Certificate of Title Volume 1165, folio 907) | 2 0 39.3 |
| 13 | Metropolitan Water Supply, Sewerage and Drainage Board. Purchaser under Contract of Sale from Raymond Alexander Aitken | Portion of Swan Location 33 and being part of each of Lots 18 and 19 on Plan 2799 and part of the land in (Certificate of Title Volume 1056, folio 898, and 550 folio 129) | 7 1 22 |
| 14 | Daisy Edna Cerini | Portion of Canning Location 292 and being part of Lot 12 on Plan 3217 (Certificate of Title Volume 1226, folio 127) | 3 37.9 |
| 15 | Crown | Boulder Road from the continuation of the South Eastern boundary of Lot 5 on Plan 6391 to the South Eastern alignment of May Street | |
| 16 | Crown | Portion of Rose Street being from the continua- tion of the South Western boundary of Lot 67 on Plan 2101 to the South Western align- ment of Belmont Avenue | |
| 17 | Crown | Portion of Rose Street from the North Eastern alignment of Belmont Avenue to the South Western alignment of Abernethy Road and from the North Eastern alignment of Abernethy Road to the South Western alignment of the land shown on Plan 7512 | |
| 18 | Crown | Portion of May Street from the North Eastern alignment of Abernethy Road to the South Western alignment of Pearl Road | |
| 19 | Crown | Portion of Carr Road from the South Eastern alignment of May Street to the North Western alignment of Rason Road | |
| 20 | Crown | Portion of Pearl Road from the South Western alignment of the land shown in Plan 7512 to the North Western alignment of Newburn Road | |
| 21 | Crown | Portion of Abernethy Road from the South Eastern alignment of Rose Street to the con- tinuation of the Southern boundary of portion of Lot 17 on Plan 5216 | |
| 22 | Crown | Portion of Uranium Street from the Northern alignment of the land shown in Plan 7258 to the continuation of the North East boundary of Lot 33 on Plan 2799 | |
| 23 | Henry Thomas Hardy and Joseph Charles | The R.O.W. shown coloured brown on Plan 2101 situated between Lot 73 on Plan 2101 and Lots 2 and 3 on Diagram 16199, being part of the land in Certificate of Title Volume 254, folio 144 | |
| 24 | Crown | Portion of Rason Road from the Northern align- ment of the land shown in Plan 7258 to the South Western alignment of Hardey Road | |

SCHEDULE.

Schedule—continued.

| No. on Plan P.W.D., W.A., No. 44655 | Owner or Reputed Owner | Description | Area | | |
|---|-------------------------|--|----------|--|--|
| 25 | Crown | "Portion of Hardey Road from the continuation of the North West boundary of Lot 101 on Diagram 18216 to the continuation of the North Western boundary of Lot 13 on Plan 3217 | a. r. p. | | |
| 26 | Crown | Portion of Newburn Road from the Northern alignment of the land shown in Plan 7258 to the South Western alignment of the land shown in Plan 7512 | | | |
| 27 | Belmont Park Road Board | Portion of Swan Location 34 and being portion coloured green and marked R.O.W. on Plan 6391 (Certificate of Title Volume 1239, folio 884) | 27 | | |
| 28 | Crown | Portion of Fisher Street being that portion from the North Western alignment of May Street extending North Westerly for a distance of approximately 280 links along the North Eastern alignment and for a distance of approximately 260 links along the South Western alignment | | | |
| 29 | Crown | Portion of Swan Location 34 and being the land coloured blue and marked Drain Reserve on Plan 2799 (Certificate of Title Volume 503, follo 68 | | | |

Certified correct this 19th day of March, 1968.

L. A. LOGAN,

Minister for Town Planning.

DOUGLAS KENDREW, Governor in Executive Council. Dated this 21st day of March, 1968.

L.R.O. 119/68.

Metropolitan Region Town Planning Scheme Act, 1959-1966; Public Works Act, 1902-1967.

NOTICE OF INTENTION TO RESUME LAND.

Metropolitan Region Town Planning Scheme Improvement Plan No. 3 (Kwinana).

THE Minister for Town Planning hereby gives notice, in accordance with the provisions of section 17 (2) of the Public Works Act, 1902-1967 that it is intended to take or resume, under section 17 (1) of that Act, the pieces or parcels of land described in the Schedule hereto, and being all in the Cockburn Sound District, for the purpose of the following purpose namely, Metropolitan Region Town Planning Scheme Improvement Plan No. 3 (Kwinana) and that the said pieces or parcels of land are marked off on Plan P.W.D. W.A. 44679, which may be inspected at the Office of the Minister for Town Planning, Perth.

SCHEDULE.

| No. | Owner or Reputed Owner | Occupier or Reputed Occupier | Description | Area |
|------------------------|---|------------------------------|---|---------------------------------------|
| 1 | Florindo Marchioro, Elisa Rosina Marchioro, Pietro Elia Madaschi, Valerie Teresa Madaschi, Guiglio Madaschi, Irne Maria Madaschi | | Portion of Cockburn Sound Location 224 and being Lot 413 on Plan 3837 (Certificate of Title Volume 695, folio 97) | a. r. p. (approx.) 6 0 0 |
| 2 | Alton McAllan Batty | A. M. Batty | Portion of Cockburn Sound Location 244 and being Lot 2 on Diagram 8897 (Certificate of Title Volume 1130, folio 586) | 018 |
| 3, 4 and 5 | Stella Tampion Greenham l | S. T. Greenham | Portion of Cockburn Sound Location 244 and being Lots 3, 4 and 5 on Diagram 8897 (Certificate of Title Volume 1140, folio 137) | 0 3 24 |
| 6 and 7 | Noelle Cynthia Hughes l | Vacant | Portion of Cockburn Sound Location 244 and being Lots 7 and 8 on Diagram 8897 (Certificate of Title Volume 1093, folio 371) | 0 2 16 |
| 8 | Gilbert Edward Godwin | G. E. Godwin | Portion of Cockburn Sound Location 244 and being Lot 11 on Diagram 8897 (Certificate of Title Volume 1102, follo 423) | 0 0 39.5 |
| 9 | Gilbert Edward Godwin | G. E. Godwin | Portion of Cockburn Sound Location 244 and being Lot 10 on Diagram 8897 (Certificate of Title Volume 1138, folio 329) | 0 0 37.9 |
| 10 anc 11 | 1 | Vacant | Portion of Cockburn Sound Location 244 and being Lots 409 and 410 on Plan 3837 (Certificate of Title Volume 738, folio 105) | 10 2 1 |

Dated this 27th day of March, 1968.

L. A. LOGAN, Minister for Town Planning.

[29 March, 1968.

M.R.D. 147/68.

Main Roads Act, 1930-1966; Public Works Act, 1902-1967. NOTICE OF INTENTION TO TAKE OR RESUME LAND.

THE Minister for Works hereby gives notice, in accordance with the provisions of Section 17 (2) of the Public Works Act, 1902-1966, that it is intended to take or resume under Section 17 (1) of that Act the pieces or parcels of land described in the Schedule hereto and being all in the Cockburn District for the Purpose of the following public work, namely widening Fremantle-Armadale Road, and that the said pieces or parcels of land are marked off on Plan M.R.D. W.A. 2799 which may be inspected at the office of the Commissioner of Main Roads, 32 St George's Terrace, Perth.

SCHEDULE.

| No. | Owner or Reputed Owner | Occupier or Reputed Occupier | Description | Area |
|-----|--|---|--|------------------------------------|
| 1 | Arthur James Wilcox Dowell and Hazel Sophonia Nash | A. J. W. Dowell and H. S. Nash | Portion of Cockburn Sound Loca- tion 10, being part of Lot 17 on Plan 2073 (Certificate of Title Volume 531, foilo 177) | a. r. p. 0 0 0.426 (approx.) |
| 2 | Francesco Franco | F. Franco | Portion of Cockburn Sound Location 10, being part of Lot 64 on Plan 2897 (Certificate of Title Volume 1042, folio 748) | 0 0 0.426 (approx.) |
| 3 | Sonia Esther Kenyon, Jeanette Ramona Clay, Alberta Gladys Raad and Elaine Nancy Raad | S. E. Kenyon, J. R. Clay, A. G. and E. N. Raad | Portion of Cockburn Sound Location 10, being part of Lot 1 on Plan 2241 (Certificate of Title Volume 1147, folio 292) | 0 0 1.395 (approx.) |

Dated this 27th day of March, 1968.

M.R.D. 278/68.

Secretary.

F. PARRICK,

Main Roads Act, 1930-1966; Public Works Act, 1902-1967. NOTICE OF INTENTION TO TAKE OR RESUME LAND.

THE Minister for Works hereby gives notice, in accordance with the provisions of Section 17 (2) of the Public Works Act, 1902-1966, that it is intended to take or resume under Section 17 (1) of that Act the pieces or parcels of land described in the Schedule hereto and being all in the Swan District for the purpose of the following public work, namely installation of traffic control signals at the intersection of Fitzgerald and Vincent Street, and that the said pieces or parcels of land are marked off on Plan M.R.D. W.A. 2539, which may be inspected at the office of the Commissioner of Main Roads, 32 St George's Terrace, Perth.

SCHEDULE.

| No. | Owner or Reputed Owner | Occupier or Reputed Occupier | Description | Area |
|------------|----------------------------------|--|---|-----------------------------------|
| The Inc | North Perth Baptist Church c. | The North Perth Baptist Church Inc. | Portion of Swan Location 816, being part of Lots 1 and 2 on Plan 2612 (Certificate of Title Volume 321, folio 190) | a. r. p. 0 0 0.18 (approx.) |

Dated this 27th day of March, 1968.

M.R.D. 283/68.

Secretary.

F. PARRICK,

Main Roads Act, 1930-1966; Public Works Act, 1902-1967. NOTICE OF INTENTION TO TAKE OR RESUME LAND.

THE Minister for Works hereby gives notice, in accordance with the provisions of Section 17 (2) of the Public Works Act, 1902-1966, that it is intended to take or resume under Section 17 (1) of that Act the pieces or parcels of land described in the Schedule hereto and being all in the Cockburn District for the purpose of the following public work, namely widening Mundijong-Rockingham Road (Bridge over Berriga Drain approaches) and that the said pieces or parcels of land are marked off on Plan M.R.D. W.A. 152 which may be inspected at the office of the Commissioner of Main Roads, 32 St George's Terrace, Perth.

SCHEDULE.

| No. | Owner or Reputed Owner | Occupier or Reputed Occupier | Description | Area | |
|-----|--|--|--|---------------------------------|--|
| 1 | Crown | Crown | Portion of Cockburn Sound Location 16, being part of Lot 101 on Plan 3950 (Certificate of Title Volume 1206, folio 905) | a. r. p. 2 3 24 (approx.) | |
| 2 | Edward Ernest Love (Snr.), Edward Ernest Love (Jnr.) and Annie Mary Love | E. E. (Snr.), E. E. (Jnr.) and A. M. Love | Portion of Peel Estate Lot 1098 (Cer- tificate of Title Volume 1016, folio 713) | 0 0 31.5 (approx.) | |
| 3 | John Alexander Richardson | J. A. Richardson | Portion of Cockburn Sound Location 16 on part diagram 5715 (Certificate of Title Volume 920, folio 165) | 0 3 0 (approx.) | |

L. & S. 405/66 (R.2168).

Public Works Act, 1902; Local Government Act, 1960. NOTICE OF INTENTION TO TAKE OR RESUME LAND.

THE Minister for Works hereby gives notice, in accordance with the provisions of section 17 (2) of the Public Works Act, 1902, that it is intended to compulsorily acquire on behalf of the Shire of Cunderdin, under section 17 (1) of that Act, the several pieces or parcels of land described in the schedule hereto for Road Purposes, and that the said pieces or parcels of land are marked off on L. & S. Diagram 71713, comised with the interacted of the Minister for Londs Porther and et the office of the Minister for Londs Porther and et the office of the several pieces of land are marked off on L. & S. Diagram 71713, comised of reliable more hereit to office of the Minister for Londs Porther and et the office of the several pieces of land are marked off on L. & S. Diagram 71713, comised of reliable more hereit to compare the several pieces of the Minister for Londs Porther and et the office of the several pieces of the Minister for Londs Porther and et the office of the several pieces of the Minister for Londs Porther and et the office of the several pieces of the se copies of which may be inspected at the Office of the Minister for Lands, Perth, and at the office of the Shire of Cunderdin. SCHEDULE

| No. | Owner or Reputed Owner | Occupier or Reputed Occupier | Description | Area | |
|------|-----------------------------|-----------------------------------|---|-------------------|--|
| John | Norman Hillam | J. N. Hillam | Portion of Avon Location 3957 (Certificate of Title Volume 1035, folio 758) | a. r. p. 4 0 0 | |
| Date | d this 29th day of March, 3 | C. R. GIBS Under Secretary for | | | |

L. & S. 3948/02 (R.2146).

Public Works Act, 1902; Local Government Act, 1960. NOTICE OF INTENTION TO TAKE OR RESUME LAND.

THE Minister for Works hereby gives notice, in accordance with the provisions of section 17 (2) of the Public Works Act, 1902, that it is intended to compulsorily acquire on behalf of the Shire of Wanneroo, under section 17 (1) of that Act, the several pieces or parcels of land described in the schedule hereto for Road Purposes, and that the said pieces or parcels of land are marked off on L. & S. Diagram 71552, copies of which may be inspected at the Office of the Minister for Lands, Perth, and at the office of the Shire of Wanneroo.

SCHEDULE

| No. Owner or Reputed Owner | | Occupier or Reputed Occupier | Description | Area | | |
|----------------------------|--|---|--|---------------------|--|--|
| Pelo | Joseph Antoine Robert Du ux-Rousset and Marie Eliza ne Du Peloux-Rousset | M. J. A. R. Du Peloux-Rousset and M. E. J. Du Peloux- Rousset | Portion of Swan Location 1734 (Cer- tificate of Title Volume 991, folio 132) | a. r. p. 1 1 1.3 | | |

Dated this 29th day of March, 1968.

C. R. GIBSON, Under Secretary for Lands.

L. & S. 1725/64 (R.2170).

Public Works Act, 1902; Local Government Act, 1960. NOTICE OF INTENTION TO TAKE OR RESUME LAND.

THE Minister for Works hereby gives notice, in accordance with the provisions of section 17 (2) of the Public Works Act, 1902, that it is intended to compulsorily acquire on behalf of the Shire of York, under section 17 (1) of that Act, the several pieces or parcels of land described in the schedule hereto for Road Purposes, and that the said pieces or parcels of land are marked off on L. & S. Diagram 72347, copies of which may be inspected at the Office of the Minister for Lands, Perth, and at the office of the Shire of York. SCHEDULE.

| No. | Owner or Reputed Owner | Occupier or Reputed Occupier | Description | Area | | |
|--------|-------------------------|-----------------------------------|---|----------------------|--|--|
| Leslie | Robert Hawksley | L. R. Hawksley | Portion of Avon location 2401 (Cer- tificate of Title Volume 1055, folio 434) | a. r. p. 0 1 32.2 | | |
| Dated | this 29th day of March. | C. R. GIBS Under Secretary for | | | | |

Dated this 29th day of March, 1968.

L. & S. 1003/66 (R.2169).

Public Works Act, 1902; Local Government Act, 1960. NOTICE OF INTENTION TO TAKE OR RESUME LAND.

THE Minister for Works hereby gives notice, in accordance with the provisions of section 17 (2) of the Public Works Act, 1902, that it is intended to compulsorily acquire on behalf of the Shire of Broomehill under Section 17 (1) of that Act, the several pieces or parcels of land described in the schedule hereto for Road Purposes, and that the said pieces or parcels of land are marked off on L. & S. Diagram 71730, copies of which may be inspected at the Office of the Minister for Lands, Perth, and at the office of the Shire of Broomehill.

SCHEDULE

| No. | Owner or Reputed Owner | | | Oc | Occupier or Reputed Occupier | | | Description | | | | Area | | | | |
|--------|------------------------|------------|--|----|------------------------------|----|------------|-------------|--|---|--|------|---------------|---------|----------|---------|
| Eileen | Mary | Richardson | | | E. | M. | Richardson | | | Portion of Koj (Certificate of folio 430) | | | 2883 1099, | a. 4 | r. 31 | p. 4 |

[29 March, 1968.

L. & S. 413/44 (R.2120).

Public Works Act, 1902; Local Government Act. 1960.

NOTICE OF INTENTION TO TAKE OR RESUME LAND.

THE Minister for Works hereby gives notice, in accordance with the provisions of Section 17 (2) of the Public Works Act, 1902, that it is intended to compulsorily acquire on behalf of the Shire of Albany under Section 17 (1) of that Act, the several pieces or parcels of land described in the schedule hereto for Road Purposes, and that the said pieces or parcels of land are marked off on Original Plan 7825 copies of which may be inspected at the Office of the Minister for Lands, Perth, and at the office of the Shire of Albany Albany.

SCHEDULE. No Owner or Reputed Owner Occupier or Reputed Occupier Description Area Portion of . 3815 (Crown a. r. p. 0 0 5.9 H. R. Green Howard Richard Green Plantagenet Location Lease 48/1948 C. R. GIBSON,

Dated this 29th day of March, 1968.

L. & S. 3723/66 (R.2167).

Public Work's Act, 1902; Local Government Act, 1960. NOTICE OF INTENTION TO TAKE OR RESUME LAND.

THE Minister for Works hereby gives notice, in accordance with the provisions of section 17 (2) of the Public Works Act, 1902, that it is intended to compulsorily acquire on behalf of the Shire of Carnarvon, under Section 17 (1) of that Act, the several pieces or parcels of land described in the schedule hereto for Road Purposes, and that the said pieces or parcels of land are marked off on L. & S. Diagram 72297, copies of which may be inspected at the Office of the Minister for Lands, Perth, and at the office of the Shire of Carnarvon.

SCHEDULE.

| No. | Owner or Reputed Owner | Occupier or Reputed Occupier | Description | Area | |
|----------------|--|------------------------------|---|------------------|-----------|
| James Pate: | | J. S. Pateman and G. Pateman | Portion of Carnarvon Town Lot 229 (Certificate of Title Volume 1081, folio 963) | a. r. 1 0 0 0 | р. 0.1 |
| | ······································ | | | | |

Dated this 29th day of March, 1968.

C. R. GIBSON, Under Secretary for Lands.

L. & S. 4310/57 (R.2161).

Public Works Act, 1902; Local Government Act, 1960 NOTICE OF INTENTION TO TAKE OR RESUME LAND.

THE Minister for Works hereby gives notice, in accordance with the provisions of section 17 (2) of the Public Works Act, 1902, that it is intended to compulsorily acquire on behalf of the Shire of Plantagenet, under section 17 (1) of that Act, the several pieces or parcels of land described in the schedule hereto for Road Purposes, and that the said pieces or parcels of land are marked off on L. & S. Diagram 71471, copies of which may be inspected at the Office of the Minister for Lands, Perth, and at the office of the Shire of Plantagenet.

OCTUDENT T

| | | SCHEDULE. | | |
|-------|---------------------------|------------------------------|--|----------------------|
| No. | Owner or Reputed Owner | Occupier or Reputed Occupier | Description | Area |
| Cleme | nt Henry Reynolds | | Portion of Hay location 2075 (Crown Lease 379/1965) | a. r. p. 1 1 35.8 |
| Dated | this 29th day of March, I | 1968. | C. R. GIBS Under Secretary for | |

L. & S. 424/68 (R.2182).

Public Works Act, 1902; Local Government Act, 1960. NOTICE OF INTENTION TO TAKE OR RESUME LAND.

THE Minister for Works hereby gives notice, in accordance with the provisions of section 17 (2) of the Public Works Act, 1902, that it is intended to compulsorily acquire on behalf of the Town of Albany, under section 17 (1) of that Act, the several pieces or parcels of land described in the schedule hereto for Road Purposes, and that the said pieces or parcels of land are marked off on L.T.O. Plan 8677, copies of which may be inspected at the Office of the Minister for Lands, Perth, and at the office of the Town of Albany. SCHEDULE.

| No. | Owner or Reputed Owner | Occupier or Reputed Occupier | Description | Area |
|-----|------------------------|------------------------------|---|-------------------|
| | Henry Lee | Estate of G. H. Lee | Portion of Albany Suburban lot 129 and being part of each of lots 62 and 63 on Plan 283 | a. r. p. 0 0 8 |

Dated this 29th day of March, 1968.

C. R. GIBSON, Under Secretary for Lands.

Under Secretary for Lands.

L. & S. 6581/49 (R.2118).

Public Works Act, 1902; Local Government Act, 1960. NOTICE OF INTENTION TO TAKE OR RESUME LAND.

THE Minister for Works hereby gives notice, in accordance with the provisions of section 17 (2) of the Public Works Act, 1902, that it is intended to compulsorily acquire on behalf of the Shire of Chapman Valley, under Section 17 (1) of that Act, the several pieces or parcels of land described in the schedule hereto for Road Purposes, and that the said pieces or parcels of land are marked off on L. & S. Diagrams 72576 to 72579 inclusive, copies of which may be inspected at the Office of the Minister for Lands, Perth, and at the office of the Shire of Chapman Valley.

SCHEDULE.

| No. | Owner or Reputed Owner | Occupier or Reputed Occupier | Description | Area | | |
|-----|--|--------------------------------------|---|----------------------|--|--|
| 1 | William James Wheeldon | W. J. Wheeldon | Portion of Victoria location 3346 (Certificate of Title Volume 1084, folio 563) | a. r. p. 0 0 32.4 | | |
| 2 | Daniel Kevin Williamson | D. K. Williamson | Portion of Victoria location 10480 (Crown Lease 313/1964) | 14 2 3 | | |
| 3 | James Kevin Culloton and Harold George Culloton | J. K. Culloton and H. G. Culloton | Portion of Mount Erin Estate lot 92 (Certificate of Title Volume 958, folio 18) | 0 2 29.1 | | |
| 4 | Julian John William Salmond | J. J. W. Salmond | Portion of Victoria location 5644 (Certificate of Title Volume 1199, folio 720) | 0 1 30.4 | | |
| 5 | Harold George Culloton and James Kevin Culloton | H. G. Culloton and J. K. Culloton | | 3 0 39 | | |

Dated this 29th day of March, 1968.

L. & S. 2512/60 (R.2164).

C. R. GIBSON, Under Secretary for Lands.

Public Works Act, 1902; Local Government Act, 1960. NOTICE OF INTENTION TO TAKE OR RESUME LAND.

THE Minister for Works hereby gives notice, in accordance with the provisions of section 17 (2) of the Public Works Act, 1902, that it is intended to compulsorily acquire on behalf of the Shire of Corrigin, under section 17 (1) of that Act, the several pieces or parcels of land described in the schedule hereto for Road Purposes, and that the said pieces or parcels of land are marked off on L. & S. Diagram 72330, copies of which may be inspected at the Office of the Minister for Lands, Perth, and at the office of the Shire of Corrigin.

SCHEDULE.

| No. | Owner or | - | | ^ | | Reputed | - | | | Descrip | | | A | Irea | a |
|-----|-----------------|---|--|---|------|---------|---|------|--|---------|----------|----------------|---------|---------|----------|
| | y Maxwell ge | | | | | | | •••• | Portion of (Certificate folio 194) | Avon | location | 19817 1274, | a. 4 | r. 1 | р. 27 |
| | | | | | | | | | | | C. R. | GIBS | ON, | | |

Dated this 29th day of March, 1968.

ARCHITECTS' BOARD OF WESTERN AUSTRALIA.

Election of Two Members.

AFTER the counting of the ballot the Chairman declared Mr. R. M. Fairbrother re-elected and Mr. E. L. McDonald elected for a period of three years.

E. J. ATKINS, Registrar.

GOVERNMENT EMPLOYEES (PROMOTIONS APPEAL BOARD) ACT, 1945-1966.

Declaration.

I, DESMOND HENRY O'NEIL, Hon. Minister for Labour, hereby declare the provisions of Subparagraph (b) of Paragraph (1) of Section 5 of the Government Employees (Promotions Appeal Board) Act, 1945-1966, shall not apply in respect to the recommendation to appoint Messrs. W. O'Malley, J. Cox, and H. Valle to the positions of Line Foremen, Metropolitan Distribution System, State Electricity Commission.

> D. H. O'NEIL, Minister for Labour.

Department of Agriculture, South Perth, 21st March, 1968.

Under Secretary for Lands.

Agric. 82/65; Ex. Co. No. 623.

HIS Excellency the Governor in Executive Council has been pleased to approve the appointment of Colin Meredith Ralph as an Inspector under section 20 of the Fertilisers Act, 1928-1955.

> T. C. DUNNE, Director of Agriculture.

DRIED FRUITS ACT, 1947-1954.

NOTICE is hereby given that the Dried Fruits Board of W.A. at a meeting held on Wednesday, 21st February, 1968, determined the contribution of Growers of Dried Vine Fruits for the year 1968 at the rate of \$1.16 per ton net packed weight of all Dried Vine Fruits produced including fruit sold for distillery, such contributions to be payable to the undersigned, "Imperial Building", 397 Hay Street, Perth, or the Board's official representatives.

Dated this 22nd day of March, 1968.

By Order of the Board,

JOHN E. P. HERLIHY,

Secretary.

STATE TENDER BOARD OF WESTERN AUSTRALIA

| Tenders | for | Government | Supplies |
|---------|-----|------------|----------|
|---------|-----|------------|----------|

| Date of Advertising | Schedule No. Supplies Required | | | | | | | | |
|------------------------|--------------------------------|--|-----------|--|--|--|--|--|--|
| 1968 | | | 1968 | | | | | | |
| Mar. 15 | 184A, 1968 | Refrigerated Air Conditioner | Apr. 4 | | | | | | |
| Mar. 15 | 188A, 1968 | Planing Machine-M.W.B | Apr. 4 | | | | | | |
| Apr. 4 | 200A, 1968 | Tea | Apr. 4 | | | | | | |
| Apr. 4 | 202A, 1968† | Railway Signalling Equipment | Apr. 4 | | | | | | |
| Mar. 15 | 203A, 1968 | Automatic Steam Boiler—C.M.H | Apr. 4 | | | | | | |
| Mar. 22 | 204A, 1968 | Arc Welding Electrodes | Apr. 4 | | | | | | |
| Mar. 22 | 218A, 1968 | Uniforms for Sisters—R.P.H | Apr. 4 | | | | | | |
| Mar. 22 | 220A, 1968 | Uniforms for Domestics, Ward Assistants, Kitchen and Pantry Staff-R.P.H. | Apr. 4 | | | | | | |
| Mar. 22 | 221A, 1968 | Uniforms for Nursing Aides-R.P.H. | Apr. 4 | | | | | | |
| Mar. 22 | 219A, 1968 | Uniforms for Student Nurses-B.P.H. | Apr. 4 | | | | | | |
| Mar. 22 | 222A, 1968 | Metal Ballast-Goomalling and Northern Gully or Canna | Apr. 4 | | | | | | |
| Mar. 22 | 205A, 1968 | Milk for Point Walter Migration Hostel | Apr. 11 | | | | | | |
| Mar. 22 | 223A, 1968 | 2 tou Fork Lift Trucks MWB | Apr. 11 | | | | | | |
| Mar. 22 | 0041 1000 | Pressure Reducing Valves-MWB | Apr. 11 | | | | | | |
| Mar. 22 | 600 A 1000 | Alignetic internet Wight and Wight and the second transfer i | | | | | | | |
| Mar. 29 | 090 × 1000 | Technical Maldison (Malathion R) for Grasshopper and Locust Control | Apr. 11 | | | | | | |
| Mar. 29 | | | Apr. 11 | | | | | | |
| | 236A, 1968 | | Apr. 11 | | | | | | |
| Mar. 29 | 2 3 7A, 1968 | Portable Residences (2 only) | Apr. 11 | | | | | | |

* Documents available from Agent General for W.A., 115 The Strand, London, W.C. 2. † Documents available for inspection only at W.A. Government Tourist Bureau Offices, Melbourne and Sydney. Addresses—Liaison Offices— W.A. Government Tourist Bureau, No. 2 Royal Arcade, Melbourne, C1.

C/o The Manager, W.A. Government Tourist Bureau, 22 Martin Place, Sydney. Agent General for W.A., 115 The Strand, London, W.C. 2.

| For | Sale | by | Tender | |
|-----|------|----|--------|--|
|-----|------|----|--------|--|

| Date of Advertising | Schedule No. | For Sale | Date of Closing |
|------------------------|--------------|--|--------------------|
| 1968 | | | 1968 |
| Mar. 15 | 177A, 1968 | Renault R4 Panel Van (WAG 0476) at Carnarvon | Apr. 4 |
| Mar. 15 | 178A, 1968 | Renault R4 Panel Van (WAG 0474) at Carnarvon | Apr. 4 |
| Mai 15 | 185A, 1968 | Jackhammer (PW 159) at Geraldton | Apr. 4 |
| Mar 15 | 186A, 1968 | Holden Utility (WAG 6212) at Manjimup | Apr. 4 |
| Mar. 15 | 195A, 1968 | Fordson Tractor (MRD 521) at Bunbury | Apr. 4 |
| Mar. 15 | 196A, 1968 | Caterpillar Grader (MRD 509) (re-called) | Apr. 4 |
| Mar. 15 | 197A, 1968 | Outboard Motor (PW 6) at Broome | Apr. 4 |
| Apr. 4 | 201A, 1968 | Safe at Harvey | Apr. 4 |
| Mar. 22 | 206A, 1968 | Air Compressor (PW 152) | Apr. 4 |
| Mar. 22 | 211A, 1968 | Roneo 750 Duplicating Machine | Apr. 4 |
| Mar. 22 | 212A, 1968 | Massey Ferguson Tractors (2 only) at Bushmead | Apr. 4 |
| Mar. 22 | 213A, 1968 | Bolts and Nuts | Apr. 4 |
| Mar. 22 | 214A, 1968 | Typewriters, Cash Register, Adding Machines, Photocopier | Apr. 4 |
| Mar. 22 | 225A, 1968 | Secondhand Police Clothing | Apr. 4 |
| Mar. 22 | 226A, 1968 | McLaren Marine Diesel Engine (re-called) | Apr. 4 |
| Mar. 22 | 227A, 1968 | Finsbury 2 in. Water Pump (MRD 564) | Apr. 4 |
| Mar. 22 | 228A, 1968 | Paving Breakers, Rock Drills and Jackhammers | Apr. 4 |
| Mar. 22 | 207A, 1968 | Caternillar Grader (MRD 466) at Cornaryon | Apr. 11 |
| Mar. 22 | 208A, 1968 | Lincoln Wolder (MRD 404) of Cornervon | $\mathbf{Apr.}$ 11 |
| Mar. 22 | 209A, 1968 | Landrowen IItility (WAC 0507) at Wrendhom | Apr. 11 |
| Mar. 22 | 210A, 1968 | Landrover IItility (WAG 9177) at Derby | Apr. 11 |
| Mar. 22 | 215A, 1968 | Falcon Panel Van (WAG 1957) at Darby | Apr. 11 |
| Mar. 22 | 616 X 1060 | Air Compressor (MRD 408) | Apr. 11 |
| Mar. 22 Mar. 22 | 017 × 1000 | Motel Spreader (MPD 445) at Warn dhen (no colled) | Apr. 11 |
| Mar. 29 | 001 1 1000 | Progo Volvos | Apr. 11 |
| Mar. 29 Mar. 29 | 0004 1000 | Catomillan Davan (MDD 659) | Apr. 11 |
| Mar. 29 Mar. 29 | 002 1 1000 | | Apr. 11 |
| Mar. 29 Mar. 29 | 0044 1000 | $\mathbf{D}_{\mathbf{r}} \mathbf{J} \mathbf{f}_{\mathbf{r}} \mathbf{J} \mathbf{f}_{\mathbf{r}} \mathbf{J}_{\mathbf{r}} \mathbf{J}_{$ | Apr. 11 |
| Mar. 29 Mar. 29 | 00-1 1000 | 100 111 11 1 1 1 1 1 1 1 | 1 |
| mar. 29 | 235A, 1968 | 109 in. Wheelbase Landrover (WAG 9506) at Wyndham (re-called) | Apr. 18 |

Tenders addressed to the Chairman, State Tender Board, 74 Murray Street, Perth, will be received for the abovementioned supplies until 10 a.m. on the dates of closing. Tenders must be properly indorsed on envelopes otherwise they are liable to rejection. Tender forms and full particulars may be obtained on application at the Tender Board Office, 74 Murray Street, Perth.

No Tender necessarily accepted.

29th March, 1968.

A. H. TELFER, Chairman, Tender Board.

STATE TENDER BOARD OF WESTERN AUSTRALIA-continued.

Accepted Tenders

| Schedule No. | Contractor | Particulars | Department Concerned | Rate |
|---------------------|--|---|-------------------------|--|
| 110 | Various | Supply of Soaps and Soap Powders during period from 1st April, 1968, to 31st | Various | Details on application |
| $565 \mathrm{A}/67$ | Electric Control & En- gineering Ltd | March, 1969, as specified Supply, Supervision of Installation and Maintenance of Control, Indication and | S.E.C | For the sum of \$236,287 |
| 794A/67 | A.E.I. Engineering Pty Limited | Telemetery Equipment, as specified Supply of Outdoor Transformers, as speci- fied— | S.E.C. | |
| | | Item 1 Item 2 | | For the sum of \$50,280 For the sum of |
| 894A/67 | William Adams & Co. | Supply of 2 only Fork Lift Trucks, as | W.A.G.R | \$36,000 For the sum of |
| 937A/67 955A/67 | Ltd Various Rablee Engineering Pty Ltd | specified Supply of Tarpaulin Canvas, as specified Supply, Delivery, Manufacture, Super- vision of Installation, Setting to Work, Testing and Maintenance of 2 Fluorida- tion Plants, as specified | W.A.G.R P.W.W.S | \$5,600 each Details on application For the sum of \$6,928.50 |
| 983A/67 1000A/67 | Stott & Hoare Type- writers Pty Limited The English Electric | Supply and Delivery of Accounting Ma- chines, as specified Supply of Oil Circuit Breakers and Current | W.A.G.R S.E.C. | Total contract price \$18,961 |
| • | Co. of Aust. Pty Limited | Transformers, as specified— Item 1 | •••• •••• | For the sum of \$15.120 |
| | | Item 2 | | For the sum of \$6,534 |
| 40A/67 | Murray James Pty Ltd | Item 3 Supply of Coffins during the period from Ist April, 1968, to 31st March, 1969, as | Various | For the sum of \$51 Details on application |
| 45A/67 | Barrow Linton Pty Limited | specified Supply of Weedicide, as specified— Item 1 | W.A.G.R. | At \$2.81 per lb. |
| 53A/68 | Various | Item 2 Item 2 Item 2 | C.L | At \$2.81 per lb. |
| 61A/68 | C. E. Roennfeldt | Firearms Purchase, Dismantling and Removal of a 30 ft x 25 ft School Building (No. 681) | Forests | For the sum of \$60 |
| 67A/68 | Farmers Machinery | at the Forests Department, Ludlow Purchase and Removal of a Lighting Plant | P.W.D | For the sum of \$13 |
| 87A/68 | Company N. Larrson | Purchase and Removal of a Toyota Land- cruiser Utility (Registered No. WAG | M.R.D | For the sum of \$71 |
| 93A/68 | F. H. Purcel | 9689) Purchase and Removal of a Lightning Trailer-mounted $3\frac{1}{2}$ cub. ft Concrete | M.R.D | For the sum of \$11 |
| 94A/68 | Soltoggio Bros | Mixer (Departmental No. MRD 408) Purchase and Removal of a Ledger Hy- draulic Road Roller (Departmental No. MRD 503) | M.R.D | For the sum of \$49 |
| 109A/68 | Soltoggio Bros | Purchase and Removal of a Bitumen Tanker Trailer (Departmental No. MRD | M.R.D | For the sum of \$15 |
| 110A/68 | A. Statham | 419) Purchase and Removal of a Caterpillar D2 Dozer (Departmental No. MRD 682) | M.R.D | \$1,445 |
| 111A/68 | Various | Purchase and Removal of Miscellaneous Materials | | |
| 112A/68 | N. Watson | Purchase and Removal of a Lincoln Welding Plant (Departmental No. MRD 424) | MDD | |
| 114A/68 | Derby Trading Co | Purchase and Removal of a Rogers Low Loader Trailer (Departmental No. MRD 441) | | |
| 115A/68 | H. R. Young | D 1' D L . f . O . t M. | | . For the sum of \$3,266 |
| 122A/68 | R. Buswell | $1 \rightarrow 1$ | P.W.D | 173 11 0 |
| 129A/68 | N . Watson | D 1 J D more 1 of an Arata Disea | | TT /1 C OF |
| 147 A/68 | M. Martinovich | Purchase and Removal of a Lincoln Welder, Model 250 (Serial No. C14374) | | |
| 174A/68 | Dandaragan Shire Council | Purchase and Removal of a Trommel Screen, Trailer-mounted Engine | M.R.D | . For the sum of \$80 |

MINING ACT, 1904

Department of Mines, Perth, 21st March, 1968

IT is hereby notified that, in accordance with the provisions of the Mining Act, 1904, His Excellency the Governor in Executive Council has been pleased to deal with the undermentioned Leases, License to Treat Tailings, Authorities to Mine, Temporary Reserves, and Appointments, as shown below.

(Sgd.) I. R. BERRY, Under Secretary for Mines.

The undermentioned application for a Machinery Lease was approved, conditionally :---

| | Goldfield | | | | District | | | | | No. of Application | | |
|---------|-----------|--|--|--|------------|--|--|--|--|--------------------|--|--|
| Pilbara | | | | | Marble Bar | | | | | 11 (88H) | | |

The undermentioned application for a Mineral Lease was approved, subject to survey :---

| Goldfield | District | No. of Application |
|-----------|----------|--------------------|
| Yalgoo | | 64 |

The undermentioned application for a Tailing Lease was approved, subject to survey :---

| | Goldfield | | | District | | | | | No. of Application | | |
|-----------|-----------|--|--|----------|--|--|--|------|--------------------|--|--|
| Peak Hill | | | | | | | | | 1P (206H) | | |

The undermentioned Miners' Homestead Leases were declared forfeited for breach of covenant, viz., non-payment of rent :---

| Goldfield | District | No. of Lease | Name of Lease | Lessee |
|----------------------------------|----------|-----------------|-------------------------|--|
| Phillips River Phillips River | | 197 239 | "Bendigo" "Isabella" | Edith Lillian Flowers Foord Donald Lewis McColl |

The undermentioned application for a License to Treat Tailings was approved, conditionally :----

| No. | Corres. No. | Licensees | Goldfield | Locality | Period |
|---------------|-------------|---|--------------|------------|---|
| 1C/67 (1674H) | 3884/67 | Roy Albert Dix and Athol Wesley Taylor | Mt. Margaret | Mertondale | Twelve months expiring on the 28th day of February, 1969 |

The undermentioned applications for Renewal of Licenses to Treat Tailings were approved, conditionally :----

| No. | Corres. No. | Licensees | Goldfield | Locality | Period |
|---|-----------------------------|--|--|-----------------------------------|---|
| 4G/67 (1640H) 5G/67 (1641H) 1U/68 (1639H) | 118/67 119/67 2409/66 | Jasper Bright Jasper Bright Athol Wesley Taylor and Jean Watson | North Coolgardie North Coolgardie North Coolgardie | Kookynie Kookynie Davyhurst | Twelve months expiring on the 31st day of October, 1968 Twelve months expiring on the 31st day of October, 1968 Twelve months expiring on the 14th day of February, 1969 |

The undermentioned applications for Authority to Mine on reserved and exempted land were approved :----

| No. | Corres. No. | Occupant | Authorised Holding | Goldfield | Locality |
|--|---|--|--|---|---|
| 1/67 (1567H) 2/67 (1568H) 3/67 (1569H) 4/67 (1570H) 5/67 (1571H) 6/67 (1572H) 7/67 (1573H) 8/67 (1574H) *6Z/67 (1667H) | 785/67 786/67 787/67 788/67 789/67 790/67 791/67 792/67 2601/67 | Maori Tom Kadjiwarra Jane Taylor Nortin Pantleroy Queenie Allen Barney Taylor Ernie Mitchell Martin Pantleroy Kevin Ronald Holmwood | Prospecting Area No. 343 Prospecting Area No. 344 Prospecting Area No. 345 Prospecting Area No. 346 Prospecting Area No. 347 Prospecting Area No. 348 Prospecting Area No. 349 Prospecting Area No. 350 Prospecting Area No. 2836Z | West Pilbara """"""""""""""""""""""""""""""""" | Yandeyarra "" "" "" "" Menzies |

* Conditionally.

MINING ACT, 1904-continued.

The undermentioned Temporary Reserves have been confirmed and the rights of occupancy approved conditionally :----

| No. | Corres. No. | Occupier | Term | Locality | | |
|-------|-------------|---|--|--|--|--|
| 4311H | 1376/67 | Western Mining Corporation Limited | Period expiring on the 16th day of January, 1969 | Mt. Jackson in the Yilgarn Gold- field | | |
| 4489H | 2914/67 | The Broken Hill Proprietary Company Limited | Period expiring on the 7th day of December, 1968 | Dalgaranga in the Murchison and Yalgoo Goldfields | | |
| 4502H | 577/68 | Kennecott Exploration (Aus- tralia) Pty. Ltd. | Period expiring on the 14th day of December, 1968 | Mt. Člement in the Ashburton Goldfield | | |
| 4521H | 3604/67 | Sentinel Mining Co. Inc | Period expiring on the 31st day of December, 1968 | Yarrie Homestead in the Pilbarra Goldfield | | |
| 4522H | 3604/67 | Sentinel Mining Co. Inc | Period expiring on the 31st day of December, 1968 | Nimingarra in the Pilbara Gold- field | | |
| 4541H | 3318/67 | Kennecott Explorations (Aus- tralia) Pty. Ltd. | Period expiring on the 14th day of December, 1968 | Kooline in the Ashburton Gold- field | | |
| 4593H | 284/68 | Alan Róbert Burns | Period expiring on the 18th day of March, 1969 | Wanneroo in the Sonth-West Mineral Field | | |

The Rights of Occupancy for the undermentioned Temporary Reserves have been renewed :----

| No. | Corres. No. | Occupant | Term | Locality |
|----------------|-------------|--|--|--|
| 1991 H | 1594/67 | Bell Bros. Pty. Ltd | Period expiring on the 31 st day of December, 1968 | Pompey's Pillar in the Kimberle Goldfield |
| 2 3 85H | ,, | 39 39 37 | 39 99 99 | 99 99 99 ⁻ |
| 2386H | ,, | ,, ,, ,, | ,, ,, ,, | , , , , , , , , , , , , , , , , , , , |
| 3511H | 544/65 | Cliffs Western Australian Mining Co. Ptv. Ltd. | Period expiring on the 30th day of June, 1968 | Mount Enid in the West Pilbar Goldfield |
| 3772H | 1056/66 | Francis Joseph O'Callaghan and Ronald William Shearer | Period expiring on the 28th day of June, 1968 | Warriedar in the Yalgoo Goldfiel |
| 3902H | 1828/66 | Murchison Exploration and Development Co. | Period expiring on the 5th day of October, 1968 | Wilgie Mia in the Murchison Gold field |

MINING ACT, 1904-1965. Appointments. Department of Mines,

Perth, 21st March, 1968.

HIS Excellency the Governor in Executive Council has been pleased to approve the following appointments, viz.:-

- 573/64-Leslie Pavlinovich as Acting Mining Registrar, Coolgardie, during the ab-sence of the Mining Registrar on relieving duties at Perth as from 19th January, 1968.
- 4501/67-Louis John Checker as Acting Mining Registrar, Leonora, during the ab-sence of the Mining Registrar on leave, to date from 13th February, 1968.
- 761/67-James Bernard Christie as Acting Mining Registrar, Southern Cross, during the absence of the Mining Registrar on leave, to date from the 28th February, 1968.
- Ronald Keith 1983/65-Sergeant White as Bailiff of the Warden's Court, Norseman, vice Sergeant Albert George Rule, transferred to date from 8th February, 1968.

I. R. BERRY, Under Secretary for Mines.

Western Australia.

STATE PUBLIC SERVICE. Public Service (General Division Officers) Salaries Agreement, 1968.

No. 1 of 1968.

THIS agreement, made pursuant to the provisions of the Public Service Arbitration Act, 1966, of Western Australia this Fifteenth day of March, 1968, between the Civil Service Association of Western Australia Incorporated (hereinafter referred to as the Association) of the one part and the Public Service Commissioner (hereinafter referred to as the Commissioner) of the other part, witnesseth that the parties hereto mutually covenant and agree the one with the other as follows:—

1.—Title.

This agreement shall be known as the Public Service (General Division Officers) Salaries Agreement No. 1 of 1968.

2.—Arrangement.

- 1. Title.
- Arrangement. Scope. 2. 3
- 4.
- 5.
- Adjustment of Salary Rates. Male Officers—Salary Classes and Grades. Male Officers—Field Assistants. 6.
- 8.
- Male Officers—Laboratory Assistants. Male Officers—Drafting Assistants. Female Officers—Salary Classes and Grades. Female Officers—Laboratory Assistants and 10. Technical Assistants.
- 11.
- Female Officers—Laboratory Attendants. Female Officers—Telephonists and A Assis-12.tants.
- Female Officers-Drafting Assistants. 13.
- Annual Increments. 14.
- 15. Temporary Employees.
- Copies of Agreement. 16.
- Term of Agreement. 17

3.--Scope.

This agreement shall apply to all Government Officers who are employed in the General Division under and within the meaning of the Public Service Act, 1904-1967.

4.-Adjustment of Salary Rates.

The salary rates prescribed by this agreement shall be varied to the extent necessary to give effect to any decision of the Commonwealth Con-ciliation and Arbitration Commission in a National Wage Case made during the currency of this agreement and expressed to be on general economic grounds and which has general application.

5.—Male Officers—Salary Classes and Grades. (a) The rates of pay for male General Division officers except as provided for Field Assistants (Clause 6), Laboratory Assistants (Clause 7) and Drafting Assistants (Clause 8) shall be as follows:—

| F | Per |
|---|-------|
| Anr | num. |
| Class 1: | \$ |
| 15 years of age | 1,037 |
| 16 years of age | 1,207 |
| 17 years of age | 1,482 |
| 18 years of age | 1,752 |
| 19 years of age | 2,065 |
| 20 years of age | 2,292 |
| 21 years of age or first year of adult | _ |
| | 2,452 |
| 22 years of age or second year of adult service | 2,552 |
| 23 years of age or third year of adult | _, |
| | 2,662 |
| 24 years of age or fourth year of adult | |
| service | 2,782 |
| Class 2: | |
| Minimum | 2.782 |
| | 2,862 |
| Maximum | 2,942 |
| Class 3: | |
| | 2.942 |
| | 3.032 |
| | 3,152 |

- Provided that—
 - (i) an officer who occupies a position which has been classified by an amalgamation of Classes 1 and 2, shall proceed to the intermediate margin of Class 2, after he has been in receipt of the maximum margin of Class 1 for a continuous period of twelve months; and
 - (ii) an officer who occupies a position which has been classified by an amalgamation of Classes 2 and 3, shall proceed to the intermediate margin of Class 3, after he has been in receipt of the maximum margin of Class 2 for a continuous period of twelve months; and
 - (iii) an officer who occupies a position which has been classified by an amalgamation of Classes 1, 2 and 3, shall proceed to the intermediate salary of Class 2 after he has been in receipt of the maximum salary of Class 1 for a continuous period of twelve months and to the intermediate salary of Class 3 after he has been in receipt of the maximum salary of Class 2 for a continuous period of twelve months.

(b) An officer who is over the age of 21 years on appointment may be appointed at a minimum rate of pay based on years of service and not on age.

(c) An officer retained on the maximum salary prescribed for Classes 1, 2 or 3 by subclause (a) for a period of five (5) years shall be paid an allowance of \$60 per annum provided the Permanent Head certifies that such officer is eligible and would be recommended for promotion on the grounds of efficiency and good conduct. An allowance paid under this subclause shall be converted to salary on promotion to a higher position and shall cease should the officer refuse to accept promotion.

(d) Classes and grades beyond a salary of \$3,152 per annum shall be those set out in Schedule A to this agreement.

(e) In allocating salaries or salary ranges, in accordance with Section 12 of the Public Service Arbitration Act, 1966, the Commissioner may amalgamate any two or more classes. 6.—Male Officers—Field Assistants. (a) The rates of pay for male field assistants shall be as follows:—

| | c as 1011 | 0 10 | _ | | | | Per |
|-----------|-----------|--------|------------|------|----|-------|-------|
| | | | | | | | inum. |
| Age o | or Year (| of Adı | ilt Servic | :e | | | \$ |
| 15 | years of | f age | | | | | 1,037 |
| 16 | years of | f age | | | | | 1,207 |
| 17 | years of | f age | | | | | 1,482 |
| 18 | years of | f age | | | | | 1,752 |
| 19 | years of | f age | | | | | 2,065 |
| 20 | years of | f age | | | | | 2,292 |
| 21 | years o | f age | or first | year | of | adult | |
| | | | | | | | 2,452 |
| 22 | years of | | | | | | 0 550 |
| 00 | | | #1=: | | | | 2,552 |
| 23 | years o | - | or third | - | | | 2,662 |
| 24 | years of | | | | | | 2,002 |
| -1 | | | | | | | 2,782 |
| 25 | years o | | | | | | |
| | service | | | | | | 2,902 |
| 26 | years o | | | | | | |
| ~ - | | | | | | | 3,022 |
| 27 | years of | | | | | | 3,152 |
| | SELVICE | | | | | | 0,104 |

Provided that an officer who has been awarded a diploma of an approved Agrictultural College shall be paid—

- (i) one grade above the rate prescribed in this clause for his age, if he is under 21 years of age; or
- (ii) two grades above the rate prescribed in this clause for his age or year of adult service, if he is 21 years of age or over.

(b) An officer who is over the age of 21 years on appointment may be appointed at a minimum rate of pay based on years of service and not on age.

(c) An officer retained on the maximum salary prescribed by subclause (a) for a period of five (5) years shall be paid an allowance of \$60 per annum provided that the Permanent Head certifies that the officer is eligible and would be recommended for promotion on the grounds of efficiency and good conduct. An allowance paid under this subclause shall be converted to salary on promotion to a higher position and shall cease should the officer refuse to accept promotion.

7.—Male Officers—Laboratory Assistants. (a) The rates of pay for male laboratory assistants shall be as follows:—

Per

| | | | | | | | Ar | num. |
|-----|--------|-----|------|---------|---------|------|-------|-------|
| Age | or Yea | r o | f Ad | ult Sei | vice | | | \$ |
| 15 | years | of | age | | | | | 1,103 |
| 16 | years | of | age | | | | | 1,263 |
| 17 | years | of | age | | | | | 1,482 |
| 18 | years | of | age | | | | | 1,752 |
| | | | | | | | | |
| 20 | years | of | age | | | | | 2,292 |
| 21 | years | of | age | or fir | st year | of | adult | |
| | servi | ce | | | | | | 2,452 |
| 22 | years | of | age | or seco | nd yea | r of | adult | |
| | | | | | | | | 2,552 |
| 23 | | | | | rd year | | | 0.000 |
| | | | | | | | | 2,662 |
| 24 | | | | | th yea | | | 0 700 |
| 0.5 | | | | | | | | 2,102 |
| 25 | | | | | th year | | | 2 002 |
| 96 | | | | | th yea: | | | 2,002 |
| 20 | | | | | yea. | | | 3.022 |
| 27 | | | | | nth yea | | | 0,022 |
| | | | | | | | | 3,152 |
| (h) | | | | | er the | | | |
| | | | | | nointo | | | |

on appointment may be appointed at a minimum rate of pay based on years of service and not on age. (c) An officer retained on the maximum salary prescribed by subclause (a) for a period of five (5) years shall be paid an allowance of \$60 per annum provided the Permanent Head certifies that the officer is eligible and would be recommended for promotion on the grounds of efficiency and good conduct. An allowance paid under this subclause shall be converted to salary on promotion to a higher position and shall cease should the officer refuse to accept promotion.

8.—Male Officers—Drafting Assistants.

(a) The rates of pay for male drafting assistants shall be as follows:----

Per Annum.

| | \$ |
|---|-------|
| 21 years of age or first year of adult service | 2,662 |
| 22 years of age or second year of adult service | 2,782 |
| 23 years of age or third year of adult service | 2,902 |
| 24 years of age or fourth year of adult service | 3,022 |
| 25 years of age or fifth year of adult service | 3,152 |
| 26 years of age or sixth year of adult service | 3,292 |
| 27 years of age or seventh year of adult service | 3,432 |
| 28 years of age or eighth year of adult service | 3,577 |
| 29 years of age or ninth year of adult | |

service 3,717 (b) An officer who is over the age of 21 years on appointment may be appointed at a minimum rate of pay based on years of service and not on

9.-Female Officers-Salary Classes and Grades.

age.

(a) Except where otherwise provided in this agreement, the classes and grades applicable to female officers shall be as indicated in Schedule B.

(b) In allocating salaries or salary ranges, in accordance with Section 12 of the Public Service Arbitration Act, 1966, the Commissioner may amalgamate two or more classes.

(c) An adult female officer covered by this agreement who is performing work of the same or a like nature and of equal value to a male officer shall, subject to the principles and conditions laid down by Ministerial Circular (L238/67) dated 28th November, 1967, receive payment on the basis set out in such Circular.

10.—Female Officers—Laboratory Assistants and Technical Assistants.

| | | | | | | | | TCI |
|-----|----------------|-----|------|--------------|--------|----|---------|---------|
| | | | | | | | Ar | num. |
| Age | or Yea | r o | f Ad | lult Serv | ice | | | \$ |
| 15 | years | of | age | • | | | | 1,048 |
| 16 | years | of | age | | | | •••• | 1,133 |
| 17 | years | of | age | | | | | 1,274 |
| 18 | years | of | age | | | | | 1,455 |
| 19 | years | of | age | | | | | 1,614 |
| 20 | years | of | age | | | | | 1,773 |
| 21 | years | of | age | or first | year | of | adult | |
| | servi | се | •••• | •••• | | | | 1,986 |
| 22 | | | | or secon | d year | of | adult | |
| | servi | | | •••• | | | | 2,081 |
| 23 | | | • | or third | - | | | 0 1 0 1 |
| | servi | | | | | | • • • • | 2,161 |
| 24 | | | - | or fourt | - | | | 9 9/1 |
| 25 | servi | | | av. Efth | | | | 2,241 |
| 25 | years servi | | | or fifth | ı year | | | 2.321 |
| | BCI VI | 00 | | | | | | 4,041 |

(b) An officer who is over the age of 21 years on appointment may be appointed at a minimum rate of pay based on years of service and not on age.

(c) An officer who has completed not less than 20 years of continuous permanent service shall be paid an allowance of \$80 per annum, provided the Permanent Head certifies as to the good conduct, diligence and efficiency of the officer.

11.—Female Officers—Laboratory Attendants.

(a) The rates of pay for female laboratory attendants shall be as follows:—

| | | | | | | | Ar | inum. |
|-----|--------|-----|-------|-----------|--------|----|-------|-------|
| Age | or Yea | r o | of Ac | lult Serv | vice | | | \$ |
| 15 | years | of | age | | | | | 908 |
| 16 | years | of | age | | | | | 1,051 |
| 17 | years | of | age | | | | | 1,135 |
| 18 | years | of | age | | | | | 1,278 |
| 19 | years | of | age | | | | | 1,459 |
| 20 | years | of | age | | | | | 1,665 |
| 21 | | | | or firs | t year | of | | |
| | servio | | | | •••• | | | 1,818 |
| 22 | | | age | or secon | d year | of | adult | |
| | servio | | | | | | | 1,928 |
| 23 | | | age | or thir | d year | of | | |
| | servio | | | | | | | 2,028 |
| 24 | | | age | or fourt | h year | of | adult | |
| | servi | ce | | | | | | 2,108 |

(b) An officer who is over the age of 21 years on appointment may be appointed at a minimum rate of pay based on years of service and not on age.

(c) An officer who has completed not less than 20 years of continuous permanent service shall be paid an allowance of \$80 per annum, provided the Permanent Head certifies as to the good conduct, diligence and efficiency of the officer.

12.-Female Officers-Telephonists and Assistants.

(a) The rates of pay for female telephonists and assistants shall be as follows:— Per

| | | | | | | | Ar | num. |
|-----|-------------------|------|-----|----------|--------|---|-----------|-------|
| Age | or Yeai | of | Ad | ult Serv | vice | | | \$ |
| 15 | years (| of a | age | | | | | 940 |
| 16 | years o | of a | age | | | | | 1,070 |
| 17 | years o | of a | age | | | | | 1,160 |
| 18 | years o | of a | ıge | | | | | 1,300 |
| 19 | years o | of a | age | | | | • | 1,480 |
| 20 | years o | of a | age | ···• | | | •• | 1,685 |
| 21 | years servic | | | or firs | • | | adult | 1,840 |
| 22 | years o servic | | | or secon | | | | 1,950 |
| 23 | years servic | | | or thir | | - | adult | 2,050 |
| 24 | years of service | | | or fourt | h year | | | 2,130 |

(b) An officer who is over the age of 21 years on appointment may be appointed at a minimum rate of pay based on years of service and not on age.

(c) An officer who has completed not less than 20 years of continuous permanent service shall be paid an allowance of \$80 per annum, provided the Permanent Head certifies as to the good conduct, diligence and efficiency of the officer.

(d) A female assistant who passes an examination in typewriting at 40 words per minute as approved by the Commissioner shall be paid an allowance of \$40 per annum.

(e) A female telephonist who passes a Telehonists' Efficiency Examination as approved by the Commissioner shall be paid an allowance of \$40 per annum. 13.—Female Officers—Drafting Assistants.

(a) The rates of pay for female drafting assistants shall be as follows:—

| | | | An | num. |
|-------------------------------------|--------------|-----------|-------|-------|
| Age or Year of | Adult Servi | ice | | \$ |
| 16 years of ag | ge | | | 1,113 |
| 17 years of ag | | | | 1,274 |
| 18 years of ag | ;e | | | 1,455 |
| 19 years of ag | ge | | | 1,614 |
| 20 years of ag | ge | | | 1,773 |
| 21 years of a | | | | 1 006 |
| | | | | 1,986 |
| 22 years of ag service | e or second | | | 2,161 |
| 23 years of a | | year of | adult | |
| 24 years of ag | | ı year of | adult | |
| 25 years of a service | ge or fifth | | | 2,356 |
| 26 years of a service | ge or sixth | | | 2,426 |
| 27 years of ag service | e or seventl | | | 2,535 |
| 28 years of as service | ge or eighth | | | 2,610 |
| Provided that an a salary of \$2,30 | | | | |

(i) has completed and passed an efficiency examination in the appropriate group of subjects of the Technical Education Division of the Education Department, herein listed:—

Engineering Drafting-

- Elementary Drawing, Mechanical Drawing I, Qualifying Mathematics D; or
- Such other subjects of equivalent standard as may be approved by the Public Service Commissioner.

Architectural Drafting----

Freehand Drawing, Building Construction I, Qualifying Mathematics D.

Cartographic Drafting-

- Plan Drawing I, Cartographic Reproduction of Maps and Plans I, Qualifying Mathematics D; or
- (ii) has completed six years of continuous service as a Drafting Assistant after attaining the age of 21 years.

(b) Subject to a satisfactory report from the Permanent Head concerning the officer's conduct, diligence and efficiency, an officer who completes and passes the prescribed efficiency examination before reaching a salary of \$2,356 per annum, shall be paid an allowance of \$60 per annum, provided that such allowance shall convert to salary and cease when a salary margin of \$2,356 per annum is reached.

(c) An officer who is over the age of 21 years on appointment may be appointed at a minimum rate of pay based on years of service and not on age.

(d) An officer who has completed not less than 20 years of continuous permanent service shall be paid an allowance of \$80 per annum, provided the Permanent Head certifies as to the good conduct, diligence and efficiency of the officer.

14.—Annual Increments.

Subject to good conduct, diligence and efficiency an officer shall proceed from the minimum to the maximum of his salary range by annual increments according to the grades of such classification.

15.—Temporary Employees.

A person employed in a temporary capacity in the General Division under the provisions of section 31 of the Public Service Act, 1904-1967, shall be paid at a daily or weekly rate of pay equivalent to the annual rate that would be payable under the provisions of this agreement to a permanent officer engaged on duties of a similar nature and equal responsibility.

16.—Copies of Agreement.

Every officer and temporary employee shall be entitled to have access to a copy of this agreement. Sufficient copies shall be available in each Department for this purpose.

17.—Term of Agreement.

This agreement shall operate as from and including the fifteenth day of March, 1968, and shall remain in force for a period of three years, provided that either of the parties may after the fifteenth day of March, 1969, negotiate with the other party to amend or add to this agreement or approach the Arbitrator for an amendment to this agreement.

In witness whereof the parties hereto have hereunto set their hands and seals the day and year first before written.

Signed by the Public Service Commissioner of Western Australia in the presence of—

J. B. CROOKS.

The Common Seal of the Civil Service Association of Western Australia (Incorporated) was hereunto

affixed in the presence of J. R. FLETCHER, Trustee, B. E. CORBOY, Trustee. B. J. COLLIER,

R. H. DOIG.

General Secretary.

[L.S.]

Schedule A.

MALE OFFICERS—GENERAL DIVISION.

| | Salary Cl | asses and Grades | • |
|--------|-----------|------------------|---------------|
| Class | Minimum | Intermediate | Maximum |
| | \$ | \$ | \$ |
| 1 | 3,292 | | 3,432 |
| 2 | 3,577 | | 3,717 |
| 3 | 3,872 | | 4,022 |
| 4 | 4,182 | | 4,342 |
| 5 | 4,502 | | 4,662 |
| 6 | 4,827 | | 4,987 |
| - 7 | 5,157 | 5,327 | 5,502 |
| 8 | 5,682 | | 5,867 |
| 9 | 6,052 | | 6,24 2 |
| 10 | 6,432 | | 6,622 |
| 11 | 6,817 | ****** | 7,007 |
| 12 | | | 7,327 |
| 13 | | | 7,657 |
| | | | |

Schedule B.

FEMALE OFFICERS—GENERAL DIVISION. Salary Classes and Grades.

| Class | Minimum | Intermediate | Maximum |
|----------|---------|--------------|----------------|
| | \$ | \$ | \$ |
| . 1 | 2,535 | | 2,610 |
| 2 | 2,710 | | 2,815 |
| 3 | 2,955 | | 3,100 |
| 4 | 3,245 | | 3,390 |
| 5 | 3,540 | | 3,6 9 0 |
| 6 | 3,840 | | 3, 99 0 |
| 7 | 4,140 | | 4,290 |

COMPANIES ACT, 1961-1966.

(Section 260 (2).)

Notice of Meeting of Creditors. S. A. Keirle & Co. Pty. Ltd.

NOTICE is hereby given that pursuant to section 260 (2) of the Companies Act, 1961-1966, a Meeting of the Creditors of S. A. Keirle & Co. Pty. Ltd. will be held at the Offices of Melsom, Wilson & Partners, Second Floor, Atlas Building, 8 Esplanade, Perth, on Wednesday, the 17th day of April, 1968, ot 2.20 mm at 3.30 p.m.

Dated at Perth this 21st day of March, 1968. G. HAROLD, Director.

P. PUSEY,

Director.

COMPANIES ACT, 1961.

NOTICE is hereby given that at a general meeting of the members of Edward Barnett Pty Ltd duly convened and held at 1st Floor "Homeric House," 442 Murray Street, Perth, on Saturday the 23rd March, 1968, the following Special Resolution was duly passed:-

That the Company be wound up voluntarily and that Henry Maxwell Kitson, Chartered Accountant, be appointed Liquidator.

Dated this 28th day of March, 1968.

H. M. KITSON, Secretary.

TRUSTEES ACT, 1962.

Notice to Creditors and Claimants.

THE WEST AUSTRALIAN TRUSTEE EXECUTOR AND AGENCY COMPANY LIMITED, of 135 St George's Terrace, Perth requires creditors and other persons having claims (to which section 63 of the Trustees Act, 1962, relates) in respect of the estates of the undermentioned deceased persons, to send particulars of their claims to it by the date stated hereunder, after which date the Com-pany may convey or distribute the assets, having regard only to the claims of which it then has notice.

Last Day for Claims 29th April, 1968.

- Thompson, Elsie, formerly of Great Northern Highway, Middle Swan, but late of 18 Kalgoorlie Street, Mt. Hawthorn, widow, died 17/1/68.
- ades, William Smith, formerly of "The Anchorage," Scarborough Beach Road, Osborne Park, but late of 35 Hutt Road, Morley, retired Naval officer, died 21/1/68. Rhoades.
- Mayes, Paul Sylvester, late of 44 Coogee Street, Mt. Hawthorn, bootmaker, died 25/10/67.
- Trotter, Ronald Hamilton, late of 24 Kingsland Avenue, City Beach, fruit and vegetable merchant, died 17/1/68.
- Appleyard, Adelaide Hilda, formerly of 20 Clive Road, Mt. Lawley, late of Parksight Hospital, Subiaco, widow, died 12/11/67.
- Everett, Mary Jane, formerly of 96 Napier Street, Cottesloe, late of St. Pauls Hospital, 19 Doongalla Road, Attadale, widow, died 15/12/67.
- Flindell, Walter Richard, formerly of 89 South Street, South Fremantle, late of 12 Prinsep Road, Melville, retired clerk, died 5/2/68.

Last Day for Claims 5th May, 1968

- Watson, Andrew Johnstone, formerly of Williams, late of 352 Middleton Road, Albany, stock agent, died 1/11/67.
- McNamara, William Patrick (usually known as George Maxwell Maitland), formerly of Cabrini Hospital, Guildford Road, Maylands, late of Martindale Hospital, retired contractor, died 23/12/67.

Dated at Perth this 28th day of March, 1968. W. H. N. COOMBS,

Manager.

TRUSTEES ACT, 1962.

Notice to Creditors and Claimants.

CREDITORS and other person having claims (to which section 63 of the Trustee's Act relates) in respect of the estates of the undermentioned deceased persons are required to send particulars dates shown hereunder after which dates I may convey or distribute the assets, having regard only to the claims of which I then have notice.

Dated at Perth this 25th day of March, 1968.

A. E. MARSHALL, Public Trustee, 555 Hay Street, Perth.

Name; Address; Occupation; Date of Death. Last date for claims, 29th April, 1968.

- Benito, Luis; 185 Royal Street, East Perth; motor mechanic; between 28/6/67 and 20/7/67.
- Sexton, William Edward; 184 Hare Street, Kal-goorlie; painter; 8/3/68.

Last date for claims, 6th May, 1968.

- Davidson, Cyril Henry; 1 Elvire Street, Midland; retired farmer; 24/1/68.
- 85 Reynolds Street, Embling, Ernest Richard: Busselton; retired mill hand; 25/2/68.
- Rees, Ernest John; 10 Medic Street, Collie; coal miner; 11/2/68.

Last date for claims, 17th May, 1968.

- Blair, John Rankine; 158 Grantham Street, Floreat Park; shipping clerk; 19/2/68.
- Whitehead, Julia May; 69 Central Avennue, Maylands; widow; 6/3/68.
- Henry, Mabel; 45 Kitchener Avenue, Victoria Park; married woman; 7/12/67.
- Viol, Henry Wilhelm; formerly of Dalwallinu, late of 75 Louise Street, Nedlands; bank officer; 13/2/68.
- Goodes, Raymond Noel; 115 Watkins Street, White Gum Valley; retired manager; 26/12/67.
- Benson, George Albert; 44 York Street, South Perth; retired clerk; 6/11/67.
- Matthews, Edward Leonard; 42 Victor Street, Hilton Park; Western Australian Government Railway oiler; 8/12/67.
- Martin, Hearle Forrest Snell, also known as Martin, Peter; Ch orchardist; 12/11/67. Chidlow; storeman and
- Richards, Lilian Florence; 18 Kate Street, East Victoria Park; widow; 27/1/68.
- Hughes, David Maurice; 216 Shaftesbury Avenue, Bedford; retired painter; 23/1/68.

GOVERNMENT GAZETTE.

NOTICE.

Subscriptions are required to commence and terminate with a quarter.

The Government Gazette is published on Friday in each week, unless interfered with by public holidays or other unforeseen circumstances.

SUBSCRIPTIONS.—The subscription the to Government Gazette is as follows:—Annual sub-scription, \$12; nine months, \$10; six months, \$7; three months, \$4; single copy (current year), \$0.30; single copy (previous years, up to 10 years), \$0.50; single copy (over 10 years), \$0.80.

ACTS OF PARLIAMENT, ETC., FOR SALE AT GOVERNMENT PRINTING OFFICE.

In every case postage is additional to the printed price.

| printed price. | | | | | | |
|-------------------------------------|----------|-------|------------|---------|------------|--|
| Abattoirs Act | | | | | \$ 0.20 | |
| Abattoirs Act Administration Act | | | | | 0.20 | |
| Adoption of Children | A of | •••• | | | 0.30 | |
| | | | Act | and | 0.10 | |
| Associations Incorp Regulations | | | ACU | anu | 0.20 | |
| Auctioneers Act | | | | | 0.15 | |
| Bills of Sale Act | | | | | 0.30 | |
| Brands Act | | | | | 0.20 | |
| Bush Fires Act | | | | •••• | 0.40 | |
| Carriers Act | | | | | 0.05 | |
| Child Welfare Act | | | | | 0.40 | |
| Companies Act | | | | | 2.00 | |
| Dairy Industry Act | | | | | 0.20 | |
| Dairy Products Mark | teting | Reg | ulation | Act | 0.20 | |
| Declarations and Atte | estatio | ons A | ct | | 0.05 | |
| Dentists Act | | | | •••• | 0.30 | |
| Dog Act | | •••• | | | 0.20 | |
| Dried Fruits Act | | | | | J.20 | |
| Droving Act | | | | •••• | 0.15 | |
| Egg Marketing Act | | | | | 0.20 | |
| Electoral Act | | | | | 0.40 | |
| Electricity Act | | | | | 0.30 | |
| Employment Brokers | Act | | •••• | | 0.15 | |
| Evidence Act | | | | | 0.40 | |
| Factories and Shops | Act | | | | 0.40 | |
| Feeding Stuffs Act | | | | | 0.10 | |
| Fertilisers Act | | •••• | | | 0.15 | |
| Firearms and Guns A | Act | | | | 0.15 | |
| Fisheries Act | | | | | 0.30 | |
| Forests Act | | | •••• | | 0.20 | |
| Fremantle Harbour 7 | rust | Act | | | 0.30 | |
| Gold Buyers Act | | | | | 0.20 | |
| Friendly Societies Act | and | Amei | ndment | s | 0.30 | |
| Hawkers and Pedlars | Act | | | | 0.05 | |
| Health Act | | | •• | | 1.00 | |
| Hire Purchase Act | | | | | 0.30 | |
| Illicit Sale of Liquor | Act | | | | 0.10 | |
| Industrial Arbitration | | | | | 1.00 | |
| Inebriates Act | | | | •••• | 0.15 | |
| Infants, Guardianshir | o of, | Act | | | 0.15 | |
| Inspection of Machine tions | ery A | ct wi | th Reg | ula- | 0.40 | |
| Inspection of Scaffold | | | | | 0.20 | |
| Interpretation Act | | | | | 0.30 | |
| Irrigation and Rights | | | | | 0.30 | |
| | | | | | 0.40 | |
| Legal Practitioners Ac | | | | | 0.30 | |
| Land Act | | | | | 0.50 | |
| Licensed Surveyors A | | | | | 0.20 | |
| Licensing Act | | | | | 0.70 | |
| <u> </u> | | | | | v | |

| Acts of Parliament, et | c.—continued. |
|------------------------|---------------|
|------------------------|---------------|

| Acts of Parliament, etc.—contin | |
|---|------------|
| Limitation Act | \$ 0.20 |
| Timeited Deptresseling Ast | 0.10 |
| | 0.05 |
| | |
| Dennis and Ant | |
| Marriage Act Married Women's Property Act | |
| Medical Practitioners Act | 0.20 |
| Metropolitan Water Supply, Sewerage | |
| Drainage Act | 0.40 |
| Milk Act | 0.30 |
| Mine Workers' Relief Fund Act and Re | gu- |
| lations | 0.35 |
| Mines Regulation Act | 0.50 |
| Money Lenders Act | 0.25 |
| Native Welfare Act | 0.20 |
| Partnership Act | 0.15 |
| Pawnbrokers Act | 0.15 |
| Pearling Act | 0.30 |
| Petroleum Act | 0.35 |
| Pharmacy Act | 0.30 |
| Prevention of Cruelty to Animals Act | 0.20 |
| Plant Diseases Act | 0.20 |
| Poisons Act | 0.40 |
| Public Service Act | 0.35 |
| Public Works Act | 0.40 |
| Purchasers' Protection Act | 0.10 |
| Sale of Goods Act | 0.20 |
| Second-hand Dealers Act | 0.10 |
| Seeds Act | 0.15 |
| Shearers' Accommodation Act | 0.15 |
| Stamp Act | 0.40 |
| State Housing Act | 0.40 |
| State Transport Co-ordination Act | 0.30 |
| State Trading Concerns Act | 0.20 |
| Superannuation and Family Benefits Act | 0.40 |
| Supreme Court Act | 0.40 |
| Timber Industry Regulation Act and Reg | |
| lations | 0.35 |
| Town Planning and Development Act | 0.30 |
| Trading Stamp Act | 0.20 |
| Traffic Act | 0.50 |
| Transfer of Land Act | 0.50 |
| Truck Act | 0.15 |
| Trustee Act | 0.50 |
| Unclaimed Moneys Act | 0.10 |
| Vermin Act | 0.40 |
| Veterinary Act | |
| Water Boards Act | |
| | 0.30 |
| Waights and The | 0.30 |
| Weights and Measures Act | 0.30 |
| Weights and Measures Act Workers' Compensation Act | 0.30 |

Postage Extra.

SPECIAL NOTICE.

ADVERTISEMENTS.—Notices for insertion must be received by the Government Printer at the Government Printing Office, Station Street. Wembley, or at the Main Hall, Treasury Buildings, St. George's Terrace, Perth, BEFORE TEN O'CLOCK a.m. on THURSDAY, or the day preceding the day of publication, and are charged at the following rates:-

For the first eight lines, \$2.

For every additional line, 20c.

and half-price for each subsequent insertion.

To estimate the cost of an advertisement, count eight words to a line; heading, signature and date being reckoned as separate lines.

All fees are payable in advance. Remittances should be made by money order, postal note, or cheque.

Where signatures are appended to copy for publication in the Government Gazette they must appear in typewritten or block characters below the written signature. Unless this is done, no responsibility will be accepted by this office for any error in the initials or names as printed.

The office at the Treasury Buildings, Perth, will be closed each day between 1 p.m. and 2 p.m.

All communications should be addressed to "The Government Printer, Station Street, Wembley."

| CONTENTS. | |
|-----------|--|
|-----------|--|

CONTENTS.PageAgriculture, Department of849Appointments814, 815, 836Architects' Board849Barristers' Board814Bush Fires Act835-6Chief Secretary's Department805-6, 815Commissioners for Declarations814Companies Act817Country Areas Water Supply Act810, 837Country Towns Sewerage Act816Deceased Persons' Estates857Dentists Registered816-25Dried Fruits Act849Factories and Shops807Connersent Employees (Promotions Appeal Board) Act 849

 Forestry
 809

 Government Employees (Promotions Appeal Board) Act 849

 Health Department
 815

 Hospitals Act
 815

 Labour, Department of
 806, 807 9, 826-35, 847

 Legal Contribution Trust Act, 1967—Day of coming into operation
 805

 Licensing
 814

 Local Government Department
 815

 Medical Department
 811, 836-43

 Main Roads
 846

 Medical Department
 811, 836-43

 Main Roads
 846

 Medical Department
 811, 836-43

 Municipalities
 811, 836-43

 Notice of Intention to Sell Resumed Land
 845-9

 Orders in Council
 807-11, 836-43

 Notices of Intention to Resume Land
 845-9

 Orders in Council
 807-11, 836-43

 Notices of Intention to Resume Land
 845-9

 Orders in Council
 807-11, 836-43

 Petroleum (Submerged Lands) Act, 1967—Day of coming into operation
 807

 Prisons Act
 960-66

 Proclamations
 805-6

 Public Service Arbitration
 805-6

 Public Service Holiday
 811-3

 State Housing Act
 830

 Tender Board
 830-1

 Tenders Accepted
 836, 851

 Tenders Invited
 837, 850

 Town Planning
 836, 851

 Treasury
 806-7

 Trustees Act
 857

Page