

Gazette Government

OF

WESTERN AUSTRALIA

(Published by Authority at 3.30 p.m.)

(REGISTERED AT THE GENERAL POST OFFICE, PERTH, FOR TRANSMISSION BY POST AS A NEWSPAPER)

PERTH: FRIDAY, 10th JANUARY No. 5]

Transfer of Land Act, 1893-1959. PROCLAMATION

WESTERN AUSTRALIA, TO WIT, DOUGLAS KENDREW, Governor.

[L.S.] Most Distinguished Order of Saint Michael and Saint George, Companion of the Most Honourable Order of the Bath, Commander of the Most Excellent Order of the Bittish Empire, Companion of the Distinguished Service Order, Governor in and over the State of Western Australia and its Dependencies in the Commonwealth of Australia.

Corres. 5735/50, V.3.

WHEREAS by the Transfer of Land Act, 1893-1959, the Governor is empowered by Proclamation in the Government Gazette to revest in Her Majesty as of Her former estate all or any lands, whereof Her Majesty may become the registered proprietor; and whereas Her Majesty is now the registered proprietor of the lands described in the Schedules hereto: Now, therefore, I, the Governor, with the advice and consent of the Executive Council, do by this my Proclamation revest in Her Majesty, Her heirs and successors, the land described in the Schedules hereto as of Her former estate.

Given under my hand and the Public Seal of the said State, at Perth, this 19th day of December, 1968.

By His Excellency's Command,

STEWART BOVELL, Minister for Lands.

GOD SAVE THE QUEEN !!!

Schedule 1.

Corres. No.; Description of Land; Certificate of Title Volume; Folio.

4045/67; Portion of Greenmount Suburban Lot 171 and being lot 19 on Diagram 35465; 1129; 726.

3834/67; Mt. Barker Lot 99; 81; 144A. 1475/65; Portion of Kojonup Location 6733; 53; 72A.

1474/65; Portion of Kojonup Location 387; 68; 140A.

Schedule 2.

[1969

Corres. No.; Description of Land.

1694/67; Portion of Canning Location 31 and being 1694/67; Portion of Canning Location 31 and being lot 100 on Diagram 35804 and being part of the land comprised in Certificate of Title Volume 1034, Folio 585.
3517/68; Portion of Plantagenet Location 2471 and being lot 194 on Plan 8546 and being part of the land comprised in Certificate of Title Volume 11, Folio 76A.
3907/66; Portion of Swan Location 1122 being lot 57 on Diagram 33913 and being part of the land comprised in Certificate of Title Volume 1159, Folio 504.
180/66; Portion of Plantagenet Location 2471 and

180/66; Portion of Plantagenet Location 2471 and

180/66; Portion of Plantagenet Location 2471 and being lot 91 on Plan 8546 and being part of the land comprised in Certificate of Title Volume 11, Folio 76A.
2593/67; Portion of Canning Location 16 and being lot 71 and 75 on Plan 8935 and being part of the land comprised in Certificate of Title Volume 1130, Folio 520.
2401/67; Portion of Greenmount Lot 363 and being lot 34 on Plan 8944 and being part of the land comprised in Certificate of Title Volume 45. Folio 239A. 45, Folio 239A.

2894/68; Portion of Greenmount Lot 362 and being lot 44 on Plan 8944 and being part of the land comprised in Certificate of Title Volume 45 Folio 239A.

1233/67; Portion of Swan Locations 1178 and 1216 being the portion coloured blue and market "Drain Reserve" on Plan 8868 and being part of the land comprised in Certificate of Title Volume 35, Folio 66A.

3593/67; Portion of Canning Location 32 and being lot 69 on Diagram 35357 and being part of the land comprised in Certificate of Title Volume 1049, Folio 122.

2474/65; Portion of Leschenault Location 31 and

being the portions coloured blue and marker "Drain Reserve" on Plan 8709 and being par of the land comprised in Certificate of Title Volume 19, Folio 176A.

3276/66; Portion of Swan Location 1214 and being the portion coloured blue and marked "Drain Reserve" on Diagram 33894 and being part of the land comprised in Certificate o Title Volume 26, Folio 37A.

1600/67; Portion of Canning Location 14A and being the portion coloured blue and marked "Drain Reserve" on Plan 8898 and part of the land comprised in Certificate of Title

Volume 1194, Folio 367.

1970/67; Portion of Geraldton Lot 1174 being lot
13 on Plan 9023 and being part of the land
comprised in Certificate of Title Volume 1078,

Folio 113.

4101/55; Portion of Wellington Location 1 and being lot 62 on Diagram 35230 and being the balance of the land comprised in Certificate of Title Volume 1277, Folio 399.

1971/67; Portion of Cockburn Sound Location 400

and being the portion coloured blue and marked "Drain Reserve" on Diagram 34966 and being part of the land comprised in Certificate of Title Volume 1295, Folio 354.
374/67; Portion of each of Greenmount Suburban

Lots 51, 52 and Greenmount Lot 50 and being lot 111 on Plan 8838 and being part of the land comprised in Certificate of Title Volume

46, Folio 156A.

592/66; Portion of Canning Location 18 being lot 95 on Plan 8945 and being part of the land comprised in Certificate of Title Volume 1235, Folio 586.

AT a Meeting of the Executive Council held in the Executive Council Chamber, at Perth, this 19th day of December, 1968 the following Orders in Council were authorised to be issued:—

Child Welfare Act, 1947-1967.

ORDER IN COUNCIL.

WHEREAS by section 19 (2) (a) of the Child Welfare Act, 1947-1967, it is provided that the Governor may appoint such persons, male or female, as he may think fit, to be members of any particular Children's Court and may determine the respective seniorities of such members; and whereas by section 19 (1) (b) (ii) of the said Act the Governor may amend, vary or revoke any such appointment: Now, therefore, His Excellency the Governor, by and with the advice and consent of the Executive Council, doth hereby appoint Leslie Arthur Waters as a member of the Child-Leslie Arthur Waters as a member of the Children's Court at Mt. Goldsworthy and doth hereby revoke the appointment of Peter Henry Cribb as a member of the Children's Court at Mt. Goldsworthy.

W. S. LONNIE, Clerk of the Council.

Land Act, 1933-1968.

ORDER IN COUNCIL.

Corres. 3978/68.

WHEREAS by section 33 of the Land Act, 1933-1968, it is made lawful for the Governor to direct that any Reserve shall vest in and be held by any municipality, body corporate, or other person or persons to be named in the order in trust for the like or other public purposes to be specified in such order; and whereas it is decreased. order; and whereas it is deemed expedient that Reserve No. 29568 should vest in and be held by the Shire of Ravensthorpe, in trust for the purpose of Tourist Look-out: Now, therefore, His Excellency the Governor, by and with the advice and consent of the Excellency that the street of the of the Executive Council, doth hereby direct that the beforementioned Reserve shall vest in and be held by the Shire of Ravensthorpe in trust for the purpose aforesaid, subject nevertheless to the powers reserved to him by section 37 of the said Act.

> W. S. LONNIE, Clerk of the Council.

Land Act, 1933.

ORDERS IN COUNCIL.

WHEREAS by section 33 of the Land Act, 1933, it is made lawful for the Governor to direct that any Reserve shall vest in and be held by any muni-

cipality, body corporate, or other person or persons to be named in the order, in trust for any of the purposes set forth in section 29 of the said Act, or for the like or other public purposes to be specified in such order and with power of sub-leasing; and whereas it is deemed expedient, as

Corres. 361/99.—That Reserve No. 6266 should vest in and be held by the Shire of York, in trust for the purpose of Municipal Purposes.

Corres. 2768/58.—That Reserve No. 29571 should vest in and be held by the City of Melville, in trust for the purpose of Public Recreation.

Corres. 2033/32.—That Reserve No. 29586 should vest in and be held by the Shire of Perenjori, in trust for the purpose of Stock Sale Yards.

therefore, His Excellency the Governor, Now, therefore, His Excellency the Governor, by and with the advice and consent of the Executive Council, doth hereby direct that the beforementioned Reserves shall vest in and be held by the abovementioned bodies, in trust for the purposes aforesaid, with power to the said bodies, subject to the approval in writing of the Minister for Lands being first obtained, to lease the whole or any portion of the said Reserves for any term not any portion of the said Reserves for any term not exceeding 21 years from the date of the lease subject nevertheless to the powers reserved to him by section 37 of the said Act.

> W. S. LONNIE, Clerk of the Council.

Forests Act, 1918. ORDER IN COUNCIL.

Forests 61/62; Lands 2442/28, V2.

WHEREAS by the Forests Act, 1918, it is provided that the Governor may by Order in Council dedicate any Crown lands as State Forests within the meaning and for the purpose of that Act: Now, therefore, His Excellency the Governor, with the advice and consent of the Executive Council, doth hereby dedicate the area described in the schedule hereto as an addition to State Forest No. 28 within the meaning and for the purposes of the said Act.

Schedule.

The whole of Nelson Location 12997 containing 11 acres 2 roods 5 perches bounded by lines starting from the southwestern corner of location 6115 and extending easterly along the southtion 6115 and extending easterly along the southernmost boundary of that location to the western boundary of location 238; thence southerly along that boundary to the northern boundary of Tanjanerup Agricultural Area lot 7; thence westerly and south-southwesterly along boundaries of that lot to the eastern side of Road Number 2996, thence generally northerly along that side to the starting point. (Public Plan 439 A/40, B1.)

W. S. LONNIE, Clerk of the Council.

Metropolitan Water Supply, Sewerage, and Drainage Act, 1909-1967.

Metropolitan Water Supply. ORDER IN COUNCIL.

M.W.B. 816382/68.

WHEREAS by the Metropolitan Water Supply, Sewerage and Drainage Act, 1909-1967, it is prowided that, subject to the provisions of the Act, the Metropolitan Water Supply, Sewerage and Drainage Board shall, with the approval of the Governor, have power to construct, provide and extend Water Works, Sewerage Works and Metro-politan Main Drainage Works; and whereas the politan Main Drainage Works; and whereas the preliminary requirements of the said Act have been complied with and plans sections and estimates in respect of the works hereinafter mentioned have been submitted to and approved by the Governor in Council: Now, therefore, His Excellency the Governor, by and with the advice and consent of the Executive Council, does hereby empower the Metropolitan Water Supply, Sewerage, and Drainage Board to undertake the construction of the following works under the said Act. namely:-

Shire of Perth.

The construction of a twenty-one inch diameter water main in Woodlands about five thousand, five hundred feet in length complete with valves and all necessary apparatus. This Order in Council shall take effect from

the 10th day of January, 1969.

W. S. LONNIE, Clerk of the Council.

Metropolitan Water Supply, Sewerage, and Drainage Act, 1909-1967. Metropolitan Main Drainage.

ORDER IN COUNCIL.

M.W.B. 487745/68.

M.W.B. 487745/68.

WHEREAS by the Metropolitan Water Supply, Sewerage, and Drainage Act, 1909-1967, it is provided that, subject to the provisions of the Act, the Metropolitan Water Supply, Sewerage and Drainage Board shall, with the approval of the Governor, have power to construct, provide and extend Water Works, Sewerage Works and Metropolitan Main Drainage Works; and whereas the preliminary requirements of the said Act have been complied with and plans sections and estimates complied with and plans sections and estimates in respect of the works hereinafter mentioned have been submitted to and approved by the Governor in Council: Now, therefore, His Excellency the Governor, by and with the advice and consent of the Executive Council does hereby empower the Metropolitan Water Supply, Sewerage, and Drainage Board to undertake the construction of the following works under the said Act, namely:-

> Shire of Swan-Guildford. Eden Hill Drainage Area.

The construction of approximately 4,200 feet of pipe and open drain, and all other things connected therewith and shown on plan M.W.B. 10100.

This Order in Council shall take effect from the 10th day of January, 1969.

W. S. LONNIE, Clerk of the Council.

Metropolitan Water Supply, Sewerage and Drainage Act, 1909-1967. Metropolitan Main Drainage.

ORDER IN COUNCIL.

M.W.B. 489544/68.

M.W.B. 489544/68.
WHEREAS by the Metropolitan Water Supply, Sewerage and Drainage Act, 1909-1967, it is provided that, subject to the provisions of the Act, the Metropolitan Water Supply, Sewerage and Drainage Board shall, with the approval of the Governor, have power to construct, provide and extend Water Works, Sewerage Works and Metropolitan Main Drainage Works; and whereas the preliminary requirements of the said Act have been complied with and plans sections and estimates in complied with and plans sections and estimates in complied with and plans sections and estimates in respect of the works hereinafter mentioned have been submitted to and approved by the Governor in Council: Now, therefore, His Excellency the Governor, by and with the advice and consent of the Executive Council, does hereby empower the Metropolitan Water Supply, Sewerage and Drainage Board to undertake the construction of the following works under the said Act, namely:—

Shire of Perth.

Scarborough No. 1 Drainage Area.

Cobb Street Branch Drain Sections 1 and 2.

The construction of compensating basins, pumping stations and approximately 3,000 ft. of piped drain together with all necessary apparatus connected therewith, as shown on plan M.W.B. 10087.

This Order in Council shall take effect from the 10th day of January, 1969.

W. S. LONNIE, Clerk of the Council.

Premier's Department, Perth, 31st December, 1968.

IT is hereby notified for public information that His Excellency the Governor has approved of the following temporary allocation of portfolios during the absence in the Eastern States of the Hon. L. A. Logan, M.L.C., from 8th January, 1969:

The Honourable James Frederick Craig, M.L.A., to be Acting Minister for Local Government, Town Planning and Child Welfare.

W. S. LONNIE, Under Secretary, Premier's Department.

LAND AGENTS ACT, 1921 (AS AMENDED).

Application for License in the First Instance.

To the Court of Petty Sessions at Perth:

FREDERICK SPENCER JOHNSTON, of 21 Hurlingham Road, South Perth, Real Estate Salesman, having attained the age of twenty-one years, hereby apply on my behalf for a license to carry on the business of a land agent under the Land Agents Act, 1921 (as amended). The principal place of business will be at 11 Outram Street, West Perth (c/o W. H. Pope).

Dated the 2nd day of January, 1969.

F. S. JOHNSTON. Signature of Applicant.

Appointment of Hearing.

I hereby appoint the 18th day of February, 1969, at 2.15 o'clock in the afternoon, as the time for the hearing of the foregoing application at the Court of Petty Sessions at Perth.

Dated the 3rd day of January, 1969.

D. GROSE, Clerk of Petty Sessions.

Objection to the granting of the application may be served on the applicant and the Clerk of Petty Sessions at any time prior to seven days before the date appointed for the hearing.

LAND AGENTS ACT, 1921.

Application for License in the First Instance.

To the Court of Petty Sessions at Perth:

I, GEOFFREY LEWIS VINCENT, of "Bluehills", 13 Rangeview Way, Thornlie, Accountant, having attained the age of twenty-one years, hereby apply on behalf of Vincent's Estate Agency, a firm of which I am a member, for a license to carry on the business of a land agent under the Land Agents Act, 1921 (as amended). The principal place of business will be at "Bluehills", 13 Rangeview Way, Thornlie view Way, Thornlie.

Dated the 27th day of December, 1968.

G. L. VINCENT, Signature of Applicant.

Appointment of Hearing.

I hereby appoint the 11th day of February, 1969, at 2.15 o'clock in the afternoon as the time for the hearing of the foregoing application at the Court of Petty Sessions at Perth.

Dated the 30th day of December, 1968.

D. GROSE, Clerk of Petty Sessions.

Objection to the granting of the application may be served on the applicant and the Clerk of Petty Sessions at any time prior to seven days before the date appointed for the hearing.

VACANCIES IN THE PUBLIC SERVICE

Department	Position	Class	Gross Salary	Date Returnable
Agriculture	Laboratory Assistant, Animal Health Laboratory, Animal Division (Item 01/	G-X	\$1,524 (17 years)- \$3,222	1969 17th January
Do	2681) (a) (e) Laboratory Assistant, Pig Research Station, Medina, Animal Division (Item	G-VIII	\$1,319 (17 years)- \$2,391	do.
Fisheries and Fauna	01/3098) (a) (e) Inspector, Grade 2 (Seagoing), Relieving,	G-II-1	\$3,362-\$3,502 (g)	do.
Do	Inspection Branch (Item 16/0897) (a) (f) Technical Officer, Grade 2, Fisheries Re-	G-II-1/2	\$3,362-\$3,787	do.
Do	search Section (Item 16/0525) Technical Officer, Grade 1, Fisheries Re-	G-II-2/3	\$3,647-\$4,092	do.
Do	search Section (Item 16/0505) Assistant Inspector (Bunbury), Inspection	G-VII-1/2	\$1,802 (18 years)-	do.
Do	Branch (Item 16/0905) Warden, Fauna Conservation Section (Item	G-II-1/2	\$3,012 \$3,362 – \$3,787	do.
Public Works	Instrument Supervisor, Executive Section, Country Water Supply Branch, En-	G-II-4/5	\$4,252-\$4,732	do.
Do	gineering Division (Item 29/2882) (a) (k) Assistant Inspector of Outlying Pumping Plants, Machinery Section, Country Water Supply Branch, Engineering Di- vision (Item 29/3598) (a) (l)	G-II-4/5	\$4,252-\$4,732	do.
Crown Law	Clerk, Conveyancing Section, Solicitor	C-II-3/4	\$3,980-\$4,450	do.
Do Do	General's Office (Item 11/1680) Cashier, Accounts Branch (Item 11/0590) Clerk, Conveyancing Section, Solicitor General's Office (Item 11/1730)	C-II-2 C-II-1	\$3,690-\$3,830 \$3,410-\$3,550	do. do.
State Housing Commission	Clerk Collector, Geraldton, Country Offices	C-II-1/2	\$3,410-\$3,830	do.
Local Government	(Item 32/1405) Auditor and Inspector, Grade 2, Inspection Branch (Item 21/0465) (b)	C-II-4/5	\$4,290-\$4,770	do.
Metropolitan Water Supply Board	Survey Assistant, Grade 2, Sewerage and Drainage Branch, Engineering Division (Item 22/5400) (n)	G-II-2/3	\$3,647-\$4,092	do.
Public Works (4 positions)	Engineering Draftsman, Drawing Office, Engineering Division (Items 29/5985, 6265, 6270 and 6357) (a) (o)	Level 1	\$3,320-\$4,780	do.
Crown Law	Clerk, Endorsing Room, Office of Titles (Item 13/1480)	C-II-1	\$3,410-\$3,550	do.
Mines	Laboratory Technician, Grade 2, Engineering Chemistry Division, Government Chemical Laboratories (Item 23/4640) (a)	G-II-1/4	\$3,362-\$4,412	do.
State Housing Commission	(p) Clerk (North-West), Land and Securities	C-II-3	\$3,980-\$4,130	do.
Do. do. do.	Branch (Item 32/2550) Clerk (Country), Land and Securities Branch	C-II-3	\$3,980-\$4,130	do.
Do. do. do.	(Item 32/2540) Clerk (Metropolitan), Land and Securities	C-II-4	\$4,290-\$4,450	do.
Do. do. do.	Branch (Item 32/2515) Clerk (Records and Disposals), Land and	C-II-1	\$3,410-\$3,550	do.
Do. do. do.	Securities Branch (Item 32/2590) Clerk (Landscaping and Gardening), Land	C-II-2	\$3,690-\$3,830	do.
Do. do. do.	and Securities Branch (Item 32/2575) Clerk (Landscaping and Gardening), Land	C-II-1	\$3,410-\$3,550	do.
Public Works	and Securities Branch (Item 32/2580) Assistant District Officer (Irrigation), Harvey, Engineering Division (Item 29/5715)	G-II-2/3	\$3,647-\$4,092	24th January
Do	(a) (c) Technical Officer, Grade 2, Research, Testing and Materials Section, Planning, Design and Investigation Branch, En-	G-II-1/2	\$3,362-\$3,787	do.
Do	gineering Division (Item 29/5614) (a) (d) Engineering Assistant, Grade 2, Research, Testing and Materials Section, Planning, Design and Investigation Branch, En-	G-II-3/4	\$3,942-\$4,412	do.
Do	gineering Division (Item 29/5596) (a) (h) Engineer, Grade 3, Research, Testing and Materials Section, Planning, Design and Investigation Branch, Engineering Divi-	E-1	\$3,745-\$5,332	do.
Do. (2 positions)	sion (Item 29/5584) (a) (i) Laboratory Technician, Grade 2, Research, Testing and Materials Section. Planning, Design and Investigation Branch, Engineering Division (Items 29/5604 and 5605) (a) (j)	G-II-1/4	\$3,362-\$4,412	do.
Public Works	T i difficult to the control of the	G-II-3/4	\$3,942-\$4,412	do.
Crown Law	Dryston (Item 29/3392) (a) (m) Draftsman-in-Charge, Drafting Branch, Office of Titles (Item 13/1715)	Level 3	\$5,630-\$6,080	do.
Do	Senior Draftsman, Drafting Brauch, Office	Level 2	\$4,920-\$5,480	do.

VACANCIES IN THE PUBLIC SERVICE-continued

Department	Position	Class	Gross Salary	Date Returnable
				1969
Industrial Development	Assistant Administrative Officer, Administrative Branch (Item 18/0015) (q)	C-II-9	\$6,140-\$6,330	24th January
Do	Senior Investigating Officer, Industries Investigation and Accounts Branch (Item 18/0320) (r)	C-II-9	\$6,140-\$6,330	do.
Forests	Accounting Machinist in Charge, Accounts Branch (Item 17/1850)	C-III-1	\$2,620-\$2,700	do.
State Housing Commission	Clerk, Sales and Tenancy Branch (Item 32/1760)	C-II-1	\$3,410-\$3,550	do.
Agriculture	Manager, Grade 2, North-West Division (Item 01/8975) (a) (s)	G-II-4/5	\$4,252-\$4,732	do.
Do. (2 positions)	Library Assistant, Library (Items 01/0210 and 0215) (a) (t)	C-V	\$1,348 (17 years)- \$2,420	do.
Do. (4 positions)	Inspector, Grade 4, Horticultural Division (Items 01/3566, 3567, 3568 and 3569) (a) (u)	G-VII- 1/2	\$2,522 (21 years)- \$3,012	do.
Public Works	District Officer, Wyalkatchem, Country Water Supply Branch, Engineering Divi- sion (Item 29/3195) (a)	G-II-4	\$4,252-\$4,412	do.
Education	Laboratory Technician, Fremantle Technical College (Item 14/4596) (a (v)	G-II-1/2 OR G-II-1/2	\$3,362-\$3,787	do.
		(F)	\$3,105-\$3,530	1 _
Do. (2 positions)	Laboratory Technician, Perth Technical College (Items 14/4240 and 4250) (a) (w)	G-II-1/2	\$3,362-\$3,787	do.
Education (2 positions)	Laboratory Technician, Wembley Technical College (Items 14/4901 and 4902) (a) (x)	G-II-1/2	\$3,362-\$3,787	do.
Native Welfare (6 positions)	District Officer, Field Division (Items 24/ 0900, 0940, 0945, 0985, 1005, and 1020) (a) (y)	G-II-1/5	\$3,362-\$4,732	do.
Mental Health Services	Mental Health Officer, Social Welfare Branch (Item 09/0430) (a)	G-II-1/4 (F)	\$3,105-\$4,155	do.
State Housing Commission	Clerk, Tenancy Section, Sales and Tenancy Branch (Item 32/1970)	C-II-1	\$3,410-\$3,550	do.
Metropolitan Water Supply Board	Clerk, Relieving Staff, Accounting Division (Item 22/1010) (z)	C-II-3	\$3,980-\$4,130	do.
Town Planning	Draftsman, Drawing Office (Item 33/0520) (bb)	Level 1	\$3,32 0- \$4,7 80	do.

(a) Applications also called outside the Service under section 24.

- (b) Possession of an academic qualification acceptable for Membership of the Australian Society of Accountants or equivalent institution, will be regarded as an important factor when judging efficiency under section 34 of the Public Service Act.
- (c) Leaving Certificate an advantage, plus a pass in Surveying I at the Perth Technical College or its equivalent. Some experience in the construction industry or in irrigation and drainage an advantage.
- (d) Pass in at least several subjects towards an appropriate Diploma in Engineering or Applied Science, plus substantial experience in evaluation of soils for engineering purposes. Minimum age 21 years.
- (e) Junior Certificate, including English, Mathematics and Science subjects. Preference for the Leaving subjects of Physics and Chemistry or comparable subjects to the Certificate of Applied Science.
- and Chemistry or comparable subjects to the Certificate of Applied Science.

 (f) Junior Certificate, Harbour and Light Department Certificate of Competency, Skipper, Grade II, or its equivalent. Experience of fish and fisheries, good physique.

 (g) Plus overtime and responsibility allowances.

(Å) Completion or near completion of an appropriate Diplona in Engineering or approved equivalent academic qualification

- with at least four years' experience in the field of hydraulics; or at least ten years' experience in applied hydraulics, preferably related to model studies and hydraulic testing.
- (i) Academic qualifications acceptable for corporate membership of the Institute of Engineers Australia.

 (j) Certificate in Applied Science with further progress towards a Diploma in Applied Science or approved equivalent engineer-
- ing or science qualifications.

 (k) Applicants should have received training on scientific instrument fitting and repairs and have completed a Diploma in Mechanical Engineering at the Perth Technical College or approved equivalent academic qualification.
- (l) Applicants should have extensive experience on maintenance and installation of pumping plants and ancillary equipment and in the preparation of specifications for this type of equipment. Preference given to persons progressing towards a Diploma in
- and in the preparation of specifications for this type of equipment. Preference given to persons progressing towards a Diploma in Engineering.

 (m) High standard of trade experience in industrial painting procedures for corrosion protection, including the ability to demon-
- strate from experience the various painting techniques. Experience in supervisory or inspecting capacity. Education in English Mathematics and Science sufficient to enable accurate and concise report writing, calculations and the use of instruments and gauges.

 (n) Progress towards a Diploma in Engineering Surveying or approved equivalent academic qualification with at least two
- years' relevant experience.

 (o) Certificate in Civil or Structural Drafting or an approved equivalent, plus at least four years of civil drafting experience
- in an Engineering Drawing Office.

 (p) Certificate in Applied Science, plus further progress towards a Diploma in Applied Science or an approved equivalent academic qualification.
- (q) Possession of a Diploma in Public Administration or approved equivalent qualification will be regarded as an important factor when judging efficiency under section 34 of the Public Service Act.
- (r) Possession of an academic qualification acceptable for Membership of the Australian Society of Accountants at Senior Level will be regarded as an important factor when judging efficiency under section 34 of the Public Service Act.

 (s) Diploma of recognised Agricultural College or approved equivalent. Considerable experience and ability to supervise
- staff essential.

 (t) Leaving Certificate with matriculation. Library qualifications desirable but not essential. Applicants must be pre-
- pared to study at Perth Technical College for professional qualification.

 (u) Orchard experience and knowledge of fruit fly control measures.

 The possession of an Agricultural College Diploma or other academic qualifications an advantage.
- (v) Certificate in Applied Science or an approved equivalent academic qualification. Experience in the use of hand and power tools desirable.

VACANCIES IN THE PUBLIC SERVICE—continued.

- (w) Certificate in Applied Science or an approved equivalent academic qualification in Engineering. Applicants must be qualified electrical tradesmen.
- (x) Certificate in Applied Science or an approved equivalent academic qualification in Engineering. Applicants must be qualified tradesmen in fitting and machining.
- (y) Applicants must be between 21 and 45 years and possess Leaving Certificate or equivalent. A current driver's license required.
- (z) Progress towards Accountancy qualification will be regarded as an important factor when judging efficiency under section 34 of the Public Service Act.
- (bb) Town Planning Draftsman's Certificate Course or first three years of the Diploma in Cartography or approved equivalent qualification, with at least four years' relevant drawing office experience.

Applications are called under section 34 of the Public Service Act, 1904-1967, and are to be addressed to the Public Service Commissioner and should be made on the prescribed form, obtainable from the offices of the various Permanent Heads of Departments.

10th January, 1969.

R. H. DOIG Public Service Commissioner.

Public Service Commissioner's Office, Perth, 8th January, 1969.

THE following promotions have been approved:-

W. F. Rolston, Finance Officer, Grade 2, C-II-5/6, to be Senior Finance Officer, C-II-10, Budgeting Section, Treasury Department, as from 23rd May, 1968.

M. K. McAuliffe, Clerk (M.R.P.A.), C-11-3, Clerical Branch, Town Planning Department, to be Secretary, C-II-4, Heathcote Hospital, Mental Health

Services, as from 1st November, 1968.

K. J. Stotter, District Officer, G-11-1/5, to be Assistant Superintendent, G-II-6, Field Division, Department of Native Welfare, as from 20th Sep-

tember, 1968.
P. J. Howard District Officer, G-II-1/5, to be Assistant Superintendent, G-11-6, Field Division, Department of Native Welfare, as from 20th September, 1968.

R. W. Armfield, Clerk, C-II-1, Strong Room, to be Clerk, C-II-2, Endorsing Room, Office of Titles, Crown Law Department, as from 6th December, 1968.

L. J. Bateman, Laboratory Assistant, G-X, to be Laboratory Technician, Grade 2, G-II-1/4, Mineralogy, Mineral Technology and Geochemistry Geochemistry Division, Government Chemical Laboratories, De-

partment of Mines, as from 13th December, 1968.
R. W. Sullivan, Clerk, C-II-1, Sales and Tenancy Branch, to be Clerk, C-II-2, Collections Sections, Accounts Branch, State Housing Commission, as from 6th December, 1968.

D. V. Wallis, Clerk (Salaries), C-II-3, Accounts Branch, Crown Law Department, to be Clerk of Examinations, C-II-4, Divisional Examination Centre, Technical Education Division,

Department, as from 20th December, 1968.
R. G. Cooper, Trust Officer, Grade 4, C-II-1/2, to be Trust Officer, Grade 3, C-II-3, Trust Section, Public Trust Office, Crown Law Department, as from 27th December, 1968.

P. A. Bruce, Trust Officer, Grade 4, C-II-1/2, Trust Section, to be Clerk, C-II-2, Properties Section, Public Trust Office, Crown Law Department, as from 27th December, 1968.

D. J. Woods, Survey Assistant, Grade 3, G-II-1/2, Sewerage and Drainage Branch, to be Survey Assistant, Grade 2, G-II-2/3, Construction Branch, Engineering Division, Metropolitan Water Supply Board, as from 13th December, 1968.

THE following resignations have been accepted:-Name; Department; Date.

M. H. Davies; Crown Law; 30/12/68.

State Karapetcos; Housing Commission: 30/12/68.

R. McIntyre; Forests; 16/1/69.

- W. Vaitekenas; Metropolitan Water Supply Board; 3/1/69.
- P. C. Adamson; Industrial Development; 3/1/69. J. F. Lester; Industrial Development; 13/12/68.
- G. J. Russell-Brown; Mines; 27/12/68.
 T. Gibson; Treasury; 31/12/68.
 B. D. Bickford; Treasury; 16/1/69.

- Hughes; Metropolitan Water Supply Board; 24/1/69.

- M. R. Nisbet; Metropolitan Water Supply Board; 24/12/68.
- L. M. Pottage; Agriculture; 17/1/69.
 I. A. D. Sinclair; Metropolitan Water Supply Board; 10/1/69.
- C. G. Meinck; Metropolitan Water Supply Board; 28/10/68.
- K. A. Metcaife; State Government Insurance Office; 19/12/68.

- E. G. Airey; Child Welfare; 19/12/68.
 D. M. Kitson; Police; 19/12/68.
 H. A'Court; Education; 31/12/68.
 W. J. Newman; State Government Insurance W. J. Newman; State Government Insurance Office; 3/1/69.
 G. W. Chester; Crown Law; 3/1/69.
 G. Williams; Medical; 3/1/69.
 H. J. Swan; Public Service Commissioner's Office;
- 28/1/69.

- S. F. Duffy; Lands and Surveys; 31/12/68. F. Scali; Forests; 17/1/69. J. R. Bateman; Public Service Commissioner's R. Bateman; I Office; 31/1/69.
- M. E. Hoar; Government Stores; 17/1/69.

THE following retirements have been approved:

- J. C. Morrison; Public Health; 30/1/69. L. H. Ward; Public Works; 1/2/69.

THE following offices have been created:-

Item 32 1405; Clerk Collector, Geraldton, C-II-1/2, Country Offices, State Housing Commission.

Items 29 5604 and 5605, Laboratory Technician, Grade 2, G-II-1/4, Research, Testing and Materials Section, Planning, Design and Investigation Branch, Engineering Division, Public Works Depart-

Item 08 0155, Library Assistant, C-V, Library and Technical Information Service, Public Health Department.

Item 08 0170, Typist, C-V, Library and Technica Information Service, Public Health Department. Item 05 0200, Telephonist, G-IX, Fremantle

Prison, Prisons Department, Chief Secretary's Department.

Item 29 6957, Clerk, C-IV, Clerical Section, Construction and Maintenance Branch, Architectura Division, Public Works Department.

THE title and/or classification of the following offices have been amended:

Item 23 4830, vacant, Geological Survey Branch Department of Mines, amended from Technica Information Officer, Level 1, to Geologist, Grade 2, Level 1, with effect from the 3rd January, 1969

Item 33 0555, vacant, Drafting Section, Town Planning Department, amended from Assistant G-IX, to General Assistant, G-VII-1, with effect from the 1st January, 1969.

Item 19 0073, occupied by G. D. Johnson, Industrial Officer, Industrial Section, Department o Labour amended from C-II-2/3 to C-II-3/4, with effect from the 22nd December, 1968.

Item 19 0072, occupied by L. H. Pilgrim, Indus trial Officer, Industrial Section, Department o Labour, amended from C-II-2/3 to C-II-3/4, witleffect from the 22nd December, 1968.

Items 02 0120, 0130, 0140 and 0150, occupied by C. K. Thomas, J. R. M. Fowler, C. Cox and L. R. Milligan respectively, Inspectors, Grade 3, Audit Department, amended from C-II-5/6 to C-II-6/7, with effect from the 22nd December, 1967.

Item 22 5430, occupied by W. H. Sutton, Sewerage and Drainage Branch, Engineering Division, Metropolitan Water Supply Board, amended from Laboratory Technician, Grade 3, G-II-1/2, to Laboratory Technician, Grade 2, G-II-1/4, with effect from the 15th March, 1968.

Item 22 7427, occupied by D. E. Clifford, Water Supply Design Section, Drawing Office, Engineering Division, Metropolitan Water Supply Board, amended from General Assistant, G-VII-1/3 to Drafting Assistant, G-XI, item 22 7438, with effect from the 21st December, 1968.

Item 22 5432, vacant, Sewerage and Drainage Branch, Engineering Division, Metropolitan Water Supply Board, amended from Laboratory Technician, Grade 3, G-II-1/2, to Laboratory Technician, Grade 2, G-II-1/4, with effect from the 15th March, 1968.

TREASURY DEPARTMENT.

Data Processing Centre.

Data Processing Operators.

APPLICATIONS are invited from female officers who are interested in undergoing training as Data Processing Operators, with a view to operating paper tape perforators and verifiers at the Data Processing Centre.

Salary: 15 to 21 years \$1,098 to \$2,100 per annum according to age.

Qualifications: Junior Certificate in at least five subjects, including English and Typewriting.

Selection: Aptitude testing will form part of the selection procedure.

Training: Selected applicants will be required to undergo four weeks' formal training.

Applications should be addressed to the Public Service Commissioner, 184 St. George's Terrace, Perth, by the 22nd January, 1969.

R. H. DOIG, Public Service Commissioner.

CROWN LAW DEPARTMENT.

Clerk Research-Solicitor General's Office.

APPLICATIONS are invited from male permanent officers, interested in legal research, to act in the position of Clerk Research, C-II-2, Item 11 1180 in the Solicitor General's Office. Service in the position would be in a temporary capacity for a period of approximately ten months.

The successful applicant would be transferred on loan to the Crown Law Department for the duration of the acting period and would thereafter revert to his normal duties.

Duties

- (1) Undertakes legal research in any branch of the law.
- (2) Assists generally in the Solicitor General's Office including legal library duties and such other duties as may be assigned to him

Further information is obtainable from Mr. N. N. Houston, Administrative Officer (Legal), Crown Law Department, R. & I. Bank Building, Barrack Street. Perth.

Applications stating age, qualifications and experience should be addressed to the Public Service Commissioner's Office on or before the 24th January, 1969.

R. H. DOIG, Public Service Commissioner. PUBLIC SERVICE COMMISSIONER'S OFFICE.

APPLICATIONS are invited from clerks on the automatic range, 18 or 19 years of age, who desire to transfer to the Public Service Commissioner's Office. Preference will be given to those who are studying an appropriate academic qualification.

Applicants should lodge form P.S.C. 15 at the Public Service Commissioner's Office by the 17th January, 1969.

R. H. DOIG, Public Service Commissioner.

DEPARTMENT OF LANDS AND SURVEYS.

Drafting School.

Draftsman Level 1.

APPLICATIONS (on P.S.C. form 15) are invited from Draftsmen, Level 1 (preferably Engineering Draftsmen) who are interested in undertaking a period of duty at the Drafting School assisting the Senior Draftsman in Charge in the instruction of Drafting Assistants (male and female) and cadets in all categories of drafting.

The successful applicant, who should be a young officer comparatively recently qualified with several years' experience will be attached to the School on loan for a period not in excess of two years.

A list of duties is available from the Office of the Public Service Commissioner, where applications will close on 24th January, 1969.

R. H. DOIG, Public Service Commissioner.

Crown Law Department, Perth, 8th January, 1969.

CLD. 481/66 V.2.

THE Hon. Minister for Justice has appointed the following persons as Commissioners for Declarations under the Declarations and Attestations Act, 1913-1962.

Lorelei Norma Allan (Mrs.)—Como.
Donald Galbraith Blair—Lynwood.
Douglas Arnold Farrow—Queen's Park.
John Patrick Guidera—East Fremantle.
Harry Daniel Jacoby—Cottesloe.
Michael Ernest Clune Lennon—Mosman Park.

Michael Ernest Clune Lennon—Mosman Park Anthony John Manners—Tuart Hill.

W. J. ROBINSON, Under Secretary for Law.

Crown Law Department, Perth, 6th January, 1969.

C.L.D. 481/66, V.2; C.L.D. 6385/57.

THE Hon. Minister for Justice has approved of the appointment of Constable Kevin Denis Hodgkin—

- (a) pursuant to section 13 (2) of the Local Courts Act, 1904-1964, as Clerk of the Local Court at Shark Bay;
- (b) as Bailiff of the Shark Bay Local Court; and
- (c) pursuant to section 25 of the Justices Act, 1902-1968, as clerk of petty sessions for the Gascoyne Magisterial District,

as from the 19th December, 1968, vice Sergeant P. C. Wilkinson, transferred.

W. J. ROBINSON, Under Secretary for Law.

ERRATUM.

Crown Law Department, Perth, 8th January, 1969.

C.L.D. 481/66, V.2.

IN the list of persons appointed as Commissioners for Declarations, published on page 3929 of the *Government Gazette* (No. 125) issued on the 24th December, 1968:

For William John Luxton—read—Walter John Luxton.

W. J. ROBINSON, Under Secretary for Law. LICENSING ACT, 1911 (AS AMENDED).

Notice of Application for a Provisional Certificate for a Wayside House License.

To the Licensing Court for the Avon Licensing District:

I, CHARLES REGINALD HOPKINS, of 135 Glyde Street, Mosman Park, hereby give notice that I intend to apply, at the next Quarterly Sitting of the Licensing Court, for the said District, for a Provisional Certificate for a Wayside House license, in respect of premises to be erected, situated or to be situated on land described as portion of Avon Locations 6447 and 7951 and being lot 4 on Diagram 35605 and being part of the land comprised in Certificate of Title Volume 1237, Folio 526, on Brookton Highway in West Dale, at the 52 Mile Peg and being 28 miles from Beverley and 29 miles from Brookton, in accordance with the plans and specifications which (in duplicate) are lodged herewith.

Dated this 23th day of December, 1968.

CHARLES R. HOPKINS, Signature of Applicant.

HEALTH ACT, 1911-1968. (Section 340B.)

Maternal Mortality Committee.

P.H.D. 100/61.

I, GRAHAM CHARLES MacKINNON, being the Minister administering the Health Act, 1911-1968, appoint the persons mentioned in the Schedule hereunder for the term shown, commencing from 16th January, 1969.

30th December, 1968.

G. C. MacKINNON, Minister for Health.

Schedule.

Provisional Members.

- Dr. V. H. Cooper (Metropolitan General Practitioner, Nominator: Australian Medical Association (W.A. Branch). Term—Three years.
- Dr. M. F. Williams (General Practitioner with five years' country experience). Nominator: Australian Medical Association (W.A. Branch). Term—Three years.
- Miss A. C. Mann (Midwife). Nominator: Royal Australian Nursing Federation. Term—Three years.

Deputy Members.

Nominated by the Australian Medical Association (W.A. Branch).

- Dr. J. A. McAuliffe (Deputy for Dr. V. H. Cooper). Term—Three years.
- Dr. K. V. D. Stewart (Deputy for Dr. M. F. Williams). Term—Three years.

LIST OF MARINE COLLECTORS' LICENSES AND BADGES.

Issued during period 1/10/68 to 31/12/68.

Name; Address; Date; License; Badge.

George, John Bertram; Wyndham; 1/10/68; 3782; 452.

Famiano, Antonio; 63 Monmouth Street, Mt. Lawley; 1/10/68; 3783; 453.

Emmett, Robert Vincent; 2 Collinson Street, Nollamara; 1/10/68; 3784; 454.

Sullivan, William Lawrence; 22 Victoria Street, Dianella; 2/10/68; 3785; 455.

Jones, Brian Edward; 373 Uranium Street, Cloverdale; 2/10/68; 3786; 456.

Lockwood, Ronald George; 125 Reynolds Road, Mt. Pleasant; 9/10/68; 3787; 457.

Marwick, Raymond Edward; 26 Broom Terrace, Northam; 9/10/68; 3788; 458.

Braham, Terrence; Kununurra; 10/10/68; 3789; 459.

Burge, John Ronald Edward; Nangeenan; 10/10/68; 3790; 460.

Porter, John Chester; 26 Thomas Street, Busselton; 11/10/68; 3791; 461.

Higson, George; 12 George Cowcill Street, Kambalda; 11/10/68; 3792; 462.

Stone, Allan Edward; Cunderdin; 17/10/68; 3793; 463.

Giampietro, Leonardo; 14 Laurence Street, Innaloo; 5/11/68; 3794; 464.

Desmond, Kenneth Leo Joseph; 12 Lenane Street, Moora; 11/11/68; 3795; 465.

Matthews, Charles Joseph; 190 Treasure Road, Queens Park; 13/11/68; 3796; 466.

Wooldridge, Thomas Clayton; Lot 68 Benjamin Street, Armadale; 15/11/68; 3797; 467.

East, Richard Frederick Gordon; Mt. Magnet; 21/11/68; 3798; 468.

Langoulant, Brian Richard; 41 Davy Street, Alfred Cove; 21/11/68; 3799; 469.

Wooding, Ronald Francis; 12 Croxon Way, North Beach; 16/12/68; 3800; 470.

NATIVE WELFARE ACT, 1963.

(Regulation 42.)

Department of Native Welfare, Perth, 30th December, 1968.

IT is hereby notified for general information that permits to manage missions have been issued as follows:—

Karalundi Native Mission—Mr. Owen Fox. Balgo Native Mission—Rev. G. Malina.

F. E. GARE, Commissioner of Native Welfare.

FREMANTLE PORT AUTHORITY.

Notice to Mariners.

No. 1 of 1969.

Australia-West Coast.

Fremantle Outer Harbour.

Cockburn Sound—Calista Channel (Temporary Buoys).

Leading Lights Established.

Back Lead:

A 24 foot cylindrical steel tower, 2 feet in diameter. Painted red. Focal plane 122 feet above L.W.M.

Latitude 32° 10' 9'' S.

Longitude 115° 46′ 17″ E.

Light: Fixed red. Visibility 11 miles. Arc of visibility 5 degrees to 35 degrees from seaward.

Front Lead:

A 26 foot cylindrical steel tower, 2 feet in diameter. Painted red. Focal plane 65 feet above L.W.M.

Latitude 32° 10' 24'' S.

Londitude 115° 46′ 11" E.

Light: Fixed red. Visibility 11 miles. Arc of visibility 5 degrees to 35 degrees from seaward.

Calista Channel Leads:

In transit, bearing 020 degrees from seaward mark the centre of Calista Channel.

Charts Affected: Aus. 117, 114, B.A. 1058.

Publications Affected:

Australia Pilot Vol. V.

Admiralty List of Lights Vol. K.

Date: 3rd January, 1969.

L. W. ROBERTSON, Acting Secretary.

FORFEITURES.

THE following leases have been forfeited under the Land Act, 1932-1967, for the reasons stated.

Dated the 9th day of January, 1969.

C. R. GIBSON, Under Secretary for Lands.

Name; Lease; District; Reason; Corres.; Plan. Wilson, C. & Jackieboy, M.; 3117/694; Norseman Lot 900; non-payment of rent; 2225/34; Townsite.

Edgar, J.; 347/12236; Jandakot AA Lot 426; non-compliance with conditions; 742/58; 341A/C.1, 40.

Romeo, R.; 338/9094; Jurien Lot 155; non-compliance with conditions; 1937/66; Townsite.

Taylor, J. K. & H. B.; 338/9166; Denham Lot 145; non-compliance with conditions; 2630/66; Townsite.

Edwards, R. M. B.; 392/588; Swan Lot 7975 and Parts of Locations 8019, 8020 and 8022; non-compliance with conditions; —; O.P. 10463.

RESERVES.

Department of Lands and Surveys, Perth, 10th January, 1969.

HIS Excellency the Governor in Executive Council has been pleased to set apart as Reserves the land described in the Schedule below for the purposes therein set forth:—

Corres. 3360/67.

BONNIE ROCK.—No. 29565 (Public Recreation), Lot No. 33 (20 acres 0 roods 16 perches). (Diagram 73308, Plan Bonnie Rock Townsite.)

Corres, 1694/67.

CANNING.—No. 29532 (Public Recreation), Location No. 2174 (formerly portion of Canning Location 31 and being lot 100 on Diagram 35804) (3 roods 13.4 perches). (Plan K129-4.)

Corres. 2593/67.

CANNING.—No. 29548 (Public Recreation), Location Nos. 2182 and 2183 (formerly portion of Canning Location 16 and being lots 71 and 75 on Plan 8935) (1 rood 24 perches). (Plan 341, B/40.)

Corres. 1600/67.

CANNING.—No. 29550 (Drainage), Location No. 2166 (formerly portion of Canning Location 14A and being the portion coloured blue and marked "Drain Reserve" on Plan 8898) (30.8 perches). (Plan 1 C/20, S.W.)

Corres. 3593/67.

CANNING.—No. 29551 (Public Recreation), Location No. 2186 (formerly portion of Canning Location 32 and being lot 69 on Diagram 35357) (1 rood 39.8 perches). (Plan K115-4.)

Corres. 2768/58.

CANNING.—No. 29571 (Public Recreation), Location No. 2099 (6 acres 0 roods 2.2 perches). (Diagram 72441, Plan F43-4.)

Corres. 1971/67.

COCKBURN SOUND.—No. 29559 (Drainage), Location No. 2135 (formerly portion of Cockburn Sound Location 400 and being the portion coloured blue and marked "Drain Reserve" on Diagram 34966 (21.4 perches). (Plan F105-4.)

Corres. 440/68.

EXMOUTH.—No. 29588 (Use and Requirements of the Government Employees' Housing Authority), Lot No. 554 (33.3 perches). (Original Plan 10439, Plan Exmouth Townsite.)

Corres. 1970/67.

GERALDTON.—No. 29549 (Public Recreation), Lot No. 2504 (formerly portion of Geraldton Lot 1174 being lot 13 on Plan 9023) (1 acre 0 roods 6.3 perches). (Plan Geraldton Sheet 3.) Corres. 4045/67.

GREENMOUNT SUBURBAN.—No. 29534 (Public Recreation), Lot No. 514 (formerly portion of Greenmount Suburban Lot 171, and being lot 19 on Diagram 3546) (2 roods 4.7 perches). (Plan Glen Forrest Townsite.)

Corres. 2894/68.

GREENMOUNT.—No. 29544 (Public Recreation), Lot No. 512 (formerly portion of Greenmount Lot 362 and being lot 44 on Plan 8944) (3 roods 15 perches. (Plan Greenmount Suburban.)

Corres. 2401/67.

GREENMOUNT.—No. 29546 (Public Recreation), Lot No. 514 (formerly portion of Greenmount Lot 363 and being lot 34 on Plan 8944) (38.5 perches). (Plan Greenmount Suburban.)

Corres. 374/67.

GREENMOUNT.—No. 29558 (Public Recreation), Lot No. 513 (formerly portion of Greenmount Suburban Lot 51, 52 and Greenmount Lot 50, and being lot 111 on Plan 8838 (5 acres 0 roods 36 perches). (Plan 1 C/20, N.W.)

Corres. 3978/68.

HOPETOUN.—No. 29568 (Tourist Look-out), Lot No. 254 (2 acres). (Diagram 73259, Plan Hopetoun Townsite.)

Corres. 1475/65.

KOJONUP.—No. 29552 (Trigonometrical Station), Location No. 9163 (formerly portion of Kojonup Location 6733) (1 acre 0 roods 0.1 perches). (Diagram 71895, Plan Kojonup 40, Sheet 4, D.4.)

Corres 1474/65

KOJONUP.—No. 29553 (Trigonometrical Station), Location No. 9164 (formerly portion of Kojonup Location 387) (1 acre). (Diagram 71841, Plan Broomehill 40, Sheet 3.)

Corres 3834/67.

MOUNT BARKER.—No. 29547 (Police Purposes), Lot No. 99 (3 acres 2 roods 8 perches). (Plan Mount Barker Townsite.)

Corres. 2982/66.

NELSON.—No. 29585 (Gravel), Location No. 5672 (89 acres 1 rood 38 perches). (Plan 439 C/40, E4.)

Corres. 2033/32.

PERENJORI.—No. 29586 (Stock Sale Yards), Lot No. 139 (4 acres 2 roods 11 perches), (Diagram 73228, Plan Perenjori Townsite.)

Corres. 180/66.

PLANTAGENET.—No. 29530 (Public Recreation), Location No. 7099 (formerly portion of Plantagenet Location 2471 and being lot 91 on Plan 8546) (2 roods 5.7 perches). (Plan 457 B/40, D.1.)

Corres. 3517/68.

PLANTAGENET.—No. 29531 (Public Recreation), Location No. 7100 (formerly portion of Plantagenet Location 2471, and being lot 194 on Plan 8546) (3 acres 2 roods 26 perches). (Plan 457B/40, D.1.)

Corres. 975/68

QUAIRADING.—No. 29572 (Drainage), Lot No. 305 (2 roods 0.2 perches). (Diagram 73202, Plan Quairading Townsite.)

Corres. 2538/68.

ROE.—No. 29573 (Government Requirements) Location No. 2788 (151 acres 2 roods 12 perches) (Plan 388/80, E2.)

Corres. 2539/68.

ROE.—No. 29574 (Government Requirements) Location No. 2751 (2,120 acres 1 rood 8 perches) (Plan 375/80, D.4.)

Corres. 2540/68.

ROE.—No. 29575 (Government Requirements) Location No. 2777 (513 acres 2 roods 38 perches) (Plan 388/80, D1.)

Corres. 2541/68.

ROE.—No. 29576 (Government, Requirements Location No. 2753 (1,264 acres 1 rood 7 perches) (Plan 375/80, DE 4.)

Corres. 2542/68.

ROE.—No. 29577 (Government Requirements), Location No. 2787 (379 acres 3 roods 26 perches). (Plan 388/80, E2.)

Corres. 2543/68.

ROE.—No. 29578 (Government Requirements), Location No. 2779 (5,549 acres 0 roods 19 perches). (Plan 338/80, DE1.)

Corres. 1833/66.

ROE.—No. 29580 (Townsite), Location No. 2941 (159 acres 3 roods 32 perches), (Diagram 73346, Plan 375/80 C.3.)

Corres. 3907/66.

SWAN.—No. 29529 (Public Recreation), Location No. 8334 (formerly portion of Swan Location 1122 being lot 57 on Diagram 33913) (1 rood 28.4 perches). (Plan M210-4.)

Corres. 1233/67.

SWAN.—No. 29533 (Drainage), Location Nos. 8339, 8340, 8341, 8342 (formerly portion of Swan Locations 1178 and 1216, being the portion coloured blue and marked "Drain Reserve" on Plan 8868) (1 acre 1 rood 24.3 perches. (Plan P141-4, P142-4.)

Corres. 3276/66.

SWAN.—No. 29555 (Drainage), Location No. 8375 (formerly portion of Swan Location 1214 and being the portion coloured blue and marked "Drain Reserve" on Diagram 33894) (19.8 perches). (Plan P141-4.)

Corres. 2474/65.

WELLINGTON.—No. 29554 (Drainage), Location Nos. 5050 and 5051 (formerly portion of Leschenault Location 31 and being the portions coloured blue and marked "Drain Reserve" on Plan 8709) (1 rood 29.9 perches). (Plan Australind.)

C. R. GIBSON, Under Secretary for Lands.

AMENDMENT OF RESERVES.

Department of Lands and Surveys, Perth, 10th January, 1969.

HIS Excellency the Governor in Executive Council has been pleased to approve, under section 37 of the Land Act, 1933, as follows:—

Corres. 4301/18.—Of the amendment of Reserve No. 17144 (Victoria Location 6887) "Travellers and Stock" to include Victoria Location 6667 and of its area being increased to about 21 acres accordingly. (Plan 160 D/40, C3.)

Corres. 2542/32.—Of the amendment of Reserve No. 23021 (Morawa Lot 177) "Stock Holding Yards" to exclude Morawa Lot 414 as surveyed and shown on Lands and Surveys Diagram 73239 and of its area being reduced to 7 acres 3 roods 27 perches accordingly. (Plan Morawa Townsite.)

Corres. 4101/55.—Of the amendment of Reserve No. 24445 (Wellington Location 4723) "Recreation" to include Wellington Location 5046 (formerly portion of Wellington Location 1 and being lot 62 on Diagram 35230) and of its area being increased to 1 acre 2 roods 19.2 perches accordingly. (Plan Australind Townsite.)

Corres. 479/60.—Of the amendment of Class "A" Reserve No. 25466 (Mosman Park Lot 589) "Recreation" to include closed road along part of the southeastern boundary of Mosman Park Lot 590 (Reserve 25467) from the northeastern corner of lot 590 to the northeastern alignment of Fordham Street and of its area being increased to about 64 acres 3 roods 27 perches. (Plan F25-4.)

Corres. 122/41.—Of the amendment of Reserve No. 26402 (Holt Rock Lots 9 and 10) "Wheat Storage" to comprise Holt Rock 11 in lieu of lots 9 and 10 as surveyed and shown on Lands and Surveys Diagram 73220 and of its area being increased to 8 acres 2 roods 29 perches accordingly. (Plan Holt Rock Townsite.)

Corres. 592/66.—Of the amendment of Reserve No. 28590 (Canning Location 2070) "Recreation" to include Canning Location 2185 (formerly portion of Canning Location 18 and being lot 95 on Plan 8945) and of its area being increased to 1 acre 2 roods 17.1 perches accordingly. (Plan 1 D/20, S.E.)

C. R. GIBSON, Under Secretary for Lands.

CHANGE OF PURPOSE OF RESERVES.

Department of Lands and Surveys, Perth, 10th January, 1969.

HIS Excellency the Governor in Executive Council has been pleased to approve, under section 37 of the Land Act, 1933, as follows:—

Corres. 361/99.—Of the purpose of Reserve No. 6266, (Warding Estate Lot 14) being changed from "Water" to "Municipal Purposes". (Plan 3 A/40, A.1.)

Corres. 3765/68.—Of the purpose of Reserve No. 27864 (Lake Grace Lots 233 and 234) being changed from "Infant Health Clinic and Kindergarten" to "Kindergarten". (Plan Lake Grace Townsite.)

C. R. GIBSON, Under Secretary for Lands.

CANCELLATION OF RESERVES.

Department of Lands and Surveys, Perth, 10th January, 1969.

HIS Excellency the Governor in Executive Council has been pleased to approve, under section 37 of the Land Act, 1933, as follows:—

Corres. 5834/14.—Of the cancellation of Reserve No. 16094 (Victoria Location 6667), "Water". (Plan $160\ D/40$, C3.)

Corres. 2033/32.—Of the cancellation of Reserve No. 20949 (Perenjori Lot 93), "Pound Site". (Plan Perenjori Townsite.)

Corres. 2768/58.—Of the cancellation of Reserve No. 25305 (Canning Location 1668), "Public Utility". (Plan F43-4.)

Corres. 3526/65.—Of the cancellation of Reserve No. 27805 (Koorda Lot 182), "Shire Administration Buildings". (Plan Koorda Townsite.)

C. R. GIBSON, Under Secretary for Lands.

REVOCATION OF ORDERS IN COUNCIL.

Reserves.

Department of Lands and Surveys, Perth, 10th January, 1969.

IT is hereby notified for general information that His Excellency the Governor in Executive Council has been pleased to revoke, as follows:—

Corres. 361/99.—The Order in Council issued under the Executive Council Minute No. 2014 dated the 15th April, 1908, whereby Reserve No. 6266 (Warding Estate Lot 14) was placed under the control of the York Road Board and has approved of the cancellation of the appointment of that body as a Board of Management to control and manage the said reserves.

Corres. 5834/14.—The Order in Council issued under Executive Council Minute No. 3212 dated 18th August, 1915, whereby Reserve No. 16094 (Victoria Location 6667) kas vested in The Hon. the Minister for Water Supply, Sewerage and Drainage in trust for the purpose of "Water" and to approve of the cancellation of the relevant Vesting Order accordingly.

Corres. 2033/32.—The Order in Council issued under Executive Council Minute No. 1870 dated 25th October, 1932, whereby Reserve No. 20949 (Perenjori Lot 93) was vested in the Shire of Perenjori in trust for the purpose of "Pound Site" and to approve of the cancellation of the relevant Vesting Order accordingly.

Corres. 2768/58.—The Order in Council issued under Executive Council Minute No. 533 dated 20th March, 1959, whereby Reserve No. 25305 (Canning Location 1668) was vested in the City of Melville in trust for the purpose of "Public Utility" and to approve the cancellation of the relevant Vesting Order accordingly.

C. R. GIBSON, Under Secretary for Lands.

LOTS OPEN FOR SALE.

Department of Lands and Surveys, Perth, 10th January, 1969.

IT is hereby notified, for general information, that the undermentioned lots are now open for sale under the conditions specified, by public auction, as provided by the Land Act, 1933-1968, at the following upset prices:—

Applications to be Lodged at Perth. Corres. 1480/62.

MUNGLINUP.—Town; Lots 51, 61 to 68 (incl.), 57 to 59 (incl.), 92 to 96 (incl.); \$70 each; Residential purposes only.

Subject to examination of Survey and the following conditions:—

The purchaser of the lot shall erect thereon a residence to comply with local authority bylaws within two years from the date of sale.

Failure to comply with this condition will render the license forfeitable. A transfer of the license will not be approved and a Crown Grant of the lot will not be issued until the purchaser has complied with the building condition, or has produced evidence that foundations for a building approved by the local authority have been erected and, also, that evidence has been produced to the local authority that it is intended to complete the building without delay.

Plans showing the arrangement of the lots referred to are now obtainable at this office.

C. R. GIBSON, Under Secretary for Lands.

LAND ACT, 1933-1968.

Department of Lands and Surveys, Perth, 3rd January, 1969.

Application 1969/1.

NOTICE is hereby given that it is intended on the 24th January, 1969, to issue to Lucy Maud Hammond, of Gunyidi, Spinster, a substitute license to occupy the land described hereunder, the Original License 8645/51 it is alleged, having been lost or destroyed.

Dated this 3rd day of January, 1969.

C. R. GIBSON, Under Secretary for Lands.

The land referred to:

All that piece of land being Watheroo Lot 39 and being the whole of the land the subject of license 8645/51.

LAND OPEN FOR SELECTION Perth Land Agency

Department of Lands and Surveys, Perth, 10th January, 1969.

IT is hereby notified, for general information, that the areas scheduled hereunder are available for selection under Part V of the Land Act, 1933–1968, and the regulations appertaining thereto, subject to the provisions of the said Act.

Applications must be lodged at the Department of Lands and Surveys, Perth, not later than the date specified but may be lodged before such date if so desired.

All applications lodged on or before such date will be treated as having been received on the closing day, and if there are more applicants than one for any block, the application to be granted will be determined by the Land Board. Any lands remaining unselected will continue available until applied for or otherwise dealt with.

If a Land Board sitting becomes necessary, the applicants for the blocks will be duly notified of the date, time, and place of the meeting of the Board, and there shall be an interval of at least seven days between the closing date and the sitting of the Board.

All indigenous marketable timber, including sandalwood and mallet, is reserved to the Crown, subject to the provisions of Clause 14 of the Regulations.

OPEN ON AND AFTER WEDNESDAY, 22nd JANUARY, 1969

District and Location No.	Area	Price per Acre	Plan	Corres. No.	Locality and Classification
Narra Tarra Estate Lot 38 (i) (j) (k)	a. r. p. 4 l 12	\$ 2.00 (Purchase price)	157D/40 C. 3	1505/61	About 8 miles northeast Geraldton

OPEN ON AND AFTER WEDNESDAY, 5th FEBRUARY, 1969

Plantagenet 5531 (j) (m)	111	1	15	2.45 (iucl. Survey fee)	452D/40 B. 4	1302/67	About 2½ miles north of Ke ton. Classification p. 2
Weilington 5016 (d) (j) (m)	1,161	0	12	3.15 (incl. Survey fee)	415A/40, C. 1, 2	2959/29, V. 2	File $1302/67$ $11\frac{1}{2}$ miles north of Dinnin

- (d) Subject to examination of survey.
- (i) Available under section 53 of the Land Act, 1933.
- (j) Subject to mining conditions.
- (k) Available to adjoining holders only.
- (m) Not available for selection under the provisions of section 53 of the Land Act, 1933.

LOCAL GOVERNMENT ACT, 1960.

Department of Lands and Surveys,

Perth.

IT is hereby declared that, pursuant to the resolution of the Shire of Dardanup, passed at a meeting of the Council held on or about 26th October, 1967, the undermentioned lands have been set apart, taken, or resumed under section 17 of the Public Works Act, 1902, for the purpose of a new road, that is to say:—

DARDANUP.

8720/05 V3 (R1655).

Road No. 1104 (widening of parts). Those portions of Wellington Locations 596, 2509 and 3336, that portion of location 892 containing 1 rood 14.6 perches and all those portions of location 2508 excluding that portion containing 11.1 perches abutting the southwestern alignment of Road No. 3226, all as delineated and coloured dark brown on Original Plans 10132 and 10133.

Road No. 50. (a) Extension. A strip of land one chain wide, leaving the eastern terminus, of the present road on the southern boundary of Wellington Location 541 and extending, as surveyed, southeastward and northeastward along the southern and southeastern boundaries of said location 541 to the western boundary of location 542. (Portion of Road No. 2429 is hereby superseded.)

- (b) Deviation of part. A strip of land one chain wide, leaving the present road within location 606 and extending as delineated and coloured dark brown on Original Plan 9456, northwestward through the said location to rejoin the present road within that location.
- (c) Widening of parts. (i) Those portions of location 850 abutting the southern side of the present road as delineated and coloured dark brown on Original Plan 9457, including the intersecting portion of Road No. 3226.
- (ii) All those portions of locations 470, 541, 578, 338, 2468, 451, 606, 420, 365, 368, 146, 430, 169, 133, 107, 221, 605 and 375, Crown land, Reserves 2291 and 12925 and those portions of locations 208 and 581 abutting the eastern side of the present road, all as delineated and coloured mid-brown and dark brown on Original Plans 9457, 9456 and 9455, including the intersecting portions of Road No. 1167 and of the surveyed road on the southeastern boundary of location 451, but excluding the surveyed truncations of these roads as delineated and coloured dark brown on Original Plan 9456.

Road No. 3226 (widening of parts). Those portions of location 892 containing 1 acre 1 rood 26.5 perches and 29.4 perches, that portion of location 2508 containing 11.1 perches those portions of locations 661, 398, 851 and those portions of location 850 abutting the present road south of Road No. 50, all as delineated and coloured dark brown on Original Plans 10133, 9458 and 9457.

Road No. 1167 (widening of parts). Those portions of Wellington Location 606 abutting the northwestern and southeastern sides of the present road north eastward of Road No. 50 as delineated and coloured dark brown on Original Plan 9456

Road No. 13822. A strip of land 50 links wide, widening at its terminus as delineated and coloured dark brown on Original Plan 9456, leaving the eastern boundary of Wellington Location 506 at the southern corner of location 451 and extending, as surveyed northeastward along the southeastern boundary of said location 451 to the southwestern alignment of Road No. 50.

- 0.1 perches being resumed from Wellington Location 107.
- 36.7 perches being resumed from Wellington Location 133.
- 4.1 perches being resumed from Wellington Location 146.
- 2 roods 12.2 perches being resumed from Wellington Location 169.
- 1 rood 16.5 perches being resumed from Wellington Location 208.

- 1 rood 7.8 perches being resumed from Wellington Location 221.
- 2 roods 2.9 perches being resumed from Wellington Location 338.
- 1 rood 30.5 perches being resumed from Wellington Location 365.
- 3 rood 10.7 being resumed from Wellington Location 368.
- 1 acre 0 roods 38.1 perches being resumed from Wellington Location 375.
- $1~{
 m acre}~0~{
 m roods}~38.3~{
 m perches}~{
 m being}~{
 m resumed}~{
 m from}~{
 m Wellington}~{
 m Location}~398.$
- 1 acre 0 roods 36.7 perches being resumed from Wellington Location 420.
- $1\ \text{rood}\ 8\ \text{perches}$ being resumed from Wellington Location 430.
- $1\ \text{rood}\ 18.3\ \text{perches}$ being resumed from Wellington Location 451.
- 18.4 perches being resumed from Wellington Location 470.
- 2 acres 1 rood 22 perches being resumed from Wellington Location 541.
- 0.1 perches being resumed from Wellington Location 578.
- 1 rood 20.6 perches being resumed from Wellington Location 581.
- 1 rood 17.7 perches being resumed from Welling-
- ton Location 596.
 3 roods 18.9 perches being resumed from Wel-
- lington Location 605.

 2 acres 0 roods 33 perches being resumed from Wellington Location 606.
- 34.5 perches being resumed from Wellington Location 661.
- $2 \ \text{acres} \ 1 \ \text{rood} \ 30 \ \text{perches} \ \text{being resumed from}$ Wellington Location 850.
- 1 acre 1 rood 36.5 perches being resumed from Wellington Location 851.
- 1 acre 3 roods 30.5 perches being resumed from Wellington Location 892.
- 1 acre 3 roods 5.3 perches being resumed from Wellington Location 2468.
- 3 roods 29.1 perches being resumed from Wellington Location 2508.
- $1 \ {
 m rood} \ 36.9 \ {
 m perches} \ {
 m being} \ {
 m resumed} \ {
 m from} \ {
 m Wellington} \ {
 m Location} \ 2509.$
- $1\ \text{acre 0 roods 1 perch being resumed from Wellington Location 3336.}$

The areas of Reserves 2291 and 12925 are hereby reduced by 16.1 perches and 8 perches respectively.

(Notice of intention to resume gazetted 9th February, 1968.)

(Public Plan 411D/40, C.3-4.)

And whereas His Excellency the Governor has declared that the said lands have been set apart, taken, or resumed for the purpose of the said roads, and that plans of the said lands might be inspected at the Department of Lands and Surveys, Perth, it is hereby notified that the lands described above are roads within the meaning of the Local Government Act, 1960, subject to the provisions of the said Act.

Dated this 19th day of December, 1968.

By order of His Excellency,

STEWART BOVELL, Minister for Lands.

LICENSED SURVEYORS ACT, 1909-1958. Western Australia.

IT is hereby notified for general information that an examination for candidates wishing to qualify for registration as Licensed Surveyors in Western Australia, under the provisions of the abovementioned Act, will be conducted in Room No. 111, Chemistry Building, at the Western Australian Institute of Technology, Hayman Road, Bentley, commencing on Monday, 3rd February, 1969, at 9 a.m.

Written application, together with the statutory fee, must be in the hands of the Secretary not later than 5 p.m., on Friday 24th January, 1969.

S. J. STOKES, Secretary, Land Surveyors' Licensing Board.

BUSH FIRES ACT, 1954. (Section 17.)

Suspension of Prohibited Burning Times.

Bush Fires Board, West Perth, 10th January, 1969.

Corres. 617

IT is hereby notified that the Hon. Minister administering the Bush Fires Act has suspended the operation of all declarations prohibiting the setting fire to the bush so far as the declaration extends to forest land in the Shire of Manjimup, at Pemberton, 100 acres around Forest reference HP 81, for the period from the 24th December, 1968, to the 18th January, 1969, both dates inclusive.

A. SUTHERLAND. Secretary, Bush Fires Board.

BUSH FIRES ACT, 1954-1965.

Appointment of Bush Fire Control Officers.

Bush Fires Board, West Perth, 10th January, 1969.

IT is hereby notified that the following Shire Councils and City Council have appointed the following persons as bush fire control officers for their respective municipalities:—

Esperance: A. W. Kent, J. J. Tyrrell and E. Johnston.

Melville City: G. S. Bray and P. B. Betts. Merredin: G. K. Simpson and R. Potter.

The following appointments have been cancelled:—

Melville City: R. J. Hatch. Merredin: W. S. Lecky.

> A. SUTHERLAND, Secretary, Bush Fires Board.

BUSH FIRES ACT, 1954.

Termination of Prohibited Burning Times.

Bush Fires Board, West Perth, 10th January, 1969.

Corres. 501.

IT is hereby notified that the Hon. Minister administering the Bush Fires Act has approved of the termination, from the 24th January, 1969, of the prohibited burning times declared for the whole of the Shire of Yilgarn.

A. SUTHERLAND, Secretary, Bush Fires Board.

BUSH FIRES ACT, 1954. (Section 17.)

Suspension of Prohibited Burning Times.

Bush Fires Board, West Perth, 10th January, 1969.

Corres. 7

IT is hereby notified that the Hon. Minister administering the Bush Fires Act has approved of the suspension of the prohibited burning times declared for the Shire of Balingup, so far as the declaration relates to protective burning from the 6th January, 1969, to the 13th January, 1969, both dates inclusive.

All burning carried out under the provisions of this suspension is to be authorised by the Shire Council and carried out under the control of the Council, under such conditions as the Council may impose. Burning may only be carried out on one day to be determined by the Shire Council or a person nominated by the Shire Council.

A. SUTHERLAND, Secretary, Bush Fires Board.

BUSH FIRES ACT, 1954.

Notice to all Owners and/or Occupiers of Land in the Portion of the Shire of Kalgoorlie which is included in the Kalgoorlie-Boulder Fire District under the Fire Brigades Act.

PURSUANT to the powers contained in section 33 of the above Act, you are hereby required on or before the 18th January, 1969, or within fourteen days of the date of your becoming owner or occupier should this be after the 18th day of January, 1969, to remove from the land owned or occupied by you all inflammable material or to clear firebreaks in accordance with the following, and thereafter to maintain the land or the firebreaks clear of inflammable material up to and including the 30th day of April, 1969.

- (1) Where the area of the land is one-quarter of one acre or less, all infiammable material on the land shall be removed from the whole of the land.
- (2) Where the area of the land exceeds onequarter of one acre, firebreaks at least 5 feet wide shall be cleared of all infiamable material immediately inside all external boundaries of the land and also immediately surrounding all buildings situated on the land.

If it is considered to be impracticable for any reason to clear firebreaks or to remove infiammable material from land as required by this notice, you may apply to the Council or its duly authorised officer, not later than the 1st January, 1969, for permission to provide firebreaks in alternative positions or to take alternative action to abate fire hazards on the land. If permission is not granted by the Council or its duly authorised officer, you shall comply with the requirements of this notice.

The penalty for failing to comply with this notice is a fine of not less than \$10 nor more than \$200 and a person in default is also liable, whether prosecuted or not, to pay the cost of performing the work directed in this notice if it is not carried out by the owner or occupier by the date required by this notice.

If the requirements of this notice are carried out by burning, such burning must be in accordance with the relevant provisions of the Bush Fires Act.

By Order of the Council.

A. E. RASMUSSEN, Shire Clerk.

BUSH FIRES ACT, 1954.

Notice to all Owners and/or Occupiers of Land in the Town of Boulder.

PURSUANT to the powers contained in section 33 of the above Act, you are hereby required on or before the 18th January, 1969, or within fourteen days of the date of your becoming owner or occupier should this be after the 18th day of January, 1969, to remove from the land owned or occupied by you all inflammable material or to clear firebreaks in accordance with the following and thereafter to maintain the land or the firebreaks clear of inflammable material up to and including the 30th day of April, 1969.

(1) Where the area of the land is one-quarter of one acre or less, all infiammable material on the land shall be removed from the whole of the land. (2) Where the area of the land exceeds onequarter of one acre, firebreaks at least 5 feet wide shall be cleared of all infiammable material immediately inside all external boundaries of the land and also immediately surrounding all buildings situated on the land.

If it is considered to be impracticable for any reason to clear firebreaks or to remove inflammable material from land as required by this notice, you may apply to the Council or its duly authorised officer, not later than the 1st January, 1969, for permission to provide firebreaks in alternative positions or to take alternative action to abate fire hazards on the land. If permission is not granted by the Council or its duly authorised officer, you shall comply with the requirements of this notice.

The penalty for failing to comply with this notice is a fine of not less than \$10 nor more than \$200 and a person in default is also liable, whether prosecuted or not, to pay the cost of performing the work directed in this notice if it is not carried out by the owner or occupier by the date required by this notice.

If the requirements of this notice are carried out by burning, such burning must be in accordance with the relevant provisions of the Bush Fires Act.

By Order of the Council.

C. L. McLLHENEY,

Town Clerk.

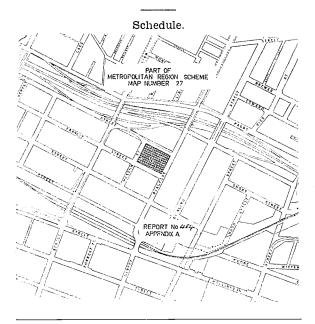
METROPOLITAN REGION SCHEME.

Notice.

File 823/2/10/1.

NOTICE is hereby given in accordance with clause 15 of the Metropolitan Region Scheme that the Metropolitan Region Planning Authority, on 11th December, 1968, by resolution of that Authority, excluded that area stippled on the schedule hereto from the Civic and Cultural Zone and substituted Central City Area Zone.

K. G. HIDE, Secretary, Metropolitan Region Planning Authority.



METROPOLITAN REGION SCHEME.

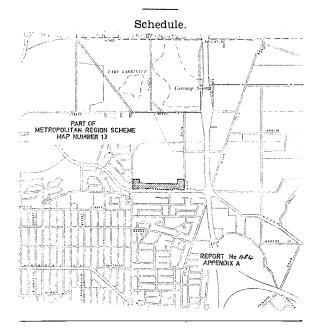
Notice.

File 823/2/20/1.

NOTICE is hereby given in accordance with the provisions of clause 15 of the Metropolitan Region Scheme that the Metropolitan Region Planning Authority, on 11th December, 1968, by resolution

of that Authority, uplifted the Public Open Space Zoning and substituted Urban Zoning on the area stippled on the schedule hereto.

> K. G. HIDE, Secretary, Metropolitan Region Planning Authority.

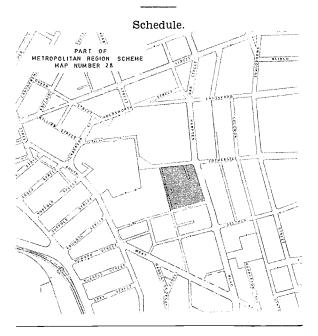


METROPOLITAN REGION SCHEME. Notice.

File 755/2/5/1.

NOTICE is hereby given in accordance with the provisions of clause 15 of the Metropolitan Region Scheme that the Metropolitan Region Planning Authority, on 11th December, 1968, by resolution of that Authority, uplifted the Urban Zoning on the area stippled on the schedule hereto and substituted Public Purposes Reserve (Hospital).

K. G. HIDE, Secretary, Metropolitan Region Planning Authority.



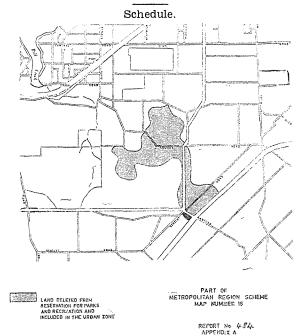
METROPOLITAN REGION SCHEME. Notice.

File 807/2/10/193.

NOTICE is hereby given in accordance with the provisions of clause 15 of the Metropolitan Region Scheme that the Metropolitan Region Planning Authority, on 11th December, 1968, by resolution

of that Authority, uplifted Regional Recreation Reserve on the area stippled on the schedule hereto and substituted Urban Zoning.

K. G. HIDE, Secretary, Metropolitan Region Planning Authority.

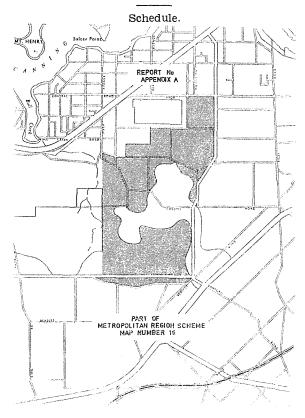


METROPOLITAN REGION SCHEME. Notice.

File 807/2/10/193.

NOTICE is hereby given in accordance with the provisions of clause 27 of the Metropolitan Region Scheme that the Metropolitan Region Planning Authority, on 11th December, 1968, by resolution of that Authority, transferred from Urban Deferred Zone to Urban Zone the area stippled as shown on the plan in the schedule hereto.

K. G. HIDE, Secretary, Metropolitan Region Planning Authority.



METROPOLITAN REGION SCHEME.

Notice.

File 807/2/10/193.

NOTICE is hereby given in accordance with clause 15 of the Metropolitan Region Scheme that the Metropolitan Region Planning Authority, on 11th December, 1968, by resolution of that Authority, deleted the Reservation for Controlled Access Highway, from lots 147 and 148 Swan Location A1 Corner of Brown and Jewell Streets, East Perth, and substituted Industrial Zoning.

K. G. HIDE, Secretary, Metropolitan Region Planning Authority.

TOWN PLANNING AND DEVELOPMENT ACT, 1928.

Notice that a Town Planning Scheme Amendment has been Prepared and is Available for Inspection.

City of Melville—Town Planning Scheme Amendment.

T.P.B. 853/2/17/2 Pt. 1.

NOTICE is hereby given that the Melville City Council in pursuance of its powers under the Town Planning and Development Act, 1928 (as amended) has prepared a Town Planning Scheme amendment for the purpose of amending Part 4—Residential Areas, Regulations (as published in Government Gazette dated 20th November, 1936) to include "Duplex Houses" in subclause (b) thereof. The proposed amended subclause to read as follows:—

Churches, public buildings, duplex houses, or other institutional houses may be erected in the Residential Area with the approval of the Council.

All plans and documents setting out and explaining the amendment have been deposited at Council Chambers, City of Melville, Civic Centre, Almondbury Road, Ardross, and will be open for inspection without charge during the hours of 9 a.m. and 4 p.m. on all days of the week except Saturdays, Sundays and Public Holidays until and including the 31st January, 1969.

The plans and documents have also been deposited at the office of the Town Planning Department, Perth, and will similarly be open for inspection for the same period between the hours of 10 a.m. and 4 p.m.

Any person desirous of objecting to the amendment should set forth in writing his/her objections and lodge them with the Town Clerk, City of Melville, Box 130, Applecross, on or before the 31st January, 1969.

J. E. ELLIS, Town Clerk.

TOWN PLANNING AND DEVELOPMENT ACT, 1928.

Notice that a Town Planning Scheme Amendment has been Prepared and is Available for Inspection.

Bayswater Town Planning Scheme No. 1—Amendment No. 5.

T.P.B. 853/2/14/4, Pt. 20.
NOTICE is hereby given that the Bayswater Shire Council, in pursuance of its powers under the Town Planning and Development Act, 1928 (as amended), has prepared a Town Planning Scheme Amendment for the purpose of rezoning lots 1 and 2, corner Wellington and Gordon Roads, Diagram 35922, as Service Station and Business respectively.

All plans and documents setting out and explaining the amendment have been deposited at Council offices, Shire of Bayswater, Slade Street, Bayswater, and will be open for inspection without charge during the hours of 9.30 a.m. and 4 p.m. on all days of the week except Saturdays, Sundays and Public Holidays until and including the 10th April, 1969.

The plans and documents have also been deposited at the office of the Town Planning Department, Perth, and will similarly be open for inspection for the same period between the hours of 10 a.m. and 4 p.m.

Any person desirous of objecting to the amendment should set forth in writing his/her objections and lodge them with the Shire Clerk, Shire of Bayswater, P.O. Box 27, Bayswater, on or before the 10th April, 1969.

A. A. PATERSON, Shire Clerk.

TOWN PLANNING AND DEVELOPMENT ACT, 1928.

Advertisement of Approved Town Planning Scheme Amendment.

Dongara Town Planning Scheme No. 1—Amendment No. 1.

T.P.B. 853/3/9/1.

TT is hereby notified for public information, in accordance with section 7 of the Town Planning and Development Act, 1928 (as amended), that the Hon. Minister for Town Planning approved the Shire of Irwin Town Planning Scheme Amendment on the 31st December, 1968, for the purpose of rezoning the rear of lot 66, Smith Street, Dongara from "Residential" to "Business" to accommodate a T.A.B. Agency.

A. J. GILLAM,
President.

J. PICKERING, Shire Clerk.

TOWN PLANNING AND DEVELOPMENT ACT, 1928.

Notice that a Planning Scheme has been Prepared and is Available for Inspection.

Shire of Kalamunda Town Planning Scheme No. 7—Robins Road.

T.P.B. 853/2/24/8.

NOTICE is hereby given that the Kalamunda Shire Council, in pursuance of its powers under the Town Planning and Development Act, 1928 (as amended), has prepared a Planning Scheme with reference to the area of Robins Road, Kalamunda, for the following purposes:—

- (a) to improve and develop the area to the best possible advantage;
- (b) to make suitable provision for the better use of the land within the area for building purposes;
- (c) to make suitable provision for roads within the area; and
- (d) to ensure proper drainage of those parts of the area that require drainage.

All plans and documents setting out and explaining the Planning Scheme have been deposited at Council offices, Shire of Kalamunda, Canning Road, Kalamunda, and will be open for inspection without charge during the hours of 9 a.m. and 4.30 p.m. on all days of the week except Saturdays, Sundays and Public Holidays, until and including the 10th April, 1969.

The maps and other documents have also been deposited at the office of the Town Planning Department, Perth, and will similarly be open for inspection for the same period between the hours of 10 a.m. and 4 p.m.

Any person desirous of objecting to the Planning Scheme should set forth in writing his/her objections and lodge them with the Shire Clerk, Shire of Kalamunda, P.O. Box 42, Kalamunda, 6076, on or before the 10th April, 1969.

L. F. O'MEARA, Shire Clerk.

TOWN PLANNING AND DEVELOPMENT ACT, 1928.

Notice that a Town Planning Scheme Amendment has been Prepared and is Available for Inspection.

Kalamunda Town Planning Scheme Amendment.

T.P.B. 853/2/24/3, Pt. 4.

NOTICE is hereby given that the Kalamunda Shire Council, in pursuance of its powers under the Town Planning and Development Act, 1928 (as amended), has prepared a Town Planning Scheme Amendment for the purpose of adding a clause to the Scheme Text in the following manner:—

38A. Powers of Council.

The Council may acquire land within a Light Industry Zone or General Industry Zone in order that such land may be made available for any use permitted in such zones. The Council may dispose of any land owned or acquired by it upon such terms and conditions as it may think fit and without limiting the generality of the foregoing the Council may sell land on the condition that buildings of a specified character with specified parking and other facilities shall within a limited period be constructed thereon or that the land and buildings be used for a specified purpose.

All plans and documents setting out and explaining the amendment have been deposited at Council offices, Shire of Kalamunda, Canning Road, Kalamunda, and will be open for inspection without charge during the hours of 9 a.m. and 4.30 p.m. on all days of the week except Saturdays, Sundays and Public Holidays until and including the 10th April, 1969.

The plans and documents have also been deposited at the office of the Town Planning Department, Perth, and will similarly be open for inspection for the same period between the hours of 10 a.m. and 4 p.m.

Any person desirous of objecting to the amendment should set forth in writing his/her objections and lodge them with the Shire Clerk, Shire of Kalamunda, Box 42, Kalamunda, 6076, on or before the 10th April, 1969.

L. F. O'MEARA, Shire Clerk.

PUBLIC WORKS DEPARTMENT.

Tenders, closing at Perth at 2.30 p.m. on the dates mentioned hereunder, are invited for the following works.

Tenders are to be addressed to "The Hon. Minister for Works, c/o Contract Office, Public Works Department, corner King's Park Road and Havelock Street, West Perth", and are to be endorsed "Tender".

The highest, lowest, or any tender will not necessarily be accepted.

Contract No.	Project	Closing Date	Conditions now Available at
17012	Royal Perth Hospital— Goderich St. Nurses' Quarters — Passenger Lifts (Nominated Sub- contract)	1969 Jan. 21	P.W.D., Perth
17013	Tourist Bureau, 772 Hay Street, Perth—Passenger Lift	Jan. 21	P.W.D., Perth
17014	Fremantle Hospital—Olive Jones Nurses' Quarters —Passenger Lifts (Nom- inated Sub-contract)	Jan. 21	P.W.D., Perth
17015	Purchase and Removal of Improvements on Lot 28 Hampton Rd., Beacons- field	Jan. 21	P.W.D., West Perth
17016	Wannamal Old School Building—Purchase and Removal	Jan. 21	P.W.D., West Perth Shire Clerk, Shire o Chittering, Bindoor

Contract No.	Project	Closing Date	Conditions now Available at
17017	Perth Medical Centre—Sir Charles Gairdner Hos- pital Kitchen, Stores and Cafeteria — Additions— Electrical (nominated subcontract)	1969 Jan. 21	P.W.D., West Perth
17018	Ravensthorpe Primary School—Repairs and Renovations	Feb. 4	P.W.D., West Perth P.W.D., A.D., Narro- gin Police Station, Rav- ensthorpe
17019	Bruce Rock Hospital— Nurses' Quarters—Re- pairs and Renovations	Feb. 4	P.W.D., West Perth P.W.D., A.D., Mer- redin Police Station, Bruce Rock
17020	Corrigin Police Station and Quarters—Repairs and Renovations	Feb. 4	P.W.D., West Perth P.W.D., A.D., Mer- redin Police Station, Cor- rigin
17021	Corrigin Junior High School—Repairs and Renovations	Feb. 4	P.W.D., West Perth P.W.D., A.D., Mer- redin Police Station, Cor- rigin
17022	Geraldton Senior High School—Repairs and Renovations	Feb. 4	P.W.D., West Perth P.W.D., A.D., Ger- aldton
17023	Kalgoorlie Central School —Repairs and Renova- tions	Feb. 4	P.W.D., West Perth P.W.D., A.D., Kal- goorlie
17024	Mukinbudin Primary School—Repairs and Renovations	Feb. 4	P.W.D., West Pertl P.W.D., A.D., Mer- redin Police Station, Mukin- budin

Contract No.	Project	Closing Date	Conditions now Available at	
17025	Eastern Goldfields High School—Repairs and Renovations	1969 Feb. 4	P.W.D., West Perth P.W.D., A.D., Kal- goorlie	
17028	Port Hedland Port Con- trol Tower—Electrical Installation (nominated Sub-contract)	Feb. 4	P.W.D., West Pertl P.W.D., A.D., Ger- aldton P.W.D., A.D., Port Hedland P.W.D., A.D., Derby	
17029	Superannuation Building, 32 St George's Terrace, Perth — Cleaning of Floors and Windows	Jan. 21	P.W.D., West Perth	
17030	Leederville—Rural & In- dustries Bank—Elec- trical Installation (nom- inated Sub-contract)	Feb. 4	P.W.D., West Pertl	

^{*} At Tender Board ; closing date will be adhered to. \$50 deposit on documents.

By order of the Hon. Minister for Works,

J. McCONNELL, Under Secretary for Works.

PUBLIC WORKS DEPARTMENT

Acceptance of Tenders

Contract No.	Particulars	Contractor	Amount
			s
16974	Maylands Police Academy—Supply and Installation of Gymnasium Equipment	Otto Industries Pty Ltd	6,043.56
16997	Subiaco—Avro Hospital—Repairs, Renovations and Additions	Woodland Constructions Pty Ltd	28,220.00
17011	Perth—R. & I. Bank—Underpinning of Foundations	The Cementation Co. (Aust.)	42,105.00
16942	Merredin Senior High School Hostel—Repairs and Renovations	L. Stockdale	14.850.00
16893	Perth Medical Centre—Institute of Radiotherapy	A. V. Jennings Industries (Australia) Limited	171,058.00
16962	Binnu School—New Septic Tank Installation and Water Supply	Geraldton Plumbing Co. Pty Ltd	11,469.00
16958	Pingelly Sewerage Scheme—Reticulation Area No. 3—Construction of Sewers	A. J. Barnes Pty Ltd	15,998.80
16954	Munglinup School—New Wet Septic System	N. Bacich	7,247.00
16971	Denmark Water Supply—Ocean Beach Extension—2/50,000 gallon R.C.C. Tanks	Swan Tanks Pty Ltd	5,144.00
16970	Boyup Brook Water Supply—2/50,000 gallon R.C.C. Tanks	Swan Tanks Pty Ltd	5,148.00
P.A.	Carlisle Primary School—Additions	I. Hall	14,776.00
P.A.	Byford Primary School-Additions	Green & Saw Brothers	16,985.00
P.A.	Safety Bay Primary School-Additions	Watson Building Pty Ltd	12,997.00
16908	Perth—R. & I. Bank—Electrical Installation	F. T. S. O'Connell Griffin	111,328.00
16883	Perth Medical Centre—Institute of Radiotherapy—Mcchanical Services	S. W. Hart & Co. Pty Ltd	32,233.00
16856	Ord River Main Dam—Construction and Appurtenant Works	Dravo Pty Ltd	12,869,726.00
16969	Removal of Improvements existing on Lots 33 and 34, Lovegrove Avenue. Bunbury	F. J. Flanagan	400.00
16982	Hollywood High School—Gymnasium Equipment	Otto Industries Pty Ltd	3,230.87
16952	Nedlands—Teachers' Training College, Stage 2—Gymnasium Equipment	Otto Industries Pty Ltd	5,461.53

[†] Tenders close at State Tender Board of Western Australia, 74 Murray Street, Perth, at 10 a.m.

‡ \$50 deposit on documents.

^{§ \$100} deposit on documents.

^{||} Tenders for each or for total of the three contracts.

^{¶ \$25} deposit on documents.

^{**} Upon payment non-refundable fee \$20 per set.

^{†† \$20} deposit on documents.

 $[\]S\S\ \$10$ deposit on documents.

^{|||| \$20} non-refundable fee on documents.

COUNTRY AREAS WATER SUPPLY ACT, 1947-1964.

COUNTRY TOWNS SEWERAGE ACT, 1948-1964.

Striking of Rates for year ending 31st December, 1969.

P.W.W.S. 46/66.

NOTICE is hereby given that the rate books for the land in the Country Water Areas and Sewerage Areas, and administered by the Water Supply Offices shown in the Schedule hereunder, liable to be rated under the abovementioned Acts for the financial year ending on the 31st day of December, 1969, have been made up and are open to inspection by any ratepayer at all reasonable times.

Notice is also hereby given that under the powers conferred by the abovementioned Acts, the Minister for Water Supply, Sewerage and Drainage has ordered, for the classes of purposes shown in the Schedule, to be made and levied for the said financial year upon all rateable land to which those classes are applicable. Holdings or parts of holdings are classified for those said purposes by entry in the rate books. Memoranda of such order have been duly made and signed by the Minister, and the said rates are now due and payable in accordance with the abovementioned Acts and By-laws made thereunder.

By order of the Minister for Water Supply, Sewerage and Drainage.

Dated this 31st day of December, 1968.

J. McCONNELL, Under Secretary for Water Supply, Sewerage and Drainage.

Schedule.

- (a) Country Water Area: Albany.Sewerage Area: Albany.Administered by Albany Water Supply
 - Administered by Albany Water Supply Office.
- (b) Country Water Area: Manjimup.Administered by Bridgetown Water Supply Office.
- (c) Country water Areas: Carnarvon, Denham and Onslow.
 - Administered by Carnarvon Water Supply Office.
- (d) Country Water Area: Derby.
 - Administered by Derby Water Supply Office.
- (e) Country Water Areas: Cue-Day Dawn, Meekatharra, Mt. Magnet, Mullewa, Wiluna and Allanooka including Geraldton, Narngulu and Walkaway. Sewerage Area: Geraldton.

Administered by Geraldton Water Supply Office.

- (f) Country Water Areas: Esperance, Grass Patch, Laverton and Leonora.
 - Administered by Kalgoorlie Water Supply Office.
- (g) Country Water Area: Goldfields and Agriculture including Ardath, Baandee, Babakin, Barbalin, Belka, Bendering, Bodallin, Burracoppin, Cunderdin, Doodlakine, Elabbin, Erikin, Hines Hill, Kellerberrin, Korbel, Merredin, Moorine Rock, Nangeenan, Noongar, Nukarni, South Kumminin, Shackleton, Tammin, Walgoolan and Westonia.

Sewerage Areas: Kellerberrin and Merredin.

Administered by Merredin Water Supply Office.

- (h) Country Water Areas: Boddington:
 Kukerin, Lake Grace, Newdegate,
 Ravensthorpe, Wandering and Great
 Southern Towns incluuding Bullaring,
 Cuballing, Dumbleyung, Kojonup,
 Popanyinning, Pingelly, Wagin,
 Williams, Wickepin and Yealering.
 - Sewerage Areas: Kojonup, Pingelly and Wagin.
 - Administered by Narrogin Water Supply Office.
- (i) Country Water Areas: Goldfields and Agriculture, including Amery, Benjaberring, Beverley, Cadoux, Ejanding, Grass Valley, Goomalling, Kalannie, Korrelocking, Manmanning, Meckering, Meenaar, Minnivale, Nembudding, Northam, Toodyay, Wooroloo, Wundowie, Yelbeni and York.

Sewerage Areas: Northam and Wundowie. Administered by Northam Water Supply Office.

(j) Country Water Areas: Port Hedland, Roebourne and Wittenoom.

Sewerage Area: Port Hedland.

Administered by Port Hedland Water Supply Office.

Classification of Purposes and Water Rates:

Class 1—Domestic: 7.5 cents in the \$ on the estimated net annual value. Minimum \$2.

Class 2—Commercial: 10 cents in the \$ on the estimated net annual value. Minimum \$2.

Class 5—Farmlands: 2 cents per acre. Wodgil infested farmland is subject to 50 per cent. of farmland rate. Minimum \$4.

Sewerage Rates:

- (1) Albany: 13 cents in \$. Minimum \$2.
- (2) Geraldton: 6.5 cents in \$. Minimum \$2.
- (3) Northam: 7.5 cents in \$. Minimum \$2.
- (4) Kellerberrin, Kojonup, Merredin, Pingelly, Port Hedland, Wagin and Wundowie: 15 cents in \$. Minimum \$2.

COUNTRY AREAS WATER SUPPLY ACT, 1947-1964.

Striking of Rates for year ending 30th June, 1969. P.W.W.S. 46/66.

NOTICE is hereby given that the rate books for the land in the Country Water Areas, and administered by the Water Supply Offices shown in the Schedule hereunder, liable to be rated under the abovementioned Act for portion of the financial year ending on the 30th day of June, 1969, have been made up and are open to inspection by any ratepayer at all reasonable times.

Notice is also hereby given that under the powers conferred by the abovementioned Act, the Minister for Water Supply, Sewerage and Drainage has ordered, for the classes of purposes shown in the Schedule, to be made and levied for portion of the said financial year upon all rateable land to which those classes are applicable. Holdings or parts of holdings are classified for those said purposes by entry in the rate books.

Memoranda of such order have been duly made and signed by the Minister, and the said rates are now due and payable in accordance with the abovementioned Act and By-law made thereunder.

By order of the Minister for Water Supply, Sewerage and Drainage.

Dated this 31st day of December, 1968.

J. McCONNELL, Under Secretary for Water Supply, Sewerage and Drainage.

Schedule.

Country Water Area: Goldfields and Agriculture. Town of Jarrahdale: Proportionately for six months from 1st January, 1969 to 30th June, 1969. Administered by Bunbury Public Works Water Supply Office.

Country Water Area: Coomberdale.

Proportionately for eight months from 1st
November, 1968 to 30th June, 1969.

Administered by Northam Water Supply Office.

Classification of Purpose and Water Rate:

Class 1 Domestic: 7.5 cents in the \$ on the estimated net annual value, minimum \$2 per annum.

Class 2 Commercial: 10 cents in the \$ on the estimated net annual value, minimum \$2 per annum.

M.R.D. 443/62-8

Main Roads Act, 1930-1967; Public Works Act, 1902-1967

NOTICE OF INTENTION TO TAKE OR RESUME LAND

THE Minister for Works hereby gives notice, in accordance with the provisions of section 17 (2) of the Public Works Act, 1902–1967, that it is intended to take or resume, under section 17 (1) of that Act, the pieces or parcels of land described in the Schedule hereto, and being all in the Williams District, for the purpose of the following public work, namely, widening Perth-Albany Road, and that the said pieces or parcels of land are marked off on Plan M.R.D., W.A. 2441, which may be inspected at the Office of the Commissioner of Main Roads, 32 St George's Terrace, Perth.

SCHEDULE

No.	Owner or Reputed Owner	Occupier or Reputed Occupier	Description	Area
1	Ruby Major	R. Major ,	Portion of Williams Location 13316 (Certificate of Title Volume 1242, Folio 121)	a. r. p. 0 0 38.4 (approx.

Dated this 7th day of January, 1969.

F. PARRICK, Secretary, Main Roads.

M.R.D. 877/68

Main Roads Act, 1930-1967; Public Works Act, 1902-1967

NOTICE OF INTENTION TO TAKE OR RESUME LAND

THE Minister for Works hereby gives notice, in accordance with the provisions of section 17 (2) of the Public Works Act, 1902–1967, that it is intended to take or resume, under section 17 (1) of that Act, the pieces or parcels of land described in the Schedule hereto, and being all in the Swan District, for the purpose of the following public work, namely, widening Guildford-Kalamunda Road, and that the said pieces or parcels of land are marked off on Plan M.R.D., W.A. 2688, which may be inspected at the Office of the Commissioner of Main Roads, 32 St George's Terrace, Perth.

SCHEDULE

No.	Owner or Reputed Owner	Occupier or Reputed Occupier	Description	Area
				a. r. p.
1	Robert Leslie Prior Gulley	R. L. P. Gulley	Portion of Swan Location 2159, being part of Lot 16 on Diagram 4401 (Certificate of Title Volume 1281, Folio 37)	0 0 1.4 (approx.)
2	Manfred William Scrivener	M. W. Scrivener	Portion of Swan Location 2159, being part of Lot 16 on Diagram 4401 (Certificate of Title Volume 1165, Folio 148)	0 0 4.9 (approx.)
3	Gwen Prior Gulley	G. P. Gulley	Portion of Swan Location 2159, being part of Lot 6 on Diagram 15747 (Certificate of Title Volume 1134, Folio 275)	0 0 13.8 (approx.)
4	Allen Beverley Liddelow	L. J. and E. J. Passmore (Contract of Sale <i>vide</i> Caveat 73408/65)	Portion of Swan Location 2159, being part of Lot 18 on Diagram 4401 (Certificate of Title Volume 1143, Folio 628)	0 0 11.9 (approx.)
5	Kenneth Spruce and Valda Lucy Dorothea Spruce	K. and V. L. D. Spruce	Portion of Swan Location 2159, being part of Lot 51 on Diagram 33545 (Certificate of Title Volume 78, Folio 186A)	0 0 1.35 (approx.)
6	Ermenegildo Luigi Bondel- monte and Evelyn Joy Bondelmonte	E. L. and E. J. Boudelmonte	Portion of Swan Location 2159, being part of Lot 20 on Diagram 4401 (Certificate of Title Volume 1140, Folio 637)	0 0 1.6 (approx.)
7	Albert Raymond Hassack	A. R. Hassack	Portion of Swan Location 2159, being part of Lot 20 on Diagram 4401 (Certificate of Title Volume 1140, Folio 638)	0 0 1.6 (approx.)

METROPOLITAN WATER SUPPLY, SEWERAGE, AND DRAINAGE BOARD.

Metropolitan Water Supply.

Notice of Intention.

M.W.B. 821782/68.

NOTICE is hereby given, pursuant to section 20 of the Metropolitan Water Supply, Sewerage, and Drainage Act, 1909-1968, of the intention of the Board to undertake the construction and provision of the following works, namely:—

Shire of Perth and Shire of Swan-Guildford.

Description of Proposed Works.

The construction of-

- (a) a twelve inch diameter rising main about nine thousand nine hundred feet in length;
- (b) a fifteen inch diameter rising main about four thousand feet in length;
- (c) a water treatment plant.

The above works are to be completed with valves and all other necessary apparatus.

The Localities in which the Proposed Works will be Constructed or Provided.

- (a) Commencing within an east-west unnamed road adjacent to ground water bore number 5, located on the northern boundary of Swan Location 1, and proceeding thence in a westerly direction along the unnamed road to and past ground water bore number 4 to and through lot 135 Swan Location H to a north-south unnamed road; thence in a southerly direction along the north-south unnamed road to and past ground water bore number 3 to ground water bore number 2, being at the junction of Marshall Road and the unnamed road, and terminating thereat.
- (b) Commencing at ground water bore number 2 and proceeding thence in a westerly direction along Marshall Road to Camboon Road; thence in a southerly and southwesterly direction along Camboon Road to Victoria Road; thence in a westerly direction along Victoria Road to lot 324 Victoria Road, being ground water bore number 1 and the water treatment site and terminating thereat.
- (c) Within lot 324 Victoria Road.

The above works and localities are shown on plan M.W.B. 10141.

The Purposes for which the Proposed Works are to be Constructed or Provided.

Development of ground water resources within the Yirrigan District for public water supply purposes.

The Times when and Place at which Plans, Sections, and Specifications may be Inspected.

At the office of the Board, corner of Kings Park Road and Havelock Street, West Perth, for one month on and after the 10th day of January, 1969, between the hours of 9 a.m. and 3.30 p.m.

(Sgd.) G. SAMUEL, General Manager.

Note.—Sections 22 and 23 of the Metropolitan Water Supply, Sewerage, and Drainage Act, 1909-1968, provide that—

- (a) Any local authority or person intrested may lodge a written objection with the Board against the construction or provision of the proposed works, within one month after the date of publication of the above notice.
- (b) If, after that month has expired, the objections lodged are not sufficient to require approval to be withheld and provided other requirements of the Act have been complied with, the Governor may make an order, to be notified in the Gazette, empowering the Board to undertake the construction of the proposed works.

METROPOLITAN WATER SUPPLY, SEWERAGE, AND DRAINAGE BOARD.

Metropolitan Sewerage.

Notice of Intention.

M.W.B. 569491/68.

NOTICE is hereby given, pursuant to section 20 of the Metropolitan Water Supply, Sewerage, and Drainage Act, 1909-1967, of the intention of the Board to undertake the construction and provision of the following works, namely:—

Perth

Sewage Pumping Station No. 7 and Rising Main
—Railway Street.

Description of Proposed Works.

The construction of a brick and concrete pumping station and a reinforced concrete well together with a four inch diameter rising main, a six inch diameter gravity sewer and all other apparatus connected therewith.

The Localities in which the Proposed Works will be Constructed or Provided.

Portion of the City of Perth.

A pumping station situated on part Lot 17 to the north of Railway Street between Sutherland Street and Charles Street and a four inch rising main commencing at the said pumping station and proceeding westerly across drain reserve and through Lots Part 19 Sutherland Street to and across Sutherland Street and westerly and southerly along the right of way between Sutherland Street and Railway Street to a point in Railway Street near its northern alignment; thence a six inch diameter gravity sewer proceeding westerly along Railway Street near its northern alignment to an existing manhole near the eastern alignment of Havelock Street and as shown on Plan M.W.B. 10122.

The Purpose for which the Proposed Works will be Constructed or Provided and the Parts of the Area which are Intended to be Served by the Works.

For the diversion of existing sewers in conjunction with the construction of the Hamilton Interchange and to connect existing premises to the main sewer.

The Times when and Place at which Plans, Sections, and Specifications may be Inspected.

At the Office of the Board, corner of Kings Park Road and Havelock Street, West Perth, for one month on and after the 10th day of January, 1969, between the hours of 9 a.m. and 3.30 p.m.

> G. SAMUEL, General Manager.

NOTE.—Sections 22 and 23 of the Metropolitan Water Supply, Sewerage, and Drainage Act, 1909-1967 provide that:—

- (a) Any local authority or person interested may lodge a written objection with the Board against the construction or provision of the proposed works, within one month after the date of publication of the above notice.
- (b) If, after that month has expired, the objections lodged are not sufficient to require approval to be withheld and provided other requirements of the Act have been complied with, the Governor may make an Order, to be notified in the Gazette, empowering the Board to undertake the construction of the proposed works.

TOWN OF GERALDTON.	BALANCE SHEET AS AT 30th JUNE, 1968.
MUNICIPAL FUND.	Assets.
SUMMARY OF RECEIPTS AND PAYMENTS FOR YEAR ENDED 30th JUNE, 1968.	Current Assets: 274,578 Cash at Bank—Various Funds 274,578 Matching Moneys—Unexpended 72,217 Sundry Debtors 30,528 Stock on Hand 2,302
Receipts.	Tined Assets.
Rates 184,460 Licenses, Traffic and Others 145,627 Government Grants 10,483 Matching Moneys— Refund Contribution 103,769	Buildings 588,202 Contents of Buildings 26,519 Freehold Land 127,837 Plant and Equipment at W.D.V. 25,814 Motor Vehicles at W.D.V. 160,416 Investments: Metal Production Undertaking 15,017
Transfer ex Trust Unexpended 1966 67 69,536	Electricity Undertaking 613,277
	\$1,936,707
Sanitation Charges 22,983 Sanitation Charges 33,006 Fines and Penalties 34,961 Transfers from Trading Undertaking 122,850 Prepaid Recoverable Works 22,000	Liabilities. \$
Prepaid Recoverable Works 22,490 Other Revenue 16,756	Current Liabilities: Overdraft—Municipal Fund 9,991
Total Receipts \$771,616	Overdraft—Municipal Fund 9,991 Sundry Creditors 5,842 Moneys held in Trust 103,544 Moneys held in Reserve 30,558
	Moneys held in Reserve 30,558 Deferred Liabilities:
Payments.	Deferred Liabilities: Loan Liability—Principal Municipal Accumulation Account: Places of 1/7/67 251 761
Office Administration 51,603	Balance at 1/7/67 361,761 Add Surplus from Adjustment Account 120,006
Membership 5,274	Account 120,006 481,767
Public Works and Services 143,483 Buildings—Construction and Maintenance 13.157	\$1,936,707
Town Planning and Resumptions 39 Health Services 44,306	Coontingent Liability: The amount of interest included
Town Planning and Resumptions 39	in Loan Debentures issued payable over the Life of the loans and not shown under the heading of Loan Liability
Public Works Overhead 39,312 Recoverable Works and Sales 21,531	is approximately \$618,671.
Matching Moneys—C.R.T. Fund 91,299 Donations and Grants 10,206	METAL PRODUCTION TRADING UNDERTAKING.
Unexpended Matching Moneys 72.217	SUMMARY FOR THE YEAR ENDED 30th JUNE, 1968.
All Other Expenditure 21,224	Revenue Account:
Total Payments \$753,654	Stock on Hand 30th June, 1968 3,211
SUMMARY.	\$13,036
SOWWARI.	Operating Costs:
Overdraft at 1/7/67	Stock at 1st July, 1967 3,446 Metal Purchases 8,055 Depreciation 860 Net Profit 675
Less Receipts 781,607 771,616	\$13,036
Overdraft as at 30/6/68 \$9,991	BALANCE SHEET AS AT 30th JUNE, 1968.
ADJUSTMENT ACCOUNT FOR YEAR ENDED	Assets.
ADJUSTMENT ACCOUNT FOR YEAR ENDED 30th JUNE, 1968.	\$ Stock on Hand 3,211 Crusher Building 6,430
30th JUNE, 1968. Income.	Stock on Hand 3,211 Crusher Building 6,430 Plant 1,316 Total Assets 10,957
30th JUNE, 1968. Income. \$	Stock on Hand 3,211 Crusher Building 6,430 Plant 1,316 Total Assets 10,957 Deficiency 8,541
30th JUNE, 1968. Income. \$ Rates Levied	Stock on Hand 3,211 Crusher Building 6,430 Plant 1,316 Total Assets 10,957 Deficiency 8,541 \$19,498
30th JUNE, 1968. Income. \$ Rates Levied	Stock on Hand
30th JUNE, 1968. Income. \$ Rates Levied	Stock on Hand
30th JUNE, 1968. Income. \$ Rates Levied	Stock on Hand
Income	Stock on Hand
States Levied 185,425 Licenses and Other Charges 148,089 Rubbish Charges 20,673 Government Grants 120 C.R. T. Grants 162,251 Income from Property 23,242 Sanitation and Health 10,805 Fines and Penalties 30,353 Other Fees 4,150 Profit on Recoverable Works and Plant Hire 9,403 Commission and Interest 4,001 Other Sundry Income 2,057 188,082 188,082 189,0	Stock on Hand
State Stat	Stock on Hand
Succession Suc	Stock on Hand
State Stat	Stock on Hand
Succession Suc	Stock on Hand
Summary Summ	Stock on Hand
States Levied 185,425	Stock on Hand
States Levied 185,425	Stock on Hand
States Levied 185,425	Stock on Hand
States Levied 185,425	Stock on Hand
States Levied 185,425	Stock on Hand
Income	Stock on Hand
Income	Stock on Hand
Income \$	Stock on Hand
Income State Income State Income State Income State Income Incom	Stock on Hand
Income S	Stock on Hand
Income. \$	Stock on Hand
Income. \$	Stock on Hand

Balance (Dr.) 30th June, 1968

\$639,737

BALANCE SHEET A	S AT	30th	JUNE,	1968.
A	ssets.		\$	\$
Current Assets:			φ	· ·
Cash at Bank		•••		50,405 41, 22 7
Sundry Debtors Stocks on Hand		••••		35,581
Deposit				10
Petty Cash				200
				\$127,423
Fixed Assets:				
Plant and Machinery			543,03	
Buildings		••••	45,37 14,52	
Motor Vehicles Poles, Mains and Dist	tributi	On	252,20	0
Other Assets—Various			368.09	3
			1,223,23	
Less Depreciation	****		408,75	814,479
Total Assets	••••			\$941,902
Lia	bilitie	S.		
Current Liabilities:			\$	\$
Sundry Creditors				51,048
Consumers' Deposits			25,67	
Less Held in Trust Fu	nd	****	24,00	· 1.676
Provision for Doubtful Fixed Liabilities:	ı De	bts		3,640
Municipal Fund Adva	nces	(at		
1st July, 1967)			631.20	
Add Further Advance	****		20,00	
Works ex Loans	• • • •	••••	16,62	
			667,82	1
Less Loan Repayments			54,54	
				613,277
Total Liabilities				669,641
Capital Reserve Ac	count	••••		272,261
				\$941,902

We hereby certify that the above statements are summaries of the audited accounts of the Town of Geraldton. V. S. ASKEW, Mayor.

J. F. CAMERON, Town Clerk.

We certify having examined the books and accounts of the Town of Geraldton for the year ended 30th June, 1968, together with the supporting statements and found same to be correct, subject to our report. We further certify that the above statements are true extracts and summaries of the audited and published accounts.

23rd December, 1968.

H. G. FERRIER, F.A.S.A., A.C.I.S., Auditor.

R. G. PASS, F.A.S.A., Auditor. M. J. BREMMAN, F.A.S.A Auditor.

....

234.83 40,895.95 935.22 18,670.47

SHIRE OF PERENJORI.

STATEMENT OF RECEIPTS AND PAYMENTS FOR YEAR ENDING 30th JUNE, 1968. Receipts.

Rates Rates Licenses Government Grants Income from Property Health Receipts Water Supplies Fines and Penalties Cemetery Receipts Vermin Receipts Other Fees All Other Receipts ,892.29 624.75 58.76 664.00 120.00 734.00 288.95 31,548.44 \$230,108.89 Total Receipts .. Payments. \$ Administration: Staff Section Members' Section Debt Service Public Works and Services Parks and Reserves Buildings Construction Buildings Maintenance Water Supplies Health Services Vermin Services Noxious Weed Control Bush Fire Control Traffic Control Cemeteries Plant Machinery and Tools Materials Payment to C.R.T. Fund Payment to Railway Crossing Fund 12,342.82 748.66 41,630.33 69,859.73 12,297.86 12,904.83 4,355.86 197.77 3,719.39 1,702.01 2,317.20 682.78 4,395.75 234.83 Administration:

Donations Other Works and Services All Other Expenditure Total Payments					\$ 269.50 5,027.71 71.35 \$233,433.02
SIIN	MAR	v			*****
501	ATTATUTE	1.			\$
Credit Balance, 1/7/67 Receipts as per Statement					10,875.41 230,108.89
Payments as per Statemen	nt				240,984.30 233,433.02
Credit Balance as at 30/6/	68		••••		\$7,551.28
BALANCE SHEET A	S AT	30th	JUN	E, 1	968.
A	issets.				
					\$
Current Assets		****			7,631.28
Sundry Debtors Stock on Hand	****			••••	11,817.32 1,418.13
Non-current Assets					23,724,72
Fixed Assets:			,		
Land and Buildings					278,170.15
Furniture and Equipm	ent				5,431.99
Plant and Machinery		••••		••••	124,059.38 29,946.23
Water Supplies, Dams,		••••		••••	810.70
Tools	••••	••••	••••	••••	010.10
Total Assets					\$483,009.90
Lic	ıbilitie	es.			
					\$
Current Liabilities:					
Sundry Creditors					8,315.67
Non-current Liabilities Deferred Liabilities	••••	••••	••••	••••	468.39 303,383.78
Deferred Liabilities	•				
Total Liabilities	****		••••		\$312,167.84
SIII	MMAR	.v			
50.					\$
Total Assets					483,009.90
Total Liabilities					312,167.84
Municipal Accumulation	Accou	nt Sı	ır pl us		\$170,842.06

We certify that the figures and particulars above are correct.

S. T. CANNON, President.

L. H. MILLAR, Shire Clerk.

I certify having examined the books and accounts of the Shire of Perenjori, also compared Statement of Receipts and Payments, Adjustment Account and Balance Sheet, also supporting statements, and found same to be correct, in accordance with the books, accounts and docu-ments produced.

P. FELLOWES, Government Auditor and Inspector.

LOCAL GOVERNMENT ACT, 1960-1968.

Shire of Albany.

Notice of Intention to Borrow.

Proposed Loan (No. 37) of \$7,000.

PURSUANT to section 610 of the Local Government Act, 1960-1968, the Municipality of the Shire of Albany hereby gives notice that it proposes to borrow money, by the sale of debentures, on the following terms and for the following purpose: The sum of \$7,000 for a period of 5 years, at a rate of interest not exceeding 5.75 per cent. per annum, repayable at the Rural and Industries Bank, Albany, in 10 equal half-yearly instalments of principal and interest. Purpose: Road Construction.

Plans, specifications and estimates required by section 609 are available for inspection at the office of the Council during office hours, for a period of 35 days after the publication of this notice.

Dated this 31st day of December, 1968.

B. E. LANGE President.

F. P. JAGO, Shire Clerk. LOCAL GOVERNMENT ACT, 1960-1968. Shire of Dandaragan.

Notice of Intention to Borrow.

Proposed Loan (No. 36) of \$30,000.

PURSUANT to section 610 of the Local Government Act, 1960-1968, the Shire of Dandaragan hereby gives notice that it proposes to borrow money by the sale of a debenture or debentures on the following terms and for the following purpose: \$30,000 for 4 years, at a rate of interest not exceeding 5.75 per cent. per annum, repayable at the office of the Superannuation Board, Perth, by 8 equal half-yearly instalments of principal and interest. Purpose: Construction of town streets and interest. Purpose: Construction of town streets at

Plans, specifications and estimates as required by section 609, are open for inspection at the office of the Council during normal business hours for a period of 35 days after publication of this notice.

This is a self-supporting loan and therefore it will not be necessary to rate to meet repayments.

Dated this 6th day of January, 1969.

K. G. TOPHAM, Shire President. R. F. TAYLOR, Shire Clerk.

LOCAL GOVERNMENT ACT, 1960-1967. Shire of Dardanup.

Notice of Intention to Borrow.

Proposed Loan (No. 29) of \$16,000

PURSUANT to section 610 of the Local Government Act, 1960-1967, the Dardanup Shire Council hereby gives notice that it proposes to borrow money, by the sale of a debenure, on the following terms and for the following purpose: Sixteen thousand dollars (\$16,000) for a period of fifteen (15) years at a rate of interest not exceeding 6 per cent, per appropriate and the office of the cent. per annum, repayable at the office of the Council, Dardanup, by thirty (30) equal half-yearly instalments of principal and interest. Purpose: To meet the final debenture due on loan number 8, Dardanup Hall.

A statement showing the proposed expenditure of the money to be borrowed, as required by section 609 of the Local Government Act, is open for inspection at the office of the Council during ordinary office hours, for 35 days after the publication of this notice.

An Order in Council issued under subsection (4) of section 548 of the Local Government Act, 1960-1967, has been obtained declaring the specified areas in the district which will be rated to meet the repayment of the above loan. The area will be the same area as rated for loan number 8 plus other sections in the district not already paying into a Hall loan. The schedule hereunder is the detailed description of the preservited area. is the detailed description of the prescribed area to be rated to meet the loan repayment on this

Dated the 7th day of January, 1969.

W. H. RATCLIFFE, President.

R. PEDDIE,

Shire Clerk.

Schedule.

- (a) The whole of Leschenault Location 19.
- (b) All that portion of land bounded by lines starting from the northwestern corner of Collie Agricultural Area_Lot 45, a point on the boundary of the Shire of Dardanup and extending easterly along the northern boundaries of that lot and lots 44, 43 and 42 to the northeastern corner of the lastmentioned lot; thence southerly along the eastern boundary of that lot and onwards to and along the eastern boundary of lot 49 to the northwestern side of the South Western Highway; thence generally

- southwesterly along that side to a point situate in prolongation northerly of the western boundary of lot 50; thence southerly to and along that boundary and the western boundaries of lots 56 and 37 and onwards to the northern boundary of Leschenault Location 10; thence westerly along that boundary to the southeastern corner of Wellington Location 53, a point on the boundary of the Shire of Dardanup aforesaid and thence northerly, generally northwesterly and again northerly along that boundary to the starting point dary to the starting point.
- (c) All that portion of land bounded by lines starting from the southwestern corner of Leschenault Location 10, a point on the boundary of the Shire of Dardanup, and extending easterly along part of the southern boundary of that location to the easternmost northeastern corner of location 12, thence southerly along the eastern boundary of that location to the right bank of the Preston River, a point on the boundary of the Shire of Dardanup aforesaid and thence generally northwesterly along that boundary to the starting
- (d) All that portion of land bounded by lines starting from a point on the eastern boundary of Boyanup Agricultural Area Lot 190 situate in prolongation westerly of the southern boundary of Wellington Location 1516, and being a point on the boundary of the Shire of Dardanup, and extend-ing easterly to and along the southern boundary of that location and part of the southern boundary of location 1237 to the northwestern corner of location 2236; thence southerly and easterly along boundaries of that location and onwards to the eastern side of Road Number 1670; thence northnortheasterly along that side to the southwestern side of Road Number 2166; thence generally southeasterly along that side to the western boundary of location 2871; thence southerly along that boundary and part of the westernmost western boundary of and part of the westernmost western boundary of location 843 to the eastern side of Road Number 1670 aforesaid; thence generally southwesterly along that side to the northernmost northwestern corner of location 1397; thence generally southerly along western boundaries of that location to the northeastern side of a one chain road passage. to the northeastern side of a one chain road passing through that location; thence southeasterly along that side to the western boundary of location 381; thence northerly, easterly and southerly along boundaries of that location and southerly along part of the eastern boundary of location 543 to the southwestern corner of location 1245; thence easterly and northerly along boundaries of that location to the northwestern corner of location 3363; thence easterly and southerly along boundaries of that location and onwards to the northern boundary of location 1097; thence easterly and southerly along boundaries of that location to the northwestern corner of location 1829, a point on the boundary of the Shire of Dardanup aforesaid and thence generally southerly, generally westerly, again generally southerly, again generally westerly and generally northerly along that boundary to the starting point.
- (e) All that portion of land bounded by lines starting from the northwestern corner of Leschenault Location 10, a point on the boundary of the Shire of Dardanup and extending easterly along the northern boundary of that location and onwards to the western boundary of Collie Agricultural Area Lot 2; thence southerly and easterly along boundaries of that lot and onwards to a western boundary of lot 3; thence southerly, westerly, again southerly, easterly, again southerly and again easterly along boundaries of that lot to the northernmost southwestern corner of lot 9; thence easterly, southerly, again easterly and northerly along boundaries of that lot and onwards to the northern side of a one chain road passing along the southern boundary of lot 8; thence generally easterly along that side and onwards to the eastern side of Road Number 10718; thence northerly along that side to the southern side of a one chain road passing along the southern boundaries of Wellington Locations 3558 and 3557; thence easterly along that side and onwards along the southern boundary of locations. tion 3556 to its southeastern corner; thence south about 24 chains; thence east about 35 chains and again south about 119 chains to the northwestern

side of Road Number 10721; thence generally westerly along that side and onwards to the southwestern side of Road Number 10723; thence generally southeasterly along that side to the northwestern side of Road Number 2594; thence generally southwesterly along that side to the northern boundary of location 3330; thence easterly and southerly along boundaries of that location to the northeastern side of Road Number 50; thence northwesterly along that side to a point situate in prolongation northerly of the eastern boundary of location 1655; thence southerly, southwesterly, again southerly and westerly to and along boundaries of that location and westerly along the southern boundary of location 2301 to the southwestern corner of the lastmentioned location; thence southwesterly to the northeastern corner of location 3003; thence southerly along the eastern boundary of that location to its southeastern corner; thence 112 degrees 30 minutes about 63 chains to a point situate in prolongation northerly of the eastern boundary of location 1049; thence southerly to and along that boundary and onwards to a northeastern boundary of location 1516; thence southeasterly, westerly, southerly and again westerly along boundaries of that location and onwards to the eastern boundary of Boyanup Agricultural Area Lot 190, a point on the boundary of the Shire of Dardanup aforesaid; thence northerly, generally westerly, and generally northwesterly along that boundary to the eastern boundary of Leschenault Location 12; thence northerly and easterly along boundaries of that location to the southwestern corner of location 10 aforesaid, a point on the boundary to the Shire of Dardanup aforesaid, and thence generally northerly along that boundary to the starting point.

(Public, Plans: Australind Townsite Bunbury Sheet 2; Bunbury, Sheet 4; Bunbury 4-55; Bunbury 4-71, 411a/40, 411d/40 and 414a/40.)

LOCAL GOVERNMENT ACT, 1960. Shire of Denmark.

Notice of Intention to Borrow.

Proposed Loan (No. 44) of \$6,500.

PURSUANT to section 610 of the Local Government Act, 1960, the Denmark Shire Council hereby gives notice of its intention to borrow money, by sale of debentures, on the following terms and for the following purpose: \$6,500 for 7 years, at a rate of interest not exceeding 5.875 per cent. per annum, payable at the office of the Council by 14 equal instalments of principal and interest. Purpose: Purchase of 1 only Bedford four wheel drive, Table Top Vehicle, suitable for fire control work together with the necessary fire fighting equipment.

Statement of works and undertakings, together with proposed expenditure as required by section 609 of the Act, are open for inspection at the Office of the Council during office hours for 35 days from the publication of this notice.

Dated this 7th day of January, 1969.

H. S. THORNE, President.

G. H. McCUTCHEON, Shire Clerk.

LOCAL GOVERNMENT ACT, 1960-1968. Katanning Shire Council.

Notice of Intention to Borrow. Loan No. 62—\$50,000.

PURSUANT to section 610 of the Local Government Act, 1960-1968, the above Council hereby gives notice of its intention to borrow money, by the sale of a debenture or debentures, on the following terms and for the following purpose: \$50,000, for a period of five (5) years, at a rate of interest not exceeding 5.5 per cent. per annum,

repayable to the Commonwealth Savings Bank of Australia, Perth, by ten (10) equal half-yearly repayments of principal and interest. Purpose: Purchase of Road Making Plant.

Plans, specifications and estimates required by section 609 are available for inspection at the office of the Council during usual office hours for a period of thirty-five (35) days after the publication of this notice.

Dated this 31st day of December, 1968.

R. C. OLD,

President.

W. E. BROUGHTON, Shire Clerk.

LOCAL GOVERNMENT ACT, 1960-1968.

Shire of Moora.

Proposed Loan (No. 142) of \$9,700.

PURSUANT to section 610 of the Local Government Act, 1960-1968, the Moora Shire Council hereby gives notice that it proposes to borrow money, by the sale of a debenture or debentures, on the following terms and for the following purpose: \$9,700 for 15 years, at a rate of interest not exceeding six per cent. per annum, repayable at the office of the Shire of Moora, by thirty (30) equal half-yearly instalments on principal and and interest. Purpose: Bituminous surfacing of roads under Contributory Bituminous Surfacing Scheme in conjunction with the Department of Main Roads—Genoconna Road.

Plans, specifications and estimates of costs as required by section 609 are open for inspection at the office of the Council during normal office hours 35 days after publication of this notice. In the opinion of the Council special benefit will be conferred on ratepayers of the North East Ward of the Shire of Moora and rating required to meet repayments of the loan will be levied on rateable property in the said North East Ward.

Dated this 13th day of December, 1968.

A. S. CRANE, President.

M. E. BADDELEY, Shire Clerk.

SHIRE OF MORAWA.

Notice of Intention to Borrow.

Proposed Loan (No. 68) of \$49,200.

PURSUANT to section 610 of the Local Government Act, 1960-1964, the Morawa Shire Council hereby gives notice that it proposes to borrow money, by the sale of debentures, on the following terms and for the following purpose: \$49,200 for 15 years, at a rate of interest not exceeding 6 per cent. per annum, payable at the Bank of New South Wales, Morawa, by 30 equal half-yearly instalments of principal and interest. Purpose: Construction of amenities building on Morawa Greater Sports Ground consisting of change rooms, public toilets, etc.

Plans, specifications and estimates required by section 609 are open for inspection of ratepayers in the office of the Council during office hours for 35 days after publication of this notice.

Dated the 20th day of December, 1968.

R. J. TUBBY, President.

G. E. JONES, Shire Clerk. LOCAL GOVERNMENT ACT, 1960-1968.

Shire of Murray.

Notice of Intention to Borrow.

Proposed Loan (No. 56) of \$10,000.

PURSUANT to section 610 of the Local Government Act 1960-1968, the Murray Shire Council hereby gives notice that it proposes to borrow money, by the sale of a debenture or debentures, on the following terms and for the following purpose: \$10,000, for a period of seven years at a not of interest not exceeding 5,8125 per cent, per rate of interest not exceeding 5.8125 per cent. per annum, repayable at the Bank of New South Wales, Pinjarra, by fourteen equal half-yearly instalments of principal and interest. Purpose: Construction of bitumen roads under the Contributory Bitumen Scheme and other sealink works within the Shire of Murray.

Plans, specifications, estimates and the statement required by section 609 is available for inspection at the office of the Council during business hours, for 35 days after publication of this notice.

Dated this 7th day of January, 1969.

H. W. NANCARROW, President.

J. W. SIBBALD,

Shire Clerk.

LOCAL GOVERNMENT ACT, 1960.

Shire of Narrogin.

Notice of Intention to Borrow.

Proposed Loan No. 21.

PURSUANT to section 610 of the Local Government Act, 1960, the Narrogin Shire Council hereby gives notice that it proposes to borrow money, by sale of debentures, on the following terms and for the following purpose: Loan for \$15,000 for twenty (20) years, with an interest rate not exceeding 5.875 per cent. per annum, repayable by forty (40) equal half-yearly instalments of principal and interest. Purpose: Contribution to costs of an Olympic size swimming pool to be constructed by Olympic size swimming pool to be constructed by the Town of Narrogin.

Estimates of costs, as required by section 609, are open for inspection at the office of the Council during office hours for 35 days after publication of this notice.

J. L. ASHWORTH, J.P. President.

G. R. McKEOWN Shire Clerk.

LOCAL GOVERNMENT ACT, 1960-1967.

Shire of West Kimberley.

Notice of Intention to Borrow.

Proposed Loan (No. 24) of \$42,000.

PURSUANT to section 610 of the Local Government Act, 1960-1967, the West Kimberley Shire Council hereby gives notice that it proposes to borrow money, by sale of a debenture, on the following terms and for the following purpose: \$42,000 for 10 years (20 years notional) at a rate of interest not exceeding 6 per cent. per annum, payable at the Australia and New Zealand Bank Limited, Derby, by 19 equal half-yearly inclalments and one final instalment half-yearly instalments and one final instalment, for which another Loan of 10 years may be negotiated. Purpose: To finance completion of a Cultural Centre.

Plans, specifications and estimates as required by section 609 are available for inspection at the Office of the Council during business hours for 35 days after publication of this notice.

Dated the 6th day of January, 1969.

R. M. ROWELL, O.B.E., J.P., President.

R. G. TONKIN

Shire Clerk.

LOCAL GOVERNMENT ACT, 1960.

Shire of Wyalkatchem.

Notice of Intention to Borrow.

Proposed Loan (No. 21) of \$25,000.

PURSUANT to section 610 of the Local Government Act, 1960, the Wyalkatchem Shire Council hereby gives notice of its intention to borrow money, by the sale of a debenture or debentures, on the following terms and for the following purposes. pose: \$25,000 for a period of 15 years, at a rate of interest not exceeding 5.875 per cent. per annum, payable at the National Bank Savings Bank Limited, Wyalkatchem, by thirty (30) equal half-yearly instalments of principal and interest. Purpose: Sealing, Drainage and Kerbing of Streets in the Townsite of Wyalkatchem.

Plans, specifications and estimates of cost as required by section 609 of the Act are open for inspection at the office of the Council during usual business hours for 35 days after the publication of this notice.

Dated this 3rd day of January, 1969.

L. S. O. DAVIES, President.

R. H. SOLOSY, Shire Clerk.

TOWN OF BUNBURY.

Appointment of Traffic Inspector.

NOTICE is hereby given that Douglas Hope has been appointed as Traffic Inspector for the Town of Bunbury.

> E. S. TREZISE. Acting Town Clerk.

SHIRE OF MANJIMUP.

Building Surveyor.

THIS is to certify that William Edward Stacey is appointed as Building Surveyor for the Shire of Manjimup as from 2nd December, 1968 to 31st May, 1969.

> M. DUNN, Shire Clerk.

LOCAL GOVERNMENT ACT, 1960.

Municipal Election.

Department of Local Government, Perth, 3rd January, 1969.

IT is hereby notified, for general information, in accordance with section 129 of the Local Government Act, 1960, that the following gentlemen have been elected members of the undermentioned Municipality to fill the vacancies shown in the particulars hereunder:

Municipality; Date of Election; Member Elected: Surname; Christian Name; Ward; Occupation; How Vacancy Occurred: (a) Effluxion of Time, (b) Resignation, (c) Death; Name of Previous Member; Remarks.

Town of Geraldton; *29th November, 1968; Raynor, Charles James; West; Engineer; (b); V. S. Askew;

Town of Geraldton; *21st December,; Heath, William Arthur; East; Retired; (b); F. T. Hunt;

* Denotes extraordinary election.

R. C. PAUST, Secretary for Local Government.

LOCAL GOVERNMENT ACT, 1960.

City of Perth.

Closure of Private Street.

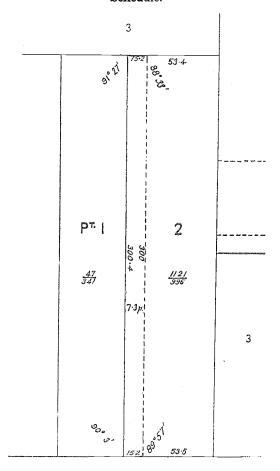
Department of Local Government, Perth, 3rd January, 1969.

L.G. 275/68A.

NOTICE is hereby given in pursuance of the provisions of section 297A of the Local Government Act, 1960, that His Excellency the Governor has approved of the closing of the private street in accordance with a resolution passed by the Perth City Council on the 28th March, 1968, "that the private street between lots 1, 2 and 3 of Perth Town Lot V112 off Delhi Street, being the land remaining in the Certificate of Title Volume 12, folio 152, be closed and the land therein amalgamated with lot 2."

R. C. PAUST, Secretary for Local Government.





DELHI STREET

LOCAL GOVERNMENT ACT, 1960-1968.

City of Perth.

Closure of Private Street.

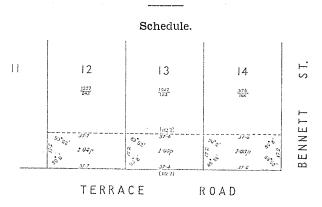
Department of Local Government, Perth, 3rd January, 1969.

L.G. 275/68C.

NOTICE is hereby given in pursuance of the provisions of section 297A of the Local Government Act, 1960-1968, that His Excellency the Governor has approved of the closing of the private street in accordance with a resolution passed by the Perth City Council on the 15th July, 1968, "that

the entrance right-of-way between the southern boundary of lots 12, 13 and 14 on Plan 2662 in Terrace Road and shown coloured green on City of Perth Plan 3644, be closed and the land divided as shown on compiled diagram."

R. C. PAUST, Secretary for Local Government.



AGRICULTURAL PRODUCTS ACT, 1926-1968.

ACTING pursuant to section 3D of the Agricultural Products Act Amendment Act, 1968, and on the recommendations of the Apple Sales Advisory Committee constituted under the Act, the sale in Western Australia of all apples and pears of the varieties, grades and sizes set out in the accompanying Schedule is prohibited as from 1st January, 1969.

A person shall not sell, except for the purpose of export from the State, any apples or pears of which the sale is pursuant to the provisions of this section prohibited, and any person who contravenes the provisions of this section commits an offence.

Penalty: One Hundred Dollars.

C. D. NALDER, Minister for Agriculture.

Schedule.

- 1. Domestic Grade: All apples and pears from 1st January to 31st December, 1969.
 - 2. Bartlett Pears:
 - (a) All Bartlett pears of less than 23 inches in diameter from 1st January to 31st January, 1969.
 - (b) All plain grade Bartlett pears of less than $2\frac{1}{2}$ inches in diameter from 1st February, 1969 until further notice.
 - (c) All extra fancy grade Bartlett pears of less than $2\frac{1}{4}$ inches in diameter from 1st February, 1969 until further notice.
 - (d) All fancy grade Bartlett pears of less than 2½ inches in diameter from 1st February, 1969 until further notice.

PLANT DISEASES ACT, 1914-1967.

Department of Agriculture, South Perth, 19th December, 1968.

Agric. 1188/67.

I, THE UNDERSIGNED MINISTER FOR AGRICULTURE, being the Minister charged with the administration of the Plant Diseases Act, 1914-1967, acting in exercise of the power in this behalf conferred upon me by section 7 (2) of the said Act, do hereby appoint Mr. George Edmund Oates an inspector under the said Act.

C. D. NALDER, Minister for Agriculture.

STATE TENDER BOARD OF WESTERN AUSTRALIA.

Tenders for Government Supplies

Date of Advertising	Schedule No.		Supplies Required							Date of Closing		
1968									 i	1969		
Dec. 13	959A, 1968		Commercial Regione Diquat Herbicide .							Jan.	16	
Dec. 13	0001 1000		Commercial Gramoxone Paragnat Herbi						أ	Jan.	16	
Dec. 13	0014 1000		Commercial Linuron							Jan.	16	
Dec. 13	0004 1000									Jan.	16	
Dec. 13	963A, 1968		Commercial Herbicide (Vorox A.A.)							Jan.	16	
Dec. 20	0004 3000		Portable Air Compressor and Drilling Uni	it						Jan.	16	
Dec. 20	988A, 1968		Tractor Mounted F.E. Loader-M.W.B.							Jan.	16	
Dec. 20	0004 1000		Flow Meters-M.W.B							Jan.	16	
Dec. 24	993A, 1968		Floor Polishes—Govt. Institutions .							Jan.	16	
Nov. 8	879A, 1968*†		Open High Sided Bogie Wagous				•			Jan.	23	
Dec. 20	982A, 1968		Diesel Locomotive Wheels							Jan.	23	
Dec. 20	986A, 1968		Tinned Fruits and Fruit Juices-Governm	nent l	Institut	ions				Jan.	23	
1969												
Jan. 3	109		Groceries—Govt. Institutions							Jan.	23	
Jan. 3	995A, 1968		Weedicide—W.A.G.R							Jan.	23	
Jan. 3	997A, 1968		Sewage Pumping Machinery-M.W.B							Jan.	23	
Jan. 3	999A, 1968		Removal of bodies to Morgnes-Northan	111			•			Jan.	23	
Jan. 3	1000A, 1968		Crushed Limestone Sub-Base Material .							Jan.	23	
Jan. 3	1001A, 1968		Four-wheel-drive Loader							Jan.	23	
Jan. 10	6A, 1969									Jan.	23	
Jan. 10	7A, 1969		Fine and Coarse Cold Asphalt—M.R.D. C	Contra	et No.	1100				Jan.	23	
Jan. 3	2A, 1968		Automatic Couplers for Iron Ore Wagons	W.	A.G.R.					Jan.	30	
1968			-									
$\begin{array}{cc} \mathrm{Dec.} & 20 \\ 1969 \end{array}$	994A, 1968		Communitor—Kwinana Waste Water Tr	reatn	ent		•…•			Jan.	30	
Jan. 3	3A, 1969	••	Furniture—1968/69 (part re-called)							Jan.	30	
Jan. 10	10Å, 1969		Manufacture and Supply of Classroom	Lond	sp e ake	rs and	Rem	ote Co	ntrol	Jan.	30	
Jan. 10	11A, 1969		6 1 6 6 60					••••		Jan.	30	
1968	111, 1000		Sopper of Country	••••	• • • • • • • • • • • • • • • • • • • •				•	0		
Dec. 13	964A, 1968		Two 144 MVA Reconnectable Step-Up To	ransfe	ormers	for Kw	zina.แล	Genera	ting			
200. 10	00111, 1000	••••				,01 4411		•		Feb.	20	
Dec. 13	969A, 1968*†		a t b t f mitab '					••••		Feb.	20	
200, 10	00011, 1000	••••	pappy Dimorano marioni.	••••	• • • • •		•	• • • • • • • • • • • • • • • • • • • •				

‡ Documents chargeable at the rate of \$4 first issue and \$2 each subsequent issue.

Addresses-Liaison Offices-

W.A. Government Tourist Bureau, No. 2 Royal Arcade, Melbourne, Cl.

C/o The Manager, W.A. Government Tourist Bureau, 22 Martin Place, Sydney.

Agent General for W.A., 115 The Strand, London, W.C. 2.

For Sale by Tender

Date Adverti		Schedule No	٠,	. For Sale						
1968	,									
Dec.	20	976A, 1968		Diesel Engine and Petrol Engine—Katanning	Jan.	16				
Dec.	20	977A, 1968		Air Compressor—Geraldton	Jan.	16				
Dec.	20	978A, 1968		Austin Champ (W.A.G. 4381)—Derby	Jan.	16				
Dec.	20	979A, 1968		Landrover (W.A.G. 9284)—Wyndham	Jan.	16				
Dec.	20	981A, 1968		Omnibuses (3 only) ex W.A.G.R	Jan.	16				
Dec.	20	984A, 1968		1961 Holden Utility (W.A.G. 6364)—Maujimup	Jan.	16				
Dec.	20	990A, 1968		Aveling Austin Grader (MRD 575) and Spare Parts—Derby	Jan.	16				
Dec.	20	991A, 1968		1964 Holden Standard Utility (WAG 9079)—Marble Bar	Jan.	16				
Dec.	20	992A, 1968		Landrover 109 in. Wheelbase Utility (WAG 9609)—Port Hedland	Jan.	16				
Dec.	20	980A, 1968		1962 Commer Prime Mover Cab and Chassis (W.A.G. 6872)—Re-called	Jan.	23				
1969)	,		· ·						
Jan.	3	998A, 1968		Single Berth Caravan (PW 13)	Jan.	23				
Jan.	3	1002Å, 1968		McCulloch Chain Saws (2 only)—Margaret River	Jan.	23				
Jan.	3	1003A, 1968	•	1949 International Grader (WAG 1902)	Jan.	23				
Jan.	3	1004A, 1968		Finsbury 2 in. Pumping Plant (PW 226)—Port Hedland	Jan.	23				
Jan.	3	1A, 1969		Scrap Brass ex Metropolitan Water Board	Jan.	23				
Jan.	10	8A, 1969		109 in. Landrover (WAG 6803)	Jan.	23				
Jan.	3	996A, 1968		Motor vehicles (19 only) ex M.R.D.	Jan.	30				
Jan.	10	5A, 1969		Keogh Road Broom (MRD 426)—Derby	Jan.	30				
Jan.	10	9A, 1969		Hydrovane Air Compressor at Geraldton	Jan.	30				
Jan.	10	4A, 1969		Aveling Austin Grader (MRD 554)	Feb.	6				

Tenders addressed to the Chairman, State Tender Board, 74 Murray Street, Perth, will be received for the abovementioned

supplies until 10 a.m. on the dates of closing.

Tenders must be properly endorsed on envelopes otherwise they are liable to rejection.

Tender forms and full particulars may be obtained on application at the Tender Board Office, 74 Murray Street, Perth.

No Tender necessarily accepted.

A. H. TELFER, Chairman, Tender Board.

Documents available from Agent General for W.A., 115 The Strand, London, W.C. 2. Documents available for inspection only at W.A. Government Tourist Bureau Offices, Melbourne and Sydney.

" EFFICIENT " SCHOOLS, 1969

W.A. Education Department, 8th January, 1969.

IN accordance with the provisions of section 32B of the Education Act, 1928–1966, the following schools are certified to be "efficient" for the said Act for the current year:—

- P indicates that the school provides tuition at the primary school level.
- J indicates that the school provides tuition beyond primary school level, but not beyond third year high school level.
- L indicates that the school provides tuition beyond third year high school level.

	tion vel	Postal District/ Locality	Name of School	Tuition Level	Postal District/ Locality	Name of School
D 7		A II	G		G 11	
P J P		Albany	Christian Brothers' College	$egin{array}{cccc} egin{array}{cccc} egin{array}{ccccc} egin{array}{cccc} egin{array}{ccccc} egin{array}{ccccc} egin{array}{ccccc} egin{array}{cccc} egin{array}{ccccc} egin{array}{ccccc} egin{array}{ccccc} egin{array}{ccccc} egin{array}{ccccc} egin{array}{ccccc} egin{array}{ccccc} egin{array}{ccccc} egin{array}{cccc} egin{array}{cccc}$	Geraldton	St Patrick's College
р		Albany	St Joseph's Primary School		Geraldton	Stella Maris College
D.		Albany	The School With the Bible	P	Glendalough	St Bernadette's School
P P P		Ardross	St Benedict's School	P P	Goomalling	Sacred Heart School
T.		Armadale	John Calvin School	r	Gooseberry Hill	Mary's Mount Boys' College
·P		Armadale	St Francis Xavier's School	P	Gosnells	St Munchin's School
· P		Attadale	St Joseph Pignatelli Primary	$_{ m P}$ J L	Guildford	Guildford Grammar School
т.	. т	444 3 3	School	P	Guildford	Guildford Grammar Prepara-
D j	$^{\rm L}$	Attadale	Santa Maria College		G :110 1	tory School
P P		Attadale	Santa Maria Primary School	L	Guildford	St Charles' Seminary
D.		Balcatta	St Laurence's School	$egin{array}{cccc} egin{array}{cccc} egin{array}{ccccc} egin{array}{cccc} egin{array}{ccccc} egin{array}{ccccc} egin{array}{ccccc} egin{array}{cccc} egin{array}{ccccc} egin{array}{ccccc} egin{array}{ccccc} egin{array}{ccccc} egin{array}{ccccc} egin{array}{ccccc} egin{array}{ccccc} egin{array}{ccccc} egin{array}{cccc} egin{array}{cccccccc} egin{array}{ccccc} egin{array}{ccccc} egin{array}{ccccc} egin{array}{ccccc} egin{array}{ccccc} egin{array}{cccc} egin{array}{ccccc} egin{array}{ccccc} egin{array}{cccc} egin{array}{ccccc} egin{array}{ccccc} egin{array}{ccccc} egin{array}{ccccccc} egin{array}{ccccc} egin{array}{ccccc} egin{array}{cccc} egin{array}{cccc}$	Harvey	St Anne's School
P P		Balga Bassendean	St Gerard's School	PJL	Highgate	Christian Brothers' High
P		- ·	St Michael's School	JЬ	Wigh goto	School Sacred Heart High School
$\hat{\mathbf{P}}$		Bayswater Beachlands	St Columba's School	Р	Highgate	Sacred Heart Primary School
1		(Geraldton)	St Joseph's School	JL	TT'I	De Vialar College
P		Beaconsfield	Christ the King School	Р	TT:14	Our Lady of Mount Carmel
$\hat{\mathbf{P}}$		Beagle Bay Mis-	Sacred Heart School	1	Hilton	School School
-		sion	Sacred Heart School	PJ	Hilton	St Brendan's College
РЈ	-	Bedford	Christian Brothers' High	P	7 7 7	St Peter's Primary School
. 0		Dealora	School	J	Inglewood	St Thomas Aquinas School
P		Bentley	Santa Clara School	Р	Innaloo	St Dominic's School
${ m \hat{P}}$		Bickley	Seventh Day Adventist School	P	Joondanna	St Denis' School
~ J	-	Bindoon	Keaney College	рJ	Kalgoorlie	St Mary's School
Р		Bluff Point (Ger-	St Laurence's School	РЈ РЈ	Kalgoorlie	St Michael's School
-		aldton)	St Lattrence's School	ΡĴΙ	Kalgoorlie	St Patrick's Christian Brothers'
PJ		Boulder	St Joseph's School	x 0 11	Tangoorne	College
P		Boyup Brook	Presentation Convent School	РJ	Karalundi	Seventh Day Adventist Native
PJ		Bridgetown	St Brigid's School	. 0	Transmitted	Mission School
P		Broome	St Mary's School	P	Karrinyup	Our Lady of Good Counsel
P		Bruce Rock	St Mary's Presentation School	~	initial in the second	School
P		Brunswick June-	St Michael's Presentation	P J L	Katanning	Kobeelya Church of England
		tion	School	- 5		Girls' School
РJ		Bunbury	St Francis Xavier's Marist	P	Katanning	St Patrick's School
			Brothers' College	P P J P P	Kellerberrin	St Joseph's School
РJ	\mathbf{L}	Bunbury	St Joseph's High School	P	Kensington	Holy Cross School
P		Bunbury, South	St Mary's School	P	Kojonup	St Bernard's School
P J		Busselton	St Joseph's School	$\tilde{\mathbf{P}}$	Kununurra	St Joseph's School
$_{\rm P}$ J		Busselton	Seventh Day Adventist School	$egin{array}{cccc} \mathrm{P} & \mathrm{J} & \mathrm{L} \\ \mathrm{P} & \mathrm{J} & \mathrm{L} \end{array}$	Leederville	Christian Brothers' College
P		Carey Park	St Thomas' School	P J	Leederville	St Clare's School
		(Bunbury)		P J L	Leederville	St Mary's Girls' College
P		Carilla	Mater Gratiae School	$_{ m P}$ J	Lesmurdie	Mazenod College
P		Carlisle	Holy Name School	P J L	Lesmurdie	St Brigid's College
J	\mathbf{L}	Carmel	West Australian Missionary	PJ	Manjimup	St Joseph's School
			College	P	Manjimup	Seventh Day Adventist School
$_{\mathrm{P}}$ J		Carnarvon	St Mary's School	P J L	Manning	Aquinas College
_ J	\mathbf{L}	Churchlands	Marist Brothers' College	P	Margaret River	St Joseph's School
Ē.	_	City Beach	School of the Holy Spirit	$_{ m J}$ L	Marmion	Sacred Heart Girls' College
$\bar{\mathbf{b}}$ $\bar{\mathbf{l}}$		Claremont	Christ Church Grammar School	P	Maylands	St Mary's School
ΡJ		Claremont	Methodist Ladies' College	P	Medina	St Vincent's School
P J	\mathbf{L}	Claremont	St Louis School	P	Meekatharra	Holy Rosary Dominican School
P T		Claremont	St Thomas' School	$\mathbf{P} \cdot \mathbf{J}$	Merredin	St Joseph's School
P P J P J P J		Clontarf	Clontarf Boys' Town	$egin{array}{ccc} P & J \\ P & J \end{array}$	Midland	De La Salle College
r D -		Cloverdale	Notre Dame School	РJ	Midland	St Brigid's School
PJ		Collie	St Brigid's School	P	Mingenew	St Joseph's Dominican School
РJ		Collie	St Edmund's Christian	P P	Moora	St Joseph's School
ъ		α.	Brothers' College	P	Morawa	Marian School
P		Como	Holy Family School	P	Morley	Infant Jesus School
$_{ m P}^{ m P}$ J	${f L}$	Como	St Pius X School	$egin{array}{cccc} egin{array}{cccc} egin{array}{ccccc} egin{array}{cccc} egin{array}{cccc} egin{array}{cccc} egin{array}{cccc} egin{array}{cccc} egin{array}{cccc} egin{array}{cccc} egin{array}{cccc} egin{array}{ccccc} egin{array}{ccccc} egin{array}{ccccc} egin{array}{cccc} egin{array}{ccccc} egin{array}{ccccc} egin{array}{ccccc} egin{array}{ccccc} egin{array}{ccccc} egin{array}{ccccc} egin{array}{ccccc} egin{array}{cccc} egin{array}{ccccc} egin{array}{cccc} egin{array}{cccccccc} egin{array}{ccccc} egin{array}{ccccc} egin{array}{cccccccc} egin{array}{ccccc} egin{array}{cccc} egin{array}{ccccc} egin{array}{ccccc} egin{array}{ccccc} egin{array}{cccccccc} egin{array}{ccccc} egin{array}{ccccc} egin{array}{cccc} egin{array}{ccccc} egin{array}{ccccccc} egin{array}{ccccc} egin{array}{ccccc} egin{array}{ccccc} egin{array}{cccccc} egin{array}{cccc} egin{array}{ccccc} egin{array}{cccc} egin{array}{ccccc} egin{array}{ccccc} egin{array}{ccccc} egin{array}{ccccccc} egin{array}{ccccc} egin{array}{ccccc} egin{array}{ccccc$	Mosman Park	Iona Presentation College
D O	П	Coolgardie	St Anthony's School	P J L	Mosman Park	St Hilda's Church of England
D T		Corrigin Dardanup	Presentation Convent School	75	36 . 75 3	Girls' School
D			Our Lady of Lourdes School Helena School	P	Mount Barker	Sacred Heart School
Ď		Darlington Derby		РЈ L Р	Mount Lawley	Perth College
Ď		1	Holy Rosary School	P	Mount Lawley	Sacred Heart Preparatory
P P P P P J P J	L	Dianella Dongara	Our Lady's Assumption School Dominican Ladies' College	TD.	Mount Magnet	School St Brigid's Presentation School
ΡĴ		Donnybrook	St Philomena's School	$_{ m P}^{ m P}$	3.5 11	
P		Doubleview	Holy Rosary School	Ευ	Mullewa	Our Lady of Mount Carmel Presentation School
J	$_{ m L}$	Doubleview	Siena Dominican Girls' High	P	Mundaring	Sacred Heart School
U	-1	~OUNIONION	School School	P P	3.5	Corpus Christi School
J	\mathbf{L}	Floreat Park	Brigidine College	p	1 37	St Matthew's School
РĴ	L	Fremantle	Christian Brothers' College	$_{ m P}^{ m P}$ J	37 11 7	Loreto Convent
i j	Ĺ	Fremantle	Our Lady of the Missions High	Р		St Theresa's School
v		~ 1 VALLWII UIV ,	School School	JL	Nedlands New Norcia	St Heresa's School St Benedict's College
		Fremantle	St Patrick's Parish School	JL	New Norcia	St Gertrude's College
P .1			A GOLLOL & A GELDE DOLLOUI	9 11	-1011 L101010	~ COLUMNO OUTUNE
P J P	ĺ	Fremantle, East	Mary Immaculate School	P	New Norcia	St Joseph's Orphanage

	Tuition Level		Postal District/ Locality	Name of School				
)			Nollaniara	Our Lady of Lourdes School				
•	J		Norseman	Sacred Heart School				
•			Northam	St Joseph's School				
•	J		Northam	St Paul's Marist Brothers				
)	J		Northampton	College St Mary's School				
)	J		Northampton North Beach	Our Lady of Grace School				
>			Palm Beach	Sacred Heart School				
?	-		Palmyra	Our Lady of Fatima School				
))	$_{ m J}$	L	Peinberton	St Joseph's School				
-	J	.1.1	Peppermint Grove	Loreto Convent				
P	J	\mathbf{L}	Peppermint Grove	Presbyterian Ladies' College				
Р			Perenjori	St Joseph's School				
Р	\mathbf{J}	\mathbf{L}	Perth	Mercedes Catholic School fo				
Р			D41 174	Girls				
e P	J	\mathbf{L}	Perth, East Perth, East	St Francis Xavier's School Trinity College				
è	J	Ĺ	Perth, South	Peurhos Methodist Ladies' Co.				
				lege				
Ρ.	Ĩ	-	Perth, South	St Columba's School				
P P	$_{ m J}$	L	Perth, South	Wesley College				
P P	J		Pertli, West Perth, West	St Brigid's College St Brigid's Primary School				
Б	Ĵ	\mathbf{L}	Pertli, West	St Mary's Church of Englan				
			,	Girls' School				
P			Perth, West	Speech and Hearing Centre for				
P			Pinjarra	Children, W.A., Inc. St Joseph's School				
P			Pinjarra Port Hedland	St Cecilia's School				
P			Quairading	St Francis Xavier's School				
P	_		Queen's Park	St Joseph's School				
P	J		Queen's Park Redeliffe	St Norbert College St Maria Goretti School				
P			Redcliffe	Queen of Apostles School				
P	J		Rivervale	St Augustine's School				
P			Scarborough	St John's School				
P			Shenton Park	St Aloysius' School				
P P			Southern Cross Spearwood	St Joseph's School St Jerome's School				
	J	\mathbf{L}	Spencer Park (Albany)	Ave Maria College				
	\mathbf{J}		Stoneville	Hillston Anglican Farm School				
P	J	${f L}$	Swanbourne	Scotch College				
	\mathbf{J}		Tardun	St Mary's Christian Brother				
P			Thornlie	Agricultural School Sacred Heart School				
$\tilde{\mathbf{P}}$			Three Springs	St Paul's School				
P	J		Toodyay	St Aloysius' School				
P	Ţ		Trayning	St Joseph's School				
P P	$_{ m J}$	\mathbf{L}	Tuart Hill	St Kieran's School Servite College				
1	Ĵ	Ĺ	Victoria Park	St Joachim's High School				
P	•		Victoria Park	St Joachim's Preparatory				
_				School				
P	J		Victoria Park	Seventh Day Adventist Centra				
P			Victoria Park,	School Our Lady Help of Christian				
P	J		East Victoria Park,	School St Francis Xavier's Christia				
_	,		East	Brothers' College				
P	\mathbf{J}		Wagin	St Joseph's School				
P			Wandering	St Francis Xavier's Conver				
P			Wannered	Junior Primary School				
P			Wanneroo Wanneroo	Montessori School St Anthony's School				
P	J		Waroona	St Joseph's School				
P			Wembley	Marist College Junior Scho				
P			Wembley	Our Lady of Victories Brigio				
P			Wembley	ine School St Joseph's Brigidine School				
P			Wembley	St Maria Goretti Primary				
т.		т	377	School				
P P	J	\mathbf{L}	Wembley Downs	Hale School				
Р			Wilson	Castledare Boys' Home Rehoboth Christian School				
P			Wiluna	Seventh Day Adventist Nativ				
				Mission School				
Ρ			Wyalkatchem	Our Lady Help of Christian Presentation School				
P			Wyndham	St Joseph's School				
			Yokine	G. Korsunski-Carmel School				
P P	J		York	St Patrick's School				

COUNTRY HIGH SCHOOL HOSTELS AUTHORITY ACT, 1960-1967.

Office of the Minister for Education, 7th January, 1969.

PURSUANT to subsection (5) of section 5 of the Country High School Hostels Authority Act, 1960-1967, I, the Minister for Education, declare that the office of member of the Country High School Hostels Authority held by John Ronaldson Ewing is vacant by virtue of the operation of paragraph (e) of subsection (5) of section 5 of that Act.

E. H. M. LEWIS, Minister for Education.

APPOINTMENTS.

(Under section 6 of the Registration of Births, Deaths and Marriages Act, 1961-1965.)

> Registrar General's Office, Perth, 8th January, 1969.

THE following appointments have been approved:—

R.G. No. 82/61.—Constable Charles Henry Tucker has been appointed as Assistant District Registrar of Births and Deaths for the Merredin Registry District, to maintain an office at Kellerberrin during the absence on leave of Sergeant G. H. Briggs. This appointment dates from 12th December, 1968.

R.G. No. 88/61.—Mr. William Phillips has been appointed as Assistant District Registrar of Births and Deaths for the Port Hedland Registry District, to maintain an office at Marble Bar during the absence on leave of Mr. N. A. C. Browne. This appointment dates from 16th December, 1968.

R.G. No. 53/61.—Mr. Roderick Rosslyn Ambrose has been appointed as District Registrar of Births, Deaths and Marriages for the York Registry District, to maintain an office at York, vice Mr. R. J. Gething. This appointment dates from 12th December, 1968.

R.G. No. 49/61.—Sergeant Basil Moralee has been appointed as Deputy District Registrar of Births, Deaths and Marriages for the Murray Registry District, to maintain an office at Pinjarra, vice Sergeant Edward Herbert Barthelmeh. This appointment dates from 16th December, 1968.

R.G. No. 64/61.—Mr. Leslie Pavlinovich has been appointed as Assistant District Registrar of Births and Deaths for the East Coolgardie Registry District, to maintain an office at Coolgardie during the absence on leave of Mr. A. Mistilis. This appointment dates from 23rd December, 1968.

C. A. OCKERBY, Registrar General.

BUILDING SOCIETIES ACT, 1920.

NOTICE is hereby given that a Building Society called The South West Co-operative No. 7 Building Society is duly registered under the provisions of the above Act.

Dated the 6th day of January, 1969.

B. S. BROTHERSON, Registrar of Building Societies.

THE WESTERN AUSTRALIAN INDUSTRIAL COMMISSION.

IN the matter of the Industrial Arbitration Act, 1912-1968, and in the matter of an application by the West Australian Motor Body and Vehicle Builders and Repairers Industrial Union of Employers, for cancellation of its registration.

HAVING read the application herein and having satisfied myself that the cancellation of the abovenamed Union is desired by a majority of its members and that the requirements of the abovementioned Act and the regulations made thereunder have been complied with, and acting in pursuance of the powers conferred on me under section 29

(1) of the said Act, I hereby cancel the registration of the West Australian Motor Body and Vehicle Builders and Repairers Industrial Union of Employers, as from the date hereof.

Dated at Perth this 10th day of January, 1969.

R. R. ELLIS, Assistant Industrial Registrar.

COMPANIES ACT, 1961-1966.

Inter Ocean Corporation Pty. Ltd. (In Liquidation). Notice of Final Meeting.

NOTICE is hereby given that the Final Meeting of members of the above company will be held at the offices of Crowther, Bird & Spilsbury, 18 St. George's Terrace, Perth, on the 7th February, 1969, at 9 a.m. for the purpose of laying before the meeting the account showing how the winding-up has been conducted and the property of the company has been disposed of and giving any explanation thereof.

Dated the 31st day of December, 1968.

A. R. WRIGHT, Liquidator.

COMPANIES ACT, 1961.

(Sections 21 (2); 26 (1), (2) and 146 (1); 28 (9); 146 (1); 254 (2).

Notice of Resolution.

Suburban Hardware Supplies Pty. Ltd.

To the Registrar of Companies.

AT a general meeting of the members of Suburban Hardware Supplies Pty. Ltd., duly convened and held at 99 Norma Road, Myaree, on the 7th day of January, 1969, the special resolutions set out below were duly passed:-

Resolved: "That the Company be wound up as a Shareholders' Voluntary Liquidation." Carried unanimously.

Resolved: "That Christopher Alphonsus Parkinson, of 146 Scarborough Beach Road, Mount Hawthorn, be appointed Liquidator at a fee to be fixed by a Committee of Inspection." Carried unanimously.

Resolved: "That a Committee of Inspection comprising Reginald Holmes, R. D. A. Irvine and F. S. Kirkby be appointed to assist the Liquidator." Carried unanimously.

Dated this 7th day of January, 1969.

R. D. A. IRVINE Secretary.

DISSOLUTION OF PARTNERSHIP.

NOTICE is hereby given that the partnership heretofore subsisting between Peter Vernon Merewether, of Bridgetown, in the State of Western Australia, Veterinary Surgeon, and Graham Chalmers Calley, of Boyup Brook, in the said State, Veterinary Surgeon, carrying on business as Veterinary Surgeons at Bridgetown and Boyup Brook under the style or firm of Merewether & Calley has been dissolved by mutual wether & Calley has been dissolved by mutual consent, as from the 30th day of October, 1968. Each party will practise on his own account. Graham Chalmers Calley will practise in Boyup Brook; Peter Vernon Merewether will practise in Bridgetown.

Dated the 30th day of October, 1968.

(Sgd.) PETER VERNON MEREWETHER.

(Sgd.) GRAHAM CHALMERS CALLEY.

SLEE, ANDERSON & PIDGEON, Solicitors. 12 Stephen Street, Bunbury.

UNCLAIMED MONEYS ACT, 1912.

Gold Mines of Kalgoorlie (Aust.) Limited.

Register of Unclaimed Money over Ten Dollars Held by Gold Mines of Kalgoorlie (Aust.) Limited.

Name and Last Known Address of Owner on Books; Total Amount Due to Owner; Descrip-tion of Unclaimed Money; Date of Last Claim.

Claim.

Norman Cooper, 21 Barton Street, Kalgoorlie; \$24.67; wages; 2/1/62.

Keith Meredith, 13 Austral Road, Kalgoorlie; \$14.38; wages; 31/7/62.

Domenico Vodola, 60 Piesse Street, Boulder; \$23.79; wages; 30/11/62.

Stewart Morrison, 9 Wilson Street, Kalgoorlie; \$24.28; wages; 18/12/62.

UNCLAIMED MONEYS ACT, 1912.

Ravensthorpe Copper Mines, No Liability.

Register of Unclaimed Moneys Held by Ravens-thorpe Copper Mines, N.L., as at 31st December, 1968.

Name and last address of owner on books; Total amount due to owner; Description of unclaimed moneys; Date of last claim.

Bowe; Ravensthorpe, W.A.; \$15.02; wages; 10/1/62.

Winn; Ravensthorpe, W.A.; \$24.29; wages: 24/1/62.

Mol; Ravensthorpe, W.A.; \$11.88; 7/2/62.

D. Whitehead; Ravensthorpe, W.A.; \$26.19; wages; 18/5/62.

UNCLAIMED MONEYS ACT, 1912.

T. M. Burke Pty. Ltd.

Rgister of Unclaimed Money Held by T. M. Burke Pty. Ltd.

Name and Last Known Address of Owner on Books; Total Amount Due to Owner; Description of Unclaimed Money; Date of Last Claim.

Thomas McLaughlin, Karonie, W.A.; \$56.50; Proceeds sale of land; 9/6/60.

CENTRAL NORSEMAN GOLD CORPORATION NO LIABILITY.

Register of Unclaimed Money Held by the Central Norseman Gold Corporation No Liability as at 31/12/68.

Name and Last Known Address of Owner on Books; Total Amount Due to Owner; Description of Unclaimed Money; Date of Last Claim.

Anderberg, P., 15 Fuller Street, Norseman, W.A.; \$34.84; wages; 22/1/62.
Greedy, L. A., Prinsep Street, Norseman, W.A.; \$37.75; wages; 15/3/62.

NOTICE TO CREDITORS AND CLAIMANTS.

THE WEST AUSTRALIAN TRUSTEE EXECUTOR AND AGENCY COMPANY LIMITED, of 135 St. George's Terrace, Perth, requires creditors and other persons having claims (to which section 63 of the Trustees Act, 1962, relates) in respect of the estates of the undermentioned deceased persons, to send particulars of their claims to it by 10/2/69, after which date the company may convey or distribute the assets, having regard only to the claims of which it then has notice.

Baxter, Clarence William, late of 62 Roseb Avenue, South Perth, clerk, died 28/7/68. Roseberry

Cardwell, Ernest, late of 38 Leslie Street, Mandurah, retired farmer, died 11/8/68.

Hainsworth, Frederick William, late of 12 Bishopsgate Street, Victoria Park, retired ticket writer, died 4/7/68.

Hill, Henry Leonard, late of 15 Talbot Place, Swan Cottage Homes, Bentley, retired commercial traveller, died 8/8/68.

Loughton, William Muriel, late of 202 Great Eastern Highway, Midland Junction retired engine driver, died 28/9/68.

Penniment, Marion Rose, late of 4 Sussex Street, East Victoria Park, home duties, died 17/9/68.

Piggott, Aileen Edna, formerly of 48 South West Highway, Armadale, late of Seabourne Hospi-tal, 12 Kings Park Road, West Perth, married woman, died 2/11/68.

Wilson, Ann, late of 25 Rosebery Street, Jolimont, widow, died 12/8/68.

Dated at Perth this 8th day of January, 1969.

C. E. PLINT. Manager.

TRUSTEES ACT, 1962.

Notice to Creditors and Claimants.

CREDITORS and other persons having claims (to which section 63 of the Trustees Act, 1962 relates) in respect of the estates of the undermentioned deceased persons are required by the Perpetual Executors, Trustees and Agency Company (W.A.) Limited. of 89 St. George's Terrace, Perth, to send particulars of their claims to the company by the undermentioned date, after which date the said company may convey or distribute the assets, having regard only to the claims of which the company then has notice.

McConnell, Quentin Edward, late of 25 Clive Road, Mt. Lawley, retired tea planter. Died 31/7/1968. Last day for claims 14/2/1969.

Shute, Alfred Douglas, late of 393 Bagot Road, Subiaco, piano repairer. Died 8/10/1968. Last day for claims 14/2/1969.

Puttner, Heinz Manfred, late of 9 Stoner Street. Innaloo, ceiling contractor. Died 30/10/1968. Last day for claims 14/2/1969.

Dated at Perth this 7th day of January, 1969.

The Perpetual Executors Trustees and Agency Company (W.A.) Limited.

> M. N. ANDREW Secretary.

TRUSTEES ACT, 1962.

Notice to Creditors and Claimants.

CREDITORS and other persons having claims (to which section 63 of the Trustees Act relates) in respect of the estates of the undermentioned deceased persons are required to send particulars of their claims to me on or before the respective dates shown hereunder, after which dates I may convey or distribute the assets, having regard only to the claims of which I then have notice.

Dated at Perth this 3rd day of January, 1968.

A. E. MARSHALL, Public Trustee, 555 Hay Street, Perth.

Name; Address; Occupation; Date of Death.

Last date for claims 10/2/69.

Frederick John; 11 Sherwood Street, Banıkin. Maylands; Retired Baker; 13/8/68.

Turner, Ernest Albert; 5 Essex Street, Fremantle; Waterside Worker; 18/7/68.

Last date for claims 24/2/69.

Jennings, Maud Marion; 10 Rosslyn Street, West Leederville; Widow; 10/11/68. Hatherley, Albert George; 17 Claremont Crescent,

Claremont; Retired Carpenter; 5/8/68.

TRUSTEES ACT, 1962.

Notice to Creditors and Claimants.

CREDITORS and other persons having claims (to which section 63 of the Trustees Act relates) in respect of the estates of the undermentioned deceased persons, are required to send particulars of their claims to me on or before the respective dates shown hereunder, after which dates I may convey or distribute the assets, having regard only to the claims of which I then have notice.

Dated at Perth this 30th day of December, 1968.

A. E. MARSHALL, Public Trustee 555 Hay Street, Perth.

Name; Address; Occupation; Date of Death.

Last date for claims 3/2/69.

Milbourne, William Arthur Seymour; 30 Cuthbert Street, Shenton Park; Retired W.A.G.R. Employee; 24/9/68.

Last date for claims 10/2/69.

Whyte, Robert; No. 7 Pumping Station, Yellowdine; Welder; 15/9/68.

Last date for claims 17/2/69.

coni, Luigi; 73 Johnston Street, Pensioner; 13/9/68. Collie: Rusconi,

Last date for claims 10/2/69.

Corke, Graham Rouvray; Waroona; Retired State Public Servant; 17/9/68. Farley, John Henry; 1 Verdi Street, Albany; Grocer; 3/10/68.

Last date for claims 17/2/69.

Lewis, George Edward; 10 Kitchener Road, Melville; Fitter; 24/11/68.

Rowe, Ethel May: 22 Monash Avenue, Hollywood; Widow; 14/12/68.

Powell, Edith Patience; 3 French Road, Palmyra; Widow; 16/10/68.

Marks, Albert Joseph; 22 Marita Road. Claremont;

Retired Sales Manager; 14/12/68. Harman, James Francis; 93 York Street, Inglewood; W.A.G.R. Employee; 4/11/68.

CONTENTS

CONTENTS.
Page
Agriculture, Department of 80
Appointments 56-7, 60-2, 79, 83
Building Societies Act 83
Bush Fires Act 67-8
Child Welfare
Commissioners for Declarations
Companies Act
Country Areas Water Supply Act
Country High School Hostels Authority Act 83
Country Towns Sewerage Act 72
Crown Law Department
Deceased Persons' Estates
Education Department 82-3
Erratum 61
Forestry
Fremantle Port Authority 62
Health Department 62
Industrial Commission 83
Land Act
Land Agents Act
Land Drainage 74
Lands Department 61, 63-5
Licensed Surveyors Act
Licensing 62
Local Government Department
Main Roads 73
Marine Collectors Licenses 62
Metropolitan Region Planning
Metropolitan Water Supply, etc
Municipalities
Native Welfare
Notices of Intention to Resume Land
Orders in Council
Partnerships Dissolved
Premier's Department 57
Proclamations
Public Service Commissioner
Public Trustee
Registrar General 83
Reserves 56, 63
Revocation of Orders in Council 64-5
Tender Board
Tenders Accepted
Tenders Invited
Town Planning
Transfer of Land Act
Treasury 61
Trustees Act 84-5
Unclaimed Money