

# Government Gazette

# WESTERN AUSTRALIA

(Published by Authority at 3.30 p.m.)

(REGISTERED AT THE GENERAL POST OFFICE, PERTH, FOR TRANSMISSION BY POST AS A NEWSPAPER)

No. 221

PERTH: FRIDAY, 28th FEBRUARY

T 1969

### COMMISSION.

ELIZABETH THE SECOND, by the Grace of God, of the United Kingdom, Australia and Her other Realms and Territories Queen, Head of the Commonwealth, Defender of the Faith.

Our Trusty and Well-beloved FRANCIS THEODORE PAGE BURT, Esquire, Q.C.

WHEREAS, the Governor of our State of Western Australia by and with the advice of the Executive Council of Our said State has seen fit to direct that you, FRANCIS THEODORE PAGE BURT, Esquire, Q.C., a practitioner as defined by the Legal Practitioners Act, 1893-1967, of not less than eight years' experience and practice be in pursuance. Legal Practitioners Act, 1893-1967, of not less than eight years' standing and practice, be, in pursuance of section 7 of the Supreme Court Act, 1935-1964, and subject to the provisions of that Act, appointed a Judge of Our Supreme Court of Western Australia, as from and including the date of these presents: Now, know ye that, reposing full trust and confidence in your loyalty, learning, integrity, and ability, We do by this Our Commission in pursuance and in exercise of all the powers and authorities enabling Us in that behalf, appoint you the said Francis Theodore Page Burt, Esquire, Q.C., as from and including the date of this Our Commission, to be a Judge of Our Supreme Court Commission, to be a Judge of Our Supreme Court of Western Australia: To have, hold exercise, and enjoy the said office of Judge of Our Supreme Court of Western Australia under and subject to the provisions of the Supreme Court Act, 1935–1964, the Judges' Retirement Act, 1937–1950, and the Judges' Salaries and Pensions Act, 1950–1966, during good behaviour, with all the rights powers during good behaviour, with all the rights, powers, privileges, advantages and jurisdiction thereunto belonging or appertaining: Provided that these presents are and shall be upon this condition—that you shall actually reside within Our State of Western Australia, and shall exercise the said office in your own person except in case of sickness or other incapacity.

In witness whereof We have caused the Great Seal of Our said State to be affixed to this Commission by Our Trusty and Well-beloved Sir Douglas Anthony Kendrew, Knight Commander of the Most Distin-quished Order of Saint Michael and Saint George Companion of the Most History George, Companion of the Most Honour-able Order of the Bath, Commander of

the Most Excellent Order of the British Empire, Companion of the Distinguished Service Order, Governor in and over the State of Western Australia and its Dependencies in the Commonwealth of Australia, this 19th day of February, in the year of Our Lord One thousand nine hundred and sixty-nine.

> DOUGLAS KENDREW, Governor.

[L.S.]

## Health Act, 1911-1968. PROCLAMATION

WESTERN AUSTRALIA, By His Excellency Major-General Sir Douglas
TO WIT,
DOUGLAS KENDREW,
Governor.
[L.S.] Most Distinguished Order of Saint Michael and
Saint George, Companion of the Most Honourable Order of the Bath, Commander of the
Most Excellent Order of the British Empire,
Companion of the Distinguished Service Order,
Governor in and over the State of Western
Australia and its Dependencies in the Commonwealth of Australia.

WHEREAS it is enacted by section 186 of the Health Act, 1911-1968, that in Division 2 of Part VII of the Act the term "offensive trade" means and includes any of the trades specified in the Second Schedule to the Act, and any other trade declared to be offensive by Proclamation: Now therefore, I, the Governor, acting with the advice and consent of the Evacutive Council do by this and consent of the Executive Council, do by this Proclamation, declare to be an offensive trade, under and for the purposes of Division 2 of Part VII of the Act any of the trades, businesses or occupations usually carried on, in or connected with premises used for or in connection with poultry farming employing the caged system of poultry housing wherein a series of nesting boxes, cages or similar devices are used to confine laying hens for intensive laying or the rearing and fattening of poultry.

Given under my hand and the Public Seal of the said State, at Perth, this 19th day of February, 1969.

By His Excellency's Command, ROSS HUTCHINSON.

Acting Minister for Public Health.

GOD SAVE THE QUEEN !!!

## Land Act, 1933-1968.

### PROCLAMATION

## (Resumption)

WESTERN AUSTRALIA, By His Excellency Major-General Sir Douglas
TO WIT,
DOUGLAS KENDREW,
Governor.
[L.S.] Most Distinguished Order of Saint Michael and
Saint George, Companion of the Most Honourable Order of the Bath, Commander of the
Most Excellent Order of the British Empire,
Companion of the Distinguished Service Order,
Governor in and over the State of Western
Australia and Its Dependencies in the Commonwealth of Australia.

Corres. 3585/57.

WHEREAS by section 109 of the Land Act, 1933-1968, the Governor may resume, for any purpose as in the public interest he may think fit, any portion of land held as a Pastoral Lease; and whereas it is deemed expedient that the portion of Pastoral Lease 3114/905 described in the schedule hereto should be resumed for the purpose of "Harbour Purposes": Now, therefore, I, the Governor with the advice and consent of the Executive Council do by this my Proclamation resume portion of Pastoral Lease 3114/905 for the purpose afore-

## Schedule.

All that portion of land bounded by lines starting from a point on the southwestern boundary of Onslow Townsite situate 8 chains and 50 links southeasterly from the westernmost northwestern corner of Pastoral Lease 3114/905 and extending south, 11 chains; thence east, 60 chains and 60 links; thence north, about 43 chains to the northern boundary of Pastoral Lease 3114/905 aforesaid and thence generally westerly, generally southerly and northwesterly along boundaries of that lease to the starting point. Area to be resumed, about 250 acres. (Public Plan 95/300.)

Given under my hand and the Public Seal of the said State at Perth, this 19th day of February, 1969.

By His Excellency's Command,

STEWART BOVELL, Minister for Lands.

GOD SAVE THE QUEEN !!!

Transfer of Land Act, 1893-1959.

# PROCLAMATION

WESTERN AUSTRALIA, BY His Excellency Major-General Sir Douglas TO WIT, DOUGLAS KENDREW, Governor.

[L.S.] Most Distinguished Order of Saint Michael and Saint George, Companion of the Most Honourable Order of the Bath, Commander of the Most Excellent Order of the British Empire, Companion of the Distinguished Service Order, Governor in and over the State of Western Australia and its Dependencies in the Commonwealth of Australia.

Corres. 5735/50, V.4.

WHEREAS by the Transfer of Land Act, 1893, the Governor is empowered by Proclamation in the Government Gazette to revest in Her Majesty as of Her former estate all or any lands, whereof Her Majesty may become the registered proprietor, and whereas Her Majesty is now the registered proprietor of the lands described in the schedule hereto: Now, therefore, I, the Governor with the advice and consent of the Executive Council, do by this my Proclamation revest in Her Majesty, Her heirs, and successors, the land described in the schedules hereto as of Her former estate.

Given under my hand and the Public Seal of the said State, at Perth, this 19th day of February, 1969.

By his Excellency's Command.

STEWART BOVELL, Minister for Lands.

GOD SAVE THE QUEEN !!!

#### Schedule 1.

Corres. No.; Description of Land; Certificate of Title Volume; Folio.

3919/65—Portion of Swan Location M1 and being Lot 30 on Plan 440; 1017; 646.

3016/68-Portion of Nannup Lot 142 and being Lot 10 the subject of Diagram 28591; 1270; 644.

3016/68—Portion of Nannup Lot 142; 1270; 645. 1467/65—Portion of Wellington Location 3140; 55;

1376/66-Portion of Cockburn Sound Location 241 and being part of the land on Diagram 3778; 1230; 320.

2085/63—Boyup Brook Lot 164; 1039; 151.

171A.

2085/63-Boyup Brook Lots 165, 166 and 167; 690; 68.

2360/63—Portion of Leschenault Location 26 and being Lot 217 on Diagram 36075; 152; 95A.

2360/63—Bunbury Lot 450; 1259; 735.

#### Schedule 2.

Corres. No.; Description of Land.

717/67-Portion of Wellington Locations 42 and 942 and being Lot 9 on Diagram 34501 and being part of the land comprised in Certificate of Title Volume 1087, Folio 816.

747/63-Portion of Swan Location V and being Lot 270 on Plan 7935 and being part of the land comprised in Certificate of Title Volume 1271, Folio 179.

1542/66—Portion of Swan Location 33 and being the portion coloured blue and marked "Drain Reserve" on Plan 9015 and being part of the land com-prised in Certificate of Title Volume 147, Folio 17A.

275/66—Portion of Dunsborough Suburban Lots 10 and 11 and being Lots 48 and 49 on Diagram 32719 and being part of the land comprised in Certificate of Titles Volume 1225, Folios 872 and 873.

2283/64—Portion of Moora Suburban Lots 28 and 30 and being Lots 133 and 134 on Plan 8271 and being part of the land comprised in Certificate of Title Volume 1294, Folio 91.

2681/65-Portion of Leschenault Location 26 and being Lot 65 on Diagram 31953 and being part of the land comprised in Certificate of Title Volume 68, Folic 69A.

583/62—Portion of Canning Locations 579 and 649 and being Lot 21 on Plan 8600 and being part of the land comprised in Certificate of Title Volume 32, Folic 111A.

AT a meeting of the Executive Council held in the Executive Council Chambers at Perth this 19th day of February, 1969, the following Orders in Council were authorised to be issued:—

# Health Act, 1911-1968.

## ORDER IN COUNCIL.

WHEREAS it is provided in section 161 (c) of the Health Act, 1911-1968, that the provisions of Division 3 of Part V of the said Act shall operate in certain districts which the Governor may declare by Order in Council to be districts within which the provisions of the said Division 3 of Part V shall apply: Now, therefore, His Excellency the Governor with the advice of Executive Council, hereby declares that the provisions of Division 3 of Part V of the Health Act, 1911-1968, shall operate and have effect in the health district of the Shire of Rockingham.

W. S. LONNIE, Clerk of the Council. Land Act, 1933-1968.

## ORDERS IN COUNCIL.

WHEREAS by section 33 of the Land Act, 1933-1968, it is made lawful for the Governor to direct that any Reserve shall vest in and be held by any Municipality, Body Corporate, or other person or persons to be named in the order in trust for the like or other public purposes to be specified in such order; and whereas it is deemed expedient, as follows:—

Corres. No. 1085/94.—That Reserve Nos. 2514 and 2515 should vest in and be held by the Minister for Works in trust for the purpose of "Public Buildings".

Corres. No. 1574/26.—That Reserve No. 19226 should vest in and be held by the Shire of Wyalkatchem in trust for the purpose of a "Kindergarten Site".

Corres. No. 1376/66.—That Reserve No. 29626 should vest in and be held by the Shire of Kwinana in trust for the purpose of Public Recreation

Corres. No. 162/69.—That Reserve No. 29653 should vest in and be held by the Shire of Nungarin in trust for the purpose of "Shire Office Site".

Corres. No. 2958/68.—That Reserve No. 29669 should vest in and be held by the Minister for Works in trust for the purpose of a "Bore Site".

Now, therefore, His Excellency the Governor, by and with the advice and consent of the Executive Council, doth hereby direct that the beforementioned Reserves shall vest in and be held by the abovementioned bodies, in trust for the purposes aforesaid, subject nevertheless to the powers reserved to him by section 37 of the said Act.

W. S. LONNIE, Clerk of the Council.

Land Act, 1933-1968.

ORDER IN COUNCIL.

Corres. 1748/67.

WHEREAS by section 33 of the Land Act, 1933-1968, it is made lawful for the Governor to direct that any Reserve shall vest in and be held by any Municipality, Body Corporate, or other person or persons to be named in the Order, in trust for any of the purposes set forth in section 29 of the said Act, or for the like or other public purposes to be specified in such Order and with power of sub-leasing; and whereas it is deemed expedient, that Reserve No. 28573 should vest in and be held by Crawford David Nalder the Minister for Agriculture for the time being and his Successors in Office, in trust for the purpose of "Western Australian Potato Marketing Board Site": Now, therefore, His Excellency the Governor, by and with the advice and consent of the Executive Council, doth hereby direct that the beforementioned Reserve shall vest in and be held by Crawford David Nalder the Minister for Agriculture for the time being and his Successors in Office in trust for "Western Austra-lian Potato Marketing Board Site" with power to the said Crawford David Nalder the Minister for Agriculture for tthe time being and his Successors in Office to lease the whole or any portion of the said Reserve for any term not exceeding 21 years from the date of the lease subject nevertheless to the powers reserved to him by section 37 of the

(The Order in Council dated 24th July, 1968 is hereby superseded.)

W. S. LONNIE, Clerk of the Council. Land Act, 1933-1968. ORDER IN COUNCIL.

Corres. 2552/66.

WHEREAS by Section 33 of the Land Act, 1933, it is made lawful for the Governor to direct that any Reserve shall vest in and be held by any Municipality, Body Corporate, or other person or persons to be named in the Order, in trust for any of the purposes set forth in Section 29 of the said Act, or for the like or other public purposes to be specified in such Order and with power of subleasing; and whereas it is deemed expedient that Reserve No. 29658 should vest in and be held by the Shire of Mt. Marshall, in trust for the purpose of "Site for Saleyards": Now, therefore, His Excellency the Governor, by and with the advice and consent of the Executive Council, doth hereby direct that the beforementioned Reserve shall vest in and be held by the Shire of Mt. Marshall, in trust for "Site for Saleyards": with power to the said Shire of Mt. Marshall, subject to the approval in writing of the Minister for Lands being first obtained, to lease the whole or any portion of the said Reserve for any term not exceeding 21 years from the date of the lease subject nevertheless to the powers reserved to him by section 37 of the said Act.

W. S. **LONNIE**, Clerk of the Council.

Land Act, 1933-1968. ORDER IN COUNCIL.

Corres. 8958/06.

WHEREAS by Section 33 of the Land Act, 1933, it is made lawful for the Governor to direct that any Reserve shall vest in and be held by any Municipality, Body Corporate, or other person or persons to be named in the Order, in trust for any of the purposes set forth in Section 29 of the said Act, or for the like or other public purposes to be specified in such Order and with power of subleasing; and whereas it is deemed expedient that Reserve No. 26818, should vest in and be held by the Minister for Works, in trust for the purpose of "Harbour Purposes": Now, therefore, His Excellency the Governor, by and with the advice and consent of the Executive Council, doth hereby direct that the beforementioned Reserve shall vest in and be held by the Minister for Works, in trust for "Harbour Purposes", with power to the said Minister for Works, to lease the whole or any portion of the said Reserve for any term not exceeding 50 years from the date of the lease subject nevertheless to the powers reserved to him by section 37 of the said Act.

(The Order in Council dated 18th May, 1966 is hereby superseded.)  $\,$ 

W. S. LONNIE, Clerk of the Council.

# Land Act, 1933-1968. ORDERS IN COUNCIL.

WHEREAS by section 33 of the Land Act, 1933-1968, it is inter alia, made lawful for the Governor by Order in Council, to direct that any land reserved pursuant to the provisions of this Act shall be granted in fee simple to any person (as defined in the said Section) subject to the condition that the person shall not lease or mortgage the whole or any part of the land without the consent of the Governor and subject to such other conditions and limitations as the Governor shall deem necessary to ensure that the land is used for the purpose for which the land is reserved as aforesaid; and whereas it is deemed expedient, as follows:

Corres. No. 2085/63.—That Reserve No. 29643 (Boyup Brook lot 338) should, subject as aforesaid be granted in fee simple to the Shire of Upper Blackwood to be held in trust for "Public Recreation"

Corres. No. 2360/63.—That Reserve No. 29677 (Bunbury Lot 499) should, subject as aforesaid, be granted in fee simple to the Australian Pensioners' League Western Australian Division (Incorporated) to be held in trust for "Site for Pensioners' Cottages".

Now, therefore, His Excellency the Governor by and with the advice and consent of the Executive Council doth hereby direct that the beforementioned reserves shall be granted in fee simple to the aforesaid bodies to be held in trust for the purposes aforesaid, subject to the condition that the land shall not be leased or mortgaged in whole or in part without the consent of the Governor.

W. S. LONNIE, Clerk of the Council.

Local Government Act, 1960-1968.

Shires of Perth and Wanneroo.

Alteration and Adjustment of Boundaries.

ORDER IN COUNCIL.

L.G. 772/52.

WHEREAS it is provided in subsection 2 of section 12 of the Local Government Act, 1960-1968, that the Governor may, upon effective presentation of a Petition under the Common Seal of each municipality which will be directly affected by an Order, alter and adjust the boundaries of adjoining districts; and whereas the municipalities of the Shires of Perth and Wanneroo have submitted a joint petition praying that the boundaries between the said two adjoining districts should be altered and adjusted; and whereas it is considered expedient that the prayer of the Petition should be granted: Now, therefore, His Excellency the Governor, acting by and with the advice and consent of the Executive Council, doth hereby alter and adjust the boundaries of the districts of the municipalities of the Shires of Perth and Wanneroo as set out in the schedule hereto.

W. S. LONNIE, Clerk of the Council.

## Schedule.

Technical Description.

Transfer of Territory from the Shire of Wanneroo to the Shire of Perth.

All that portion of land bounded by lines starting from a point on the northern side of Beach Road (Road Number 246) situate in prolongation northerly of the eastern side of Duffy Road (Road Number 4470) a point on the common boundary of the Shires of Wanneroo and Perth and extending northerly along that prolongation to the proposed New Northern Alignment of Beach Road as shown on Lands and Surveys Miscellaneous Plan 431; thence generally east-northeasterly along that alignment to the western side of Wanneroo Road (Road Number 3); thence southerly along that side to a point situate in prolongation easterly of the southern boundary of Lot 145 of Swan Location 1315, as shown on Land Titles Office Plan 4951, a point on the common boundary of the Shires of Wanneroo and Perth aforesaid and thence westerly along that boundary to the starting point. Area: About 78 acres. (Public Plans P106-4, P107-4.)

Land Drainage Act, 1925-1954.

Busselton Drainage District.

Abba Sub B Drain.

ORDER IN COUNCIL.

P.W.W.S. 867/54.

WHEREAS by the Land Drainage Act, 1925-1954, it is provided that before undertaking the construction of drainage works, the Minister shall submit

plans, descriptions, books of reference and estimates of the proposed works to the Governor for approval; and that if they are approved, the Governor may forthwith, by Order in Council empower the Minister to undertake the construction of the proposed works: Now, therefore, His Excellency the Governor with the advice of the Executive Council doth hereby approve of the plandescriptions, books of reference and estimate marked on Plan P.W.D., W.A. 45016-1-1 for the construction of the drainage works within the Busselton Drainage District which were duly submitted for approval and hereby empowers the Ministe to undertake the construction of the said works.

W. S. LONNIE, Clerk of the Council.

Metropolitan Water Supply, Sewerage, and Drainage Act, 1909-1968.

Metropolitan Sewerage.

ORDER IN COUNCIL.

M.W.B. 679184/68.

WHEREAS by the Metropolitan Water Supply Sewerage and Drainage Act 1909-1968 it is provide that subject to the provisions of the Act the Metrc politan Water Supply Sewerage and Drainage Boar shall, with the approval of the Governor hav power to construct provide and extend Wate Works, Sewerage Works and Metropolitan Mai Drainage Works; and whereas the preliminary re quirements of the said Act have been complied wit and plans sections and estimates in respect of th works hereinafter mentioned have been submitte to and approved by the Governor in Council: Not therefore, His Excellency the Governor, by and wit the advice and consent of the Executive Counci does hereby empower the Metropolitan Wat€ Supply, Sewerage and Drainage Board to undertak the construction of the following works under th said Act, namely:-

## East Hamersley.

The construction of-

- (a) a brick and concrete pumping station an a reinforced concrete well together with six inch diameter rising main and all othe apparatus connected therewith.
- (b) nine inch and six inch diameter reticula tion pipe sewers together with manhole and all other apparatus connected there with, and all as shown on plan M.W.F 10099.

This Order in Council shall take effect from th 28th day of February, 1969.

W. S. LONNIE, Clerk of the Executive Council.

Metropolitan Water Supply, Sewerage, and Drainage Act, 1909-1968.

Metropolitan Sewerage.

ORDER IN COUNCIL.

M.W.B. 679182/68.

WHEREAS by the Metropolitan Water Supply Sewerage, and Drainage Act 1909-1968, it is provided that subject to the provisions of the Act th Metropolitan Water Supply Sewerage and Drainag Board shall, with the approval of the Governor hav power to construct provide and extend Wate Works, Sewerage Works and Metropolitan Mai Drainage Works; and whereas the preliminary requirements of the said Act have been complied with and plans sections and estimates in respect of the works hereinafter mentioned have been submitted to and approved by the Governor in Council: Now therefore, His Excellency the Governor, by an with the advice and consent of the Executiv Council, does hereby empower the Metropolita:

Water Supply, Sewerage and Drainage Board to undertake the construction of the following works under the said Act, namely:-

## East Hamersley.

The construction of-

- (a) a waste water treatment plant and a land
- (b) a brick and concrete pumping station and a reinforced concrete well together with a 12 inch diameter rising main and all other apparatus connected therewith.
- (c) nine inch and six inch diameter reticulation pipe sewers together with manholes and all other apparatus connected therewith, all as shown on plan M.W.B. 10116.

This Order in Council shall take effect from the 28th day of February, 1969.

> W. S. LONNIE, Clerk of the Executive Council.

> > Premier's Department, Perth, 25th February, 1969.

IT is hereby notified for public information that His Excellency the Governor has approved of the following temporary allocation of portfolios during the absence of the Hon. A. F. Griffith, M.L.C., in the Eastern States from 25th February, 1969:—

The Honourable Charles Walter Michael Court, O.B.E., M.L.A., to be Acting Minister for Justice.

The Honourable William Stewart Bovell. M.L.A., to be Acting Minister for Mines.

> W. S. LONNIE, Under Secretary, Premier's Department.

## AUDIT ACT, 1904.

(Section 33.)

The Treasury, Perth, 7th February, 1969.

Tsy. 672/46.

IT is hereby published for general information that Mr. J. L. Healy has been appointed as a Certifying Officer for the Police Department as from 30th January, 1969.

Tsy. 1/54.

IT is hereby published for general information that Mr. John Pritchard has been appointed as a Certifying Officer for the State Housing Commission as from the 13th February, 1969.

K. J. TOWNSING, Under Treasurer.

## LAND AGENTS ACT, 1921.

Application for License in the First Instance.

To the Court of Petty Sessions at Perth:

FRANCIS PHILIP WOODMORE, of 105/16 I, FRANCIS PHILIP WOODMORE, of 105/16 Hensman Street, South Perth, Valuer (Real Estate), having attained the age of twenty-one years, hereby apply on my behalf (on behalf of Carwood Realty Company, a firm of which I am a member) for a license to carry on the business of a land agent under the Land Agents Act, 1921. The principal place of business will be at 94 Hay Street, Subiaco.

Dated the 17th day of February, 1969.

F. P. WOODMORE, Signature of Applicant. Appointment of Hearing.

I hereby appoint the 22nd day of April, 1969, at 2.15 o'clock in the afternoon as the time for the hearing of the foregoing application at the Court of Petty Sessions at Perth.

Dated the 19th day of February, 1969.

D. GROSE, Clerk of Petty Sessions.

Objection to the granting of the application may be served on the applicant and the Clerk of Petty Sessions at any time prior to seven days before the date appointed for the hearing.

## LAND AGENTS ACT, 1921.

Application for License in the First Instance.

To the Court of Petty Sessions at Perth:

I, YVONNE LORRAINE MARINKO, of 194 Scarborough Beach Road, Mount Hawthorn, Land Salesman having attained the age of twenty-one years, hereby apply on my behalf (on behalf of Hawthorn Estate Agency a firm of which I am a member) for a license to carry on the business of a land agent under the Land Agents Act, 1921. The principal place of business will be at 194 Scarborough Beach Road, Mount Hawthorn.

Dated the 18th day of December, 1968.

Y. L. MARINKO Signature of Applicant.

# Appointment of Hearing.

I hereby appoint the 15th day of April, 1969, at 2.15 o'clock in the afternoon as the time for the hearing of the foregoing application at the Court of Petty Sessions at Perth.

Dated the 26th day of February, 1969.

D. GROSE, Clerk of Petty Sessions.

Objection to the granting of the application may be served on the applicant and the Clerk of Petty Sessions at any time prior to seven days before the date appointed for the hearing.

## LAND AGENTS ACT, 1921.

Application for Transfer of a License.

To the Court of Petty Sessions at Perth:

To the Court of Petty Sessions at Perth:

I, RONALD JOHN HANCOCK, of 202 Flinders
Street, Mt. Yokine, hereby apply on behalf of a
firm Hancock, O'Brien & Co., the partners of
which are Ronald John Hancock, Daphne Olive
Hancock, Robert Warren O'Brien and Daphne
Helen O'Brien for the license currently issued
to Ronald John Hancock, on behalf of a firm R.
J. and D. O. Hancock, to be transferred to me to
carry on business as a Land Agent at 202 Flinders
Street, Mt. Yokine. Street, Mt. Yokine.

Dated the 18th day of February, 1969.

R. J. HANCOCK, Signature of Applicant (Transferee).

I. Ronald John Hancock, concur in this appli-

R. J. HANCOCK, Signature of Transferor.

## Appointment of Hearing.

I hereby appoint the 15th day of April, 1969, at 2.15 o'clock in the afternoon as the time for the hearing of the foregoing application at the Court of Petty Sessions at Perth.

Dated the 24th day of February, 1969.

D. GROSE, Clerk of Petty Sessions.

Objection to the granting of the license may be served on the applicant and the Clerk of Petty Sessions at any time prior to seven days before the date appointed for the hearing.

aforesaid.

#### LAND AGENTS ACT, 1921.

Application for Transfer of a License.

To the Court of Petty Sessions at Northam:

I, PERCIVAL GEORGE NORRISH of 173 Wellington Street, Northam, W.A., Land Agent, hereby apply on behalf of a firm P. NORRISH & CO. the partners of which are Percival George Norrish (land agent) and Catherine Marion Norrish (married woman), both of 173 Wellington Street, Northam, aforesaid, and Arthur Hugh Marshall (agent) and Margaret Ann Marshall (married woman), both of 19 Gordon Street, Northam, aforesaid for the license currently issued to Percival George Norrish on behalf of a firm P. NORRISH & CO. to be transferred to use to carry on business as a Land Agent at 84 Fitzgerald Street, Northam,

Dated the 20th day of February, 1969.

P. NORRISH, Applicant Transferee.

I, Percival George Norrish concur in this application.

P. NORRISH, Transferor.

## Appointment of Hearing.

I, hereby appoint the 3rd day of April, 1969, at 10 o'clock in the forenoon as the time for the hearing of the foregoing application at the Court of Petty Sessions at Northam.

Dated the 20th day of February, 1969.

O. SMITH, Clerk of Petty Sessions.

Objection to the granting of the license may be served on the applicant and the Clerk of Petty Sessions at any time prior to seven days before the date appointed for the hearing.

# LAND AGENTS ACT, 1921.

Application for License in the First Instance.

To the Court of Petty Sessions at Perth:

I, ANDREW JOHN REEVE, of 29 Timewell Street, Dianella, Estate Agent, having attained the age of twenty-one years, hereby apply on my behalf for a license to carry on the business of a land agent under the Land Agents Act, 1921. The principal place of business will be at 11 Downs Centre, Wembley Downs.

Dated the 20th day of February, 1969.

A. J. REEVE, Signature of Applicant.

# Appointment of Hearing.

I hereby appoint the 15th day of April, 1969, at 2.15 o'clock in the afternoon as the time for the hearing of the foregoing application at the Court of Petty Sessions at Perth.

Dated the 21st day of February, 1969.

D. GROSE, Clerk of Petty Sessions.

Objection to the granting of the application may be served on the applicant and the Clerk of Petty Sessions at any time prior to seven days before the date appointed for the hearing.

## LAND AGENTS ACT, 1921.

Application for License in the First Instance.

To the Court of Petty Sessions at Perth:

I, RICHARD PHILLIP ADAMS, of 9 Norfolk Stree South Perth, real estate salesman, having attaine the age of twenty-one years, hereby apply on r behalf trading as Adams and Associates for license to carry on the business of a land agen under the Land Agents Act, 1921. The princip place of business will be at 9 Norfolk Street, Sout Perth.

Dated the 26th day of February, 1969.

R. P. ADAMS, Signature of Applicant.

## Appointment of Hearing.

I hereby appoint the 15th day of April, 196 at 2.15 o'clock in the afternoon as the time for the hearing of the foregoing application at the Court of Petty Sessions at Perth.

Dated the 26th day of February, 1969.

D. GROSE, Clerk of Petty Sessions.

Objection to the granting of the application make served on the applicant and the Clerk of Pet Sessions at any time prior to seven days beforthe date appointed for the hearing.

Public Service Commissioner's Office, Perth, 26th February, 1969.

THE following promotions have been approved:

- W. C. Whyment, Survey Assistant, Grade G-II-1/2, Attached Pending Allocation, to be Surv Assistant, Grade 1, G-II-3/4, Drawing Offic Engineering Division, Metropolitan Water Supr Board, as from 14th June, 1968.
- D. F. Smith, Collector, C-IV, Field Sectic Accounts Branch, State Housing Commission, be Clerk, C-II-1, Summary Relief Court, Cot Offices Branch, Crown Law Department, as fro 6th December, 1968.
- C. E. Sims, Auditor and Inspector, Grade C-II-3/4, to be Auditor and Inspector, Grade C-II-4/5, Inspection Branch, Local Governme Department, as from 28th February, 1969.
- W. Coyle, Inspector, Grade 2, G-II-3/4, to Inspector, Grade 1, G-II-5, Inspection Meat Branc Public Health Department, as from 21st Februai 1969.
- J. B. L. Fannon, Designer in Charge, G-II-4, Sewerage Section, Drawing Office, to be Assista Senior Inspector, G-II-6, Plumbing Inspection at Testing Section, Engineering Division, Metropolitic Water Supply Board, as from 15th November, 196
- R. Maddison, Clerk, C-II-1, War Service Hom Section, to be Senior Collector, C-II-2, Collectio Section, Accounts Branch, State Housing Commission, as from 31st January, 1969.
- D. G. Moss, Clerk, C-IV, Attached Pendi: Allocation, to be Clerk, C-II-1, Motor Vehicl Policy Section, Accounts and Policies Branch, Sta Government Insurance Office, as from 5th Jul 1968
- W. A. F. Taylor, Drafting Assistant, G-XI, Draing Office, to be Engineering Draftsman, Level Water Design Section, Drawing Office, Engineering Division, Metropolitan Water Supply Board, from 18th October, 1968.

THE following resignations have been accepted:—
Name; Department; Date.

- T. J. Cobby; State Government Insurance Office; 7/2/69.
- J. A. Atkins; State Government Insurance Office; 17/1/69.
- L. J. Pettitt; State Government Insurance Office; 14/2/69.
- J. W. Bridger; Chief Secretary's; 13/2/69.
- J. P. Elliott; Metropolitan Water Supply Board; 31/1/69.
- S. J. Diggins; Lands and Surveys; 27/2/69.
- J. H. Stevens; Police; 13/2/69.
- J. K. Newell; Agriculture; 6/3/69.
- T. A. Jorgensen; State Heusing Commission; 4/3/69.
- K. A. Jones; Agriculture; 7/2/69.
- T. A. Wilson; State Government Insurance Office; 13/2/69.
- J. K. Donaldson; Agriculture; 21/2/69.
- M. Croft; Agriculture; 7/3/69.
- D. V. Mackay; Harbour and Light; 21/2/69.
- J. A. Harman; Police; 13/2/69.

THE following offices have been created:-

Item 14 3712, Clerk, C-II-2, Clerical Branch, Technical Education Division, Education Department.

Item 25 4765, Typist, C-V, Typists Section, Administrative Branch, Police Department.

Item 01 7508, Field Assistant, G-VI, Plant Research Division, Department of Agriculture.

Item 05 0165, Clerk, C-IV, Fremantle Prison, Prisons Department, Chief Secretary's Department.

Item 05 0175, Clerk, C-IV, Fremantle Prison, Prisons Department, Chief Secretary's Department.

Item 11 4637, Assistant, G-IX, Harvey, Court Offices Branch, Crown Law Department.

Item 13 0085, Junior Assistant Registrar, C-II-7, Office of Titles, Crown Law Department.

Item 32 0255, Inspector, C-II-3, Building Societies Section, State Housing Commission.

Item 16 0195, Clerk (Relieving), C-IV, Clerical Branch, Department of Fisheries and Fauna.

Items 34 2445, 2446, 2447 and 2448, Clerk, C-IV, Systems Development, Data Processing Centre, Treasury Department.

Items 08 3327 and 3328, Data Processing Operator, C-V, Clerical Branch, Public Health Laboratories, Public Health Department.

Item 16 0395, Senior Research Officer, Level 2, Fauna Research Branch, Department of Fisheries and Fauna.

Item 16 0410, Technical Officer, Grade 1, G-II-2/3, Fauna Research Branch, Department of Fisheries and Fauna.

Item 16 0415, Technical Officer, Grade 2, G-II-1/2, Fauna Research Branch, Department of Fisheries and Fauna.

Item 22 4860, Engineer, Grade 3, E-1, Construction Branch, Engineering Division, Metropolitan Water Supply Board.

Item 22 5245, Engineer, Grade 3, E-1, Sewerage and Drainage Branch, Engineering Division, Metropolitan Water Supply Board.

Item 22 7310, Engineer, Grade 3, E-1, Water Supply Design Section, Drawing Office, Engineering Division, Metropolitan Water Supply Board. Item 23 1453, Assistant, G-IX, Marble Bar, Outstations Branch, Department of Mines.

Items 22 5874 and 5865, Engineer, Grade 3, E-1, Mechanical and Electrical Services Branch, Engineering Division, Metropolitan Water Supply Board.

Item 22 6220, Engineer, Grade 3, E-1, Sewerage Design Section, Drawing Office, Engineering Division, Metropolitan Water Supply Board.

THE title and/or classification of the following offices have been amended:

Item 27 0770, occupied by C. Molinari, Tourist Officer, Melbourne, Branch Offices, Tourist Development Authority, amended from C-II-2 to C-II-3, with effect from the 13th January, 1969.

Item 01 6240, vacant, Wongan Hills Research Station, Wheat and Sheep Division, Department of Agriculture, amended from Field Assistant, G-VI, to Field Technician, Grade 2, G-II-1/4, item 01 6215, with effect from the 9th December, 1968.

Item 01 6166, vacant, Merredin Research Station, Wheat and Sheep Division, Department of Agriculture, amended from Field Technician, Grade 2, G-II-1/4, to Field Assistant, G-VI, with effect from the 9th December, 1968.

Item 11 1230, occupied by F. B. Sands, Parliamentary Drafting Section, Solicitor General's Office, Crown Law Department, amended from Legal Officer, Grade 2, P-L-2, to Legal Officer, Grade 1, P-L-3, with effect from the 7th February, 1969.

Item 296905, occupied by C. B. Tilbury, Clerk, Clerical Section, Architectural Division, Public Works Department, amended from C-II-1 to C-II-2, with effect from the 1st February, 1969.

Item 14 0730, vacant, Superintendent of Curriculum, Education Department, amended from P-E-3 to P-E-1/2, with effect from the 3rd February, 1969.

Item 01 7500, occupied by K. B. Guthrie, Plant Research Division, Department of Agriculture amended from Field Assistant, G-VI, to Field Technician, Grade 2, G-II-1/4, with effect from the 22nd October, 1968.

Item 08 2680, occupied by D. Davies, Tuberculosis Branch, Public Health Department, amended from Typist, C-V, to Senior Typist, C-III-1, with effect from the 1st January, 1969.

Items 32 4052, 4053, 4054 and 4055, vacant, Collector, Accounts Branch, State Housing Commission, amended from C-IV to C-II-1, with effectrom the 31st January, 1969.

Item 01 1390, occupied by J. M. Wills, Busseltor District Office, Department of Agriculture, amended from Assistant, G-IX, to Typist, C-V, with effect from the 1st December, 1968.

Item 145760, vacant, Clerk, Technical Education Division, Education Department, amended from C-IV to C-II-1, with effect from the 3rd March 1969.

Item 29 8800, vacant, Engineering Branches Architectural Division, Public Works Department amended from Drafting Assistant, G-XI, to Engin eering Draftsman, Level 1, with effect from th 1st December, 1968.

Item 114675, occupied by A. R. Lamb, Super visor of Licensed Premises, State Licensing Cour Crown Law Department, amended from G-II-4 t G-II-4/5, with effect from the 13th January, 1961

Item 017424, vacant, Plant Research Division Department of Agriculture, amended from Researc Officer, Grade 3, P-Ag-1, to Senior Researc Officer, P-Ag-4, item 017345, with effect from the 25th February, 1969.

R. H. **DOIG**, Public Service Commissioner.

# VACANCIES IN THE PUBLIC SERVICE

Department	Position	Class	Gross Salary	Date Returnable
Agriculture	Assistant Senior Inspector, Inspection Services Branch, Horticultural Division	G-II-3/4	\$3,942-\$4,412	1969 7th March
Public Health	(Item 01/3874) (a) (c) Librarian, Library and Teclinical Informa- tion Service (Item 08/0145) (a) (d)	P-II-2/3	\$3,497-\$3,875	do.
	don Service (Item 05/0145) (a) (a)	P-II-2/3 (F)	\$3,240-\$3,618	
Metropolitan Water Supply Board	Senior Library Assistant, Administrative Division (Item 22/0038) (a) (g)	P-II-1/2	\$3,260-\$3,616	do.
Dourd	Division (10em 22/0000) (a) (g)	P-II-1/2 (F)	\$3,003-\$3,359	The state of the s
Agriculture	Senior Library Assistant, Library (Item 01/0207) (a) (q)	P-II-1/2	\$3,260-\$3,616	do.
	31/3201/ (2)	P-II-1/2 (F)	\$3,003-\$3,359	
Public Health	Senior Laboratory Technologist, Derby, Public Health Laboratories (Item 08/	P-II-9/10	\$5,476-\$5,906	do.
	3680) (a) (b) (j)	P-II-9/10 (F)	\$5,219–\$5,649	
Do. (12 positions)	Laboratory Technologist, Public Health Laboratories (Items 08/3174, 3175, 3880,	P-II-2/8	\$3,616-\$5,332	do.
	4090, 4181, 4182, 4183, 4184, 4823, 4943, 4944 and 5067) (a) (b)	P-II-2/8	\$3,359-\$5,075	
Mines	Laboratory Assistant, Mineralogy, Mineral Technology and Geochemistry Division, Government Chemical Laboratories (Item	(F) G-X	\$1,134 (15 years)- \$3,222	do.
Public Service Commissioner's	1	C-II-5/6	\$4,610–\$5,090	do.
Office Do. do. do. Agriculture	(Item 28/0160) (m) Clerk, Inspection Branch (Item 28/0180) Training and Personnel Officer, Clerical	C-II-1/2 C-II-5	\$3,410-\$3,830 \$4,610-\$4,770	do. do.
Metropolitan Water Supply Board	Branch (Item 01/0640) (n) Engineer, Grade 1, Sewerage Design Section, Drawing Office, Engineering Division	E-3	\$6,747-\$7,956	do.
Lands and Surveys	(Item 22/6185) Clerk (Relieving), Accounts Branch (Item 20/2060)	C-II-2	\$3,690-\$3,830	do.
State Housing Commission	Inspector (Building Societies), Administrative—General Branch (Item 32/0255)	C-II-3	\$3,980-\$4,130	do.
Lands and Surveys Fisheries and Fauna	Clerk, Accounts Branch (Item 20/2280) Assistant Inspector, Inspection Branch (Item 16/0880)	C-II-1 G-VII-1/2	\$3,410-\$3,550 \$2,522 (21 years)- \$3,012	do. do.
Metropolitan Water Supply Board	Clerk, Internal Audit Branch (Item 22/ 0600)	C-II-1	\$3,410-\$3,550	do.
Education	Superintendent of Education (Special Duties), Professional Branch (Item 14/0750) (a)	P-E-1/2	\$7,155–\$7,770	do.
Agriculture (2 positions)	Clerk, Accounts Branch (Items 01/1575 and 1585)	C-II-1	\$3,410-\$3,550	do.
Do	Clerk, Records Section, Administrative Division (Item 01/1020)	C-II-2	\$3,690-\$3,830	do.
Metropolitan Water Supply Board	Clerk, Applications and Enquiries Section, Accounting Division (Item 22/2260)	C-II-1	\$3,410-\$3,550	do.
Do. do. do.	Draftsman-in-Charge, Drainage Design Section, Drawing Office, Engineering Division (Item 22/7030)	Level 3	\$5,630-\$6,080	do.
Child Welfare Do	Clerk, Accounts Branch (Item 10/1290) Relieving Officer, Clerical Branch (Item 10/0120)	C-II-1 C-II-2	\$3,410-\$3,550 \$3,690-\$3,830	do. do.
	Clerk, Maintenance and Relief Branch (Item 10/0950)	C-II-2	\$3,690-\$3,830	do.
Crown Law	Clerk Assistant, Kalgoorlie, Court Offices Branch (Item 11/3670)	C-II-1/2	\$3,410-\$3,830	do.
Do	Clerk Assistant, Narrogin, Court Offices Branch (Item 11/4360)	C-II-1/2	\$3,410-\$3,830	do.
Do	Clerk, Local Court, Perth, Court Offices Branch (Item 11/2820)	C-II-1	\$3,410-\$3,550	do.
Do	Clerk, Local Court, Perth, Court Offices Branch (Item 11/2830)	C-II-1	\$3,410-\$3,550	do.
Public Works	Clerk, Merredin Water Supply, District Offices, Accounting Division (Item 29/ 1875)	C-II-1	\$3,410-\$3,550	do.
Education	Clerk, School Transport Branch (Item 14/2135)	C-II-2	\$3,690-\$3,830	do.
Town Planning	Clerk, M.R.P.A., Clerical Branch (Item 33/0070)	C-II-3	\$3,980-\$4,130	do.
State Housing Commission	Clerk, Internal Audit Section, Administrative—General Branch (Item 32/0430)	C-II-1	\$3,410-\$3,550	do.
Do. do. do.	Clerk (Relieving), Administrative—General Branch (Item 32/0210)	C-II-1	\$3,410-\$3,550	do.
Do. do. do.	Collector, Field Section, Accounts Branch (Item 32/4055)	C-II-1	\$3,410-\$3,550	do.
Local Government	Auditor and Inspector, Grade 3, Inspection Branch (Item 21/0480) (b)	C–II–3/4	\$3,980-\$4,450	do.
Labour	Clerk, Clerical Branch (Item 19/0100)	C-II-1	\$3,410-\$3,550	do.

# VACANCIES IN THE PUBLIC SERVICE—continued

Department	Position	Class	Gross Salary	Date Returnable
State Housing Commission	Clerk, Records Section, Administrative— General Branch (Item 32/1010)	C-II-1	\$3,410-\$3,550	1969 7th March
Public Works	Clerk, Land Resumption Office, Adminis-	C-II-2	\$3,690-\$3,830	do.
Lands and Surveys	trative Branch (Item $29/0480$ ) (k) Senior Draftsman, Geodetic Section, Map-	Level 2	\$4,920-\$5,480	do.
Agriculture	ping Branch (Item 20/5920) (o) Assistant Senior Inspector, Inspection Services Branch, Horticultural Division	G-II-3/4	\$3,942-\$4,412	do.
Public Health	(Item 01/3872) (c) Library Assistant, Library and Technical Information Service (Item 08/0155)	C-V	\$1,348 (17 years)- \$2,420	14th March
Mines	(a) (e) Chemist and Research Officer, Agriculture and Water Supply Division, Government Chemical Laboratories (Items 23/3730 and 3765) (a) (f)	Level 1	\$3,680-\$5,480	do.
Education	Superintendent of Curriculum, Professional	P-E-1/2	\$7,155-\$7,770	do.
Public Works (2 positions)	Branch (Item 14/0730) (a) Engineering Assistant, Grade 2, Construction Major Hydraulic Undertakings Branch, Engineering Division (Items	G-II-3/4	\$3,942-\$4,412 (q)	do.
Do. do. do.	29/5090 and 5092) (a) (i)  Mechanical Supervisor, Mechanical Engineering, Design and Construction  Branch, Architectural Division (Items	G-II-4/5	\$4,252–\$4,732	do.
Metropolitan Water Supply Board	29/8787 and 8795) (a) (r) Laboratory Technician, Grade 2, Sewerage and Drainage Branch, Engineering Di- vision (Item 22/5432) (a) (s)	G-II-1/4	\$3,362-\$4,412	do.
Mines	Technical Officer, Grade 3, Geological Survey Branch (Item 23/4863) (a) (t)	G-II-1	\$3,362-\$3,502	do.
Do	Laboratory Assistant, Geological Survey	G-X	\$1,524 (17 years)-	do.
Do	Branch (Item 23/4867) (a) (u) Geological Assistant, Geological Survey	G-VI	\$3,222 \$1,524 (17 years)-	do.
Education (6 positions)	Branch (Item 23/4905) (a) (v) Laboratory Assistant (Items to be created) (a) (w) (x)	G-X or G-VIII	\$3,222 \$1,524 (17 years)- \$3,222 \$1,319 (17 years)-	do.
Fisheries and Fauna	Warden, Fauna Conservation Branch (Item	G-II-1/2	\$2,391	
	16/0352) (a) (y)		\$3,362-\$3,787	do.
Public Works (2 positions)	Supervisor, Construction Major Hydraulic Undertakings Branch, Engineering Di- vision (Items 29/5086 and 5087) (a) (z)	G-II-4	\$4,252-\$4,412 (q)	do.
Agriculture (2 positions)	Componetrist, Plant Research Division (Items 01/7570 and 7550) (a) (bb)	C-V	\$1,348 (17 years)- \$2,420	do.
Fisheries and Fauna	Senior Research Officer, Fauna Research Branch (Item 16/0395)	Level 2	\$5,630-\$6,400	do.
Do. do	Technical Officer, Grade 1, Fauna Research Branch (Item 16/0410)	G-II-2/3	\$3,647-\$4,092	do.
Do. do	Technical Officer, Grade 2, Fauna Research Branch (Item 16/0415)	G-II-1/2	\$3,362-\$3,787	do.
Treasury	Assessor, Grade 1, Assessing Section, Stamp Office (Item 34/1857) (b)	C-II-5/6	\$4,610-\$5,090	do.
State Housing Commission	Clerk-in-Charge, Expenditure and Remittances Section, Accounts Branch (Item 32/2900)	C–II–3	\$3,980-\$4,130	do.
Public Health	Chief Clerk, Tuberculosis Branch (Item 08/2570) (n)	C-II-7	\$5,260-\$5,600	do.
Public Works	Engineer, Grade 2, Electrical Engineering, Design and Construction Branch, Archi- tectural Division (Item 29/8917)	E-2	\$5,763-\$6,470	do.
Agriculture	Inspector, Grade 3, Horticultural Division (Item 01/3475)	G-II-1	\$3,362-\$3,502	do.
Local Government	Auditor and Inspector, Grade 3, Inspection	C-II-3/4	\$3,980-\$4,450	do.
Treasury	Branch (Item 21/0470) (b) Clerk (Relieving), Accounts Branch (Item	C-II-2	\$3,690-\$3,830	do.
Child Welfare	34/0612) Senior Family Welfare Officer, Field Di-	G-II-6	\$4,897-\$5,057	do.
Agriculture	vision (Item 10/1511) Senior Research Officer, Plant Research	P-Ag-4	\$7,970	do.
Crown Law	Division (Item 01/7345) Trust Officer, Grade 3, Group One, Trust Section, Public Trust Office (Item 12/	C-II-3	\$3,980-\$4,130	do.
Do	0220) Trust Officer, Grade 3, Group Two, Trust Section, Public Trust Office (Item 12/ 0340)	C-II-3	\$3,980-\$4,130	do.
Forests Local Government	Cashier, Accounts Branch (Item 17/1780) Auditor and Inspector, Grade 2, Inspection Branch (Item 21/0460) (b)	C-II-1 C-II-4/5	\$3,410-\$3,550 \$4,290-\$4,770	do. do.
Town Planning	Planning Officer, Grade 2, Urban Design	Level 2	\$5,630-\$6,400	do.
Public Works	Section (Item 33/0460) (cc) Clerk, Merredin Water Supply, District Offices, Accounting Division (Item 29/ 1870)	C-II-1	\$3,410-\$3,550	do.

## VACANCIES IN THE PUBLIC SERVICE—continued.

(a) Applications also called outside the Service under section 24.

(a) Applications also called outside the Service linder section 24.

(b) The possession of an academic qualification acceptable for Membership of the Australian Society of Accountants of equivalent institution will be regarded as an important factor when judging efficiency under section 34 of the Public Service Act.

(c) Minimum academic qualifications required, Junior Certificate. Preference given to applicants with a dip-loma from Muresk Agricultural College or equivalent qualification. Experience in inspection and knowledge of grading and packing of fruit and vegetables desirable.

(d) University degree with honours or an approved equivalent qualification, or at least seven units of the Registration Cer

(a) University degree with honours of an approved equivalent quantication, of at least seven this of the Registration Certificate of the Library Association of Australia, plus at least three years' library experience.

(b) Leaving Certificate with matriculation. Applicants must be prepared to study at the Perth Technical College for professional qualification. Ability to type desirable.

(c) University degree in Science with major in Chemistry, or approved equivalent.

(d) A university degree or an approved equivalent qualification, or at least three units of the Registration Certificate of the Library Association of Australia, plus at least one year's library experience.

(b) Fellowship or Associateship of the Australian Institute of Medical Laboratory Technology or acceptable alternative realisation.

qualification.

(i) Completion or near completion of a relevant diploma in Engineering (in final year) with at least four years' relevant experience, or 10 years' relevant experience. Sound general knowledge of Surveying, Material Testing and Drafting essential (j) Plus district allowance—\$555 p.a. married man, \$277.50 p.a. single man or female.

(k) Progress in studies for admission to the Commonwealth Institute of Valuers will be regarded as an important factor in judging efficiency under section 34 of the Public Service Act.

(l) Junior Certificate, including English Mathematics and Science subjects. Professors for the Leaving subjects of Divisions.

judging efficiency under section 34 of the Public Service Act.

(I) Junior Certificate, including English, Mathematics and Science subjects. Preference for the Leaving subjects of Physic and Chemistry or comparable subjects in the Certificate of Applied Science.

(m) Possession of a university Degree or Diploma in Accountancy or Public Administration, or approved equivalent, will be regarded as an important factor when judging efficiency under section 34 of the Public Service Act.

(n) Possession of a Diploma in Public Administration or approved equivalent will be regarded as an important factor when judging efficiency under section 34 of the Public Service Act.

(o) Incorrectly advertised in Government Gazettes of 7th and 14th February, 1969, as Item 20/5940.

(p) The possession of an academic qualification acceptable for Membership of the Australian Society of Accountants of equivalent institution, and experience and training in auditing, will be regarded as an important factor when judging efficiency under section 34 of the Public Service Act. under section 34 of the Public Service Act.

(q) District allowance and other allowances paid as applicable.

(r) Applicants must have served an apprenticeship in an accepted trade in one of the fields associated with Mechanica Engineering Services, preferably Refrigeration or Air Conditioning; have held a responsible trade position at least equivalen to a sub-foreman; should have a general knowledge of Mechanical Engineering Services, steam, hot water, mechanical ventilation pumping plants, kitchen and laundry equipments, but it is essential that they have sound knowledge and experience of refrigera tion and air conditioning; and must be prepared to serve a period of at least four years in the North-West area of the State i required.

(s) Certificate in Applied Science, plus further progress towards a Diploma in Applied Science, or an approved equivalen

qualification.

(t) Leaving Certificate and some aptitude and experience for effective design of mineral and rock displays for general public

(v) Junior Certificate, including English, Mathematics and Science subjects. Preference for Leaving Certificate with Mathematics and Science subjects. Preference for Leaving Certificate with Mathematics and Science subjects. Preference for Leaving Certificate with Mathematics and Science subjects. Preference for Leaving Certificate with Mathematics and Science subjects. Preference for Leaving Certificate with Mathematics and Science subjects. Preference for Leaving Certificate with Mathematics and Science subjects. Preference for Leaving Certificate with Mathematics and Science subjects. Preference will be given to applicants with the following a Leaving Certificate with Physics and Chemistry or comparable subjects in the Certificate of Applies. one or more of the following: Leaving Certificate with Physics and Chemistry or comparable subjects in the Certificate of Applies Science; laboratory experience; trade skills.

(x) Positions located at the following High Schools: Cyril Jackson, Hampton, Mirrabooka, Armadale, City Beach, Hamilton

(y) Diploma of recognised Agricultural College or approved equivalent, desirable. Ability in public relations and enforce work essential.

(z) Sound knowledge and wide experience in the construction of earth and concrete dams, major irrigation and water supply projects, with the ability to supervise and control large work gangs.

(bb) Junior Certificate in five subjects including English. Preference for Leaving Mathematics A and Mathematics B. N

experience of calculating machines necessary.

(cc) Applicants must possess qualifications in Architecture and Town Planning.

Applications are called under section 34 of the Public Service Act, 1904-1967, and are to be addressed to the Public Service Commissioner and should be made on the prescribed form, obtainable from the offices of the various Permanent Heads of Departments.

28th February, 1969.

Public Service Commissioner

## PUBLIC SERVICE ARBITRATION ACT, 1966

## DETERMINATION

## CROWN LAW DEPARTMENT—ADMINISTRATIVE AND CLERICAL OFFICERS

PURSUANT to section 12 of the Public Service Arbitration Act, 1966, I Arthur Frederick Griffith, Minister for Justice, hereb determine that the salaries or salary ranges appropriate to offices covered by the Ministerial Officers (Administrative and Clerica Salaries Agreement, No. 26 of 1968, shall, in the terms of such Agreement, and as indicated by classification, be as follows:

Title of Office			Na	me of	Officer	•			Classif 21/12/67	$rac{ ext{ication}}{22/12/\epsilon}$		
Associate			 		McDonnell, D					****	C-II-4/5	C-II-4/
Associate	****		 		Mahoney, J			,			C-II-4/5	C-II-4/
Associate			 		Pash, R. D						C-II-4/5	C-II-4/
Associate			 		Thompson, F. J.				****	****	C-II-4/5	C-II-4/
Associate		,	 	••	Stevenson, M. J.						C– $II$ – $4/5$	C-II-4/
Associate			 		Tempest, D. W.						C-II-4/5	C-II-4/
Associate			 		Mulford, I. P.						C-II-4/5	C-II-4/

## CORRIGENDA

## PUBLIC SERVICE ARBITRATION ACT, 1966

## DETERMINATION

#### STATE PUBLIC SERVICE DRAFTING OFFICERS

IT is hereby notified that the above Determination as published in the Government Gazette (No. 95) of the 9th October, 1968, habeen amended as follows.

The information set out in the following Schedule has been amended or added to as follows:-

Dept No.	Item No.	Title of Office	 Name of Office	er	Classification, 11/7/68	Level, 12/7/68 Male Female	Remarks
Amend 22	ment 7310	Draftsman-in-Charge	 Johnstone, T. E	I	P-II-9/10	3	
Additio	ns						
20	6800	Officer-in-Charge	 Lewis, W. L.	****	P-II-9/10	3	
29	4310	Engineering Draftsman	 Ward, K. L.			1	
33	0270	Planning Assistant	 Parks, R. G.		P-II-1/6	1	
	0330	Planning Assistant	Millan, D. H.		P-II-1/6	1	
	0500	Senior Draftsman	Vacant		P-II-7/8	2	

R. H. DOIG, Public Service Commissioner

Crown Law Department, Perth, 26th February, 1969.

C.L.D. 481/66 V.2.

HIS Excellency the Governor in Council has cancelled the appointment of Douglas Dain of 27 Dean Road, Bateman as a Sworn Valuator under the Transfer of Land Act, 1893-1965.

C.L.D. 481/66, V.2.

HIS Excellency the Governor in Council has cancelled the appointment of Asbury Henry Gartrell of 55 Healy Road, Hamilton Hill as a Sworn Valuator under the Transfer of Land Act, 1893-1965.

W. J. ROBINSON, Under Secretary for Law.

## COMPANIES ACT, 1961-1966.

Crown Law Department, Perth, 24th February, 1969.

THE Hon. Minister for Justice, acting pursuant to section 11 of the Companies Act, 1961-1966, has appointed Rodney Michael Evans, Chartered Accountant of 18 Central Avenue, Swanbourne, to be an official liquidator, as from the 24th day of February, 1969.

W. J. ROBINSON, Under Secretary for Law.

Crown Law Department, Perth, 26th February, 1969.

C.L.D. 481/66, V.2.

THE Hon. Minister for Justice has appointed the following persons as Commissioners for Declarations under the Declaration and Attestations Act, 1913-1962:—

Allan Hamilton Aitken-Harvey.

John Mackintosh Blake—Claremont.

Allan Richard Briant-Ardross.

Donald Sidney Brooks—Wembley. Keith Worsley Clifton—Albany.

John Charles Stewart Coles-Karrinyup.

Brian Nelson Dean-Applecross.

John Gabell Green—Mount Lawley.

Hilton Bruce Herman-Alfred Cove.

Daryl James Napier—Dianella.

Laurence Donald Robertson—Nedlands. (Miss) Christine Robinson—South Perth. Neil Winston Svanberg—Katanning.

W. J. ROBINSON, Under Secretary for Law.

OFFENDERS PROBATION AND PAROLE ACT, 1963-1965.

Crown Law Department, Perth, 19th February, 1969.

C.L.D. 442/67.

HIS Excellency the Governor, acting with th advice and consent of Executive Council, has been pleased under the provisions of subsection (3) of section 6 and of subsection (3) of section 35 of the Offenders Probation and Parole Act, 1963-1965, the appoint the persons listed hereunder to be—

(a) honorary probation officers; and

(b) honorary parole officers-

Robert George Sinclair, 57 Hinemo Street, Kalgoorlie.

Robert Henry McIlwaine, Y.M.C.A Boulder Road, Kalgoorlie.

Thomas Bell Adams, 56 Killarney Stree Kalgoorlie.

Darcy Arthur Bromley, 2 Taylor Stree Esperance.

Kenneth Harold Byfield, 21 Hopetou Avenue, Northam.

Frederick Albert Killick, 6 Cody Stree Northam.

W. J. ROBINSON, Under Secretary for Law.

# LICENSING ACT, 1911.

Application for a Gallon License.

To the Licensing Court for the District of Murra in Western Australia:

I, NATALIE PATRICIA PEARCE, now residing a Lot 199, Charon Road, Falcon Bay in the said District of Murray, do hereby give notice that it my intention to apply at the next Quarterly Sittir of the Licensing Court for the said District for Gallon License, for the premises which I no occupy, situated at corner Thera Street and Spins way Parade, Falcon Bay.

Dated the 24th day of January, 1969.

N. PEARCE, Signature of Applicant.

## LICENSING ACT, 1911 (AS AMENDED).

Application for Restaurant License.

To the Licensing Court for the Metropolitan District in Western Australia:

I, ANNA MONSELLO, now residing at 309 Riverton Drive, Shelley, Business Proprietress, do hereby give notice that it is my intention to apply at the next Quarterly Sitting of the Licensing Court for the said District for a Restaurant License for the premises which I now occupy situated at 6 Helena Street, Midland.

Dated the 20th day of February, 1969.

A. MONSELLO, Signature of Applicant.

(John H. O'Halloran & Co., 89 St. George's Terrace, Perth, Solicitors for the Applicant.)

Electoral Department, Perth, 20th February, 1969.

File 237/67.

HIS Excellency the Governor in Executive Council has under the provisions of section 6 of the Electoral Act, 1907-1967, and section 34 of the Interpretation Act, 1918-1962—

- (1) cancelled the appointment of Thomas Harford Meyer as Electoral Registrar and Returning Officer for the Avon Electoral District as from the 11th February, 1969; and
- (2) approved of the appointment of William Beaumont White as Electoral Registrar and Returning Officer for the Avon Electoral District as from 11th February, 1969.

Dated this 20th day of February, 1969.

S. E. WHEELER, Chief Electoral Officer.

## HEALTH ACT, 1911-1968.

Department of Public Health, Perth, 20th February, 1969.

P.H.D. 197/67; Ex. Co. 432.

HIS Excellency the Governor in Executive Council has approved, pursuant to section 119 of the Health Act, 1911-1968, of the use by the City of Melville as a site for the disposal of rubbish and sewage, all that area as specified in the Schedule hereunder.

> W. S. DAVIDSON, Commissioner of Public Health.

## Schedule.

Part of Canning Location 28, Certificate of Title Volume 1176, Folio 321, on Plan 5032 as shown in red on the plan attached to P.H.D. file 197/67.

## HOSPITALS ACT, 1927-1955.

Medical Department, Perth, 19th February, 1969.

M.5856/57.

HIS Excellency the Governor in Executive Council has been pleased to appoint under the provisions of the Hospitals Act, 1927-1955, Mr. P. Le Boydre to be a member of the Wickepin Hospital Board of Management for the period ending 31st July, 1969, vice Mr. A. J. Blackman, resigned.

J. J. DEVEREUX, Under Secretary.

## HOSPITALS ACT, 1927-1955.

Medical Department, Perth, 19th February, 1969.

M.5311/59.

HIS Excellency the Governor in Executive Council has been pleased to appoint under the provisions of the Hospitals Act, 1927-1955 the following persons to be members of the Geraldton Regional Hospital Visiting and Advisory Committee for the period ending 31st December, 1969:—

Messrs. K. Philp, V. Askew, W. Heath, K. Foskew and Dr. M. Shanahan.

Mesdames A. Barker, J. Trautman and L. Schneider.

> J. J. DEVEREUX, Under Secretary.

## OPTOMETRISTS' ACT, 1940-1966.

IT is hereby notified for general information that the undermentioned persons have been registered under the above Act and are the holders of licenses to practise which are current to 31st December, 1969.

Abernethy, Clive Neville, c/o. Manning & Abernethy, 9 Point Street, Fremantle; 7th January, 1952; admitted under section 34 (i).

Abrahams, Harry Chaim Herschel, 98a Marine Terrace, Geraldton; 3rd May, 1963; admitted under section 35 (1).

Aspinall, Raymond Francis, 154 York Street, Albany; 11th November, 1948; admitted under section 35 (1).

section 35 (1).

Buckeridge, Richard Leonard, c/o. Mr. B. The Optician Pty. Ltd., c/o. Bairds Pty. Ltd., Ground Floor, Murray Street, Perth; 3rd July, 1941; admitted under section 34 (b).

Buckeridge, Stanley Richard, c/o. Mr. B. The Optician Pty. Ltd., c/o. Bairds Pty. Ltd., Ground Floor, Murray Street, Perth; 14th January, 1954; admitted under section 35 (1).

Castle Donald Thomas c/o. Mr. B. The Optician

Castle, Donald Thomas, c/o. Mr. B. The Optician Pty. Ltd., c/o. Bairds Pty. Ltd., Ground Floor, Murray Street, Perth; 24th July, 1941; admitted under section 34 (b).

Collie, Ronald Alexander, R. & I. Bank Building, 26 Queen Street, Fremantle; 13th July, 1950; admitted under section 35 (1).

Cutt, Alan Leonard, 63 Ardross Street, Applecross; 28th January, 1966; admitted under section 35

28th January, 1966; admitted under section 35 (1).

Dadd, John William Ronald, 399 Wellington Street, Perth; 29th May, 1941; admitted under section 34 (b).

Dallimore, George Henry, 449 Newcastle Street, West Perth; 24th July, 1941; admitted under

section 34 (b).

Dannell, Carl Sigfred Arthur, 16 Plaza Arcade, Perth; 3rd July, 1941; admitted under section 34 (b).

Dunkerton, Jasper Lavington, 40 Market Street, Fremantle; 24th July, 1941; admitted under section 34 (b).

Efford, William Charles Samuel, 124 Vincent Street, Beverley; 10th July, 1941; admitted under section 34 (b).

Elliott, John Charles, 12 Piccadilly Arcade, Perth;
3rd July, 1941; admitted under section 34 (b).

Ezeklel, Donald Frederick, 72 Barrack Street, Perth; 16th February, 1958; admitted under section 35 (1).

Ezekiel, Elias Menassah, 72 Barrack Street, Perth:

12th July, 1945; admitted under section 35 (a). Fist, Gordon John William, Associated Opticians Coy., 83 William Street, Perth; 8th July, 1941; admitted under section 34 (b).

Fist, Graham William, Associated Opticians Coy., 83 William Street, Pertin; 13th January, 1959; admitted under section 35 (1). Frost, Sydney Herbert Peyton, 41 Barrack Street,

Perth; 29th May, 1941; admitted under section

34 (b).
Fuller, Henry Joseph, 4 London Court, Perth; 4th May, 1949; admitted under section 35 (1).

Gollop, Herbert Samuel George, 16 Plaza Arcade, Perth; 15th January, 1949; admitted under section 35 (1).

Grottick, Ebenezer John, 28a Stirling Street, Bunbury; 8th February, 1951; admitted under section 35 (1).

Hogan, John Robertson, 3 Zimpels Arcade, Perth; 16th January, 1958; admitted under section 35 (1).

Holland. Alfred Walter, c/o. O.P.S.M. Spectacle Makers Pty. Ltd., 40 Ord Street, West Perth; 14th July, 1955; admitted under section 35 (1).

Holt, Frank, Suite 12, Kingsway Gardens, 38 Kings Park Road, West Perth; 13th August, 1954; admitted under section 35 (1).

Horridge, Bernard, 29 Newborough Street, North Scarborough; 5th December, 1967; admitted under section 35 (1).

Humphry, Oscar Farkasch, 254 St. George's Terrace, Perth; 5th January, 1959; re-admitted under section 35 (1).

Kane, Frederick, 156 Rokeby Road, Subiaco; 12th March, 1953; admitted under section 35 (1). Kannis, Theodore John, 574 Hay Street, Perth;

13th January, 1955; admitted under section 35 (1).

Kirkwood, kwood, John Graeme, 42 Glengariff Drive, Floreat Park; 28th February, 1967; admitted

under section 35 (1) (d) (i). Knapp, Digby Karl, 29 Terrace Arcade, Perth; 13th February, 1962; admitted under section 35 (1).

Knapp, Karl, 29 Terrace Arcade, Perth; 29th May,

1941; admitted under section 34 (b).

Lilleyman, Hugh James, 467 Albany Highway, Victoria Park; 3rd July, 1941; admitted under section 34 (b).

Lobb, Vivian John, 13 The Avenue, Midland; 6th August, 1941; admitted under section 34 (c). Louden, Murray David, c/o. Collie & Louden, R &I Bank Building, Queen Street, Fremantle; 20th January, 1961; admitted under section 34 (1) 34 (1).

Manning, Russell Wycliffe, Box 35, Post Office, Cottesioe; 12th June, 1941; admitted under section 34 (b).

Marchant, Ernest Francis, 120 Marine Terrace. Geraldton; 3rd July, 1941; admitted under section 34 (b).

Mazey, Clarence Conroy, 2 Harper Terrace, South Perth; 11th July, 1941; admitted under section 34 (b)

McArdle, Peter John, 842 Albany Highway, East Victoria Park; 23rd March, 1965; admitted under section 35 (1). Moffat, James, c/o. Sainken & Sainken, 633 Hay Street, Perth; 3rd July, 1941; admitted under

section 34 (b).

Moore, Ronald Dudley, 10 Sill Street, Bentley: 10th November, 1955; admitted under section 35 (1).

Morley, Vivian, Post Office Box 25, Narrogin; 12th May, 1949; admitted under section 35 (1).

Nainby, Horace Ferdinand Peace, 57 Keane Street, Peppermint Grove; 10th June, 1948; admitted under section 35 (1).

Nelson, Charles Milbank, 32 Forrest Place, Perth: 10th July, 1941; admitted under section 34 (b).

Noack, Donald Bruce, c/o. Yeates & Yeates, Mercantile Mutual Building, 179 St. George's Terrace, Perth; 9th December, 1954; admitted under section 35 (1).

Ogden, Ernest Albert Frank, 74 Commercial Street West, Mount Gambier, South Australia; 9th February, 1950; admitted under section 35 (1).

Owens, Lloyd Kenneth, c/o. Manning & Abernethy. 9 Point Street, Fremantle; 26th January, 1965; admitted under section 35 (1) (d).

Palassis, Theo Anthony, c/o. W. A. Opticians Associates, 574 Hay Street, Perth; 23rd February, 1962; admitted under section 35 (1).

Parry, Clifford Foster, 171 St. George's Terrace, Perth; 11th July, 1941; admitted under section

Pedersen, Kjeld Tingleff, Flat 18, 392 Stirling Highway, Cottesloe; 18th October, 1956; admitted under section 35 (1). Pidgeon, Walter Howard, 21a Floreat Forum, How-tree Place, Floreat Park; 11th January, 1962; admitted under section 35 (1).

Raiter, Solomon, c/o. Sainken & Sainken, 633 Hay Street, Perth; 10th January, 1957; admitted under section 35 (1).

Richards, Brian Antony, c/o. O.P.S.M. Spectacle Makers Pty. Ltd., 170 St. George's Terrace, Perth; 13th March, 1962; admitted under section 25 (1) tion 35 (1).

Robb, Peter Hall, c/o. Elliott & Elliott, 30 Market

Street, Fremantle; 8th October, 1953; admitted under section 35 (1).

Row, David Douglas, 2 Spencer Street, Bunbury; 25th October, 1966; admitted under section 35 (1).

Ryan, Martin Peter Doane, 32 Forrest Place, Perth; 29th May, 1941; admitted under section 34

Sainken, Benjamin, 37 William Street, Perth; 2nd September, 1949; admitted under section 22.

Sainken, Solomon, 633 Hay Street, Perth; 3rd July, 1941; admitted under section 34 (b).
Sayers, Arthur William, 12 Lifford Road, Floreat Park; 11th January, 1962; admitted under section 35 (1).

Secker, Raymond Philip, c/o. Elliott & Elliott, 19 Napoleon Street, Cottesloe; 28th September, 1965; admitted under section 35 (1).

Shackleton, Geoffrey Gordon, Post Office Box 47, Katanning; 9th December, 1954; admitted under section 35 (1).

Shilbury, John Ludwig, 134 Oxford Street, Leeder-ville; 9th January, 1952; admitted under section 35 (1).

Siggs, Frank Lancester, 70 Glenelg Avenue, Wembley Downs; 3rd July, 1941; admitted under section 34 (b)

Siggs, Leonard Oliver, Forrest Street, Collie; 11th July, 1941; admitted under section 34 (b). Sim, Ian Gordon, c/o. W. A. Opticians Associates, 574 Hay Street, Perth; 7th March, 1968; admitted under section 35 (1).

Smith, Edward Alfred Keith, c/o. Mr. B. The Optician Pty. Ltd., c/o. Bairds Pty. Ltd., Ground Floor, Murray Street, Perth; 24th July, 1941; admitted under section 34 (b).

Solly, Leopold Henry Albert, 26 Neville Street, Bayswater; 12th August, 1948; admitted under section 35 (1).

Steer, Geoffrey Colvin, 148 Stirling Terrace, Albany; 11th February, 1954; admitted under section 35 (1).

Stevens, Robert Bevan, 37 Ogilvie Road, Mt. Pleasant; 17th April, 1961; admitted under section 35 (1).

Summers, Charles George, c/o. C. M. Nelson, 32 Forrest Place, Perth; 30th May, 1963; admitted under section 35 (1).

Tidman, Mrs. Anna Elizabeth, 475 The Strand, Dianella; 22nd October, 1968 admitted under section 35 (1).

Tidman, Harold Charles, c/o. Laubman & Pank, 77 Barrack Street, Perth; 23rd May, 1967; admitted under section 35 (1).

Ure, William Henderson, c/o. Sainken & Sainken, 633 Hay Street, Perth; 12th July, 1951; admitted under section 35 (1).

Wende, Leslie Nathan, c/o. W. A. Opticians Associates, 574 Hay Street, Perth; 14th January, 1964; admitted under section 35 (1).

Williams, Thomas, c/o. Laubman & Pank, 12a Stephen Street, Bunbury; 23rd February, 1965; admitted under section 35 (1).

Willis, Ronald Frederick, 172a Scarborough Beach Road, Mt. Hawthorn; 3rd July, 1941; admit-ted under section 34 (b).

Wilmot, Frederick Richard Hiatt, Flat 10, 16 Hensman Street, South Perth; 28th February, 1967; admitted under section 35 (1).

Yeates, Frederick Charles Osborne, Mercantile Mutual, St. George's Terrace, Perth; 29th May, 1941; admitted under section 34 (b).

> W. E. ASPINALL, Registrar.

28th February, 1969.

### FREMANTLE PORT AUTHORITY ACT, 1902-1965.

Notice.

Application For Lease.

#### WHEREAS:

- (a) By virtue of the provisions of section 27 of the Fremantle Port Authority Act, 1902-1965, the Governor may, upon the recommendation of the Fremantle Port Authority, grant leases of any land vested in it by the Fremantle Port Authority Act, 1902-1965, for any term not exceeding twenty-one years, as yards or sites for ship-building, boat-building, storing of timber, coal, merchandise, or other property, or for the erection of workshops or foundries, or for other purposes connected with shipping, provided that no lease for a period exceeding three years shall be granted unless applications therefor have first been advertised in the Government Gazette for one calendar month, and in at least two insertions in a newspaper in at least two insertions in a newspaper published in Perth;
- (b) The Fremantle Port Authority has received from Independent Wool Dumpers Pty. Ltd. an application for a lease of the land more particularly known as being Lot 41A (and hachured red) on Fremantle Port Authority Plan No. 001-73A (which Plan may be inspected at the office of the Fremantle Port Authority at No. 1 Cliff Street, Fremantle) being portion of the land vested in the Fremantle Port Authority by the said Act for a term of twenty-one (21) years for storing of "merchandise or other property" (in connection with operations associated with or incidental to the making ready for shipment of wool and such other merchandise or property as the Authority in writing may approve) pursuant to provisions of the said section 27.

Now, therefore, this notice is advertised in compliance with the provisions of the said section 27.

Dated this 20th day of February, 1969

L. W. ROBERTSON, Acting Secretary Fremantle Port Authority.

## FREMANTLE PORT AUTHORITY ACT, 1902-1965.

Notice.

Application For Lease.

## WHEREAS:

- (a) By virtue of the provisions of section 27 of By virtue of the provisions of section 27 of the Fremantle Port Authority Act, 1902-1965, the Governor may, upon the recommendation of the Fremantle Port Authority, grant leases of any land vested in it by the Fremantle Port Authority Act, 1902-1965, for any term not exceeding twenty-one years, as yards or sites for ship-building, boat-building, storing of timber, coal, merchandise, or other property, or for the erection of workshops or foundries, or for other purposes connected foundries, or for other purposes connected with shipping, provided that no lease for a period exceeding three years shall be granted unless applications therefor have first been advertised in the Government Gazette for one calendar month, and in at least two insertions in a newspaper published in Perth;
- (b) The Fremantle Port Authority has received from Fremantle Dumpers Pty. Ltd. an application for a lease of the land more particularly known as being Lot 40A (and hachured red) on Fremantle Port Authority Plan No. 001-73 (which Plan may be inspected at the office of the Fremantle Port Authority at No. 1 Cliff

Street, Fremantle) being portion of the land vested in the Fremantle Port Authority by the said Act for a term of twenty-one (21) years for storing of "merchan-dise or other property" (in connection with operations associated with or incidental to the making ready for shipment of wool and such other merchandise or property as the Authority in writing may approve) pursuant to proassociated visions of the said section 27.

Now, therefore, this notice is advertised in compliance with the provisions of the said section 27.

Dated this 30th day of January, 1969.

L. W. ROBERTSON, Acting Secretary Fremantle Port Authority.

Fisheries Department, Perth, February 24th, 1969.

F. D. 52/50; Ex. Co. 415.

HIS Excellency the Governor in Executive Council has approved the appointment of Lyell Henry Donohue of Manjimup as an Inspector in an honorary capacity under the Fisheries Act, 1905-

> B. K. BOWEN, Director.

## GOVERNMENT LAND SALES.

THE undermentioned allotments of land will be offered for sale by public auction on the dates and at the places specified hereunder, under the provi-sions of the Land Act, 1933-1968, and its regulations.

Lot; Area; Upset Price.

WAGERUP.—Lot 91; 2a. 2r. 7p.; \$150 (a) (b).

Wednesday 12th March, 1969, at 11 a.m. at the Court House, Pinjarra.

- (a) Standard building.
- (b) Septic Tank Installation.

All improvements on the land offered for sale are the property of the Crown and shall be paid for as the Minister may direct, whose valuation shall be final and binding on the purchaser.

A limit of one lot per person will apply and for the purpose of this condition, husband and wife are deemed to be one.

Plans and further particulars of this sale may be obtained from the Lands Department, Perth.

> C. R. GIBSON. Under Secretary for Lands.

## FORFEITURES.

THE following leases have been forfeited under the Land Act, 1933-1968, for the reasons stated.

Dated this 28th day of February, 1969.

C. R. GIBSON, Under Secretary for Lands.

Name; Lease; District; Reason; Corres.; Plan. Engelke, H. J.; 347/15770; Kent Location 1840; non-payment of rent; 1807/63; 435/80E.3.

Gistinger, M.; 3647/153; Leonora Lot 541; nonpayment of rent; 8093/09; Townsite.

McDonald, L. G.; 3116/3826; Exmouth Lot 358; non-compliance with conditions; 3013/67; Townsite.

Petkovich, U.; 338/9097; Jurien Lot 158; non-compliance with conditions; 1940/66; Townsite.

#### RESERVES.

Department of Lands and Surveys, Perth, 28th February, 1969.

HIS Excellency the Governor in Executive Council has been pleased to set apart as Reserves the land described in the schedule below for the purposes therein set forth.

Corres. 2552/66.

BENCUBBIN.—No. 29658 (Site for Saleyards) Lot No. 237 (3 acres 3 roods 18 perches). (Original Plan 11153, Plan Bencubbin Townsite.)

Corres. 2085/63.

BOYUP BROOK.—No. 29643 (Public Recreation), Lot No. 338, formerly Boyup Brook Lots 164 to 167 (inclusive) and closed roads (1 acre 1 rood 7.6 perches). (Diagram 72140, Plan Boyup Brook Townsite.)

Corres. 2681/65.

BUNBURY.—No. 29637 (Public Recreation), Lot No. 497, formerly portion of Leschenault Location 26 and being lot 65 on L.T.O. Diagram 31953 (1 acre 0 roods 16.8 perches). (Plan Bunbury, Sheet

Corres. 2360/63.

BUNBURY.—No. 29677 (Site for Pensioners' Cottages), Lot No. 499, formerly portion of Leschenault Location 26 and being lot 217 on L.T.O. Diagram 36075 (3 roods 29.8 perches). (Plan Bunbury, Sheet 1.)

Corres. 625/50.

COCKBURN SOUND.—No. 29659 (Pipe Line), (about 9 acres). Location No. 2145 (Pian 341D/40 C.3.

Corres. 275/66.

DUNSBOROUGH.—No. 29627 (Public Recreation), Lot Nos. 175 and 176, formerly portion of Duns-borough Suburban Lots 10 and 11 and being lots 48 and 49 on L.T.O. Diagram 32719 (3 roods 37.4 perches). (Plan Dunsborough.)

Corres. No. 2731/63.

EXMOUTH.—No. 29667 (Site for Customs House), Lot No. 354 (1 rood 19.7 perches). (Plan Exmouth Townsite.)

Corres. 2018/61.

HAY.—No. 29660 "Kent River Water Catchment Area". Description of Land: The Land shown coloured red on Miscellaneous Plan No. 426. (Plan 452C/40 and 452D/40.)

Corres. 4194/68.

KUKERIN.-No. 29665 (Government Requirements (Main Roads Department)), Lot Nos. 76 and 77 (2 roods). (Plan Kukerin Townsite.)

Corres. 2283/64.

MOORA.—No. 29638 (Public Recreation), Lot No. 369, formerly portion of Moora Suburban Lots 28 and 30 and being lots 133 and 134 on L.T.O. Plan 8271 (1 rood 23.7 perches). (Plan Moora Central.)

Corres. 1376/66.

KWINANA.-No. 29626 (Public Recreation), Lot No. 124, formerly portion of Cockburn Sound Location 241 and being part of the land on L.T.O. Diagram 3778 (9 acres 3 roods 39 perches). (Diagram 72820, Plan F202-4, F218-4.)

Corres. 104/69.

NANNUP.—No. 29633 (Government Requirements) Lot No. 245, formerly portion of Nannup Lot 142 (1 acre 2 roods 1.4 perches). (Plan Nannup Town-

Corres. 3016/68.

NANNUP.—No. 29634 (Water Supply), Lot No. 246, formerly portion of Nannup Lot 142 and being lot 10 the subject of L.T.O. Diagram 28591 (3 roods 13.6 perches). (Plan Nannup Townsite.)

Corres. 2523/59.

NELSON.—No. 29664 (Use and Requirements of the Conservator of Forrests), Location No. 12957 (91 acres 3 roods 35 perches). (Diagram 72496. Plan 438 A/40 C.3.)

NUNGARIN.—No. 29653 (Shire Office Site), Lot No. 203 (1 rood 32.4 perches). (Diagram 72795, Plan Nungarin Townsite.)

Corres. 228/69.

PEMBERTON.—No. 29652 (Use and Requirements of the Government Employees Housing Authority), Lot No. 153 (1 rood). (Plan Pemberton Townsite.)

Corres. 2958/68.

PLANTAGENET.—No. 29669 (Bore Site), Location No. 7122 (about 1 rood 24 perches). (Plan 457B/40.)

Corres. No. 3734/68.

RAVENSTHORPE.—No. 29650 (Use and Requirements of the Shire of Ravensthorpe), Lot No. 227 (1 rood 8 perches). (Plan Ravensthorpe, Sheet 1.)

Corres. 1542/66.

SWAN.—No. 29630 (Drainage), Location No. 8382, formerly portion of Swan Location 33 and being the portion coloured blue and marked "Drain Reon L.T.O. Plan 9015 (1 rood 1.7 perches). (Plan 1 D/20 NE.)

Corres. 3919/65.

SWAN.—No. 29635 (School Site), Location No. 8384, formerly portion of Swan location M1 and being lot 30 on L.T.O. Plan 440 (9 acres 0 roods 26 perches). (Plan P140-4, P141-4.)

Corres. 747/63.

SWAN.—No. 29639 (Public Recreation), Location No. 3379, formerly portion of Swan Location V and being lot 270 on L.T.O. Plan 7935 (3 roods 34.3). (Plan D 140-4.)

Corres. 717/67.

WELLINGTON.—No. 29628 (Public Recreation), Location No. 5056, formerly portion of Wellington Location 42 and 942 and being lot 9 on L.T.O. Diagram 34501 (11 acres 2 roods 18 perches). (Plan 383 D/40 A.4.)

Corres. 1467/65.

WELLINGTON.—No. 29631 (Trigonometrical Station), Location No. 5002, formerly portion of 29631 (Trigonometrical Wellington Location 3140 (1 acre). (Diagram 71962, Plan 410 B/40 D.1.)

C. R. GIBSON, Under Secretary for Lands.

## AMENDMENT OF RESERVES.

Department of Lands and Surveys, Perth, 28th February, 1969.

HIS Excellency the Governor in Executive Council has been pleased to approve, under section 37 of the Land Act, 1933-1968, as follows:—

Corres. 2767/98, V2.—Of the amendment of Reserve No. 931 (Plantaganet Location 104A) to exclude Plantagenet Location 7122 and of its area being reduced to about 48 acres 2 roods 35 perches accordingly. (Plan 457B/40.)

Corres. 10144/04.—Of the amendment of Reserve No. 965 (Swan Location 5666) "Travellers and Stock" to exclude Swan Location 8215 as surveyed and shown on Lands and Surveys Diagram 73439 and of its area being reduced to about 403 acres 1 rood 7 perches accordingly. (Plan 31/80 E3.)

Corres. 3855/94, V2.—Of the amendment of Reserve No. 2779 (Esperance District) "Resting Place for Travellers and Stock" to agree with recalculation, and of its area being decreased to 348 acres 0 roods 21 perches accordingly. (Plan 423/80 D.3.)

Corres. 6332/02.—Of the amendment of Reserve No. 9656 (Fitzroy District) "Natives" to comprise an area of about 2376 acres to agree with survey. (Plan 129/300.)

Corres. 1360/16.—Of the amendment of Reserve No. 16437 (Manjimup Lot 474 and Nelson Location 7376) "Government Requirements (Forests Department)" to include Manjimup Lot 681 as surveyed and shown on Lands and Surveys Diagram 73336 and of its area being increased to about 45 acres 2 roods 18 perches accordingly. (Plan Manjimup Townsite.)

Corres. 3779/18.—Of the amendment of Reserve No. 16967 (Nungarin Lots 134, 142 and 156) "Racecourse and Recreation" to exclude portion of Nungarin Lot 203 as surveyed and shown on Lands and Surveys Diagram 72795 and of its area being reduced to 91 acres 0 roods 3 perches accordingly. (Plan Nungarin Townsite.)

Corres. 6518/11.—Of the amendment of Reserve No. 19870 (Nungarin Lot 133) "Agricultural Hall Site" to exclude portion of Nungarin Lot 203 as surveyed and shown on Lands and Surveys Diagram 72795 and of its area being reduced to 0 acres 1 rood 16 perches accordingly. (Plan Nungarin Townsite.)

Corres. 6801/49.—Of the amendment of Reserve No, 23050 (Pemberton Lots 72 and 153) "School Quarters" to exclude Pemberton Lot 153 and of its area being reduced to 0 acres 1 rood 0 perches accordingly. (Plan Pemberton Townsite.)

Corres. 135/45.—Of the amendment of Reserve No. 23122 (Manjimup Lot 443) "Conservation of Flora" to exclude Manjimup Lot 681 as surveyed and shown on Lands and Surveys Diagram 73336 and of its area being decreased to 3 acres 0 roods 37 perches accordingly. (Plan Manjimup Townsite.)

Corres. 4567/51.—Of the amendment of Reserve No. 23434 (Manjimup Lots 551 and 568) "Fire Brigade Purposes" to exclude Manjimup Lot 568 and of its area being reduced to 0 acres 1 rood 0 perches accordingly. (Plan Manjimup Townsite.)

Corres. 625/50.—Of the amendment of Reserve No. 23793 (Cockburn Sound Location 1724) "Government Requirements" to exclude Cockburn Sound Location 2145 and of its area being decreased to about 122 acres 1 rood 10 perches. (Plan 341D/40, B.3.)

Corres, 583/62.—Of the amendment of Reserve No. 26531 (Canning Location 1890) "Recreation" to include Canning Location 2190 (formerly portion of Canning Locations 579 and 649 and being lot 21 on L.T.O. Plan 8600) and of its area being increased to 2 acres 1 rood 7 perches accordingly. (Plan Kalamunda, Sheet 2.)

Corres. 8958/06.—Of the amendment of Reserve No. 26818 (at Derby) "Harbour Works" to include Derby Lots 638 and 639 and of its area being increased to about 422 acres 3 roods 26 perches accordingly. (Plan Derby Townsite.)

Corres. 2307/66.—Of the amendment of Reserve No. 28230 (Plantagenet Locations 6964 and 6968) "Conservation of Flora", to comprise Plantagenet Locations 6964 and 6968 as surveyed and shown on Lands and Surveys Diagram 73209 and of its area being reduced to 7 acres 1 rood 35 perches accordingly. (Plan 452C/40 E.4.)

C. R. GIBSON, Under Secretary for Lands.

# CANCELLATION OF RESERVES.

Department of Lands and Surveys, Perth, 28th February, 1969.

HIS Excellency the Governor in Executive Council has been pleased to approve, under section 37 of the Land Act, 1933-1968, as follows:—

Corres. 2573/11.—Of the cancellation of Reserve No. 13576 (Kyarra District) "Water Supply". (Plan 60/300.)

Corres, 2785/18.—Of the cancellation of Reserve No. 17018 (Warramboo District) "Water and Timber (Rabbit Department)". (Plan 55/300.)

Corres. 2786/18.—Of the cancellation of Reserve No. 17019 (Warramboo District) "Water and Timber (Rabbit Department)". (Plan 55/300.)

Corres, 2787/18.—Of the cancellation of Reserve No. 17020 (Warramboo District) "Water and Timber (Rabbit Department)". (Plan 54/300.)

Corres. 2788/18.—Of the cancellation of Reserve No. 17021 (Warramboo District) "Water and Timber (Rabbit Department)". (Plan 54/300.)

Corres. 2789/18.—Of the cancellation of Reserve No. 17022 (Warramboo District) "Water and Timber (Rabbit Department)". (Plan 54/300.)

Corres. 2790/18.—Of the cancellation of Reserve No. 17023 (Warramboo District) "Water and Timber (Rabbit Department)". (Plan 54/300.)

Corres. 2791/18.—Of the cancellation of Reserve No. 17024 (Kyarra District) "Water and Timber (Rabbit Department)". (Plan 54/300.)

Corres. 2792/18.—Of the cancellation of Reserve No. 17025 (Kyarra District) "Water and Timber (Rabbit Department)". (Plan 221/80.)

Corres. 2793/18.—Of the cancellation of Reserve No. 17026 (Kyarra District) "Water and Timber (Rabbit Department)". (Plan 221/80.)

Corres. 2794/18.—Of the cancellation of Reserve No. 17027 (Kyarra District) "Water and Timber (Rabbit Department)". (Plan 59/300.)

Corres. 2795/18.—Of the cancellation of Reserve No. 17028 (Kyarra District) "Water and Timber (Rabbit Department)". (Plan 59/300.)

Corres. 2796/18.—Of the cancellation of Reserve No. 17029 (Kyarra District) "Water and Timber (Rabbit Department)". (Plan 59/300.)

Corres, 2797/18.—Of the cancellation of Reserve No. 17030 (Kyarra District) "Water and Timber (Rabbit Department)". (Plan 59/300.)

Corres. 2798/18.—Of the cancellation of Reserve No. 17031 (Kyarra District) "Water and Timber (Rabbit Department)". (Plan 60/300.)

Corres. 2799/18.—Of the cancellation of Reserve No. 17032 (Kyarra District) "Water and Timber (Rabbit Department)". (Plan 60/300.)

Corres. 2800/18.—Of the cancellation of Reserve No. 17033 (Kyarra District) "Water and Timber (Rabbit Department)". (Plan 60/300.)

Corres. 2360/63.—Of the cancellation of Reserve No. 27197 (Bunbury Lot 450) "Pensioners' Cottages Site". (Plan Bunbury, Sheet 3.)

Corres. 536/68.—Of the cancellation of Reserve No. 29505 (Cockburn Sound Location 2120) "Use and Requirements of the Metropolitan Region Planning Authority". (Plan F249-4, R9-4.)

> C. R. GIBSON, Under Secretary for Lands.

# CHANGE OF PURPOSE OF RESERVE No. 19226.

Department of Lands and Surveys, Perth, 28th February, 1969.

Corres. 1574/26.

HIS Excellency the Governor in Executive Council has been pleased to approve, under section 37 of the Land Act, 1933-1968, of the purpose of Reserve No. 19226 (Wyalkatchem Lot 56) being changed from "Salvation Army" to "Kindergarten Site". (Plan Wyalkatchem Townsite.)

C. R. GIBSON, Under Secretary for Lands.

INDUSTRIAL DEVELOPMENT (RESUMPTION OF LAND) ACT, 1945-1960.

Cancellation of Dedication of Land.

Department of Lands and Surveys, Perth, 28th February, 1969.

Corres. 1376/66.

HIS Excellency the Governor in Executive Council has been pleased to approve, under section 11 of the Industrial Development (Resumption of Land) Act, 1945-1960, of the cancellation of the dedication to the purposes of the said Act of portion of Cockburn Sound Location 241 and being part of the

land on Diagram 3778 and being the whole of the land comprised in Certificate of Title Volume 1230, Folio 320. (Plans F202-4, F218-4.)

C. R. GIBSON, Under Secretary for Lands.

INDUSTRIAL DEVELOPMENT (RESUMPTION OF LAND) ACT, 1945-1960.

Dedication of Land.

Department of Lands and Surveys, Perth, 28th February, 1969.

HIS Excellency the Governor in Executive Council has been pleased to approve, under section 11 of the Industrial Development (Resumption of Land) Act, 1945-1960, as follows:—

Corres. 282/69.—Of the dedication to the purposes of the said Act of the land described hereunder:—

Portion of Cockburn Sound Location 244 and being Lot 44 on Plan 5155 being the whole of the land comprised in Certificate of Title Volume 1125, Folio 438. (Plan F249-4.)

Corres. 1376/66.—Of the dedication to the purposes of the said Act of the land described here-under:—

Kwinana Lot 123 as surveyed and shown on Lands and Surveys Diagram 72820 (formerly portion of Cockburn Sound Location 241 and being part of the land on L.T.O. Diagram 3778). Area 17 acres 2 roods 19 perches. (Plan F218-4.)

C. R. GIBSON, Under Secretary for Lands.

#### LOTS OPEN FOR SALE.

Department of Lands and Surveys, Perth, 28th February, 1969.

IT is hereby notified, for general information, that the undermentioned lots are now open for sale or leasing under the conditions specified, by public auction, as provided by the Land Act, 1933-1968, at the following upset prices or capital values:—

Applications to be lodged at Perth.

Corres. 7354/51.

Conditions; Nos. of Lots; Upset Prices; Remarks.

ONGERUP.—Town; 156 and 169; \$200 each; Residential purposes only.

Subject to the following conditions:-

The purchaser of the lot shall erect therein a residence to comply with local authority bylaws within two years from the date of sale. Failure to comply with this condition will render the license forfeitable. A transfer of the license will not be approved and a Crown Grant of the lot will not be issued until the purchaser has complied with the building condition, or has produced evidence that foundations for a building approved by the local authority have been erected and, also, that evidence has been produced to the local authority that it is intended to complete the building without delay.

Plans showing the arrangement of the lots referred to are now obtainable at this office.

C. R. GIBSON, Under Secretary for Lands.

## NOW OPEN.

Port Hedland Lot 1025.

Department of Lands and Surveys, Perth, 28th February, 1969.

Corres. 2361/67.

HIS Excellency the Governor in Executive Council has been pleased to approve, under section 45A of the Land Act, 1933-1968, of Port Hedland Lot

1025 being made "Now Open" for sale in fee simple for "Industrial Purposes" at the purchase price of \$22 and subject to the payment for improvements at valuation, in cash, should the successful applicant be other than the owner of such improvements.

Applications, accompanied by a deposit of \$2.20 must be lodged at the Department of Lands and Surveys, Perth.

Balance of purchase money shall be paid within twelve months from the date of approval of the application by four quarterly instalments on the first days of January, April, July and October.

If there are more applications than one for the lot, the application to be granted will be decided by the Land Board.

(Plan Port Hedland Regional, Sheet 5.)

C. R. GIBSON, Under Secretary for Lands.

#### NOW OPEN.

Seabird Lots.

Department of Lands and Surveys, Perth, 28th February, 1969.

Corres. 3769/65.

HIS Excellency the Governor in Executive Council has been pleased to approve, under section 45A of the Land Act, 1933-1968, of the Seabird Lots shown hereunder being made "Now Open" for sale in fee simple for "Residential Purposes" at the respective purchase prices shown and subject to the payment for improvements at valuation, in cash, should the successful applicant be other than the owner of such improvements, and the following Conditions:—

The purchaser of the lot shall erect thereon a residence, to comply with local authority by-laws within two years from the date of sale. Failure to comply with this condition will render the license forfeitable. A transfer of the license will not be approved and a Crown Grant of the lot will not be issued until the purchaser has complied with the building condition, or has produced evidence that foundations for a building approved by the local authority have been erected and, also, that evidence has been produced to the local authority that it is intended to complete the building without delay.

Applications, accompanied by a deposit of ten per cent. of the purchase money, must be lodged at the Department of Lands and Surveys, Perth.

Balance of purchase money shall be paid within twelve months from the date of approval of the application by four quarterly instalments on the first days of January, April, July and October.

If there are more applications than one for the lot, the application to be granted will be decided by the Land Board.

Lot No.	Purchase Price.	File No.
4	\$800	3769/65
5	\$800	3779/68
6	\$800	3780/68
7	\$800	3781/68
	\$700	3782/68
8 9	\$1,500	4531/65
10	\$700	3783/68
12	\$700	1674/68
13	\$750	1675/68
14	\$750	3784/68
16	\$700	3786/68
17	\$700	3787/68
18	\$700	3788/68
20	\$650	3789/68
46	\$700	3798/68
59	\$800	3804/68
61	\$800	3806/68
62	\$800	3807/68
63	\$800	3808/68
65	\$800	225/68
		,

(Plan Leschenault 40, Sheet 2.)

C. R. GIBSON, Under Secretary for Lands.

## APPLICATION FOR LEASING.

Business Purposes.

Kununurra Townsite.

Department of Lands and Surveys, Perth, 28th February, 1969.

Corres. 2811/59, V.2.

APPLICATIONS are invited under section 117 of the Land Act, 1933-1968, for the leasing of Kununurra Lots 549 to 554 (inclusive) and 561 to 566 (inclusive) for "Business Purposes Only" for a term of five (5) years at an annual rental of \$30 each, subject to a service charge of \$850 per lot and the following conditions:—

- (a) The land shall not be used for any purpose other than "Business Purposes Only" without the prior approval in writing of the Minister for Lands.
- (b) The lessee shall not without the previous consent in writing of the Minister for Lands assign, transfer, mortgage, sublet or part with the possession of the demised land.
- (c) The land shall be occupied and used by the lessee for the purpose specified within six months of the date of approval of the lease and thereafter will be continuously so used to the satisfaction of the Minister.
- (d) All buildings, erections, paving, drainage and other works shall be to the approval of the Local Authority and the lessee shall perform, discharge and execute all requisitions and works unto the demised land as are or may be required by any local or public authority operating under any statute by-law or regulation.
- (e) Compensation shall not be payable to the lessee in respect of any improvements effected by him on the demised land and remaining thereon at the expiration or earlier determination of the lease.
- (f) The successful applicant may apply for the land to be made available for freehold purchase after the expiration of the first two years provided the improvement condition has been fulfilled to the satisfaction of the Minister for Lands.

Applications accompanied by a deposit of \$18.50 must be lodged at the Department of Lands and Surveys on or before Wednesday 26th March, 1969. If more applications than one are received the application to be granted will be determined by the Land Board.

(Plan Kununurra Townsite.)

C. R. GIBSON, Under Secretary for LLands.

# AMENDMENT AND REDESCRIPTION OF BOUNDARIES.

Department of Lands and Surveys, Perth, 28th February, 1969.

HIS Excellency the Governor in Executive Council has been pleased to approve, under section 10 of the Land Act, 1933-1968, as follows:—

## Kulin Townsite.

Corres. 5614/13, V6.—Of the amendment and redescription of the boundaries of Kulin Townsite to comprise the area described in the schedule hereto.

# Schedule.

All that portion of land bounded by lines starting from the northeastern corner of Kulin Town Lot 105 and extending southerly along eastern

boundaries of that lot and lots 173, 123, 254 and 165 and onwards to the northern boundary of Williams Location 9833; thence westerly along that boundary and northern boundaries of locations 7583, 11884 and 9012 to a point situate in prolongation southerly of the eastern boundary of location 13765; thence northerly to and along that boundary and onwards to the northern side of Road Number 7132; thence easterly along that side and southeasterly along the northeastern side of High Street to the western corner of Kulin Lot 260; thence northeasterly and southeasterly along boundaries of that lot to the northwestern side of Road Number 5362; thence generally northeasterly along that side to a point situate in prolongation westerly of the southern boundary of Avon Location 14465 and thence easterly to and along that boundary to the starting point. (Public Plans Kulin Townsite and 377/80.)

#### Southern Cross Townsite.

Corres. 58/90, V3.—Of the amendment and redescription of the boundaries of Southern Cross Townsite to comprise the area described in the schedule hereto.

#### Schedule.

All that portion of land bounded by lines start. ing from the northwestern corner of Yilgarn Locafrom 55 and extending easterly along the northern boundary of that location to the southerr corner of location 11; thence northeasterly along southeastern boundaries of that location and southeastern boundaries of that location and loca-tion 13 and onwards to the western boundary or Yilgarn Agricultural Area Lot 17; thence south-erly and southeasterly along boundaries of that lot and southeasterly to and along the south-western boundary of lot 18 and onwards to the westernmost southwestern corner of lot 11; thence southeasterly and easterly along boundaries of that westernmost southwestern corner of lot 11; thence southeasterly and easterly along boundaries of that lot and easterly along the southern boundary of lot 10 to a point situate in prolongation northerly of the western boundary of lot 73; thence southerly to and along that boundary and onwards to a point situate in prolongation westerly of the northern boundary of Southern Cross Town Lot 605; thence easterly to and along that boundary and onwards to the northwestern corner of Yilgarn Agricultural Area Lot 74; thence southerly along the westernmost western boundary of that lot to the northernmost northwestern corner of Miners Homestead Lease 78; thence southerly westerly, again southerly and generally easterly along boundaries of that lease to the southernmost southwestern corner of Yilgarn Agricultura Area Lot 74 aforesaid; thence east-southeasterly along the southern boundary of that lot and onwards to the southwestern corner of lot 4; thence southerly to and along western boundaries of lot 88 and 76 and onwards to the northeastern boundary and onwards to the northeastern boundary of Jilbadj Location 229; thence northwesterly along that boundary and northeastern boundaries of location 292 and Part Reserve 8849 to a point situation prolongation westerly of the southern houndary boundary and northeastern boundaries of location 292 and Part Reserve 8849 to a point situation prolongation westerly of the southern boundary of Southern Cross Town Lot 728; thence westerly 50 chains along that prolongation; thence 322 degrees 9 minutes to the easternmost southeastern boundary of Yilgarn Location 67 (Riffic Range); thence northeasterly, northwesterly and southwesterly along boundaries of tha location to a point situate in prolongation easterly of the southern boundary of location 38; thence westerly to the southeastern corner of that location; thence northerly along it eastern boundary and onwards to the southern boundary of location 7 and thence easterly and northerly along boundaries of that location to the starting point. (Public Plans Southern Cross Town starting point. (Public Plans Southern Cross Town site, 36/80.)

> C. R. GIBSON, Under Secretary for Lands.

LAND ACT, 1933-1968.

Naming of Streets.

Shire of Nyabing-Pingrup.

Department of Lands and Surveys, Perth, 28th February, 1969.

Corres. 4089/68.

IT is hereby notified for general information that His Excellency the Governor in Executive Council has been pleased to approve, under section 10 of the Land Act, 1933, of the naming of streets as set out in the schedule hereunder.

C. R. GIBSON, Under Secretary for Lands.

#### Schedule.

(a) The road commencing at the northwestern corner of Nyabing Lot 9 and extending southwards along the western boundary of said lot to and along the western boundary of lot 22, and along the western boundary of lot 82 and to and along the western boundary of lot 95 to the lastmentioned lot's southwestern corner, from Richmond Street to Cronin Street, being named Jury Street.

(b) The road commencing on the eastern boundary of lot 98 and extending eastwards along part of the northern boundary of lot 51 and the northern boundary of lot 70 to the lastmentioned lot's northeastern corner, being named Hobley Street.

(Public Plan Nyabing Townsite.)

LAND ACT, 1933-1968.

Naming and Change of Names of Streets.
Shire of Mundaring.

Department of Lands and Surveys, Perth, 28th February, 1969.

Corres. 406/68.

IT is hereby notified for general information that His Excellency the Governor in Executive Council has been pleased to approve, under section 10 of the Land Act, 1933, of the naming and change of names of streets as set out in the schedule hereunder.

C. R. GIBSON, Under Secretary for Lands.

## Schedule.

- (1) Naming of Streets.
  - (a) The road along the southern boundaries of Swan Locations 6248 and 6249 and through Location 5460 from the southwestern corner of said Locations 6248 to Road No. 1784 on the eastern boundary of Location 5460 being named Keenan Road.
  - (b) Road No. 3502 from the northern boundary of Swan Location 1612 to Park Road on its southwestern boundary being named Flora Road.
- (2) Change of Name of Street.

Present Name; Description; New Name.

Justian Road; Along the western boundaries
of Sawyers Valley Lots 104 and 107; Sawyers Road.

(Public Plans Sawyers Valley, 1 B/20 S.W., 1 B/20 S.E.)

LAND ACT, 1933-1968.
Change of Street Names.
Department of Lands and Surveys,
Perth, 28th February, 1969.

IT is hereby notified for general information that His Excellency the Governor in Executive Council has been pleased to approve, under section 10 of the Land Act, 1933-1968, as follows:—

# Shire of Tammin.

Corres. 343/55.—Of the name of Rogers Way as surveyed and shown on Lands Titles Office Plan 9121 being changed to Nottage Way. (Public Plan Tammin Townsite.)

## Shire of Cockburn.

Corres. 3614/54.—Of the name of Prinsep Road from the southern corner of Jandakot Agricultural Area Lot 168 and extending northeasterly along the southeastern boundary of said lot to the southwestern boundary of the land subject of Lands Titles Office Plan 7585 being changed to Launders Street. (Public Plan 341A/40.)

Corres. 11249/02.—Of the change of names of streets as set out in the schedule hereunder.

### Schedule.

Present Name; Description; New Name.

Railway Parade; from Rockingham Road at the southwestern corner of lot 9 of Cockburn Sound Location 561 (Lands Titles Office Plan 3488) and extending eastwards along the southern boundaries of said lot, lots 10 to 15 inclusive and lots 17 and 16 to a line from the easternmost corner of the lastmentioned lot to the northernmost northeastern corner of lot 32; Reserve Road.

Railway Parade; from a line in prolongation eastwards of the southern boundary of lot 16 (Plan 3488) and extending eastwards along the northeastern boundary of lot 32 (Plan 3176) and along the northern boundaries of lots 33, 34 and 35 to the lastmentioned lot's northeastern corner; Railway Crescent.

Aumerle Way; from Doolette Street at the northwestern corner of lot 291 of Cockburn Sound Location 561 (Plan 8479) and extending eastward along the northern boundaries of said lot, lots 372 to 379 inclusive (Diagrams 32794 and 32795) to the lastmentioned lot's northeastern corner; Vernon Place.

(Public Plans F105-4 F106-4.)

C. R. GIBSON, Under Secretary for Lands.

## LOCAL GOVERNMENT ACT, 1960-1968. Closure of Roads.

WHEREAS the University of Western Australia and the Minister for Lands, being the owners of the land over or along which the undermentioned road extends have applied to the City of Perth to close the said road which is more particularly described hereunder, that is to say:—

City of Perth.

Corres. 3485-63.

P.594. Those portions of Park Road, (plus widening), now surveyed and shown bordered blue and bordered green on Lands and Surveys Diagram 73072. (Plan P235-4.)

WHEREAS the Minister for Lands, being the owner of the land over or along which the undermentioned road extends has applied to the Town of Boulder to close the said road which is more particularly described hereunder, that is to say:—

Town of Boulder.

Corres. 2515/68.

B.759. The surveyed way along the northern boundaries of Kalgoorlie Lots 1590 to 1593 (inclusive); from the northwestern corner of Lot 1590 to the northeastern corner of Lot 1593. (Plan Kalgoorlie Boulder, Sheet 2.)

WHEREAS we, Thomas MacLennan Henderson, Pamela Rae Henderson and Maurice Same, being the owners of the land over or along which the undermentioned road extends have applied to the Shire of Cunderdin to close the said road which is more particularly described hereunder, that is to say:—

Cunderdin.

Corres. 2420/37.

C.709. (a) The surveyed road along part of the Southern boundary of Avon Location 19351, through the location and along part of its northern boun-

dary; from the southwestern corner of Location 19351 to the northeastern corner of the said location

(b) The surveyed road along part of the eastern boundary of Location 22875; from the road described in paragraph (a) above to the southwestern alignment of Road No. 12249. (Plan 26A/40 B.1.)

WHEREAS the Minister for Lands, being the owner of the land over or along which the undermentioned road extends has applied to the Shire of Goomalling to close the said road which is more particularly described hereunder, that is to say:—

#### Goomalling.

Corres. 13630/03.

G.510. The unsurveyed road along the northern boundary of Goomalling Lot 372; from the western alignment of Hoddy Street to the eastern alignment of Lockyer Street. (Plan Goomalling Townsite)

WHEREAS the Minister for Lands, being the owner of the land over or along which the undermentioned road extends has applied to the Shire of Kwinana to close the said road which is more particularly described hereunder, that is to say:—

#### Kwinana.

Corres. 4135/65.

K.622. All that portion of Road No. 4029 situated eastward of the western boundary of Kwinana Lot M1044—Lands and Surveys Diagram 72969. (Plan F234-4.)

WHEREAS John Pittendreigh, Charles Pittendreigh and David Bruce Pittendreigh, being the owners of the land over or along which the undermentioned road extends have applied to the Shire of Manjimup to close the said road which is more particularly described hereunder, that is to say:—

## Manjimup.

Corres. 4680/47.

M.733. The surveyed road along part of the eastern boundary of Nelson Location 7310; from the southern boundary of location 6684 to the southeastern corner of said location 7310 as now comprised in Nelson Location 12774—Original Plan No. 10758. (Plan 443/80 D.1.)

WHEREAS Lloyd Heatly Hall, Neil Robert Hall, Richard George Tuthill, Pantelis Nicolaou, Guiseppe Filippone and Pasquale Pedulla, being the owners of the land over or along which the undermentioned road extends have applied to the Shire of Manjimup to close the said road which is more particularly described hereunder, that is to say:—

## Manjimup.

Corres. 2608/63.

M.724. (a) The surveyed road along the western boundary of Nelson Location 5677 and onward to and along the eastern boundaries of locations 9076, 9077 and part of the eastern boundary of location 9171; from the southwestern corner of location 5677 to a northeastern boundary of location 9171.

(b) The surveyed road along part of the western boundary of location 9596; from the southwestern corner of location 9596 to the prolongation north-eastward of the northwestern boundary of location 9600. (Plan 439 C/40 E.4.)

WHEREAS the Minister for Lands, being the owner of the land over or along which the undermentioned road extends has applied to the Shire of Ravensthorpe to close the said road which is more particularly described hereunder, that is to say:—

# Ravensthorpe.

Corres. 12767/00.

R.65. That portion of Spence Street, Ravensthorpe along the northern boundaries of Lots 400

to 403 (inclusive); from the northwestern corner of Lot 400 to the northeastern corner of Lot 403 (Plan Ravensthorpe, Sheet 1.)

And whereas the Council has assented to the said applications; and whereas the Governor ir Executive Council has approved these requests; i is hereby notified that the said roads are hereby closed.

C. R. GIBSON, Under Secretary for Lands.

## LOCAL GOVERNMENT ACT, 1960-1968.

Department of Lands and Surveys, Perth, 28th February, 1969.

IT is hereby declared that, pursuant to the resolution of the Shire of Augusta-Margaret River passed at a meeting of the Council held on or about 8th February, 1966, the undermentioned lands have been set apart, taken, or resumed under section 17 of the Public Works Act, 1902 for the purpose of a new road, that is to say:—

Augusta-Margaret River.

502/66 (R.2407).

Road No. 13765:

- (a) Extension. A strip of land one chair wide, leaving the northern terminus of the present road on the southwestern boundary of Sussex Location 3092 and extending, as surveyed, northwestern, along part of the southwestern boundary of the said location to its northwestern corner.
- (b) Deviation of Part. That portion of Sus sex Location 3092 as delineated and col oured dark brown on Lands and Survey Diagram 72404 1 acre 1 rood 38.4 perche being resumed from Sussex Location 3092

Notice of intention to resume gazetted 20t September, 1968.

(Public Plan 440 A/40 C.2.)

IT is hereby declared that, pursuant to the reso lutions of the Shires of Augusta-Margaret Rive and Nannup, passed at meetings of the Council held on or about 14th April, 1966, the undermen tioned lands have been set apart, taken, or resumed under section 17 of the Public Works Ac 1902, for the purpose of a new road, that is t say:—

Augusta-Margaret River and Nannup.

L. and S. 1543/66 (MR.596), M.R.D. 380/66.

Road No. 13894. A strip of land two chain wide, widening at its commencement, leaving surveyed road within State Forest 63 and extending, as delineated and coloured dark brown o Original Plan 10646, generally northerly throug the said State Forest and to and through Stat Forest 32 to terminate within the latter Stat Forest. (Public Plan 440/80 E.3.)

IT is hereby declared that, pursuant to the resc lution of the Shire of Beverley, passed at a meet ing of the Council held on or about 19th December, 1966, the undermentioned lands have been stapart, taken, or resumed under section 17 of the Public Works Act, 1902, for the purpose of a neroad, that is to say:—

## Beverley.

3876/19 (R.2371).

Road No. 13895. A strip of land one chain wid widening at its terminus on its eastern side a delineated and coloured dark brown on Lands an Surveys Diagram 72193, leaving Road No. 662 at the southwestern corner of Avon Location 811 and extending, as surveyed, northward along the western boundaries of the said location and location 4661 and onward to and along the wester boundary of location 6453 to its northwester corner, thence eastward along part of the north ern boundary of said location 6453 to the south western corner of location 3071; thence again

northward along the western boundary of said location 3071 to Road No. 6353 at the northwestern corner of the lastmentioned location.

Road No. 13895 (deviation of part). A strip of land one chain wide, widening at its commencement and terminus, leaving the present road on the eastern boundary of Avon Location 8628 and extending, as delineated and coloured dark brown on Lands and Surveys Diagram 72193 and as surveyed, southwestward through the said location and to and through location 6453 to rejoin the present road on the western boundary of the latter location.

28.8 perches, being resumed from Avon Location 3071.

- 3 roods 11.4 perches, being resumed from Avon Location 6453.
- 3 roods 16.9 perches, being resumed from Avon Location 8628.
- 24.4 perches, being resumed from Avon Location 17655.

(Notice of intention to resume gazetted 13th September, 1968.)

(Public Plans 3D/40 B.4 and 343A/40 B.1.)

IT is hereby declared that, pursuant to the resolution of the Shires of Bridgetown and Upper Blackwood, passed at a meeting of the Councils held on or about 18th November, 1963, and 25th March, 1966, respectively, the undermentioned lands have been set apart, taken, or resumed under section 17 of the Public Works Act, 1902, for the purpose of a new road, that is to say:—

Bridgetown and Upper Blackwood. 1322/07 (R.2467).

Road No. 2774 (widening of parts). Those portions of Nelson Location 1538 and that portion of location 1504 as delineated and coloured dark brown on Original Plan 10698.

Road No. 2775 (deviation of part). A strip of land one chain wide, leaving the present road on the western boundary of Nelson Location 1141 and extending as delineated and coloured dark brown on Lands and Surveys Diagram 72443, northeastward through the said location to rejoin the present road on the northern boundary of that location.

- 2 roods 34.5 perches, being resumed from Nelson Location 1141.
- $1 \mod 5.5$  perches, being resumed from Nelson Location 1504.
- 1 acre 2 roods 36.6 perches, being resumed from Nelson Location 1538.

(Notice of intention to resume gazetted 13th December, 1968.)

(Public Plans 438A/40 A.1 and 438B/40 D.2.)

IT is hereby declared that, pursuant to the resolution of the Shire of Chapman Valley, passed at a meeting of the Council held on or about 4th June, 1965, the undermentioned lands have been set apart, taken, or resumed under section 17 of the Public Works Act, 1902, for the purpose of a new road, that is to say:—

Chapman Valley.

5146/46 (R.2089).

Road No. 11260. (a) Widening of part. That portion of Victoria Location 6829 as delineated and coloured dark brown on Lands and Surveys Diagram 71631.

(b) Extension. A strip of land one chain wide, widening as delineated and coloured dark brown on Lands and Surveys Diagrams 71629, 71631 and 71632, leaving the northern terminus of the present road at the northwestern corner of location 6828 and extending, as surveyed, northwesterly along the southwestern boundary of location 6835 and through location 6834; thence northward along part of the lastmentioned boundary to the south-

ern alignment of Road No. 7101 at the northwestern corner of the lastmentioned location, including the intersecting portion of Road No. 7703.

Road No. 7511 (widening of part). That portion of Victoria Location 8446 as delineated and coloured dark brown on Lands and Surveys Diagram 71630.

Road No. 13900. A strip of land one chain wide, leaving the eastern alignment of Road No. 11260 on the western boundary of Victoria Location 6828 and extending as delineated and coloured dark brown on Original Plan 10367, southeasterly through the said location to the surveyed road on the southern boundary of that location.

Road No. 11259. (a) Extension. A strip of land one chain wide, leaving the northern terminus of the present road on the northern boundary of Victoria Location 6819 and extending, as surveyed, easterly along part of the northern boundary of the said location to the surveyed road at the northeastern corner of that location.

- (b) Widening of parts. Those portions of locations 4414, 6819, and 6820 abutting the northern side of the present road and including the intersecting portion of Road No. 8107 as delineated and coloured mid brown and dark brown on Original Plan 10367.
- (c) Deviation of parts. (i) A strip of land one chain wide, leaving the present road on the northern boundary of location 6820 and extending as delineated and coloured dark brown on Original Plan 10367, southeasterly through the said location to rejoin the present road within that location. (ii) A strip of land one chain wide, widening at its terminus, leaving the present road within location 6819 and extending as delineated and coloured dark brown on Original Plan 10367, northeasterly through the said location to rejoin the present road on the northern boundary of that location
- 1 food 17.7 perches, being resumed from Victoria Location 4414.
- 2 acres 0 roods 24 perches, being resumed from Victoria Location 6819.
- 2 acres 2 roods 4 perches, being resumed from Victoria Location 6820.
- 2 acres 1 rood 31 perches, being resumed from Victoria Location 6828.
- 23.7 perches, being resumed from Victoria Location 6829.
- 5 acres 1 rood 15 perches, being resumed from Victoria Location 6833.
- $1\ \text{acre}\ 2\ \text{roods}\ 35.1\ \text{perches},$  being resumed from Victoria Location 6834.
- 4 acres 2 roods 39 perches, being resumed from Victoria Location 8446.

The area of Reserve 14741 is hereby reduced by 17.4 perches.

(Notice of intention to resume gazetted 5th April, 1968.)

(Public Plans 156/80 A.1; 157B/40 F.1.; 160C/40 F.4.)

IT is hereby declared that, pursuant to the resolution of the Shire of Dardanup, passed at a meeting of the Council held on or about 29th January, 1965, the undermentioned lands have been set apart, taken, or resumed under section 17 of the Public Works Act, 1902, for the purpose of a new road, that is to say:—

## Dardanup.

1411/65 (R,2402).

Road No. 2429 (widening of parts). Those portions of Wellington Location 634 as delineated and coloured dark brown on Lands and Surveys Diagram 72660.

30.1 perches being resumed from Wellington Location 634.

(Notice of intention to resume gazetted 20th September, 1968.)

(Public Plan 411 D/40 C.4.)

IT is hereby declared that, pursuant to the resolution of the Shire of Esperance, passed at a meeting of the Council held on or about 23rd July, 1964, the undermentioned lands have been set apart, taken, or resumed under section 17 of the Public Works Act, 1902, for the purpose of a new road, that is to say:—

## Esperance.

5592/49 (R.2086).

Road No. 13178. (Pink Lake Road). (a) Widening and deviation of parts. Those portions of Esperance Locations 30, 54, 88, 89 and 90 and that portion of Crown Land, all as delineated and coloured dark brown on Original Plan 9803.

(b) Extension. A strip of land one chain wide, widening as delineated and coloured dark brown on Original Plan 9803, leaving the eastern terminus of the present road at the northeastern corner of location 54 and extending, as surveyed, easterly along the northern boundaries of locations 53 and 52 and onward to and along the northern boundaries of locations 51 and 50 and part of the northern boundary of location 19 to the western alignment of Sims Street, including the intersecting portions of Backland and Scholey Streets.

Road No. 13901. A strip of land one chain wide, leaving the northeastern alignment of Road No. 13178 (Pink Lake Road) at the northernmost northwestern corner of Esperance Location 89 and extending, as surveyed, easterly along the northern boundaries of the said location and location 88; thence southeastward along the northeastern boundary of location 30 and onward to the northeastern alignment of said Road No. 13178.

- 16.2 perches, being resumed from Esperance Location 19.
- 2 roods 36.8 perches, being resumed from Esperance Location 30.
- 35.3 perches, being resumed from Esperance Location 50.
- 1 rood 1.9 perches, being resumed from Esperance Location 51.
- 29.2 perches, being resumed from Esperance Location 52.
- 38.5 perches, being resumed from Esperance Location 53.
- 1 rood 7.6 perches, being resumed from Esperance Location 54.
- 1 acre 0 roods 4.2 perches, being resumed from Esperance Location 88.
- 2 roods 36.8 perches, being resumed from Esperance Location 89.
- 1 rood 28.5 perches, being resumed from Esperance Location 90.
- 4.8 perches, being resumed from Esperance Location 104.
- (Notice of intention to resume gazetted 1st March, 1968.)

(Public Plans Esperance Sheet 1 and E125-4.)

IT is hereby declared that, purusuant to the resolution of the Shire of Greenough, passed at a meeting of the Council held on or about 1st December, 1965, the undermentioned lands have been set apart, taken, or resumed under section 17 of the Public Works Act, 1902, for the purpose of a new road, that is to say:—

## Greenough.

4882/65 (R.2397).

Road No. 2139 (widening of parts). Those portions of Victoria Location 1594 as delineated and coloured dark brown on Lands and Surveys Diagram 72762.

2 acres 3 roods 5 perches being resumed from Victoria Location 1594.

(Notice of intention to resume gazetted 20th September, 1968.)

(Public Plan 126B/40 D.1.)

IT is hereby declared that, pursuant to the resolution of the Shire of Manjimup, passed at a meeting of the Council held on or about 25th July, 1968, the undermentioned lands have been set apart, taken, or resumed under section 17 of the Public Works Act, 1902, for the purpose of a new road, that is to say:—

#### Manjimup.

866/50 (R.2609).

Road No. 13897. A strip of land one chain wide, unsurveyed, leaving the southern alignment of Road No. 4130 at the northeastern corner of Nelson Location 1668 and extending southward along the eastern boundary of the said location and through State Forest 38 to the northern boundary of Location 3860.

Road No. 13898. A strip of land one chain wide, unsurveyed, its northern side leaving the eastern alignment of Road No. 13897 opposite the southeastern corner of Nelson Location 1668 and extending easterly through State Forest 38 to the southwestern corner of location 3609; thence onwards, as surveyed, along the southern boundary of said location 3609 to its southeastern corner.

(Public Plan 443A/40 A.2.)

IT is hereby declared that, pursuant to the resolution of the Shire of Perenjori, passed at a meeting of the Council held on or about 22nd March, 1968, the undermentioned lands have been set apart, taken, or resumed under section 17 of the Public Works Act, 1902, for the purpose of a new road, that is to say:—

#### Perenjori.

2954/61 (R.2392).

Road No. 8769 (widening of parts). That portion of Crown Land abutting the northern side of the present road and that portion of Victoria Location 10469 as delineated and coloured mid brown and dark brown respectively on Original Plan 10027.

Road No. 13896. A strip of land one chain wide, widening at its terminus as delineated and coloured dark brown on Original Plan 10027 and as surveyed, commencing at the southeastern corner of Victoria Location 10651 and extending, as surveyed, northward along the eastern boundaries of the said location and location 10676 to the southern alignment of Road No. 8769 at the northeastern corner of the latter location.

1 acre and 13.2 perches being resumed from Victoria Location 10469.

The area of Reserve 26899 is hereby reduced by 1 rood 29.1 perches.

(Notice of intention to resume gazetted 20th September, 1968.)

(Public Plan 121/80 B.4.)

IT is hereby declared that, pursuant to the resolution of the Shire of Tambellup, passed at a meeting of the Council held on or about 3rd March, 1967, the undermentioned lands have been set apart, taken, or resumed under section 17 of the Public Works Act, 1902, for the purpose of a new road, that is to say:—

# Tambellup.

529/67 (R.2404).

Road No. 1908 (widening of part). That portion of of Plantagenet Location 1290 as delineated and coloured dark brown on Lands and Surveys Diagram 72445.

23.3 perches being resumed from Plantagenet Location 1290.

(Notice of intention to resume gazetted 20th September, 1968.)

(Public Plan 436A/40 C.2.)

IT is hereby declared that, pursuant to the resolution of the Shire of Wandering, passed at a meeting of the Council held on or about 3rd November, 1965, the undermentioned lands have been set apart, taken, or resumed under section 17 of the Public Works Act, 1902, for the purpose of a new road, that is to say:—

## Wandering.

4581/65 (R.2343).

Road No. 190 (regazettal of part to agree with survey). A strip of land irregular in width, leaving the present road on the southwestern boundary of Avon Location 5025 and extending, as delineated and coloured dark brown and mid brown on Original Plan 10601, southeasterly through the said location, Crown Land and Reserve 2060 to rejoin the present road on the eastern boundary of that reserve.

Road No. 13899. A strip of land one chain wide, leaving the southwestern alignment of Road No. 190 on the northeastern boundary of Avon Location 5013 and extending, as surveyed, southeasterly along part of the said boundary and onward to and along the northeastern boundary of location 5014 to the eastern corner of the latter location. (Portion of Road No. 190 is hereby superseded.)

2 acres 1 rood 33 perches being resumed from Avon Location 5025.

The area of Reserve 2060 is hereby reduced by 3 acres and 14 perches.

(Notice of intention to resume gazetted 13th September, 1968.)

(Public Plan 379C/40 E.4.)

And whereas His Excellency the Governor has declared that the said lands have been set apart, taken, or resumed for the purpose of the said roads, and that plans of the said lands might be inspected at the Department of Lands and Surveys, Perth, it is hereby notified that the lands described above are roads within the meaning of the Local Government Act, 1960, subject to the provisions of the said Act.

Dated this 19th day of February, 1969.

By Order of His Excellency,

STEWART BOVELL, Minister for Lands.

# CANCELLATION OF NOTICE OF INTENTION TO RESUME LAND.

Department of Lands and Surveys, Perth, 21st February, 1969.

Corres. No. 9536/13 (R.2356).

THE Minister for Works hereby gives notice that the notice of intention to resume land from Portion of Avon Location 1955 and being part of lot 4 on plan 6138, and appearing on page 2781, of Government Gazette No. 87 of the 13th September, 1968, is cancelled.

C. R. GIBSON, Under Secretary for Lands.

# TRANSFER OF LAND ACT, 1893 (AS AMENDED)

Application 59172/66.

TAKE notice that the Roman Catholic Bishop of Geraldton, a Corporation Sole having its office at Cathedral Avenue, Geraldton has made application to be registered under the Transfer of Land Act, 1893, as amended as the proprietor of an estate in fee simple in possession in the following parcel of land situate in the Dongara District and being:—

Portion of Victoria Location 539 containing 1 rood 4.2 perches: Bounded on the north by the southern boundary of Road Numbered 13633 measuring 50 links, on the east by part of the western boundary of the portion of Victoria Location 539 as is comprised in Certificate of Title Volume 1211 Folio 995 measuring 5 chains 52.8 links, on the south by part of the northern boundary of Criddle Road measuring 50 links and on the west by part of the eastern boundary of the portion of the said Victoria Location 539 as is comprised in Certificate of Title Volume 1211 Folio 996 measuring 5 chains 53.3 links.

And further take notice that all persons other than the applicant claiming to have any estate right title or interest in the above parcel of land and desiring to object to the said application are hereby required to lodge in this Office on or before the 24th day of March, 1969, a Caveat forbidding the registration of the said The Roman Catholic Bishop of Geraldton as such registered proprietor as aforesaid.

H. BLACKMORE, Register of Titles.

(Office of Titles, Perth, this 13th day of February, 1969.)

D. McM. Glynn, Solicitor, Geraldton, Solicitor for the Applicant.

Forests Department, Perth, 5th February, 1969.

HIS Excellency the Governor in Council has confirmed the appointment of—

Newman, R. J. Forest Guard, F-IV, Forests Department, Collie as from 1st July, 1968.

> A. C. HARRIS, Conservator of Forests.

# BUSH FIRES ACT, 1954. (Section 38.)

Appointment of Bush Fire Control Officers.

Bush Fires Board, West Perth, 28th February, 1969.

IT is hereby notified that the following Shire Councils have appointed the following persons as bush fire control officers for their respective municipalities:—

Cranbrook: F. Beech.

Denmark: F. Farr.

Dundas: A. R. Noll, H. R. Gurney, R. W. Langford, B. C. O'Conner, W. L. McDonald, T. Emerson, H. C. Wright, W. J. Crocker, P. G. Preniville, J. F. Pollitt, R. T. Cooper and K. J. Coleman.

Gnowangerup: D. A. Kretchmar and W. F. Perry.

Katanning: J. Caldwell.

Murray: G. Pollard.

The following appointments have been cancelled:—

Cranbrook: I. Brumley.

Denmark: W. Sharper.

Gnowangerup: A. M. Sutherland.

Greenbushes: I. Fullerton and H. Browne.

A. SUTHERLAND, Secretary, Bush Fires Board.

# BUSH FIRES ACT, 1954. (Section 17.)

Suspension of Prohibited Burning Times.

Bush Fires Board, West Perth, 28th February, 1969.

Corres. 311.

IT is hereby notified that the Hon. Minister administering the Bush Fires Act has approved of the suspension of the prohibited burning times declared for the Shire of Manjimup from the 1st March, 1969 to the 14th March, 1969, both dates inclusive, so far as the declaration relates to the land contained in Zone 8 and described in the schedule hereto.

This suspension is granted to enable developmental burning only of the locations named hereunder and is subject to the following conditions:—

- (1) That all burning carried out under the provisions of this suspension shall comply with the requirements of section 18 of the Bush Fires Act.
- (2) That all burning carried out under the provisions of this suspension be under the control of the Mordalup bush fire brigade.
- (3) That fire control officer, John Moore of Mordalup, be the only officer empowered to issue permits for burning under the terms of this suspension.

A. SUTHERLAND, Secretary, Bush Fires Board.

#### Schedule.

Nelson Locations 2039, 3707, 6685, 2305, 6684, 12643, 12642, 12644, 8942. (Plan 443/80.)

TOWN PLANNING AND DEVELOPMENT ACT, 1928-1967; METROPOLITAN REGION PLANNING SCHEME ACT, 1959-1966; PUBLIC WORKS ACT, 1902-1967.

Amendment of Notice of Acquisition.

Metropolitan Town Planning Scheme Improvement Plan No. 3 (Kwinana).

L.R.O. 119/68.

NOTICE is hereby given that the Notice of Acquisition published in the *Government Gazette* of 22/11/68, page 3425, whereby certain land in the Cockburn Sound District described in the Schedule to such Notice was compulsorily taken and set apart for the purposes of Metropolitan Town Planning Scheme Improvement Plan No. 3 (Kwinana) is, in pursuance of the power conferred by Section 21 of the Public Works Act, 1902-1967, hereby amended by His Excellency the Governor acting by and with the advice of the Executive Council by deleting the description of land in respect of Item 3 to the Schedule and substituting the following description.

## Description.

Portion of Cockburn Sound Location 244, being Lot 394 on Plan 3837 (Certificate of Title Volume 1083, Folio 106).

Certified correct this 19th day of February, 1969.

DOUGLAS KENDREW, Governor in Executive Council.

Dated this 14th day of February, 1969.

L. A. LOGAN, Minister for Town Planning.

TOWN PLANNING AND DEVELOPMENT ACT, 1928 (AS AMENDED).

Notice that a Town Planning Scheme Amendment has been Prepared and is Available for Inspection.

City of Nedlands Town Planning Scheme—Amendment No. 3.

T.P.B. 853/2/8/1, Pt. 2.

NOTICE is hereby given that the Nedlands City Council in pursuance of its powers under the Town Planning and Development Act, 1928 (as amended), has prepared a Town Planning Scheme amendment for the purpose of amending clause 3.2 of the Scheme Text relating to the minimum set back from site boundaries giving the Council discretion to vary the requirements in Residential "A" Zones.

All plans and documents setting out and explaining the amendment have been deposited at the Council Chambers, City of Nedlands, Stirling Highway, Nedlands, and will be open for inspection without charge during the hours of 10 a.m. and

4 p.m. on all days of the week except Saturdays, Sundays and Public Holidays until and including the 21st March, 1969.

The plans and documents have also been deposited at the office of the Town Planning Department, Perth, and will similarly be open for inspection for the same period between the hours of 10 a.m. and 4 p.m.

Any person desirous of objecting to the amendment should set forth in writing his/her objections and lodge them with Town Clerk, City of Nedlands, 71 Stirling Highway, Nedlands, 6009, on or before the 21st March, 1969.

T. C. BROWN, Town Clerk.

TOWN PLANNING AND DEVELOPMENT ACT, 1928 (AS AMENDED).

Notice that a Town Planning Scheme Amendment has been Prepared and is Available for Inspection.

City of Nedlands Town Planning Scheme— Amendment No. 5.

T.P.B. 853/2/8/1, Pt. 4.

NOTICE is hereby given that the Nedlands City Council in pursuance of its powers under the Town Planning and Development Act, 1928 (as amended), has prepared a Town Planning Scheme amendment for the purpose of rezoning lots 6 and 7, Carrington Street from "Light Industry" to "Institutional."

All plans and documents setting out and explaining the amendment have been deposited at the Council Chambers, City of Nedlands, Stirling Highway, Nedlands, and will be open for inspection without charge during the hours of 10 a.m. and 4 p.m. on all days of the week except Saturdays, Sundays and Public Holidays until and including the 21st March, 1969.

The plans and documents have also been deposited at the office of the Town Planning Department, Perth, and will similarly be open for inspection for the same period between the hours of 10 a.m. and 4 p.m.

Any person desirous of objecting to the amendment should set forth in writing his/her objections and lodge them with Town Clerk, City of Nedlands, 71 Stirling Highway, Nedlands, 6009, on or before the 21st March, 1969.

T. C. BROWN, Town Clerk.

TOWN PLANNING AND DEVELOPMENT ACT, 1928 (AS AMENDED).

Notice that a Planning Scheme has been Prepared and is Available for Inspection.

City of Fremantle Town Planning Scheme No. 2.

T.P.B. 853/2/5/4.

NOTICE is hereby given that the Fremantle City Council in pursuance of its powers under the Town Planning and Development Act, 1928 (as amended), has prepared a Planning Scheme with reference to the whole of the City's Municipal District for the purpose of superseding the earlier schemes gazetted on 15th July, 1958 and 30th July, 1965 and to conform with the requirements of the Metropolitan Region Scheme.

All plans and documents setting out and explaining the Planning Scheme have been deposited at the following places in Fremantle—

- the Administration Building, City of Fremantle, Newman Street; and
- (2) the Evan Davies Civic Library, South Terrace,

and will be open for inspection without charge during the hours of 10 a.m. and 4 p.m. in the Administration Building and during the hours that the Civic Library is open, on all days of the week except Saturdays, Sundays and Public Holidays, until and including the 28th May, 1969.

The maps and other documents have also been deposited at the office of the Town Planning Department, Perth, and will similarly be open for inspection for the same period between the hours of 10 a.m. and 4 p.m.

Any person desirous of objecting to the Planning Scheme should set forth in writing his/her objections and lodge them with the Town Clerk, City of Fremantle, Fremantle, 6160, on or before the 28th May, 1969.

S. W. PARKS, Town Clerk.

COUNTRY TOWNS SEWERAGE ACT, 1948-1967. Sewerage—Northam Reticulation Area No. 4.

Preliminaries to Construction.

Notice of Intention.

P.W.W.S. 420/67.

NOTICE is hereby given of the intention of the Minister for Water Supply, Sewerage, and Drainage to undertake the construction of the Works hereinafter described by virtue of the powers contained under the provisions of the Country Towns Sewerage Act, 1948-1967.

Description of the Proposed Works.

6" and 4" diameter reticulation pipe sewers with manholes and all other appurtenances connected therewith.

The Locality in which the Proposed Works will be Constructed.

Portion of both the Town and Shire of Northam between Gairdner Street and Gerald Street, Lawley Avenue and three chains south of Throssell Street, as shown shaded on Plan P.W.D., W.A. 45152-1-1.

The Purpose for which the Proposed Works are to be Constructed and the Parts of the Area Intended to be Sewered.

- (a) For the disposal of sewage and to connect premises to the main sewer.
- (b) Portion of the Town and Shire of Northam within a boundary commencing at a point in the centre of Throssell Street opposite the centre of Gairdner Street and proceeding northeasterly along the centre of Throssell Street to a point opposite the centre of the R.O.W. running between and parallel to Hopetoun Avenue and Gordon Street; thence northwesterly, to and along the centre of the said R.O.W. to a point opposite the northwestern boundary of Lot 46 Throssell Street; thence northeasterly, to and along the said boundary and its prolongation to the centre of Gordon Street;

thence northwesterly along the centre of Gordon Street to a point opposite the northwestern boundary of Lot 15 Raymond Place; thence north easterly, to and along the northwestern boundary of the said Lot 15 to its north corner; thence south easterly along the northeastern boundary of the said Lot 15 and its prolongation to the centre of Raymond Place; thence northeasterly along the centre of Raymond Place to a point in the centre of the R.O.W. running parallel to Gerald Street, between Gerald and Gordon Streets; thence southeasterly along the centre of the said R.O.W. and its prolongation to the centre of Throssell Street; thence northeasterly along the centre of Throssell Street to a point opposite the northeastern boundary of Lot 18 Throssell Street; thence southeasterly, to and along the boundary of the said Lot 18, to its southeastern boundary; thence southwesterly along the said southeastern boundary and its prolongation to the eastern corner of Lot 19 Throssell Street; thence along the southeastern boundary of the said Lot 19 for a distance of 2 chains; thence northwesterly through the said Lot 19 to the point of commencement as shown shaded on plan P.W.D., W.A. 45152-1-1.

The Times when and Places at which Plans, Sections and Specifications may be Inspected.

At the office of the Minister for Water Supply, Sewerage and Drainage, Public Works Department, 2 Havelock Street, West Perth; the water supply office of the Public Works Department, Northam; the office of the Northam Town Council, Northam; and the office of the Northam Shire Council, Northam, for one month on and after the 3rd day of March, 1969, between the hours of 10.00 a.m. and 3.30 p.m.

ROSS HUTCHINSON, Minister for Water Supply, Sewerage, and Drainage.

#### Note.

Section 14 of the Country Towns Sewerage Act, 1948-1967 provides that:—

- (1) Any local authority or person interested may object in writing to the construction of the proposed Works.
- (2) Every such objection shall be lodged with the Minister, within one month from the date of the publication of the advertisement in the Government Gazette.

Section 66 empowers the Minister to make and levy sewerage rates in respect of all rateable lands, within any district in which a sewer or any part thereof is completed and ready for use.

# PUBLIC WORKS DEPARTMENT

Acceptance of Tenders

Contract No.	Particulars	Contractor	Amount
			\$
P.A.	South Perth Community Centre—Hospital Additions	A. Doubikin Pty. Ltd	135,836
P.A.	Perth Medical Centre—Sir Charles Gairdner Kitchen & Store—	Amalgamated Electrical Ser-	34,166
Ι.Δ.	Additions and Alterations	vices	01,100
17018	Ravensthorpe Primary School—Repairs and Renovations	R. T. Hart	1,524
17023	Kalgoorlie Central Primary School—Repairs and Renovations	John Alman & Co	15,745
2.720	Middle Swan Female Prison—Steel Windows	Crittall Manufacturing Co. Ltd.	18,804
17024	Mukinbudin Primary School-Repairs and Renovations	John J. Cox	4,807
17017	Perth Medical Centre—Kitchen and Stores—Additions and Altera-	Amalgamated Electrical Ser-	34,166
	tions	vices	
17032	Bunbury Power Station—Construction of Artesian Bores	Westphal Bros. & Co. Pty. Ltd.	13,045
	Perth Medical Centre—Institute of Radiotherapy—Additions— Fire Alarm System	Wormald Electrics	1,897
17006	Perth Medical Centre—Temporary Admissions Dept.—Electrical	Ralph M. Lee (W.A.) Pty. Ltd.	11,160
17043	Wokalup Research Station—New Offices	J. Newby & Sons	12,110
17037	Calingiri School—Repairs and Renovations	Colorama Painters	13,980
17036	Mandurah Fisheries Department—New Boatshed	Kemp & Tilatti	9,574
17025	Eastern Goldfields High School—Repairs and Renovations	Ben Parri	17,810

## PUBLIC WORKS DEPARTMENT.

Tenders, closing at Perth at 2.30 p.m. on the dates mentioned hereunder, are invited for the following works.

Tenders are to be addressed to "The Hon. Minister for Works, c/o Contract Office, Public Works Department, corner King's Park Road and Havelock Street, West Perth", and are to be endorsed "Tender".

The highest, lowest, or any tender will not necessarily be accepted.

Contract No	Project	Closing Date	Conditions now Available at
		1969	
17049	Mt Barker Agricultural Research Statiou—New Seed Store Shed, Ma- chinery Shed and Work- shop—Erection	Mar. 4	P.W.D., West Perth P.W.D., Albany Police Station, Mt Barker
17051	Dedari Pumping Station— Supply and Installation of Diesel Plant	Mar. 11	P.W.D., West Perth
17052	East Victoria Park Work- ing Girls' Hostel—Me- chanical Services	Mar. 4	P.W.D., West Perth
17053	Derby Hospital—Effluent Disposal	Mar. 18	P.W.D., West Pertli P.W.D., Carnarvon P.W.D., Derby
17054	Rural & Industries Bank of W.A., 593 Hay Street, Perth—P.M.G. Rising Main Cabling—Supply and Installation	Mar. 18	P.W.D., West Pertli
17055	Fitzgerald Primary School —Erection	Mar. 11	P.W.D., West Perth P.W.D., Albany Clerk of Courts, Kat- anning
17056	Kuuunurra Hospital— Staff Accommodation— Prefabricated Buildings	Mar. 11	P.W.D., West Perth P.W.D., Kununurra
17057	Dedari Pumping Station— Erection	Mar. 11	P.W.D., West Perth P.W.D., Kalgoorlie P.W.D., Merredin
17058	Cossack Court House and Cemetery—Repairs and Renovations	Mar. 18	P.W.D., West Perth P.W.D., Port Hed- land P.W.D., Derby P.W.D., Carnaryon
17059	Albany Regional Prison— Effluent Disposal	Mar. 18	P.W.D., West Perth P.W.D., Albany
17060	Coorow School—Internal and External Repairs and Renovations	Mar. 18	P.W.D., West Perth P.W.D., A.D., Gerald- ton Police Station, Coorow
<b>‡17061</b>	Fremantle Nurses' Quarters— Additions	Mar. 11	P.W.D., West Perth
17062	Leederville Technical School—Kitchen Equip- ment—Supply and In- stallation	Mar. 18	P.W.D., West Perth
17063	Port Hedland Hospital— Prefabricated Ward— Additions	Mar. 11	P.W.D., West Perth P.W.D., Port Hed- land
17064	Broome Hospital—Doctors' Quarters—Prefabricated Building—Supply and Erection	Mar. 11	P.W.D., West Perth P.W.D., Broome P.W.D., Derby P.W.D., Port Hed- land
17065	Moora—Agricultural De- partment—Depot Equip- ment Shed, and Weeds and Seeds Store—Erec- tion	Mar. 18	P.W.D., West Perth P.W.D., Northam Clerk of Courts, Moora
17066	Wongan Hills Research Station — Seed Store Shed—Erection	Mar. 18	P.W.D., West Perth P.W.D., Northam Police Station, Won- gan Hills
17067	Stoneville Research Sta- tion—Office Building— Erection	Mar. 11	P.W.D., West Perth
17068	Kununurra Field Station —Storage Shed—Erec- tion	Mar. 25	P.W.D., West Perth P.W.D., Kunumura P.W.D., Port Hed- land P.W.D., Derby
17069	Albany—Agricultural Department Depot—Equipment Shed—Erection	Mar. 18	P.W.D., West Perth P.W.D., Albany

Contract No.	Project	Closing Date	Conditions now Available at
17070	Baandee Pumping Station —Erection	1969 Mar. 18	P.W.D., West Pert P.W.D., Merredin P.W.D., Northam
17071	Wundowie Pumping Sta- tion—Erection	Mar. 18	P.W.D., West Pert P.W.D., Northam
17072	King's Park and Botanic Garden — Amenities Buildings—Erection	Mar. 18	P.W.D., West Pert
17073	Fremantle Gaol—Main Switchboard — Supply and Installation	Mar. 11	P.W.D., West Pertl
17074	Derby Leprosarium—New Prefabricated Patients' Accommodation	Mar. 25	P.W.D., West Pert P.W.D., Derby P.W.D., Port Hed land
17076	Guilderton Water Supply -2/50,000 gallon R.C.C. Roofed Tanks	Mar. 25	P.W.D., West Pert
17077	Royal Perth Hospital— Nurses' Quarters, God- erich Street—Electrical Installation (nominated Sub-contract)	Mar. 25	P.W.D., West Pert
17078	Perth—State Housing Commission Offices, Plain Street — Fire Alarms—Supply and Installation	Mar. 25	P.W.D., West Pert
17079	Leonora School—Purchase and Removal of 2 Class- rooms	Mar. 25	P.W.D., West Pertl P.W.D., Kalgoorlie Clerk of Courts, Leo nora
17080	East Kalgoorlie Primary School—Repairs and Renovations	Mar. 25	P.W.D., West Pertl P.W.D., Kalgoorlie
17081	Kukerin Primary School— Repairs and Renova-	Mar. 25	P.W.D., West Perti P.W.D., Narrogin
17082	tions Merredin High School Hostel—Repairs and Renovations	Mar. 25	P.W.D., West Pertl P.W.D., Merredin
§17083	Perth Medical Centre— School of Nursing— Lecture Theatre—Erec- tion	Mar. 18	P.W.D., West Perti
17084	Perth Medical Centre— School of Nursing—Lec- ture Theatre—Electrical Installation (nominated Sub-contract)	Mar. 25	P.W.D., West Pertl
17085	Salmon Gums Research Station — Technical Officers' Quarters—Erec- tion	Mar. 25	P.W.D., West Pertl P.W.D., Kalgoorlie Police Station, Es perance
17086	Newdegate Research Sta- tion—Additions to Tech- nical Officers' Quarters	Mar. 25	P.W.D., West Pertl P.W.D., Narrogin

<sup>\*</sup> At Government Tender Board, 74 Murray Street, Perth, at 10 a.m. † At Government Tender Board, Murray Street, Perth, at 10 a.m. \$25 deposit on documents. † \$100 deposit on documents. \$ \$50 deposit on documents.

By order of the Hon. Minister for Works,

J. McCONNELL, Under Secretary for Works.

# PUBLIC WORKS ACT, 1902-1967. Sale of Land.

L.R.O. 517/67.

NOTICE is hereby given, that His Excellency the Governor has authorised under section 29 (7) of the Public Works Act, 1902-1967, the sale by Private Contract or Public Auction of the land hereinafter described, such land being no longer required for the purpose for which it is held.

## Land.

That Portion of Swan Location 33 being more particularly delineated and coloured green on Plan P.W.D. W.A. 45102 being part of the land in Certificate of Title Volume 323, Folio 19.

Dated this 28th day of February, 1968.

J. McCONNELL. Under Secretary for Works.

#### MAIN ROADS DEPARTMENT

## ORGANISATION AND METHODS OFFICER ADMINISTRATION AND FINANCE BRANCH.

APPLICATIONS are invited for appointment as Organisation and Methods Officer in the Head Office, Perth.

Salary: \$4,930-\$5,600.

Qualifications: Applicants should possess a Degree in Arts, Economics, Commerce or an Associate-ship in Administration or Accounting and have undertaken some formal training in Organisation and Methods. It is desired that applicants have a minimum of two years demonstrated experience in Organisation and Methods in a large establishment. Knowledge of and experience in staff practices and procedures would also be advantageous.

Duties: The successful applicant will be required to carry out detailed surveys and recommend

changes in the Department's organisation and work methods including re-allocation of duties and amendments to classification of offices; prepare Manuals of Procedures and implement staff training programmes; develop and maintain relevant records. A detailed statement of duties may be obtained on application to the Personnel Officer, Main Roads Department.

Conditions: Conditions of employment are similar to the State Public Service, with attractive staff benefits such as long service leave after seven years permanent service, accumulative sick leave, superannuation, etc.

Applications: Applications marked "Application— Confidential", giving fullest particulars of qualifications, experience, as well as personal particulars, should be addressed to the Secre-tary, Main Roads Department, 32 St. George's Terrace, Perth, on or before 12th March, 1969, quoting reference C87/69.

L.R.O. 63/68

Local Government Act, 1960-1968; Public Works Act, 1902-1967

#### LAND ACQUISITION

## Shire of Mullewa-Housing

NOTICE is hereby given, and it is hereby declared, that the several pieces or parcels of land described in the Schedule heretobeing all in the Mullewa District—have, in pursuance of the written consent under section 282 of the Local Government Act, 1960–1968, and approval under section 17 of the Public Works Act, 1902–1967, of His Excellency the Governor, acting by and with the advice of the Executive Council, dated the 19th day of February, 1969, been compulsorily taken and set apart for the purposes of the following public work, namely:—Shire of Mullewa—Housing.

And further notice is hereby given that the said pieces or parcels of land so taken and set apart are shown marked off on

Plan P.W.D., W.A. 45120, which may be inspected at the Office of the Minister for Works, Perth.

And it is hereby directed that the said lands shall vest in Shire of Mullewa for an estate in fee simple in possession for the public work herein expressed, freed and discharged from all trusts, mortgages, charges, obligations, estates, interests, rights-of-way, or other easements whatsoever.

## SCHEDULE

No. on Plan P.W.D., W.A. No. 45120	Owner or Reputed Owner	Description	Ar	ea.
1	Margaret Hope O'Brien	Portion of Victoria Location 1675, being Lot 28 on Plan 950 (Certificate of Title Volume 1174, Folio 448)	r. 2	p. 4.3
Certified corre	ct this 7th day of February, 1969	).	 	

ROSS HUTCHINSON. Minister for Works. DOUGLAS KENDREW. Governor in Executive Council.

Dated this 19th day of February, 1969.

L.R.O. 674/67

Local Government Act, 1960-1967; Public Works Act, 1902-1967

# NOTICE OF INTENTION TO RESUME LAND

Shire of Belmont—Drainage and Recreation

THE Minister for Works hereby gives notice, in accordance with the provisions of section 17 (2) of the Public Works Act, 1902—1967, that it is intended to take or resume, under section 17 (1) of that Act, the pieces or parcels of land described in the Schedule hereto, and being all in the Swan District, for the purpose of the following public work, namely, Shire of Belmont—Drainage and Recreation, and that the said pieces or parcels of land are marked off on Plan P.W.D., W.A. 45146, which may be inspected at the Office of the Minister for Works, Perth.

## SCHEDULE

No.	Owner or Reputed Owner	Occupier or Reputed Occupier	Description		rea prox.)
1	Maria Mustica	M. Mustica	Portion of Swan Location 33 and being part Lot 51 on Diagram 1384 (Certificate of Title Volume 1237, Folio 524)	a. r. 7 2	
2	Maria Autonia Mustica	M. A. Mustica	Portion of Swan Location 33 and being part Lot 52 on Diagram 1384 (Certificate of Title Volume 419, Folio 115)	9 1	20.6

L.R.O. 463/67

Metropolitan Water Supply, Sewerage and Drainage Act, 1909-1967; Public Works Act, 1902-1967

### NOTICE OF INTENTION TO RESUME LAND

M.W.S.S. & D.B.—Kelmscott Drainage—Rundle Street—Main Drain

THE Minister for Works hereby gives notice, in accordance with the provisions of section 17 (2) of the Public Works Act, 1902–1967, that it is intended to take or resume under section 17 (1) of that Act, the pieces or parcels of land described in the Schedule hereto and being all in the Canning District, for the purpose of the following public work, namely, M.W.S.S. & D.B.—Kelmscott Drainage—Rundle Street—Main Drain and that the said pieces or parcels of land are marked off on Plan P.W.D. W.A., 45151, which may be inspected at the Office of the Minister for Works, Perth.

#### SCHEDULE

No. <b>451</b> 51	Owner or Reputed Owner	Occupier o	or Reputed	Occupier	Description	Are (appro	
1	Crown (Purchaser under Contract of Sale) Neville George Ryall, minor (registered proprietor)	Crown			Portion of Canning Location 31, being that part of Lot 14, on Diagram 17692 as is now contained on Plan 8915 (Certificate of Title Volume 1250, Folio 410)	a. r. O 0	p. 27.1
Dated	this 24th day of February,	1969.			ROSS HUTCHI	NSON,	7orks

M.R.D. 744/68

Main Roads Act, 1930-1967; Public Works Act, 1902-1967

## NOTICE OF INTENTION TO TAKE OR RESUME LAND

THE Minister for Works hereby gives notice, in accordance with the provisions of section 17 (2) of the Public Works Act, 1902–1967, that it is intended to take or resume under section 17 (1) of that Act, the pieces or parcels of land described in the Schedule hereto, and being all in the Canning District, for the purpose of the following public work, namely, widening High Road, and that the said pieces or parcels of land are marked of on Plan M.R.D. W.A., 3580, which may be inspected at the Office of the Commissioner of Main Roads, 32 St. George's Terrace, Perth.

### SCHEDULE

No.	Owner or Reputed Owner	Occupier or Repute Occupier	Description	Area (approx.)
••••	Australasian Conference Association Ltd. as Trus- tee for the West Aus- tralian Conference of Seventh Day Adventists	Australian Conference Association Ltd, as Trustee for the West Australian Conference of Seventh Day Adventists	Portion of Canning Location 1818 (Certificate of Title Volume 1259, Folio 218)	a. r. p. 0 1 35 (approx.)

This Notice supersedes the Notice of Intention to Resume published in the Government Gazette dated the 13th September, 1968.

Dated this 26th day of February, 1969.

F. PARRICK, Secretary, Main Roads.

# METROPOLITAN WATER SUPPLY, SEWERAGE AND DRAINAGE BOARD.

Metropolitan Sewerage. Notice of Intention.

M.W.B. 689742/68.

NOTICE is hereby given, pursuant to section 20 of the Metropolitan Water Supply, Sewerage and Drainage Act, 1909-1968 of the intention of the Board to undertake the construction and provision of the following works, namely:—

Wembley Downs District.
Reticulation Area 1.
Description of Proposed Works.

Nine inch, six inch and four inch diameter reticulation pipe sewers together with manholes and all other apparatus connected therewith.

The Locality in which the Proposed Works will be Constructed or Provided.

Portion of the Shire of Perth between Hale Road and Empire Avenue and Glenelg Avenue and Buntine Road and within the boundaries as described hereunder and as shown in green on plan M.W.B. 10163.

The Purposes for which the Proposed Works will be Constructed or Provided.

For the disposal of waste water and to connect premises to the main sewer.

The Area and the Parts of which are Intended to be Served by the Proposed Works.

Commencing at a point in the centre of Hale Road and opposite the centre of Unwin Avenue and proceeding southeasterly along the centre of Hale Road to a point opposite the southeastern boundary of lot 180 Hale Road; thence southwesterly across Hale Road to and along the southeastern boundary of the said lot 180 to its southern corner; thence southeasterly along the northeastern boundaries of lots 192 to 187 Buntine Road and its prolongation across Brine Street to and along the northeastern boundaries of lot 200 Brine Street and lot 214 Buntine Road to its eastern corner; thence easterly along the northern boundaries of lot 213 and lot 212 Buntine Road to a point on the eastern boundary of said lot 212; thence southerly along the eastern boundary of the said lot 212 and its prolongation to the centre of Buntine Road; thence easterly along the centre of Buntine Road to a point opposite the

eastern boundary of lot 230 Buntine Road; thence southerly across Buntine Road to and along the eastern boundary of the said lot 230 to its southeastern corner; thence southwesterly and westerly along the southeastern boundaries of lots 231 to 239 Craig Street and its prolongation to the centre of Faulkner Street; thence southerly along the centre of Faulkner Street; thence westerly along the of Camden Street; thence westerly along the centre of Camden Street to a point opposite the eastern boundary of lot 19 Camden Street; thence southerly across Camden Street to and along the eastern boundary of the said lot 19 to its south-eastern corner; thence southeasterly along the eastern boundary of lot 12 Buntine Road and its prolongation to the centre of Buntine Road; thence southwesterly and southerly along the centre of Buntine Road to a point opposite the southern boundary of lot 7 Buntine Road; thence westerly across Buntine Road to and along the southern boundary of the said lot 7 and its prolongation along the southern alignment of the closed portion of Edne Street and its prolongation to the centre of Ednah Street and its prolongation to the centre of Allsa Street; thence northerly along the centre of Allsa Street to a point opposite the centre of Ednah Street; the centre of Ednah Street to a point to and along the centre of Ednah Street to a point in the centre of Morden Street; thence southerly along the centre of Morden Street to a point in the centre of Empire Avenue; thence westerly along the centre of Empire Avenue to a point opposite the western boundary of lot 572 Empire Avenue; thence northerly across Empire Avenue to and along the western boundary of the said lot 572 and its prolongation along the western boundary of lot 565 Knight Street to the centre of Knight Street; thence easterly along the centre of Knight Street to the centre of Weaponess Road; thence northerly along the centre of Weaponess Road to a point opposite the centre of Glenelg Avenue; thence northeasterly across Weaponess Road to and along the centre of Glenelg Avenue to a point opposite the centre of Stockdale Crescent; thence easterly across Glenelg Avenue to and along the centre of Stockdale Crescent and its prolongation to a point in the centre of Unwin Avenue; thence northerly along the centre of Unwin Avenue to the point of commencement and as shown in green on plan M.W.B. 10163.

The Times when and Place at which Plans, Sections, and Specifications may be Inspected.

At the office of the Board, corner of Kings Park Road and Havelock Street, West Perth, for one month on and after the 28th day of February, 1969, between the hours of 9 a.m. and 3.30 p.m.

> G. SAMUEL, General Manager.

## NOTE.

Sections 22 and 23 of the Metropolitan Water Supply, Sewerage and Drainage Act, 1909-1968 provide that:-

- (a) Any local authority or person interested may lodge a written objection with the Board against the construction or provision of the proposed works, within one month after the date of publication of the above notice.
- (b) If, after that month has expired, the objections lodged are not sufficient to require approval to be withheld and provided other requirements of the Act have been complied with, the Governor may make an Order, to be notified in the Gazette, empowering the Board to undertake the construction of the proposed works.

# TOWN OF ALBANY.

NOTICE is hereby given that the appointment of Peter G. Noakes as Ranger/Pound Keeper for the Town of Albany, is hereby cancelled.

> F. R. BRAND, Town Clerk.

# SHIRE OF BRUCE ROCK.

STATEMENT OF RECEIPTS AND PAYMENTS FOR THE YEAR ENDED 30th JUNE, 1968.

## Receipts.

Government Gran Central Road Tr	ust Fund operty es ties s: rading Con					98,948.01 45,814.55 47,572.00 44,500.75 16,719.37 1,451.36 868.55 59.00 38.10 32,084.63 20,114.42 \$308,517.24
	Pay	ments	3.			
						\$
Administration:						
Staff		****				17,903.50
Members						2,935.13
Debt Service						65,550.79
Public Works an	d Services					142,167.26
Town Planning						500.00
Health Service						3,749.09
					,.	1,366.45
Noxious Weed C	ontrol					869.00
Come of our						268.71
Bush Fire Contr						751.19
m cc						3,397.52
Soil Conservation						3,089.33
	Purchases					7,462.60
Material Purchas						3,063.31
Payment to C.R					****	21,735.70
Payment to Rail		Fund				350.50
Donations and G						1,520.00
Suspense	Luiios Douc					662.89
All Other Paym	ents					7,653.23
Transfers to Tra						2,281.98
Transfers to Tran	aing runa	••••	••••			
						\$287,276.18
	SITTA	<b>IM</b> AR	v			
	SOR	******				8
Debit Balance L	/7/67					31,770.26
Payments as per						287,276.18
rayments as per	Dogocineno		••••	••••		
						319,046.44
Pagainte as non	Statement					308,517.24
Receipts as per	Suatement				••••	500,011.22
Debit Balance 30	/6/68					\$10,529.20
Debit Balance 30	70/00	••••		••••		~10,020.20

# BALANCE SHEET AS AT 30th JUNE, 1968.

## Assets.

		*
		100.00
 	 	122.00
 	 	14,429.86
		8.082.17
 	 	8,725.02
 	 	2,160.77
		320,305,02
 	 	86,361.16
 	 	60,803.29
		+500 000 00
		\$500,989.29

## Liabilities.

Current Liabilities			 	 15,301.44
Non-Current Liabilitie Deferred Liabilities	s 	,,	 	 8,043.35 339,801.35
				\$363,146.14

## SUMMARY.

Total Asse Total Liab						 \$ 500,989.29 363,146.14
Municipal	Accumula	tion	Accou	nt S	urplus	 \$137,843.15

ELECTRIC LIGHT TRADING UNDERTAKING STATEMENT OF RECEIPTS AND PAYMENTS FOR THE YEAR ENDED 30th JUNE, 1968.

## Receipts.

31.27
14.61
38.40
40.00
05.18 50.00
99.23
78.69

		_				\$
Generation .				 		42,258.85
				 	••••	2,041.71
				 		2,616.69
Capital Expendit				 		1,005.18
Other Expenditur	·e .			 		3,917.00
				 		3,750.00
	icipal	Fun	ıd	 		26,007.49
Credit Balance,	30/6/68	}		 		46,981.77
•					_	

\$128,578.69

\$

\$

I	REVENUE Expe	E ACC		T.		\$	Traffic Recoups 2,789.2 All Other Revenue 13,779.2
Administration						2,544.27	\$164,955.4
Operation Costs Depreciation						42,655.31 9,127.18	
Building Maintenan	ce					784.63	Payments.
Surplus to Net R	evenue	••••				27,559.56	Administration: \$
						\$82,670.95	Staff Section 12,715.1 Members' Section 1,598.8
	Ret	venue	e.				Debt Service 41 980 c
Sales of Current						75,569.16	Public Works and Services:  Construction of Roads 44,075.4  Maintenance of Roads 19,324.6  Street Lighting 440.0  Recreation Reserves 1,548.3
Sale of Goods						34.19 475.60	Maintenance of Roads 19,324.6
Meter Rent H.T. Line Charges						6,592.00	Street Lighting 440.0 Recreation Reserves 1,548.3
							Building Construction 2,001.4
						\$82,670.95	Building Improvements 301.2 Property Improvements 33.0
NET	REVEN	IUE .	ACCO	UNT.			Furniture and Equipment 390.2 Building Maintenance 5,787.8
	Expe	enditi	ure.			6	Water Supplies 5,787.8
Interest on Loans						\$ 4,764.60	Health Scheme Contributions 2,745.0 Sanitation 1,335.2
Loan Principal Other Funds Trans	ferred					6,196.09 15,000.00	Veterinary Scheme 4,114.0
Bad Debts Provisio	n					500.00	Vermin Services             844.4           Bushfire Control            1,579.3
Balance C/F 30/6/	j8	••••			••••	26,535.69	Traffic Control
						\$52,996.38	Joint Traffic Scheme 6,407.0 Cemetery 117.3
	Re	venu	.e				Operation Costs Cr. 640.4
Dalamas D/E 1/E/05						\$ 22,685.59	Materials 10,096.0
Balance B/F 1/7/67 Interest on Reserv	es					699.23	Payments to C.R.T.F 9,182.6
Sale of Plant Contribution to Ma						252.00 1,800.00	Other Works and Services 933.9
Profit B/D						27,559.56	Other Expenditure 1,003.1
						\$52,996.38	\$167,406.4
						φυ2,330.30	SUMMARY.
QUARR	TRADI	NG U	JNDE	RTAK	ING.		\$
STATEMENT OF I						FOR THE	Overdraft, 1/7/67 5,640.5
YEAR	ENDED			<b>些</b> ,196	າၓ.		
		ceipt	8.			\$	173,046.9 Receipts 164,955.4
Credit Balance 1/ Metal Sales	7/67					836.35	
Metal Sales Municipal Fund						31,528.80 1,634.50	Overdraft, 1/7/68 \$8,091.5
Bank Interest						108.38	
						\$34,108.03	BALANCE SHEET AS AT 30th JUNE, 1968.
	Daa		+-				Assets.
	_	yment				\$	Current Assets:
Operation Costs Transfer to Munic Refund—Overpayme Credit Balance 30/6	dnol Eu		••••		••••	27,465.51 6,077.14	Refunds 377.9 Sundry Debtors 3,115.0
Refund—Overpayme	npar Fu ent	.na				159.75	Sundry Debtors 3,115.0 Stocks 4,070.3
Credit Balance 30/6	/68					405.63	Non-current Assets
						\$34,108.03	Trust Fund Bank 543.0 Prepayments (Trust)
	REVENUI	E 40	COITN	מחדי		<del></del>	Loan Capital Bank 18,734.9
•		enditi		11.			Deposits 69.0
	Expe	nun	uie.			\$	Drums 100.0 Deferred Assets 73,108.5
Operating Costs Cartage						26,132.37 447.80	Fixed Assets 291,548.9
Royalty						404.95	Other Assets
Depreciation Net Revenue C/F l	Profit.					4,209.33 2,749.03	\$392,430.2
1100 100 1011 100 0/1 1	10110			••••			Liabilities.
						\$33,943.48	Current Liabilities:
	Re	evenu	e.			\$	Bank Overdraft 8,091.5
Metal Sales						30,427.00	Rates in Suspense 727.4 Sundry Creditors—
Metal Stocks						3,516.48	General 18 539 7
						\$33,943.48	CW Shire 21.0 Accrued Interest on Loans 4,562.0
XX TO	r REVEN	ATTTO	1000	\TT\TT		<del></del>	Non-current Liabilities:
NE				MI.			Rentals—Trust             28.6           Library         Deposits—Trust            10.0
	-	enditi	wie.			\$	Deposits—Trust 503 0
Balance 1/7/67	·					5.516.30	License Suspense—Trust 2.0 Reserve—L.S.L 382.7
Interest on Loan Loan Payment						2,336.57 3,740.57	Deferred Liabilities:
Loan Payment Sale of Truck						60.00 52.78	Loan Liability 323,586.0 Special Overdraft A/c 10,579.8
Bad Debts	••••						
						\$11,706.22	\$367,033.4
	Re	evenu	e.				Contingent Liability: The amount of interest include
						\$ 2,7 <b>4</b> 9.03	Contingent Liability: The amount of interest include in Loan Debentures issued, payable over the life of th loan, and not shown under the heading of Loan Liability is approximately \$124,060, of which \$15,389 applies to loan repayable by the Government, and an amount of \$4,75 relates to Coorow Shire Loans, at the date of the divisions of the Shires, and \$12,991 to a self-supporting loan
Profit B/F						108.38	is approximately \$124.060. of which \$15.389 applies to loan
		••••	••••			8,848.81	repayable by the Government, and an amount of \$4,75
						\$11,706.22	sions of the Shires, and \$12,991 to a self-supporting loan
							, , , , , , , , , , , , , , , , , , , ,
				_			
Bank Interest Balance C/F 30/6/		CA1	RNA	– MAH			We hereby certify that the figures and particular contained in the Annual Statements are correct
Bank Interest Balance C/F 30/6/	68						We hereby certify that the figures and particular contained in the Annual Statements are correct.  F. C. G. LUCAS.
Bank Interest Balance C/F 30/6/	RE OF	IPAL	FUNI	D.		FOR THE	We hereby certify that the figures and particular contained in the Annual Statements are correct.  F. C. G. LUCAS, President.
Balance C/F 30/6/	RE OF MUNICI RECEIPT ENDED	IPAL 'S AN 30th	FUNI ND PA	D.		FOR THE	F. C. G. LUCAS, President. R. S. DUTCH,
Bank Interest Balance C/F 30/6/	RE OF MUNICI RECEIPT ENDED	IPAL	FUNI ND PA	D.		\$	F. C. G. LUCAS, President.
Bank Interest Balance C/F 30/6/  SHI STATEMENT OF I YEAR Rates	RE OF MUNICI RECEIPT ENDED Re	IPAL S AN 30th cceipt	FUNI ND PA 1 JUN 58.	D. AYME NE, 19	NTS 968.	\$ 60,587.87	F. C. G. LUCAS, President. R. S. DUTCH, Shire Clerk.
Bank Interest Balance C/F 30/6/  SHI STATEMENT OF I YEAR Rates	RE OF MUNICI RECEIPTI ENDED Re	IPAL 30th eceipt	FUNI ND PA 1 JUN 5s. 	D. AYME NE, 19	NTS 968.	\$ 60,587.87 19,981.74 37,748.10	F. C. G. LUCAS, President. R. S. DUTCH, Shire Clerk.
Bank Interest Balance C/F 30/6/  SHI  STATEMENT OF J  YEAR  Rates Licenses M.R.D. Grants C.R.T. Fund	TRE OF MUNICI RECEIPTE ENDED Re	IPAL 30th eceipt	FUNI ND PA 1 JUN 58. 	D. AYME NE, 19	NTS 968. 	\$ 60,587.87 19,981.74 37,748.10 16,469.25	F. C. G. LUCAS, President. R. S. DUTCH, Shire Clerk.
Bank Interest Balance C/F 30/6/  SHI  STATEMENT OF I YEAR  Rates	CRE OF MUNICI RECEIPTI ENDED Re	IPAL S AN 30th cceipt	FUNI ND PA 1 JUN 5s. 	D. AYME NE, 19	NTS 968. 	\$ 60,587.87 19,981.74 37,748.10 16,469.25 5,662.10 908.95	F. C. G. LUCAS, President. R. S. DUTCH, Shire Clerk.
Bank Interest Balance C/F 30/6/  SHI  STATEMENT OF I YEAR  Rates	CRE OF MUNICI RECEIPTI ENDED Re	IPAL S AN 30th cceipt	FUNI ND PA JUN ts.  	D. AYME NE, 19	NTS 968.	\$ 60,587.87 19,981.74 37,748.10 16,469.25 5,662.10 908.95 61.65	F. C. G. LUCAS, President. R. S. DUTCH, Shire Clerk.
Bank Interest Balance C/F 30/6/ SHI STATEMENT OF I YEAR  Rates	RE OF MUNICI ENDED Re	IPAL S AN 30th cceipt	FUNI ND PA 1 JUN ss.	D. AYME NE, 19	968.	\$ 60,587.87 19,981.74 37,748.10 16,469.25 5,662.10 908.95	F. C. G. LUCAS, President.  R. S. DUTCH, Shire Clerk.  I have examined the books and accounts of the Shir of Carnamah for the year ended 30th June, 1968, an certify that the Annual Statements mentioned abov correspond with the books of accounts, vouchers and documents submitted for audit, and are, in my opinion correct, subject to my report.  P. M. COYNE,
Bank Interest Balance C/F 30/6/  SHI STATEMENT OF I YEAR  Rates	TRE OF MUNICI RECEIPT ENDED Re	IPAL S AN 30th cceipt	FUNI ND PA JUN ts.  	D. AYME NE, 19	NTS 968.	\$ 60,587.87 19,981.74 37,748.10 16,469.25 5,662.10 908.95 61.65 4,980.00	F. C. G. LUCAS, President. R. S. DUTCH, Shire Clerk.

## SHIRE OF ASHBURTON

	-					
UMMARY	OF	RECEIPTS	AND	PAYMENTS	FOR	YEAR
		ENDED 30t	h JIII	NT: 1068		

SUMMARY	$\mathbf{OF}$	RECE		AN		MENT	S F	or	YEAR
		ENDE				1968.			
			Re	ceip	ts.				\$ ,728.33
								17	,728.33
Licenses	···· _								757.77
Governmen	t G	rants			••••			45	,616.72
Income from	m Pr	operty		••••	••••			b	,321.09
Cemetery F Vermin Re	recei	pts						,	440.00
	cerb	ν <b>5</b>		••••				,	,001.00 996.60
Other Fees		into	••••	••••				10	,195.13
All Offici	10000	ipus							,150.15
								\$90	0,056.64
								φυ.	7,000.04
			Daa		1+0				٨
Administra	tion			mer				1/	,553.02
Debt Service			••••	••••					0.080.12
		nd Se	rvicas						3,561.85
Parks and		erves							,987.17
		struction			Mainte			ě	,762.28
Health Ser	vices								0,005.82
Bush Fire		ntrol							232.01
Cemetery									765.57
Plant, Mac	hiner	y and	Tools					ç	,399.95
Payments			Fund						5,584,62
Donations :	and (	Grants							128.62
All Other	Expe	enditui	:e					1€	5,771.23
	-							_	
								\$94	1,832.26
			CITTA	ИMA	DV				٠
Danie Dala				TIVITA	IV I .				φ 107104
Bank Bala			/67						0,271.04 0,056.64
Receipts as	, her	Siale	шепь			••••		98	7,000.04
								109	327.68
Payments a	as ne	r State	ment.						1,832.26
1 43 11101100	~0 pc	·	,11101110						.,002.20
Credit Bala	ance	as at	30/6/	68				\$14	495.42
			, -,					, T	-,
73.4	T 4 37/	3T 0TT			m 0041	TTTATE		40	
BA	LAN	JE SHI				JUNE	i, 19	ხშ.	
C			A	sset				0.0	\$ 0.5
	ssets				****		••••	28	,554.05
Non-curren		ssets	••••	••••			••••		832.16
Deferred A					••••		••••	9:	635.34 6,049.87
Fixed Asse	505			••••	••••		••••	0.	1,049.01
Tot	a1 /	Assets						\$116	5,071.42
100	ai i	100000			••••			φιι	7,011.12
			T	7-17:4					٨
Carmont T	iabili	+100	Liu	bilit				1.0	\$ 1,433.30
Current L Non-curren								15	832.16
Deferred L				••••				15	3,472.92
Deterred L	iabii.	10165	••••					40	1,4121.92
								\$65	3,738.38
								φυι	,,,,,,,,,,,,,,,,,,,,,,,,,,,,,,,,,,,,,,,
			CITTA	#7# ^	DΨ				ф
Total Acce	t c				RY.			114	5, <b>0</b> 71.42
Total Asse Total Liab						••••			3,738.38
LUCAL LIAD	1110169	•		••••					,,,,,,,,,,
Municipal	Acci	mulati	on A	/c				\$55	2,333.04
"" " " TITLE I I I I	11000	(1.1.0)	OII II	, 0				Ψ02	.,
יום י	rent.	סירידייש	י א כדיירי	יאדרו	C TIM	DERTA	TET NT	æ	
SU	MMA	RY OF	REC	EIP	rs ani	DERLIA D PAYI	MEN'	TS	

## ECEIPTS AN AT 30/6/68 SUMMARY OF AND PAYMENTS

			1	песегр	ts.		\$
Sales Meter	Rent					 	25,982.60 104.80
							\$26,087.40
			Pay	ment	s.		\$
	istration	Costs				 	1,142.10
Other	ing Costs					 	23,190.66 548.00
0 11101		••••			••••	 	
							\$24,880.76
			SUL	IMAR'	Ψ.		\$
Debit		lance,	1/7/6			 	192.19
Payme:	nts			••••		 •••	24,880.76
							25,072.95
Receip	ts					 ,	26,087.40
Credit	Bank B	alance,	30/6	/68		 	\$1,014.45
			TRUS	T FU	ND.		
Receip	te.						\$ \$11,708.85
recerp	us		••••	••••		 	\$11,100.00
Payme	nts					 	\$11,687.77
			SUM	IMAR	Y.		\$
	Bank Bal	ance,	1/7/67			 	175.74
Plus 1	Receipts		****			 	11,708.85
'							11,884.59
Less I	ayments					 	11,687.77
Credit	Balance,	30/6/6	8			 	\$196.82

We hereby certify that the above is a summary of the Audited Accounts of the Ashburton Shire Council

A. P. PATERSON, President.

J. D. REIDY-CROFTS, Shire Clerk.

I have examined the books and accounts of the Shire of Ashburton for the year ended 30th June, 1968, and certify that the Annual Statements mentioned above correspond with the books of accounts, vouchers and documents submitted for audit, and are in my opinion correct, subject to my report.

C. GRIGG,
Local Government Auditor and Inspector.

## LOCAL GOVERNMENT ACT, 1960-1968.

City of Fremantle.

Notice of Intention to Borrow. Proposed Loan (No. 69) of \$137,500.

NOTICE is hereby given that the City of Fremantle proposes to borrow the sum of one hundred and thirty seven thousand five hundred dollars (\$137,500) to be expended on the following works within the City of Fremantle local government district:-

	ф
(1) Development of municipal re-	
serves and beaches	49,000
(2) Purchase of land for road and	
town planning purposes	38,500
(3) Construction of additional	
building facilities for the Royal	
Fremantle Golf Club and for	
the Fremantle Y.M.C.A.—all	
loan service costs, including	
principal and interest repay-	
ments, to be met in full by the	
bodies named	50,000
boules named	50,000
	\$137 500
	φτο 1,500

Plans, specifications and estimates of cost of the said works and a statement showing the proposed expenditure of the money to be borrowed, are open for inspection at the office of the Council for five (5) weeks from the date of publication hereof, between the hours of 8.30 a.m. and 5 p.m. from Monday to Friday in each week, public holidays excluded.

The amount of \$137,500 is to be raised by the sale of a debenture, repayable with interest by forty (40) equal half-yearly instalments of principal and interest over a period of twenty (20) years from date of issue.

The debenture shall bear interest at a rate not exceeding 6 per cent per annum. The amount of the said debenture and interest thereon is to be paid at the office of the Commonwealth Savings Bank of Australia, Fremantle.

Dated this 17th day of February, 1969.

W. FRED. SAMSON, Mayor.

S. W. PARKS,

Town Clerk.

## LOCAL GOVERNMENT ACT, 1960-1968. City of Fremantle.

Notice of Intention to Borrow.

Proposed Loan (No. 70) of \$162,500.

NOTICE is hereby given that the City of Fremantle proposes to borrow the sum of one hundred and sixty-two thousand five hundred dollars (\$162,500) to be expended on the construction of roads, footpaths and drainage works within the City of Fremantle local government district.

Plans, specifications and estimates of cost of the said works and a statement showing the proposed expenditure of the money to be borrowed, are open for inspection at the office of the Council for five (5) weeks from the date of publication hereof, between the hours of 8.30 a.m. and 5 p.m. from Monday to Friday in each week, public holidays

The amount of \$162,500 is to be raised by the sale of a debenture, repayable with interest by thirty (30) equal half-yearly instalments of principal and interest over a period of fifteen (15) years from date of issue.

The debenture shall bear interest at a rate not seeding 6 per cent per annum. The amount of exceeding 6 per cent per annum. The amount of the said debenture and interest thereon is to be paid at the office of the Commonwealth Savings Bank of Australia, Fremantle.

Dated this 17th day of February, 1969.

W. FRED. SAMSON,

Mayor.

S. W. PARKS, Town Clerk. LOCAL GOVERNMENT ACT, 1960-1968.

Town of Claremont.

Notice of Intention to Borrow.

Proposed Loan (No. 70) of \$30,000.

PURSUANT to section 610 of the Local Government Act, 1960, the Claremont Town Council hereby gives notice that it proposes to borrow money, by the sale of a debenture or debentures, on the following terms and for the following purpose: \$30,000 for 14 years at an interest rate not exceeding 6 per cent. per annum, repayable at the National Bank Savings Bank Limited, Claremont, by twenty-eight half-yearly instalments of principal and interest. Purpose: Improvements to Davies Road.

Specifications, estimates and statement required by section 609, are open for inspection at the office of the Council, during office hours, for 35 days after the publication of this notice.

Dated this 27th day of February, 1969.

E. H. MILNER, Mayor.

D. E. JEFFERYS, Town Clerk.

LOCAL GOVERNMENT ACT, 1960-1968.

Town of Midland

Notice of Intention to Borrow.

Proposed Loan (No. 60) of \$15,000.

PURSUANT to section 610 of the Local Government Act, 1960-1968, the Council of the Municipality of the Town of Midland hereby gives notice that it proposes to borrow money by the sale of debentures on the following terms and for the following purposes:—

(a) \$3,000 for 15 years at an interest rate not exceeding \$6 per cent. per annum payable at the office of the Council, Midland by 30 equal half yearly instalments of principal and interest.

Purposes:

- (i) Bellevue Hall Toilets—Improvements—\$1,800; and
- (ii) Midland Oval—Erection of Steel Fences—\$1,200. Total \$3,000.
- (b) \$5,600 for 5 years at an interest rate not exceeding \$6 per cent. per annum payable at the office of the Council, Midland by 10 equal half yearly instalments of principal and interest.

Purpose:

Purchase of the following motor trucks after allowing for trade-ins of two used trucks:—

- (i) 1 only 7 ton tip truck.
- (ii) 1 only 30 cwt. table top truck.
- (c) \$6,400 for 7 years at an interest rate not exceeding \$6 per cent. per annum payable at the office of Council, Midland by 14 equal half-yearly instalments of principal and interest.

Purpose: Puchase of 1 only Tractor Loader after allowing for trade-in of 1 used loader.

Plans, specifications, estimates and statement required by section 609 of the above act are open for inspection at the office of Council during office hours for 35 days after publication of this notice.

Dated this 20th day of February, 1969.

W. P. CALNON,

Mayor.

FRANK L. GAWNED, Town Clerk. LOCAL GOVERNMENT ACT, 1960-1968.

Town of Northam.

Notice of Intention to Borrow.

Proposed Loan (No. 79) of \$9,000.

PURSUANT to section 610 of the Local Govern ment Act, 1960-1968, the Northam Town Counci hereby gives notice of its intention to borrow money by the sale of a debenture or debentures or the following terms and for the following purposes \$9,000 for 15 years at a rate of interest not exceeding \$5.875 per centum per annum repayable half yearly at the Commonwealth Savings Bank of Australia, Perth. Purpose: To finance the purchase and erection of a caretaker's cottage and alterations to Council residences.

Estimates of proposals are open for inspection at the Council offices, Fitzgerald Street, Northam between the hours of 10 a.m. and 4 p.m. Monday to Fridays for a period of 35 days after the publication of this notice.

Dated this 21st day of February, 1969.

C. T. BEAVIS,

Mayor.

N. J. D. RIDGWAY, Town Clerk.

LOCAL GOVERNMENT ACT, 1960-1968.

Town of Northam.

Notice of Intention to Borrow.

Proposed Loan (No. 80) of \$4,500.

PURSUANT to section 610 of the Local Government Act, 1960-1968, the Northam Town Counci hereby gives notice of its intention to borrow mone by the sale of a debenture or debentures on the following terms and for the following purpose: \$4,500 for 15 years at a rate of interest not exceeding \$5.875 per centum per annum repayable half yearly at the Commonwealth Savings Bank of Australia, Perth. Purpose: To finance the purchase of land for road and parking area.

Estimates of proposals are open for inspection at the Council offices, Fitzgerald Street, Northam between the hours of 10 a.m. and 4 p.m. Monday to Fridays for a period of 35 days after the publication of this notice.

Dated this 21st day of February, 1969.

C. T. BEAVIS,

Mayor.

N. J. D. RIDGWAY, Town Clerk.

LOCAL GOVERNMENT ACT, 1960-1968.

Shire of Boddington.

Notice of Intention to Borrow.

Proposed Loan (No. 24) of \$4,000.

PURSUANT to section 610 of the Local Government Act, 1960-1968, the Boddington Shire Counci hereby gives notice of its intention to borrow mones by the sale of a debenture on the following terms and for the following purpose: \$4,000 for 10 years a an interest rate not exceeding 5.75 per cent. repayable at the State Government Insurance Office by twenty equal half-yearly payments of principa and interest. Purpose: To seal 3.85 miles of Crossman-Dwarda road under the Contributory Bitumen Scheme.

The specifications as required by section 609 are open for inspection during normal hours of the Shire Office for a period of 35 days after the publication of this notice.

Dated this 24th day of February, 1969.

T. CURNOW,

President.

N. G. LEACH,

Shire Clerk.

LOCAL GOVERNMENT ACT, 1960-1968.

Shire of Capel.

Notice of Intention to Borrow.

Proposed Loan (No. 22) of \$14,000.

PURSUANT to section 610 of the Local Government Act, 1960-1968 the Capel Shire Council hereby gives notice that it proposes to borrow money, by sale of a debenture or debentures on the following terms and for the following purpose: \$14,000 for a period of 15 years at a rate of interest not exceeding 6 per cent. per annum, repayable by 30 equal half yearly instalments of Principal and interest. Purpose: Construction of Football Club Rooms at Boyanup Memorial Park.

PLANS, specifications and estimates, as required by section 609 are open for inspection of ratepayers at the office of the Council during office hours, for 35 days after publication of this notice.

Dated this 27th day of February, 1969.

N.B.—It is hereby notified for general information that the repayment of the above Loan will be made in the proportion of 9/14ths by the Boyanup-Capel Dardanup Football Club and 5/14ths by the Council.

E. E. A. SCOTT, President.

W. M. WRIGHT, Shire Clerk.

LOCAL GOVERNMENT ACT, 1960-1968. Shire of Coolgardie.

Notice of Intention to Borrow.

Proposed Loan (No. 18) of \$19,000.

PURSUANT to section 610 of the Local Government Act 1960-1968 the Shire of Coolgardie hereby gives notice of its intention to borrow money, by the sale of debenture or debentures on the following terms for the following purpose: \$19,000 for a period of five (5) years at an interest rate of 5.5 per cent. per annum, repayable at the Bank of New South Wales of Kalgoorlie in 10 half-yearly instalments of principal and interest. Purpose: Purchase of 2 only 12 yard tip trucks.

Specifications, accepted tender prices and statements as required by section 609 of the act are available for inspection at the office of the Council, Bayley Street, Coolgardie, during ordinary office hours for 35 days after publication of this notice.

Dated this 17th day of February, 1969.

R. J. CRAWFORD, President.

B. G. WILLOUGHBY, Shire Clerk.

LOCAL GOVERNMENT ACT, 1960-1968. Shire of Dalwallinu.

Notice of Intention to Borrow. Proposed Loan (No. 50) of \$9,000.

PURSUANT to section 610 of the Local Government Act, 1960, the Dalwallinu Shire Council hereby gives notice that it proposes to borrow money by the sale of debentures, on the following terms and for the following purpose: \$9,000 for a term of 20 years, at a rate of interest not exceeding \$5.875 per cent, per annum, repayable at the Rural and Industries Bank of W.A., Perth, by 40 half-yearly instalments of principal and interest. Purpose: Construction of Caravan Park, Dalwallinu Lot 417, Reserve 29295.

Plans, specifications and estimates, as required by section 609, are open for inspection at the office of the Council, during normal office hours, for 35 days after publication of this notice.

Dated this 14th day of February, 1969.

H. L. ATKINSON, J.P., Shire President.

J. W. HARRIS, Acting Shire Clerk. LOCAL GOVERNMENT ACT, 1960.

Shire of Dowerin.

Notice of Intention to Borrow.

Proposed Loan (No. 51) of \$24,000.

PURSUANT to section 610 of the Local Government Act, 1960, the Dowerin Shire Council gives notice that it proposes to borrow money by the sale of debentures on the following terms and for the following purpose: \$24,000 for 27 years with a rate of interest not exceeding six (6) per cent. per annum repayable at the Superannuation Board, Perth, by 54 equal half-yearly instalments of principal and interest. Purpose: The Construction of Two (2) Brick and Tile Residences on Part Lot 204 Dowerin.

Plans specifications, estimates and a statement required by section 609 of the Act are open for inspection by ratepayers at the office of the Council during ordinary office hours for 35 days after publication of this notice.

Dated this 24th day of February, 1969.

Note: This is a Self Supporting Loan as the Dowerin Bowling and Amenities Club Inc. have entered into an agreement to meet the annual repayments and costs of raising the Loan. Therefore no additional rating has been required.

W. R. HAGBOOM, **P**resident.

A. READ,

Shire Clerk.

LOCAL GOVERNMENT ACT, 1960-1968.

Esperance Shire Council.

Notice of Intention to Borrow.

Proposed Loan (No. 93) of \$35,000.

PURSUANT to section 610 of the Local Government Act, 1960, The Esperance Shire Council hereby gives notice of its intention to borrow money by the sale of a debenture or debentures on the following terms and for the following purpose: \$35,000 for a period of 20 years at an interest rate of 5.875 per cent. per annum payable at the office of the Council, Windich Street, Esperance in 40 half yearly instalments of principal and interest. Purpose: The erection of employee's residences.

Plans and specifications estimates and the statement required by section 609 are open for inspection at the office of the Council during business hours for 35 days after publication of this notice.

Dated this 19th day of February, 1969.

W. S. PATERSON, President.

O. D. DRYSDALE, Shire Clerk.

LOCAL GOVERNMENT ACT, 1960-1968.

Shire of Greenough.

Notice of Intention to Borrow.

Proposed Loan (No. 5) of \$6,500.

PURSUANT to section 610 of the Local Government Act, 1960-1968, the Greenough Shire Council gives notice that it proposes to borrow by the sale of debentures on the following terms and for the following purpose: \$6,500 for 5 years with a rate of interest not exceeding six per cent. per annum repayable at the Bank of New South Wales, Geraldton, by 10 equal half-yearly instalments of principal and interest. Purpose: Purchase of fire fighting equipment for the Combined Bush Fire Brigade.

Plans, specifications, estimates and a statement required by section 609 of the Act are open for inspection by ratepayers at the office of the Council during ordinary office hours for 35 days after publication of this notice.

Note: Repayment of the abovementioned loan will be the responsibility of the Combined Bush Fire Brigade and thereby will throw no burden or expense on the ratepayers of the district.

Dated this 14th day of February, 1969.

E. V. SEWELL, President.

K. H. FOSKEW, Shire Clerk.

LOCAL GOVERNMENT ACT, 1960-1968.

Shire of Lake Grace.

Notice of Intention to Borrow.

Proposed Loan (No. 61) of \$20,000.

PURSUANT to section 610 of the Local Government Act, 1960-1968, the Lake Grace Shire Council hereby gives notice that it proposes to borrow money by the sale of a debenture on the following terms and for the following purpose: \$20,000 for a period of fifteen (15) years at a rate of interest not exceeding six per cent. per annum payable at the Bank of New South Wales, Perth in thirty (30) equal instalments of principal and interest. Purpose: The erection of two houses for employees on Lot 174 Stubbs Street and Lot 247 Mather Street, Lake Grace.

Plans, specifications and estimates of cost as required by section 609 are open for inspection at the office of the Council during business hours for 35 days after the publication of this notice.

Dated this 20th day of February, 1969.

A. E. WRIGHT,
President.
L. W. SMITH,
Shire Clerk.

## LOCAL GOVERNMENT ACT, 1960-1968.

Shire of Lake Grace.

Notice of Intention to Borrow.

Proposed Loan (No. 62) of \$25,000.

PURSUANT to section 610 of the Local Government Act 1960 the Lake Grace Shire Council hereby gives notice that it proposes to borrow money by the sale of a debenture on the following terms and for the following purpose. \$25,000 for a period of fifteen (15) years at a rate of interest not exceeding six per cent. per annum payable at a Bank of New South Wales, Perth in thirty (30) equal instalments of principal and interest. Purpose: The erection and furnishing of an employee's residence on Lot 243, Clarke Avenue, Lake Grace.

Plans, specifications and estimates of cost as required by section 609 are open for inspection at the office of the Council during business hours for 35 days after publication of this notice.

Dated this 20th day of February, 1969.

A. E. WRIGHT,
President.
L. W. SMITH,
Shire Clerk.

LOCAL GOVERNMENT ACT, 1960-1968.

Shire of Lake Grace.

Notice of Intention to Borrow.

Proposed Loan (No. 63) of \$4,000.

PURSUANT to section 610 of the Local Government Act 1960 the Lake Grace Shire Council hereby gives notice that it proposes to borrow money by the sale of a debenture on the following terms and for the following purpose. \$4,000 for a period of ten (10) years at a rate of interest not exceeding five point eight seven five (5.875%) per cent. per annum payable at the Bank of New South Wales, Perth in twenty (20) equal instalments of Principal

and interest. Purpose: The renovations to an employees house situated on Lot 183, Bennett Street, Lake Grace.

Plans, specifications and estimates of cost as required by section 609 are open for inspection at the office of the Council during business hours for 35 days after the publication of this notice.

Dated this 20th day of February, 1969.

A. E. WRIGHT, President.

L. W. SMITH, Shire Clerk.

LOCAL GOVERNMENT ACT, 1960-1968.

Shire of Moora.

Notice of Intention to Borrow.

Proposed Loan (No. 144) of \$21,000.

PURSUANT to section 610 of the Local Government Act, 1960-1968, the Moora Shire Council hereby gives notice that it proposes to borrow money, by sale of debenture, on the following terms and for the following purpose: \$21,000 for a period of fifteen (15) years, at a rate of interest not exceeding 6 per cent. per annum, repayable at the office of the Shire of Moora, Padbury Street, Moora, by thirty (30) equal half yearly instalments of principal and interest. Purpose: Construction of Pavilion on Watheroo Sports Ground.

Plans, specifications and estimates, as required by section 609 are open for inspection of ratepayers at the office of the Council during office hours, for 35 days after publication of this notice.

In the opinion of the Council special benefits will be conferred on the North Ward and one half of the rating required to meet the repayments of the loan will be levied on rateable land in the North Ward and the balance will be levied on all rateable land in the Shire as a whole.

Dated this 21st day of February, 1969.

A. S. CRANE, President.

W. O. BRYDEN, Acting Shire Clerk.

LOCAL GOVERNMENT ACT, 1960-1968.

Shire of Mount Magnet.

Notice of Intention to Borrow.

Proposed Loan (No. 12) of \$10,500.

PURSUANT to section 610 of the Local Governmen Act, 1960-1968, the Mount Magnet Shire Counci hereby gives notice that it proposes to borrow mone; by the sale of debenture or debentures, on the following terms and for the following purpose \$10,500 for 10 years with interest at the maximum rate of \$6.50 per cent. per annum, repayable a the Commonwealth Savings Bank of Australia Perth, by twenty half-yearly instalments of principal and interest. Purpose: Repairs and renovations to Council buildings.

Plans, specifications, an estimate of costs thereof and statements, required by section 609, are oper for inspection by ratepayers at the Council's Office 27 Hepburn Street, Mount Magnet, between th hours of 9.00 a.m. and 5.00 p.m., Monday to Friday excluding public holidays, for a period of thirty five (35) days after the publication of this notice

G. F. JENSEN, President.

> W. BANT, Shire Clerk.

LOCAL GOVERNMENT ACT, 1960-1968.

Pingelly Shire Council.

Notice of Intention to Borrow.

Proposed Loan (No. 36) of \$12,000.

PURSUANT to Section 610 of the Local Government Act, 1960, the Pingelly Shire Council hereby gives notice that it proposes to borrow money by the Sale of debentures on the following terms and for the following purposes: \$12,000 for thirty-five years at a rate of interest of 5.875 per cent per annum, repayable at the Superannuation Board, Perth, by seventy (70) equal half yearly instalments of principal and interest. Purpose: to purchase, renovate and erect a garage on, Pingelly Town Lot 609. Certificate of Title Volume 1265, Folio 289.

Plans and specifications and statements required by Section 609 of the Act are open for inspection at the offices of the Council during office hours for thirty five days after publication of this notice.

Dated this 21st day of February, 1969.

LES. S. WATTS, President.

W. C. ROBINSON, Shire Clerk.

LOCAL GOVERNMENT ACT, 1960-1968.

Shire of Ravensthorpe.

Notice of Intention to Borrow.

Proposed Loan (No. 29) of \$16,000.

PURSUANT to section 610 of the Local Government Act, 1960-1968, the Ravensthorpe Shire Council hereby gives notice that it proposes to Council hereby gives notice that it proposes to borrow money by the sale of debentures on the following terms and for the following purpose: \$16,000 for a period of thirty-six (36) years at a rate of interest not exceeding 6 per cent. per annum payable at the Superannuation Board, Perth, in seventy-two (72) equal instalments of principal and interest. Purpose: The erection of a timber-framed house Type T3/110BR on Lot 227 Spence Street, Ravensthorpe, for the accommodation of a Land Inspector. modation of a Land Inspector.

Plans, specifications and estimate of cost as required by section 609 are open for inspection at the office of the Council during business hours for 35 days after the publication of this notice.

Dated this 24th day of February, 1969.

A. W. ARCHER. President.

A. J. PEDDER Shire Clerk.

Note: The repayment of principal and interest will be met by the State Government so no loan rate will be charged on the rateable property of the Shire.

LOCAL GOVERNMENT ACT, 1960-1968. Shire of Three Springs. Notice of Intention to Borrow. Proposed Loan (No. 59) of \$8,000.

PURSUANT to section 610 of the Local Government Act, 1960, the Three Springs Shire Council hereby gives notice that it proposes to borrow money by the sale of Debentures or a Debenture on the following terms and for the following purpose: \$8,000 for five (5) years with interest not exceeding \$6 per cent. per annum repayable by equal half-yearly payments of principal and interest. Purpose: Purchase of tandem wheel truck.

The plans and specification and estimates of costs as required by section 609 are open for inspection of ratepayers at the office of the Council during business hours for 35 days after the publication of this notice.

P. L. MILLARD,

President.

L. M. PHIEL, Shire Clerk. LOCAL GOVERNMENT ACT, 1960-1968.

Shire of Williams.

Notice of Intention to Borrow.

Proposed Loan (No. 23) of \$24,000.

PURSUANT to the provisions of section 610 of the Local Government Act 1960-1968, the Williams Shire Council gives notice that it proposes to borrow money by the sale of debentures on the following terms and for the following purposes: \$24,000 for twenty years at 5.875 per cent. per annum, repayable at the office of the Superannuation Board, Perth, by 20 equal instalments of principal and interest. Purpose: The erection of employee's housing.

An estimate of the cost thereof, and the statement required by section 609 of the Local Government Act, 1960-1968, are open for inspection at the office of the Council during ordinary office hours 35 days after the publication of this notice.

Dated this 25th day of February, 1969.

W. C. CARNE, President.

D. H. TINDALE. Shire Clerk.

## SHIRE OF COLLIE.

To James Lewis Murray of Collie, Timber Contractor or such other person being the owner of Collie Town Lots 294 and 295 Bunbury Street,

TAKE NOTICE that by virtue of the powers conferred under the provisions of section 408 of the Local Government Act, 1960-1968, the Collie Shire Council being the Local Authority in and for the District of Collie, hereby declares that the house situated on Lots 294 and 295 Bunbury Street, Collie is a neglected building and further directs that such house shall be taken down and removed by you before the expiration of 35 days from the date of this notice. The site is to be left in a clean condition and all rubbish removed to a place appointed by the Local Authority.

By order of the Council,

P. McNAB, Shire Clerk.

20th February, 1969.

## LOCAL GOVERNMENT ACT, 1960-1968.

Shire of Peppermint Grove.

Change of Valuation System.

NOTICE is hereby given pursuant to Section 533 (11) of the Local Government Act 1960-1968, of the intention of the Council of the Shire of Peppermint Grove after the expiration of 35 days from the date of this notice, during which time a demand that a poll be taken may be presented in accordance with Section 533 (12) of the said Act, to request the Governor to make an order authorising the Council to change its system of valuation to the annual value system with effect from the 1st July, 1970.

> T. WORSLEY Shire Clerk.

LOCAL GOVERNMENT ACT, 1960-1968.

Shire of Greenough.

Beach Inspector.

IT is hereby notified for general information that Russ Perry has been appointed Beach Inspector for the Shire of Greenough.

Dated this 14th day of February, 1969.

K. H. FOSKEW. Shire Clerk.

## SHIRE OF COOLGARDIE.

Traffic Inspector.

IT is hereby notified for public information that Leonard Keith Perry has been appointed Traffic Inspector for the Shire of Coolgardie as from 13/2/69.

The appointment of Ivor W. C. Gent is hereby cancelled.

> B. G. WILLOUGHBY Shire Clerk.

## TRAFFIC ACT, 1919.

Shire of Dalwallinu.

IT is hereby notified for general information that the appointment of Edward Ernest Duffy, as Traffic Inspector, for the Shire of Dalwallinu is hereby cancelled.

Dated this 25th day of February, 1969.

R. A. L. BROOMHALL Shire Clerk.

## SHIRE OF DUNDAS.

IT is hereby notified for general information that Leonard Keith Perry has been appointed as a Traffic Inspector for the Shire of Dundas.

The appointment of I. W. C. Gent is hereby cancelled.

> V. A. DUNN Shire Clerk.

## SHIRE OF MUNDARING.

IT is hereby notified for public information that Messrs Trevor Frank Stribling, Michael Powell Johnston and Alan James Winstone have been appointed Traffic Inspectors for the Shire of Mundaring as from 13th February, 1969.

> K. A. PUSTKUCHEN, President.

## TRAFFIC ACT, 1968.

Victoria District Traffic Committee. Comprising the Shires of Greenough, Irwin, Chapman Valley and Mullewa

IT is hereby notified for general information that Paul Cox has been appointed Traffic Inspector under the provisions of the Traffic Act, 1968, for the Shires of Greenough, Irwin, Chapman Valley and Mullewa.

Dated this 23rd day of February, 1969

K. H. FOSKEW, Secretary to the Region.

## SHIRE OF YALGOO.

Traffic Inspector.

NOTICE is hereby given that the appointment of Sidney R. Hardwicke is cancelled.

Notice is hereby given that Graeme J. McDonald has been appointed a Traffic Inspector for the Shire of Yalgoo.

L. J. BROAD, J.P. President.

HEALTH ACT, 1911-1968. (Sections 55 and 57.) Shire of Carnarvon.

Morgan Town Sewerage Scheme.

NOTICE is hereby given that an application and general plan and description of a Sewerage Scheme for the area comprising Town Planning Scheme Number 1 (Morgan Town) has been forwarded to the Commissioner of Public Health for approval.

Copies of the General plan and description c be inspected at the Office of the Department Public Health, 57 Murray Street, PertIn, and t Office of the Council of the Shire of Carnarvo Francis Street, Carnarvon, during normal hours.

> G. WHITELEY. Shire Clerk.

LOCAL GOVERNMENT ACT, 1960-1968. Town of Bunbury.

Loans.

Department of Local Government, Perth, 20th February, 1969.

L.G. 422/66.

IT is hereby notified for public information th His Excellency the Governor has approved of the development of lots 198 and 199 adjacent to the corners of Wellington, Wittenoom and Princ Streets, as a parking area, as a work and unde taking for which money may be borrowed und Part XXVI of the Local Government Act, 196 1968, by the Bunbury Town Council.

R. C. PAUST, Secretary for Local Government.

LOCAL GOVERNMENT ACT, 1960-1968. Shire of Corrigin.

Loan.

Department of Local Government, Perth, 20th February, 1969.

L.G. 588/60.

IT is hereby notified for public information th His Excellency the Governor has approved of the erection of a residence for a doctor on lots 4 and 447 Murphy Street, Corrigin—

- (1) as a work and undertaking for whic money may be borrowed under Part XXV of the Local Government Act, 1960-196 and
- (2) to be let on lease or sold under contra of sale under section 514 of that Act; by the Corrigin Shire Council.

R. C. PAUST, Secretary for Local Government.

LOCAL GOVERNMENT ACT, 1960-1968. Shire of Kondinin.

Department of Local Government, Perth, 20th February, 1969.

L.G. 877/67.

IT is hereby notified for public information th His Excellency the Governor has approved of the extensions to the buildings on Reserve 29229, a work and undertaking for which money may l borrowed under Part XXVI of the Local Government Act, 1960-1968, by the Kondinin Shire Cou

R. C. PAUST, Secretary for Local Government.

LOCAL GOVERNMENT ACT, 1960-1968. Shire of Plantagenet.

Loans.

Department of Local Government, Perth, 20th February, 1969.

L.G. 724/67.

IT is hereby notified for public information th His Excellency the Governor has approved of the extension to farming properties of the State Ele tricity Commission's distribution service,

as a work and undertaking for which mon-may be borrowed under Part XXVI, of the Local Government Act, 1960-1968,

by the Plantagenet Shire Council.

R. C. PAUST, Secretary for Local Government. LOCAL GOVERNMENT ACT, 1960-1968.

Shire of York.

T₊∩ຂກ

Department of Local Government, Perth, 20th February, 1969.

L.G. 627/52.

IT is hereby notified for public information that His Excellency the Governor has approved of the purchase of a residence on land the subject of Certificate of Title Volume 1172 Folio 57 and the development of the property as a doctor's residence and surgery—

- (1) As a work and undertaking for which money may be borrowed under Part XXVI of the Local Government Act, 1960-1968; and
- (2) To be let on lease or sold under contract of sale under Section 514 of that Act, by the

York Shire Council.

R. C. PAUST, Secretary for Local Government.

LOCAL GOVERNMENT ACT, 1960-1968.

Shire of Donnybrook.

Loan for Housing

Department of Local Government, Perth, 20th February, 1969.

L.G. 650/60.

IT is hereby notified for public information that His Excellency the Governor has approved of the erection of a residence for a doctor on portion of Reserve 6952 Donnybrook Town Lots 107 and 229 Steere Street, Donnybrook—

- (1) as a work and undertaking for which money may be borrowed under Part XXVI of the Local Government Act, 1960-1968; and
- (2) to be let on lease or sold under contract of sale under section 514 of that Act; by the Donnybrook Shire Council.

R. C. PAUST, Secretary for Local Government.

LOCAL GOVERNMENT ACT, 1960-1968.

Shire of Quairading.

Loan for Housing.

Department of Local Government, Perth, 20th February, 1969.

L.G. 362/66.

IT is hereby notified for public information that His Excellency the Governor has approved of the erection of a house in Lot 251 Quairading for occupation by a Weed Control Officer—

- as a work and undertaking for which money may be borrowed under Part XXVI of the Local Government Act, 1960-1968; and
- (2) to be let on lease or sold under contract of sale under section 514 of that Act, by the Quairading Shire Council.

R. C. PAUST, Secretary for Local Government.

LOCAL GOVERNMENT ACT, 1960-1968.

Shire of Canning.

Overdraft.

Department of Local Government, Perth, 20th February, 1969.

L.G. 715/65.

IT is hereby notified for general information that His Excellency the Governor has approved, pursuant to the provisions of Section 600 of the Local Government Act, 1960-1968, the Canning Shire Council obaining an advance of \$45,000 from a Bank by means of a special overdraft for the purpose of implementing its Town Planning Scheme No. 11.

R. C. PAUST, Secretary for Local Government.

LOCAL GOVERNMENT ACT, 1960-1968.

Town of Bunbury.

Lease of Land.

Department of Local Government,
Perth, 20th February, 1969.

L.G. 593/66.

IT is hereby notified for public information that His Excellency the Governor has directed, under the provisions of section 267 of the Local Government Act, 1960-1968, that the Bunbury Town Council may lease portion of Bunbury Endowment Reserve 670 to the Bunbury Sports Youth Association, without calling public tenders.

R. C. PAUST, Secretary for Local Government.

LOCAL GOVERNMENT ACT, 1960-1968.

Shire of Kondinin.

Lease of Land.

Department of Local Government, Perth, 20th February, 1969.

L.G. 566/65.

IT is hereby notified for public information that His Excellency the Governor has directed, under the provisions of section 267 of the Local Government Act, 1960-1968, that the Kondinin Shire Council may lease Reserve 29229 to the Kondinin Golf Club, without calling public tenders.

R. C. PAUST, Secretary for Local Government.

LOCAL GOVERNMENT ACT, 1960-1968.
Shire of Ravensthorpe.

Lease of Land.

Department of Local Government, Perth, 20th February, 1969.

L.G. 249/67.

IT is hereby notified for public information that His Excellency the Governor has directed under the provisions of section 267 of the Local Government Act, 1960-1968, that the Ravensthorpe Shire Council may lease Hopetoun Lot 251 Reserve 25270, without calling public tenders.

R. C. PAUST, Secretary for Local Government.

LOCAL GOVERNMENT ACT, 1960-1968.

Town of Boulder.

Sale of Land.

Department of Local Government, Perth, 20th February, 1969.

L.G. 178/65.

IT is hereby notified for public information that His Excellency the Governor has directed, under the provisions of Section 266 of the Local Government Act, 1960-1968, that the Boulder Town Council may sell—

- portion of Boulder Town Lot 45 Diagram 815 Certificate of Title Volume 104, Folio 20A, and
- (2) Portion of Boulder Town Lot 45 Certificate of Title Volume 97 Folio 98A.

R. C. PAUST, Secretary for Local Government. LOCAL GOVERMENT ACT, 1960-1968. Shire of Mandurah.

Sale of Land.

Department of Local Government, Perth, 20th February, 1969.

L.G. 238/61.

IT is hereby notified for public information that His Excellency the Governor has directed, under the provisions of Section 266 of the Local Government Act, 1960-1968, that the Mandurah Shire Council may sell portion of Cockburn Sound Location 16 and being Lots 58, 78, 79 and 80, Certificate of Title Volume 77, Folio 111A (formerly Volume 1233, Folio 734) Diagram No. 35579, Memorial No. 25/1375.

R. C. PAUST, Secretary for Local Government. LOCAL GOVERNMENT ACT, 1960-1968.

Shire of Narembeen.

Sale of Land.

Department of Local Government, Perth, 20th February, 1969

L.G. 485/57.

IT is hereby notified for public information the His Excellency the Governor has directed, until the provisions of Section 266 of the Local Government Act, 1960-1968 that the Narembeen Sin Council may sell Lot 16, Churchill Street, Narebeen, by private treaty.

R. C. PAUST, Secretary for Local Government

## LOCAL GOVERNMENT ACT, 1960-1968.

City of Perth.

Closure of Private Street.

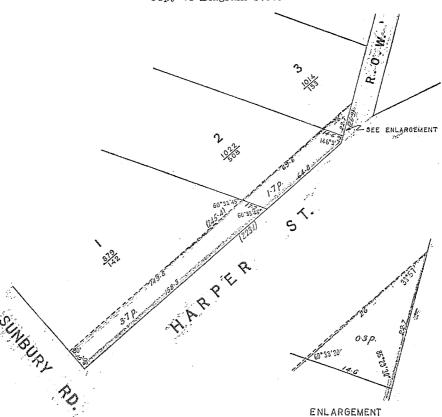
Department of Local Government, Perth, 25th February, 1969.

L.G. 275/68 'C'

NOTICE is hereby given in pursuance of the provisions of section 297 'A' of the Local Government Act, 1960-1968, that His Excellency the Governor has approved of the closing of the private street in accordance with a resolution passed by the Perth City Council on the 16th September, 1968, "that the right-of-way between the eastern boundary of Lots 1, 2 and 3 Clydesdale Street and Harper Street, shown coloured green on City of Perth Plan 3667, be closed and the land divided as shown on the compiled diagram".

R. C. PAUST, Secretary for Local Government.

Schedule, Copy of Diagram 37375.



# LOCAL GOVERNMENT ACT, 1960-1968.

City of Perth.

Closure of Private Street.

Department of Local Government, Perth, 25th February, 1969.

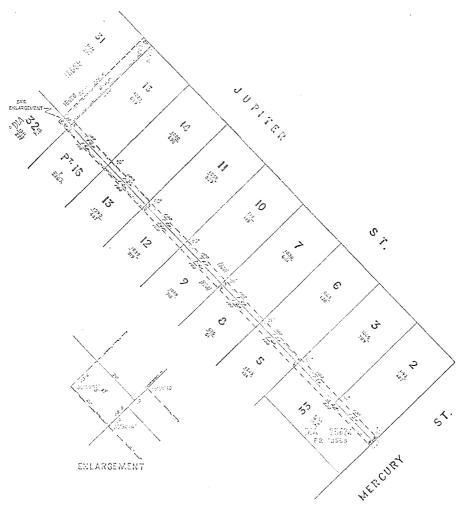
L.G. 275/68E.

NOTICE is hereby given in pursuance of the provisions of section 297A of the Local Government Act, 1960-1968, that His Excellency the Governor has approved of the closing of the private street in accordance with a resolution passed by the Perth City Council on the 18th October, 1968, "that the right-of-way off Mercury Street, between Lot 33 Mercury Street and Lot 2 Jupiter Street and proceeding north-westerly to a point at the rear of Lot 32 Rutland Avenue, then north-easterly between Lots 31 and 15 Jupiter Street to Jupiter Street and shown coloured green on City of Perth Plan 3508 be closed, and the land therein be amalgamated with the abutting lots as shown in the compiled diagram".

R. C. PAUST, Secretary for Local Government.

#### Schedule.

Copy of Diagram 37433.



LOCAL GOVERNMENT ACT, 1960-1968.

Town of Cottesloe.

Closure of Private Street.

Department of Local Government, Perth, 25th February, 1969.

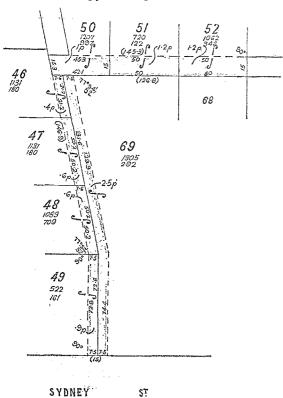
L.G. 82/60.

NOTICE is hereby given in pursuance of the provisions of section 297A of the Local Government Act, 1960-1968, that His Excellency the Governor, has approved of the closing of the private street in accordance with a resolution passed by the Cottesloe Town Council on the 24th July, 1968—

- (1) that the portion of the private street between Sydney and MacArthur Street, Cottesloe which abuts the rear of lots 46, 47, 48 and 49 Marine Parade and the side boundary of lot 69 be closed and amalgamated with those lots as shown on plan;
- (2) that the portion of the private street abutting the rear of lots 50, 51 and 52 MacArthur Street and lots 69 and 68 Sydney Street be closed and amalgamated with the said lots 50, 51 and 52 MacArthur Street.

R. C. PAUST, Secretary for Local Government.

Schedule. Copy of Diagram 37434.



LOCAL GOVERNMENT ACT, 1960-1968.

Town of Mosman Park.

Closure of Private Street.

Department of Local Government, Perth, 25th February, 1969.

L.G. 265/63A.

NOTICE is hereby given in pursuance of the provisions of section 297A of the Local Government Act, 1960-1968, that His Excellency the Governor, has approved of the closing of the private street in accordance with a resolution passed by the Mosman Park Town Council on the 24th October,

1968, "that the private street abutting the eastern boundary of Lot 50 and the western boundary of Lot 4 being portion of Swan Location 267 and being land contained in Certificate of Title Volume 18: Folio 35 be closed and the land contained therein be allocated to the said Lot 50".

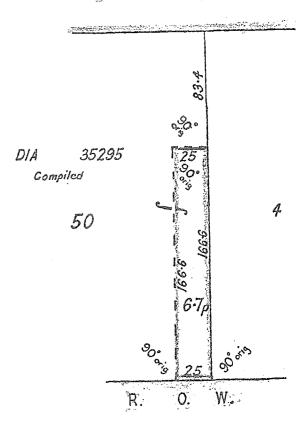
R. C. PAUST, Secretary for Local Government.

Schedule.

Copy of Diagram 37437.

GLYDE

ST



LOCAL GOVERNMENT ACT, 1960-1968.

Shire of Perth.

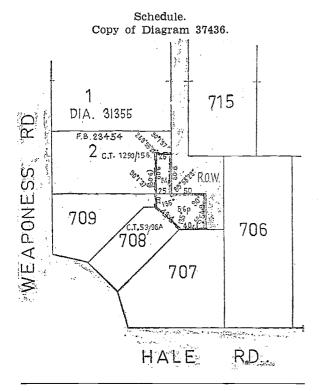
Closure of Private Street.

Department of Local Government, Perth, 25th February, 1969.

L.G. 257/68.

NOTICE is hereby given in pursuance of the provisions of section 297A of the Local Government Act, 1960-1968, that His Excellency the Governor, has approved of the closing of the private street as shown on the plan in the Schedule hereunder; in accordance with a resolution, passed by the Perth Shire Council on the 26th November, 1968, "that the private street abutting lots 2, 709, 708 and 707 Weaponess Road and Lot 706 Hale Road and being portion of Swan Location 3174 and being portion of the land marked Right-of-Way and coloured brown on Land Titles Office plan 6028 comprised in Certificate of Title Volume 1051 Folio 664 be closed and allocated as shown on the plan attached to Lots 2 and 708 Weaponess Road".

R. C. PAUST, Secretary for Local Government.



## THE ARCHITECTS' BOARD OF WESTERN AUSTRALIA.

Perth, 24th February, 1969.

IT is hereby published for general information that Messrs. A. C. Ednie-Brown and G. G. Harler were elected members of the above Board to take effect from the 31st January, 1969.

> E. J. ATKINS Registrar.

## WEIGHTS AND MEASURES ACT, 1915-1967.

Department of Labour, Perth, 21st February. 1969.

IT is hereby notified that His Excellency the Governor in Council has approved of the appointments as Inspectors of Weights and Measures in accordance with section 6 of the Weights and Measures Act of-

Mr. Malcolm Lawrence Heap, Mr. David Wilfred Painter,

Mr. William Albert Maker.

C. A. REEVE, Secretary for Labour.

## FACTORIES AND SHOPS ACT, 1963-1965.

## Order.

I, DESMOND HENRY O'NEIL, being the Minister for the time being charged with the administration of the Factories and Shops Act, 1963-1965, acting pursuant to the provisions of subsection (1) of section 7 of that Act, do hereby order—

- (a) that all of the provisions of the Factories and Shops Act, 1963-1965, do not apply in respect of all factories, shops and warehouses situated north of the twentieth parallel of South latitude; and
- (b) that sections eighty-five to ninety-four, both inclusive, and subsection (1) of section ninety-five, of that Act do not apply in respect of all shops situated between the twenty-sixth and twentieth parallels of South latitude.

D. H. O'NEIL. Minister for Labour.

Approved by His Excellency the Governor in Executive Council, this 19th day of February, 1969.

W. S. LONNIE, Clerk of the Council.

### AGRICULTURAL PRODUCTS ACT, 1926-1968.

Department of Agriculture, South Perth, 28th February, 1969.

THE UNDERSIGNED MINISTER FOR AGRI-CULTURE, being the Minister charged with the administration of the Agricultural Products Act, 1926-1968, for the time being acting in exercise of the power in this behalf conferred upon me by section 3D of the said Act, and on the recom-mendation of the Citrus Sales Advisory Committee constituted under the Act do hereby prohibit the sale except for the purpose of export of all grades and varieties of citrus fruits as listed in column 1 of the schedule hereto that are below the minimum sizes specified in column 2 of the schedule, from the 28th February, 1969, until further notice but in any case not later than the 30th June, 1969.

A person shall not sell, except for the purpose of export from the State, any citrus fruits of which the sale is, pursuant to the provisions of section 3D of the Act prohibited and any person who contravenes the provisions of this section commits

an offence.

Penalty: One hundred dollars.

Dated this 28th day of February, 1969.

C. D. NALDER, Minister for Agriculture.

Minimum

#### Schedule

Grade and Variet; (Column 1.)	ÿ.		Siz (Colur Inc	nn 2)
Valencia Oranges Special Grade Standard Grade Plain Grade		 $2\frac{3}{8}$	(225 c (225 c (182 c	ount)

# AGRICULTURAL PRODUCTS ACT, 1926-1968. Department of Agriculture, South Perth, 28th February, 1969.

THE UNDERSIGNED MINISTER FOR AGRI-CULTURE, being the Minister charged with the administration of the Agricultural Products Act, 1926-1968, acting in exercise of the power in this behalf conferred upon me by section 3D of the said Act, and on the recommendation of the Apple Sales Advisory Committee constituted under the Act, do hereby revoke the prohibition concerning Act, do hereby revoke the prohibition concerning the sale of apples and pears as proclaimed by notice in *The West Australian* newspaper of 8th February, 1969, and the *Government Gazette* of 9th February, 1969, under the provisions of the aforesaid section 3D and hereby prohibit the sale, except for the purpose of export of all apples and pears of the grades and varieties as listed in column (1) of the schedule hereto, that are below the (1) of the schedule hereto that are below the minimum sizes specified in column (2) of the schedule immediately opposite the name of the variety and grade, for the period 28th February, 1969, to 31st December, 1969.

A person shall not sell, except for the purpose of export from the State, any apples or pears of which the sale is, pursuant to the provisions of this section, prohibited and any person who contravenes the provisions of this section commits an offence.

Penalty: One hundred dollars.

## C. D. NALDER Minister for Agriculture.

Minimum

Grade and Variety.	Size
(Column 1.)	(Column 2)
	Inches.
Apples.	,
Domestic Grades (all varieties)—All size	<b>:e</b> s
prohibited.	
Extra Fancy Grade Jonathon	21/4
	$\begin{array}{ccc} & 2\frac{1}{4} \\ & 2\frac{1}{4} \end{array}$
O 11 1 1 1 1 1 1 1 1 1 1 1 1 1 1 1 1 1	21
Plain Grade Jonathon-All sizes pr	0-
hibited.	
Cooker Grade Jonathon	23

G . 1 . 1 . 7			imum
Grade and Variety. (Column 1.)		(Colu	ze mn 2
Apples			ches.
Apples. Extra Fancy Grade Red Jona	thon		o 1
Fancy Grade Red Jonathon			2¼ 2¼
Fancy Grade Red Jonathon Orchard Grade Red Jonathon			$2rac{7}{4}$
Plain Grade Red Jonathan Cooker Grade Red Jonathon Extra Fancy Grade Delicious			2½
Extra Fancy Grade Delicious			2골 <b>2</b> 불
Fancy Grade Delicious			$2\frac{1}{2}$
Orchard Grade Delicious			$2\frac{1}{2}$
Plain Grade Delicious—All sizes ted.	_	J1-	
Cooker Grade Delicious			$2\frac{3}{4}$
Extra Fancy Grade Red Delicion Fancy Grade Red Delicious Orchard Grade Red Delicious	us		2용 83
Orchard Grade Red Delicious	• • • • • • • • • • • • • • • • • • • •		2봉 2용
Dlain Cuada Dad Dalisiana			$2\frac{1}{2}$
Cooker Grade Red Delicious			$2\frac{3}{4}$
Extra Fancy Grade Golden Deli Fancy Grade Golden Delicious	cious.		2출 2월
Orchard Grade Golden Deliciou	s		$2_{3}^{2}$
Plain Grade Golden Delicious .			28
Cooker Grade Golden Delicious Extra Fancy Grade Cleopatra			$rac{2rac{1}{2}}{2rac{3}{8}}$
Fancy Grade Cleopatra			⊿த் 2த்
Fancy Grade Cleopatra Orchard Grade Cleopatra Plain Grade Cleopatra			$2\frac{1}{2}$
Plain Grade Cleopatra Cooker Grade Cleopatra Extra Fancy Grade Dunns Seedl			$2\frac{1}{2}$
Cooker Grade Cleopatra	ing		$f{2}_{rac{1}{2}}^{rac{1}{2}}$
Fancy Grade Dunns Seedling			$2\frac{1}{2}$
Orchard Grade Dunns Seeding			21
Plain Grade Dunns Seedling Cooker Grade Dunns Seedling Extra Fancy Grade Staymans Wangy Grade Staymans Winess			$2rac{1}{2} \ 2rac{1}{2}$
Extra Fancy Grade Staymans	 Wines	ap	$2\frac{1}{2}$
Fancy Grade Staymans Winesa Orchard Grade Staymans Winesa Plain Grade Staymans Winesap	ар		$2\frac{1}{2}$
Orchard Grade Staymans Wines	sap		$2\frac{1}{2}$
Plain Grade Staymans Winesap	 າກ		$rac{2rac{1}{2}}{2rac{1}{2}}$
Cooker Grade Staymans Winess Extra Fancy Grade Granny Sm	ith		28
Fancy Grade Grandy Smith			2≩
Orchard Grade Granny Smith	• • • •		$rac{2rac{1}{2}}{2rac{1}{8}}$
Plain Grade Granny Smith Cooker Grade Granny Smith			$2\frac{3}{4}$
Extra Fancy Grade Statesman			$2\frac{1}{4}$
Fancy Grade Statesman		••••	$\frac{24}{24}$
Extra Fancy Grade Statesman Fancy Grade Statesman Orchard Grade Statesman Plain Grade Statesman—All si	 zes 191		aa.
hibited.			
Cooker Grade Statesman Extra Fancy Grade Democrat		• • • •	$rac{2rac{1}{2}}{2rac{1}{4}}$
			$\frac{24}{2\frac{1}{4}}$
Orchard Grade Democrat Plain Grade Democrat—All six			$2rac{ ilde{4}}{4}$
	zes pr	·0-	
hibited. Cooker Grade Democrat			$2\frac{1}{2}$
Extra Fancy Grade Rokewood			$2\frac{1}{4}$
Fancy Grade Rokewood			$2^{\frac{1}{4}}$
Orchard Grade Rokewood Plain Grade Rokewood—All si	 zes ni		$2\frac{1}{4}$
hibited.	ZCD DI	.0	
			$2\frac{1}{2}$
Cleopatras may not be sold e Cooker Grade before 3rd			
Golden Delicious may not	be so	old	
except as Cooker Grad	e befo	ore	
10th March.	2014 6	. **	
Granny Smiths may not be cept as Cooker Grade	soia e e hefa	ore	
31st March.			
Granny Smiths may not be			
Plain Grade after 31st	Augu	ist.	
Pears.	477		
Domestic Grade (all varieties)—prohibited.	-AII si	zes	
			$2\frac{1}{4}$
Fancy Grade Bartlett			$2\frac{1}{4}$
		****	$2\frac{1}{2}$
			$2\frac{1}{2}$
Extra Fancy Grade Packham			$2\frac{1}{4}$
Fancy Grade Packham			$\frac{24}{4}$
m; , ~ ; n l-l	• • • • •		$2rac{1}{4} \ 2rac{1}{2}$
Cooker Grade Packham			$2^{\tilde{1}}_2$
Extra Fancy Grade Comice			$2\frac{1}{4}$
Fancy Grade Comice			24

Orchard Grade Comice			$2\frac{1}{4}$
Plain Grade Comice			$2^{\frac{7}{2}}$
Cooker Grade Comice			$\tilde{2}^{\tilde{3}}$
Extra Fancy Grade Josephine			$2\frac{5}{4}$
Fancy Grade Josephine			$2\frac{1}{4}$
Orchard Grade Josephine			$2\frac{1}{4}$
Plain Grade Josephine			$\frac{24}{24}$
Cooker Grade Josephine			21
Extra Fancy Grade Winter Nel	ic		21
77 Clare 3. 5772b 37.12			2 g
Orchard Grade Winter Nelis			2 k
Plain Grade Winter Nelis			24
Cooker Grade Winter Nells	• • •		24 24
			$2\frac{1}{8}$
Fancy Grade Winter Cole			$2\frac{1}{8}$
Orchard Grade Winter Cole			$2\frac{1}{8}$
Plain Grade Winter Cole			$2\frac{1}{4}$
Cooker Grade Winter Cole			$2\frac{1}{4}$
Extra Fancy Grade Keiffer			$2\frac{1}{4}$
Fancy Grade Keiffer			$2\frac{1}{4}$
Orchard Grade Keiffer			$2\frac{1}{4}$
Plain Grade Keiffer			$2\frac{1}{2}$
Cooker Grade Keiffer		,	$2^{\frac{1}{2}}$
Extra Fancy Grade Beurre Bosc			$2\frac{1}{4}$
Fancy Grade Beurre Bosc			$2^{\frac{2}{4}}$
Orchard Grade Beurre Bosc			21
			$2\frac{1}{4}$
			$\frac{24}{24}$
Extra Fancy Grade Glou Morce		• • •	$\frac{2}{4}$
		• • • • • • • • • • • • • • • • • • • •	$\frac{24}{2\frac{1}{4}}$
		****	21
		• • • • • • • • • • • • • • • • • • • •	$2\frac{1}{4}$
	• • •		
COUNTRY CITE CONTROL			24
Extra Fancy Grade Clapps Favo		• • • •	$2\frac{1}{4}$
			24
Orchard Grade Clapps Favourite			$2\frac{1}{4}$
			$2\frac{1}{4}$
			$2\frac{1}{4}$
Extra Fancy Grade Howell .			$2\frac{1}{4}$
			$2\frac{1}{4}$
Orchard Grade Howell			$2\frac{1}{4}$
Plain Grade Howell			$2\frac{1}{4}$
Cooker Grade Howell			21
All other pears (all grades)			$2\frac{1}{4}$
zail Othor Pourp (all Stadob) .			

## LIBRARY BOARD OF WESTERN AUSTRALIA ACT, 1951-1955.

## Daclaration.

The Library Board of Western Australia, Perth, 28th February, 1969.

HIS Excellency the Governor in Executive Counci under the provisions of Section 4 of the Library Board of Western Australia Act, 1951-1955, has beer pleased to declare the following local authority to be a participating body for the purposes of the Act:—

Capel Shire Council.

F. A. SHARR, State Librarian.

## APPOINTMENTS.

(Under section 6 of the Registration of Births Deaths and Marriages Act, 1961-1965.

Registrar General's Office, Perth, 26th February, 1969.

THE following appointments have been approved:—R.G. No. 117/61.—Constable Brian Miller Martir has been appointed as Assistant District Registrat of Births and Deaths for the Mount Margaret Registry District to maintain an office at Wilung vice Constable A. W. Phillips. This appointment dates from 28th December, 1968.

R.G. No. 402/64.—Mr. Stanley Maxwell Armstrong has been appointed as Assistant District Registrar of Births and Deaths for the Fremantic Registry District to main an office at Rockingham during the absence on leave of Mr. C. S. Mason This appointment dates from 24th February, 1969

R.G. No. 61/61.—Mr. Murray Donald McLeod has been appointed as Assistant District Registrar of Births and Deaths for the Merredin Registry District to maintain an office at Bruce Rock during the absence on leave of Mr. D. P. Manea. This appointment dates from 24th February, 1969.

C. A. OCKERBY, Registrar General.

## STATE TENDER BOARD OF WESTERN AUSTRALIA

## Tenders for Government Supplies

Date of Advertising	Schedule 1	Vo.	Supplies Required		Date Closi	
1969	1			<u> </u>	196	9
Jan. 24	47A, 1969		Pumping Plants—M.W.B		Mar.	6
Feb. 7	61A, 1969		Coffee and Chicago (Mired) Coffee Eggenes and Justant Coffee		Mar.	6
Feb. 14	82A, 1969		Ablution Caravans (6 only)		Mar.	6
Feb. 21	86A, 1969		Firelumps—W.A.G.R		Mar.	6
Feb. 21	87A, 1969	4***	Maintenance Sleepers—W.A.G.R		Mar.	6
Feb. 21	97A, 1969		Standard Station Sedans		Mar.	6
Feb. 28	112A, 1969		Metal Ballast—W.A.G.R		Mar.	€
Feb. 21	85A, 1969		Magnetic Flow Meters		Mar.	13
Feb. 21	105A, 1969		Steel Pipes—M.W.B		Mar.	18
Feb. 28	114A, 1969				Mar.	13
Feb. 28	119A, 1969		Stainless Steel Kitchen Equipment—Leederville Technical College		Mar.	18
Feb. 21	100A, 1969		Drugs and Ethical Preparations		Mar.	20
Feb. 28	115A, 1969		Thifomas WACD		Mar.	20
Feb. 28	120A, 1969		Heavy Duty Transformer Type Electric Welding Plant—M.W.B		Mar.	20
Feb. 28	107A, 1969		Laconstina Truck WACD		Mar.	27
Feb. 28	108A, 1969		Water Meters—M.W.B	****	Mar.	27
Jan. 24	35A, 1969†				Apr.	5
Feb. 7	69A, 1969		Three Guard Valves and Three Regulating Valves-Ord Irrigation Proje	et	May	3
Feb. 28	116A, 1969		Frames, Tracks and Guides for Two Fixed Wheel Gates-Ord Irrigation Proje	ect	May	.]

<sup>\*</sup> Documents available from Agent General for W.A., 115 The Strand, London, W.C. 2.

Addresses—Liaison Offices—

W.A. Government Tourist Bureau, No. 2 Royal Arcade, Melbourne, Ct. C/o The Manager, W.A. Government Tourist Bureau, 22 Martin Place, Sydney. Agent General for W.A., 115 The Strand, London W.C. 2.

For Sale by Tender

Date of Advertising	Schedule No.	For Sale	Date of Closing
1969			1969
Feb. 14	77A, 1969	Mobile Kitchen (MRD 429)	Mar. 6
Feb. 21	88A, 1969	Miscellaneous equipment	Mar. 6
Feb. 21	89A, 1969	Omnibus (WAG 8910)	Mar. 6
Feb. 21	90A, 1969	Vibrating Roller (MRD 463)	Mar. 6
Feb. 21	91A, 1969	Scrap Steel	Mar. 6
Feb. 21	92A, 1969	Scrap Batteries	Mar. 6
Feb. 21	96A, 1969	Atlas Copco Air Compressor (MRD 459)	Mar. 6
Feb. 21	98A, 1969	Motor Vehicles, Motor cycles, Manuals and spare part books	Mar. 6
Feb. 21	101A, 1969	Ronaldson Tippett Engines (2 only)	Mar. 6
Feb. 21	106A, 1969	5 ton Bedford Cab and Chassis (WAG 9627)	Mar. 6
Feb. 21	93A, 1969	1965 Landrover Utility (WAG 1610)—Broome	Mar. 13
Feb. 21	94A, 1969	1965 Toyota Landerniser Utility (W.A.G. 1440) Port Hedland	Mar. 13
Feb. 21	95A, 1969	1964 Landrover 88 in. W/B—Onslow	Mar. 13
Feb. 21	99A, 1969	1966 Holden Station Sedan (WAG 3902) Roebourne	Mar. 13
Feb. 21	102A, 1969	Landrovers (12 only)	Mar. 13
Feb. 21	103A, 1969	Landrover Utility, 109 in. W/B (WAG 9486)	Mar. 13
Feb. 21	104A, 1969	1966 Hardtop Landrover (WAG 2343) and Honda Motor Cycle (WAG 410)	Mar. 13
Feb. 28	109A, 1969	Lazy Axle Units (ex Leyland Buses)	Mar. 13
Feb. 28	110A, 1969	Motor Vehicles (16 only)	Mar. 18
Feb. 28	111A, 1969	Long Screws, Plain Pieces and Reducing Sockets (ex M.W.B.)	Mar. 18
Feb. 28	117A, 1969	Atlas Copeo Air Compressor (MRD 410)	Mar. 13
Feb. 28	118A, 1969	McDonald 6/8 ton Roller (MRD 447)	Mar. 13
Feb. 28	113A, 1969	1 net 11 ' Ct 1 TO '	Mar. 20

Tenders addressed to the Chairman, State Tender Board, 74 Murray Street, Perth, will be received for the abovemention supplies until 10 a.m. on the dates of closing.

<sup>†</sup> Documents available for inspection only at W.A. Government Tourist Bureau Offices, Melbourne and Sydney.

<sup>‡</sup> Documents chargeable at the rate of \$4 first issue and \$2 each subsequent issue.

Tenders must be properly endorsed on envelopes otherwise they are liable to rejection.

Tender forms and full particulars may be obtained on application at the Tender Board Office, 74 Murray Street, Perth.

No Tender necessarily accepted.

# STATE TENDER BOARD OF WESTERN AUSTRALIA—continued. Accepted Tenders.

Schedule No.	Contractor	Particulars	Department Concerned	Rate
696A/68	Harrisons & Crossfield (A.N.Z.) Limited	Supply of 75 tons of Copper Sulphate as specified	M.W.B	At \$419.90 per long ton F.O.W. Fre- mantle
755A/68	R. M. Campbell & Company and	Supply and Delivery of Polishers and Vacuum Cleaners, as required, during the period from 27th February, 1969, to	Various	Details on application
956A/68	Pye Inds Ltd Pioneer Quarries (W.A.) Pty Ltd and The Readymix Group (W.A.)	31st December, 1969 Supply and Delivery of Crushed Stone, Metal Dust, Concreting Sand and Flour Dust, as specified, during the period from 20th February, 1969, to 31st De- cember, 1969	M.W.B	Details on ap-plication
758A/68	Various	Supply and Delivery of Traffic Control Signalling Equipment as specified	M.R.D	Details on application
$931\mathrm{A}/68$	Humes Limited	Supply of $25\frac{1}{2}$ in. O.D. Steel Pipes as specified	M.W.B	Details on application
944A/68	The Dobbie Dico Meter Co. (W.A.) Pty Lim- ited	Supply and Delivery of Cast Iron Sluice Valves as specified	M.W.B	Details on application
	M. B. John & Hat- tersley Ltd			
955A/68 983A/68	Dart Industries Western Machinery Co. Pty Ltd	Supply of 30 Caravans as specified Supply of a Portable Air Compressing and Drilling Unit as specified	Agriculture Mines	At \$1,835 ea.ch For the sum of \$2,638
988A/68	Wesfarmers Tutt Bryant Pty Limited	Supply of a Front End Loader as specified	M.W.B	For the sum of \$7,447
108/69-70	Milles & Ware Biscuits Pty Limited	Supply and Delivery of Biscuits and Cakes, as specified, during the period from 1st April, 1969, to 31st March, 1970	Various	Details on application
1A/69	J. Krasnostein & Co. Pty Ltd	Purchase and Removal of Scrap Brass	M.W.B	At 22.52c per lb. for Turnings and 30.25c per lb. for Solid Brass
8A/69	Soltoggio Bros	Purchase and Removal of a 109 in. W/Base 1960 Landrover (Registered No. WAG 6803)	Lands and Surveys	For the sum of \$127
9A/69	E. S. Davis	Purchase and Removal of a Hydrovan Air Compressor, Serial No. 1 HV 2521	P.W.D	For the sum of \$54
19A/69	J. Krasnostein & Co. Pty Limited	Purchase and Removal of Binding Wire— Item I	P.W.W.S	For the sum of \$122 For the sum of \$112
50A/69	J. Krasnostein & Co. Pty Ltd	Purchase and Removal of Electrical Equipment	Govt Stores	For the sum of \$20.77

## MINING ACT, 1904.

Notice of Intention to Forfeit Leases for Non-payment of Rent.

Department of Mines, Perth, 26th February, 1969.

IN accordance with section 97 of the Mining Act, 1904, notice is hereby given that unless the rent due on the undermentioned Miner's Homestead Leases be paid on or before the 4th April, 1969, it is the intention of the Governor, under provisions of section 98 of the Mining Act, 1904, to forfeit such leases for breach of covenant, viz., non-payment of rent.

I. R. BERRY, Under Secretary for Mines.

# MURCHISON GOLDFIELD.

20.—Hannahmore; Ryan, Eliza. 29.—Sunshine; Ferrari, Joe.

# MINE WORKERS' RELIEF ACT, 1932. Appointment.

Mines Department, Perth, 19th February, 1969.

HIS Excellency the Governor in Executive Council has been pleased to make the following appointment:—

201/59—Arthur Edward Kay as Deputy Chairman of the Mine Workers' Relief Board during the absence of the Chairman on leave, to date from 24th February, 1969.

I. R. BERRY, Under Secretary for Mines.

## MINING ACT, 1904.

Appointment.

Mines Department, Perth, 19th February, 1969.

HIS Excellency the Governor in Executive Council has been pleased to make the following appointment:—

196/60—Roger Duncan MacLiver as Acting Mining Registrar, Southern Cross, during the absence of the Mining Registrar on leave, to date from the 21st December, 1968.

I. R. BERRY, Under Secretary for Mines.

# COAL MINES REGULATION ACT, 1946.

Appointments.

Mines Department, Perth, 18th February, 1969.

THE Hon. Minister for Mines has been pleased to make the following re-appointments:—

William George Mandry, Norman Magill and Edmund James Whiteaker as members of the Committee of the Collie Coal Mines Accident Relief Fund Trust for further periods of twelve months from the 15th December, 1968, 16th December, 1968 and 26th January, 1969, respectively.

I. R. BERRY, Under Secretary for Mines.

# MINING ACT, 1904

Department of Mines, Perth, 19th February, 1969.

IT is hereby notified that, in accordance with the provisions of the Mining Act, 1904, His Excellency the Governor in Executive Council has been pleased to deal with the undermentioned Authorities to Mine and Temporary Reserves, as shown below.

(Sgd) I. R. BERRY, Under Secretary for Mines.

The undermentioned applications for Authority to Mine on reserved and exempted land were approved conditionally:—

No.	Corres. No.	Occupant	Authorised Holding	Goldfield and Mineral Field	Locality
6W/1967 (1672H) 7W/1967 (1673H)	2795/67 2796/67	C.R.A. Exploration Pty Limited	Mineral Claim 61W Mineral Claim 62W	Broad Arrow	Mt Pleasant

The Surrender of the undermentioned Authorities to Mine on reserved and exempted land were accepted :-

No.	Corres. No.	Occupant	Authorised Holding	Goldfield	Locality
49E/1967 (1532H)	2367/66	New Consolidated Gold Fields (Australasia) Pty Limited	Mineral Claim 40E	East Coolgardie	Fox's Find
50E/1967 (1533H) 51E/1967 (1534H)	2368/66 2369/66	); ); ); ); ); );	Mineral Claim 41E Mineral Claim 42E	,, ,,	,,

The Rights of Occupancy for the undermentioned Temporary Reserves have been renewed:-

	No.		Corres. No.		Occupant			Tern	1	Localit	у	
2400H t	о 2417Н	(inc.)	940/67	Cliffs In	ternational In	10			expiring on nber, 1969	West Pilbara Gol	dfield	
3900H		•	1366/66	Murchis	on Minerals Pt	y Ltd	Period		on the 5th	Mt Gould in th	e Peak	Hill
3901H	****		,,	,,	,,	,,	,,	,,	,,	Mt Hale in the P Murchison Gold		l and
4508H	•	•••	6989/68	C.R.A. Limit		Pty		months th April,	expiring on 1969	Nullagine in the I		Gold-

## COMPANIES ACT, 1961-1966.

(Section 254 (2) (b).)

Notice of Special Resolution of Members Voluntary Winding-up.

Continental Hotel (Claremont) Pty. Ltd. AT an extraordinary general meeting of members of Continental Hotel (Claremont) Pty. Ltd. duly convened and held at the offices of Wilson & O'Keefe, 196 Adelaide Terrace, Perth, on the 24th February, 1969, the following special resolution was duly passed:—

That the company be wound up voluntarily and that Raymond Colin Gardiner, Chartered Accountant, be appointed liquidator.

Dated this 25th day of February, 1969.

J. F. WALKER, Director.

## COMPANIES ACT, 1961.

Perron Bros. Pty. Ltd. (in Voluntary Liquidation). NOTICE is hereby given of a general meeting of members to be held at the Offices of Merry & Merry, "Chartwell", 30 Ord Street, Perth on Tuesday, 1st April, 1969 at 10 a.m. to consider a final account showing how the winding-up has been conducted and the property of the Company disposed of.

Dated this 25th day of February, 1969.

F. V. B. HILLMAN, Liquidator. COMPANIES ACT, 1961-1966. (Section 254 (2) (b).)

Notice of Special Resolution of Members
Voluntary Winding-up.
Satellite Inn Pty. Ltd.

AT an extraordinary general meeting of members of Satellite Inn Pty. Ltd., duly convened and held at the offices of Wilson & O'Keefe, 196 Adelaide Terrace, Perth on the 24th February 1969, the following Special Resolution was duly passed:—

That the Company be wound up voluntarily and that Raymond Colin Gardiner, Chartered Accountant, be appointed Liquidator.

Dated this 25th day of February, 1969.

J. F. WALKER, Director.

# COMPANIES ACT, 1961.

Notice of Winding-up Order and Particulars of Liquidator.

To the Registrar of Companies:

NOTICE is hereby given that, on the 17th day of February, 1969, an Order of the Supreme Court for the winding-up of Investment and Building Corporation of Australia Pty. Ltd. was made and that Edward Lionel Wilson of Atlas Buildings, Esplanade, Perth was appointed Liquidator.

Dated this 19th day of February, 1969.

KOTT, WALLACE & GUNNING, Solicitors for the Petitioner.

# COMPANIES ACT, 1961.

Notice of Winding-up Order.

IN the matter of Sway Products Pty. Ltd. Windingup Order made 24th day of February, 1969. Name and address of Liquidator, John Geoffrey Hill, of 2 Bellevue Terrace, West Perth.

ROBINSON, COX & CO., 20 Howard Street, Perth, Solicitors for Petitioner.

# COMPANIES ACT, 1961-1966. (Section 254 (2).)

Western Hats Pty. Ltd.

Notice of Resolution.

an Extraordinary General Meeting of the members of Western Hats Pty. Ltd. duly convened and held at 89 St. George's Terrace, Perth, on the 21st day of February, 1969, the special resolution set out below was duly passed:-

It was resolved that the Company be woundup voluntarily and that Edward John Dowling, of 89 St. George's Terrace, Perth, Chartered Accountant, be appointed Liquidator for the purpose of such winding-up and that his remuneration be fixed in accordance with the Scale of Fees of The Institute of Chartered Accountants plus out-of-pocket expenses.

By Order of the Board,

E. J. DOWLING,

Secretary.

Perth, 21st February, 1969.

IN THE MATTER OF THE COMPANIES ACT, 1961-1966.

(Section 352, Subsection (6) and Section 308, Subsection (4).)

NOTICE is hereby given that the names of the undermentioned Foreign Companies have been Struck Off the Register of Companies in Western Australia and the said Foreign Companies are no longer deemed to be registered under Part XI of the above Act as from the date of publication of this Notice:

25/39—Meltonian (Australia) Limited (in Liquidation). 22/50—Constructors (Australia) Proprietary

Proprietary Limited (in Liquidation). 23/50—Poles (Australia) Pty. Limited (in

Liquidation).

47/50—C. & M. Sumrie Proprietary Limited (in Liquidation).

95/54—D.H.A. (Laboratories) Proprietary Limited (in Liquidation). 9/57—Gilberts (A/sian) Agency (Vic.) Pro-95/54—D.H.A. Proprietary

prietary Limited. Adelaide Television Sales Limited

43/62—Northern Dredging Company Pty.

Limited.

118/62—Scripture Press Pty. Ltd.

177/62—Ducale International Limited.

187/66—Doryloy Pty. Limited.

Dated this 21st day of February, 1969.

T. MACFARLANE, Registrar of Companies.

# IN THE MATTER OF THE COMPANIES ACT, 1961-1966.

## (Section 308 Subsection (4).)

NOTICE is hereby given that the names of the undermentioned Companies have been Struck Off the Register of Companies and the said Companies are dissolved as from the date of publication of this Notice.

> 6/15-West Australian Farm Lands Agency Limited (in Liquidation)

> 1/41—South-West Woollen and Textile Mills

Limited.
70/49—Brick Industries Pty. Ltd.
84/49—Lancelin Products Ltd.
114/50—Sandy Creek Pty. Ltd.
92/52—Diablo Linings (W.A.) Pty. Limited.
49/54—Miles Distributors Pty. Ltd. (C.)

Liquidation).

157/54—Painting Services Pty. Ltd. 228/54—Hygienic Brushware (W.A.) Pty. Ltd.

242/54—Jack Wainwright & Son Pty. Ltd.
100/55—Brian Kinnane Motors Pty. Ltd.
57/56—Tops Pty. Ltd.
136/56—Il Canguro Newspaper Pty. Ltd. (In Liquidation).
19/59—Tractors Australia Pty. Ltd.

75/59—Westralian Air Surveys Proprietary Limited.

166/59—Triton Inter-Island Traders Pty . Ltd. 379/60—Jo-Ann Frock Salon Pty. Ltd. 259/62—Go Enterprises Pty. Ltd. 3/63—Pre-cast Constructions Pty. Ltd. 119/63—Hawthorn Plumbing Pty. Ltd.

120/63-Osborne Building Supplies Pty. Ltd.

338/63—Wanneroo Pastoral Pty. Ltd. 356/63—Jersey Panelbeaters Pty. Ltd. 146/64—Co-ordinated Mailings Pty. Ltd. 437/64—Albans Pty. Ltd. 442/64—Lamont Holdings Pty. Ltd. 217/65—Rotopeller Industries Pty. Ltd. 267/65

217/65—Rotopeller industries Pty. Ltd. 267/65—Mosman Park Estate Agents Pty. Ltd. 354/65—Boldarch Pty. Ltd. 478/65—Gainmor (W.A.) Pty. Ltd. 505/65—R.E.M. Constructions (W.A.) Pty. Ltd. 656/66—Quarti Ferrell Pty. Ltd. 9/67—Grant Construction Coy. Pty. Ltd.

Dated this 21st day of February, 1969.

T. MACFARLANE, Registrar of Companies

#### DISSOLUTION OF PARTNERSHIP.

NOTICE is hereby given that the partnership here-tofore subsisting between Thomas Francis O'Dea of 43 Norseman Road, Esperance, Norma Isobel O'Dea of 43 Norseman Road, Esperance, James Cochrane of 149 Goldfields Road, Esperance, Cochrane of 149 Goldfields Road, Esperance, Ruth Margaret Cochrane of 149 Goldfields Road, Esperance, Andrew Cochrane of Lot 63 Eastern Road, Esperance, Frances Margaret Cochrane of Lot 63 Eastern Road, Esperance, carrying on business as Auto Electrical and Diesel Injection Engineers at Esperance under the style or firm of "Taj" has been dissolved as from the 31st day of January, 1969, so far as concerns the said Thomas Francis Cides and Norma Isobel O'Dea who retire from O'Dea and Norma Isobel O'Dea, who retire from the said firm.

Dated the 31st day of January, 1969.

## (Sgd.) THOMAS FRANCIS O'DEA. (Sgd.) NORMA ISOBEL O'DEA.

(This Notice was inserted by Messrs. M. R. H. Holmes a Court & Co., Solicitors of 249 Adelaide Terrace, Perth and of Dempster Street, Esperance.)

## UNCLAIMED MONEYS ACT, 1912.

Register of unclaimed money held by Co-operative Bulk Handling Limited as at 31st December, 1968.

Name and last known address of Owner on Books; Total amount due to owner; Description of unclaimed money; Date of last Claim.

Louis Bevan and Rede William Moulton Executors of Estate L. J. Moulton, address unknown; 10.56; Redemption Debenture; 27th October, 1960.

Arnis Pavlovic, 10 Parry Street, East Perth; 12.29; Wages; 31st October, 1960. R. Sanders, address unknown; 17.02; Wages; 27th

February, 1961.

James Radnor Clarke, Fremantle; 13.89; Wages; 16th September, 1961.

Reginald Thomas Herriot, South Gates, Geraldton; 19.16; Wages; 16th September, 1961.

B. Buckley, P.O. Wongan Hills; 23.56; Wages; 16th September, 1961.

D. W. Allen, address unknown; 13.26; Wages; 16th September, 1961.

Ernest Monson, Narembeen; 19.92; Wages; 31st October, 1962.

J. S. Erceg, Walgoolan; 13.52; Wages; 31st October,

1962.

Sven Larsen, Koorda; 13.75; Wages; 31st October, 1962.

Frederick Krezalek, Three Springs; 30.17; Wages; 31st October, 1962. Eric L. Webb, Nyabing; 27.90; Wages; 28th August,

1961.

Andrew Allan Jnr., 148 Wavelea Street, Safety Bay; 12.23; Rebate Distribution; 19th October, 1961.

Andrew Allan Jnr., 148 Wavelea Street, Safety Bay; 12.24; Rebate Distribution; 19th October, 1961. Fransco Spatara, 42 Caw Street, Merredin; 31.68; Wages; 27th December, 1961.

Total \$271.15.

## UNCLAIMED MONEYS ACT, 1912.

Register of Unclaimed Money held by Hawker Siddeley Building Supplies Pty. Ltd., 306 Murray Street, Perth at 31st December, 1968.

Name and Last Known Address of Owner; Total Amount Due to Owner; Description of Un-claimed Money; Date of Last Claim.

Claimed Money; Date of East Claim.

Latham, Albert; 42 Astley St., Gosnells; \$11.39;
Unclaimed Wages; March 1962

Mathews, Brian Arthur; 19 Farnham St., Bentley;
\$13.02 Unclaimed Wages; January 1962

MacKenzie, George Moir; Deanmill; \$95.09 Unclaimed Wages; July 1962

Pobjoy, Bruce Francis; 65 Armadale Rd., Rivervale \$12.09; Unclaimed Wages; 1962

Roberts, Barry; Banksiadale, \$23.09 Unclaimed Wages: November 1962

Wages; November 1962

Small, John; Shannon River; \$21.35 Unclaimed

Wages; August 1962 Small, G.: Shannon River; \$16.86 Unclaimed Wages; December 1961

Turner, Edward; Shannon River; \$18.52 Unclaimed Wages; July 1962

Yours faithfully,

M. W. COX Secretary

## TRUSTEES ACT, 1962.

Notice to Creditors and Claimants.

CREDITORS and other persons having claims (to which section 63 of the Trustees Act relates) in respect of the estate of the undermentioned deceased person are required by the personal representative of the estate concerned to send particulars of their claims to him by the date indicated hereunder after which date such personal representative may convey or distribute the assets having regard only to the claims of which he then has notice.

Sainken, Elizabeth Matilda, late of 176 Crawford Road, Inglewood, in the State of Western Australia, widow, deceased, died 23rd October, 1963. Particulars to the Executor care of Wheatley & Sons, Solicitors, 49 St. George's Terrace, Perth, by 7th April, 1969.

Dated the 20th day of February, 1969. WHEATLEY & SONS Solicitors 49 St. George's Terrace, Perth.

# TRUSTEES ACT, 1962.

Notice to Creditors and Claimants.

CREDITORS and other persons having claims (to which section 63 of the Trustees Act relates) in respect of the estates of the undermentioned deceased persons are required to send particulars of their claims to me on or before the respective dates shown hereunder after which dates I may convey or distribute the assets, having regard only to the claims of which I then have notice.

Dated this 24th day of February, 1969.

A. E. MARSHALL Public Trustee.

Name; Address; Occupation; Date of Death. Last Date for Claims, 31/3/69.

Buggins, William Charles Henry; Sunset Hospital, Nedlands; retired plumber; 3/2/69.
Skinner, Edwin James; Sunset Hospital; pensioner; 26/12/68.

Sexton, Robert Edward; Meekatharra; caretaker; 15/1/69.

Last Date for Claims, 7/4/69.

Lau, Pak Lang; 17 Bulwer Street, Perth; student; 17/12/68.

Emerson, Ellen; 18 Maple Street, Rivervale; married woman; 21/1/69.
Roper, James Albert; 4 Gregory Street, Ascot; hospital orderly; 2/2/69.
Landers, George Alfred; 175 Piccadilly Street, Kalgoorlie; rigger; 21/10/68.
Doyle, Arthur William; 33 Whitfield Street, Geraldton retired railway employee: 27/10/69

Geraldton, retired railway employee; 27/10/68. Ingram, Raymond George; 1 Collie; coal miner; 27/7/68. 116 Ogden Street,

Fenton, Rupert Alexander, also known as Fenton, Rupert; formerly of Malea House, 79 Colin Street, West Perth, late of Sunray Guest House,

4 Minnie Street, Cairns, Queensland; war service pensioner; 24/10/68. Wright, John; Cadoux, Western Australia; farmer;

19/9/68.

## Last Date for Claims, 14/4/69.

James Forbes; Fremantle Hotel, Fre-Rankin,

mantle; waterside worker; 7/1/69.

Howson, Robert William; 369 Wanneroo Road,
Nollamara; costing clerk; 11/1/69.

Dalziell, Edward Alfred; 15 Leeder Street, Glendalough; retired nursery hand; 3/2/69.

Holt, Olive Lane; 64 Stock Road, Attadale; widow;

16/1/69.

Keay, Allan Dewhurst; 120 Brandon Street, South Perth; retired clerk; 2/2/69. Tregoweth, Keith Cater; 67 Dalgety Street, East Fremantle; storeman; 16/12/68.

Trevatt, Henrietta; 68 Derby Road, Shenton Park; widow; 26/1/69.
Coughlan, Alice Pauline; 9 McCarthy Street, Perth; widow; 11/1/69.
Gadsby, Ronald Brian; 30 Athel Road, Woodlands;

clerk; 25-26/1/69.

#### CONTENTS.

Page
Agricultural Products Act
Agriculture, Department of
Allocation of Portfolios—Temporary
Appointments 687, 688-9, 693, 694, 705, 724
Architects' Board
Bush Fires Act
Coal Mines Regulation Act
Commission 683
Architects   Board   120
Companies Act
Country Towns Sewerage Act
Crown Law Department
Crown Law Department
Electoral 694
Fisheries
Forestry
Fremantle Port Authority
Health Department 683, 684, 694
Hospitals Act
Factories and Snops         723           Fisheries         696           Forestry         705           Fremantle Port Authority         696           Health Department         683, 684, 694           Hospitals Act         694           Industrial Development (Resumption of Land) Act         688-9           Labour, Department of         723           Land Acquisitions         709           Land Agents Act         687-8           Land Devinage         866
Labour, Department of
Land Acquisitions 709
Land Agents Act
Land Drainage       686         Land Titles       684, 705         Lands Department       684, 685-6, 696         Library Board       725         Licensing       693-4
Land Titles 684, 705
Lands Department 684, 685-6, 696
Library Board
Licensing 693-4
Local Government Department 686, 711-23
Licensing   693-4
Medical Department 694
Metropolitan Water Supply, etc 686-7, 710-1
Mines Department
Mine Workers' Relief Act 726
Municipalities 686, 711-23
Notices of Intention to Resume Land 709-10
Notice of Intention to Resume Land—Cancellations of 705 Offenders Probation and Parole Act 693 Optometrists Registered—List of 694-5
Offenders Probation and Parole Act 693
Optometrists Registered—List of 694-5
Orders in Council
Partnerships Dissolved
Partnerships Dissolved
Orders in Council 682-7 Partnerships Dissolved 728 Premier's Department 687 Proclamations 683-4
Orders in Council Partnerships Dissolved 728 Fremier's Department 637 Froclamations 633-4
Orders         In Council         682-7           Partnerships         Dissolved         728           Premier's         Department         687           Proclamations         633-4           Public         Service         Arbitration         Act         692-3           Public         Service         Commissioner         688-3
Orders         In Council         682-7           Partnerships         Dissolved         728           Premier's         Department         687           Proclamations         633-4           Public         Service         Arbitration         Act         692-3           Public         Service         Commissioner         688-3
Orders         In Council         682-7           Partnerships         Dissolved         728           Premier's         Department         687           Proclamations         633-4           Public         Service         Arbitration         Act         692-3           Public         Service         Commissioner         688-3
Orders In Council   682-7
Orders         In Council         682-7           Partnerships         Dissolved         728           Premier's         Department         687           Proclamations         683-4           Public         Service Arbitration         Act         692-3           Public         Service Commissioner         688-3           Public         Trustee         729           Public         Works         Department         686, 707-10           Registrar         General         724           Sale of Land         708, 719-20
Orders         In Council         682-7           Partnerships         Dissolved         728           Premier's         Department         687           Proclamations         683-4           Public         Service Arbitration         Act         692-3           Public         Service Commissioner         688-3           Public         Trustee         729           Public         Works         Department         686, 707-10           Registrar         General         724           Sale of Land         708, 719-20
Orders         In Council         682-7           Partnerships         Dissolved         728           Premier's         Department         687           Proclamations         683-4           Public         Service         Arbitration           Act         692-3           Public         Service         683-3           Public         Trustee         729           Public         Works         Department         686, 707-10           Registrar         General         728, 719-20           Sworn         Valuators         693           Tender         Roard         725-6           Tender         Roard         725-6
Orders         In Council         682-7           Partnerships         Dissolved         728           Premier's         Department         687           Proclamations         683-4           Public         Service         Arbitration           Act         692-3           Public         Service         683-3           Public         Trustee         729           Public         Works         Department         686, 707-10           Registrar         General         728, 719-20           Sworn         Valuators         693           Tender         Roard         725-6           Tender         Roard         725-6
Orders         In Council         682-7           Partnerships         Dissolved         728           Premier's         Department         687           Proclamations         683-4           Public         Service         692-3           Public         Service         688-3           Public         Trustee         729           Public         Works         Department         686, 707-10           Registrar         General         724           Sale         of         Land         708, 719-20           Sworn         Valuators         693           Tender         Board         725-6           Tenders         Accepted         707, 726
Orders         In Council         682-7           Partnerships         Dissolved         728           Premier's         Department         687           Proclamations         683-4           Public         Service         692-3           Public         Service         688-3           Public         Trustee         729           Public         Works         Department         686, 707-10           Registrar         General         724           Sale         of         Land         708, 719-20           Sworn         Valuators         693           Tender         Board         725-6           Tenders         Accepted         707, 726
Orders         In Council         682-7           Partnerships         Dissolved         728           Premier's         Department         687           Proclamations         683-4           Public         Service         692-3           Public         Service         688-3           Public         Trustee         729           Public         Works         Department         686, 707-10           Registrar         General         724           Sale         of         Land         708, 719-20           Sworn         Valuators         693           Tender         Board         725-6           Tenders         Accepted         707, 726
Orders In Council   682-7
Orders In Council   682-7
Orders         Country           Partnerships         Dissolved         728           Premier's         Department         687           Proclamations         683-4           Public         Service Arbitration         68-2-3           Public         Service Commissioner         688-3           Public         Trustee         729           Public         Works         Department         686, 707-10           Registrar         General         724           Sale of         Land         708, 719-20           Sworn         Valuators         693           Tender         Board         725-6           Tenders         Accepted         707, 726
Orders in Council         582-7           Partnerships Dissolved         728           Premier's Department         687           Proclamations         684-4           Public Service Arbitration Act         692-3           Public Service Commissioner         688-3           Public Trustee         729           Public Works Department         686, 707-10           Registrar General         724           Sale of Land         708, 719-2           Sworn Valuators         693           Tender Roard         725-6