

# Bazette Government

## WESTERN AUSTRALIA

(Published by Authority at 3.30 p.m.)

(REGISTERED AT THE GENERAL POST OFFICE, PERTH, FOR TRANSMISSION BY POST AS A NEWSPAPER)

No. 58]

PERTH: FRIDAY, 13th JUNE

[1969

## Strata Titles Act Amendment Act, 1969. PROCLAMATION

WESTERN AUSTRALIA, By His Excellency Major-General Sir Douglas
TO WIT,
DOUGLAS KENDREW,
Governor.
[L.S.]

Most Distinguished Order of Saint Michael and
Saint George, Companion of the Most Honourable Order of the Bath, Commander of the
Most Excellent Order of the British Empire,
Companion of the Distinguished Service Order,
Governor in and over the State of Western
Australia and its Dependencies in the Commonwealth of Australia.

WHEREAS it is enacted, by section 2 of the Strata Titles Act Amendment Act, 1969, that the Act shall come into operation on a date to be fixed by proclamation: Now, therefore, I, the Governor, acting with the advice and consent of the Executive Council, do hereby fix the date on which this proclamation is published in the Government Gazette as the date on which the Strata Titles Act Gazette as the date on which the Strata Titles Act Amendment Act, 1969, shall come into operation.

Given under my hand and the Public Seal of the said State, at Perth, this 4th day of June, 1969.

By His Excellency's Command, ARTHUR, F. GRIFFITH. Minister for Justice.

GOD SAVE THE QUEEN !!!

### Poisons Act Amendment Act, 1969. PROCLAMATION

WESTERN AUSTRALIA, By His Excellency Major-General Sir Douglas
TO WIT,
DOUGLAS KENDREW,
Governor.
[L.S.] Most Distinguished Order of Saint Michael and
Saint George, Companion of the Most Honourable Order of the Bath, Commander of the
Most Excellent Order of the British Empire,
Companion of the Distinguished Service Order,
Governor in and over the State of Western
Australia and its Dependencies in the Commonwealth of Australia.

WHEREAS it is enacted, by section 2 of the Poisons Act Amendment Act, 1969, that the Act shall come into operation on a date to be fixed by proclamation: Now, therefore, I, the Governor actions with the advise actions of the control of the contro ing with the advice and consent of the Executive

Council, do hereby fix the date on which this proclamation is published in the *Government Gazette* as the date on which the Poisons Act Amendment Act, 1969, shall come into operation.

Given under my hand and the Public Seal of the said State, at Perth, this 4th day of June, 1969.

By His Excellency's Command, G. C. MacKINNON, Minister for Health.

GOD SAVE THE QUEEN !!!

### Cemeteries Act, 1897. PROCLAMATION

WESTERN AUSTRALIA, By His Excellency Major-General Sir Douglas
TO WIT,
DOUGLAS KENDREW,
Governor
[L.S.] Most Distinguished Order of Saint Michael and
Saint George, Companion of the Most Honourplie Order of the Bath, Commander of the
Most Excellent Order of the British Empire,
Companion of the Distinguished Service Order,
Governor in and over the State of Western
Australia and its Dependencies in the Commonwealth of Australia.

L.G. 898/53.

WHEREAS by section 5 of the Cemeteries Act, 1897, WHEREAS by section 5 of the Cemeteries Act, 1897, the Governor may appoint such place or places in each district as he shall deem expedient a reserve for the burial of the dead; and whereas it is deemed expedient that portion of Wellington Location 4145 being Lot 3 on Diagram 37953 should be reserved for the burial of the dead. Now therefore the for the burial of the dead: Now, therefore, the Governor, acting with the advice and consent of the Executive Council, doth by this proclamation appoint portion of Wellington Location 4145 being Lot 3 on Diagram 37953 as a reserve for the burial of the dead to be known as the New Harvey Comer of the dead, to be known as the New Harvey Ceme-

Given under my hand and the Public Seal of the said State, at Perth, this 4th day of June, 1969.

By His Excellency's Command,

L. A. LOGAN, Minister for Local Government.

GOD SAVE THE QUEEN !!!

AT a meeting of the Executive Council held in the Executive Council Chember, at Perth, this 4th day of June, 1969, the following Orders in Council were authorised to be issued:—

## Land Act, 1933-1968.

### ORDERS IN COUNCIL.

WHEREAS by section 33 of the Land Act, 1933-1968, it is made lawful for the Governor to direct that any Reserve shall vest in and be held by any Municipality, Body Corporate, or other person or persons to be named in the order in trust for the like or other public purposes to be specified in such order; and whereas it is deemed expedient as follows:—

Corres. 3755/92.—That Reserve No. 2179 should vest in and be held by the Western Australian Wild Life Authority in trust for the purpose of Conservation of Flora and Fauna.

Corres. 3755/92.—That Reserve No. 2180 should vest in and be held by the Minister for Water Supplies in trust for the purpose of Water.

Corres. 2003/17.—That Reserve No. 16763 should vest in and be held by The Western Australian Wilf Life Authority in trust for the purpose of Conservation of Flora and Fauna.

Corres. 7463/23.—That Reserve No. 29808 should vest in and be held by the Shire of Ashburton in trust for the purpose of Shire Offices.

Corres. 1485/69.—That Reserve No. 29826 should vest in and be held by The Western Australian Institute of Technology in trust for the purpose of Housing (Institute of Technology).

Now, therefore, His Excellency the Governor, by and with the advice and consent of the Executive Council, doth hereby direct that the beforementioned Reserves shall vest in and be held by the abovementioned bodies, in trust for the purposes aforesaid, subject nevertheless to the powers reserved to him by section 37 of the said Act.

W. S. LONNIE, Clerk of the Council.

## Land Act, 1933-1968. ORDER IN COUNCIL.

Corres. 161/32.

WHEREAS by Section 33 of the Land Act, 1933, it is made lawful for the Governor to direct that any Reserve shall vest in and be held by any Municipality, Body Corporate, or other person or persons to be named in the Order, in trust for any of the purposes set forth in section 29 of the said Act, or for the like or other public purposes to be specified in such Order and with power of subleasing; and whereas it is deemed expedient that Reserve No. 20866 should vest in and be held by the Shire of Narembeen, in trust for the purpose of Recreation (Swimming Pool): Now, therefore, His Excellency the Governor, by and with the advice and consent of the Executive Council, doth hereby direct that the beforementioned Reserve shall vest in and be held by the Shire of Narembeen in trust for Recreation (Swimming Pool) with power to the said Shire of Narembeen subject to the approval in writing of the Minister for Lands being first obtained, to lease the whole or any portion of the said Reserve for any term not exceeding 21 years from the date of the lease subject nevertheless to the powers reserved to him by section 37 of the said Act.

W. S. LONNIE, Clerk of the Council.

Land Act, 1933-1968. ORDER IN COUNCIL.

Corres. 1611/67.

WHEREAS by section 33 of the Land Act, 1933-1968, it is *inter alia*, made lawful for the Governor by Order in Council, to direct that any land reserved pursuant to the provisions of this Act shall be granted in fee simple to any person (as defined in the said Section) subject to the condition that

the person shall not lease or mortgage the wholor any part of the land without the consent of the Governor and subject to such other conditions and limitations as the Governor shall deem necessar: to ensure that the land is used for the purpose for which the land is reserved as aforesaid; and where as it is deemed expedient that Reserve No. 2893 (Swan Location 7393) should, subject as aforesaid be granted in fee simple to the War Widows' Guild to be held in trust for an "Aged People's Home (War Widows' Guild of Australia)": Now, there fore His Excellency the Governor by and with the advice and consent of the Executive Council doth hereby direct that the beforementioned reserve shall be granted in fee simple to the aforesaid body, to be held in trust for the aforesaid purpose subject to the condition that the land shall not be leased or mortgaged in whole or in part without the consent of the Governor.

W. S. LONNIE, Clerk of the Council.

Land Act, 1933-1968.
ORDER IN COUNCIL.

Corres. 2486/02.

WHEREAS by Section 33 of the Land Act, 1933-1968, it is made lawful for the Governor to directhat any Reserve shall vest in and be held by any Municipality, Body Corporate, or other person of persons to be named in the Order, in trust for any of the purposes set forth in Section 29 of the said Act, or for the like or other public purposes to be specified in such Order and with power of subleasing; and whereas it is deemed expedient that Reserve No. 29232 should vest in and be held by the Minister for Mines in trust for the purpose of Explosive Magazine: Now, therefore, His Excellency the Governor, by and with the advice and consens of the Executive Council, doth hereby direct that the beforementioned Reserve shall vest in and be held by the Minister for Mines in trust for Explosive Magazine with power to the said Minister for Mines to lease the whole or any portion of the said Reserve for any term not exceeding 21 years from the date of the lease subject nevertheless to the powers reserved to him by section 37 of the said Act. The Order in Council dated 10th July 1968 is hereby superseded.

W. S. LONNIE, Clerk of the Council.

Land Act, 1933-1968.
ORDER IN COUNCIL.

Corres. 3261/11.

WHEREAS by section 33 of the Land Act, 1933-1968, it is inter alia, made lawful for the Governo by Order in Council, to direct that any land reserved pursuant to the provisions of this Act shal be granted in fee simple to any person (as defined in the said Section) subject to the condition that the person shall not lease or mortgage the whole or any part of the land without the consent of the Governor and subject to such other conditions and limitations as the Governor shall deem necessar; to ensure that the land is used for the purpose for which the land is reserved as aforesaid; and whereas it is deemed expedient that Reserve No. 1951! (Kununoppin Lot 60) should subject as aforesaid be granted in fee simple to The Perth Diocesar Trustees to be held in trust for a "Church Sit (Church of England)": Now, therefore, His Excellency the Governor by and with the advice and consent of the Executive Council doth hereby direct that the beforementioned reserve shall be granted in fee simple to the aforesaid body, to be held it trust for the aforesaid purpose, subject to the conditions that the land shall not be leased of mortgaged in whole or in part without the consent of the Governor.

W. S. LONNIE, Clerk of the Council. Metropolitan Water Supply Sewerage, and drainage Act, 1909-1969.

Metropolitan Water Supply.

### ORDER IN COUNCIL.

M.W.B. 825832/69.

WHEREAS by The Metropolitan Water Supply, Sewerage, and Drainage Act, 1909-1969 it is provided that, subject to the provisions of the Act, the Metropolitan Water Supply Sewerage and Drainage Board shall, with the approval of the Governor, have power to construct provide and extend Water Works, Sewerage Works and Metropolitan Main Drainage Works; and whereas the preliminary requirements of the said Act have been complied with and plans sections and estimates in respect of the works hereinafter mentioned have been submitted to and approved by the Governor in Council: Now, therefore, His Excellency the Governor by and with the advice and consent of the Executive Council, does hereby empower the Metropolitan Water Supply, Sewerage and Drainage Board to undertake the construction of the following works under the said Act, namely:—

### Shire of Kwinana.

The construction of a twelve inch diameter steel water main about two thousand three hundred and thirty feet in length complete with valves and all other necessary apparatus and shown on plan M.W.B. 10198.

This Order in Council shall take effect from the 13th day of June, 1969.

W. S. LONNIE, Clerk of the Executive Council.

Country Areas Water Supply Act, 1947-1964.

Allanooka Country Water Area.

### ORDER IN COUNCIL

P.W.W.S. 1166/64.

WHEREAS it is enacted under Section 8 of the "Country Areas Water Supply Act, 1947-1964" that the Governor may by Order in Council extend the boundaries of a Country Water Area: Now, therefore, His Excellency the Governor by and with the consent of the Executive Council doth hereby extend the Allanooka Country Water Area as defined in the schedule hereunder.

### SCHEDULES.

Extension to Allanooka Country Water Area. Schedule A.

All that portion of land bounded by lines starting at the intersection of the prolongation westerly of the northern boundary of Victoria Location 2114 with the low water mark of the Indian Ocean, a point on the present boundary of the Allanooka Country Water Area and extending generally northerly along that mark to a point situate in prolongation westerly of the southern boundary of Location 3094; thence easterly to and along that boundary, the southern boundary of Location 3522 and onwards to a point on an eastern side of the North West Coastal Highway (Road Number 1977); thence generally southerly along that side to the northeastern side of Road Number 4679; thence southeasterly along that side and generally southerly along the eastern side of that road to the northern side of Road Number 4101; thence generally easterly along that side to the northwestern side of Road Number 1223; thence generally northeasterly along that side to a point situate in prolongation northerly of the eastern boundary of Location 194; thence southerly to and along that boundary, and onwards along the western boundary of Location 1465; thence westerly, southerly and easterly along boundaries of that location to the northwestern corner of Location 537; thence southerly along the western boundary of that location and onwards

along the westernmost western boundary of Location 3032 to the northern boundary of Location 3424; thence westerly, generally southwesterly and southerly along boundaries of that location to the northernmost northwestern corner of Location 3013; thence southerly and easterly along boundaries of that location to a southeastern corner of Location state to a southeastern corner of Location 3448; thence southerly along the easternmost eastern boundary of that location and the eastern Boundary of Location 460 to the southwestern corner of that location; thence southwesterly along the northwestern side of David Road (Road No. 7792) to the southern boundary of Location 6996; thence content them both have desired them. thence easterly along that boundary to the westernmost northwestern corner of Location 8362; thence southerly and easterly along boundaries of that location to a western boundary of Narra Tarra Estate Lot 16; thence southerly along that boundary to a northwestern corner of Lot 17; thence southerly, easterly, southerly, easterly and southerly along boundaries of that lot and onwards to the southern side of Road Number 172; thence generally continued and southern side of Road Number 172; thence generally easterly and generally northeasterly along that side to an east west line passing through the intersec-tion of a northwestern side of Lot 36 (Reserve 18647) with the prolongation northerly of a western boundary of Lot 22; thence east along that line to the intersection; thence southerly to and along a western boundary of Lot 22 aforesaid to the southwestern corner of that lot; thence southerly and southwesterly along boundaries of Lot 24 to the northeastern corner of Lot 27; thence southerly along the eastern boundaries of that lot and Lot 28 along the eastern boundaries of that lot and Lot 28 to the northern boundary of Victoria Location 1241; thence westerly, southerly and easterly to the prolongation northerly of the western boundary of Location 1237; thence southerly to and along that boundary to the northeastern side of Eastward Road (Road Number 353), a point on the present boundary of the Allanooka Country Water Area aforesaid and thence generally westerly, generally northerly and generally northwesterly along that boundary to the starting point, as shown bordered blue and marked "A" on Plan P.W.D., W.A. 45254-1-1.

### Schedule B.

All that portion of land bounded by lines starting at the intersection of the southwestern side of Eastward Road (Road Number 353) with the western side of a one chain road passing along eastern boundaries of Victoria Locations 1762, 1993 and 6609, a point on the present boundary of the Allanooka Country Water Area and extending southerly along that side to the northeastern corner of Location 1100, a point on the present boundary of the Allanooka Country Water Area aforesaid and thence generally westerly, generally northerly and generally easterly along that boundary to the starting point, as shown bordered blue and marked "B" on Plan P.W.D., W.A. 45254-1-1.

### Schedule C.

All that portion of land bounded by lines starting at the southernmost southeastern corner of Victoria Location 2182, a point on the present boundary of the Allanooka Country Water Area and extending southerly along the prolongation northerly of the easternmost eastern boundary of Location 1085 to the southeastern side of Road Number 2244; thence generally southwesterly and generally westerly along that side to the eastern side of Scott Road (Road Number 73); thence generally southerly along that side to the prolongation easterly of the southern boundary of Location 956; thence westerly to and along that boundary to the northeastern side of Geraldton Highway (Road Number 417); thence southeasterly along that side to the prolongation easterly of a southern side of Road Number 2235; thence westerly to and along that side to the southeastern side of that road; thence generally southwesterly along that side to the eastern Boundary of Part Location 4200; thence southerly along that boundary to the right bank of Greenough River; thence generally westerly and generally southwesterly downwards along that bank to the low water mark of the Indian Ocean; thence generally northwesterly and generally northerly along that

low water mark to the prolongation westerly of the southern boundary of Location 1298, a point on the present boundary of the Allanooka Country Water Area aforesaid and thence easterly and generally southeasterly along that boundary to the starting point, as shown bordered blue and marked "C" on Plan P.W.D., W.A. 45254-1-1.

W. S. LONNIE, Clerk of the Council.

Country Areas Water Supply Act, 1947-1964.

Great Southern Towns Water Supply.

Dumbleyung Extension—Branches

ORDER IN COUNCIL

P.W.W.S. 1057/65.

WHEREAS by the Country Areas Water Supply Act 1947-1964, it is provided that before undertaking construction of water works the Minister shall submit plans, descriptions, books of reference and estimates of the proposed works to the Governor for approval; and that if they are approved the Governor may forthwith by Order in Council, empower the Minister to undertake construction of the proposed works: Now, therefore, His Excellency the Governor by and with the consent of the Executive Council doth hereby approve of the plans, descriptions, books of reference and estimates marked on Plan P.W.D., W.A. 45092-1-1 2 and 3 for the construction of the Dumbleyung Extension Branches of the Great Southern Towns Water Supply and hereby empowers the Minister to undertake the construction of the said works.

W. S. LONNIE, Clerk of the Council.

Local Government Act, 1960-1969.

Shire of Peppermint Grove.

(System of Valuation.)

ORDER IN COUNCIL.

L.G. 79/69.

WHEREAS it is enacted, inter alia, by subsection (3) of section 533 of the Local Government Act, 1960-1969, that a council of a municipality that is a shire shall for all rateable land in its district adopt valuations assessed under paragraph (a) or (b) or (c) of subsection (2) of that section on unimproved capital value, unless at the request of the council the Governor, as he is hereby authorised to do from time to time, makes an order authorising the council to adopt valuations assessed under paragraph (d) of that lastmentioned subsection on annual value of any rateable property in its district; and whereas it is further provided by subsection (10) of that section that the Governor may make an order authorising a council to change a system of valuation if the Minister certifies that the council has resolved by an absolute majority to make the request and that the ratepayers of the district of the municipality have not vetoed the making of the request; and whereas the Minister for Local Government has certified that the Council of the Municipality of the Shire of Peppermint Grove has resolved by an absolute majority to make the request to change the system of valuing on unimproved capital value to that of annual value, and that the ratepayers of the district of that Shire have not vetoed the making of the request: onire nave not vetoed the making of the request: Now, therefore, His Excellency the Governor acting by and with the advice and consent of Executive Council doth hereby authorise the Council of the municipality of the Shire of Peppermint Grove to adopt valuations assessed under paragraph (d) of subsection (2) of section 533 of the Local Government Act, 1960-1969, on annual value of the whole of the rateable land in its district and doth furth order that the change in the system of valuatic authorised by this Order shall take effect on an after the 1st July, 1970.

W. S. LONNIE, Clerk of the Council.

Local Government Act, 1960-1969.

Shires of Kalamunda and Swan-Guildford.

Severance and Annexation of Land.

ORDER IN COUNCIL.

L.G. 1037/68.

WHEREAS it is provided by subsection (3) section 12 of the Local Government Act, 1960-196 that the Governor may, by Order made after effective presentation to him of a petition bearing to Common Seal of only one of the Municipality which will be directly affected, sever from a district a portion of the district and annex the portion another district which the portion adjoins, the provision is also made by paragraph (i) of su section 6 of the said section 12 that such severar and annexation shall not be effected if the Municipalities affected are unable to agree on the term of the severance unless and until the Minister 1 first referred the request for consideration by the Local Government Boundaries Commission appointed under subsection (6) of the said section and whereas the Kalamunda Shire Council pusented a petition for the severance of portion the district of the Municipality of the Shire Swan-Guildford and the annexation thereof to the district of the Municipality of the Shire of Kalamunda; and whereas the request of the Kalamun Shire Council was referred by the Minister to the Local Government Boundaries Commission appointed under the Local Government Act, 191969, and the Commission has reported that it desirable that certain lands should be severed from the district of the Municipality of the Shire Swan-Guildford and that this area should be anexed to the district of the Municipality of the Shire of Kalamunda: Now, therefore, His Exclency the Governor, acting by and with the advand consent of the Executive Council, doth here sever from the district of the Municipality of Shire of Swan-Guildford an annex to the district of the Municipality of Shire of Swan-Guildford an annex to the district of the Municipality of Shire of Swan-Guildford an annex to the district of the Municipality of Shire of Swan-Guildford an annex to the district of the Municipality of Shire of Swan-Guildford an annex to the district of the Municipality of Shire of Swan-Guildford an annex to the district of the Municipality of Shire of

W. S. LONNIE, Clerk of the Council

### Schedule.

Technical Description.

Land to be Excised from the Shire of Swan-Guildford and annexed to the Shire of Kalamur.

All that portion of land bounded by lines start from a point on the northeastern side of Ks munda Road (Road Number 1844) situate 29 chaster and two-tenths links northwesterly from intersection of that road with the northwest side of Stirling Crescent, a point on the presboundary of the Shires of Swan-Guildford a Kalamunda and extending northeasterly and gerally northwesterly along sides of the Midla Welshpool Railway as shown on Land Titles Of deposited plans 7481 and 7493 and onwards to northwestern side of Vale Road (Road Num 1325); thence southwesterly along that side to eastern side of that railway; thence northwest along that side an onwards to the northeastern of Adelaide Street; thence generally southeast along that side and the northeastern side o closed road passing along northern boundaries Swan Locations 1295 and 1763 and onwards to southeastern side of Ridge Hill (Road Num 3504), a point on the present boundary of Shires of Swan-Guildford and Kalamunda aft said and thence generally southwesterly and gerally northwesterly along that boundary to starting point. Area: About 975d. Or. 37p. (Pu Plans P192-4, M177-4, M193-4, M194-4.)

## AUDIT ACT 1904. (Section 33.)

The Treasury, Perth, 27th May, 1969.

Tsv. 749/38.

IT is hereby published for general information that Mr. I. Hollett has been appointed as a Certifying Officer, Receiver of Revenue and Authorising Officer for the Crown Law Department as from the 19th May, 1969.

Tsy. 749/38.

IT is hereby published for general information of the cancellation of appointment of W. Fellowes and B. M. Smith as Receivers of Revenue and Authorising Officers for the Crown Law Department as from 20th May, 1969.

Tsy. 293/55.

IT is hereby published for general information that Mr. R. J. Martin has been appointed as an Authorising and Certifying Officer for the Railway Department as from 26/5/69 to 3/6/69 inclusive.

Tsy. 15/50.

IT is hereby published for general information that Mr. G. Robinson has been appointed as a Certifying Officer and Receiver of Public Moneys for the Child Welfare Department from 27th May, 1969 and also the appointment of Mr. R. G. Hamilton has been cancelled as from 9th June, 1969.

K. J. TOWNSING, Under Treasurer.

## LAND AGENTS ACT, 1921. Application for Transfer of a License.

To the Court of Petty Sessions at Perth:

I, ALEXANDER MICHAEL GILLICHRIST MACNAGHTEN, of Apartment 3, 3 Eileen Street, Cottesloe, W.A., hereby apply on my own behalf trading as Union Estates, for the license currently issued to Alexander Michael Gillichrist Macnaghten, as nominee of Anglo-Australian Developments Pty. Ltd., to be transferred to me to carry on business as a Land Agent at Margaret Thomas House, 15-17 Hay Street, Subiaco.

Dated the 23rd day of May, 1969.

A. M. G. MACNAGHTEN, Signature of Applicant (Transferee).

I, Alexander Michael Gillichrist Macnaghten, concur in this application.

A. M. G. MACNAGHTEN, Signature of Transferor.

## Appointment of Hearing.

I hereby appoint the 22nd day of July, 1969, at 2.15 o'clock in the afternoon as the time for the hearing of the foregoing application at the Court of Petty Sessions at Perth.

Dated the 5th day of May, 1969.

J. GODFREY, Clerk of Petty Sessions.

Objection to the granting of the license may be served on the applicant and the Clerk of Petty Sessions at any time prior to seven days before the date appointed for the hearing.

## LAND AGENTS ACT, 1921. Application for Transfer of a License.

To the Court of Petty Sessions at Perth:

I, ANDREW JOHN REEVE, of 29 Timewell Street, North Dianella, Perth, W.A., hereby apply on behalf of a firm Reeve Andony & Co., the partners of which are Andrew John Reeve, Shirley Christine Reeve, Arthur John Andony and Joan Elizabeth Andony, for the license currently issued to Andrew

John Reeve, on his own behalf trading as A. J. Reeve & Co. Ltd., to be transferred to me to carry on business as a Land Agent at 322 Camboon Road, Morley, W.A.

Dated the 4th day of June, 1969.

A. J. REEVE, Signature of Applicant (Transferee).

I, Andrew John Reeve, concur in this application.

A. J. REEVE, Signature of Transferor.

### Appointment of Hearing.

I hereby appoint the 22nd day of July, 1969, at 2.15 o'clock in the afternoon as the time for the hearing of the foregoing application at the Court of Petty Sessions at Perth.

Dated the 5th day of June, 1969.

J. GODFREY, Clerk of Petty Sessions.

Objection to the granting of the license may be served on the applicant and the Clerk of Petty Sessions at any time prior to seven days before the date appointed for the hearing.

## LAND AGENTS ACT, 1921.

Application for License in the First Instance.

To the Court of Petty Sessions at Perth:

I, JOHN JAMES O'NEIL, of 21 Abbey Road, Armadale, Real Estate Salesman, having attained the age of twenty-one years, hereby apply on my behalf (on behalf of John O'Neil & Son, a firm of which I am a member) for a license to carry on the business of a land agent under the Land Agents Act, 1921. The principal place of business will be at 21 Abbey Road, Armadale.

at 21 Abbey Road, Armadale.

Dated the 14th day of March, 1969.

JOHN J. O'NEIL,
Signature of Applicant.

## Appointment of Hearing.

I hereby appoint the 22nd day of July, 1969, at 2.15 o'clock in the afternoon as the time for the hearing of the foregoing application at the Court of Petty Sessions at Perth.

Dated the 5th day of June, 1969.

J. GODFREY, Clerk of Petty Sessions.

Objection to the granting of the application may be served on the applicant and the Clerk of Petty Sessions at any time prior to seven days before the date appointed for the hearing.

Public Service Commissioner's Office, Perth, 11th June, 1969.

THE following promotions have been approved:— N. F. Osborn, Inspector, Grade 2, C-II-8/9, to be Insector, Grade 1, C-II-11, Audit Department, as from 20th June, 1969.

S. T. Leese, Clerk, C-II-1, to be Clerk, C-II-1/2, Audit Department, as from 9th May, 1969.

K. D. Payne, Clerk, C-II-1, Hospitals' Collection Service, Chief Secretary's Department, to be Clerk, C-II-2, Maintenance and Relief Branch, Child Welfare Department, as from 18th April, 1969.

F. T. A. Ward, Examining Clerk, C-II-5, to be Clerk to Commissioner, C-II-5/6, Office of Titles, Crown Law Department, as from 5th June, 1969.

E. E. Barker, Clerk, C-II-1, Vehicle Records Section, Police Department, to be Clerk, C-II-2, Accounts Branch, Education Department as from 13th June, 1969.

T. G. Johns, Technical Assistant, G-VII-1/3, to be Technical Officer, Grade 2, G-II-1/2, Fisheries Research Branch, Department of Fisheries and Fauna, as from 5th June, 1969.

- G. G. Hearn, Cashier, C-II-2, Accounting Division, Metropolitan Water Supply Board, to be Industrial Inspector, C-II-1/2, General Section, Department of Labour, as from 5th June, 1969.
- R. I. Kelly, Clerk, C-IV, Attached Pending Allocation, Public Works Department to be Clerk, C-II-1, Clerical Section, Factories Branch, Department of Labour as from 5th June, 1969.
- C. W. Lillywhite, Clerk, C-IV, Accounts Branch, Treasury Department, to be Clerk, C-II-1, Clerical Branch, Mental Health Services, as from 13th
- L. G. Mead, Inspector, G-II-4, to be Senior Inspector of Water Supply, G-II-6, Water Supply and Maintenance Branch, Engineering Division, Metropolitan Water Supply Board, as from 5th June,
- T. Anderson, Clerk, C-II-1, Records Section, Administrative-General Branch, State Housing Commission, to be Clerk, C-II-2, Administrative Branch, Public Works Department, as from 11th April, 1969.
- M. D. Rose, Clerk C-II-2, Narrogin Water Supply Branch, Accounting Division, Public Works Department to be Clerk-in-Charge, C-II-3, Port Hedland, Water Supply, District Offices, Accounting Division, Public Works Department, as from 4th April, 1969.

THE following resignations have been accepted:-

Name; Department; Date.

- E. B. McKelvie; Agriculture; 18/6/69.
  D. R. Ward; Labour; 4/6/69.
  J. K. Robins; Lands and Surveys; 6/6/69.
  B. A. Hughes; Mental Health Services; 13/6/69.
  R. B. White; Public Works; 30/5/69.
  J. L. Horton; Public Works; 30/5/69.

- A. K. Meheux; Public Works; 20/6/69.

- P. R. Brown; Public Works; 6/6/69.
- R. M. Leyland; State Government Insuran Office; 23/5/69.

THE following offices have been created:-

Item 38 0001, Commissioner of State Taxatic Special 1, State Taxation Department.

Item 05 0007, Superintendent (Treatment as Training), P-II-10, Prisons Department, Chief Se retary's Department.

Item 32 1460, Regional Housing Officer, C-II-Country Offices, Port Hedland, Administrative Ge

eral Branch, State Housing Commission.

Item 32 1465, Clerk, C-IV, Country Offices, Pc
Hedland, Administrative General Branch, Sta Housing Commission.

Item 32 1467, Clerk Typist, C-V, Country Office Port Hedland, Administrative General Branc State Housing Commission.

State Housing Commission.

Item 015750, Field Assistant, Three Spring G-VI, Advisory Services Section, Wheat and She Division, Department of Agriculture.

Item 101650, Family Welfare Officer, G-II-1 (F), Field Division, Child Welfare Department.

Item 110705, Clerk, C-IV, Accounts Branc Crown Law Department.

Item 111570, Clerk, C-II-2, Prosecution at Claims Section, Solicitor General's Office, Crow Law Department.

Law Department.

Item 14 1995, Typist, C-V, Correspondence Se tion, Clerical Branch, Education Department.

Item 16 0418, Assistant, G-IX, Fauna Branc Department of Fisheries and Fauna.

Item 29 6263, Senior Engineering Draftsma Level 2, Drawing Office, Engineering Division, Pu

lice Works Department.

Item 29 0027, Clerk, C-II-1, Executive Branc Public Works Department.

J. B. CROOKS, Deputy Public Service Commissioner.

## VACANCIES IN THE PUBLIC SERVICE

Depar	tment		Position	Class	Gross Salary	Date Returnab
				<u></u>	<u> </u>	1969
State Housing	Comnii	ssion	Clerk, War Service Homes Section, Accounts Branch (Item 32/3510)	C-II-2	\$3,690-\$3,830	20th June
Audit Industrial Dev positions)	 elopmen	t (2	Inspector, Grade 2 (Item 02/0112) (s) Assistant Research Officer, Economic Re- search Branch (Items 18/0490 and 0495)	C-II-8/9 C-II-2/3	\$5,780 <b>-</b> \$6,330 \$3,690 <b>-</b> \$4,130	do. do.
State Housing	Commi	ssion	(c) Assistant Inspector, Sales and Tenancy Branch (Item 32/2076) (a) (k)	G-VII-3	\$3,012-\$3,222	do.
Public Works	****	••••	Engineer in Charge, No. 8 Pumping Station, Engineering Division (Item 29/3630) (a)	G-II-5	\$4,572-\$4,732	do.
Do.	••••		Officer in Charge, Geraldton Workshops, Country Water Supply Branch, Engin- eering Division (Item 29/2980) (a) (c)	G-II-5	\$4,572-\$4,732	do.
Agriculture Do			Clerk, Accounts Branch (Item 01/1580) Laboratory Assistant, Entomology Branch, Biological Services Division (Item 01/7775) (a) (i)	C-II-1 G-X	\$3,410-\$3,550 \$1,524 (17 years)- \$3,222	do. do.
Do	••••	••	Laboratory Assistant, Animal Health Laboratory, Animal Division (Item 01/2680)	G–X	\$1,524 (17 years)- \$3,222	do.
Native Welfare	••••	•.••	(a) (i) Divisional Assistant (Central), Field Division (Item 24/1130) (a) (v)	G-II-1	\$3,362-\$3,502	do.
Treasury	••••	••	Finance Officer, Grade 1, Budgeting Section (Item 34/0430) (b)	C-II-8	\$5,780-\$5,960	do.
Mines	••••	•.•.	Clerk (Staff), Administrative Branch (Item 23/0019)	C-II-3	\$3,980-\$4,130	do.
Metropolitan V Board	Vater Su	pply	Assistant Inspector (Contractors' Works), Mechanical and Electrical Services Branch, Engineering Division (Item 22/5925) (a) (w)	G-II-2	\$3,647-\$3,787	do.
Labour	••••		Clerk, Inspection of Machinery Branch (Item 23/2670)	C-II-2	\$3,690-\$3,830	do.
Forests Crown Law	****		Clerk, Accounts Branch (Item 17/1770) Clerk of Courts, Wyndham, Court Offices Branch (Item 11/4460)	C-II-1 C-II-4/5	\$3,410-\$3,550 \$4,290-\$4,770	do. do.
Do	•	••••	Junior Assistant Registrar, Office of Titles (Item 13/0085)	C-II-7	\$5,260-\$5,600	do.
Do	••	•	Inspector, Companies Registration Office (Item 11/2530)	C-II-3	\$3,980-\$4,130	do.
Do	••••	••••	Senior Clerk, Companies, Companies Registration Office (Item 11/2520)	C-II-3	\$3,980-\$4,130	do.
Do		•	Assessor, Grade 3, Probate Duties Office (Item 11/2320)	C-II-3/4	\$3,980-\$4,450	do.
Public Works	••••			G-II-4/5	\$4,252-\$4,732	do.

### VACANCIES IN THE PUBLIC SERVICE—continued

Depa	artmen <b>t</b>		Position	Class	Gross Salary	Date Returnable
Audit (2 pos Crown Law .			Clerk (Items 02/0340 and 02/0350) (e) Solicitor, Grade 2, Parliamentary Drafting Section, Solicitor General's Office (Item	C-II-1 P-L-2	\$3,410-\$3,550 \$4,670-\$6,270	27th June do.
Mental Health Services Child Welfare (4 positions)			11/1235) (r) Clerk, Clerical Branch (Item 09/0587) Social Worker, Field Division (new items to be created) (a) (f)	P-L-2 (F) C-II-2 Level 3 or	\$4,413-\$6,013 \$3,690-\$3,830 \$3,940-\$5,480	do. do.
Do.	do.	do.	OR Social Worker, Field Division (new items to	Level 3 (F)	\$3,683-\$5,223 \$3,680-\$5,200	do.
			be created) (a) (g) OR	or Level 2 (F)	\$3,423-\$4,943	
Do.	do.	do.	Family Welfare Officer, Field Division (new items to be created) (a) (h)	G-II-1/5 or	\$3,362-\$4,732	do.
			, , , ,	G-II-1/5 (F)	\$3,105-\$4,475	•
Fisheries and	l Fauna	••••	Technical Assistant, Fauna Research Branch (Item $16/0376$ (a) (j)	G-VII-1/3	\$1,802 (18 years)- \$3,222	do.
Industrial De	evelopment	• • • • • • • • • • • • • • • • • • • •	Senior Trade Promotion Officer, Trade Promotion Section (Item 18/0860) (a) (l)	C-II-11	\$6,900-\$7,090	do.
Native Welfa	are		Social Anthropologist, Field Division (Item 24/0708) (a) (p)	L. 3 or	\$3,940-\$5,480	do.
Mines .	***	••••	Laboratory Technician, Grade 2, Industrial Chemistry Division Government Chemical Laboratories (a) (n)	L. 3 (F) G-II-1/4	\$3,683-\$5,223 \$3,362-\$4,412	do.
Public Work	s	•…	Clerk, Northani Water Supply, District Offices Branch, Accounting Division (Item 29/1765)	C-II-1	\$3,410-\$3,550	do.
Do.			Architect, Grade 2, Design Branch, Architectural Branches, Architectural Division (Item 29/7645)	L. 2	\$5,630-\$6,400	do.
Do.			Clerk, Executive Branch (Item 29/0027)	C-II-1	\$3,410-\$3,550	do.
Do.		•	Senior Engineering Draftsman, Engineering Division, Drawing Office Section, Water Supplies Branch (Item 29/6263)	Level 2	\$4,920-\$5,480	do.
Do.		•	Inspector, General Section, Harbour and Lights (Item 30/0500) (a) (g)	G-II-1	\$3,362-\$3,502	do.
Treasury .		•	Clork, Hardware and General Supplies Branch, Government Stores Department (Item 35/0380)	C-II-2	\$3,690-\$3,830	do.
State Taxati	on Depart	ment	Commissioner of State Taxation (Item 38/0001)	Special 1	\$11,670	do.

(a) Applications also called outside the Service under section 24.

b) The possession of an academic qualification acceptable for membership of the Australian Society of Accountants or equiva-

lent Institution, will be regarded as an important factor when judging efficiency under section 34 of the Public Service Act.

(c) Progress in studies towards a University Degree in Economics or Commerce, or equivalent qualification, will be regarded as an important factor when judging efficiency under section 34 of the Public Service Act.

as an important factor when judging efficiency under section 34 of the Fudic Service Act.

(d) Closing date extended for one week as incorrect classification shown in previous issues of Government Gazette.

(e) Experience and training in auditing an advantage, progress in Accountancy studies will be regarded as an important factor when judging relative efficiency under Section 34 of the Public Service Act.

(f) Graduate holding a bachelor's degree in Social Studies or a bachelor's degree with a post graduate diploma of Social Studies of an Australian University or of a University of recognised equivalent standard.

(g) Diplomate without graduate qualifications but holding a Diploma of Social Studies of an Australian University or equivalent standard.

lent qualification.

(h) University Degree (units in psychology desirable) or other relevant qualifications. Preference to applicants between 21 and 40 years of age. Possession of West Australian Driving Licence essential.

(i) Junior Certificate, including English, Mathematics and Science subjects. Preference for Leaving subjects of Physics and

(\*) Junior Certificate, including English, Mathematics and Science Stopects. Frederick for Leaving Subjects of Injects and Chemistry or comparable subjects in the Certificate of Applied Science.

(j) Junior Certificate and aptitude for field and laboratory work.

(k) General knowledge of housing and tenancy an advantage. Current driving license and own vehicle essential.

(l) Commercial executive experience in promotion of export trade, both interstate and overseas.

(m) The successful applicant must be a fully qualified Fitter and/or Turner and must hold a 1st Class Steam Engine Driver's Continued under the Western Australian Ingression of Machinery Act. Location: Approximately 50 miles from Southern Certificate issued under the Western Australian Inspection of Machinery Act. Location: Approximately 50 miles from Southern Cross. Special allowance of \$582 p.a., plus District Allowance of \$125 p.a. married man, or \$62.50 p.a. single man.

(n) Leaving Certificate in Science subjects or approved equivalent and further experience in chemical analysis.
(o) Certified tradesman with extensive experience in fitting, turning, maintenance and installation of bore hole pumps and dieseÌ éngines.

(p) Male between 21 and 45 years of age. University degree with major in Social Anthropology and field experience. Current driver's licence essential.

(q) Ability to haudle fast patrol boats to the satisfaction of the Department. Previous boating experience and ability to effect running repairs an advantage.

trunning repairs an advantage. Current motor driver's licence essential.

(r) a. Legal practitioner admitted and entitled to practise in Western Australia.

b. Legal practitioner from outside the State whose qualifications for admission in Western Australia have been approved by the Barrister's Board, subject to compliance with residence and other formalities.

(s) The possession of an academic qualification acceptable for Membership of the Australian Society of Accountants or invalent Institution, and experience and training in auditing will be regarded as an important factor when judging efficiency.

equivalent Institution, and experience and training in auditing, will be regarded as an important factor when judging efficiency under section 34 of the Public Service Act.
(v) Clerical and minor welfare work.

(v) Clerical and minor welfare work. Ability to type desirable.

(w) Applicants should possess a suitable personality to deal with contractors and to police and enforce requirements of specifications, and be recognised tradesmen fitters with experience in pipe inspection and have a knowledge of the operative branches

Applications are called under section 34 of the Public Service Act, 1904-1967, and are to be addressed to the Public Service Commissioner and should be made on the prescribed form, obtainable from the offices of the various Permanent Heads of Departments.

J. B. CROOKS

Crown Law Department, Perth, 11th June, 1969

C.L.D. 481/66, V.2.

THE Hon. Minister for Justice has appointed the following persons as Commissioner for Declarations under the Declarations and Attestations Act, 1913-1962:—

Stanley Herbert Bathgate—Rossmoyne.
Donald Talbot Bennewith—Manning.
Graham William Bourn—Nedlands.
Ian Christopher Bushell—Mount Pleasant.
Jon David Edwards—Dalkeith.
William John Edgar—Floreat Park.
Stephen Albert Famlonga—East Fremantle.
Rodney Keith Hannan—Thornlie.
Thomas Michael Logan—Dianella.
Boyden Anton Marinich—Naval Base.
Antonino Miragliotta—East Fremantle.
Jeffrey Rodger Morcombe—Como.
Richard Bruce Sanderson—Brentwood.
Kenneth Schneider—Wembley Downs.
Glen Raymond Smith—Cottesloe.
Gary Norman Tonkin—Donnybrook.
Joshua Van Der Merwe—Parkerville.
Daniel James Varney—Kalamunda.
Barry Charles Watts—South Perth.

W. J. Robinson, Under Secretary for Law.

Crown Law Department, Perth, 11th June, 1969.

C.L.D. 538/58.

THE Hon. Minister for Justice has appointed Constable Donald Milton Old—

- (a) pursuant to section 13 (2) of the Local Courts Act, 1904-1964, as Clerk of the Local Court of Corrigin;
- (b) as bailiff of the Corrigin Local Court; and
- (c) pursuant to section 25A of the Justices Act, 1902-1968, as Clerk of Petty Sessions for the Avon Magisterial District at Corrogin.

as from the 24th April, 1969, vice Constable C. L. White transferred.

W. J. ROBINSON, Under Secretary for Law.

Crown Law Department, Perth, 11th June, 1969.

C.L.D. 3618/59.

HIS Excellency the Governor in Executive Council, pursuant to section 13 (1) of the Local Courts Act, 1904-1964, has appointed Barry James O'Connor to be the Assistant Clerk of the Local Court at Kalgoorlie.

W. J. ROBINSON, Under Secretary for Law.

Crown Law Department, Perth, 11th June, 1969.

C.L.D. 158/69.

HIS Excellency the Governor in Executive Council, pursuant to section 13 (1) of the Local Courts Act, 1904-1964, has appointed Desmond John Feeney to be the Assistant Clerk of the Local Court at Narrogin.

W. J. ROBINSON, Under Secretary for Law.

Crown Law Department, Perth, 11th June, 1969.

C.L.D. 32/1969.

HIS Excellency the Governor in Executive Council, has appointed Carl Forbes Jason Dilworth of 23 Clive Road, Mount Lawley, as a Sworn Valuator under the Transfer of Land Act, 1893-1965.

W. J. ROBINSON, Under Secretary for Law. LICENSING ACT, 1911 (AS AMENDED).

Application for a Restaurant License.

To the Licensing Court for the Metropolitan District in Western Australia:

I, NOEL McARTHUR GAY, now residing at 2 Nicholson Road, Subiaco, in the State of Western Australia, business proprietor, do hereby give notic that it is my intention to apply at the next Quar terly Sitting of the Licensing Court for the said District for a Restaurant License, for the premise which I now occupy (or intend to occupy), situate at 44 Rokeby Road, Subiaco, erected upon all tha piece of land being portion of Perth Suburban Lo 278 and being Lot 27 on Plan 37752 and being the whole of the land comprised in Certificate of Title Volume 1220, Folio 880, to be known as the "Pick'n Chicken".

Dated the 27th day of May, 1969.

N. McA. GAY, Signature of Applicant.

(Lavan & Walsh, 12 Howard Street, Perth Solicitors for the Applicant.)

## LICENSING ACT, 1911 (AS AMENDED). (Section 61.)

Notice of Application for a Provisional Certificat for a Publican's General License.

To the Licensing Court for the Metropolita: Licensing District:

I, WILLIAM BROCKWELL of 7 Kinninmon Avenue, Nedlands in the State of Western Australi Restaurateur hereby give notice that I inten to apply at the next Quarterly Sitting of th Licensing Court for the said District for a Provisional Certificate for a Publican's General Licens in respect of premises to be erected to be situate on land described as Portion of each of Pert Town Lots S14 and S15 and being part of the lan on Diagram 6276 and being the land comprised i Certificate of Title Volume 1242, Folio 853 an Certificate of Title Volume 1124 Folio 400 on the corner of Adelaide Terrace and Hill Street Pert in accordance with the plans and specification which (in duplicate) are lodged herewith.

Dated this 6th day of June, 1969.

W. BROCKWELL, Signature of Applicant.

[Lavan & Walsh, Solicitors, 12 Howard Stree Perth.]

LICENSING ACT, 1911 (AS AMENDED).

Notice of Application for Provisional Certificat for a Publican's General License.

To the Licensing Court for the Metropolita Licensing District:

I, JOHN ALBERT WATTS, of 20 Penguin Stree Morley, hereby give notice that I intend to apply at the next sitting of the Licensing Court for thi District for a Provisonal Certficate for a Publican General License in respect of premises to be situated on land described as lot 288 in the Kewdal Development subdivisions situate at Kewdale Roak Kewdale, in accordance with plans and specifications which (in duplicate) are lodged herewith.

Dated this 13th day of June, 1969.

JOHN A. WATTS, Signature of Applicant.

(K. N. Allan, Solicitor, 19 Howard Street, Perth.

MENTAL HEALTH ACT, 1962-1968. Mental Health Act Appeal Board.

Election of Elective Member.

IT is hereby notified that at the close of nomina tions on Thursday, 29th May, 1969, for the electio of the Elective Member of the Mental Health Ac Appeal Board only one nomination, from Mr. Joh Herbert Kinnear, was received for the vacancy. The said Mr. John Herbert Kinnear was accordingly elected to hold office for a period of three years as from the 1st day of July, 1969.

S. E. WHEELER, Chief Electoral Officer, Returning Officer.

29th May, 1969.

### HEALTH ACT, 1911-1968.

Department of Public Health, Perth, 4th June, 1969.

P.H.D. 464/65.

THE appointment of Mr. E. D. Ralph as Health Inspector to the Shire of Dalwallinu as from 21st July, 1969, is approved.

W. S. DAVIDSON, Commissioner of Public Health.

## HEALTH ACT, 1911-1968.

Department of Public Health, Perth, 4th June, 1969.

P.H.D. 330/67.

THE appointment of Mr. W. E. Stacey as Health Inspector to the Shire of Plantagenet is approved.

W. S. DAVIDSON, Commissioner of Public Health.

## HEALTH ACT, 1911-1968.

Department of Public Health, Perth, 6th June, 1969.

P.H.D. 1522/62.

THE cancellation of the appointment of Mr. M. Wignall as Health Inspector to the Shire of Armadale-Kelmscott is hereby notified.

> W. S. DAVIDSON, Commissioner of Public Health.

### HEALTH ACT, 1911-1968.

Department of Public Health, Perth, 6th June, 1969.

P.H.D. 807/63.

THE appointment of Mr. M. Wignall as Health Inspector to the Town of Bunbury is approved.

> W. S. DAVIDSON, Commissioner of Public Health.

### ANATOMY ACT, 1930-1946.

Department of Public Health, Perth, 9th June, 1969.

P.H.D. 354/68; Ex. Co. 1327.

HIS Excellency the Governor in Council has granted, under the provisions of the Anatomy Act, in Council has 1930-1946, a licence to the following persons to practise anatomy:-

Miss L. St. John-Kennedy—Science Student. Mr. M. Craig-Dental Science Student.

> W. S. DAVIDSON, Commissioner of Public Health.

## GOVERNMENT LAND SALES.

THE undermentioned allotments of land will be offered for sale by public auction on the dates and at the places specified hereunder, under the provisions of the Land Act, 1933-1969, and its regulations.

Lot; Area; Upset Price.

### NYABING .-

Lot 101; 1 rood 8 perches; \$150; (a).

Lot 105; 30.6 perches; \$150; (a). Lot 106; 32.9 perches; \$150; (a). Lot 114; 28.8 perches; \$150; (a). Lot 115; 28.8 perches; \$150; (a). Lot 115; 28.8 perches; \$150; (a). Lot 117; 30.4 perches; \$150; (a).

Wednesday 9th July, 1969, at 3.30 p.m. at Court House, Katanning.

TORBAY.—A.A. Lot 180; 48 acres 3 roods 20 perches; \$1,000; (b).

Thursday 17th July, 1969, at 2.30 p.m., at Court House, Albany.

TOODYAY.—Lot 69; 2 roods 1 perch; \$180; (a).

Thursday 10th July, at 11.30 a.m., at Court House, Northam.

- (a) Building-Residential only.
- (b) Suburban.

All improvements on the land offered for sale are the property of the Crown and shall be paid for as the Minister may direct, whose valuation shall be final and binding on the purchaser.

A limit of one lot per person will apply and for the purpose of this condition, husband and wife are deemed to be one.

Plans and further particulars of this sale may be obtained from the Lands Department, Perth.

C. R. GIBSON, Under Secretary for Lands.

#### RESERVES.

Department of Lands and Surveys, Perth, 13th June, 1969.

HIS Excellency the Governor in Executive Council has been pleased to set apart as Reserves the land described in the schedules below for the purposes therein set forth.

Corres. 1486/69.

Calingiri.—No. 29822 (Housing (Native Welfare Department)), Lot No. 103 (1 rood). (Plan Calingiri Townsite.)

Corres. 1485/69.

Kalgoorlie.—No. 29826 (Housing (Institute of Technology)), Lot Nos. 3457 and 3458 (2 roods 20 perches). (Diagram 73611, Plan Kalgoorlie-Boulder, Sheet 1.)

Corres. 1876/68.

Ninghan.—No. 29399 (Use and Requirements of the Government Employees' Housing Authority), Location No. 4181 (1 rood). (Diagram 73394, Plan 65/80 F2,)

Corres. 7463/23.

Onslow.-No. 29808 (Shire Offices), Lot No. 353 (Plan Onslow, Sheet 2.) (1 rood).

Corres. 1718/53, V2.

Walliston.—No. 29812 (Use and Requirements of the Shire of Kalamunda), Lot Nos. 130 to 138 (incl.) and 140 (4 acres 3 roods 26 perches). (Origi-nal Plan 10547, Plan Walliston Townsite.)

Corres. 6199/11.

Wongan Hills.—No. 29827 (Use and Requirements of the Shire of Wongan-Ballidu), Lot Nos. 139 and 140 (2 roods 30.5 perches). (Plan Wongan Hills Townsite.)

> C. R. GIBSON, Under Secretary for Lands.

### AMENDMENT OF RESERVES.

Department of Lands and Surveys, Perth, 13th June, 1969.

HIS Excellency the Governor in Executive Council has been pleased to approve, under section 37 of the Land Act, 1933-1968, as follows:

Corres. 345/34.—Of the amendment of Reserve No. 21331 (Ninghan Locations 3738, 3739 and 3745) "Recreation" to exclude Ninghan Location 4181 as surveyed and shown on Lands and Surveys Diagram 73394 and of its area being reduced by 1 rood accordingly. (Plan 65/80 F2.)

Corres. 1255/12.—Of the amendment of Reserve No. 27069 (Albany Lot 1148) "High School Site" to include Albany Lots 413 and 865 of its area being increased to 38 acres 1 rood 24 perches. (Plan A29-4.)

Corres. 3110/64.—Of the amendment of Reserve No. 28038 (Walliston Lot 128) "Water Supply Pipe Line" to comprise Walliston Lot 128 as surveyed and shown on Lands and Surveys Original Plan 10547 and of its area being increased to 3 roods 31.1 perches accordingly. (Plan Walliston Townsite.)

Corres. 2801/67.—Of the amendment of Reserve No. 28972 (Kalgoorlie Lots 2342, 2344, 2345 and 2346) "Housing (Main Roads Department)" to comprise Kalgoorlie Lots 3456 and 3459 (in lieu of Lots 2342, 2344, 2345 and 2346) as surveyed and shown on Lands and Surveys Diagram 73611 and of its area being reduced to 2 roods 20 perches accordingly. (Plan Kalgoorlie Boulder, Sheet 1.)

Corres. 6329/07, V3.—Of the amendment of Reserve No. 29082 (at Port Hedland) "Harbour and Port and purposes ancillary to or in connection therewith", to include Port Hedland Lots 1387 and 1389 and area coloured yellow and south of line A-B as shown at page 228 of Lands and Surveys File 6329/07 V3 and of its area being increased to about 129 acres accordingly. (Plan Port Hedland, Sheet 1.)

C. R. GIBSON, Under Secretary For Lands.

## CANCELLATION OF RESERVES.

Department of Lands and Surveys, Perth, 13th June, 1969.

HIS Excellency the Governor in Executive Council has been pleased to approve, under section 37 of the Land Act. 1933-1968 as follows:—

Corres. 7588/96, V3.—Of the cancellation of Reserve No. 3699 (Lyndon District) "Townsite (Mauds Landing)". (Plan 94/300.)

Corres. 4092/94.—Of the cancellation of Reserve No. 5146 (Albany Lot 413) "Water Supply". (Plan A29-4.)

Corres. 6199/11.—Of the cancellation of Reserve No. 13578 (Wongan Hills Lot 140) "Agricultural Hall". (Plan Wongan Hills Townsite.)

Corres. 7463/23.—Of the cancellation of Reserve No. 18507 (Onslow Lot 311) "Road Board Office Site".

Corres. 6932/21.—Of the cancellation of Reserve No. 19982 (Wongan Hills Lot 139) "Road Board Purposes (Office Site)". (Plan Wongan Hills Townsite)

Corres. 1939/38.—Of the cancellation of Reserve No. 21938 (Albany Lot 865) "Tank Site". (Plan A29-4.)

C. R. GIBSON, Under Secretary for Lands.

### CHANGE OF PURPOSE OF RESERVES.

Department of Lands and Surveys, Perth, 13th June, 1969.

HIS Excellency the Governor in Executive Council has been pleased to approve, under section 37 of the Land Act, 1933-1968, as follows:—

Corres. 3755/92.—Of the purpose of Reserve No. 2179 (Yilgarn District) being changed from "Public Utility" to "Conservation of Flora and Fauna." (Plan 24/300.)

Corres. 3755/92.—Of the purpose of Reserve No. 2180 (Ngalbain District) being changed from "Public Utility" to "Water". (Plan 39/80 B.2.)

Corres. 2003/17.—Of the purpose of Reserve No. 16763 (Williams Location 9192) being changed from "Camping and Public Utility" to "Conservation of Flora and Fauna". (Plan 377/80 E.4.)

Corres. 141/35.—Of the purpose of Reserve No. 21501 (Canning Location 978) being changed from "Public Hall and Recreation" to "Use and Requirements of the Shire of Armadale-Kelmscott". (Plan 341 B/40 D.1.)

Corres. 3110/64.—Of the purpose of Reserve No. 28038 (Walliston Lot 128) being changed from "Water Supply Pipe Line" to "Water Supply Pipe Line and Shelter Belt". Plan Walliston Townsite.)

C. R. GIBSON, Under Secretary for Lands.

# REVOCATION OF ORDERS IN COUNCIL. Reserves.

Department of Lands and Surveys, Perth, 13th June, 1969.

IT is hereby notified for general information tha His Excellency the Governor in Executive Counci has been pleased to revoke as follows:—

Corres. 4092/94.—The Order in Council date 16th January, 1941 whereby Reserve No. 514 (Albany Lot 413) was vested in the Hon. the Minister for Water Supply, Sewerage and Drainage in trust for the purpose of "Water Supply" and to approve of the cancellation of the relevant Vesting Order accordingly.

Corres. 6199/11.—The Order in Council issued under Executive Council Minute No. 2808 dated 8th October, 1928 whereby Reserve No. 13574 (Wongan Hills Lot 140) was vested in the Shire of Wongan-Ballidu in trust for the purpose of "Agricultural Hall" and to approve of the cancellation of the relevant Vesting Order accordingly.

Corres. 7463/23.—The Order in Council issued under Executive Council Minute No. 2627 dated 12th November 1930 whereby Reserve Nos. 1850' and 19391 (at Onslow) were vested in the Shire of Ashburton in trust for the purposes of "Road Board Office Site" and "Road Board Purposes" respectively and to approve of the cancellation of the relevant Vesting Order accordingly.

Corres. 6932/21.—The Order in Council issued under Executive Council Minute No. 2811 dated 8th October, 1928 whereby Reserve No. 1998; (Wongan Hills Lot 139) was vested in the Shire o Wongan-Ballidu in trust for the purpose of "Road Board Purposes (Office Site)" and to approve o the cancellation of the revelant Vesting Order accordingly.

Corres. 141/35.—The Order in Council issued under Executive Council Minute No. 183 dated 10th February 1936 whereby Reserve No. 2150: (Canning Location 978) was vested in the Shire of Armadale-Kelmscott in trust for the purpose of "Public Hall and Recreation" and to approve of the cancellation of the relevant Vesting Order accordingly.

C. R. GIBSON, Under Secretary for Lands.

### LOTS OPEN FOR SALE.

Department of Lands and Surveys, Perth, 13th June, 1969.

Corres. 3295/51.

IT is hereby notified, for general information, that the undermentioned lots are now open for sale under the conditions specified, by public auction as provided by the Land Act, 1933-1968, at the following upset prices:—

Applications to be lodged at Perth. Conditions; Nos. of Lots; Upset Prices; Remarks.

### HOPETOUN .--

Town; 256 to 268 (incl.), 281, 289 to 300 (incl.) 308 to 314 (incl.); \$250 each; Residentia purposes only.

Town; 269 to 276 (incl.), 305, 306, 307; \$300 each; Residential purposes only.

Subject to the following conditions:-

The purchaser of the lot shall erect thereor a residence or business premises to comply with local authority by-laws within two years, from the date of sale. Failure to comply with this condition will render the license forfeitable. A transfer of the license will not be approved and a Crown Grant of the lot will not be issued until the purchaser has complied with the building condition, or has produced evidence that foundations for a building approved by the local authority have been erected and, also that evidence has been produced to the local authority that it is intended to complete the building without delay.

Plans showing the arrangement of the lots referred to are now obtainable at this office.

C. R. GIBSON, Under Secretary for Lands.

### OPEN FOR SALE.

Narrogin Lots 1567 and 1569.

Department of Lands and Surveys, Perth, 13th June, 1969.

Corres. 9557/02, V.2.

HIS Excellency the Governor in Executive Council has been pleased to approve, under section 45A of the Land Act, 1933-1969, of Narrogin Lots 1567 and 1569 being made available for sale in fee simple for "Light Industrial Purposes" at the purchase prices of \$1,600 and \$2,000 (respectively) and subject to the following conditions:—

The purchaser of the lot shall erect thereon light industrial premises to comply with the local authority by-laws within two years from the date of sale. Failure to comply with this condition will render the license forfeitable. A transfer of the license will not be approved and a Crown Grant of the lot will not be issued until the purchaser has complied with the building condition, or has produced evidence that foundations for a building approved by the local authority have been erected and, also, that evidence has been produced to the local authority that it is intended to complete the building without delay.

Permission to accupy Lot 1569 shall not be given until the successful applicant has made satisfactory arrangements with the Public Works Department, regarding access to and servicing or relocation of the four inch water main crossing the lot.

Applications, accompanied by a deposit of \$160 and \$200 (respectively) must be lodged at the Department of Lands and Surveys, Perth, no later than Wednesday, 9th July, 1969.

Balance of purchase money shall be paid within twelve months from the date of approval of the application, by four quarterly instalments on the first days of January, April, July and October.

All applications lodged on or before that date will be treated as having been received on the closing date, and if there are more applications than one for any lot, the application to be granted will be decided by the Land Board.

(Plan Narrogin Townsite.)

C. R. GIBSON, Under Secretary for Lands.

### LAND OPEN FOR SELECTION.

Under Part VI of the Land Act, 1933-1969. North West Division—Forrest and Windell Districts.

Corres. 1808/65.

TT is hereby notified for general information that the area of approximately 40,232 acres, as described in the schedule below has been made available for leasing as from Wednesday, 23rd July, 1969, subject to the condition that a pastoral lease of this land may only be granted to a lessee of land in the same locality.

Applications may be lodged at the Department of Lands and Surveys, Perth, not later than Wednesday, 23rd July, 1969, and must be accompanied by a deposit of \$23.00.

## Schedule.

All that area of land containing approximately 40,232 acres, bounded on the north by Pastoral Lease 3114/880; on the east by Pastoral Lease 3114/610; on the south by Pastoral Leases 394/548, 394/544 and 394/1185; on the west by Pastoral Leases 394/1185, 398/412 and 3114/880. (Plan Roy Hill 4 mile.)

13th June, 1969.

C. R. GIBSON, Under Secretary for Lands. APPLICATIONS FOR LEASING. Roebourne Lots 459 to 468 (inclusive).

Lands and Surveys Department, Perth, 13th June, 1969.

Corres. 285/85.

APPLICATIONS are invited under section 117 of the Land Act, 1933-1969, for the leasing of Roebourne Lots 459 to 468 (inclusive) for "Light Industrial Purposes" for a term of 5 years at an annual rental of \$20 each, subject to the following conditions:—

- (1) The land shall not be used for any purpose other than Light Industry without the prior approval in writing of the Minister for Lands.
- (2) The lessee shall not without the previous consent in writing of the Minister for Lands assign, transfer, mortgage, sublet or part with the possession of the demised land.
- (3) The land shall be occupied and used by the lessee for the purpose specified within six months of the date of approval of the lease and thereafter will be continuously so used to the satisfaction of the Minister.
- (4) The lessee shall commence construction within six months and thereafter continue construction and complete and operate the works within two years from the date of the approval of the lease.
- (5) All buildings, erections, paving, drainage and other works shall be to the approval of the Local Authority and the lessee shall perform, discharge and execute all requisitions and works unto the demised land as are or may be required by any local or public authority operating under any statute by-law or regulation.
- (6) Compensation shall not be payable to the lessee in respect of any improvements effected by him on the demised land and remaining thereon at the expiration or earlier determination of the lease.
- (7) It shall be lawful for the lessee at any time within the three calendar months immediately following the expiration of the term or earlier determination of the lease, to take down, remove, and carry away any buildings, structures, improvements and plant the property of the lessee.
- (8) On determination of the lease, the lessee shall fill in, consolidate and level off any unevenness, excavation or hole caused by him during the term of the lease or by removal of his improvements and shall leave the demised land in a clean, neat and tidy condition to the satisfaction of the Minister for Lands and shall remove any or all waste matter as required by the Minister.
- (9) The Minister or his representative may enter the land for inspection at any reasonable time.
- (10) The land shall be filled to levels specified by, and acceptable to the Minister or his nominee and the Shire Council.
- (11) The lessee shall indemnify the Minister against all claims for damage to property or persons arising from the use of the land.
- (12) Compensation will not be payable for damage by flooding of the demised land.
- (13) No responsibility is accepted by any Government Department for the provision of services to these lots.
- (14) The lessee may apply for the lot to be made available for freehold purchase on completion of improvements to the satisfaction of the Minister for Lands.

Applications, accompanied by a deposit of \$12.50, being six months rental plus lease and registration fees, must be lodged at the Department of Lands and Surveys, Perth, on or before Wednesday, 23rd July, 1969.

If more than one application is received for any lot, the application to be granted will be determined by the Land Board.

(Plan Roebourne Townsite.)

C. R. GIBSON, Under Secretary for Lands.

## STATE HOUSING ACT, 1946.

Cancellation of Dedication.

Department of Lands and Surveys, Perth, 13th June, 1969.

Corres. 853/69.

HIS Excellency the Governor in Executive Council has been pleased to cancel, under the provisions of the State Housing Act, 1946, the dedicate of Swan Location 6887 to the purposes of the said Act.

C. R. GIBSON, Under Secretary for Lands.

### PARKS AND RESERVES ACT, 1895.

National Parks Board of Western Australia.

Appointment of Member.

Department of Lands and Surveys, Perth, 13th June, 1969.

Corres. 578/37.

HIS Excellency the Governor in Executive Council has been pleased to approve, under the provisions of the Parks and Reserves Act, 1895, of the appointment of Cyril Robert Lewis Gibson as a member of the National Parks Board of Western Australia vice Frederick Carlton Smith resigned, with effect from the 1st July, 1969.

C. R. GIBSON, Under Secretary for Lands.

### ZOOLOGICAL GARDENS ACT, 1898.

Department of Lands and Surveys, Perth, 13th June, 1969.

Corres. 3296/98, V3.

HIS Excellency the Governor in Executive Council has been pleased to approve under the provisions of the Zoological Gardens Act, 1898, of the appointment of Cyril Robert Lewis Gibson as a Trustee for the time being of the Acclimatisation Committee with effect from the 1st July, 1969.

C. R. GIBSON, Under Secretary for Lands.

## CANCELLATION OF NOTICE OF INTENTION TO RESUME LAND.

Department of Lands and Surveys, Perth, 13th June, 1969.

Corres. 9804/06, V5 (R.2751).

THE Minister for Works hereby gives notice that the notice of intention to resume land from Avon Locations 21226, 6589 and 27569 appearing on page 1664 of Government Gazette (No. 53) of 6th June, 1969 is cancelled.

C. R. GIBSON, Under Secretary for Lands.

## LOCAL GOVERNMENT ACT, 1960-1969.

Department of Lands and Surveys, Perth, 13th June, 1969.

IT is hereby declared that, pursuant to the resolution of the Town of Bunbury, passed at a meeting of the Council held on or about 22nd April, 1968, the undermentioned lands have been set apart, taken, or resumed under section 17 of the Public Works Act, 1902, for the purpose of a new road, that is to say:—

Town of Bunbury.

1303/68 (R.2594).

Road No. 48 (Bussell Highway—widening of part). That portion of Wellington Location 4440

(Reserve 21894) as delineated and coloured dark brown on Lands and Surveys Diagram 73402.

2 acres 2 roods 19 perches being resumed from Wellington Location 4440.

(Notice of intention to resume gazetted 21st February, 1969.)

The area of Reserve 21894 is hereby reduced by 2 acres 2 roods 19 perches.

(Public Plan Bunbury Sheet 3.)

IT is hereby declared that, pursuant to the resolution of the Town of Northam, passed at a meeting of the Council held on or about 26th April, 1967, the undermentioned lands have been set apart, taken, or resumed under section 17 of the Public Works Act, 1902, for the purpose of a new road, that is to say:—

### Town of Northam.

1814/38, V2 (R.2663).

Road No. 108 (York—deviation of part). That portion of Northam Suburban Lot N7 as delineated and coloured dark brown on Lands and Surveys Diagram 73517.

1 acre 2 roods 8.5 perches being resumed from Northam Suburban Lot N7.

(Notice of intention to resume gazetted 3rd April, 1969.)

(Public Plan Northam, Sheet 2.)

IT is hereby declared that, pursuant to the resolution of the Shire of Augusta-Margaret River, passed at a meeting of the Council held on or about 1st February, 1968, the undermentioned lands have been set apart, taken, or resumed under section 17 of the Public Works Act, 1902, for the purpose of a new road, that is to say:—

### Augusta-Margaret River.

3502/68 (R.2461).

Road No. 335 (widening of part). That portion of Sussex Location 736 as delineated and coloured dark brown on Lands and Surveys Diagram 73117.

3 roods 19.3 perches being resumed from Sussex Location 736.

(Notice of intention to resume gazetted 11th October, 1968.)

(Public Plan 440A/40, A.2.)

IT is hereby declared that, pursuant to the resolution of the Shire of Augusta-Margaret River, passed at a meeting of the Council held on or about 26th June, 1967, the undermentioned lands have been set apart, taken, or resumed under section 17 of the Public Works Act, 1902, for the purpose of a new road, that is to say:—

## Augusta-Margaret River.

623/51 (R.2688).

Road No. 13992. A strip of land one chain wide, leaving the surveyed road at the southwestern corner of Sussex Location 3626 and extending, as surveyed, generally easterly along the southern boundaries of the said location and location 3625 to the southeastern corner of the latter location.

Road No. 13992 (widening and deviation of parts). Those portions of Sussex Location 3626, 3631 and 3632 all as delineated and coloured mid brown and dark brown or Original Plan 11086.

2 acres 1 rood 25 perches being resumed from Sussex Location 3632.

(Notice of intention to resume gazetted 24th April, 1969.)

(Public Plan 440A/40, C.2.)

IT is hereby declared that, pursuant to the resolution of the Shire of Bridgetown, passed at a meeting of the Council held on or about 27th July, 1967, the undermentioned lands have been set apart, taken, or resumed under section 17 of the Public Works Act, 1902, for the purpose of a new road, that is to say:—

#### Bridgetown.

2207/24 (R.2525).

Road No. 6381 (deviation of part). A strip of land one chain wide, leaving the present road opposite the northeastern corner of Nelson Location 3460 and extending, as delineated and coloured mid brown and dark brown on Original Plan 11077, westward along the northern boundary of the said location and along a northern boundary of F Reserve 166/25 to the eastern alignment of Road No. 1768 at a northwestern corner of the said Reserve.

Road No. 13968. A strip of land one chain wide, leaving the southern alignment of Road No. 6381 at the northeastern corner of Nelson Location 3460 and extending, as delineated and coloured dark brown on Original Plan 11077, southward along part of the eastern boundary of the said location to the northern boundary of location 12867.

3 acres 2 roods 6 perches being resumed from Nelson Location 12052.

(Notice of intention to resume gazetted 28th March, 1969.)

(Public Plan 439 B/40 E.2.)

IT is hereby declared that, pursuant to the resolution of the Shire of Brookton, passed at a meeting of the Council held on or about 11th June, 1968, the undermentioned lands have been set apart, taken, or resumed under section 17 of the Public Works Act, 1902, for the purpose of a new road, that is to say:—

## Brookton.

1940/68 (R.2644).

Road No. 4888 (widening of parts). Those portions of Avon Locations 7568, 10686 and 27118 all as delineated and coloured dark brown on Lands and Surveys Diagram 73456.

- 0.8 perches, being resumed from Avon Location 7568.
- $1 \mod 24.2$  perches, being resumed from Avon Location 10686.
- 24.1 perches, being resumed from Avon Location 27118,

(Notice of intention to resume gazetted 18th April, 1969.)

(Public Plan Youraling 40, Sheet 4.)

IT is hereby declared that, pursuant to the resolution of the Shire of Brookton, passed at a meeting of the Council held on or about 11th June, 1968, the undermentioned lands have been set apart, taken, or resumed under section 17 of the Public Works Act, 1902, for the purpose of a new road, that is to say:—

## Brookton.

1938/68 (R.2597).

Road No. 13986. A strip of land one chain wide, widening as delineated and coloured dark brown on Lands and Surveys Diagram 73419, leaving the surveyed road at the eastern corner of Moorumbine Agricultural Area Lot 30 and extending, as surveyed, northwestward along the northeastern boundary of the said lot and to and along the northeastern boundaries of lot 251 (Reserve 13037) and lot 201 to the surveyed road at the northern corner of the lastmentioned lot.

Road No. 13987. A strip of land one chain wide, widening, as delineated and coloured dark brown on Lands and Surveys Diagram 73418, leaving the surveyed road at the western corner of Moorumbine Agricultural Area Lot 28 and extending, as surveyed, north eastward along the northwestern

boundaries of the said lot and lots 171, 103 and 29 to the surveyed road at the northern corner of the lastmentioned lot.

The area of Reserve 13037 is hereby reduced by 1 rood 19.2 perches.

2 roods 1.6 perches being resumed from Moorumbine Agricultural Area Lot 30.

(Notice of intention to resume gazetted 21st February, 1969.)

(Public Plan 343D/40 B.4.)

IT is hereby declared that, pursuant to the resolution of the Shire of Busselton, passed at a meeting of the Council held on or about 26th April, 1968, the undermentioned lands have been set apart, taken, or resumed under section 17 of the Public Works Act, 1902, for the purpose of a new road, that is to say:—

#### Busselton.

1311/68 (R.2764).

Road No. 13991. A strip of land two chains wide, widening at its commencement, leaving the surveyed road within Reserve 21629 and extending, as delineated and coloured dark brown on Original Plan 11239, north eastward through the said reserve to terminate within that reserve.

The area of Reserve 21629 is hereby reduced by 10 acres 13 perches.

(Public Plan Dunsborough.)

IT is hereby declared that, pursuant to the resolution of the Shire of Busselton, passed at a meeting of the Council held on or about 14th September, 1967, the undermentioned lands have been set apart, taken, or resumed under section 17 of the Public Works Act, 1902, for the purpose of a new road, that is to say:—

### Busselton.

1443/67 (R.2745).

Road No. 13974. A strip of land one chain wide widening at its terminus, commencing on the northern boundary of Sussex Location 1884 and extending, as surveyed and as delineated and coloured dark brown on Lands and Surveys Diagram 72999, northwards along part of the eastern boundary of location 1213 to its northeastern corner thence westward along the northern boundaries of said location 1213 and location 1186 and through location 3983 (Reserve 23321) to the eastern alignment of Road No. 1180 on the western boundary of the said reserve.

The area of Reserve 23321 is hereby reduced by 1 acre 3 roods 25.9 perches.

(Public Plan 413C/40 D.E.3.)

IT is hereby declared that, pursuant to the resolution of the Shire of Collie, passed at a meeting of the Council held on or about 6th February, 1967 the undermentioned lands have been set apart taken, or resumed under section 17 of the Publi Works Act, 1902, for the purpose of a new road that is to say:—

### Collie.

533/67 (R.2618).

Road No. 11803 (extension). A strip of lan one chain wide, widening as delineated an coloured dark brown on Lands and Survey Diagram 72765, leaving the eastern terminus c the present road in the southern boundary c Wellington Location 1175 and extending, as sur veyed, easterly along part of the southern boundar of the said location and along the southern boundary of Location 767, through the latter locatio and Crown land to the western alignment of Roa No. 2231.

1 rood 19.9 perches being resumed from Wellington Location 767.

(Notice of intention to resume gazetted 7t March, 1969.)

(Public Plan Collie 40, Sheet 2.)

IT is hereby declared that, pursuant to the resolution of the Shire of Denmark, passed at a meeting of the Council held on or about 28th January, 1960, the undermentioned lands have been set apart, taken, or resumed under section 17 of the Public Works Act, 1902, for the purpose of a new need that is the purpose of a new road, that is to say:-

### Denmark.

3755/59 (R.2758).

Road No. 13978. A strip of land two chains wide, widening in parts, leaving Road No. 13322 at the southwestern corner of Plantagenet Location 6711 and extending, as delineated and coloured dark brown on Original Plan 8697, northeasterly along the western and northern boundaries of the said location and through Crown land to the road surveyed and shown on Original Plan 8693.

(Public Plan 452 C/40 E4.)

IT is hereby declared that, pursuant to the resolution of the Shire of Esperance, passed at a meeting of the Council held on or about 21st March, 1966, the undermentioned lands have been set apart, taken, or resumed under section 17 of the Public Works Act, 1902, for the purpose of a new road, that is to say:—

#### Esperance.

2495/63 (R.2757).

Road No. 12682 (extension). A strip of land two chains wide, decreasing to one chain wide, leaving the western terminus of the present road within Esperance Location 1356 (Reserve 15042) and extending, as delineated and coloured dark brown on Original Plan 11089, through the said location and Locations 1360 and 499, (Reserve 4180) and Plan 1989, the party extern beyond. and Reserve 24486 to the north eastern boundary of Location 1920.

The areas of Reserves 15042, 4180 and 24486 are hereby reduced by 6 acres 1 rood 11 perches, 12 acres 3 roods 33 perches and 2 acres 2 roods 3 perches respectively.

(Public Plan 430/80.)

IT is hereby declared that, pursuant to the resolution of the Shire of Gnowangerup, passed at a meeting of the Council held on or about 8th July, 1968, the undermentioned lands have been set apart, taken, or resumed under section 17 of the Public Works Act, 1902, for the purpose of a new road, that is to say:-

## Gnowangerup.

3101/09 (R.2661).

Road No. 3599 (widening of part). That portion of Kojonup Location 6271 as delineated and coloured dark brown on Lands and Surveys Diagram 73455, 9.8 perches being resumed from Kojonup Location 6271.

(Notice of intention to resume gazetted 3rd April, 1969.)

(Public Plan Broomehill 40, Sheet 2.)

IT is hereby declared that, pursuant to the resolution of the Shire of Goomalling, passed at a meeting of the Council held on or about 11th September, 1967, the undermentioned lands have been set apart, taken, or resumed under section 17 of the Public Works Act, 1902, for the purpose of a new road, that is to say:—

## Goomalling.

3088/13 (R.2640).

Road No. 4832 (deviation of part). A strip of land one chain wide, widening at its commencement, leaving the present road on the western boundary of Avon Location 14608 and extending, as delineated and coloured dark brown on Lands and Surveys Diagram 72848, southeastward through the said location to rejoin the present road on the contractors boundary of that leasting road on the southeastern boundary of that location.

1 acre 1 rood 32.5 perches being resumed from Avon Location 14608.

(Notice of intention to resume gazetted 28th March, 1969.)

(Public Plan 27B/40 D2.)

IT is hereby declared that, pursuant to the resoluir is hereby declared that, pursuant to the resolution of the Shire of Greenough, passed at a meeting of the Council held on or about 16th June, 1967, the undermentioned lands have been set apart, taken, or resumed under section 17 of the Public Works Act, 1902, for the purpose of a new road, that is to say:—

### Greenough.

11753/00 (R.2648).

Road No. 1527 (widening and deviation of parts). Those portions of Victoria Locations 1239 and 1914 as delineated and coloured dark brown on Original Plan 10848, 2 acres 1 rood 9 perches and 6.4 perches being resumed from Victoria Locations 1239 and 1912 respectively.

(Notice of intention to resume gazetted 3rd April, 1969.)

(Public Plan 126A/40 C2.)

IT is hereby declared that, pursuant to the resolution of the Shire of Harvey, passed at a meeting of the Council held on or about 15th February, 1967, the undermentioned lands have been set apart, taken, or resumed under section 17 of the Public Works Act, 1902, for the purpose of a new road, that is to say:-

#### Harvey.

13301/98 (R.2651,)

Road No. 1186 (widening of part). That portion of Wellington Location 1 as delineated and coloured dark brown on Lands and Surveys Diagram 72875.

2 roods 37.6 perches being resumed from Wellington Location 1.

(Notice of intention to resume gazetted 3rd April, 1969.)

(Public Plan 411A/40 B2.)

IT is hereby declared that, pursuant to the resolution of the Shire of Kojonup, passed at a meeting of the Council held on or about 29th December, 1967, the undermentioned lands have been set apart, taken, or resumed under section 17 of the Public Works Act, 1902, for the purpose of a new road, that is to say:—

## Kojonup.

3105/61 (R.2649).

Road No. 3166 (widening of part). That portion of Kojonup Location 6737 as delineated and coloured dark brown on Lands and Surveys Diagram 73222.

perches being resumed from 2 roods 38.9 Kojonup Location 6737.

(Notice of intention to resume gazetted 3rd April, 1969.)

(Public Plan Kojonup 40, Sheet 3.)

IT is hereby declared that, pursuant to the resolution of the Shire of Kondinin, passed at a meeting of the Council held on or about 24th May, 1968, the undermentioned lands have been set apart, taken, or resumed under section 17 of the Public Works Act, 1902, for the puropse of a new road, that is to say:-

### Kondinin.

870/67 (R.2657).

Road No. 13970. A strip of land two chains wide, widening as delineated and coloured dark brown on Lands and Surveys Diagram 73475, commencing at the southwestern corner of Roe Location 2255 and extending, as surveyed, eastward along the southern boundary of the said location and a southern boundary of Location 2225 to a southeastern corner of the latter location, thence southeastward through Location 1440 to the sur-veyed road on the eastern boundary of the lastmentioned location.

2 acres 9 perches being resumed from Roe Location 1440.

(Notice of intention to resume gazetted 3rd April, 1969.)

(Public Plan 346/80 D4.)

IT is hereby declared that, pursuant to the resolution of the Shire of Koorda, passed at a meeting of the Council held on or about 1st August, 1967, the undermentioned lands have been set apart, taken, or resumed under section 17 of the Public Works Act, 1902, for the purpose of a new road, that is to say:—

### Koorda.

5587/28 (R.2667).

Road No. 4572 (widening of parts). Those portions of Cowcowing Agricultural Area Lots 208 and 286 (Reserve 22393) as delineated and coloured dark brown on Lands and Surveys Diagram 73227. The area of Reserve 22393 is hereby reduced by 2 acres 2 roods 11 perches.

2 roods 22.9 perches, being resumed from Cow-cowing Agricultural Area Lot 208.

(Notice of intention to resume gazetted 18th April, 1968.)

(Public Plan 56C/40 E4.)

IT is hereby declared that, pursuant to the resolution of the Shire of Koorda, passed at a meeting of the Council held on or about 1st August, 1967, the undermentioned lands have been set apart, taken, or resumed under section 17 of the Public Works Act, 1902, for the purpose of a new road, that is to say:—

### Koorda.

2537/67 (R.2680).

Road No. 13990. A strip of land one chain wide, widening in part and as delineated and coloured dark brown on Lands and Surveys Diagram 72846, Commencing at the southeastern corner of Ninghan Location 3715 and extending, as surveyed, northward and westward along the eastern boundary of the said location and part of the eastern and the northern boundary of Location 3730 to the surveyed road at the northwestern corner of the latter location.

Road No. 13990. (deviation of part). A strip of land one chain wide, leaving the present road on the southern boundary of Ninghan Location 2585 and extending, as delineated and coloured dark brown on Lands and Surveys Diagram 72846, northwestward through the said location and Location 3863 to the surveyed road on the southwestern boundary of the latter location.

- 3 acres 2 roods 12 perches, being resumed from Ninghan Location 2585.
- $1 \mod 12.5$  perches, being resumed from Ninghan Location 3730.
- $1 \mod 17.8$  perches, being resumed from Ninghan 3863.

(Notice of intention to resume gazetted 18th April, 1969.)

(Public Plan 65/80 F2.)

IT is hereby declared that, pursuant to the resolution of the Shire of Manjimup, passed at a meeting of the Council held on or about 1st September, 1965, the undermentioned lands have been set apart, taken, or resumed under section 17 of the Public Works Act, 1902, for the purpose of a new road, that is to say:—

### Manjimup.

3448/28 (R.2572).

Road No. 8037 (deviation of part). A strip of land one chain wide, leaving the present road on a western boundary of Nelson Location 12184 and extending, as surveyed and as delineated and coloured dark brown on Lands and Surveys Diagram 72676, northeastward through the said location to the surveyed road on the northern boundary of that location.

1 acre 2 roods 29.7 perches being resumed from Nelson Location 12184.

(Notice of intention to resume gazetted 21st February, 1969.)

(Public Plan 442B/40 E2.)

IT is hereby declared that, pursuant to the resolution of the Shire of Manjimup, passed at a meeting of the Council held on or about 8th October, 1965, the undermentioned lands have been set apart, taken, or resumed under section 17 of the Public Works Act, 1902, for the purpose of a new road, that is to say:—

### Manjimup.

4262/65 (R.2543).

Road No. 2154. (a) Widening of part. Those portions of State Forest No. 38 and Nelson Location 66 abutting the eastern alignment of the present road as delineated and coloured dark brown on Original Plan 10701.

- (b) Deviation of parts. (i) A strip of land varying in width, leaving the present road within Nelson Location 66 and extending, as delineated and coloured dark brown on Original Plan 10701, southeastward through the said location and Location 3882 to rejoin the present road within the latter location.
- (ii) A strip of land varying in width, leaving the present road within State Forest No. 38 and extending, as delineated and coloured dark brown on Original Plan 10701 southeastward through the said State Forest to rejoin the present road within that State Forest.
- 3 roods 4.8 perches and 2 roods 1.6 perches being resumed from Nelson Locations 66 and 3882 respectively.

(Notice of intention to resume gazetted 7th March, 1969.)

(Public Plan 443A/40 A2.)

IT is hereby declared that, pursuant to the resolution of the Shire of Manjimup passed at a meeting of the Council held on or about 1st July, 1968, the undermentioned lands have been set apart, taken, or resumed under section 17 of the Public Works Act, 1902, for the purpose of a new road, that is to say:—

### Manjimup.

2201/68 (R.2754).

Road No. 13976. A strip of land one chain wide, leaving the surveyed road (South Western Highway) on a northeastern boundary of Reserve 18705 and extending as delineated and coloured dark brown on Lands and Surveys Diagram 73564, southwestward through the said Reserve to the northeastern boundary of Nelson Location 5185 (part of State Forest No. 36).

The area of Reserve 18705 is hereby reduced by 1 rood 32 perches.

(Public Plan 442B/40 E1.)

IT is hereby declared that, pursuant to the resolution of the Shire of Manjimup passed at a meeting of the Council held on or about 8th June, 1965, the undermentioned lands have been set apart, taken, or resumed under section 17 of the Public Works Act, 1902, for the purpose of a new road, that is to say:—

### Manjimup.

437/07 (R.2589).

Road No. 3011 (deviation of part). Those portions of Nelson Location 1098 and Reserve 7345 as delineated and coloured dark brown on Original Plan 11003.

The area of Reserve 7345 is hereby reduced by 36.6 perches.

2 roods 12.7 perches being resumed from Nelson Location 1098.

(Notice of intention to resume gazetted 7th March, 1969.)

(Public Plan 439 C/40 F.4.)

IT is hereby declared that, pursuant to the resolution of the Shire of Morawa, passed at a meeting of the Council held on or about 28th June, 1967, the undermentioned lands have been set apart, taken, or resumed under section 17 of the Public Works Act, 1902, for the purpose of a new road, that is to say:—

#### Morawa.

3677/27, V.2 (R.2403).

Road No. 7890 (widening of parts). Those portions of Victoria Locations 5509, 5508 and 8097 as delineated and coloured dark brown on Lands and Surveys Diagrams 72350 and 72351 respectively.

Road No. 13969. A strip of land one chain wide, leaving the surveyed road at the southeastern corner of Victoria Location 8230 and extending, as surveyed and as delineated and coloured dark brown on Original Plan 10914, generally northward along the eastern boundary of the said location and through location 6896 to the southern alignment of road No. 7890 within that location.

- 4.5 perches, being resumed from Victoria Location 5508.
- 21.1 perches, being resumed from Victoria Locations 5509.
- 6 acres 0 roods 16 perches, being resumed from Victoria Location 6896.

13.6 perches, being resumed from Victoria Location 8097.

(Notice of intention to resume gazetted 27th September, 1968.)

(Public Plan 128/80 B.3.)

IT is hereby declared that, pursuant to the resolution of the Shire of Mount Marshall, passed at a meeting of the Council held on or about 31st March, 1967, the undermentioned lands have been set apart, taken, or resumed under section 17 of the Public Works Act, 1902, for the purpose of a new road, that is to say:—

### Mount Marshall.

1086/67 (R.2646).

Road No. 8001 (widening of part). That portion of Ninghan Location 2199 as delineated and coloured dark brown on Lands and Surveys Diagram 72865.

 $6\ {\rm acres}\ 1\ {\rm rood}\ 3\ {\rm perches}\ {\rm being}\ {\rm resumed}\ {\rm from}\ {\rm Ninghan}\ {\rm Location}\ 2199.$ 

(Notice of intention to resume gazetted 3rd April, 1969.)

(Public Plan 66/80 B.C.3.)

IT is hereby declared that, pursuant to the resolution of the Shire of Mount Marshall, passed at a meeting of the Council held on or about 31st March, 1967, the undermentioned lands have been set apart, taken, or resumed under section 17 of the Public Works Act, 1902, for the purpose of a new road, that is to say:—

### Mount Marshall.

2395/29 (R.2613).

Road No. 13949. A strip of land one chain wide, widening as delineated and coloured dark brown on Lands and Surveys Diagram 72801, leaving the surveyed road at the northern corner of Ninghan Location 2821 and extending, as surveyed, southwestward and westward along the northwestern and northern boundaries of the said location to its northwestern corner and onward to and through location 2718 and along the northern boundary of location 3844 to the eastern alignment of Road No. 7649 at the northwestern corner of the lastmentioned location.

1 acre 3 roods 19.4 perches being resumed from Ninghan Location 2719.

(Notice of intention to resume gazetted 21st February, 1969.)

(Public Plan 66/80 D3.)

IT is hereby declared that, pursuant to the resolution of the Shire of Mukinbudin, passed at a meeting of the Council held on or about 31st Marcl 1966, the undermentioned lands have been stapart, taken, or resumed under section 17 of th Public Works Act, 1902, for the purpose of a neroad, that is to say:—

#### Mukinbudin.

1999/25 (R.2586).

Road No. 7413 (Widening of part). That portio of Ninghan Location 805 as delineated and colour ed dark brown on Lands and Surveys Diagraz 72562.

5 acres 2 roods 37 perches being resumed from Ninghan Location 805.

(Notice of intention to resume gazetted 21s February 1969.)

(Public Plan 54/80 B.1.)

IT is hereby declared that, pursuant to the resolt tion of the Shire of Mukinbudin, passed at a meeting of the Council held on or about 18th Decembe 1961, the undermentioned lands have been stapart, taken, or resumed under section 17 of the Public Works Act, 1902, for the purpose of a neroad, that is to say:—

### Mukinbudin.

3433/61 (R.2388).

Road No. 7579 (widening of parts). Those pottions of Avon Locations 22719, 22728 and 25249 and delineated and coloured dark brown on Origina Plan 10982.

- 1 rood 29.2 perches, being resumed from Avo Location 22719.
- 1 acre 1 rood 24.2 perches being resumed from Avon Location 25249.
- 1 rood 1.9 perches, being resumed from Avo Location 22728.

(Notice of intention to resume gazetted 21; February, 1969.)

(Public Plan 54/80 A.3.)

IT is hereby declared that, pursuant to the resolution of the Shire of Nannup, passed at a meeting of the Council held on or about 28th October, 196 the undermentioned lands have been set apartaken, or resumed under section 17 of the Publi Works Act, 1902, for the purpose of a new roathat is to say:—

## Nannup.

186/31 (R.2526).

Road No. 8682 (a) Deviation of Part. A strip (land one chain wide, widening in part, leaving the present road within Nelson Location 9704 and extending, as delineated and coloured dark brown chands and Surveys Diagram 72750, north eastwal and northwestward through the said location rejoin the present road on the western boundary of that location.

(b) Widening of part. That portion of Nelsc Location 4392 abutting the western alignment the present road as delineated and coloured dailbrown on Lands and Surveys Diagram 72750.

15.2 perches being resumed from Nelson Locatic 4392. The area of Forest Reserve 106/25 is herek reduced by 3 roods 28.4 perches.

(Notice of intention to resume gazetted 7t March, 1969.)

(Public Plan 439A/40 BC2.)

IT is hereby declared that, pursuant to the resolution of the Shire of Narembeen, passed at a meeing of the Council held on or about 1st Augus 1967. the undermentioned lands have been sapart, taken, or resumed under section 17 of the Public Works Act, 1902, for the purpose of a neroad, that is to say:—

### Narembeen.

1833/14 (R.2643).

Road No. 4960 (Deviation of part). A strip land one chain wide, leaving the present road of the northern boundary of Avon Location 15882 at

extending, as delineated and coloured dark brown on Lands and Surveys Diagram 72822, southwesterly through the said location to rejoin the present road on the western boundary of that location.

4 acres 1 rood 4 perches being resumed from Avon Location 15882.

(Notice of intention to resume gazetted 18th April, 1969.)

(Public Plan 5/80 A4.)

IT is hereby declared that, pursuant to the resolution of the Shire of Narrogin, passed at a meeting of the Council held on or about 17th July, 1967, the undermentioned lands have been set apart, taken, or resumed under section 17 of the Public Works Act, 1902, for the purpose of a new road, that is to say:—

Shire of Narrogin.

2579/67 (R.2744).

Road No. 13973. A strip of land one chain wide, widening as delineated and coloured dark brown on Lands and Surveys Diagram 72915, leaving the southern alignment of Road No. 1796 at the north east corner of Williams Location 4299 and extending, as surveyed, south easterly along the eastern boundaries of the said location and Location 10889 and along the south eastern boundaries of the latter location and Locations 15124 and 14311 to the surveyed road at the southern corner of the last-mentioned location.

The area of Reserve 19108 is hereby reduced by 7 acres and 6 perches.

(Public Plan 385 D/40 B.3.)

IT is hereby declared that, pursuant to the resolution of the Shire of Northam, passed at a meeting of the Council held on or about 29th August, 1967, the undermentioned lands have been set apart, taken, or resumed under section 17 of the Public Works Act, 1902, for the purpose of a new road, that is to say:—

Shire of Northam.

3036/53 (R.2545).

Road No. 10982 (widening of part). That portion of Avon Location 6648 as delineated and coloured dark brown on Lands and Surveys Diagram 73240.

29.9 perches being resumed from Avon Location 6648.

(Notice of intention to resume gazetted 7th March, 1969.)

(Public Plan 2A/40 A1.)

IT is hereby declared that, pursuant to the resolution of the Shire of Northampton, passed at a meeting of the Council held on or about 9th August, 1968, the undermentioned lands have been set apart, taken, or resumed under section 17 of the Public Works Act, 1902, for the purpose of a new road, that is to say:—

## Nor thampton.

913/66 (MR617): M.R.D. 704/68.

Road No. 4271 (North West Coastal Highway).
(a) Widening of part. Those portions of Victoria Locations 4678 and 6603 as delineated and coloured dark brown on Lands and Surveys Diagram 73477.

(b) Deviation of part. A strip of land two chains wide, widening at its commencement and terminus, leaving the present road within Victoria Location 6603 and extending, as delienated and coloured dark brown on Original Plan 11192, southward through the said location and Location 4545 to the eastern alignment of Road No. 11944 on the western boundary of the latter location.

15 acres 2 roods 33 perches, being resumed from Victoria Location 4545.

32 perches, being resumed from Victoria Location 4678.

 $7~{\rm acres}~1~{\rm rood}~30~{\rm perches},~{\rm being}~{\rm resumed}~{\rm from}$  Victoria Location 6603.

(Notice of intention to resume gazetted 9th August, 1968.)

(Public Pian 191/80 A4.)

IT is hereby declared that, pursuant to the resolution of the Shire of Northampton, passed at a meeting of the Council held on or about 17th January, 1968, the undermentioned lands have been set apart, taken, or resumed under section 17 of the Public Works Act, 1902, for the purpose of a new road, that is to say:—

### Northampton.

1015/61 (R.2229).

Road No. 13975. A strip of land two chains wide, widening in parts, commencing on a line in prolongation westward of the northern alignment of Grey Street, on a southern boundary of A Class Reserve 25307 and extending, as delineated and coloured dark and mid brown on Original Plan 9071, southwesterly along a southeastern boundary of said Reserve to and through Pastoral Lease 392/457, along part of the western boundary of Victoria Location 10792 and onward through Location 10791 to terminate on the western boundary of the latter location.

 $24\ \text{acres}\ 3\ \text{roods}\ 12\ \text{perches}$  being resumed from Pastoral Lease 392/457.

(Notice of intention to resume gazetted 14th June, 1968.)

(Public Plans 192/80 B1 and Kalbarri.)

IT is hereby declared that, pursuant to the resolution of the Shire of Pingelly, passed at a meeting of the Council held on or about 11th September, 1968, the undermentioned lands have been set apart, taken, or resumed under section 17 of the Public Works Act, 1902, for the purpose of a new road, that is to say:—

### Pingelly.

4261/00 (R.2672).

Road No. 1944 (widening of part). That portion of Avon Location 4697 as delineated and coloured dark brown on Lands and Surveys Diagram 73454.

Road No. 557 (extension and widening). A strip of land one chain wide, widening as delineated and coloured dark brown on Lands and Surveys Diagram 73454 leaving the northern terminus of the present road on the eastern boundary of Avon Location 4988 and extending, as surveyed, northwestward along part of the northeastern boundary of the said location and the northeastern boundary of Location 3339 and to and along part of the northeastern boundary of Location 4844 to the southeastern corner of Reserve 9086.

3 roods 4.4 perches, being resumed from Avon Location 4697.

(Notice of intention to resume gazetted 18th April, 1969.)

(Public Plan Youraling 40, Sheet 4.)

TT is hereby declared that, pursuant to the resolution of the Shire of Pingelly, passed at a meeting of the Council held on or about 23rd November, 1967, the undermentioned lands have been set apart, taken, or resumed under section 17 of the Public Works Act, 1902, for the purpose of a new road, that is to say:—

### Pingelly.

2832/95 (R.2647).

Road No. 749 (widening of part). That portion of Avon Location 1730 abutting the southern alignment of the present road as delineated and coloured dark brown on Orginial Plan 11167.

Road No. 1305 (widening of parts). Those portions of Avon Locations 5770, 5361, 27306 and 13093 all as delineated and coloured dark brown on Original Plan 11167.

 $2\ \mathrm{roods}\ 17.9\ \mathrm{perches},$  being resumed from Avon Location 1730.

1 rood 7.7 perches, being resumed from Avon Location 5361.

7.2 perches, being resumed from Avon Location 5770.

3 roods 19.1 perches, being resumed from Avon Location 13093.

1 acre 1 rood 35.5 perches, being resumed from Avon Location 27306.

(Notice of intention to reume gazetted 18th April, 1969.)

(Public Plans 378A/40 A1 and 379B/40 F1 and 2.)

IT is hereby declared that, pursuant to the resolution of the Shire of Rockingham, passed at a meeting of the Council held on or about 10th September, 1968, the undermentioned lands have been set apart, taken, or resumed under section 17 of the Public Works Act, 1902, for the purpose of a new road, that is to say:—

### Rockingham.

13046/03 (MR618), M.R.D. 709/68.

Road No. 13980 (Patterson Road). A strip of land three chains wide, its southeastern side commencing at the southwestern corner of Lot 417 of Cockburn Sound Location 244 (Land Titles Office Plan 3837) and extending, as surveyed and as delineated and coloured dark brown on Original Plan 11112, southwestward through Reserve 21018 a distance of 3561.2 links.

· Portion of Road No. 1771 (Office Road) is hereby superseded.

(Public Plan R9-4.)

IT is hereby declared that, pursuant to the resolution of the Shire of Roebourne passed at a meeting of the Council held on or about 23rd March, 1966, the undermentioned lands have been set apart, taken, or resumed under section 17 of the Public Works Act, 1902, for the purpose of a new road, that is to say:—

### Roebourne.

4126/67 (R.2276.)

Road No. 13979. A strip of land two chains wide, widening at its commencement, leaving the southwestern alignment of Carnarvon Terrace within vacant Crown land and extending, as surveyed, southeastward to and along the northeastern boundary of Reserve 15786 and onward through Crown land to a line in prolongation north-eastward of the northwestern boundary of Roebourne Lot 300 (Reserve 1718).

Road No. 13979. (a) Widening of part. Those portions of Roebourne Lots 179 to 183 inclusive as delineated and coloured dark and mid-brown on Lands and Surveys Diagram 71954.

(b) Deviation of part. A strip of land two chains wide, leaving the southwestern alignment of the present road opposite Roebourne Lots 183 and 184 and extending, as delineated and coloured mid-brown on Lands and Surveys Diagram 71954, southeastward through Crown land and eastward along the southern boundary of Lot 390 (Reserve 21807) to the most southern southeastern corner of the lastmentioned lot.

6 perches, being resumed from Roebourne Lot 179.

(Notice of intention to resume gazetted 14th June, 1968.)

(Public Plan Roebourne.)

IT is hereby declared that, pursuant to the resolution of the Shire of Shark Bay, passed at a meeting of the Council held on or about 4th October, 1966, the undermentioned lands have been set apart, taken, or resumed under section 17 of the Public Works Act, 1902, for the purpose of a new road, that is to say:—

## Shark Bay.

1484/69 (R.2755).

Road No. 13977. A strip of land one chain wide, widening at its terminus, commencing on the northeastern boundary of Edel Location 38 (Reserve 29364) and extending, as delineated and coloured light brown on Original Plan 10581, northeastward along part of the southeastern boundary of Location 37 (Reserve 29363) to its northern corner.

(Public Plan 57/300.)

IT is hereby declared that, pursuant to the resolt tion of the Shire of Toodyay, passed at a meetir of the Council held on or about 10th August, 196 the undermentioned lands have been set apartaken, or resumed under section 17 of the Publ Works Act, 1902, for the purpose of a new roa that is to say:—

### Toodyay.

13601/98V2 (R.2492).

Road No. 1156 (widening of parts). Those potions of Avon Locations 5615, 5283 and Reserving 5273 all as delineated and coloured dark brown c Lands and Surveys Diagrams 73176 and 73177. There are a of Reserve 5273 is hereby reduced by 3 room 39.3 perches. 3 roods 16.7 perches and 1 rood 28 perches being resumed from Avon Locations 56: and 5283 respectively.

(Notice of intention to resume gazetted 71 March, 1969.)

(Public Plan Toodyay 40, Sheet 2.)

IT is hereby declared that, pursuant to the resolution of the Shire of Toodyay, passed at a meetir of the Council held on or about 15th March, 196 the undermentioned lands have been set apartaken, or resumed under section 17 of the Publ Works Act, 1902, for the purpose of a new roa that is to say:—

## Toodyay.

1814/38V2 (R.2663).

Road No. 109 (widening of parts). Those potions of Avon Location U as delineated and coloure dark brown on Lands and Survey Diagram 73170

1 rood 4.6 perches, being resumed from Avc Location U.

(Notice of intention to resume gazetted 3rd Apr 1969.)

(Public Plan Northam 40 NWA2.)

IT is hereby declared that, pursuant to the resolution of the Shire of Trayning, passed at a meetir of the Council held on or about 5th May, 1967, the undermentioned lands have been set apart, take or resumed under section 17 of the Public World Act, 1902, for the purpose of a new road, that is say:—

### Trayning.

3703/12V2 (R.2454).

Road No. 4622 (widening of part). That portion of Avon Location 22371 as delineated and coloured dark brown on Lands and Surveys Diagram 7315

6 acres 2 roods 19 perches, being resumed fro Avon Location 22371.

(Notice of intention to resume gazetted 11 October, 1968.)

(Public Plan 34/80 D.1.)

IT is hereby declared that, pursuant to the resoltion of the Shire of Trayning, passed at a meetin of the Council held on or about 23rd April, 196 the undermentioned lands have been set apartaken, or resumed under section 17 of the Publ Works Act, 1902, for the purpose of a new roa that is to say:—

### Trayning.

2477/12 (R.2595).

Road No. 13972. A strip of land one chain wic leaving the surveyed road at the southweste corner of Avon Location 26866 and extending, surveyed, eastward along the southern boundari of the said location and Location 15644 and southern boundary of Location 15653 to the su veyed road at the southernmost southeaste corner of the lastmentioned location.

Road No. 13972 (deviation of parts). (i) A str of land one chain wide, leaving the present roon the northern boundary of Avon Location 156 and extending, as delineated and coloured da brown on Original Plan 11047, eastward along pa of the northern boundary of the said location as

along the northern boundary of Location 15128 to rejoin the present road at the northeastern corner of the latter location.

- (ii) A strip of land one chain wide, widening at its terminus, leaving the present road on a southern boundary of Avon Location 15643 and extending, as delineated and coloured dark brown on Original Plan 11047, northeasterly through the said location to the western alignment of Road No. 8599 on an eastern boundary of that location.
- 9 acres 3 roods 5 perches, being resumed from Avon Location 15128.
- ${\bf 6}$  acres 3 roods, being resumed from Avon Location 15641.
- 5 acres 0 roods 8 perches, being resumed from Avon Location 15643.

(Notice of intention to resume gazetted 3rd April, 1969.)

(Public Plan 34/80C1, 55/80 C4.)

IT is hereby declared that, pursuant to the resolution of the Shire of Trayning, passed at a meeting of the Council held on or about 10th November, 1966, the undermentioned lands have been set apart, taken, or resumed under section 17 of the Public Works Act, 1902, for the purpose of a new road, that is to say:—

### Trayning.

3304/18 (R.2528).

Road No. 13982. A strip of land one chain wide, widening at its terminus, leaving the surveyed road on the western boundary of Avon Location 28034 and extending, as delineated and coloured dark brown on Lands and Surveys Diagram 72601, southeastward through the said location to the surveyed road on its southern boundary.

Road No. 13983. A strip of land one chain wide, widening at its commencement, leaving the southern alignment of Road No. 5557 on the northern boundary of Avon Location 21299 and extending, as delineated and coloured dark brown on Original Plan 10750, southeastward through the said location to the western alignment of Road No. 10092 on the eastern boundary of that location.

Road No. 5557 (widening of parts). Those portions of Avon Locations 15516 and 15366 all as delineated and coloured dark brown on Original Plan 10750 and Lands and Surveys Diagram 72600.

- 2 roods 7.7 perches, being resumed from Avon Location 15366.
- 2 roods 6.5 perches, being resumed from Avon Location 15516.
- 2 acres 0 roods 5 perches, being resumed from Avon Location 21299.
- 4 acres 2 roods, being resumed from Avon Location 28034.

(Notice of intention to resume gazetted 7th March, 1969.)

(Public Plan 34/80 B.3.)

IT is hereby declared that, pursuant to the resolution of the Shire of Wandering, passed at a meeting of the Council held on or about 28th March, 1968, the undermentioned lands have been set apart, taken, or resumed under section 17 of the Public Works Act, 1902, for the purpose of a new road, that is to say:—

### Wandering.

1032/68 (R.2650).

Road No. 13989. A strip of land one chain wide, widening as delineated and coloured dark brown on Lands and Surveys Diagram 73206, commencing on the eastern boundary of Avon Location 17387 and extending, as surveyed, southward along part of the eastern boundary of the said location, along an eastern boundary of Location 28068 and the eastern boundaries of Locations 12201 and 18750 to and through Location 28070 and along the eastern boundary of Location 7180 to the northern alignment of Road No. 4386 at the southeastern corner of the lastmentioned location.

11.1 perches and 1 acre 2 roods 7.4 perches, being resumed from Avon Locations 12210 and 28069 respectively.

(Notice of intention to resume gazetted 18th April, 1969.)

(Public Plan 379B/40 E1.)

IT is hereby declared that, pursuant to the resolution of the Shire of Wandering, passed at a meeting of the Council held on or about 6th August, 1968, the undermentioned lands have been set apart, taken, or resumed under section 17 of the Public Works Act, 1902, for the purpose of a new road, that is to say:—

### Wandering.

620/96 (R.2656).

Road No. 214 (widening of parts). Those portions of Avon Locations 7439 and 21836 as delineated and coloured dark brown on Lands and Surveys Diagram 73448.

1 rood 30 perches and 23.8 perches, being resumed from Avon Locations 7439 and 21836 respectively.

(Notice of intention to resume gazetted 3rd April, 1969.)

(Public Plan 379C/40 D3.)

IT is hereby declared that, pursuant to the resolution of the Shire of West Arthur, passed at a meeting of the Council held on or about 24th February, 1967, the undermentioned lands have been set apart, taken, or resumed under section 17 of the Public Works Act, 1902, for the purpose of a new road, that is to say:—

### West Arthur.

671/67 (R.2533).

Road No. 13981. A strip of land one chain wide, widening as delineated and coloured dark brown on Lands and Surveys Diagram 72651, leaving the surveyed road on a north boundary of Wellington Location 4569 opposite the southeast corner of Location 2574 (Reserve 27701) and extending, as surveyed, southward through the said location, to and along the eastern boundaries of Locations 4949 and 1761 to the southeastern corner of the latter location, thence southwestward through Location 2734 and along the southeastern boundary of Location 2794 to its southwestern corner.

3 roods 33.7 perches and 23.3 perches, being resumed from Wellington Locations 1761 and 2734 respectively.

(Notice of intention to resume gazetted 7th March, 1969.)

(Public Plan 410C/40 E4.)

IT is hereby declared that, pursuant to the resolution of the Shire of West Arthur, passed at a meeting of the Council held on or about 1st February, 1967. the undermentioned lands have been set apart, taken, or resumed under section 17 of the Public Works Act, 1902, for the purpose of a new road, that is to say:—

### West Arthur.

544/67 (R.2601).

Road No. 9313 (deviation of part). A strip of land one chain wide, widening in parts, leaving the present road on a southern boundary of Wellington Location 4586 and extending as delineated and coloured dark brown on Lands and Surveys Diagram 72649, northwesterly through the said location and to and through Location 1802 to rejoin the present road on the northern boundary of the latter location.

1 acre 0 roods 19.3 perches and 1 acre 0 roods 31.3 perches, being resumed from Wellington Locations 4586 and 1802 respectively.

(Notice of intention to resume gazetted 21st February, 1969.)

(Public Plan 415B/40 E1.)

IT is hereby declared that, pursuant to the resolution of the Shire of Williams, passed at a meeting of the Council held on or about 4th June, 1968, the undermentioned lands have been set apart, taken, or resumed under section 17 of the Public Works Act, 1902, for the purpose of a new road, that is to say:—

### Williams.

1178/68 (R.2548).

Road No. 13988. A strip of land one chain wide, widening in part and as delineated and coloured dark brown on Lands and Surveys Diagram 73229, leaving the surveyed road at the northwestern corner of Wellington Location 1809 and extending, as surveyed, southward along the western boundaries of the said location and Location 1594 to the northeastern alignment of Road No. 2874 at the westernmost southwestern corner of the latter location

1 rood 11 perches, being resumed from Wellington Location 3982.

(Notice of intention to resume gazetted 18th April, 1969.)

(Public Plan 410B/40 D.2.)

IT is hereby declared that, pursuant to the resolution of the Shire of Woodanilling, passed at a meeting of the Council held on or about 21st August, 1968, the undermentioned lands have been set apart, taken, or resumed under section 17 of the Public Works Act, 1902, for the purpose of a new road, that is to say:—

### Woodanilling.

6247/06 (R.2658.)

Road No. 2588 (deviation of parts). Those portions of Kojonup Locations 1125 and 1126 as delineated and coloured dark brown on Lands and Surveys Diagram 73506.

16.6 perches and 1 rood 4.7 perches, being resumed from Kojonup Locations 1125 and 1126 respectively.

(Notice of intention to resume gazetted 3rd April, 1969.)

(Public Plan 408 D/40 A.4.)

IT is hereby declared that, pursuant to the resolution of the Shire of Wyndham-East Kimberley, passed at a meeting of the Council held on or about 1st March, 1968, the undermentioned lands have been set apart, taken, or resumed under section 17 of the Public Works Act, 1902, for the purpose of a new road, that is to say:—

## Wyndham-East-Kimberley.

3160/55 (R.2615.)

Road No. 13971 (Foreshore Road). A strip of land one chain wide, widening at its terminus, leaving the western alignment of Road No. 12388 (O'Donnell Street) on the southern boundary of Wyndham Lot 167 (part of Reserve 24384) and extending as delineated and coloured dark mid and light brown on Original Plan 11106 and Lands and Surveys Diagram 72498, westerly and northerly along part of the southern boundary and through the said lot and Lot 8, along the western boundaries of Lots 7, 6, 5, 4, 3, 2, 1, 274, 273, 415, 589, 653, 414, to and along Lots 447, 272, 271 and 192 to the southern alignment of Road No. 11469 (Gambier Street) at the northern corner of the lastmentioned lot.

The areas of Reserves 24384 and 24041 are hereby reduced by 12 perches and 2 roods 3.2 perches respectively.

0.8 perches being resumed from Wyndham Lot  $192. \,$ 

(Notice of intention to resume gazetted 7th March, 1969.)

(Public Plan Wyndham I.)

IT is hereby declared that, pursuant to the resoltion of the Shire of Wyalkatchem, passed at meeting of the Council held on or about 26th Jui 1967, the undermentioned lands have been apart, taken, or resumed under section 17 of t Public Works Act, 1902, for the purpose of a n road, that is to say:—

### Wyalkatchem.

3037/63 (R.2603).

Road No. 6884 (widening of parts). Those positions of Avon Locations 12403, 12828, 14941, 243 and 25186 all as delineated and coloured dabrown on Lands and Surveys Diagrams 726 72611 and 72612.

- 1 rood 12.8 perches, being resumed from Av Location 12403.
- 1 acre 1 rood 26 perches, being resumed fro Avon Location 12828.
- 1 acre 3 roods 19.1 perches, being resumed fro Avon Location 14941.
- 29.8 perches, being resumed from Avon Locati 24353.
- $2\ {\rm roods}\ 23.5\ {\rm perches},\ being\ {\rm resumed}\ {\rm from}\ {\rm Av}$  Location 25186.

(Notice of intention to resume gazetted 2) February, 1969.)

(Public Plans 33 C/40 D.3 and 4 and 26 B/D.4.)

And whereas His Excellency the Governor It declared that the said lands have been set apataken, or resumed for the purpose of the saroads, and that plans of the said lands might inspected at the Department of Lands and Surve Perth, it is hereby notified that the lands decribed above are roads within the meaning of t Local Government Act, 1960, subject to the provisions of the said Act.

Dated this 13th day of April, 1969.

By Order of His Excellency, STEWART BOVELL, Minister for Lands

## TRANSFER OF LAND ACT, 1893 (AS AMENDED).

Application A107572.

TAKE notice that the Shire of Mandurah of Madurah Terrace, Mandurah has made application be registered under the Transfer of Land Act, 18 as amended as the proprietor of an estate in 1 simple in possession in the following parcels land situate in the Mandurah District and being:

Portion of Cockburn Sound Location 16 cotaining 20 acres 3 roods 8 perch Bounded by lines commencing at the norternmost corner of Lot 1 of Cockbu Sound Location 16 on Diagram 25413 a extending northeasterly 8 chains 14.1 liralong part of the southeastern bounds of Lot 155 of Cockburn Sound Location on Plan 2086 and part of the southeaster boundary of a private road created on a appurtenant only to the subject of the seplan 2086 thence southeasterly 25 chains 41.4 links along the southwestern boundary of another part of Cockburn Sou Location 16 being the land comprised Memorial of Conveyance Book 2 Numi 402, thence southwesterly 8 chains 2 links along part of the northwestern boundary of Lot 78 and the northwestern boundary of Lot 80 of Cockburn Sou Location 16 on Diagram 37385 the nort western boundary of Tindale Street a part of the northwestern boundary of 1 56 of Cockburn Sound Location 16 Diagram 35579 thence northwesterly chains 40.9 links along the northwesterly chains 40.9 links along the northwesterly

boundary of Cockburn Sound Location 2032 (Reserve 27070) the northeastern boundaries of Lots 3 to 10 inclusive and Lot 51 of Cockburn Sound Location 16 on Plan 7756 the northeastern boundary of Gibla Street and part of the northeastern boundary of Lot 1 of Cockburn Sound Location 16 on the said Diagram 25413 to the starting point.

And further take notice that all persons other than the applicant claiming to have any estate right title or interest in the above parcel of land and desiring to object to the said application are hereby required to lodge in this office on or before the 7th day of July next a Caveat forbidding the said land being brought under the operation of the said Act.

Office of Titles, Perth, the 5th day of June, 1969.

H. C. BLACKMORE, Registrar of Titles.

(Robinson Cox & Co., Solicitors, Perth, Solicitors for the Applicant.)

### BUSH FIRES ACT, 1954.

Shire of Bridgetown.

Notice to Owners and Occupiers of Land.

PURSUANT to section 33 of the Bush Fires Act, all owners and occupiers of land within the Shire of Bridgetown are hereby required, on or before the 30th November, 1969, to establish fire breaks clear of all inflammable materials and thereafter maintain such fire breaks clear of all inflammable materials until the 13th day of March, 1970, in the following positions on land owned or occupied by them:—

### Rural Lands.

- (a) Not less than six feet in width inside and along those portions of the boundaries of all cleared or part cleared land which enjoy a common boundary with a formed public road.
- (b) Not less than ten feet in width immediately surrounding all buildings and haystacks, with a further break six feet in width within one chain of the perimeter of haystacks.
- (c) Not less than six feet in width around the perimeter of land on which a cereal crop is planted.
- (d) On all cleared land not less than six feet in width within one chain of and parallel to any boundary of a railway reserve.

### Townsites.

- (a) Lots used for grazing purposes or in agricultural pursuits:
  - (i) Not less than six feet in width inside and along those portions of the boundaries of all cleared or part cleared land which enjoy a common boundary with a formed public road.
  - (ii) Not less than ten feet in width immediately surrounding all buildings and hay-stacks, with a further break six feet in width within one chain of the perimeter of haystacks.
  - (iii) Not less than six feet in width around the perimeter of land on which a cereal crop is planted.
  - (iv) On all cleared land not less than six feet in width within one chain of and parellel to any boundary of a railway reserve.
- (b) All other lots: Effective firebreaks around the perimeter of all buildings and inside and along the whole of the boundary of the land cleared of all inflammable material to a width of at least three feet; or where the boundary is closer than three feet then for that lesser distance.
- (c) All townsite lots: To be cleared of all inflammable material and rubbish on or before the 30th day of November, 1969, and kept clear of such material until the 13th day of March, 1970.

Provided that if, for any reason, it is impracticable to clear firebreaks in the situation required by this notice, any suitable alternative to the foregoing inside or outside the property may be nominated or approved by either the Bush Fire Control Officer or Captain of the Bush Fire Brigade in the area concerned, and notified in writing by 1st October, 1969, by the occupier to the Shire Council after being countersigned by the Fire Control Officer

The owner or occupier of land who fails or neglects to comply with the above requirements is guilty of an offence under subsection 3 of section 33 of the Act and is liable to a penalty of not less than ten dollars nor more than two hundred dollars, in addition to which the council may have the work carried out and may recover the cost of such work from the owner and/or occupier.

Dated this 16th day of May, 1969.

By Order of the Council,

ERIC MOLYNEUX, Shire Clerk.

### STATE HOUSING ACT, 1946.

Forfeiture of Lease.

THE undermentioned Crown Lease under the provisions of Part V of the State Housing Act, 1946, and amendments has been forfeited for breach of a covenant contained in the said Lease.

Lease; Lessee; Land.

Crown Lease 667/1962; George Attard, fitter, and Mary Attard, his wife, both of corner of McKenzie Way and Priestly Street, Embleton; Swan Location 7325.

R. B. MacKENZIE, General Manager, The State Housing Commission.

TOWN PLANNING AND DEVELOPMENT ACT, 1928 (AS AMENDED).

Notice that a Planning Scheme has been Prepared and is Available for Inspection.

City of Perth Town Planning Scheme No. 7—St. Martins Development.

T.P.B. 853/2/10/12.

NOTICE is hereby given that the Perth City Council in pursuance of its powers under the Town Planning and Development Act, 1928 (as amended), has prepared a Planning Scheme with reference to the northwest corner of Barrack Street and St. George's Terrace, for the purpose of—

- (a) enabling the land within the Scheme Area to be comprehensively redeveloped;
- (b) controlling the development of the land within the Scheme Area; and
- (c) other matters authorised by the enabling Act.

All plans and documents setting out and explaining the Planning Scheme have been deposited at Council House, 27-29 St. George's Terrace, Perth, and will be open for inspection without charge during the hours of 8.30 a.m. and 5 p.m., on all days of the week except Saturdays, Sundays and Public Holidays, until and including the 4th July, 1969

The maps and other documents have also been deposited at the office of the Town Planning Department, Perth, and will similarly be open for inspection for the same period between the hours of 10 a.m. and 4 p.m.

Any person desirous of objecting to the Planning Scheme should set forth in writing his/her objections and lodge them with Town Clerk, Perth City Council, Box C120 G.P.O., Perth 6001, on or before the 4th July, 1969.

G. O. EDWARDS. Town Clerk.

## TOWN PLANNING AND DEVELOPMENT ACT, 1928 (AS AMENDED).

Notice that a Town Planning Scheme Amendment has been Prepared and is Available for Inspection.

> City of Melville Town Planning Scheme Amendments (2).

T.P.B. 853/2/17/2 Pt. 5, 853/2/17/2 Pt. 6. NOTICE is hereby given that the Melville City Council in pursuance of its powers under the Town Planning and Development Act, 1928 (as amended) has prepared a Town Planning Scheme amendment for the purpose of: rezoning of the following lots from Residential to "Special Business—Doctors Surgery and Parking" to accommodate consortiums of doctors with areas for off street parking—

- (i) lot 1 corner Canning Highway and Rome Road;
- (ii) lots 110 and 111 corner Canning Highway and Riseley Street.

All plans and documents setting out and explaining the amendment have been deposited at Civic Centre, City of Melville, Almondbury Road, Ardross, and will be open for inspection without charge during the hours of 9 a.m. and 4 p.m., on all days of the week except Saturdays, Sundays and Public Holidays until and including the 13th September, 1969.

The plans and documents have also been deposited at the office of the Town Planning Department, Perth, and will similarly be open for inspection for the same period between the hours of 10 a.m. and 4 p.m.

Any person desirous of objecting to the amendment should set forth in writing his/her objections and lodge them with Town Clerk, City of Melville, P.O. Box 130, Applecross 6153, on or before the 13th September, 1969.

J. E. ELLIS, Town Clerk.

# TOWN PLANNING AND DEVELOPMENT ACT, 1928 (AS AMENDED).

Shire of Carnarvon.

T.P.B. 26/10/2/1.

IN accordance with the provisions of subsection (2) of section 7B of the Town Planning and Develop-ment Act, 1928 (as amended), and by direction of the Minister for Town Planning a summary as set out hereunder of the Carnaryon Shire Council Interim Development Order No. 2 made pursuant to the provisions of section 7B of that Act is hereby published for general information.

The Hon. Minister for Town Planning has made opies of this order available for inspection by any person free of charge at the offices of the Town Planning Board, Oakleigh Building, 22 St. George's Terrace, Perth, and at the offices of the Carnaryon Shire Council, Carnaryon during normal office

### SUMMARY.

- 1. The Shire of Carnarvon Interim Development Order No. 2 contains provisions inter alia—
  - (a) That the order applies to that part of the Shire of Carnarvon specified in the order.
  - (b) That, subject as therein stated, the Carnarvon Shire Council is the authority responsible for its administration.
  - (c) That the carrying out of certain develop-ment on land within the scope of the order without approval as stated therein is prohibited.
  - (d) Relating to the application for, and grant of approval for, development other than development permitted by the order.
  - (e) Relating to development by a public authority.
  - (f) Relating to certain development permitted by this order.

- (g) Relating to the continuance of the la ful use of land and buildings.
- (h) Relating to appeals against refusal approval for development or against co ditions subject to which approval to car out development is granted.
- 2. Copies of the order are available for i spection by any person free of charge, at the offic of the Carnarvon Shire Council and at the off of the Town Planning Board, 22 St. George's Te race, Perth, during the ordinary hours of bu
- The order has effect from and after t publication of this summary in the Governme Gazette.

G. WHITELEY, Shire Clerk

12th May, 1969.

### TOWN PLANNING AND DEVELOPMENT AC 1928 (AS AMENDED).

Shire of Port Hedland.

T.P.B. 26/8/4/1.

IN accordance with the provisions of subsecti (2) of section 7B of the Town Planning a Development Act, 1928 (as amended), and direction of the Minister for Town Planning summary as set out hereunder of the Port Heland Shire Council Interim Development Ord No. 6 made pursuant to the provisions of section 7B of that Act is hereby published for general information. formation.

The Hon. Minister for Town Planning has ma copies of this order available for inspection by a person free of charge at the offices of the Planning Board, Oakleigh Building, 22 St. Georg Terrace, Perth, and at the offices of the Port He land Shire Council, 13 Wedge Street, Port He land, during normal office hours.

## SUMMARY.

- 1. The Shire of Port Hedland Interim Develoment Order No. 6 contains provisions inter alic
  - (a) That the Order applies to that part the Shire of Port Hedland specified the order.
  - (b) That, subject as therein stated, the P-Hedland Shire Council is the author responsible for its administration.
  - That the carrying out of certain develo ment on land within the scope of the ord without approval as stated therein is p
  - (d) Relating to the application for, and grade of approval for, development other the development permitted by the order.
  - (e) Relating to development by a puk authority.
  - (f) Relating to certain development perm ted by this order.
  - (g) Relating to the continuance of the law use of land and buildings.
  - (h) Relating to appeals against refusal approval for development or against or ditions subject to which approval to ca out development is granted.
- 2. Copies of the order are available for insp tion by any person free of charge, at the off of the Port Hedland Shire Council and at the of of the Town Planning Board, 22 St. George's T race, Perth, during the ordinary hours of busine
- The order has effect from and after publication of this summary in the Governm Gazette.

L. S. ROGERS Shire Clerk

24th April, 1969.

### METROPOLITAN REGION SCHEME.

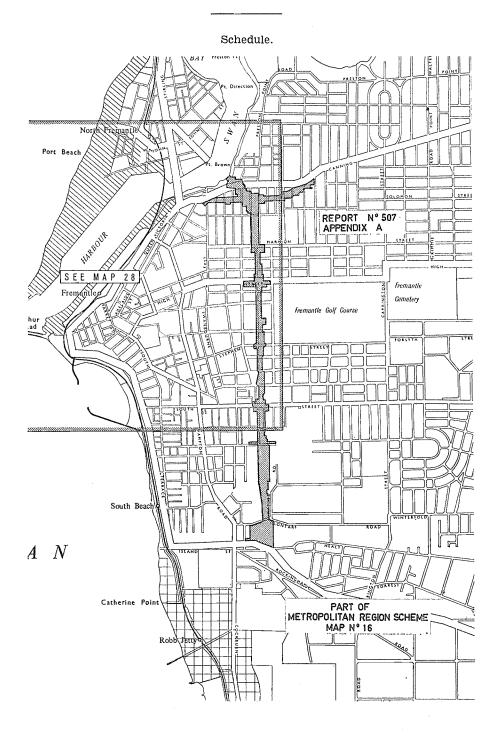
Notice

File No. 810/2/1 and 402/2/1/29.

NOTICE is hereby given that the Metropolitan Region Planning Authority on 4th June, 1969, resolved to rescind the notice published in Government Gazette No. 112 of the 10th December, 1965, requiring the Councils of the City of Fremantle, Town of East Fremantle and the Shire of Cockburn to forward under the provisions of Clause 32 of the Scheme applications for development within the designated area and to substitute the following notice.

Under the provisions of Clause 32 of the Metropolitan Region Scheme the Metropolitan Region Planning Authority resolved on 4th June, 1969, to require the Councils of the City of Fremantle, Town of East Fremantle and the Shire of Cockburn to forward for determination by the Authority applications for development within the area shown stippled on the plan in the schedule hereto.

K. G. HIDE, Secretary, The Metropolitan Region Planning Authority.



### THE METROPOLITAN REGION PLANNING AUTHORITY.

Improvement Plan No. 4-Kelmscott.

File No. 819/2/1/5.

IT is hereby notified for public information that on the 10th June, 1969, His Excellency the Governor in Executive Council approved Improvement Plan No. 4 for land in the Kelmscott area as shown on the schedule hereunder.

Copies of the Improvement Plan are available for public inspection during normal business hours at the office of the Shire of Armadale-Kelmscott, Jull Street, Armadale and at the—

Town Planning Department, Oakleigh Building, 22 St. George's Terrace, Perth.

K. G. HIDE, Secretary, The Metropolitan Region Planning Authority.

# Schedule. c.c. 138 92. 2. 670 CANNING KÉZMSCÓT y 17. 3, 33 Ro. No. 9726 118 123 84. 2, 25. 189 1100, 2. 0, Pt 188

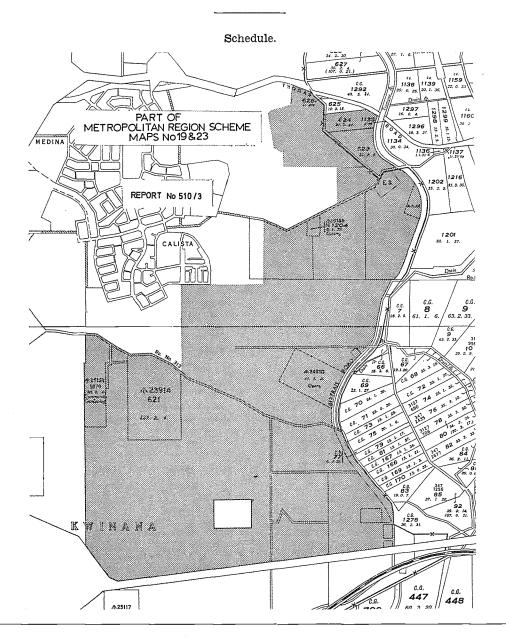
### METROPOLITAN REGION SCHEME.

Notice.

File No. 602/2/26/1.

NOTICE is hereby given in accordance with the provisions of clause 27 of the Metropolitan Region Scheme that the Metropolitan Region Planning Authority on 4th June, 1969, by resolution transferred from Urban Deferred Zone to Urban Zone the area shown stippled on the plan in the Schedule hereto.

K. G. HIDE, Secretary, The Metropolitan Region Planning Authority.



TOWN PLANNING AND DEVELOPMENT ACT, 1928 (AS AMENDED).

Notice that a Town Planning Scheme Amendment has been Prepared and is Available for Inspection.

Shire of Augusta-Margaret River Town Planning Scheme No. 1, Amendment No. 1.

T.P.B. 853/6/3/1, Vol. 2.

NOTICE is hereby given that the Augusta-Margaret River Shire Council in pursuance of its powers under the Town Planning and Development Act, 1928 (as amended) has prepared a Town Planning Scheme amendment for the purpose of rezoning lots W, X, Y, and Z Blackwood Avenue, Hurford Street and Irwin Street, North Augusta, from Rural to Residential.

All plans and documents setting out and explaining the amendment have been deposited at Council Offices, Shire of Augusta-Margaret River, Margaret River, and will be open for inspection without charge during the hours of 9 a.m. and 5 p.m. on all days of the week except Saturdays, Sundays and Public Holidays until and including the 13th September, 1969.

The plans and documents have also been deposited at the office of the Town Planning Department, Perth, and will similarly be open for inspection for the same period between the hours of 10 a.m. and 4 p.m.

Any persons desirous of objecting to the amendment should set forth in writing his/her objections and lodge them with Shire Clerk, Shire of Augusta-Margaret River, P.O. Box 61, Margaret River 6285, on or before the 13th September, 1969.

R. A. SCOTT, Shire Clerk.

## TOWN PLANNING AND DEVELOPMENT ACT, 1928 (AS AMENDED).

Notice that a Town Planning Scheme Amendment has been Prepared and is Available for Inspection.

Shire of Gosnells Town Planning Scheme No. 1, Amendment No. 5.

T.P.B. 853/2/25/1 Pt. F.

NOTICE is hereby given that the Gosnells Shire Council in pursuance of its powers under the Town Planning and Development Act, 1928 (as amended) has prepared a Town Planning Scheme amendment for the purpose of—

- (a) rezoning Lot 89 Stead Street, Maddington from Parks and Recreation to Residential; and
- (b) rezoning the area bounded by Holling Street, Banach Street and Leacon Place from Residential to Parks and Recreation.

All plans and documents setting out and explaining the amendment have been deposited at Council Offices, 1905 Albany Highway, Maddington, and will be open for inspection without charge during the hours of 9 a.m. and 4.30 p.m., on all days of the week except Saturdays, Sundays and Public Holidays until and including the 4th July, 1969.

The plans and documents have also been deposited at the office of the Town Planning Department, Perth, and will similarly be open for inspection for the same period between the hours of 10 a.m. and 4 p.m.

Any person desirous of objecting to the amendment should set forth in writing his/her objections and lodge them with Shire Clerk, Shire of Gosnells, P.O. Box 23, Gosnells, W.A. 6110 on or before the 4th July, 1969.

H. W. WALKER, Shire Clerk.

## TOWN PLANNING AND DEVELOPMENT ACT, 1928 (AS AMENDED).

Advertisement of Approved Town Planning Scheme Amendment

Shire of Kalamunda Town Planning Scheme Amendment.

## T.P.B. 853/2/24/3, Pt. 2

IT is hereby notified for public information, in accordance with section 7 of the Town Planning and Development Act, 1928, (as amended), that the Hon. Minister for Town Planning approved the Shire of Kalamunda Town Planning Scheme Amendment on the 6th June, 1969, for the purpose of rezoning Canning Loc. 477 Sunset Crescent and Yorna Road, from Public Open Space to Residential.

G. F. FARRELL, Past President.L. F. O'MEARA, Shire Clerk.

### PUBLIC WORKS DEPARTMENT.

Tenders, closing at Perth at 2.30 p.m. on the dates mentioned hereunder, are invited for the following works.

Tenders are to be addressed to "The Hon. Minister for Works, c/o Contract Office, Public Works Department, corner King's Park Road and Havelock Street, West Perth", and are to be endorsed "Tender".

The highest, lowest, or any tender will not necessarily be accepted.

Contract	Project	Closing	Conditions now
No.		Date	Available at
17163	Perth Medical Centre— Sir Charles Gairdner Hos- pital—Intercommunica- tion System	1969 June 19	P.W.D., West Perth

Contract No.	Project	Closing Date	Conditions now Available at
17164	Perth Medical Centre, Sir Charles Gairdner Hos- pital—Patlent Monitor- ing Equipment—Supply and Installation	1969 June 19	P.W.D., West Pertl
17177	Bruce Rock Hospital— New Fire Service	June 17	P.W.D., West Perth Bruce Rock Police Station Merredin P.W.D.
**17178	Bunbury New Technical School—Erection	June 24	P.W.D., West Perth P.W.D., Bunuary
17179	Albany Aboriginal Girls Hostel—Alterations and Additions	June 24	P.W.D., West Perth P.W.D., Albany
17180	Broome Court House—Air Conditioning—Installa- tion	July 1	P.W.D., West Perth P.W.D., Derby P.W.D., Port Hed- land
17181	Balga High School— Groundwater Reticula- tion	June 17	P.W.D., West Perth
17182	Carlisle Technical School Building "B" (Work- shop)—Additions	June 17	P.W.D., West Perth
17183	Balga High School—Bore and Pump Installation	June 17	P.W.D., West Perth
†17185	North Fremantle—State Engineering Works New Offices	June 17	P.W.D., West Perth
‡17186	Bunbury New Technical School — Aluminium Windows, Doors etc.— Supply and Installation	July 10	P.W.D., West Perth
17187	Fremantle Hospital—Pur- chase and Removal of Old Boilers and Minor Remodelling of Building	June 17	P.W.D., West Perth
‡17188	Fremantle Hospital — Childrens Block Alumin- ium Doors and Windows —Supply and Installa- tion	June 19	P.W.D., West Perth
17191	Nyabing Water Supply—50,000 gallon R.C. Circular Roofed Tank	July 8	P.W.D., West Perth
17192	North Fremantle State Engineering Works— New Office Block— Electrical Installation	July 1	P.W.D., West Perth
17193	Riverton—Lot 1259, Apsley Road—Purchase and Removal of Timber- framed Asbestos House and Outbuildings	June 24	P.W.D., West Perth
*17196	Perth Medical Centre School of Nursing Lec- ture Theatre—Alumini- um Windows and Door Frames—Supply and Installation	July 3	P.W.D., West Perth
17197	Perth—King's Park Service Buildings—Concrete Footings, Steelwork and Shaped Geometrical Roofing—Supply and Erection	July 1	P.W.D., West Perth
†17198	Kwinana High School— Extensive Additions and Alterations	July 8	P.W.D., West Perth
17199	Royal Perth Hospital— Extension to Southeast Wing (Boller House)— Supply and Installation of Two 150 KVA Diesel-	July 8	P.W.D., West Perth
17201	driven Generating Sets Moora Hospital—Repairs and Renovations	July 8	P.W.D., West Perth P.W.D., Geraldton Clerk of Courts, Moora

<sup>\*</sup> W.A. Government Teuder Board, 74 Murray Street, Perth, at 10.30 a.m

By order of the Acting Secretary for Works,

J. McCONNELL, Under Secretary for Works.

<sup>†</sup> Deposit on documents-\$50.

<sup>‡</sup> W.A. Government Tender Board, 74 Murrary Street, Perth 6000 § \$50 deposit on documents.

<sup>||</sup> At W.A. Government Tender Board, 74 Murray Street, Perth.

<sup>¶ \$20</sup> deposit on documents.

<sup>\*\* \$70</sup> deposit on documents

## PUBLIC WORKS DEPARTMENT Acceptance of Tenders

Contract No.	Particulars	Contractor	Amount
		*	s
17160	Como Primary School-Repairs and Renovations	S. Parri	7,220
17131	Quinninup School—Septic Tank Installation	H. C. Jones & Co	3,360
17172	Wanneroo Police Station—Erection	Woodland Constructions Pty Ltd	24,930
17156	Derby—Agricultural Department—New District Office—Erection	A. & V. Design & Construc- tion Pty Ltd	114,007
17159	Geraldton Police Quarters, Lester Avenue—New Toilets and Laundries	J. S. Richardson	19,160
17137	Southern Cross Hospital—Nurses' Quarters—Repairs and Renova- tions	G. Marshall	5,596
17173	Embleton—John Forrest High School—Repairs and Renovations	Sunrise Homes	8,150
17077	Royal Perth Hospital—New Nurses' Quarters, Goderich Street— Electrical Sub-contract	F. T. S. O'Donnell Griffin (W.A.) Pty Ltd	86,294
17142	Wyndham Police Station and Lock-up-Erection	Kemp & Tilatti	187,840

### PUBLIC WORKS ACT, 1902-1967.

### Sale of Land.

L.R.O. 897/66.

NOTICE is hereby given that His Excellency the Governor has authorised under section 29 (7) of the Public Works Act, 1902-1967, the sale by Private Contract of the land hereinafter described, such land being no longer required for the purpose for which it is held.

### Schedule.

Portion of Cockburn Sound Location 570 as is more particularly delineated and coloured green on Plan P.W.D. W.A. 45231 Certificate of Title Volume 1292 Folio 400.

Dated this 13th day of June, 1969.

J. McCONNELL, Under Secretary for Works.

## PUBLIC WORKS ACT, 1902-1967.

### Sale of Land.

P.W.W.S. 478/58 "A".

NOTICE is hereby given that His Excellency the Governor has authorised under section 29 (7) of the Public Works Act, 1902-1967, the sale by Private Contract or Public Auction of the land hereinafter described, such land being no longer required for the purpose for which it is held.

### Land

Portion of Denmark Lot 362, being Lots 14 and 15 on Plan 4855 Certificate of Title Volume 990, Folio 66.

Dated this 13th day of June, 1969.

J. McCONNELL, Under Secretary for Works.

### PUBLIC WORKS ACT, 1902-1967. Sale of Land.

L.R.O. 2157/66.

NOTICE is hereby given that His Excellency the Governor has authorised under section 29 (7) of the Public Works Act, 1902-1967, the sale by Private Contract of the land hereinafter described, such land being no longer required for the purpose for which it is held.

### Land.

Portion of Derby Lot 488, being Lots 117 and 118 on Plan 8335 Certificate of Title Volume 1297, Folio 6.

Dated this 13th day of June, 1969.

J. McCONNELL, Under Secretary for Works,

## PUBLIC WORKS ACT, 1902-1967.

### Sale of Land.

L.R.O. 626/68.

NOTICE is hereby given that His Excellency the Governor has authorised under section 29 (7) of the Public Works Act, 1902-1967, the sale by Private Contract or Public Auction of the land hereinafter described, such land being no longer required for the purpose for which it is held.

### Land

Portion of Kellerberrin Lot 251 and being lot 13 on Diagram 16712 Certificate of Title Volume 1158 Folio 885.

Dated this 13th day of June, 1969.

J. McCONNELL, Under Secretary for Works.

### PUBLIC WORKS ACT 1902-1967.

Use of Land for Another Public Work.

P.W.W.S. 577/35.

NOTICE is hereby given that His Excellency the Governor has approved of the use by the Minister of the land described in the schedule hereunder which land was compulsorily taken or resumed under that Act for a public work, namely Goldfields Water Supply—Helena Reservoir Catchmen Area and which has been used for that public work for a period of ten years or more and is no longer required for that work, and is now required for another public work, namely State Forest No. 7

### Schedule.

Portions of Avon Location 4564 and being the whole of the land comprised in deposited diagrams 2964 and 3065 together with a right of carriage way over the road coloured brown on said Diagram 3964 Certificate of Title Volume 464, Folio 10.

Dated this 13th day of June, 1969.

J. McCONNELL, Under Secretary for Works.

## ALBANY PORT AUTHORITY ACT, 1926-1967.

P.W. 1180/66

IT is hereby notified for general information tha His Excellency the Governor in Executive Counci has been pleased to grant pursuant to the Alban; Port Authority Act, 1926-1967, leave of absenc from meetings of the Albany Port Authority Commissioners to Commissioner and Chairman John David Murray for the period June 1, 1969 to Jul; 25, 1969, and to appoint Commissioner Georg Formby as Acting Chairman during the absence o Mr. Murray.

J. McCONNELL, Under Secretary for Works.

L.R.O. 958/67

Local Government Act, 1960-1967; Public Works Act, 1902-1967

### LAND ACQUISITION

Shire of Chapman Valley-Public Recreation

NOTICE is hereby given, and it is hereby declared, that the several pieces or parcels of land described in the Schedule heretobeing all in the Victoria District—have, in pursuance of the written consent under section 282 of the Local Government Act, 1960-1967, and approval under section 17 of the Public Works Act, 1902-1967, of His Excellency the Governor, acting by and with the advice of the Executive Council, dated the 4th day of June, 1969, been compulsorily taken and set apart for the purposes of the following public work, namely:—Shire of Chapman Valley—Public Recreation.

And further notice is hereby given that the said pieces or parcels of land so taken and set apart are shown marked off on Plan P.W.D., W.A. 45204, which may be inspected at the Office of the Minister for Works, Perth.

And it is hereby directed that the said lands shall vest in the Shire of Chapman Valley for an estate in fee simple in possession for the public work herein expressed, freed and discharged from all trusts, mortgages, charges, obligations, estates, interests, rights-of-way, or other easements whatsoever.

### SCHEDULE

No. on Plan P.W.D., W.A. No. 45204	Owner or Reputed Owner	Description			 a
1	Robert Charles Scott and Wanda Shenton Scott	Portion of Victoria Location 2115, being Lot 21 on Diagram 36109 (Certificate of Title Volume 1282, Folio 678)	a. 1		p. 16
Certified correct	et this 23rd day of May, 1969.		****		
ROSS	HUTCHINSON, Minister for Works.	DOUGLAS KENDREW Governor in Executi		un	cil.
		Dated this 4th day of	June,	19	69.

M.R.D. 1324/67

Main Roads Act, 1930-1967; Public Works Act, 1902-1967

### NOTICE OF INTENTION TO TAKE OR RESUME LAND

THE Minister for Works hereby gives notice, in accordance with the provisions of section 17 (2) of the Public Works Act, 1902—1967, that it is intended to take or resume, under section 17 (1) of that Act, the pieces or parcels of land described in the Schedule hereto, and being all in the Melville District, for the purpose of the following public work, namely, widening of High Road, and that the said pieces or parcels of land are marked off on Plan M.R.D., W.A. 3580, which may be inspected at the Office of the Commissioner of Main Roads, 32 St George's Terrace, Perth.

### SCHEDULE

No.	Owner or Reputed Owner	Occupier or Reputed Occupier	Description	Area
1	Australian Lumber Co. Pty	Australian Lumber Co. Pty Ltd	Portion of Swan Location 74, being part of Lot 1 on Diagram 4228 (Certificate of Title Volume 1142, Folio 159)	a. r. p. 0 0 32 (approx.)
2	The University of Western Australia	The University of Western Australia	Portion of Cockburn Sound Location 549 on Plan 5630 (Certificate of Title Volume 1034, Folio 882)	7 3 24 (approx.)

Dated this 9th day of June, 1969.

F. PARRICK, Secretary, Main Roads.

M.R.D. 1053/67

Main Roads Act, 1930-1967; Public Works Act, 1902-1967

### NOTICE OF INTENTION TO TAKE OR RESUME LAND

THE Minister for Works hereby gives notice, in accordance with the provisions of section 17 (2) of the Public Works Act, 1902–1967, that it is intended to take or resume, under section 17 (1) of that Act, the pieces or parcels of land described in the Schedule hereto, and being all in the Manjimup District, for the purpose of the following public work, namely, widening the Manjimup-Mount Barker Road, and that the said pieces or parcels of land are marked off on Plan M.R.D., W.A. 1774, which may be inspected at the Office of the Commissioner of Main Roads, 32 St George's Terrace, Perth.

### SCHEDULE

No.	Owner or Reputed Owner	Occupier or Reputed Occupier	Description	Area
1	Kurt Horst Kalau Von Hofe (Junior)	K. H. K. Von Hofe (Junior)	Portion of Nelson Location 5505 (Certificate of Title Volume 1189, Folio 659)	a. r. p. 0 1 35 (approx.)

M.R.D. 515/66

## Main Roads Act, 1930-1967; Public Works Act, 1902-1967

#### NOTICE OF INTENTION TO TAKE OR RESUME LAND

THE Minister for Works hereby gives notice, in accordance with the provisions of section 17 (2) of the Public Works Act, 1902–1967, that it is intended to take or resume, under section 17 (1) of that Act, the pieces or parcels of land described in the Schedule hereto, and being all in the Cockburn Sound District, for the purpose of the following public work, namely, widening and deviation of Lakes Road, Cockburn Sound, and that the said pieces or parcels of land are marked off on Plan M.R.D., W.A. 3175, which may be inspected at the Office of the Commissioner of Main Roads, 32 St George's Terrace, Perth.

### SCHEDULE

No.	Owner or Reputed Owner	Occupier or Reputed Occupier	Description	Area
1	Dorothy Tunney	K. Wundenberg and E. Wundenberg (Purchasers under Contract of Sale vide Caveat 2360/1968)	Portion of Cockburn Sound Location 16 and being part Lots 247 and 248 on Plan 2087 (Certificate of Title Volume 1082, Folio 266)	a. r. p. 16 2 38.4 (approx.)
2	Harold Walter Scott (Snr), John Malcolm Scott and Lesley Rose Scott	R. S. and G. M. Scott (Purchasers under Contract of Sale vide Caveat 20888/66)	Portion of Cockburn Sound Location 16 and being part Lot A36 on Plan 738 (Certificate of Title Volume 1038, Folio 448)	0 3 31.5 (approx.)
3	Robert Johan Clausen and James Lawrence Clausen	Dandalup Grazing Co. Pty Ltd (Purchasers under Con- tract of Sale vide Caveat 680/1969)	Portion of Cockburn Sound Location 16 and being part Lot A35 on Plan 738 (Certificate of Title Volume 181, Folio 139A)	3 3 37.6 (approx.)
4	Adelaide Estate Limited	Vacant	Portion of Cockburn Sound Location 16 on Plan 2087 (Certificate of Title Volume 590, Folio 97)	0 0 24.8 (approx.)

Dated this 11th day of June, 1969.

F. PARRICK,

Secretary, Main Roads.

### METROPOLITAN WATER SUPPLY, SEWERAGE, AND DRAINAGE BOARD.

Metropolitan Sewerage.

Notice of Intention.

M.W.B. 667491/69.

NOTICE is hereby given, pursuant to section 20 of the Metropolitan Water Supply, Sewerage, and Drainage Act, 1909-1969, of the intention of the Board to undertake the construction and provision of the following works, namely:

Scarborough Sub Main and Ventnor Street Pump Station.

## Description of Proposed Works.

- (a) A brick and concrete pumping station and a reinforced concrete well together with a ten inch diameter rising main and all other apparatus connected therewith.
- (b) Twelve inch diameter Sub Main pipe sewer together with manholes and all other apparatus connected therewith.
- (c) Nine inch, six inch and four inch diameter reticulation pipe sewers together with manholes and all other apparatus connected therewith.

### The Localties in which the Proposed Works will be Constructed or Provided.

- (a) Portion of the Shire of Perth being the reserve bounded by Ventnor Street on its south side and Colin Road on its east side and the rising main as described hereunder and shown on plan M.W.B. 10204.
- (b) Portion of the Shire of Perth in Colin Road between Ventnor Street and Ewen Street.
- (c) Portion of the Shire of Perth between Stewart Street and Brighton Road; and Colin Road and Hastings Street and within the boun-daries as described hereunder and as shown as a dark border on plan M.W.B. 10204.

The Purpose for which the Proposed Works are to be Constructed or Provided.

For the disposal of waste water and to connect premises to the main sewer.

The Area and the Parts of which are Intended to be Served by the Proposed Works.

(a) Commencing at the pump station and proceeding southeasterly across the reserve to and across Ventnor Street to a point in Ventnor Street near its southern alignment and the western alignment of Colin Road; thence easterly along Ventnor Street near its southern alignment to a point in Corbett Street near its western alignment; thence southerly along Corbett Street near its west-ern alignment to and across Dunrossil Street to a point in Dunrossill Street near its southern alignment; thence easterly along Dunrossil Street near its southern alignment to and across Weaponess Road and terminating at an existing manhole in Weaponess Road near its eastern alignment.

- (b) A twelve inch diameter pipe sewer commencing at a proposed manhole near the western alignment of Colin Road approximately 50 feet north of the northern alignment of Ventnor Street and proceeding northerly along Colin Road near its western alignment to a point near the southern boundary of lot 98 Ewen Street.
- (c) Commencing at a point in the centre of Colin Road opposite the southern boundary of lot 91 Colin Road and proceeding westerly across Colin Road to and along the southern boundary of the said lot 91 to its southwestern corner; thence northerly along the western boundaries of the said lot 91 and lot 92 and the Metropolitan Water Board Compensating Basin in Colin Road to the southern boundary of lot 80 Dover Road; thence westerly along the southern boundary of the said lot 80 and its prolongation to the centre of Dover Road; thence northerly along the centre of Dover Road to a point opposite the southern boundary of lot 71 Dover Road; thence westerly across Dover Pood to and clong the centre of the court Road to and along the southern boundary of the said lot 71 to its southwestern corner; thence northerly along the western boundaries of the said lot 71 and lots 72 to 74 Dover Road inclusive and lot 75 Ewen Street to the southern boundary of lot 48 Evighton Road; thence westerly along the lot 48 Brighton Road; thence westerly along the southern boundaries of the said lot 48 and lot 47 southern boundaries of the said lot 48 and lot 47 Brighton Road to its southwestern corner; thence westerly across Drabble Road to the southeastern corner of lot 1 Brighton Road; thence westerly along the southern boundaries of the said lot 1 and lot 2 Brighton Road to its southwestern corner; thence southerly along the boundary of lot 67 Brighton Road to its southeastern corner; thence westerly along the southern boundaries of thence westerly along the southern boundaries of thence westerly along the southern boundaries of the said lot 67 and lot 23 and lots 64 to 61 Brighton Road inclusive and its prolongation across Stanley Street to and along the southern boundaries of lot 5 Stanley Street and lots 58 to 56 inclusive and

lot 205 and lot 53 Brighton Road and lot 15 Hastings Street and its prolongation to the centre of Hastings Street; thence northerly along the centre of Hastings Street to the centre of Brighton Road; thence easterly along the centre of Brighton Road to the centre of Ewen Street; thence southeasterly and easterly along the centre of Ewen Street to the centre of Colin Road; thence southerly along the centre of Colin Road; thence southerly along the centre of Colin Road to the point of commencement and as shown as a dark border on plan M.W.B. 10204.

The Times when and Place at which Plans, Sections and Specifications may be Inspected.

At the Office of the Board, corner of Kings Park Road and Havelock Street, West Perth, for one month on and after the 13th day of June, 1969, between the hours of 9 a.m. and 3.30 p.m.

A. STANNARD, Acting General Manager.

#### NOTE.

Sections 22 and 23 of the Metropolitan Water Supply, Sewerage, and Drainage Act, 1909-1968, provide that:—

- (a) Any local authority or person interested may lodge a written objection with the Board against the construction or provision of the proposed works, within one month after the date of publication of the above notice.
- (b) If, after that month has expired, the objections lodged are not sufficient to require approval to be withheld and provided other requirements of the Act have been complied with, the Governor may make an Order, to be notified in the Government Gazette, empowering the Board to undertake the construction of proposed works.

## METROPOLITAN WATER SUPPLY, SEWERAGE, AND DRAINAGE BOARD.

Metropolitan Sewerage.

Notice of Intention.

M.W.B. 689206/68.

NOTICE is hereby given pursuant to section 20 of the Metropolitan Water Supply, Sewerage, and Drainage Act, 1909-1969, of the intention of the Board to undertake the construction and provision of the following works namely:—

# Reticulation Area 18 Victoria Park. Description of Proposed Works.

(a) A brick and concrete pumping station and a reinforced concrete well together with a eightinch diameter rising main and all other apparatus connected therewith.

(b) Nine-inch and six-inch diameter reticulation pipe sewers together with manholes and all other apparatus connected therewith.

The Locality in which the Proposed Works will be Constructed or Provided.

(a) and (b) Portion of the City of Perth and the Shire of Canning between Boundary Road and Armstrong Road and Chapman Road and Bungaree Road and along the route of the rising main as shown on Plan M.W.B. 10213.

The Purpose for which the Proposed Works are to be Constructed or Provided.

For the disposal of waste water and to connect premises to the main sewer.

The Area and the Parts of which are Intended to be Served by the Proposed Works.

(a) A brick and concrete pumping station and a reinforced concrete well situated in Lot 1005 Manning Road and a eight-inch diameter rising main commencing at said pumping station and proceeding easterly along Manning Road near its northern alignment to a point in Wyong Road near its northwestern alignment; thence northeasterly along Wyong Road near its northwestern alignment to a point in Baldock Street near its northeastern

alignment; thence northwesterly along Baldock Street near its northeastern and western alignments to a point near the northwestern alignment of Queen Street; thence northeasterly along Queen Street near its northwestern alignment, to a point in Pollock Street near its southwestern alignment; thence northwesterly along Pollock Street near its southwestern alignment to a manhole situated 3 feet south of the southern boundary of lot 648 Pollock Street.

(b) Commencing at a point in the centre of Bungaree Road opposite the southeastern boundary Bungaree Road opposite the southeastern boundary of lot 5 Bungaree Road and proceeding north-westerly and northerly along the centre of Bungaree Road across and to the centre of Manning Road; thence easterly along the centre of Manning Road to a point opposite the western boundary of lot 70 Manning Road; thence northerly across Manning Road to and along the western boundary of the said lot 70 and its prolongation across lot of the said lot 70 and its prolongation across lot 8 Deverell Way to the southern alignment of Deverell 8 Deverell Way to the southern alignment of Deverell Way; thence generally north along the centre of Deverell Way to the centre of Stonehouse Crescent; thence easterly along the centre of Stonehouse Crescent to a point opposite the southwestern boundary of lot 19 Bunning Street; thence northwesterly across Stonehouse Crescent to and along the southwestern boundary of the said lot 19 and its prolongation to the centre of Argyle Street; thence northeasterly along the centre of Argyle Street to a point opposite the southwestern boundary of lot 112 Bunning Street; thence northwesterly across Argyle Street to and along the southwestern boundaries of the said lot along the southwestern boundaries of the said lot 112 and lot 111 and lot 110 Bunning Street and its prolongation to the centre of Argonaut Street; thence northeasterly along the centre of Argonaut Street to a point opposite the southwestern boundary of lot 548 Argonaut Street; thence northwesterly across Argonaut Street to and along the southwestern boundary of the said lot 548 and lot 533 Walpole Street, and its prolongation to the centre of Walpole Street; thence northeasterly along the centre of Walpole Street to a point opposite the southwestern boundary of lot 253 Walpole Street; thence northwesterly across Walpole Street to and along the southwestern boundary of the said lot 253 to its western corner; thence northeasterly along the northwestern boundary of the said lot 253 and lot 252 and lot 251 Walpole Street to the southwestern boundary of lot 243 Page Street; thence northwesterly along the southwestern boundary of the said lot 243 and lot 24 its prolongation to the centre of Page Street; thence northeasterly along the centre of Page Street to a point opposite the centre of Humphry Street; thence northerly to and across Holder Street to and along the centre of Humphry Street to a point in the centre of Reen Street; thence westerly along the centre of Reen Street to a point opposite the western boundary of lot 1005 Reen street; thence northerly across Reen Street to and along the western boundary of the said lot 1005 to its northwestern corner; thence westerly along the southern boundary of lot 990 Boundary Road to its southwestern corner; thence northerly along the western boundary of the said lot 990 and its prolongation to the centre of Boundary Road; thence easterly along the centre of Boundary Road to a point opposite the centre of Taree Street; thence southeasterly along the centre of Taree thence southeasterly along the centre of Taree Street to a point opposite the northwestern boundary of lot 19 Taree Street; thence northeasterly across Taree Street to and along the northwestern boundary of said lot 19 to its northern corner; thence southeasterly along the northeastern boundaries of the said lot 19 and lots 20 to 24 Taree Street inclusive to the eastern corner of the said lot 24; thence southwesterly along the southeastern Street inclusive to the eastern corner of the said lot 24; thence southwesterly along the southeastern boundary of the said lot 24 to the northeastern boundary of lot 87 Walpole Street; thence southeasterly along the northeastern boundary of the said lot 87 and its prolongation to the centre of Walpole Street; thence southwesterly along the centre of Walpole Street to the centre of Taree Street; thence southeasterly along the centre of Taree Street for a distance of approximately 800 feet: thence easterly along the centre of Unnamed feet; thence easterly along the centre of Unnamed Road and its prolongation to the centre of Pollock Street; thence southeasterly along the centre of Pollock Street to the centre of Ashburton Street;

thence northeasterly along the centre of Ashburton Street to a point opposite the northeastern boun-dary of lot 32 Ashburton Street; thence southeasterly across Ashburton Street to and along the northeastern boundaries of the said lot 32 and lot 35 Queen Street and its prolongation to the centre of Queen Street; thence northeasterly along the centre of Queen Street; thence northeasterly along the centre of Queen Street to a point opposite the northeastern boundary of lot 47 Queen Street; thence southeasterly across Queen Street to and along the northeastern boundaries of the said lot 47 and lot 52 Behan Street and its prolongation to the centre of Behan Street; thence northeasterly along the centre of Behan Street across and to the centre of Chapman Boad; thence southeasterly the centre of Chapman Road; thence southeasterly the centre of Chapman Road; thence southeasterly along the centre of Chapman Road to a point opposite the centre of Duke Street; thence southewesterly along the centre of Duke Street, and its prolongation across part lot 19 to a point in the centre of Manning Road, thence easterly along the centre of Manning Road for a distance of approximately 250 feet; thence southwesterly across Manning Road to and across lot 16 Manning Road and its prolongation to and along the centre of Armning Road to and across lot 16 Manning Road and its prolongation to and along the centre of Armstrong Road to a point opposite the southwestern boundary of Part lot 10 Armstrong Road; thence northwesterly across Armstrong Road to and along the southwestern boundary of the said Part lot 10 to the southeastern boundary of lot 2 Braibrise Road; thence southwesterly along the southeastern boundary of the said lot 2 and its prolongation to the centre of Braibrise Road; thence southeasterly along the centre of Braibrise Road to a point in the centre of Armstrong Road; thence southwesterly along the centre of Armstrong Road; thence southwesterly along the centre of Armstrong Road. southwesterly along the centre of Armstrong Road to a point opposite the centre of Cannaway Street; to a point opposite the centre of Cannaway Street; thence northwesterly across Armstrong Road to and along the centre of Cannaway Street to the centre of Hopkinson Way; thence southwesterly along the centre of Hopkinson Way to a point opposite the centre of Hares Street; thence southeasterly across Hopkinson Way to and along the centre of Hares Street to a point opposite the southeastern boundary of lot 69 Hopkinson Way; thence southwesterly across Hares Street to and along the southeastern boundary of the said lot. along the southeastern boundary of the said lot 69 to its southern corner; thence southeasterly, southwesterly and northwesterly along the northeastern, southeastern and southwestern boundaries eastern, southeastern and southwestern boundaries of lot 68 Hopkinson Way to the southeastern boundary of lot 67 Hopkinson Way; thence southwesterly, southeasterly, southwesterly and northwesterly along the southeastern, northeastern, southeastern and southwestern boundaries of the said lot 67 Hopkinson Way to the southeastern boundary of lot 5 Bungaree Road; thence southwesterly along the southeastern boundary of the westerly along the southeastern boundary of the said lot 5 and its prolongation to the point of commencement and as shown as a dark border on Plan M.W.B. 10213.

The Times when the Place at which Plans, Sections and Specifications may be Inspected.

At the Office of the Board corner of Kings Park Road and Havelock Street, West Perth, for one month on and after the 13th day of June, 1969, between the hours of 9 a.m. and 3.30 p.m.

A. STANNARD, Acting General Manager.

NOTE.
Sections 22 and 23 of the Metropolitan Water Supply, Sewerage, and Drainage Act, 1909-1969, provide that:—

- (a) Any local authority or person interested may lodge a written objection with the Board against the construction or provision of the proposed works, within one month after the date of publication of the above notice.
- If, after that month has expired, the objections lodged are not sufficient to require approval to be withheld and provided other requirements of the Act have been complied with, the Governor may make an Order, to be notified in the Gazette, empowering the Board to undertake the construction of the proposed works.

METROPOLITAN WATER SUPPLY, SEWERAGE, AND DRAINAGE BOARD, WESTERN AUS-TRALIA.

12 inch Asbestos-Cement Pressure Pipeline for Hamersley Sewage Pumping Station No. 1.

TENDERS are invited for the construction of an asbestos-cement pressure pipeline within the Shires of Perth and Wanneroo, Western Australia.

Tenders are to be addressed to the General Manager, Metropolitan Water Supply, Sewerage, and Drainage Board, Kings Park Road, West Perth, W.A. 6005, and will be received up to 2.30 p.m. on the 8th July, 1969. Tenders shall be marked "Tender for 12 inch Asbestos-Cement Pressure Pipeline for Hamersley Sewage Pumping Station No. 1" and are to be placed in the Tender Box in Room 409, Administrative Assistant Engineering—at the abovementioned address. A complete ing—at the abovementioned address. A complete book of tender documents must be submitted with each tender.

Drawings, conditions of contract, and specification may be obtained from the office of the Chief Engineer, on or after the 16th June, 1969, upon payment of a deposite of \$25 per copy. This deposit will be refunded to a tenderer who lodges a bona fide tender, providing he subsequently returns the contract drawings in good order and conditions, within three weeks of the date of closing of tenders. of tenders.

A. STANNARD, Acting General Manager.

### HARVEY WATER BOARD.

PURSUANT to the provisions of section 133 of the Water Boards Act, the Harvey Water Board hereby publishes a true statement of Receipts and Payments for the financial year ended 31st December, 1968.

Receipts.

10	ecerb	υD•		
Credit Balance 1/1/196	38			\$
Loan Account				2,977.14
General				857.88
Rates, Meter Rent an	d Exe	cess W	ater	19,863.27
				317.88
Meter Repairs				3.80
				\$24,019.97
Pa	aymer	nts.		. \$
Salaries				725.10
Office Expenses				391.25
Audit Fees				70.00
Interest on Overdraft				6.70
Maintenance				3,312.76
Engineering Salaries				681.84
Plant Hire				954.20
Mains Extensions—				
Loan				303.53
Revenue				1,558.35
Long Service, etc.				999.80
Rent—Office and Dep	ot			100.00
Interest on Loans				1,262.92
Principal on Loans				2,491.54
Stock Purchased				3,327.18
Water Purchased				3,271.69
Rates Refunded				226.18
Bank Balance 31/12/6	38			
Loan Account				2,673.61
General			• • • • •	1,663.32
				\$24,019.97

W. K. BARNES, Chairman. L. A. VICARY, Secretary.

### SHIRE OF DANDARAGAN.

Traffic Inspector.

IT is hereby notified for general information that the following appointment as Traffic Inspector has been made:-

Taylor, Ronald Francis.

R. F. TAYLOR Shire Clerk.

### TOWN OF KALGOORLIE.

### Litter Inspectors.

IT is hereby notified for general information that:-Joseph Alfred Broadbent, Vincent Edward Fawcett Neville James Gibbs, Alan Ernest Gallop, Leonard Keith Perry, Alexander Daniel Davies, and James Albert Moore, have been appointed Litter Inspectors to the Town of Kalgoorlie, under the provisions of the Local Government Act 1968, as from 13th May,

> P. D. MacLEAN, Acting Town Clerk.

### LOCAL GOVERNMENT ACT, 1960-1969.

The Municipality of the Shire of Bassendean. Amendment to Zoning By-laws.

IN pursuance of the powers conferred upon it by the abovementioned Act, and all other powers en-abling it, the Council of the abovementioned Municipality hereby records having resolved on the 28th day of May, 1969, to make and submit for confirmation by the Governor a by-law to amend the by-laws relating to Zoning as follows:-

Third Schedule—Business Areas.

Add after paragraph (1) the following new paragraphs-

- (2) Guildford Road—Lot 1 being portion of Swan Location Q1 on diagram 23604.
- (3) Parker Street-Lot 6 on diagram 35063.

The full text of the by-law may be inspected by members of the public free of charge at the office of the Council, Guildford Road, Bassendean.

C. McCREED,

Shire Clerk.

CEMETERIES ACT, 1897. New Harvey Cemetery. Appointment of Trustees.

Department of Local Government, Perth, 5th June, 1969.

L.G. 898/53.

HIS Excellency the Governor, acting pursuant to the provisions of the Cemeteries Act, 1897, has been pleased to appoint the Harvey Shire Council as trustees to control and manage the New Harvey Cemetery.

R. C. PAUST, Secretary for Local Government.

### LOCAL GOVERNMENT ACT, 1960-1969.

Shire of Kondinin.

Notice of Intention to Borrow. Proposed Loan (No. 75) of \$30,000.

PURSUANT to section 610 of the Local Government Act, 1960, the above Council hereby gives notice of its intention to borrow money, by the sale of debentures or a debenture, for the following purposes: \$30,000 for a period of 20 years at an interest rate not exceeding 6 per centum per annum, repayable half-yearly at the office of the Council. Purpose: Purchase of Lot 255, Young Avenue, Kondinin, and construction of a doctor's residence thereon thereon.

Plans, specifications and estimates as required by section 609 are open for inspection at the Council office during business hours for 35 days after the publication of this notice.

Dated this 4th day of June, 1969.

H. G. RAE, President. B. M. BAKER, Shire Clerk.

### LOCAL GOVERNMENT ACT, 1960-1969.

Shire of Cockburn.

Notice of Intention to Borrow.

Proposed Loan (No. 33) of \$20,000

PURSUANT to section 610 of the Local Government Act 1960-1969, the Cockburn Shire Counci hereby gives notice that it proposes to borrov money by the sale of Debentures on the following terms and for the following purposes: \$20,000 for a period of five years at an interest rate not exceeding 5.5 per cent. per annum repayable at the Superannuation Board, Perth, by ten equal hal yearly instalments of Principal and Interest Purpose: Install a feeder main from Bullfinch Road to the Phoenix Park Town Planning Scheme No. 4.

Plans and specifications and estimates of the cost thereof as required by section 609 are oper for inspection by ratepayers of the Municipality at the Office of the Council, Hamilton Hill, during office hours, for thirty-five (35) days after the publication of this Notice.

Note: Under the Phoenix Park Scheme Ordinance, the developers will contribute towards the full repayment of these Loan debentures, therefore there will be no charge against ratepayers on this Loan.

Dated this 10th Day of June, 1969.

J. H. COOPER, President. E. L. EDWARDES. Shire Clerk.

### LOCAL GOVERNMENT ACT. 1960-1969

Shire of Tammin

Notice of Intention to Borrow.

Proposed Loan (No. 31) of \$22,500.

PURSUANT to section 610 of the Local Government Act 1960, the Shire of Tammin hereby gives notice of its intention to borrow money, by the sale of a debenture or debentures, on the following terms and for the following purpose: \$22,500 for a period of 20 years at an interest rate not exceeding 6 per cent per annum, repayable by 40 equal half-yearly instalments of principal and interest at the office of the Council. Purpose: Construction of Doctors Consulting Rooms and Renovations to the Tammin Hall.

Plans, specifications and statements, as required by section 609 are available at the Office of the Council during business hours, for 35 days after publication of this notice.

> P. G. YORK, President. A. J. HARVEY. Shire Clerk.

### LOCAL GOVERNMENT ACT, 1960-1969.

Shire of Tammin.

Notice of Intention to Borrow. Proposed Loan (No. 32) of \$12,000.

PURSUANT to section 610 of the Local Government Act, 1960-1969, the Shire of Tammin hereby gives notice of its intention to borrow money, by the sale of a debenture or debentures, on the following terms and for the following purpose: \$12,000 for a period of 20 years at an interest rate not exceeding 6 per cent. per annum, repayable by 40 equal half-yearly instalments of principal and interest at the Office of the Council. Purpose: Construction of Salegards at Tampia struction of Sheep Saleyards at Tammin.

Plans, specifications and statements, as required by section 609, are available at the Office of the Council during business hours, for 35 days after publication of this notice.

P. G. YORK, President. A. J. HARVEY, Shire Clerk.

LOCAL GOVERNMENT ACT, 1960-1969.

Municipal Clerks' and Treasurers' Examination Committee.

Department of Local Government, Perth, 5th June, 1969.

L.G. 520/61.

HIS Excellency the Governor in Executive Council, acting under the provisions of section 159 of the Local Government Act, 1960-1969, and the Local Government (Qualification of Municipal Officers) Regulations, 1961 has been pleased to appoint Ronald Cuthbert Horner, A.P.T.C. (Comm.) A.A.S.A. (Sen.), A.C.I.S., A.F.A.I.M., A.I.S.M., M.A.C.E., Superintendent of Technical Education as a member, and John Levy, A.P.T.C., (Pub. Admin.) Dip. P.T.C. (Accty), A.A.S.A., A.F.P.A.A.—Senior Lecturer in Public Administration, Perth Technical College to be the deputy of R. C. Horner on the Municipal Clerks' and Treasurers' Examination Committee vice E. H. Jones.

R. C. PAUST, Secretary for Local Government.

LOCAL GOVERNMENT ACT, 1960-1969.

Shire of Armadale-Kelmscott.

T-nan

Department of Local Government, Perth, 5th June, 1969.

L.G. 270/64.

IT is hereby notified for public information that His Excellency the Governor has approved of building alterations and additions for the Armadale Bowling Club Inc., as a work and undertaking for which money may be borrowed under Part XXVI of the Local Government Act, 1960-1969, by the Armadale-Kelmscott Shire Council.

R.C. PAUST, Secretary for Local Government.

LOCAL GOVERNMENT ACT, 1960-1969.

Shire of Koorda.

Loan for Housing.

Department of Local Government, Perth, 5th June, 1969.

L.G. 495/66.

IT is hereby notified for public information that His Excellency the Governor has approved of the erection of a house on Lots 95 and 96 Greenham Street, Koorda—

- as a work and undertaking for which money may be borrowed under Part XXVI of the Local Government Act, 1960-1969; and
- (2) to be sold under contract of sale under section 514 of that Act,

by the Koorda Shire Council.

R. C. PAUST, Secretary for Local Government.

LOCAL GOVERNMENT ACT, 1960-1969.

Shire of Wyndham-East Kimberley.

Loans.

Department of Local Government, Perth, 5th June, 1969.

L.G. 273/64.

IT is hereby notified for public information that His Excellency the Governor has approved of the purchase of a 1000KVA transformer and sundry works associated with connecting electricity to the Wyndham Meatworks, as a work and undertaking for which money may be borrowed under Part XXVI of the Local Government Act, 1960-1969, by the Wyndham-East Kimberley Shire Council.

R. C. PAUST, Secretary for Local Government.

LOCAL GOVERNMENT ACT, 1960-1969.

Shire of Wyndham-East Kimberley. Loans.

Department of Local Government, Perth, 5th June, 1969.

L.G. 273/64 "A".

IT is hereby notified for public information that His Excellency the Governor has approved of the construction of a jet airstrip at Kununurra, as a work and undertaking for which money may be borrowed under Part XXVI of the Local Government Act, 1960-1969, by the Wyndham-East Kimberley Shire Council.

R. C. PAUST, Secretary for Local Government.

LOCAL GOVERNMENT ACT, 1960-1969.

Shire of Narembeen.

Lease of Land.

Department of Local Government, Perth, 5th June, 1969.

T.G. 911/63.

IT is hereby notified for public information that His Excellency the Governor has directed, under the provisions of section 267 (2) and (3) of the Local Government Act, 1960-1969, that the Narembeen Shire Council may lease Narembeen Lot 2, Currall Street to the Totalisator Agency Board, without calling public tenders.

R. C. PAUST, Secretary for Local Government.

LOCAL GOVERNMENT ACT, 1960-1969.

City of Perth.

Sale of Land.

Department of Local Government, Perth, 5th June, 1969.

L.G. 528/66 "C".

IT is hereby notified for public information that His Excellency the Governor has directed, under the provisions of section 266 of the Local Government Act, 1960-1969, that the Perth City Council may sell portion of Swan Location 673 and being Lot 323 on Plan 2099 and being the whole of the land contained in Certificate of Title Volume 1120, Folio 501, by private treaty.

R. C. PAUST, Secretary for Local Government.

LOCAL GOVERNMENT ACT, 1960-1969. Uniform General By-laws.

General Residential Zone-Class 6 (GR6).

L.G. 24/68.

IT is hereby notified for public information, that I, Leslie Arthur Logan, Minister for Local Government, pursuant to the powers conferred on me by section 214 of the Uniform General By-laws, vary the provisions of section 213 of the Uniform General Building By-laws—Residential Zone—Class 6 (GR6) in respect of the site requirements of a duplex building on the following land:—

Lot 10 of Fremantle Town Lot 948 known as number 206 High Street, Fremantle by reducing the minimum lot area of 7,623 square feet to 6,589 square feet.

Notices of this intention were published in *The West Australian* newspaper of 9th May, 1969, and the *Government Gazette* of 9th May, 1969, and no objections have been received.

The provisions of Uniform General Building By-law section 213 are therefore varied accordingly.

L. A. LOGAN, Minister for Local Government.

## LOCAL GOVERNMENT ACT. 1960-1969. City of Perth.

Closure of Private Street.

Department of Local Government, Perth, 9th June, 1969.

L.G. 275/68.

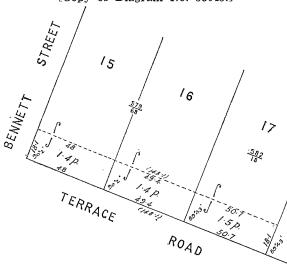
L.G. 275/68.

NOTICE is hereby given in pursuance of the provisions of section 297 "A" of the Local Government Act, 1960-1968, that His Excellency the Governor has approved of the closing of the private street in accordance with a resolution passed by the Perth City Council on the 17th March, 1969, "that the 'entrance' right-of-way between the southern boundary of lots 15, 16 and 17 on Plan 2662 and Terrace Road, being part of the land coloured brown and marked 'Entrance' on Plan 2662 and being the subject of Certificate of Title Volume 10 Folio 369A and shown coloured green on City of Perth Plan 3685 be closed and the land divided as shown on the compiled diagram". divided as shown on the compiled diagram".

R. C. PAUST, Secretary for Local Government.

#### Schedule.

[Copy of Diagram No. 38043.]



## LOCAL GOVERNMENT ACT, 1960-1968. Municipal Elections.

Department of Local Government, Perth, 4th June, 1969.

IT is hereby notified, for general information, in accordance with section 129 of the Local Government Act, 1960-1968, that the following gentlemen have been elected Members of the undermentioned Municipalities to fill the vacancies shown in the particulars hereunder:-

Date of Election; Member Elected: Surname; Christian Name; Ward; Occupation; How vacancy occurred: (a) Effluxion of time; (b) Resignation; (c) Death; Name of Previous Member; Remarks.

### Shire of Collie.

26/5/69; Tamblyn, Lloyd Francis; North Town; supervisor S.E.C.; —; new councillor.
26/5/69; Mumme, John Leslie; North Town; school teacher; —; Mumme, J. L.; —.

teacher; —; Mumme, J. L.; —.
26/5/69; Pike, Robert Gerald; North Town; master butcher; —; Pike, R. G.; —.
26/5/69; Smith, William Ross; North Town; miner; —; Smith, W. A.; —.
26/5/69; Kinsella, James Michael; South Town; loco. driver; —; Kinsella, J. M.; —.
26/5/69; Roche, Andrew Robert; South Town; farmer; —; Roche, A. R.; —.
26/5/69; Weir, William Herbert; South Town; carpenter; —; Weir, W. H.; —.
26/5/69; Piavanini, Livo Paul; East; miner; —; Piavanini, L. P.; —.
26/5/69; Hebb, Ronald James; East; farmer; —;

26/5/69; Hebb, Ronald James; East; farmer; —; Hebb, R. J.; ---.

26/5/69; Coverley, Mayne Denton; East; welder —; Coverley, M. D.; —.
26/5/69; Carter, Horace William; West; orchardist —; Carter, H. W.; —.
26/5/69; Paterson, Iain John B.; West; school teacher; —; Paterson, I. J. B.; —.
26/5/69; Addis, Arthur Lindsay; West; miner; —

-; new councillor.

### Town of Bunbury.

24/5/69; Nowland, Arthur Justin; North; insu ance consultant; (a); Davenport, R. G.; —. 24/5/69; O'Dwyer, Brendon Patrick; South; rad station manager; (a); O'Dwyer, B. P.; —. 24/5/69; Forrest, Kimberley William Alexand Hamersley; East; farmer; (a); Forrest, K. V

A. H.; —. 24/5/69; Payton, Gordon Ross; West; accountant (a); Barr, A. T.; —.

### Shire of Canning.

Shire of Camming.

24/5/69; Daebritz, Denis Paul; Central; newsagen
(a); Daebritz, D.; unopposed.

24/5/69; Maley, Arthur Thomas; West; factor
manager; (a); Maley, A. T.; unopposed.

24/5/69; Cole, Joseph William; South; retired der
tist; (a); Cole, J. W.; —.

24/5/69; Turner, Erica W. (Mrs.); South; hor
duties; additional member; —; —.

24/5/69; Clark, Kenneth Ernest; North; civil servant; additional member; —; —.

#### Town of Geraldton.

2/5/69; Cooper, Phillip Graham Central; carrie (a); Cooper, P. G.; —.
2/5/69; Cunningham, William Joseph; West; ritred; (a); Cunningham, W. J.; —.
2/5/69; Glass, Noel James; North; co-director; (a Glass, N. J.; —.

### Town of Geraldton.

24/5/69; Broadbank, Walter Edward; East; manger-secretary; (a); Broadbank, W. E.; —.

Shire of Wyndham-East Kimberley.

24/5/69; Gray, Arthur Donald; —; enginee farmer; (a); Clune, D. M.; —.
24/5/69; Bremner, Sinclair; —; dentist; (a Hutchinson, V. R.; —.

24/5/69; Simpson, Leslie Hird; —; foreman; (a Woodland, D. M.; —.

## Shire of Bruce Rock.

24/5/69; Perkins, Charles Henry; Totadgi

farmer; (a); Fletcher, S. A. J.; —. 24/5/69; Jones, Kenneth Thomas; Belka; farme (a); Jones, K. T.; unopposed. 24/5/69; Gmeiner, Kenneth Albert; Kwolyi

farmer; (a); Gmeiner, K. A.; unopposed. 24/5/69; Whittome, John Rollo Infield; Tow newsagent; (a); Whittome, J. R. I.; unoppose

### Shire of Esperance.

2/5/69; Delroy, Leopold John; West; farmer; add tional; vacancy; unopposed. 2/5/69; Kent, Arnold William; North; farmer; (a

Guest, K. J.; unopposed.

## Shire of Esperance.

24/5/69; Paterson, William Steel; Central; farme
(a); Paterson, W. S.; —.
24/5/69; Kent, Morton Norris; Esperance; retire

(a); Allen, N. J.; —. 24/5/69; Wordsworth, David John; East; farme

additional; vacancy; -

## Shire of Nyabing-Pingrup.

24/5/69; Shearman, Kevin Edward; Kwobru Farmer; (a); Shearman, K. E.; —. 24/5/69; Badger, Norman Frederick John; Ca

locup; Farmer; new award;

## Shire of Katanning.

Shire of Ratanning.

2/5/69; Berger, Joffre Nicholas; Central; Busing Manager; (a); Berger, J. N.; unopposed.

2/5/69; Pedler, Evan Albert; Central; Assista Consultant; (a); Broadhurst, E. H.; unopposed.

2/5/69; Leach, Allan Walter; East; Farmer; (a) Packard, W. J.; unopposed.

2/5/69; Shaylor, Albert Frederick; Moojebing; Famer: (a): Shaylor, A. F.; unopposed.

mer; (a); Shaylor, A. F.; unopposed.

24/5/69; Roberts, Gerald Alexander; Central; Business Proprietor; (b); Wanke, H. O.; —.

### Town of Northam.

2/5/69; Roediger, Claude Ewald; Leake Estate; Butcher; (a); Roediger, C. E.; unopposed. 2/5/69; Page, William John; West; Business Manager; (a); Page, W. J.; unopposed. 24/5/69; Cooper, Robert Alan; Central; Builder; (a); Barry B.; —. 24/5/69; Brabazon, Colin Edward; East; Clerk; (a); Smith G.;

Smith, G.;

### Shire of Shark Bay.

24/5/69; Lindsay, Gordon Fulton; Town; Mechanic; (a); Lindsay, G. F.; —.

### Shire of Gosnells.

2/5/69; Richardson, Lyal Gordon; Maddington; Consulting Accountant; (a); Richardson, L. G.;

unopposed. '69; Langford; William Henry; Canningvale; Poultry Farmer; (a); Langford, W. H.; un-2/5/69; opposed.

### Shire of Gosnells.

24/5/69; Lennon, Peter Geoffrey; Gosnells; Estate Agent: (a):

24/5/69; Bridson, William Bevis; Kenwick; Dental Surgeon; (a); —; —.

### Shire of Busselton.

24/5/69; Torrent, Joseph; East; Farmer; (a); Torrent, J.;

TOTTERIO, J.; —.
24/5/69; Stephenson. June; West Busselton;
Teacher; (a); Hayden, W.; —.
24/5/69; Gibbney, William John; East Busselton;
Teacher; (a); Lamancusa, C.; —.
24/5/69; Bunbury, Archibald Vernon Richardson;
Central; Farmer (a); Dawson, V. E.; —.
24/5/69; May, Jack Frederick; West; Store Manager; (a); Jolliffe, F. H.; —.

## Shire of Mundaring.

24/5/69; Buckland, Ernest; Mundaring; Store-

keeper; (a); Kennedy, D.; —.

24/5/69; Gilmour, Duncan Stewart; Chidlow; Businessman/Farmer; (a); Barbour, E. J.; —.

24/5/68: Robertson, Jessie Marian; Darlington; Script Writer; (a); Camerer, A. L. R.; —.

### Shire of Mt. Marshall.

2/5/69; Gobbart, John; Gabbin; Farmer; (a); Gobbart, J.; unopposed.
2/5/69; O'Neil, Laurie William; Wialki; Farmer; (a); Hammond, T. A. R.; unopposed.
24/5/69; Ayres, Alexander Frederick; Cleary; Farmer; (a); Chester, A. E. M.; —.

## Shire of Chapman Valley.

2/5/69; Williamson, Daniel Kevin; North; Farmer;

(a); Williamson, D. K.; unopposed.

2/5/69; Batten, Walter John; Yuna; Farmer; (a);
Batten, W. J.; unopposed.

24/5/69; Scott, Robert Charles; South-East;
Farmer; (a); Scott, R. C.; —.

## Town of Boulder.

Town of Boulder.

2/5/69; Brennan, Patrick Stanislaus; —; Business Proprietor; (a); Brennan, P. S.; unopposed.

2/5/69; Scott, Robert Barrye; —; Plumber; (a); Scott, R. B.; unopposed.

2/5/69; Haines, Norman Keith; —; Hotel Keeper; (a); Thomas, A. G.; unopposed.

2/5/69; Norris, Thomas Edward; —; Refrigeration Fitter; (a); Watts, V. E.; unopposed.

\*2/5/69; Altham, Richard G.; —; Miner; (b); Booth, K.; unopposed.

\*2/5/69; Watts, Vivian Edward; —; Draper; (b); Botica, E.; unopposed.

## Shire of Tammin.

2/5/69; Packham, John Murray; —; Farmer; (a); Packham, J. M.; —.
2/5/69; Rogers, Allan Edward; —; Farmer; (a); Rogers, A .E.; —.

### Shire of Roebourne.

24/5/69; Fernihough, James Alfred; Central; Busi-

ness Manager; (a); Fernihough, J. A.; —. 24/5/69; Stove, Douglas Rich; East; Pastoralist; (a); Stove, D. R.; —.

Town of East Fremantle.

West:

24/5/69; MacKenzie, James Paterson; West; Retired; (a); MacKenzie, J. P.; unopposed. 24/5/69; McKenzie, Norman Alexander; East; Waterside Worker; (a); McKenzie, N. A.; unopposed.

24/5/69; Jeanes, Neville Rowley; Central; Chemist; (a); Jeanes, N. R.; unopposed.
24/5/69; Dyson, Eric Charles; North; Tally Clerk; (a); Dyson, E. C.; —.

(a); Dyson, E. C.; —.
Shire of Swan-Guildford.
24/5/69; Dobson, William; Guildford; Retired; (a);
Dobson, W. M.; —.
24/5/69; O'Shannassy, Brian Derwent; South;
Accountant; (a); Burton, W. H.; —.
24/5/69; Rakich, Joseph Mark; East; Vigneron;
(a); Rakich, J. M.; unopposed.
24/5/69; Georgeff, Carl; West; Surgeon; (a);
Georgeff, C.; unopposed.

Georgeff, C.; unopposed. 24/5/69; Squires, Kenneth George; North; Business Manager; (a); Squires, K. G.; unopposed.

### Shire of Mandurah.

Shire of Mandurah.

2/5/69; Tuckey, Dudley Charles; Town; Farmer;
(a); Tuckey, D. C.; unopposed.

24/5/69; Warr, Terrance Gooch; Outer; Manager;
(b); Doney, W. S.; —.

24/5/69; Thompson, Harold William; Outer; Shop Assistant; (a); Perry, H. J.; —.

24/5/69; Dawe, Allan Stanley; Coastal; Master Builder; (a); Hill, G.; —.

Shire of Morawa.

2/5/69; Carslake, Robert Henry; North; Farmer;
(a); Carslake, R. H.; unopposed.

2/5/69; North, Joseph Alexander; Pintharuka;
Farmer; (a); North, J. A.; unopposed.

2/5/69; Harley, Leonard George; South; Farmer;
(a); Harley, L. G.; unopposed.

24/5/69; Moffet, Christopher Duncan; Central;
Farmer; (a); Broad, H. O.; —.

### Shire of Irwin.

24/5/69; Norrish, Christopher James; Town; Butcher; (a); Norrish, C. J.; —. 24/5/69; Bygrave, Leonard Robert; North; Grazier; (a); Bygrave, L. R.; —. 24/5/69; Gillam, Arthur John; South-East; Grazier; (a); Gillam, A. J.; —.

Shire of Gnowangerup.

Shire of Ghowangerup.

24/5/69; Gillespie, John Reginald; North; Farmer;
(a); House, D. K.; —.

24/5/69; Bungey, Cyril Noel; South; Farmer; (a);
Garnett, G. H.; —.

24/5/69; O'Neill, Andrew James; Ongerup; Farmer;
(a); O'Neill, A. J.; unopposed.

## Shire of Dandaragan.

2/5/69; Wedge, Colin Robert; Farmer; (a); Wedge, C. R.; unopposed.
2/5/69; Hughan, Terence John; Farmer; (a); Hughan, T. J.; unopposed.

## Shire of Narrogin.

\*23/5/69; Wiese, Robert Laurence; South-West; Farmer; (b); Wiese, E. W.; —.

Farmer; (b); Wiese, E. W.; —.
Shire of Rockingham.

24/5/69; Cooper, Edgar Lewis; Town; Bakery
Manager; (a); Cooper, E. L.; —.

24/5/69; Foster, George Frederick; Singleton;
Farmer; (a); Foster, G. F.; —.

24/5/69; Potts, Jack; Safety Bay; Agent; (a);
Healey, G. W.; —.

### Shire of Armadale-Kelmscott.

Shire of Armadale-Kelmscott.

24/5/69; Comyns, Charles Ewing; Armadale; Land Agent; (a); Hatch, C.; —.

24/5/69; Winstanley, Albert Donald; Roleystone; Public Servant; (a); Birtwistle, I. T.; —.

24/5/69; Kargotich, Peter; Byford; Farmer and Contractor; (a); Kargotich, P.; unopposed.

### City of South Perth.

2/5/69; Ferguson, Clifford Hope; Como; Company Representative; (a); Ferguson, C. H.; unopposed.

opposed.

2/5/69; Higgins, Donald Hubert; Manning; Accountant; (a); Higgins, D. H.; unopposed.

2/5/69; Warner, Francis Joseph; Kensington; Clerk; (a); Warner, F. J.; unopposed.

24/5/69; Cole, Derek; Mill Point; Industrial Chemist; (a); Guest, N. F.; —.

24/5/69; Nordahl, Dorothy May; Civic; Housewife; (b); Newman, W. C.; —.

### Shire of Cockburn.

24/5/69; Cooper, Joseph Henry; North; Retired;
(a); Cooper, J. H.; unopposed.
24/5/69; Hagan, Wallace Leslie; North; Waterside
Worker; (a); Hagan, W. L.; unopposed.
24/5/69; Anning, Charles William; East; Retired;
(a); Anning, C. W.; —.
24/5/69; Marchesi, Lloyd; Central; Chartered
Accountant; (a); Straughair, W. J.; —.

### Shire of Wanneroo.

24/5/69; Doyle, Percival Kenneth; South-West; Theatrical Supplier; (a); Doyle, P. K.; —. 24/5/69; Searson, Charles Joseph; North; Farmer; (a); Searson, C. J.; unopposed. 24/5/69; Gaynor, John Joseph; South; Company Director; (a); Gaynor, J. J.; unopposed. 24/5/69; Hayes, Michael John; Central; P.M.G. Tech.; (a); Hayes, M. J.; unopposed.

## Town of Kalgoorlie.

24/5/69; Mitchell, Lorna May; —; Teacher; (a); O'Loughlin, J. M.; —.
24/5/69; Grace, Cyril Joseph; —; Hotel Proprietor; (a); Grace, C. J.; —.
24/5/69; Fernie, Robert McGregor; —; Storekeeper;

(a); Fernie, R. M.; —. 24/5/69; Geere, Edward James; —; Refrigeration Engineer; (a); Murphy W. L.; —.

### Shire of Ravensthorpe.

24/5/69; Gordon; Leonard Michael; Ravensthorpe-

Elverdton; Farmer; (a); Clarke, B. J.; —. 24/5/69; Foulds, Richard Brian; South; Farmer; (a); Crocker, H. M.; —.

Shire of Upper Blackwood.

2/5/69; Henderson, Albert Edward; Scotts Brook;
Farmer; (a); Henderson, A. E.; unopposed.

2/5/69; Gibbs, Walter Clifton; Dinninup; Farmer;
(a); Gibbs, W. C.; unopposed.

2/5/69; Hands, John Lawrence; Boyup Brook;
Farmer; (a); Hands, J. L.; unopposed.

Shire of Wiluna.
24/5/69; Howard, Jack Wiluna; —; Pastoralist;
(a); Howard, J. W.; —.
24/5/69; MacGillivray, Douglas Archibald; —;
Newsagent; (a); Folvig, G. O.; —.

### Shire of Kulin.

2/5/69; Dare, Harry Reginald; Dudinin; Farmer;
(a); Dare, H. R.; unopposed.
24/5/69; Prater, Colyn Thomas Joel; Jitarning; Farmer; (a); Eyres, G. W.; —.

Shire of Perth.
24/5/69; Stone, Ronald Nathan; Inglewood; Retail
Jeweller; (a); Stone, R. N.; unopposed.
24/5/69; Reilly, Ernest James Richard; Inglewood;
Hotel Proprietor; (a); Johnson, M. K.; unopposed. opposed.

24/5/69; Starke, Manuel; Lawley; Medical Practitioner; (a); Starke, M.; unopposed.

titioner; (a); Starke, M.; unopposed.
24/5/69; Lynch, Martin; Lawley; Business Manager;
(a); Lynch, M.; unopposed.
24/5/69; Guelfi, Richard Sebastian; Osborne;
Grazier; (a); Guelfi, R. S.; unopposed.
24/5/69; Bell, George Lancaster; Osborne; Builder;
(a); Bell, G. L.; unopposed.
24/5/69; Robinson, Phillip Ernest; Maylands;
Manager; (a); Rigg, A. J.; Bowra, E. W.; —.
24/5/69; Claughton, Roy Frederick; Scarborough;
Member of Parliament; (a); Rice, J. G.; —.
24/5/69 Austin, Kenneth Desmond; Balga; Radio

Member of Parliament; (a); Rice, J. G.; —. 24/5/69; Austin, Kenneth Desmond; Balga; Radio Announcer; (a); —; —. 24/5/69; Hawkins, Neil Campbell; Hamersley; Company Director; (a); Hawkins, N. C.; —. 24/5/69; Appleyard, Thomas John; Scarborough; Electrical Contractor; (a); Appleyard, T. J.; —. 24/5/69; Pledge, Stephen Frank; Balga; Quantity Surveyor; (a); —; —.

Surveyor; (a); —; —. 24/5/69; Clarko, James George; Hamersley; Lecturer; (a); —; —.

## Shire of Kalgoorlie.

Shire of Kalgoorne.

24/5/69; Jones, Charles Barton Cecil; —; Pastoralist; (a); Jones, C. B. C.; —.

24/5/69; Nowland, Louis Cameron; —; Engineer; (a); Nowland, L. C.; —.

24/5/69; Winner, Edgar George; —; Electrical Fitter; (a); Winner, E. G.; —.

24/5/69; Mullins, Harlan Desmond; —; Business Proprietor; (a); Mullins, H. D.; —.

Proprietor; (a); Mullins, H. D.; —.

### Shire of Waroona.

24/5/69; Bremner, Bruce Alexander; South; Farmer; (a); Bremner, B. A.; —. 24/5/69; Russell, John Harry; Town; Retired; (a);

Russell, J. H.; —. 24/5/69; Armitage, James Frederick; North; Farmer; (a); Dawe, R. R. W.; —.

### Shire of Kalamunda.

24/5/69; Plotts, Thomas Paine, Jr.; Central; Business Manager; (a); Farrell, G. G.; —.
24/5/69; Masters, Gordon Edgar; North; Earthmoving Contractor; (a); Hobbs, J. A. T.; —.
24/5/69; Ursich, Laurence Thomas; West; Grocer; (a); Ashby, P. L.; —.

### Shire of West Kimberley.

24/5/69; Homan, Reginald James; —; Builder; (a);

Homan, R. J.; —.

24/5/69; Birch, Desmond Russell; —; Store Proprietor; (b); Rose, R. J.; —.

24/5/69; Rowell, Robert Mitford, J.P., O.B.E.; —; General Agent/Company Director; (a); Rowell R. M.;

### Shire of Nyabing-Pingrup.

Shire of Nyabing-Pingrup.

2/5/69; Ball, Donald William Cuthbert; Kuringup Farmer; (a); Ball, D. W. C.; unopposed.

2/5/69; Cheetham, George William; Nyabing; Farmer; (a); Cheetham, G. W.; unopposed.

2/5/69; Paterson, John Malcolm; South; Farmer (a); Paterson, J. M.; unopposed.

2/5/69; Altham, Evan Frank; North; Farmer; (a) Altham, E. F.; unopposed.

2/5/69; Badger, William Wrighton; Mindarabin; Farmer; New Ward; —; unopposed.

\* Denotes extraordinary election.

R. C. PAUST, Secretary for Local Government.

## LOCAL GOVERNMENT ACT, 1960-1969.

### Municipal Elections.

Department of Local Government, Perth, 11th June, 1969.

IT is hereby notified, for general information, is accordance with section 129 of the Local Government Act, 1960, that the following gentlemen have been elected Members of the undermentioned Municipalities to fill the vacancies shown in the particulars hereunder:

Date of Election; Member Elected: Surname, Christion Name; Ward; Occupation; How vacancy occurred: (a) Effluxion of time, (b) Resignation, (c) Death; Name of Previous Member Remarks.

### Town of Kalgoorlie.

\*24/5/69; Hammond, Herbert Alexander; Mayor storekeeper; (c); Alman, L. A.; —.

## City of Subiaco.

2/5/69; Parker, Evelyn Helena; Central; retired teacher; (a); Parker, E. H.; unopposed.
2/5/69; Rance, James Herbert; East; busines manager; (a); Rance, J. H.; unopposed.
2/5/69; Ramsay, Robert Bruce; North; busines director; (a); Chambers, C. R.; unopposed.
24/5/69; Flood, Frederick Walter; South; sign writer; (a); Flood, F. W.; —.

### Shire of Carnaryon.

24/5/69; Maslen, John Andrew; Central; pastoral

ist; (a); Maslen, J. A.; unopposed.
24/5/69; Skender, Jack; North Plantation; planter
(a); Marr, W. D.; —.
24/5/69; Cahill, Terrance Vernon; Babb. Island and East; hardware manager; (a); Baxter, F. G.

\*24/5/69; Baxter, Frank George; South Plantation real estate manager; (b); Lovell, G. J.; —.

## City of Melville.

24/5/69; Lithgo, George Leslie; Palmyra; builder (a); Lithgo, G. L.; —.
24/5/69; Stickland, Harry; Bicton; civil servant (a); Stickland, H.; unopposed.
24/5/69; Joseph, Louis Jeffery; Applecross; accountant; (a); Joseph, L. J.; unopposed.

24/5/69; Hartree, Wallace Dudley; Country; insurance officer; (b); Gribble, W. T.; —.
24/5/69; Harris, Alison (Mrs.); Mt. Pleasant; social worker; (a); Young, F. W.; —.
\*24/5/69; Edwards, Alan John; Bicton; manager; (b); Schurmann, C.; unopposed.
24/5/69; Carrol, Ronald Francis; Mayor; Company manager; (a); Carroll, R. F.; unopposed.

# Shire of Kojonup.

2/5/69; McKenney, Wilfred Arthur; Ongerup; Farmer; (a); Stretch, W. H. C.; unopposed. 2/5/69; Crouch, Donald Alfred; Namarillup; grazier; (a); Crouch, D. A.; unopposed. 24/5/69; Howard, Gordon William; Kojonup Town; life assurance; (b); Whyatt, G. J. C.; —.

## Shire of Port Hedland.

24/5/69; Nicholls, Patricia June; —; Company Secretary; (a); Richardson, E. A.; —.
24/5/69; Cottier, Robert Clifford; —; Manager, (a); McGregor, D. M.; —.
24/5/69; Holborow, Isaac Ronald Vivian; —; electronics engineer; (a); Stocker, G. E.; —.

#### Town of Albany.

24/5/69; Job, Herbert Norman; West; business proprietor; (a); Job, H. N.; —.
24/5/69; Seymour, William Henry; East; assurance consultant; (a); Schulze, K. G. A.; —.
24/5/69; Hudson, Betty; North-East; housewife; (a); Roberts, F. O.; —.
24/5/69; Dean, Leslie Sydney; North; building society representative; (a); Hall, G. W.; —.

## Shire of Denmark.

\*2/5/69; Parnell, Reginald Keith; Kentdale; farmer; (b); Thorne, H. S.; —.
24/5/69; Harper, Francis Llewellyn; Town; land agent; (a); Harvey, R. W.; —.
24/5/69; Plozza, Ernest James; Scotsdale; works foreman; (a); Plozza, E. J.; —.

## Shire of Marble Bar.

\*23/5/69; Merry, Hugo Geoffrey; —; pastoralist; (b); Stocks, L.; unopposed.

## Shire of Greenbushes.

26/5/69; Browne, Robert Maşlin; —; farmer; (a);

Brown, R. M.; —. 26/5/69; Faulkner, Robert Callan; —; mine manager; (a); Doye, A. P. P.; -.

## Shire of Yilgarn.

24/5/69; Grace, William James; Southern Cross; engineer and farmer; (a); Grace, W. J.; —. 24/5/69; Panizza, Bortola; South; farmer; (a);

Panizza, B.; —. 24/5/69; Roberts, Clarence Charles; North; farmer; (a); Roberts, C. C.; unopposed.

# Shire of Nungarin.

\*6/6/69; Williams, Franklyn Derek; Nungarin; farmer; (a); Durack, W. F.; unopposed.

## Shire of Balingup.

24/5/69; Mauger, John Charles; Upper Balingup; farmer; (a); Mauger, J. C.; unopposed.
24/5/69; Mader, Ross Edward; Upper Capel; farmer; (a); Mader, R. E.; unopposed.
24/5/69; Allen, William; Lower Balingup; carrier; (a); Allen, W.; unopposed.

## Shire of Northam.

2/5/69; Gaden, Albert Ernest; Wundowie; machine operator; (a); Gaden, A. E.; unopposed.
2/5/69; Bridgeman, Lawrence David; South; farmer; (a); Bridgeman, L. D.; unopposed.
2/5/69; O'Driscoll, James Vincent; East; farmer; (a); O'Driscoll, J. V.; unopposed.

## Shire of Dowerin.

24/5/69; Avery, Eric Leslie; Manmanning; farmer;
(a); Avery, E. L.; unopposed.
24/5/69; Lee, Sydney Thomas; Daren; farmer; (a);
Lee, S. T.; unopposed.
24/5/69; Anderson, Pamela Shore; Town; housewife; (b); Redding, H.; —.

# Shire of Narembeen.

24/5/69; Nichols, William John; Town; dealer; (a); Nichols, W. J.; unopposed.
24/5/69; Cheetham, Richard Keith; South; farmer; (a); Cheetham, R. K.; unopposed.

24/5/69; Sloss, Matthew Othel; Central; farmer;
(a); Sloss, M. O.; unopposed.
\*24/5/69; Ketteringham, Dennis Edwin; South;
farmer; (a); Coker, W. F.; —.
R. C. PAUST,
Secretary for Local Government

Secretary for Local Government.

\* Denotes Extraordinary Election.

## HEALTH ACT, 1911-1968. (Section 55-57.)

## Shire of Mandurah.

Mandurah Town Sewerage Scheme No. 1.

NOTICE is hereby given that an application and general plan and description of a proposal to install a Sewerage Scheme for the area comprising Mandurah Town Sewerage Scheme No. 1 as defined by a red line on the plan accompanying the report has been forwarded to the Commissioner of Public Health for approval.

Copies of the general plan and description of proposed Works can be inspected at the Office of the Department of Public Health, 57 Murray Street, Perth, and the office of the Mandurah Shire Council for a period of two months from publication of this notice during office hours.

K. W. DONOHOE Shire Clerk.

# BANANA INDUSTRY COMPENSATION TRUST FUND ACT, 1961-1969.

Department of Agriculture, South Perth, 4th June, 1969.

Agric. 530/62; Ex. Co. 1295.

HIS Excellency the Governor in Executive Council, acting under the provisions of sections 7, 9 and 10 of the Banana Industry Compensation Trust Fund Act, 1961-1969, has accepted the resignation of Harley Robert Powell, being the officer of the Department of Agriculture prominent of the Min Department of Agriculture nominated by the Minister for Agriculture as the member who shall be chairman of the committee, from the 3rd day of June, 1969, and has appointed John Philip Eckersley, being an officer of the Department of Agriculture, as the member of the committee who shall be absoluted for the belonge of the terms of the terms. be chairman for the balance of the term expiring on the 12th day of April, 1971.

T. C. DUNNE, Director of Agriculture.

## MARKETING OF BARLEY ACT, 1946-1955.

Department of Agriculture, South Perth, 19th May, 1969.

Agric. 175/66.

HIS Excellency the Governor in Executive Council acting pursuant to sections 6 and 11 of the Marketing of Barley Act, 1946-1955, has been pleased to re-appoint Henry Leake Kelsall as an elective member of the Western Australian Barley Marketing Boad for a further period of 2 years from 16th May, 1969.

T. C. DUNNE Director of Agriculture.

## MARKETING OF BARLEY ACT, 1946-1955.

Department of Agriculture, South Perth, 19th May, 1969.

Agric. 175/66.

PURSUANT to the powers conferred upon me under the provisions of section 12 (1) of the Marketing of Barley Act, 1946-1955, I hereby appoint Henry Samuel Whittington to be deputy of H. L. Kelsall elective member of the Western Australian Barley Marketing Board during the latter's illness or absence.

C. D. NALDER Minister for Agriculture.

## VERMIN ACT, 1918-1965.

Department of Agriculture, South Perth, 4th June, 1969.

Agric. 1217/63, Ex. Co. 1296.

HIS Excellency the Governor in Executive Council has been pleased to appoint the undermentioned persons as Inspectors and Vermin Control Officers, pursuant to section 9 of the Vermin Act, 1918-1965:-

Lawrance. Edward John, Watson, Frank Joseph and White, George William;

and has cancelled the appointment of the undermentioned persons as Inspectors and Vermin Control Officers, pursuant to section 9 of the Vermin Act. 1918-1965:-

Arthur, Kevin; Ashlin, Norman Dixon; Gordon, George; House, Edward Kenneth; Murphy, William Rodney; Millsteed, Allan Neil; McLeod, Robert Torquil Kelty; Sayle, John Lawrence; Sharpley, Duncan Booth; and Williamson, Harold James.

T. C. DUNNE, Director of Agriculture.

## NOXIOUS WEEDS ACT, 1950-1969. (Sections 22 and 22A.)

Notice Directing Destruction of the Noxious Weed Cape Tulip (Homeria breyniana (L.) Lewis and Homeria miniata Sweet).

To all Occupiers and Owners of Private Land Situated in the Shires Mentioned Below:

THE Agriculture Protection Board, pursuant to the provisions of sections 22 and 22A of the Noxious Weeds Act, 1950-1969, hereby directs that hoxious weeds Act, 1950-1969, hereby directs that the primary noxious weed Cape Tulip (Homeria breyniana (L.) Lewis and Homeria miniata Sweet) if present on private land occupied or owned by you situated in any of the districts of the local authorities specified in either of the schedules below shall be destroyed by you in the manner following:-

- (1) If the total area of your private land does not exceed 500 acres, all Cape Tulip on a minimum of 25 acres shall be destroyed.
- (2) If the total area of your private land exceeds 500 acres, but is less than 1,000 acres, all Cape Tulip on a minimum of 50 acres, shall be destroyed.
- (3) If the total area of your private land exceeds 1,000 acres, but is less than 2,000 acres, all Cape Tulip on a minimum of 75 acres shall be destroyed.
- (4) If the total area of your private land exceeds 2,000 acres, all Cape Tulip on a minimum of 100 acres shall be destroyed.
- (5) The Cape Tulip shall be destroyed by use of either or both of the methods following:-
  - (a) Effective ploughing to the depth of the corms.
  - (b) Spraying with 2, 4-D ester at the rate of 2 lb. acid equivalent per acre. Two pints of 80 per cent. 2, 4-D ester contains 2 lb. acid equivalent.

If your land is situated in any of the districts of the local authorities listed in Schedule A you are required to comply with the requirements of this notice between 14th July and the 15th August, 1969. If your land is situated in any of the districts of the local authorities listed in Schedule B, you are required to comply with the requirements of this notice between the 28th July and the 1st September, 1969.

Dated this 30th day of June, 1969.

G. R. W. MEADLY, Chief Weed Control Officer.

## Schedule A.

Shire of Cunderdin; Shire of Dalwallinu; Shire of Dowerin; Shire of Koorda; Shire of Quairading Shire of Tammin; Shire of Wongan-Ballidu; Shire of Wyalkatchem; Shire of Goomalling.

#### Schedule B.

Shire of Cranbrook; Shire of Gnowangerup; Shire of Plantagenet; Shire of Wagin; Shire of Albany; Shire of Kojonup; Shire of West Arthur; Shire of Katanning; Shire of Woodanilling.

# MINING ACT, 1904. (Regulation 180.)

Warden's Office, Kalgoorlie, 19th May, 1969.

TAKE notice that it is the intention of the Warder of the Goldfield or Mineral Field mentioned hereunder, on the date mentioned, to issue out of the Warden's Court an order authorising the cancellation of registration of the undermentioned Mining tion of registration of the undermentioned Mining Tenements in accordance with Regulation 180 of the Mining Act, 1904. An order may issue in the absence of the registered holder, but should he desire to object to such order he must, before the date mentioned, lodge at the Warden's Office ar objection containing the grounds of such objection and, on the date mentioned, the Warden will proceed to hear and determine the same, in accordance with the evidence then submitted.

J. B. ANTON, Warden.

To be heard at the Warden's Court, Kalgoorlie on Tuesday, the 5th day of August, 1969.

No.; Name of Registered Holder; Address; Reason for Cancellation.

## EAST COOLGARDIE GOLDFIELD.

East Coolgardie District.

# Mineral Claims.

19E—Shearn, Albert Sydney; 93 Collins Street Kalgoorlie; non-payment of rent and no Miners Right.

194E-Smith, Frederick Robert; 177 Macdonald Street, Kalgoorlie; non-payment of rent. 195E—Smith, Frederick Robert; 177 Macdonald

Street, Kalgoorlie; non-payment of rent. 196E-Smith, Frederick Robert; 177 Macdonald

Street, Kalgoorlie; non-payment of rent. 197E—Smith, Frederick Robert; 177 Macdonald

Street, Kalgoorlie; non-payment of rent. 198E—Smith, Frederick Robert; 177 Macdonald

Street, Kalgoorlie; non-payment of rent. 199E-Smith, Frederick Robert; 177 Macdonald Street, Kalgoorlie; non-payment of rent.

200E-Smith, Frederick Robert; 177 Macdonald Street, Kalgoorlie; non-payment of rent.

201E—Smith, Frederick Robert; 177 Macdonald Street, Kalgoorlie; non-payment of rent. 202E—Smith, Frederick Robert; 177 Macdonald 177 Macdonald

177 Macdonald

Street, Kalgoorlie; non-payment of rent. 203E—Smith, Frederick Robert; 177 Macdonald Street, Kalgoorlie; non-payment of rent.

-Smith, Frederick Robert; 177 Macdonald Street, Kalgoorlie; non-payment of rent.

205E—Smith, Frederick Robert; 177 Macdonald

Street, Kalgoorlie; non-payment of rent. 206E—Smith, Frederick Robert; 177 Macdonald

Street, Kalgoorlie; non-payment of rent. 207E—Smith, Frederick Robert; 177 Macdonald 177 Macdonald

Street, Kalgoorlie; non-payment of rent. 209E-Smith, Frederick Robert; 177 Macdonald

Street, Kalgoorlie; non-payment of rent. 210E—Smith, Frederick Robert; 177 Macdonald

Street, Kalgoorlie; non-payment of rent.

211E—Smith, Frederick Robert; 177 Macdonald Street, Kalgoorlie; non-payment of rent. 212E—Smith, Frederick Robert; 177 Macdonald

Street, Kalgoorlie; non-payment of rent. 213E—Smith, Frederick Robert; 177 Macdonald Street, Kalgoorlie; non-payment of rent.

214E-Smith, Frederick Robert; 177 Macdonald

Street, Kalgoorlie; non-payment of rent.

215E—Smith, Frederick Robert; 177 Macdonald
Street, Kalgoorlie; non-payment of rent.

216E—Nickel and Minerals Search No Liability,
177 Currie Street, Adelaide; non-payment

of rent.

Consolidated Gold Mining Areas No Liability; 177 Currie Street, Adelaide; non-

payment of rent. 217E—Nickel and Minerals Search No. Liability; 177 Currie Street, Adelaide; non-payment of rent.

Consolidated Gold Mining Areas No Liability; 177 Currie Street, Adelaide; non-payment of rent.

218E—Nickel and Minerals Search No Liability; 177 Currie Street, Adelaide; non-pay-

ment of rent.

Consolidated Gold Mining Areas No Liability; 177 Currie Street, Adelaide; nonpayment of rent.

219E—Nickel and Minerals Search No Liability; 177 Currie Street, Adelaide; non-payment of rent.

ment of renu.

Consolidated Gold Mining Areas No Liability, 177 Currie Street, Adelaide; non-payment of rent.

257E—Nickel and Minerals Search No Liability; 177 Currie Street, Adelaide; non-payment of rent. ment of rent.

Consolidated Gold Mining Areas No Liability; 177 Currie Street, Adelaide; nonpayment of rent.

258E—Nickel and Minerals Search No Liability; 177 Currie Street, Adelaide; non-payment of rent.

Consolidated Gold Mining Areas No Liability; 177 Currie Street, Adelaide; nonpayment of rent.

259E—Nickel and Minerals Search No Liability; 177 Currie Street, Adelaide; non-payment of rent.

Consolidated Gold Mining Areas No Liability; 177 Currie Street, Adelaide; nonpayment of rent.

260E—Nickel and Minerals Search No Liability; 177 Currie Street, Adelaide; non-payment of rent.

Consolidated Gold Mining Areas No Liability; 177 Currie Street, Adelaide; nonpayment of rent.

261E—Nickel and Minerals Search No Liability; 177 Currie Street, Adelaide; non-payment of rent.

Consolidated Gold Mining Areas No Liability; 177 Currie Street, Adelaide; nonpayment of rent.

262E—Nickel and Minerals Search No Liability; 177 Currie Street, Adelaide; non-payment of rent.

Consolidated Gold Mining Areas No Liabi-lity; 177 Currie Street, Adelaide; nonpayment of rent.

365E—Trinidad, John Edward; 56 Wittenoom Street, Kalgoorlie; non-payment of rent. Conroy, William; 58 Oberthur Street, Kalgoorlie; non-payment of rent.

goorlie; non-payment of rent.

366E—Trinidad, John Edward; 56 Wittenoom Street, Kalgoorlie; non-payment of rent.
Conroy, William; 58 Oberthur Street, Kalgoorlie; non-payment of rent.

367E—Trinidad, John Edward; 56 Wittenoom Street, Kalgoorlie; non-payment of rent.
Conroy, William; 58 Oberthur Street, Kalgoorlie; non-payment of rent.

368E—Trinidad, John Edward; 56 Wittenoom Street, Kalgoorlie; non-payment of rent.
Conroy, William; 58 Oberthur Street, Kalgoorlie; non-payment of rent.

369E—Trinidad, John Edward; 56 Wittenoom Street, Kalgoorlie; non-payment of rent.
Conroy, William; 58 Oberthur Street, Kalgoorlie; non-payment of rent.

goorlie; non-payment of rent. 373E—Thiess Bros. Pty. Limited; 113 Belmont Avenue, Belmont; non-payment of rent.
394E—Trinidad, John Edward; 56 Wittenoom
Street, Kalgoorlie; non-payment of rent.
Conroy, William; 58 Oberthur Street, Kal-

goorlie; non-payment of rent.

395E—Trinadad, John Edward; 56 Wittenoom
Street, Kalgoorlie; non-payment of rent.
Conroy, William; 58 Oberthur Street, Kalgoorlie; non-payment of rent.
396E—Trinidad, John Edward; 56 Wittenoom
Street, Kalgoorlie; non-payment of rent.
Conroy, William; 58 Oberthur Street, Kalgoorlie; non-payment of rent.
397E—Trinidad, John Edward; 56 Wittenoom
Street, Kalgoorlie; non-payment of rent.
Conroy, William; 58 Oberthur Street, Kalgoorlie; non-payment of rent.
398E—Trinidad, John Edward; 56 Wittenoom
Street, Kalgoorlie; non-payment of rent.
Conroy, William; 58 Oberthur Street, Kalgoorlie; non-payment of rent.

goorlie; non-payment of rent.
606E—Trinidad, John Edward; 56 Wittenoom
Street, Kalgoorlie; non-payment of rent.
Conroy, William; 58 Oberthur Street, Kal-

Conroy, William; 58 Oberthur Street, Kalgoorlie; non-payment of rent.

607E—Trinidad, John Edward; 56 Wittenoom Street, Kalgoorlie; non-payment of rent.

Conroy, William; 58 Oberthur Street, Kalgoorlie; non-payment of rent.

Conroy, William; 58 Oberthur Street, Kalgoorlie; non-payment of rent.

Conroy, William; 58 Oberthur Street, Kalgoorlie; non-payment of rent.

Conroy, William; 58 Oberthur Street, Kalgoorlie; non-payment of rent.

Conroy, William; 58 Oberthur Street, Kalgoorlie; non-payment of rent.

Conroy, William; 58 Oberthur Street, Kalgoorlie; non-payment of rent.

Conroy, William; 58 Oberthur Street, Kalgoorlie; non-payment of rent.

Conroy, William; 58 Oberthur Street, Kalgoorlie; non-payment of rent.

Conroy, William; 58 Oberthur Street, Kalgoorlie; non-payment of rent.

Conroy, William; 58 Oberthur Street, Kalgoorlie; non-payment of rent.

Conroy, William; 58 Oberthur Street, Kalgoorlie; non-payment of rent.

Conroy, William; 58 Oberthur Street, Kalgoorlie; non-payment of rent.

Conroy, William; 58 Oberthur Street, Kalgoorlie; non-payment of rent.

#### Tailings Areas.

75E-Linnett, Arthur Scott; 75 Brownhill Road, Kalgoorlie; non-payment of rent and no Miner's Right.

Hawkins, Arthur Norman; 75 Brownhill Road, Kalgoorlie; non-payment of rent. 76E—Linnett, Arthur Scott; 75 Brownhill Road, Kalgoorlie; non-payment of rent and no

Miner's Right. Hawkins, Arthur Norman; 75 Brownhill Road, Kalgoorlie; non-payment of rent.

# Garden Areas.

187E—Firle Dairy Pty. Ltd.; corner of Lane and Egan Streets, Kalgoorlie; non-payment

of rent. 188E—Firle Dairy Pty. Ltd.; corner of Lane and Egan Streets, Kalgoorlie; non-payment of rent.

# NORTH-EAST COOLGARDIE GOLDFIELD.

# Kanowna District.

## Mineral Claims.

61X—Homestake Iron Ore Company of Australia Ltd.; P.O. Box 1, Kalgoorlie; non-payment of rent.

payment of rent.

80X—Homestake Iron Ore Company of Australia
Ltd.; P.O. Box 1, Kalgoorlie; nonpayment of rent.

244X—Forrest, Brian Charles; 55 Johnston Street,
Boulder; non-payment of rent.

245X—Forrest, Brian Charles; 55 Johnston Street,
Boulder; non-payment of rent.

331X—Cooper, Campbell; 34 Turner Street, Kalgeorlie: non-payment of rent.

goorlie; non-payment of rent.

## Water Rights.

84X—Carter, Wesley Wallace; Mt. Vetters Station, Bardoc; non-payment of rent.

## Garden Areas.

52X—Naismith, Bernard Thomas Clyde; P.O. Box 206, Kalgoorlie; non-paymentof rent.

57X-Taylor, George; c/o. B. Naismith, P.O. Box 206, Kalgoorlie; non-payment of rent.

Taylor, Lindsay George; c/o. B. Naismith,
P.O. Box 206, Kalgoorlie; non-payment of rent.

## BROAD ARROW GOLDFIELD.

#### Mineral Claims.

23W-Roberts, Thomas William; 9 Boulder Road, Kalgoorlie; non-payment of rent and no Miners Right.

9 Boulder Road, Kal-Dean. Raymond;

goorlie; non-payment of rent. 28W—Halford, William Henry; Black Flag Station,

Blag Flag; non-payment of rent. -C.R.A. Exploration Pty. Limited; 185 St. 58W-George's Terrace, Perth; non-payment of rent.

-C.R.A. Exploration Pty. Limited; 185 St. George's Terrace, Perth; non-payment of 59Wrent.

-C.R.A. Exploration Pty. Limited; 185 St. George's Terrace, Perth; non-payment of 60Wrent.

61W-C.R.A. Exploration Pty. Limited; 185 St. George's Terrace, Perth; non-payment of

rent.

-C.R.A. Exploration Pty. Limited; 185 St.
George's Terrace, Perth; non-payment of 62Wrent.

-C.R.A. Exploration Pty. Limited; 185 St. 63W-George's Terrace, Perth; non-payment of rent.

124W—Smith, Frederick Robert; 177 Macdonald Street, Kalgoorlie; non-payment of rent 125W-Smith, Frederick Robert; 177 Macdonald

125W—Smith, Frederick Robert, 177 Macdonald Street, Kalgoorlie; non-payment of rent. 126W—Smith, Frederick Robert; 177 Macdonald Street, Kalgoorlie; non-payment of rent. -Smith, Frederick Robert; 177 Macdonald

Street, Kalgoorlie; non-payment of rent.

128W—Smith, Frederick Robert; 177 Macdonald
Street, Kalgoorlie; non-payment of rent.

129W—Smith, Frederick Robert; 177 Macdonald

129W—Smith, Frederick Robert; 177 Macdonald

Street, Kalgoorlie; non-payment of rent.

130W-Smith, Frederick Robert; 177 Macdonald Street, Kalgoorlie; non-payment of rent. -Smith, Frederick Robert; 177 Macdonald

Street, Kalgoorlie; non-payment of rent 132W—Smith, Frederick Robert; 177 Macdonald Street, Kalgoorlie; non-payment of rent.

133W-Smith, Frederick Robert; 177 Macdonald Street, Kalgoorlie; non-payment of rent. 134W--Smith, Frederick Robert; 177 Macdonald

Street, Kalgoorlie; non-payment of rent -Smith, Frederick Robert; 177 Macdonald Street, Kalgoorlie; non-payment of rent 136W-

-Smith, Frederick Robert; 177 Macdonald Street, Kalgoorlie; non-payment of rent.
-Smith, Frederick Robert; 177 Macdonald

Street, Kalgoorlie; non-payment of rent.-Smith, Frederick Robert; 177 Macdonald Street, Kalgoorlie; non-payment of rent 139W--Smith, Frederick Robert; 177 Macdonald

Street, Kalgoorlie; non-payment of rent 143W-Smith, Frederick Robert; 177 Macdonald

Street, Kalgoorlie; non-payment of rent. -Smith, Frederick Robert; 177 Macdonald Street, Kalgoorlie; non-payment of rent.

-Smith, Frederick Robert; 177 Macdonald Street, Kalgoorlie; non-payment of rent.

—Smith, Frederick Robert; 177 Macdonald Street, Kalgoorlie; non-payment of rent. —Smith, Frederick Robert; 177 Macdonald

Street, Kalgoorlie; non-payment of rent. -Smith, Frederick Robert; 177 Macdonald Street, Kalgoorlie; non-payment of rent.

–Smith, Frederick Robert; 177 Macdonald Street, Kalgoorlie; non-payment of rent. –Harvey, William Henry; c/o 177 Macdonald

Street, Kalgoorlie; non-payment of rent. 154W-Harvey, William Henry; c/o 177 Macdonald

Street, Kalgoorlie; non-payment of rent. Smith, Frederick Robert; 177 Macdonald Street, Kalgoorlie; non-payment of rent.

156W--Smith, Frederick Robert; 177 Macdonald Street, Kalgoorlie; non-payment of rent

-Smith, Frederick Robert; 177 Macdonald Street, Kalgoorlie; non-payment of rent.

158W—Smith, Frederick Robert; 177 Macdonald Street, Kalgoorlie; non-payment of rent. -Smith, Frederick Robert; 177 Macdonald Street, Kalgoorlie; non-payment of rent. 159W-

187W—Kars, John; c/o Recreation Hotel, Boulder; non-payment of rent and no Miners Right.

188W-Kars, John; c/o Recreation Hotel, Boulder non-payment of rent and no Miner Right.

189W—Kars, John; c/o Recreation Hotel, Boulder non-payment of rent and no Miner Right.

-Kars, John; c/o Recreation Hotel, Boulder 190Wnon-payment of rent and no Miner Right.

191W-Kars, John; c/o Recreation Hotel, Boulder non-payment of rent and no Miner Right.

192W-Kars, John; c/o Recreation Hotel, Boulder non-payment of rent and no Miner Right

193W-Kars, John; c/o Recreation Hotel, Boulder non-payment of rent and no Miner: Right.

194W-Kars, John; c/o Recreation Hotel, Boulder non-payment of rent and no Miners Right.

195W-Kars, John; c/o. Recreation Hotel, Boulder non-payment of rent and no Miner Right.

196W--Kars, John; c/o. Recreation Hotel, Boulder non-payment of rent and no Miner: Right

197W-Kars, John; c/o Recreation Hotel, Boulder non-payment of rent and no Miner: Right.

198W—Kars, John; c/o. Recreation Hotel, Boulder; non-payment of rent and no Miners Right.

296W—Pinniger, William; Ocean Beach Road, Den-mark; non-payment of rent. Watson, Robert Brian; 61 Robert Street

Kalgoorlie; non-payment of rent.

297W—Pinniger, William; Ocean Beach Road, Denmark; non-payment of rent.

Watson, Robert Brian; 61 Robert Street Kalgoorlie; non-payment of rent. 304W—Smith, Frederick Robert; 177 Macdonald

304W—Smith, Frederick Robert; 111 Macdonald Street, Kalgoorlie; non-payment of rent 307W—Smith, Frederick Robert; 177 Macdonald Street, Kalgoorlie; non-payment of rent 308W—Forrest, Brian Charles; 55 Johnston Street,

Boulder; non-payment of rent. -Forrest, Brian Charles; 55 Johnston Street, Boulder; non-payment of rent.

-Forrest, Brian Charles; 55 Johnston Street, Boulder; non-payment of rent.

311W--Forrest, Brian Charles; 55 Johnston Street,

Boulder; non-payment of rent. 312W—Forrest, Brian Charles; 55 Johnston Street,

Boulder; non-payment of rent. 313W—Forrest, Brian Charles; 55 Johnston Street, Boulder; non-payment of rent.

314W—Forrest, Brian Charles; 55 Johnston Street, Boulder; non-payment of rent.

315W-Forrest, Brian Charles; 55 Johnston Street, Boulder; non-payment of rent.

316W-Forrest, Brian Charles; 55 Johnston Street, Boulder; non-payment of rent.

-Forrest, Brian Charles; 55 Johnston Street, Boulder; non-payment of rent. 318W-

-Forrest, Brian Charles; 55 Johnston Street, Boulder; non-payment of rent. 319W—Forrest, Brian Charles; 55 Johnston Street,

Boulder; non-payment of rent. -Forrest, Brian Charles; 55 Johnston Street,

Boulder; non-payment of rent. 321W-Forrest, Brian Charles; 55 Johnston Street,

Boulder; non-payment of rent. 322W-Forrest, Brian Charles; 55 Johnston Street,

Boulder; non-payment of rent. 323W-Forrest, Brian Charles; 55 Johnston Street,

Boulder; non-payment of rent. -Forrest, Brian Charles; 55 Johnston Street, 324W-

Boulder; non-payment of rent.

-Forrest, Brian Charles; 55 Johnston Street,

Boulder; non-payment of rent. 326W--Forrest, Brian Charles; 55 Johnston Street, Boulder; non-payment of rent.

329W--Forrest, Brian Charles; 55 Johnston Street, Boulder; non-payment of rent.

330W-Forrest, Brian Charles; 55 Johnston Street, Boulder; non-payment of rent.

331W-Forrest, Brian Charles; 55 Johnston Street, Boulder; non-payment of rent.

332W-Forrest, Brian Charles; 55 Johnston Street, Boulder; non-payment of rent.

333W-Forrest, Brian Charles; 55 Johnston Street, Boulder; non-payment of rent.

350W-Watson, Robert Brian; 61 Robert Street, Kalgoorlie; non-payment of rent.

Pinniger, William; Ocean Beach Road, Denmark; non-payment of rent.

Engelbrecht, Peter Anthony; 141 Hannan Street, Kalgoorlie; non-payment of rent. Erbe, Kevin Joseph; c/o 74 Maritana Street, Kalgoorlie; non-payment of rent. Bray, Francis Clifton; c/o. 74 Maritana

Street, Kalgoorlie; non-payment of rent. Skinner, Albert Alfred; c/o. 74 Maritana Street, Kalgoorlie; non-payment of rent.

351W-Watson, Robert Brian; 61 Robert Street, Kalgoorlie; non-payment of rent. Pinniger, William; Ocean Beach Road, Den-

mark; non-payment of rent.
Engelbrecht, Peter Anthony; 141 Hannan
Street, Kalgoorlie; non-payment of rent.
Erbe, Kevin Joseph; c/o 74 Maritana Street,
Kalgoorlie; non-payment of rent. Kalgoorlie; non-payment of rent. Bray, Francis Clifton; c/o. 74 Maritana

Street, Kalgoorlie; non-payment of rent. Skinner, Albert Alfred; c/o. 74 Maritana Street, Kalgoorlie; non-payment of rent.

352W—Watson, Robert Brian; 61 Robert Street, Kalgoorlie; non-payment of rent. Pinniger, William; Ocean Beach Road, Den-mark; non-payment of rent.

Engelbrecht, Peter Anthony; 141 Hannan Street, Kalgoorlie; non-payment of rent. Erbe, Kevin Joseph; c/o. 74 Maritana Street,

Kalgoorlie; non-payment of rent.
Bray, Francis Clifton; c/o. 74 Maritana
Street, Kalgoorlie; non-payment of rent.
Skinner, Albert Alfred; c/o. 74 Maritana
Street, Kalgoorlie; non-payment of rent.

353W—Watson, Robert Brian; 61 Robert Street, Kalgoorlie; non-payment of rent.

Pinniger, William; Ocean Beach Road, Denmark; non-payment of rent.

Engelbrecht, Peter Anthony; 141 Hannan Street, Kalgoorlie; non-payment of rent.

Erbe, Kevin Joseph; c/o. 74 Maritana Street, Kalgoorlie; non-payment of rent.

Bray; Francis Clifton; c/o. 74 Maritana Street, Kalgoorlie; non-payment of rent.

Skinner, Albert Alfred; c/o. 74 Maritana Street, Kalgoorlie; non-payment of rent. Street, Kalgoorlie; non-payment of rent.

354W—Watson, Robert Brian; 61 Robert Street, Kalgoorlie; non-payment of rent. Pinniger, William; Ocean Beach Road, Den-mark; non-payment of rent.

Engelbrecht, Peter Anthony; 141 Hannan Street, Kalgoorlie; non-payment of rent. Erbe, Kevin Joseph; c/o. 74 Maritana Street,

Kalgoorlie; non-payment of rent.
Bray, Francis Clifton; c/o. 74 Maritana
Street, Kalgoorlie; non-payment of rent.
Skinner, Albert Alfred, c/o 74 Maritana
Street, Kalgoorlie; non-payment of rent.

355W—Watson, Robert Brian; 61 Robert Street, Kalgoorlie; non-payment of rent. Pinniger, William; Ocean Beach Road,

Denmark; non-payment of rent. Engelbrecht. Peter Anthony; 141 Hannan Street, Kalgoorlie; non-payment of rent. Erbe, Kevin Joseph; c/o 74 Maritana Street,

Kalgoorlie; non-payment of rent.
Bray, Francis Clifton; c/o 74 Maritana
Street, Kalgoorlie; non-payment of rent.
Skinner, Albert Alfred, c/o 74 Maritana
Street, Kalgoorlie; non-payment of rent.

356W—Watson, Robert Brian; 61 Robert Street, Kalgoorlie; non-payment of rent. Pinniger, William; Ocean Beach Road, Denmark; non-payment of rent. Engelbrecht, Peter Anthony; 141 Hannan

Street, Kalgoorlie; non-payment of rent. Erbe, Kevin Joseph; c/o 74 Maritana Street,

Kalgoorlie; non-payment of rent.
Bray, Francis Clifton; c/o 74 Maritana
Street, Kalgoorlie; non-payment of rent.
Skinner, Albert Alfred, c/o 74 Maritana
Street, Kalgoorlie; non-payment of rent.

357W-Watson, Robert Brian; 61 Robert Street,

Kalgoorlie; non-payment of rent.
Pinniger, William; Ocean Beach Road,
Denmark; non-payment of rent.
Engelbrecht, Peter Anthony; 141 Hannan
Street, Kalgoorlie; non-payment of rent.
Erbe, Kevin Joseph; c/o 74 Maritana Street,
Kalgoorlie; non-payment of rent.
Bray, Francis Clifton; c/o 74 Maritana
Street Kalgoorlie; non-payment of rent.

Street, Kalgoorlie; non-payment of rent. Skinner, Albert Alfred, c/o 74 Maritana Street, Kalgoorlie; non-payment of rent.

358W-Watson Robert Brian; 61 Robert Street, Kalgoorlie; non-payment of rent. Pinniger, William; Ocean Beach

Denmark; non-payment of rent. Engelbrecht, Peter Anthony; 141 Hannan

Engelorecht, Feter Anthony; 141 Halman Street, Kalgoorlie; non-payment of rent. Erbe, Kevin Joseph; c/o 74 Maritana Street, Kalgoorlie; non-payment of rent. Bray, Francis Clifton; c/o 74 Maritana Street, Kalgoorlie; non-payment of rent. Skinner, Albert Alfred; c/o 74 Maritana Street, Kalgoorlie; non-payment of rent.

359W—Watson, Robert Brian; 61 Robert Street,

Kalgoorlie; non-payment of rent.
Pinniger, William; Ocean Beach Road,
Denmark; non-payment of rent.
Engelbrecht, Peter Anthony; 141 Hannan
Street, Kalgoorlie; non-payment of rent.

Erbe, Kevin Joseph; c/o 74 Maritana Street,

Kalgoorlie; non-payment of rent.
Bray, Francis Clifton; c/o 74 Maritana
Street, Kalgoorlie; non-payment of rent.
Skinner, Albert Alfred, c/o 74 Maritana
Street, Kalgoorlie; non-payment of rent.

360W-Watson, Robert Brian; 61 Robert Street,

-Watson, Robert Brian; 61 Robert Street, Kalgoorlie; non-payment of rent. Pinniger, William; Ocean Beach Road, Denmark; non-payment of rent. Engelbrecht, Peter Anthony; 141 Hannan Street, Kalgoorlie; non-payment of rent. Erbe, Kevin Joseph; c/o 74 Maritana Street, Kalgoorlie; non-payment of rent. Bray, Francis Clifton; c/o 74 Maritana Street Kalgoorlie; non-payment of rent.

Street, Kalgoorlie; non-payment of rent. Skinner, Albert Alfred; c/o 74 Maritana Street, Kalgoorlie; non-payment of rent.

361W—Watson, Robert Brian; 61 Robert Street, Kalgoorlie; non-payment of rent. Pinniger, William; Ocean Beach Road,

Denmark; non-payment of rent. Engelbhecht, Peter Anthony; 141 Hannan

Street, Kalgoorlie; non-payment of rent. Erbe, Kevin Joseph; c/o 74 Maritana Street, Kalgoorlie; non-payment of rent. Bray, Francis Clifton; c/o 74 Maritana

Street, Kalgoorlie; non-payment of rent. Skinner, Albert Alfred; c/o 74 Maritana Street, Kalgoorlie; non-payment of rent.

362W-Watson, Robert Brian; 61 Robert Street, Kalgoorlie; non-payment of rent. Pinniger, William; Ocean Beach Road,

Denmark; non-payment of rent. Engelbrecht, Peter Anthony; 141 Hannan

Street, Kalgoorlie; non-payment of rent. Erbe, Kevin Joseph; c/o 74 Maritana

Street, Kalgoorlie; non-payment of rent.
Bray, Francis Clifton; c/o 74 Maritana
Street, Kalgoorlie; non-payment of rent.
Skinner, Albert Alfred; c/o 74 Maritana
Street, Kalgoorlie; non-payment of rent.

372W-Watson, Robert Brian; 61 Robert Street, Kalgoorlie; non-payment of rent. nniger, William; Ocean Beach

Pinniger,

Denmark; non-payment of rent.

Engelbrecht, Peter Anthony; 141 Hannan
Street, Kalgoorlie; non-payment of rent.

Erbe, Kevin Joseph; c/o 74 Maritana Street,
Kalgoorlie; non-payment of rent.

Bray, Francis Clifton; c/o 74 Maritana
Street, Kalgoorlie; non-payment of rent.

Skinner, Albert Alfred; c/o 74 Maritana
Street Kalgoorlie; non-payment of rent.

Street, Kalgoorlie; non-payment of rent.

373W—Engelbrecht, Peter Anthony; 141 Hannan Street, Kalgoorlie; non-payment of rent. Engelbrecht, Theodore Patrick; 141 Hannan Street, Kalgoorlie; non-payment of rent. Watson, Robert Brian; 61 Robert Street, Kalgoorlie; non-payment of rent. Pinniger, William; Ocean Beach Road, Denmark; non-payment of rent.

375W-Engelbrecht, Peter Anthony; 141 Hannan Street, Kalgoorlie; non-payment of rent. Engelbrecht, Theodore Patrick; 141 Hannan Street, Kalgoorlie; non-payment of rent. Watson, Robert Brian; 61 Robert Street, Kalgoorlie; non-payment of rent. miger, William; Ocean Beach

Road. Denmark; non-payment of rent.

376W-Engelbrecht, Peter Anthony; 141 Hannan, Street, Kalgoorlie; non-payment of rent. Engelbrecht, Theodore Patrick; 141 Hannan Street, Kalgoorlie; non-payment of rent. Watson, Robert Brian; 61 Robert Street,

Kalgoorlie; non-payment of rent. miger, William; Ocean Beach Road, Denmark; non-payment of rent.

380W-Robinson, Robert; 125 Hanbury Street, Kalgoorlie; non-payment of rent. Engelbrecht, Peter Anthony; 141 Hannan

Street, Kalgoorlie; non-payment of rent.

418W-Manners, Ronald Brown; 7 Croesus Street, Kalgoorlie; non-payment of rent.

450W-Robinson, Robert: 125 Hanbury Street, Kal-

goorlie; non-payment of rent. Engelbrecht, Peter Anthony; 141 Hannan Street, Kalgoorlie; non-payment of rent.

451W-Engelbrecht, Peter Anthony; 141 Hannan Street, Kalgoorlie; non-payment of rent.

452W-Engelbrecht, Peter Anthony; 141 Hannan Street, Kalgoorlie; non-payment of rent.

453W-Englebrecht, Peter Anthony; 141 Hannan Street, Kalgoorlie; non-payment of rent.

454W-Engelbrecht, Peter Anthony; 141 Hannan Street, Kalgoorlie; non-payment of rent.

455W—Engelbrecht, Peter Anthony; 141 Hannan Street, Kalgoorlie; non-payment of rent.

456W—Engelbrecht, Peter Anthony; 141 Hannan Street, Kalgoorlie; non-payment of rent.

460W-Cooper, Campbell; 34 Turner Street, Kalgoorlie; non-payment of rent.

461W-Cooper, Campbell; 34 Turner Street, Kalgoorlie; non-payment of rent.

## Business Areas.

70W-Finlayson, Mattie Carveth; c/o Tower Service Station, Kalgoorlie; non-payment of rent.

## Water Rights.

76W-Argus, John; Ora Banda; non-payment of rent.

102W—Carter, Wesley Wallace; Mt. Vetters Station, Bardoc; non-payment of rent.

108W—Carter, Wesley Wallace; Mt. Vetters Station, Bardoc; non-payment of rent.

## NORTH COOLGARDIE GOLDFIELD.

# Menzies District.

## Mineral Claims.

74Z—Zupanovich, John; 21 York Street, non-payment of rent and no Boulder; Miners Right.

75Z—Zupanovich, Boulder; 21 John; York Street. non-payment of rent and no Miners Right.

89Z—Trinidad, John Edward; 56 Wittenoom Street, Kalgoorlie; non-payment of rent. Smith, Frederick Robert; 177 Macdonald Street, Kalgoorlie; non-payment of rent. Conroy, William; 58 Oberthur Street, Kalgoorlie; non-payment of rent.

90Z—Trinidad, John Edward; 56 Wittenoom Street, Kalgoorlie; non-payment of rent. Conroy, William; 58 Oberthur Street, Kal-

goorlie; non-payment of rent. Smith, Frederick Robert; 177 Macdonald Street, Kalgoorlie; non-payment of rent.

91Z—Trinidad, John Edward; 56 Wittenoom Street, Kalgoorlie; non-payment of rent. Smith, Frederick Robert; 177 Macdonald Street, Kalgoorlie; non-payment of rent. Conroy, William; 58 Oberthur Street, Kalgoorlie; non-payment of rent.

- 92Z—Trinidad, John Edward; 56 Wittenoom Street, Kalgoorlie; non-payment of rent Smith, Frederick Robert; 177 Macdonald Street, Kalgoorlie; non-payment of rent Conroy, William; 58 Oberthur Street, Kalgoorlie; non-payment of rent.
- Trinidad, John Edward; 56 Wittenoom Street, Kalgoorlie; non-payment of rent Smith, Frederick Robert; 177 Macdonald Street, Kalgoorlie; non-payment of rent Conroy, William; 58 Oberthur Street, Kal-goorlie; non-payment of rent.
- Trinidad, John Edward; 56 Wittenoom Street, Kalgoorlie; non-payment of rent Smith, Frederick Robert; 177 Macdonald Street, Kalgoorlie; non-payment of rent Conroy, William; 58 Oberthur Street, Kal-94Z-Trinidad, goorlie; non-payment of rent.
- Frank Cathness; 364 Belgravia 95Z—Roberts. Street, Belmont; non-payment of rent.
  Roberts, John Cathness; 364 Belgravia
  Street, Belmont; non-payment of rent.
  Roberts, Roy Clark; 364 Belgravia Street

Belmont; non-payment of rent.

Roberts, Russell Walter; 364 Balgravia Street, Belmont; non-payment of rent.

Cambridge, Jeffrey; 364 Belgravia Street Belmont; non-payment of rent.

Roberts, Frank Cathness; 364 Belgravia Street, Belmont; non-payment of rent. Roberts, John Cathness; 364 Belgravia Street, Belmont; non-payment of rent. Roberts, Roy Clark; 364 Belgravia Street Belmont; non-payment of rent. Roberts, Russell Walter; 364 Balgravia Street, Belmont; non-payment of rent. Cambridge, Jeffrey; 364 Belgravia Street Belmont; non-payment of rent. Roberts. Frank Cathness: 204 Telescont Roberts. Frank Cathness: 204 Telescont Roberts. 96Z—Roberts, Frank Cathness; 364

97Z-Roberts, Frank Cathness; 364 Belgravia Roberts, Frank Cathness; 364 Belgravia Street, Belmont; non-payment of rent. Roberts, John Cathness; 364 Belgravia Street, Belmont; non-payment of rent. Roberts, Roy Clark; 364 Belgravia Street Belmont; non-payment of rent. Roberts, Russell Walter; 364 Balgravia Street, Belmont; non-payment of rent. Cambridge, Jeffrey; 364 Belgravia Street Belmont; non-payment of rent.

Frank Cathness; 364 Belgravia 98Z-Roberts. Street, Belmont; non-payment of rent. berts, John Cathness; 364 Belgravia Roberts, John Cathness; 364 Beigravia Street, Belmont; non-payment of rent. Roberts, Roy Clark; 364 Belgravia Street Belmont; non-payment of rent. Roberts, Russell Walter; 364 Belgravia Street, Belmont; non-payment of rent. Cambridge, Jeffrey; 364 Belgravia Street, Belmont; non-payment of rent.

99Z-Harvey, William Henry; c/o. 177 Macdonald Street, Kalgoorlie; non-payment of rent.

100Z-Harvey, William Henry; c/o. 177 Macdonald Street, Kalgoorlie; non-payment of rent.

101Z-Harvey, William Henry; c/o. 177 Macdonald Street, Kalgoorlie; non-payment of rent.

102Z—Harvey, William Henry; c/o. 177 Macdonald Street, Kalgoorlie; non-payment of rent.

106Z—Trinidad, John Edward; 56 Wittenoom Street, Kalgoorlie; non-payment of rent. Smith, Frederick Robert; 177 Macdonald Street, Kalgoorlie; non-payment of rent. Conroy, William; 58 Oberthur Stret, Kalgoorlie; non-payment of rent.

107Z—Trinidad, John Edward; 56 Wittenoom Street, Kalgoorlie; non-payment of rent. Smith, Frederick Robert; 177 Macdonald Street, Kalgoorlie; non-payment of rent. Conroy, William; 58 Oberthur Street, Kalgoorlie; non-payment of rent.

Trinidad, John Edward; 56 Wittenoom Street, Kalgoorlie; non-payment of rent.
Smith, Frederick Robert; 177 Macdonald Street, Kalgoorlie; non-payment of rent.
Conroy, William; 58 Oberthur Street, Kalgoorlie; non-payment of rent. 108Z-Trinidad,

109Z—Trinidad, John Edward; 56 Wittenoom Street, Kalgoorlie; non-payment of rent. Smith, Frederick Robert; 177 Macdonald Street, Kalgoorlie; non-payment of rent. Conroy, William; 58 Oberthur Street, Kalgoorlie; non-payment of rent.

110Z—Trinidad, John Edward; 56 Wittenoom Street, Kalgoorlie; non-payment of rent. Smith, Frederick Robert; 177 Macdonald Street, Kalgoorlie; non-payment of rent. Conroy, William; 58 Oberthur Street, Kalgoorlie; non-payment of rent.

111Z—Trinidad, John Edward; 56 Wittenoom Street, Kalgoorlie; non-payment of rent. Smith, Frederick Robert; 177 Macdonald Street, Kalgoorlie; non-payment of rent. Conroy, William; 58 Oberthur Street, Kalgoorlie; non-payment of rent.

112Z—Trinidad, John Edward; 56 Wittenoom Street, Kalgoorlie; non-payment of rent. Smith, Frederick Robert; 177 Macdonald Street, Kalgoorlie; non-payment of rent. Conroy, William; 58 Oberthur Street, Kalgoorlie; non-payment of rent.

175AZ—Trinidad, John Edward; 56 Wittenoom Street, Kalgoorlie; non-payment of rent. Smith, Frederick Robert; 177 Macdonald Street, Kalgoorlie; non-payment of rent. Conroy, William; 58 Oberthur Street, Kalgoorlie; non-payment of rent.

184Z—Trinidad, John Edward; 56 Wittenoom Street, Kalgoorlie; non-payment of rent. Smith, Frederick Robert; 177 Macdonald Street, Kalgoorlie; non-payment of rent. Conroy, William; 58 Oberthur Street, Kallie; non-payment of rent.

185Z—Trinidad, John Edward; 56 Wittenoom Street, Kalgoorlie; non-payment of rent. Smith, Frederick Robert; 177 Macdonald Street, Kalgoorlie; non-payment of rent. Conroy, William; 58 Oberthur Street, Kalgoorlie; non-payment of rent.

186Z—Trinidad, John Edward; 56 Wittenoom Street, Kalgoorlie; non-payment of rent. Smith, Frederick Robert; 177 Macdonald Street, Kalgoorlie; non-payment of rent. Conroy, William; 58 Oberthur Street, Kalgoorlie; non-payment of rent.

187Z—Trinidad, John Edward; 56 Wittenoom Street, Kalgoorlie; non-payment of rent. Smith, Frederick Robert; 177 Macdonald Street, Kalgoorlie; non-payment of rent. Conroy, William; 58 Oberthur Street, Kalgoorlie; non-payment of rent.

306Z—Smith, Frederick Robert; 177 Macdonald Street, Kalgoorlie; non-payment of rent.

307Z—Smith, Frederick Robert; 177 Macdonald Street, Kalgoorlie; non-payment of rent.

308Z—Smith, Frederick Robert; 177 Macdonald Street, Kalgoorlie; non-payment of rent.

335Z—Engelbrecht, Peter Anthony; 141 Hannan Street, Kalgoorlie; non-payment of rent.

336Z—Engelbrecht, Peter Anthony; 141 Hannan Street, Kalgoorlie; non-payment of rent.

# Ularring District. Water Rights.

25U—Halford, William Charles; P.O. Box 81, Kalgoorlie; non-payment of rent and no Miners Right.

Halford, Maurice Holman; P.O. Box 81, Kalgorlie; non-payment of rent and no Miners Right.

39U—Halford, William Charles; P.O. Box 81, Kalgoorlie; non-payment of rent and no Miners Right.

Halford, Maurice Holman; P.O. Box 81, Kalgoorlie; non-payment of rent and no Miners Right.

40U—Halford, William Charles; P.O. Box 81, Kalgoorlie; non-payment of rent and no Miners Right.

Halford, Maurice Holman; P.O. Box 81, Kalgoorlie; non-payment of rent and no Miners Right. 47U—Cock, William Alfred; c/o P.O. Agnew; non-payment of rent.

Cock, Frederick John; Perinvale Station via Menzies; non-payment of rent.

50U—Cock, William Alfred; c/o P.O. Agnew; nonpayment of rent. Cock Frederick John; Perinvale Station via

Cock Frederick John; Perinvale Station via Menzies; non-payment of rent.

# MINING ACT, 1904. (Regulation 180.)

Warden's Office, Mount Magnet, 16th April, 1969.

TAKE notice that it is the intention of the Warden of the Goldfield or Mineral Field mentioned hereunder, on the date mentioned, to issue out of the Warden's Court an order authorising the cancellation of registration of the undermentioned Mining Tenements in accordance with Regulation 180 of the Mining Act, 1904. An order may issue in the absence of the registered holder, but should he desire to object to such order he must, before the date mentioned, lodge at the Warden's Office an objection containing the grounds of such objection, and, on the date mentioned, the Warden will proceed to hear and determine the same, in accordance with the evidence then submitted.

H. F. HARLOCK, Warden.

To be heard at the Warden's Court, Mount Magnet, on Wednesday, the 26th day of June, 1969.

No.; Name of Registered Holder; Address; Reason for Cancellation.

# MURCHISON GOLDFIELD.

Mt. Magnet District.

## Garden Areas.

7M—Binning, Bessie Irene; 31 Ainsworth Street, Geraldton; non-payment of rent.

35M—Plecas, Desmond John; Flat 3, Raglan Road, Mt. Lawley; non-payment of rent. Plecas, Elizabeth Stella Grace; Flat 3, Raglan Road, Mt. Lawley; non-payment of

60M—Brennan, Robert Stanley; Mt. Magnet; non-payment of rent.

61M—Dickie, John; Mt. Magnet; non-payment of rent.

Dickie, Elver Lettie; Mt. Magnet; non-payment of rent.

63M—Sworder, Peter John; Mt. Magnet; non-payment of rent.

# Mineral Claims.

3M—McQuillan, Howard James; Mt. Magnet; non-payment of rent.

8M—Humberston, Herbert John; Mt. Magnet; non-payment of rent.

Humberston, Leslie; Mt. Magnet; non-payment of rent.

Duff, Allan Cameron; Mt. Magnet; non-payment of rent.

# YALGOO GOLDFIELD.

## Business Areas.

119—Hutchinson, Thomas Lydon; Paynes Find; non-payment of rent.
Hutchinson, Martha Lena; Paynes Find; non-

payment of rent.

174—Hutchinson, Thomas Lydon; Paynes Find; non-payment of rent.

Hutchinson, Martha Lena; Paynes Find; non-payment of rent.

179—Hutchinson, Thomas Lydon; Paynes Find; non-payment of rent. Hutchinson, Martha Lena; Paynes Find; non-payment of rent.

- 180-Hutchinson, Thomas Lydon; Paynes Find; non-payment of rent.
  - Hutchinson, Martha Lena; Paynes Find; nonpayment of rent.
- 186-Hutchinson, Thomas Lydon; Paynes Find; non-payment of rent.
  - Hutchinson, Martha Lena; Paynes Find; nonpayment of rent.

## Machinery Areas.

28—Langley, Tom Anthony; c/o. Sheen Laboratories, 80 Railway Crescent, Welshpool; non-payment of rent.

#### Tailings Area.

16—Langley, Tom Anthony; c/o. Sheen Laboratories, 80 Railway Crescent, Welshpool; non-payment of rent.

#### Water Right.

19—Langley, Tom Anthony; c/o Sheen Laborato-ries; 80 Railway Cres., Welshpool; non-payment of rent.

## Mineral Claims.

- 27—Langley, Tom Anthony; c/o Sheen Laboratories; 80 Railway Cres., Welshpool; non-payment of rent.
- 39-Shearer, Ronald William; 155 Canning Highway, South Perth; non-payment of rent.
- 48-Gillham, Frank; Hayward Street, Myaree; nonpayment of rent.
  - Shearer, Ronald William; 155 Canning High-
  - way, South Perth; non-payment of rent.
    O'Callaghan, Francis Joseph; 68A Fourth
    Avenue, Mt. Lawley; non-payment of rent.
- -Gamble, George Edward; 51 Roseberry Avenue, South Perth; non-payment of rent.
- 82—D.F.D. Rhodes Pty. Ltd.; Tate Street, Welshpool; non-payment of rent.
- 84-D.F.D. Rhodes Pty. Ltd.; Tate Street, Welshpool; non-payment of rent.
- 85-D.F.D. Rhodes Pty. Ltd.; Tate Street, Welshpool; non-payment of rent.
- -D.F.D. Rhodes Pty. Ltd.; Tate Street, Welshpool; non-payment of rent.
- 87—McQuillan, Howard James; Mt. Magnet; non-payment of rent.
- 88--Wales, William George; 44 Tenth Avenue, Maylands; non-payment of rent.
- 91—Denison; Hugh Percy; 28 Leslie street, Mt. Claremont; non-payment of rent.
  - Forrester, John Whyte; 28 Leslie Street, Mt. Claremont; non-payment of rent.
- 93—Craven, James; Post Office Box 67, Mingenew; non-payment of rent.
  - Craven, Evelyn Mary Karslake; Post Office Box 67, Mingenew; non-payment of rent.
  - Harris, John Michael; 18 Otway Street, Swanbourne; non-payment of rent.
  - Strickland, Phillip Alexander; 1034 Wellington Street, West Perth; non-payment of rent.
- 94—Craven, James; Post Office Box 67, Mingenew; non-payment of rent.
  - Craven, Evelyn Mary Karslake; Post Office Box 67, Mingenew; non-payment of rent. Harris, John Michael; 19 Otway Street, Swan-
  - bourne; non-payment of rent.
  - Strickland, Phillip Alexander; 1034 Wellington Street, West Perth; non-payment of rent.
- Geoffrey Duckett; 293 Hay Street, 96-White, Perth; non-payment of rent.
  - Stubbs, Arthur Fripp; 193 Hay Street; Perth; non-payment of rent.
  - Dodd, Keith Clarence; 293 Hay Street, Perth; non-payment of rent.
  - Broad, Harry Campbell; 293 Hay Street, Perth; non-payment of rent.

- O'Callaghan, Francis Joseph, 293 Hay Stree Perth; non-payment of rent.
- O'Callaghan, Michael John; 293 Hay Stree Perth; non-payment of rent.
- 97—White, Geoffrey Ducket; 293Hay Stree Perth; non-payment of rent.
  - Stubbs, Arthur Fripp; 293 Hay Street, Perth non-payment of rent.
  - Dodd, Keith Clarence; 293 Hay Street, Perth non-payment of rent.
  - Broad, Henry Campbell; 293 Hay Street, Perth non-payment of rent.
  - O'Callaghan, Francis Joseph; 293 Hay Street Perth; non-payment of rent.
  - O'Callaghan, Michael John; 293 Hay Stree Perth; non-payment of rent.
- 98-White, Geoffrey Ducket; 293 Hay Street, Perth non-payment of rent.
  - Stubbs, Arthur Fripp; 293 Hay Street, Perth non-payment of rent.
  - Dodd, Keith Clarence; 293 Hay Street, Perth non-payment of rent.
  - Broad, Henry Campbell . 293 Hay Street
  - Perth; non-payment of rent. O'Callaghan, Francis Joseph; 293 Hay Street
  - Perth; non-payment of rent.
  - O'Callaghan, Michael John; 293 Hay Street Perth; non-payment of rent.
- 99-White, Geoffrey Ducket, 293 Hay Street, Perth non-payment of rent.
  - Stubbs, Arthur Fripp; 293 Hay Street, Perth non-payment of rent.
  - Dodd, Keith Clarence; 293 Hay Street, Perth non-payment of rent.
  - Broad, Harry Campbell; 293 Hay Street, Perth non-payment of rent.
  - O'Callaghan, Francis Joseph; 293 Hay Stree Perth; non-payment of rent.
  - O'Callaghan, Michael John; 293 Hay Street Perth; non-payment of rent.
- 100—Placer Prospecting Pty. Ltd.; 177 Sain George's Terrace, Perth; non-payment c rent.
- White, Geoffrey Ducket; 293 Hay Stree Perth; non-payment of rent. Stubbs, Arthur Fripp; 293 Hay Street, Perth 108—White,

  - non-payment of rent.

    Dodd, Keith Clarence; 293 Hay Street, Perth non-payment of rent.

    Broad, Harry Campbell; 293 Hay Street Perth; non-payment of rent.

    Clarence Transit Jeseph 202 Hay Street
  - O'Callaghan, Francis Joseph; 293 Hay Street
  - Perth; non-payment of rent.

    O'Callaghan, Michael John; 293 Hay Street Perth; non-payment of rent.
- 101—Placer Prospecting (Aust.) Pty. Ltd.; 103 Wellington Street, West Perth; non-pay ment of rent.
- 102—Placer Prospecting (Aust.) Pty. Ltd.; 103 Wellington Street, West Perth; non-pay ment of rent.
- 103—Placer Prospecting (Aust.) Pty. Ltd.; 103 Wellington Street, West Perth; non-pay ment of rent.
- 104—Placer Prospecting (Aust.) Pty. Ltd.; 103: Wellington Street, West Perth; non-pay ment of rent.
- 105—Placer Prospecting (Aust.) Pty. Ltd.; 103 Wellington Street, West Perth; non-pay ment of rent.

## EAST MURCHISON GOLDFIELD.

## Black Range District.

# Mineral Claims.

- 3B—Doherty, Daniel Patrick; Sandstone; non-pay ment of rent.
- 4B—Pulleine, John Francis; Sandstone; non-pay
  - ment of rent. Gilmore, Walter Frederick; Sanstone; non payment of rent.
- 5B—Williams, John Thomas; 236 Boulder Road Kalgoorlie; non-payment of rent.

#### MINING ACT, 1904

Department of Mines, Perth, 4th June, 1969.

IT is hereby notified that, in accordance with the provisions of the Mining Act, 1904, His Excellency the Governor in Executive Council has been pleased to deal with the undermentioned Leases, Authority to Mine, and Temporary Reserves, as shown below.

(Sgd) I. R. BERRY,

Under Secretary for Mines.

		Goldfie	ld					Dist	rict			No. of Applica	tion
Coolgardie Murchison Yilgarn						Coolga Mt. M	agnet					6111 1672M 4560, 4561, 4562, 4563, 4 4567 and 4568	564, 4565, 4566
The surren	der o	f the u	nder	mentione	d Gol	d Minii	g Leas	se was a	ccepted	:	<u>'</u>		
(	oldfi	eld		No.	of L	ease		Name of	f Lease		200	Lessee	
Coolgardie				5986	••		" Jen	ny Wre	n "		Kenn	neth Cameron Edward Ro	out
The underr	nenti	oned ap	plica	tion for	Autho	rity to	Mine o	11 reserv	ed and	exemp	oted land	d was approved conditions	ılly :—
No.	Corr	es. No.		Оссі	ıpant		A	uthorised	Holdi	ıg	Gold	field and Mineral Field	Locality
1710H	418	89/67	Bri	an Leslie	de F	usett	Mine	eral Clai	m 1342]	I	South-	West Mineral Field	Northcliffe
The underr	nenti	oned Te	empo	rary Res	erves	have be	en con	firmed a	nd the	ights	of occuj	pancy approved conditions	ally :
No.	Corr	es. No.		0	ccupie	r			Terr	a		Locality	7
4917H	547	78/68	Ass	ociated N	Tinera	ls Pty. I	Ltd.	Twelve Febru	months ary, 196		n 24th	Isabella Range in the F	Pilbara Goldfield
The Rights	of C	Оссирал	cy fo	r the un	derme	ntioned	Temp	orary Re	eserves l	nave b	een ren	ewed :—	
No.		Corres.	No.	_	Occu	pant	_		Tei	m		Locality	7
4242H, 424 and 4244 4781H		934/6		Robert Austral	ian In	-	plora-	8th Twlev	e month June, l e month n Decen	.969 s exp	iring on	Kanowna in the North-Goldfield Whim Creek in the Wefield	_

## WESTERN AUSTRALIAN GOVERNMENT RAILWAYS COMMISSION.

9 Elizabeth II, No. LV, 1904-1960.

SALE OF GOODS, PROPERTY AND EFFECTS RC.389/63 (4).

NOTICE is hereby give that the articles mentioned in the schedule hereunder, being lost and unclaimed goods, property and effects found on Railway property also goods. Railway premises, also goods, property and effects left and deposited at Cloak Rooms and unclaimed, together with goods, property and effects upon which charges are due and unpaid, pursuant to the Act, by-laws and regulations will be sold by auction at Perth Station on Tuesday 15th July, 1969, commencing at 10 o'clock in the forenoon.

### J. B. HORRIGAN, Commissioner of Railways.

## Schedule

- "A" Lost Property and items unclaimed on which freight has been paid or stamped.
- "B" Cloak Room items unclaimed.
- "C" Articles unclaimed on which freight charges are outstanding.
- "D" Intersystem items unclaimed.

## "A" CATALOGUE 1968-69

Lot No.; Station; Article.

Showground; 1 cyclops pusher

-Perth/Fremantle; 2 kick boards

3--Perth; 1 dozen assorted plastic shopping bags.

-Perth; 1 doctor's stethescope 5—Perth; 1 box sundries

-Perth; 1 chair back and seat for chrome chair -Perth; 1 suitcase gents clothing -Perth; Hannimex colour slide viewer battery

operated

9—Perth; 1 Hannimex 2 x 2 slide cabinet 10—Perth; 1 lady's umbrella

lady's umbrella -Perth;

12--Perth; 1 lady's umbrella

13~ -Perth; 1 lady's umbrella

14—Perth; 1 lady's umbrella 15—Perth; 2 lady's umbrellas

16—Perth; 2 17—Perth; 2 lady's umbrellas lady's umbrellas

lady's umbrellas

-Perth; 2 -Perth; 2 18-

lady's umbrellas 20lady's umbrellas

lady's umbrellas

-Perth; 2 -Perth; 2 -Perth; 1 lady's umbrella 23-

-Perth; 1 lady's umbrella -Perth; 1 lady's umbrella 24-25—Perth; 1 lady's umbrella

```
26—Perth; 1 lady's umbrella
27—Perth; 1 lady's umbrella
28—Perth; 1 lady's umbrella
29—Perth; 2 lady's umbrellas
30—Perth; 2 lady's umbrellas
31—Perth; 2 lady's umbrellas
32—Perth; 6 lady's umbrellas damaged
33—Perth; 6 lady's umbrellas damaged
34—Perth; 6 lady's umbrellas damaged
35—Perth; 8 lady's umbrellas damaged
36—Perth; 8 lady's umbrellas damaged
37—Perth; 2 lady's umbrellas
38—Perth; 2 lady's umbrellas
38—Perth; 2 lady's umbrellas
39—Perth; 2 lady's umbrellas
40—Perth; 4 pairs lady's spectacles and cases
41—Perth; 4 pairs lady's spectacles and cases
42—Perth; 4 pairs lady's spectacles and cases
                                                                                                                                                                                                                                                                110-Perth; 1 carton ladys and gents shoes, 21
                                                                                                                                                                                                                                                                                                              pairs.
                                                                                                                                                                                                                                                                111—Perth; Good selection ladys and gents shoes 10 pairs.
                                                                                                                                                                                                                                                                112—Perth; 2 pairs new thongs size 3-72.
                                                                                                                                                                                                                                                                113—Perth; 1 carton ladys/gents/childrens shoe
                                                                                                                                                                                                                                                                                                             18 pairs.
                                                                                                                                                                                                                                                               114—Perth; 1 carton ladys/gents/childrens show 34 pairs.
                                                                                                                                                                                                                                                             114—Perth; 1 carton ladys/gents/childrens shoes
34 pairs.

115—Perth; Carton ladys/gents shoes 12 pairs
116—Perth; 4 plastic lunch boxes.
117—Perth; 4 plastic lunch boxes.
118—Perth; 4 plastic lunch boxes.
119—Perth; 2 vacuum flasks.
120—Perth; 2 vacuum flasks.
121—Perth; 1 bundle 10 towels.
122—Perth; 10 girls toys and dolls.
123—Perth; 6 pairs ladys gloves.
125—Perth; 4 cycle pumps.
126—Perth; 1 shopping bag of 16 assorted purses
127—Perth; 16 assorted toilet evening bags etc.
128—Perth; 12 assorted toilet evening bags etc.
129—Perth; 12 assorted purses.
130—Perth; 5 girls handbags.
131—Perth; 5 girls handbags.
131—Perth; 12 small purses.
133—Perth; 12 small purses.
135—Perth; 12 small purses.
135—Perth; 12 small purses.
135—Perth; 12 small purses.
136—Perth; 1 carton of child's and baby clothes.
137—Perth; 3 gents cardigans, 1 pullover.
139—Perth; 1 carton gents clothes.
140—Perth; 5 childrens cardigans and pullovers.
141—Perth; 5 childrens cardigans, 3 pullovers.
   42—Perth; 4 pairs leading spectacles and cases
42—Perth; 4 pairs lady's spectacles and cases
43—Perth; 4 pairs gents spectacles in cases
44—Perth; 4 pairs spectacles in cases
45—Perth; 3 pairs ladies sunglasses in cases
46—Perth; 3 pairs gents sunglasses.
47—Perth; 2 pairs gents, 1 pair ladys sunglasses
(in cases).
  (in cases).

48—Perth; 10 pairs assorted spectacles broken.

49—Perth; 5 pairs assorted spectacles.

50—Perth; 3 pairs ladys spectacles in cases.

51—Perth; 3 pairs ladys sunglasses in cases.

52—Perth; 4 pairs sunglasses.

53—Perth; 8 Ety glass cases.

54—Perth; 8 Ety glass cases.

55—Perth; 1 hockey stick.

56—Perth; 1 hockey stick.

57—Perth; 1 hockey stick.

58—Perth; 1 hockey stick.

59—Perth; 1 hockey stick.

60—Perth; 1 hockey stick.
    60—Perth; 1 hockey stick.
61—Perth; 1 hockey stick.
62—Perth; 1 hockey stick.
62—Perth; 1 hockey stick, 1 lady's umbrella, 1
Xmas tree.
                                                                                                                                                                                                                                                                140—Perth; 1 carton gents clothes.
141—Perth; 5 childrens cardigans and pullovers.
142—Perth; 2 gents cardigans, 3 pullovers.
143—Perth; 1 holdall gents clothes.
144—Perth; 1 carton ladys clothes.
145—Perth; 1 carton gents working clothes.
146—Perth; 1 Gladstone bag gents clothing.
    63—Perth; 1 Dunlop match play tennis racquet
                                                                                                                                                                                                                                                                 145—Perth; 1
146—Perth; 1
147—Perth; 1
                                             damaged.
  damaged.
64—Perth; 1 tennis racquet.
65—Perth; 1 tennis racquet.
66—Perth; 6 pairs ladys gloves.
67—Perth; 6 pairs ladys gloves.
68—Perth; 6 pairs ladys gloves.
69—Perth; 12 pairs ladys gloves.
70—Perth; 12 pairs ladys gloves.
71—Perth; 12 pairs ladys and gents gloves.
72—Perth; 12 pairs ladys gloves.
73—Perth; 12 pairs ladys gloves.
74—Perth; 1 bag of old gloves.
75—Perth; 6 overnight bags.
76—Perth; 6 overnight bags.
77—Claremont; 1 ice eskey.
78—Perth; 1 holdall of gents working clother
                                                                                                                                                                                                                                                                                                                                    bundle 4 blankets.
                                                                                                                                                                                                                                                                147—Perth; 1 bundle 4 blankets.
148—Perth; 1 bush rug, 2 travel rugs.
149—Perth; 2 blankets, 1 travel rug.
150—Perth; 3 blankets, 1 rug.
151—Perth; 1 carton ladys clothes.
152—Perth; 1 carton ladys clothes.
153—Perth; 1 carton ladys clothes.
                                                                                                                                                                                                                                                                154—Perth;
155—Perth;
156—Perth;
                                                                                                                                                                                                                                                                                                                           6 ladys cardigans.
6 ladys cardigans.
                                                                                                                                                                                                                                                                                                                           6
                                                                                                                                                                                                                                                                                                                                     ladys cardigans.
                                                                                                                                                                                                                                                                 157—Perth;
158—Perth;
                                                                                                                                                                                                                                                                                                                         6 ladys cardigans.
2 blankets, 1 quilt.
1 carton of childrens and baby clothes
                                                                                                                                                                                                                                                                 159—Perth;
160—Perth;
161—Perth;
    78—Claremont; 1 ice eskey.
78—Perth; 1 holdall of gents working clothes.
79—Perth; 6 overnight bags.
80—Perth; 1 kool box, 2 lunch boxes.
81—Perth; 1 kool box, 2 lunch boxes.
82—Perth; 1 case ladys clothes.
83—Perth; 1 pair jet jeans size 14 (new); 1 pair boys trousers size 13 (new).
                                                                                                                                                                                                                                                                                                                                   childrens raincoats plastic.
                                                                                                                                                                                                                                                                                                                           5
                                                                                                                                                                                                                                                                                                                                     ladys raincoats plastic.
                                                                                                                                                                                                                                                               161—Perth; b ladys raincoats plastic.
162—Perth; 5 ladys raincoats plastic.
163—Perth; 3 ladys raincoats.
164—Perth; 4 cushions, 2 pram pillows.
165—Perth; 3 boys plastic raincoats, 1 reversible mac, 4 rain hats.
                                                                                                                                                                                                                                                              166—Perth; 15 plastic raincoats all damaged.
167—Perth; 1 carton gents clothes.
168—Perth; 1 bag gents clothes.
169—Perth; 1 parcel carving knives and fork.
170—Perth; 1 case ladys clothes.
171—Perth; 2 ladys coats, 1 raincoat.
172—Perth; 3 ladys coats.
173—Perth; 3 gents overcoats.
174—Perth; 3 gents overcoats.
175—Perth; 2 gents overcoats.
176—Perth; 1 case gents clothing.
178—Perth; 1 case gents old clothing.
179—Perth; 1 case gents working clothing.
179A—Perth; 4 blankets.
180—Perth; 1 case gents clothing.
181—Perth; 2 school blazers, 1 jacket, 1 raincoat.
182—Perth; 3 boys lumber jackets.
183—Perth; Suitcases, 4 gents jackets, 1 blazer, 1 trousers.
                                                                                                                                                                                                                                                                  166-Perth; 15 plastic raincoats all damaged.
     84—Perth; 1 pair boys trousers size 11 (new); 1
                                             pair boys trousers size 12 (new).
    85—Perth; 2 boys shirts size 11 (new).
86—Perth; 1 pair boys shorts, 1 pair sox (new).
87—Perth; 2 gents shirts OS, (XOS) (new).
    88—Perth; 1 box gents clothes.
89—Perth; 4 airways bags, 1 blue bag.
90—Perth; 5 holdalls.
91—Perth; 1 soft zip case, 2 gladstone bags (dam-
                                             aged).
aged).

92—Perth; 1 carton plastic kitchenware.

93—Perth; 2 briefcases (1 damaged).

94—Perth; Toy tommy gun, field glasses, camera.

95—Perth; 4 shopping bags.

96—Perth; 6 plastic bags (shopping).

97—Perth; 6 plastic shopping bags.

98—Perth; Quantity of spoons and forks (good).

99—Perth; 6 plastic shopping bags.

100—Perth; 1 suitcase gents clothing.

101—Burrakoppin: 1 suitcase ladvs-gents clothing.
                                                                                                                                                                                                                                                                183—Perth; Suitcases, 4 gents jackets, 1 bla trousers.

184—Perth; 1 carton sundries.

185—Perth; 1 pillow and 3 blankets.

186—Perth; 1 suitcase gents clothing (good).

187—Perth; 1 ladys umbrella.

188—Perth; 1 ladys umbrella.

189—Perth; 2 ladys umbrellas (damaged).

190—Perth; 2 ladys umbrellas (soiled).

191—Perth; 2 ladys umbrellas (soiled).

192—Perth; 3 ladys umbrellas (soiled).
 101—Burrakoppin; 1 suitcase ladys-gents clothing
                                              (old).
102—Perth-Parcels; 1 suitcase ladys clothes.
103—Perth; 1 carton ladys shoes.
104—Perth; 1 carton gents hats assorted sizes.
105—Perth; 5 slouch hats, 3 berets, 2 giggle hats.
106—Perth; 12 boys school caps.
107—Perth; 10 girls school hats.
108—Perth; 20 ladys hats assorted sizes.
109—Perth; 1 bag of mens and boys hats.
```

```
193—Perth; 1 ladys umbrella.
194—Perth; 6 ladys umbrellas (damaged).
195—Perth; 2 ladys umbrellas (soiled).
196—Perth; 2 ladys umbrellas (soiled).
197—Perth; 6 ladys umbrellas (damaged).
198—Perth; 1 ladys umbrella.
198—Perth; 1 ladys umbrella.
200—Perth; 1 ladys umbrella.
201—Perth; 1 ladys umbrella.
201—Perth; 2 ladys umbrella.
201—Perth; 2 ladys umbrellas (damaged).
202—Perth; 2 ladys umbrellas (soiled).
203—Perth; 1 ladys umbrellas (soiled).
204—Perth; 1 ladys umbrellas (damaged).
205—Perth; 1 ladys umbrella.
207—Perth; 1 ladys umbrella.
208—Perth; 1 ladys umbrella.
209—Perth; 1 ladys umbrella.
209—Perth; 1 ladys umbrella.
210—Perth; 1 ladys umbrella.
211—Perth; 2 ladys umbrellas.
212—Perth; 1 ladys umbrellas.
212—Perth; 6 ladys umbrellas (damaged).
213—Perth; 1 ladys umbrella.
214—Perth; 6 ladys umbrella.
215—Perth; 1 ladys umbrella.
216—Perth; 1 ladys umbrella.
217—Perth; 1 ladys umbrella.
218—Perth; 1 ladys umbrella.
219—Perth; 1 ladys umbrella.
219—Perth; 1 ladys umbrella.
219—Perth; 1 ladys umbrella.
                                                                                                                                                                                                           276—Fremantle; 1 suitcase gents clothes.
277—Merredin; 1 suitcase, 3 blankets, pair sheets.
278—Geraldton; 1 empty suitcase.
279—Merredin; 1 carton ladys coat, car coat.
280—Kalgoorlie; 4 ladys, 1 gents umbrella.
281—Kalgoorlie; 8 pair ladys and gents shoes.
282—Kalgoorlie; 1 carton of gents clothing.
283—Kalgoorlie; 1 carton of ladys clothing, bag
  193-Perth; 1 ladys umbrella.
                                                                                                                                                                                                                                              knitting.
                                                                                                                                                                                                            284—Kalgoorlie; 1 Hocky stick.
285—Kalgoorlie; 1 Instamatic camera and case.
286—Kalgoorlie; 1 Instamatic camera and lanyard.
                                                                                                                                                                                                             287—Kalgoorlie;
                                                                                                                                                                                                                                                                                4 Rosary
                                                                                                                                                                                                                                                                                                                             Beads,
                                                                                                                                                                                                                                                                                                                                                                  broaches,
                                                                                                                                                                                                                                               cufflinks, etc.
                                                                                                                                                                                                             288—Kalgoorlie; carton gents clothes.
289—Kalgoorlie; carton ladys clothes.
                                                                                                                                                                                                             290—Kalgoorlie; 2 car rugs.
291—Kalgoorlie; 2 car rugs.
                                                                                                                                                                                                            291—Kalgoorlie; 2 car rugs.
292—Kalgoorlie; 5 pair sunglasses, 3 pairs glasses.
293—Kalgoorlie; 2 cot blankets.
294—Kalgoorlie; 1 Brownie Flash 2.
295—Kalgoorlie; 1 Instamatic Camera 50.
296—Kalgoorlie; 1 carton of shoes and boots, (9 pairs gents shoes and 12 pair ladys
                                                                                                                                                                                                                                                  shoes).
                                                                                                                                                                                                            shoes).
297—Kalgoorlie; 4 ladys cardigans.
298—Kalgoorlie; 1 carton of gents clothing.
299—Kalgoorlie; 1 foam cushion and 3 rugs.
300—Kalgoorlie; 1 yellow blanket, 2 rugs.
301—Kalgoorlie; 4 gents cardigans.
302—Mosman Park; 1 gents watch (working).
303—Fremantle; 1 gents watch, (working).
304—Welshpool; 1 gents watch, (working).
305—Welshpool; 1 gents watch (working, no band).
306—Perth: 1 ladys wristwatch (working).
   219—Perth; 1 ladys umbrella.
220—Perth; 7 ladys umbrellas (damaged).
   221—Perth; 1 ladys umbrella.
222—Perth; 7 ladys umbrella (damaged).
223—Perth; 1 ladys umbrella.
224—Perth; 1 level.
   225—Perth; 2 ladys umbrellas
226—Perth; 1 pair crutches.
                                                                                                                                                                                                             306—Perth; 1 ladys wristwatch (working). 307—Perth; 1 ladys watch (not working). 308—Perth; 1 Brownie camera. 309—Perth; quantity of jewellery.
   227—Perth; 1 carton sundry items.
228—Perth; 1 small axe, 1 hacksaw, file, spanner.
   229—Perth; 1 box of assorted jewellery.
230—Perth; 3 towels, 3 blankets.
   230—Perth; 3 towels, 3 blankets.
231—Perth; 1 Volkswagon wheel and tyre.
232—Perth; 1 bag of knitting and wool.
233—Perth; 1 bag sundry ladys clothing.
234—Perth; 3 airways bags, 2 shopping bags.
235—Perth; 1 bundle of, 4 file folders.
236—Perth; 1 carton of paper books comics.
237—Perth; 1 bundle of 5 bags—cases.
238—Perth; 1 shopping bag with overalls and
                                                                                                                                                                                                             310—Kallgoorlie; 1 ladys gold watch (working).
311—Perth; 1 Snappy camera.
312—Perth; 1 Camera Junior Brownie.
313—Withdrawn.
                                                                                                                                                                                                             314—Fremantle; 1 Camera Instamatic 25.
315—Perth; 1 Instamatic 50.
316—Perth; 1 Brownie camera in case.
317—Perth; 1 Kodak camera in case.
318—Perth; 1 tape recorder.
319—Perth; 4 handbags, 3 purses.
320—Kalgoorlie; 1 bundle of head harness and Bit.
321—Perth; 1 kindergarten case with toys.
322—Perth; 4 overnight bags.
323—Perth; 1 green sleeping bag.
324—Perth; 1 suitcase ladys clothes.
325—Perth; 1 one electric iron (Hot Point).
326—Midland; 1 suitcase gents clothing.
327—Perth; 1 plastic bucket containing, shower hat, eye makeup, bottle hair spray.
                                                                                                                                                                                                              314—Fremantle; 1 Camera Instamatic 25.
                                        aprons.
   aprons.
239—Perth; 1 carton various school books.
240—Perth; 1 bundle assorted cutlery.
241—Perth; 1 bundle assorted cutlery.
242—Meltham; 1 gents cycle.
243—Cottesloe; 1 gents cycle.
244—Perth; 1 gents cycle.
245—Perth; 1 boys cycle.
246—Perth; 1 girls cycle.
247—Perth; 4 bicycle wheels (needs repair) and handlehars
                                                                                                                                                                                                                                                  hat, eye makeup, bottle hair spray.
                                       handlebars
    248—Fremantle; 1 suitcase gents clothes.
249—Fremantle; 1 suitcase gents clothing
250—Geraldton; 1 suitcase gents clothing.
251—Geraldton; 1 box sundries.
252—Geraldton; 1 bag sundries ladys clothes.
                                                                                                                                                                                                               328—Perth; 1 carton of sundries.
                                                                                                                                                                                                              329—Perth; 3 new beach towels.
330—Perth; 1 parcel containing new shirt size 16½,
                                                                                                                                                                                                                                                    Polaroid land film pack, sketch book, book of paintings.
    253—Geraldton; 1 bag sundries ladys clothes.
253—Fremantle; 1 new Fridgedaire broiler grill.
254—Geraldton; 1 carton gents old clothes.
255—Geraldton; 1 carton ladys clothes.
256—Geraldton; 1 suitcase ladys, childs clothes.
257—Geraldton; 1 carton gents boots shoes (15
                                                                                                                                                                                                              331—Perth; 1 Prince Vanguard table lighter.
332—Perth; 1 suitcase, 1 cot mattress, 1 blanket
D/B, 6 towels.
                                                                                                                                                                                                              333—Perth; 4 Rosary beads.
334—Perth; 1 box containing gas lighter ladys
brooch and quantity jewellery.
                                       pairs).
     258—Geraldton; 1 carton sundries.
259—Fremantle; 1 carburetta for morris car.
260—Fremantle; 2 plastic clay sets modelling
                                                                                                                                                                                                                335—Perth; 1 Bundle belts.
336—Perth; 1 bundle belts.
337—Perth; 3 gents 1 ladys watch (needs repairs).
                                           (new).
                                                                                                                                                                                                                338—Geraldton; 1 gents watch (working).
     261—Geraldton; 1 single bed mattress (flock).
262—Bunbury; 1 carton sundries.
263—Bunbury; 1 carton ladys, gents and boys hats.
264—Bunbury; 1 carton assorted ladys and gents
                                                                                                                                                                                                                339—Perth; 1 gents watch (working).
                                                                                                                                                                                                               339—Perth; 1 gents watch (Working).
340—Perth; 1 gents watch (Timex).
341—Perth; 1 carton 12 pairs ladys footwear.
342—Perth; 1 carton gents boots and shoes.
343—Perth; cartons of ladies hats.
344—Perth; 1 coat (windbreaker).
345—Perth; 1 ladys overcoat.
346—Perth; 2 ladys coats.
347—Bunbury-Fremantle; 1 parcel chain links;
1 parcel washers.
                                          clothing.
      265—Bunbury; 4 umbrellas (slightly damaged).
     265—Bunbury; 4 umbrellas (signaly damaged).
266—Bunbury; 1 umbrella ladys.
267—Bunbury; 1 ladys umbrella.
268—Bunbury; 1 umbrella.
269—Bunbury; 1 umbrella.
270—Bunbury; 1 carton assorted clothing.
271—Bunbury; 2 travel rugs.
272—Bunbury; 1 snuggle rug, 1 zip bag, pair
thongs pair slibbers.
                                                                                                                                                                                                                                                     1 parcel washers.
                                                                                                                                                                                                                348—Perth; 1 carton sundries.
349—Perth; 1 child car coat, 2 gents rain coats.
350—Perth; 1 eight transistor.
                                                                                                                                                                                                               351—Perth; 4 gents umbrellas (slightly damaged).
352—Perth; 1 scrap metal "art"
353—Perth; 1 gents umbrella.
354—Perth; 4 gents umbrellas (damaged).
                                           thongs, pair slippers.
      273—Bunbury; 1 satchel of gents clothes.
274—Bunbury; 1 carton of gents clothes.
275—Bunbury; 1 carton of sundries.
```

```
355—Perth; 1 gents umbrella.
356—Perth; 1 wooden tool box.
                                                                                                                                                                                                                                                                                    68—Perth; 1 overnight bag gents clothes (old).
69—Perth; 1 suitcase gents clothes (good).
356—Perth; 1 wooden tool box.
357—Perth; 1 empty suit case.
358—Perth; 1 suitcase, 2 blankets sundry clothing.
359—Perth; 8 ozs log cabin skruseal tins.
360—Perth; 8 ozs log cabin skruseal tins.
361—Perth; 8 ozs log cabin skruseal tins.
362—Perth; 1 Smith pocket watch in leather case.
363—Perth; 1 Smith pocket watch.
                                                                                                                                                                                                                                                                                   69—Perth; 1 suitcase gents clothes (70—Perth; 1 suitcase gents clothes, 71—Perth; 1 suitcase gents clothing, 72—Perth; 1 suitcase gents clothing, 73—Perth; 3 rugs, 2 blankets, 74—Perth; 1 bag clothes pegs, 75—Perth; 4 airways bags, 76—Perth; 1 suitcase gents clothes, 77—Perth; 1 suitcase gents clothes.
364—Perth; 1 plastic bag of washing pegs.
365—Perth; Quantity of cutlery.
366—Perth; 1 bag of assorted purses.
                                                                                                                                                                                                                                                                                  77—Perth; 1 suitcase gents clothes.
78—Perth; 1 straw bag ladys clothing.
79—Perth; 1 hikers rucksack (almost new).
80—Perth; 1 carton gents clothing.
81—Perth; 1 trunk of ladys clothes.
82—Perth; 1 S.B. Viscose (100 per cent. blanket).
83—Perth; 1 S.B. Viscose (100 per cent. blanket).
84—Perth; 1 S.B. Viscose (100 per cent. blanket).
85—Perth; 1 pair S.B. Albany woollen blankets.
86—Perth; 1 carton ladys clothing.
87—Perth; 1 carton gents shoes 10 pairs.
                                                                                                                                                                                                                                                                                    77—Perth; 1 suitcase gents clothes.
367—Perth; 1 box of sundries.
368—Perth; 1 Hill's swim Pool.
                                                     "B" CATALOGUE 1968-1969.
           1—Perth; 1 suitcase of gents clothes.
2—Perth; 1 suitcase of ladys clothes.
3—Perth; 1 suitcase of gents clothes (old).
   3—Perth; 1 suitcase of gents clothes (old).
4—Perth; 1 suitcase of gents clothes.
5—Perth; 1 suitcase of gents clothes (old).
6—Perth; 1 suitcase of gents clothes (old).
7—Perth; 1 bundle of 4 rugs and blankets.
8—Perth; 1 case gents clothes.
9—Perth; suit case ladys clothes.
10—Perth; 1 bag gents under-clothes.
11—Perth; 1 alarm clock, gents toilet case.
12—Perth; 1 Kodak Starmite 2, and fiash bulbs.
13—Perth; 1 carton sundries.
14—Perth; 1 carton ladys and childrens clothes.
15—Perth; 3 blankets, 1 rug.
16—Perth; 1 soft suitcase, gents jacket, Gaberdine raincoat.
                                                                                                                                                                                                                                                                                   88-Perth; 1 carton gents thongs and sandals, 1
                                                                                                                                                                                                                                                                                                                              pairs.
                                                                                                                                                                                                                                                                                  89—Perth; 1 carton ladys shoes, 8 pairs. 90—Perth; 1 suitcase of gents clothes.
                                                                                                                                                                                                                                                                            90—Perth; 1 suitcase of gents clothes.
91—Perth; 1 bedside lamp.
92—Perth; 1 suitcase gents clothing.
93—Perth; 1 holder bag gents clothing.
94—Perth; 4 grey blankets.
95—Perth; 1 suitcase gents clothing.
96—Perth; 1 suitcase of gents clothes (old).
97—Perth; 1 empty soft suitcase.
98—Perth; 1 suitcase gents clothing.
99—Perth; 1 suitcase of gents clothing (old).
100—Perth; 1 electric sewing machine (Regina).
101—Perth; 1 suitcase gents clothing.
102—Perth; 1 parcel (blanket).
103—Perth; 1 suitcase gents clothing.
                                               raincoat.
     18—Perth; 1 suitcase of 2 blankets, 1 rug and 3
                                                towels.
    towels.

19—Perth; 1 suitcase gents clothing (old).

20—Perth 1 suitcase gents clothing (old).

21—Perth; 1 At/case gents clothes.

22—Perth; 1 suitcase gents clothing (old).

23—Perth; 1 concertina (by Wheatstone London).

24—Perth; 1 suitcase ladys clothes.

25—Perth; 1 suitcase, ladys.
                                                                                                                                                                                                                                                                          103—Perth; 1 suitcase gents clothing (old).
105—Perth; 1 suitcase gents clothing (old).
105—Perth; 1 bag 2 gents jackets.
107—Perth; 1 suitcase gents clothing.
108—Perth; 2 bags, 1 Gladstone (damaged).
109—Perth; 1 briefcase sundries.
110—Perth; 1 carton of kitchen ware.
111—Perth; 1 suitcase baby's clothes (good).
112—Perth; 1 suitcase gents clothes (old).
113—Perth; 1 suitcase, 2 blankets, 9 towels.
114—Perth; 1 suitcase gents clothes.
115—Perth; 1 suitcase gents clothes.
116—Perth; 1 d.b. blanket, 1 travelling rug.
117—Perth; 1 holdall gents clothes.
118—Perth; 1 ladys coat.
119—Perth; 2 gents gaberdine raincoats (good).
121—Perth; 2 gents gaberdine raincoats (good).
122—Perth; 2 alarm clocks (working).
123—Perth; 2 alarm clocks—glass broken on 1 (both working).
                                                                                                                                                                                                                                                                              104—Perth; 1 suitcase gents clothing (old).
     26—Perth; 1 steelnecked guitar.
27—Perth; 1 beauty case with articles of ladys
                                       clothing.
    28—Perth; 1 suitcase gents clothes.
29—Perth; 2 small gladstone bags.
30—Perth; 1 suitcase ladys clothes.
31—Perth; 1 holdall ladys clothes.
    32—Perth; 1 suitcase gents clothes.
33—Perth; 1 suitcase gents clothes (old).
34—Perth; 1 camera accessory bag with tripod and
                                               sundry gear.
   35—Perth; 1 suitcase gents clothes (old).
36—Perth; 2 travelling clocks (working).
37—Perth; 1 case gents clothes.
38—Perth; 10 pair gents boots—shoes.
  38—Perch; 10 pair gents poots—snoes.
39—Perth; 1 sleeping bag.
40—Perth; 1 suitcase and 1 travelling rug.
41—Perth; 1 suitcase gents clothes.
42—Perth; 1 carton crockery and kitchenware (good).
43—Perth; 1 bundle cutlery.
44—Perth; 1 Hanimatic Arcos True Focus Slide
                                                                                                                                                                                                                                                                         (both working).

124—Perth; 1 suitcase gents clothing.

125—Perth; 1 empty suitcase.

126—Perth; 1 gents cycle.

127—Midland; 1 case gents clothes.

128—Fremantle; 1 care gents clothes.

129—Geraldton; 1 carton 2 pillows.

130—Fremantle; 1 carton gents clothes.

131—Fremantle; 1 carton gents clothes.

132—Fremantle; 1 bag of gents clothes (old).

133—Fremantle; 1 bag of gents clothes (old).

135—Geraldton; 4 gray blankets (old).

135—Geraldton; 1 empty canvas bag.

136—Fremantle; 1 suitcase ladys clothes.

137—Fremantle; 1 carton ladys clothes.

139—Fremantle; 1 suitcase ladys clothes.

140—Geraldton; 1 suitcase gents clothes.

141—Mt. Magnet; 1 suitcase, 2 sheets.

Geraldton; 2 blankets.

142—Perth; 1 suitcase af gents clothing.
                                                                                                                                                                                                                                                                                                                               (both working).
  Projector (with quantity of slides).
45—Perth; 1 suitcase gents clothing (old).
46—Perth; 1 builders spirit level.
47—Perth; 1 suitcase ladys and babys clothes.
48—Perth; 1 overnight bag ladys clothes.
  49—Perth; 1 case gents clothes.
50—Perth; 1 case gents clothes.
51—Perth; 1 pair single bed blankets, 1 travelling
  rug. 52—Perth; 1 "Servix" tape recorder (battery
                                            operated).
  53—Perth; 1 overnight bag.
54—Perth; 1 camp stretcher (almost new).
55—Perth; 1 camp stretcher (almost new).
56—Perth; 1 bag of ladys clothes.
                                                                                                                                                                                                                                                                         Geraldton; 2 blankets.

142—Perth; 1 suitcase ladys clothing.

143—Perth; 1 suitcase of gents clothing.

144—Perth; 2 travel rugs, 1 blanket.

145—Perth; 1 bag of gents clothing.

146—Perth; 1 travelling rug, 1 sleeping bag.

147—Perth; 1 suitcase old clothes.

148—Perth; 1 suitcase gents clothing.

149—Perth; 1 bag of patons wool (1lb. 140z.),

sugar and spice.

150—Perth; 1 bag of Sir-Dur Candy twist wool

(1lb. 2.40z. Sultana).

151—Perth; 1 bundle 3 blankets.
 56—Perth; 1 bag of ladys clothes.
57—Perth; 1 Hoover steam, dry iron.
58—Perth; 1 cream whipper attachment.
59—Perth; 1 At/case of sundries.
60—Perth; 1 suitcase of gents working clothes.
61—Perth; 1 Gladstone bag boys clothes.
62—Perth; 2 blankets.
63—Perth; 12 assorted razors.
64—Perth; 15 assorted razors.
65—Perth; 15 assorted razors.
66—Perth; 1 ladies umbrella,
67—Perth; 1 suitcase clothing (ladys and gents).
```

152—Perth; 1 suitcase gents clothes (old). 153—Perth; 1 zip case damaged. 154—Perth; 2 gents coats. 155—Perth; 2 dozen razors. 156—Perth; 1 carton clothing. 223—Perth: 1 plastic box. 3 car tidys. 2 toothbrush racks. 224—Perth; 1 plastic box, 3 car tidys, 2 toothbrush racks. 225-Perth; 1 dozen combs, 2 toothbrush racks in 157-Perth; 1 suit case of gents clothes. plastic box. 158—Perth; 1 concertina. 226-Perth; 1 dozen combs, 2 toothbrush racks in 159—Perth; 5 pairs sun glasses. plastic box. 160-Perth; 8 pairs lady's/gents spectacles in 227—Perth; 1 box, 4 car tidy's. cases. 228-Perth; 1 box, 3 toothbrush racks, 1 dozen 161-Perth; 9 spectacle cases. combs. 162—Perth; 1 case of gents clothes. 229-Perth; 1 box, 2 car tidy's, 2 toothbrush racks, 163—Perth; 1 carton 5 pairs gents pyjamas. 1 dozen combs. 164—Perth; 1 carton gents pyjamas and shirts. 230—Perth; 1 box, 3 car tidy's, 2 toothbrush racks, 1 dozen combs. 165—Perth; 1 bag of gents clothes. 166—Perth; 1 O/N bag gents clothes. 167—Perth; 1 small plastic bucket with (West-Clock alarm, 4 petrol lighters, pair "C" CATALOGUE 1968-1969. 1-Perth; 1 sleeping bag. scissors.). 2-Perth; 1 rucksack clothing and plastic water 168—Perth; 2 bags, 1 brief case, 1 Gladstone bag. container. 169-Perth; 1 suitcase gents clothes. 3—Perth; 1 soft suitcase gents clothes (good). 170-Perth; 1 carton gents clothes. 4-Perth; 1 folding camera, new pair bathers, 1 171—Perth; 1 suitcase two rugs, 1 quilt. travelling rug. 172—Perth; 1 tie, 3 blankets. 5—Perth; 1 suitcase ladys—gents clothes (old). 173—Perth; 1 suitcase gents clothes (old). 6-1 bag l adytscoeshl.s 174—Perth; 1 sleeping bag. 6-1 bag ladies clothes. 175—Perth; 1 Willow foam cooler. 7-1 bag sundry clothes. 176—Perth; 1 suitcase gents clothes. 8-1 case gents clothing (old). 177—Perth; 1 carton gents clothes. 9-Perth; 1 bundle of 3 blankets, 1 rug, 1 pair 178—Perth; 2 blankets. sheets. 179—Perth; 2 Nylon hammocks 24in. and 33in. 10—Perth; 1 carton kitchen, chinaware. 180-Perth; 2 Nylon hammocks 24in. and 33in. 11-Perth; 1 carton assorted clothes. 181—Perth; 2 Nylon hammocks 24in. and 33in. 12—1 carton  $\frac{1}{2}$  doz. L.P. Records, some clothing. 182—Perth; 2 Nylon hammocks 24in. and 33in. 13—Perth; 1 carton assorted books. 183-Perth; 2 Nylon hammocks 24in. and 33in. 14—Perth; 1 suitcase of boy's and girls clothes. 184-Perth; 2 Nylon hammocks 24in, and 33in. 15—Perth; 1 wicker cot with assorted clothes. 185-Perth; 2 Nylon hammocks 24in, and 33in. 16—Perth; 1 att. case, writing pads, school books. 186-Perth; 2 Nylon hammocks 24in. and 33in. 17-Perth; 1 holdall of gents clothing. 187-Perth; 1 case gents clothes. 18—Perth; 1 suitcase of gents clothing. 189-Perth; 1 bag lady's clothes. 19—Perth; 1 carton of 3 blankets S/B (very good). 188-Perth; 1 Sunbeam Shavemaster. 20-Perth; 1 carton sundry clothing. 190—Perth; 2 blankets. 21-1 case of gents working clothes. 191-Perth; 1 bag lady's clothes. 22-Perth; 1 camp stretcher. 192—Perth; 1 haversack of assorted tools. 23-Perth; 1 carton old clothes. 193—Perth; 2 overcoats, 1 zip jacket. 24—Perth; 1 carton shirts, towels, bathers. 194-Perth; 1 carton gents clothes. 25—Perth; 1 shopping basket of sundries. 195—Perth; 1 suitcase gents clothes. 26-Perth; 1 carton ladies clothes. 196-Perth; 1 pair flippers, snorkle and goggles. 27—Perth; 1 carton ladies clothes. 197—Perth; 1 leather writing case, gents toilet 28—Perth; 3 gents overcoats, 1 Lumber jacket, 1 case. Gaberdine raincoat. 198-Perth; 1 gents Timex watch (no band). 29-Collie; 1 iron bar. 199—Perth; 1 carton gents clothes. 30—Perth; 1 suitcase sundry gents clothes. 200—Perth; 1 sleeping bag. 31—Kalgoorlie; 1 x 75 gallon water tank. 201—Perth; 1 suitcase gents clothes (old). 32-Kalgoorlie; 1 suitcase of rock specimens and 202—Perth; 2 blankets. miscellaneous. 203—Perth; 1 S/B mattress. 33-Manjimup; 1 carton gents clothes (account 204—Perth; 1 S/B mattress (rally wool), 1 pillow. Ash). 205—Perth; 2 Nylon hammocks 24in. and 33in. 34—Manjimup; 1 bag bedding (account Ash). 206—Perth; 2 Nylon hammocks 24in. and 33in. 35-Manjimup; 1 suitcase old clothing (account 207-Perth; 2 Nylon hammocks 24in. and 33in. Ash). 36—Geraldton; 1 carton of old clothes (gents). 208-Perth; 2 Nylon hammocks 24in. and 33in. 209-Perth; 2 Nylon hammocks 24in. and 33in. 37-Geraldton; 1 tool box. 210-Perth; 2 Nylon hammocks 24in. and 33in. 38—Fremantle; 3 blankets, 1 pair sheets. 39—Esperance; 1 childs trike (account Hay). 211-Perth; 2 Nylon hammocks 24in. and 33in. 212-Perth; 1 Nylon hammock 33in. 40-Fremantle; 1 bassinette. 41—Coolgardie; 1 tool box containing 1 saw, hack-213-Perth; 1 Nylon hammock 33in. saw, large jemmy, 2 screw drivers, 2 files, 214—Perth; 1 Nylon hammock 33in. 1 oil stone, 1 plumb bob, 1 scriber, 2 215-Perth; 1 Nylon hammock 33in. chisels, 4 wood drills, 1 pump (account 216—Perth; 1 dozen woolholders Thumoek). 217—Perth; 1 dozen woolholders 42—Coolgardie; 2 blankets, 1 jack plane (account 218—Perth; 1 dozen woolholders. Thumoek). 43—Geraldton; 1 suitcase old clothing (account 219—Perth; 1 dozen combs, 2 toothbrush racks. 220—Perth; 1 dozen combs, 2 toothbrush racks. Jennette). 44—Kalgoorlie; 1 suitcase gents clothing, 2 blan-221—Perth; 1 dozen combs, 2 toothbrush racks. kets (account Dukul).

222—Perth; 1 dozen combs, 2 toothbrush racks.

(4)--61626

- 45—Kalgoorlie, 1 pair of spurs and stock whip (account Dukul).
- 46—Albany; 1 suitcase gents clothing (account Watson).
- 47-Narembeen; 1 tin Pabco white vinylfiex (account Gilbert).
- 48—Narembeen; 1 tin Pabco white vinylfiex (account Gilbert).
- 49—Fremantle; 1 bag containing 5 towels (account Burke).
- 50-Katanning; 1 CBM Fire extinguisher (new) (account Daniels).
- 51—Katanning; 1 CBM Fire extinguisher (new) (account Daniels).
- 52-Three Springs; 1 carton gents clothing (account D. Roe).
- 53—Fremantle; 1 bundle of 4 blankets (account Ericson).
- 54-Northam; 1 pusher.

# "C" CATALOGUE 1968-1969.

- 55—Kalgoorlie; Revlon 2 Supersealers, 2 N.B. cream, 2 C.C. Removers, 1 Quick Dry, 1 4 oz Acqua Lotion, (for the Manicurist) (account Cornock).
- 56-Kalgoorlie; 1 carton boys clothing.
- 57—Kalgoorlie; 1 bouncinette (account Davies).
- 58—Kalgoorlie; 1 plastic bowl and bird cage (account Davies).
- 59-Kalgoorlie; 1 carton kitchen utensiles (account Kielly).
- 60-Kalgoorlie; 1 carton gents old clothes (account Filipaic).
- 61—Kalgoorlie; 1 suitcase gents working clothes (account Merrysere).
- oorlie; 1 carton alarm clock, fiask (VaccO) sundry items (account Merry-62—Kalgoorlie; fiask sere).
- oorlie; 1 suitca (account Long). 63—Kalgoorlie; suitcase of gents clothes
- 64—Kalgoorlie; 1 bed end (S.B.) (account Rich).
- 65—Kalgoorlie; 1 carton China and kitchenware (account Anderson).
- 66-Kalgoorlie; 1 steel frame (account Sharland).
- 67-Perth; 1 box books.
- 68—Perth; 1 trunk ladys clothes.
- 69—Mullewa; 1 carton of paints (account Wilmot).
- 70—Mullewa; 1 carton of kitchenware.
- 71—Perth; 1 tail pipe.
- 72—Kalgoorlie; 1 bundle native spears (account Osborne).
- 73—Merredin; 1 carton guitar (new) (account Oresic).
- 74—Perth; 1 carton sundry ladies clothes.
- 75—Perth; 1 carton kitchen utensils (account Kaddy).
- 76-Perth; 1 gents 3 speed bicycle.
- 77—Fremantle; 1 ladies bicycle.
- 78—Esperance; 1 Hoover electric washing machine (working) (account Ridley).
- 79—Kalgoorlie; 1 carton of sundries (account Holmes).
- 80—Kalgoorlie; 1 canvas bag effects (account Melmes).
- 81—Manjimup; 1 child comb swing (account Dawson).
- 82---Mt. Magnet; 1 bundle mattress (account Phillips).
- 83—Bunbury; 1 carton children's toys (account Coglan).
- 84—Bunbury; 1 electric Phillips, radio (account Coglan).
- 85—Bunbury; 1 child's toys pusher (account Coglan).
- 86—Bunbury; 1 plastic bath containing baby clothes, blanket and (account 1 Coglan).
- 87—Bunbury; 1 dollies pram (account Coglan).

- 88-Bunbury; 1 baby's dinkey chair (accour Coglan).
- 89—Bunbury; 1 cot, mattress and 2 pillows (ac count Coglan).
- 90—Bunbury; 1 photo—hobby outfit (accoun Coglan).
- 91—Kalgoorlie; 3 blankets.
- 92—Kalgoorlie; 1 suitcase gents clothing (ac count Thompson).
- 93—Perth; 1 x 50 gallon wine keg.
- 94-Kalgoorlie; 2 alarm clocks (account Dume

### "D" CATALOGUE 1968-1969.

- 1—Adelaide; 1 bag of clothing (account Steiner)
- 2—Sydney; 1 carton containing 1 coat, 1 jumpe (account Gibson).
- ney; 1 carton clothing and sundric (account Sherwood). –Sydney;
- 4—Copley; 1 tea chest containing Silver Plate
  Candelabra, "Raleigh" Stainless tra;
  Can-o-mat, 2 ornamental table lamps (
  broken), 1 blanket, 1 old 8-day clockNew Haven, extension leads, set kitche
  cannisters (account Anderson).
- 5—Copley; chest containing quantity of books, sets spurs, 38 L.P. records, telescopic gu sight 4 x 2 (Nico Sterling New), 1 ammun ition gun belt, 2 teddy bears, sundrie (account Anderson).
- (account Anderson).

  6—Copley; 2 cartons containing 52 lb cartons (
  Omo, 5 cartons Sunlight soap, toilet roll, steelwool, pair of oven mitts, Sabco toilet brush and tidy, sundry clothing, 3 whip 1 electric iron 32 volts, 1 Salta family scale boomerangs, woomera, 1 blanket, 1 laundt basket, 1 Custalloy (new) 14 x 12, 2 single bed spreads 1 foam filled, 1 double be spread (account Anderson).
- 7—South Brisbane; 1 carton of curtains; 1 to gramophone (account Turnbull).
- South Brisbane; 1 carton containing 4 D/ sheets and 1 bed spread (account Turn bull).
- 9—South Brisbane; 1 carton containing 4 towel sundry linen, quantity of plastic pich ware, toys and artificial flower (account to the containing 4 towels). Turnbull).
- 10-South Brisbane; 1 carton containing record (account O'brien).
- 11—Pt. Augusta; 1 suitcase containing clothing an sundries, 1 bed side lamp, 1 steam and di iron (account Willis).
- 12—Pt. Augusta; 1 bag of sundries (account Willis
- 13-Adelaide; 1 suitcase sundry clothes (accour Risebury).
- 14—Sydney; 1 folding lolabout (account Joyner).
- 15—Sydney; 1 guitar (account Harvat).
- 16-Spencer Street; 1 pusher (account Rickersley
- 17—Adelaide; 1 suitcase caps (account Hinze).
- 18—Sydney; 1 carton sundry clothes, curtain clock, camera (account Hearshaw).
  19—Sydney; 1 suitcase childrens books (accour
- Hearshaw).
- 20-Cairns; 1 suitcase clothing (account S. Holz 21—Goulburn; 1 suitcase clothing (account Tr cent).
- 22—Adelaide; 1 suitcase containing ladys and geni clothing, 1 Hot Point electric iron (account Western).
- 23-Rawlina; 1 suitcase working clothes (accour Darby).
- 24—Frankston; 1 empty suitcase (account Miller -Adelaide; 1 suitcase containing gents clothe
- (account Annear). –Copley; 1 suitcase linen and sundry bool (good) (account Anderson).
- 27—Copley; 1 suitcase linen (good) (accour Anderson).
- 28—Adelaide; 1 surfboard (account Van Drager 29—Riverstone; 1 carton projector (8 mm) (account Whitehead).

# STATE TENDER BOARD OF WESTERN AUSTRALIA.

# Accepted Tenders.

Schedule No.	Contractor	Particulars	Department Concerned	Rate
834A/68	Northampton Road Transport	Cartage of General Battery Supplies during the period from 5th June, 1969, to 31st	Mines	Details on application
879A/68	Western Australian	December, 1969 as specified Supply of 58 Open High Side Bogie Wagons	W.A.G.R	\$8,410 each
885A/68	Govt. Railways The SKF Ball Bearing	as specified Supply of 1,712 Axleboxes, Roller Bearings	W.A.G.R	\$66.05 each
900A/68	Co. (Aust.) Pty. Ltd. Bradford Kendall	and Associated Fitting as specified Supply of 428 Bogies as specified	W.A.G.R	\$843.80 each, f.o.r. South Fremantle
964A/68	Limited Email Limited	Supply of two, 144 MVA Reconnectable	S.E.C	Details on application
969A/68	Western Australian	Step-Up Transformers as specified Supply of Seven Brakevans as specified	W.A.G.R	\$20,750 each, f.o.r. Midland Workshops
16A/69 108A/69	Govt. Railways Bradshaws Pty. Limited Email Ltd	Supply of 8 in., 10 in. and 12 in. Water	W.A.G.R M.W.B	Details on application Details on application
116A/69	Murray Autoclaves	Meters as specified Supply of two sets of Frames, Tracks and	P.W.D	Details on application
143A/69	Pty. Limited Prestige Motors Pty.	Guides for Wheel Gates as specified Supply of four Toyota Utilities as specified	W.A.G.R	\$3,240 each
	Limited Lynas Motors	under Item 1 Supply of an 8 ton Motor Truck as specified	W.A.G.R	\$5,285
152A/69	Bosich Motor Body	under Item 2 Supply of two Tandem Axle Low Loaders	M.R.D	\$8,200 each
	Works Pty. Limited Skipper Bailey Truck	as specified under Item 1 Supply of two Commer Cabs and Chassis as	M.R.D	\$7,345 each
160A/69	Centre Chamberlain Industries	specified under Item 2 Supply of a Chamberlain 354 Tractor as	M.R.D	\$6,626
194A/69	Pty. Limited BP Australia Limited	specified Supply of Lubricating Sump Oil for "L"	W.A.G.R	Details on application
169A/69	Mobil Oil Aust. Limited	Class Locomotives as specified Supply of Distillate Fuel during the period from 1st July, 1969, to 30th June, 1970,	W.A.G.R	\$27.11 per long ton
169A/69	The Shell Co. of Aust. Limited	as specified under Item 1a Supply of Distillate Fuel the period from 1st July, 1969, to 30th June, 1970, as	W.A.G.R	\$28.90 per ton
168A/69	Chemical Industries (Kwinana) Pty. Limited	specified under Item 2a Supply of Liquid Chlorine during the period from 5th June, 1969, to 28th February, 1970, as specified under Item 1A	M.W.B	\$235 per ton
	Imperial Chemical Industries of Australia	Supply of Liquid Chlorine during the period from 5th June, 1969, to 28th February, 1970 as specified under Item 1B		20.6 cents per lb
187A/69 195A/69	Baravan Productions O. T. Lempriere &	Supply of Caravans as specified Supply of 10 tons of Ingot Tin as specified	Lands and Surveys W.A.G.R	Details on application Details on application
227A/69	Company Ltd. Ruttico Wood Merchants	Supply of Firewood during the period from 1st July, 1969, to 30th June, 1970, as specified	Various	Details on application
233A/69	Frossos Bros	Making and Triuming of Uniforms during the summer 1969–1970 and winter 1970 as specified	Police	Details on application
249A/69	Clark Equipment Aust. (Dist.) Pty.	Supply of a Michigan Tractor Shovel as specified	M.W.B	\$12,967
253A/69	Limited Auto Quarries Pty.	Supply of Crushed Rock Screenings as specified	M.R.D	Details on application
260A/69	Limited Cigarette Distributors	Supply of Tobacco during the period from 1st July, 1969, to 30th June, 1970 as specified	Mental Health Services	Details on application
283A/69	Swan Quarries Limited		M.R.D	Details on application
230A/69	R. F. Burns	Purchase and Removal of Chamberlain Chieftan Front End Loader (Depart-	M.R.D	\$441.50
274A/69	J. Lussick	mental No. MRD 650) Purchase and Removal of a Falcon Standard	P.W.D	\$505
289A/69	M. G. McKay	Station Wagon (Registered No. WAG	P.W.D	\$510
290A/69	M. G. Osmond	Purchase and Removal of a Holden HR	P.W.W.S	\$528
301A/69	Soltoggio Bros		M.R.D	\$640
302A/69	Soltoggio Bros	Pitt Vibrating Roller (Departmental No.		\$418
305A/69	and	MRD 501) Purchase and Removal of Miscellaneous equipment	Mines	Details on application
310A/69	Swan River Saud & Dredging Co. N. & M. Outram		M.R.D	\$1,286.90

# STATE TENDER BOARD OF WESTERN AUSTRALIA-continued.

Tenders for Government Supplies

Date of Advertising	Schedule No.	Supplies Required	Date Closi	
1969			196	: :0
Mar. 21	193A, 1969	Two Fixed Wheel Gates—Ord Irrigation Project	June	-
May 20	333A, 1969†	TITLE A TENTON OF THE STATE OF		
May 23	349A, 1969	O C C T TO TENTE	June	
May 30	357A, 1969	TT TT TO TO TO CO	June	
June 6	371A, 1969	Daniel Warner I. I.	June	
June 6	372A, 1969	TT 'C. AFTT C	June	
June 6	378A, 1969	C 7: m	June	
June 6	000 1 7000	Defrigance and Ohilled Water Dlant	June	
June 6	0071 7000	Dadie and Dahlis Address Thereinsent	June	
June 6			June	
June 6		1 200 Tympolial Callan Ditaman Comer Dlant		
	390A, 1969		June	
May 16	314A, 1969†		June	
May 30	362A, 1969		June	
May 30	370A, 1969		June	
June 6	380A, 1969	Steam Heated Kitchen Equipment	$\operatorname{June}$	
June 6	391A, 1969		June	26
Apr. 24	267A, 1969		July	3
May 9	295A, 1969†		July	3
May 23	334A, 1969		July	3
May 30	361A, 1969		July	10
June 13	393A, 1969†	Locomotive and Car and Wagon Tyres	July	10
June 13	394A, 1969†	Wheels for Railcars	July	10
June 13	399A, 1969	D Paris and M. W. D.	July	10
June 13	400A, 1969	1 22 0° 0° 1° 1° 1° 1° 1° 1° 1° 1° 1° 1° 1° 1° 1°	July	10
May 16	315A, 1969†	0 3 # 35774 30 0 /0 0 1 77 0 /3 # # 0 0 0 77 1 0 0	yy	
	,,	Station. S.E.C. Specification 51/K. Documents chargeable at \$4 first		
		issue and \$2 each subsequent copy	July	17
May 16	324A, 1969		July	17
May 23.	347A, 1969	THE TOTAL TOUR TRANSPORT OF THE PARTY OF THE	July	$\frac{1}{24}$
May 30	358A, 1969†	lo lo coccuso Trains en ra en la companya de la companya della com	ошу	44
Luj 00		Station. S.E.C. Specification 52/K. Documents chargeable at the rate of		
			July	31
		\$4 first issue and \$2 each subsequent copy	July	91

The Manager
W.A. Government Tourist Bureau
128 King Street,
Sydney, N.S.W. 2000.

The Manager
W.A. Government Tourist Bureau
2 Royal Arcade,
Melbourne, Victoria. 3000.

# For Sale by Tender

Date of Advertisin	Sched	ule No.	For Sale	Date Closi	
1969				196	39
May 30	351A, 1	969	Mosaic Floor Tiles—Geraldton	June	
May 30	352A, 1	969	Landrover Utility (WAG 1644)—Derby	June	
June 6	354A, 1		Lincoln Welder (P.W. 360)—Re-called	June	
May 30			Launch Patrol Vessel "Silver Gull"—Mandurah	June	
May 30	367A, 1	969	Firearms	June	
May 30	368A, 1	969	Morris Steam Locomotive Jib Crane (P.W. 6), Wyndham	June	
June 6	373A, 1	969	Pumping Plant (MRD 473)	June	
June 6	374A, 1	969	Stalker 4 in. Pumping Plant (PW 142)	June	
June 6	375A, 1	969	Finsbury 2 in. Pumping Plant	June	
June 6	382A, 1	969	Monorail Transporter (PW 6)	June	19
June 6	383A, 1	969	Johnson 3 in. Sludge Pump (PW 193)	June	19
June 6	384A, 1		Motor Vehicles (25 only)	June	
June 6	376A, 1		Holden Station Sedan (WAG 1366)—Wyndham	June	
June 6	377A, 1		Holden Utility (WAG 5963)—Derby	June	
June 6	385A, 1		Bedford Caravan (WAG 3015)	June	
June 6	387A, 1		Miscellaneous parts (for Dozers, Graders, F.E. Loaders etc.) and sundry equip-	June	
			ment—Wyndham		
June 6	388A, 1		Atlas Copco Air Compressor (PW 136)—Derby	June	26
June 6	392A, 1		Jaques Crusher (PW 8)	June	
June 13	395A, 1		Motor Vehicles—M.W.B	June	
June 13			1968 Ford Falcon Sedan (UB 1876)	June	
June 13			30 cwt. Bedford Truck (WAG 9247)—Wyndham	July	
June 13			Malcolm Moore Multi Wheel Roller (PW 9)—Derby	July	
			,,,		

<sup>\*</sup> Documents available from Agent General for W.A., 115 The Strand, London, W.C. 2.
† Documents available for inspection only at W.A. Government Tourist Bureau Offices, Melbourne and Sydney.

Tenders addressed to the Chairman, State Tender Board, 74 Murray Street, Perth, will be received for the abovementione supplies until 10 a.m. on the dates of closing.

Tenders must be properly endorsed on envelopes otherwise they are liable to rejection.

Tender forms and full particulars may be obtained on application at the Tender Board Office, 74 Murray Street, Perth.

No Tender necessarily accepted.

COMPANIES ACT, 1961-1966. (Section 260 (2).)

Notice of Meeting of Creditors of M. & D. J. Bossie Pty. Ltd.

NOTICE is hereby given that pursuant to section 260 (2) of the Companies Act, 1961-1966, a meet-of creditors of M. & D. J. Bossie Pty. Ltd., will be held at the Builders' Exchange, 37 Havelock Street, West Perth, 6005, on Thursday 26th June, 1969, at 10.30 a.m.

Dated at Perth this 9th day of June, 1969.

M. BOSSIE,

Director.

(Melsom, Wilson & Partners, 2nd Floor, Atlas Building, 8 Esplanade, Perth, W.A. 6000.)

> COMPANIES ACT, 1961-1966. (Section 254 (2).)

> > Notice of Resolution.

Claremont Districts Theatres Pty. Ltd.

To The Registrar of Companies:

AT the Extraordinary General Meeting of Shareholders of Claremont Districts Theatres Pty. Ltd. duly convened and held at Chartwell, 30 Ord Street, West Perth on Wednesday Fourth, June, 1969 the following resolution was duly passed as a special resolution:

Resolution that the Company be wound up voluntarily and that William Harold Duirs be and is hereby appointed Liquidator.

Dated this 10th day of June, 1969.

R. A. E. CONWAY, Director.

COMPANIES ACT 1961-1966. (Section 272 (2).)

Bentley Constructions Pty. Limited (in Liquidation).

NOTICE is hereby given that the final meeting of NOTICE is hereby given that the final meeting of Shareholders of Bentley Constructions Pty. Limited (in Liquidation) will be held at 98 Smith Street, Perth on Wednesday 16th July, 1969 at 4.00 p.m. for the purpose of receiving the liquidators's statement showing how the winding up has been conducted and the property has been disposed of and to receive any explanation thereof.

Dated at Perth this 9th day of June, 1969.

C. F. GOOCH, Liquidator.

COMPANIES ACT 1961-1966. (Section 272 (2).)

D.W. Construction Pty. Limited (in Liquidation).

NOTICE is hereby given that the final meeting of Shareholders of D.W. Construction Pty. Limited (in Liquidation) will be held at 98 Smith Street, Perth on Wednesday 16th July 1969 at 4.00 p.m. for the purpose of receiving the liquidators' statement showing how the winding up has been conducted and the property has been disposed of and to receive any explanation thereof.

Dated at Perth this 9th day of June, 1969.

C. F. GOOCH, Liquidator.

COMPANIES ACT 1961-1966. (Section 272 (2).)

T.V. Snows Pty. Limited (in Liquidation).

NOTICE is hereby given that the final meeting of Shareholders of T.V. Snows Pty. Limited (in Liquidation) will be held at 98 Smith Street, Perth on Wednesday 16th July 1969 at 4.00 p.m. for the purpose of receiving the liquidators' statement

showing how the winding up has been conducted and the property has been disposed of and to receive any explanation thereof.

Dated at Perth this 9th day of June, 1969.

C. F. GOOCH Liquidator.

COMPANIES ACT 1961-1966.

Associated Traders Pty. Ltd. (in Voluntary Liquidation).

NOTICE is hereby given that a Final General Meeting of members will be held at the office of O. L. Haines & Company, 89 St. George's Terrace, Perth, on Friday the eleventh day of July, 1969 at 4 p.m. to consider the final account showing how the winding-up has been conducted and the property of the Company disposed of.

Dated at Perth this 5th day of June, 1969.

R. H. JONES, Liquidator.

COMPANIES ACT 1961-1966.

The York Flour Milling Co. Ltd. (in Voluntary Liquidation).

NOTICE is hereby given that a Final General Meeting of members will be held at the office of O. L. Haines & Company, 89 St. George's Terrace, Perth on Friday the eleventh day of July, 1969, at 3.30 p.m. to consider the final account showing how the winding-up has been conducted and the property of the Company disposed of.

Dated at Perth this 5th day of June, 1969.

R. H. JONES, Liquidator.

## TRUSTEES ACT, 1962.

Notice to Creditors and Claimants.

CREDITORS and other persons having claims (to which Section 63 of the Trustees Act 1962 relates) in respect of the Estates of the undermentioned deceased persons are required by The Perpetual Executors Trustees and Agency Company (W.A.) Limited, of 89 Saint George's Terrace Perth to send particulars of their claims to the Company by the undermentioned data after which data the by the undermentioned date after which date the said Company may convey or distribute the assets having regard only to the claims of which the Company then has notice.

Martin, Laura Violet, late of 78 Goddard Street, Lathlain Park, widow. Died between 1/10/1968 and 3/10/1968. Last day for claims 18/7/1969.

Anderson, James Alphonse Henry, late of 147 Moulden Avenue, Mount Yokine, retired farmer. Died 8/2/1969. Last day for claims 18/7/1969.

Boyd, Angus Colvin, late of 183 West Road, Bassendean, retired male nurse, died 6/3/1969. Last day for claims 18/7/1969.

Perry, Reuben John, late of 11 Linden Gardens, Floreat Park, retired builder. Died 23/3/1969. Last day for claims 18/7/1969.

Stone, Judith Evelyn, formerly of Ascot Vale, Victoria and of Geraldton, late of Kojonup, widow. Died 26/4/1967. Last day for claims 25/7/1969.

Dated at Perth this 10th day of June, 1969. The Perpetual Executors

Trustees and Agency Company (W.A.) Limited, N. SNELL, Acting Manager.

## TRUSTEES ACT, 1962.

Notice to Creditors and Claimants.

CREDITORS and other persons having claims (to which section 63 of the Trustees Act relates) in respect of the estates of the undermentioned deceased persons are required to send particulars of their claims to me on or before the respective dates shown hereunder after which dates I may convey or distribute the assets, having regard only to the claims of which I then have notice.

Dated the 13th day of June, 1969.

A. E. MARSHALL, Public Trustee, 547 Hay Street, Perth.

- Name; Address and Occupation; Date of Death; Last Date for Claims.
- Aubery, Kay Margaret; 282 Morley Drive, Dianella, spinster; 31/12/68; 28/7/69.
- Billings, William Thomas; Sunset Hospital; pensioner; 18/1/69; 14/7/69.
- Blake, Kathleen Mary Ellen; Fairhill Hospital, Stirling Street, Fremantle, widow; 1/4/69; 28/7/69.
- Blythe, Albert Ogilvy; 40 Morley Street, Maddington, retired lighthouse keeper; 17/8/68; 28/7/69.
- Buckley, Ruby Margaret; late of Kalannie, widow; 8/5/69; 21/7/69.
- Burgess, Raymond James; 52 Hobbs Avenue, Como, cellarman; 5/5/69; 28/7/69.
- Cruikshank, George Hyden; late of Mukinbudin, farmer; 8/5/69; 21/7/69.
- Farmer, Amelia; 139 Harbourne Street, Wembley, widow; 27/5/69; 21/7/69.
- Fraser, William; Sunset Hospital, Nedlands, pensioner; 18/5/69; 28/7/69.
- Gray, Anna Bella; 128 Davis Street, Boulder, widow; 29/3/69; 21/7/69.
- Harvey, Arthur Edward; 145 Coode Street, Como, retired land dealer; 7/3/69; 28/7/69.
- Kandy, Agnes; late of Broome, pensioner; 20/11/68; 14/7/69.
- McCrackan, Theodore James; late of Wickepin, retired electrical engineer; 20/5/69; 21/7/69.
- Matthews, Richard Henry Edmund; 30 Boulton Street, Dianella, engineer; 10/12/68; 28/7/69.
- Miller, Laurence Richard; 36 Clara Street, Gosnells, National Serviceman; 27/12/68; 28/7/69.
- Minderoo, Woggi; late of Onslow, pensioner; 28/1/69; 14/7/69.
- Neill, Agnes; Alfred Carson Hospital, Claremont, widow; 26/4/69; 28/7/69.
- O'Connor, Francis Patrick; 7 Ruby Street, North Perth, W.A.G.R. employee; 27/4/69; 28/7/69.
- Underwood, Florence Kathleen; formerly of Beacham Crescent, Medina, late of Fremantle Hospital, Fremantle, married woman; 27/4/69; 28/7/69.

# PUBLIC TRUSTEE ACT, 1941-1968.

NOTICE is hereby given that pursuant to Section 14 of the Public Trustees Act, 1941-1968, the Public Trustee has elected to administer the estates of the undermentioned deceased persons.

Dated at Perth the 13th day of June, 1969.

A. E. MARSHALL, Public Trustee, 555 Hay Street, Perth.

- Name of Deceased; Occupation; Address; Date of Death; Date Election filed.
- Andrews, Muriel Georgina; married woman; Cottesloe; 7/2/69; 16/5/69.
- Parker, Mervyn James; station hand; Carnarvon; between 17th and 18th April, 1968; 16/5/69.
- Sexton, Robert Edwin; grader driver; South Perth; 15/1/69; 16/5/69.
- Betts, Arthur; retired clerk; Subiaco; 6/12/68; 30/5/69.
- Hetherington, Robert Young; retired miner; late of Collie; 13/5/68; 21/5/69.
- Schrei, Andros; railway employee; late of Northam; 21/12/68; 21/5/69.
- Porter, Thomas; labourer; late of Gosnells; 24/12/68; 21/5/69.

- Davey, Ian Francis Drake; carpenter; late of Shenton Park; 27/8/68; 23/5/69.
- Burfoot, Maud Mary; married; late of Balga; 5/9/68; 23/5/69.
- Marson, Sydney Stuart; retired postal employee late of Manning; 8/1/69; 23/5/69.
- Hobbs, Annie Josephine; widow; late of Mandurah, 22/7/68; 23/5/69.
- Rankin, James Forbes; tally clerk; Fremantle 7/1/69; 15/5/69.
- Parolo, Antonio; retired miner; Boulder; 30/9/68 15/5/69.
- Moment, Terence Albert; apprentice painter 27/5/68; 15/5/69.
- Merton, Jack Brotherton; welder; Finucane Island; 17/1/69; 15/5/69.
- Swinnerton, Albert Edwin, retired labourer; Victoria Park; 20/3/69; 15/5/69.
- Grazziadelli, Robert; marine dealer; Redcliffe 4/6/68; 16/5/69.
- Tindale, Jackson Seymour; retired labourer; Mount Helena; 23/11/67; 29/5/69.
- Fox, Royce Henry; greenkeeper; Bullfinch 28/10/68; 29/5/69.
- Slater, Arthur David; milk vendor; Collie; 4/2/69 29/5/69.
- Webb, Beryl Florence; spinster; Claremont 12/11/68; 30/5/69.
- Thornton, Elsie May; married woman; Rivervale 30/9/68; 30/5/69.
- Stewart-Smith, Annie; widow; Como; 13/12/68 30/5/69.
- Briggs, George Edward Nicholas; cater; Wanneroo 25/1/69; 30/5/69.

# ACTS OF PARLIAMENT, ETC., FOR SALE AT GOVERNMENT PRINTING OFFICE.

In every case postage is additional to the printed price.

			\$
Abattoirs Act			0.20
Administration Act		•••	0.5
Adoption of Children A	ct		0.20
Associations Incorporat	ion Act .		0.20
Auctioneers Act			0.2
Bills of Sale Act			0.30
Brands Act			0.20
Bush Fires Act			0.40
Carriers Act			0.0
Child Welfare Act			0.44
Companies Act			2.0
Dairy Industry Act			0.20
Dairy Products Market	-		0.20
Declarations and Attest	ations Act	••••	0.0
Dentists Act			0.3
Dog Act			0.2
Dried Fraits Act			0.20
Droving Act			0.2
Egg Marketing Act			0.2
Electoral Act			0.4
Electricity Act			0.3
Employment Brokers A	\ct		0.2
Evidence Act			0.4
Factories and Shops A	Act		0.5
Feeding Stuffs Act	• ••••		0.1
Fertilisers Act		••••	0.2
Firearms and Guns A			0.2
Fisheries Act			0.4
Forests Act			0.2
Fremantle Harbour Tru	ıst Act		0.3
Friendly Societies Act a	and Amendi	nents	0.3
Gold Buyers Act			0.2
Hawkers and Pedlars	Act		0.1
Health Act			1.0
Hire Purchase Act			0.3

Supreme Court Act
Industrial Arbitration Act
Inebriates Act
Infants   Guardianship of   Act   0.15   Trading Stamp   Act   0.20
Inspection of Scaffolding Act
Interpretation Act
Dustices Act
Land Act
Liegal Practitioners Act
Licensed Surveyors Act   0.20   Vermin Act   0.40
Licensing Act   0.70   Veterinary Medicine Act   0.20
Limitation Act
Limited Partnerships Act   0.10   Weights and Measures Act   0.40
Marine Stores Dealers Act         0.20         [Postage Extra.]           Marriage Act         0.30         0.30           Married Women's Property Act         0.10         0.30           Metropolitan Water Supply, Sewerage and Drainage Act         0.40         Agriculture, Department of 1801-2 1791           Milk Act         0.30         Anatomy Act 1773 1773           Mine Workers' Relief Fund Act and Regulations         0.35         Banana Industry Compensation Act 1801 1785 1773           Money Lenders Act         0.30         Commissioners for Declarations 1765 1773 1773 1773           Native Welfare Act         0.20         Country Areas Water Supply Act 1765, 1773 1775 1773 1775 1773 1775 1775 1775
Marriage Act         0.30           Medical Act         0.30           Metropolitan Water Supply, Sewerage and Drainage Act         0.40         Agriculture, Department of 1801-2 Albany Port Authority 1791           Milk Act         0.30         Anatomy Act 1773 Appointments 1768, 1769-70, 1772, 1773           Mine Workers' Relief Fund Act and Regulations         0.35         Bush Fires Act 1768, 1769-70, 1772, 1773           Money Lenders Act         0.30         Commissioners for Declarations 1772           Native Welfare Act         0.20         Commissioners for Declarations 1772           Partnership Act         0.20         Cover Law Department 1765, 1772           Pawnbrokers Act         0.20         Health Department 1765, 1772           Pearling Act         0.30         Land Agents Act 1768           Petroleum Act         0.50         Land Department 1768           Petroleum Act         0.50         Land Department 1766, 1773-85
Married Women's Property Act         0.10           Medical Act         0.30           Metropolitan Water Supply, Sewerage and Drainage Act         0.40         Agriculture, Department of 1801-2 Albany Port Authority 1791           Milk Act         0.30         Anatomy Act 1768, 1769-70, 1772, 1773           Mine Workers' Relief Fund Act and Regulations         0.35         Banana Industry Compensation Act 1801 1785           Money Lenders Act         0.30         Commissioners for Declarations 1775           Native Welfare Act         0.20         Country Areas Water Supply Act 1765, 1772           Partnership Act         0.20         Deceased Persons' Estates 1817-8 Electoral 1775           Pawnbrokers Act         0.20         Health Department 1765, 1773 1773           Pearling Act         0.30         Land Acquisitions 1764-5           Petroleum Act         0.50         Land Titles 1784-5           Petroleum Act         0.50         Land Spertment 1766, 1773-85
Medical Act         0.30         CONTENTS.           Metropolitan Water Supply, Sewerage and Drainage Act         0.40         Agriculture, Department of 1801-2 Albany Port Authority 1791           Milk Act         0.30         Anatomy Act 1773 Appointments 1768, 1769-70, 1772, 1773           Mine Workers' Relief Fund Act and Regulations         0.35         Bush Fires Act 1765           Money Lenders Act         0.30         Commissioners for Declarations 1772           Native Welfare Act         0.20         Country Areas Water Supply Act 1767-8 Crown Law Department 1765, 1772           Partnership Act         0.20         Deceased Persons' Estates 1817-8 Electoral 1772           Pawnbrokers Act         0.20         Health Department 1765, 1773           Pearling Act         0.30         Land Aequisitions 1768-85           Petroleum Act         0.50         Land Speartment 1766, 1773-85
Metropolitan Water Supply, Sewerage and Drainage Act
Metropolitan Water Supply, Sewerage and Drainage Act
Milk Act         0.30         Albany Port Authority         1791           Mine Workers' Relief Fund Act and Regulations         0.35         Anatomy Act         1768, 1769-70, 1772, 1773           Money Lenders Act         0.35         Bush Fires Act         1765           Money Lenders Act         0.30         Commissioners for Declarations         1772           Native Welfare Act         0.20         Country Areas Water Supply Act         1767-8           Partnership Act         0.20         Deceased Persons' Estates         1817-8           Pawnbrokers Act         0.20         Health Department         1765, 1772           Pearling Act         0.30         Land Acquisitions         1792           Petroleum Act         0.50         Land Titles         1766, 1773-85           Petroleum Act         0.50         Lands Department         1766, 1773-85
lations         0.35         Bush Fires Act (Cemeteries Act (Cemeteri
lations         0.35         Bush Fires Act (Cemeteries Act (Cemeteri
Companies Act   Companies Act   1817
Partnership Act         0.20         Deceased Persons' Estates         1817-8           Pawnbrokers Act         0.20         Health Department         1765, 1773           Hearling Act         0.30         Land Acquisitions         1769           Land Tittes         1784-5           Petroleum Act         0.50         Lands Department         1766, 1773-85
Partnership Act         0.20         Deceased Persons' Estates         1817-8           Pawnbrokers Act         0.20         Health Department         1765, 1773           Hearling Act         0.30         Land Acquisitions         1769           Land Tittes         1784-5           Petroleum Act         0.50         Lands Department         1766, 1773-85
Pawnbrokers Act         0.20         Health Department Land Acquisitions         1765, 1773 Land Acquisitions         1792 Land Acquisitions         1792 Land Acquisitions         1768 Land Titles         1784-5           Petroleum Act         0.50         Lands Department         1766, 1773-85
Pearling Act       0.30       Land Agents Act       1769         Land Titles       1784-5       1766, 1773-85         Petroleum Act       0.50       Lands Department       1766, 1773-85
**
Pharmacy Act
Clossing   1772
Poisons Act 0.40 Mental Health Act 1772-3 Mental Health Act 1787-9
Prevention of Cruelty to Animals Act 0.20 Metropolitan Water Supply, etc
Public Service Act         0.30         Municipalities         1765, 1768, 1795-1801           Notices of Intention to Resume Land         1792-3           Noxious Weeds Act         1802
Public Works Act 0.40 Noxious Weeds Act 1802 Orders in Council 1766-8
Purchasers' Protection Act 0.40 Orders in Council 1766-8  Purchasers' Protection Act 0.20 Poisons Act Amendment Act, 1969—Day of coming into operation 1765
Rights in Water and Irrigation Act 0.40 Public Service Commissioner 1769-71
Sale of Goods Act 0.20 Public Trustee 1817-8 Public Works Department 1767-8, 1790-2
Railways
Second-hand Dealers Act
Shearers' Accommodation Act 0.20 Strata Titles Act, Amendment Act, 1969—Day of coming into operation 1765
Stamp Act
State Housing Act 0.40 Tenders Accepted 1791, 1815 Tenders Invited 1790, 1816
State Housing Act        0.40       Tenders Invifed        1790, 1816         State Trading Concerns Act       0.20       Town Planning        1785-6, 1789-90         Transfer of Land Act         1784-5
State Transport Co-ordination Act 0.20 Treasury 1769 Trustees Act 1817-8
Superannuation and Family Benefits Act 0.40 Vermin Act