

# Government Gazette

OF

# WESTERN AUSTRALIA

(Published by Authority at 3.30 p.m.)

(REGISTERED AT THE GENERAL POST OFFICE, PERTH, FOR TRANSMISSION BY POST AS A NEWSPAPER)

No. 841

PERTH: FRIDAY, 11th SEPTEMBER

[1970]

AT a meeting of the Executive Council held in the Executive Council Chamber, at Perth, on the 26th day of August, 1970, the following Order in Council was authorised to be issued:—

Fire Brigades Act, 1942-1966.

# ORDER IN COUNCIL.

WHEREAS it is enacted, inter alia, by subsection (2) of section 5 of the Fire Brigades Act, 1942-1966 that for the purposes of the Act, the Governor may, from time to time, by order in council, adjust the boundaries of a fire district; and whereas by an Order in Council published in the Government Gazette on the 6th day of November, 1964, a portion of the municipal district of the Shire of Port Hedland was constituted a fire district with the name Port Hedland Fire District; and whereas by an Order in Council published in the Government Gazette on the 3rd day of May, 1968, the boundaries of the Port Hedland Fire District have been adjusted; and whereas it is now expedient to further adjust the boundaries of that fire district: Now, therefore, His Excellency the Governor, acting with the advice and consent of the Executive Council, doth hereby adjust the boundaries of the Port Hedland Fire District so that the boundaries of that fire district are as set out in the schedule to this Order in Council.

W. S. LONNIE, Clerk of the Council.

# Schedule.

Description of Boundaries of Port Hedland Fire District.

All that portion of land as delineated and bordered in red on Lands and Surveys deposited Miscellaneous Plan 498, Sheets 1 to 10, both sheets inclusive.

AT a meeting of the Executive Council held in the Executive Council Chamber at Perth on this 9th day of September, 1970, the following Orders in Council were authorised to be issued:—

Local Government Act, 1960-1970. Shire of Gosnells.

ORDER IN COUNCIL.

L.G. 468/63.

WHEREAS it is enacted by subsection (3) of section 614 of the Local Government Act, 1960-1970, that where in accordance with subsection (1) of that section a Council has determined and included a different amount in the general rate to be imposed under section 548 of that Act, the Governor may, notwithstanding that subsection, by Order direct (inter alia) that the Council may be relieved from the obligation to determine and include a different amount in the general rate; and whereas the Council of the Shire of Gosnells did impose differential rating in respect of loans raised by it for the purpose of providing works and undertakings in the certain wards and prescribed areas within its district, and it is now deemed expedient that such Council be relieved from the obligation to differentiate in rating in respect of these loans: Now, therefore, His Excellency the Governor, with the advice and consent of the Executive Council and acting in exercise of the powers conferred by subsection (3) of section 614 of the said Act, doth hereby direct that the Council of the Shire of Gosnells be relieved from the obligation to determine and include a different amount in the general rate in respect of loans raised for the purpose of providing works and undertakings in certain wards and prescribed areas within its district.

W. S. LONNIE, Clerk of the Council. Local Government Act, 1960-1970.
Shire of Mandurah.

Declaration of Area for Differential Rating.
ORDER IN COUNCIL.

L.G. 3510/52.

HIS Excellency the Governor, acting by and with the advice and consent of the Executive Council, under the powers conferred by subsection (4) of section 548 of the Local Government Act, 1960-1970, doth hereby declare those portions of the district of the Shire of Mandurah described in the schedule hereto, as areas within which the Mandurah Shire Council may impose, in respect of the rateable property therein, a greater rate than that which it imposes elsewhere in the district.

W. S. LONNIE, Clerk of the Council.

#### Schedule.

# Mandurah Sewerage Area.

All that portion of land bounded by lines starting from a point on the high water mark of the Indian Ocean situate in prolongation northwesterly of the centre line of Henson Street (Road Number 11483) and extending southeasterly along that centre line and onwards to the centre line of Fremantle Road; and onwards to the centre line of Fremantle Road; thence northeasterly along that centre line to the prolongation northwesterly of the centre line of Anstruther Road; thence southeasterly to and along that centre line to the prolongation westerly of the centre line of Wyeree Road; thence easterly to and along that centre line to the prolongation southerly of the western boundary of Lot 79 of Cockburn Sound Location 16, as shown on Lands Titles Office Plan 6960 Sheet 1; thence northerly to and along that boundary and onwards to the prolongation westerly of the centre line of Myerick Street; thence easterly to and along that centre line to the prolongation southwesterly of the centre line of Gibla Street; thence northeasterly to and along that centre line to the prolongation northwesterly of the centre line of Milgar Street; thence southeasterly of the centre line of langar Street, there southeasterly to and along that centre line to the prolongation northeasterly of the centre line of Wannyne Street; thence southwesterly to and along that centre line and onwards to the centre along that centre line and onwards to the centre line of Myerick Street aforesaid; thence easterly along that centre line and onwards to the centre line of Park Road (Road Number 13085); thence southerly along that centre line and onwards to the centre line of Cooper Street; thence easterly along that centre line to the centre line of Dower Street (Road Number 10867); thence southerly along that centre line and onwards to the centre line of Pincentre line and onwards to the centre line of Pinjarra Road (Road Number 784); thence westerly along that centre line to the prolongation northerly of the western boundary of Location 957 (Reserve 22188); thence southerly to and along that boundary and onwards to the centre line of Boundary Road (Road Number 8078); thence northwesterly along that centre line to the prolongation porthagaterly of the centre line of longation northeasterly of the centre line of Dadger Street; thence southwesterly to and along that centre line and onwards to the centre line of Gillark Street; thence southeasterly along that centre line to the prolongation northeasterly of the southeastern boundary of Lot 40, of Location 16 aforesaid, as shown on Lands Titles Office Plan 7912; thence southwesterly to and along that boundary and along the southeastern boundary of Lot 357 and onwards to the centre line of Maria Street; thence northwesterly along that centre line to the prolongation northeasterly of the centre line of Leigh Street; thence southwesterly to and along that centre line to the centre line of Leslie Street (Road Number 11484); thence northwesterly along that centre line to the prolongation northeasterly of the centre line of McKerracher Street; thence southwesterly to and along that centre line and onwards to the high water mark on the eastern shore of Soldiers Cove; thence generally northerly along that mark and the high water mark on the eastern shore of the entrance to Peel Inlet to the high watermark of the Indian Ocean aforesaid; and thence generally northeasterly along that mark to the starting point.

(Public Plans Pi23-4, Pi24-4, Pi39-4, Pi40-4.)

Mandurah No. 1 Reticulation Area.

All that portion of land bounded by lines starting from the intersection of the centre lines of Mandurah Terrace and Hackett Street (Road Number 9611) and extending southeasterly along the centre line of Hackett Street aforesaid to the centre line of Sutton Street (Road Number 9619); thence generally southerly along that centre line to the prolongation westerly of the centre line of Davey Street (Road Number 9617); thence easterly to and along that centre line to the centre line of George Street (Road Number 9620); thence southerly along that centre line to the centre line of Pinjarra Road (Road Number 784); thence westerly along that centre line to the prolongation northerly of the eastern boundary of Lot 62 of Cockburn Sound Location 46, as shown on Lands Titles Office Plan 2717; thence southerly to and along that boundary and westerly along the southern boundary of that lot to the southeastern corner of Lot 10; thence westerly along the southern boundary of that lot and Lots 9, 8 and 11, as shown on Lands Titles Office Diagrams 24238 and 24237, to the southeastern corner of Lot 58; thence westerly along the southern boundary of that lot and Lots 57 to 54 to the southwestern corner of Lot 54 aforesaid; thence northwesterly to the northeastern corner of Lot 6, as shown on Land Titles Office Plan 2717 aforesaid; thence westerly along the northern boundary of that lot to the southwestern corner of Location 955 (Reserve 22284); thence northerly along the western boundary of that lot and onwards to the centre line of Pinjarra Road aforesaid; thence westerly along that mark to the prolongation northwesterly of the southwestern boundary of Lot 35, of Location 16 aforesaid, as shown on Lands Titles Office Plan 1975; thence southeasterly along that prolongation to the centre line of Mandurah Terrace aforesaid; and thence generally northeasterly along that centre line to the starting point.

(Public Plans Pi23-4, Pi24-4, Pi39-4, Pi40-4.)

# CONSTITUTION ACT, 1889. (Section 74.)

Tsy 218/62.

IT is hereby published for general information that Mr. H. J. Wilson has been appointed as Officer empowered to Appoint for the Mental Health Services as from 3rd August, 1970 to 14th August, 1970 and also that Mr. K. T. Cadee has been appointed as Officer empowered to Appoint for the Mental Health Services as from the 15th August, 1970.

This notice supersedes that published on page 2607 of Government Gazette (No. 79) of 21st August, 1970.

K. J. TOWNSING, Under Treasurer.

# AUDIT ACT, 1904. (Section 33.)

The Treasury, Perth, 1st September, 1970.

Tsy 178/60.

IT is hereby published for general information that Mr. L. M. Delamare has been appointed as a Certifying Officer for the Public Works Department as from the 17th July, 1970.

Tsy 94/66.

IT is hereby published for general information that Mr. R. S. Armstrong has been appointed as a Certifying Officer for the Main Roads Department as from the 21st August, 1970.

Tsy 116/67.

IT is hereby published for general information that Mr. R. H. Bishop has been appointed as a Certifying Officer for the Mines Department as from the 28th August, 1970 to 27th November, 1970 inclusive.

Tsy 1/54.

IT is hereby published for general information that Mr. Hedley Richard Philip David as a Certifying Officer for the State Housing Commission as from the 31st August, 1970.

K. J. TOWNSING, Under Treasurer.

#### LAND AGENTS ACT, 1921.

Application for License in the First Instance.

To the Court of Petty Sessions at Perth:

I, GERALD RANDOLPH CHILTON, of 3 Dartmouth Avenue, City Beach, Chartered Surveyor, having attained the age of twenty-one years, hereby apply on my behalf for a license to carry on the business of a land agent under the Land Agents Act, 1921. The principal place of business will be at 254 Adelaide Terrace Perth.

Dated the 1st day of August, 1970.

G. R. CHILTON, Signature of Applicant.

# Appointment of Hearing.

I hereby appoint the 20th day of October, 1970, at 2.15 o'clock in the afternoon as the time for the hearing of the foregoing application at the Court of Petty Sessions at Perth.

Dated the 3rd day of September, 1970.

T. MURPHY, Clerk of Petty Sessions.

Objection to the granting of the application may be served on the applicant and the Clerk of Petty Sessions at any time prior to seven days before the date appointed for the hearing.

Crown Law Department, Perth, 3rd September, 1970.

HIS Excellency the Governor in Executive Council has appointed Neil Maxwell Clifton, of 57 Forrest Street, Cottesloe, as a Sworn Valuator under the Transfer of Land Act, 1893-1969.

W. J. ROBINSON, Under Secretary for Law.

# MAGISTERIAL EXAMINATIONS.

EXAMINATIONS for the Magistracy will be held during the week commencing 23rd November, 1970. Notice of intention to sit should be given to the Chairman of the Board, Court of Petty Sessions, East Perth, prior to 31st October, 1970.

R. H. DOIG, Public Service Commissioner.

Public Service Commissioner's Office, Perth, 9th September, 1970.

THE following promotions have been approved:—W. H. Daff, Inspector, Grade 4, G-VII-1/2, Fruit Section, to be Inspector, Grade 2, G-II-1/2, Inspection Services Section, Horticulture Division, Department of Agriculture, as from 28th August, 1970.

- R. A. Butler, Clerk, C-II-1, to be Clerk, C-II-1/2, Audit Department, as from 21st August, 1970.
- P. R. Fisher, Tourist Officer, C-IV, Adelaide, Tourist Development Authority, to be Clerk, C-II-1, Perth Registry, Registrar General's Office, Chief Secretary's Department, as from 7th August, 1970.

- A. R. McGregor, Clerk, C-II-1, Expenditure Branch, Public Works Department, to be Clerk, C-II-1, Records Section, Hospitals' Collection Service, Chief Secretary's Department, as from 14th August. 1970.
- R. W. Whiteman, Clerk, C-II-2, Clerical Branch, Administrative Division, Town Planning Department, to be Licensing Clerk, C-II-3, Welfare Section, Clerical Branch, Child Welfare Department, as from 26th June, 1970.
- K. V. Mackey, Clerk, C-IV, to be Clerk, C-II-1, Accounts Branch, Public Trust Office, Crown Law Department, as from 28th August, 1970.
- G. J. Layton, Clerk, C-IV, to be Clerk, C-II-1, Court of Petty Sessions, Court Offices, Crown Law Department, as from 31st July, 1970.
- P. A. Avard, Clerk, C-IV, Index Room, to be Clerk, C-II-1, Endorsing Room, Office of Titles, Crown Law Department, as from 11th September, 1970.
- M. C. McGlinn, Clerk, C-IV, Strong Room, to be Clerk, C-II-1, Endorsing Room, Office of Titles, Crown Law Department, as from 11th September, 1970.
- G. I. Robinson, Housing Officer, Central, G-II-1/2, Field Division, Department of Native Welfare, to be Registrar, C-II-2, Belmont Senior High School, Senior High Schools Branch, Education Department, as from 10th July, 1970.
- H. Campbell, Assistant Divisional Forest Officer, Level 1, to be Working Plans Research Officer (A.D.P.) Level 2, Forests Department, as from 4th September, 1970.
- E. P. H. Rae, Clerk Relieving, C-II-2, to be Clerk, C-II-3, Reserves and General Section, Roads and Reserves Branch, Department of Lands and Surveys, as from 11th September, 1970.
- G. F. Parker, Clerk, C-II-2, Maintenance and Supplies Section, to be Clerk Relieving, C-II-3, General Section, Clerical Branch, Medical Department, as from 24th July, 1970.
- D. E. Fleming, Laboratory Technician, Grade 3, G-II-1/2, Senior High Schools (Scarborough), Education Department, to be Laboratory Technician, Grade 2, G-II-1/4, Government Chemical Laboratories, Department of Mines, as from 14th August, 1970.
- R. W. Burton, Clerk, C-IV, Records and Correspondence Branch, to be Clerk (Strong Room), C-II-1, Registration Section, Clerical Branch, Department of Mines, as from 17th July, 1970.
- S. N. La Pedalina, Clerk, C-II-1, to be Clerk (Land and Housing), C-II-2, Clerical Section, Administrative Branch, Department of Native Welfare, as from 4th September, 1970.
- K. R. Rutherford, Industrial Officer, C-II-8, to be Senior Industrial Officer, C-II-10, Industrial and Research Branch, Public Service Commissioner's Office, as from 9th October, 1970.
- R. N. Hughes, Clerk, C-II-1, Expenditure Branch, to be Clerk, C-II-2, Revenue Section, Accounting Division, Public Works Department, as from 11th September, 1970.
- N. P. Dragicevich, Engineering Draftsman, Level 1, to be Senior Engineering Draftsman, Level 2, State Engineering Works, Mechanical and Plant Engineer's Branch, Engineering Division, Public Works Department, as from 17th April, 1970.
- N. S. W. Dyson, Port Control Officer, Level 10, to be Pilot, Level 1, Port Hedland, Harbour and Light Department, Public Works Department, as from 26th August, 1970.
- H. I. McGilvary, Inspector, G-II-1, to be Senior Inspector, G-II-2, Inspection Branch, Harbour and Light Department, Public Works Department, as from 14th August, 1970.
- G. J. Taylor, Clerk, C-IV, Projects and Statistical Section, to be Clerk, C-II-1, Records Section, Administrative General Branch, State Housing Commission, as from 6th March, 1970.

- J. D. Perrie, Clerk, C-II-1, Northam Office, District Water Supply Offices, Administrative Ac-counts Branch, Public Works Department, to be Clerk Collector, C-II-1/2, Northam Office, Country Offices, Administrative General Branch, State Housing Commission, as from 21st August, 1970.
- THE following resignations have been accepted:-

Name; Department; Date.

- J. R. Hiskins; Agriculture; 28/8/70.
- P. W. Tate; Agriculture; 16/7/70.
- R. L. Bubb; Agriculture; 28/8/70.
- P. M. Beresford-Peirse; Agriculture; 31/8/70.
- G. K. Honey; Government Stores; 10/9/70.
- K. A. Gayski; Mines; 18/9/70.
- M. C. Ellis; Mines; 18/9/70.
- R. R. Trevenen; Metropolitan Water Supply Board; 28/8/70.
- D. C. Williams; Police; 23/7/70.
- J. A. Saunders; Police; 1/9/70.
- G. F. Carran; Public Works; 11/9/70.
- State Government Insurance Hunter; Office; 4/9/70.
- L. H. Lawford; State Government Insurance Office; 4/9/70.
- R. Puddey; State Taxation; 23/10/70.
- THE following retirements have been approved:-Name; Department; Date.
  - F. J. Dorrington; Crown Law; 7/9/70.
  - A. B. Stannard; Metropolitan Water Supply Board; 9/10/70.
  - G. Mead; Metropolitan Water Supply Board; 28/10/70.
  - M. Ryan; Mines; 28/8/70.
- THE following appointments have been confirmed:-
  - Name; Position; Department; Date.
  - Ayres, Jane Winifred; Assistant, G-IX Accounts Branch; Agriculture; 2/2/70.
  - Hamley, Gary John; Clerk, C-IV, Clerical Branch; Agriculture; 27/1/70.
  - Gray, Harold Allan; Field Technician, Grade 2, G-II-1/4, Fitzroy Pastoral Station; Agriculture; 24/11/69. Pastoral Research
  - Gill, George Stanley; Section Instructor (poultry), G-III-1/3, Muresk Agricultural College; Agriculture; 9/9/68.
  - Herrington, Sandra Margaret; Assistant, G-IX, Office of Agricultural Industries; Agri-culture; 29/1/70.
  - Fletcher, Linda Mary; Laboratory Attendant, G-XIII, Plant Research Division; Agriculture; 2/2/70.
  - Noakes, Lynette Susan; Laboratory Assistant, G-VIII, Seed Certification and Weed Control Branch; Agriculture; 19/1/70.
  - Shadbolt, Ian Reginald; Clerk, C-IV, Correspondence Records and Staff Branch; Audit; 3/2/70.
  - Audit; 3/2/... Stevens, Angela Jane; Assis Branch; Chief Assistant, G-IX, Secretary's; 8/12/69.
  - Hurrell, Robyn Irene; Assistant, G-IX, Hospitals' Collection Service; Chief Secretary's; 5/5/69.
  - Debra Hansen. Anne: Assistant,
  - Children's Court; Child Welfare; 1/12/69.

    Vaughan, Grace Sydney; Family Welfare Officer, G-II-1/5, Field Division; Child Welfare; 21/10/69.
  - Sumner, John Andrew Phillip; Clerk, C-IV, Busselton Court Office; Crown Law; 27/1/70.
  - MacPherson, Alan John; Clerk, C-IV, Office of Titles; Crown Law; 29/12/69.
  - Strempel, John Stanley; Clerk, C-IV, Office of Titles; Crown Law; 24/2/69.
  - Hitchin, Brynmor Thomas Keith; Clerk, C-IV, Public Trust Office; Crown Law; 27/1/70.

- Sanders, Margory Phyllis; Typist, C-V, Correspondence School; Education; 1/7/69.
- Kerr, Gregory Clifford; Clerk, C-IV, Accounts Branch; Forests; 16/2/70.
- Moody, Julie Kay; Typist, C-V, Clerical Branch; Industrial Development; 19/1/70.
- Williams, Susan Margaret; Typist, C-V, Clerical Branch; Industrial Development; 5/1/70.
- Angel, Maxine Meryl; Typist, C-V, Minister's Office; Industrial Development; 1/12/69.
- Watson, Kenneth Edward; Inspector, Level 1, Inspection of Machinery Branch; Labour; 16/10/69.
- Chalmers. Wayne Harold; Clerk, Administrative Branch; Lands and Surveys; 6/2/69.
- Rogers, Graham Lindsay; Warden, Grade 2, G-II-1/2, Bush Fires Board; Lands and Surveys; 26/6/69.
- Black, Christopher Jon; Clerk, C-IV, Pastoral Leases; Lands and Surveys; 1/12/69.
- Bear, Steven Robert; Clerk, C-IV, Accounts Branch; Metropolitan Water Supply Board; 16/2/70.
- Rochecouste, Jacques Jean Marie; Clerk, C-IV, Accounts Branch; Metropolitan Water Supply Board; 1/2/70.
- Smith, Adrian Philip; Clerk, C-IV, Accounts Branch; Metropolitan Water Supply Board;
- Ratyna, Peter Marceli; Clerk, C-IV, Internal Audit Branch; Metropolitan Water Supply Board; 1/12/69.
- Smith, William Everard; Clerk, C-IV, Internal Audit Branch; Metropolitan Water Supply Board; 19/12/69.
- Bond, John Conrad; Engineering Draftsman, Level 1, Engineering Division; Metropolitan Water Supply Board; 15/2/70.
- Clark, Donald William; Engineering Draftsman, Level 1, Engineering Division; Metropolitan Water Supply Board; 15/2/70
- Coonan, Gregory Thomas; Engineering Draftsman, Level 1, Engineering Division; Metropolitan Water Supply Board; 15/2/70.
- Hartley, Kevin Charles; Designer, G-II-2/3, Engineering Division; Metropolitan Water Supply Board; 23/1/70.
- Kroll, Frank Robert; Engineering Draftsman, Level 1, Engineering Division; Metropolitan Water Supply Board; 15/1/70.
- Richardson, Brian; Engineering Draftsman, Level 1, Engineering Division; Metropolitan Water Supply Board; 15/2/70.
- Simpson, Thomas John; Engineering Draftsman, Level 1, Engineering Division; Metropolitan Water Supply Board; 15/2/70.
- Vajda, Andras Bela; Engineer, Grade 3, Level 1, Engineering Division; Metropolitan Water Supply Board; 1/2/70.
- son, Lorraine Elva; Assistant, G-IX, Engineering Division; Metropolitan Water Supply Board; 9/2/70.
- Ward, Christine d, Christine Anne; Assistant, G-IX, Records Branch; Metropolitan Water Supply Board; 12/2/70.
- gey, Graham; Clerk, C-IV, Relieving Staff; Metropolitan Water Supply Board; Dungey, 3/2/70.
- Price, Kenneth Robert; Chemist and Research Officer, Grade 3, Level 1, Government Chemical Laboratories; Mines; 26/5/69.
- Billing, Garry Leonard; Clerk, C-IV, Correspondence and Records Branch; Mines 5/2/70.
- han, John William James; Drafting Assistant, G-XI, Surveys and Mapping Buchan, Branch; Mines; 1/1/70.
- per, Richard Glen; District Officer, G-II-1/5, Field Division; Native Welfare; Cowper, Officer. 6/4/69.

- John, Ellen Glencross; Assistant, G-IX, Attached Pending Allocation; Police; 29/12/69.
- Whittaker, Angela Wendy Kay; Typist, C-V, State Civil Emergency Service; Premier's; 11/11/69.
- Bridger, Dennis William; Inspector, Grade 3, G-II-2/3, Inspection Meat Branch; Public Health; 17/9/69.
- Liddle, Thomas Edward; Inspector, Grade 3, G-II-2/3, Inspection Meat Branch; Public Health; 27/10/69.
- Rennick, Rex Allan; Inspector, Grade 3, G-II-2/3, Inspection Meat Branch; Public Health; 22/9/69.
- Jurek, Christine; Assistant, G-IX, Tuberculosis Branch; Public Health; 18/11/69.
- Nathan, Carole Nerida; Typist, D.M.O., C-V, Typists' Branch; Public Health; 9/1/70.
- Eggleston, Susan Merle; Clerk Typist, C-V, Architectural Division; Public Works; 12/6/69.
- Gesdes, Albert Edwin; Architect, Grade 3, Level 1, Architectural Division; Public Works; 9/2/70.
- Kooistra, Fenny Jean; Assistant, G-IX, Architectural Division; Public Works; 9/2/70.
- Mundy, Geoffrey Stuart; Architect, Grade 3, Level 1, Architectural Division; Public Works; 10/11/69.
- Papadopoulos, Dimitris; Engineer, Grade 3, Level 1, Architectural Division; Public Works; 2/1/70.
- Stuhr, Annette Patricia; Assistant, G-IX, Architectural Division; Public Works; 28/7/69.
- Koenig, Albrecht Adolf Heinrich; Engineer, Grade 3, Level 1, Attached Pending Allocation; Public Works; 1/12/69.
- Motion, Neil Raymond; Clerk, C-IV, Collie; Public Works; 22/12/69.
- McClure, Donald Fives; Supervisor, G-II-4/5, Construction and Maintenance Branch; Public Works; 6/10/69.
- Calley, Rex Percival; Drafting Assistant, G-XI, Drawing Office; Public Works; 30/12/69.
- Houghton, Robert; General Assistant, G-VII-1, Drawing Office; Public Works; 14/10/69.
- Nicolandis, George; Drafting Assistant, G-XI, Drawing Office; Public Works; 28/8/69.
- Wrightson, Ernest George; Plumbing Inspector, G-II-4, Engineering Division; Public Works; 9/2/70.
- Beer, Kenneth John; Engineer, Grade 3, Level 1, Mechanical and Plant Engineer's Branch; Public Works; 1/12/69.
- Carr, Stephen Grant; Clerk, C-IV, Accounts and Policies Branch; State Government Insurance Office; 19/1/70.
- Casella, Nuccia Maria; Assistant, G-IX, Accounts and Policies Branch; State Government Insurance Office; 27/2/70.
- King, Michael Henry; Clerk, C-IV, Accounts and Policies Branch; State Government Insurance Office; 1/9/69.
- Hayes, Thomas Daniel; Assessor (Motor Vehicles) G-II-4, Claims and Clerical Branch; State Government Insurance Office; 5/1/70.
- Pooley, Andrew; Clerk, C-IV, Internal Audit Branch; State Government Insurance Office; 2/2/70.
- Keen, Jeff Alan; Clerk, C-IV, Motor Vehicles Section, Policy Branch; State Government Insurance Office; 3/3/70.

- Trotter, James Milford; Assessor (Motor Vehicles) G-II-4, Motor Vehicles Section, Claims Branch; State Government Insurance Office; 5/1/70.
- Aukim, Glenville Russell; Clerk, C-IV, Accounts Branch; State Housing Commission; 1/12/69.
- Bickford, Colin James; Clerk, C-IV, Accounts Branch; State Housing Commission; 3/6/69.
- Singleton, Thomas; Clerk, C-IV, Accounts Branch; State Housing Commission; 1/6/69.
- Cutter, George Wellington; Supervisor, Grade 1, G-II-4, Architectural Division; State Housing Commission; 1/6/69.
- Ralph, Susan Anne; Planning Assistant, Level 1, Attached Pending Allocation; Town Planning; 1/12/69.
- Andre, Melanie; Assistant, G-IX, Drawing Office; Town Planning; 18/8/69.
- Doyle, Bernard Joseph; General Assistant, G-VII-1, Finance and Property Branch; Town Planning; 1/1/70.
- Taveira, Walter Aloysius; Technical Assistant, G-VII-1, Statutory Planning Branch; Town Planning; 1/1/70.
- THE following offices have been created:-
- Item 01 1535, Clerk Revenue, C-II-3, Accounts Branch, Department of Agriculture.
- Item 01 0100, Clerk-in-Charge, C-II-4, Internal Audit Section, Administrative Branch, Department of Agriculture.
- Item 01 0110, Clerk, C-II-2, Internal Audit Section, Administrative Branch, Department of Agriculture
- Item 01 0120, Clerk, C-IV, Internal Audit Section, Administrative Branch, Department of Agriculture.
- Item 23 5165, Senior Geologist, Level 3, Hydrology and Engineering Geology Division, Geological Survey Branch, Department of Mines.
- Item 29 6635, Officer-in-Charge, G-II-4, Reprographic Services Section, Drawing Office, Engineering Division, Public Works Department.
- Items 32 3305, 32 3395, 32 3396, 32 3397, 32 3398, 32 3399, Clerk, C-IV, Commonwealth-State Section, Accounts Branch, State Housing Commission.
  - THE following office has been abolished:-
- Item 30 0510, Inspector, G-II-1, General Branch, Harbour and Light Department, Public Works Department.
- THE title and/or classification of the following offices have been amended:—
- Item 34 0400, occupied by H. C. Morris, Road Planning Branch, Town Planning Department, amended from Engineer, Grade 1, Level 3 to Senior Engineer, Level 4, with effect from 8th April, 1968.
- Item 01 7500, Vacant, Plant Research Division, Department of Agriculture, amended from Field Technician, Grade 2, G-II-1/4, to Field Assistant, G-VI with effect from the 3rd August, 1970.
- Item 34 0075, occupied by D. C. Lee, Clerk Clerical Section, Town Planning Department, amended from C-II-2 to C-II-3, with effect from the 28th May, 1970.
- Item 29 2900, occupied by V. P. H. Lowther, Executive Section, Country Water Supply and Sewerage Branch, Engineering Division, Public Works Department, amended from Clerk, C-IV to Item 29 2891, Technical Officer, Grade 3, G-II-1, with effect from the 14th August, 1970.

R. H. DOIG, Public Service Commissioner.

# VACANCIES IN THE PUBLIC SERVICE

Department	Position	Class	Gross Salary	Date Returnable
Crown Law	Trust Officer, Grade 3, Group 1 Section, Trust Branch, Public Trust Office (Item	C-II-3	\$4,496-\$4,666	1970 18th September
Crown Law	12/0220) Trust Officer, Grade 3, Group 2 Section, Trust Branch, Public Trust Office (Item	C-II-3	\$4,496-\$4,666	do.
Crown Law	12/0285) Clerk of Petty Sessions, Court of Petty	C-II-8	\$6,520-\$6,721	do.
Industrial Development	Sessions, Court Offices (Item 11/3080) Clerk, Investigation and Accounts Branch (Item 18/0350)	CII-3	\$4,496-\$4,666	do.
Industrial Development	Senior Investigations Officer, Industries Investigation and Accounts Section, Administrative Branch (Item 18/0320)	C-II-9	\$6,922-\$7,138	do.
Lands and Surveys	Clerk, Roads and Reserves Branch (Item 20/1665)	C-II-2	\$4,171-\$4,326	do.
Medical	Clerk, Maintenance and Supplies Section,	C-II-2	\$4,171-\$4,326	do.
Metropolitan Water Supply Board	Clerical Branch (Item 07/0220) Plumbing Inspector, Plumbing Inspection and Testing Section, Sewerage and Drain-	G-II-4	\$4,795-\$4,975	do.
Mines (4 positions)	age Branch (Item 22/5680) (a) (g) Clerk, Registration Branch (Item 23/0266, 0267, 0268, 0269) (p)	CII-3	\$4,496-\$4,666	do.
Native Welfare	Housing Officer (Northern), Field Division (Item 24/1113)	G-II-1/2	\$3,806-\$4,280	do.
Public Health	Senior Laboratory Technologist (Relieving), Public Health Laboratories (Item 08/ 3170)	Level 2	\$6,598-\$7,226	do.
Public Service Commissioner's Office	Clerk, Organisation and Methods Section,	C-II-3	\$4,496-\$4,666	do.
Public Health	Inspection Branch (Item 28/0175) Senior Laboratory Technologist, Broome Laboratory, Public Health Laboratories (Item 08/4050) (s)	Level 2	\$6,598-\$7,226	do.
Mental Health Services	Librarian, Grade 3, Statistical Research Section, Administrative Branch (Item	Level 4	\$4,436-\$5,206	do.
Public Service Commissioner's Office	09/0310) (a) (r) Industrial Officer, Industrial and Research	CII-8	\$6,520-\$6,721	do.
Public Service Commissioner's		C-II8	\$6,520-\$6,721	do.
Office State Government Insurance	Inspection Branch (Item 28/0202) Assistant General Manager, Administrative	A-I-1	\$8,374	do.
Office Agriculture	Branch (Item 31/0020) Supervising Inspector, Stock Inspection	G-II-5/6	\$5,155-\$5,701	25th September
Child Welfare	Section, Animal Division (Item 01/2060) Chief of Welfare Services, Administrative	Level 15	\$8,343-\$8,755	do.
Crown Law	Branch (Item 10/0015) (n) Clerk of Courts, Kalgoorlie Office, Court	C-II-7	\$5,938-\$6,319	do.
Education	Offices (Item 11/3660) Clerk, Administrative Branch (Item 14/	C-II-2	\$4,171-\$4,326	do.
Lands and Surveys	0040) Clerk (Relieving), Accounts Branch (Item	C-II-1	\$3,862-\$4,017	do.
Lands and Surveys	20/2070) Clerk, Administrative Branch (Item 20/	C-II-2	\$4,171-\$4,326	do.
Premier's	0110) Tourist Officer, Adelaide Office, Branch Offices, Tourist Development Authority	C- <b>IV</b>	\$2,003 (18 years)- \$3,708 (b)	do.
Public Works	(Item 27/1118) Electrical Supervisor, Electrical Engineering Design and Construction Section, Architectural Division (Item 29/9051)	G-II-4/5	\$4,795–\$5,335	do.
Public Works	(o) Clerk, Land Resumption Office, Adminis-	C-II-1	\$3,862-\$4,017	do.
Public Works	trative Branch (Item 29/0490) Clerk, Expenditure Section, Accounts	C-II-1	\$3,862-\$4,017	do.
Public Works	Branch (Îtem 29/1105) Clerk, Bunbury Office, District Water Supply Offices, Accounts Branch (Item 29/	C-II-2	\$4,171-\$4,326	do.
	2060) Clerk, Relieving Staff, Administrative	C-II-6	\$5,567-\$5,747	do.
Office State Housing Commission	Branch (Item 31/0295) Clerk, Records Section, General Branch,	C-II-1	\$3,862-\$4,017	do.
State Taxation	Administrative Division (Item 32/1010) Inspector, Grade 1, Assessing Section,	C-II-2/3	\$4,171-\$4,666	do.
Town Planning	Stamp Office (Item 33/2080) Clerk, Clerical Section, Administrative	C-II-2	\$4,171-\$4,326	do.
Agriculture	Branch (Item 34/0080) Rural Economist, Grade 2, Rural Economics and Marketing Section, Administrative	Level 2	\$6,598-\$7,226	do.
Agriculture	Division (Item 01/0305) (a) (c) Adviser, Grade 2 (Carnarvon), Horticulture	Level 2	\$6,598-\$7,226 (h)	do.
	Division (Item 01/3680) (a) (j) Clerk Typist, Kimberley Research Station, North-West Division (Item 01/9232)	C-V	\$1,226 (15 years)- \$2,735 ( <i>l</i> )	do.
Crown Law	(a) (k) Probation and Parole Supervisor, Probation and Parole Office (Item 11/1033)	Level 4	\$6,441-\$6,912	do.

#### VACANCIES IN THE PUBLIC SERVICE-continued

Depart	Department		Position	Class	Gross Salary	Date Returnable
						1970
Mental Health positions)	Services	(2	Social Worker, Heathcote Hospital (Items $09/1909$ and $1910$ ) (a) (f)	Level 3	\$4,590-\$6,284	25th September
Mental Health	•…	•…•	Social Work Supervisor, Mental Deficiency Division (Item 09/3029) (a) (e)	Level 4	\$6,441-\$6,912	do.
Public Works		•	Engineer, Grade 3, Mechanical and Plant Engineer's Branch, Engineering Division (Item 29/4030) (a) (i)	Level 1	\$4,350-\$6,284	do.
Labour	•	•…	Inspector, Grade 3, Weights and Measures Branch (Item 19/0420) (a) (m)	G-II-1/2	\$3,806-\$4,280	do.
Child Welfare	••••		Clerk (Statistical), Administrative Branch (Item 10/0115)	C-II-3	\$4,496-\$4,666	do.
Medical	•···		Assistant Administrative Officer, Administrative Branch (Item 07/0022)	C-II-9	\$6,922-\$7,138	do.
Agriculture			Chief of Division and Commissioner of Soil Conservation, Soils Division (Item 01/6540)	Level 7	\$11,750	do.
Education	••••		Clerk, Examination Centre, Technical Education Division (Item 14/3803)	C-II-3	\$4,496-\$4,666	do.
Medical	•	···•	Clerk, Revenue Section, Accounts Branch (Item 07/1969)	C-II-1	\$3,862-\$4,017	do.
Mines	••••		Clerk, Coolgardie, Registration Branch (Item 23/1105)	C-II-1	\$3,862-\$4,017	do.
Native Welfare		•	Clerk, Social Welfare Section, Clerical Branch (Item 24/0400)	C-II-1	\$3,862-\$4,017	do.
Native Welfare	••••	•…•	Clerk, Accounts Section, Clerical Branch (Item 24/0260)	C-II-2	\$4,171-\$4,326	do.

The possession of, or progress towards, an appropriate tertiary level academic qualifications will be considered a factor increasing in importance with the level of classification, when determining efficiency of applicants in the Clerical Division.

- (a) Applications also called outside the Service under section 24.
- (b) Officers recruited in Western Australia are paid a special allowance to the maximum of the C-IV range while serving in Eastern States branches.
- (c) University Degree in Agricultural Economics, Economics, Agricultural Science or equivalent. Experience or postgraduate training in Agricultural Economics would be an advantage.
  - (d) University degree in Social Studies or a degree, plus a post-graduate diploma of Social Studies.

University diploma of Social Studies or Associateship in Social Studies, W.A.I.T. Experience in a branch of social work is essential. Proven ability to supervise desirable.

- (e) University degree in Social Studies or a degree plus a post-graduate diploma of Social Studies. Experience in a branch Social Work is essential. Proven ability to supervise desirable.
  - (f) University degree in Social Studies or university degree plus post-graduate diploma in Social Studies.
- (g) Applicants must hold Certificates of Competency in Water Supply and Sanitary Plumbing and have had at least five years' practical experience at the plumbing trade since gaining the certificates.
  - (h) Plus District Allowance—\$250 per annum married man, \$125 single man.
  - (i) Academic qualifications acceptable for membership of the Australian Institution of Engineers.
- (j) University degree in Agricultural Science or approved equivalent. Post-graduate experience essential and preference will be given to applicants with training or experience in tropical or sub-tropical horticulture or irrigation or horticultural crops.
  - (k) Junior Certificate in five subjects including English, Typewriting, Bookkeeping or Shorthand.
  - (1) Plus District Allowance, \$340 per annum.
  - (a) Junior Certificate including English, Mathematics A and B and Physics. Mechanical Drawing an advantage (b) Qualified electrical fitter preferred or experience as a tradesman in the general engineering or mechanical field.
    - (c) Experience in repair and adjustment of weighing machines or petroleum measuring instruments an advantage.
- (n) Post-graduate qualifications in Psychology, Social Work or Sociology and experience in the management of welfare, field and special branch services.
  - (o) The successful applicant will be required to serve anywhere in the State.
  - (p) Submit one application form only.
  - (r) Registration Certificate of the Library Association of Australia.
  - (s) Plus District Allowance.

Applications are called under section 34 of the Public Service Act, 1904–1967, and are to be addressed to the Public Service Commissioner and should be made on the prescribed form, obtainable from the offices of the various Permanent Heads of Departments.

R. H. DOIG. Public Service Commissioner.

11th September 1970.

# PUBLIC SERVICE ARBITRATION ACT, 1966 APPEAL UNDER SECTION 16 OF THE ACT KING'S PARK BOARD-PROFESSIONAL OFFICERS

THE following decision of the Public Service Arbitrator resulting from an appeal in respect of Salary allocated to the office listed hereunder by the King's Park Board in the Determination appearing in *Government Gazette* (No. 58) of the 19th June, 1970, is published for general information. T. E. MULLIGAN,

Perth, 7th September, 1970.

Registrar.

Appellant	Title of Office	Allocation as at 28/6/68	Subject Matter of Appeal	Decision
-----------	-----------------	--------------------------	--------------------------	----------

KING'S PARK BOARD

Claim to be allocated P-Ag-6 Beard, J. S. .... Director P-Ag-5

Appeal allowed. Allocation amended to P-Ag-6

#### ELECTORAL ACT, 1907-1967.

Electoral Department, Perth, 3rd September, 1970.

THE Hon. Minister for Justice, pursuant to section 7 of the Electoral Act, 1907-1967, and the authority 7 of the Electoral Act, 1907–1967, and the authority delegated to him by the Governor thereunder, has approved of the appointment of Lionel Stanley Humann as substitute to discharge the duties of Electoral Registrar for the Boulder-Dundas, Geraldton, Greenough, Kalgoorlie, Merredin-Yilgarn, Gascoyne, Kimberley, Murchison-Eyre and Pilbara Districts during the absence of Mr. R. C. Alderson on other duties as from 17th August, 1970.

S. E. WHEELER, Chief Electoral Officer.

### WESTERN AUSTRALIAN FIRE BRIGADES BOARD.

Proposed Loan of \$250,000 with Interest at \$7.4 per centum per Annum.

I, HIS EXCELLENCY, MAJOR GENERAL, SIR DOUGLAS ANTHONY KENDREW, Knight Commander of the Most Distinguished Order of Saint Michael and Saint George, Companion of the Most Honourable Order of the Bath, Commander of the Most Excellent Order of the British Empire Companion of the Distinguished Service Order, Governor in and over the State of Western Aus-Governor in and over the State of Western Australia and its Dependencies in the Commonwealth of Australia, do hereby consent to the Western Australian Fire Brigades Board borrowing the sum of \$250,000 from the Motor Vehicle Insurance Trust, exclusive of amounts now due and owing by the Board to enable the Board to carry out and perform the powers, authorities and duties vested in or conferred or imposed on the Board by the Fire Brigade's Act. 1942-1966 Fire Brigade's Act, 1942-1966.

Interest at the rate of 7.4 per cent per annum will be payable on the loan. Such interest to be paid half-yearly on the last day of November and May during the currency of the loan.

I further consent to the Western Australian Fire Brigades Board issuing a single debenture under the Seal of the Board for the amount so borrowed, to be in the form as agreed to by both parties. The loan to be advanced on the 30th day of November, 1970 and will be redeemed on the 30th day of November, 1990.

> DOUGLAS KENDREW. Governor.

### HOSPITALS ACT, 1927-1969.

Medical Department, Perth, 26th August, 1970.

M.5576/59.

HIS Excellency the Governor in Executive Council has been pleased to appoint, under the provisions of the Hospitals Act, 1927-1969, the following to be members of the Boddington District Hospital Board:

- Messrs. K. Austic and J. Gibbs for a period of three years ending 31st July, 1973.
- (2) Mr. B. Hughes, for the period ending 31st July, 1971, vice Mr. K. W. Perry, resigned.

H. R. SMITH, Director of Administration.

# HOSPITALS ACT, 1927-1969.

Medical Department, Perth, 26th August, 1970.

M.5581/58.

HIS Excellency the Governor in Executive Council has been pleased to appoint, under the provisions of the Hospitals Act, 1927-1969, the following to be members of the Upper Blackwood Soldiers' Memorial Hospital Board, Boyup Brook, for a period of one year ending 31st July, 1971:—

Messrs. J. E. Thompson, J. L. Watkins, K. Hales, C. J. Henderson, K. E. Miller, G. D. Miller, G. A. Lodge, G. C. Calley, Mrs. C. A. Moulton.

H. R. SMITH, Director of Administration.

#### HOSPITALS ACT, 1927-1969.

Medical Department. Perth, 26th August, 1970.

M.5321/59.

HIS Excellency the Governor in Executive Council has been pleased to appoint, under the provisions of the Hospitals Act, 1927-1969, the following to be members of the Cunderdin Hospital Board of Management-

- (1) Period ending 31st July, 1971-Messrs. S. A. Lundy, D. Fruin, J. S. Rogers, Mrs. B. Jasper.
- (2) Period ending 31st July, 1972-Messrs. K. Halbert, C. Toolin, J. M. Packham, Mrs. M. Sheehan.
- (3) Period ending 31st July, 1973-Messrs. C. Brown, W. Thornton, R, Uppill, Mrs. D. Carter.

H. R. SMITH, Director of Administration.

# HOSPITALS ACT, 1927-1969.

Medical Department, Perth, 26th August, 1970.

M.6050/62.

HIS Excellency the Governor in Council has been pleased to appoint, under the provisions of the Hospitals Act, 1927-1969, Mr. J. M. Harry (or Deputy) to be a member of the Fremantle Hospital Board of Management for the period ending 31st July, 1971, vice Mr. H. R. Smith, resigned.

H. R. SMITH, Director of Administration.

### HOSPITALS ACT, 1927-1969.

Medical Department, Perth, 26th August, 1970.

M.3037/61.

HIS Excellency the Governor in Executive Council has been pleased to appoint, under the provisions of the Hospitals Act, 1927-1969, Mr. J. M. Harry (or Deputy Mr. B. R. Colcutt) to be a member of the Board of Management of the King Edward Memorial Hospital for Women for the period ending 9th April, 1973, vice Mr. H. R. Smith, resigned.

H. R. SMITH, Director of Administration.

# HOSPITALS ACT, 1927-1969.

Medical Department, Perth, 26th August, 1970.

HIS Excellency the Governor in Exective Council has been pleased to appoint, under the provisions of the Hospitals Act, 1927-1969, the following to be members of the Kondinin District Hospital Board of Management for a period of three years ending 31st July, 1973:-

Messrs. B. Duane, C. D. Lehmann, A. A. Smoker, M. L. Bell.

H. R. SMITH, Director of Administration.

# HOSPITALS ACT, 1927-1969.

Medical Department, Perth, 26th August, 1970.

M.5573/58.

HIS Excellency the Governor in Executive Council has been pleased to appoint, under the provisions of the Hospitals Act, 1927-1969, the following to be members of the Laverton District Hospital Board for a period of one year ending 31st July, 1971:—

Messrs. J. C. MacPherson, M. J. Williams, R. E. Jones, K. S. Comer.

Mesdames L. M. Collopy, M. Comer, D.

Williams

H. R. SMITH, Director of Administration.

#### HOSPITALS ACT 1927-1969.

Medical Department, Perth, 26th August, 1970.

M.5503/61.

HIS Excellency the Governor in Exective Council has been pleased to appoint, under the provisions of the Hospitals Act, 1927-1969, the following to be members of the Mullewa District Hospital Board of Management for a period of one year ending 31st July, 1971.

Messrs. J. J. O'Brien, G. Eves, L. A. Ullrich, A. Moore, H. W. Davidson, T. Harken.

Monsignor E. Bryan.

H. R. SMITH, Director of Administration.

#### HOSPITALS ACT, 1927-1969.

Medical Department, Perth, 26th August, 1970.

M.5385/62.

HIS Excellency the Governor in Executive Council has been pleased to appoint, under the provisions of the Hospitals Act, 1927-1969, the following to be members of the Narembeen District Hospital Board for a period of three years ending 31st July, 1973:—

Messrs. M. Bristow, D. Devine, Mrs. E. Nichols, and Mr. R. Taylor for the period ending 31st July, 1972, vice Mr. C. Milne, resigned.

> H. R. SMITH, Director of Administration.

### HOSPITALS ACT, 1927-1969.

Medical Department, Perth, 26th August, 1970.

M.6665/62.

HIS Excellency the Governor in Executive Council has been pleased to appoint, under the provisions of the Hospitals Act, 1927-1969, the Northampton Shire Council as the Board of Management of the Northampton Hospital for a period of one year ending 31st July, 1971.

H. R. SMITH, Director of Administration.

# HOSPITALS ACT, 1927-1969.

Medical Department, Perth, 26th August, 1970.

M.5585/62.

HIS Excellency the Governor in Executive Council has been pleased to appoint, under the provisions of the Hospitals Act, 1927-1969, the following to be members of the Tambellup Hospital Board for a period of one year ending 31st July, 1971:—

Messrs. E. P. Bradshaw, D. J. Brown, R. Webster.

Mesdames J. M. Bessen, D. Clapp, J. M. Howard, L. Newing, B. Sadler, H. D. Thorn.

> H. R. SMITH, Director of Administration.

# HOSPITALS ACT, 1927-1969.

Medical Department, Perth, 26th August, 1970.

M.5617/58.

HIS Excellency the Governor in Executive Council has been pleased to appoint, under the provisions of the Hospitals Act, 1927-1969, the following to be members of the North Midlands District Hospital Board, Three Springs for a period of three years ending 31st July, 1973:—

Messrs. K. W. Bussenschutt, D. C. Weir, W. Heinrich, H. J. Walster.

H. R. SMITH, Director of Administration. HOSPITALS ACT. 1927-1969.

Medical Department, Perth, 26th August, 1970.

M.5595/58.

HIS Excellency the Governor in Executive Council has been pleased to appoint, under the provisions of the Hospitals Act, 1927-1969, the following to be members of the Williams Hospital Board:—

- Messrs. K. P. Palmer, R. Moseley and Rev. D. F. Blackford for a period of three years ending 31st July, 1973.
- (2) Mr. P. Carter for the period ending 31st July, 1971, vice Mrs. M. Woodhams, resigned.

H. R. SMITH, Director of Administration.

#### HOSPITALS ACT, 1927-1969.

Medical Department, Perth, 26th August, 1970.

M.5570/58.

HIS Excellency the Governor in Executive Council has been pleased to appoint, under the provisions of the Hospitals Act, 1927-1969, the following to be members of the Wyalkatchem-Koorda and Districts Hospital Board:—

- One year ending 31st July, 1971— Mr. A. Favas vice Rev. R. J. F. Molyneux, resigned.
- (2) Two years ending 31st July, 1972— Mr. R. Cole vice Mr. K. W. Cleverly, resigned.
- (3) Three years ending 31st July, 1973— Messrs. W. J. McNee, W. Felgate, H. Reilly and L. Elsegood.

H. R. SMITH, Director of Administration.

# THE OPTOMETRISTS' REGISTRATION BOARD.

AN election to select three Registered Optometrists as nominees for appointment by the Governor as members of the Optometrists Registration Board for a period of three years from 1st December, 1970, will be held on Thursday, 8th October, 1970.

Every person desiring and being qualified to become a member of the Board, shall, no later than 12 o'clock noon on Friday, 18th September, 1970, lodge with the Registrar notice of his intention to seek election, countersigned by at least two persons entitled to vote.

WILLIAM E. ASPINALL,

Registrar.

(97 Colin Street, West Perth 6005, 8th September, 1970.)

HEALTH ACT, 1911-1968.

Department of Public Health,
Perth, 8th September, 1970.

P.H.D. 228/65.

THE appointment of Mr. K. W. Cleverley as Health Inspector for the Shire of Dowerin is approved.

W. S. DAVIDSON, Commissioner of Public Health.

Department of Native Welfare, Perth, 11th September, 1970.

THE undermentioned is hereby notified for general information.

NATIVE (CITIZENSHIP RIGHTS) ACT, 1963. Certificates Issued during July, 1970.

Certificate No.; Name; Place Heard; Date Granted.

2847—Paddy Nance; Derby; 10/7/70.

3022—Malcolm Button; Derby; 10/7/70.

3021—Daisy Button; Derby; 10/7/70.

3021—Daisy Button; Derby; 10/7/70. 3019—Victor Frazer; Derby; 10/7/70.

2951—Jack Mullardy; Derby; 10/7/70.

3020—Willy Williams; Derby; 10/7/70.

3020—Willy Williams; Derby; 10/7/70 3023—Jack Shaw; Derby; 10/7/70.

F. E. GARE, Commissioner of Native Welfare. FISHERIES ACT. 1905-1969.

Department of Fisheries and Fauna, Perth, 28th August, 1970.

F.D. 122/51.

THE Minister for Fisheries and Fauna pursuant to the powers conferred by section 19 of the Fisheries Act. 1905-1969, does hereby declare as follows:—

That with respect to nets known as or called "hand trawl nets," nets of twelve feet in length having meshes throughout of not less than five-eighths of an inch shall, when used or intended to be used in Wilson's Inlet, be lawful nets.

G. C. MacKINNON, Minister for Fisheries and Fauna.

Department of Lands and Surveys, Perth, 11th September, 1970.

IT is hereby notified for general information that the Land Board has determined that the following applications for land shall be granted:—

King Locations, each of 10 acres, situated about 5 miles northwest of Kununurra Townsite, to be leased for the purpose of "Agriculture and Market Gardens".

King Location 205, to Arthur Donald Gray (discharged member of the forces), of C/- P.O. Box 77, Kununurra, W.A.

King Location 218, to Augustus Stewart Grylls and Barbara Jean Grylls, both of C/- P.O. Box, 86, Kununurra, W.A.

King Location 221, to Willem Christiaan Hendrik Raak, of 37 Cajuput Street, Kununurra, W.A.

A. E. HEAGNEY, Under Secretary for Lands.

APPLICATION FOR LEASING.

Reserve No. 12943, Dromedary Hills.

Department of Lands and Surveys, Perth, 11th September, 1970.

Corres. 3641/56.

APPLICATIONS are invited under section 32 of the Land Act, 1933-1969, for the leasing of Reserve 12943 (Dromedary Hills) containing about 33,000 acres for Grazing Purposes for a term of 10 years at a rental of \$90.00 per annum, subject to the following conditions:—

- (1) The land shall not be used for any purpose other than Grazing without the prior approval in writing of the Minister for Lands.
- (2) The lessee shall not cut down fell injure or destroy any living timber or scrub upon the demised land except for the purpose of destroying poisonous growth or by the agistment of stock in reasonable numbers.

- (3) The lessee shall not without the previous consent in writing of the Minister for Lands assign, transfer, mortgage sublet or part with the possession of the demised land.
- (4) The land shall be occupied and used by the lessee for purpose specified within six months of the date of approval of the lease and thereafter will be continuously so used to the satisfaction of the Minister.
- (5) The only residence permitted will be that of the Lessee or a Manager or Manager/ Caretaker.
- (6) The lessee shall maintain existing and future improvements to the satisfaction of the Minister for Lands.
- (7) Compensation shall not be payable to the lessee in respect of any improvements effected by him on the demised land and remaining thereon at the expiration or earlier determination of the lease.
- (8) It shall be lawful for the lessee at any time within the three calendar months immediately following the expiration of the term or earlier determination of the lease, to take down, remove, and carry away any buildings, structures, improvements and plant the property of the lessee.
- (9) The lessee shall, within twelve months from commencement of the lease, fence the external boundaries with a stockproof fence to the satisfaction of the Minister.
- (10) The public shall have at all times free and uninterrupted use of roads or tracks which may exist on the demised land consistent with the efficient operation of the lease.
- (11) The lessee shall indemnify the Minister against all claims for damage to property or persons arising from the use of the land.
- (12) Any person holding a Miner's Right shall have right of entry at all times for the purpose of prospecting and pegging mining tenements on the land.

Applications accompanied by a deposit of \$47.50 must be lodged at the Lands and Surveys Department, Perth on or before Wednesday, 7th October, 1970.

In the event of more applications than one being received, the application to be granted will be determined by the Land Board.

(Plan 41/300.)

A. E. HEAGNEY, Under Secretary for Lands.

### RE-APPRAISEMENT OF TOWN AND SUBURBAN LOTS

Corres. No. 3999/29.

IT is hereby notified, for general information, that under the provisions of the Land Act, 1933-1969, and the Regulations thereunder governing the leasing of Town and Suburban Lands, the Honourable the Minister for Lands has approved the Re-appraisement of the undermentioned lots as from the 1st October, 1970.

	Town	ı	Lot	Lease	Unimprov Va	ed Capital lue	Lessee
					Previous	Re- appraised	
Geraldton Geraldton			 836 837	31/153C 30/153C	\$ 153.33 153.33	\$ 2,500 2,500	E. J. Neil, M. C. Carlson and M. J. Bryant E. J. Neil, M. C. Carlson and M. J. Bryant

# LOCAL GOVERNMENT ACT, 1960-1970.

Closure of Roads.

WHEREAS The Shire of Bassendean, being the owner of the land over or along which the undermentioned road extends have applied to the Shire of Bassendean to close the said road which is more particularly described hereunder, that is to say:-

#### Bassendean.

Corres. 695/13.

B.803. All that portion of Hounsome Street now comprised in Land Titles Office Diagram 40452. (Plan P175-4.)

WHEREAS Frederick Norman Strange and Charles Mark Hick, being the owners of the land over or along which the undermentioned road extends have applied to the Shire of Beverley to close the said road which is more particularly described hereunder, that is to say:—

#### Beverley.

Corres. 9728/11.

B.785. The surveyed road along part of the western and northern boundaries of Avon Location 8505; from the southeastern corner of Avon Location 7144 to the southeastern corner of Avon Location 8593. (Public Plan Youraling 40, Sheet 1.)

WHEREAS Antonio Maiolo, being the owner of the land over or along which the undermentioned road extends has applied to the Shire of Busselton to close the said road which is more particularly described hereunder, that is to say:-

#### Busselton.

Corres. 4060/65.

B.795. The surveyed road along the northeastern side of the former Marybrook Station Yard Reserve and through the former Busselton—Flinders Bay Railway Reserve; from the western alignment of Road No. 4376 to the northeastern alignment of Road No. 7622. (Public Plan 413A/40

WHEREAS Western Aluminium No Liability, being the owner of the land over or along which the undermentioned road extends has applied to the Shire of Kwinana to close the said road which is more particularly described hereunder, that is to say:-

### Kwinana.

Corres. 3063/69.

K.678. All that portion of Walmsley Road along the southeastern boundaries of lot 19 of Cockburn Sound Location 16 and Peel Estate Lot 2181 on Land Titles Office Diagram 34409; from the northeastern alignment of Hope Valley Road to the southwestern alignment of the surveyed road along the northeastern boundary of said lot 19. (P/27 341A/40 B2.)

WHEREAS Rocco Antonio Caridi, Harold Thomas Breeze, Nellie Euphemea Burt Breeze, Keith Browne Woodley, Domenico Cutri, Ivy Olive Walls, The West Australian Trustee Executor and Agency Company Limited, Chris Ahilioptas, Diamonto Ahilioptas, Guiseppe Alvaro, Guiseppa Alvaro, Percy Davies, Romualdas Jodele, Gladys Alice John, Shire of Merredin, Derek William Stockwell, Elizabeth Stockwell, Robert Leslie Hendry, Gaetana Ripepi, Telfer and Carson Pty. Ltd. and Robert James Hendry, being the owners of land over or along which the undermentioned road extends have WHEREAS Rocco Antonio Caridi, Harold Thomas along which the undermentioned road extends have applied to the Shire of Merredin to close the said road which is more particularly described hereunder, that is to say:—

### Merredin.

Corres. 3651/66.

M.731. (a) The surveyed way along the southern boundaries of Merredin Lots 269 to 279 (inclusive); from the southeastern corner of Lot 269 to the southwestern corner of Lot 279.

- (b) The surveyed way along the northern boundaries of Lots 248 to 255 inclusive from the northwest corner of Lot 248 to the northeast corner of Lot 255.
- (c) The surveyed way along the western boundaries of Lots 256 to 260 (inclusive); from the southwestern corner of Lot 256 to the northwestern corner of Lot 260.

(Plan Merredin Townsite.)

WHEREAS Western Aluminium No Liability, being the owner of the land over or along which the undermentioned road extends has applied to the Shire of Murray to close the said road which is more particularly described hereunder, that is to

#### Murray.

Corres. 1545/62.

M.780. (a) The surveyed road extending along the southern boundaries of Lots 1 to 9 inclusive of Murray Location 1 and extending eastwards to the western boundary of Lot 11, as shown on Land Titles Office Plan 3667.

(b) The surveyed road extending along the eastern boundary of Lot 9 of Murray Location 1, as shown on Land Titles Office Plan 3667.

(Public Plan 380 D/40 C3.)

WHEREAS we, Roy Hudson, Dorothy Olive May Hudson, Colin Melville Holmes and the Minister for Lands, being the owners of the land over or along which the undermentioned road extends have applied to the Shire of Nyabing-Pingrup to close the said road which is more particularly described hereunder, that is to say:-

# Nyabing-Pingrup.

Corres. 3548/27, V2.

N.472. The surveyed roads, plus widenings, through Kent Location 1170 and along the northeast boundary of Location 989; from the northern boundary of Location 1170 to the eastern corner of Location 989. (Public Plan 407/80 D4.)

WHEREAS we, Robert Leslie Bairstow, Executor Estate late Raymond Harvey Bairstow (deceased), and Winifred Mary Bairstow, being the owners of the land over or along which the undermentioned road extends have applied to the Shire of Plantagenet to close the said road which is more particularly described hereunder, that is to say:-

# Plantagenet.

Corres. 651/61.

P.617. That portion of Road No. 2143 along part of the southern boundaries of Plantagenet Location 3259; from the southern boundary of Location 2853 to the southwestern alignment of Road No. 13964. (Public Plan 445/80 E4.)

WHEREAS Minister for Lands, being the owner of the land over or along which the undermentioned roads extend has applied to the Shire of Wyndham-East Kimberley to close the said roads which are more particularly described hereunder, that is to say:-

# Wyndham-East Kimberley.

Corres. 731/70.

W.928. The following streets, plus widenings, in Kununurra Townsite as created on Original Plan 10278:-

(1) The whole of Beefwood Street, Wattle Street, Native Apple Avenue, Miniata Street, Melalecua Drive, Sorghum Street, Woollybutt Drive, Erythrina Street, Grevilla Street, Carbeen Street, Greybox Street and Yellowood Drive.

- (2) That portion of Ironwood Drive extending from the southern alignment of Barringtonia Avenue to the eastern alignment of Messmate Drive.
- (3) Portion of Duncan Highway. (Plan Kununurra Townsite.)

And whereas the Council has assented to the said applications; and whereas the Governor in Executive Council has approved those requests; it is hereby notified that the said roads are hereby closed.

A. E. HEAGNEY, Under Secretary for Lands.

#### ERRATUM.

Bush Fires Board, West Perth, 11th September, 1970.

IN Government Gazette dated 4th September, 1970, page 2837 column 2 under zone 6, line 27 after "Gingin" insert "(except that the commencing date shall be the 24th November, 1970)".

A. SUTHERLAND, Secretary, Bush Fires Board.

BUSH FIRES ACT, 1954.

Section 38.

Appointment of Bush Fire Control Officers.

Bush Fires Board, West Perth, 11th September, 1970.

IT is hereby notified that the following Shire Councils have approinted the following persons as bush fire control officers for their municipalities:—

Boddington: H. E. Carrots.

Carnarvon: E. Ward, C. Newland, D. Lowe, L. De-Boni, I. Wansborough and K. Baston.

Murchison: V. Thomas and K. Allen. Northam Shire: D. J. Lamperd.

The following appointments have been cancelled:—

Boddington: T. Curnow.

Boulder: A. E. Rasmussen.

Carnarvon: A. J. Warren, A. W. Johnston, A. Stone, G. G. Craig, T. Wansborough and M. Critch.

Murchison: B. Walton and C. E. Jones.

Sandstone: R. Bowman.

A. SUTHERLAND, Secretary, Bush Fires Board.

BUSH FIRES ACT, 1954. (Section 24, Regulation 16.)

Authorised Officers.

Bush Fires Board, West Perth, 11th September, 1970.

Corres. 559.

IT is hereby notified that the Bush Fires Board has appointed Mr. V. Cavanagh under the provisions of the Bush Fires Act and regulations made thereunder, to issue permits for the purpose of burning clover in the Shire of Boddington.

A. SUTHERLAND, Secretary, Bush Fires Board.

BUSH FIRES ACT, 1954. (Section 17.)

Suspension of the Prohibited Burning Times.

Bush Fires Board, West Perth, 11th September, 1970.

Corres. 815.

IT is hereby notified that the Hon. Minister administering the Bush Fires Act, under the authority contained in section 17 of the Bush Fires Act, 1954,

hereby suspends the operation of all declarations prohibiting the setting fire to the bush only so far as the declarations extend to the burning of bush during the periods from the 1st October, 1970, to the 14th December, 1970, inclusive and from the 15th March, 1971, to the 31st May, 1971, inclusive on land in prohibited burning Zone No. 1 (Metropolitan Fire District Zone) as defined in the Government Gazette No. 83 of the 4th September, 1970, subject to the conditions that all burning carried out under the provisions of these suspensions shall be carried out in accordance with the conditions specified hereunder.

#### Specified Conditions.

Periods 1st October, 1970, to the 31st October, 1970, inclusive and the 1st April, 1971, to the 31st May, 1971, inclusive: Bush may be burnt subject to reasonable precautions being taken to prevent the escape of fire.

Periods 1st November, 1970, to the 14th December, 1970, inclusive and the 15th March, 1971, to the 31st March, 1971, inclusive:—

- (1) Where the area of the land on which the proposed burning is to take place does not exceed one half of one acre—
  - (a) Stumps, fallen trees, limbs of trees, branches, logs, cleared scrub and other debris resulting from clearing operations may be burnt provided that a permit to burn is first obtained from an officer appointed by the Council of the municipality in which the land, on which the bush it is proposed to burn, is situated or from an officer appointed by the Fire Brigades Board under the provisions of the Fire Brigades Act, 1942, and amendments and stationed within the Metropolitan Fire District as defined under that Act and that the conditions prescribed in the permit are complied with. The permit must be obtained from the office of the Council or the nearest manned Fire Station to the land on which the bush is proposed to be burnt.
  - (b) Standing bush may be burnt without a permit provided that:—
    - (i) a firebreak at least three feet wide cleared of all inflammable material has first been provided inside all external boundaries of the land and also immediately surrounding all buildings situated on the land;
    - (ii) at least two able bodied persons fifteen years of age or over are in attendance during the whole of the time in which the fire is burning;
    - (iii) a hose long enough to reach all parts of the area to be burnt is provided and has water flowing through it continuously during the whole of the time in which the fire is burning; or
    - (iv) where reticulated water is not available, alternative firefighting equipment of the nature of shovels, rakes, beaters, water in buckets, or similar equipment, sufficient to control the escape of the fire is provided.
- (2) Where the area of the land on which the proposed burning is to take place exceeds one half of one acre: Bush may only be burnt provided that a firebreak

at least ten feet wide (or of such greater width as specified in the permit) is first cleared, immediately inside all external boundaries of the land and also immediately surrounding all buildings situated on the land and a permit to burn is obtained from an officer appointed by the Council of the municipality in which the land, on which the bush it is proposed to burn, is situated or from an officer appointed by the Fire Brigades Board under the provisions of the Fire Brigades Act, 1942, and amendments and stationed within the Metropolitan Fire District as defined under that Act and that the conditions prescribed in the permit are complied with. The permit must be obtained from the office of the Council or the nearest manned Fire Station to the land on which the bush is proposed to be burnt.

11 September, 1970.]

(3) Notwithstanding the provisions of paragraph (1) and (2) herein, an officer appointed by the Council of the municipality in which the land, on which the bush it is proposed to burn, is situated or an officer appointed by the Fire Brigades Board under the provisions of the Fire Brigades Act, 1942, and amendments and stationed within the Metropolitan Fire District as defined under that Act may refuse to issue a permit to set fire to the bush on any land, if in his opinion, it would not be safe for the proposed burning to be carried out.

> A SUTHERLAND. Secretary, Bush Fires Board.

#### BUSH FIRES ACT, 1954.

Notice to all Owners and/or Occupiers of Land in the Town of Geraldton.

PURSUANT to the powers contained in section 33 of the above Act, you are hereby required on or before the 14th day of December, 1970, or within fourteen days of the date of your becoming owner or occupied should this be after the 14th day of December, 1970, to remove from the land owned or occupied by you, all infiammable materials or to clear firebreaks in accordance with the following and thereafter to maintain the land or the fire-breaks clear of infiammable materials up to and including the 31st day of March, 1971.

- (1) Where the area of the land is one-half of one acre or less, all infiammable material on the land shall be removed from the whole of the land.
- (2) Where the land exceeds one-half of one acre in area, firebreaks at least 6 feet wide shall be cleared of all inflammable material immediately inside all external boundaries of the land and also immediately surrounding all buildings situated on the land.

If it is considered to be impracticable for any reason to clear firebreaks or to remove inflammable material from land as required by this notice, you may apply to the Council or its duly authorised officer, not later than the 15th November, 1970, for permission to provide firebreaks in alternative positions or to take alternative action to abate fire hazards on the land. If permission is not granted nazards on the land. If permission is not granted by the Council or its duly authorised officer, you shall comply with the requirements of this notice. "Inflammable material" is defined for the purposes of this notice to include bush, timber, boxes, cartons, paper and like inflammable materials, rubbish and also any combustible matter, but does not include green standing trees, or growing bushes and plants in gardens or lawns.

The penalty for failing to comply with this notice is a fine of not less than \$10, nor more than \$200, and a person in default is also liable, whether prosecuted or not, to pay the cost of performing the work directed in this notice if it is not carried out by the owner or occupier by the date required by this notice.

If the requirements of this notice are carried out by burning, such burning must in accordance with the relevant provisions of the Bush Fires Act.

By Order of the Council,

J. F. CAMERON. Town Clerk.

# BUSH FIRES ACT, 1954.

Shire of Armadale-Kelmscott.

#### Fire Control.

Notice to all Owners and/or Occupiers of Land in the Shire of Armadale-Kelmscott.

PURSUANT to the powers contained in section 33 of the Bush Fires Act, 1954, you are hereby required on or before 30th November, 1970, to remove from land owned or occupied by you all inflammable material or to clear firebreaks in accordance with the following and thereafter to maintain the land or the firebreaks clear of infiammable material up to and including the 14th day of March, 1971.

- On land within a townsite or within an area zoned for urban development under the Metropolitan Region Scheme: Clear of all infiammable material firebreaks at least 6 feet wide immediately inside all external boundaries of the land.
- On Rural Land: Clear of all infiammable material firebreaks at least 6 feet wide immediately inside all external boundaries of the land and also immediately surrounding all buildings and hay-stacks or groups of buildings and hay-stacks or groups of buildings and hay-stacks situated on the land.
- 3. Drain: An existing drain shall NOT form portion of the firebreak required by this notice.
- 4. If it is considered impracticable for any reason to clear firebreaks or to remove inflammable material from the land as required by this notice, you may apply to the Council or its duly authorised officer not later than the 16th November, 1970, for permission to provide firebreaks in alternative positions or to take alternative action to abate fire hazards on the land. If permission is not granted by the Council or its duly authorised officer you shall comply with the requirements of this notice.

Infiammable Materials: This is defined for the purpose of this notice to include bush (which is defined in the Bush Fires Act as trees, bushes, plants, stubble, scrub and undergrowth of all kinds whatsoever whether alive or dead and whether standing or not standing and also a part of a tree, bush, plant, or undergrowth, and whether severed thereform or not so severed. The term does not include sawdust, and other waste timber resulting from the sawmilling of timber in a sawmill whilst the sawdust and other waste timber remains upon the premises of the sawmill in which the sawmilling is carried on); timber, boxes, cartons, paper and like inflammable materials, rubbish and also any combustible matter, but does not include green standing trees or growing bushes and plants in gardens or lawns.

Penalty: The penalty for failing to comply with this notice is a fine of not less than \$10.00 nor more than \$200.00 and the person in default is also liable, whether prosecuted or not, to pay the cost of performing the work directed in this notice if it is not carried out by the owner or occupier by the date required by this notice.

If the requirements of this notice are carried out by burning, such burning must be in accordance with the relevant provisions of the Bush Fires Act.

By Order of the Council.

A. E. RASMUSSEN, Shire Clerk.

# BUSH FIRES ACT, 1954.

Esperance Shire Council.

Notice to Owners and Occupiers of Land within the Shire of Esperance.

PURSUANT to the powers contained in Section 33 of the above Act, you are hereby required on or before the 1st day of November 1970, (or by such other date as is necessary to comply with paragraph 1 (d) herein) to plough, scarify, cultivate or otherwise clear and thereafter maintain free of all infiammable material until the 31st day of March 1971, firebreaks of the following dimensions and in the following positions on the land owned or occupied by you:—

#### 1. Rural Lands:

- (a) North Ward: Along the whole of the external boundaries of the property and within one chain of the perimeter of any buildings, group of buildings or haystacks, a firebreak of not less than 10 feet in width.
- (b) Central, East and West Wards: Along the whole of the external boundaries of the property except where those boundaries are in bush and adjoin cleared land, a firebreak of not less than 10 feet in width. Inside and along the whole of any portion of the external boundaries of the property where that portion is in bush and adjoins cleared land, a firebreak of not less than 66 feet in width. Within one chain of the perimeter of any buildings, group of buildings, or haystacks, a firebreak of not less than 10 feet in width.
- (c) All properties exceeding 5,000 acres: Where the total area of a property exceeds 5,000 acres additional firebreaks of not less than 10 feet in width must be provided in such positions as to divide the property into areas not exceeding 5,000 acres, each area being completely surrounded by a firebreak.
- (d) Where the bush on land owned or occupied by you has been bulldozed, chained or prepared in any similar manner for clearing by burning (whether you intend to burn the bush or not) you shall forthwith clear a firebreak not less than one chain wide immediately inside the external boundaries of land on which bulldozed, chained or otherwise prepared bush is situated.
- 2. Townsite Land: Clear of all inflammable materials, firebreaks at least six feet wide immediately inside all external boundaries of the land and also immediately surrounding all buildings and/or haystacks or groups of buildings and/or haystacks situated on the land.
- 3. Bulk or Drum Fuel Storage Sites: All Bulk or Drum Fuel Storage sites to be totally cleared of infiammable materials for a minimum distance of 20 feet around the storage site.

If for any reason it is considered impracticable to provide firebreaks in the position required by this notice, the approval of the Shire Council must be sought to construct such firebreaks in an alternative position. Approval to any such variation will only be granted where the bush fire control officer for the area has first signified his approval to the variation. If the necessary approval is refused, you shall comply with the requirements of this notice.

Note: Failure to comply with these requirements will result in legal action. Penalty, a fine of not less than \$10.00 nor more than \$200.00. In addition, the Council may carry out the work required and recover the costs and expenses incurred.

By Order of the Council,
O. D. DRYSDALE,
Shire Clerk.

BUSH FIRES ACT, 1954. (Section 33.)

Shire of Murray-Pinjarra.

Firebreak Order.

Burning is not Permitted on Sundays. (Except in areas defined in Item No. 4.)

Notice to Owners and/or Occupiers of Land. PURSUANT to the powers contained in the above Act, you are hereby required by the 30th November, 1970, to clear, and thereafter maintain clear, of all inflammable material, until the 15th March, 1971, firebreaks in the positions, and by the dates, as set out hereunder.

- 1. Rural Lands—breaks to be completed by 30th November, 1970:
  - (a) On all land, having an area of 1 acre or more, which is not within a townsite or subdivision, a firebreak at least 6 feet wide, inside and along the external boundaries of all properties.
  - (b) Immediately surrounding all buildings and haystacks or within 5 chains of the perimeter of all buildings and haystacks.
- 2. Townsites—breaks to be completed by 30th November, 1970: On all land a firebreak 6 feet wide inside the external boundaries of such land having an area of 1 acre or more. Lots of less than 1 acre to be cleared of all infiammable material.
- 3. Subdivisions approved by Shire Council-breaks to be completed by 30th November, 1970:
  - On all lots having an area of less than 1 acre, a firebreak of 6 feet wide inside and along the external boundaries of each lot, or all infiammable material must be cleared from each lot.
  - On all lots having an area of 1 acre or more, a firebreak at least 6 feet wide inside and along the external boundaries of each lot.
  - Where several adjacent lots are held by one owner, the break may be provided along the perimeter of such holdings.
- 4. Sunday Burning—Subdivisional Residential Lots Only:
  - Between 15th October and 30th November, 1970, burning on Sundays is permitted for the purpose of removing fire hazards from residential lots within the subdivisions of Murray Bend, Ravenswood, North and South Yunderup and Furnissdale.
  - Owners are requested to exercise caution when undertaking burning operations and should not proceed to burn during high temperatures or under conditions when a fire could escape from effective control.
  - Absentee Owners of Subdivisional Lots: Contractors are available in the subdivisional areas to undertake this work if required. Arrangements should be made with contractor direct at an early date, to ensure that breaks are completed by required date.
  - It is the owner's responsibility to ensure that the firebreaks comply with this order. The Shire will not arrange for this work to be done.

Note: If, for any reason, it is considered impractical to comply with any provision of this order, a written application for a variation may be made to the Shire Clerk and must reach him no less than two weeks prior to the date by which the firebreak is required to be established. Any such application must bear the signature of the fire control officer for the area, signifying his agreement to the variation.

Inspections: An officer of the council will inspect properties and prosecutions could result where this order is not complied with.

Penalty: Minimum fine, \$10; maximum, \$200.

By Order of the Council,

J. W. SIBBALD, Shire Clerk.

### BUSH FIRES ACT, 1954.

Shire of Swan.

Notice to Owners and/or Occupiers of Land in the Shire of Swan.

PURSUANT to the powers contained in section 33 of the above Act you are hereby required on or before the date referred to below, to remove from the land owned or occupied by you all infiammable material or to clear firebreaks in accordance with

the following, and thereafter to maintain the land or the firebreaks clear of infiammable material up to and including the date referred to below.

1. In respect of land owned or occupied by you outside the Metropolitan Fire District as defined hereunder you shall on or before the 15th day of November, 1970, or within fourteen days of the date of your becoming owner or occupier should this be after the 15th day of November, 1970:—

#### A. On Rural Land-

- (1) where the area of the land is 300 acres or less, clear of all inflammable material firebreaks at least ten feet wide inside all external boundaries of the land—
  - (a) Immediately adjacent to and completely surrounding all land which has been cleared or partly cleared; and
  - (b) within three chains of the perimeter of any haystack, building or group of buildings, so positioned as to completely surround such haystack, building or group of buildings; and
- (2) where the area of cleared or partly cleared land is more than 300 acres, clear of all inflammable material additional firebreaks in such positions as to divide the land into areas not exceeding 300 acres, each separate area to be completely surrounded by firebreaks inside all external boundaries of the land and thereafter maintain the firebreaks clear of inflammable material up to and including 31st March, 1971.
- B. On Townsite Land or Land Subdivided for Residential Purposes: Clear of all infiammable material firebreaks at least ten feet wide immediately inside all external boundaries of the land and also immediately surrounding all buildings situated on the land, and thereafter maintain the firebreaks clear of infiammable material up to and including the 31st March, 1971.
- C. Fuel Dumps and Depots: Remove all infiammable material from all land where fuel drum ramps or dumps are located and, where fuel drums whether containing fuel or not are stored, to a distance of at least twelve feet outside the permieter of any drum, ramp or stack of drums, and thereafter maintain the firebreaks clear of infiammable material up to and including 31st March, 1971.
- 2. In respect of land owned or occupied by you within the Metropolitan Fire District (as defined hereunder) you shall on or before the 14th day of December, 1970, or within fourteen days of your becoming owner or occupier should this be after the 14th day of December, 1970, clear of all inflammable material, firebreaks at least ten feet wide immediately inside all external boundaries of the land and also immediately surrounding all buildings situated on the land, and thereafter maintain the firebreaks clear of all inflammable material up to and including the 14th day of March, 1971.

If it is considered to be impracticable for any reason to clear firebreaks or to remove infiammable material from land as required by this notice, you may apply to this Council or its duly authorised officer not later than the 1st day of November, 1970, in respect of land outside the Metropolitan Fire District (as defined hereunder) and not later than the 1st day of December, 1970, in respect of land within the Metropolitan Fire District (as defined hereunder) for permission to provide firebreaks in alternative positions or to take alternative action to abate fire hazards on the land. If permission is not granted by the Council or its duly authorised officer, you shall comply with the requirements of this notice.

"Metropolitan Fire District": Is defined for the purposes of this notice as all that portion of land situate within the Municipal District of the Shire of Swan bounded by lines starting from a point on the present boundary of the Shire of Swan and the northern boundary of Swan location I; thence generally easterly along that boundary to the eastern side of Lot 109, thence generally southerly along the eastern sides of Lots 109, 110 and 111 to a point where the present boundary of the Shire of Swan intersects the eastern boundary of Lot 111; thence generally northwesterly along the present boundary of the Shire of Swan to the starting point and all that portion of land situate within the Municipal District of the Shire of Swan bounded by lines starting from the intersection of a line joining the southeastern corner of Perth Shire Location 104 and the intersection of the northeastern boundary of Swan Location T, with the southern alignment of Walter Road (Road Number 250), with the northern side of Marshall Road (Road the northern side of Marshall Road (Road Number 809), a point on the present boundary of the Shire of Swan, and extending generally easterly along that side to a point situate in prolongation northerly of the eastern side of Road Number 11867; thence generally southwesterly to and along that side and southerly along the eastern side of Camboon Road to the northern side of Truganina Road; thence easterly along that side, the northern boundary of Location L and the northern side of Middle Swan Road to the southeastern corner of Location K1 on the the southeastern corner of Location K1 on the right bank of the Swan River; thence north-easterly to the southwestern corner of Location 12 on the left bank of the Swan River; thence 12 on the left bank of the Swan River; thence easterly along the southern boundary of that Location to the northernmost northwestern corner of Location 1114, a point on the present boundary of the Shire of Swan thence generally southerly, westerly, again southerly, again westerly, again westerly, again southerly, again southerl westerly, northerly, northeasterly, again south-westerly, again southeasterly, again southwesterly, northwesterly, again southwesterly, again south-easterly, again southwesterly, again northwesterly, generally northerly, again westerly, again northerly, again westerly, again northerly, again westerly, again northwesterly along the boundaries of that Shire to the starting point.

The penalty for failing to comply with this notice is a fine of not less than \$10, nor more than \$200, and a person in default is also liable whether prosecuted or not to pay the cost of performing the work directed in this notice if it is not carried out by the owner or occupier by the date required by this notice.

If the requirements of this notice are carried out by burning, such burning must be in accordance with the relevant provisions of the Bush Fires Act.

By Order of the Council,

T. J. WILLIAMSON, Shire Clerk.

# BUSH FIRES ACT, 1954.

Shire of Westonia.

Notice to all Owners and/or Occupiers of Land in the Shire of Westonia.

PURSUANT to the powers contained in section 33 of the above Act, all owners and/or occupiers are hereby required on or before the 1st day of November, 1970, to clear of all inflammable material fire-breaks not less than 10 feet wide in the following positions on all rural and townsite land owned or occupied by you and thereafter to maintain the firebreaks clear of inflammable material up to and including the 31st day of January, 1971:—

- (1) Immediately inside all external boundaries of the land; and
- (2) In such other positions as is necessary to divide land in excess of 1,000 acres into areas not exceeding 1,000 acres, each completely surrounded by a firebreak; and

- (3) Immediately surrounding any part of the land used for pasture or crop; and
- Immediately surrounding all buildings, haystacks and fuel ramps situated on the land.

If it is considered to be impracticable for any reason to clear firebreaks as required by this notice, application should be made to the Council or its duly authorised officer not later than the 15th day of October, 1970, for permission to provide fire-breaks in alternative positions on the land. If permission is not granted by the Council or its duly authorised officer, owners and/or occupiers shall comply with the requirements of this notice.

The penalty for failing to comply with this notice and a person in default is also liable, whether prosecuted or not, to pay the cost of performing the work directed in this notice if it is not carried out by the owner or occupier by the date required by this notice.

If the requirements of this notice are carried out by burning, such burning must be in accordance with the relevant provisions of the Bush Fires Act.

By Order of the Council,

D. N. MARSH Shire Clerk.

TOWN PLANNING AND DEVELOPMENT ACT, 1928 (AS AMENDED).

Advertisement of Approved Town Planning Scheme Amendment.

Town of Bunbury Town Planning Scheme No. 5-Amendment No. 13.

T.P.B. 853/6/2/6, Pt. O.

T.P.B. 853/6/2/6, Pt. O.

IT is hereby notified for public information, in accordance with section 7 of the Town Planning and Development Act, 1928 (as amended), that the Hon. Minister for Town Planning approved the Town of Bunbury Town Planning Scheme Amendment on the 7th September, 1970 for the purpose of rezoning lot 36 Constitution Street from Residential "B" to Commercial "B".

E. C. MANEA,

Mayor.

E. S. TREZISE, Acting Town Clerk.

TOWN PLANNING AND DEVELOPMENT ACT, 1928 (AS AMENDED).

Notice that a Town Planning Scheme Amendment has been Prepared and is Available for Inspection.

Shire of Irwin Town Planning Scheme No. 1 (Dongara)—Amendment No. 3.

T.P.B. 853/3/9/1.

NOTICE is hereby given that the Irwin Shire Council in pursuance of its powers under the Town Planning and Development Act, 1928 (as amended) has prepared a Town Planning Scheme amendment for the purpose of rezoning lot 6 Geraldton Highway from Residential to Commercial.

All plans and documents setting out and ex-All plains and documents setting out and explaining the amendment have been deposited at Council offices, Dongara, and will be open for inspection without charge during the hours of 9.00 a.m. and 5.00 p.m. on all days of the week except Saturdays, Sundays and Public Holidays until and including the 2nd October, 1970.

The plans and documents have also been deposited at the office of the Town Planning Department, Perth, and will similarly be open for inspection for the same period between the hours of 10 a.m. and 4 p.m.

Any person desirous of objecting to the amendment should set forth in writing his/her objections and lodge them with Shire Clerk, Shire of Irwin, P.O. Box 21, Dongara 6525, on or before the 2nd October, 1970.

J. PICKERING. Shire Clerk. TOWN PLANNING AND DEVELOPMENT ACT, 1928, (AS AMENDED)

Shire of Wanneroo.

Advertisement of Resolution Deciding to Prepare A Town Planning Scheme.

Town Planning Scheme No. 4, "Wanneroo Town Centre Scheme".

NOTICE is hereby given that the Shire Council of Wanneroo, on the 26th day of August, 1970 passed the following Resolution:-

Resolved that the Council, in pursuance of section 7 of the Town Planning and Develsection 7 of the Town Planning and Development Act, 1928 (as amended), prepare the above Town Planning Scheme with reference to an area situate wholly within the Shire of Wanneroo and enclosed within the inner edge of a black border on a plan now produced to the Council and marked and certified by the Shire Clerk under his hand dated the 26th day of August, 1970, as "Scheme Area Map."

Dated this 7th day of September, 1970.

N. S. BENNETTS Shire Clerk.

TOWN PLANNING AND DEVELOPMENT ACT, 1928, (AS AMENDED).

Shire of Wanneroo.

Advertisement of Resolution Deciding to Prepare A Town Planning Scheme.

Town Planning Scheme No. 5, "Gnangara Industrial Area Scheme".

NOTICE is hereby given that the Shire Council of Wanneroo, on the 26th day of August, 1970 passed the following Resolution:-

Resolved that the Council, in pursuance of section 7 of the Town Planning and Development Act, 1928 (as amended), prepare the above Town Planning Scheme with reference to an area situate wholly within the Shire of Wanneroo and enclosed within the inner edge of a black border on a plan now produced to the Council and marked and certified by the Shire Clerk under his hand dated the 26th day of August, 1970, as "Scheme Area Map."

Dated this 7th day of September, 1970.

N. S. BENNETTS Shire Clerk.

TOWN PLANNING AND DEVELOPMENT ACT, 1928, (AS AMENDED).

Shire of Wanneroo.

Advertisement of Resolution Deciding to Prepare A Town Planning Scheme.

Town Planning Scheme No. 6, "Greenwood Scheme."

NOTICE is hereby given that the Shire Council of Wanneroo, on the 2nd day of September, 1970 passed the following Resolution:—

Resolved that the Council, in pursuance of section 7 of the Town Planning and Development Act, 1928 (as amended), prepare the above Town Planning Scheme with reference to an area situate wholly within the Shire of Wanneroo and enclosed within the in the inper edge of a block border or a section. in the inner edge of a black border on a plan now produced to the Council and marked and certified by the Shire Clerk under his hand dated the 2nd day of September, 1970, as "Scheme Area Map."

Dated this 7th day of September, 1970.

N. S. BENNETTS. Shire Clerk. TOWN PLANNING AND DEVELOPMENT ACT, 1928, (AS AMENDED).

Shire of Wanneroo.

Advertisement of Resolution Deciding to Prepare A Town Planning Scheme.

Town Planning Scheme No. 7, "Girrawheen Scheme."

NOTICE is hereby given that the Shire Council of Wanneroo, on the 2nd day of September, 1970 passed the following Resolution:—

Resolved that the Council, in pursuance of section 7 of the Town Planning and Development Act, 1928 (as amended), prepare the above Town Planning Scheme with reference to an area situate wholly within the Shire of Wanneroo and enclosed within the inner edge of a black border on a plan now produced to the Council and marked and certified by the Shire Clerk under his hand dated the 2nd day of September, 1970, as "Scheme Area Map."

Dated this 7th day of September, 1970.

N. S. BENNETTS, Shire Clerk.

COUNTRY TOWNS SEWERAGE ACT, 1948-1967.

Corrigin Sewerage.

Reticulation Area No. 2.

Preliminaries to Construction.

Notice of Intention.

P.W.W.S. 335/70.

NOTICE is hereby given of the intention of the Minister for Water Supply, Sewerage and Drainage to undertake the construction of the Works hereinafter described by virtue of the powers contained under the provisions of the Country Towns Sewerage Act, 1948-1967.

Description of the Proposed Works.

6 in. and 4 in. diameter reticulation pipe sewers with manholes and all other appurtenances connected therewith.

The Locality in which the Proposed Works Will be Constructed.

Portion of the Shire of Corrigin between Kunjin Street and Short Street; Lynch Street and the eastern boundary of Avon Location 9110.

The Purpose for which the Proposed Works are to be Constructed and the Parts of the Area intended to be Sewered.

- (a) For the disposal of sewage and to connect premises to the main sewer.
- (b) Portion of the Shire of Corrigin within the boundary commencing at the intersection of Kirkwood Street and Jose Street and proceeding east along the centre of Jose Street for a distance of 194 feet; thence north for a distance of 107 feet into Lot 176 Kirkwood Street; thence east to the centre of Gayfer Street; thence north along the centre of Gayfer Street to a point opposite the centre of Janes Drive; thence easterly to and along the centre of Janes Drive to a point opposite the centre of Turner Avenue; thence east to and along the centre of Siemons Avenue; thence southerly and westerly along the centre of Siemons Avenue; thence south along the centre of Gayfer Street; thence south along the centre of Gayfer Street; thence southeasterly along the centre of Centenary Avenue; thence southeasterly along the centre of Centenary Avenue to a point opposite the centre of the R.O.W. adjacent to the eastern boundary of Lot 351 Centenary Avenue; thence southwesterly to and along the centre of the said R.O.W. and its prolongation to a point 800 feet from the centre of Centenary Avenue; thence west to and across Reserve 26073 Lot 391 Kirkwood Street to the centre of Kirkwood Street to a point opposite the southern boundary of Reserve 22105; thence west to and along the said boundary to the centre

of Lynch Street; thence north along the centre of Lynch Street to a point opposite the centre of Larke Crescent; thence east to and along the centre of Larke Crescent to the centre of Kirkwood Street; thence north along the centre of Kirkwood Street to the point of commencement as shown shaded on Plan P.W.D., W.A. 45789.

The Times when and Places at which Plans Sections and Specifications may be Inspected.

At the office of the Minister for Water Supply, Sewerage and Drainage, Public Works Department, 2 Havelock Street, West Perth; the water supply office of the Public Works Department, Merredin; and at the office of the Shire of Corrigin, Corrigin, for one month on and after the 14th day of September, 1970, between the hours of 10.a.m. and 3.30 p.m.

ROSS HUTCHINSON, Minister for Water Supply, Sewerage and Drainage.

# NOTE.

Section 14 of the Country Towns Sewerage Act, 1948-1967 provides that:

- Any local authority or person interested may object in writing to the construction of the proposed Works.
- (2) Every such objection shall be lodged with the Minister, within one month from the date of the publication of the advertisement in the Government Gazette.

Section 66 empowers the Minister to make and levy sewerage rates in respect of all rateable lands, within any area in which a sewer or any part thereof is completed and ready for use.

COUNTRY TOWNS SEWERAGE ACT, 1948-1967.

Sewerage—Katanning.

Reticulation Area No. 4.

No. 2 Pumping Station and Rising Main.

Preliminaries to Construction.

Notice of Intention.

P.W.W.S. 733/70.

NOTICE is hereby given of the intention of the Minister for Water Supply, Sewerage and Drainage to undertake the construction of the Works hereinafter described by virtue of the powers contained under the provisions of the Country Towns Sewerage Act, 1948-1967.

Description of the Proposed Works.

- (a) 9 in., 6 in and 4 in. diameter reticulation pipe sewers with manholes and all other appurtenances connected therewith.
- (b) A brick pumping station with reinforced concrete well and overflow sump to be situated on Lots 8 and 9 Beaufort Street at the corner of Beaufort and Langley Streets, together with a 6 in. diameter reinforced concrete rising main, commencing at the said pumping station and proceeding northeasterly to a point 5 feet north of the southern boundary of Beaufort Street; thence southeasterly parallel to the said southern boundary to the end of Beaufort Street and continuing across Cornwall Street and the Railway Reserve to a point on the eastern boundary of the said Railway Reserve 5 feet north of the southern boundary of Creek Street; thence east parallel to the said southern boundary to a point 5 feet east of the prolongation of the eastern boundaries of Lots 3, 1 and 2 of Kojonup Location 255; thence southerly parallel to the said eastern boundaries into the existing Katanning Sewage Treatment Works site, together with all appurtenances connected therewith, as shown on Plan P.W.D., W.A. 45843-1-1.

The Locality in which the Proposed Works will be Constructed.

- (a) Portion of the Shire of Katanning between Rogers Avenue and Piesse Street; Clive Street East and Park Street.
- (b) Portion of the Shire of Katanning between the Great Southern Railway and Blantyre Street; Clive Street West and Arnold Street.

The Purpose for which the Proposed Works are to be Constructed and the Parts of the Area Intended to be Sewered.

(a) For the disposal of sewage and to connect premises to the main sewer.

(b) Portion of the Shire of Katanning within the Boundary commencing at a point in the centre of Clive Street East opposite the centre of Rogers Avenue and proceeding southeasterly to and along the centre of Rogers Avenue to the centre of Park Street; thence southwesterly along the centre of Park Street to a point opposite the southwestern boundary of Lot 40 Park Street; thence northwesterly to and along the said southwestern boundary and its prolongation to the centre of the R.O.W. that runs southwesterly off Rogers Avenue parallel to Park Street; thence southwesterly along the centre of the said R.O.W. to the centre of the R.O.W. that runs northwesterly off Park Street parallel to Piesse Street; thence southeasterly along the centre of the said R.O.W. to a point opposite the southeastern boundary of Lot 3 Piesse Street; thence southwesterly to and along the said southeastern boundary and its prolongation to the centre of Piesse Street; thence northwesterly along the centre of Piesse Street to a point opposite the northwestern boundary of Lot 36 Piesse Street; thence northwestern boundary of Lot 34 Rogers Avenue; thence northwestern boundary of Lot 34 Rogers Avenue; thence northwesterly along the said southwestern boundary and its prolongation to the southwestern boundary of part Lot 4 Rogers Avenue; thence southwesterly along the said southwestern boundary of the said part Lot 4; thence northwesterly along the said southwestern boundary and its prolongation to the centre of the R.O.W. that runs northeasterly off Piesse Street parallel to Clive Street East; thence northwesterly to and along the said southwestern boundary and its prolongation to the centre of the said R.O.W. to a point opposite the southwestern boundary and its prolongation to the centre of the said southwestern boundary and its prolongation to the centre of the said southwestern boundary and its prolongation to the centre of Clive Street East; thence northeasterly along the centre of Clive Street East; thence northeasterly along the centre of

(c) Portion of the Shire of Katanning within the boundary commencing at the intersection of Bokarup and Britannia Streets and proceeding southwesterly along the centre of Bokarup Street to the centre of Beaufort Street; thence southeasterly along the centre of Beaufort Street to the centre of Langley Street; thence southwesterly along the centre of Langley Street to a point opposite the southwestern boundary of Lot 11 Langley Street; thence northwesterly to and along the said southwestern boundary and its prolongation to the centre of Bay Street; thence southwesterly along the centre of Bay Street to a point opposite the southwestern boundary of Lot 131 Bay Street; thence northwesterly to and along the said southwestern boundary and its prolongation to the centre of Beach Street; thence northeasterly along the centre of Beach Street to a point opposite the southwestern boundary of Lot 4 Beach Street; thence northwesterly to and along the said southwestern boundary and its prolongation to the centre of Bokarup Street; thence southwesterly along the centre of Bokarup Street; to a point opposite the southwestern boundary of Lot 120 Bokarup Street; thence northwesterly to and along the said southwestern boundary and its prolongation to the centre of the R.O.W. that runs between Blantyre Street and Beaufort Street, parallel to Bokarup Street; thence northeasterly along the centre of the said R.O.W. to a point opposite the southwestern boundary of Lot B114 Beaufort Street; thence northwesterly to and along the southwestern boundary of the said Lot to its western corner; thence northwesterly along the northwesterly along the centre of Beaufort Street; thence northwesterly along the centre of Eaufort Street; thence northwesterly along the centre of Clive Street West; thence northwesterly along the centre of the said Lot be centre of the closed R.O.W. between and parallel to Clive Street West and Albion Street; thence northeasterly along the centre of the said

closed R.O.W. to a point opposite the northeastern boundary of Lot A13 Albion Street; thence southeasterly to and along the said northeastern boundary and its prolongation to the centre of Albion Street; thence southwesterly along the centre of Albion Street to a point opposite the northeastern boundary of Lot B14 Albion Street; thence southeasterly to and along the said northeastern boundary and its prolongation to the centre of Broome Street; thence northeasterly along the centre of Broome Street to a point opposite the centre of Britannia Street; thence southeasterly to and along the centre of Britannia Street; thence southeasterly to and along the centre of Britannia Street to the point of commencement as shown shaded on Plan P.W.D., W.A. 45843-1-1.

The Times when and Places at which Plans, Sections and Specifications may be Inspected.

At the office of the Minister for Water Supply, Sewerage and Drainage, Public Works Department, 2 Havelock Street, West Perth; at the water supply office of the Public Works Department, Narrogin; and at the office of the Shire of Katanning, Katanning, for one month on and after the 14th day of September, 1970, between the hours of 10.00 a.m. and 3.30 p.m.

ROSS HUTCHINSON, Minister for Water Supply, Sewerage and Drainage.

#### NOTE.

Section 14 of the Country Towns Sewerage Act, 1948-1967, provides that:

- Any local authority or person interested may object in writing to the construction of the proposed Works.
- (2) Every such objection shall be lodged with the Minister, within one month from the date of the publication of the advertisement in the Government Gazette.

Section 66 empowers the Minister to make and levy sewerage rates in respect of all rateable lands, within any area in which a sewer or any part thereof is completed and ready for use.

COUNTRY TOWNS SEWERAGE ACT, 1948-1967.

Sewerage-Merredin.

Reticulation Area 5.

Preliminaries to Construction.

Notice of Intention.

P.W.W.S. 509/70.

NOTICE is hereby given of the intention of the Minister for Water Supply, Sewerage and Drainage to undertake the construction of the Works hereinafter described by virtue of the powers contained under the provisions of the Country Towns Sewerage Act, 1948-1967.

Description of the Proposed Works.

6 in. and 4 in. diameter reticulation pipe sewers with manholes and all other appurtenances connected therewith.

The Locality in which the Proposed Works will be Constructed.

Portion of the Shire of Merredin between Haig Road and O'Connor Street, French Avenue and Kendall Street.

The Purpose for which the Proposed Works are to be Constructed and the Parts of the Area Intended to be Sewered.

- 1. For the disposal of sewage and to connect premises to the main sewer.
- 2. (a) Portion of the Shire of Merredin within the boundary commencing at a point in the centre of Snell Street opposite the centre of Council Street and proceeding north to and along the centre of Council Street to a point on the prolongation of the northern boundary of Lot 1111 Council Street; thence easterly to and along the northern boundary of the said Lot to its east boundary; thence south along the said east boundary to the northern boundary of Lot 1100 South Avenue; thence easterly along the said northern

boundary and its prolongation to the centre of South Avenue; thence south along the centre of South Avenue to a point opposite the centre of Snell Street; thence west to and along the centre of Snell Street to the point of commencement as shown shaded on Plan P.W.D., W.A. 45829-1-1.

(b) Portion of the Shire of Merredin within the boundary commencing at the intersection of Caw Street and French Avenue and proceeding south along the centre of French Avenue to the centre of O'Connor Street; thence west along the centre of South Avenue; thence north to and along the centre of South Avenue to a point opposite the centre of the R.O.W. that runs between and parallel to Caw and Endersbee Streets; thence east to and along the centre of the said R.O.W. to a point opposite the east boundary of Lot 679 Caw Street; thence south to and along the said boundary and its prolongation to the centre of Caw Street; thence east along the centre of Caw Street; thence east along the centre of Caw Street to the point of commencement as shown shaded on Plan P.W.D., W.A. 45829-1-1.

The Times when and Places at which Plans, Sections and Specifications may be Inspected.

At the office of the Minister for Water Supply, Sewerage and Drainage, Public Works Department, 2 Havelock Street, West Perth; at the water supply office of the Public Works Department, Merredin; and at the office of the Shire of Merredin, Merredin, for one month on and after the 14th day of September, 1970, between the hours of 10.00 a.m. and 3.30 p.m.

ROSS HUTCHINSON, Minister for Water Supply, Sewerage and Drainage.

# NOTE.

Section 14 of the Country Towns Sewerage Act, 1948-1967 provides that—

- (1) Any local authority or person interested may object in writing to the construction of the proposed Works.
- (2) Every such objection shall be lodged with the Minister, within one month from the date of the publication of the advertisement in the Government Gazette.

Section 66 empowers the Minister to make and levy sewerage rates in respect of all rateable lands, within any area in which a sewer or any part thereof is completed and ready for use.

# PUBLIC WORKS DEPARTMENT.

Tenders, closing at Perth at 2.30 p.m. on the dates mentioned hereunder, are invited for the following works.

Tenders are to be addressed to "The Hon. Minister for Works, c/o Contract Office, Public Works Department, corner King's Park Road and Havelock Street, West Perth", and are to be endorsed "Tender".

The highest, lowest, or any tender will not necessarily be accepted.

Contract No.	Project	Closing Date	Conditions now Available at
17607	Dowerin—Proposed New Police Station and Court House—Erection	1970 Sept. 15	P.W.D., West Perth P.W.D., Northam
17612	Port Hedland Harbour and Light Office—Alterations and Additions	Sept. 22	P.W.D., West Perth P.W.D., Port Hed- land
17615	East Fremantle—34 Riverside Road—Purchase and Removal of Stone and Iron Cottage, Timber and Iron Outbuildings, including Stone Fence	Sept. 15	P.W.D., West Perth
17616	Supply and Installation of Television Antenna Sys- tems for Schools	Sept. 22	P.W.D., West Perth P.W.D., Geraldton P.W.D., Kalgoorlie P.W.D., Albany
17617	Mandurah Primary School Additions (Three Classrooms and Toilets)	Sept. 29	P.W.D., Albany P.W.D., Bunbury P.W.D., West Perth P.W.D., Bunbury Clerk of Courts, Pin- jarra)
17618	Dalwallinu Junior High School—New Composite Science Room, Staff Quarters and Conversion of Multi-purpose Room	Sept. 29	P.W.D., West Perth P.W.D., Northam P.W.D., Geraldton Police Station, Dal- wallinu
17619	Fremantle Gaol—Flood- lighting, Stage 2—Elec- trical Installation	Sept. 29	P.W.D., West Perth
17620	Manjimup Primary School —Repairs and Renova- tions	Sept. 29	P.W.D., West Perth P.W.D. (A.D.), Bun- bury Clerk of Courts, Man-
17621	The Rural & Industries Bank of W.A., 593 Hay Street, Perth—Supply and Fixing of Special Joinery, Bank Fittings	Sept. 22	jimup P.W.D., West Perth
17622	South Perth—Agricultural Department—50 KVA Diesel Alternator Set— Supply and Installation	Sept. 29	P.W.D., West Perth
17623	Kalamunda Primary School—Repairs and Renovations	Sept. 29	P.W.D., West Perth
17624	Avondale Primary School (Northam)—Repairs and Renovations	Oct. 6	P.W.D., West Perth P.W.D. (A.D.), Nor- tham
17625	Leonora Native Hostel— Construction of Effluent Disposal Scheme	Oct. 6	P.W.D., West Perth P.W.D., Kalgoorlie Mining Registrar, Leonora

<sup>\*</sup> At 10 a.m. at W.A. Government Tender Board, 74 Murray Street, Perth.

J. McCONNELL, Under Secretary for Works.

# PUBLIC WORKS DEPARTMENT

Acceptance of Tenders

Contract No.	Particulars	Contractor	Amount
			ę
17586	R. & I. Bank, 593 Hay Street—Supply and Install Demountable Partitions and Counter Fittings	Newcastle Shopfitters	29,074.00
17595	Thornlie High School—Effluent Pumps—Supply and Installation	Howells & Cull	7,516.00
17545	Morley High School—Grounds Water Reticulation	Simpson Pope Ltd	6,370.84
17598	North Parmelia Primary School—Erection	Landall Commercial Construc-	208,283.00
17592	North-East Morley Primary School—Erection of 6 Classrooms and Administration Block	V. Ciccarelli & Co. Pty Ltd	131,342.00
17600	Mineral House, corner Adelaide Terrace and Plain Street, Perth—Floor, Window and General Cleaning	Lynwood Cleaning Service	Schedule of Rates
17558	Royal Perth Hospital—Construction of Boiler Stacks and Flues	Bowra Holdings Ltd	52,091.00

<sup>‡ \$30</sup> deposit on documents.

Main Roads Act, 1930-1969; Public Works Act, 1902-1967

M.R.D. 923/70

#### NOTICE OF INTENTION TO TAKE OR RESUME LAND

THE Minister for Works hereby gives notice, in accordance with the provisions of section 17 (2) of the Public Works Act, 1902–1967, that it is intended to take or resume, under section 17 (1) of that Act, the pieces or parcels of land described in the Schedule hereto, and being all in the York District, for the purpose of the following public work, namely, widening the York-Bruce Rock-Merredin Road, and that the said pieces or parcels of land are marked off on Plans M.R.D., W.A. 7010–10 and 11, which may be inspected at the Office of the Commissioner of Main Roads, 32 St George's Terrace, Perth.

#### SCHEDULE

No.	Owner or Reputed Owner	Occupier or Reputed Occupier	Description	(		rea crox.)
1	Mabel Lillian Penny	M. L. Penny	Portion of Avon Locations 1019 and 1163 (Certificate of Title Volume 1048, Folio 814)	a. 1	r. 2	p. 39.0
2	Mabel Lillian Penny, Henry Charles Penny and Elfreda Margery Hughes	M. L. Penny, H. C. Penny and E. M. Hughes	Portion of Avon Locations 477 and 633 (Memorial Book XXIII No. 822)	1	2	35.0
3	Victor James Gault	V. J. Gault	Portion of Kauring Lot 7 (Certificate of Title Volume 1160, Folio 768)	0	0	27.0
4	Victor James Gault	V. J. Gault	Portion of Kauring Lots 2, 3, 4 and 5 (Certificate of Title Volume 1105, Folio 134)	0	2	27.0
5	Keith Graham Halbert, Ida Florence Halbert and Bruce Graeme Halbert	K.G. and I. F. Halbert, B. G. Halbert	Portion of Avon Locations 3228 and 12811 (Certificate of Title Volume 1140, Folio 653)	2	0	35.0

Dated this 7th day of September, 1970.

F. PARRICK,

Secretary, Main Roads.

Main Roads Act, 1930-1969; Public Works Act, 1902-1967

M.R.D. 820/68

#### NOTICE OF INTENTION TO TAKE OR RESUME LAND

THE Minister for Works hereby gives notice, in accordance with the provisions of section 17 (2) of the Public Works Act, 1902–1967, that it is intended to take or resume, under section 17 (1) of that Act, the pieces or parcels of land described in the Schedule hereto, and being all in the Plantagenet District, for the purpose of the following public work, namely, widening Albany-Manjimup Road, and that the said pieces or parcels of land are marked off on Plan M.R.D., W.A. 2250, which may be inspected at the Office of the Commissioner of Main Roads, 32 St George's Terrace, Perth.

# SCHEDULE .

No.	Owner or Reputed Owner	Occupier or Reputed Occupier	Description	Area (approx.)			
1	Ernest Thomas Lionel Harris, Winifred Leah Harris and Cynthia Marine Olden	E. T. L. and W. L. Harris and C. M. Olden	Portion of Plantagenet Location 1935 (Certificate of Title Volume 1213, Folio 870)	a. r. 0 3	p. 20.0		
2	Raymond Thomas Smith and Phyllis Rose Smith	R. T. and P. R. Smith	Portion of Plantagenet Location 6719 (Crown Lease 13/1964)	0 0	11.0		
3	James Alfred Smith and Barrie Dale Smith	J. A. and B. D. Smith	Portion of Plantagenet Location 6718 (Crown Lease 432/1963)	2 2	12.0		

Dated this 7th day of September, 1970.

F. PARRICK, Secretary, Main Roads.

Main Roads Act, 1930-1969; Public Works Act, 1902-1967

M.R.D. 679/69

# NOTICE OF INTENTION TO TAKE OR RESUME LAND

THE Minister for Works hereby gives notice, in accordance with the provisions of section 17 (2) of the Public Works Act, 1902—1967, that it is intended to take or resume, under section 17 (1) of that Act, the pieces or parcels of land described in the Schedule hereto, and being all in the Dandaragan District, for the purpose of the following public work, namely, widening Jurien East Road, and that the said pieces or parcels of land are marked off on Plan M.R.D., W.A. 3235, which may be inspected at the Office of the Commissioner of Main Roads, 32 St George's Terrace, Perth.

No.	Owner or Reputed Owner	Occupier or Reputed Occupier	Description	(8	Ar pp:	ea rox.)
1	Desmond Joseph Coakley and Margaret Hilary Olive Coakley	D. J. and M. H. O.Coakley	Portion of Victoria Location 10338 (Certificate of Title Volume 83, Folio 163A)	a. 2	r. 3	p. 22.4
2	Francis Albert Popplewell, Arthur Popplewell, and John Benjamin Popplewell	F. A., A. and J. B. Popplewell	Portion of Victoria Location 10351 (Certificate of Title Volume 379, Folio 51A)	2	3	8.75

L. & S. 3817/64, V. 2 (R. 2679)

Public Works Act, 1902; Local Government Act, 1960

# NOTICE OF INTENTION TO TAKE OR RESUME LAND

THE Minister for Works hereby gives notice, in accordance with the provisions of section 17 (2) of the Public Works Act, 1902, that it is intended to compulsorily acquire, on behalf of the Shire of Esperance, under section 17 (1) of that Act, the several pieces or parcels of land described in the Schedule hereto, for Road Purposes, and that the said pieces or parcels of land are marked off on Original Plan 11166, copies of which may be inspected at the Office of the Minister for Lands, Perth, and at the Office of the Shire of Esperance.

No.	Owner or Reputed Owner	Occupier or Reputed Occupier	Description		A	Area
1	Shire of Esperance	Shire of Esperance	Portion of East Location 4 and being part of Lot 2 on Plan 1338 (Certificate of	a. 0	. r.	
2	Star of the Sea Homes for the Aged Esperance (Inc.)	Star of the Sea Homes for the Aged Experance (Inc.)	Title Volume 1267, Folio 661) Portion of East Location 4 and being part of Lot 9 on Plan 919 (Certificate of Title	0	0	2.0
3	Wallace Percival Stow	W. P. Stow	Volume 481, Folio 54) Portion of East Location 4 and being part of Lot 45 on Plan 919 (Certificate of	0	0	2.
4	Maurice John Dellaca	M. J. Dellaca	Title Volume 523, Folio 55) Portion of East Location 4 and being part of Lot 46 on Plan 919 (Certificate of	0	0	2.
5 .	Star of the Sea Homes for the Aged Esperance (Inc.)	Star of the Sea Homes for the Aged Esperance (Inc.)	Title Volume 404, Folio 169) Portion of East Location 4 and being part of Lot 8 on Plan 919 (Certificate of Title	0	0	2.0
6	Brian Leslie Smith and Margaret Merea Jean Smith	B. L. and M. M. J. Smith	Volume 1065, Folio 887) Portion of East Location 4 and being part of Lot 7 on Plan 919 (Certificate of Title	0	0	2.0
7	Mary Clotilda Dellaca	M. C. Dellaca	Volume 1264, Folio 193) Portion of East Location 4 and being part of Lot 48 on Plan 919 (Certificate of	0	0	2.0
8	Merle Jean Budrey	M. J. Budrey	Title Volume 67, Folio 87) Portion of East Location 4 and being part of Lot 6 on Plan 919 (Certificate of Title	0	0	1.0
9	Cecilia Ethel Jones	C. E. Jones	Volume 1308, Folio 406) Portion of East Location 4 and being part of Lot 49 on Plan 919 (Certificate of	0	0	2.0
0	The Public Trustee in and for the State of Western Aus- tralia the Executor of the Will of Sarah Isabel Mary	The Public Trustee in and for the State of Western Aus- tralia the Executor of the Will of Sarah Isabel Mary	Title Volume 1168, Folio 845) Portion of East Location 4 and being part of Lot 5 on Plan 919 (Certificate of Title Volume 1103, Folio 142)	0	0	2.0
1	Beckett (deceased) The Perpetual Executors Trustes and Agency Com-	Beckett (deceased) The Perpetual Executors Trustees and Agency Com-	Portion of East Location 4 and being part of Lot 50 on Plan 919 (Certificate of	0	0	2.0
2	pany (W.A.) Limited Raymond Clive Daw	pany (W.A.) Limited R. C. Daw	Title Volume 508, Folio 73) Portion of East Location 4 and being part of Lot 4 on Plan 919 (Certificate of Title Volume 728, Folio 116)	0	0	2.0
3	Raymond Clive Daw	R. C. Daw	Portion of East Location 4 and being part of Lot 3 on Plan 919 (Certificate of Title Volume 728, Folio 117)	0	0	2.0
4	Colin John Campbell and Fay Mary Campbell	C. J. and F. M. Campbell	Portion of East Location 4 and being part of Lot 51 on Plan 919 (Certificate of Title Volume 16, Folio 85A)	0	0	2.0
5	Albany Advertiser (1932) Limited	Albany Advertiser (1932) Limited	Portion of East Location 4 and being part of Lot 52 on Plan 919 (Certificate of	0	0	2.3
6	Michael Lalor	M. Lalor	Title Volume 1097, Folio 861) Portion of East Location 4 and being part of the southern moiety of Lot 2 on Plan 919 (Certificate of Title Volume 536, Edio 145)	0	0	1.0
7	Michael Lalor	M. Lalor	Portion of East Location 4 and being part of Lot 2 on Plan 919 (Certificate of Title Volume 25, Folio 257A)	0	0	1.0
3	Crown	Vacant	Portion of East Location 4 and being part of Lot 53 on Plan 919 (Certificate of Title Volume 1305, Folio 31)	0	0	17.5
)	Michael Lalor ,	M. Lalor ,	Portion of each of Esperance Town Lot 28 and East Location 4 and being part of Lot 316 on Diagram 27100 (Certificate of Title Volume 1275, Folio 553)	0	0	2.]
)	B.P. Australia Limited	B.P. Australia Limited	Portion of Esperance Town Lot 28 and being part of Lot 315 on Diagram 27424 (Certificate of Title Volume 1273, Folio 778)	0	0	2.
l	George Spencer and Betty. Spencer	G. and B. Spencer	Portion of Esperance Town Lot 28 and being part of Lot 1 on Diagram 283 (Cer- tificate of Title Volume 1123, Folio 542)	0	0	1.0
	Wamfard Building Co. Pty Ltd	Wamfard Building Co. Pty	Portion of Esperance Town Lot 27 (Certificate of Title Volume 524, Folio 23)		0	2.0
}	Charles Samuel Eckert	C. S. Eckert  Totalisator Agency Board	Portion of Esperance Lot 30 (Certificate of Title Volume 48, Folio 6A)	0	0	$\frac{2}{2}$ .(

# SCHEDULE—continued

No.	Owner or Reputed Owner	Occupier or Reputed Occupier	Description		A	rea
25	Charles Tannand Courter D		D. (1. A.T.)		r.	р. 2.
	Charles Leonard Sunter Bow and Maureen Rosalind Bow	C. L. S. and M. R. Bow	Portion of Esperance Town Lot 31 (Certificate of Title Volume 1005, Folio 920)	0	0	2.
26	Taddington Pty Ltd	Taddington Pty Ltd	Portion of Esperance Lot 25 (Certificate of Title Volume 1230, Folio 143)	0	0	9.
27	Kelvin Barker Grieves, Bar- bara Grieves, Rowland Monte Read and Mavis Read	K. B. and B. Grieves, R. M. and M. M. Read	Portion of Esperance Town Lot 23 (Certificate of Title Volume 1043, Folio 825)	0	0	0.
28	Brennan's Investments Pty Ltd	Brennan's Investments Pty Ltd	Portion of Esperance Town Lot 32 (Certificate of Title Volume 1264, Folio 948)	0	0	3.
29	Leonard Daw and Raymond Clive Daw	L. and R. C. Daw	Portion of Esperance Town Lot 20 and being part of Lot 5 and the portion coloured brown and marked R.O.W. on Diagram 20325 (Certificate of Title Vol- ume 1185, Folio 668)	0	0	3.4
<b>3</b> 0	Edward Jessop	E. Jessop	Portion of Esperance Town Lot 24 (Certificates of Titles Volume 1230, Folio 650 and Volume 1312, Folio 848)	0	0	4.8
31	Richard Percivel Terrell	R. P. Terrell	Portion of East Location 4 and being part of Lot 6 on Plan 919 (Certificate of Title Volume 58, Folio 101A)	0	0	1.0
32	Myra Ella Reeves	M. E. Reeves	Portion of East Location 4 and being part of Lot 47 on Plan 919 (Certificate of Title Volume 1018, Folio 929)	0	0	2.0
33	Dawson Cecil Hamilton and Gwenyth Patricia Hamilton	D. C. and G. P. Hamilton	Portion of Esperance Town Lot 23 and being part of each of Lots 7 and 9 on Diagram 33281 (Certificate of Title Volume 84. Folio 12A)	0	0	0.8
34	Isabella Jones	I. Jones	Portion of Esperance Town Lot 28 and being part of the land coloured brown and marked R.O.W. on Diagram 283 (Certificate of Title Volume 272, Folio 27)	0	.0	1.8
35	Millars Timber and Trading Company Limited	Millars Timber and Trading Company Limited	Portion of Esperance Town Lot 21 and being part of Lot 11 on Diagram 33179 (Certificate of Title Volume 56, Folio 82A)	0	0	0.6
36	Allan Hubert Wills and Thelma Joyce Wills	A. H. and T. J. Wills	Portion of Esperance Town Lot 21 and being part of Lot 12 on Diagram 33179 (Certificate of Title Volume 56, Folio 80A)	0	0	1.6
37	Charles Leonard Sunter Bow	C. L. S. Bow	Portion of Esperance Town Lot 21 and being the part coloured brown on Dia- gram 33179 (Certificate of Title Volume 258, Folio 36)	0	0	1.2
88	Colin James Besant, Maureen Alice Besant, Ernest Nev- ille Bow and Charles Leon-	C. J. and M. A. Besant, E. N. and C. L. S. Bow	Portion of Esperance Town Lot 23 and being part of Lots 6 and 8 on Diagram 33281 (Certificate of Title Volume 116,	0	0	0.6
9	ard Sunter Bow Duncan MacKenzie Steward and Joan Hazel Steward	D. M. and J. H. Steward	Folio 123A) Portion of Esperance Town Lot 23 and being part of Lot 10 on Diagram 33281 (Certificate of Title Volume 50, Folio 110A)	0	0	1.2
0	Crown	Vacant	Portion of Esperance Town Lot 21 and being the land coloured brown and marked R.O.W. on Diagram 34582 (Cer- tificate of Title Volume 56, Folio 81A)	0	0	1.8

Dated this 4th day of September, 1970.

A. E. HEAGNEY, Under Secretary for Lands.

L. & S. 710/52 (R. 3224)

Public Works Act, 1902; Local Government Act, 1960

# NOTICE OF INTENTION TO TAKE OR RESUME LAND

THE Minister for Works hereby gives notice, in accordance with the provisions of section 17 (2) of the Public Works Act, 1902, that it is intended to compulsorily acquire, on behalf of the Shire of Gingin, under section 17 (1) of that Act, the several pieces or parcels of land described in the Schedule hereto, for Road Purposes, and that the said pieces or parcels of land are marked off on Original Plan 11068, copies of which may be inspected at the Office of the Minister for Lands, Perth, and at the Office of the Shire of Gingin.

No.	Owner or Reputed Owner	Occupier or Reputed Occup	oier	Description	Are	a.
	Frederick Robert Vellnagel	F. R. Vellnagel		Portion of Swan Location 3061 (Crown Lease 341/1939)	a. r. 32 1	p. 27.0

L. & S. 2117/64 (R. 3227)

Public Works Act, 1902; Local Government Act, 1960

#### NOTICE OF INTENTION TO TAKE OR RESUME LAND

THE Minister for Works hereby gives notice, in accordance with the provisions of section 17 (2) of the Public Works Act, 1902, that it is intended to compulsorily acquire, on behalf of the Shire of Albany, under section 17 (1) of that Act, the several pieces or parcels of land described in the Schedule hereto, for Road Purposes, and that the said pieces or parcels of land are marked off on Original Plan 11454, copies of which may be inspected at the Office of the Minister for Lands, Perth, and at the Office of the Shire of Albany.

#### SCHEDULE

No.	Owner or Reputed Ov	ner	Occupier or Repute	d Occupie	Description		A	rea
						a.	r.	
1	Stanislava Mutavdzic	••••	S. Mutavdzic	••	Portion of Plantagenet Location 386 (Certificate of Title Volume 1185, Folio 706)	1	2	$1\overline{0}.4$
2	Herbert Pierssene		H. Pierssene	****	Portion of Plantagenet Location 390 and being part of the land coloured brown on Plan 232 (Certificate of Title Volume 22, Folio 73)	0	0	1.4

Dated this 11th day of September, 1970.

A. E. HEAGNEY, Under Secretary for Lands.

L. & S. 3159/68 (R. 3260)

Public Works Act, 1902; Local Government Act, 1960

#### NOTICE OF INTENTION TO TAKE OR RESUME LAND

THE Minister for Works hereby gives notice, in accordance with the provisions of section 17 (2) of the Public Works Act, 1902, that it is intended to compulsorily acquire, on behalf of the Shire of Goomalling, under section 17 (1) of that Act, the several pieces or parcels of land described in the Schedule hereto, for Road Purposes, and that the said pieces or parcels of land are marked off on L. & S. Diagrams 74320, 74321 and 74322, copies of which may be inspected at the Office of the Minister for Lands, Perth, and at the Office of the Shire of Goomalling.

#### SCHEDULE

No. Owner or Reputed Owner		Occupier or Reputed Occupier	Description	Area		
				a. r.	p.	
1	Henry John Haywood	H. J. Haywood	Portion of Avon Location 1955 and being	0 2	4.9	
			part of Lot M1386 on Diagram 6046 (Certificate of Title Volume 1042, Folio 669)			
2	Henry John Haywood	H. J. Haywood	Portion of Avon Location 1956 and being part of Lot M697 on Plan 3057 (Certifi- cate of Title Volume 854, Folio 108)	0 2	8.3	
3	Geoffrey McDonald Smith	G. McD. Smith	Portion of Avon Location 27429 and being part of Lot M2098 on Diagram 17239 (Certificate of Title Volume 1153, Folio 210)	0 1	22.3	
4	Louisa Jane Moody and Lucy Maud Ryan	L. J. Moody and L. M. Ryan	Portion of Avon Location 1956 and being part of Lot M689 on Plan 3057 (Certifi- cate of Title Volume 1116, Folio 918)	0 2	12.3	

Dated this 11th day of September, 1970.

A. E. HEAGNEY, Under Secretary for Lands.

L. & S. 5516/27 (R. 3257)

Public Works Act, 1902; Local Government Act, 1960

# NOTICE OF INTENTION TO TAKE OR RESUME LAND

THE Minister for Works hereby gives notice, in accordance with the provisions of section 17 (2) of the Public Works Act, 1902, that it is intended to compulsorily acquire, on behalf of the Shire of Dowerin, under section 17 (1) of that Act, the several pieces or parcels of land described in the Schedule hereto, for Road Purposes, and that the said pieces or parcels of land are marked off on L. & S. Diagram 74377, copies of which may be inspected at the Office of the Minister for Lands, Perth, and at the Office of the Shire of Dowerin.

No.	Owner or Reputed Owner	Occupier or Reputed Occupier		upier	Description		Area		
						a.	r.	р.	
1	Walter Longmire Richards	W. L. Richards	•••	•	Portion of Avon Location 22098 (Certificate of Title Volume 1116, Folio 879)	3	2	р. 34.0	
2	Emily Priscilla Harris, the Executrix of the Will of George Herbert Edgar Harris (deceased)	E. P. Harris	··••	••••	Portion of Avon Location 13448 (Certificate of Title Volume 1016, Folio 561)	3	1	30.0	

L. & S. 1563/07 (R. 3201)

Public Works Act, 1902; Local Government Act, 1960

# NOTICE OF INTENTION TO TAKE OR RESUME LAND

THE Minister for Works hereby gives notice, in accordance with the provisions of section 17 (2) of the Public Works Act, 1902, that it is intended to compulsorily acquire, on behalf of the Shire of Quairading, under section 17 (1) of that Act, the several pieces or parcels of land described in the Schedule hereto, for Road Purposes, and that the said pieces or parcels of land are marked off on Original Plan 11467, copies of which may be inspected at the Office of the Minister for Lands, Perth, and at the Office of the Shire of Quairading.

No.	Owner or Reputed Owner	Occupier or Reputed Occ	upier	Description			Area		
					a.	r. l	p. 9.6		
1	Percy Haythornthwaite	P. Haythornthwaite	••••	Portion of Avon Location 5672 (Certificate of Title Volume 877, Folio 135)	0	1	9.6		
2	Percy Haythornthwaite	P. Haythornthwaite	• • • • • • • • • • • • • • • • • • • •	Portion of Avon Location 11247 (Certificate of Title Volume 1054, Folio 919)	0	1	34.8		
3	John Proctor Haythornth- waite	J. P. Haythornthwaite		Portion of Avon Location 9923 (Certificate of Title Volume 1035, Folio 674)	1	1	6.4		
4	John Proctor Haythornth- waite	J. P. Haythornthwaite		Portion of Avon Location 10206 (Certificate of Title Volume 1215, Folio 85)	1	0	0.7		
5	Normanhurst Pty Ltd	Normanhurst Pty Ltd		Portion of Avon Location 12784 (Certificate of Title Volume 200, Folio 74A)	1	1	25.3		
6	Normanhurst Pty Ltd	Normanhurst Pty Ltd		Portion of Avon Location 8156 (Certificate of Title Volume 941, Folio 102)	3	1	28.0		
7	Stockpool Pty Ltd	Stockpool Pty Ltd		Portion of Avon Location 8671 (Certificate of Title Volume 938, Folio 197)	0	3	34.4		
8	Percy Haythornthwaite	P. Haythornthwaite		Portion of Avon Location 23970 (Certificate of Title Volume 1047, Folio 128)	0	0	17.9		

Dated this 4th day of September, 1970.

A. E. HEAGNEY, Under Secretary for Lands.

L. & S. 3779/69 (R. 3256)

Public Works Act, 1902; Local Government Act, 1960

#### NOTICE OF INTENTION TO TAKE OR RESUME LAND

THE Minister for Works hereby gives notice, in accordance with the provisions of section 17 (2) of the Public Works Act, 1902, that it is intended to compulsorily acquire, on behalf of the Shire of York, under section 17 (1) of that Act, the several pieces or parcels of land described in the Schedule hereto, for Road Purposes, and that the said pieces or parcels of land are marked off on Lands and Surveys Diagram 74368, copies of which may be inspected at the Office of the Minister for Lands, Perth, and at the Office of the Shire of York.

# SCHEDULE

No.	Owner or Reputed Owner	Occupier or Reputed Occu	pier Description	Area
	Jeffrey Lawrance Ovens	J. L. Ovens	Portion of Avon Location D and being part of Lot 5 on Plan 2174 (Certificate of Title Volume 1041, Folio 563)	a. r. p. 0 2 20.1

Dated this 11th day of September, 1970.

A. E. HEAGNEY, Under Secretary for Lands.

L. & S. 2609/37 (R. 3258)

Public Works Act, 1902; Local Government Act, 1960

# NOTICE OF INTENTION TO TAKE OR RESUME LAND

THE Minister for Works hereby gives notice, in accordance with the provisions of section 17 (2) of the Public Works Act, 1902, that it is intended to compulsorily acquire, on behalf of the Shire of Kellerberrin, under section 17 (1) of that Act, the several pieces or parcels of land described in the Schedule hereto, for Road Purposes, and that the said pieces or parcels of land are marked off on Lands and Surveys Diagram 74379, copies of which may be inspected at the Office of the Minister for Lands, Perth, and at the Office of the Shire of Kellerberrin.

No.	Owner or Reputed Owner	Occupier or Reputed Occupier	Description	Ar	ea
	Laurie Richard Collett and Rosemarie Elaine Collett	L. R. and R. E. Collett	Portion of Avon Location 8509 and being part of Lot 19 on Plan 3219 (Certificate of Title Volume 1276, Folio 228)		p. 20

L. & S. 4299/53 (R. 3259)

Public Works Act, 1902; Local Government Act, 1960

#### NOTICE OF INTENTION TO TAKE OR RESUME LAND

THE Minister for Works hereby gives notice, in accordance with the provisions of section 17 (2) of the Public Works Act, 1902 that it is intended to compulsorily acquire, on behalf of the Shire of Wagin, under section 17 (1) of that Act, the several pieces or parcels of land described in the Schedule hereto, for Road Purposes, and that the said pieces or parcels of land are marked off on L. & S. Diagram 74341, copies of which may be inspected at the Office of the Minister for Lands, Perth, and at the Office of the Shire of Wagin.

#### SCHEDULE

No.	Owner or Reputed Owner	Occupier or Rep	uted Occupier	Description	Area
	Cambell Crawford Nalder	C. C. Nalder		Portion of William Location 9162 (Certificate of Title Volume 922, Folio 36)	a. r. p. 1 0 18.9
Date	d this 11th day of September,	1970.		A. E. HEAGNEY, Under Secreta:	ry for Lands.

#### METROPOLITAN WATER SUPPLY, SEWERAGE AND DRAINAGE BOARD.

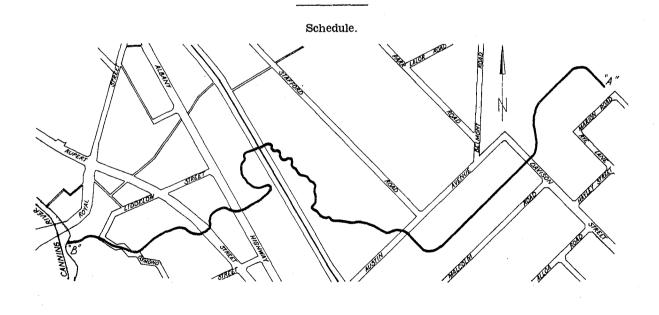
#### Metropolitan Main Drainage.

#### Constitution.

M.W.B. 487045/70.

NOTICE is hereby given in pursuance of section 71C of the Metropolitan Water Supply, Sewerage and Drainage Act, 1909-1970, that the Board constitutes the Bickley Brook Drain commencing at "A" and terminating at "B" as the Bickley Brook Metropolitan Main Drain as shown on the Plan in the Schedule hereunder. The said drain was previously constituted and described in the Government Gazette on 1st December, 1961, on page 3339 and afterwards deconstituted in this edition of the Government Gazette. This current description contains all necessary deletions and amendments to the original schedule.

G. SAMUEL, General Manager.



# METROPOLITAN WATER SUPPLY, SEWERAGE AND DRAINAGE BOARD.

Metropolitan Main Drainage.

Deconstitution.

M.W.B. 487045/70.

NOTICE is hereby given pursuant to subsection (5) of section 71C of the Metropolitan Water Supply, Sewerage, and Drainage Act, 1909-1970, that the Metropolitan Water Supply, Sewerage and

Drainage Board established under that Act hereby

declares that the Bickley Brook Metropolitan Main Drain shall cease to be a Metropolitan Main Drain.

The said drain was previously constituted and described in the Government Gazette of 1st December, 1961 on page 3339. Elsewhere in this edition of the Government Gazette a new Notice of Constitu-tion is published with amendments and deletions to the original schedule.

G. SAMUEL, General Manager.

#### SHIRE OF NANNUP.

# STATEMENT OF RECEIPTS AND PAYMENTS YEAR ENDED 30th JUNE, 1970.

### Receipts.

	1	Receipt	S.			d
Deter						15,692.56
Rates		****				15,460.61
Licenses Government Grants	ond	Recou	ine	••••		31,388.32
Income from Proper						1,429.69
Sanitation Charges						2,425.43
Cemetery Receipts						81.00
Vermin Receipts						6.00
Other Fees						374.55
All Other Revenue		****				3,360.14
	,					\$70,218.30
Total Receip	ots					\$10,216.50
	ъ	aymen	te			
Administration:	-	aymen	05.			\$
Staff						3,580.22
Members						395.85
Debt Service						8,501.09
Public Works and	Service	es				30,290.34
Buildings—Construc Buildings—Maintens	tion					784.85
Buildings—Maintena	ınce		****		••••	379.19
Health Services		****	****		****	409.89
Sanitation	••••	••••	••••		• • • •	1,224.72
Vermin Services		.1	••••	••••	••••	538.86
Traffic Control		••••		****		1,094.14
Cemeteries		****	••••	****		90.01 3,378.37
Plant, Machinery, T Plant Operation Cos	0018				••••	54.41
Motoriols						376.17
Materials Payment to C.A.R.						12,957.61
Donations and Gran	ts					
Donations and Gran All Other Works						580.81
Private Works						409.82
Refunds net						49.25
Matal Borra	n+a					\$66,497.92
Total Payme	1105		****			\$66,497.92
	st	MMAF	RΥ.			
				~	_	\$
Balance, 1/7/69			••••		plus	1,531.64
Receipts per Statem	ent	••••		••••	••••	70,218.30
						71,749,94
Deduct novments						66,497.92
Deduct payments		••••				00,301.02
				Sur	plus	\$5,252.02
						. ———
BALANCE S	HEET	AS A	r 30th	JUN:	E, 197	0.
		Assets.				
						\$
Current Assets						9,607.70
Non-current Assets	••••	••••		••••	••••	4,910.02
Deferred Assets	••••	••••	••••	••••	••••	5,030.09
Fixed Assets		****		••••	••••	50,197.54
Total Assets						\$69,745.35
	Li	abilitie	es.			_
						\$
Current Liabilities						1,714.30
Non-current Liabiliti						968.72
	les					

Contingent Liability: The amount of interest included in loan debentures issued, payable over the life of the loans, and not shown under the heading of loan liability is approximately \$5,424.

SUMMARY.

We hereby certify that the figures and particulars above are correct.

Dated this 4th day of September, 1970.

Total Liabilities

Municipal Accumulation Account

Total Assets .... Total Liabilities ....

R. H. BROCKMAN,
President.
D. F. BOULTER,
Shire Clerk.

\$30,281.84

\$ 69,745.35 30,281.84

\$39,463.51

I have examined the books and accounts of the Shire of Nannup for the year ended 30th June, 1970. I certify that the annual statements mentioned above correspond with the books of account, vouchers and documents submitted for audit and are in my opinion correct, subject to my report.

R. MARSHALL, Government Inspector of Municipalities.

# TOWN OF ALBANY.

THIS is to certify that Gordon Percy Simmons has been appointed a School Crosswalk Supervisor for the Municipality of the Town of Albany, with effect from Monday, 14th September, 1970.

F. R. BRAND, Town Clerk.

# KALGOORLIE DISTRICT REGIONAL TRAFFIC COUNCIL.

IT is hereby notified that the appointment of Francis John Morris, as a Traffic Inspector, is hereby cancelled.

Dated this 5th day of September, 1970.

J. A. G. BROADBENT, Secretary/Manager.

# KOJONUP REGIONAL TRAFFIC COUNCIL.

IT is notified for public information that Desmond Geoffrey Ferris was appointed Administrator with effect from the 4th May, 1970.

The appointment of Richard Leonard Leggo was cancelled with effect from 20th March, 1970.

L. N. COLLINS, Chairman.

# SHIRE OF WOODANILLING.

#### Traffic Inspector.

IT is hereby notified for general information that Raymond Albert Daniels has been appointed Traffic Inspector under the Traffic Act, 1919, with effect from 31st August, 1970.

D. G. McCUTCHEON, Shire Clerk.

# SHIRE OF KOJONUP.

#### Litter Inspectors.

IT is notified for public information that Gerald Hurtle Webb and Raymond Albert Daniels have been appointed Litter Inspectors under Section 665A of the Local Government Act, 1960-1967, with effect from the 26th of August, 1970.

D. G. FERRIS, Shire Clerk.

# LOCAL GOVERNMENT ACT, 1960-1970.

Shire of Dowerin.

Memorandum of Imposing Rates.

To whom it may concern:

AT a meeting of the Dowerin Shire Council held on August 18, 1970 it was resolved that the rates specified hereunder be imposed on ALL rateable property within the Shire of Dowerin in accordance with the Local Government Act, 1960-1970, for the period July 1st, 1970 to June 30th, 1971.

# Schedule of Rates Levied.

General Rates: One point six cents (1.6c) in the dollars on the taxation unimproved values. Eighteen cents (18c) in the dollar on the taxation Annual Values, and five cents (5c) in the dollar on Taxation Annual Values of Urban Farm Land with the exception of:

- (a) Dowerin Townsite Taxation Annual Values and Taxation Unimproved Values—Minimum Rates \$10 per Lot etc.
- (b) Manmanning, Minnivale, Ejanding and Amery Townsite Taxation Values Minimum Rate \$4 per Lot etc.

Rates become due 35 days after Gazetted in the Government Gazette.

Rubbish Charges (Dowerin Townsite Only):

Class "A" Domestic—\$7.00 per annum.

Class "B" Business-\$10.00 per annum.

Class "C" Business—\$12.00 per annum.

Class "D" Business—\$25.00 per annum.

Class "E" Domestic (Pensioners)—\$3.20 per annum.

For one removal per week. Any subsequent removals are extra and will be charged at ruling Private Works Rates.

Night Soil Removals: Casual pan removals \$1.00 per pan removal.

Note: A Schedule showing the various Rubbish Charges is set out in the Minutes of the Council dated 18/8/70.

W. R. HAGBOOM,
President.
A. READ,

Shire Clerk.

# LOCAL GOVERNMENT ACT, 1960-1970.

Shire of Harvey.

Memorandum of Imposing Rates and Charges.

To whom it may concern:

AT a meeting of the Harvey Shire Council held on the 31st August, 1970, it was resolved that the rates specified hereunder should be imposed on all rateable property within the district of the Shire of Harvey in accordance with the provisions of the Local Government Act, 1960-1970.

Dated this 1st day of September, 1970.

WILLIAM K. BARNES, President.

# Schedule.

#### General Rate:

1.16c in the \$ on unimproved values with the exception of the subdivisions at Myalup Beach and Binningup Beach.

4.46c in the \$ on unimproved values on the land contained in the subdivisions at Myalup Beach (Plan 7241).

2.96c in the \$ on unimproved values on the land contained in the subdivisions at Binningup Beach (Plan 6522).

17.53c in the \$ on annual values (townsites of Harvey, Wokalup, Yarloop, Benger, Brunswick Junction and Roelands).

Minimum Rate: \$10.00 per assessment. Rubbish Charge: \$6.24 per annum for one weekly service.

# SHIRE OF IRWIN.

# Loan Poll.

IT is hereby notified for public information that a Poll of Ratepayers was held on the 5th September, 1970, to determine whether or not the Council should proceed to raise Loan 27 of \$12,000 for the provision of Basket Ball Courts and Tennis Courts on a Recreation Grant at Denison.

The result was as follows:--

Yes			 		144
No			 	• • • •	101
Inforn	nal		 	•	7

37 per cent. of the ratepayers voted.

J. PICKERING, Returning Officer.

### LOCAL GOVERNMENT ACT, 1960-1970.

Memorandum of Making and Levying Rates for 1970-1971.

AT a meeting of the Laverton Shire Council held on the 25th Day of August, 1970 it was resolved that the various rates should be levied on the rateable value of all rateable property within the respective wards, towns and prescribed areas of the Laverton Shire, as specified in the schedule hereunder, in accordance with section 548 of the Local Government Act 1960-1970.

Dated this 28th Day of August, 1970.

J. C. MacPHERSON, President.

D. R. B. BURNS, Shire Clerk. Schedule of Rates Levied for 1970-1971. General Rate:

Net Annual value—25c in the \$.
Unimproved capital value—7.5c in the \$.

Sanitary \$25 per annum per pan.

Rubbish: Houses \$10 per annum.

Business Houses \$20 per annum.

Hospital \$30 per annum.

Hotel \$20 per annum.

Valuations: Taxation Department Valuations fixed in 1968 have been adopted for 1970/1971.

#### LOCAL GOVERNMENT ACT, 1960-1970.

Shire of West Kimberley.

Memorandum of Imposing Rates.

To whom it may concern:

AT a meeting of the West Kimberley Shire Council held on the 31st August 1970, it was resolved that the rates specified hereunder should be levied on all rateable lands within the Shire in accordance with the provisions of the Local Government Act 1960-1970, and the Health Act, 1911-1968.

Dated this 1st day of September 1970.

K. J. KENT,
Deputy President.
R. G. TONKIN,
Shire Clerk.

Schedule of Rates and Charges Levied.

#### General Rate:

Annual value—25 cents in the \$. Unimproved values—6.25 cents in the \$. Minimum Rate for assessment—\$10

Rubbish Rates: Domestic Removals—26 cents for one weekly removal of standard bin. \$13.52 per annum.

Business Removals: 26 cents for one weekly removal of standard bin, \$1.50 per commercial removal.

# Electricity Charges:

0—30,000 units—5 cents per unit.

Over 30,000 units—4 cents per unit.

Demco flat rate—4 cents per unit.

Council works & services—4 cents per unit.

### LOCAL GOVERNMENT ACT, 1960-1970.

Town of East Fremantle.

Notice of Intention to Borrow.

Proposed Loan (No. 81) of \$30,000.

PURSUANT to section 610 of the Local Government Act, 1960-1970, the Town of East Fremantle hereby gives notice that it proposes to borrow, by the sale of debentures, money on the following terms and for the following purpose: \$30,000 for 15 years with interest not exceeding \$7.8 per cent. per annum, repayable at the Commonwealth Trading Bank, Palmyra, by 30 equal half-yearly instalments of principal and interest. Purpose: Construction and reconstruction of roads and footpaths.

Plans and specifications and estimate of the cost thereof and statement required by section 609 are open for inspection of ratepayers at the office of the Town of East Fremantle between the hours of 9 a.m. and 4 p.m. Mondays to Fridays and for 35 days after the publication of this notice.

Dated this 11th day of September, 1970.

V. ULRICH,

Mayor.

M. G. COWAN, Town Clerk.

#### LOCAL GOVERNMENT ACT, 1960-1970.

Shire of Lake Grace.

Notice of Intention to Borrow.

Proposed Loan (No. 75) of \$18,000.

PURSUANT to section 610 of the Local Government Act, 1960-1970, the Lake Grace Shire Council hereby gives notice that it proposes to borrow money by sale of a debenture on the following terms and for the following purpose: \$18,000 for a period of four (4) years at a rate of interest not exceeding seven point six per cent. per annum payable at the Bank of New South Wales Savings Bank Branch, Perth, in eight (8) equal half-yearly instalments of principal and interest. Purpose: Purchase of rubber-tyred Hough 65C front end loader.

Plans, specifications and estimates as required by section 609 are open for inspection at the Council office during business hours for 35 days after the publication of this notice.

Dated this 4th day of September, 1970.

O. R. KIRWAN,
President.
L. W. SMITH,
Shire Clerk.

#### LOCAL GOVERNMENT ACT, 1960-1970.

Shire of Tambellup.

Notice of Intention to Borrow.

Proposed Loan (No. 47) of \$10,000.

PURSUANT to section 610 of the Local Government Act, 1960-1970, the Tambellup Shire Council hereby gives notice that it proposes to borrow money by sale of a debenture on the following terms and for the following purpose: \$10,000 for a period of five (5) years at a rate of interest not exceeding 7.10 per cent. per annum, payable to the Bank of New South Wales Savings Bank, Perth, in ten (10) equal half-yearly instalments of principal and interest. Purpose: Purchase of plant.

Plans, specifications and estimate of costs required by section 609 are open for inspection at the office of the Council during business hours for 35 days after publication of this notice.

Dated this 3rd day of September, 1970.

C. W. CROSBY,
President.
W. M. LEONARD,
Shire Clerk.

# LOCAL GOVERNMENT ACT, 1960-1970.

Shire of Wagin.

Notice of Intention to Borrow.

Proposed Loan (No. 77) of \$2,500.

PURSUANT to section 610 of the Local Government Act, 1960-1970, the Council of the Shire of Wagin hereby gives notice of its intention to borrow money, by the sale of a debenture, on the following terms and for the following purpose: \$2,500 for 5 years at an interest rate not exceeding 7.4 per cent. per annum, repayable at National Bank Savings Bank Limited, Wagin, by 10 equal half-yearly instalments of principal and interest. Purpose: Improvements to the Town Hall Building.

Plans, specifications, estimate and statements as required by section 609 are open for inspection by ratepayers at the Shire Office, Wagin, during normal office hours, for a period of 35 days after the publication of this notice.

Dated this 8th day of September, 1970.

J. NALDER, President. K. B. LANG, Shire Clerk.

#### BOULDER SHIRE COUNCIL

Poundage Fees, Sustenance Charges and Penalties for Trespass

IN pursuance of the powers conferred by the Local Government Act, 1960, the following poundage and sustenance charges are made and shall be charged to the owners of pounded cattle for the release of same, in lieu of any charges made and previously passed by resolution of the Kalgoorlie Shire Council:—

Fifteenth Schedule, Part 2 Section 458 (2) (b) RANGER'S FEES

Table of Fees chargeable by Ranger, Officer or other authorised persons in respect of cattle impounded by him

	o, min		
	•	$\mathbf{If}$	$\mathbf{If}$
		impounded	impounded
		after	after
		6 a.m. and	6 p.m. and
		before	before
		6 p.m.	6 a.m.
		\$	\$
1.	Entire horses, mules, asses,		-
	bulls, boars—per head	8.00	16.00
2.	Mares, geldings, colts, fillies,		
	foals, oxen, cows, steers,		
	heifers, calves, rams, or pigs—		
_	per head	4.00	8.00
3.	Wethers, ewes, lambs, goats-	2.2	
	per head	.80	1.20

Part 3—Section 462 (1)

Table of Poundage Fees for Cattle impounded

	, ,	First 24 hours or part \$	Subsequently each 24 hours or part
1.	Entire horses, mules, asses, camels, bulls, or boars above or apparently above the age of	·	•
2.	two years—per head Entire horses, mules, asses, camels, bulls or boars under	4.00	1.00
3.	the age of two years Mares, geldings, colts, fillies, foals, oxen, cows, steers, heifers, calves, rams or pigs—	2.00	0.50
4.	per head Wethers, ewes, lambs, goats-	1.00	0.20
	per head	0.40	0.20

Table of Charges for Sustenance of Cattle Impounded

		24 hours or part
		\$
١.	Entire horses, mules, asses, camels, bulls, mares, geldings, calves, fillies, foals, oxen,	•
	cows, steers, heifers or calves—per head	1.50
<b>?</b> .	Pigs of any description—per head	1.50
Ι.	Rams, wethers, ewes, lambs or goats—per	
	head	0.40

Made and passed by resolution of the Boulder Shire Council on the 9th day of July, 1970.

The Common Seal of the Shire of Boulder was hereunto affixed in the presence of—

V. E. WATTS,
President.
R. PEDDIE,
Shire Clerk.

[L.S.]

1

23

Dated this 14th day of July, 1970.

# LOCAL GOVERNMENT ACT 1960-1970. Town of Bunbury.

Sale of Land.

Department of Local Government, Perth, 10th September, 1970.

L.G. 151/69A.

IT is hereby notified for public information that His Excellency the Governor, has consented— "pursuant to the provisions of section 266 of the Local Government Act, 1960-1969, to the surrender by the Town of Bunbury of all that piece of land being portion of Leschenault Location 26 and being Lot 1 on Diagram 36964 and being part of the land comprised in Certificate of Title Volume 1266, Folio 380 to Her Majesty Queen Elizabeth the second by private treaty in exchange for a grant in fee simple from the Crown of the lands comprised in Reserve No. 3768 and Lot 3 Money Street, Bunbury".

> R. C. PAUST, Secretary for Local Government.

# LOCAL GOVERNMENT ACT, 1960-1970.

Town of Bunbury.

Sale of Land.

Department of Local Government, Perth, 10th September, 1970.

L.G. 151/69C.

IT is hereby notified for public information that His Excellency the Governor has directed, under the provisions of section 266 of the Local Government Act, 1960-1970, that the Bunbury Town Council may sell:—

- (a) Lot 111 Walker Street on diagram 23233 being portion of Leschenault Location 26 Certificate of Title, Volume 1213, Folio 255.
- (b) Lot 71 Allen Street being portion of Leschenault Location 26 on Plan 6612, Certificate of Title, Volume 1213, Folio 257.
- (c) Lot 128 Herbert Road being portion of Leschenault Location 26, diagram 23233, Certificate of Title, Volume 1213, Folio 254.

by public auction.

R. C. PAUST, Secretary for Local Government.

# LOCAL GOVERNMENT ACT, 1960-1970.

Shire of Gosnells.

Sale of Land

Department of Local Government, Perth, 10th September, 1970.

L.G. 273/67B.

IT is hereby notified for public information that His Excellency the Governor has directed, under the provisions of section 266 of the Local Government Act, 1960-1970, that the Gosnells Shire Council may sell:—

Lot 37—Swanley Street

Lot 41-Verna Street

Lot 42-Verna Street

Lot 43—Corner Verna Street and Corfield Street

Lot 44—Corfield Street

Lot 45-Corfield Street

Lot 46—Corfield Street.

Lot 47-Swanley Street

Lot 143—Cranden Street

Lot 144—Cranden Street

Lot 145—Cranden Street

Lot 1—Eynesford Street

Lot 2-Eynesford Street,

by private treaty.

R. C. PAUST, Secretary for Local Government.

LOCAL GOVERNMENT ACT, 1960-1970.

Municipal Clerks' and Treasurers' Examination Committee.

> Department of Local Government, Perth, 10th September, 1970.

L.G. 520/61.

HIS Excellency the Governor in Executive Council, acting under the provisions of section 159 of the Local Government Act, 1960-1970, and the Local Government (Qualification of Municipal Officers)

Regulations, 1961 has appointed John Lawrence Ahern, A.A.S.A. a Councillor of the Bassendean Shire Council as a member and Eric Stewart Harrison, A.A.S.A., A.C.I.S., a Councillor of the Nedlands City Council to be the deputy of J. L. Ahern on the Municipal Clerks' and Treasurers' Examination Committee vice G. J. Collins and N. C. Hawkins.

R. C. PAUST, Secretary for Local Government.

### INSPECTION OF MACHINERY ACT, 1921-1969.

Department of Labour, Perth, 3rd September, 1970.

NOTICE is hereby given in pursuance of the provisions of section 64 of the Inspection of Machinery Act, 1921-1969, that Crane and Hoist Drivers Certificate No. 4823 held by Christopher Weston Pett is suspended for a period of one month from 29th August, 1970 to 29th September, 1970.

D. H. O'NEIL, Hon. Minister for Labour.

# FEEDING STUFFS ACT, 1928-1951.

Department of Agriculture, South Perth, 8th September, 1970.

Agric. 346/65.

IT is hereby notified for general information that the Hon. Minister for Agriculture has approved the appointment of the undermentioned persons as Inspectors under section 7 (a) of the Feeding Stuffs Act, 1928-1951:—

Ian Ross Robertson and Allan Thomas Davis.
T. C. DUNNE,
Director of Agriculture.

# PLANT DISEASES ACT, 1914-1969.

Department of Agriculture, South Perth, 4th September, 1970.

Agric. 1714/66

I, THE UNDERSIGNED MINISTER FOR AGRICULTURE, being the Minister charged with the administration of the Plant Diseases Act, 1914-1969, acting in exercise of the power in this behalf conferred upon me by regulation 5A of the Compulsory Fruit Fly Baiting Regulations made under the provision of the said Act, do hereby appoint Mr. Alfred Thomas Hillman, of 2 Forrest Street, Katanning, as a member of the Katanning Fruit Fly Baiting Committee to fill the vacancy resulting from the resignation of Mr. P. H. Crossley.

C. D. NALDER, Minister for Agriculture.

# ERRATUM.

MILK ACT, 1946-1970.

The Milk Board of Western Australia, Claremont, 7th September, 1970.

THE undermentioned corrections are made to the Order in Council under the above Act published on pages 2684-2702, inclusive of Government Gazette (No. 81) of 28th August, 1970,

(110.	OI / OI ZOUI II MB CO	o, 1010,	•
Page No.	Heading	Line No.	Correction
2686	Canning District No. 142	7	"in" should read "to".
2688	Cockburn District No.	17	"northerly" should be in- serted after "generally".
2689	Cockburn District No.	14	"that" should read "the".
2691	Inglewood District No.	10	"t" should read "to".
2692	Leederville District No.	26	"to" should read "of".
2692	Leederville District No.	8	Fourth word "of" should read "to".
2695	Melville District No. 102	8	"genreally" should read generally".
2696	Nedlands District No.	15	Insert "of" before "Melvista".
2696	Osborne Park District No. 1	8	Insert "and westerly" after "northwesterly".

#### L. FRANKLIN, Chairman.

# STATE TENDER BOARD OF WESTERN AUSTRALIA.

Tenders for Government Supplies

Date Adve <b>rti</b>		Schedule N	о.	Supplies Required	Date Closi	
1970	) i				197	0
July	24	518A/1970†		Telegraph Systems and Associated Equipment for W.A.G.R	Sept.	-
Aug.	14	562A/1970		Detergents to any Govt. Dept	Sept.	
Aug.	21	585A/1970		Wagon Axles for W.A.G.R	Sept.	
Aug.	21	600A/1970		4 in. and 8 in. Pressure Reducing Valves for M.W.B. (1970-71)	Sept.	
	28	606A/1970		Recapping of Tyres for W.A.G. Railways Commission at East Perth and		
O		•			Sept.	17
Aug.	28	611A/1970†		Vacuum Brake Material—Rubber Components for W.A.G.R	Sept.	
	28	615A/1970		30 ton Self-propelled Multi-wheeled Rollers (4 only)	Sept.	
	14	575A/1970		Wheels and Axles for 3 ft 6 in. Gauge Railway—W.A.G.R	Sept.	
	28	614A/1970†		Draft Gear Units for W.A.G.R	Sept.	
Aug.	28	619A/1970		Pumping Equipment for Bold Park Bore No. 1 (M.W.S.)	Sept.	
Sept.	4	621A/1970		Paints for all Government Departments	Sept.	
Sept.	4	624A/1970		Diagnostic Radiology Equipment (Buckey Table, Tube Support, X-ray Tube		
	- 1			and Cables) for R.P.H	Sept.	24
Sept.	4	625A/1970		Diagnostic Radiology Equipment for R.P.H.	Sept.	24
Sept.	4	639A/1970		1,000 gallon Water Tank Trailers for M.R.D		24
	11	641A/1970		Sterile Scalpel Blades for R.P.H		24
	11	648A/1970		Medium Voltage Switchboard for Department of Agriculture, South Perth	Sept.	24
	21	598A/1970†		Main Line Diesel Electric Locomotives, 3 ft 6 in. Gauge (7 only) for W.A.G.R.	Oct.	1
	11	644A/1970		Drafting, Photographic and Plan Printing Material	Oct.	1
	11	645A/1970		Vertical Precision Turret Type Milling Machine for R.P.H.	Oct.	1
	11	646A/1970		F.A.Q. to Prime Wheaten Chaff for Govt. Stables and Zoological Gardens	Oct.	1
	11	647A/1970		Gantry Crane for P.W.D. Ord Irrigation Project	Oct.	ī
	28	620A/1970†		Diesel Electric Shunting Locomotives (3 only) for W.A.G.R	Oct.	$2\overline{2}$
Sept.	4	629A/1970†		Rail Tank Cars for Haulage of Caustic Soda Solution for W.A.G.R		29
Sept.	4	634A/1970†		Bogie Flat Top Wagons for 3 ft 6 in. Gauge Railway, W.A.G.R		29

\* Documents available from Agent General for W.A., 115 The Strand, London, W.C. 2.
† Documents available for inspection only at W.A. Government Tourist Bureau Offices, Melbourne and Sydney.
‡ Documents chargeable at \$4.00 first set and \$2.00 each subsequent set.

The Manager,
W.A. Government Tourist Bureau,
128 King Street,
Sydney, N.S.W. 2000.

The Manager,
W.A. Government Tourist Bureau,
2 Royal Arcade,
Melbourne, Victoria. 3000.

# For Sale by Tender

	_	To state by Tollar	
Date of Advertising	Schedule No.	For Sale	Date of Closing
1970			1970
Aug. 28	603A/1970	Dunlite 1.5 K.V.A. Lighting Plant (MRD 403) at Wyndham	Sept. 17
Aug. 28	604A/1970	Coventry Victor Lighting Plant (MRD 414) at Wyndham	Sept. 17
Aug. 28	605A/1970	Caterpillar No. 12 Grader (UQF 530) at Derby	Sept. 17
Aug. 28	612A/1970	Bedford 2/3 ton Truck (UQF 280) at Derby	Sept. 17
Aug. 28	613A/1970	Allis Chalmers HD11 Dozer at East Perth	Sept. 17
Aug. 28	616A/1970	Holden Belmont Utility (UQA 416) at Wyndham	Sept. 17
Sept. 4	623A/1970	Pacific V3D 54 in. Vibrating Roller (UQV 444) at East Perth	Sept. 17
Sept. 4	628A/1970	Scrap Copper Wire (Plastic Coated), M.W.B. Stores, Loftus Street	Sept. 17
Sept. 4	632A/1970	Bedford Trucks, Falcon Utilities, B.S.A. Motor Cycle and Grease Gun at	Sept. 17
Sopu. ±	30211/1070	M.W.B., Leederville	Sept. 17
Sept. 4	635A/1970	Used Con Trans and Pottonics at Come	Sept. 17
Sept. 4	622A/1970	Lighting Plant, 1.5 KVA Model (PW 2) at Broome	Sept. 17
Sept. 4	626A/1970	1 D-J XII (TIOTI 00H) - ( DI	Sept. 24
Sept. 4	COM A 1/2 OMO	HR Holden Utility (UQE 796), Bedford 5 ton Tip Truck (UQE 579) at Wynd-	DOP6. 24
Dept. ±	627A/1970	l have	Sept. 24
Sept. 4	630A/1970	D-3C-3 TF 5/F4 - /D1 /TIOE 001) -4 TF 11	Sept. 24
Sept. 4	631A/1970	Landrovers, Honda Motor Cycle, 2 Wheel Car Trailers, Ramsome Tractor and	Dopu. 24
pepu +	00111/1070	Spara Parts at South Parth	Sept. 24
Sept. 4	633A/1970	Spare Parts at South Perth <td< td=""><td>Sept. 24</td></td<>	Sept. 24
Sept. 4	000 A 17 0 E 0		Sept. 24
Sept. 4	COM A / / I OM O		
Sept. 4	COO 4 /10HO		
Sept. 11	C40 4 / 1 0 PO		
Sept. 11	CEO 4 /10HO	Chambanlain Chambian MIZ11 (Paratan (TICH) ACC)	
1	C40 4 / 10 HO		
	C40 A / / 1 O E O	T: 1.1.1 01 0 0	
Sept. 11 Sept. 11	CE1 4 /10HO	Catamillan 10 C 1 (TIOT 70%) at 37 11	Oct. 1
	CEO A 12 OHO		Oct. 1
Sept. 11		Landrovers (11 only), 88 in. W/B and 109 in. W/B, at South Perth	Oct. 1
Sept. 11	653A/1970	1967/1968 Landrover Utilities, 109 in. and 88 in. W/B (7 only) at Bushmead	Oct. 1
Aug. 28	608A/1970	.44/40 Calibre Carbines, Rifles, Scabbard and Ammunition Pouches (ex	0 4 00
		Police Department)	Oct. 29

Tenders addressed to the Chairman, State Tender Board, 74 Murray Street, Perth, will be received for the abovementioned supplies until 10 a.m. on the dates of closing.

Tenders must be properly endorsed on envelopes otherwise they are liable to rejection.

Tender forms and full particulars may be obtained on application at the Tender Board Office, 74 Murray Street, Perth.

No Tender necessarily accepted.

# STATE TENDER BOARD OF WESTERN AUSTRALJA—continued.

# Accepted Tenders

Schedule No.	Contractor	Particulars	Department Concerned	Rate
441A/70	Flower Davies & John-	Supply of a Vibrating Sheeps Foot Roller	M.R.D	For the sum of \$6,600
457A/70	son Ltd Amalgamated Wireless (Australasia) Ltd and Technical Services W.A.	as specified Supply of Public Address and Radio Equipment as specified	P.W.D	Details on application
460A/70	Gilbert Lodge & Co. Ltd and Sun Electric Co. (W.A.) Pty Ltd	Supply of 11,000 volt 3 phase Power Cables as specified	P.W.D	Details on application
<b>493A/7</b> 0	Sandovers Ltd	Supply of a Vibrating Roller, Drawn Type, as specified	M.R.D	For the sum of \$5,980
503A/70	Peters Foods (W.A.) Pty Ltd	Supply of Frozen Green Peas, as specified, during the period from 10th October, 1970, to 30th September, 1971	Various	Details on application
521A/70	Masters Dairy Ltd	Supply of Fresh Cream, as specified, during the period from 1st November, 1970, to 31st October, 1971	R.P.H	Details on application
522A/70	D. & J. Fowler (Aust.) Ltd, The Nestle Co. (Australia) Ltd and Bushells Pty Ltd	Supply of Coffee and Chicory (Mixed) and Instant Coffee, as specified, during the period from 1st October, 1970, to 31st December, 1970	Various	Details on application
497A/70	D. E. Lawer	Purchase and Removal of a 1968 Land- rover Utility, Registered No. UQF 767	M.R.D	For the sum of \$1,035
505A/70	J. B. McPharlin & Co.	Purchase and Removal of Buildings at Agriculture Vermin Depot, Burracoppin	Agriculture	Details on application
517A/70	P. Burnett	Purchase and Removal of a Gent's 28 in. Bicycle, Departmental No. PW 16	P.W.D	For the sum of \$21.75
527A/70	S. J. Baker	Purchase and Removal of a Holden Utility, Registered No. UQA 850	M.R.D	For the sum of \$511
5 <b>3</b> 0A/70	D. W. Wilson and R. Trail Nash & Son	Purchase and Removal of 2 Concrete Mixers, Departmental Nos. PW 175 and 84	P.W.D	Details on application
531A/70	C. J. Mais and C. M. Smith	Purchase and Removal of 2 Holden Station Sedans, Registered Nos. UQF 844 and UQF 858	Wyndham Dist- rict Hospital	Details on application
5 <b>33A/7</b> 0	K. R. Ward	Purchase and Removal of a Holden Station Sedan, Registered No. UQA 198	Public Health	For the sum of \$950
537A/70	Perth Marine Centre, H. Orr and W. B. Hav	Purchase and Removal of 2 Seagull Outboard Motors and a Clinker Dinghy	Fisheries and Fauna	Details on application
548A/70	P. Nelson	Purchase and Removal of a Finsbury 3 in. Pumping Plant, Departmental No. MRD 509	M.R.D	For the sum of \$50
54A/70	Various	Purchase and Removal of Laboratory Equipment	Agriculture	For the sum of \$2
555A/70	Various	Purchase and Removal of Motor Vehicle Parts, Heaters and Milking Machine Parts	Agriculture	Details on application
661A/70	Various	Purchase and Removal of Photographic Equipment and Movie Films	Agriculture	Details on application
	•	Cancellation of Contract		
214A/70	Norwest Contracting Co.	Cancellation of the contract for the Purchase and Removal of Holman Wagon Drill and Holman Drifter, Departmental Nos. PW 34 and PW 130	P.W.D.	

# APPOINTMENTS.

(Under section 6 of the Registration of Births, Deaths and Marriages Act, 1961-1965.)

> Registrar General's Office, Perth, 9th September, 1970.

THE following appointments have been approved:—

R.G. No. 93/61.—Constable John Edward Pearce has been appointed as Assistant District Registrar of Births and Deaths for the Geraldton Registry District to maintain an office at Morawa vice Sergeant J. F. Lowry. This appointment dates from 22nd August, 1970.

R.G. No. 72/61.—Constable Collin John Mitchell has been appointed as Assistant District Registrar of Births, Deaths and Marriages for the Northam

Registry District to maintain an office at Dowerin vice Constable A. J. Harvey. This appointment dates from 31st August, 1970.

R.G. No. 70/61.—Constable Graeme John Batt has been appointed as Assistant District Registrar of Births and Deaths for the Geraldton Registry District to maintain an office at Dongara during the absence on leave of Constable A. J. F. Fagan. This appointment dates from 7th September, 1970.

R.G. No. 62/61.—Sergeant Nicholas Borshoff has been appointed as Assistant District Registrar of Births and Deaths for the Moora Registry District to maintain an office at Carnamah during the absence on leave of Constable L. B. McAlpine. This appointment dates from 7th September, 1970.

C. A. OCKERBY, Registrar General. Commonwealth of Australia
PETROLEUM (SUBMERGED LANDS) ACT, 1967–1968
State of Western Australia
PETROLEUM (SUBMERGED LANDS) ACT, 1967

# NOTICE OF INVITATION FOR APPLICATIONS FOR EXPLORATION PERMITS

I, ARTHUR FREDERICK GRIFFITH, the Designated Authority in respect of the area specified as being adjacent to the State of Western Australia, acting pursuant to section 20 of the Petroleum (Submerged Lands) Act, 1967–1968, of the Commonwealth of Australia and of the Petroleum (Submerged Lands) Act, 1967, of the State of WesternAustralia, hereby invite applications for the grant of an Exploration Permit in respect to the blocks as are contained in the respective areas described by reference to external boundaries in the Schedule hereunder, and as shown on the map at page 2926.

The whole of the blocks contained in any one area may be applied for in a single application but an application may not include blocks in both areas.

Applications are required to be made in the approved form and be accompanied by :—  $\,$ 

- (a) Particulars of :-
  - (i) Proposals of the applicant for year by year work and expenditure for the initial six year term, in respect to each area applied for.
  - (ii) The technical qualifications of the applicant and of his employees.
  - (iii) The technical advice available to the applicant.
  - (iv) The financial resources available to the applicant.
- (b) Such other information as the applicant wishes to be taken into account in the consideration of his application.
- (c) A fee of \$1,000.

It will be a condition of any permit granted that its assignment or transfer within the initial two years of its term will not be approved.

Applications close with the Under Secretary for Mines, Mineral House, 66 Adelaide Terrace, Perth, W.A. 6000, at 10 a.m. on Monday the 16th day of November, 1970.

Application forms and maps are available at the Department of Mines, Mineral House, 66 Adelaide Terrace, Perth, W.A. 6000.

Dated at Perth this 28th day of August, 1970.

Made under the Petroleum (Submerged Lands) Act, 1967–1968 of the Commonwealth of Australia.

Made under the Petroleum (Submerged Lands) Act, 1967, of the State of Western Australia.

ARTHUR F. GRIFFITH,

Designated Authority.

### ----

# Schedule Area 1

# OFFSHORE-EUCLA BASIN

Bounded by lines along meridians and parallels joining the following intersections of South Latitudes and East Longitudes in a clockwise direction.

Commencing at the point of intersection of the coastline at mean low water and  $126^{\circ}~25'~E.$  thence :

South		Ea	st
$32^{\circ}$	40′	126°	25'
$32^{\circ}$	40′	126°	00′
$33^{\circ}$	00′	126°	00′
$33^{\circ}$	00′	125°	25'
$33^{\circ}$	55'	125°	25'
$33^{\circ}$	55'	125°	15'
$34^{\circ}$	00′	125°	15'
$34^{\circ}$	00′	125°	05'
$34^{\circ}$	05'	125°	05'
$34^{\circ}$	05'	124°	<b>50′</b>
$34^{\circ}$	10′	124°	50′
$34^{\circ}$	10′	$124^{\circ}$	.40′
34°	15'	124°	40′
34°	15'	$124^{\circ}$	25'
34°	20'	$124^{\circ}$	25'
$34^{\circ}$	20′	$124^{\circ}$	20'
$34^{\circ}$	25'	$124^{\circ}$	20′
34°	25'	124°	10′
34°	30′	124°	10′
$34^{\circ}$	<b>3</b> 0′	124°	00′

thence north along  $124^\circ$  00′ E. to the intersection of the coast line at mean low water mark, thence easterly along the mean low water mark to the point of commencement.

Contains 361 blocks (including part blocks).

# $\begin{array}{c} {\bf Area~2} \\ {\bf OFFSHORE--EUCLA~BASIN} \end{array}$

Bounded by lines along meridians and parallels joining the following intersections of South Latitudes and East Longitudes in a clockwise direction.

Commencing at the point of intersection of the coast line at mean low water and the boundary line between the States of Western Australia and South Australia thence south to a point which is the intersection of 33° 25′ S. and the boundary between the States of Western Australia and South Australia thence:

So	uth	East	
$33^{\circ}$	25'	128° 8	60′
$33^{\circ}$	20'	128° å	<b>60</b> ′
$33^{\circ}$	20'	126° 4	5′
$33^{\circ}$	00'	126° 4	5′
$33^{\circ}$	00'	127° 0	0'

thence north along 127° 00′ E. to the intersection of the coastline at the mean low water mark, thence easterly along the mean low water mark to the point of commencement.

Contains 400 blocks.

# Western Australia PETROLEUM ACT, 1967

# NOTICE OF INVITATION FOR APPLICATIONS

I, ARTHUR FREDERICK GRIFFITH, Minister for Mines in the State of Western Australia, acting pursuant to section 30 of the Petroleum Act, 1967, hereby invite applications for the grant of an Exploration License in respect to the blocks as are contained in the respective areas described by reference to external boundaries in the schedule hereunder, and as shown on the map at page 2926.

FOR EXPLORATION PERMITS

The whole of the blocks contained in any one area may be applied for in a single application but an application may not include blocks in more than one area.

Applications are required to be made in the approved form and be accompanied by :—

- (a) Particulars of :--
  - (i) Proposals of the applicant for year to year work and expenditure for the initial five year term, in respect to each area applied for.
  - (ii) The technical qualifications of the applicant and of his employees.
  - (iii) The technical advice available to the applicant.
- (iv) The financial resources available to the applicant.
- (b) Such other information as the applicant wishes to be taken into account in the consideration of his application.
- (c) A fee of \$1,000.

It will be a condition of any permit granted that its assignment or transfer within the initial two years of its term will not be approved.

Applications close with the Under Secretary for Mines, Mineral House, 66 Adelaide Terrace, Perth, W.A. 6000:—

- (a) In respect to Areas Nos. 1 to 12 inclusive, at 10 a.mon Monday the 16th day of November, 1970, and
- (b) In respect to Areas Nos. 13 to 30 inclusive, at 10 a.m. on Monday the 1st day of February, 1971.

Application forms and maps are available at the Department of Mines, Mineral House, 66 Adelaide Terrace, Perth, W.A. 6000.

Dated at Perth this 28th day of August, 1970.

ARTHUR F. GRIFFITH,
Minister for Mines.

# Area 1 CANNING BASIN

Bounded by lines along meridians and parallels joining the following intersections of South Latitudes and East Longitudes in a clockwise direction.

South		Ea	st
17°	55'	124°	30′
$17^{\circ}$	55'	124°	40′
18°	00′	124°	40′
$18^{\circ}$	00'	124°	55'
$18^{\circ}$	15'	124°	55'
18°	15'	$125^{\circ}$	00′
$18^{\circ}$	20'	$125^{\circ}$	00′
18°	20'	$125^{\circ}$	05'
$18^{\circ}$	25'	$125^{\circ}$	05'
$18^{\circ}$	25'	$125^{\circ}$	15'
$18^{\circ}$	50'	$125^{\circ}$	15'
$18^{\circ}$	50'	$125^{\circ}$	25'
$19^{\circ}$	05'	$125^{\circ}$	25'
$19^{\circ}$	05'	$125^{\circ}$	<b>3</b> 0′
19°	15'	$125^{\circ}$	<b>3</b> 0′
$19^{\circ}$	15'	$125^{\circ}$	20′
$19^{\circ}$	10′	125°	20'
$19^{\circ}$	10'	125°	10′
19°	00′	125°	10′
$19^{\circ}$	00'	124°	55'
18°	55'	124°	55'
18°	55'	124°	45'
18°	50′	124°	45'
18°	50'	124°	40′
18°	45'	124°	40′
18°	45'	124°	35′
18°	10′	124°	35′
18°	10′	124°	20′
18°	00′	124°	20′
18°	00′	124°	30′
17°	55'	124°	30′

Contains 93 blocks.

# Area 2 CANNING BASIN

Bounded by lines along meridians and parallels joining the following intersections of South Latitudes and East Longitudes in a clockwise direction.

Sou	uth	Ea	st	
$19^{\circ}$	10′	123°	30′	
$19^{\circ}$	10'	124°	05′	
$20^{\circ}$	10′	124°	05′	
$20^{\circ}$	10′	$124^{\circ}$	00′	
$20^{\circ}$	05'	124°	00′	
$20^{\circ}$	05'	$123^{\circ}$	55'	
$20^{\circ}$	00′	$123^{\circ}$	55'	
$20^{\circ}$	00′	$123^{\circ}$	50′	
$19^{\circ}$	55'	123°	50′	
19°	55'	123°	20′	
$19^{\circ}$	50'	123°	20′	
19°	50′	$123^{\circ}$	15'	
$19^{\circ}$	20'	123°	15'	
$19^{\circ}$	20'	$123^{\circ}$	25'	
$19^{\circ}$	15'	$123^{\circ}$	25'	
$19^{\circ}$	15'	123°	30′	
19°	10′	123°	30′	

Contains 90 blocks.

# Area 3

# CANNING BASIN

Bounded by lines along meridians and parallels joining the following intersections of South Latitudes and East Longitudes in a clockwise direction.

South		Eas	$_{ m st}$
$20^{\circ}$	35′	123°	45'
$20^{\circ}$	35'	$124^{\circ}$	05′
$21^{\circ}$	15'	$124^{\circ}$	05'
$21^{\circ}$	15′	123°	<b>3</b> 0′
20°	50′	12 <b>3</b> °	<b>3</b> 0′
<b>2</b> 0°	50′	123°	45'
<b>2</b> 0°	35'	123°	45'

Contains 47 blocks.

# Area 4 CANNING BASIN

Bounded by lines along meridians and parallels joining the following intersections of South Latitudes and East Longitudes in a clockwise direction.

So	uth	Ea	ıst
$19^{\circ}$	15'	127°	10′
$19^{\circ}$	15'	127°	20′
$19^{\circ}$	10′	127'	20'
$19^{\circ}$	10'	127°	30'
$19^{\circ}$	05'	127°	30′
$19^{\circ}$	05'	127°	50′
$19^{\circ}$	15'	127°	50'
$19^{\circ}$	15'	128°	00′
$19^{\circ}$	55'	128°	00′
$19^{\circ}$	55'	128°	05'
$20^{\circ}$	15'	128°	05'
$20^{\circ}$	15'	127°	55'
$20^{\circ}$	25'	127°	55'
20°	25'	127°	50'
$20^{\circ}$	30′	$127^{\circ}$	50'
$20^{\circ}$	30′	$127^{\circ}$	45'
$20^{\circ}$	40'	$127^{\circ}$	45'
$20^{\circ}$	40′	$127^{\circ}$	20'
$20^{\circ}$	45'	$127^{\circ}$	20'
$20^{\circ}$	45'	$126^{\circ}$	55'
$20^{\circ}$	05'	126°	55'
$20^{\circ}$	05'	127°	10′
$19^{\circ}$	15′	127°	10′

Contains 200 blocks.

# Area 5 CANNING BASIN

Bounded by lines along meridians and parallels joining the following intersections of South Latitudes and East Longitudes in a clockwise direction.

South		Ea	st
$20^{\circ}$	45'	$126^{\circ}$	55'
20°	45'	$127^{\circ}$	20'
$20^{\circ}$	40′	$127^{\circ}$	20'
20°	40'	$127^{\circ}$	40′
$20^{\circ}$	45'	$127^{\circ}$	40'
20°	45'	$127^{\circ}$	35'
$20^{\circ}$	50′	$127^{\circ}$	35'
$20^{\circ}$	50'	$127^{\circ}$	30'
$21^{\circ}$	00'	$127^{\circ}$	30′
$21^{\circ}$	00′	$127^{\circ}$	25'
21°	05'	$127^{\circ}$	25'
$21^{\circ}$	05'	$127^{\circ}$	20'
$21^{\circ}$	10'	$127^{\circ}$	20'
21°	10′	$127^{\circ}$	15'
$21^{\circ}$	20'	$127^{\circ}$	15'
$21^{\circ}$	20'	$127^{\circ}$	10′
$21^{\circ}$	25'	$127^{\circ}$	10′
$21^{\circ}$	25'	$127^{\circ}$	05'
21°	35'	$127^{\circ}$	05'
21°	35'	$127^{\circ}$	00'
21°	40'	$127^{\circ}$	00′
21°	40'	$126^{\circ}$	55'
21°	50'	$126^{\circ}$	55'
21°	50'	$126^{\circ}$	50'
21°	55'	$126^{\circ}$	50'
21°	55'	$126^{\circ}$	45'
$22^{\circ}$	00'	$126^{\circ}$	45'
$22^{\circ}$	00'	$126^{\circ}$	40'
22°	05'	$126^{\circ}$	40'
$22^{\circ}$	05'	$126^{\circ}$	20'
$22^{\circ}$	00′	$126^{\circ}$	20'
$22^{\circ}$	00'	$126^{\circ}$	00'
$21^{\circ}$	00′	$126^{\circ}$	00′
$21^{\circ}$	00'	$126^{\circ}$	55'
$20^{\circ}$	45'	$126^{\circ}$	55'

Contains 186 blocks.

# Area 6 CANNING BASIN

Bounded by lines along meridians and parallels joining the following intersections of South Latitudes and East Longitudes in a clockwise direction.

South	East
22° 00′	124° 45′
22° 00′	126° 20′
22° 05′	126° 20′
22° 05′	126° 35′
220 15/	1280 25/

South

10'

10'

15′ 15′

21° 21° 22° 22° 22° East

00'

05′ 05′

122° 123° 123°

123° 123° 123°

123° 15′

South			Eas	st
$22^{\circ}$	15'		$126^{\circ}$	30'
22°	20′		126°	30'
$22^{\circ}$	20'		$126^{\circ}$	25'
$22^{\circ}$	25'		$126^{\circ}$	25'
$22^{\circ}$	25'		$126^{\circ}$	20'
$22^{\circ}$	<b>3</b> 5′		$126^{\circ}$	20'
$22^{\circ}$	<b>3</b> 5′		126°	15'
$22^{\circ}$	40'		$126^{\circ}$	15'
$22^{\circ}$	40′		$126^{\circ}$	10'
$22^{\circ}$	45'		$126^{\circ}$	10'
$22^{\circ}$	45'		$126^{\circ}$	05'
$22^{\circ}$	5 <b>5′</b>		$126^{\circ}$	05'
$22^{\circ}$	55'		$126^{\circ}$	00′
$23^{\circ}$	00′		$126^{\circ}$	00'
$23^{\circ}$	00'		$125^{\circ}$	25'
$22^{\circ}$	<b>4</b> 5′		$125^{\circ}$	25'
$22^{\circ}$	45'		$124^{\circ}$	45'
$22^{\circ}$	00′		$124^{\circ}$	45'
	Contains	<b>2</b> 00	Blocks.	

# Area 7

# CANNING BASIN

Bounded by lines along meridians and parallels joining the following intersections of South Latitudes and East Longitudes in a clockwise direction.

Commencing at the point of intersection of the mean low water mark and longitude  $119^\circ$  45' E. Thence south to:

		 20 220	
So	$\mathbf{uth}$	Ea	st
$20^{\circ}$	00′	119°	45'
$20^{\circ}$	00′	119°	55′
20°	05'	119°	55′
$20^{\circ}$	05′	120°	05'
$20^{\circ}$	10′	120°	05'
$20^{\circ}$	10′	120°	15'
20°	15'	120°	15'
$20^{\circ}$	15'	120°	25'
$20^{\circ}$	20′	120°	25'
$20^{\circ}$	20′	$121^{\circ}$	30'
$20^{\circ}$	50 <b>′</b>	121°	30′
$20^{\circ}$	50'	$122^{\circ}$	00′
21°	10′	$122^{\circ}$	00′
$21^{\circ}$	10′	$122^{\circ}$	05'
$21^{\circ}$	20'	$122^{\circ}$	05'
21°	20′	121°	55'
$\overline{21}^{\circ}$	<b>25</b> ′	121°	55'
$21^{\circ}$	25'	121°	<b>3</b> 0′
$21^{\circ}$	20′	$121^{\circ}$	<b>3</b> 0′
$21^{\circ}$	20′	121°	25'
21°	15'	121°	25'
21°	15'	$121^{\circ}$	20'
$21^{\circ}$	05′	$121^{\circ}$	20′
$21^{\circ}$	05′	$121^{\circ}$	15'
$20^{\circ}$	55 <b>′</b>	121°	15'
$20^{\circ}$	55 <b>′</b>	$121^{\circ}$	10'
$20^{\circ}$	<b>4</b> 5′	121°	10'
$20^{\circ}$	<b>4</b> 5′	$120^{\circ}$	50′
20°	40′	120°	50'
$20^{\circ}$	40′	$120^{\circ}$	45'
$20^{\circ}$	<b>3</b> 5′	$120^{\circ}$	45'
$20^{\circ}$	<b>35</b> ′	$120^{\circ}$	20'
20°	30′	$120^{\circ}$	20′
20°	<b>3</b> 0′	$120^{\circ}$	00′
$20^{\circ}$	25'	$120^{\circ}$	00′
20°	<b>25</b> ′	$119^{\circ}$	<b>3</b> 5′
20°	20′	$119^{\circ}$	35'
20°	20′	$119^{\circ}$	15'
$20^{\circ}$	15'	$119^{\circ}$	15'
20°	15'	$119^{\circ}$	00′
20°	10′	$119^{\circ}$	00′

.ence due west to the mean low water mark, thence northerly .nd easterly along the mean low water mark to the point of commencement.

Contains 197 blocks.

# Area 8

# CANNING BASIN

Bounded by lines along meridians and parallels joining the following intersections of South Latitudes and East Longitudes in a clockwise direction.

South		$\mathbf{E}$ ast	
$20^{\circ}$	50′	122°	00′
$20^{\circ}$	50′	$122^{\circ}$	45'
$21^{\circ}$	10'	122°	45'
$21^{\circ}$	10'	122°	55'

كرك	20	123	ΤĐ
$22^{\circ}$	20′	123°	20
22°	25'	123°	20
$22^{\circ}$	25'	123°	30
$22^{\circ}$	30'	123°	30
22°	30′	123°	50
$22^{\circ}$	35'	123°	50
$22^{\circ}$	35′	123°	55
22°	40′	123° 123°	55 55
22°	40'	123	
22		124°	00
22°	45'	124°	00
22°	45'	124°	05
22°	50′	124°	05
22°	50'	124°	10
22°	55'	124°	10
$22^{\circ}$	55'	124°	15
$23^{\circ}$	00′	124°	15
$23^{\circ}$	00'	123°	30
$22^{\circ}$	50′	123°	30
22°	50'	123°	20
220	45'	123°	20
$22^{\circ}$	45'	123°	15
$22^{\circ}$	40′	123°	15
220	40′	123°	10
220	35'	123°	10
220	35′	123°	05
2°	30′	123° 123°	
2°		123	05
22	30′	123°	00
22°	25'	123°	00
2°	25'	122°	55
$2^{\circ}$	20'	122°	55
2°	20'	122°	50′
$2^{\circ}$	15'	122°	50′
2°	15'	122°	45'
2°	05'	122°	45'
$2^{\circ}$	05'	122°	40'
2°	00′	122°	40'
$2^{\circ}$	00′	122°	35′
10	45'	122°	35
î°	45'	122°	30′
ī°	35'	122°	30'
î٥	35'	122°	25'
î°	30′	122°	25'
l°	30′	122°	$\frac{25}{15}$
l°	25'	122°	15'
l°	25'	122° 122°	10'
l°	10'	122° 122°	10'
l°		122	10,
V.o	10′	122°	00′
ō°	50'	122°	00′

Contains 183 blocks.

# Area 9

# CARNARVON BASIN

Bounded by lines along meridians and parallels joining the following intersections of South Latitudes and East Longitudes in a clockwise direction.

$\mathbf{South}$		Eas	st
$24^{\circ}$	45'	11 <b>3</b> °	40′
$24^{\circ}$	45'	114°	30′
$24^{\circ}$	55′	114°	30′
$24^{\circ}$	55 <b>′</b>	114°	35′
$25^{\circ}$	00′	114°	35'
$25^{\circ}$	00′	113°	40′
$24^{\circ}$	45'	11 <b>3</b> °	40'

Contains 31 blocks.

# Area 10

# CARNARVON BASIN

Bounded by lines along meridians and parallels joining the following intersections of South Latitudes and East Longitudes in a clockwise direction.

South		$\mathbf{E}$ ast	
$24^{\circ}$	00′	$115^{\circ}$	10′
$24^{\circ}$	00′	$115^{\circ}$	20'
$24^{\circ}$	05'	$115^{\circ}$	20′
$24^{\circ}$	05'	$115^{\circ}$	25'
$24^{\circ}$	10′	$115^{\circ}$	25'
$24^{\circ}$	10′	$115^{\circ}$	30′
$24^{\circ}$	15'	115°	30′

Sou	ıth	Eas	st
$24^{\circ}$	15'	115°	40'
$24^{\circ}$	20'	115°	40′
$24^{\circ}$	20'	115°	<b>4</b> 5′
$24^{\circ}$	35'	115°	45'
$24^{\circ}$	<b>3</b> 5′	115°	50 <b>′</b>
$24^{\circ}$	55 <b>′</b>	115°	50′
$24^{\circ}$	55 <b>′</b>	115°	55'
$25^{\circ}$	05'	115°	55'
$25^{\circ}$	05'	116°	00′
$25^{\circ}$	15'	116°	00′
$25^{\circ}$	15'	116°	05'
$25^{\circ}$	25'	116°	05'
$25^{\circ}$	25'	116°	10′
$25^{\circ}$	40'	116°	10'
$25^{\circ}$	40'	115°	50′
$25^{\circ}$	50'	115°	50'
$25^{\circ}$	50'	11 <b>5</b> °	10′
$25^{\circ}$	20'	115°	10'
$25^{\circ}$	20'	115°	00′
$25^{\circ}$	00'	$115^{\circ}$	00′
$25^{\circ}$	00'	115°	10′
$24^{\circ}$	00'	115°	10′

Contains 188 blocks.

# Area 11

# CARNARVON BASIN

Bounded by lines along meridians and parallels joining the following intersections of South Latitudes and East Longitudes in a clockwise direction.

So	uth	Ea	st
$25^{\circ}$	40′	115°	50′
$25^{\circ}$	40'	$116^{\circ}$	20′
$25^{\circ}$	55'	116°	20'
$25^{\circ}$	<b>55</b> ′	$116^{\circ}$	15'
$26^{\circ}$	00′	116°	15'
$26^{\circ}$	00′	116°	05'
$26^{\circ}$	15'	116°	05'
26°	15'	116°	00′
$26^{\circ}$	50′	116°	00′
26°	50′	115°	50′
$26^{\circ}$	55'	115°	50′
$26^{\circ}$	55′	115°	25'
$26^{\circ}$	15'	115°	25'
$26^{\circ}$	15'	115°	35'
$26^{\circ}$	10′	115°	35'
$26^{\circ}$	10′	115°	45'
$26^{\circ}$	05'	115°	45'
$26^{\circ}$	05'	115°	50′
$25^{\circ}$	40′	115°	50'

Contains 90 blocks.

# Area 12 PERTH BASIN

Bounded by lines along meridians and parallels joining the following intersections of South Latitudes and East Longitudes in a clockwise direction.

South		East	
$27^{\circ}$	15'	115°	15'
$27^{\circ}$	15'	115°	30'
$28^{\circ}$	30′	115°	30'
$28^{\circ}$	30′	114°	40'
$27^{\circ}$	45'	114°	40'
27°	<b>4</b> 5′	114°	45'
$27^{\circ}$	35′	114°	45'
$27^{\circ}$	<b>3</b> 5′	115°	10′
$27^{\circ}$	<b>25</b> ′	115°	10′
27°	<b>2</b> 5′	115°	15'
$27^{\circ}$	15'	115°	15'

Contains 122 blocks.

# Area 13

# OFFICER BASIN

Bounded by lines along meridians and parallels joining the following intersections of South Latitudes and East Longitudes in a clockwise direction.

South		$\mathbf{E}$ ast	
$23^{\circ}$	05′	123°	30'
$23^{\circ}$	05′	$124^{\circ}$	00′
$23^{\circ}$	10′	$124^{\circ}$	00′

Sou	ath	Eas	зt
$23^{\circ}$	10′	124°	10'
$23^{\circ}$	15'	124°	10'
$23^{\circ}$	15'	124°	25'
$23^{\circ}$	20'	$124^{\circ}$	25'
$23^{\circ}$ .	20'	124°	40′
$23^{\circ}$	<b>25</b> ′	124°	40′
$23^{\circ}$	25'	$124^{\circ}$	50′
$23^{\circ}$	40′	$124^{\circ}$	50′
$23^{\circ}$	40'	$124^{\circ}$	55'
$23^{\circ}$	50′	$124^{\circ}$	55'
$23^{\circ}$	50′	125°	00′
$24^{\circ}$	00′	125°	00′
$24^{\circ}$	00′	$123^{\circ}$	20'
$23^{\circ}$	20'	$123^{\circ}$	20'
$23^{\circ}$	20'	123°	30′
$23^{\circ}$	05'	123°	30'

Contains 173 blocks.

#### Area 14

#### OFFICER BASIN

Bounded by lines along meridians and parallels joining the following intersections of South Latitudes and East Longitudes in a clockwise direction.

South		East		
$24^{\circ}$	00′	123°	20'	
24°	00′	$124^{\circ}$	00′	
$26^{\circ}$	05'	$124^{\circ}$	00′	
$26^{\circ}$	05'	$123^{\circ}$	20'	
940	004	1920	201	

Contains 200 blocks.

# Area 15

# OFFICER BASIN

Bounded by lines along meridians and parallels joining the following intersections of South Latitudes and East Longitudes in a clockwise direction.

South	East	
24°. 00′	124°	004
24° 00′	$125^{\circ}$	00′
25° 20′	125°	00′
25° 20′	124°	004
049 007	1040	00/

Contains 192 blocks.

# Area 16

### OFFICER BASIN

Bounded by lines along meridians and parallels joining the following intersections of South Latitudes and East Longitudes in a clockwise direction.

South		East	
$24^{\circ}$	00'	125°	00′
$24^{\circ}$	00'	126°	00′
$25^{\circ}$	20'	126°	00′
$25^{\circ}$	20'	125°	00′
24°	00'	125°	00'

Contains 192 blocks.

# Area 17

# OFFICER BASIN

Bounded by lines along meridians and parallels joining the following intersections of South Latitudes and East Longitudes in a clockwise direction.

South		East	
$24^{\circ}$	00'	126°	00'
$24^{\circ}$	00′	127°	00′
$25^{\circ}$	20'	127°	00′
25°	20'	126°	00′
940	Λ <b>Λ</b> ′.	126°	-004

Contains 192 blocks.

#### Area 18

#### OFFICER BASIN

Bounded by lines along meridians and parallels joining the following intersections of South Latitudes and East Longitudes in a clockwise direction.

$\mathbf{South}$		East	
$25^{\circ}$	20′	124°	00′
$25^{\circ}$	20'	$125^{\circ}$	00′
$26^{\circ}$	40'	$125^{\circ}$	00′
$26^{\circ}$	40'	$124^{\circ}$	00′
25°	20'	124°	004

Contains 192 blocks.

#### Area 19

#### OFFICER BASIN

Bounded by lines along meridians and parallels joining the following intersections of South Latitudes and East Longitudes in a clockwise direction.

South		East	
$25^{\circ}$	20′	$125^{\circ}$	00′
$25^{\circ}$	20'	126°	00′
$26^{\circ}$	40'	126°	00′
$26^{\circ}$	40′	$125^{\circ}$	00′
950	907	1050	001

Contains 192 blocks.

#### Area 20

#### OFFICER BASIN

Bounded by lines along meridians and parallels joining the following intersections of South Latitudes and East Longitudes in a clockwise direction.

South		Eas	st
$25^{\circ}$	20'	126°	00′
$25^{\circ}$	20′	126°	45'
$25^{\circ}$	45'	$126^{\circ}$	45'
$25^{\circ}$	45'	126°	25'
$26^{\circ}$	10'	126°	25'
$26^{\circ}$	10′	127°	00'
$26^{\circ}$	25'	127°	00′
$26^{\circ}$	25'	128°	00′
$26^{\circ}$	40′	128°	00′
$26^{\circ}$	40′	$126^{\circ}$	00'
$25^{\circ}$	20′	126°	00′

Contains 178 blocks.

# Area 21

# OFFICER BASIN

Bounded by lines along meridians and parallels joining the following intersections of South Latitudes and East Longitudes in a clockwise direction.

South		East	
$26^{\circ}$	40'	$124^{\circ}$	00′
$26^{\circ}$	40'	$125^{\circ}$	00′
$28^{\circ}$	00′	$125^{\circ}$	00′
$28^{\circ}$	00′	$124^{\circ}$	00'
26°	40'	194°	ሰበ/

Contains 192 blocks.

# Area 22

# OFFICER BASIN

Bounded by lines along meridians and parallels joining the following intersections of South Latitudes and East Longitudes in a clockwise direction.

South		East	
$26^{\circ}$	40′	125°	00′
$26^{\circ}$	40′	126°	00′
$28^{\circ}$	00′	$126^{\circ}$	00′
$28^{\circ}$	00′	$125^{\circ}$	00′
28°	<b>4</b> 0′	195°	$\Omega\Omega'$

Contains 192 blocks.

#### Area 23

#### OFFICER BASIN

Bounded by lines along meridians and parallels joining the following intersections of South Latitudes and East Longitudes in a clockwise direction.

South		Eas	East	
$26^{\circ}$	40′	126°	00′	
$26^{\circ}$	40'	$127^{\circ}$	00′	
$28^{\circ}$	00′	127°	00′	
$28^{\circ}$	00′	$126^{\circ}$	00′	
$26^{\circ}$	40′	126°	00′	

Contains 192 blocks.

# Area 24

#### OFFICER BASIN

Bounded by lines along meridians and parallels joining the following intersections of South Latitudes and East Longitudes in a clockwise direction.

$\mathbf{South}$		$\mathbf{East}$	
$26^{\circ}$	40′	127°	00'
$26^{\circ}$	40'	128°	00'
$28^{\circ}$	00′	128°	00'
$28^{\circ}$	00′	127°	00'
26°	40'	197°	ሰበረ

Contains 192 blocks.

# Area 25

# OFFICER BASIN

Bounded by lines along meridians and parallels joining the following intersections of South Latitudes and East Longitudes in a clockwise direction.

South		East	
$26^{\circ}$	40'	128°	00′
$26^{\circ}$	40′	129°	00'
$28^{\circ}$	00′	129°	00'
$28^{\circ}$	00′	128°	00'
$26^{\circ}$	40′	128°	በበ/

Contains 192 blocks.

# Area 26

# OFFICER BASIN

Bounded by lines along meridians and parallels joining the following intersections of South Latitudes and East Longitudes in a clockwise direction.

South		East	
28°	00′	124°	00'
$28^{\circ}$	00′	$125^{\circ}$	00'
	20′	$125^{\circ}$	00′
	20′	124°	00′
28°	00′	124°	004

Contains 192 blocks.

### Area 27

# OFFICER BASIN

Bounded by lines along meridians and parallels joining the following intersections of South Latitudes and East Longitudes in a clockwise direction.

South		East	
$28^{\circ}$	00′	125°	00′
$28^{\circ}$	00′	126°	00'
$29^{\circ}$	20'	126°	00′
$29^{\circ}$	20'	125°	00'
$28^{\circ}$	00 <b>′</b>	12 <b>5</b> °	00'

Contains 192 blocks.

### Area 28

### OFFICER BASIN

Bounded by lines along meridians and parallels joining the following intersections of South Latitudes and East Longitudes in a clockwise direction.

Sou	ath	East		
$28^{\circ}$	00′	126° 00′		
28°	00′	127°	00′	
$29^{\circ}$	20′	127°	00	
$29^{\circ}$	20′	126°	00′	
$28^{\circ}$	00'	126°	00′	

Contains 192 blocks.

# Area 29

### OFFICER BASIN

Bounded by lines along meridians and parallels joining the following intersections of South Latitudes and East Longitudes in a clockwise direction.

Sou	$_{ m tth}$	$\mathbf{East}$	
28°	00′	127°	00′
$28^{\circ}$	00′	128°	00′

$\mathbf{South}$	East			
29° 20′	128° 00			
29° 20′	127° 00			
28° 00′	127° 00			

Contains 192 blocks.

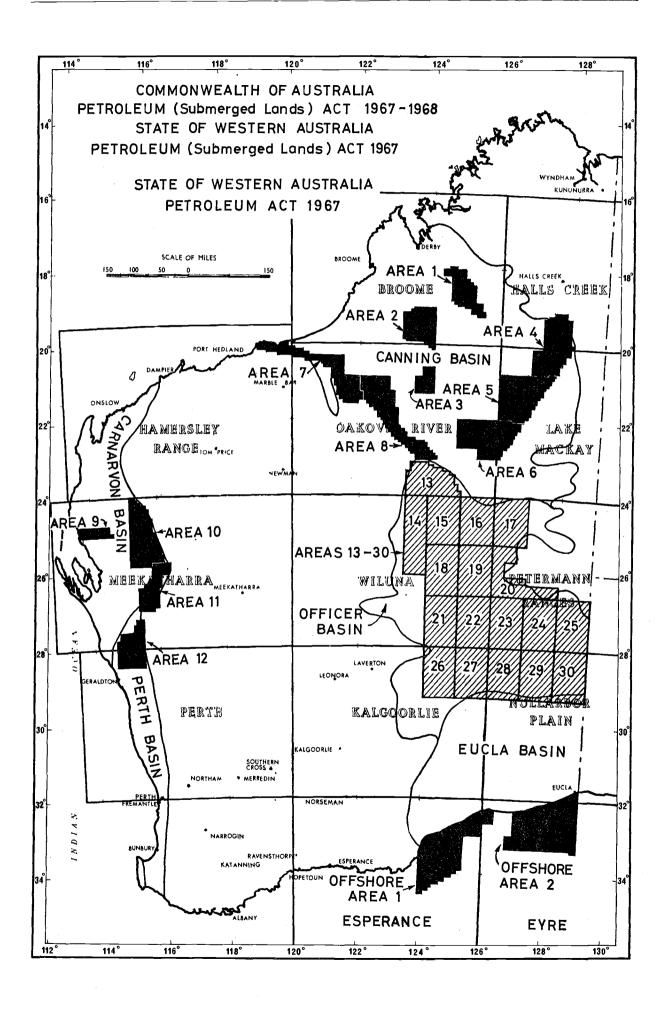
### Area 30

# OFFICER BASIN

Bounded by lines along meridians and parallels joining the following intersections of South Latitudes and East Longitudes in a clockwise direction.

Sou	ıth	Ea	East		
28°	00′	128°	00′		
28°	00′	129°	00'		
$29^{\circ}$	20′	129°	00'		
$29^{\circ}$	20'	128°	00'		
$28^{\circ}$	00′	128°	007		

Contains 192 blocks.



# MINING ACT, 1904.

(Regulation 180.)

Warden's Office, Perth, 20th August, 1970.

TAKE notice that it is the intention of the Warden of the Goldfield or Mineral Field mentioned hereunder, on the date mentioned, to issue out of the Warden's Court an order authorising the cancellation of registration of the undermentioned Mining Tenements in accordance with Regulation 180 of the Mining Act, 1904. An order may issue in the absence of the registered holder, but should he desire to object to such order he must, before the date mentioned, lodge at the Warden's Office an objection containing the grounds of such objection, and, on the date mentioned, the Warden will proceed to hear and determine the same, in accordance with the evidence then submitted.

> I. R. BERRY, Warden.

To be heard at the Warden's Court, Perth, on Wednesday, the 23rd day of September, 1970.

No.; Name of Registered Holder; Address; Reason for Cancellation.

### SOUTH WEST MINERAL FIELD.

### Mineral Claims.

- 111H-Moore Prospecting Pty. Ltd.; 1512 Albany Highway, Cannington; non-payment of
- 479H—Atkins, Alfred King; 41 Barrack Street, Perth; non-payment of rent.
- 537H-Collins, Alice Christinia; Marchagee; nonpayment of rent.
- 685H-Kargotich, Peter; Byford, W.A.; non-pay
  - ment of rent. Kargotich, Thomas; Byford, W.A.; nonpayment of rent.
  - Kargotich, John; Byford, W.A.; non-payment of rent.
  - Kargotich, Stephen; Byford, W.A.; nonpayment of rent.
- 735H—Makrides, James, 23 Leake Street, North Perth; non-payment of rent. 900H—Metallic Mineral Explorations Pty. Ltd.;
- Maddington Road, Orange Grove; nonpayment of rent.
- 906H-Wilson Gray & Co Pty. Limited; 215 Newcastle Street, Perth; non-payment of rent.
- 910H—Wilson Gray & Co. Pty. Limited; 215 New-castle Street, Perth; non-payment of
- 990H-Caporn, Clive Allen; Ormond Road, Mount Barker; non-payment of rent.
- 1022H—Metallic Mineral Explorations Pty. Ltd.; Maddington Road, Orange Grove; nonpayment of rent.
- 1029H—McAndrew, Robert Charles; Yelbeni; non-payment of rent.
  - McAndrew, Jean Evelyn; Yelbeni; nonpayment of rent.
  - McAndrew, Robert William; Yelbeni; nonpayment of rent.
- 1036H-Caporn, Clive Allen; Ormond Road, Mount Barker; non-payment of rent.
- 1040H—Messina, Salvatore; 263 Beaufort Street, Perth; non-payment of rent.
- 1050H—Hoogendyk, Willem; P.O. Box 46, Coorow;
  - non-payment of rent. Hoogendyk, Tryntje; P.O. Box 46, Coorow; non-payment of rent.
- 1086H—Griffiths, William Edward; 35 Mettam Street, Triggs; non-payment of rent. Fennell, Walter Frank; Coorow; non-

  - payment of rent.

    Bowden, Clarence John Trevorah; 241
    Holbeck Street, Doubleview; non-payment of rent.
  - Mervyn John; Golfview Road, Mount Yokine; non-payment of rent.

- 1087H—Griffiths, William Edward; 35 Mettam Street, Triggs; non-payment of rent. Fennell, Walter Frank; Coorow; non-pay
  - ment of rent.
  - Bowden, Clarence John Trevorah; 241 Holbeck Street, Doubleview; non-payment of rent.
  - Britten, Mervyn John; Golfview Road, Mount Yokine; non-payment of rent. Griffiths, William Edward; 35 Mettam
- 1088H—Griffiths, Street, Triggs; non-payment of rent. ennell, Walter Frank; Coorow; non-
  - Fennell, payment of rent.
  - Bowden, Clarence John Trevorah; 241 Holbeck Street, Doubleview; non-payment of rent.
  - Britten, Mervyn John; Golfview Road, Mount Yokine; non-payment of rent. Griffiths, William Edward; 35 Mettam
- 1089H—Griffiths, Street, Triggs; non-payment of rent. ennell, Walter Frank; Coorow; non-Fennell,
  - payment of rent. Bowden, Clarence John Trevorah; 241 Holbeck Street, Doubleview; non-pay-
- ment of rent.

  Britten, Mervyn John; Golfview Road,
  Mount Yokine; non-payment of rent.

  1091H—Griffiths, William Edward; 35 Mettam
  Street, Triggs; non-payment of rent.

  Fennell, Walter Frank; Coorow; non-payment of rent.
  - ment of rent.
    - Bowden, Clarence John Trevorah; 241 Holbeck Street, Doubleview; non-payment of rent.
- Britten, Mervyn John; Golfview Road,
  Mount Yokine; non-payment of rent.

  1092H—Griffiths, William Edward; 35 Mettam
  Street, Triggs; non-payment of rent.
  Fennell, Walter Frank; Coorow; non-payment of rent.

  - ment of rent.

    Bowden, Clarence John Trevorah; 241
    Holbeck Street, Doubleview; non-payment of rent.
  - Britten, Mervyn John; Golfview Road, Mount Yokine; non-payment of rent.
- 1093H-Multari, Nicodemo; Lot 3, White Street,
- Osborne Park; non-payment of rent.

  1098H—Griffiths, William Edward; 35 Mettam
  Street, Triggs; non-payment of rent.
  Fennell, Walter Frank; Coorow; non-payment of rent.
  Bowden, Clarence John Trevorah; 241
  Holbeck Street, Doubleview; non-payment of rent.

  - ment of rent.
  - Britten, Mervyn John; Golfview Road, Mount Yokine; non-payment of rent.
- 1099H—Griffiths, William Edward; 35 Mettam Street, Triggs; non-payment of rent. Fennell, Walter Frank; Coorow; non-payment of rent.

  - Bowden, Clarence John Trevorah; 241 Holbeck Street, Doubleview; non-payment of rent.
- Britten, Mervyn John; Golfview Road, Mount Yokine; non-payment of rent. 1184H—Panizza, Peter; 189 Oxford Street, Leeder-

- ville; non-payment of rent.

  1189H—Griffiths, William Edward; 35 Mettam Street, Triggs; non-payment of rent.

  Fennell, Walter Frank; Coorow; non-payment of rent.

  Bowden, Clarence John Trevorah; 241

  Holbeck Street, Doubleview; non-payment of rent. ment of rent.
- Britten, Mervyn John; Golfview Road,
  Mount Yokine; non-payment of rent.

  1231H—Constantine, Leff; 973 Albany Highway,
  East Vic. Park; non-payment of rent.
- 1241H—Bellombra, Michele; 190 Edward Street, Osborne Park; non-payment of rent.
- 1243H—Constantine, Leff; 973 Albany Highway, East Vic. Park; non-payment of rent.
- 1284H—Panizza, Pietro; Lot 2, Bullfinch Road, Spearwood; non-payment of rent.
- 1298H—Cable, Douglas Kimberley; c/o Cables Minerals Pty. Ltd., 67 Spencer Street, Jandakot; non-payment of rent.
- 1301H—Hawker Siddeley Building Supplies Pty. Limited; 306 Murray Street, Perth; non-payment of rent.

- 1322H-Lance, Thomas James; 16 Beach Road, Bunbury; non-payment of rent.
- 1331H—Strange, Cedric Tyrrell; Box 78 Bruce Rock; non-payment of rent.
- 1337H-Wolf, Keith; Bornholm; non-payment of
  - Wolfe, Roy Leslie; Bornholm, via Albany; non-payment of rent.
- 1342H-de Rusett, Brian Leslie; R.M.B. 347 Bridgetown; non-payment of rent.
- 1386H—Marks, Henry Oliver; 164 Kent Street, Rockingham; non-payment of rent.
- 1457H—MacKenzie, Robert; c/o Ralph J. Stod-dart & Co., Solicitors, W.A. Trustee Buildings, 135 St. George's Terrace, Buildings, 135 St. George's Perth; non-payment of rent.
- 1665H—Ford, Edwin; 106 West Coast Highway, Sorrento; non-payment of rent.
- 1720H—Dolling, Herbert Paul; R.M.B Kojonup; non-payment of rent. R.M.B. 580.

## MINING ACT, 1904. (Regulation 180.)

Warden's Office, Coolgardie, 12th August, 1970.

TAKE notice that it is the intention of the Warden of the Goldfield or Mineral Field mentioned here-under, on the date mentioned, to issue out of the Warden's Court an order authorising the can-cellation of registration of the undermentioned Mining Tenements in accordance with Regulation 180 of the Mining Act, 1904. An order may issue in the absence of the registered holder, but should he desire to object to such order he must, before the date mentioned, lodge at the Warden's Office an objection containing the grounds of such objection, and, on the date mentioned, the Warden will proceed to hear and determine the same, in accordance with the evidence then submitted.

J. B. ANTON, Warden.

To be heard at the Warden's Court, Coolgardie, on Wednesday, the 16th day of September, 1970.

No.; Name of Registered Holder; Address; Reason for Cancellation.

# COOLGARDIE GOLDFIELD.

Coolgardie District.

# Mineral Claims.

- 36—Horan, Terrence James, 131 Robert Street, Norseman, W.A.; non-payment of rent and No Miner's Right.
- 317-Noble, Raymond, 8 King Street, Boulder, W.A.; non-payment of rent and no Miner's Right.
- 318—Noble, Raymond, 8 King Street, Boulder, W.A.; non-payment of rent and no Miner's Right.
- 319—Noble, Raymond, 8 King Street, Boulder, W.A.; non-payment of rent, and no Miner's Right.
- 320-Noble, Raymond, 8 King Street, Boulder, W.A.; non-payment of rent, Miner's Right. and no
- 321—Noble, Raymond, 8 King Street, Boulder, W.A.; non-payment of rent, and no Miner's Right.
- 322—Noble, Raymond, 8 King Street, Boulder, W.A.; non-payment of rent, and no Miner's Right.
- 323—Noble, Raymond, 8 King Street, Boulder, W.A.; non-payment of rent, and no Miner's Right.
- 324—Noble, Raymond, 8 King Street, Boulder, W.A.; non-payment of rent, and no Miner's Right.
- 325—Noble, Raymond, 8 King Street, Boulder, W.A.; non-payment of rent, and no Miner's Right.
- 422-Norseman Gold Mines N.L., Box 57, P.O., Norseman, W.A.; non-payment of rent,

- 423—Norseman Gold Mines N.L., Box 57, P.O., Norseman, W.A.; non-payment of rent. 424—Norseman Gold Mines N.L., Box 57, P.O.,
- 424—Norseman Gold Mines N.L., Box 57, P.O.,
  Norseman, W.A.; non-payment of rent.
  425—Norseman Gold Mines N.L., Box 57, P.O.,
  Norseman, W.A.; non-payment of rent.
  426—Norseman Gold Mines N.L., Box 57, P.O.,
  Norseman, W.A.; non-payment of rent.
  427—Norseman Gold Mines N.L., Box 57, P.O.,
  Norseman, W.A.; non-payment of rent.
  428—Norseman Gold Mines N.L., Box 57, P.O.,
  Norseman, W.A.; non-payment of rent.
  429—Norseman Gold Mines N.L., Box 57, P.O.,
  Norseman, W.A.; non-payment of rent.
  430—Norseman Gold Mines N.L., Box 57, P.O.,
  Norseman, W.A.; non-payment of rent.
  431—Norseman Gold Mines N.L., Box 57, P.O.,
  Norseman, W.A.; non-payment of rent.

- Norseman, W.A.; non-payment of rent 438A—Norseman Gold Mines N.L., Box 57, P.O.,
- Norseman, W.A.; non-payment of rent.
  439—Norseman Gold Mines N.L., Box 57, P.O.,
  Norseman, W.A.; non-payment of rent.
  440—Norseman Gold Mines N.L., Box 57, P.O.
  Norseman, W.A.; non-payment of rent.

- Norseman, W.A.; non-payment of rent.
  441—Norseman Gold Mines N.L., Box 57, P.O.,
  Norseman, W.A.; non-payment of rent.
  442—Norseman Gold Mines N.L., Box 57, P.O.,
  Norseman, W.A.; non-payment of rent.
  443—Norseman Gold Mines N.L., Box 57, P.O.,
  Norseman, W.A.; non-payment of rent.

#### Mineral Claims.

- 444—Norseman Gold Mines N.L., Box 57, P.O. Norseman, W.A.; non-payment of rent. 445—Norseman Gold Mines N.L., Box 57, P.O.,
- A45—Norseman Gold Mines N.L., Box 57, P.O., Norseman, W.A.; non-payment of rent.
  A46—Norseman Gold Mines N.L., Box 57, P.O., Norseman, W.A.; non-payment of rent.
  A47—Norseman Gold Mines N.L., Box 57, P.O., Norseman, W.A.; non-payment of rent.
  A48—Norseman Gold Mines N.L., Box 57, P.O., Norseman, W.A.; non-payment of rent.

- Norseman, W.A.; non-payment of rent.
  453—Norseman Gold Mines N.L., Box 57, P.O.,
  Norseman, W.A.; non-payment of rent.
  454—Norseman Gold Mines N.L., Box 57, P.O.,
  Norseman, W.A.; non-payment of rent.
- 455-Norseman Gold Mines N.L., Box 57, P.O.,
- Norseman, W.A.; non-payment of rent.
- 456—Norseman Gold Mines N.L., Box 57, P.O., Norseman, W.A.; non-payment of rent. 491—Shepherdson, Cecil Bingham, 58 Campbell
- Street, Kalgoorlie, W.A.; non-payment of rent.
- 527—Noble; Raymond, 8 King Street, Boulder, W.A.; non-payment of rent and No Miner's Right.
- 528—Noble, Raymond, 8 King Street, Boulder, W.A.; non-payment of rent and No Miner's Right.
- 529—Noble, Raymond, 8 King Street, Boulder, W.A.; non-payment of rent and No Miner's Right.
- 530—Noble, Raymond, 8 King Street, Boulder, W.A.; non-payment of rent and No Miner's Right.
- 531—Noble, Raymond, 8 King Street, Boulder, W.A.; non-payment of rent and No Miner's Right.
- 532-Allen, Norman Jarvis, Widgiemooltha, W.A.; non-payment of rent and no Miner's Right.
- 549-Norseman Gold Mines N.L., Box 57, P.O., Norseman, W.A.; Non-payment of rent. 550—Norseman Gold Mines N.L., Box 57, P.O.,
- Norseman, W.A.; Non-payment of rent. 551—Norseman Gold Mines N.L., Box 57, P.O., Norseman, W.A.; Non-payment of rent.
- 552—Norseman Gold Mines N.L., Box 57, P.O., Norseman, W.A.; Non-payment of rent. 710-Norseman Gold Mines N.L., Box 57, P.O.,
- Norseman, W.A.; non-payment of rent.
- 722—Noble, Raymond, 8 King Street, Boulder, W.A.; non-payment of rent and No Miner's Right.
- 723—Noble, Raymond, 8 King Street, Boulder, W.A.; non-payment of rent and No Miner's Right.
- 724—Noble, Raymond, 8 King Street, Boulder, W.A.; non-payment of rent and No Miner's Right.

-Noble, Raymond, 8 King Street, Boulder, W.A.; non-payment of rent and No Miner's Right. 726-Noble, Raymond, 8 King Street, Boulder, W.A.; non-payment of rent and Miner's Right. 727—Noble, Raymond, 8 King Street, Boulder, W.A.; non-payment of rent and No Miner's Right. 781-Norseman Gold Mines N.L., Box 57, P.O., Norseman Gold Mines N.L., Box 57, P.O., Norseman, W.A.; non-payment of rent.
 Norseman Gold Mines N.L., Box 57, P.O., Norseman, W.A.; non-payment of rent.
 Acmex Holdings N.L., 275 George Street, Sydney, N.S.W.; non-payment of rent.
 Acmex Holdings N.L., 275 George Street, Acmex Holdings N.L., 275 George Street. Sydney, N.S.W.; non-payment of rent.

-Acmex Holdings N.L., 275 George Street, Sydney, N.S.W.; non-payment of rent.

-Acmex Holdings N.L., 276 George Street, Sydney, N.S.W.; non-payment of rent.

-Acmex Holdings N.L., 275 George Street, Sydney, N.S.W.; non-payment of rent.

-Acmex Holdings N.L., 275 George Street, Sydney, N.S.W.; non-payment of rent.

-Acmex Holdings N.L., 275 George Street, Sydney, N.S.W.; non-payment of rent.

-Acmex Holdings N.L., 275 George Street, Sydney, N.S.W.; non-payment of rent.

-Acmex Holdings N.L., 275 George Street. -Acmex Holdings N.L., 275 George Street, Sydney, N.S.W.; non-payment of rent. -Acmex Holdings N.L., 275 George Street, Sydney, N.S.W.; non-payment of rent.
-Acmex Holdings N.L., 275 George Street, Sydney, N.S.W.; non-payment of rent. 1295 Sydney, N.S.W.; non-payment of rent.

-Acmex Holdings N.L., 275 George Street,
Sydney, N.S.W.; non-payment of rent.

-Acmex Holdings N.L., 275 George Street,
Sydney, N.S.W.; non-payment of rent.

-Acmex Holdings N.L., 275 George Street, 1298 Sydney, N.S.W.; non-payment of rent.

-Acmex Holdings N.L., 275 George Street,
Sydney, N.S.W.; non-payment of rent.

-Acmex Holdings N.L., 275 George Street, Sydney, N.S.W.; non-payment of rent. -Acmex Holdings N.L., 275 George Street, Sydney, N.S.W.; non-payment of rent. -Acmex Holdings N.L., 275 George Street, Sydney, N.S.W.; non-payment of rent. -Acmex Holdings N.L., 275 George Street, Sydney, N.S.W.; non-payment of rent. -Acmex Holdings Sydney, N.S.W.; -Acmex Holdings N.L., 275 George Street, non-payment of rent. N.L., 275 George Street, Sydney, N.S.W.; non-payment of rent. Acmex Holdings N.L., 275 George Street, Sydney, N.S.W.; non-payment of rent.

-Acmex Holdings N.L., 275 George Street,
Sydney, N.S.W.; non-payment of rent.

-Acmex Holdings N.L., 275 George Street,
Sydney, N.S.W.; non-payment of rent.

-Acmex Holdings N.L., 275 George Street,
Sydney, N.S.W.; non-payment of rent. 1399 Sydney, N.S.W.; non-payment of rent. -Acmex Holdings N.L., 275 George Street, Sydney, N.S.W.; non-payment of rent. -Acmex Holdings N.L., 275 George Street, Sydney, N.S.W.; non-payment of rent. -Acmex Holdings N.L., 275 George Street, Sydney, N.S.W.; non-payment of rent. -Acmex Holdings N.L., 275 George Street, Sydney, N.S.W.; non-payment of rent. -Acmex Holdings N.L., 275 George Street, Sydney, N.S.W.; non-payment of rent. -Acmex Holdings N.L., 275 George Street, Sydney, N.S.W.; non-payment of rent. —Acmex Holdings Sydney, N.S.W.; —Acmex Holdings N.L., 275 George Street, non-payment of rent. N.L., 275 George Street, Sydney, N.S.W.; non-payment of rent. -Acmex Holdings N.L., 275 George Street, Sydney, N.S.W.; non-payment of rent. -Acmex Holdings N.L., 275 George Street, Sydney, N.S.W.; non-payment of rent. Acmex Holdings N.L., 275 George Street, Sydney, N.S.W.; non-payment of rent. Sydney, N.S.W.; non-payment of rent.

-Acmex Holdings N.L., 275 George Street,
Sydney, N.S.W.; non-payment of rent.

-Acmex Holdings N.L., 275 George Street,
Sydney, N.S.W.; non-payment of rent.

-Acmex Holdings N.L., 275 George Street,
Sydney, N.S.W.; non-payment of rent.

-Acmex Holdings N.L., 275 George Street, Sydney, N.S.W.; non-payment of rent. Acmex Holdings N.L., 275 George Street, Sydney, N.S.W.; non-payment of rent. Acmex Holdings N.L., 275 George Street, Sydney, N.S.W.; non-payment of rent. cmex Holdings N.L., 275 George Street, Sydney, N.S.W.; non-payment of rent. -Acmex Holdings N.L., 275 George Street, Sydney, N.S.W.; non-payment of rent. -Acmex Holdings N.L., 275 George Street, 1437-Sydney, N.S.W.; non-payment of rent. Acmex Holdings N.L., 275 George Street,
 Sydney, N.S.W.; non-payment of rent.
 Acmex Holdings N.L., 275 George Street, Sydney, N.S.W.; non-payment of rent. Acmex Holdings N.L., 275 George Street, Sydney, N.S.W.; non-payment of rent.

1442—Acmex Holdings N.L., 275 George Street,
Sydney, N.S.W.; non-payment of rent. -Acmex Holdings N.L., 275 George Street, Sydney, N.S.W.; non-payment of rent. -Kars, John, Box 4246, G.P.O. Sydney, N.S.W.; 1443non-payment of rent and no Miner's Right. 1453—Kars, John, Box 4246, G.P.O. Sydney, N.S.W.; non-payment of rent and no Miner's Right. 1454—Kars, John, Box 4246, G.P.O. Sydney, N.S.W.; non-payment of rent and no Miner's Right. -Kars, John, Box 4246, G.P.O. Sydney, N.S.W.; 1455non-payment of rent and no Miner's Right. 1467--Acmex Holdings N.L., 275 George Street, Sydney, N.S.W.; non-payment of rent.

-Acmex Holdings N.L., 275 George Street,
Sydney, N.S.W.; non-payment of rent.

-Acmex Holdings N.L., 275 George Street, Acmex Holdings N.L., 275 George Street, Sydney, N.S.W.; non-payment of rent.
Acmex Holdings N.L., 275 George Street, Sydney, N.S.W.; non-payment of rent.
Acmex Holdings N.L., 275 George Street, Sydney, N.S.W.; non-payment of rent.
Acmex Holdings N.L., 275 George Street, Sydney, N.S.W.; non-payment of rent.
Acmex Holdings N.L., 275 George Street, Sydney, N.S.W.; non-payment of rent.
Acmex Holdings N.L., 275 George Street, Sydney, N.S.W.; non-payment of rent.
Norseman Gold Mines N.L., Box 57, P.O., Norseman, W.A.; non-payment of rent. 1471-Norseman, W.A.; non-payment of rent. 1519—Norseman Gold Mines N.L., Box 57, P.O., Norseman, W.A.; non-payment of rent.

Norseman Gold Mines N.L., Box 57, P.O.,
Norseman, W.A.; non-payment of rent. 1520-1521—Norseman Gold Mines N.L., Box 57, P.O., Norseman, W.A.; non-payment of rent. Norseman Gold Mines N.L., Box 57, P.O., 1522 Norseman, W.A.; non-payment of rent.
-Norseman Gold Mines N.L., Box 57, P.O.,
Norseman, W.A.; non-payment of rent.
-Norseman Gold Mines N.L., Box 57, P.O., Norseman, W.A.; non-payment of rent. Norseman Gold Mines N.L., Box 57, P.O., Norseman, W.A.; non-payment of rent.
-Williams, Peter John, 1 Hawkestone Street,
Cottesloe, W.A.; non-payment of rent.
-Williams, Peter John, 1 Hawkestone Street,
Cottesloe, W.A.; non-payment of rent. 1683-1684--McMahon, Norman Geoffery, 1 Clay Street, South Perth, W.A.; non-payment of rent. 1961—McMahon, Norman Geoffery, 1 Clay Street, South Perth, W.A.; non-payment of rent. -McMahon, Norman Geoffery, 1 Clay Street, South Perth, W.A.; non-payment of rent. 1963-McMahon, Norman Geoffery, 1 Clay Street, South Perth, W.A.; non-payment of rent. 1964-McMahon, Norman Geoffery, 1 Clay Street, South Perth, W.A.; non-payment of rent. 1965-McMahon, Norman Geoffery, 1 Clay Street. South Perth, W.A.; non-payment of rent. 1966-McMahon, Norman Geoffery, 1 Clay Street, South Perth, W.A.; non-payment of rent. 1967-McMahon, Norman Geoffery, 1 Clay Street, South Perth, W.A.; non-payment of rent. 1968-McMahon, Norman Geoffery, 1 Clay Street, South Perth, W.A.; non-payment of rent. 1969-McMahon, Norman Geoffery, 1 Clay Street, South Perth, W.A.; non-payment of rent.

- 1970-McMahon, Norman Geoffery, 1 Clay Street. South Perth. W.A.: non-payment of rent.
- 1971-McMahon, Norman Geoffery, 1 Clay Street, South Perth, W.A.; non-payment of rent.
- 1972-McMahon, Norman Geoffery, 1 Clay Street. South Perth, W.A.; non-payment of rent.
- 1977-Stubbs, Arthur Fripp, 32 Bateman Road, Mt. Pleasant, W.A.; non-payment of rent.
- 1978—Stubbs, Arthur Fripp, 32 Bateman Road, Mt. Pleasant, W.A.; non-payment of rent.
- 1979-Stubbs, Arthur Fripp, 32 Bateman Road, Mt. Pleasant, W.A.; non-payment of rent.
- 1980—Stubbs, Arthur Fripp, 32 Bateman Road, Mt. Pleasant, W.A.; non-payment of rent.
- 1981—Stubbs, Arthur Fripp, 32 Bateman Road, Mt. Pleasant, W.A.; non-payment of rent.
- 1982—Stubbs, Arthur Fripp, 32 Bateman Road, Mt. Pleasant, W.A.; non-payment of rent.
- 1983—Stubbs, Arthur Fripp, 32 Bateman Road, Mt. Pleasant. W.A.; non-payment of rent.

# Machinery Area.

106—Paris Gold Mines Pty. Ltd., Receiver and Managers Appointed, Pastoral House, 156 St. George's Terrace, Perth, W.A.; nonpayment of rent and no Miner's Right.

### Residence Areas.

- 522-Turle, Christopher James (Deceased), c/o Public Trustee; non-payment of rent and no Miner's Right.
- 523—Griffiths, William Stanley (Deceased), c/o Public Trustee; non-payment of rent and no Miner's Right.

#### Water Rights.

- 579—Paris Gold Mines Pty. Ltd., Receiver and Managers appointed, Pastoral House, 156 St. George's Terrace, Perth, W.A.; non-payment of rent and No Miner's Right.
- 580—Paris Gold Mines Pty. Ltd., Receiver and Managers appointed; non-payment of rent and No Miner's Right.
- 582—Paris Gold Mines Pty Ltd., Receiver and Managers appointed; non-payment of rent and No Miner's Right.

# Garden Areas.

- urle, Christopher James (Decd.) c/o Spargoville and c/o Public Trustee; non-payment of rent and No Miner's Right. 93—Turle,
- 96-Urlich Milinko, Higginsville; non-payment of rent.

### Kununalling District.

# Mineral Claims.

- 443S—Clements, Kenneth, 3 Tanala Road, City Beach, W.A.; non-payment of rent.
- Clements, Kenneth, 3 Tanala Road, City Beach, W.A.; non-payment of rent.
- -Clements, Kenneth, 3 Tanala Road, Beach, W.A.; non-payment of rent.
- 446S—Clements, Kenneth, 3 Tanala Road, Beach, W.A.; non-payment of rent.
- 4478—Clements, Kenneth, 3 Tanala Road, City Beach, W.A.; non-payment of rent. 4488—Clements, Kenneth, 3 Tanala Road, City Beach, W.A.; non-payment of rent.

# Water Right.

- 65S—Crawford, Mary Ann, Carbine Station, via Coolgardie; non-payment of rent. No Miner's Right.
- 3S-Turich Matthew, 213 Hay Street, Kalgoorlie, W.A.; non-payment of rent and No Miner's Right.
  - Erceg, Dragutin, 330 Egan Street, Kalgoorlie, W.A.; non-payment of rent and No Miner's Right.
  - Kennedy, Francis John, 156 Hare Street, Kalgoorlie, W.A.; non-payment of rent and no Miner's Right.

### COMPANIES ACT, 1961-1970. (Section 254 (2).)

Notice of Resolution.

D. Manson (Eng.) Co. Pty. Ltd.

NOTICE is hereby given that at an Extraordinary General Meeting of members of D. Manson (Eng.) Co. Pty. Ltd. held on the 2nd September, 1970, and confirmed at a Meeting of Creditors held on the 2nd September, 1970, the following Special Resolution was passed:-

That the company be wound up voluntarily. Dated at Perth this 4th day of September, 1970.

R. M. EVANS Joint Liquidator.

(Melsom, Wilson & Partners, 8 Esplanade, Perth 6000.)

### COMPANIES ACT 1961-1970.

(Section 254 (2).)

Belmont Hotel Pty. Ltd. Notice of Resolution.

AT an extraordinary General Meeting of the Shareholders of Belmont Hotel Pty Ltd., duly convened and held at the registered office at 98 Mounts Bay Road, Perth, at 9.15 a.m. Tuesday, the 8th September, 1970, the special resolution set out below was

- That the Company be wound up voluntarily and that Kenneth William Mann be ap-pointed Liquidator without fee for the purpose of such winding up.
- That the Liquidator be and is hereby authorised to divide all or such part of the assets of the Company as he shall think fit amongst contributories of the Company in specie or kind.

Dated this 8th day of September, 1970.

GEOFFREY COHEN, Chairman of Directors.

# COMPANIES ACT, 1961. Perth Carpets Pty. Ltd.

NOTICE is hereby given in pursuance of Section 254 (2)B of the Companies Act 1961 that an Extra-ordinary General Meeting of members of Perth Carpets Pty. Ltd., held at 112 Little Malop Street, Geelong on the 18th day of August, 1970, the following Special Resolution was passed:—

That the Company be voluntarily wound up.

R. J. BURT.

Secretary.

# COMPANIES ACT, 1961-1970.

(Section 280 (1).)

Notice of Passing of Resolution for Voluntary Winding-up.

### Golowin Bros. Pty. Ltd.

NOTICE is hereby given that a Meeting of the Members of Golowin Bros. Pty. Ltd. duly convened and held at the offices of R. W. Brown & Co. (Chartered Accountants) 104 St. George's Terrace, Perth on the first day of September, 1970, and of the Creditors of that Company held on the second day of September, 1970, the following Percelution was duly passed viz: Resolution was duly passed, viz:-

That the Company be wound up voluntarily and that Ronald Wyndham Brown, Chartered Accountant, be appointed Liquidator.

Dated at Perth this 7th day of September, 1970.

R. W. BROWN,

Liquidator.

# COMPANIES ACT 1961-1970.

Notice of Winding-up Order.

In the Matter of Darkan Trading Co. Pty. Ltd. NOTICE is hereby given that on the 31st day of August, 1970, an Order of the Supreme Court of Western Australia for the winding-up of Darkan Trading Co. Pty. Ltd., was made and that the

Liquidator appointed by the Court is Edward Lionel Wilson, of 6 Waratah Avenue, Dalkeith, Chartered

JAHN & CEARNS

of 4th Floor Cecil Build-ing, Sherwood Court, Solicitors for the Petitioner.

### TRUSTEES ACT, 1962.

Notice to Creditors and Claimants.

CREDITORS and other persons having claims to which section 63 of the Trustees Act relates in respect of the estate of the undermentioned deceased person are required by the personal representative of the estate concerned to send particulars of their claims to him by the date indicated hereunder after which date such personal representative may convey or distribute the assets having regard only to the claims of which he then has

Wallace, Guy Terence, late of "Langton", Lot 17, Walker Street, Mundaring, Medical Practitioner, who died on the 29th day of April, 1970.

(Particulars to Corser & Corser, 7 Howard Street, Perth by 6th October, 1970.)

#### TRUSTEES ACT, 1962.

Notice to Creditors and Claimants.

THE WEST AUSTRALIAN TRUSTEE EXECUTOR AND AGENCY COMPANY LIMITED, of 135 St. George's Terrace, Perth requires creditors and other persons having claims (to which section 63 of the Trustees Act 1962 relates) in respect of the estates of the undermentioned deceased persons, to send particulars of their claims to it by 11th October, 1970, after which date the Company may convey or distribute the assets, having regard only to the claims of which it then has notice.

Cooper, Francis Bradshaw, late of 2 Coode Street, Mount Lawley retired draftsman (Civil Servant), died 12/7/70.

Flint, Marian Mable (in the Will Mabel Marion Flint, sometimes known as Mabel Marian Flint), of 31 Rathay Street, Victoria Park, widow, died 14/6/70.

Halden, Henry James, formerly of Forrest House, Perth, late of 2 Jayes Road, Boyup Brook, retired poultry farmer, died 14/5/70.

Morgan, Frank Brearly, late of 9 Battle Street, Mosman Park, retired sheet metal worker, died 12/4/70.

O'Brien, Alvy, late of 198 Carr Street, Leeder-

ville, Widow, died 8/7/70.

Summers, Frank, late of 6 Daniel Street, Attadale, retired storekeeper agent and farmer, died 19/9/69.

Thomas, Florence Myrtle, late of 46 Rosebery Street, Bayswater, divorcee, died 15/6/70.

Witte, Ian Leslie, late of 70 Preston Street, Como, wool technician, died 31/3/70.

Dated at Perth this 10th day of September 1970.

C. E. PLINT, Manager.

### TRUSTEES ACT, 1962.

Notice to Creditors and Claimants.

CREDITORS and other persons having claims (to which Section 63 of the Trustees Act relates) in respect of the estates of the undermentioned deceased persons are required to send particulars of their claims to me on or before the respective dates shown hereunder after which dates I may convey or distribute the assets, having regard only to the claims of which I then have notice.

Dated this 11th day of September, 1970.

A. E. MARSHALL, Public Trustee, 547 Hay Street, Perth. Name; Address and Occupation; Date of Death; Last Date for Claims.

Anderson, Charles Small; Flat 138, Rowethorpe, Bentley, retired Commonwealth Civil Servant; 22/8/70; 26/10/70. Anderson, Jessie Gibson; 2 Blair Athol Street, East

Victoria Park, married woman;

Archdall, Cecil Mervyn; 3 Rich Road, Gooseberry Hill, retired Civil Servant; 28/7/70; 26/10/70. Atkins, James Ernest; 239 St. Brigids Terrace, Doubleview, retired P.M.G. linesman; 2/8/70;

26/10/70.

Bellenzier, Emilio; 168 Charles Street, Perth, formerly carpenter, at date of death retired; 10/6/70; 26/10/70.

10/6/70; 26/10/70.

Black, Violet Eustace Wilson; Kelvin Road, Maddington, married woman; 14/8/70; 26/10/70.

Calneggia, Albert Domonic; formerly of 33 North Terrace, Boulder, late of Kalgoorlie Regional Hospital, miner; 16/8/70; 19/10/70.

Cluss, Arthur Max Richard; 24 Enfield Street, Victoria Bonk, retired metal spinner; 11/5/70.

Victoria Park, retired metal spinner; 11/5/70; 26/10/70.

Fantasia, Adelina; Tate Street, South Perth, widow; 14/4/70; 26/10/70.
Gaffy, William James; 51 Modillion Avenue,

Riverton, retired State Public Servant; 18/8/70; 26/10/70.

Graham, Julia; 12 Powell Street, Boulder, widow; 15/2/70; 12/10/70.

Guy, Phillip Richard Chergwin; Perseverance

Lease, Fimiston (near Kalgoorlie), storekeeper; 26/4/70; 19/10/70.

Jennings, Michael John; no fixed address, labourer; 1/2/70; 12/10/70.

Johnson, Allen Albert Frederick; 18a Tamar Street, Palmyra, retired wool hand; 1/8/70; 26/10/70.

Johnston, Joseph; 21 Alday Street, Victoria Park,

Johnston, Joseph; 21 Alday Street, Victoria Park, formerly building contractor, at date of death, retired; 23/7/70; 26/10/70.
Longson, Ernest; 184 Epsom Avenue, Belmont, retired Commonwealth Public Servant; 10/8/70; 26/10/70.
Maxwell, Catherine; formerly of Victoria Park Home, Kalgoorlie, late of Little Sisters of the Poor, Kalgoorlie, widow; 8/7/70; 19/10/70.
Maynard, Francis Joseph; 82 Forrest Road, Armadale, leading hand fitter; 12/8/69; 26/10/70.
McKay, Thomas James; Butcher Street, Mundijong, retired Road Board employee; 16/7/70;

retired Road Board employee; 16/7/70; 19/10/70.
Mell, Alfred John; late of 74 The Strand, Bedford

Park, retired nurseryman; 20/8/70; 26/10/70.

Moore, Henry Thomas; 18 Elizabeth Street, Maylands, retired carpenter; 18/7/70; 26/10/70.

Pollard, Joseph Edmund; Sister McKeown Home,
Angrove Road, Albany, retired farmer; Angrove Road, Albany, retired farmer; 12/7/70; 19/10/70.
Royle, Gordon; 7 Melville Parade, South Perth,

Royle, Gordon; 7 Melville Parade, South Perth, retired architect; 26/8/70; 26/10/70.
Sandells, Laurence Maxwell; 43 Nelson Street, Albany, clerk; 30/3/70; 19/10/70.
Sexton, Mabel Alice; 13 Holder Street, Saint James, widow; 12/7/70; 19/10/70.
Veall, Frederick; Ocean Beach Road, Denmark, retired building contractor; 29/6/69; 19/10/70.

# PUBLIC TRUSTEE ACT, 1941-1964.

NOTICE is hereby given that pursuant to section 14 of the Public Trustee Act, 1941-1964, the Public Trustee has elected to administer the estates of the undermentioned deceased persons.

Dated at Perth the 7th day of September, 1970.

A. E. MARSHALL, Public Trustee 547 Hay Street, Perth.

Name of Deceased; Occupation; Address; Date of Death; Date Election filed.

Byrne, Sydney Silvester; stockman; Perth; 7/7/70; 26/8/70.

26/8/70.

Barton, George Percy; retired railway employee;
Nedlands; 21/10/68; 26/8/70.

Covi, Gilbert; labourer; Fremantle; 11/5/70;
26/8/70.

Collis, William; war pensioner; Perth; 28/6/70;
26/8/70.

Grace, Kathleen Barbara; widow; Mount Lawley; 18/2/70; 26/8/70.

#### TRAFFIC ACT, 1919-1969

Police Department. Perth, 7th September, 1970.

File T.O. 65/2066.

His Excellency the Governor in Executive Council acting pursuant to the powers conferred by the Traffic Act, 1919-1969, has been pleased to make the regulations set out in the schedule hereunder.

> R. T. NAPIER, Commissioner of Police.

#### Schedule.

#### Regulations.

Principal

Principal regulations.

1. In these regulations the Road Traffic Code, 1965, published in the Government Gazette on the 30th December, 1965, and amended from time to time thereafter by notices so published is referred to as the principal regulations.

Reg. 1611A added.

2. Part XVI of the principal regulations is amended by adding after regulation 1611, the following regulation—

Public meetings not to be held on roads with-out local authority's permission, etc.

1611A. (1) No person shall hold or address any public meeting upon any road, or address any public meeting assembled on any road, from any public or private place adjacent thereto, unless he has first obtained the written permission in that behalf of the Commissioner of Police in regard to the metropolitan area, or the town clerk or secretary of a Local Authority for any other district, and except on the date, and at the time and place specified in such written permission:

Provided that any refusal to grant such permission may be appealed against to the Minister whose decision shall be final.

- (2) A person desirous of holding or addressing any public meeting upon any road shall, at least three days before the date upon which he desires to hold or address such meeting, apply to the proper authority specified in subregulation (1) of this regulation for permission to hold the same.
- (3) Any person purporting to hold or address such a meeting pursuant to written permission granted under this regulation shall, upon demand, produce the same to any member of the Police Force or officer of the Local Authority which granted the permission.
- (4) No person shall, by speaking, shouting, singing, playing upon, or sounding any musical or noisy instrument, or doing anything whatsoever, attract together a number of persons in any road, or public place to the inconvenience, annoyance or obstruction of the public.

# LOCAL GOVERNMENT ACT 1960-1970.

The Municipality of the City of Fremantle.

By-laws Relating to Amendment of By-law No. 213 and By-law No. 214 published in the Government Gazette, 20th July, 1955 and 2nd September, 1959, Relating to Building Lines.

L.G. 58/66.

IN pursuance of the powers conferred upon it by the abovementioned Act and of all powers enabling it, the Council of the abovementioned Municipality hereby records having resolved on the 19th day of January, 1970 to make and submit for confirmation by the Governor the following by-laws:-

- That By-law of the City of Fremantle No. 213 published in the Government Gazette dated the 20th day of July, 1955 and the 2nd day of September, 1959 be amended as follows:-
  - (i) The Plan referred to in the body of the by-law be amended by deleting all reference to a new building line in:-
    - (a) High Street on both sides west of Henry Street so that there shall not be a new building line in High Street on both sides west of Henry Street.
    - (b) Mouatt Street so that there shall not be a new building line in Mouatt Street.
    - (c) Pakenham Street so that there shall not be a new building line in Pakenham Street.

- (d) Collie Street so that there shall not be a new building line in Collie Street.
- (e) Leake Street so that there shall not be a new building line in Leake Street.
- (f) Nairn Street so that there shall not be a new building line in Nairn Street.
- (g) Bannister Street with the exception of the truncated section of Fremantle Town Lot 433 as shown on Plan T.P. 617.
- (ii) That the second schedule of the said By-law No. 213 be amended by deleting reference to corners 83, 84, 89 to 98 inclusive, 101 to 121 inclusive and the corresponding reference to the links truncation in each case.
- (iii) The second schedule of the said By-law No. 214 as published in the Government Gazette of the 2nd day of September, 1959 be amended by deleting reference to corner 139 and 142 and the corresponding reference to the links truncation in each case.

Passed by the City of Fremantle this 19th day of January, 1970.

The Common Seal of the City of Fremantle was hereto affixed this 22nd day of April, 1970, pursuant to a Resolution passed the 19th day of January, 1970 in the presence of:—

W. FRED. SAMSON, Mayor.

S. W. PARKS,


Town Clerk.

Recommended-

L. A. LOGAN, Minister for Local Government.

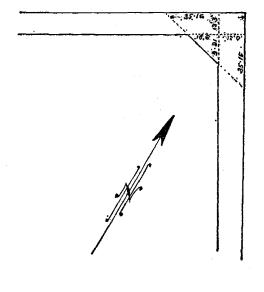
Approved by His Excellency the Governor in Executive Council this 26th day of August, 1970.

W. S. LONNIE, Clerk of the Council.



BANNISTER

ST



**ARKET** 

The Municipality of the City of Fremantle.

By-laws Relating to Amendment of By-law No. 213 published in the Government Gazette, 20th July, 1955, Relating to Building Lines. L.G. 58/66.

IN pursuance of the powers conferred upon it by the abovementioned Act and of all other powers enabling it, the Council of the abovementioned Municipality hereby records having resolved on the 16th day of February, 1970 to make and submit for confirmation by the Governor, the following by-laws:—

- 1. That By-law of the City of Fremantle No. 213 published in Government Gazette dated the 20th day of July, 1955 be amended as follows:—
  - (i) The Plan referred to in the body of the By-law be amended by deleting all reference to a new building line in:—
    - (a) Market Street on the east side between South Terrace and Collie Street so that there shall not be a new building line in Market Street on the east side between South Terrace and Collie Street.
    - (b) Market Street on the west side between Bannister and Collie Streets with the exception of the truncated section of Fremantle Town Lot 433 and shown on Plan T.P. 617 so that there shall not be a new building line in Market Street on the west side between Bannister and Collie Streets with the exception of the truncated section of Fremantle Town Lot 433 as shown on Plan T.P. 617.

Passed by the City of Fremantle this 16th day of February, 1970.

The Common Seal of the City of Fremantle was hereto affixed this 22nd day of April, 1970, pursuant to a Resolution passed the 16th day of February, 1970 in the presence of—

W. FRED. SAMSON, Mayor. S. W. PARKS,

S.

Town Clerk.


Recommended

[L.S.]

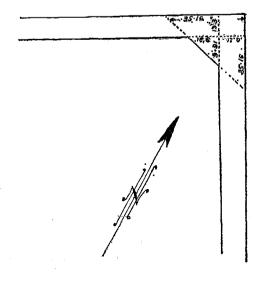
L. A. LOGAN, Minister for Local Government.

Approved by His Excellency the Governor in Executive Council this 26th day of August, 1970.

W. S. LONNIE, Clerk of the Council.



BANNISTER ST



MARKET ST

The Municipality of the Shire of Perth.

By-laws Relating to Zoning.

L.G. 34/70.

IN pursuance of the powers conferred upon it by the abovementioned Act and of all other powers enabling it the Council of the abovementioned Municipality hereby records having resolved on the 20th day of January, 1970 to make and submit for confirmation by the Governor the following by-laws:—

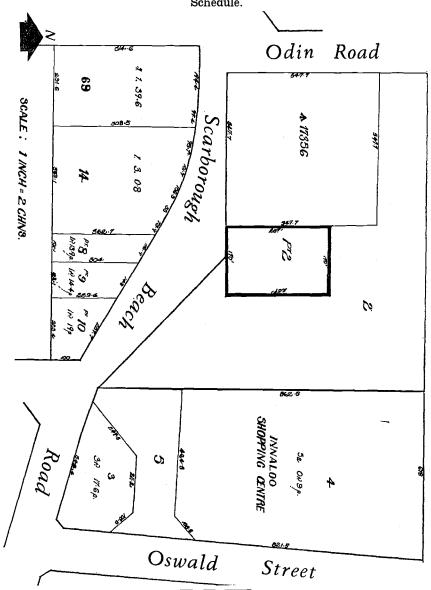
The by-laws of the Shire of Perth published in the Government Gazette of the 29th June, 1960 are hereby amended in the following manner:—

Section 11 of the Fifth Schedule is altered by the addition at the end

thereof of the following: Osborne: Scarboro

Scarborough Beach Road: Portion of Perthshire Location At and being that part of Lot 2 on Plan 925 as is shown on the plan in the schedule hereto: Drive-in Restaurant.

Schedule.



Dated the 20th day of January, 1970. The Common Seal of the Shire of Perth was hereunto affixed by authority of a resolu-tion of the Council in the presence of—

[L.S.]

M. STARKE,

President.

LLOYD P. KNUCKEY,

Shire Clerk.

Recommended-

L. A. LOGAN, Minister for Local Government.

Approved by His Excellency the Governor in Executive Council the 26th day of August, 1970.

W. S. LONNIE, Clerk of the Council.

Town of Bunbury.

Amendment of Draft Model By-laws Relating to Standing Orders.

L. G. 125/60

IN pursuance of the powers conferred on it by the abovementioned Act, the Council of the Municipality of the Town of Bunbury hereby records having resolved on the 8th day of June, 1970 to amend the draft Model By-Laws relating to Standing Orders, the adoption of which was advertised in the Government Gazette of 30th October, 1963 and amended in the Government Gazettes of 8th July, 1964 and 13th July, 1966 in the manner as set out hereunder:—

Clause 88 (1) delete "and Traffic" after the word Finance.

Clause 89 (1):

Delete "and Traffic" after the word "finance" in subparagraph (a). Delete subsection (vi) of subparagraph (a).

Additions:

Clause 88 (1)—Add to subparagraph (b) after Works "and Traffic".

Clause 89 (1)—Add to subparagraph (b) after Works "and Traffic" and new subsection vii "Administration of the Traffic Act and Regulations and By-Laws".

Dated this 27th day of July, 1970.

The Common Seal of the Town of Bunbury was hereunto affixed in the presence of—

[L.S.]

E. C. MANEA.

Mayor.

W. J. CARMODY,

Town Clerk.

Recommended-

L. A. LOGAN, Minister for Local Government.

Approved by His Excellency the Governor in Executive Council this 26th day of August, 1970.

W. S. LONNIE, Clerk of the Council.

### LOCAL GOVERNMENT ACT, 1960-1970.

The Municipality of the Shire of Kwinana.

By-law Amending By-laws—Use of Land.

L.G. 590/67B.

IN pursuance of the powers conferred upon it by the abovementioned Act and by all other powers enabling it, the Council of the abovementioned Municipality hereby records having resolved on the 27th day of May, 1970, to amend the By-laws of the Municipality of Kwinana passed at an Ordinary Meeting of the Council on the 29th day of December, 1955, and published in the Government Gazette on the 3rd February, 1956, with subsequent amendments, in the following manner:—

Tenth Schedule—Kwinana New Town Zone Uses.

- (b) For Duplex Houses or Flats—to be deleted therefrom—Lot C684.
- (1) For Public Purposes—to be added thereto—Lot C684.

The Common Seal of the Shire of Kwinana was affixed hereto in the presence of—

[L.S]

F. G. J. BAKER,

President.

F. W. MORGAN,

Shire Clerk.

Recommended—

L. A. LOGAN, Minister for Local Government.

Approved by His Excellency the Governor in Executive Council this 26th day of August, 1970.

W. S. LONNIE, Clerk of the Council.

The Municipality of the Shire of Mundaring.

By-laws Relating to the Control of Reserve No. 23165—Lake Leschenaultia, Chidlow.

L. G. 183/70.

IN pursuance of the powers conferred upon it by the abovementioned Act and of all other powers enabling it, the Council of the abovementioned Municipality, hereby records having resolved on the Nineteenth day of February 1970, to make and submit for confirmation by His Excellency, the Governor, the following By-laws.

By-laws for the control of Reserve No. 23165 published in the Government Gazette on the 29th February, 1952 are hereby repealed.

- 1. In these By-laws, unless the contrary intention appears, the following words shall have the meanings assigned to them hereunder:—
  - "Council" means the Mundaring Shire Council.
  - "Reserve" shall mean and include the area designated Swan Location 5287, set apart as Reserve No. 23165 and popularly known as Lake Leschenaultia Reserve, and shall include also the waters of the Lake, lying within the boundaries of Swan Location 5287.
  - "Buildings" means and includes any building, erection, stall, jetty, fence, barrier, hoarding, pavilion, dressingroom, or other construction, and includes tent or caravan.
  - "Person" means any person or body corporate, or group of persons.
  - "Clerk" means the Shire Clerk of the Mundaring Shire Council.
  - "Inspector" shall mean and include the Traffic Inspector and the Inspector appointed by the said Council to assist the Council in obtaining due observance of these By-laws.
  - "Omnibus" means any vehicle used as a passenger vehicle, but the expression does not include a motor car or motor wagon carrying less than ten passengers.
  - "Vehicle" shall have the same meaning as in the Traffic Act, 1919-69.
- 2. No person shall within the Reserve, wilfully obstruct, disturb, interrupt or annoy any other person in the proper use thereof or wilfully obstruct in the execution of his duty, or insult or neglect to obey the lawful directions of, the Inspector or any caretaker, ranger or other servant of the Council.
- 3. No person shall damage or interfere with any tree, shrub, fence, post, building, seat, watertank, waterpipe, hose or fitting, treeguard, electrical fitting, earth or other property within the Reserve.
- 4. No person shall climb or be upon any tree, shrub, treeguard, wall or fence, or upon the roof of any building within the Reserve.
- 5. No person shall light any fire within the Reserve, except at a fireplace built of brick, stone or fireproof material, as provided by the Council.
- 6. No person shall post, stick, stamp, stencil, paint or otherwise affix any piacard, poster, handbill, notice, advertisement or any document whatever upon any tree, board, post, fence, gate, building, road, path or any place whatever on the Reserve.
- 7. No person shall use a microphone, loud-speaker, megaphone or other means of sound magnification for the purpose of advertising, nor shall he use such instrument or instruments for any other purpose so as to cause annoyance to other persons using the Reserve.
- 8. No person shall organise or participate in a political meeting or political rally in the Reserve.
- 9. No person shall distribute or exhibit any printed or written pamphlet or handbill in any manner whatsoever, within the Reserve without first obtaining the express consent of the Council in writing.
- 10. No person shall organise or participate in any religious service or rally in the Reserve.
- 11. No person shall fish in the Lake without first obtaining the written approval of the Clerk, or a person authorised in writing by the Clerk to give such approval.
- 12. The Council shall set aside an area in which fishing may be allowed by rod and line or by line only. Persons receiving approval to fish may do so in the designated area only.
- 13. No person shall use a speargun or net or any other instrument other than that allowed above for the purpose of catching fish.
- 14. No person shall carry any firearm within the Reserve, or shoot, snare or destroy any bird or animal therein.
- 15. No person shall deposit or leave any rubbish, refuse, offal, paper, bottles, broken glass, china or litter of any kind whatsoever, upon the Reserve, except in a receptacle provided for the purpose.
- 16. No person shall commit a nuisance on the Reserve or in any part of any pavilion, dressing room or other building erected on the Reserve.
- 17. No person shall, without permission in writing from the Clerk, sell or expose or offer for sale any goods, wares, refreshments, fruits or other merchandise or things, and to obtain such permission the said person shall pay to the Council, in advance, a fee according to Schedule "A" hereof.
- 18. No person shall use any boat or canoe on the waters of Lake Leschenaultia other than a boat or canoe propelled by oars or paddles.

- 19. The Council may from time to time by resolution of Council, limit the number of boats on the Lake surface at any one time.
- 20. The Council may make charges for admission to the Reserve or to any specified portion thereof, or to any buildings thereon as per Schedule "B" and may charge camping fees as per Schedule "C" hereof.
- 21. No person shall camp, lodge or tarry overnight in the Reserve, or frequent the same for the purpose of camping, lodging or tarrying overnight therein, without the consent in writing of the Clerk or an officially appointed Caretaker for the Reserve, and the period of such consent shall not exceed six weeks.
- 22. No person shall erect, or permit, or authorise the erection of a building on the Reserve without the consent of the Council.
- 23. The Council may refuse to grant such consent or may grant its consent upon such terms and conditions as it may think fit.
- 24. Any person desirous of erecting a building on the Reserve shall make application to the Council in writing, stating the purpose of the building, and shall, if so required, provide a plan and specification of the proposed building and any other particulars required of him by the Council.
  - 25. The consent of the Council to the erection of a building may specify—
    - (a) the purpose for which such building may be used;
    - (b) the nature of the building which may be erected;
    - (c) the time during which such building may be permitted to remain on the reserve;
    - (d) the times when such building may be used;
    - (e) the position in which such building may be erected.
- 26. Any person who shall erect or use or permit or authorise the erection or use of any building on the Reserve without the written consent of the Council, shall be guilty of an offence.
- 27. The Council may, after having given to the person to whom a consent to erect a building on the Reserve had been granted, one calendar month's notice of its intention so to do, withdraw such consent.
- 28. The Council may, by notice in writing to the owner, or to the person whom it believes to be the owner of a building on the Reserve direct that a building erected or used on the Reserve without the consent of the Council or erected or used otherwise than in accordance with the terms of the consent of the Council, or any building in respect of which the consent to erect or use the same has been withdrawn, be removed within a period of 14 days after the date of the service of the said notice; any building not removed by the end of the 14 days may then be removed by Council who may recover the cost of said removal in a Court of competent jurisdiction. Any person who fails to comply with a notice given by the Council to remove a building on the Reserve shall be guilty of an offence.
- 29. No person shall allow any vehicle to remain stationary on any road or prepared carriage-way within the Reserve, except on authorised stands.
- 30. No person in charge of any vehicle shall cause or permit such vehicle to stand on any portion of the Reserve, except on authorised stands.
- 31. No person in charge of any vehicle shall cause or permit such vehicle to enter an authorised stand for vehicles unless he has paid a fee or fees as set out in the Schedule "B" hereto.
- 32. No person shall ride a motor cycle on any portion of the Reserve other than a prepared road or carriage-way.
- 33. The Council may prohibit any games or sports from being played or earried out in the Reserve.
- 34. No person shall, within the Reserve, indulge in or play at any game of chance or any unlawful game, and gambling or betting in any and all forms is completely prohibited.
- 35. No person shall consume or cause to be consumed any alcoholic beverage in the Reserve without first obtaining the written approval of the Clerk of the Council.
- 36. No dog shall be at large in any part of the Reserve and any person who shall cause or permit a dog to stray or be at large in the Reserve shall be guilty of an offence.
- 37. Any person who commits a breach of any of these By-laws shall be guilty of an offence, and shall be liable, on conviction, to a penalty not exceeding Twenty Dollars (\$20.00).
- 38. The Council reserves the right to remove or cause to be removed any person who commits a breach of these By-laws and to refuse entry to the same person for an indefinite period.
- 39. The Council reserves the right to refuse entry to the Reserve to any person or vehicle after midnight and before 6.00 a.m. on any day.

### Schedule "A".

#### Schedule "B".

Fees for admission of vehicles to authorised stands per day-

Motor Cycle-20c.

Motor Car-20c.

Motor Wagon (carrying less than 10 passengers)-20c.

Motor Wagon (carrying 10 passengers or more)—\$1.00.

Omnibus-\$1.00.

Caravan (including towing vehicle)—50c.

### Schedule "C".

Camping Fees-

Tent \$1.00 per week (Minimum charge \$1.00 and maximum period six weeks).

Caravan \$1.00 per day (minimum charge \$1.00 and maximum period six weeks).

Seal affixed hereon by resolution dated the Sixteenth day of July, 1970.

[L.S.]

K. A. PUSTKUCHEN, President.

T. F. STRIBLING,

Shire Clerk.

Recommended-

L. A. LOGAN, Minister for Local Government.

Approved by His Excellency the Governor in Executive Council this 26th day of August, 1970.

W. S. LONNIE, Clerk of the Council.

#### LOCAL GOVERNMENT ACT, 1960-1970.

The Municipality of the Shire of Wyndham-East Kimberley.

By-laws relating to Aerodromes.

L.G. 1013/69.

IN pursuance of the powers conferred upon it by the above mentioned Act and of all other powers enabling it, the Council of the abovementioned Municipality hereby records having resolved on the 24th day of February, 1970, to make and submit for confirmation by the Governor the following by-laws:—

### Application.

1. These By-laws shall apply to and be in force within the whole of the Area of the district of the Shire of Wyndham-East Kimberley.

### Interpretation.

- 2. In these By-laws, unless the context otherwise indicates or requires, the following terms shall have the meanings respectively assigned to them, that is to say:—
  - "Act"—The Air Navigation Acts, 1920-1966, of the Commonwealth of Australia or other Act or Acts of the Commonwealth relating to air navigation for the time being in force.
  - "Aerodrome"—Any area of land under the control of the Council as an aerodrome whilst and so long as licensed for the purpose of an aerodrome under the Regulation.
  - "Aerodrome Manager"—The officer appointed by or under the authority of the Council for the time being directing and controlling the traffic of aircraft on any aerodrome or of persons having business with aircraft on any aerodrome.
  - "Council"—The Council of the Shire of Wyndham-East Kimberley.
  - "Groundsman"—Any person appointed by or under the authority of the Council to control and supervise the use generally of any Aerodrome, or for the time being acting in the discharge of such duties.
  - "Local Government Acts"—The Local Government Acts, 1960 to 1969 or any Act for the time being in force amending or in substitution therefor.
  - "Owner"—Includes lessee, charterer, and person for the time being in control of the aircraft.
  - "Pilot"—The person actually controlling an aircraft at the relevant time.

    If there is no such person, then the person entitled to such control.
  - "Regulations"—The Air Navigation Regulations made under the Act and for the time being in force by virtue of the Act.

Any term defined in the Act or Regulations shall have the same meanings in these by-laws.

### Use by aircraft.

- 3. (i) The owner of every aircraft shall be entitled, upon and subject to compliance with these By-laws, to use any aerodrome for the landing, servicing and departure of his aircraft and the embarkment and disembarkment of aerial passengers and freights.
- (ii) Unless and until so determined by the aerodrome manager, any aerodrome shall not be open to use for flying where the surface of the aerodrome may be or may reasonably be expected to be unsafe for landing or departure of aircraft.

Provided that, in the case of emergency, landings may be made, entirely at the owner's risk, upon such aerodrome.

### Buildings, Notices, etc.

- 4. Subject to the Act and Regulations, the Council may-
  - (i) Erect, make, or place upon any aerodrome in such positions as it may see fit such buildings, structures, barriers, conveniences, amenities, signposts, notices, markings and other things as it may see fit for the more complete, effective, convenient, and safe use and enjoyment of any aerodrome as a public landing ground for aircraft.
  - (ii) Grant to any person, upon application, permission to erect buildings, refuelling sites, or any other structure or thing consistent with the use of the land as an aerodrome, subject, if the Council considers fit, to the payment of a rental for the use of the land upon which such buildings, refuelling sites, or other structure or thing are or is erected. Such permission may be granted by the Council subject to such terms and conditions as it may deem fit.

#### Right of entry to aerodrome.

- 5. (i) Save as herein provided, a person other than-
  - (a) Persons lawfully employed upon duties in or about the supervision and control of any aerodrome, or in or about the arrival, departure, or servicing of, or other attention upon aircraft lawfully using any aerodrome; or
  - (b) Passengers or intending passengers by aircraft lawfully using any aerodrome; shall not enter or be upon any aerodrome or any part thereof.
- (ii) The Council may, from time to time, set apart any specified part or parts of any aerodrome—
  - (a) To which persons other than those mentioned in subclause (a) of clause (i) of this By-law shall not be admitted;
  - (b) To which the general public, or any limited classes of the general public, may be admitted, either at all times or at specified times, or for limited periods and generally upon such terms and conditions as the Council may determine.
  - (c) To which no vehicle may be admitted, or to which vehicles may be admitted only on such terms and conditions as the Council may determine.
- (iii) Suitable notices shall be placed by the Council indicating the limits of any part of any aerodrome set apart for any special or limited use under this By-law.
- (iv) Notwithstanding the provisions of this By-law and By-law 11 the Council may on special occasions, such for instance, as an aerial pageant or other event of public interest, make such arrangements for the control of any aero-drome and charge such fees for participation and for admission as it may by resolution impose.
- (v) No person shall bring, or permit to stray, on to any aerodrome, any horse, cattle, sheep or goats without authority from the Council. Any such animal so found trespassing without authority may be removed from the aerodrome by any officer or employee of the Council, or by any person authorised so to do. Any person bringing, or permitting any such animal to stray, on to any aerodrome without authority shall be liable to a penalty not exceeding one hundred dollars (\$100).
- 6. It shall be an offence, punishable by a penalty not exceeding one hundred dollars (\$100), for any person, without permission of the Council, to enter or be upon any part of any aerodrome to which he is not entitled under the provisions of By-law 5 to admission.

## Conduct of Persons on Aerodrome

7. Every person admitted to or being upon any aerodrome shall whilst thereon behave himself in a proper and becoming manner and so as not to cause any annoyance or inconvenience to any other person lawfully thereon; and shall obey any directions reasonably given to him by the groundsman or any person acting under him, for the purpose of preserving order or promoting or facilitating, the lawful use and enjoyment of any aerodrome. Any person offending against this By-law shall be liable to a penalty not exceeding one hundred dollars (\$100).

- 8. All passengers and intending passengers by any aircraft shall, whilst upon any aerodrome, obey the directions of the groundsman or aerodrome manager as to their conduct and movements.
- 9. Any person, whether or not a passenger or intending passenger by an aircraft, who the groundsman or aerodrome manager may consider to be intoxicated or so under the influence of liquor as to make his presence on any aerodrome dangerous to himself or others, or offensive to others, or otherwise undesirable, may be refused admission to any aerodrome, or if upon any aerodrome may be removed by the groundsman or aerodrome manager or any person acting under the direction of the groundsman or aerodrome manager.
- 10. A person shall not use any building, structure, convenience, or amenity provided upon any aerodrome for any purpose other than that for which it is provided or intended, or destroy, remove, obliterate, deface, alter or otherwise interfere with any barrier, notice, sign, or marking designed or intended for the direction, guidance, warning or information of persons using any aerodrome.

### Landing Fees, Charges, etc.

- 11. (i) The Council may require the owner of every private or commercial aircraft using any aerodrome to pay fees as per the attached schedule of charges and approved by the Department of Civil Aviation. Provided that, if at any time the scale of fees permitted by the Act and Regulations to be charged for the use of an aerodrome as a landing ground for aircraft be less in any particular than the scale set out by Council, then the fee in any such particular shall be that which is so permitted to be charged.
- (ii) In the case of a regular air service, the Council may allow payment of an annual charge in respect of such service, of such amount as it may see fit, such charge not to exceed the total fees that would be payable in respect of the service for the year at daily rates.
- (iii) If any aircraft remains on any aerodrome more than twenty-four (24) hours, a fee shall be payable as for one landing for each day after the first day during which it so remains. Provided that this provision shall not apply to aircraft parked within leased hangars or on leased sites.
- (iv) If any arrangements have been made for the landing or departure of an aircraft, but such arrangements are cancelled after the aerodrome manager has attended for the purpose of such landing or departure, a charge equal to half a landing fee shall be payable, unless the aerodrome manager considers the cancellation warranted by adverse weather conditions, defects in the aircraft or the like.
- (v) The owner of any aircraft not running to a regular schedule, which it is intended shall land upon or depart from any aerodrome, shall give the Council groundsman notice of sufficient length of time (where practicable, at least an hour) before the time of anticipated arrival or departure, to enable the necessary arrangements to be made. Where extra expense is incurred by the Council through failure to give adequate notice, the owner of the aircraft shall on demand pay the Council the extra expense so incurred.
- 12. (i) The fees payable under clause (i) of By-law 11 shall be payable at or before the time of landing of the aircraft or at such other time as may be specially fixed by the Council; other charges and expenses under that By-law shall be payable upon demand, for the purpose of which demand the pilot may be treated as the agent of the owner.
- (ii) Any fee, charge, or expense payable in accordance with these By-laws shall constitute a debt due by the owner of the aircraft concerned, and may be recovered by the Council from him in any court of competent jurisdiction.

# General.

- 13. A person who in any respect contravenes or fails to comply with any of these By-laws shall be guilty of an offence, and where no other penalty is provided, liable to a penalty not exceeding one hundred dollars (\$100) and in addition such person may, if upon any aerodrome, be summarily removed therefrom by any police officer, groundsman, or aerodrome manager, or any person acting under the direction of the groundsman or aerodrome manager.
- 14. Provided further that the Council, in its absolute discretion, may, either generally or for specific use, waive all or any of the requirements of these by-laws.

### Shire of Wyndham-East Kimberley.

### Schedule 1.

### SCALE OF FEES FOR LANDING CHARGES-KUNUNURRA AERODROME.

Aircraft Capacity	Per Landing	Daily Maximum
1-2 seats	50 cents	\$2.00
3-4 seats	\$1.00	<b>\$4.00</b>
5-6 seats	\$1.50	<b>\$6.00</b>
7 or more seats	\$2.00	\$8.00
Connellan Airlines	\$1.50	

Airlines on regular passenger flights— Full fare—.20c per passenger. Half fare—.10c per passenger.

Freighter Aircraft-

According to equivalent seating capacity.

Dated this 26th day of May, 1970.

W. L. GRANDISON, President.

C. T. CASSIDY, Shire Clerk.

[L.S.]

Recommended-

L. A. LOGAN, Minister for Local Government.

Approved by His Excellencvy the Governor in Executive Council this 26th day of August, 1970.

W. S. LONNIE, Clerk of the Council.

#### WORKERS' COMPENSATION ACT, 1912-1970.

The Workers' Compensation Board, Perth, 26th August, 1970.

HIS Excellency the Governor in Executive Council, acting pursuant to the provisions of the Workers' Compensation Act, 1912-1970 has been pleased to make the regulations set out in the schedule hereunder.

NEWTON W. MEWS, Chairman, Workers' Compensation Board.

#### Schedule.

### Regulations.

Principal regulations.

1. In these regulations the Workers' Compensation Act, 1912-1934 Regulations published in the *Government Gazette* on the 30th September, 1938 and amended from time to time thereafter by notices so published are referred to as the principal regulations.

Amendment to reg. 23. (Contributions to Workers' Compensation Board Fund).

- 2. Regulation 23 of the principal regulations is amended-
  - (a) by adding after the regulation number "23." the subregulation designation "(1)";
  - (b) by substituting for the figures "1964", in line three, the figures "1970";
  - (c) by substituting for the passage "thirty-five thousand pounds", in the last line, the words "one hundred thousand dollars"; and
  - (d) by adding a subregulation as follows-
    - (2) The sum prescribed for the purposes of paragraph (e) of subsection (5) of section 27 of the Act is, with effect from the termination of the year ending the 30th June, 1970, twenty-five thousand dollars.

ACTS OF PARLIAMENT GOVERNMENT PR				E AT	Acts of Parliament, etc.—continued.	•
In every case postage				a	Convicted Inebriates Act	\$ 0.20
printed	price.	· · · · · · · · · · · · · · · · · · ·	00 010		Dairy Industry Act	0.20
-	•			\$	Dairy Products Marketing Regulation Act	0.20
Abattoirs Act	• • • •		••••	0. <b>20</b>	Declarations and Attestations Act	0.05
Administration Act		•••	····	0.50	Dentists Act	0.30
Adoption of Children Act	••••	••••		0.20	Dog Act	0.20
Associations Incorporation	$\mathbf{Act}$			0.20	Dried Fruits Act	0.20
Auctioneers Act		,	••••	0.20	Droving Act	0.20
Bills of Sale Act				0.30	Egg Marketing Act	0.20
Brands Act				0.20	Electoral Act	0.40
Bush Fires Act				0.40	Electricity Act	0.30
Carriers Act				0.05	Employment Brokers Act	0.20
Child Welfare Act				0.40	Evidence Act	0.40
Companies Act			,	2.00	Factories and Shops Act	0.50

Page

ટવં

ACGS OF FAI	. II alli eli t	, euc		nueu.	
Feeding Stuffs Act					0.10
	ns Act				0.20
Fisheries Act	••••	••••	••••	••••	0.40
Forests Act					0.20
Fremantle Harbour Friendly Societies			,		0.30 0.30
Gold Buyers Act	act and	Amen		us	0.30
Hawkers and Pedla					0.10
Health Act				••••	1.00
Hire Purchase Act	••••				0.30
Illicit Sale of Liqu					0.10
Industrial Arbitrat			••••		1.00
Infants, Guardians			••••		0.15
Inspection of Scaff Interpretation Act	_	Act		••••	0.20
Justices Act		••••			0.30 0.50
Land Act					0.50
Legal Practitioners					0.40
Licensed Surveyors					0.20
Licensing Act					0.70
Limitation Act		****			0.20
Limited Partnershi			••••		0.10
Local Government Marine Stores Dea				••••	2.50
Mariage Act	iers Act	; ·		****	0.20 0.30
Married Women's					0.30
Medical Act					0.30
Metropolitan Water	Supply		erage		
Drainage Act	••••		•.	• • • •	0.40
Milk Act					0.30
Mine Workers' Reli lations	er Fund	ACT	ina R	egu-	0.35
Money Lenders Ac					0.30
Fertilisers Act					0.20
Native Welfare Act	;				0.20
Partnership Act					0.20
Pawnbrokers Act				••••	0.20
Pearling Act	••••	••••	••••	••••	0.30
Petroleum Act Pharmacy Act	••••	••••		•.	0.50
Plant Diseases Act					0.30 0.20
Poisons Act					0.40
Prevention of Crue		nimal			0.20
Public Service Act					0.30
Public Works Act		•••			0.40
Purchasers' Protect					0.20
Rights in Water a Sale of Goods Act	na irrig	gation		••••	0.40
Second-hand Deale	rs Act	,,,,			0.20 0.10
				•	0.10
Shearers' Accommo	dation	Act		•	0.20
State Housing Act				•.	0.40
State Trading Cond					0.20
State Transport Co					0.20
Superannuation and Supreme Court Act					0.40
Supreme Court Act Timber Industry Re				••••	0.40 0.35
Town Planning and					0.35
Trading Stamp Act					0.20
Traffic Act					0.50
Transfer of Land Ac	et				0.50
Truck Act					0.15
Trustee Act				••••	0.50
Unclaimed Moneys Vermin Act				•••	0.10
Veterinary Medicine		• • • •		****	0.40 0.20
Weights and Measu					0.40
Water Boards Act					0.30
Workers' Compe <mark>nsat</mark>	tion Act				0.50
[ <b>P</b>	ostage 1	ixtra.]			

#### SPECIAL NOTICE.

ADVERTISEMENTS.—Notices for insertion must be received by the Government Printer at the Government Printing Office, Station Street, Wembley 6014, or at the Main Hall, Treasury Buildings, St. George's Terrace, Perth, BEFORE TEN O'CLOCK a.m. on THURSDAY, or the day preceding the day of publication, and are charged at the following rates:—

For the first eight lines, \$2.

For every additional line, 20c.

and half-price for each subsequent insertion.

To estimate the cost of an advertisement, count eight words to a line; heading, signature and date being reckoned as separate lines.

All fees are payable in advance. Remittances should be made by money order, postal note, or cheque

Where signatures are appended to copy for publication in the Government Gazette they must appear in typewritten or block characters below the written signature. Unless this is done, no responsibility will be accepted by this office for any error in the initials or names as printed.

The office at the Treasury Buildings, Perth, will be closed each day between 1 p.m. and 2 p.m.

All communications should be addressed to "The Government Printer, Station Street, Wembley".

# GOVERNMENT GAZETTE. NOTICE.

Subscriptions are required to commence and terminate with a quarter.

The Government Gazette is published on Friday in each week, unless interfered with by public holidays or other unforeseen circumstances.

SUBSCRIPTIONS.—The subscription to the Government Gazette is as follows:—Annual subscription, \$12; nine months, \$10; six months, \$7; three months, \$4; single copy (current year), \$0.30; single copy (previous years, up to 10 years), \$0.50; single copy (over 10 years), \$0.80.

# CONTENTS.

Agriculture, Department of 2917
Agriculture, Department of
Audit Act 2890-1
Bush Fires Act 2900-4
Bush Fires Act
Companies Act 2930
Constitution Act 2890
Country Towns Sewerage Act 2905-6
Country Towns Sewerage Act 2903-0
Crown Law Department 2891
Deceased Persons' Estates 2931
Electoral 2896
Feeding Stuffs Act
Fire Brigades Act
Fire Brigades Board 2896
Fisheries
Health Department
Hospitals Act 2896-7
Land Agents Act 2891
Lands Department 2898-900, 2909-13
Land Agents Act
By-laws 2937-42
Main Roads 2908
Medical Department
Medical Department         2896-7           Metropolitan Water Supply, etc.         2913
Maily- Act
Milk Act 2917
Mines Department
Municipanties 2889-90, 2914-7, 2937-42
Native Welfare
Notices of Intention to Resume Land 2908-13
Optometrists Registration Board 2897 Orders in Council 2889-90
Orders in Council
Plant Diseases Act 2917
Police Department 2932
Public Service Arbitration Act
Public Service Commissioner 2891-5
Public Trustee 2931
Public Works Department 2905-7
Public Works Department         2905-7           Registrar General         2919
Tender Board 2918-9
Tender Board 2918-9 Tenders Accepted 2907
Tenders Invited
Town Planning 2904-5
Traffic Act (Regulations) 2932
Tractity (1006 010010110)
Trustage Act
Treasury         2890-1           Trustees Act         2931           Workers' Compensation Act (Regulations)         2942
workers compensation Act (negulations) 2942