

Government *Gazette*

OF

WESTERN AUSTRALIA

(Published by Authority at 3.30 p.m.)

PERTH: FRIDAY, 1st SEPTEMBER

Bank Holiday at Kalgoorlie. PROCLAMATION

WESTERN AUSTRALIA, By His Excellency Major-General Sir Douglas TO WIT, DOUGLAS KENDREW, Governor. LL.S.J By His Excellency Major-General Sir Douglas Anthony Kendrew, Knight Commander of the Most Distinguished Order of Saint Michael and Saint George, Companion of the Most Honour-able Order of the Bath, Commander of the Most Excellent Order of the British Empire, Companion of the Distinguished Service Order, Governor in and over the State of Western Australia and its Dependencies in the Com-monwealth of Australia.

IN pursuance of the provisions contained in the fifth section of the Bank Holidays Act, 1884, I, the Governor of the said State, do by this my Proclamation appoint the following special Bank Holiday:----

Date; Place.

Wednesday 6th September, 1972 (Boulder Cup Day); Kalgoorlie.

Given under my hand and the public Seal of the said State, at Perth, this 24th day of August, 1972.

By His Excellency's Command,

C. STUBBS,

Chief Secretary.

GOD SAVE THE QUEEN ! ! !

Bank Holiday at Kambalda. PROCLAMATION

WESTERN AUSTRALIA,] By His Excellency Major-General Sir Douglas TO WIT, DUUGLAS KENDREW, Governor. [L.S.] Anthony Kendrew, Knight Commander of the Most Distinguished Order of Saint Michael and Saint George, Companion of the Most Honour-able Order of the Bath, Commander of the Most Excellent Order of the British Empire, Companion of the Distinguished Service Order, Governor in and over the State of Western Australia and its Dependencies in the Com-monwealth of Australia.

IN pursuance of the provisions contained in the fifth section of the Bank Holidays Act, 1884, I, the Governor of the said State, do by this my Proclamation appoint the following special Bank Holiday: -

Date; Place.

Wednesday 6th September, 1972 (Boulder Cup Day); Kambalda.

Given under my hand and the public Seal of the said State, at Perth, this 24th day of August, 1972.

By His Excellency's Command,

C. STUBBS.

Chief Secretary.

GOD SAVE THE QUEEN ! ! !

Bank Holiday at Kambalda West. PROCLAMATION

WESTERN AUSTRALIA, TO WIT, DUUGLAS KENDREW, Governor. ELLS.J By His Excellency Major-General Sir Douglas Anthony Kendrew, Knight Commander of the Most Distinguished Order of Saint Michael and Saint George, Companion of the Most Honour-able Order of the Bath, Commander of the Most Excellent Order of the British Empire. Companion of the Distinguished Service Order. Governor in and over the State of Western Australia and its Dependencies in the Com-monwealth of Australia.

IN pursuance of the provisions contained in the fifth section of the Bank Holidays Act, 1884, I, the Governor of the said State, do by this my Proclamation appoint the following special Bank Holiday:-

Date; Place.

Wednesday 6th September, 1972 (Boulder Cup Day); Kambalda West.

Given under my hand and the public Seal of the said State, at Perth, this 24th day of August, 1972.

By His Excellency's Command,

C. STUBBS.

Chief Secretary.

GOD SAVE THE QUEEN ! ! !

Bank Holiday at Bruce Rock. PROCLAMATION

WESTERN AUSTRALIA, TO WIT, DOUGLAS KENDREW, Governor. [L.S.]

By His Excellency Major-General Sir Douglas Anthony Kendrew, Knight Commander of the Most Distingulshed Order of Saint Michael and Saint George, Companion of the Most Honour-able Order of the Bath, Commander of the Most Excellent Order of the British Empire, Companion of the Distinguished Service Order, Governor in and over the State of Western Australia and its Dependencies in the Com-monwealth of Australia.

IN pursuance of the provisions contained in the fifth section of the Bank Holidays Act, 1884, I, the Governor of the said State, do by this my Proclamation appoint the following special Bank Holiday:-

Date; Place.

- Wednesday 4th October, 1972 (Bruce Rock Show Day); Bruce Rock.
 - Given under my hand and the public Seal of the said State, at Perth, this 24th day of August, 1972.

By His Excellency's Command,

C. STUBBS.

Chief Secretary.

GOD SAVE THE QUEEN ! ! !

[1972

Bank Holiday at Goldsworthy. PROCLAMATION

WESTERN AUSTRALIA. } By His Excellency Major-General Sir Douglas TO WIT, Anthony Kendrew, Knight Commander of the DOUGLAS KENDREW, Governor. LL.S.J Able Order of the Bath, Commander of the Most Excellent Order of the British Empire, Companion of the Distinguished Service Order, Governor in and over the State of Western Australia and Its Dependencies in the Com-monwealth of Australia.

IN pursuance of the provisions contained in the fifth section of the Bank Holidays Act, 1884, I, the Governor of the said State, do by this my Proclamation appoint the following special Bank Holiday:-

Date; Place.

Monday 21st August, 1972 (Port Hedland Races); Goldsworthy.

Given under my hand and the public Seal of the said State, at Perth, this 24th day of August, 1972.

By His Excellency's Command,

C. STUBBS. Chief Secretary.

GOD SAVE THE QUEEN ! ! !

Bank Holiday at Koorda. PROCLAMATION

WESTERN AUSTRALIA,) TO WIT, } DOUGLAS KENDREW, Governor. EL.S.1

By His Excellency Major-General Sir Douglas Anthony Kendrew, Knight Commander of the Most Distinguished Order of Saint Michael and Saint George, Companion of the Most Honour-able Order of the Bath, Commander of the Most Excellent Order of the British Empire, Companion of the Distinguished Service Order, Governor in and over the State of Western Australia and its Dependencies in the Com-monwealth of Australia.

IN pursuance of the provisions contained in the fifth section of the Bank Holidays Act, 1884, I, the Governor of the said State, do by this my Proclamation appoint the following special Bank Holiday:-

Date; Place.

Tuesday 29th August, 1972 (Koorda Annual Agricultural Show); Koorda.

Given under my hand and the public Seal of the said State, at Perth, this 24th day of August, 1972.

By His Excellency's Command,

C. STUBBS. Chief Secretary.

GOD SAVE THE QUEEN ! ! !

Bank Holiday at Narrogin. PROCLAMATION

WESTERN AUSTRALIA, } By His Excellency Major-General Sir Douglas TO WIT, { DOUGLAS KENDREW, Governor. LL.S.] Most Distinguished Order of Saint Michael and Saint George, Companion of the Most Honour-mable Order of the Bath, Commander of the Most Excellent Order of the British Empire, Companion of the Distinguished Service Order, Governor in and over the State of Western Australia and its Dependencies in the Com-mowwealth of Australia.

IN pursuance of the provisions contained in the fifth section of the Bank Holidays Act, 1884, I, the Governor of the said State, do by this my Proclamation appoint the following special Bank Holiday:-

Date; Place.

Friday 13th October, 1972 (Narrogin Annual Agricultural Show); Narrogin.

Given under my hand and the public Seal of the said State, at Perth, this 24th day of August, 1972.

By His Excellency's Command,

C. STUBBS, Chief Secretary.

GOD SAVE THE QUEEN ! ! !

Land Act, 1933-1971. PROCLAMATION

WESTERN AUSTRALIA, TO WIT, DUUGLAS KENDREW, Governor. LL.S.J By His Excellency Major-General Sir Douglas Anthony Kendrew, Knight Commander of the Saint George, Companion of the Most Honour-able Order of the Bath, Commander of the Most Excellent Order of the British Empire, Companion of the Distinguished Service Order, Governor in and over the State of Western Australia and its Dependencies in the Com-monwealth of Australia.

Corres. 2344/95.

WHEREAS by section 31 of the Land Act, 1933-1971, the Governor may by Proclamation and sub-ject to such conditions as may be expressed therein, classify as of Class A any lands of the Crown reserved to Her Majesty for any of the purposes specified in the said section; and whereas it is deemed expedient that the addition to Class "A" Reserve No. 18527 for the purpose of "Recreation" as described hereunder, should be classified as of as described hereunder, should be classified as of Class A: Now, therefore, I, the Governor with the advice of Executive Council do by this my Proclamation classify as of Class A the land described hereunder.

Given under my hand and the Public Seal of the said State, at Perth, this 23rd day of August, 1972.

> By His Excellency's Command, H. D. EVANS,

Minister for Lands.

GOD SAVE THE QUEEN ! ! !

Schedule.

Donnybrook Lot 477 containing 2 roods 11.5 perches as surveyed and shown on Lands and Sur-veys Diagram 75177. (Plan Donnybrook Townsite.)

Transfer of Land Act, 1893. PROCLAMATION

WESTERN AUSTRALIA, TO WIT, DUUGLAS KENDREW, Governor. LL.S.J By His Excellency Major-General Sir Douglas Most Distinguished Order of Saint Michael and Saint George, Companion of the Most Honour-able Order of the Bath, Commander of the Most Excellent Order of the British Empire, Companion of the Distinguished Service Order, Governor in and over the State of Western Australia and its Dependencies in the Com-monwealth of Australia.

Corres. No. 5735/50, V.5.

WHEREAS by the Transfer of Land Act, 1893, the Governor is empowered by Proclamation in the Government Gazette to revest in Her Majesty as of Her former estate all or any lands, whereof Her Majesty may become the registered proprietor; and whereas Her Majesty is now the registered pro-prietor of the lands described in the schedules hereto: Now, therefore, I, the Governor with the advice and consent of the Executive Council, do by this my proclemation reveat in Hor Majesty Her this my proclamation revest in Her Majesty, Her heirs, and successors, the land described in the schedules hereto as of Her former estate.

Given under my hand and the Public Seal of the said State, at Perth, this 23rd day of August, 1972.

By His Excellency's Command,

H. D. EVANS.

Minister for Lands.

GOD SAVE THE QUEEN ! ! !

Revestment Schedule 1.

- Corres. No.; Description of Land; Certificate of Title Volume; Folio.
- 3601/69-Portion of Canning Location 17 and being Lot 65 the subject of Diagram 40140; 1322; 94.
- 1228/62-Portion of Kent Location 818; 473; 111A.
- 1228/62-Portion of Kent Location 408; 473; 110A.
- 1515/64-Portion of Canning Location 700 and being Lot 96 the subject of Diagram 41384; 489; 102A.

3651/66—Portion of Merredin Lot 258; 466; 141A.

- 3651/66-Portion of Merredin Lot 254; 482; 50A.
- 3651/66-Portion of Merredin Lot 255; 470; 47A.
- 4841/65-Portion of Canning Location 31 being Lot 5 on Diagram 13528; 1; 1A.

Revestment Schedule 2.

Corres. No.; Description of Land.

- 2283/66—Portion of Perthshire Location Au being lots 202, 203 and 204 on Plan 8934 and being part of the land in Certificate of Title Volume 63, Folio 5a.
- 2041/70—Portion of Wellington Location 1 being the portion coloured blue and marked "Drain Reserve" on Plan 9797 and being part of the land in Certificate of Title Volume 630, Folio 168.
- 2817/69—Portion of Swan Location 1625 being lot 157 on Diagram 38828 and being part of the land remaining in Certificate of Title Volume 1246, Folio 256.
- 1231/69-Portion of Swan Location 1253 being the land coloured blue and marked "Drain Reserve" on Diagram 37947 and being part of the land in Certificate of Title Volume 1085, Folio 791.
- 413/69—Portion of Canning Location 31 being lot 20 on Plan 9278 and being part of the land in Certificate of Title Volume 217, Folio 66A.
- 2198/69-Portion of Canning Location 16 being lot 43 on Plan 9368 and being part of the land remaining in Certificate of Title Volume 255, Folio 92A.
- 1999/70—Portion of Canning Location 21 being the land coloured blue and marked "Drain Reserve" on Plan 9789 being part of the land in Certificate of Title Volume 445, Folio 107A.
- 1999/70—Portion of Canning Location 21 being the land coloured blue and marked "Drain Reserve" on Plan 8883 and being part of the land in Certificate of Title Volume 42, Folio 305A.
- 1240/70—Portion of Cockburn Sound Location 169 being lot 76 on Plan 9750 and being part of the land in Certificate of Title Volume 442, Folio 109A.
- 3713/69—Portion of each of Swan Locations I and K being lots 350, 397 and 398 on Plan 9500 and being part of the land in Certi-ficate of Title Volume 338, Folio 160A.
- 1153/69—Portion of Glen Forrest lot 95 being lot 30 on Diagram 37924 and being part of the land in Certificate of Title Volume 1098, Folio 566.
- 2849/69—Portion of Canning Location 7 being lot 6 on Diagram 39087 and being part of the land in Certificate of Title Volume 155, Folio 60A.
- 1040/68—Portion of Quindalup lot 2 being lot 19 on plan 9069 being part of the land in Certificate of Title Volume 1194, Folio 958.
- 3362/68—Portion of Quindalup lots 10 and 11 being lot 7 on Diagram 36963 and being the balance of the land in Certificate of Title Volume 189, Folio 66A.
- 2881/64—Portion of Perthshire Location Au being lot 182 on Diagram 31089 and being part of the land in Certificate of Title Volume 1108, Folio 866.
- 1809/70-Portion of Canning Location 16 being lot 140 on Plan 9832 and being part of the land in Certificate of Title Volume 445, Folio 146A.
- 3710/69—Portion of each of Swan Locations I and K being lots 70, 282 and 298 on Plan 9501 and being part of the land remain-ing in Certificate of Title Volume 344, Folio 1A.
- 1940/71—Portion of Perthshire Location Au being lot 285 on Plan 8934 and being part of the land in Certificate of Title Volume 63, Folio 5a.

Cemeteries Act, 1897.

PROCLAMATION.

WESTERN AUSTRALIA, } TO WIT, } DOUGLAS KENDREW, Governor. [L.S.]

By His Excellency Major-General Sir Douglas Anthony Kendrew, Knight Commander of the Most Distinguished Order of Saint Michael and Saint George, Companion of the Most Honour-able Order of the Bath, Commander of the Most Excellent Order of the British Empire, Companion of the Distinguished Service Order, Governor in and over the State of Western Australia and its Dependencies in the Com-monwealth of Australia.

L.G. 453/53.

WHEREAS by section 5 of the Cemeteries Act, 1897, the Governor may appoint such place or places in each district as he shall deem expedient a reserve for the burial of the dead; and whereas it is deemed expedient that Cemetery Reserve No. 31172 at Derby (Derby Lot 537) should be reserved for the burial of the dead: Now therefore, the Governor acting with the advice and consent of the Executive Council, doth by this proclamation appoint Reserve No. 31172 as a reserve for the burial of the dead.

Given under my hand and the Public Seal of the said State, at Perth, this 23rd day of August, 1972.

By His Excellency's Command,

C. STUBBS. Minister for Local Government.

GOD SAVE THE QUEEN ! ! !

Marketing of Potatoes Act, 1946-1966.

PROCLAMATION

WESTERN AUSTRALIA, By His Excellency Major-General Sir Douglas TO WIT, Anthony Kendrew, Knight Commander of the Most Distinguished Order of Saint Michael and Saint George, Companion of the Most Honour-[L.S.] able Order of the Bath, Commander of the Most Excellent Order of the Britis Empire, Companion of the Distinguished Service Order, Governor in and over the State of Western Australia and its Dependencies in the Com-monwealth of Australia.

WHEREAS it is enacted, *inter alia*, by paragraph (e) of subsection (3) of section 30 of the Market-ing of Potatoes Act, 1946-1966, that the Western Australian Potato Marketing Board may deduct from the proceeds of the sale of potatoes, or, as the case may be, from any progress or final pay-ments made by it under subsection (2) of that section, such portion thereof but not exceeding one and a half per cent. thereof, as the Governor by proclamation from time to time declares: Now, therefore, I, the Governor acting with the advice and consent of the Executive Council and in exercise of the powers conferred on me by the Marketing of Potatoes Act, 1946-1966, do by this proclamation declare that in respect of potatoes which form part of the No. 1 Potato Marketing Pool for the 1972-73 season or any subsequent Potato Marketing Pool operated by the Western Australian Potato Marketing Board, that Board may, for the purposes of paragraph (e) of subsection (3) of section 30 of the Marketing of Potatoes Act, 1946-1966, deduct from the proceeds of the sale of potatoes, or, as the case may be, from any progress or final pay-ments made by it under subsection (2) of that section, one and a half per cent. thereof.

Given under my hand and the Public Seal of the said State, at Perth, this 23rd day of August, 1972.

By His Excellency's Command,

H. D. EVANS, Minister for Agriculture.

GOD SAVE THE QUEEN ! ! !

Plant Diseases Act, 1914-1969. PROCLAMATION

WESTERN AUSTRALIA, TO WIT, DUUGLAS KENDREW, Governor. [L.S.] By His Excellency Major-General Sir Douglas Anthony Kendrew, Knight Commander of the Most Distinguished Order of Saint Michael and Saint George, Companion of the Most Honour-able Order of the Bath, Commander of the Most Excellent Order of the British Empire, Companion of the Distinguished Service Order, Governor in and over the State of Western Australia and its Dependencies in the Com-monwealth of Australia.

WHEREAS under the provisions of the Plant Diseases Act, 1914-1969 it is enacted, *inter alia*, that the Governor may by proclamation-

- (a) revoke any proclamation made under the Act: and
- (b) prohibit either absolutely or except in accordance with regulations, the

bringing or sending into the State either generally or from any specified State, country or place, of any specified kind of plant, fruit or other thing which would in his opinion be likely to introduce any disease within the meaning of the Act into this State or of anything which is infected or anything which is infected with any specified disease; and whereas, I, the Governor, am of the opinion that the bringing or sending into this State from any other State or Territory of the Commonwealth, of plants of any species belonging to the genus Sorghum, or seeds or other parts of such plants, would be likely to introduce the disease of sorghum known as Sorghum Midge (Contarinia sorghicola) into this State: Now, therefore, I, the Governor, acting with the advice and consent of the Executive Council and in exercise of the powers conferred by the Plant Diseases Act, 1914-1969, do by this proclamation-

- (a) revoke the proclamation made under that Act on the 24th April, 1972, and published in the Government Gazette on the 2nd May, 1972; and
- (b) prohibit, except in accordance with the Plant Diseases (Sorghum Midge) Regulations, 1972, the bringing or sending into the State, from any other State or Territory of the Commonwealth, of sorghum plants, or seeds or other parts of sorghum plants.
- Given under my hand and the Public Seal of the said State at Perth this 23rd day of August, 1972.

By His Excellency's Command,

H. D. EVANS, Minister for Agriculture. GOD SAVE THE QUEEN ! ! !

Factories and Shops Act, 1963-1970. PROCLAMATION.

WESTERN AUSTRALIA, By His Excellency Major-General Sir Douglas TO WIT, Anthony Kendrew, Knight Commander of the DUGGLAS KENDREW, Governor. [L.S.] Most Distinguished Order of Saint Michael and Saint George, Companion of the Most Honour-Most Dister of the Bath, Commander of the Most Excellent Order of the British Empire, Companion of the Distinguished Service Order, Governor in and over the State of Western Australia and its Dependencies in the State

F. and S. 696/60.

WHEREAS it is provided (inter alia) by section 5 of the Factories and Shops Act, 1963-1970, that "public holiday" means (in addition to the days therein specified) any day appointed by the Governor by proclamation to be a public holiday throughout the State and in relation to a district or locality includes any day so appointed to be a public holiday in the district or locality specified in the proclamation: and whereas it appears to me, the Governor, expedient that the 14th day of September, One thousand nine hundred and seventy-two should be appointed a public holiday of Dalwallinu: Now, therefore, I, the Governor,

acting with the advice and consent of the Executiv Council do hereby appoint the 14th day of Sep tember, One thousand nine hundred and seventy two to be a public holiday in relation to the sai district of the Shire of Dalwallinu.

Given under my hand and the Public Seal c the said State, at Perth, this 23rd day c August, 1972.

By His Excellency's Command, A. W. BICKERTON

Acting Minister for Labour. GOD SAVE THE QUEEN ! ! !

Factories and Shops Act, 1963-1970.

PROCLAMATION

RN AUSTRALIA,)	By His Excellency Major-General Sir Dougl
TO WIT, j	Anthony Kendrew, Knight Commander of th
LAS KENDREW,	Most Distinguished Order of Saint Michael ar
Governor,	Saint George, Companion of the Most Honou
[L.S.]	able Order of the Bath, Commander of th
	Most Excellent Order of the British Empir-
	Companion of the Distinguished Service Orde
	Governor in and over the State of Wester
	Australia and its Dependencies in the Con
	monwealth of Australia.

F. and S. 477/50.

WESTE

DOUGL

WHEREAS it is provided (inter alia), by section 59 of the Factories and Shops Act, 1963-1970, tha the occupier of a factory shall allow to any perso the occupier of a factory shall allow to any perso employed in the factory a half holiday on an day proclaimed to be a half holiday in th district or locality in which the factory i situate and, by section 95 of that Act, tha every shop, except an exempted shop, privi-leged shop and small shop, shall be closed, and shopkeeper shall allow each shop assistant a hal-holiday on any day that is proclaimed to be a halholiday on any day that is proclaimed to be a hal holiday that is applicable to the area in which th holiday that is applicable to the area in which the shop is situate; and whereas it appears to me, the Governor, expedient that a half holiday should be proclaimed for the day and place hereinafte appearing: Now therefore I, the Governor, actin with the advice and consent of the Executiv Council do hereby proclaim Saturday, the 7th da of October, One Thousand Nine Hundred an Seventy Two from eight o'clock in the forenoon to one o'clock in the afternoon to be a half holida one o'clock in the afternoon to be a half holida within the municipal district of and applicable t the area of the Shire of Waroona.

Given under my hand and the Public Seal c the said State, at Perth, this 23rd day c August. 1972.

By His Excellency's Command,

A. W. BICKERTON Acting Minister for Labour.

GOD SAVE THE QUEEN ! ! !

AT a meeting of the Executive Council held in th Executive Council Chambers at Perth this 23r day of August, 1972, the following Orders in Counci were authorised to be issued:-

Constitution Act, 1889.

ORDER IN COUNCIL.

WHEREAS section 74 of the Constitution Act 1889, provides, *inter alia*, that the Governor in Council may vest in heads of Departments, or othe officers or persons within the State, power t make minor appointments; and whereas it is de sirable that power of appointment of persons em ployed in or about institutions, hostels and re serves under the control of the Minister for Com munity Welfare, should be vested in Keith Andrey Maine, the Director of the Department for Com munity Welfare: Now, therefore, His Excellency th Governor, by and with the advice of the Execu tive Council, hereby vests in the said Keith Andrey Maine, and any person appointed to act temporaril in his place, the power of appointment of person employed in or about institutions, hostels and re serves under the control of the Minister for Com munity Welfare and doth hereby revoke the pre vious vestment of Keith Andrew Maine as Directo of the Child Welfare Department.

> W. S. LONNIE, Clerk of the Council.

Child Welfare Act, 1947-1972.

ORDER IN COUNCIL.

WHEREAS by section 19(2)(a) of the Child Welfare Act, 1947-1972, it is provided that the Governor may appoint such persons, male or female, as he may think fit, to be members of any particular Children's Court and may determine the respective seniorities of such members; and whereas by section 19(1)(b)(ii) of the said Act, the Governor may amend, vary or revoke any such appointment: Now, therefore, His Excellency the Governor by and with the advice and consent of the Executive Council doth hereby appoint Margery Gertrude Bourke as a Member of the Children's Court at Mount Barker.

> W. S. LONNIE, Clerk of the Council.

Child Welfare Act, 1947-1972.

ORDER IN COUNCIL.

WHEREAS by section 19(2)(a) of the Child Welfare Act, 1947-1972, it is provided that the Governor may appoint such persons, male or female, as he may think fit, to be members of any particular Children's Court and may determine the respective seniorities of such members; and whereas by section 19(1)(b)(ii) of the said Act, the Governor may amend, vary or revoke any such appointment: Now, therefore, His Excellency the Governor by and with the advice and consent of the Executive Council doth hereby appoint the persons named in the schedule hereto to be Members of the Children's Court at the places mentioned:—

W. S. LONNIE, Clerk of the Council.

Clerk of the Council.

Schedule.

Onslow—Alec Francis Tucker. Port Hedland—Patricia June Nicholls.

Land Act, 1933-1971.

ORDERS IN COUNCIL.

WHEREAS by section 33 of the Land Act, 1933-1971, it is made lawful for the Governor to direct that any Reserve shall vest in and be held by any Municipality, Body Corporate, or other person or persons to be named in the order in trust for the like or other public purposes to be specified in such order; and whereas it is deemed expedient, as follows:—

Corres. 9873/12.—That Reserve No. 14522 should vest in and be held by the Minister of Water Supply, Sewerage and Drainage in trust for the purpose of "Water Supply (Public Works Department)".

Corres. 5399/14.—That Reserve No. 15782 should vest in and be held by the Minister of Water Supply, Sewerage and Drainage in trust for the purpose of "Water Supply".

Corres. 5404/48.—That Reserve No. 23633 should vest in and be held by the Minister for Works in trust for the purpose of "Water Supply".

Corres. 2791/69.—That Reserve No. 31502 should vest in and be held by the Shire of Northampton in trust for the purpose of "Rubbish Depot Site".

Corres. 4151/69.—That Reserve No. 31503 should vest in and be held by the Minister of Water Water Supply, Sewerage and Drainage in trust for the purpose of "Water Supply".

Corres. 1940/71.—That Reserve No. 31584 should vest in and be held by the City of Stirling in trust for the purpose of "Recreation".

Corres. 1999/69.—That Reserve No. 31592 should vest in and be held by the Shire of Ravensthorpe in trust for the purpose of "Oxidization Pond (Sanitary)". Corres. 4841/65.—That Reserve No. 31604 should vest in and be held by the Shire of Armadale-Kelmscott in trust for the purpose of "Recreation".

Corres. 1283/71.—That Reserve No. 31606 should vest in and be held by the Minister of Water Supply, Sewerage and Drainage in trust for the purpose of "Pumping Station Site".

Corres. 3474/69.—That Reserve No. 31614 should vest in and be held by the Western Australian Fire Brigades Board in trust for the purpose of "Fire Station Site".

Corres. 1551/69.—That Reserve No. 31615 should vest in and be held by the Shire of Laverton in trust for the purpose of "Shire Housing".

Corres. 2063/72.—That Reserve No. 31616 should vest in and be held by the Metropolitan Water Supply, Sewerage and Drainage Board in trust for the purpose of "Drainage".

Now, therefore, His Excellency the Governor, by and with the advice and consent of the Executive Council, doth hereby direct that the beforementioned Reserves shall vest in and be held by the abovementioned bodies in trust for the purposes aforesaid, subject nevertheless to the powers reserved to him by section 37 of the said Act.

W. S. LONNIE, Clerk of the Council.

Land Act, 1933-1971.

ORDERS IN COUNCIL.

WHEREAS by section 33 of the Land Act, 1933-1971, it is *inter alia* made lawful for the Governor to direct that any land reserved pursuant to the provisions of the Act shall be leased for the purpose for which the land is reserved as aforesaid, by Instrument of Lease in accordance with the form in the Fourth Schedule of the Act, to any person (as defined in the said section); and whereas it is expedient, as follows:—

Corres. 2940/65.—That Reserve No. 28125 (Hampton Location 86) shall be leased for a term of 2 years to the Commonwealth of Australia to be held in trust for the purpose of a "Remote Receiver Station Site" subject to the condition that should the Receiver Station at any time cease to be a Receiver Station the land will revert to the State.

Corres. 5049/01.—That Reserve No. 28550 (Ravensthorpe Lot 4) should, subject as aforesaid be granted in fee simple to the Western Australian Fire Brigades Board to be held in trust for "Fire Station Site".

Corres. 1164/65.—That Reserve No. 29271 (Derby Lot 656) should, subject as aforesaid be granted in fee simple to the Western Australian Fire Brigades Board to be held in trust for "Fire Station Site".

Corres. 3039/65.—That Reserve No. 29672 (Port Hedland Lot 1626) should, subject as aforesaid be granted in fee simple to the Western Australian Fire Brigades Board to be held in trust for "Fire Station Site".

Corres. 4245/69.—That Reserve No. 30915 (Dalwallinu Lot 536) should, subject as aforesaid be granted in fee simple to the Western Australian Fire Brigades Board to be held in trust for "Fire Brigade Purposes".

Now, therefore, His Excellency the Governor by and with the advice and consent of the Executive Council doth hereby direct that the beforementioned reserves shall be granted in fee simple to the aforesaid bodies, to be held in trust for the aforesaid purposes, subject to the condition that the land shall not be leased or mortgaged in whole or in part without the consent of the Governor.

> W. S. LONNIE, Clerk of the Council.

Land Act, 1933-1971.

ORDER IN COUNCIL.

Corres. 4291/65.

WHEREAS by section 33 of the Land Act, 1933-1971, it is made lawful for the Governor to direct that any Reserve shall vest in and be held by any Municipality, Body Corporate, or other person or persons to be named in the Order, in trust for any of the purposes set forth in section 29 of the said Act, or for the like or other public purposes to be specified in such Order and with power of subleasing; and whereas it is deemed expedient that Reserve No. 28327 should vest in and be held by the Shire of Kwinana in trust for the purpose of "Recreation (Basketball Courts)": Now, therefore, His Excellency the Governor, by and with the advice and consent of the Executive Council, doth hereby direct that the beforementioned Reserve shall vest in and be held by the Shire of Kwinana in trust for "Recreation (Basketball Courts)" with power to the said Shire of Kwinana subject to the approval in writing of the Minister for Lands being first obtained, to lease the whole or any portion of the said Reserve for any term not exceeding 21 years from the date of the lease subject nevertheless to the powers reserved to him by section 37 of the said Act.

(The previous Order in Council dated 3rd November, 1966 is hereby superseded.)

W. S. LONNIE, Clerk of the Council.

Forests Act, 1918.

ORDER IN COUNCIL.

Forests 1222/63; Lands 722/29.

WHEREAS by the Forests Act, 1918, it is provided that the Governor may by Order in Council dedicate any Crown lands as State Forests within the meaning and for the purpose of that Act: Now, therefore, His Excellency the Governor with the advice and consent of the Executive Council doth hereby dedicate the area described in the schedule hereto as an addition to State Forest No. 39 within the meaning and for the purposes of the said Act.

> W. S. LONNIE, Clerk of the Council.

Schedule.

An area of about 664 acres and 29 perches as comprised in Nelson Locations 5414, 5415, 9136, 9137, 9138 and 13077 (Public Plans 442 C/40 E.4., 454 B/40 E.1).

Metropolitan Water Supply, Sewerage, and

Drainage Act, 1909-1972.

Metropolitan Water Supply.

ORDER IN COUNCIL.

M.W.B. 581411/72.

WHEREAS by the Metropolitan Water Supply, Sewerage, and Drainage Act, 1909-1972, it is provided that, subject to the provisions of the Act, the Metropolitan Water Supply, Sewerage, and Drainage Board shall, with the approval of the Governor, have power to construct, provide and extend Water Works, Sewerage Works and Metropolitan Main Drainage Works; and whereas the preliminary requirements of the said Act have been complied with and plans, sections and estimates in respect of the works hereinafter mentioned have been submitted to and approved by the Governor in Council: Now, therefore, His Excellency the Governor by and with the advice and consent of the Executive Council, does hereby empower the Metropolitan Water Supply, Sewerage, and Drainage Board to undertake the construction of the following works under the said Act, namely:—

Shire of Wanneroo.

Mirrabooka High Level Area—High Level Tank, Pumping Station and Rising Main.

- (a) The construction of a high Level Tank
- (b) The construction of a Pumping Station
- (c) The construction of a thirty inch diameter Rising Main approximately one hundred and sixty feet in length, and shown on plar M.W.B. 11522.

This Order in Council shall take effect from the 1st day of September, 1972.

W. S. LONNIE, Clerk of the Executive Council.

Local Government Act, 1960-1971.

Shire of Roebourne.

Appointment of Commissioner.

ORDER IN COUNCIL.

L.G. 1107/70.

WHEREAS it is provided in section 31 of the Loca Government Act, 1960-1971, that where a municipality has no Council the Governor may, by Order appoint such person as he thinks fit to be a Commissioner of a Municipality; and whereas the Municipality of the Shire of Roebourne has no Council and whereas it is considered expedient to appoint a Commissioner to administer the affair of the district: Now, therefore, His Excellency the Governor, acting by and with the advice and consent of the Executive Council doth hereby appoint Walter George Klenk to be Commissioner of the Municipality of the Shire of Roebourne as fron 17th July, 1972.

W. S. LONNIE, Clerk of the Council.

Local Government Act, 1960-1971.

Shire of Roebourne.

Variation of Boundaries of the Townsite of Dampier.

ORDER IN COUNCIL.

L.G. 175/70.

WHEREAS it is enacted, *inter alia*, by section 68 of the Local Government Act, 1960-1971, tha the Governor may by Order vary the boundarie of a townsite; and whereas the Governor, pursuan to section 686 of that Act by Order in Counci made on the 9th June, 1972, and published in th *Government Gazette* on the 30th June, 1972, de clared a piece of land described in the schedule to that order to be a townsite having the name o Dampier: Now, therefore, His Excellency the Governor acting with the advice and consent o the power conferred by that section doth hereby vary the boundaries of the townsite of Dampier by adding thereto all that portion of land described in the schedule to this order.

W. S. LONNIE, Clerk of the Council.

Schedule.

All that portion of land comprising De Witt Location 38 as shown bordered in green on Land and Surveys Miscellaneous Plan 353, Sheet 1, and being the subject of Special Lease 3116/3907 Lands and Surveys Public Plan Dampier S.E 1:25,000.

Local Government Act. 1960-1971.

Shire of Wyndham-East Kimberley.

Declaration of Area for Differential Rating.

ORDER IN COUNCIL.

L.G. 516/63A.

HIS Excellency the Governor, acting by and with the advice and consent of the Executive Council, under the powers conferred by subsection (4) of section 548 of the Local Government Act, 1960-1971, doth hereby declare those portions of the district of the Shire of Wyndham-East Kimberley described in the schedule hereto as areas within which the Wyndham-East Kimberley Shire Council may impose, in respect of the rateable property therein, a greater rate than that which it imposes elsewhere in the district.

W. S. LONNIE, Clerk of the Council.

Schedule.

Technical Description.

Shire of Wyndham-East Kimberley—Differential Rating Area.

Corres. 2530/71.

All that portion of land bounded by lines starting from the westernmost corner of King Location 229 and extending generally northeasterly along northwestern boundaries of that location to the southwestern side of Ivanhoe Road; thence northwesterly along that side to the southeastern corner of Location 236; thence southwesterly and gen-erally northwesterly along boundaries of that location to the southeastern side of a surveyed One Chain Road passing along the northwestern boundary of Location 236 aforesaid; thence southwesterly along that side and northwesterly along the southwestern side of that road to the eastern-most corner of Location 221; thence southwesterly and northwesterly along boundaries of that location and northwesterly along boundaries of that location to the southern corner of Location 220; thence northwesterly along the southwestern boundary of that location and generally northwesterly along the southwestern boundaries of Location 219 to 205 to the western corner of the lastmentioned location; thence northeasterly along the north-western boundary of that location to its northern corner; thence northeasterly the westerner corner of corner; thence northerly to the western corner of Location 245; thence northerly and northeasterly along boundaries of that location and onwards to the northeastern side of Ivanhoe Road aforesaid; thence southeasterly along that side of the north-eastern side of Research Station Road; thence southeasterly along that side and northeasterly along the northwestern side of that road to the southwestern side of a surveyed Road passing along the southwestern boundary of Location 246, as shown on Lands and Surveys Diagram 71987; thence northwesterly along that side and north-easterly along the northwestern side of that road to the southwestern boundary of Location 246 aforesaid; thence northwesterly, northeasterly and southeasterly along boundaries of that location to southeasterly along boundaries of that location to the southern corner of Location 227 (Reserve 22609); thence generally northerly along eastern boundaries of that location to the southeastern boundary of Location 203; thence northeasterly along that boundary and onward to the north-eastern side of the Stock Route; thence northwesterly along that side to the southwestern corner of Location 254; thence northwesterly, northeasterly, southeasterly and again northeasterly along boundaries of that location to the southwestern boundary of the western severance of Location 256; thence northwesterly, northeasterly, again northwesterly and again northeasterly along boundaries of that severance to the southwestern side of Research Station Road aforesaid; thence northwesterly along that side and generally northeasterly along northwestern sides of that road to the northern side of Carlton Road; thence gener-ally easterly along that side to a point situate in prolongation southwesterly of the northwestern boundary of Location 269; thence northeasterly to and along that boundary and southeasterly along the northeastern boundary of that location and onward to the southeastern side of Yamandil Road; thence generally southwesterly along that side to the

northern side of a surveyed One Chain Road passing along the southern boundary of Location 290; thence easterly along that side to the southwestern corner of Location 290 aforesaid; thence northerly, easterly and southerly along boundaries of that location to the northern side of the surveyed One Chain Road aforesaid; thence easterly along that side to the southwestern corner of Location 291; thence northerly, northeasterly and southerly along boundaries of that location to the northern side of a surveyed Two Chain Drain Reserve; thence generally northeasterly along that side to a point situate in prolongation northwesterly of the north-eastern boundary of Location 283; thence southeasterly to and along that boundary and onward to the southeastern side of the Keep River Road; thence generally southwesterly along that side and onward to a northeastern boundary of Location easterly and northwesterly, generally southwesterly. easterly and northerly along boundaries of that location to the southern side of a surveyed Three Chain Drain Reserve; thence generally easterly and northeasterly along that side to a point situate in prolongation southwesterly of the southernmost northwestern boundary of the western severance of Location 282; thence northeasterly to and generally northeasterly, generally southeasterly and southerly along boundaries of that location to the northeastern corner of the eastern severance of Location 281; thence southerly and southeasterly along boundaries of that location and onward to the southern side of a surveyed Two Chain Drain Reserve; thence westerly along that side and generally southwesterly along southeastern sides of that reserve to the eastern corner of Location 253; thence southwesterly along the southeastern boundary of that location and onward to and along the southeastern boundary of Location 318 and onward to the western side of the Main Irrigation Channel Reserve; thence generally southerly along that side to the southernmost southeastern corner of Location 229 aforesaid; thence westerly and northerly along boundaries of that location to the southern corner of Location 317; thence northwesterly and northeasterly along boundaries of that location to a southwestern corner of Location 229 aforesaid; and thence northwesterly along a southwestern boundary of that location to the starting point. (Lands and Surveys Public Plan Kununurra Regional North and South.)

Premier's Department, Perth, 22nd August, 1972.

IT is hereby notified for public information that His Excellency the Governor has approved of the following temporary allocation of portfolios during the absence from the State of the Hon. C. J. Jamieson, M.L.A., from 17th September, 1972:—

The Honourable William Francis Willesee, M.L.C., to be Acting Minister for Works, Water Supplies, and Traffic Safety. W. S. LONNIE,

Premier's Department.

AUDIT ACT, 1904. (Section 33.)

The Treasury Perth, 9th August, 1972.

Tsy 257/72.

IS 257/12. IT is hereby published for general information that Messrs G. A. Albutt, R. D. Williams and I. T. Lewis have been appointed as Certifying Officers for Aboriginal Affairs Planning Authority from the 1st July, 1972.

Also the cancellation of the appointments of Messrs R. S. Thompson, J. B. Redfern as Certi-fying Officers for the Native Welfare Dapartment from the 30th June, 1972.

Tsy 672/46.

IT is hereby published for general information that Mr. R. J. Chapman has been appointed Certifying Officer and Authorising Officer for the Police Department as from the 7th August, 1972.

Tsy 293/55.

IT is hereby published for general information that the appointment of Mr. B. Hunt, as a Certifying Officer for the Western Australian Government Railways has been cancelled as from the 7th August, 1972.

Tsy 93/62.

IT is hereby published for general information that Mr. R. A. Gregory has been appointed as a Certifying Officer and Mr. D. G. Cahill has been appointed as an Authorising Officer for the Department of Development and Decentralization for the period 28th August, 1972, to the 15th September, 1972.

> K. J. TOWNSING, Under Treasurer.

AUDIT ACT, 1904.

Treasury Regulations.

The Treasury, Perth, 9th August, 1972.

Tsy 257/72.

IT is hereby published for general information that the Hon. Treasurer has approved of the appointment of Mr. R. D. Williams as a Receiver of Revenue for the Aboriginal Affairs Planning Authority as from the 1st July, 1972.

Also the cancellation of the appointment of Mr. R. S. Thompson as a Receiver of Revenue for the Native Welfare Department as from the 30th June, 1972.

Tsy 93/62.

IT is hereby published for general information that Mr. R. A. Gregory has been appointed as an Officer Empowered to Appoint for the Department of Industrial Development and Decentralization for the period 28th August to 15th of September, 1972.

Tsy 93/62.

IT is hereby published for general information that the Hon. Treasurer has approved the appointment of Mr. D. G. Cahill as a Receiver of Revenue for the Department of Industrial Development and Decentralization for the period 28th August to 15th September, 1972.

> K. J. TOWNSING, Under Treasurer.

LAND AGENTS ACT, 1921.

Application for Transfer of a License.

To the Court of Petty Sessions at Perth: I, GEOFFREY MARSHALL LAWRANCE, of 49 St. George's Terrace, Perth, hereby apply on behalf of a firm, Winslade & Lawrance, the partners of which are Geoffrey Marshall Lawrance and Jon Hague Lawrance, for the license currently issued to Geoffrey Marshall Lawrance on behalf of a firm, Winslade & Lawrance, to be transferred to me to carry on business as a Land Agent at 49 St. George's Terrace, Perth.

Dated the 16th day of August, 1972. G. M. LAWRANCE, Signature of Applicant (Transferee).

I, Geoffrey Marshall Lawrance, concur in this application.

G. M. LAWRANCE, Signature of Transferor.

Appointment of Hearing.

I hereby appoint the 22nd day of August, 1972, at 2.15 o'clock in the afternoon as the tighe for the hearing of the foregoing application at the Court of Petty Sessions at Perth.

Dated the 11th day of July, 1972.

T. MURPHY, Clerk of Petty Sessions.

Objection to the granting of the license may be served on the applicant and the Clerk of Petty Sessions at any time prior to seven days before the date appointed for the hearing.

Public Service Board, Perth, 30th August, 1972.

THE following promotions have been approved:-

H. B. Anderson, Library Assistant, Level 1, to be Assistant Librarian Grade 2, Level 2, Library Branch, Department of Agriculture, as from 1st September, 1972.

H. R. Highman, Clerk, C-IV Stores and Transport Section, to be Clerk Relieving, C-II-1, Clerical Branch, Department of Agriculture, as from 21st July, 1972.

R. J. Trigwell, Field Assistant, G-VI, General Services Branch, to be Field Technician Grade 2, G-II-1/4, Advisory Services Branch, Dairying Division, Department of Agriculture, as from 7th July, 1972.

W. J. Durey, Clerk, C-IV, Relieving Staff Branch, to be Clerk, C-II-1, Properties Branch, Department for Community Welfare, as from 23rd June, 1972.

B. M. Thomas, Secretary Stenographer, C-III-1/2, Clerical Branch, Department of Agriculture, to be Secretary Stenographer, C-III-1/2, Minister's Office, Department for Community Welfare, as from 19th May, 1972.

I. S. Collins, Trust Officer Grade 4, C-II-1/2, Group One Section, Trust Branch, to be Clerk Assistant, C-II-3, Accounts Branch Public Trust Office, Crown Law Department, as from 7th July, 1972.

E. Katuna-Rich, Clerk (Staff and Salaries), C-II-3, Administrative Division, State Taxation Department, to be Senior Clerk, C-II-4, Contingencies Section, Accounts Branch, Education Department, as from 16th June, 1972.

C. W. Connor, Accountant, C-II-10, Accounts Branch, Department of Lands and Surveys, to be Accountant, C-II-11 Accounts Branch, Education Department, as from 11st August, 1972.

L. J. Klau, Accounting Machinist, C-III-1, to be Accounting Machinist in Charge, C-III-3, Accounting Machinist's Section, Accounts Branch, Medical and Health Services, as from 18th August, 1972.

G. B. Arlow, Clerk, C-IV, Clerical Branch, Education Department, to be Clerk, C-II-1, Administrative Division, Department of Mines, as from 14th April, 1972.

B. D. Cook, Clerk, C-II-1, Applications and Enquiries Section, Revenue Branch, Metropolitan Water Supply Board, to be Cashier, C-II-2, Barrack Street Branch, Traffic Office, Police Department, as from 4th August, 1972.

D. E. Drysdale, Clerk, C-IV, Officers Attached, Crown Law Department, to be Clerk, C-II-1, Correspondence and Records Branch, Premier's Department, as from 21st July, 1972.

W. A. Riley, Senior Inspector, G-II-7, General Section, to be Deputy Chief Inspector, G-II-9, Inspection Health Act Branch, Public Health Department, as from 11th August, 1972.

D. R. P. Russ, Managing Clerk, C-II-4, Bridgetown, to be Managing Clerk, C-II-4/5, Narrogin, District Water Supply Offices, Public Works Department, as from 11th August, 1972.

M. La Bianca, Data Processing Operator, C-V. Processing Section, Data Processing Centre, Treasury Department, to be Supervisor, C-III-1, Statistical Section, Accounts and Policies Branch, State Government Insurance Office, as from 15th September, 1972. D. E. Taylor, Clerk, C-IV, to be Clerk, C-II-1, Motor Vehicle Policies Section, Accounts and Policies Branch, State Government Insurance Office, as from 18th August, 1972.

R. J. McLellan, Clerk, C-II-1, Collections Section, to be Clerk, C-II-2, Relieving Staff Section, Accounts Branch, State Housing Commission, as from 14th July, 1972.

J. D. Barlow, Senior Clerk, C-II-3, Accounts Section, Land Tax Branch, to be Senior Clerk, C-II-3/4, Administrative Division, State Taxation Department, as from 23rd June, 1972.

J. D. Hales, Clerk, C-IV, Rating Section, Revenue Branch, Metropolitan Water Supply Board, to be Clerk, C-II-1, Records Section, Administrative Division, State Taxation Department, as from 30th June, 1972.

THE following resignation has been accepted:— Name; Department; Date.

A. E. Brown; Treasury; 2/8/72.

THE following retirements have been approved:---

G. M. Denny Agriculture; 10/7/72.

J. D. Gillespie; Public Works; 6/10/72.

W. J. Littlejohn; State Housing; 26/9/72.

THE following appointments have been confirmed:—

Name; Position; Department; Date.

Anderson, Helen Brigid; Library Assistant Level 1; Agriculture; 7/2/72.

Fenny, Richard Edmund; Veterinary Surgeon, Grade 3, Level 1; Agriculture; 1/12/71.

Keleman, Karin Frances Margaret; Assistant, G-IX; Agriculture; 24/5/71.

Ripley, Jack; Rural Economist, Grade 3, Level 1; Agriculture; 5/7/71.

Roy, Narendra Nath; Adviser Grade 2, Level 2; Agriculture; 22/10/71.

Wade, Marilyn Patricia Anne; Clerk Typist, C-V; Agriculture; 17/1/72.

Fenner, John Hannan; Clerk, C-II-1; Chief Secretary's; 4/4/71.

Brain, Frank Peter; Clerk, C-IV; Community Welfare; 1/12/71.

Garratt, Gabrielle Roberta Marshall; District Officer, G-II-1/5; Community Welfare; 3/5/71.

Ridout, Joyce Audrey; Typist, C-V; Crown Law; 9/2/72.

Watkins, Clive Edward; Probation Officer, G-II-1/5; Crown Law; 6/9/71.

- Maloney, Julie Anne; Assistant, G-IX; Development and Decentralisation; 24/9/71.
- Bigsby, Pamela Jean; Assistant, G-IX; Education; 5/7/71.

Feeney, Agnes Cecilia; Typist, C-V; Education; 14/9/71.

Harris, Philip George; Clerk, C-IV; Education; 7/10/71.

Hewitt, Jo-Anne; Assistant, G-IX; Education; 21/6/71.

Jarvis, Robyn; Assistant, G-IX; Education; 7/2/72.

Phelan, Joan Elizabeth; Clerk Typist, C-V; Education; 24/3/71.

Pierce, Charles Alexander, Laboratory Assistant, G-X; Education; 9/3/72.

Rovedatti, Lilia; Accounting Machinist, C-V; Education; 25/1/72.

Anderson, Caroline Kathleen; Assistant, G-IX; Fisheries and Fauna; 10/2/72.

Hamdorf, Catherine Janet; Comptometrist, C-V; Forest; 21/12/71.

Harvey. Bruce Edwin; Forest Officer, Level 1; Forests; 21/7/71.

Rowlands, Wendy; Secretary Stenographer, C-III-1; Government Printing Office; 7/2/72. Baxter, Ethel Elizabeth; Typist, C-V; Government Stores; 24/1/72.

- Cerinich, Silvia Pauline; Assistant, G-IX; Labour; 15/11/71.
- Johnston, Patricia; Typist, C-V; Labour; 1/4/71.
- Wilcock, David Clive, Inspector, Grade 3, G-II-1/2; Labour; 28/2/72.
- Bowler, Peter Ronald; Drafting Assistant, G-XI; Lands and Surveys; 11/1/72.

Lawless, Gene Carl; Clerk, C-IV; Lands and Surveys; 1/12/71

Mason, John Edward; Clerk, C-IV; Lands and Surveys; 1/12/71.

Parkinson, Jan Patricia; Drafting Assistant, G-XII; Lands and Surveys; 29/3/71.

- Scott, William Frederick; General Assistant, G-VII-1; Lands and Surveys; 23/11/71.
- Mead, Patricia Joan; Assistant, G-IX; Local Government; 14/2/72.
- Spaapen, Peter John; Relieving Officer and Auditor and Inspector C-II-5/6; Local Government; 29/3/71.
- Webster, Elizabeth Anne Morton; Laboratory Attendant G-XIII; Medical; 1/2/72.

Drummond, Frances; Clinical Psychologist Level 1; Mental Health; 2/2/72.

- Ferguson, Williamina Banks; Assistant, G-IX; Mental Health; 2/3/71.
- Phillips, Joyce; Assistant, G-IX; Mental Health; 1/1/72.
- Beer, Paul Walter; Engineering Surveyor Grade 2; Metro. Water Board; 15/2/71.

Cole, Wilfred Archibald Stephen; Inspector, G-II-4; Metro. Water Board; 28/1/72.

- Fowler, Joyce Alexia; Typist, C-V; Metro. Water Board; 28/7/71.
- McClements, Joadi Lee; Assistant, G-IX; Metro. Water Board; 8/3/71.
- Neal, Patricia May; Assistant, G-IX; Metro. Water Board; 8/3/72.
- Nelson, Riley Thomas; Clerk, C-IV; Metro. Water Board; 9/12/70.
- Taylor, Elaine; Accounting Machinist C-V; Metro. Water Board; 26/10/71.
- Commander, Susan Jane; Geologist Grade 2, Level 1; Mines; 11/3/71.

Egan, Julie Anne; Typist. C-V; Mines; 1/2/72. Grey, Kathleen; Geologist, Level 1; Mines; 29/3/71.

- Loughton, Ross Howard; Draftsman, Level 1; Mines; 15/2/72.
- Marchant, Audrey Rose; Assistant, G-IX; Mines; 25/2/72.
- Bromilow, Melissa; Assistant, G-IX; Police; 11/2/72.
- Tanner, Julie Frances; Assistant, G-IX; Police; 4/2/72.
- Bell, Robert Roy; Assistant Operations Officer (Welfare) G-VII-1; Premier's; 5/8/71.
- Farrant, Stephen William; Clerk, C-IV; Premier's; 1/12/71.
- Beckett, Doreen; Clerk Typist, C-V; Corrections; 9/2/72.
- Black, Alexander Grant; Welfare Officer, G-II-1/4; Corrections; 19/5/71.
- Copeman, Ann; Social Worker, Level 3; Corrections; 28/2/72.
- Garman, Robert James; Clerk, C-IV; Corrections; 1/12/71.
- Le Faucher, Dorothy Margareta; Social Worker, Level 1; Corrections; 1/3/72.
- Mills, Stanley William; Superintendent, G-II-5; Corrections; 3/4/72.
- Wray, Dorothy Lynn; Social Worker, Level 2; Corrections; 1/3/72.
- Benari, John Roland; Meat Inspector, Grade 2, G-II-3/4; Public Health; 21/5/71.

[1 September, 1972.

Dunstan, Janet Anne; Laboratory Technologist, Level 1; Public Health; 1/12/71.

Elsegood, Noelle Christine; Typist, C-III-1; Public Health; 31/12/71. Griffiths, Walter John; Field Officer,

G-VII-1/3; Public Health; 25/10/71.

- Palmer, Viola Valentine; Typist, C-V; Public Health; 1/6/71.
- Hoare, Glenda Joyce; Typist, C-V; Public Service Board; 5/1/72.

Stevens, Geraldine Dorothy; Assistant, G-IX; Public Service Board; 14/1/72.

- Brand, Maxine Valmai; Assistant, G-IX; Public Works; 1/2/72.
- Cranny, Maria Theresa; Typist, C-V; Public Works; 28/6/71.
- Dam, Koop; Supervisor, G-II-4; Public Works; 19/4/71.

Eales, Annette Marie; Accounting Machinist, C-V; Public Works; 1/2/72.

Esslemont, John; Engineer Ship Surveyor, Level 1; Public Works; 6/9/71.

Howard, Eric David; General Assistant, G-VII-1; Public Works; 25/7/71.

Johnson, Geoffrey Robert; District Officer, G-II-3; Public Works; 30/4/71.

Jones, Lea Meredith; Assistant, G-IX; Public Works; 17/1/72.

Martin, Gary Alexander; Draftsman, Level 1; Public Works; 15/2/72.

Meredith, Eunice; Assistant, G-IX; Public Works; 28/6/71.

Mittra, Ernest; Clerk, C-IV; Public Works; 1/2/72.

Pizzey, Rosemary; Typist, C-V; Public Works; 1/11/71.

Scott, John William; Structural Draftsman, Level 1; Public Works; 15/2/72.

Strano, Angelo; Architect Grade 3, Level 1; Public Works; 1/12/71.

Stagoll, Linda Maree; Assistant, G-IX; State Government Insurance Office; 12/10/71.

Chin, Yau Tshin; Inspector, C-II-1/2; State Housing; 26/11/71.

Dodson, Michael Francis; Clerk, C-IV; State Housing; 8/2/72.

Dwyer, Diane-Sandra; Assistant, G-IX; State Housing; 30/7/71.

Guilfoyle, Francis George; Clerk, C-IV; State Housing; 8/2/72.

Hooper, Donald Graeme; Clerk, C-IV; State Housing; 23/12/71.

Job, Tasman Elliott; Draftsman, Level 1; State Housing; 1/12/71.

Vally, Vazir Ali; Clerk, C-IV; State Housing; 9/2/72.

Young, Julie Dawn; Assistant, G-IX State Housing; 5/1/72.

Hoyle, Ann Josephine; Machinist, C-V; State Taxation; 2/8/71.

Kendrick, Frank; Clerk, C-IV; State Taxation; 1/12/71.

Lawrance, Lionel Cecil; Valuer Grade 2, C-II-4/5; State Taxation; 4/10/71.

Mars, Kim David; Clerk, C-IV; State Taxation; 22/11/71.

McDiarmid, Jean; Drafting Assistant, G-XII; State Taxation; 2/11/71.

McLauchlan, Wayne John; Clerk, C-IV; State Taxation; 1/12/71.

- Sicari, Lucy Margaret; Typist, C-V; Tourist Development Authority; 5/1/72.
- Smith, Vicki Deborah; Typist, C-V; Tourist Development Authority; 31/12/71.

Tunstall, Dianne Joy; Typist, C-V; Tourist Development Authority; 13/12/71.

Armstrong, Karen; Typist, C-V; Town Planning; 17/1/72. Campbell, Alan Douglas; Clerk, C-IV; Treasury; 1/12/71.

Graham, Margaret; Assistant, G-IX; Treasury; 17/1/72.

Loney, Martin David; Clerk, C-IV; Treasury; 13/9/71.

THE following offices have been created:-

Item 01 1852, Veterinary Surgeon Grade 1, Level 3, Veterinary Services Branch, Animal Division, Department of Agriculture.

Item 10 1631, Clerk Typist (Derby), C-V, Field Division, Department for Community Welfare.

Item 17 0380, Assistant Divisional Forest Officer, Level 1, Professional Division, Forests Department.

Item 17 0390, Assistant Divisional Forest Officer, Level 1, Professional Division, Forests Department. Item 17 0400, Assistant Divisional Forest Officer,

Level 1, Professional Division, Forests Department. Item 20 0424, Clerk, C-IV, Records Section,

Clerical Branch, Department of Lands and Surveys. Item 20 1528, Clerk, Special Nominations, C-II-1, Immigration Branch Department of Lands and

Immigration Branch, Department of Lands and Surveys.

Item 23 2151, Clerk, C-IV, Explosives Branch, Department of Mines.

THE following offices have been abolished:----

Item 01 1840, Senior Veterinary Surgeon, Level 4, Veterinary Services Branch, Animal Division, Department of Agriculture.

Item 17 0155, Silviculturist, Level 2, Professional Division, Forests Department.

Item 17 0135, Working Plans Officer, Level 2, Professional Division, Forests Department.

Item 17 0144, Silviculturist, Level 2, Professional Division, Forests Department.

Item 20 0423, General Assistant, G-VII-1/3, Records Section, Clerical Branch, Department of Lands and Surveys.

Item 20 1400, Inspector, G-II-3/4, Inspections Section, Applications and Inspection Branch, Department of Lands and Surveys.

Item 20 1531, Clerk, Special Nominations, C-II-1/2, Immigration Branch, Department of Lands and Surveys.

Item 29 0315, Clerk, C-IV, Records Section, Correspondence and Records Branch, Administrative, Public Works Department.

Item 29 0320, Clerk, C-IV, Records Section, Correspondence and Records Branch, Administrative Division, Public Works Department.

Item 29 0325, Clerk, C-IV, Records Section, Correspondence and Records Branch, Administrative Division, Public Works Department.

THE title and/or classification of the following offices has been amended:—

Item 01 7230, Vacant, Irrigation and Drainage Branch, Soils Division, Department of Agriculture, amended from Field Assistant, Kununurra, G-VI to Field Technician, Grade 2, Kununurra, G-II-1/4, with effect from 18th August, 1972.

Item 06 0070, occupied by Miss H. G. Sharpe, Astronomical Services, Chief Secretary's Department, amended from Typist, C-V to Clerk Typist, C-III-1, with effect from 1st August, 1972.

Mrs. D. Grooters, Officers Attached List, Department of Mines, amended from Clerk Typist, C-V to Clerk, C-IV, with effect from 23rd June, 1972.

Item 08 0120, occupied by Mr. W. H. Moyle, Occupational Health Branch, Professional Division, Public Health Department, amended from Inspector Grade 1, G-II-6 to Senior Inspector, G-II-7, with effect from 21st July, 1972.

Item 19 0314, occupied by Mr. A. C. Rose, Scaffolding Branch, Department of Labour, amended from Inspector Grade 2, G-II-3, to Inspector Grade 1, G-II-4/5, with effect from 28th July, 1972.

Item 29 2390, occupied by Mr. W. E. Cooper, Collie District Office, District Water Supply Office, Accounting Division, Public Works Department, amended from Clerk in Charge, C-II-3 to Managing Clerk, C-II-4, with effect from 25th August, 1972. Item 35 3400, occupied by Mr. D. W. McCarthy, Data Processing Centre, Treasury Department, amended from Executive Officer, A-I-3 to Director, A-I-5, with effect from 25th August, 1972.

Item 01 2052, Laboratory Assistant, Vacant, Animal Husbandry Section, Animal Division, Department of Agriculture, amended from G-VIII to G-X, with effect from 4th August, 1972.

Item 07 2400, C-II-3, Staff Section, Accounts Branch Medical and Health Services, amended. from Clerk Salaries to Staff Clerk, with effect from 23rd June, 1972.

Mr. C. J. Sturmer, Clerk, Officers Attached List, Public Works Department, amended from C-IV to C-II-1, with effect from 4th April, 1969.

Item 33 2140, Returns Officer, occupied by Mr. W. J. Lightbody, Stamp Duties Division, State Taxation Department, amended from C-II-7 to C-II-8, with effect from 22nd August, 1972.

Ex. Co. No. 2424.

IT is hereby notified for public information that His Excellency the Governor in Executive Council has been pleased to declare under the provisions of subsection (1) of section 18 of the Public Service Act, 1904-72, that the office of Director of Community Welfare, Department for Community Welfare and each officer from time to time appointed to such office shall be included in the Special Division of the Public Service, with effect from 1st July, 1972. HIS Excellency the Governor in Executive Council has appointed the following days to be Public Service Holidays at the places specified in lieu of the holiday granted in the metropolitan area for the Royal Agricultural Show held at Claremont:—

- Thursday, 31st August, 1972—Geraldton Sunshine Festival.
 - Monday, 21st August, 1972—Kununurra Race Day.
 - Friday, 8th September, 1972—Merredin Show Day.
 - Monday, 4th September, 1972—Wyndham Race Day.

Friday, 13th October 1972—Narrogin Agricultural Show.

R. H. DOIG, Chairman, Public Service Board.

PUBLIC SERVICE ACT, 1904-1972.

DETERMINATION

PURSUANT to section 19 of the Public Service Act, 1904-72, the Public Service Board hereby determines that the level and salary rate of the Office of Director of Community Welfare shall be Level 3, \$18,176 gross per annum with effect from 1st July, 1972, with an increase to \$19,750 gross per annum from 28th July, 1972, by the determination of the same date.

> R. H. DOIG, Chairman, Public Service Board.

VACANCIES IN THE PUBLIC SERVICE

Department	Position	Class	Gross Salary	Date Returnable
				1972
Agriculture	Clerk, Administrative Division (Item 01 0050)	C–II–2	\$5,500-\$5, 6 99	8th September
Chief Secretary's	Secretary/Stenographer, Administrative Division (Item 03 0025)	C–III–1	\$4,237-\$4,366	do.
Community Welfare	Divisional Assistant, Field Division (Item 10 1462)	G-II-1/2	\$5,038-\$5, 6 46	do.
Fisheries and Fauna	Clerk, Clerical Branch (Item 16 0165)	C-II-2	\$5,500-\$5,699	do.
Forests	Administrative Assistant, Clerical Branch (Item 17 0985)	Č–II–5	\$6,823-\$7,054	do.
Labour	Typist, Industrial Registrar's Office (Item 19 0595)	C-III-1	\$4,237-\$4,366	do.
Local Government	Clerk, Inspection Branch (Item 21 0515)	C–II–1	\$5,103-\$5,302	do.
Medical and Health Services	Clerk, Market Depot, Accounts Branch (Item 07 2775)	C-II-2	\$5,500-\$5,699	do.
Medical and Health Services	Clerk, Hospitals Collection Service, Accounts Branch (Item 07 2210)	C–II–1	\$5,103-\$5,302	do.
Metropolitan Water Supply	Clerk, Administrative Division (Item 22 0036)	C-11-2	\$5,500-\$5,699	do.
Police	Clerk Relieving, Relieving Staff Section, Clerical Branch (Item 25 0485)	C-II-1	\$5,103-\$5,302	do.
Electoral	Registrar (Item 15 0100)	C–II–2	\$5,500-\$5,699	do.
Electoral	Registrar Relieving (Item 15 0128)	C–II–2	\$5,500-\$5,699	do.
Agriculture	Field Assistant, Avondale Research Station, Wheat and Sheep Division (Item 01 6290) (a) (k) (l)	G-VI	\$2,212 (17 yrs) -\$4,845	do.
Metro. Water Supply Board	General Assistant, Survey Drafting Section, Engineering Design Branch, Engineering Division (Item 22 7395) (a) (j)	G-VII-1/2	\$3,732 (21 yrs) \$4,533	do.
Public Works	Plumbing Designer Plumbing Service Sec- tion, Services Branch, Architectural Div-	G-II-2/3	\$5,441-\$6,076	do.
Mental Health Services (3 positions)	ision (Item 29 7214) (a) (m) Clinical Psychologist, Grade 2, Professional Division (a) (d) (i)	Level 1	\$7,778-\$8, 36 2	do.
Mental Health Services (2 positions)	Psychologist, Grade 2, Irrabeena Clinic and Pyrton Centre (a) (h) (i)	Level 1	\$4,960-\$7,590	do.
Medical Department	Administrative Officer Planning, Mainten- tenance and Supply, Administrative Division (Item 07 0021)	A–I–2	\$11,392	do.

VACANCIES IN THE PUBLIC SERVICE-continued

Department	Position	Class	Gross Salary	Date Returnable	
Agriculture	Secretary Stenographer, Clerical Branch	C-III-1/2	\$4,237-\$4,624	1972 15th September	
Agriculture	(Item 01/0540) Field Technician Grade 2	G-II-1/2	\$5,038-\$6,533	do.	
-g	OR Field Assistant (Esperance), Research	OR G-VI	OR \$2,212 (17 years)-	do.	
	Station, Wheat and Sheep Division (Item 01/6355) (a) (f)		\$4,845		
Agriculture	Field Technician Grade 2	G-II-1/4 OR	\$5,038-\$6,533 OR	do.	
	Field Assistant (Derby), Rangeland Manage- ment Branch, Soils Division (Item 01/	G-VI	\$2,212 (17 years)- \$4,845 (e)	do.	
Agriculture	6599) (a) (f) (g) Field Assistant, Chapman Research Station, Wheat and Sheep Division (Item 01/6325)	G-VI	\$2,212 (17 years)- \$4,845	do.	
Agriculture	(a) (q) Field Assistant, Badgingarra Research Station Wheat and Sheep Division (Item 01/6425) (a) (p) (q)	G-VI	\$2,212 (17 years) - \$4,845	do.	
Frown Law	Chief Trust Officer, Trust Branch (Item $12/0120$)	CII10	\$9,591-\$9,881	do.	
Education	Senior Clerical Assistant, Staff Section,	C-III-1	\$4,237-\$4,366	do.	
Education	Clerical Branch (Item 14/1341) Senior Clerk, Staff Section, Clerical Branch	C-II-5	\$6,823-\$7,054	do.	
Labour	(Item 14/1301) Typist, Industrial Registrar's Office (Item	C-III-1	\$4,237-\$4,366	do.	
Medical	19/0605) Accounting Machinist, Accounting Machin-	CIII1	\$4,237-\$4,366	do.	
معرب المعربين المعربين المعربين	ists Section Accounts Branch (Item 07/ 2620)				
Metropolitan Water Supply (2 positions)	 Designing Engineer, Sewerage Design Section, Engineering Design Branch, Engineering Division (Items 22/7010, 22/7014) (a) (v) 	Level 1	\$5,224-\$7,590	do.	
Metropolitan Water Supply	(a) (b) Drafting Assistant, Services Section, En- gineering Design Branch, Engineering Division (Item 22/7636) (a) (o)	G-XI	\$4,119-\$5,646	do.	
detropolitan Water Supply	Senior Accounting Machinist, Accounting Machinists Section, Revenue Branch, Accounts Division (Item 22/2630)	C–III–2	\$4,495-\$4,624	do.	
Mines	Technical Officer, Grade 3, Clerical and Technical Branch, Survey and Mapping Division (Item 23/6018) (a) (a)	G-11-1	\$5,038-\$5,237	do.	
Public Works	Senior Clerk, Fremantle, Harbours and Rivers Branch (Item 29/4925)	C-II-3	\$5,914-\$6,129	do.	
Public Works	Structural Engineer, Structural Engineering Design and Construction Section, Engin- eering Branch, Architectural Division	Level 2	\$8,156 - \$8,997	do.	
Public Works	(Item 29/8435) Structural Engineer, Structural Engineering Design and Construction Section, Engin- eering Branch, Architectural Division	Level 3	\$9,447-\$10,778	do.	
Public Works	(Item 29/8423) Structural Engineer, Structural Engineering Design and Construction Section, Engin- eering Branch, Architectural Division (Iture 20 (2020)	Level 4	\$11,375-\$12,082	do.	
Public Works	(Item 29/8422) Supervisor, Construction Major Hydraulic Undertakings Branch, Engineering Divi- sion (Item 29/5085) (a) (s) (t)	G-II-4	\$6,301-\$6,533	do.	
State Government Insurance Office	Clerk, Employers Indemnity and Students Accident Section, Accounts and Policies Branch (Item 31/2260)	C–II–1	\$5,103-\$5,302	do.	
State Taxation	Clerk, Assessing Section, Clerical Branch, Land Tax Division (Item 33/1020)	C-II-1/2	\$5,103-\$5,699	do.	
state Taxation	Senior Clerk, Records Section, Clerical	C-II-3	\$5,914-\$6,129	do.	
state Taxation	Branch Land Tax Division (Item 33/1200) Senior Clerk, Accounts Branch, Land Tax Division (Item 22/1405)	CII3	\$5,914-\$6,129	do.	
Corrections (2 positions)	Division (Item 33/1405) Clinical Psychologist, Grade 2, Psychology and Research Section, Treatment and Training Branch (Items 05/0037, 05/0039)	Level 1	\$7,778-\$8,362	do.	
reasury	(a) (b) (c) Research Officer, Grade 1, Research Section, Research and Budgeting Branch (Item	CII-8	\$8,537-\$8,785	do.	
'reasury	35/0250) Research Officer, Grade 2, Research Section, Research and Budgeting Branch (Item	C–II -5/6	\$6,823-\$7,548	do.	
'reasury	35/0272) Senior Finance Officer, Industry and Trans- port Section, General Finance Branch	C-II–10	\$9,591-\$9,881	do.	
roasury	(Item 35/0340) Senior Finance Officer, Budgeting Section, Research and Budgeting Branch (Item 25 (200)	C-II-10	\$9,591-\$9,881	do.	
Freasury	35/0200) Administrative Officer, Budgeting Section, Research and Budgeting Branch (Item 35/0150)	A-I-3	\$11,929	do.	

VACANCIES IN THE PUBLIC SERVICE-continued

The possession of, or progress towards, an appropriate tertiary level academic qualification will be considered a factor, increasing in importance with the level of classification, when determining efficiency of applicants in the Clerical Division. (a) Applications also called outside the Service under section 24.

(b) Must have a Master of Psychology (Clinical) degree from the University of W.A., or any other qualification approved as equivalent.

(c) GENERAL:

Further information available from:

Clinical Psychologist,

Department of Corrections

606 Murray Street WEST PERTH 6005

(d) Applicants must have a Masters Degree in Clinical Psychology from the University of Western Australia or qualifications deemed equivalent.

(e) District allowance of \$751 per annum married man and \$375.50 per annum single man.

(f) TECHNICIAN: Diploma of recognised agricultural college or approved equivalent. Considerable experience essential. ASSISTANT: Junior Certificate in five subjects including English and Mathematics A with Science subjects desirable.

Preference for Leaving Certificate or Diploma of a recognised agricultural college. Allowance paid for Diploma and promotion to Field Technician dependent on satisfactory service and possession of a Diploma or approved equivalent. (a) ACCOMMODATION: Married accommodation is available on a rental basis: alternatively single accommodation

(g) ACCOMMODATION: Married accommodation is available on a rental basis; alternatively single accommodation is available.

 (\hbar) Applicants must possess a Bachelor of Psychology Degree from the University of Western Australia or qualifications deemed equivalent.

(i) Appointees may be required to serve in any hospital, clinic or facility of the Service, but where possible individual preferences will be taken into account (all units are within the Metropolitan area).

Further details may be obtained from the Principal Clinical Psychologist, 3 Havelock Street, West Perth, Western Australia, 6005.

(j) Preference will be given to a more mature applicant with knowledge of general office rontine.

(k) Junior Certificate, including English and Mathematics A, with science subjects desirable. Preference for Leaving Certificate or Diploma of a recognised Agricultural College. Allowance paid for Diploma and promotion to Field Technician dependent on satisfactory service and possession of a Diploma or approved equivalent.

(1) ACCOMMODATION: Single quarters available at the Research Station.

(m) Must be licensed plumber with the Metropolitan Water Supply Board or equivalent. Design and Drafting experience in plumbing service layouts for sewerage and sanitary plumbing, water and gas services, septic tank designs, stormwater and effluent disposal, is essential

(o) Applicants must be aged 21 years or over with Junior Certificate in six subjects including English, Mathematics A, Mathematics B and Drawing or an acceptable trade qualification, plus at least two years' relevant practical drawing office experience.

(p) Junior Certificate, including Euglish and Mathematics A, with science subjects desirable. Preference for Leaving Certificate or Diploma of a recognised Agricultural College. Allowance paid for Diploma, and promotion to Field Technician dependent on satisfactory service and possession of a Diploma or approved equivalent.

(q) ACCOMMODATION: Single quarters available at the Research Station.

(s) Wide experience in the construction of dams, irrigation works and water supply installations by both day labour and contract.

(t) LOCATION: Anywhere in Western Australia.

(u) Must be experienced Camera Operator in line and half tone techniques and associated processes. Preference would be given to a person with a Certificate in Photography or prepared to study at the Mt. Lawley Technical College for such a certificate.

(v) University degree or Associateship in Civil Engineering or equivalent. Preference given to applicants with several years' experience in Sewerage Works design.

Applications are called under section 34 of the Public Service Act, 1904-1972, and are to be addressed to the Chairman, Public Service Board, and should be made on the prescribed form, obtainable from the offices of the various Permanent Heads of Departments.

1st September, 1972

R. H. DOIG, Chairman, Public Service Board.

Crown Law Department, Perth, 23rd August, 1972.

HIS Excellency the Governor in Executive Council, acting under the provisions of section 13(1) of the Local Courts Act, 1904-1970, has been pleased to appoint John Denovan Lawson to be Assistant Clerk of the Local Court at Northam.

> W. J. ROBINSON, Under Secretary for Law.

Crown Law Department, Perth, 23rd August, 1972.

THE Honourable Attorney General, acting under the provisions of section 25A of the Justices Act, 1902-1972, has been pleased to appoint John Denovan Lawson as a clerk of petty sessions for the Avon magisterial district at Northam.

> W. J. ROBINSON, Under Secretary for Law.

Crown Law Department, Perth, 23rd August, 1972.

HIS Excellency the Governor in Executive Council, under section 6 of the Legal Contribution Trust Act, 1967-1972, has been pleased to appoint, on the nomination of Law Society of Western Australia and in place of Alkin Robert Alexander Wallace, Thomas Anthony Sholl Davy, of 36 Irvine Street, Peppermint Grove, Solicitor, as a deputy, to act in the office of trustee of the Legal Contribution Trust, in the absence of Frank Ackland, a trustee of the Legal Contribution Trust.

> W. J. ROBINSON, Under Secretary for Law.

OFFENDERS PROBATION AND PAROLE ACT, 1963-1971.

Crown Law Department, Perth, 23rd August, 1972.

HIS Excellency the Governor, acting with the advice and consent of Executive Council, has been pleased under the provisions of the Offenders Probation and Parole Act, 1963-1971, to appoint the holders for the time being of the offices of the District Officer and Social Work Supervisor of the Department for Community Welfare at—

Albany; Broome; Bunbury; Carnarvon; Collie; Derby; Esperance; Fitzroy Crossing; Geraldton; Gnowangerup; Halls Creek; Kalgoorlie; Katanning; Kellerberrin; Kununurra; Laverton; Leonora; Manjimup; Marble Bar; Meekatharra; Moora; Mullewa; Mount Magnet; Narrogin; Northam; Onslow; Paraburdoo; Port Hedland; Roebourne; Warburton Ranges and Wyndham,

to be honorary probation officers and honorary parole officers, each for the district or locality of their respective offices.

> W. J. ROBINSON, Under Secretary for Law.

Crown Law Department, Perth, 23rd August, 1972.

HIS Excellency the Governor in Executive Council, acting under the provisions of section 10 of the Stipendiary Magistrates Act, 1957-1965, has been pleased to revoke the assignment to Hilary Joseph Ryan, stipendiary magistrate, by Executive Council Minute No. 2378 dated the 9th October, 1968, and to assign to him the following:—

Local Courts—Perth, Fremantle, Midland, Pinjarra, Mandurah and Rockingham.

Magisterial Districts—Perth and Fremantle. Courts of Petty Sessions—Pinjarra and Mandurah.

> W. J. ROBINSON, Under Secretary for Law.

Crown Law Department, Perth, 30th August, 1972.

THE Hon. Attorney General has appointed Sergeant Frederick Edward Wass as Bailiff of the Southern Cross Local Court as from the 7th August, 1972, vice Sergeant Duberly, transferred.

> W. J. ROBINSON, Under Secretary for Law.

Crown Law Department, Perth, 30th August, 1972.

THE Hon. Attorney General has appointed Senior Constable Leslie Andrew McMillan—

- (a) pursuant to section 13(2) of the Local Courts Act, 1904-1970, as Clerk of the Local Court at Wyalkatchem;
- (b) as Bailiff of the Wyalkatchem Local Court, and
- (c) pursuant to section 25A of the Justices Act, 1902-1972, as clerk of petty sessions for the Avon magisterial district at Wyalkatchem

as from the 14th August, 1972, vice Sergeant E. J. Tuckey, transferred.

W. J. ROBINSON, Under Secretary for Law.

Crown Law Department, Perth, 30th August, 1972.

THE Hon. Attorney General has appointed Sergeant Edward William Joseph Hearnden—

- (a) pursuant to section 13 (2) of the Local Courts Act, 1904-1970, as Clerk of the Local Court at Ravensthorpe;
- (b) as Bailiff of the Ravensthorpe Local Court; and

(c) pursuant to section 25A of the Justices Act, 1902-1972, as clerk of petty sessions for the Stirling magisterial district at Ravensthorpe,

as from the 18th August, 1972, vice Sergeant P. Brennan and pending a permanent appointment.

W. J. ROBINSON, Under Secretary for Law.

Crown Law Department, Perth, 29th August, 1972.

THE Hon. Attorney General has appointed Sergeant Kevin Thomas John Kent—

- (a) pursuant to section 13 (2) of the Local Courts Act, 1904-1970, as Clerk of the Local Court at Mullewa,
- (b) pursuant to section 25A of the Justices Act, 1902-1968, as clerk of petty sessions for the Geraldton magisterial district at Mullewa,

on and from the 4th September, 1972, vice R. R. Ambrose, transferred.

W. J. ROBINSON, Under Secretary for Law.

Crown Law Department, Perth, 30th August, 1972.

THE Hon. Attorney General has appointed the following persons as Commissioners for Declarations under the Declarations and Attestations Act, 1913-1962:---

Byfield, Noel Herbert—Wembley. Chadwick, Raymond Harry—Dalkeith. Ginn, Alfred Charles—Morley. Knezovic, Charlie Harold—Caversham. Loury, Trevor Robert—Nedlands. Morgan, Malcolm—Wembley Downs.

Morley, Theodore Richard-City Beach.

O'Rourke, Rory James—Trigg.

Patison, Norman David Winton-North Dianella.

> W. J. ROBINSON, Under Secretary for Law.

HOSPITALS ACT, 1927-1972.

Medical Department, Perth, 23rd August, 1972.

AC 1.9.

HIS Excellency the Governor in Executive Council has been pleased to appoint under the provisions of the Hospitals Act 1927-1972 the following to be members of the Alfred Carson Hospital Board of Management for a period of one year ending 31st July, 1973:—

Doctors D. L. Gordon and N. K. Dougan, Messrs. J. D. Mercer, H. Greig and A. A. Lewis.

H. R. SMITH, Director of Administration, Medical and Health Services.

HOSPITALS ACT, 1927-1972.

Medical Department, Perth, 23rd August, 1972.

BO 1.9.

HIS Excellency the Governor in Executive Council has been pleased to appoint under the provisions of the Hospitals Act 1927-1972 the following to be members of the Brookton Hospital Board of Management for a period of two years ending 31st July, 1974:—

Messrs. N. J. McCabe, S. J. Langley, C. W. Chittleborough and J. Matthews.

H. R. SMITH, Director of Administration, Medical and Health Services.

HOSPITALS ACT, 1927-1972.

Medical Department, Perth, 23rd August, 1972.

BK 1.9.

HIS Excellency the Governor in Executive Council has been pleased to appoint under the provisions of the Hospitals Act 1927-1972 the following as members of the Bruce Rock Memorial Hospital Board of Management:-

- Messrs. S. A. Garbellini and C. H. Butcher for a period of three years ending 31st July, 1975.
- (2) Mr. J. B. Muntz for a period of one year ending 31st July, 1973.

H. R. SMITH, Director of Administration, Medical and Health Services.

HOSPITALS ACT, 1927-1972.

Medical Department, Perth, 23rd August, 1972.

M. 5594/58.

HIS Excellency the Governor in Executive Council has been pleased to appoint under the provisions of the Hospitals Act 1927-1972 the following to be members of the Gnowangerup Hospital Board of Management for the periods stated:-

(a) Two years ending 31st July, 1974-

Messrs. R. A. Child; A. H. Stewart; Fr. B. Dwyer and Mrs. F. V. Bungey.

(b) Mr. F. C. Lloyd, for the period ending 31st July, 1973, vice Mr. G. W. D. Peet, resigned.

H. R. SMITH, Director of Administration, Medical and Health Services.

HOSPITALS ACT, 1927-1972.

Medical Department, Perth, 23rd August, 1972.

M.5695/70.

HIS Excellency the Governor in Executive Council has been pleased to appoint under the provisions of the Hospitals Act 1927-1972 the following to be members of the Harvey District Hospital Board of Management for a period of one year ending 31st Julv. 1973:-

Messrs. S. G. Byrd, W. J. Crews, O. Gerschow, N. Giblett, R. Hanks, L. G. Knight, R. Kronberger, H. Patroni, D. G. Roennfeldt, A. Smith, F. Stanford, Mesdames J. E. Giblett and N. Topham.

H. R. SMITH, Director of Administration, Medical and Health Services.

HOSPITALS ACT, 1927-1972.

Medical Department, Perth, 23rd August, 1972.

M.6663/62.

HIS Excellency the Governor in Executive Council has been pleased to appoint under the provisions of the Hospitals Act 1927-1972 the following persons as members of the Kojonup District Hospital Board of Management for a period of one year ending 31st July, 1973:-

Messrs. G. Church, P. Webb, G. Jeffs, B. Thorn, F. W. McKee, D. Carr, Mesdames K. Kelly, B. Philipps and S. Kelly.

H. R. SMITH. Director of Administration, Medical and Health Services.

HOSPITALS ACT, 1927-1972. Medical Department, Perth, 23rd August, 1972.

M.5580/58.

HIS Excellency the Governor in Executive Council has been pleased to appoint under the provisions of the Hospitals Act 1927-1972 the following persons as members of the Kondinin Hospital Board of Management for a period of three years ending 31st July, 1975:-

Messrs. D. F. Repacholi, J. Tozer, R. A. Gibb and J. D. White.

H. R. SMITH, Director of Administration, Medical and Health Services.

HOSPITALS ACT, 1927-1972. Medical Department, Perth, 23rd August, 1972.

M.5591/58.

M.5775/60.

HIS Excellency the Governor in Executive Council has been pleased to appoint under the provisions of the Hospitals Act 1927-1972, the following to be members of the Moora District Hospital Board of Management for a period of two years ending 31st July, 1974:-

Mr. T. R. Matthews, Mesdames R. M. Adams, H. Tonkin and P. M. Green.

H. R. SMITH, Director of Administration, Medical and Health Services.

HOSPITALS ACT, 1927-1972. Medical Department, Perth, 23rd August, 1972.

HIS Excellency the Governor in Executive Council has been pleased to appoint under the provisions of the Hospitals Act 1927-1972, the following persons as members of the Morawa District Hospital Board of Management for a period of one year ending 31st July, 1973:-

Messrs. A. Balla, P. Baxter, L. J. Broad, D. Canning, G. Carslake, C. Catto, M. Lowry, A. Roach and R. Shem.

H. R. SMITH, Director of Administration, Medical and Health Services.

HOSPITALS ACT, 1927-1972.

Medical Department, Perth, 23rd August, 1972.

M.5503/61.

HIS Excellency the Governor in Executive Council has been pleased to appoint under the provisions of the Hospitals Act 1927-1972, the following persons to be members of the Mullewa District Hospital Board of Management for a period of one year ending 31st July, 1973:----

Messrs. T. J. Harken, L. A. Ullrich, G. S. Eves, W. Jamieson, M. J. O'Brien, Monsignor E. Bryan and Mrs. E. Whitehurst. H. R. SMITH, Director of Administration, Medical and Health Services.

HOSPITALS ACT, 1927-1972.

Medical Department, Perth, 23rd August, 1972.

M.5617/58.

HIS Excellency the Governor in Executive Council has been pleased to appoint under the provisions of the Hospitals Act 1927-1972, the following persons as members of the North Midlands Dis-trict Hospital Board of Management, Three Springs for a period of three years ending 31st July, 1975:-Messrs. G. Lane, P. L. Millard, H. E. Morgan

and K. Stokes.

H. R. SMITH, Director of Administration, Medical and Health Services.

HOSPITALS ACT, 1927-1972.

Medical Department, Perth, 23rd August, 1972.

M.5339/58.

HIS Excellency the Governor in Executive Council has been pleased to appoint under the provisions of the Hospitals Act 1927-1972, the following to be members of the Pingelly District Hospital Board of Management for a period of two years ending 31st July, 1974:—

Messrs. E. O. Lange, G. Blechynden, D. D. Smith and Mrs. B. Page.

H. R. SMITH, Director of Administration, Medical and Health Services.

HOSPITALS ACT, 1927-1972.

Medical Department, Perth, 23rd August, 1972.

M.5588/58.

HIS Excellency the Governor in Executive Council has been pleased to appoint under the provisions of the Hospitals Act 1927-1972, the following to be members of the Plantagenet District Hospital Board of Management, Mt. Barker, for the period of two years ending 31st July, 1974:—

Mrs. M. Beech, Messrs. W. H. Berliner, R. H. Pickles and J. S. Weir.

H. R. SMITH, Director of Administration, Medical and Health Services.

HOSPITALS ACT, 1927-1972.

Medical Department, Perth, 23rd August, 1972.

BU 1.9.

HIS Excellency the Governor in Executive Council has been pleased to appoint under the provisions of the Hospitals Act 1927-1972, the following persons as members of the Upper Blackwood Soldiers' Memorial Hospital Board of Management, Boyup Brook, for a period of one year ending 31st July, 1973:—

Messrs. J. L. Watkins, K. E. Miller, K. Hales, J. A. Piper, G. D. Miller, G. A. Lodge, W. A. Treloar, D. H. A. Levingston and Mrs. C. A. Moulton.

H. R. SMITH, Director of Administration, Medical and Health Services.

HOSPITALS ACT, 1927-1972. Medical Department,

Perth, 23rd August, 1972.

M.5856/57.

HIS Excellency the Governor in Executive Council has been pleased to appoint under the provisions of the Hospitals Act 1927-1972, the following to be members of the Wickepin District War Memorial Hospital Board of Management for the periods stated:—

- (a) Three years ending 31st July, 1975.
 Messrs, K. Bailey, P. Nicholas, J. Astbury and Mrs. D. Fleay.
- (b) Mr. W. Coxon for the period ending 31st July, 1973, vice Mrs. E. McCombe, resigned.

H. R. SMITH, Director of Administration, Medical and Health Services.

TRAFFIC ACT, 1919-1972.

Vehicle Standards Regulations, 1965.

Direction No. 5

I, JOHN DOLAN, being the Minister of the Crown for the time being charged with the administration of the Traffic Act, 1919-1972, acting pursuant to regulation 1101 (4) of the Vehicle Standards Regulations 1965, and regulation 1610 of the Road Traffic Code, 1965, give a general direction that clause 3 of Direction No. 4 published in the Government Gazette on the 14th February, 1969, is amended by substituting for the word "three" in line six the word "twelve".

Dated at Perth this 22nd day of August, 1972.

J. DOLAN, Minister for Police.

HEALTH ACT, 1911-1970.

Department of Public Health, Perth, 25th August, 1972.

P.H.D. 1594/62; Ex. Co. 2472.

HIS Excellency the Governor in Council has appointed, pursuant to section 216 of the Health Act, 1911-1970, the following persons to be members of the Food and Drug Advisory Committee for the term of one year commencing 1st September, 1972:—

- Dr. W. S. Davidson-Commissioner of Public Health.
- Dr. L. W. Samuel-Government Analyst.
- Dr. E. M. McKay-Scollay-Bacteriologist.
- Mr. M. Muggleton-Trade Representative.

Mr. V. Fuchs-Trade Representative.

W. S. DAVIDSON,

Commissioner of Public Health.

HEALTH ACT, 1911-1970.

Department of Public Health,

Perth, 29th August, 1972.

P.H.D. 1162/60.

THE appointment of Mr. D. R. Armstrong as Health Surveyor to the Shire of Coolgardie is approved

W. S. DAVIDSON, Commissioner of Public Health.

FISHERIES ACT, 1905-1970.

Department of Fisheries and Fauna, Perth, 25th August, 1972.

F.D. 370/65.

IT is hereby notified for general information that the Minister for Fisheries and Fauna, has, in pursuance of section 5D of the Fisheries Act, 1905-1970, appointed John Berkeley Fitzhardinge as a member (vice Mr. G. Travia, deceased) of the Rock Lobster Industry Advisory Committee from 17th August, 1972, to 31st December, 1975.

B. K. BOWEN, Director.

FORFEITURES.

THE following leases and licenses together with all rights, title and interest therein have this day been forfeited to the Crown under the Land Act, 1933-1971, for the reasons stated. 31st August, 1972.

F. W. BYFIELD,

Under Secretary for Lands.

Name; Lease; District; Reason; Corres.; Plan.

- Ganzer, O. W. (deceased); 57/541; Avon Location 26825; non-compliance with conditions; 1476/31; 57/80.
- Robb, D. J. & K.; 338/9825; Jerramungup Lot 58; non-compliance with conditions; 607/67; Townsite.
- Waterhouse, M. J.; 3116/4822; Exmouth Lot 729; non-compliance with conditions; 1629/71; Townsite.

RESERVES.

Department of Lands and Surveys Perth, 1st September, 1972.

HIS Excellency the Governor in Executive Council has been pleased to set apart as Public Reserves the land described below for the purposes therein set forth.

Corres. 1809/70.

CANNING.-No. 31589 (Recreation), Loc. No. 2403, formerly portion of Canning Location 16 being Lot 140 on Plan 9832 (1 rood 1.8 perches). (Plan F.79-4 (Scole Place, Gosnells).)

Corres. 2849/69.

CANNING.—No. 31593 (Recreation), Loc. No. 2387, formerly portion of Canning Location 7 being Lot 6 on Diagram 39087 (27.8 perches), (Plan F.31-4 (William Street, Bickley Road, Beckenham).)

Corres. 413/69.

CANNING.-No. 31596 (Recreation), Loc. No. 2386, formerly portion of Canning Location 31 being Lot 20 on Plan 9278 (2 roods 13.6 perches). (Plan K145-4 (between Robinhood Avenue and Bavich Road, Armadale).)

Corres. 2198/69.

CANNING .- No. 31598 (Recreation), Loc. No. 2388, formerly portion of Canning Location 16 being Lot 43 on Plan 9368 (3 roods 33.9 perches). (Plan F.80-4 (Trent Street, Gosnells).)

Corres. 1999/70.

CANNING.—No. 31601 (Drain), Loc. No. 2411, formerly portion of Canning Location 21 being the land coloured blue and marked "Drain Reserve" on Plans 9789 and 8883 (2 acres 2 roods 28 perches). (Plan F.46-4 (Nicholson Road, Lynwood).)

Corres. 3601/69.

CANNING .- No. 31602 (School Site), Loc. No. 2421, formerly portion of Canning Location 17 and being Lot 65 on Diagram 40140 (30 acres 0 roods 3 perches). (Plan F.79-4 (Ovens Road, Thornlie).)

Corres. 4841/65.

CANNING.—No. 31604 (Recreation), Loc. No. 2333 (2 roods 10.9 perches). (Diagram 75083, Plan K.113-4 (River Road, Kelmscott).)

Corres. 4154/69.

CANNING.-No. 31607 (Drainage), Loc. Nos. 2202 and 2203 (1 acre 3 roods 13.7 perches). (Plan F.106-4.)

Corres. 2063/72.

CANNING.—No. 31616 (Drainage), Loc. No. 2332 (7.7 perches). Diagram 75083, Plan K.113-4.)

Corres. 1693/72.

CERVANTES.—No. 31612 (Schoolsite), Lot. No. 208 (13 acres 1 rood 26 perches). (Plan Cervantes Sheets 4.19 and 4.20 (Weston Street).)

Corres. 1240/70.

COCKBURN SOUND .--- No. 31600 (Recreation) Loc. No. 2222, formerly portion of Cockburn Sound Location 169 being Lot 76 on Plan 9750 (4 acres 0 roods 3 perches). Plans F.58-4, F.59-4 (Kardinya Road, Kardinya).)

Corres. 1838/67.

DARKAN.-No. 31556 (Use and Requirements of the Shire of West Arthur), Lot No. 260 (1 rood 1.9 perches). (Plan Darkan Townsite.)

Corres. 1698/72.

DONNYBROOK .--- No. 31508 (Use and Requirements of the Shire of Donnybrock), Lot. No. 479 (32 perches). (Diagram 75177, Plan Donnybrook Townsite (South Western Highway).)

Corres. 1153/69.

GLEN FORREST .- No. 31597 (Recreation), Lot No. 348, formerly portion of Glen Forrest Lot 95 and being Lot 30 on Diagram 37924 (2 roods 0.1 perches). (Plan M.163-4 (Glenwood Avenue, Helena Valley).)

Corres. 2791/69.

KALBARRI.-No. 31502 (Rubbish Depot Site), Lot. No. 373 (6 acres 2 roods 36 perches). (Original Plan 11643, Plans Kalbarri Townsite 192/80 B.C.1.)

Corres. 4151/69.

KALBARRI.—No. 31503 (Water Supply), Lot No. 374 (276 acres 2 roods 4 perches). Original Plan 11643, Plans Kalbarri Townsite 192/80 B.C.1.)

Corres. 3474/69.

KARRATHA.-No. 31614 (Fire Station Site), Lot. No. 1091 (3 Roods 14.1 perches). Diagram 74900, Plan Karratha 24.22 (Welcome Road).)

Corres. 1228/62.

KENT.—No. 31603 (Conservation of Fauna), Loc. No. 2001, formerly portions of Kent Locations 408 and 818 (219 acres 2 roods 13 perches). (Plan 418/80 C.1.)

Corres. 1551/69.

LAVERTON.—No. 31615 (Shire Housing), Lot. No. 146 (1 rood). (Plan Laverton Townsite (Burt Street).)

Corres. 850/71.

PORT HEDLAND.—No. 31506 (Electricity Sub-Station and Weather Sation), Lot. No. 2467 (1 acre 3 roods 26.5 perches). (Diagram 75952, Plan Port Hedland, Sheets 2 and 3 (Athol Street).)

Corres. 1040/68.

QUINDALUP .--- No. 31591 (Recreation), Loc. No. 23, formerly portion of Quindalup Lot 2 being Lot 19 on Plan 9069 (3 roods 18.2 perches). (Plan Quindalup Townsite.)

Corres. 1999/69.

RAVENSTHORPE.—No. 31592 (Oxidization Pond (Sanitary), Lot No. 752 (3 roods 24 perches). (Diagram 76006, Plan Ravensthorpe Townsite.)

Corres. 561/22.

SUSSEX .--- No. 31608 (Use and Requirements of the Government Employees Housing Authority), Loc. No. 4573 (1 rood). (Diagram 76055, Plan 441 A/40B1.)

Corres. 1940/71.

SWAN.—No. 31584 (Recreation), Loc. No. 8778, formerly portion of Perth shire Location Au and being Lot 285 on Plan 8934 (1 acre 1 rood 25.8 perches). (Plans P.122-4, P.123-4 (Knowles Street, Balcatta).)

Corres. 2283/66.

(SWAN.—No. 31585 (Recreation), Loc. No 8777, formerly portion of Perthshire Location Au and being Lots 202, 203 and 204 on Plan 8934 (1 rood 37.6 perches). (Plan P.122-4, P.123-4 (Amelia 37.6 perches). Street, Balcatta).)

Corres. 3710/69.

SWAN.—No. 31586 (Recreation), Loc. Nos. 8678, 8679 and 8680, formerly portion of each of Swan Locations I and K being Lots 70, 282 and 298 on Plan 9501 (6 acres 0 roods 15 perches). (Plan P.108-4 (Finchley Crescent and Linthorne Way, Balga).)

Corres. 2881/64.

SWAN.-No. 31590 (Recreation), Loc. No. 8695, formerly portion of Perthshire Location Au and being Lot 182 on Diagram 31089 (1 rood 27.3 perches). (Plan P.139-4 (Renmark Street, Nollamara).)

Corres. 2817/69.

SWAN.—No. 31594 (Recreation), Loc. No. 8667, formerly portion of Swan Location 1625 and being Lot 157 on Diagram 38828 (1 rood 17.1 perches). (Plan M.194-4 (Lascelles Parade, Gooseberry Hill).)

Corres. 1231/69.

SWAN.—No. 31595 (Drain), Loc. No. 8666, form-erly portion of Swan Location 1253 being the land coloured blue and marked "Drain Reserve" on Diagram 37947 (1 acre 2 roods 26.2 perches). (Plan M.98-4 (Campersic Road, Red Hill).)

Corres. 3713/69.

SWAN.—No. 31599 (Drain), Loc. Nos. 8672 and 8673, formerly portions of each of Swan Locations I and K being Lots 350, 397 and 398 on Plan 9500 (2 roods 14.6 perches). (Plans P.107-4, 108-4 (Redcliffe Avenue, Mercer Way, Balga).)

· •

Corres. 2041/70.

WELLINGTON.—No. 31588 (Drain), Loc. No. 5108, formerly portion of Wellington Location 1 and being the portion coloured blue and marked "Drain Reserve" on Plan 9797 (2 acres 2 roods 28.6 perches). (Plan 411A/40 C.1. (at Benger).)

F. W. BYFIELD, Under Secretary for Lands.

AMENDMENT OF RESERVES. Department of Lands and Surveys, Perth, 1st September, 1972.

HIS Excellency the Governor in Executive Council has been pleased to approve, under section 37 of the Land Act, 1933-1971, as follows:—

Corres. 3051/83.—Of the amendment of Reserve No. 670 (at Bunbury) "Endowment" to exclude that portion comprised in Bunbury Lot 532 as surveyed and shown on Lands and Surveys Diagram 75931; and of its area being reduced by 11 acres 3 roods 3 perches, accordingly. (Plan B134-4 (Centenary Road).)

Corres. 3791/08.—Of the amendment of Reserve No. 5306 (Mt. Barker Lot 563) "Public Park" to exclude that portion surveyed and shown as Mt. Barker Lot 575 on Lands and Surveys Diagram 75884 and of its area being reduced to about 120 acres 1 rood 30 perches, accordingly. (Plan Mt. Barker Townsite.)

Corres. 9/01.—Of the amendment of Reserve No. 7770 (at Roebourne) "Water" to exclude all that portion situate south westward of Cleaverville Road (Road No. 14272) and of its area being reduced to about 7 acres 2 roods 10 perches accordingly. (Plans Roebourne, Sheets 9.24, 10.24, 10.25 and Roebourne Townsite (Cleaverville Road).)

Corres. 9100/12.—Of the amendment of Reserve No. 14860 (at Palmyra" "Mechanics Institute" to comprise Cockburn Sound Location 2247 and of its area being adjusted to 1 rood 1 and 4/10ths perches, accordingly. (Plan F41-4 (Tamar Street, Palmyra).)

Corres. 561/22.—Of the amendment of Reserve No. 17936 (Sussex Location 1612) "School Site" to exclude the area surveyed and shown as Sussex Location 4573 on Lands and Surveys Diagram 76055 and of its area being reduced to 4 acres and 3 roods, accordingly. (Plan 441A/40 B.1.)

Corres. 2344/95.—Of the amendment of Reserve No. 18526 (Donnybrook Lot 439) "School Teachers Quarters" to comprise Donnybrook Lot 478, surveyed and shown on Lands and Surveys Diagram 75177 in lieu of Lot 439 and of its area being reduced to 1 rood 5.5 perches, accordingly. (Plan Donnybrook Townsite (South Western Highway).)

Corres. 2344/95.—Of the amendment of Reserve No. 18527 (at Donnybrook) "Recreation" to include Donnybrook Lot 477, surveyed and shown on Lands and Surveys Diagram 75177 and of its area being increased to 3 acres 3 roods 16 perches, accordingly. (Plan Donnybrook Townsite (South Western Highway).)

Corres. 12147/11.—Of the amendment of Reserve No. 18626 (Merredin Lot 257) "Drainage Purposes" to include the area now distinguished as Merredin Lot 1267 and of its area being increased to 6 acres 3 roods 14 perches accordingly. (Plan Merredin 36.37 (Bates Street).) Corres. 1612/66.—Of the amendment of Reserve No. 22174 (at Donnybrook) "Recreation" to include the area distinguished as Donnybrook Lot 481 and of its area being increased to 146 acres and 7 perches, accordingly. (Plan Donnybrook Regional (Chapman Street).)

Corres. 3419/61.—Of the amendment of Reserve No. 26367 (at Mt. Barker) "Sewerage Treatment Works" to comprise the area surveyed and shown as Mt. Barker Lot 575 on Lands and Surveys Diagram 75884 and of its area being increased to 5 acres 3 roods 6 perches, accordingly. (Plan Mt. Barker Townsite.)

Corres. 3338/60.—Of the amendment of Reserve No. 26524 (Quindalup Lots 19 and 20) "Recreation" to include Quindalup Lot 21 and of its area being increased to 1 acre 2 roods 2.1 perches accordingly. (Plan Quindalup Townsite.)

Corres. 1515/54.—Of the amendment of Reserve No. 27566 (Swan Locations 7884 and 7885) "Recreation" to include Canning Location 2439 (formerly portion of Canning Location 700 and being Lot 96 the subject of Diagram 41384) and of its area being increased to 2 acres and 18 perches, accordingly. (Plan M24-4 (Rothesay Street, Forrestfield).)

Corres. 3596/65.—Of the amendment of Reserve No. 28700 (Dalwallinu Lot 403) "High School Hostel Site" to include Dalwallinu Lots 404 and 405 and of its area being increased to 2 acres 3 roods 21 perches, accordingly. (Plan Dalwallinu Townsite (Annetts Road).)

Corres. 1917/66.—Of the amendment of Reserve No. 28908 (Canning Locations 2121 and 2262) "Public Recreation" to exclude that portion surveyed and shown as Canning Location 2382 on Lands and Surveys Diagram 75837 and of its area being reduced to 7 acres 3 roods 24 perches, accordingly. (Plan F46-4 (Fleetwood Road, Lynwood).)

Corres. 5039/65.—Of the amendment of Reserve No. 29048 (Canning Locations 2136 and 2137) "Drainage" to exclude that portion surveyed and shown as Canning Location 2382 on Lands and Surveys Diagram 75837 and of its area being reduced to 3 acres 1 rood 27 perches, accordingly. (Plan F46-4 (Fleetwood Road, Lynwood).)

Corres. 3570/62.—Of the amendment of Reserve No. 29279 (Northampton Lot 449) "Parklands and Public Recreation" to now comprise an area of 5 acres 1 rood 12 perches to agree with the area as surveyed and shown on Lands and Surveys Original Plan 12162. (Plan Northampton Townsite (Stephen Street).)

Corres. 4154/69.—Of the amendment of Reserve No. 30997 (Canning Locations 2201, 2202 and 2203) "Recreation" to exclude Canning Locations 2202 and 2203 and of its area being reduced to 7 acres and 34 perches, accordingly. (Plan F106-4.)

> F. W. BYFIELD, Under Secretary for Lands.

CHANGE OF PURPOSE OF RESERVES.

Department of Lands and Surveys, Perth, 1st September, 1972.

HIS Excellency the Governor in Executive Council has been pleased to approve, under section 37 of the Land Act, 1933-1971, as follows:—

Corres. 544/93.—Of the purpose of Reserve No. 2819 (Parkerville Lot 295) being changed from "Railway" to "Parkland". (Plan M133-4 (Riley Road).)

Corres. 9100/12.—Of the purpose of Reserve No. 14860 (Cockburn Sound Location 2247) being changed from "Mechanics' Institute" to "Use and Requirements of the City of Melville". (Plan F41-4 (Tamar Street, Palmyra).) Corres. 5399/14.—Of the purpose of Reserve No. 15782 (Williams District) being changed from "Railway Water Supply" to "Water Supply". (Plan 378C/40 F.4.)

> F. W. BYFIELD Under Secretary for Lands.

REVOCATION OF ORDERS IN COUNCIL.

Department of Lands and Surveys Perth, 1st September, 1972.

IT is hereby notified for general information that His Excellency the Governor in Executive Council has been pleased to revoke, as follows:— Corres. 544/93.—The Order in Council dated 13th

October, 1910, whereby Reserve No. 2819 (Parker-ville Lot 295) was vested in the Minister for Rail-ways in trust for the purpose of "Railway" and to approve of the cancellation of the relevant Vesting Order accordingly.

Corres. 9100/12 .- The Order in Council issued under Executive Council Minute No. 611 dated 22nd March, 1933, whereby Reserve No. 14860 (at Palmyra) was vested in the Melville Road Board in trust for the purpose of a "Mechanics' Institute" and to approve of the cancellation of the relevant Vesting Order accordingly.

> F. W. BYFIELD, Under Secretary for Lands.

CANCELLATION OF RESERVES.

Department of Lands and Surveys, Perth, 1st September, 1972.

HIS Excellency the Governor in Executive Council has been pleased to approve, under section 37 of the Land Act, 1933-1971, as follows:-

Corres. 10668/03.—Of the cancellation of Reserve No. 9051 (Broome Lot 253) "Use and Requirements of the Shire of Broome". (Plan Broome Sheet 2 (Walcott Street).)

Corres. 151/70.—Of the cancellation of Reserve No. 30923 (Esperance Lot 681) "Use and Require-ments of the Shire of Esperance". (Plan E94-4 (Westmacott Street).)

Corres. 2313/70.—Of the cancellation of Reserve No. 31142 (Exmouth Lots 730 to 750 inclusive and 814 to 819 inclusive) "Use and Requirements of the Shire of Exmouth". (Plan Exmouth, Sheet 1.)

Corres. 570/69.—Of the cancellation of Reserve No. 31217 (Albany Lot 1212) "Use and Require-ments of the Government Employees' Housing Authority". (Plan Albany 4, sheet 29 (Hare Street).)

Corres. 2687/71.—Of the cancellation of Reserve No. 31315 (Wyndham Lot 668) "Use and Require-ments of the Shire of Wyndham-East Kimberley". (Plan Wyndham, Sheet 2 (Kimberley Street).)

F. W. BYFIELD, Under Secretary for Lands.

LAND ACT. 1933-1971.

Land Surveyors' Licensing Board, C/o Department of Lands and Surveys, Perth, 1st September, 1972.

HIS Excellency the Governor in Executive Council, acting pursuant to the provisions of the Land Act, 1933-1971, has been pleased to make the regulations set forth in the schedule hereunder.

F. W. BYFIELD, Under Secretary for Lands.

Schedule. Regulations.

Principal 1. In these regulations the Regulations for the Guidance of regulations. Surveyors in the Department of Lands and Surveys, reprinted pursuant to the Reprinting of Regulations Act, 1954 and published in the Government Gazette on the 4th March, 1971, are referred to as the principal regulations.

Reg. 15 amended.

Regulation 15 of the principal regulations is amended by 2 substituting for the passage:-Tomoth of

the	Below 2000 links 2000 and over passage—	 		 	Chords. 300 links 500 links
0110	Radius				Length of Chords.
	Below 400 metres 400 metres and over	 ·····	····· .	 	60 metres 100 metres

Reg. 16 amended.

Reg. 17 amended.

Reg. 36

amended.

3. Regulation 16 of the principal regulations is amended-

- (a) by substituting for the words "two chains", where they appear in line five and again in line ten the passage "40 metres"
- (b) by substituting for the words "three chains", in line eight, the passage "60 metres"; and
- (c) by deleting from line eight the words "one chain wide".

4. Regulation 17 of the principal regulations is amended by substituting for the passage "100 links" where it appears in line seven and again in line twelve, the passage "20 metres".

5. Regulation 36 of the principal regulations is amended-

- (a) by substituting for the words "five links", where they appear in lines three and seven, the words "one metre";
- (b) by substituting for the words "two chains", where they appear in lines five and eight, the passage "40 metres"; and
- (c) by substituting for the words "within one link", in lines ten and eleven, the words "to the nearest metre".

Reg. 55 amended.	6. Regulation 55 of the principal regulations is amended by substituting for the words "according to the rates of traverse survey per mile", the words "in accordance with Departmental rates".
Reg. 63 amended.	7. Regulation 63 of the principal regulations is amended by substituting for the words "one chain", the words "twenty metres".
Reg. 71 substituted.	 8. The principal regulations are amended by substituting for regulation 71 the following regulation:— 71. On road surveys (not being the boundaries of locations) exceeding three kilometres in length, the angle posts on the "run" side shall be numbered consecutively with the addition of a distinctive letter. The letter and number shall be placed immediately under the letter "R", care being taken that the combination of letters and numbers does not lead to confusion. Where the distance between angles is greater than two kilometres in length, kilometre posts are to be provided.
Reg. 73 amended.	 9. Regulation 73 of the principal regulations is amended— (a) by substituting for the words "three chains" in line one the passage "60 metres"; and (b) by substituting for the passage "42.4 links", in line six the passage "8.48 metres".
Reg. 75 amended.	 10. Regulation 75 of the principal regulations is amended— (a) by substituting for the words "one foot" in line two, the passage "0.5 metres"; (b) by substituting for the words "two feet", in line three, the passage "0.5 metres"; and (c) by substituting for the words "two or three miles", in line five, the words "four kilometres".
Reg. 76 amended.	 Regulation 76 of the principal regulations is amended— (a) by substituting for the words "six inches", in line three, the passage "0.15 metres"; and (b) by substituting for the words "three feet", where they appear in line four and again in line five the words "one metre".
Reg. 77 amended.	12. Regulation 77 of the principal regulations is amended by substituting for the words "six inches", in line four, the passage "0.15 metres".
Reg. 79 amended.	13. Regulation 79 of the principal regulations is amended by substituting for the words "five miles" in line two, the words "eight kilometres".
Reg. 89 substituted.	 14. The principal regulations are amended by substituting for regulation 89 the following regulation:— 89. (1) The preferred scales that may be used are as follows:— 1:200 1:10 000 1:500 1:2000 1:2000 1:5000 1:5000 (2) Careful regard must be given to the choice of scale to avoid an unnecessary number of enlargements and a reasonable margin allowed for abuttals. The scale to which every plan or diagram is drawn should be written clearly in the space provided on the form.
Reg.95 amended.	15. Regulation 95 of the principal regulations is amended by substituting for the passage "20 links" in line three, the passage "4 metres".
Reg. 100 substituted.	 16. The principal regulations are amended by substituting for regulation 100, the following regulation:— 100. Distances shall be shown in metres to the nearest 0.01 metre. Measurements to offsets, reference marks, buildings and structures shall be shown to the nearest 0.002 metre. Distances less than one metre shall be prefixed by a "0" e.g., 0.014 not .014.
Reg. 102 amended.	17. Regulation 102 of the principal regulations is amended by substituting for the passage "20 links" where it appears in line two and again in line six, the passage "4 metres".
Reg. 103 amended.	18. Regulation 103 of the principal regulations is amended by substituting for the passage "20 links" in line two, the passage "4 metres".

Reg. 109 amended. 19. Regulation 109 of the principal regulations is amended-

- (a) by deleting, in line one, the words "and perches";
- (b) by deleting, in line two, the passage "or 1 perch"; and
- (c) by deleting, in lines two and three the passage "or 01 perch".

Reg. 115 amended.	 20. The principal regulations are amended by substituting for regulation 115 the following regulation— 115. Areas on Survey Plans and Diagrams compiled from
	surround surveys or derived as a result of field survey action are to be shown thus—
	 (a) For areas less than 10 000 square metres, in square metres to the nearest square metre, e.g., 9475m². (b) For areas of 10 000 square metres and greater, in hectares to four decimal places of a hectare, e.g.,
Dec. 116	1.4754 ha.
Reg. 116 deleted.	21. The principal regulations are amended by deleting regulation 116.
Reg. 119 amended.	22. Paragraph (e) of regulation 119 is amended by substituting for the passage "10 chains to an inch" the passage "1:10 000".
Reg. 120 amended.	23. Regulation 120 of the principal regulations is amended by substituting for the passage "100 acres", in lines two and three, the passage " 8.0431 ha".
Reg. 139 amended.	24. Regulation 139 of the principal regulations is amended by substituting for the expression "250" in line two, the expression "250A".
Reg. 140 amended.	 25. Item (ix) of regulation 140 is amended— (a) by substituting for the word "unchained" in line two, the words "not measured"; and
	(b) by substituting for the word "chained" in line three, the word "measured".
Reg. 150 amended.	26. Regulation 150 of the principal regulations is amended—
	(a) by substituting for sub-items (2), (3), (4), (5), (6), (7), and (8) of item "(a) Rural Surveys," the following sub- items:—
	(2) The rates per 20 metres are as follows:— \$
	Division 1 (per 20 metres) 0.30 Division 2 (per 20 metres) 0.35 Division 3 (per 20 metres) 0.40
	Division 4 (per 20 metres) (plan 441B 90 cents) 0.70 Division 5 (per 20 metres) 1.25
	(3) Chainage rates shall be the same for old lines picked up and new lines run, provided they are ranged and chained.
	 (4) For temporary lines marked at 800 metre intervals, deduct 33¹/₃ per cent.
	(5) For reading an angle with four repetitions 0.60
	(6) For a post supplied and placed in position 1.00
	(7) For spikes (each) 0.20
	 (8) For classification by compass traverse— Divisions 1 and 2 (per 20 metres) 0.05 Divisions 3 and 4 (per 20 metres) 0.05 Division 5 (per 20 metres) 0.08 Minimum fee 10.00
	(b) by substituting for items, "(b) Travelling.", "(c) Surveys in any Locality.", "(d) Levels.", "(e) Daily Rates." and "(f) City Metropolitan Area and Country Towns.", the following items—
	(b) Travelling.
	Either— (1) For time spent in travelling, daily rate, plus
	7c per road road kilometre, or (2) For distance from point to point, according to strength of the party—
	Surveyor with one employee (per kilo- metre) 0.19
	Surveyor with two employees (per kilo- metre) 0.20
	Surveyor with three employees (per kilo- metre) 0.22
	(c) Surveys in any Locality.(1) For observation of sun or star for azimuth 10.00
	(2) For observation for latitude (at least 2 pairs circum. Merrid. stars) 20.00
	(3) For obliteration of marked boundaries, per kilometre 1.30

(4) For each tree marked and connected to traverse 0.60

i sa gu	(5)	Triangulations	\$ Daily rate
	(6)	For loss of time attributable to Department or applicant, or necessary interviews	Daily rate
	(7)	For involved survey not payable at chainage rates	Daily rate
	(8)	For office work in connection with normal type of survey (d) Levels.	Nil
		Levels will be paid for at daily rates. (e) Daily Rates.	
	(1)	For surveyor employed on office work	28.00
	(2)	For surveyor on field work with one em- ployee	40.00
	(3)	For surveyor on field work with two em- ployees	52.00
	(4)	For each additional employee	12.00
	(5)	In addition to the foregoing, the surveyor shall be allowed 75 per cent. of the fees men- tioned in paragraph (a), subparagraphs (6) and (7) and paragraph (f) subparagraph (8), for expenses incurred in providing the necessary posts, spikes and pegs.	
	(6)	When part of the time charged at daily rates is spent in travelling, the additional payment shall be at the rate of seven cents per road kilometre.	
	(7)	The daily rate is divisible, for work occupy- ing part of a day, at one-eighth of the daily rate per hour. (f) City, Metropolitan Area and Country Towns.	
	(1)	For subdivisions up to five lots under $2,000m^2$ each, or the equivalent to Items 2-6 below— one day at the daily rate payable under Item 3 of paragraph (e).	
	(2)	For each lot after the first five lots under 2000 m^2	2.80
	(3)	For each lot after the first four lots over 2000 m^2 to 8100 m^2	4.60
		For each lot after the first three lots over 8100 m^2 to 2.8300 hectares	7.40
	(5)	For each lot after the first two lots over 2.8300 hectares to 6.0000 hectares	15.00
		For each lot after the first lot over 6.0000 hectares to 12.0000 hectares	30.00
	(7)	For lots over 12.0000 hectares—scale of fees as for rural surveys. (For lots outside South-West Land Division add 10 per cent. for this section.)	
	(8)	Fees additional to fees for Item 1-6 of this paragraph—	
		(i) Posts, 100 mm x 100 mm (each)	1.00
		(ii) Pegs, 75 mm x 75 mm (each) (iii) Pegs, 50 mm x 50 mm (each)	$0.55 \\ 0.30$
		(iii) Pegs, 50 mm x 50 mm (each) \dots (iv) Truncations (each) \dots \dots	0.30
		(v) Reference spikes, 400 mm (sunk)	
	(9)	(each) For lots with irregular sides, add to pre- scribed fee $33\frac{1}{3}$ per cent.	0.48
	(10)	For lots with curved boundaries, add to pre- scribed fee 100 per cent.	
	(11)	Inspection surveys for identification for Housing Commission—	
		(i) Within 8 Kilometres of Head Office (each)	4.20
		 (ii) Beyond a 8-kilometre radius of Head Office add travelling both ways at 16 cents per kilometre by shortest 	
		route.	E 50
		(iii) Outside Metropolitan Area (each) (iv) Outside South-West Land Division (each)	5.50 6.30
			5.00

- (12) For re-pegging lots the fees for Item 1 of this paragraph shall apply, and the fees for Items 2 to 6, when applicable, shall be reduced by 25 per cent.; and
- (c) by substituting for the passages "80 chain" and "240-300 Chain" in the headings to the Table appended to the regulation, the passages "80 chains and 1:50 000" and "300 chain and 1:250 000" respectively.
- Reg. 152 27. Regulation 152 of the principal regulations is amended by substituting for the words "one inch" in line four the words "thirty millimetres".


	Corr. No.							
Travel- ling			Kulo- metres			 		
11 73			Area			 		
Contour Surveys			Metres					
Railways	-		Metres					hirvevor.
Traverses (Compass)			Metres	 				Licensed Surveyor.
Traverses and The Lines			Metres					
Roads			Metres					
	Area Classified							
Locations and Reserves	Length of Marked	Boundaries	Metres					
tions and		Area			 	 		
Loca		No.			 			
urban		Arca		 				
nd Sub Lots		of No.	I.ots		 	 		
Town and Suburban Lots		Name						
	District					Totals	-	
	Date of Instruc-	tions						

Appendix No. 2

Acco			(N.B.—Not more that s executed by Town and Suburban Lots		ore than	nd Subsequent Amendments. a six blocks to be charged for on thein the Locations and Reserves			his Account, and		d all work shown h District		hereon must be it from		in one district.) toto Travelling Allowance		Dunt No19		N.B.		
No.	Page	Instruc- tions	No. of Lots	Area	Cost \$	Loca- tion No.	Area	Distance measured Posts	Cost \$	Area	Cost \$	Distance measured and Posts	Cost S	Distance measured	Cost Ş	Distance travelled	Cost \$	Remarks, etc.	Statement Statement Statement Statement	—The A	
																			of T	Addition of Must	
																			Boundaries Traverses: Roads: Claim for d	of fe a	Appendix
																			ies: : distan	Account No All Lines Chi Shown Here	dix No.
Tota																		Total Cost, \$	- ce Trav	arged sunder	51
torme	a by n	ie.								A		count, and						ll and carefully per-	elled :	for at	
	ate First]	Pavment	Accou	ntant.		Date		Attesting	; Office	er.		Examiner	of Pla	.ns.		Licer	nsed S	urveyor.		t per Met	
Entere D	d in Ii	d Payme Paymen Istruction	t n Regist	er				·····	····•			Date Noted		••••		Date Accounta	nt.	·····		 Metre	S. 45

S. 45

GOVERNMENT GAZETTE, W.A.



Appendix No. 7

Grades of Land, improvements and description of soil and timber to be shown on sketch. Valuation of improvements and general remarks on a separate report.

3409

TRANSFER OF LAND ACT, 1893, AND LICENSED SURVEYORS ACT, 1909.

Office of Titles, Perth, 1st September, 1972.

HIS Excellency the Governor has been pleased to approve of the regulations made by The Land Surveyors' Licensing Board for the guidance of surveyors practising under the Transfer of Land Act, 1893-1969, set forth in the cabedule boundary schedule hereunder.

A. G. EDWARDS,

Registrar of Titles.

Schedule

	Regulations.
Principal regulations.	1. In these regulations the Regulations for the Guidance of Surveyors Practising under the Transfer of Land Act, 1893, as reprinted pursuant to the Reprinting of Regulations Act, 1954, and published in the <i>Government Gazette</i> on the 4th March, 1971, are referred to as the principal regulations.
Reg.8 amended.	2. Regulation 8 of the principal regulations is amended by sub- stituting for the words "five links" in line nine, the words "one metre".
Reg.16 deleted.	3. The principal regulations are amended by deleting regulation 16 .
Reg. 17 deleted.	4. The principal regulations are amended by deleting regulation 17 .
Reg. 30 amended.	5. Regulation 30 of the principal regulations is amended by sub- stituting for the passage "10 acres" in line three, the passage "4 hectares".
Reg. 33 amended.	 6. Regulation 33 of the principal regulations is amended— (a) by substituting for the words "fifteen inches" in lines one and two the passage "0.4 metres"; and
	(b) by substituting for the words "half an inch", in line two, the passage "not less than 0.010 metres".
Reg.34 deleted.	7. The principal regulations are amended by deleting regulation 34 .
Reg. 35 amended.	 8. Regulation 35 of the principal regulations is amended— (a) by substituting for the words "one and a half chains" in lines four and five, the passage "30 metres"; and
	(b) by substituting for the words "six inches", in line eleven, the passage, "0.15 metres".
Reg. 40 substituted.	 9. The principal regulations are amended by substituting for regulation 40 the following regulation— 40. The scales that may be used for plans and diagrams and
	denoted on same are 1:200 1:2000
	1:500 1:3000 1:750 1:4000
	1:1000 1:5000 1:1250 1:6000
	1:1500 1:7500
Reg. 52 substituted.	10. The principal regulations are amended by substituting for regulation 52 the following regulation:—
	52. (a) All distances shown on plans and diagrams shall be recorded in metres to the nearest 0.01 metre. Where a length of less than one metre is shown the decimal marker will be preceded by "0", i.e., 0.75.
	(b) "0" will not be shown as the last character of a length to the right of the decimal marker, i.e., 15.10 will be expressed as 15.1 and 15.00 will be expressed as 15.
Reg. 55 amended.	 Regulation 55 of the principal regulations is amended— (a) by substituting for the passage "20 links" in line two of
	paragraph (a) the passage "4 metres"; and (b) by substituting for the passage "20 links" in line one of
Reg. 58	paragraph (b) the passage "4 metres". 12. The principal regulations are amended by substituting for
substituted.	 12. The principal regulations are amended by substituting for regulation 58 the following regulation— 58. All units of minutes and seconds of angle shall be shown
Reg. 59	without prefixing an "0", i.e., 1' not 01', or 1" not 01". 13. The principal regulations are amended by substituting for
substituted.	regulation 59 the following regulation:
	(a) for areas less than 10,000 square metres in square

- (a) thar metres to the nearest square metre, e.g., 9475 m²;
- (b) for areas of 10 000 square metres and greater, in hec-tares to four decimal places of a hectare, e.g., 9.4753 ha.
- (c) "0" will not be shown as the last character of an area to the right of the decimal marker, e.g., 6.4500 hectares will be expressed as 6.45 ha. 8.1000 hectares will be expressed as 8.1 ha.

LICENSED SURVEYORS ACT. 1909-1958.

Land Surveyors' Licensing Board, C/o Department of Lands and Surveys

Perth, 1st September, 1972.

HIS Excellency the Governor in Executive Council, acting pursuant to the provisions of the Licensed Surveyors Act, 1909-1958, has been pleased to approve of the regulations made by the Land Surveyors' Licensing Board pursuant to section 26 of that Act, and set forth in the schedule hereunder. F. W. BYFIELD,

Under Secretary for Lands.

Schedule.

Regulations.

Principal regulations.

1. In these regulations the Licensed Surveyors (Guidance of Surveyors) Regulations, 1961, made pursuant to the Licensed Surveyors Act, 1909 and reprinted in the *Government Gazette* on the 4th March, 1971, pursuant to the Reprinting of Regulations Act, 1954, are referred to as the principal regulations.

Reg. 9 amended.

2. Regulation 9 of the principal regulations is amended by sub-stituting for the words "a quarter of an inch" in line four, the passage "10 millimetres".

Reg.11 3. The principal regulations are amended by substituting for substituted. regulation 11 the following regulation:---

11. Measurements of length shall be entered as read in metres to the nearest 0.005 metre except that for short lengths where circumstances require greater accuracy, such as distances to offsets, reference marks, buildings and structures, etc., measurements should be taken and recorded to the nearest 0.002 metre. Allowances for slope, sag and temperature shall be noted and the lengths deduced therefrom clearly shown to the nearest 0.01 metre. Running and intermediate distances Measurements shall be corrected for temmust be shown. perature, slope and sag, and for that purpose all relevant particulars including length, weight and standard temperatures of the tape should be noted in the field book. Angles of slope should be prefixed by E or D. according to whether they are elevations or depressions in the direction of chainage.

Reg 23 amended.

Regulation 23 of the principal regulations is amended-(a) by adding after the word "if" in line seven, the words "in rural lands"; and

(b) by substituting for the words "one-quarter of a link in ten chains" in lines eight and nine, the expression "1:4000".

Reg. 29 amended.

Reg. 30 amended.

Reg. 32 amended.

Reg. 34 amended.

Regulation 29 of the principal regulations is amended by adding, after the passage "angle," in line four, the passage "Provided that the Surveyor General may approve the use of other angle reading procedures for direction instruments and may set out the specifications for such use."

6. Regulation 30 of the principal regulations is amended by sub-stituting for the words "five miles" in line eight, the words "eight "eight kilometres".

7. Regulation 32 of the principal regulations is amended by sub-stituting for the words "a quarter of a link in ten chains" in lines three and four, the expression "1:4000".

Regulation 34 of the principal regulations is amended-

- (a) by substituting for the passage "Angles:" in paragraph (a), the passage "Angular:"; and
- (b) by substituting for paragraph (b) the following paragraph:
 - (b) Linear:

Linear closure shall be determined by the following formula:-

The square root of the sum of the squares of the differences in latitude and in departure divided by the total perimeter.

The linear closure shall not exceed the ratio of 1 in 8000 for surveys of city and suburban lands and 1 in 4000 for surveys of rural lands.

Reg. 35 amended.

Reg. 35A added.

Regulation 35 of the principal regulations is amended by 9 deleting the passage, beginning with the words "For areas" and end-ing with the words "nearest perch".

10. The principal regulations are amended by adding after regulation 35 the following regulation:

Calculation of Areas.

35A. For all areas, latitudes and departures shall be calculated to the nearest 0.01 metre. When the resulting calculation for area does not exceed one hectare it shall be recorded to the nearest square metre. For areas of one hectare and greater, areas shall be shown in hectares to four decimal places of a hectare.

Reg. 36 amended.

- 11. Regulation 36 of the principal regulations is amended—
 (a) by substituting for paragraph (a) the following paragraph—
 - (a) Over 4 hectares:
 - A hardwood post not less than 0.1 metres square, pointed on the top, 0.75 metres long, sunk 0.45 metres in the ground, well rammed and firmly fixed. The number of the location, allotment, etc., shall be neatly cut on the side of the post and the departmental mark on the point; or a concrete block 0.060 metres square, 0.5 metres long, sand to cement ratio 2 to 1, of a design approved by the Surveyor General, sunk 0.4 metres in the ground, fitted on top with a brass or copper plate 0.050 metres square x 0.001 metres or thicker, securely anchored into the block and drilled with a hole to show the centre. Numbers to be stamped into the brass plate with 0.005 metres or larger, stamps.;
 - (b) by substituting for paragraph (b) the following paragraph:---

(b) 4000 square metres to 4 hectares:

A hardwood peg, fiat topped 0.075 metres square, 0.4 metres long, pointed at the lower end, sunk 0.3 metres in the ground, with numbers and departmental mark cut or stamped on the top, centre marked with galvanised nail, or

a concrete block as specified in (a) above. ; and

(c) by substituting for paragraph (c) the following paragraph:---

(c) Under 4000 square metres:

- A fiat-topped hardwood peg, not less than 0.050 metres square and 0.4 metres long, pointed at the lower end, sunk 0.3 metres in the ground, with numbers cut or stamped on the top, centre marked with a galvanised nail; or
- a concrete block 0.050 metres square, 0.3 metres long, sunk 0.25 metres in the ground, fitted with a brass plate as specified in (a) above.

Reg. 37 amended.

- 12. Regulation 37 of the principal regulations is amended-
 - (a) by substituting for the passage "10 acres", in line two, the passage "4 hectares" ;
 - (b) by substituting for the words "five links", in line eight, the words "one metre" ; and
 - (c) by substituting for the words "hundredth of a link", in line ten, the passage "0.002 metres".

13. Regulation 38 of the principal regulations is amended---

- (a) by substituting for the words "half an inch", in line two, the passage "0.010 metres";
- (b) by substituting for the passage "10 inches", in line two, the passage "0.25 metres" ; and
- (c) by substituting for the words "two inches", in lines two and three, the passage "0.050 metres".

Reg. 39 amended.

Reg. 38

amended.

- 14. Regulation 39 of the principal regulations is amended-
 - (a) by substituting for the passage " $12\frac{1}{2}$ chains", in line one, the passage "250 metres";
 - (b) by substituting for the words "half an inch" in line two, the passage "0.010 metres";
 - (c) by substituting for the passage "10 inches", in line two, the passage "0.25 metres" ; and
 - (d) by substituting for the passage "10 chains" where it occurs in line four and again in line seven, the passage "200 metres".

Reg. 40 15. The principal regulations are amended by substituting for substituted. regulation 40 the following regulation—

40. If the length of any boundary exceeds 2 kilometres, numbered referenced kilometre posts shall be placed on the boundary. Posts and reference marks shall be similar to those placed at angles.

Reg. 41 amended. 16. Regulation 41 of the principal regulations is amended by substituting for the words "five-chains", where they occur in line one and again in line six, the passage "100 metres".

- 17. Regulation 44 of the principal regulations is amended-(a) by substituting for the words "two chains", in line two, the passage "40 metres" ; and
 - (b) by substituting for the words "three quarters of an inch", in line five, the passage "0.020 metres".

Reg. 45 amended.

at least 0.15 metres".

Reg. 47 19. The principal regulations are amended by substituting for substituted. regulation 47 the following regulation—

18. Regulation 45 of the principal regulations is amended by substituting for the passage "15 inches long, half an inch in diameter and sunk at least six inches", in lines seven and eight, the passage "0.4 metres long, not less than 0.010 metres in diameter and sunk

The boundaries of pastoral and timber leases shall be 47. marked in a similar manner to other rural lands, with the exception that the intermediate marks may be placed at intervals of not more than 500 metres. These marks may be flat-topped pegs, 0.075 metres square, and 0.4 metres long, sunk 0.3 metres in the ground, with consecutive numbers clearly cut or stamped thereon, or spikes or bottles. Kilometre posts shall be placed as provided in regulation 40 of these regulations, and alternative use of concrete blocks as specified in paragraph (a) of regulation 36 of these regulations shall be permitted.

20. Regulation 50 of the principal regulations is amended-

- (a) by substituting for the words "four links", in line five the words "one metre"
- (b) by substituting for the words "one link", where they occur
- in line five and again in line six, the passage "0.25 metres" (c) by substituting for the words "seven links", in line eight, the passage "1.5 metres"; and
- (d) by substituting for the words "five links", in line ten, the words "one metre"

Reg. 51 amended.

Reg. 50 amended.

Reg. 52 amended.

22. Regulation 52 of the principal regulations is amended-(a) by substituting for the words "one foot", in line two, the passage "0.5 metres"; and

21. Regulation 51 of the principal regulations is amended by substituting for the words "four links", in line six, the words "one

by substituting for the words "two feet", where they occur in line three and again in line four, the passage "0.5 metres".

CHANGE OF NAMES OF STREETS. City of Melville.

Department of Lands and Surveys Perth, 1st September, 1972.

metre".

Corres. 1876/71

IT is hereby notified for general information that His Excellency the Governor in Executive Council has been pleased to approve, under section 10 of the Land Act, 1933-1971, of the change of Street names as set out in the schedule hereunder.

F. W. BYFIELD,

Under Secretary for Lands.

Schedule.

Present Name; Description; New Name.

- Windelya Road; From the northeast corner of Cockburn Sound Location 228 and extending southward along the eastern boundary of the said Location to its southeast corner; Kingston Place.
- Windelya Road; From the south east corner of Cockburn Sound Location 2235 (Reserve 31307) and extending southward to and along the eastern boundaries of lots 183 to 178 (inclusive) of Locations P231 and 232 (Land Titles Office Plan 9134) to the southeast corner of the last mentioned Lot; Sexton Court.
- Haig Road; From the northernmost northwest corner of Lot 55 of Swan Location 73 (Land Titles Office Plan 10096) and extending southwestward along the western boundaries of the said Lot and Lots 54 and 53 on the said Plan, then south eastward, and eastward along the southwest and southern boundaries of the last mentioned Lot, thence onward along the southern boundaries of Lots 52 to 50 (inclusive) and part of Lot 49 on the said Plan, to a Point situate 14.65 metres eastward from the southwest corner of the lastmentioned Lot on its southern boundary; Campion Crescent.

(Public Plans F59-4, F75-4 and F26-4.)

CHANGE OF NAME OF STREET. City of Stirling. Department of Lands and Surveys Perth, 1st September, 1972.

Corres. 2441/70.

IT is hereby notified for general information that His Excellency the Governor in Executive Council has been pleased to approve, under section 10 of the Land Act, 1933-1971, of the change of name to "Malton Court" of that portion of Leeds Street from the northeast corner of Lot 119 of Swan Location V (Land Titles Office Plan 7429) and extending northwestward along the northeast boundaries of the said Lot and Lots 118 to 115 (inclusive), Lots 83 to 76 (inclusive) of the said Location V (Land Titles Office Plan 7342) and Lot 56 of the said Location V (Land Titles Office Plan 6948) to the westernmost northwest corner of the lastmentioned Lot. (Public Plans P156-4 and P157-4.)

> F. W. BYFIELD, Under Secretary for Lands.

CHANGE OF NAMES OF STREETS. Shire of Irwin.

Department of Lands and Surveys Perth, 1st September, 1972.

Corres. 1827/61.

IT is hereby notified for general information that His Excellency the Governor in Executive Council has been pleased to approve, under section 10 of the Land Act, 1933-1971, of the change of Street names as set out in the schedule hereunder.

> F. W. BYFIELD. Under Secretary for Lands.

Schedule.

Present Name; Description; New Name.

- Beach Street; From the southwest corner of Denison Lot 94 and extending northeastward along the northwestern boundaries of the said Lot and Lots 95 to 103 (inclusive) to the northwest corner of the lastmentioned Lot; Marine Terrace.
- Stephen Street; The whole of Road No. 13525 from the northwest corner of Lot 103 and extending northeastward along the northwestern boundaries of the said lot and Lot 110, thence onward to and along the northwestern boundaries of Lots 241 to 245 inclusive to the easternmost northeast corner of the lastmentioned lot; Marine Terrace.

(Public Plan Denison Townsite.)

CHANGE OF NAME OF STREET.

Shire of Kalamunda. Department of Lands and Surveys, Perth, 1st September, 1972.

Corres. 594/62.

IT is hereby notified for general information that His Excellency the Governor in Executive Council has been pleased to approve, under section 10 of the Land Act, 1933-1971, of the change of name to "Waterloo Crescent" of all of Waterloo Road from the southernmost northwest corner of Lot 38 of Canning Location 579 (Land Titles Office Diagram 27651) and extending north eastward along the northwest boundaries of the said Lot and Lots 39 and 40 on the said diagram; Lots 41 to 44 (inclusive) of the said Location (L.T.O. Plan 7758); Lots 48 and 47 of the said Location (L.T.O. Diagram 27910); Lots 69 to 72 (inclusive) of the said Location (L.T.O. Plan 9427); thence onward to and along the northwest boundaries of Lots 74 to 78 inclusive of the said Location (L.T.O. Diagram 38701) and Lots 82 and 83 of the said Location (L.T.O. Diagram 41140) to the northwest corner of the lastmentioned Lot. (Public Plan M242-4.)

F. W. BYFIELD, Under Secretary for Lands.

NAMING OF STREET.

Shire of Lake Grace.

Department of Lands and Surveys, Perth, 1st September, 1972.

Corres. 2510/63.

IT is hereby notified for general information that His Excellency the Governor in Executive Council has been pleased to approve under section 10 of the Land Act, 1933-1971, of the name "Dunham Street" being applied to the surveyed road from the northern most northwest corner of Lake Grace Lot 205 and extending southward along the western boundaries of the said Lot and Lot 226, thence onward to and along the western boundaries of Lots 225 and 224 to the southernmost southwest corner of the lastmentioned Lot. (Public Plan Lake Grace Townsite.)

> F. W. BYFIELD, Under Secretary for Lands.

KALBARRI TOWNSITE.

Amendment of Boundaries.

Department of Lands and Surveys, Perth, 1st September, 1972.

Corres. 3408/67.

IT is hereby notified that His Excellency the Governor in Executive Council has been pleased to approve, under section 10 of the "Land Act, 1933" of the amendment of the boundaries of Kalbarri Townsite to include the additional areas defined by survey of the Townsite boundary on Original Plan 11643. (Public Plan Kalbarri Townsite.)

F. W. BYFIELD, Under Secretary for Lands.

WANNEROO TOWNSITE.

Amendment and Re-description of Boundaries.

Department of Lands and Surveys,

Perth, 1st September, 1972.

Corres. 11357/06, V.2.

HIS Excellency the Governor in Executive Council has been pleased to approve, under section 10 of the Land Act, 1933-1971, of the amendment and re-description of the boundaries of Wanneroo Townsite to comprise the area described in the schedule hereto.

> F. W. BYFIELD, Under Secretary for Lands.

Schedule.

All that portion of land bounded by lines start-ing from the northwestern corner of Swan Location 824 and extending easterly along the northern boundaries of that location and Location 1550 and onwards to the eastern side of Wanneroo Road (Road Number 3); thence generally southeasterly along that side to the southwestern corner of Land Titles Office Lot 3 of Location 1657; thence north-easterly and southeasterly along boundaries of that lot the northern side of Dundahar Boad (Boad lot to the northern side of Dundebar Road (Road Number 946); thence easterly and northeasterly along that side to the prolongation northwesterly of the northeastern boundary of Land Titles Office Lot 3 of Location 1796; thence southeasterly to and along that boundary and the northeastern boundary of Lot 35 of Locations 1796 aforesaid and 1791 to the northern side of Belgrade Road; thence northeasterly along that side to the prolongation northwesterly of the eastern side of Scott Road; thence southeasterly to and generally southeasterly along that side to the northern side of Road Num-ber 11367; thence easterly along that side to the prolongation northerly of the eastern boundary of Land Titles Office Lot 14 of Locations 1621 and the eastern boundary of Land Titles Office Lot 18 of Locations 1621 and 1669 aforesaid and onwards to the southern side of Elliot Road (Road Number 9235); thence generally westerly along that side to the eastern side of Wanneroo Road (Road Number 3) aforesaid; thence southeasterly along that side to the prolongation northeasterly of the north-western boundary of Wanneroo Estate Lot 13; thence southwesterly to and along that boundary to a northeastern boundary of Class "A" Reserve 31048 and thence generally northerly along boundaries of that reserve to the starting point. (Plans Y250-4, P10-4, P11-4 and P26-4.)

NAMING OF STREETS.

Shire of Plantagenet.

Department of Lands and Surveys. Perth, 1st September, 1972.

Corres. 3742/59.

IT is hereby notified for general information that His Excellency the Governor in Executive Council has been pleased to approve under section 10 of the Land Act, 1933-1971, of the naming of Streets in the Shire of Plantagenet as set out in the Schedule hereunder.

Schedule.

Description; Name.

- (1) From the northernmost northeast corner of Mount Barker Lot 470 and extending southward along the eastern boundaries of the said said Lot and Lots 471 to 480 (inclusive) to the southernmost southeast corner of the lastmentioned Lot; Duckett Street.
- (2) From the westernmost northwest corner of Mount Barker Lot 445 and extending south eastward along the northeastern boundaries of the said Lot and Lots 446 to 452 (inclusive) to the easternmost northeast corner of the lastmentioned Lot; Parson Street.

- (3) From the northwest corner of Mount Barker Lot 359 and extending southward along the western boundaries of the said Lot and Lot 343 to the southwest corner of the lastmentioned Lot; Fellows Street.
- (4) From the westernmost southwest corner of Lot 11 of Mount Barker Lot M53 (Land Titles Office Diagram 19213) and extending eastward along the southern boundaries of the said Lot and Lots 10 to 3 (inclusive) on the said Diagram to the easternmost southeast corner of the lastmentioned lot; Pugh Street.

(Public Plan Mount Barker Townsite.)

F. W. BYFIELD. Under Secretary for Lands.

NAMING OF STREETS Shire of Swan. Department of Lands and Surveys, Perth, 1st September, 1972.

Corres. 11581/11, V.2.

IT is hereby notified for general information that His Excellency the Governor in Executive Council has been pleased to approve under section 10 of the Land Act, 1933-1971, of the naming of streets in the Shire of Swan as set out in the Schedule hercunder.

F. W. BYFIELD, Under Secretary for Lands.

Schedule.

Description; Name.

- (1) From the northernmost north west corner of Swan Location E and extending westward to and along the northern boundaries of lots 351 to 254 (inclusive) of Swan Location 1315 (Land Titles Office Plan 4560), lots 128 to 123 (inclusive) of the said location and location G (Land Titles Office Plan 4950), lot 2 of the said location (Land Titles Office Diagram 39370) and lot 95 of Location 1315 (Land Titles Office Plan 4617) to the north west corner of the last mentioned lot; Park Street.
- (2) From the northernmost north east corner of Lot 351 of Swan Location 1315 (Land Titles Office Plan 4560) and extending southward along the eastern boundaries of the said Lot and lots 352 to 355 (inclusive) of the said Location and Location G.1. on the said Land Titles Office Plan, to the southeast corner of the last mentioned lot; Murray Road.

(Public Plans P80-4, Perth 40 sheets 1 and 2 and P76-4.)

STATE HOUSING ACT, 1946.

Cancellation of Dedication.

Department of Lands and Surveys, Perth, 1st September, 1972.

Corres. 5750/49.

HIS Excellency the Governor in Executive Council has been pleased to cancel, under the provisions of the State Housing Act, 1946, the dedication of Derby Lots 445 and 447 to the purposes of the said Act. (Plan Derby Townsite.)

> F. W. BYFIELD, Under Secretary for Lands.

APPLICATIONS FOR LEASING.

Department of Lands and Surveys, Perth, 1st September, 1972.

Corres. 3921/66. APPLICATIONS are invited under section 116 of the Land Act, 1933-1971, for the leasing of Torbay AA Lot 180 for the purpose of "Experimental Viticulture" for a term of Ten (10) years at a rental of \$40 per annum, subject to the following conditions:

(1) The land shall not be used for any pur-pose other than "Experimental Viticulture" without the prior approval in writing of the Minister for Lands.

- (2) The lessee shall not without the previous consent in writing of the Minister for Lands assign, transfer, mortgage sublet or part with the possession of the demised land.
- (3) The land shall be occupied and used by the lessee for the purpose specified within nine months of the commencement of the lease and thereafter will be continuously so used to the satisfaction of the Minister.
- (4) All buildings, erections, paving, drainage and other works shall be to the approval of the Local Authority and the lessee shall perform, discharge and execute all requisitions and works unto the demised land as are or may be required by any local or public authority operating under any statute by-law or regulation.
- (5) The only residence permitted will be that of the lessee or a Manager or Manager/ Caretaker.
- (6) No structures will be erected without the prior approval in writing of the Minister for Lands.
- (7) Compensation shall not be payable to the lessee in respect of any improvements effected by him on the demised land and remaining thereon at the expiration or earlier determination of the lease.
- (8) It shall be lawful for the lessee at any time within the three calendar months immediately following the expiration of the term or earlier determination of the lease, to take down, remove, and carry away any buildings, structures, improvements and plant the property of the lessee.
- (9) The lessee shall, within twelve months from commencement of the lease, fence the external boundaries with a Stockproof fence to the satisfaction of the Minister.
- (10) The lessee shall not apply for a license to sell liquor without the prior written consent of the Minister. In the event of the granting of such a license the rent shall be subject to immediate reappraisal.
- (11) The Minister or his representative may enter the land for inspection at any reasonable time.
- (12) The lessee shall indemnify the Minister against all claims for damage to property or persons arising from the use of the land.

Applications must be lodged at the Department of Lands and Surveys, Perth, on or before Wednes-day, 20th September, 1972, accompanied by a deposit of \$22.50.

All applications lodged on or before that date will be treated as having been received on the closing date, and if there are more applications than one for the area, the application to be granted will be decided by the Land Board. (Plan 457A/40 A1.)

F. W. BYFIELD, Under Secretary for Lands.

APPLICATION FOR LEASING.

Carnarvon Lot 1184.

Holiday Chalets, Marina and Approach Channel. Department of Lands and Surveys,

Perth, 1st September, 1972.

Corres. 302/71.

APPLICATIONS are invited under section 117 of the Land Act, 1933-1971, for the leasing of Carnar-von Lot 1184 for the purpose of "Holiday Chalets, Marina and Approach Channel" for a term of 21 years at a rental of \$150 per annum subject to the following conditions: following conditions:-

- (a) The land shall not be used for any purpose other than "Holiday Chalets, Marina and Approach Channel" without the prior approval in writing of the Minister for Lands.
- (b) The rent shall be subject to reappraisal at the end of the seventh and fourteenth year of the term.

- (c) The lessee shall pay cost of survey when called upon.
- (d) The lessee shall not without the previous consent in writing of the Minister for Lands assign, transfer, mortgage sublet or part with the possession of the demised land prior to the establishment of the channel, marina and at least 12 of the residential units.
- (e) The lessee shall commence construction within nine (9) months, and shall proceed so that the channel, marina and at least 12 residential units shall be completed within two years, and a further 8 residential units completed within 3 years of the commencement of the lease.
- (f) All buildings, erections, paving, drainage and other works shall be to the approval of the Local Authority and the lessee shall perform, discharge and execute all requisitions and works unto the demised land as are or may be required by any local or public authority operating under any statute by-law or regulation.
- (g) The lessee shall maintain existing and future improvements to the satisfaction of the Minister for Lands.
- (h) Compensation shall not be payable to the lessee in respect of any improvements effected by him on the demised land and remaining thereon at the expiration or earlier determination of the lease.
- (i) It shall be lawful for the lessee at any time within the three calendar months immediately following the expiration of the term or earlier determination of the lease, to take down, remove, and carry away any buildings, structures, improvements and plant the property of the lessee.
- (j) All frontages shall be treated and maintained to give an appearance aesthetically pleasing consistent with the purpose of the lease according to a plan submitted to the Minister for Lands.
- (k) The lessee shall indemnify the Minister against all claims for damage to property or persons arising from the use of the land.
- (1) Compensation will not be payable for damage by flooding of the demised land.
- (m) Sea walls containing and protecting filled areas shall be constructed to specifications approved by Public Works Department, and the Local Authority.
- (n) The area within the sea walls, on which accommodation units are to be erected, shall be filled to levels as specified by the Local Authority.
- (o) The lessee shall undertake to keep open and free from silting, all areas dredged for boat harbour and approach channel. Neither the Crown nor the Shire of Carnarvon will accept responsibility for such maintenance.
- (p) Following completion of necessary filling to a level required by the local authority, the lessee shall surrender from his lease, an area as outlined in red at page 90, for development by the Local Authority as a public parking area.
- (q) The lessee shall abide by any and all relevant by-laws or regulations concerning the maintenance and marking of the channel and harbour area.
- (r) Development of Chalets, etc., shall be in accordance with the Model By-laws for Holiday Cabins and Chalets.
- (s) The channel and harbour area shall be dredged to provide a minimum depth of 3 feet at Low Water, the channel to have a minimum bottom width of 50 feet.
- (t) The Crown accepts no responsibility for the provision of services to the site.

The successful lessee shall be licensed for a period of two (2) years, on payment of a license fee of \$20 per annum, to obtain by dredging from

within the Turning Basin area indicated in blue on the print at page 17 of Lands and Surveys File 302/71 dredge spoil to a total permissible volume of 25,000 cubic yards, subject to payment of a nominal royalty of 2 cents per cubic yard. The spoil may be deposited on the south west bank of the Turning Basin, and in no circumstances may be disposed of for resale. The licensee shall lodge monthly, statutory declarations to reveal volumes of extracted material.

Subject to the allocation of a lease, survey action will be initiated to define the landward limits of the lease area.

Applications accompanied by a deposit of \$77.50 must be lodged at the Department of Lands and Surveys, Perth, on or before Wednesday, 20th September, 1972.

In the event of more applications than one being received the application to be granted will be decided by the Land Board.

> F. W. BYFIELD, Under Secretary for Lands.

OPEN FOR SALE

KIRUP LOT 121.

Department of Lands and Surveys, Perth, 1st September, 1972.

Corres. 1553/72.

HIS Excellency the Governor in Executive Council has been pleased to approve under section 45A of the Land Act, 1933-1971, of Kirup Lot 121 being made available for sale in fee simple for Residential Purposes at the purchase price of One Hundred Dollars (\$100.00) and subject to the following conditions:—

The purchaser of each lot shall erect thereon a residence to comply with local authority by-laws within two years from the date of sale. Failure to comply with this condition will render the license forfeitable. A transfer of the license will not be approved and a Crown Grant of the lot will not be issued until the purchaser has complied with the building condition, or has produced evidence that foundations for a building approved by the local authority have been erected and, also, that evidence has been produced to the local authority that it is intended to complete the building without delay.

Applications, accompanied by a deposit of \$10.00 must be lodged at the Department of Lands and Surveys, Perth, on or before Wednesday 27th September, 1972.

Balance of purchase money shall be paid within twelve months from the date of approval of the application by four quarterly instalments on the first days of January, April, July and October.

All applications lodged on or before that date will be treated as having been received on the closing date, and if there are more applications than one for the lot, the application to be granted will be decided by the Land Board.

(Plan Kirup Townsite.)

F. W. BYFIELD, Under Secretary for Lands.

OPEN FOR SALE NEWDEGATE LOT 74.

Department of Lands and Surveys,

Perth, 1st September, 1972.

Corres. 271/56.

HIS Excellency the Governor in Executive Council has been pleased to approve under section 45A of the Land Act, 1933-1971, of Newdegate Lot 74 being made available for sale in fee simple for Residential Purposes at the purchase price of One Hundred Dollars (\$100.00) and subject to the following conditions:—

The purchaser of the lot shall erect thereon a residence to comply with local authority by-laws within two years from the date of sale. Failure to comply with this condition will render the license forfeitable. A transfer of the license will not be approved and a Crown Grant of the lot will not be issued until the purchaser has complied with the building condition, or has produced evidence that foundations for a building approved by the local authority have been erected and, also, that evidence has been produced to the local authority that it is intended to complete the building without delay.

Applications, accompanied by a deposit of \$10.00 must be lodged at the Department of Lands and Surveys, Perth, before Wednesday, 27th September, 1972.

Balance of purchase money shall be paid within twelve months from the date of approval of the application by four quarterly instalments on the first days of January, April, July and October.

All applications lodged on or before that date will be treated as having been received on the closing date, and if there are more applications than one for the lot, the application to be granted will be decided by the Land Board.

(Plan Newdegate Townsite (Collier Street).)

F. W. BYFIELD,

Under Secretary for Lands.

OPEN FOR SALE.

Bremer Bay Lots 142, 143, and 144. Department of Lands and Surveys, Perth, 1st September, 1972.

Corres. 2273/70.

HIS Excellency the Governor in Executive Council has been pleased to approve under section 45A of the Land Act, 1933-1971, of Bremer Bay Lots 142, 143 and 144 being made available for sale in fee simple for the purpose of "Light Industry" at the purchase price of two hundred dollars (\$200.00) for each lot and subject to the following conditions:—

The purchaser of a lot shall erect thereon business premises to comply with local authority by-laws within two years from the date of sale. Failure to comply with this condition will render the license forfeitable. A transfer of the license will not be approved and a Crown Grant of a lot will not be issued until the purchaser has complied with the building condition, or has produced evidence that foundations for a building approved by the local authority have been erected and, also, that evidence has been produced to the local authority that it is intended to complete the building without delay.

Applications, accompanied by a deposit of \$20.00 must be lodged at the Department of Lands and Surveys, Perth, on or before Wednesday, 27th September, 1972.

Balance of purchase money shall be paid within twelve months from the date of approval of the application by four quarterly instalments on the first days of January, April, July and October.

All applications lodged on or before that date will be treated as having been received on the closing date, and if there are more applications than one for any lot, the application to be granted will be decided by the Land Board.

(Plan Bremer Bay Townsite.)

F. W. BYFIELD, Under Secretary for Lands.

NOW OPEN.

Port Hedland Lot 2061.

Department of Lands and Surveys, Perth, 1st September, 1972.

Corres. 119/71.

(3) - 10433

HIS Excellency the Governor in Executive Council has been pleased to approve under section 45A of the Land Act, 1933-1971, of Port Hedland Lot 2061 being made "Now Open" for sale in fee simple at the purchase price of eighteen dollars twenty five cents (\$18.25) and subject to the payments for improvements at valuation, in cash, should the successful applicant be other than the owner of such improvements.

Applications must be lodged at the Department of Lands and Surveys, Perth.

If there are more applications than one for the lot, the application to be granted will be decided by the Land Board.

(Plan Port Hedland, Sheet 5.)

F. W. BYFIELD, Under Secretary for Lands.

NOW OPEN.

Swan Location 8556.

Department of Lands and Surveys, Perth, 1st September, 1972.

Corres. 1932/64.

HIS Excellency the Governor in Executive Council has been pleased to approve under section 45A of the Land Act, 1933-1971, of Swan Location 8556 being made "Now Open" for sale in fee simple to adjoining holders only at the purchase price of ten dollars (\$10.00) and subject to the payments for improvements at valuation, in cash, should the successful applicant be other than the owner of such improvements.

Applications must be lodged at the Department of Lands and Surveys, Perth.

If there are more applications than one for the lot, the application to be granted will be decided by the Land Board.

(Plan P157-4.)

F. W. BYFIELD, Under Secretary for Lands.

LOCAL GOVERNMENT ACT, 1960-1971. Department of Lands and Surveys,

Perth, 1st September, 1972.

IT is hereby declared that, pursuant to the resolution of the City of Stirling, passed at a meeeting of the Council held on or about 2nd November, 1971, the undermentioned lands have been set apart, taken, or resumed under section 17 of the Public Works Act, 1902, for the purpose of a new road, that is to say:—

Stirling.

L. & S. 3613/71 (MR834), (M.R.D. 1395/60).

Road No. 4 (widening of part). That portion of Swan Location Z as delineated and coloured green and bordered brown on Land Titles Office Diagram 31524.

4.2 perches being resumed from Swan Location (Notice of intention to resume gazetted 19th November, 1971.)

(Public Plan P204-2NE)

IT is hereby declared that, pursuant to the resolution of the Town of Geraldton, passed at a meeting of the Council held on or about 11th September, 1968, the undermentioned lands have been set apart, taken, or resumed under section 17 of the Public Works Act, 1902, for the purpose of a new road, that is to say:—

Geraldton.

L. & S. 4543/65 (MR820), M.R.D. 739/69.

Road No. 14647. A strip of land irregular in width, widening as delineated and coloured dark brown on Original Plan 11493 commencing at the northwest corner of Geraldton Lot 1949 and extending as surveyed northeastward along the northwestern boundary of the said location and location 2395 and onwards to the western alignment of the surveyed road along the western boundary of Victoria Location 8059. Road No. 14648. A strip of land one chain wide, widening in parts as surveyed as delineated and coloured dark brown on Original Plan 11493 commencing at the southeast corner of Geraldton Lot 2395 and extending as surveyed northward along the eastern boundary of the said location to the southern alignment of Road No. 14647.

Road No. 14649. A strip of land one chain wide, widening at its commencement, leaving the northwestern alignment of Road No. 14441 within Location 8059 and extending as delineated and coloured dark brown on Lands and Surveys Diagram 75537 and as surveyed northwestward through the said location and Location 8060 to the western boundary of the latter location.

Road No. 14650. A strip of land one chain wide widening at its terminus commencing at the northwest corner of Location 8059 and extending as surveyed and as delineated and coloured dark brown on Lands and Surveys Diagram 75537 northeastward through the said location and Location 8060 to the southwestern alignment of Road No. 14649.

2.8 perches, being resumed from Geraldton Lot 2395.

4.8 perches, being resumed from Geraldton Lot 1949.

1 rood 8.7 perches being resumed from Victoria Location 8059.

(Notice of intention to resume gazetted 7th January, 1972 and 5th May, 1972.)

(Public Plan G37-4.)

This notice supersedes the notice published on page 844 of the Government Gazette dated 14th April, 1972.

IT is hereby declared that, pursuant to the resolution of the Shire of Balingup, passed at a meeting of the Council held on or about 29th May, 1969, the undermentioned lands have been set apart, taken, or resumed under section 17 of the Public Works Act, 1902, for the purpose of a new road, that is to say:—

Balingup. 1702/01 (R.3642).

Road No. 1393 (deviation). A strip of land one chain wide leaving the present road on the western alignment within Nelson Location 3520 and extending as delineated and coloured light and dark brown on Original Plan 11802 northwesterly through the said location then generally southwesterly through Nelson Locations 3528 and 759 to rejoin the present road on the eastern alignment within the lastmentioned location.

5 acres 1 rood 9 perches, being resumed from Nelson Location 3528.

4 acres 3 roods, being resumed from Nelson Location 759.

(Notice of intention to resume gazetted 26th May, 1972.)

(Public Plan 414D/40 C.4.)

IT is hereby declared that, pursuant to the resolution of the Shire of Brookton, passed at a meeting of the Council held on or about 7th September, 1970, the undermentioned lands have been set apart, taken, or resumed under section 17 of the Public Works Act, 1902, for the purpose of a new road, that is to say:—

Brookton.

15020/02 (R.3692).

Road No. 2010. (i) (Extension). A strip of land one chain wide, widening in parts leaving the eastern terminus of the present road at the southeastern corner of Avon Location 3511 and extending as surveyed easterly along the southern boundaries of Avon location 5862 thence northeasterly through location 4830 to the southern terminus of Road No. 2906 within the lastmentioned location. (ii) Widening). Those portions of Avon Locations 4845, 5861 and 5862 as delineated and coloured dark brown on Lands and Surveys Diagram 75601.

1 rood 2.5 perches, being resumed from Avon Location 4845.

2 roods 13.9 perches, being resumed from Avon Location 5862.

1 rood 6.3 perches, being resumed from Avon Location 5861.

(Notice of intention to resume gazetted 9th June, 1972.)

(Public Plan 343D/40C3.)

IT is hereby declared that, pursuant to the resolution of the Shire of Brookton, passed at a meeting of the Council held on or about 23rd April, 1971, the undermentioned lands have been set apart, taken, or resumed under section 17 of the Public Works Act, 1902, for the purpose of a new road, that is to say:—

Brookton.

8651/10, Vol. 2 (R.3690).

Road No. 4015 (widening of part). Those portions of Avon Locations 4704 and 3421 as delineated and coloured dark brown on Lands and Surveys Diagram 75443.

1 acre 0 roods 0.7 perches, being resumed from Avon Location 3421.

3 roods 1.5 perches, being resumed from Avon Location 4704.

(Notice of intention to resume gazetted 9th June, 1972.)

(Public Plan Youraling 40, Sheet 4.)

IT is hereby declared that, pursuant to the resolution of the Shire of Brookton, passed at a meeting of the Council held on or about 22nd March, 1967, the undermentioned lands have been set apart, taken, or resumed under section 17 of the Public Works Act, 1902, for the purpose of a new road, that is to say:—

Brookton. 2053/66 (R.3693).

Road No. 14731. A strip of land two chains wide widening at its terminus commencing at the southwest corner of Avon Location 28196 and extending as delineated and coloured mid and dark brown on Lands and Surveys Diagram 72221 northward along the western boundary of the said Location Crown land and Location 28165 to the southern alignment of Road No. 6768 at the northwest corner of the latter Location.

8 perches, being resumed from Avon Location 28165.

(Notice of intention to resume gazetted 9th June, 1972.)

(Public Plan Youraling 40, Sheet 3.)

IT is hereby declared that, pursuant to the resolution of the Shire of Brookton, passed at a meeting of the Council held on or about 24th February, 1971, the undermentioned lands have been set apart, taken, or resumed under section 17 of the Public Works Act, 1902, for the purpose of a new road, that is to say:—

Brookton. 886/71 (R.3691).

Road No. 3102. (i) (Extension). A strip of land one chain wide leaving the terminus of the present road at the southwestern corner of Avon Location 10220 and extending as surveyed westerly along the southern boundary of Location 5459 to its southwestern corner. 1 rood 15.7 perches, being resumed from Avon Location 5459.

 $2 \ {\rm roods} \ 14.4$ perches, being resumed from Avon Location 10220.

(Notice of intention to resume gazetted 9th June, 1972.)

(Public Plan Youraling 40, Sheet 3.)

It is hereby declared that, pursuant to the resolution of the Shire of Cuballing, passed at a meeting of the Council held on or about 16th March, 1971, the undermentioned lands have been set apart, taken, or resumed under section 17 of the Public Works Act, 1902, for the purpose of a new road, that is to say:—

Cuballing.

1041/71 (R.3702).

Road No. 12898 (extension). A strip of land one chain wide widening as delineated and coloured dark brown on Lands and Surveys Diagram 75405 leaving the southern terminus of the present road at the southwestern corner of Williams Location 3919 and extending as surveyed southerly and easterly along the western and southern boundaries of Wickepin Lot 223; thence southeasterly along the southwestern boundary of Lot 405 to the southwestern corner of the lastmentioned lot.

1 acre 0 roods 33.6 perches, being resumed from Wickepin Lot 223.

32.3 perches, being resumed from Wickepin Lot 252.

(Notice of intention to resume gazetted 9th June, 1972.)

(Public Plan 378B/40 D2.)

IT is hereby declared that pursuant to the resolution of the Shire of Dardanup, passed at a meeting of the Council held on or about 24th August, 1970, the undermentioned lands have been set apart, taken, or resumed under section 17 of the Public Works Act, 1902, for the purpose of a new road, that is to say:—

Dardanup.

3195/62 (R.3811).

Road No. 14732. (i) A strip of land one chain wide, widening at its commencement and terminus commencing at the northern alignment of Road No. 1531 (Hamilton Road) at the southeastern corner of Lot 58 of Leschenault Location 6 and extending as surveyed on Land Titles Office Plan 6230 Sheet 1, northeastwards and northwards to the southern alignment of a surveyed road on the northern boundary of Lot 29 of Leschenault Location 6.

(ii) (Widening of part). That portion of Wellington Location 4934 (Reserve 27516) as delineated and coloured dark brown on Lands and Surveys Diagram 75582.

Reserve 27516 is hereby reduced by 11.2 perches. (Public Plan B71-4.)

IT is hereby declared that pursuant to the resolution of the Shire of Donnybrook-Balingup passed at a meeting of the Council held on or about 17th June, 1970, the undermentioned lands have been set apart, taken, or resumed under section 17 of the Public Works Act, 1902, for the purpose of a new road, that is to say:—

Donnybrook-Balingup.

2466/70 (MR832) M.R.D.134/70.

Road No. 745 (widening of Part). Those portions of Preston Agricultural Area Lot 242 and Railway Reserve as delineated and coloured dark brown on Lands and Surveys Diagram 75195.

7.8 perches being resumed from Preston Agricultural Area Lot 242.

(Notice of intention to resume gazetted 19th May, 1972.)

(Public Plan 414B/40 E.1.)

IT is hereby declared that, pursuant to the resolution of the Shire of Esperance, passed at a meeting of the Council held on or about 26th June, 1970, the undermentioned lands have been set apart, taken, or resumed under section 17 of the Public Works Act, 1902, for the purpose of a new road, that is to say:—

Esperance. 3025/66 (R.3507).

Road No. 4368 (deviation). A strip of land irregular in width leaving the south eastern alignment of the present road within Esperance Location 706 and extending as delineated and coloured dark brown on Original Plan 11890 south easterly through the said location and location 704 (Reserve 23043) to the western alignment of the present road within the lastmentioned location.

Road No. 14754. (i) A strip of land one chain wide leaving Road No. 4368 on its south western alignment and extending as surveyed southerly along the eastern boundaries of Esperance Location 706 and 705 (Reserve No. 15818) south eastern corner of the last mentioned location.

(ii) (deviation and widening of parts.) That portion of Esperance Location 704 (Reserve 23043) as delineated and coloured dark brown on Original Plan 11890.

Road No. 13536 (extension). A strip of land one chain wide widening as delineated and coloured dark brown on Lands and Surveys Diagrams 75233 and 75234 leaving the north western terminus of the present road on the northern boundary of Esperance Location 457 and extending as surveyed northwesterly along the southern boundaries of Locations 377, 388, 469 to the southwestern corner of the lastmentioned location.

26.9 perches, being resumed from Esperance Location 469.

1 rood 3.1 perches, being resumed from Esperance Location 672.

3 acres 0 roods 38 perches, being resumed from Esperance Location 706.

Reserve 23043 is hereby reduced by 7 acres 1 rood 29 perches.

(Notice of intention to resume gazetted 30th June, 1972.)

(Public Plan Esperance 50,000 A1.)

IT is hereby declared that, pursuant to the resolution of the Shire of Gosnells, passed at a meeting of the Council held on or about 10th January, 1972, the undermentioned lands have been set apart, taken, or resumed under section 17 of the Public Works Act, 1902, for the purpose of a new road, that is to say:—

Gosnells.

L & S 321/72 (MR842), M.R.D. 97/72.

Road No. 3349 (widening). That portion of Lot 1 of Canning Location 13 as delineated and coloured dark brown on Lands and Surveys Diagram 75928.

0.7 perches being resumed from Canning Location 13.

(Notice of intention to resume gazetted 11th February, 1972.)

(Public Plan F64-4.)

IT is hereby declared that, pursuant to the resolution of the Shire of Kondinin, passed at a meeting of the Council held on or about 25th June, 1970, the undermentioned lands have been set apart, taken, or resumed under section 17 of the Public Works Act, 1902, for the purpose of a new road, that is to say:—

Kondinin. 1887/70 (R.3688).

Road No. 14744. A strip of land 150 links wide leaving the western alignment of Road No. 10922 on the easternmost eastern boundary of Roe Location 2374 and extending as delineated and coloured dark brown on Lands and Surveys Diagram 75196 northwesterly through the said location to the eastern alignment of a surveyed road extending northward through the said location.

13 acres 2 roods 21 perches, being resumed from Roe Location 2374.

(Notice of intention to resume gazetted 9th June, 1972.)

(Public Plan 346/80 C2.)

IT is hereby declared that, pursuant to the resolution of the Shire of Kulin, passed at a meeting of the Council held on or about 3rd December, 1969, the undermentioned lands have been set, apart, taken, or resumed under section 17 of the Public Works Act, 1902, for the purpose of a new road, that is to say:—

Kulin. 4304/69 (R.3668).

Road No. 7084 (extension). A strip of land irregular in width leaving the western terminus of the present road at the southwestern corner of Williams Location 10342 and extending partly unsurveyed and as delineated and coloured mid and dark brown on Original Plan 11622 generally westerly along the northern boundaries of Williams Location 10334, Location 11667 and through Location 10095 to the eastern alignment of Road No. 14357 on the western boundary of the lastmentioned location.

6 acres 0 roods 30 perches, being resumed from Williams Location 10334.

8 acres 0 roods 24 perches, being resumed from Williams Location 10095.

Reserve 11667 is hereby reduced by 1 rood 24.9 perches.

(Notice of intention to resume gazetted 26th May, 1972.)

(Public Plan 376/80 B3.)

IT is hereby declared that, pursuant to the resolution of the Shire of Manjimup, passed at a meeting of the Council held on or about November, 1968, and 9th October, 1969, the undermentioned lands have been set apart, taken, or resumed under section 17 of the Public Works Act, 1902, for the purpose of a new road that is to say:—

Manjimup.

L. & S. 212/69 (MR836), M.R.D. 976/68.

Road No. 14727 (i). A strip of land one chain wide commencing on the western boundary of Nelson Location 10333 and extending as surveyed easterly through the said Location northeasterly along the southern and northeastern boundary of Location 11937; thence generally easterly through Location 6630 (State Forest No. 41) and along the southern boundaries 6619, 6618 and 6631 (State Forest No. 41) and through Reserve No. 18705 to the southwestern alignment of Road No. 9696 (South Western Highway) within the said Reserve.

(ii) (Deviation of part). A strip of land varying in width widening at its terminus commencing on the western boundary of Nelson Location 10333 and extending as delineated and coloured dark brown on Original Plans 12005 and 11809 easterly and northeasterly through the said location and Locations 10336 (State Forest No. 41), 11937 and 10337; thence easterly through Locations 6630, 6619, 6618, 6626 and 6631 (State Forest No. 41) and through Reserve 18705 to the southwestern alignment of Road No. 9676 (South Western Highway) within the said Reserve.

3 acres 0 roods 3 perches, being resumed from Nelson Location 10333.

2 acres 2 roods 4 perches, being resumed from Nelson Location 11937.

1 acre 3 roods 2.9 perches, being resumed from Nelson Location 10337.

State Forest No. 41 is hereby reduced by 27 acres 1 rood 12.1 perches.

Reserve Class "A" 18705 is hereby reduced by 3 roods 6.8 perches.

(Notice of intention to resume gazetted 12th November, 1971.)

IT is hereby declared that, pursuant to the resolu tion of the Shire of Mundaring, passed at a meetin of the Council held on or about 17th March, 197(the undermentioned lands have been set apartaken, or resumed under section 17 of the Publi Works Act, 1902, for the purpose of a new road that is to say:—

Mundaring. 2078/62 (R.3231).

Road No. 1784 (deviation of part). A strip of lan one chain wide, leaving the western alignment c the present road within Reserve No. 23165 an extending as delineated and coloured dark brow on Lands and Surveys Diagram 75691 northwest ward through the said Reserve to the souther alignment of Road No. 3707.

The area of Reserve No. 23165 is hereby reduce by 1 acre 2 roods 13.6 perches.

(This notice supersedes the notice published i the Government Gazette dated 21st August, 197(page 2627).

(Public Plan 1B/20SE F2.)

IT is hereby declared that, pursuant to the resolu tion of the Shire of Nyabing-Pingrup, passed at meeting of the Council held on or about 23rd Octc ber, 1970, the undermentioned lands have been se apart, taken, or resumed under section 17 of th Public Works Act, 1902, for the purpose of a ne' road, that is to say:—

Nyabing-Pingrup.

1592/64 (R.3701).

Road No. 5304 (widening of part). That portio of Williams Location 9778 as delineated an coloured dark brown on Lands and Surveys Dia gram 75564.

1 rood 13.3 perches being resumed from William Location 9778.

(Notice of intention to resume gazetted 9th June 1972.)

(Public Plan 407/80 CD3.)

IT is hereby declared that, pursuant to the resc lution of the Shire of Quairading, passed at meeting of the Council held on or about 15t July, 1970, the undermentioned lands have bee set apart, taken, or resumed under section 17 (the Public Works Act, 1902, for the purpose of new road, that is to say:—

Quairading.

4228/13 (R.3696).

Road No. 14743. A strip of land one chain wić widening as delineated and coloured dark brow on Lands and Surveys Diagram 75676 leaving th eastern alignment of Road No. 2972 at the south western corner of Avon Location 7153 and extending as surveyed easterly along the southern bour daries of the said location and location 1121 thence northeasterly along the southeastern bour daries of location 11213 and 7733 to the south western alignment of Road No. 733 at the south eastern corner of the lastmentioned location.

12 perches being resumed from Avon Locatio 11213.

(Notice of intention to resume gazetted 9t June, 1972.)

(Public Plan 3c/40D4.)

IT is hereby declared that, pursuant to the resc lution of the Shire of Rockingham, passed at meeting of the Council held on or about 10t September, 1968, the undermentioned lands hav been set apart, taken, or resumed under section 1 of the Public Works Act, 1902, for the purpose (a new road, that is to say:---

Rockingham.

L. & S. 2994/68 (MR832), M.R.D.709/68.

Road No. 14726 (Patterson Road). A strip (land three chains wide, widening in parts extendin as delineated and coloured dark brown on Origin: Plan 12002 generally southerly from the souther alignment of Road No. 14705 within Reserve 21018 and through the said reserve and Reserve 7490 to the northern alignment of Road No. 10918 (Dixon Road).

Road No. 14669 (Victoria Street). A strip of land two chains wide widening at the commencement, and terminus as delineated and coloured dark brown on Original Plan 12002 commencing at the southwestern corner of Lot 21 of Rockingham Lot 80 and extending southeasterly along the southern boundaries of the said lot, Lot 22 of Rockingham 80, Lot 21 of Rockingham 81, 23 and 24 of Rockingham Lot 82 and through vacant Crown land to the northwestern alignment of Road No. 14726 (Patterson Road).

Reserve 21018 and 7490 are hereby reduced by 4 acres 2 roods 6 perches and 54 acres 1 rood 22 perches respectively.

(Public Plans R9-4, R24-4, R25-4.)

This notice supersedes the notice published on page 2047 in the *Government Gazette* of the 23rd June, 1972.

IT is hereby declared that, pursuant to the resolution of the Shire of Wandering, passed at a meeting of the Council held on or about 24th February, 1969 and 6th January, 1970, the undermentioned lands have been set apart, taken, or resumed under section 17 of the Public Works Act, 1902, for the purpose of a new road, that is to say:—

Wandering.

8651/10, V.2 (R.3690).

Road No. 14027. (i) (Extension). A strip of land one chain wide widening as delineated and coloured dark brown on Original Plan 11817 leaving the eastern terminus of the present road at the northeastern corner of Avon Location 5610 and extending generally easterly along the northern boundaries of Avon Location 5611, 7179 and 14924 through location 5936 to the eastern corner of location 14924.

(ii) (Deviation of part). A strip of land one chain wide leaving the present road within Avon Location 5936 and extending as delineated and coloured dark brown on Original Plan 11817 generally southeasterly through the said location and location 14924 to the southwestern alignment of the present road including the intersecting portion of Road No. 4356.

I acre 1 rood 25 perches, being resumed from Avon Location 5936.

1 rood 8.4 perches, being resumed from Avon Location 7179.

1 acre 1 rood 2.5 perches, being resumed from Avon Location 14924.

(Notice of intention to resume gazetted 9th June, 1972.)

(Public Plan Youraling 40, Sheet 3.)

IT is hereby declared that, pursuant to the resolution of the Shire of Wongan-Ballidu, passed at a meeting of the Council held on or about 16th March, 1972, the undermentioned lands have been set apart, taken, or resumed under section 17 of the Public Works Act, 1902, for the purpose of a new road, that is to say:—

Wongan-Ballidu.

2468/59 (R.3832).

Road No. 9783 (extension). A strip of land one chain wide, widening as delineated and coloured mid brown on Original Plan 11887, leaving the southern terminus of the present road on the northern Townsite boundary and extending partly surveyed along the eastern boundaries of Ballidu Lots 152, 153, 155, 159 to 162 inclusive to the western alignment of Road No. 6041.

Road No. 14751. A strip of land one chain wide widening at its terminus and as delineated and coloured mid brown on Original Plan 11887 commencing at the southwestern corner of Ballidu Lot 155 and extending as surveyed easterly and northeasterly along the southern and southeastern boundary of the said lot. Road No. 14752. A strip of land one chain wide widening at its terminus and as delineated and coloured mid brown on Original Plan 11887 commencing at the southwestern corner of Ballidu Lot 162 and extending as surveyed easterly along the southern boundary of the said lot to the western alignment of Road No. 6041.

(Public Plan Ballidu Townsite.)

IT is hereby declared that, pursuant to the resolution of the Shire of Woodanilling, passed at a meeting of the Council held on or about 1st September, 1970, the undermentioned lands have been set apart, taken, or resumed under section 17 of the Public Works Act, 1902, for the purpose of a new road, that is to say:—

Woodanilling.

2558/70 (R.3715).

Road No. 14753. A strip of land one chain wide widening as delineated and coloured dark brown on Lands and Surveys Diagram 75644 commencing on the southeastern corner of Kojonup Location 6522 and extending as surveyed northeastern along the southeastern boundaries of the said location and Locations 1705, 1746 and part of the eastern boundary of 1786 to the southern alignment of Road No. 2588.

36.4 perches, being resumed from Kojonup Location 1746.

Notice of intention to resume gazetted 30th June, 1972.

(Public Plans 408D/40 A4.) (Katanning 40, Sheet 1.)

Luturining 10, 611000 1.,

And whereas His Excellency the Governor has declared that the said lands have been set apart, taken, or resumed for the purpose of the said roads, and that plans of the said lands might be inspected at the Department of Lands and Surveys, Perth, it is hereby notified that the lands described above are roads within the meaning of the Local Government Act, 1960-1971, subject to the provisions of the said Act.

Dated this 23rd day of August, 1972.

By Order of His Excellency,

H. D. EVANS, Minister for Lands.

BUSH FIRES ACT, 1954.

Notice to all Owners and/or Occupiers of Land in the Town of Northam.

PURSUANT to the powers contained in section 33 of the above Act, you are hereby required on or before the 1st day of November, 1972, or within fourteen days of the date of your becoming owner or occupier, should this be after the 1st day of November, 1972, to remove from the land owned or occupied by you, all infianmable materials or to clear firebreaks in accordance with the following and thereafter to maintain the land or the firebreak clear of infianmable material up to and including the 31st day of March, 1973:---

- (1) where the area of the land is one-half of one acre or less all infiammable material on the land shall be removed from the whole of the land.
- (2) where the land exceeds one-half of one acre in area, firebreaks at least 10 feet wide shall be cleared of all infiammable material immediately inside all external boundaries of the land and also immediately surrounding all buildings situated on the land.

If it is considered to be impracticable for any reason to clear firebreaks or to remove infiammable material from land as required by this notice, you may apply to the Council or its duly authoorised officer, not later than the 1st November, 1972, for permission to provide firebreaks in alternative positions or to take alternative action to abate fire hazards on the land. If permission is not granted by the Council or its duly authorised officer, you shall comply with the requirements of this notice.

"Inflammable material" is defined for the purpose of this notice to include bush, timber, boxes, cartons, paper and like inflammable materials, rubbish, and also any combustible matter, but does not include green standing trees, or growing bushes and plants in gardens or lawns.

The penalty for failing to comply with this notice is a fine of not less than \$10, nor more than \$200 and a person in default is also liable, whether prosecuted or not, to pay the cost of performing the work directed in this notice if it is not carried out by the owner or occupier by the date required by this notice.

If the requirements of this notice are carried out by burning, such burning must be in accordance with the relevant provisions of the Bush Fires Act.

The Prohibited Burning Period will be from 1st November, 1972 to 14th February, 1973.

By Order of the Council.

1st August, 1972.

F. C. DAVIES, Acting Town Clerk.

BUSH FIRES ACT, 1954. Town of Geraldton.

Notice to all Owners and/or Occupiers of Land in the Town of Geraldton.

PURSUANT to the powers contained in section 33 of the above Act, you are hereby required on or before the 14th day of December, 1972, or within fourteen days of the date of your becoming owner or occupier should this be after the 14th day of December, 1972, to remove from the land owned or occupied by you, all inflammable materials or to clear firebreaks in accordance with the following and thereafter to maintain the land or the firebreaks clear of inflammable material up to and including the 31st day of March, 1973:—

- (1) Where the area of the land is one-half of one acre or less, all inflammable material on the land shall be removed from the whole of the land.
- (2) Where the land exceeds one-half of one acre in area, firebreaks at least 6 feet wide shall be cleared of all inflammable material immediately inside all external boundaries of the land and also immediately surround-ing all buildings situated on the land.

If it is considered to be impracticable for any reason to clear firebreaks or to remove inflammable material from land as required by this notice, you may apply to the Council or its duly authorised officer, not later than the 15th November, 1972, for permission to provide firebreaks in alternative positions or to take alternative action to abate fire hazards on the land. If permission is not granted by the Council or its duly authorised officer, you are to comply with the requirements of this notice. Inflammable material is defined for the purpose of this notice to include bush, timber, cartons, paper and like inflammable materials, rubbish and also any combustible matter, but does not include green standing trees, or growing bushes and plants in gardens or lawns.

The penalty for failing to comply with this notice is a fine of not less than \$10, nor more than \$200, and a person in default is also liable, whether prosecuted or not, to pay the cost of performing the work directed in this notice if it is not carried out by the owner or occupier by the date required by this notice.

If the requirements of this notice are carried out by burning, such burning must be in accordance with the relevant provisions of the Bush Fires Act.

By Order of the Council,

J. F. CAMERON, Town Clerk.

BUSH FIRES ACT, 1954.

Notice to all Owners and/or Occupiers of Land in the Shire of Albany.

PURSUANT to the powers contained in section 33 of the above Act, you are hereby required to clear of all inflammable material firebreaks not less than 6 feet wide as set out hereunder on or before the 15th day of November, 1972, if the land is situated north-east of the boundary described hereunder and on or before the 15th day of December, 1972, if the land is situated south-west of the boundary described hereunder. If you become owner or occupier of land after either of these dates you are required to comply with the terms of this notice within 14 days of the date of your becoming owner or occupier of such land. The firebreaks required by this notice are to be maintained clear of inflammable material up to and including the 30th day of March, 1973.

- 1. Rural Land (All land other than that (a) included in a townsite or (b) included in an area subdivided for residential or other purposes).
- 1.1 Immediately surrounding all land being used for pasture or crop and;
- 1.2 Immediately surrounding all buildings, haystacks and fuel ramps; and
- 1.3 Immediately surrounding any drum or drums which are normally used for the storage of fuel whether they contain fuel or not; and
- 1.4 Immediately surrounding land on which bush has been bulldozed, chained or prepared in any similar manner for burning regardless of whether you intend to burn the bush or not.
- Townsite Land (Land in any townsite or any area subdivided for residential or other purposes).
- 2.1 Immediately inside all external boundaries of the land; and
- 2.2 Immediately surrounding all buildings situated on the land.

Boundary.

Commencing at the westernmost corner of Plantagenet Location 5973, a point on the western boundary of the shire and extending generally easterly along the southern boundaries of Location of the southern boundary of Location 5949, thence easterly to and along the southern boundary of Location 5949 to its southeasternmost corner thence northerly along the easternmost boundary of Location 5949 and its prolongation northerly to the southern boundary of Location 5950; thence easterly along part of the southern boundary of Location 5950 and the southern boundaries of Location 5951 and 6688 to the southeast corner of Location 6688; thence northerly along part of the eastern boundary of Location 6688 to the prolongation westward of the northern boundary of Location westward of the horthern boundary of Loca-tion 6475; thence westerly to and along the northern boundary of Location 6475 to the north corner of Location 6487, thence southeasterly along the northeast side of Location 6487 to the prolongation southwesterly of the northwesterm side of Location 6812; thence northeasterly to and along the northwesterm side of Location 6812 to its along the northwestern side of Location 6812 to its northern corner; thence southeasterly along the northeastern boundaries of Locations 6812 and 6489 to the western corner of Location 6489; thence generally easterly to and along the northern boundaries of Locations 6491, 6505, 6506 and 6507 to the western boundary of Location 6811; thence northerly and easterly along the western and northern boundaries of 6811 and the northern boundary of Location 1073 to the northeast corner of Location 1073; thence southerly, easterly, northerly and again easterly along boundaries of Location 6472 and onwards to the western boundary of Location 7013; then southerly along that boundary to the northern boundary of Location 3835; thence easterly, southerly, again easterly and again southerly along boundaries of Location 3835 and onwards to the shores of the Indian Ocean.

If it is considered to be impracticable for any reason to clear firebreaks as required by this notice, you may apply to the Council or its duly authorised officer not later than 14 days prior to the date by which the firebreaks are required by this notice for permission to provide firebreaks in alternative positions on the land.

If permission is not granted by the Council or its duly appointed officer you shall comply with the requirements of this notice.

The penalty for failing to comply with this notice is a fine of not les than \$10 nor more than \$200 and a person in default is also liable, whether prosecuted or not, to pay the cost of performing the work directed in this notice, if it is not carried out by the owner or occupier by the date required by this notice.

If the requirements of this notice are carried out by burning, such burning must be in accordance with the relevant provisions of the Bush Fires Act.

By Order of the Council,

F. P. JAGO Shire Clerk.

BUSH FIRES ACT, 1954.

Shire of Augusta-Margaret River.

Notice to Owners and/or Occupiers of Land in the Shire of Augusta-Margaret River.

PURSUANT to the powers contained in section 33 of the above Act, you are hereby required on or before the 20th day of December, 1972, to plough, cultivate, scarify or otherwise clear and thereafter maintain free of all infiammable material, firebreaks not less than six (6) feet wide in the following positions:-

- (1) Inside and along the boundaries of all cleared or part cleared land where such land is under pasture or crop and abuts formed public roads.
- (2) Within a perimeter of 30 ft. of all buildings and haystacks on the land, and thereafter maintain such firebreaks clear of all infiammable materials up to and including the 15th April, 1973.

Firebreaks in the situations described hereunder will be accepted as complying with the requirements of this notice, so far as it applies to the common boundary between the land of the owner or occupier and the abutting land referred to hereunder.

- (a) Where the land of an owner or occupier abuts on a public road and the owner or occupier has burned or cleared the bush between the road formation and the common boundary.
- (b) Where the land of an owner or occupier abuts on Crown Land or a Reserve and the owner or occupier has cleared a firebreak Land or Reserve along the common boundary.

Provided that if for any reason it is impracticable to clear a firebreak in the position or positions required by the office, the approval of a bush fire control officer appointed by the Shire of Augusta-Margaret River shall be obtained to place the firebreak in an alternative position.

In respect of land owned or occupied by you within any Townsite or any area subdivided for Residential purposes, you shall:---

- (a) Where the area of the land is one half of one acre or less, remove all infiammable material on the land from the whole of the land, and
- (b) Where the area of land exceeds one half of one acre, clear of all infiammable material, firebreaks at least 6 ft. wide immediately inside all external boundaries of the land and also immediately sur-rounding all buildings and haystacks situated on the land, and

(c) Maintain such firebreaks clear of all infiammable materials up to and including the 15th April, 1973.

If the requirements of this notice are carried out by burning, such burning must be in accord-ance with the relevant provisions of the Bush Fires Act.

Dated this 24th day of August, 1972.

By Order of the Council, J. D. REIDY-CROFTS, Shire Clerk.

BUSH FIRES ACT, 1954.

Shire of Boyup Brook.

Notice to Owners and Occupiers of Land.

PURSUANT to section 33 of the Bush Fires Act, all owners and occupiers of land within the Shire of Boyup Brook are hereby required on or before 30th November, 1972, to establish firebreaks clear of all inflammable materials and thereafter maintain such firebreaks clear of all infiammable materials until the 15th day of April, 1973, in the following positions on land owned or occupied by them:-

Rural Lands.

(a) A six feet minimum firebreak around all areas of each 500 acres of cleared or part cleared land positioned not more than 2 chains inside a perimeter of such clearing unless an alternate positioning is agreed to by the control officer. Council to be informed by the landholder before 1st October, 1972, of any alternate positioning of firebreaks.

This notification must contain the signature of the control officer. All variations must be applied for each year when additional clearing has been carried out by the landholder. Brigade Group variations to be notified by Brigade Area Representatives.

(b) When crops are to be harvested for grain, there are three alternatives:-

- (a) A 10 feet firebreak inside the crop paddock.
- (b) A 6 feet firebreak plus a 6 feet mown strip inside the crop paddock.

(c) A 6 feet firebreak in the adjoining paddock.

All persons growing crop who do not intend to harvest the same must notify the Council before 30th November, 1972-

(c) When any cleared, or partly cleared land abuts a railway reserve a firebreak not less than 6 feet wide shall be cleared within 10 feet and parallel to the common boundary.

(d) A firebreak 10 feet wide shall be cleared not less than 1 chain and not more than 5 chains from the perimeter of all buildings, haystacks, homesteads and fuel storage areas by 30th November, 1972, and the area between the firebreaks and the building or haystack cleared of all infiammable material by 15th December, 1972.

(e) The control officer can approve a well burnt roadside as a substitute for a firebreak inside the property.

Townsites.

On or before 15th December, 1972, all town lots under one acre in area and all fuel depots within the Shire are required to be cleared of all debris or infiammable material. A spade break of not less than two feet is to be cleared round the boundaries of all occupied and unoccupied lots. Lots of one acre and over are to have a minimum 6 feet firebreak installed around all external boundaries.

Provided that if, for any reason, it is impracticable to complete the clearing of firebreaks by the dates required by this notice, application must be made in writing to the Boyup Brook Shire Council not later than the 30th November, 1972, for permission to complete breaks by a later date. Owners or occupiers with land adjacent to Crown land or Forest land may place their firebreaks in that land provided that the Council is notified accordingly by 30th November, 1972.

Penalty not less than ten dollars nor more than two hundred dollars, in addition to which the Council may have the work carried out and recover the cost of such work from the owner and/or occupier.

Dated this twenty second day of August, 1972.

By Order of the Council,

L. G. AMEY, Shire Clerk.

BUSH FIRES ACT, 1954.

Shire of Bruce Rock.

Notice to owners and occupiers of land within the Municipality of the Shire of Bruce Rock.

UNDER the provisions of the above Act, you are hereby required to:---

Agricultural Land.

1. On or before the 25th October, 1972, prepare and thereafter maintain until 31st March, 1973, an effective firebreak of not less than eight (8) feet in width:---

- (a) Around the boundary of your property;(b) In such other positions as is necessary to divide land in causa of 500 causa into
- divide land in excess of 500 acres into areas not exceeding 500 acres, each completely surrounded by a firebreak; and (c) Around all buildings, haystacks and fuel
- storages.

2. On or before the 31st January, 1973, clear all scrub stubble and other inflammable material to a width of sixty (60) feet around the boundary of any area of scrub or fallen timber to be burned.

Townsite Land.

3. On or before the 20th October, 1972, remove all bush and infiammable material from vacant townsite land. Where buildings are erected on the land, prepare and thereafter maintain until the 31st March, 1973, effective firebreaks around the perimeter of such buildings and inside and along the whole boundary of the land, cleared of all infiammable material to a width of at least three (3) feet or where the boundary is closer than three (3) feet then for that lesser distance. Where a woodheap is situated on the boundary of the land, a spade break of at least three (3) feet wide is to be made around that part of the woodheap not on the boundary.

All firebreaks to be prepared and maintained to the satisfaction of the Shire Clerk and/or the Chief Fire Control Officer or his deputy.

N. N. McDONALD,

Shire Clerk.

BUSH FIRES ACT, 1954. Shire of Capel.

Notice to Owners and/or Occupiers of Land Within the Shire of Capel.

PURSUANT to powers contained in section 33 of the above Act you are hereby required on or before the 30th day of November, 1972, to remove from the land owner or occupied by you all infiammable material or to clear firebreaks in accordance with the following and thereafter to maintain the land or the firebreaks clear of infiammable material up to and including the 15th day of April, 1973:—

1. Rural Land: In respect of land owned or occupied by you other than within a townsite you shall—

- (a) Clear of all infiammable material, firebreaks not less than 6 feet wide at a distance of not more than 5 chains from the perimeter of all buildings and/or haystacks so as to completely surround the buildings and/or haystacks.
- (b) Clear of all infiammable material, firebreaks at least 6 feet wide immediately inside all external boundaries of all land any part which abuts a public road, or Railway Reserve.

2. Townsite Land: In respect of land owned or occupied by you within any townsite in the Shire of Capel you shall—

- (a) Where the area of the land is on half of one acre or less you shall remove all infiammable material on the land from the whole of the land.
- (b) Where the area of the land exceeds one half of one acre you shall clear of all infiammable material, firebreaks not less than 6 feet wide immediately inside all external boundaries of the land.

If it is considered impracticable for any reason to clear firebreaks or remove infiammable material from the land as required by this notice you may make written application to the Shire Council not later than the 10th day of November, 1972, for permission to provide firebreaks in alternative positions or to take alternative action to abate fire hazards on the land.

This application must be countersigned by the Bush Fire Control Officer for the area in which the land is situated to signify his agreement to the variation. If permission is not granted by the Council or its duly authorised officer, you shall comply with the requirements of the notice.

"Infiammable material" is defined for the purpose of this notice to include bush, timber, boxes, cartons, paper and like infiammable materials, rubbish and also any combustible matter, but does not include green standing trees, or growing bushes and plants in gardens or lawns.

Penalty.

The penalty for failing to comply with this notice is a fine of not less than \$10 nor more than \$200 and a person in default is also liable whether prosecuted or not to pay the costs of performing the work directed in this notice if it is not carried out by the owner or occupier by the date required by this notice.

Dated this 31st day of August, 1972.

By Order of the Council,

W. M. WRIGHT, Shire Clerk.

BUSH FIRES ACT, 1954.

Notice to all Owners and/or Occupiers of Land in the Shire of Dundas.

PURSUANT to the powers contained in section 33 of the above Act, you are hereby required on or before the 25th day of October, 1972, to clear of all infiammable material firebreaks not less than 10 feet wide in the following positions on all rural and townsite land owned or occupied by you and thereafter to maintain the firebreaks clear of infiammable material up to and including the 15th day of April, 1973:—

- (1) immediately inside all external boundaries of cleared land; and
- (2) in such other positions as is necessary to divide cleared or partly cleared land in excess of 500 acres into areas not exceeding 500 acres each completely surrounded by a firebreak; and
- (3) immediately surrounding all buildings, haystacks, and fuel ramps situated on the land; and
- (4) immediately surrounding any drum or drums situated on the land which are normally used for the storage of fuel, whether they contain fuel or not.

If it is considered to be impracticable for any reason to clear firebreaks as required by this notice, you may apply to the Council or its duly authorised officer not later than the 10th day of October, 1972, for permission to provide firebreaks in alternative positions on the land. If permission is not granted by the Council or its duly authorised officer, you shall comply with the requirements of this notice. The penalty for failing to comply with this notice is a fine of not less than \$10 nor more than \$200 and a person in default is also liable, whether prosecuted or not, to pay the cost of performing the work directed in this notice if it is not carried out by the owner or occupier by the date required by this notice.

If the requirements of this notice are carried out by burning, such burning must be in accordance with the relevant provisions of the Bush Fires Act.

Dated this 24th day of August, 1972.

By Order of the Council,

V. A. DUNN, Shire Clerk.

BUSH FIRES ACT, 1954. Shire of Mingenew.

Notice to Owners and Occupiers of Land within the Shire of Mingenew.

UNDER the provisions of the above Act you are hereby required to:---

1 Agricultural Land: On or before the first day of October, 1972, plough, scarify, cultivate or otherwise clear, and thereafter maintain free of all infiammable material until the 15th day of April, 1973, firebreaks of not less than seven feet in width in the following positions of the land owned or occupied by you:---

- (a) Inside and along the whole of the external boundaries of the property or properties owned or occupied by you;
- (b) Around all crops;
- (c) Where buildings or haystacks are situated on the property, additional firebreaks not less than seven feet in width must be provided within five chains of the perimeter of such buildings or haystacks, in such a manner as to completely encircle the buildings or haystacks.

2. Townsite Land: (Mingenew): On or before November 1, 1972:---

- (a) Vacant blocks: Provide and thereafter maintain until 15th April, 1973, an effective firebreak around the perimeter of all vacant blocks, cleared of all infiammable material to a width of at least six feet or completely remove all infiammable material from vacant blocks and thereafter clean until 15th April, 1973.
- (b) Blocks and Buildings: Provide and thereafter maintain until 15th April, 1973, an effective firebreak around the perimeter of all buildings or groups of buildings and inside and along the whole of the boundary of the land, cleared of all infiammable material to a width of at least three feet for that lesser distance.
- (c) Fuel Depots: Provide and clear of all infiammable material firebreaks at least ten feet wide so as to completely surround the perimeter of land occupied by drums used for the storage of infiammable liquids, whether the drums contain infiammable liquids or not, including any land on which ramps for holding the drums are constructed. Also clear of all infiammable material all the land within the firebreak required by this paragraph.

If it is considered to be impracticable for any reason to clear firebreaks or remove infiammable material from land required by this notice you may apply to the Council or its duly authorised officer for permission to provide firebreaks in alternative positions. If permission is not granted by Council or its duly authorised officer you shall comply with the requirements of this notice.

By Order of the Council,

G. O. McCRACKEN, Shire Clerk. PN. Where the land of an owner or occupier abuts a constructed road and the owner or occupier has, after obtaining the approval of the Council, burned or cleared the bush between the road formation and the boundary of his land, such firebreaks will be accepted as complying with the requirements of this notice so far as it applies to the abutting boundaries of the property.

BUSH FIRES ACT, 1954. (Section 33.) Shire of Murray-Pinjarra.

Firebreak Order.

Burning is not Permitted on Sundays.

Notice to Owners and/or Occupiers of Land.

PURSUANT to the powers contained in the above Act, you are hereby required by the 30th November, 1972, to clear, and thereafter maintain clear, of all infiammable material, until the 15th March, 1973, firebreaks in the positions, and by the dates, as set out hereunder.

1. Rural Lands—Breaks to be completed by 30th November, 1972:---

- (a) On all land, having an area of 1 acre or more, which is not within a townsite or subdivision, a firebreak at least 6 feet wide, inside and along the external boundaries of all properties.
- (b) Immediately surrounding all buildings and haystacks or within 5 chains of the perimeter of all buildings and haystacks.

2. Townsites—Breaks to be completed by 30th November, 1972: On all land having an area of 1 acre or more, a firebreak at least 6 feet wide, inside and along the external boundaries. On lots having an area of less than 1 acre, all infiammable material to be cleared from each lot.

Note: The following are townsites within the Shire: Pinjarra, Dwellingup, Coolup, North Dandalup, Yunderup, Furnissdale and Ravenswood (which includes Murray Bend).

If, for any reason, it is considered impractical to comply with any provision of this order, a written application for a variation may be made to the Shire Clerk and must reach him not less than two weeks prior to the date by which the firebreak is required to be established. Any such application must bear the signature of the fire control officer for the area, signifying his agreement to the variation.

Penalty: Minimum fine \$10; maximum \$200.

By Order of the Council,

J. W. SIBBALD, Shire Clerk.

BUSH FIRES ACT, 1954. (Section 33.)

Shire of Narembeen.

Notice to Owners and Occupiers of Lands within the Narembeen District.

UNDER the provisions of the above Act you are hereby required to:---

- (a) On or before the 1st day of November, 1972, to clear of all infiammable material, firebreaks not less than 10 feet wide in the following positions on all rural and townsite land owned or occupied by you and thereafter to maintain the firebreaks clear of infiammable material up to and including the 30th day of April, 1973:—
 - (1) immediately inside all external boundaries of the land; and
 - (2) in such other positions as is necessary to divide the land in excess of 300 acres into areas not exceeding 300 acres, each completely surrounded by a firebreak; and

- (3) immediately surrounding any part of the land used for pasture or crop; and
- (4) immediately surrounding all buildings, haystacks and fuel ramps situated on the land; and
- (5) immediately surrounding any drum or drums situated on the land which are normally used for the storage of fuel whether they contain fuel or not; and
- (b) On or before the 31st day of January, 1973 (or within 14 days of the date of completion of the preparation of burning should this be after the 31st day of January, 1973) to clear of all infiammable material firebreaks not less than one chain wide immediately inside the external boundaries of the land on which the bush has been bulldozed, chained or prepared in any similar manner for burning (whether you intend to burn the bush or not) and thereafter to maintain the firebreak clear of infiammable material up to and including the 30th day of April, 1973.

If it is considered to be impracticable for any reason to clear firebreaks as required by this notice, you may apply to the Council not later than 14 days prior to the date by which the firebreaks are required to be provided for permission to provide firebreaks in alternative positions on the land. No such application will be considered unless it is made in writing, adequately describes the land, and is accompanied by written approval of the bush fire control officer for the area in which the land is situated. If permission is not granted by the Council you shall comply with the requirements of this notice.

The penalty for failing to comply with this notice is a fine of not less than \$10 nor more than \$200 and a person in default is also liable, whether prosecuted or not, to pay the cost of performing the work directed in this notice if it is not carried out by the owner or occupier by the date required by this notice.

If the requirements of this notice are carried out by burning, such burning must be in accordance with the relevant provisions of the Bush Fires Act.

Townsite Land.

On or before the 1st day of November, 1972 remove all bush and infiammable material from vacant townsite land: but where buildings are erected on the land, prepare and thereafter maintain until the 30th day of April, 1973 effective firebreaks around the perimeter of such buildings and inside and along the whole of the boundary of the land, cleared of infiammable material to a width of at least three (3) feet or where the boundary is closer than three (3) feet, then for that lesser distance.

Failure or neglect to comply with this notice will render the owner or occupier liable to a penalty of \$200.

Dated this 24th day of August, 1972.

By Order of the Council,

A. J. MIDDLETON, Shire Clerk.

BUSH FIRES ACT, 1954.

Notice to all Owners and/or Occupiers of land in the Shire of Nyabing-Pingrup.

PURSUANT to the powers contained in section 33 of the above Act, you are hereby required on or before the 1st day of November 1972, to clear of all infiammable material firebreaks not less than eight feet wide in the following positions on all rural and townsite land owned or occupied by you and thereafter to maintain the firebreaks clear of infiammable material up to and including the 15th day of April 1973:—

- (1) Immediately inside all external boundaries of the land and;
- (2) Immediately surrounding any part of the land used for pasture or crop and;

- (3) Immediately surrounding all buildings, haystacks and fuel ramps situated on the land and;
- (4) Immediately surrounding any drum or drums situated on the land which are normally used for the storage of fuel, whether they contain fuel or not.

Rolling, logging etc for new clearing, to clear and maintain an efficient firebreak of a minimum width of eighteen feet around the outer boundary of the land to be burned. No heaps of dozed litter, scrub or similar material to be left in close proximity to a firebreak.

If it is considered to be impracticable for any reason to clear firebreaks as required by this notice, you may apply to the Council or its duly authorised officer not later than the 15th day of October 1972, for permission to provide firebreaks in alternative positions on the land. If permission is not granted by the Shire or its duly authorised officer, you shall comply with the requirements of this notice.

The penalty for failing to comply with this notice is a fine of not less than \$10.00 nor more than \$200.00 and a person in default is also liable, whether prosecuted or not, to pay the cost of performing the work directed in this notice if it is not carried out by the owner or occupier by the date required by this notice.

If the requirements of this notice are carried out by burning such burning must be in accordance with the relevant provision of the Bush Fires Act.

By Order of the Council,

T. H. BROADHURST, Shire Clerk.

BUSH FIRES ACT, 1954.

Quairading Shire Council.

Notice to Owners and Occupiers of Land in the Quairading Shire Council District.

PURSUANT to section 33 of the above Act, all Owners and Occupiers of Land within the Shire of Quairading are herby required, on or before the 25th October, 1972, to plough, cultivate, scarify or otherwise clear of all infiammable material, firebreaks, at least eight feet wide, around all cleared and partly cleared land owned or occupied by them. Where holdings total more than 500 acres of cleared or partly cleared land, additional firebreaks must be cleared to divide the cleared or partly cleared land into areas of not more than 500 acres each surrounded by a firebreak. Where land is in crop, the area under crop shall be surrounded by a firebreak eight feet wide to immediately encircle the crop. Where part of any cleared or partly cleared land used for pasture or crop abuts on, or is intersected by public roads, railways, rivers, or areas of uncleared land, a firebreak eight feet wide shall be cleared within 66 feet and parallel to the common boundary, between the land and the road, railway, river or uncleared land.

Buildings and Haystacks: A firebreak, eight feet wide, shall be cleared one chain from the perimeter of all buildings, haystacks, and homesteads by the 25th October, 1972, and the area between the firebreak and the building or haystack shall be cleared of all inflammable materials by 31st October, 1972. If it is intended to clear the area around buildings by burning, a permit must be obtained from the Local Bush Fire Control Officer.

If it is impracticable for any reason to complete the clearing of firebreaks in the positions, or by the date required by this notice, application must be made not later than 25th October, 1972, to the Quairading Shire Council for permission to place breaks in an alternative situation or to complete clearing breaks by a later date to be determined by the Council. All firebreaks to be maintained clear of infiammable materials, up to the 1st April, 1973.

Townsites: On or before the 25th October, 1972, all town Lots within the Shire of Quairading area required to be cleared of all debris of infiammable nature, and maintained free of such material up to the 1st April, 1973.

Maximum penalty for non-compliance: \$200.

By Order of the Council, P. D. MACLEAN, Shire Clerk.

BUSH FIRES ACT, 1954.

Notice to all Owners and/or Occupiers of Land in the Shire of Victoria Plains.

PURSUANT to the powers contained in section 33 of the above Act, you are hereby required on or before the 22nd day of October, 1972, to clear of all infiammable material firebreaks not less than eight feet wide in the positions indicated in paragraphs numbered 1, 2, 3, 4 and 5 to this notice and not less than one chain wide in the position as indicated in the paragraph numbered 6 to this notice on all rural and townsite land owned or occupied by you and thereafter to maintain the firebreaks of all infiammable material up to and including the 1st day of April, 1973.

- (1) immediately inside all external boundaries of the land; and
- (2) in such other positions as is necessary to divide land in excess of 1,500 acres into areas not exceeding 1,000 acres, each completely surrounded by a firebreak; and
- (3) immediately surrounding any part of the land used for pasture or crop; and
- (4) immediately surrounding all buildings, haystacks and fuel ramps situated on the land; and
- (5) immediately surrounding any drum or drums situated on the land which are normally used for the storage of fuel, whether they contain fuel or not; and
- (6) immediately surrounding all bush which has been bulldozed, chained or prepared in any similar manner for clearing by burning (whether you intend to burn the bush or not).

If it is considered to be impracticable for any reason to clear firebreaks as required by this notice, you may apply to the Council or its duly authorised officer not later than the day of 7th October, 1972, for permission to provide firebreaks in alternative positions on the land. If permission is not granted by the Council or its duly authorised officer, you shall comply with the requirements of this notice.

The penalty for failing to comply with this notice is a fine of not less than \$10 nor more than \$200 and a person in default is also liable, whether prosecuted or not, to pay the cost of performing the work directed in this notice if it is not carried out by the owner or occupier by the date required by this notice.

If the requirements of this notice are carried out by burning, such burning must be in accordance wth the relevant provisions of the Bush Fires Act.

By Order of the Council,

F. B. COOPER,

Shire Clerk.

BUSH FIRES ACT, 1954. (Section 33.)

Shire of Wandering.

Notice to Owners and Occupiers of Land in the Shire of Wandering.

PURSUANT to the powers contained in section 33 of the above Act you are hereby required on or before the 31st day of October, 1972, or before such later date as the Council may according to local conditions decide to, plough, cultivate, scarify or otherwise clear of all infiammable materials, firebreaks not less than six (6) feet wide in the following positions on land owned or occupied by you:—

- (1) Inside and around within one chain of the boundaries of all cleared land, a maximum area of 500 acres allowed without the provision of a break.
- (2) Within five chains of the perimeter of all buildings and haystacks on the land.

If it is impracticable for any reason to clear firebreaks in the positions required by this notice, the approval of the Council must be obtained to provide them in alternative places.

This approval may be granted by the District Chief Fire Control Officer or one of his Deputies.

Firebreaks in the places described hereunder will be accepted as complying with the requirements of this notice so far as they apply to the common boundary between the land of any owner and the abutting lands referred to here:—

- (a) Where land of an owner/occupier abuts on a declared road and the owner/occupier has burned or cleared the bush satisfactorily and has maintained it in this condition between the road formation and the common boundary. (Note: Ploughing of road sites is prohibited in the Shire of Wandering.)
- (b) Where the land of an owner/occupier abuts on Crown Land or Reserve and the owner/occupier has cleared a firebreak in accordance with the previous specifications in this notice on the Crown Land or Reserve along the common boundary.

All firebreaks so constructed must be kept in a satisfactory condition, and must remain cleared of all infiammable materials, until 15th April, 1973.

If for any reason it is found impracticable to construct firebreaks in accordance with the provisions of this notice, or by the date set, which is the 31st October, 1972, you are requested to advise the District Chief Fire Control Officer of the circumstances.

Dated this 21st day of August, 1972.

By Order of the Council,

M. F. SHEEHAN, Shire Clerk.

Western Australia.

BUILDING SOCIETIES ACT, 1920 (AS AMENDED).

NOTICE is hereby given that a Building Society called The Renown No. 14 Building Society is duly registered under the provisions of the above Act.

Dated the 25th day of August, 1972.

A. S. LEATT-HAYTER, Acting Registrar of Building Societies.

TOWN PLANNING AND DEVELOPMENT ACT, 1928 (AS AMENDED).

Notice that a Town Planning Scheme Amendment has been Prepared and is Available for Inspection.

City of Fremantle Town Planning Scheme No. 2, Amendment No. 19.

T.P.B. 853/2/5/1, Pt. 16.

NOTICE is hereby given that the Fremantle City Council in pursuance of its powers under the Town Planning and Development Act, 1928 (as amended) has prepared a Town Planning Scheme amendment for the purpose of rezoning Lots 1 and 2 of C.S.L. 62 South Street from Single Residential to Retail Shopping.

All plans and documents setting out and explaining the amendment have been deposited at Civic Administration Hall, Cnr William and Newman Streets, Fremantle and will be open for inspection without charge during the hours of 8.30 a.m. to 5 p.m. on all days of the week except Saturdays, Sundays and Public Holidays until and including the 13th October, 1972. The plans and documents have also been deposited at the office of the Town Planning Department, Perth and will similarly be open for inspection for the same period between the hours of 10 a.m. and 4 p.m.

Any person desirous of objecting to the amendment should set forth in writing his/her objections and lodge them with The Town Clerk, City of Fremantle, P.O. Box 324, Fremantle on or before the 13th October, 1972.

S. W. PARKS, Town Clerk.

TOWN PLANNING AND DEVELOPMENT ACT, 1928 (AS AMENDED).

Notice that a Town Planning Scheme amendment has been prepared and is Available for Inspection.

City of Nedlands Town Planning Scheme Amendment No. 30.

T.P.B. 853/2/8/1, Pt. 28

NOTICE is hereby given that the Nedlands City Council in pursuance of its powers under the Town Planning and Development Act, 1928 (as amended) has prepared a Town Planning Scheme amendment for the purpose of rezoning Lot 502 Tyrell Street from "Place of Worship" to "Single Residential".

All plans and documents setting out and explaining the amendment have been deposited at Council Offices, 71 Stirling Highway, Nedlands, and will be open for inspection without charge during the hours of 9 a.m. to 4 p.m. on all days of the week except Saturdays, Sundays and Public Holidays until and including the 22nd September, 1972.

The plans and documents have also been deposited at the office of the Town Planning Department, Perth and will similarly be open for inspection for the same period between the hours of 10 a.m. and 4 p.m.

Any person desirous of objecting to the amendment should set forth in writing his/her objections and lodge them with The Town Clerk, City of Nedlands, Municipal Chambers, 71 Stirling Highway, Nedlands, on or before the 22nd September, 1972.

> T. C. BROWN, Town Clerk.

TOWN PLANNING AND DEVELOPMENT ACT, 1928 (AS AMENDED).

Notice that a Town Planning Scheme Amendment has been Prepared and is Available for Inspection.

Shire of Gosnells Town Planning Scheme No. 1 Amendment No. 50.

T.P.B. 853/2/25/1, Pt. 26.

NOTICE is hereby given that the Gosnells Shire Council in pursuance of its powers under the Town Planning and Development Act, 1928 (as amended) has prepared a Town Planning Scheme amendment for the purpose of Rezoning Lots 12 and 13 Canning Loc. 6, Nicholson Road from Residential "A" to Shops and Local Business.

All plans and documents setting out and explaining the amendment have been deposited at Council Offices, 1905 Albany Highway, Maddington and will be open for inspection without charge during the hours of 9 a.m. to 4.30 p.m. on all days of the week except Saturdays, Sundays and Public Holidays until and including the 1st December, 1972.

The plans and documents have also been deposited at the office of the Town Planning Department, Perth and will similarly be open for inspection for the same period between the hours of 10 a.m. and 4 p.m. Any person desirous of objecting to the amendment should set forth in writing his/her objections and lodge them with The Shire Clerk, Shire of Gosnells, P.O. Box 23, Gosnells, on or before the 1st December, 1972.

> H. W. WALKER, Shire Clerk.

METROPOLITAN REGION TOWN PLANNING SCHEME ACT, 1959-1970.

Metropolitan Region Scheme.

Notice of Amendment.

NOTICE is hereby given pursuant to section 31 of the Scheme Act, that the Minister for Town Planning has given his preliminary approval to an amendment of the Metropolitan Region Scheme relating to a portion of the Shire of Wanneroo.

The amendment provides for:

- (i) some reduction of the existing zones for urban purposes adjacent to the west coast in the Whitfords locality,
- (ii) additional zoning for urban, urban deferred and industrial purposes in the Sorrento, Whitfords and Mullaloo localities,
- (iii) variation of and additions to the reservations of land for parks and recreation area and public purposes in the previously mentioned areas, and
- (iv) variations of and extensions to the routes for controlled access highways in the Sorrento and Whitfords locality.

Copies of maps numbered 10/3 depicting the amendment are available for inspection, free of cost, from the 25th day of August, 1972 to the 24th day of November, 1972, during normal hours of business when the offices are open to the public at the following places:—

> Town Planning Department, Oakleigh Building. 22 St. George's Terrace, Perth. City of Perth, Council House St. George's Terrace, Perth. City of Fremantle, Civic Administration Hall, Fremantle. City of South Perth. Council Offices, South Terrace. South Perth. City of Stirling, Council Offices, Cedric Street. Osborne Park. Shire of Wanneroo, Council Offices, Wanneroo Road, Wanneroo.

And please take notice that any person wishing to object to the amendment of the Scheme may do so by lodging an objection in writing on the prescribed form.

Forms of objection are available at the place of exhibition of the Amendment of the Scheme and shall be lodged with the Metropolitan Region Planning Authority at 7th Floor, Oakleigh Building, 22 St. George's Terrace, Perth, at any time on or before 24th day of November, 1972.

> E. G. FOREMAN, Secretary, Metropolitan Region Planning Authority.

METROPOLITAN REGION SCHEME.

Notice.

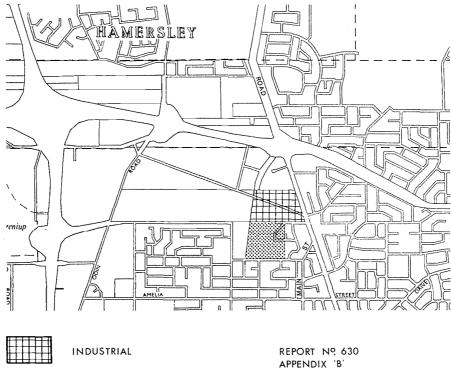
File 823/2/20/1.

NOTICE is hereby given in accordance with the provisions of Clause 15 of the Metropolitan Region Scheme that the Metropolitan Region Planning Authority on 12th July, 1972, by resolution of that Authority resolved that the boundaries of the Reservation for Parks and Recreation be altered by deleting from that Reservation:—

(a) the area shown hatched and including it in the Industrial Zone; and(b) the area shown stippled and including it in the Urban Zone,

in the manner set out in the accompanying Schedule marked Appendix "B". E. G. FOREMAN,

Secretary, Metropolitan Region Planning Authority.



UI 🔛

URBAN

PUBLIC WORKS ACT, 1902-1972. Sale of Land.

P.V.O. 824/69.

NOTICE is hereby given that His Excellency the Governor has approved under section 29B(1)(a)(i) of the Public Works Act, 1902-1972, of the Sale by Public Auction or Private Contract of the land hereinafter described, which land was compulsorily taken or resumed under that Act for a Public Work, namely Narrogin-Wickepin Railway has been used for that Public Work for a period of ten years or more, and is no longer required for that work.

Dated this 1st day of September, 1972.

T. J. LEWIS,

Under Secretary for Works.

Schedule.

Portion of each of Williams Locations 1791 and 1792 as is more particularly delineated and coloured green on Plan P.W.D., W.A. 47443 and being part of the land comprised in Certificate of Title Volume 682, Folio 167.

PUBLIC WORKS ACT, 1902-1972.

Notice of Intention to Sell Resumed Land. P.V.O. 55/70.

NOTICE is hereby given in compliance with the provisions of section 29 of the Public Works Act, 1902-1972, that the piece or parcel of land hereinafter described is no longer required for the purpose for which it was resumed and is available for sale. PART OF METROPOLITAN REGION SCHEME MAP 10

A person who immediately prior to the taking of the land referred to, had an estate in fee simple in that land may, within three months after the publication of this notice in the Government Gazette and in accordance with the provisions of section 29 (3) of the Public Works Act, 1902-1972, apply to the Minister for Works at the office of the Public Works Department, Perth, for an option to purchase the land, such application being subject to the provisions of section 29 (3) (ca) of that Act.

Schedule.

Portion of Swan Location 34, being that part of the land on Plan 7258 as is more particularly delineated and coloured green on Plan P.W.D., W.A. 47480 and being part of the land comprised in Certificate of Title Volume 1237, Folio 310. Dated this 1st day of September, 1972.

T. J. LEWIS, Under Secretary for Works.

ALBANY PORT AUTHORITY ACT, 1926-1967. P.W. 1180/66.

IT is hereby notified for public information that His Excellency the Governor in Executive Council has been pleased to appoint Brian James Eddy Hudson to the position of Managing Secretary, Albany Port Authority as from 21st November, 1972, in accordance with section 18(1) of the Albany Port Authority Act, 1926-1967.

> T. J. LEWIS, Under Secretary for Works.

ESPERANCE PORT AUTHORITY ACT, 1968.

THE Esperance Port Authority, acting pursuant to the provisions of the Esperance Port Authority Act, 1968, doth make the regulations set out in the schedule hereunder.

Schedule.

Regulations.

Principal regulations. 1. In these regulations, the regulations made by the Esperance Port Authority, under the Esperance Port Authority Act, 1968 pub-lished in the *Government Gazette* on the 11th March, 1969, as amended by a notice so published on the 13th April, 1970, are Principal referred to as the principal regulations.

Reg. 59 The principal regulations are amended by revoking regulation revoked. 59.

Reg. 178 The principal regulations are amended by revoking and re-3. revoked and remade. making regulation 178 as follows:-

178. (1) The Port Authority shall when so required supply men to attend to the mooring and unmooring of vessels and the costs in respect of those services shall be a charge on the vessel concerned.

(2) Where a gang is requisitioned and not employed the whole cost shall be charged to the vessel upon whose behalf the gang was requisitioned.

(3) The Harbour Master, his deputy or other officer acting for the Harbour Master, shall order a gang to handle mooring ropes when a vessel is berthing or casting off.

Passed by a resolution of the Esperance Port Authority at a meeting of the Port Authority held on this Thirty-first day of July, 1972.

The Common Seal of the Port Authority was at the time of the abovementioned resolution affixed in the presence of-

[L.S.]

R. E. BOWER, Chairman. J. S. SAMSON, Member. F. J. GRATWICK. Managing-Secretary.

Approved by His Excellency the Governor in Executive Council this 23rd day of August, 1972.

W. S. LONNIE, Clerk of the Council.

WESTERN AUSTRALIAN MARINE ACT, 1948-1968.

Harbour and Light Department, Fremantle, 23rd August, 1972.

HIS Excellency the Governor, acting pursuant to the provisions of section 72 of the Western Australian Marine Act, 1948-1968, has been pleased to make the regulations set out in the schedule hereunder.

A. M. FULLER, Manager.

Schedule.

Regulations.

Reg. 2 amended.

Principal 1. In these regulations the western mass and the Government (Radiotelephony) Regulations, published in the Government Gazette on the 30th December, 1966 and amended from time to the source of the potices so published are referred to as the principal regulations. 2. Subregulation (2) of regulation 2 of the principal regulations is amended by substituting for the passage "six dollars seventy-five cents" in line five the words "eight dollars fifty cents".

Reg. 16

amended.

3. Subregulation (3) of regulation 16 of the principal regulations is amended by substituting for the passage "six dollars seventy-five cents" in line one the words "eight dollars fifty cents".

PUBLIC WORKS DEPARTMENT

Tenders, closing at Perth at 2.30 p.m. on the dates mentioned hereunder, are invited for the following works.

Tenders are to be addressed to "The Hon. Minister for Works, c/o Contract Office, Public Works Department, corner King's Park Road and Havelock Street, West Perth," and are to be endorsed "Tender."

The highest, lowest, or any tender will not necessarily be accepted.

Contract	No.	Project	Closing Date	Conditions now Available a
18294		Nedlands Police Station and Quarters—New Double Garage— Erection	22/8/72	P.W.D., West Perth
18297*	••••	Moora Agricultural Dept.—New District Office—Erection	5/9/72	P.W.D., West Perth P.W.D. (A.D.), Geraldton
8299		Northam Primary School—Additions 1972—Two (2) Class- rooms	5/9/72	Clerk of Courts, Moora P.W.D., West Perth P.W.D., Northam
8301	•···	McCall Centre, Cottesloe—Electrical Installation (Nominated Sub-contract)	5/9/72	P.W.D., West Perth
8302	••••	Eastern Goldfields High School—Erection—Electrical Instal- lation	5/9/72	P.W.D., West Perth P.W.D., Kalgoorlie
8304	••••	Dowerin-Old Police Station Cells-Purchase and Removal of Building	5/9/72	P.W.D., West Perth P.W.D. (A.D.), Northam Police Station, Dowerin
8305	••••	McCall Centre, Cottesloe—Alterations and Additions—Mech- anical Services	12/9/72	P.W.D., West Perth
8306 8307	····	McCall Centre, Cottesloe—Alterations and Additions Churchlands Primary Teachers College—Stage 2a/L.T.— Lecture Theatre and Coffee Shop Erection	$\frac{12/9}{72}$ $\frac{12}{9}$	P.W.D., West Perth P.W.D., West Perth
8308	••••	Albany—Spencer Park School—Plumbing Alterations and Connection to Deep Sewer	12/9/72	P.W.D., West Perth P.W.D. (A.D.), Albany
8309	••••	Carine High School (Everingham Street, East Waterman)— Stage 1—Erection	12/9/72	P.W.D., West Perth
8310	••••	Wagin Junior High School—Additions 1972/73—Electrical Installation	12/9/72	P.W.D., West Perth P.W.D. (A.D.), Narrogin
8311*	•····	Kalamunda High School—Additions 1972/73 (including Commonwealth Library and 10 Classrooms, Admin, Alter- ations etc.)	12/9/72	P.W.D., West Perth
8312	•···	Newton Moore High School (South Bunbury)—Additions 1972/73 and Commonwealth Science Block	12/9/72	P.W.D., West Perth P.W.D. (A.D.), Bunbury
8313	••••	Bullsbrook Junior High School—Additions 1972—Electrical Installation	12/9/72	P.W.D., West Perth
8314	••••	East Carnarvon Primary School—Additions 1972/73—Two (2) Classrooms, Toilet and Showers	19/9/72	P.W.D., West Perth P.W.D. (A.D.), Geraldton P.W.D. (A.D.), Camarvon P.W.D. (A.D.), Pt. Hedlan
8315	••••	Newton Moore High School—South Bunbury—Additions, Stage 5—Electrical Services Installation (Nominated Sub- Contract)	12/9/72	P.W.D., West Perth P.W.D. (A.D.), Bunbury
8316	•···	Bullsbrook Junior High School—Science Laboratory 1972— Administration Conversion and Resource Centre—Erection	19/9/72	P.W.D., West Perth
8317	••••	Kondinin-New Police Station-Erection	19/9/72	P.W.D., West Perth P.W.D. (A.D.), Merredin P.W.D. (A.D.), Narrogin
8318	•	Bluff Point (Geraldton)—Old School—Purchase and Removal	19/9/72	P.W.D., West Perth P.W.D. (A.D.), Geraldton
.8319		Kojonup Hospital—Old Ward Block—Purchase and Removal	19/9/72	P.W.D., West Perth P.W.D. (A.D.), Narrogin P.W.D. (A.D.), Albany
18321		Eastern Goldfields High School (New)—Supply, Delivery and Installation of Aluminium Windows and Other Aluminium Work	28/9/72	Clerk of Courts, Kojonup P.W.D., West Perth P.W.D., Kalgoorlie
8322	••••	Nedlands, 43 Kingsway—Purchase and Removal of Residence (Timber framed, Weatherboard, Iron Roof)	19/9/72	P.W.D., West Perth
8323		Carine High School (East Waterman)—Mechanical Services— Supply and Installation	26/9/72	P.W.D., West Perth
8324	•····	Dumbleyung Junior High School—Additions 1972—New Toilets	26/9/72	P.W.D., West Perth P.W.D. (A.D.), Narrogin
8325		North Whitford (Springfield)—Primary School—Electrical Installation	19/9/72	P.W.D., West Perth
18326 18327		Lockridge Junior Primary School—Electrical Installation Warnbro Primary School—Electrical Installation	$\frac{19/9/72}{19/9/72}$	P.W.D., West Perth P.W.D., West Pertli
8328		Greenwood Forest Primary School—Electrical Installation	19/9/72 19/9/72	P.W.D., West Pertli P.W.D., West Pertli
.8329		Esperance Primary School—Additions 1972—Upgrading Toilets	26/9/72	P.W.D., West Perth P.W.D. (A.D.), Kalgoorlie Clerk of Courts, Esperanc
18330		Ravensthorpe—New Medical Centre—Erection	26/9/72	P.D.W., West Perth P.W.D. (A.D.), Narrogin
18331	••••	Dalwallinu—New Hospital—Erection	3/10/72	P.W.D., West Perth P.W.D. (A.D.), Geraldton

At 10 a.m. at the W.A. Government Tender Board, 74 Murray Street, Perth.

* \$50 deposit on documents.

‡ \$50 deposit on documents per set. (Limit of 2 sets).

PUBLIC WORKS DEPARTMENT—continued

Acceptance of Tenders

Contract No.	Particulars	Contractor	Amount
10200	Weellestelsen Turies II'sk School Beer au Contes		\$
$ 18269 \dots \\ 18271 \dots $	Wyalkatchem Junior High School—Resource Centre Dalwallinu Junior High School—Resource Centre	Alexander Construction Radom Construction Com- pany	29,967 29,650
18245	Rural & Industries Bank of W.AGosnells Branch-Erection	Amec Engineering & Con- struction	36,903
18221 18261	Sawyers Valley School—Purchase and Removal of Old Classrooms Mukinbudin Junior High School—Additions 1972—Manual Art, Home Science and Science Room	Consteel Demolition D. D. & G. G. Constructions	$\begin{array}{c} 100 \\ 69,600 \end{array}$
P.A	Hampton Park Primary School-Three Classrooms and Toilet Block	Craig Constructions Pty. Ltd.	57,564
18189	Karratha High School—Additions—Mechanical Services, Part 2, Air Conditioning and Mechanical Ventilation	Modernair	75,998
18216 18220	Rossmoyne High School—Additions—Electrical Installation South-East Cannington, Gibbs Street Primary School—Additions 1972—Electrical (Nominated Sub-Contract)	Power Construction Pty. Ltd. Allside Electrical Co	6,353 2,450
18249	Rossmoyne High School, House 4—Supply and Installation of Aluminium Windows and Door Frames	Pillar Naco Products Pty. Ltd.	4,480
	John Forrest Senior High School—Classroom—Additions	G. K. W. Constructions Pty. Ltd.	35,965
	Belmont Senior High School—Classroom—Additions	Amec Engineering & Con- struction	52,356
18191 1821 3	Port of Bunbury—Incinerator Housing—Building Mt. Henry Hospital—Additions and Alterations to Blocks B. & H. —Electrical Installation	Mr. A. E. Clifton Cavat Electrical Services Pty. Ltd.	25,942 37,323
18295 18143	Wembley Police Quarters—New Garage	E. J. Furniss & Co Irrigation Equipment Pty. Ltd.	2,158 1,513
18232 18229 18320	Lynwood Primary School—Additions 1972—Electrical Installation Perth Medical Centre, Stage IV—Electrical Installation Perth Medical Centre—Site Services, Stage 3—Mechanical Engin- eering Services	G. M. Electrics Pty. Ltd R. & R. Sabbodini Tubeniakers of Australia Limited (S. & L. Pipe Fabrication Division)	1,518 79,757 70,801

Public Works Department, Perth, 23rd August, 1972.

H. & L. 394/50.

HIS Excellency the Governor in Executive Council has been pleased to approve of the appointment of the following persons as Deputy Shipping Masters in accordance with section 14(1) of the Western Australian Marine Act, 1948-1968:—

Christopher Robert Sanderson Allsop. Herbert Alan Bennett. David Clive Carman. Noel Samuel Westcot Dyson. Peter Bruce Griffiths. Coulton Hartley. Robert Humphrey Hudson. Frederick Alexander Jardine. Thomas Herbert Millidge. Michael Peter John Storey. T. J. LEWIS,

Under Secretary for Works.

PUBLIC WORKS ACT, 1902-1972. Sale of Land.

P.V.O. 55/70.

NOTICE is hereby given that His Excellency the Governor has authorised under section 29(7) of the Public Works Act, 1902-1972, the sale by private contract of the land hereinafter described, such land being no longer required for the work for which it was taken.

Land.

Portion of Swan Location 34 being that part of the land on Plan 8167 as is more particularly delineated and coloured green on Plan P.W.D., W.A. 47480 and being part of the land comprised in Certificate of Title Volume 1297, Folio 573.

Dated this 1st day of September, 1972.

T. J. LEWIS, Under Secretary for Works.

NAVIGABLE WATERS REGULATIONS.

Harbour and Light Department, Fremantle, 25th August, 1972.

ACTING pursuant to the powers conferred by regulation 48A of the Navigable Waters Regulations, the Harbour and Light Department, by this notice, revokes sub-paragraph 5(a) of the notice published in the Government Gazette of the 14th April, 1972, defining an area of Perth Water known as the Coode Street course set aside for the racing of speedboats.

> A. M. FULLER, Manager.

P.V.O. 764/71; Ex. Co. No. 2442 Town Planning and Development Act, 1928–1967; Public Works Act, 1902–1972

LAND ACQUISITION

City of Stirling-Town Planning Scheme No. 28

NOTICE is hereby given, and it is hereby declared, that the several pieces or parcels of land described in the Schedule heretobeing all in the Swan District—have, in pursuance of the written consent under the Town Planning and Development Act, 1928– 1967, and approval under the Public Works Act, 1902–1972, of His Excellency the Governor, acting by and with the advice of the Executive Council, dated the 23rd day of August, 1972, been compulsorily taken and set apart for the purposes of City of Stirling— Town Planning Scheme No. 28.

And further notice is hereby given that the said pieces or parcels of land so taken and set apart are shown marked off on Plan P.W.D., W.A. 47435, which may be inspected at the Office of the Minister for Works, Perth.

And it is hereby directed that the said lands shall vest in the City of Stirling for an estate in fee simple in possession for the purpose herein expressed, freed and discharged from all trusts, mortgages, charges, obligations, estates, interests, rights-of-way, or other easements whatsoever.

SCHEDULE

No. on Plan P.W.D., W.A. Owner or Reputed Owner No. 47435			ner	Description		Area		
					а.		р.	
59	Crown			That portion of Reserve 29635 as comprised on Plan 10256	1	0	2.6	
60	Austin Bastow	<i></i>		Portion of Swan Location M1, being the one link reserve remain- ing in Certificate of Title Volume 217, Folio 84	0	0	3.1	
61	Crown	•••••		The truncated corner at the northern corner of Hooper and Bunya Streets on Diagram 29099	0	0	0.7	
	Certified correct this 15th day of August, 1972.			DOUGLAS KENDRE Governor in Exect		Cot	ıncil.	
C. J. JAMIESON, Minister for Works.				Dated this 23rd day of August, 1972.				

P.V.O. 221/72; Ex. Co. No. 2447

Railways (Standard Gauge) Construction Act, 1961–1963; Public Works Act, 1902–1972

LAND RESUMPTION

Standard Gauge Railway-Kwinana-Kenwick Section (with Road Diversions)

NOTICE is hereby given, and it is hereby declared, that the several pieces or parcels of land described in the Schedule hereto being all in the Cockburn Sound District and Jandakot Agricultural Area have, in pursuance of the written approval and consent of His Excellency the Governor, acting by and with the advice of the Executive Council, dated the 23rd day of August, 1972, been set apart, taken, or resumed for the purposes of the following public work, namely :—Standard Gauge Railway—Kwinana-Kenwick Section (with Road Diversions).

And further notice is hereby given that the said pieces or parcels of land so set apart, taken, or resumed are marked off and more particularly described on Plan P.W.D., W.A. 47423 (L.T.O. Plans 10248 and 10249), which may be inspected at the Office of the Minister for Works, Perth.

And it is hereby directed that the said lands shall vest in Her Majesty for an estate in fee simple in possession for the public work herein expressed, freed and discharged from all trusts, mortgages, charges, obligations, estates, interests, rights-of-way or other easements whatsoever.

SCHEDULE

on Pla D., W. . 47423	A. Owner or Reputed Owner	Description		Aı	rea
1	Cockburn Cement Ltd. (Regis- tered Proprietor), Minister for Works (Purchaser under Con- tract of Sale)	Portion of Cockburn Sound Location 451, being part of Lots 2 and 5 and being part of the land contained in Certificates of Title Volume 1136, Folio 147 and Volume 1154, Folio 483	а. 6	г. 2	27 27
2	Cockburn Cement Ltd. (Regis- tered Proprietor), Minister for Works (Purchaser under Con- tract of Sale)	Portion of Cockburn Sound Location 451 and being part of the land contained in Certificate of Title Volume 1158, Folio 392	7	2	30
3	Cockburn Cement Ltd. (Regis- tered Proprietor), Minister for Works (Purchaser under Con- tract of Sale)	Portion of Jandakot A.A. Lot 246, being part of Lot 1 and being part of the land contained in Certificate of Title Volume 1158, Folio 305	8	0	8
4	Cockburn Cement Ltd. (Regis- tered Proprietor), Minister for Works (Purchaser under Con- tract of Sale)	Portion of Jandakot A.A. Lot 242, being part of the land con- tained in Certificate of Title Volume 1157, Folio 182	3	1	8
5	Cockburn Cement Ltd. (Regis- tered Proprietor), Minister for Works (Purchaser under Con- tract of Sale)	Portion of Jandakot A.A. Lot 241, being part of the land con- tained in Certificate of Title Volume 1157, Folio 951	4	2	26
6	Beatrice Maria Caratti (Regis- tered Proprietor), Minister for Works (Purchaser under Con- tract of Sale)	Portion of Jandakot A.A. Lot 240, being part of the land con- tained in Certificate of Title Volume 119, Folio 102A	5	0	17
7	Swan Portland Cement Ltd. (Registered Proprietor), Min- ister for Works (Purchaser under Contract of Sale)	Portion of Jandakot A.A. Lot 236 and being part of Lot 2, being part of the land contained in Certificate of Title Volume 1163, Folio 719	5	0	(
8	Swan Portland Cement Ltd. (Registered Proprietor), Min- ister for Works (Purchaser under Contract of Sale)	Portion of Jandakot A.A. Lot 235 and being part of the land contained in Certificate of Title Volume 1164, Folio 526	5	0	28
9	Crown	Portion of Dalison Avenue	0	0	3(

C. J. JAMIESON,

Minister for Works.

DI

[1 September, 1972.

P.V.O. 123/72 ; Ex. Co. No. 2441

Government Railways Act, 1904-1970; Public Works Act, 1902-1972

LAND RESUMPTION

Beverley-Albany Railway Additions and Improvements

NOTICE is hereby given, and it is hereby declared, that the several pieces or parcels of land described in the Schedule heretobeing all in the Town of Brookton—have, in pursuance of the written approval and consent of His Excellency the Governor, acting by and with the advice of the Executive Council, dated the 23rd day of August, 1972, been set apart, taken, or resumed for the purposes of the following public work, namely :—Beverley-Albany Railway Additions and Improvements.

And further notice is hereby given that the said pieces or parcels of land so set apart, taken, or resumed are marked off and more particularly described on Plan P.W.D., W.A. 47460, which may be inspected at the Office of the Minister for Works, Perth. And it is hereby directed that the said lands shall vest in Her Majesty for an estate in fee simple in possession for the public

work herein expressed, freed and discharged from all trusts, mortgages, charges, obligations, estates, interests, rights-of-way or other easements whatsoever.

SCHEDULE

No. on Plan P.W.D., W.A No. 47460	. Owner or Reputed	Owner	Description	 Ar	ea
1	Horace Barten Venner		Portion of Brookton Town Lot 19, being the whole of the land contained in Certificate of Title Volume 654, Folio 162		р. 35

Certified correct this 7th day of August, 1972.

C. J. JAMIESON,

Minister for Works.

DOUGLAS KENDREW. Governor in Executive Council.

Dated this 23rd day of August, 1972.

P.V.O. 470/72; Ex. Co. No. 2440

Railways (Standard Gauge) Construction Act, 1961-1963; Public Works Act, 1902-1972

LAND RESUMPTION

Standard Gauge Railway-Merredin-Southern Cross Section (with road diversions)

NOTICE is hereby given, and it is hereby declared, that the several pieces or parcels of land described in the Schedule hereto-being all in the Jilbadji and Yilgarn Districts—have, in pursuance of the written approval and consent of His Excellency the Governor, acting by and with the advice of the Executive Council, dated the 23rd day of August, 1972, been set apart, taken, or resumed for the purposes of the following public work, namely :—Standard Gauge Railway—Merredin-Southern Cross Section (with road diversions).

And further notice is hereby given that the said pieces or parcels of land so set apart, taken, or resumed are marked off and more particularly described on Plan P.W.D., W.A. 47491 (L.T.O. Plans 10214, 10215, 10216, 10217 and 10218), which may be inspected at the Office of the Minister for Works, Perth.

And it is hereby directed that the said lands shall vest in Her Majesty for an estate in fee simple in possession for the public work herein expressed, freed and discharged from all trusts, mortgages, charges, obligations, estates, interests, rights-of-way or other easements whatsoever.

SCHEDULE

No. on Plan P.W.D., W.A No. 47491	. Owner or Reputed Owner	Description			Area	
- 1	Crown	Portion of Reserve 16235	a. 7	r. 3	р. 13	
2	George Ronald Graham and Archibald Richard Graham (Registered Proprietors), Minister for Works (Pur- claser under Contract of Sale)	Portion of Jilbadji Location 141, being part of the land con- tained in Certificate of Title Volume 1208, Folio 747	2	2	0	
3	George Ronald Graham and Archibald Richard Graham (Registered Proprietors), Minister for Works (Pur- chaser under Contract of Sale)	Portion of Jilbadji Location 33, being part of the land contained in Certificate of Title Volume 1161, Folio 800	15	1	23	
4	George Ronald Graham and Archibald Richard Graham (Registered Proprietors), Minister for Works (Pur- chaser under Contract of Sale)	Portion of Jilbadji Location 148, being part of the land con- tained in Certificate of Title Volume 1222, Folio 876	10	3	39	
5	Robert Lancelot Fraser and Sophy Fraser (Registered Proprietors) Minister for Works (Purchaser under Con- tract of Sale)	Portion of Jilbadji Location 771, being part of the land con- tained in Certificate of Title Volume 383, Folio 181A	21	3	27	
6	Crown	Portion of Reserve 18583	28	1	39	
7	Henry Alfred Blyth (Registered Proprietors) Minister for Works (Purchaser under Con- tract of Sale)	Portion of Yilgarn Location 1416, being part of the land con- tained in Crown Lease 506-68	40	Ō	26	
8	Crown	Portion of Reserve 16000	47	0	0	
9	Graham Hilton Blyth, Henry Alfred Blyth and Laurel Beatrice Mary Blyth	Portion of Yilgarn Location 111, being part of the land con- tained in Certificates of Title Volume 521, Folio 102A and Volume 1099, Folio 210	15	Ō	15	
10	Crown	Portion of Roads	0	2	10.4	

Certified correct this 8th day of August, 1972.

C. J. JAMIESON. Minister for Works. DOUGLAS KENDREW, Governor in Executive Council.

Dated this 23rd day of August, 1972.

P.V.O. 1186/70

Public Works Act, 1902-1972

NOTICE OF INTENTION TO RESUME LAND

University, Roads, Hospital and Public Buildings (Central) Hospital Laundry, Food Processing, Sterilising and Other Services)—Melville and Cockburn Districts

THE Minister for Works hereby gives notice, in accordance with the provisions of section 17 (2) of the Public Works Act, 1902–1972, that it is intended to take or resume, under section 17 (1) of that Act, the pieces or parcels of land described in the Schedule hereto, and being all in the Cockburn and Jandakot Agricultural Area, for the purpose of the following public work, namely, University, Roads, Hospital and Public Buildings (Central Hospital Laundry, Food Processing, Sterilising and Other Services) Melville and Cockburn Districts, and that the said pieces or parcels of land are marked off on Plan P.W.D., W.A., 47515, which may be inspected at the Office of the Minister for Works, Perth.

SCHEDULE

No.	Owner or Reputed Owner	Occupier or Reputed Occupier	Description	(1	Are ppr	a ox.)
l	Joseph Baker	Vacant	Portion of Cockburn Sound Location 528, being the whole of the land comprised in Certificate of Title Volume 1298, Folio 363	а. 53	r. 2	_р. 24
2	Joan Ethel Baker (Regis- tered Proprietor) Geoff- rey John Hyam Morris and Ernest Milton Skin- ner (Purchasers under Contract of Sale)	G. J. H. Morris and E. M. Skinner	Portion of Cockburn Sound Location 528, being the whole of the land comprised in Certificate of Title Volume 1298, Folio 362	45	2	20
3	Somerset Estates Pty. Ltd.	Somerset Estates Pty. Ltd.	A western severance of Jandakot Agricul- tural Area Lot 171, commencing at a point on the north western corner along Leenning Road and extending generally easterly 38 chains and 2.6 links. Thence generally south westerly 40 chains and 1.1 links; thence generally north westerly 48 chains and 7.8 links back to the start- ing point, and being part of the land con- tained in Certificate of Title Volume 1270, Folio 994	0	3	0
4	Somerset Estates Pty. Ltd.	Somerset Estates Pty. Ltd.	A western severance of Cockburn Sound Location 630 commencing at a point on the south western corner of Cockburn Sound Location 528, and extending generally casterly 16 chains and 67.9 links; thence generally south westerly 21 chains and 35.9 links and 5 chains and 56.8 links thence generally westerly 4 chains and 78.6 links; thence generally north westerly 4 chains and 21 links; thence northerly 22 chains and 2 links back to the starting point and being part of the land contained in Certificate of Title Volume 1228. Folio 192	29	0	23
5	Jean Hamilton, Joseph Baker and Eileen May Reeves	J. Hamilton and E. M. Reeves	Cockburn Sound Location 151, being the whole of the land comprised in Certificates of Title Volume 67, Folio 120A, Volume 1184, Folio 38.	40	0	0

Dated this 30th day of August, 1972.

C. J. JAMIESON, Minister for Works.

M.R.D. 624/72

Main Roads Act, 1930-1972; Public Works Act, 1902-1972

NOTICE OF INTENTION TO TAKE OR RESUME LAND

THE Minister for Works hereby gives notice, in accordance with the provisions of section 17 (2) of the Public Works Act, 1902– 1972, that it is intended to take or resume, under section 17 (1) of that Act, the pieces or parcels of land described in the Schedule hereto, and being all in the Perth District, for the purpose of the following public work, namely, widening the Hay and Havelock Streets intersection, and that the said pieces or parcels of land are marked off on Plan M.R.D., W.A. 7120–663, which may be inspected at the Office of the Commissioner of Main Roads, Waterloo Crescent, East Perth.

	SCHEDULE								
No.	Owner or Reputed Owner	Occupier or Reputed	Occupier	Description	Area (approx.)				
1	Western Australian Fire Brigades Board	Western Australian Brigades Board	Fire]	Portion of Pertlı Town Lot H69 on Plau 7669 (Certificate of Title Volume 1308, Folio 35)	5.3 m ²				

Dated this 28th day of August, 1972.

[1 September, 1972.

M.R.D. 598/70

Main Roads Act, 1930-1972; Public Works Act, 1902-1972

NOTICE OF INTENTION TO TAKE OR RESUME LAND

THE Minister for Works hereby gives notice, in accordance with the provisions of section 17 (2) of the Public Works Act, 1902– 1972, that it is intended to take or resume, under section 17 (1) of that Act, the pieces or parcels of land described in the Schedule hereto, and being all in the West Kimberley District, for the purpose of the following public work, namely, deviation of Great Northern Highway, and that the said pieces or parcels of land are marked off on Plan M.R.D., W.A. 3337, which may be inspected at the Office of the Commissioner of Main Roads, Waterloo Crescent, East Perth.

SCHEDULE No. Owner or Reputed Owner Occupier or Reputed Occupier Description Area (approx.) 1 Presbyterian Church (New South Wales) Property Trust Presbyterian Church Portion of Knowsley A.A. Lots 3 and 103 (Certificate of Title Volume 1199, Folio 729) 2.41 ha

Dated this 29th day of August, 1972.

F. PARRICK,

Secretary, Main Roads.

M.R.D. 775/72

Main Roads Act, 1930-1972; Public Works Act, 1902-1972

NOTICE OF INTENTION TO TAKE OR RESUME LAND

THE Minister for Works hereby gives notice, in accordance with the provisions of section 17 (2) of the Public Works Act, 1902– 1972, that it is intended to take or resume, under section 17 (1) of that Act, the pieces or parcels of land described in the Schedule hereto, and being all in the Dumbleyung District, for the purpose of the following public work, namely, widening Wagin-Ravensthorpe Road, and that the said pieces or parcels of land are marked off on Plan M.R.D., W.A. 7209–80, which may be inspected at the Office of the Commissioner of Main Roads, Waterloo Crescent, East Perth.

SCHEDULE	

No.	Owner or Reputed Owner	Occupier or Reputed Occupier	Description	Area (approx.)
I	Brian Sydney Glyn Ward	B. S. G. Ward	Portion of Williams Location 7106 (Certi- ficate of Title Volume 1078, Folio 820)	1 · 76 ha.
2	Owen Lewis Mott	O. L. Mott	Portion of Williams Locations 7107 and 8286 (Certificate of Title Volume 1307, Folio 831)	2·54 ha.

Dated this 30th day of August, 1972.

F. PARRICK,

Secretary, Main Roads.

L. & S. 7927/06 (R. 3787)

Public Works Act, 1902; Local Government Act, 1960

NOTICE OF INTENTION TO TAKE OR RESUME LAND

THE Minister for Works hereby gives notice, in accordance with the provisions of section 17 (2) of the Public Works Act, 1902, that it is intended to compulsorily acquire, on behalf of the Shire of Broomehill, under section 17 (1) of that Act, the several pieces or parcels of land described in the Schedule hereto, for Road Purposes, and that the said pieces or parcels of land are marked off on Lands and Surveys Diagrams 75825, 75826 and 75827, copies of which may be inspected at the Office of the Minister for Lands, Perth, and at the Office of the Shire of Broomehill.

SCHEDULE

No.	Owner or Reputed Owner	Occupier or Reputed Occup	er Description		A	rea
				a.	r.	<u>р.</u>
1	David Baillieu Stewart	D. B. Stewart	Portion of Kojonup Location 7353 (Certi- ficate of Title Volume 1119, Folio 575)		0	
2	Kathleen May Taylor	K. M. Taylor	Portion of Kojonup Location 260 and being Lot 11 on Plan 9223 (Certificate of Title Volume 202, Folio 126A)	0	0	8.6
3	William Russell Wray and Mervyn Colin Wray	W. R. and M. C. Wray	Portion of Kojonup Location 260 and being Lot 12 on Plan 9223 (Certificate of Title Volume 202, Folio 125A)	0	0	22.3
4	Malladup Pty. Ltd	Malladup Pty. Ltd	Desting of as it of Waisman I southing 96	0	0	11

Dated this 1st day of September, 1972.

F. W. BYFIELD, Under Secretary for Lands

L. & S. 2744/70 (R. 3802)

Public Works Act, 1902; Local Government Act, 1960

NOTICE OF INTENTION TO TAKE OR RESUME LAND

THE Minister for Works hereby gives notice, in accordance with the provisions of section 17 (2) of the Public Works Act, 1902, that it is intended to compulsorily acquire, on behalf of the Shire of Agusta-Margaret River, under section 17 (1) of that Act, the several pieces or parcels of land described in the Schedule hereto, for Road Purposes, and that the said pieces or parcels of land are marked off on Lands and Surveys Diagram 75725, copies of which may be inspected at the Office of the Minister for Lands, Pertl, and at the Office of the Shire of Augusta-Margaret River.

SCHEDULE

No.	Owner or Reputed	Owner	Occupier or Re	eputed	Occupier	Description		Ar	ea
	Kevin John Mann		K. J. Mann			Portion of Sussex Location 3634 (Certificate of Title Volume 1057, Folio 617)	а. 1	r. 3	p. 23.2
A									

Dated this 1st day of September, 1972.

F. W. BYFIELD,

Under Secretary for Lands.

L. & S. 710/19V2 (R. 3792)

Public Works Act, 1902; Local Government Act, 1960

NOTICE OF INTENTION TO TAKE OR RESUME LAND

THE Minister for Works hereby gives notice, in accordance with the provisions of section 17 (2) of the Public Works Act, 1902, that it is intended to compulsorily acquire, on behalf of the Shire of Collie, under section 17 (1) of that Act, the several pieces or parcels of land described in the Schedule hereto, for Road Purposes, and that the said pieces or parcels of land are marked off on Original Plan 11960, copies of which may be inspected at the Office of the Minister for Lands, Perth, and at the Office of the Shire of Collie.

SCHEDULE

No.	Owner or Reputed Owner	Occupier or Reputed	Occupier	Description	4	Ar	ea
1	Philip Francis Davis and Sylvia Joyce Davis	P. F. & S. J. Davis		Portion of Wellington Location 4490 (Cer- tificate of Title Volume 1206, Folio 957)	a. 1	r. 2	р. 17.3
2	David Brett Gardiner	D. B. Gardiner		Portion of Wellington Location 1128, the subject of Diagram 3897 (Certificate of Title Volume 49, Folio 285A)	2	2	0

Dated this 1st day of September, 1972.

F. W. BYFIELD, Under Secretary for Lands.

Cilder Secrebary for Lands.

L. & S. 1132/71 (R. 3793)

Public Works Act, 1902; Local Government Act, 1960

NOTICE OF INTENTION TO TAKE OR RESUME LAND

THE Minister for Works hereby gives notice, in accordance with the provisions of section 17 (2) of the Public Works Act, 1902, that it is intended to compulsorily acquire, on behalf of the Shires of Cuballing and Wickepin, under section 17 (1) of that Act, the several pieces or parcels of land described in the Schedule hereto, for Road Purposes, and that the said pieces or parcels of land are marked off on Lands and Surveys Diagram 75622, copies of which may be inspected at the Office of the Minister for Lands, Perth, and at the Office of the Shires of Cuballing and Wickepin.

SCHEDU	ULE
--------	-----

No.	Owner or Reputed Owner	Occupier or Reputed Occupier	Description	Area	L
1	Muriel Ball Rose, Executrix of the Will of William	M. B. Rose	Portion of each of Wickepin Agricultural Area Lots 58 and 65 (Certificate of Title	a. r. 0 3	р. 6.5
2	Frederick Rose Douglas Russell Sims	Rodney Douglas Sims	Volume 1058, Folio 409) Portion of Williams Location 105 (Certifi- cate of Title Volume 1050, Folio 790)	013	82.7

[1 September, 1972.]

L. & S. 1138/70 (R. 3791)

Public Works Act, 1902; Local Government Act, 1960

NOTICE OF INTENTION TO TAKE OR RESUME LAND

THE Minister for Works hereby gives notice, in accordance with the provisions of section 17 (2) of the Public Works Act, 1902, that it is intended to compulsorily acquire, on behalf of the Shire of Denmark, under section 17 (1) of that Act, the several pieces or parcels of land described in the Schedule hereto, for Road Purposes, and that the said pieces or parcels of land are marked off on Original Plan 12093, copies of which may be inspected at the Office of the Minister for Lands, Perth, and at the Office of the Shire of Denmark.

SCHEDULE

No.	Owner or Reputed Owner	Ocenpier or Reputed Ocenpier	Description	-	Area
1	Robert William Lunan and Eileen Veronica Lunan	R. W. and E. V. Lunan	Portion of Plantagenet Location 2035 and being Lot 25 on Diagram 31851 and por- tion of Plantagenet Location 5430 (Certi-	a. 0	r. p. 3 26.1
2	Nielsen Investments Pty. Ltd.	Nielson Investments Pty. Ltd.	ficate of Title Volume 1302, Folio 101) Portion of Plantagenet Location 5434 (Certificate of Title Volume 1252, Folio 94)	1) 8.8

Dated this 1st day of September, 1972.

F. W. BYFIELD, Under Secretary for Lands.

L. & S. 3683/70 (R. 3852)

Public Works Act, 1902; Local Government Act, 1960

NOTICE OF INTENTION TO TAKE OR RESUME LAND

THE Minister for Works hereby gives notice, in accordance with the provisions of section 17 (2) of the Public Works Act, 1902, that it is intended to compulsorily acquire, on behalf of the Shire of Kojonup, under section 17 (1) of that Act, the several pieces or parcels of land described in the Schedule hereto, for Road Purposes, and that the said pieces or parcels of land are marked off on Lands and Surveys Diagram 75500, copies of which may be inspected at the Office of the Minister for Lands, Perth, and at the Office of the Shire of Kojonup.

SCHEDULE

No.	Owner or Reputed Ov	wner	Occupier or	Reputed	Occupier	Description		Aı	'ea
1	Siro Manolini		S. Manolini			Portion of Kojomp Location 7648 (Certifi-			р. 37
2	Giovanni Scherini		G. Scherini	•···		eate of Title Volume 1215, Folio 941) Portion of Kojonup Location 6512 (Certifi-	0	1	13.1
						cate of Title Volume 1253, Folio 467)			

Dated this first day of September, 1972.

F. W. BYFIELD, Under Secretary for Lands.

Public Works Act, 1902; Local Government Act, 1960

NOTICE OF INTENTION TO TAKE OR RESUME LAND

THE Minister for Works hereby gives notice, in accordance with the provisions of section 17 (2) of the Public Works Act, 1902, that it is intended to compulsorily acquire, on behalf of the Shire of Murray, nuder section 17 (1) of that Act, the several pieces or parcels of land described in the Schedule hereto, for Road Purposes, and that the said pieces or parcels of land are marked off on Lands and Surveys Diagram 75918, copies of which may be inspected at the Office of the Minister for Lands, Perth, and at the Office of the Shire of Murray.

SCHE	DIILE	
ooma	1703314	

No.	Owner or Reputed Owner	Occupier or Reputed Occupier	Description	Area
	Kenneth Peter McLarty	K. P. McLarty	Portion of Cockburn Sound Location 16 and being Lot A16 on Deposited Plan 740A (Certificate of Title Volume 431, Folio 115)	a. r. p. 0 1 5.5

Dated this 1st day of September, 1972.

F. W. BYFIELD, Under Secretary for Lands.

L. & S. 2832/95 (R. 3856)

Public Works Act, 1902; Local Government Act, 1960

NOTICE OF INTENTION TO TAKE OR RESUME LAND

THE Minister for Works hereby gives notice, in accordance with the provisions of section 17 (2) of the Public Works Act. 1902, that it is intended to compulsorily acquire, on behalf of the Shire of Pingelly, under section 17 (1) of that Act, the several pieces or parcels of land described in the Schedule hereto, for Road Purposes, and that the said pieces or parcels of land are marked off on Lands and Surveys Diagram 75705, copies of which may be inspected at the Office of the Minister for Lands, Perth, and at the Office of the Shire of Pingelly.

SCHEDULE No. Owner or Reputed Owner Occupier or Reputed Occupoer Description Area Albert Evan Williams A. E. Williams Portion of Avon Location 3951 (Certificate 2 0 10 of Title Volume 849, Folio 105) a. r. p. 2 0 10 Dated this 1st day of September, 1972. F. W. BYFIELD, Under Secretary for Lands.

L. & S. 2776/62 (R. 3853)

Public Works Act, 1902; Local Government Act, 1960

NOTICE OF INTENTION TO TAKE OR RESUME LAND

THE Minister for Works hereby gives notice, in accordance with the provisions of section 17 (2) of the Public Works Act, 1902, that it is intended to compulsorily acquire, on behalf of the Shire of Quairading, under section 17 (1) of that Act, the several pieces or parcels of land described in the Schedule hereto, for Road Purposes, and that the said pieces or parcels of land are marked off on Lands and Surveys Diagram 76012, copies of which may be inspected at the Office of the Minister for Lands, Perth, and at the Office of the Shire of Quairading.

SCHEDULE

No.	Owner or Reputed Owner	Occupier or Reputed Occupier	Description	Area
1	George Barr and Alexa Klonnie Jesie Barr	F. & A. K. J. Barr	Portion of Avon Location 7335 (Certificate of Title Volume 1012, Folio 468)	a. r. p 1 2 34.5
2	Ellison Lloyd Clemens	E. L. Clemens	Portion of Avon Location 6619 (Certificate of Title Volume 1268, Folio 398)	2 0 27

Dated this 1st day of September, 1972.

F. W. BYFIELD, Under Secretary for Lands.

L. & S. 17685/10 (R. 3788)

Public Works Act, 1902; Local Government Act, 1960

NOTICE OF INTENTION TO TAKE OR RESUME LAND

THE Minister for Works hereby gives notice, in accordance with the provisions of Section 17 (2) of the Public Works Act, 1902, that it is intended to compulsorily acquire, on behalf of the Shire of York, under section 17 (1) of that Act, the several pieces or parcels of land described in the Schedule hereto for Road Purposes, and that the said pieces or parcels of land are marked off on Original Plan 12104, copies of which may be inspected at the Office of the Minister for Lands, Perth, and at the Office of the Shire of York.

SCHEDULE

No.	Owner or Repu	ited Owner	Occupier or Repu	ited Occupier	Description	Area
	Doj Pty. Ltd.		Doj Pty. Ltd.		Portion of each of Avon Locations 1702 and t. (Certificate of Title Volume 1269, Folio 434)	a. r. p. 3 0 2 3 .3

Dated this 1st day of September, 1972.

[1 September, 1972.

L. & S. 3548/27 V.2 (R. 3859)

Public Works Act, 1902; Local Government Act, 1960

NOTICE OF INTENTION TO TAKE OR RESUME LAND

THE Minister for Works hereby gives notice, in accordance with the provisions of section 17 (2) of the Public Works Act, 1902, that it is intended to compulsorily acquire, on behalf of the Shire of Nyabing-Pingrup, under section 17 (1) of that Act, the several pieces or parcels of land described in the Schedule hereto, for Road Purposes, and that the said pieces or parcels of land are marked off on Lands and Surveys Diagram 75591, 75592 and 75839, copies of which may be inspected at the Office of the Minister for Lands, Perth, and at the Office of the Shire of Nyabing-Pingrup.

SCHEDULE

o. Owner or Reputed Owner		Occupier or Reputed Occupier	Description	A	lrea
	Ian James Watson, Mervyn	I. J. Watson, M. J. Davies.	Portion of Kent Location 1091 (Certificate		r. p.
	John Davies, Ross Quayle Corlett and Earn- est Alan Corlett	R. Q. Corlett and E. A. Corlett Corlett	of Title Volume 79, Folio 43A)		, or the
2	Irene May Doust, Donald Lexie Doust and Donald Albert Doust	I. M. Doust, D. L. Doust and D. A. Doust	Portion of Kent Location 1409, Conditional Purchase Lease 347/15268	4 3	2
	Evan Frank Altham	E. F. Altham	Portion of Williams Location 15154. Crown Lease 285/1965	2^{2}	6
Ł	Terence Langley Corker	T. L. Corker	Portion of Roe Location 1255, Crown Lease 883/1964	3 (21
	John Farr	J. Farr	Portion of Williams Location 12767 (Certifi- cate of Title Volume 1238, Folio 928)	0 0	22.4

Dated this 1st day of September, 1972.

F. W. BYFIELD, Under Secretary for Lands.

METROPOLITAN WATER SUPPLY, SEWERAGE AND DRAINAGE BOARD.

Metropolitan Water Supply.

Notice of Intention.

M.W.B. 825837/72.

NOTICE is hereby given, pursuant to section 20 of the Metropolitan Water Supply, Sewerage, and Drainage Act, 1909-1972, of the intention of the Board to undertake the construction and provisions of the following works, namely:—

City of Stirling-Doubleview.

305 Millimetre Feeder Main in Hamer Avenue.

Description of Proposed Works:

The construction of a three hundred and five millimetre diameter water main, about seven hundred and forty-three metres in length, complete with valves and all other necessary apparatus.

The Localities in which the Proposed Works will be Constructed or Provided:

Commencing at the junction of Hamer Avenue and Brompton Road and proceeding thence in a general easterly direction along Hamer Avenue to the intersection of Hamer Avenue and Weaponess Road and terminating thereat.

The above works and localities are shown on plan M.W.B. 11587.

The Purpose for which the Proposed Works are to be Constructed or Provided:

To augment the supply of water to Doubleview.

The Times when and Place at which Plans, Sections and Specifications may be Inspected:

At the office of the Board, corner of Kings Park Road and Havelock Street, West Perth, for one month on and after the 1st day of September, 1972, between the hours of 9.00 a.m. and 3.30 p.m.

> H. E. J. HEWITT, General Manager.

NOTE.

Sections 22 and 23 of the Metropolitan Water Supply, Sewerage, and Drainage Act, 1909-1972, provide, that:—

- (a) Any local authority or person interested may lodge a written objection with the Board against the construction or provision of the proposed works, within one month after the date of publication of the above notice.
- (b) If, after that month has expired, the objections lodged are not sufficient to require approval to be withheld and provided other requirements of the Act have been complied with, the Governor may make an Order, to be notified in the Gazette, empowering the Board to undertake the construction of the proposed works.

SHIRE OF TRAYNING.

STATEMENT OF RECEIPTS AND PAYMENTS FOR THE YEAR ENDED 30th JUNE, 1972.

Receipts.

\$

						Ψ
Rates						48,271.38
Payment in Lieu of R	ates					126.16
Licenses						19.371.54
Government Grants						42.147.60
					• • • •	42,147.00
Commonwealth Aid R		Funds				34,601.00
Income from Property	y		· • • • •	••••		8,495.44
Sanitation Charges			••••	••••		948.62
Fines and Penalties						1,765.35
Cemetery Control						37.00
Vermin Receipts		••••				4.40
Traffic Act Receipts						249.95
Debt Service-Loan Re	ine les		A	T 4		
	ampu	irsemen	it and	Inte	erest	4,488.41
Sale of Assets			••••	••••		9,675.68
Private Works			••••			2,982.61
Other Receipts						760.65
Total Receipts		••••	••••		••••	\$173,925.79

Payments.								
	-					\$		
Administration :								
AL AL						15,127.73		
Members Section						2,399.18		
Debt Service						38,605.12		
Public Works and Ser						,		
Streets and Roads								
Construction						43,575.83		
Maintenance						17,772.47		
Street Cleaning						711.87		
Street Trees	> 					387.66		
Noxious Weed						259.70		
Street Lighting				••••		985.26		
Recreation Ground		••••	••••	••••	••••	000.20		
Maintenance	5.					1,368.90		
	 1		 		••••	6.094.10		
Swimming Poo	-				••••	968.47		
Library Services	••••	••••	••••		••••	900.41		
Buildings						E 20E 11		
NF 1 1	Equip	ment	••••			5,325.11		
Maintenance		••••	••••		••••	6,627.85		
Health Services		••••	••••		••••	3,367.34		
Vermin Services	••••	••••		••••		1,175.00		
Bush Fire Control					••••	403.39		
Traffic Control		••••	••••			3,780.28		
Cemeteries					••••	400.41		
Plant and Tools Purch	hased					11,894.95		
Plant Operation Costs					Cr.	361.65		
Materials					Cr.	41.00		
Payment to C.A.R. Fu	ınd					16,099.54		
Donation and Grants						410.30		
Private Works						1,875.98		
Transfer to Long Serv	ice Le	eave				1,150.00		
Other Payments						384.24		
•								
Total Payments						\$180,748.03		
•								
	SUN	IMAR	Υ.					
						\$		
Receipts as per State			••••			173,925.79		
Plus credit balance is	t July	, 1971				2,129.62		
						176,055.41		
Deduct Payments as p	per sta	ateme	nt			180,748.03		

Debit Balance 30th June, 1972 overdrawn Dr. \$4,692.62

BALANCE SHEET AS AT 30th JUNE, 1972.

Assets

Current Assets: 3,651 Stock on Hand 576 Non-current Assets 9,671 Deferred Assets 3,238 Reserve Fund Contras 6,140 Fixed Assets: 6,140	
Stock on Hand	
Non-current Assets	.41
Deferred Assets 3,238 Reserve Fund Contras 6,140 Fixed Assets: 6,140	.20
Reserve Fund Contras 6,140 Fixed Assets:	.19
Fixed Assets:	.00
	.21
Land and Buildings 300,613	.87
Furniture 15,321	.33
Plant 67,713	.00
Tools 912	.37
\$407.837	58

Liabilities.

							\$
Bank Overdraft							4,692.62
Current Liabiliti	es						5,246.65
Non-current Lia	bilities						6,161.21
Deferred Liabilit	ies		••••	••••	••••	••••	218,521.89
Total Liabilit	ies					\$	234,622.37
		SUM	MARY	Ζ.			
							\$
Total Assets			•				407,837.58
Total Liabilities							234,622.37
						-	

\$173,215.21

Contingent Liability: The amount of interest included in Loan Debentures issued, payable over the life of the Loans, and not shown under the heading of Loan Liability is approximately \$174,090 (including \$10,445 repayable by State Government Departments and \$2,884 repayable by sporting bodies).

We hereby certify that the are correct. D. R. M. MASON, J.P. We hereby certify that the figures and particulars on the

President.

E. C. MOLYNEUX, Shire Clerk

I have examined the books of account of the Shire of Trayning for the year ended 30th June, 1972 and hereby certify that the statements correspond with the books of accounts, vouchers and documents submitted for audit and in my opinion are correct subject to my report.

> N. R. WOODS, Government Inspector of Municipalities.

NOTICE is hereby given that the appointment of Mr. Alan Neuzerling, as a Traffic Inspector for the Municipal District of the Town of Narrogin (Government Gazette No. 5 22/1/71) has been cancelled.

Dated the 23rd day of August, 1972.

G. STEWART Town Clerk.

SHIRE OF BAYSWATER.

Building Inspector.

IT is hereby notified for public information that Arthur Reginald Hare has been appointed as Building Inspector for the Shire of Bayswater and the appointment of Thomas Russell Stewart is hereby cancelled.

> A. A. PATERSON, Shire Clerk.

SHIRE OF BEVERLEY.

IT is hereby notified that the appointment of Alan Neuzerling as a Traffic Inspector for the Shire of Beverley is hereby cancelled.

Dated this 23rd day of August, 1972.

D. RIGOLL Shire Clerk.

DOWERIN SHIRE COUNCIL.

IT is hereby notified for general information that Mr. L. A. Welch has been appointed Building Inspector for the above Shire retrospect to the 1st July, 1972.

> ALEX READ. Shire Clerk.

SHIRE OF KULIN.

IT is hereby notified for public information that Ronald Peter Boardley has been appointed as Acting Shire Clerk for the Shire of Kulin for the period 28th August, 1972, to 24th November, 1972.

J. S. WILSON,

President.

LOCAL GOVERNMENT ACT, 1960-1971.

Shire of Mundaring

Notification of Vacancy and Election.

Chidlow Ward.

It is hereby notified, for public information, that an election will be held on the 28th day of October, 1972 to fill one vacancy in the Chidlow Ward of the Shire of Mundaring.

The nomination day appointed is the 6th day of October, 1972.

The nomination place is the office of the Council. Nominations must be in the form of the Ninth Schedule, be signed by the candidate or his authorised agent, be accompanied by a deposit of \$10 in legal tender, cheque, bank draft, post office order or money order, and if by an authorised agent, must be accompanied by the candidate's written authority.

Nominations must be delivered to the Returning Officer at the nomination place not later than 4 p.m. of nomination day, or 14 days prior to that date

Dated this 30th day of August, 1972.

R. L. LEGGO, Returning Officer.

SHIRE OF BROOKTON.

By-laws Relating to Dogs.

IT is hereby notified for public information that the following persons have been appointed dog catcher and poundkeeper for the Shire of Brookton. Lachlan Crowe, Rosalie Crowe, Robert Harley George Rogers.

The appointed pound is situated on Part of Avon Location 711, Robinson Road, Brookton. Dated this 24th day of August, 1972.

J. W. HUGHES,

Shire Clerk.

LOCAL GOVERNMENT ACT, 1960-1971. (Section 584.) Shire of Collie.

Sale of Land for Rates.

NOTICE is hereby given that default in payment of rates for a period of not less than three (3) years having occurred, the Shire of Collie acting under the powers conferred by subsection C of Division 6 of Part XXV of the Local Government Act, 1960-1970, will offer for sale, by Public Auction at the Collie Shire Council Chambers, Throssell Street, Collie, in the State of Western Australia, on the 23rd day of September, 1972, at 10.30 o'clock in the forenoon those pieces of land specified in the schedule hereto.

Dated the 28th day of August, 1972.

P. McNAB, Shire Clerk.

Schedule.

- Names of Registered Proprietors or Owners, and also of other Persons having an Estate of Interest in the Land; Amount Owing showing separately the amount owing as Rates, and any other amounts owing; Description of the several Pieces of Land referred to.
- Powell, John Cedric (deceased); \$101.43 Rates \$113.00 Sanitation; Collie Lot 245 Bunbury Street, C. of T. Vol. 226, Fol. 33.
- Whiteaker, Lewis; \$47.50 Rates, \$8.76 Sanitation; Pt. Collie Lot 181 Johnston Street, C. of T. Vol. 1304, Fol. 149.
- Shepherd, Francis Edward Hamilton; \$218.21 Rates, \$250.13 Sanitation; Collie Lot 577, Roberts Street, C. of T. Vol. 236, Fol. 111.
- Baker, Walter Higgins (deceased) and Baker, Blanche Selma (deceased); \$383.56 Rates, \$396.39 Sanitation; Collie Lot 598, Lane Street, C. of T. Vol. 436, Fol. 142.

LOCAL GOVERNMENT ACT, 1960-1971.

City of Nedlands.

Memorandum of Imposing Rates and Charges. To whom it may concern:

THE Council of the City of Nedlands at a meeting held on the 28th day of August 1972 resolved that the rates and charges specified hereunder be imposed on all rateable property within the district of the City of Nedlands for the period commencing on the 1st day of July, 1972 and ending on the 30th day of June, 1973.

Dated this 30th day of August, 1972.

J. C. SMITH, J.P., Mayor.

Schedule.

General Rate: 9.6 cents in the dollar on the annual value on all rateable land within the district. Rubbish Charge:

- \$11 per bin per annum for one removal weekly from each house within the area where household refuse is removed, from all rateable property.
- \$18 per bin per annum for one removal weekly from each place within the area where household refuse is removed from all nonrateable property.

LOCAL GOVERNMENT ACT, 1960-1971.

Municipality of the City of Perth.

Memorandum of Imposing Rates.

To whom it may concern:

AT the meeting of the Council of the City of Perth held on the twenty-first day of August, 1972, it was resolved that the rates and charges specified hereunder should be imposed on all rateable property within the district of the Municipality for the period 1st July, 1972, to 30th June, 1973, in accordance with the Local Government Act, 1960, the City of Perth Endowment Lands Act, 1920 and the Health Act, 1911.

Dated this 24th day of August, 1972.

E. H. LEE-STEERE, Lord Mayor.

Schedule of Rates and Charges Levied.

- (a) General Rate of 17 cents in the dollar upon the annual value of rateable land except the lands specified in the preamble to the city of Perth Endowment Lands Act, 1920.
- (b) General Rate of 1.3 cents in the dollar upon the unimproved value of all rateable land in the lands specified in the said preamble.

Rubbish Charge:

Unrated Properties: A charge of 7 cents per cubic foot in respect of properties within the City of Perth which are exempted from rating and from which refuse is removed provided that this charge shall not apply to premises in respect of which an ex gratia payment is made in lieu of rates.

Pan Charges: One removal per week-

Rated Properties:

Unsewered areas—\$30.00. Sewered areas—\$35.00. Builders' Pans—\$18.00.

Unrated Properties:

Unsewered areas-\$30.00. Sewered areas-\$35.00.

LOCAL GOVERNMENT ACT, 1960-1971.

Municipality of the City of Stirling.

Memorandum of Imposing Rates.

To whom it may concern:

AT a meeting of the City of Stirling Council, held on the 29th day of August, 1972, it was resolved that the rates specified hereunder should be imposed on all rateable property within the district of the Municipality for the period 1st July, 1972 to 30th June, 1973 in accordance with the Local Government Act, 1960 (as amended) and the Health Act, 1911 (as amended).

> N. C. HAWKINS, J.P., Mayor.

Schedule of Rates Levied.

- (a) General Rate: 1.16 cents in the Dollar upon the Unimproved Value of Rateable Property, other than Urban Farm Land.
- (b) General Rate for Urban Farm Land: 0.58 cents in the dollar on the unimproved value of rateable property which is declared urban farm land.
- (c) Minimum Rate: \$10 per assessment.
- (d) Sanitary Charges:

Annual Charge---\$52 per pan or other receptacle removed.

- Additional Service-\$1 per removal.
- Builders' Service—\$30 per pan or other receptacle removed for each period of six months or part thereof calculated from the date of the commencement of the service.

- (e) Rubbish Charges:
 - House Refuse—\$14 per annum for a once weekly service.

Additional Rubbish Receptacle-30 cents per service.

Trade Refuse:

- (a) 1 cubic yard—\$1.20.
 - (b) 1 receptacle maximum capacity 4 cubic feet—30 cents per service.
- (f) Tipping Fees:
 - Solid refuse—per cubic yard—50 cents to other than ratepayers of the City of Stirling.
 - Liquid Refuse—up to but excluding 1000 gallons—\$1.

1,000 gallons up to and including 1,500 gallons—\$2.

- Over 1,500 gallons up to and including 2,000 gallons—\$3. Each additional 500 gallons or
- part thereof over 2,000 gallons-\$2.

LOCAL GOVERNMENT ACT, 1960-1971.

Shire of Albany.

Memorandum of Imposing Rates.

To whom it may concern:

AT a meeting of the Council of the Shire of Albany held on the 28th July, 1972, it was resolved that the rates specified hereunder should be imposed on the rateable property within the Shire in accordance with the provisions of the Local Government Act, 1960-1971 and the Health Act, 1911-1971.

Dated this 28th day of August, 1972.

B. E. LANGE, President.

Schedule of Rates Levied.

General Rate:

- 3 cents in \$ on unimproved values except Manypeaks Hall Prescribed area.
- Manypeaks Hall Prescribed area—3.50 cents in the \$.
- \$5.00 Minimum rating—Elleker lots 21 to 28, 30, 36 to 40, 61 to 67, lots 4, 5, 7, 8, 9, 10, 16, 17 and 18 of location 103, lots C3 to C5, C16, C17, B12, B13, and B14 of location 371, lots 15 to 18 of Location 385, Torbay Lots 143, 212, and 226.

\$10.00 Minimum rating—All other lots.

Rubbish Charge \$6.00 per annum for one weekly service.

LOCAL GOVERNMENT ACT, 1960-1971. Shire of Boyup Brook.

Memorandum of Imposing Rates for the Financial Year 1972-73.

To whom it may concern:

AT a meeting of the Boyup Brook Shire Council held on the 23rd August, 1972, it was resolved that the rates specified hereunder should be imposed on all rateable property within the district of the Shire in accordance with the provisions of the Local Government Act, 1960-1971.

Dated the 25th day of August, 1972.

J. A. FORBES, President. L. G. AMEY, Shire Clerk.

Schedule.

Country Wards: General Rate 1.6 cents in the dollar on the unimproved value.

Boyup Brook Ward: General rate 4.8 cents in the dollar on the unimproved value.

Rubbish Services: \$6.50 per bin per annum for one weekly service.

LOCAL GOVERNMENT ACT, 1960-1971.

Shire of Coolgardie.

Memorandum of Imposing Rates.

To whom it may concern:

AT a meeting of the Coolgardie Shire Council held on Thursday 24th August, 1972 it was resolved that the vermin rates specified hereunder should be imposed on all rateable pastoral properties within the district of the Shire of Coolgardie, in accordance with the provisions of the Act.

By order of the Council,

J. F. COTTER,

President.

B. G. WILLOUGHBY,

Shire Clerk.

Schedule of Rates Levied.

Vermin Rates.

Pastoral areas: Unimproved Capital Value—1.5 cents in the dollar.

LOCAL GOVERNMENT ACT, 1960-1971. Shire of Coorow.

Memorandum of Imposing Rates.

To whom it may concern:

AT a meeting of the Coorow Shire Council held on the 22nd day of August, 1972, it was resolved that the rates specified hereunder should be imposed on all rateable property within the district of the Municipality in accordance with the provisions of the Local Government Act, 1960-1971.

Dated this 28th day of August, 1972.

A. D. FROST, President.

Schedule of Rates Levied.

General Rate: 5.25c in the \$1 of unimproved capital value.

Minimum Rate: \$10 per assessment.

Rubbish Removal Charge (Coorow Townsite):

- Per Domestic Premise—\$12.50 per annum. Per Business Premise—\$37.50 per annum.
- Per Business Premise—\$37.50 per annum. Per Seasonal Service Only—\$8.40 and \$4.80 per
- annum.

Note: A discount of 5 per cent will be allowed on current General Rates only if all rates outstanding are paid in full within 35 days of the date of assessment.

LOCAL GOVERNMENT ACT, 1960-1971.

Shire of Dardanup.

Memorandum of Imposing Rates.

To whom it may concern:

AT a meeting of the Dardanup Shire Council held on the 18th August, 1972 it was resolved that the rates specified hereunder should be imposed on all rateable property within the district of the Shire in accordance with the provisions of the Local Government Act, 1960-1971.

Dated this 21st day of August, 1972.

W. H. RATCLIFFE, J.P., President.

Schedule.

All rates levied on unimproved values.

General Rate—.77 cents in the \$.

General Rate-....

Prescribed Area additional rates:

Loan No. 5—Waterloo—.019 cents in the \$. Loans No. 15 and 25—Eaton—.133 cents in the \$.

Loan No. 22-Burakup-.086 cents in the \$.

Loan No. 25-Ferguson-.138 cents in the \$.

Loan No. 29-Dardanup-.091 cents in the \$.

Minimum Rate—\$10.00 per individual block. Rubbish Charge:

\$8.32 per annum for one weekly removai from one domestic rubbish bin.

\$5.20 per annum for one weekly removal of each and every additional domestic rubbish bin.

LOCAL GOVERNMENT ACT, 1960-1971.

Shire of Dundas.

Memorandum of Imposing Rates.

To whom it may concern:

AT a meeting of the Dundas Shire Council held on the 23rd day of August, 1972, it was resolved that the rates specified hereunder should be imposed on all rateable property within the Shire of Dundas in accordance with the provisions of the Local Government Act, 1960-1971.

Dated this 24th day of August, 1972.

L. E. QUAN, President. V. A. DUNN, Shire Clerk.

Schedule of Rates Levied.

General Rate:

Norseman Ward, Salmon Gums Ward and Cowan Ward (Prescribed Area) 18.5 cents in the \$ on annual value.

Cowan Ward (Pastoral) 1.25 cents in the \$ on unimproved values.

Rural and remainder of district 6.25 cents in the \$ on unimproved values.

Rubbish Charges: \$6.00 per annum for one bin removal per week.

LOCAL GOVERNMENT ACT, 1960-1971. Shire of Upper Gascoyne.

Memorandum of Imposing Rates.

To whom it may concern:

AT a meeting of the Shire of Upper Gascoyne held on 5th August, 1972, it was resolved that the rates specified hereunder should be imposed on all rateable properties within the district of the Municipality for the financial year 1972-73 in accordance with the provisions of the Local Government Act, 1960-1971.

Dated this 18th day of August, 1972.

R. H. VIVEASH, President. H. J. FRASER, Shire Clerk.

Schedule of Rates Levied.

General Rate:

Ten cents (10c) in the \$1 on annual values. Four cents (4c) in the \$1 on unimproved values.

Minimum Rate of \$10.00 per Assessment.

Electricity Charges:

- 12c per unit for light.
- 10c per unit for power.

LOCAL GOVERNMENT ACT, 1960-1971. Shire of Kalamunda.

Memorandum of Imposing Rates.

To whom it may concern:

AT a meeting of the Kalamunda Shire Council held on the 28th August, 1972, it was resolved that the rates specified hereunder should be imposed on all rateable property within the Shire of Kalamunda in accordance with the provisions of the Local Government Act, 1960.

Dated this 30th day of August, 1972.

L. F. O'MEARA, Shire Clerk.

Schedule of Rates Levied.

General Rate: 1.25 cents in the \$ on the unimproved value (1972/73 State Taxation Valuations).

Urban Farm Land Rate: 1.2 cents in the \$ on the unimproved value (1972/73 State Taxation Valuations).

Rubbish Charge: \$7.50 per annum for each bin removed weekly.

Minimum Rate. \$10.00 per Assessment.

LOCAL GOVERNMENT ACT, 1960-1971. Shire of Mullewa.

Memorandum of Imposing Rates and Charges.

To whom it may concern:

AT a meeting of the Mullewa Shire Council held on the 19th July, 1972, it was resolved that the rates and charges specified hereunder should be imposed on all rateable property within the District of the Municipality in accordance with the provisions of the Local Government Act, 1960-1971.

> G. S. EVES, President.

Schedule of Rates to be Levied.

General Rates:

19 cents in the dollar on annual values.

- 7.25 cents in the dollar on unimproved values.Minimum Rate on annual values: \$10 on each and every lot.
- Rubbish Charge: \$10 per annum per standard bin.

LOCAL GOVERNMENT ACT, 1960-1971. Shire of Sandstone

Memorandum of Imposing Rates.

To whom it may concern:

AT a meeting of the Sandstone Shire Council, held Saturday, the 19th August, 1972, it was resolved that the Rates and Charges specified hereunder should be imposed on all rateable property within the Shire, in accordance with the provisions of the Local Government Act, 1960-1971.

Dated this 23rd August, 1972.

P. D. LEFROY, President. C. F. LAWSON,

Shire Clerk.

Schedule of Rates Levied.

General Rate:

- Annual Values: 20 cents in the dollar.
- Unimproved Values—Pastoral: 4 cents in the dollar.
- Prescribed Area (West of the Rabbit Proof Fence):
 - Unimproved Values: 4¹/₄ cents in the dollar. Mineral Claims—Unimproved Values: 5 cents in the dollar.

Health Services:

- Sanitary Charges: 50 cents per pan per house per week.
- Rubbish Charges: \$12.00 per annum (minimum) per house or 25 cents per week.

LOCAL GOVERNMENT ACT, 1960-1971.

Shire of Swan.

Memorandum of Imposing Rates.

To whom it may concern: AT a meeting of the Swan Shire Council held on the 24th August, 1972 it was resolved that the rates and charges specified hereunder should be imposed on all rateable property within Townsites, Pres-Cribed Areas Words and other parts of the Muni-

cribed Areas, Wards and other parts of the Municipality in accordance with the provisons of the Local Government Act, 1960-1971.

L. D. MARSHALL, President.

Schedule of Rates and Charges Levied. Guildford Townsite: 10.5 cents in the dollar on annual values.

- Midland Ward: East Bullsbrook Prescribed Area and Lockridge/Beechboro Prescribed Area: 1.9 cents in the dollar on uniniproved values.
- Middle Swan Townsite: 1.5 cents in the dollar on unimproved values.

Hazelmere Townsite: 1.0 cents in the dollar on unimproved values.

South Guildford Townsite: 0.9 cents in the dollar on unimproved values.

- Remainder of Guildford Ward: 1.1 cents in the dollar on unimproved values.
- Remainder of the District: 0.8 cents in the dollar on unimproved values.
- Declared Urban Farm Land: 0.4 cents in the dollar on unimproved values.

Minimum Rate: \$10 per assessment.

- Refuse Removal: \$9 per annum per each bin contents removed weekly from rateable land. 20 cents per each bin contents removed from other land.
- Nightsoil Removal: \$45 per annum per each pan contents removed weekly from rateable land. \$1 per each pan contents removed from other land.
- Provided that where the aforementioned Refuse and/or Nightsoil annual charges apply in respect of a service rendered for less than a full year, the charge shall be one-tenth of the annual charge for each calendar month or part calendar month save that such charge shall not exceed the annual charge.

LOCAL GOVERNMENT ACT, 1960-1971.

Memorandum of Imposing Rates.

Municipality of the Shire of Victoria Plains.

To whom it may concern:

AT a meeting of the Council of the Shire of Victoria Plains held on the twenty-first day of August, 1972, it was resolved that the rates specified hereunder should be imposed on all rateable property within the district of the Municipality in accordance with the Local Government Act, 1960-1971.

Dated the 21st day of August, 1972.

J. D. MILNER, President.

Schedule of Rates Levied.

- General Rates: 10 cents in the dollar on annual values, and 0.8 cents in the dollar on unimproved values.
- Discount: A discount of $2\frac{1}{2}$ per cent. to be allowed on current rates, only, paid on or before 30th September, 1972.
- Electric Lines: Instead of rates, payment at the rate of $\frac{1}{4}$ per cent. of receipts from sale of electricity supplies for power purposes, and $1\frac{1}{4}$ per cent. on receipts from sale of electricity for lighting purposes.

Sanitation Charges: Rubbish Removal (Domestic) within Calingiri Townsite only-\$10.00 per annum per weekly removal (standard bin) payable in advance.

ERRATUM.

LOCAL GOVERNMENT ACT, 1960-1971. Shire of York.

UNDER "Schedule of Rates and Charges Levied." on pages 3299 and 3000 of Government Gazette (No. 78) of 25th August, 1972 "East and West Wards: Rate of 88 cents in the on unimproved values. Minimum rating 10"., should read "East and West Wards .88 cents in the on unimproved values. Minimum rating 10".

> R. C. T. DAVIES, President.

ERRATUM. WANDERING SHIRE COUNCIL.

Notice of Rates.

THE Notice of Memorandum of Imposing Rates by this Shire, published in the *Government Gazette*, dated 4th August, 1972, contains the following error:—

In the last line of the notice delete the figures "\$20.00" and insert the figures "\$10.00".

M. F. SHEEHAN, Shire Clerk.

LOCAL GOVERNMENT ACT, 1960-1971.

City of South Perth.

Notice of Intention to Borrow.

Proposed Loan (No. 101) of \$6,900. PURSUANT to section 610 of the above Act, the

City of South Perth hereby gives notice that it proposes to borrow by the sale of debentures the sum of \$6,900 repayable at the office of the Council by forty equal half-yearly instalments to cover principal and interest. Purpose of the loan is part of the cost of additions and alterations to Council Hall, Mends Street, South Perth (known as the Old Mill Theatre).

Plans and specifications and an estimate of the cost of the said works are open for inspection of ratepayers at the office of the Council during normal office hours for 35 days from the date of publication hereof in the Government Gazette.

Dated the 1st day of September, 1972.

J. G. BURNETT, J.P., Mayor.

P. A. BENNETTS,

Town Clerk.

LOCAL GOVERNMENT ACT, 1960-1971.

Town of Canning.

Notice of Intention to Borrow.

Proposed Loan (No. 102) of \$50,000.

PURSUANT to section 610 of the Local Government Act, 1960-1971, the Council of the Town of Canning hereby gives notice that it proposes to borrow the sum of \$50,000 by the sale of debentures, repayable at the office of the Town of Canning, 1317 Albany Highway, Cannington, by half-yearly instalments of principal and interest for the following period and purpose: \$50,000 for a period of 15 years. Purpose: Road and drainage works.

Plans, specifications and estimates required by section 609 are open for inspection at the office of the Council during business hours for thirtyfive days after the publication of this notice.

Dated this 29th day of August, 1972.

E. CLARK, Mayor. N. I. DAWKINS, Town Clerk.

LOCAL GOVERNMENT ACT. 1960-1971.

Town of Canning.

Notice of Intention to Borrow.

Proposed Loan (No. 104) of \$20,000.

PURSUANT to section 610 of the Local Government Act. 1960-1971. the Council of the Town of Canning hereby gives notice that it proposes to borrow the sum of \$20,000 by the sale of debentures, repayable at the office of the Town of Canning. 1317 Albany Highway. Cannington, by half-yearly instalments of principal and interest for the following period and purpose: \$20,000 for a period of 5 years. Purpose: Purchase of plant.

Plans. specifications and estimates required by section 609 are open for inspection at the office of the Council during business hours for thirtyfive days after the publication of this notice.

Dated this 29th day of August. 1972.

E. CLARK.

Mayor. N. I. DAWKINS.

Town Clerk.

LOCAL GOVERNMENT ACT. 1960-1971.

Town of Cottesloe.

Notice of Intention to Borrow.

Proposed Loans Nos. 50 of \$14,000 and No. 51 of \$35,000.

PURSUANT to section 610 of the Local Government Act 1960-1971. the Cottesloe Town Council hereby gives notice that it proposes to borrow money, by the sale of debentures. on the following terms and for the following purposes:—

- Loan No. 50. \$14,000 repayable at the State Government Insurance Office. Perth. by 40 equal half-yearly instalments covering principal and interest. Purpose: Construction of a new kindergarten building on portion of sub-lot 58 of Reserve 6613. Cottesloe.
- Loan No. 51, \$35.000 repayable at the State Government Insurance Office. Perth. by 30 equal half-yearly instalments covering principal and interest. Purpose: Street construction and maintenance.

Plans, specifications and estimates. as required by section 609 of the Act. are open for inspection at the Council's office. 109 Broome Street, Cottesloe. for thirty-five (35) days after publication of this notice.

Dated the 28th day of August. 1972.

D. G. HILL, Town Clerk.

LOCAL GOVERNMENT ACT. 1960-1971.

Shire of Armadale-Kelmscott.

Notice of Intention to Borrow.

Proposed Loan (No. 112) of \$22,500.

PURSUANT to section 610 of the Local Government Act. 1960-1971. the Armadale-Kelmscott Shire Council gives notice that it proposes to borrow by the sale of a debenture or debentures on the following terms and conditions and for the following purpose: \$22,500 for a period of 15 years, repayable at the Office of the Shire Council. Jull Street. Armadale, by 30 equal half-yearly instalments of principal and interest. Purpose: Reserve improvements.

Plans. specifications and estimates of cost thereof. and the Statement required by section 609 are open for inspection at the Office of the Council. Jull Street. Armadale for 35 days after publication of this notice.

Dated this 28th day of August. 1972.

P. KARGOTICH. President. A. E. RASMUSSEN. Shire Clerk.

LOCAL GOVERNMENT ACT. 1960-1971.

Shire of Bayswater.

Notice of Intention to Borrow.

PURSUANT to section 610 of the Local Government Act. 1960-1971. the Bayswater Shire Council hereby gives notice that it proposes to borrow money. by the sale of a debenture or debentures. on the following terms and for the following purpose: \$50,000 for a period of 10 years, repayable at the W.A. Superannuation Board. Perth, in 20 equal half-yearly instalments of principal and interest. Purpose: Road Construction.

Specifications and estimate of costs. as required by section 609 are open for inspection at the Office of the Council during business hours. for 35 days after publication of this notice.

Dated the 30th day of August, 1972.

R. A. COOK. President. A. A. PATERSON. Shire Clerk.

LOCAL GOVERNMENT ACT. 1960-1971.

Beverley Shire Council.

Notice of Intention to Borrow.

Proposed Loan (No. 57) of \$10,000.

PURSUANT to section 610 of the Local Government Act. 1960-1971. the Beverley Shire Council hereby gives Notice that it proposes to borrow, by sale of debentures. on the following terms for the following purpose: \$10.000 for 15 years at a rate not exceeding 6.5 per cent per annum payable at the Bank of New South Wales. Beverley by thirty (30) half-yearly instalments of principal and interest. Purpose: Bituminous sealing of roads and streets in conjunction with the Main Roads Department.

Plans specifications and estimates of costs as required by section 609 of the Act. are open for inspection at the Office of the Council during normal office hours for 35 days after publication of this notice.

> G. L. KILPATRICK. President.

D. RIGOLL.

LOCAL GOVERNMENT ACT. 1960-1971. Boddington Shire Council.

Notice of Intention to Borrow.

Proposed Loan (No. 32) of \$14,000.

PURSUANT to section 610 of the Local Government Act. 1960-1971, the Boddington Shire Council hereby gives notice that it proposes to borrow money by the Sale of Debentures on the following terms and for the following purpose: \$14,000 for 36 years at an interest rate not exceeding 6.4 per cent. per annum repayable at the Offices of the Council. Boddington. by 72 equal half-yearly instalments of principal and interest. Purpose:— Schoolteachers Residence.

Specifications and details of Cost as required by section 609 of the Act are open for inspection at the Office of the Council during business hours and for 35 days after publication of this notice.

Note: Ratepayers are advised that this is a fully self supporting loan and the Government Employees Housing Authority will meet the full repayment of half yearly instalments.

Dated this 21st day of August. 1972.

H. E. CARROTTS. President.
D. J. CUNNINGHAM. Shire Clerk.

LOCAL GOVERNMENT ACT, 1960-1971. Boddington Shire Council. Notice of Intention to Borrow. Proposed Loan (No. 33) of \$8,500.

PURSUANT to section 610 of the Local Government Act, 1960-1971, the Boddington Shire Council hereby gives notice that it proposes to borrow money by the Sale of Debentures on the following terms and for the following purpose: \$8,500 for 5 years at an interest rate not exceeding 5.7 per cent. per annum, repayable at the Office of the Council, Boddington, by 10 equal half-yearly instalments of principal and interest. Purpose: Purchase of plant.

Specifications and details of Cost as required by section 609 of the Act are open for inspection at the Office of the Council during business hours and for 35 days after publication of this notice.

Dated this 21st day of August, 1972.

H. E. CARROTTS, President.
D. J. CUNNINGHAM, Shire Clerk.

LOCAL GOVERNMENT ACT, 1960-1971. Shire of Boulder. Notice of Intention to Borrow.

Proposed Loan (No. 34) of \$10,000.

PURSUANT to section 610 of the Local Government Act, 1960-1971, the Boulder Shire Council hereby gives notice that it proposes to borrow by the sale of a debenture or debentures on the following terms and for the following purpose: \$10,000 for a period of fourteen (14) years repayable at the Office of the Council, Davidson Street, Kalgoorlie, by twenty-eight (28) equal half yearly instalments of principal and interest. Purpose: Alterations and renovations, including furnishings, to the Boulder Town Hall to provide consulting rooms and treatment facilities for Doctors.

Plans, specifications and estimates of the cost thereof and the statement required by section 609 are open for inspection at the Council Office, Davidson Street, Kalgoorlie, during normal office hours for a period of 35 days after publication of this notice.

Dated this 25th day of August, 1972.

W. J. KENNEALLY, J.P., President.

Shire Clerk,

R. PEDDIE,

LOCAL GOVERNMENT ACT, 1960-1971.

Shire of Boulder.

Notice of Intention to Borrow.

Proposed Loans (Nos. 31, 32 and 33) of \$250,000. PURSUANT to section 610 of the Local Government Act, 1960-1971, the Boulder Shire Council hereby gives notice that it proposes to borrow money by the sale of a debenture or debentures on the following terms:—

Loan No. 31-\$100,000 for 50 years,

Loan No. 32-\$100,000 for 50 years,

Loan No. 33-\$50,000 for 50 years,

and for the following purpose:---

Sewerage reticulation in the Kalgoorlie area, being Stage III of the Boulder Sewerage Scheme as set out on the location plan.

Each of the foregoing loans are to be repayable at the Council Office, Davidson Street, Kalgoorlie, by 100 equal half-yearly instalments of principle and interest. Plans, specifications and an estimate of the cost as required by section 609 are open for inspection at the Office of the Council, Davidson Street, Kalgoorlie, during normal office hours for a period of thirty five days after the publication of this notice.

In the opinion of the Council the works and undertaking will be of special benefit to those properties involved with the works, capable of being connected to the sewerage reticulation and these properties only will therefore be rated to meet the above loan repayments.

Dated this 22nd day of August, 1972.

W. J. KENNEALLY, J.P., President.

R. PEDDIE, Shire Clerk.

LOCAL GOVERNMENT ACT, 1960-1971.

Shire of Broome.

Notice of Intention to Borrow.

Proposed Loan (No. 57) of \$20,000.

PURSUANT to section 610 of the Local Government Act, 1960-1971, the Broome Shire Council hereby gives notice of its intention to borrow money by the sale of a debenture or debentures on the following terms and for the following purpose: \$20,000 for a period of fifteen (15) years repayable at the Commonwealth Savings Bank, Perth, by thirty (30) half-yearly instalments of principal and interest. Purpose: Construction of staff residence.

Plans, specifications and estimates of cost as required by section 609 of the Act are open for inspection at the Office of the Council for 35 days after the publication of this notice.

> P. G. A. REID, President. D. L. HAYNES, Shire Clerk.

LOCAL GOVERNMENT ACT, 1960-1971. Shire of Broome.

Notice of Intention to Borrow.

Proposed Loan (No. 58) of \$50,000.

PURSUANT to section 610 of the Local Government Act, 1960-1971, the Broome Shire Council hereby gives notice of its intention to borrow money by the sale of a debenture or debentures on the following terms and for the following purpose: \$50,000 for a period of thirty (30) years repayable at the Commonwealth Savings Bank, Perth. by sixty (60) half-yearly instalments of principal and interest. Purpose: Part cost construction of Civic Centre.

Plans, specifications and estimates of cost as required by section 609 of the Act are open for inspection at the Office of the Council for 35 days after the publication of this notice.

> P. G. A. REID, President.
> D. L. HAYNES, Shire Clerk.

LOCAL GOVERNMENT ACT, 1960-1971.

Shire of Corrigin.

Notice of Intention to Borrow.

Proposed Loan (No. 44) of \$5,000.

PURSUANT to section 610 of the Local Government Act, 1960-1971, the Shire Council of Corrigin hereby gives notice that it proposes to borrow by sale of Debentures, on the following terms, for the following purpose: \$5.000 for a period of ten years

[1 September, 1972.

at 6.2% interest per annum, payable at the office of the Council, Corrigin, by twenty half-yearly instalments of interest and principal. Purpose: The construction of "Walktop Tennis Courts."

Plans, specifications, estimates and the statement required by section 609 of the Act, are open for inspection at the office of the Council, during usual business hours, for thirty-five days, after the publication of this notice.

Dated this 28th day of August, 1972.

D. C. TURNER, President. C. A. BOX,

Shire Clerk.

LOCAL GOVERNMENT ACT, 1960-1971. Shire of Denmark.

Notice of Intention to Borrow.

Proposed Loan (No. 54) of \$40,000.

PURSUANT to section 610 of the Local Government Act, 1960-1971, the Denmark Shire Council hereby gives notice of its intention to borrow money by the sale of debentures on the following terms and for the following purpose: \$40,000 for 5 years at a rate of interest not exceeding 5.7 per cent., per annum, payable at the office of the Council by 10 equal instalments of principal and interest. Purpose: Purchase of plant.

Plans, specifications and the statement required by section 609 of the Act are open for inspection at the Office of the Council during office hours for 35 days from the publication of this notice.

Dated this 1st September, 1972.

F. OSBORNE,

President.

G. H. McCUTCHEON, Shire Clerk.

LOCAL GOVERNMENT ACT, 1960-1971.

Shire of Gnowangerup.

Notice of Intention to Borrow.

Proposed Loan (No. 180) of \$12,500.

(Re-advertised in substitution for Loan 180 proposal gazetted 21st July, 1972.)

PURSUANT to section 610 of the Local Government Act, 1960-1971, the Gnowangerup Shire Council hereby gives notice that it proposes to borrow money by the sale of debenture or debentures on the following terms and for the following purpose: \$12,500 for four years, with a rate of interest not exceeding 6.2 per cent. per annum, repayable at the office of the Council by 8 equal payments of principal and interest. Purpose: Purchase of plant (grader).

Specifications, estimates, and a statement as required by section 609, are open for inspection at the office of the Council during office hours, for thirty-five days after publication of this notice.

Dated this 25th day of August, 1972.

J. V. McDONALD, President. E. L. CHOWN, Shire Clerk.

LOCAL GOVERNMENT ACT, 1960-1971. Shire of Halls Creek.

Notice of Intention to Borrow.

Proposed Loan (No. 6) of \$25,000.

PURSUANT to section 610 of the Local Government Act, 1960-1971, the Halls Creek Shire Council hereby gives notice that it proposes to borrow money by the sale of a debenture or debentures on the following terms and for the following purpose: \$25,000 for a period of 7 years, repayable at the A.N.Z. Savings Bank Derby in 14 equal half yearly instalments of principal and interest. Purpose: Purchase of Roadmaking Plant.

Specifications and estimate of costs, as required by section 609 are open for inspection at the Office of the Council, during business hours, for 35 days after publication of this notice.

Dated this 25th day of August, 1972.

E. F. BRIDGE,

President. A. SUMMERS,

Shire Clerk.

LOCAL GOVERNMENT ACT. 1960-1971.

Shire of Kalamunda.

Notice of Intention to Borrow.

Proposed Loan (No. 103) of \$79,220.

PURSUANT to section 609 and 610 of the Local Government Act, 1960-1971, the Council of the Municipality of the Shire of Kalamunda hereby gives notice that it proposes to borrow money by the sale of a debenture or debentures on the following term and for the following purpose: \$79,220 for a period of five (5) years at a rate of interest not exceeding 6% per annum repayable at the office of the Council, Kalamunda by ten half-yearly instalments of principal and interest. Purpose: Purchase of Plant. Lending Body: A.N.Z. Banking Group Ltd., Kalamunda.

Schedule of plant and estimates as required by section 609, are open for inspection by ratepayers at the office of the Council during office hours for thirty-five days after publication of this Notice.

Dated this 30th day of August, 1972.

G. E. MASTERS, President. L. F. O'MEARA, Shire Clerk.

LOCAL GOVERNMENT ACT. 1960-1971. Shire of Kalamunda.

Notice of Intention to Borrow.

Proposed Loan (No. 104) of \$40,780.

PURSUANT to section 609 and 610 of the Local Government Act, 1960-1971 the Council of the Municipality of the Shire of Kalamunda hereby gives notice that it proposes to borrow money by the sale of a debenture or debentures on the following terms and for the following purpose: \$40,780 for the period of ten years at a rate of interest not exceeding 64 per cent. per annum repayable at the office of the Council, Kalamunda, by twenty half yearly instalments of principal and interest. Purpose: Roads, footpaths and drainage. Lending Body: A.N.Z. Banking Group Ltd., Kalamunda.

A schedule of works, as required by section 609, is open for inspection by ratepayers at the office of the Council during office hours for thirty-five days after the publication of this Notice.

Dated this 30th day of August, 1972.

G. E. MASTERS, President. L. F. O'MEARA, Shire Clerk.

LOCAL GOVERNMENT ACT, 1960-1971.

Shire of Kalamunda.

Notice of Intention to Borrow.

Proposed Loan (No. 105) of \$50,000.

PURSUANT to section 609 and 610 of the Local Government Act, 1960-1971, the Council of the Municipality of the Shire of Kalamunda hereby gives notice that it proposes to borrow money by the sale of a debenture or debentures on the following term and for the following purpose: 50,000, for the period of fifteen years at a rate of interest not exceeding $6\frac{1}{2}$ % per annum repayable at the office of the Council, Kalamunda, by thirty half-yearly instalments of principal and interest. Purpose: Construction of property and reserves. Lending Body: State Government Insurance Office, Perth.

A schedule of Works, as required by section 609, is open for inspection by ratepayers at the office of the Council during office hours for thirty-five days after the publication of this Notice.

Dated this 30th day of August, 1972.

G. E. MASTERS, President.

L. F. O'MEARA, Shire Clerk.

LOCAL GOVERNMENT ACT, 1960-1971. Shire of Kalamunda.

Notice of Intention to Borrow.

Proposed Loan (No. 107) of \$79,220.

PURSUANT to section 609 and 610 of the Local Government Act, 1960-1971, the Council of the Municipality of the Shire of Kalamunda hereby gives notice that it proposes to borrow money by the sale of a debenture or debentures on the following term and for the following purpose: 79,220, for the period of ten years at a rate of interest not exceeding $6\frac{1}{2}\%$ per annum repayable at the office of the Council, Kalamunda, by twenty half-yearly instalments of principal and interest. Purpose: Road, footpath and drainage construction. Lending Body: Superannuation Board of W.A., Perth.

A schedule of Works, as required by section 609, is open for inspection by ratepayers at the office of the Council during office hours for thirty-five days after the publication of this Notice.

Dated this 30th day of August, 1972.

G. E. MASTERS, President. L. F. O'MEARA, Shire Clerk.

LOCAL GOVERNMENT ACT, 1960-1971.

Shire of Kalamunda.

Notice of Intention to Borrow.

Proposed Loan (No. 108) of \$8,280.

PURSUANT to section 609 and 610 of the Local Government Act, 1960-1971, the Council of the Municipality of the Shire of Kalamunda hereby gives notice that it proposes to borrow money by the sale of a debenture or debentures on the following term and for the following purpose: 32,300, for the period of fifteen years at a rate of interest not exceeding $6\frac{1}{2}\%$ per annum repayable at the office of the Council, Kalamunda, by thirty half-yearly instalments of principal and interest. Purpose: Construction of property and reserves. Lending Body: Superannuation Board of W.A., Perth.

A schedule of Works, as required by section 609, is open for inspection by ratepayers at the office of the Council during office hours for thirty-five days after the publication of this Notice.

Dated this 30th day of August, 1972.

G. E. MASTERS, President. L. F. O'MEARA, Shire Clerk.

LOCAL GOVERNMENT ACT, 1960-1971.

Shire of Mandurah.

Notice of Intention to Borrow.

Proposed Loan (No. 79) of \$300,000.

PURSUANT to section 610 of the Local Government Act, 1960-1971, the Shire of Mandurah hereby gives notice that it proposes to borrow money by the sale of debentures on the following terms and for the following purpose: Three Hundred Thousand Dollars (\$300,000) for a term of fifty years repayable at the Office of the Council in one hundred half yearly instalments of principal and interest. Purpose: Portion of costs associated with the first stage of the Mandurah Sewerage Scheme to be undertaken by the Public Works Department, Perth. The State Government will be responsible for principal and interest charges arising.

Plans, specifications and estimates of cost thereof and statement as required by section 609 to be open for inspection at the Council Office, Mandurah, during office hours for a period of 35 days after publication of the Notice of Intention to Borrow.

J. D. W. IRELAND, President. K. W. DONOHOE, Shire Clerk.

LOCAL GOVERNMENT ACT, 1960-1971. Shire of Mingenew. Notice of Intention to Borrow. Proposed Loan (No. 90) of \$13,500.

PURSUANT to section 610 of the Local Government Act, 1960-1971, the Shire of Mingenew hereby gives notice that it proposes to borrow by the sale of debentures, money on the following terms, and for the following purpose: \$13,500 for 10 years at a rate of interest not exceeding 6.5 per cent. per annum, repayable at the National Bank Ltd., Mingenew, by 20 equal half-yearly instalments of principal and interest. Purpose: Office Renovations and Extensions.

Plans, specifications, estimates and statement required by section 609 are open for inspection of ratepayers at the office of the Shire of Mingenew, between 9 a.m. and 5 p.m. Monday to Fridays, for 35 days after publication of this notice.

Dated this 25th day of August, 1972.

W. C. K. PEARSE, C.B.E.,

President.

G. O. McCRACKEN, Shire Clerk.

LOCAL GOVERNMENT ACT, 1960-1971.

Shire of Mundaring.

Notice of Intention to Borrow.

Proposed Loan (No. 50) of \$13,000. PURSUANT to section 610 of the Local Government Act, 1960-1971, the Mundaring Shire Council hereby gives notice of its intention to borrow money by sale of a debenture or debentures on the following terms and for the following purpose: \$13,000 for nineteen years repayable half-yearly at the office of the Council at Mundaring. Purpose: Proposed part construction of the Morrison Park Bowling Club, Morrison Road, Swan View.

Debenture repayment will be met in full by the Morrison Park Bowling Club. No charge will be made on any ratepayer within the Shire of Mundaring.

Specifications of the proposed building as required under section 609 of the Act are available for inspection at the office of the Shire of Mundaring during business hours for a period of thirtyfive (35) days after the last publication of this notice.

Dated the 25th day of August, 1972.

C. K. MOORE,

President. R. L. LEGGO,

Shire Clerk.

LOCAL GOVERNMENT ACT, 1960-1971.

Shire of Murray.

Notice of Intention to Borrow.

Proposed Loan (No. 74) of \$100,000.

PURSUANT to section 610 of the Local Government Act, 1960-1971, the Murray Shire Council hereby gives notice that it proposes to borrow money, by the sale of a debenture, or debentures, on the following terms and for the following purpose: \$100,000 for a period of 25 years, at a rate of interest not exceeding 6.65 per cent. per annum, repayable at the Council Office, Pinjarra Road, Pinjarra, by 50 equal half-yearly instalments of principal and interest. Purpose: Extensions to Pinjarra Sewerage Scheme to be undertaken by the Public Works Department, Perth.

Plans, specifications, estimates and the statement required by section 609 are available for inspection at the office of the Council, during business hours, for 35 days after publication of this notice.

Note: The State Government of Western Australia has guaranteed the repayment of this loan and no Shire rate will be levied.

Dated this 25th day of August, 1972.

E. C. ATKINS, President,

J. W. SIBBALD, Shire Clerk.

LOCAL GOVERNMENT ACT, 1960-1971.

Shire of Northampton.

Notice of Intention to Borrow.

PURSUANT to section 610 of the Local Government Act, 1960-1971, the Council of the Shire of Northampton hereby gives notice that it proposes to borrow money by the sale of debentures for the following purposes:—

Loan 61 \$12,000: Repayable at the National Bank Ltd., Northampton over a period of 4 years at a rate of interest of 6.00% per annum by 8 equal half-yearly instalments of principal and interest.

Purpose: Purchase of-

(1) a 12 yd. Tip wagon.

(2) Roller attachment for the D.R.M. Co. grader.

Loan 60 \$55,000. Repayable at the National Bank Ltd., Northampton over a period of 20 years at a rate of interest of 6.4% per annum by 40 equal half-yearly instalments of principal and interest. Purpose: Erection of Club building and improvements to playing facilities for the Northampton Bowling Club Inc.

Specifications, estimates and a statement as required by section 609 are open for inspection at the office of the Council during office hours for 35 days after publication of this notice.

Note: Loan 60 is a self supporting loan repayable by the Northampton Bowling Club Inc.

Dated this 24th day of August, 1972.

ERN. E. TEAKLE, President.

R. CHARLTON, Shire Clerk.

LOCAL GOVERNMENT ACT, 1960-1971.

Shire of Peppermint Grove.

Notice of Intention to Borrow. Proposed Loan (No. 16) of \$2,000.

PURSUANT to section 610 of the Local Government Act, 1960-1971, the Council of the Shire of Peppermint Grove hereby gives notice that it proposes to borrow the sum of \$2,000 by the sale of a debenture on the following terms and for the following purpose: \$2,000 for a period of twenty (20) years repayable by forty equal half-yearly instalments of principal and interest at the office of the Coal Mine Workers' Pensions Tribunal, Perth. Purpose: Part cost of erection of a Kiosk on Reserve A22156 Keane's Point, Peppermint Grove.

Plans, specifications and estimates of cost as required by section 609 of the Act are open for inspection at the Office of the Council for thirtyfive days after publication of this notice.

Dated the 1st day of September, 1972.

J. D. CLARKSON, President. T. WORSLEY, Shire Clerk.

LOCAL GOVERNMENT ACT, 1960-1971.

Shire of Swan.

Notice of Intention to Borrow.

Proposed Loan (No. 12) of \$188,000.

PURSUANT to section 610 of the Local Government Act, 1960-1971, the Shire of Swan hereby gives notice that it proposes to borrow, by the sale of a debenture, or debentures, on the following terms and for the following purposes: \$188,000 for a period of 25 years at an interest rate not exceeding 6.5 per cent per annum, payable at the Superannuation Board, Perth, by fifty (50) equal half-yearly instalments of principal and interest: Purposes: (a) Part of the cost of acquiring land for parking at Midland, extension of works depot site at Middle Swan, public open space at Midland, extension of recreation ground at Memorial Avenue, Baskerville (\$113,000) (b) Extension of recreation ground at Middle Swan and reticulation of the grounds (\$15,000) (c) Construction of changerooms, toilets, social rooms, access and parking area at Lilac Hill Park (\$40,000) (d) Works at Midland Oval including cycle track resurfacing, lighting, and other improvements (\$20,000).

Plans, specifications and estimates of cost as required by section 609 of the Act are open for inspection at the Office of the Council at Middle Swan during office hours, for 35 days after the publication of this notice.

Dated this 29th day of August, 1972.

L. D. MARSHALL, President.

T. J. WILLIAMSON, Shire Clerk.

LOCAL GOVERNMENT ACT, 1960-1971. Shire of Swan.

Notice of Intention to Borrow.

Proposed Loan (No. 13) of \$12,000.

PURSUANT to section 610 of the Local Government Act, 1960-1971, the Shire of Swan hereby gives notice that it proposes to borrow, by the sale of a debenture, or debentures, on the following terms and for the following purpose: \$12,000 for a period of 25 years at an interest rate not exceeding 6.5 per cent. per annum, payable at the Superannuation Board, Perth, by fifty (50) equal half-yearly instalments of principal and interest. Purpose: Extension of the main hall at the Lockridge Community Centre.

Plans, specifications and estimates of cost as required by section 609 of the Act are open for inspection at the Office of the Council at Middle Swan during office hours, for 35 days after the publication of this notice.

It is further notified that a rate sufficient to meet annual repayments of principal and interest in respect of this loan will be levied each year during the repayment term on all rateable property within the differential rating area defined on page 2008, of the *Government Gazette* W.A., of 19th July, 1968.

Dated this 29th day of August, 1972.

L. D. MARSHALL, President. T. J. WILLIAMSON, Shire Clerk.

LOCAL GOVERNMENT ACT, 1960-1971.

Shire of Toodyay.

Notice of Intention to Borrow.

Proposed Loan (No. 38) of \$5,000.

PURSUANT to section 610 of the Local Government Act, 1960-1971, the Toodyay Shire Council hereby gives notice that it proposes to borrow money by the sale of a debenture or debentures on the following terms and for the following purpose: Five thousand dollars (\$5,000) for five years repayable at the Office of the Council, Fiennes Street, Toodyay, by ten equal half yearly instalments of principal and interest. Purpose: Purchase of plant.

Plans, specifications and estimates as required by section 609 are open for inspection by Ratepayers at the office of the Council during business hours for 35 days after publication of this notice.

Dated this 21st day of August, 1972. I. V. MURRAY, President.

> B. F. HARRIS, Shire Clerk.

LOCAL GOVERNMENT ACT, 1960-1971.

The Municipality of the City of Perth.

By-law No. 64—Town Planning Classification or Zoning By-law for the land and/or buildings in the North Perth-Mount Hawthorn-Wembley-Leederville Area being part of the City of Perth Municipal District—Amendment.

L.G. 606/68A.

By-law Relating to Zoning.

IN pursuance of the powers conferred upon it by the abovementioned Act and of all other powers enabling it the Council of the abovementioned Municipality hereby records having resolved on the 15th day of May, 1972, to make and submit for confirmation by the Governor the following amendments to By-law No. 64:-

1. That clause 3 be amended by deleting the following:----

Class B1—Dwellings designed for occupation in a single tenancy but including such dwellings to which a doctor's or a dentist's professional rooms are attached,

and substituting therefor the following:-

Class B1—Dwellings, designed for occupation in a single tenancy including any such dwelling to or in which consulting rooms for use by a doctor, dentist, chiropractor registered under the Chiropractors Act, 1964, or a physiotherapist registered under the Physiotherapists Act, 1950, are, with the approval of the Council, attached or provided.

2. That a new clause be added after clause 3 as follows:-

3A. Consulting rooms for the use of a doctor, dentist, chiropractor registered under the Chiropractors Act, 1964, or a physiotherapist registered under the Physiotherapists Act, 1950, shall not be attached to or provided in any dwelling house designed for use as a single tenancy unless the approval of the Council has first been obtained and the Council shall not give such approval unless it is of the opinion that the use of such rooms will not interfere with or have any adverse or detrimental effect on the residents or amenities of or the properties in the neighbourhood.

Dated this 11th day of July, 1972. The Common Seal of the City of Perth was hereunto affixed in the presence of—

[L.S.]

Recommended—

C. STUBBS,

R. F. DAWSON.

E. H. LEE-STEERE,

Lord Mayor.

Minister for Local Government.

Approved by His Excellency the Governor in Executive Council this 23rd day of August, 1972.

W. S. LONNIE, Clerk of the Council.

Acting Town Clerk.

LOCAL GOVERNMENT ACT, 1960-1971.

The Municipality of the City of Perth.

By-law No. 63—Town Planning Classification or Zoning By-law for the land and/or buildings in the Victoria Park-Carlisle Area being part of the City of Perth Municipal District—Amendment.

L.G. 607/68D.

By-law Relating to Zoning.

IN pursuance of the powers conferred upon it by the abovementioned Act and of all other powers enabling it the Council of the abovementioned Municipality hereby records having resolved on the 15th day of May, 1972, to make and submit for confirmation by the Governor the following amendments to By-law No. 63:—

1. That clause 3 be amended by deleting the following:---

Class B1—Dwellings designed for occupation in a single tenancy but including such dwellings to which a doctor's or a dentist's professional rooms are attached, and substituting therefor the following:---

Class B1—Dwellings designed for occupation in a single tenancy including any such dwelling to or in which consulting rooms for use by a doctor, dentist, chiropractor registered under the Chiropractors Act, 1964, or a physiotherapist registered under the Physiotherapists Act, 1950, are, with the approval of the Council, attached or provided.

2. That a new clause be added after clause 3 as follows:----

3A. Consulting rooms for the use of a doctor, dentist, chiropractor registered under the Chiropractors Act, 1964, or a physiotherapist registered under the Physiotherapists Act, 1950, shall not be attached to or provided in any dwelling house designed for use as a single tenancy unless the approval of the Council has first been obtained and the Council shall not give such approval unless it is of the opinion that the use of such rooms will not interfere with or have any adverse or detrimental effect on the residents or amenities of or the properties in the neighbourhood.

Dated this 11th day of July, 1972. The Common Seal of the City of Perth was hereunto affixed in the presence of—

E. H. LEE-STEERE, Lord Mayor. R. F. DAWSON, Acting Town Clerk.

[L.S.] Recommended----

C. STUBBS, Minister for Local Government.

Approved by His Excellency the Governor in Executive Council this 23rd day of August, 1972.

W. S. LONNIE, Clerk of the Council.

LOCAL GOVERNMENT ACT, 1960-1971.

The Municipality of the City of Perth.

By-Law No. 65—Town Planning Classification or Zoning By-law for the land and/or buildings in the Central Area being part of the City of Perth Municipal District—Amendment.

By-law Relating to Zoning.

L.G. 608/68B.

IN pursuance of the powers conferred upon it by the abovementioned Act and of all other powers enabling it the Council of the abovementioned Municipality hereby records having resolved on the 15th day of May, 1972, to make and submit for confirmation by the Governor the following amendments to By-law No. 65:--

1. That clause 3 be amended by deleting the following-

Class B1—Dwellings designed for occupation in a single tenancy but including such dwellings to which a doctor's or a dentist's professional rooms are attached,

and substituting therefor the following:----

Class B1—Dwellings designed for occupation in a single tenancy including any such dwelling to or in which consulting rooms for use by a doctor, dentist, chiropractor registered under the Chiropractors Act, 1964, or a physiotherapist registered under the Physiotherapists Act, 1950, are, with the approval of the Council, attached or provided.

2. That a new clause be added after clause 3 as follows:---

3A. Consulting rooms for the use of a doctor, dentist, chiropractor registered under the Chiropractors Act, 1964, or a physiotherapist registered under the Physiotherapists Act, 1950, shall not be attached to or provided in any dwelling house designed for use as a single tenancy unless the approval of the Council has first been obtained and the Council shall not give such approval unless it is of the opinion that the use of such rooms will not interfere with or have any adverse or detrimental effect on the residents or amenities of or the properties in the neighbourhood.

Dated this 11th day of July, 1972. The Common Seal of the City of Perth was hereunto affixed in the presence of—

E. H. LEE-STEERE, Lord Mayor.
R. F. DAWSON, Acting Town Clerk.

[L.S.] Recommended—

> C. STUBBS, Minister for Local Government.

Confirmed by His Excellency the Governor in Executive Council this 23rd day of August, 1972.

W. S. LONNIE, Clerk of the Council.

LOCAL GOVERNMENT ACT, 1960-1971. Town of Albany. Overdraft. Department of Local Government, Perth, 24th August, 1972.

L.G. 36/72.

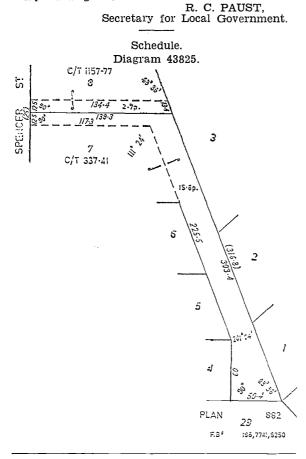
IT is hereby notified for general information that His Excellency the Governor has approved, pursuant to the provisions of section 600 of the Local Government Act, 1960-1971, of the Albany Town Council obtaining an advance of \$50,000 from a bank by means of a special overdraft for the purpose of financing Town Planning Development Schemes Nos. 2 to 10.

R. C. PAUST, Secretary for Local Government.

LOCAL GOVERNMENT ACT, 1960-1971. Town of Bunbury. Closure of Private Street. Department of Local Government, Perth, 23rd August, 1972.

L.G. 465/62B.

NOTICE is hereby given in pursuance of the provisions of section 297A of the Local Government Act, 1960-1971, that His Excellency the Governor has approved of the closing of a private street in accordance with a resolution passed by the Bunbury Town Council, "that the private street off Spencer Street and abutting Lots 1 to 8 inclusive be closed and the land contained therein be allocated to adjoining Lots 7 and 8 as shown on the compiled diagram."



LOCAL GOVERNMENT ACT, 1960-1971. Town of Bunbury. Sale of Land. Department of Local Government, Perth, 24th August, 1972.

L.G. 477/71.

IT is hereby notified for public information that His Excellency the Governor has directed, under the provisions of section 266 of the Local Government Act, 1960-1971, that the Bunbury Town Council may sell Lot 9 on Diagram 42760 being part of Leschenault Location 26 and being the whole of the land contained in Certificate of Title Volume 722 Folio 28 and part of the land contained in Certificate of Title Volume 1073, Folio 564 by private treaty.

R. C. PAUST, Secretary for Local Government.

LOCAL GOVERNMENT ACT, 1960-1971. Town of Cockburn.

Loan.

Department of Local Government, Perth, 24th August, 1972.

L.G. 286/64.

IT is hereby notified for public information that His Excellency the Governor has approved of the installation of feeder mains and water mains in connection with the Council's Newton North Town Planning Scheme as a work and undertaking for which money may be borrowed under Part XXVI of the Local Government Act, 1960-1971 by the Cockburn Town Council.

R. C. PAUST, Secretary for Local Government.

LOCAL GOVERNMENT ACT, 1960-1971. Shire of Coolgardie. Loans. Department of Local Government, Perth, 24th August, 1972.

L.G. 294/64.

IT is hereby notified for public information that His Excellency the Governor has approved of the purchase of poles, wiring, fittings and street lighting equipment for the replacement of obsolete electricity reticulation mains in the Coolgardie townsite as a work and undertaking for which money may be borrowed under Part XXVI of the Local Government Act, 1960-1971, by the Coolgardie Shire Council.

R. C. PAUST, Secretary for Local Government.

LOCAL GOVERNMENT ACT, 1960-1971. Shire of Dalwallinu. Loan.

Department of Local Government, Perth, 24th August, 1972.

L.G. 110/70.

IT is hereby notified for public information that His Excellency the Governor has approved of the construction of an electricity transmission line to link Dalwallinu to the State Electricity Commission's power grid and the purchase of the Dalwallinu Electricity undertaking for the State Electricity Commission as a work and undertaking for which money may be borrowed under Part XXVI of the Local Government Act, 1960-1971 by the Dalwallinu Shlre Council.

> R. C. PAUST, Secretary for Local Government.

LOCAL GOVERNMENT ACT, 1960-1971. Shire of Goomalling. Loans. Department of Local Government,

Perth, 24th August, 1972. L.G. 530/66A.

IT is hereby notified for public information that His Excellency the Governor, has approved of the construction of a residence on Lot 356 Eaton Street, Goomalling—

(i) as a work and undertaking for which money may be borrowed under Part XXVI of the Local Government Act, 1960-1971; and

(ii) to be sold under contract of sale pursuant to section 514 of that Act,

by the Goomalling Shire Council.

R. C. PAUST, Secretary for Local Government.

LOCAL GOVERNMENT ACT, 1960-1971. Shire of Wickepin.

Loans. Department of Local Government, Perth, 24th August, 1972.

L.G. 757/68.

IT is hereby notified for public information that His Excellency the Governor has approved of the connection of several properties within the district to the State Electricity Supply as a work and undertaking for which money may be borrowed under Part XXVI of the Local Government Act, 1960-1971, by the Wickepin Shire Council.

R. C. PAUST, Secretary for Local Government.

CEMETERIES ACT, 1897. Derby Cemetery. Appointment of Trustees. Department of Local Government, Perth, 24th August, 1972.

L.G. 453/53.

HIS Excellency the Governor, acting pursuant to the provisions of section 5 of the Cemeteries Act,

1897, has appointed the West Kimberley Shire Council as trustees to control and manage the Derby Public Cemetery.

R. C. PAUST, Secretary for Local Government.

CEMETERIES ACT, 1897. Geraldton Public Cemetery. Appointment of Trustees. Department of Local Government, Perth, 24th August, 1972.

L.G. 435/68.

HIS Excellency the Governor, acting pursuant to the provisions of the Cemeteries Act, 1897, has been pleased to appoint-

Charles Barnett Phillips, Johannes Christiaan Luk, Edmund Alan Shea, Arthur Thomas Perham, Thomas James Craig, Frederick Albert Newman, Gordon Henry Lake, Joseph William Willoughby, and Clement Horatius Johnston,

as trustees to control and manage the Geraldton Public Cemetery, and to cancel all previous appointments.

R. C. PAUST, Secretary for Local Government.

PLANT DISEASES ACT, 1914-1969

Department of Agriculture, South Perth, 23 August, 1972.

HIS Excellency the Governor in Executive Council, acting pursuant to the provisions of the Plant Diseases Act, 1914-1969, has been pleased to make the regulations set forth in the Schedule hereunder.

E. N. FITZPATRICK, Director of Agriculture.

Schedule.

Regulations.

Principal 1. In these regulations the Plant Diseases (Sorghum Midge) Regularegulations. tions, 1972, published in the Government Gazette on the 2nd May, 1972, are referred to as the principal regulations.

Reg. 2

2. The principal regulations are amended by revoking-regulation 2 substituted. and substituting the following regulation:-

2. The object of these regulations is to prevent the introduction into, and the spread within the State of the disease of sorghum known as Sorghum Midge (Contarinia sorghicola).

Reg. 3

3. The principal regulations are amended by revoking regulation 3 substituted. and substituting the following regulation:

3. A person shall not bring or send into the State from any other State or Territory of the Commonwealth, any plant of any species belonging to the genus Sorghum, or any seed or other part of any such plant, except in the form of consignments of seeds of Sorghum species.

Reg 4

The principal regulations are amended by revoking regulation 4 4. substituted. and substituting the following regulation:-

4. A person shall not bring or send any consignment of seeds of Sorghum species into the State from any other State or Territory of the Commonwealth unless that consignment-

- (a) is accompanied by a certificate issued by the Department of Agriculture of the State or Territory of origin, certifying that the seed has been fumigated at the rate of one standard phosphate (Phostoxin) tablet per 25 kilograms of seed for five days followed by aeration;
- (b) contains less than one per cent. by weight of chaff con-sisting of pieces of vegetative parts of plants other than seeds or seed fragments;
- (c) is packed in new, securely sealed-
 - (i) polypropylene bags of 12 x 10 construction; or (ii) double jute bags; and
- (d) immediately after its arrival, is made available to an inspector for inspection.

Reg. 5 5. The principal regulations are amended by revoking regulation 5 substituted. and substituting the following regulation-

5. Any plant, or seed or other part of a plant that is introduced or attempted to be introduced into the State contrary to these regulations may be seized by an inspector and dealt with in accordance with the provisions of section 23 of the Plant Diseases Act, 1914.

Reg. 6 revoked. 6. The principal regulations are amended by revoking regulation 6.

PLANT DISEASES ACT, 1914-1969; FERTILISER ACT, 1928-1951; FEEDING STUFFS ACT, 1928-1951.

Department of Agriculture, South Perth, 23rd August, 1972.

Agric. 298/67, 346/65 and 608/72. HIS Excellency the Governor in Executive Council has been pleased to approve the appointment of the following persons as Inspectors:—

- John David Berston—under the provision of Section 7 (1) of the Plant Diseases Act, 1914-1969, Section 20 of the Fertiliser Act, 1928-1951 and Section 7 (A) (1) of the Feeding Stuffs Act, 1928-1951.
- (2) Charles Douglas Brodie-Hall—under the provisions of Section 20 of the Fertiliser Act, 1914-1969 and Section 7 (A) (1) of the Feeding Stuffs Act, 1928-1951.

E. N. FITZPATRICK, Director of Agriculture.

RURAL RECONSTRUCTION SCHEME ACT, 1971.

THE Rural Reconstruction Authority, pursuant to Section 23 (4) of the Rural Reconstruction Scheme Act, 1971, the following Protection Orders have ceased to operate by effluxion of time.

Name; Date of Expiry.

Eiffler, Nicholas Ernest; 1st March, 1972.

Eiffler, Edward Clayton; 1st March, 1972.

- Pager, Royston William and Janette; 7th March, 1972.
- Heath, Russell William and Marvis Jeanne; 6th March, 1972.
- Witte, Hans Lothar Hermann Paul; 6th March, 1972.
- Bungey, Melville Harold and Jacqueline Truman; 7th March, 1972.
- Obst, Ivan Charles; Obst, Iris Joan; Obst, Wayne Murray; Obst, Terry Hamilton; 16th June, 1972.
- Taylor, Gayle Russell and Mary Irene; 16th June, 1972.
- Heath, Russell Graham and Marvis Jeanne; 16th June, 1972.
- Munthoola Pty. Ltd.; 31st July, 1972.
- Teasdale, Brian John and Anne Marie; 12th July, 1972.
- Stanich, Desmond Michael; 12th July, 1972.
- Ebert, Brian Allan; 12th July, 1972.
- Allington, Wilfred Joan and Wilfred Trevor; 26th July, 1972.
- Lockhart, Allan Lewis and Valerie Fayette; 18th August, 1972.
- Marriott, Harley Lynton Heath and Jean; 18th August, 1972.
- Twine, Edith Mary Lacey and Ernest Ross; 31st August, 1972.

31st August, 1972.

T. F. JONES, Administrator.

VERMIN ACT, 1918-1970.

Nullagine and Marble Bar Vermin Boards.

Agriculture Protection Board, South Perth, 23rd August, 1972.

UNDER the powers granted it by section 14 (1) (e) of the Vermin Act, 1918-1970, the Agriculture Protection Board may by declaration abolish a vermin

district and dissolve the board thereof; Now, therefore, the Agriculture Protection Board, in exercise of the above powers, doth hereby abolish the vermin districts of Nullagine and Marble Bar, and dissolves the Vermin Boards of Nullagine and Marble Bar.

Passed by resolution of the Agriculture Protection Board at the Ordinary Meeting of the Board held on 10th August, 1972.

The Common Seal of the Agriculture Protection Board of Western Australia was hereunto affixed in the presence of—

> E. N. FITZPATRICK, [L.S.] Chairman.

VERMIN ACT, 1918-1970.

East Pilbara Vermin District and Vermin Board.

Agriculture Protection Board, South Perth, 23rd August, 1972.

UNDER the powers granted it by sections 14 (1) (a) and 45 (1) of the Vermin Act, 1918-1970, the Agriculture Protection Board may, *inter alia*, constitute any defined portion of the State a Vermin District for the purposes of the said Act, and specify the boundaries of any such district, and where the boundaries of a Vermin District are coincident with the boundaries of the district of a Shire, appoint the Council of that Shire to be the Board of that Vermin District; Now, therefore, the Agriculture Protection Board, in exercise of the above powers, doth declare the Shire of East Pilbara to be the East Pilbara Vermin District, and appoint the East Pilbara Shire Council to be the Vermin Board of that District.

Passed by resolution of the Agriculture Protection Board at the Ordinary Meeting of the Board held on 10th August, 1972.

The Common Seal of the Agriculture Protection Board of Western Australia was hereunto affixed in the presence of—

> E. N. FITZPATRICK, [L.S.] Chairman.

CARNARVON VERMIN BOARD.

Post Office Box 459, Carnarvon, 23rd August, 1972.

Memorandum of Imposing Rates.

To whom it may concern:

AT a meeting of the Board held on the 19th day of August, 1972, it was resolved that the rate specified hereunder should be imposed on all rateable land within the Carnarvon Vermin District.

> R. J. ROBINSON, Chairman.

Schedule of Rates Levied.

.375 cents in the dollar on unimproved values.

STATE TENDER BOARD OF WESTERN AUSTRALIA.

Tenders for Government Supplies

Date of Advertising	Schedule N	To.	Supplies Required	Date of Closing
1972				1972
Ang. 18	646A/1972	•···	Articulated Power Houses (3 only) (Mobile Semi-Trailer Type)	Sept. 7
Aug. 18	649A'/1972		38 KW Diesel Alternator Sets (3 only) (for Semi-Trailer Power House) for	Sopti -
8	• , · -		M.R.D	Sept. 7
Aug. 18	650A/1972		Diesel Engine Driven 400 amp Direct Current Welding Plant for M.W.B.	Sept. 7
Aug. 18	653A/1972		85 Kilowatt Diesel Alternator Sets (3 only) (for Semi-Trailer Power House) for	Sopt. /
	00011, 1012	••••		Sept. 7
Ang. 11	618A/1972			Sept. 7
Aug. 18	661A/1972			Sept. 7 Sept. 7
Aug. 25	666A/1972		Paper Towelling Dispensers and Interfold Towels from 1st November, 1972,	Sehr. 1
11ug. 20	0004/1072			61au 4 17
Aug. 18	667A/1972			Sept. 7
Aug. 25	668A/1972		Pipes Steel 30 in., 36 in., 42 in. and 54 in. for M.W.B	Sept. 7
			Automatic Flow Line Three Knife Trimmer for Government Printer	Sept. 7
Aug. 25	669A/1972		Chilled Water Pumps for Perth Medical Centre	Sept. 7
Aug. 25	670A/1972	••••	Steam Generators for Perth Medical Centre	Sept. 7
Aug. 25	671A/1972		Sterile Scalpel Blades for R.P.H. from 1st November, 1972, to 31st October,	
	000 1 (10000		Pontoon Boxes (5 ft 6 in. square x 13 ft. 6 in. Long) for P.W.D.	Sept. 7
Aug. 25	689A/1972		Pontoon Boxes (5 ft. 6 in. square x 13 ft. 6 in. Long) for P.W.D	Sept. 7
Aug. 25	690A/1972		Gas Fired Steam Boilers for P.W.D	Sept. 7
Aug. 25	696A/1972		Crushed Rock Screenings (M.R.D. Kalgoorlie Division)	Sept. 7
Aug. 18	652A/1972		Car and Wagon Tyres (S00 only) for W.A.G.R. Sewage Pumping Machinery for M.W.B., Yokine	Sept. 14
Aug. 18	658A/1972		Sewage Pumping Machinery for M.W.B., Yokine	Sept. 14
Aug. 18	660A/1972		Fluoride Chemical for M.W.B.	Sept. 14
Ang. 25	665A/1972		Drafting, Photographic and Plan Printing Material from 1st December, 1972.	1
			to 30th November, 1973	Sept. 14
Ang. 25	-679A/1972		Single Phase 500m amp X-Ray Generator and High Tension Cables for R.P.H.	Sept. 14
Aug. 25	683A/1972		Recapping of Tyres for W.A.G.R. at East Perth and Bunbury from 1st Decem-	Septi II
0	'		ber, 1972, to 30th November, 1973	Sept. 14
Ang. 25	688A/1972		15 in. to 24 in. Dia. Steel Pipes for M.W.B.	Sept. 14
Sept. 1	691 A' / 1972		14.64 Demonstration ($1 \times (2^{\circ})$ 1) C M D D	Sept. 14
Sept. 1	703A/1972		Radio P.A. Equipment for Eastern Goldfields, Kelmscott and North Lake	Debri II
	10011/1011		High Schools	Cart 11
Aug. 18	657 A / 1972		High Schools Automatic Vehicle Washing Plant for P.W.D.	Sept. 14
Aug. 25	684A/1972		Promotion Typed Shunting Frank for WAD,	Sept. 21
Sept. 1	692A/1972		A in and 19 in dimensional Director for W.A.G.K.	Sept. 21
Sept. 1	695A/1972		Pneumatic Tyred Shunting Tractor for W.A.G.R. 4 in. and 12 in. diameter Steel Pipes for M.W.B. Precision Instrument Lathe for R.P.H.	Sept. 21
		••••	Precision instrument Lathe for R.P.H.	Sept. 21
Sept. 1	704A/1972	••••	Spectrofluorimeter for R.P.H.	Sept. 21
Sept. 1	705A/1972	••••	Ventilated Guinea Pig Cabinet (16 cage-20 cage) for R.P.H.	Sept. 21
Sept. 1	694A/1972	••••	Open Wire Carrier Telephone Equipment and Accessories for W.A.G.R.	Sept. 28
	000 A (1050			1973
Sept. 1	693A/1972		Distillate Fuel for W.A.G.R.	Jan. 18

† Documents also available for inspection only at W.A. Government Tourist Bureau Offices, Melbourne and Sydney. The Manager, W.A. Government Tourist Bureau, 128 King Street, Sydney, N.S.W. 2000. The Manager, W.A. Government Tourist Bureau, 2 Royal Arcade, Melbourne, Victoria 3000.

For Sale by Tender

Date of Advertising	Schedule No.	For Sale	Date of Closing
1972			1972
Ang. 18	629A/1972	Ruhaak Trailer-5 ton-4 wheel (MRD 421) at Kununurra	Sept. 7
Aug. 18	633A/1972	Caterpillar D4 Tractor (MRD 607) at Esperance	Sept. 7
Ang. 18	634A/1972	Holden Utility (MRD 1992) at Port Hedland	Sept. 7
Ang. 18	635A/1972	Falcon Utility (MRD 1903) at Port Hedland	Sept. 7
Ang. 18	638A/1972	Finsbury 3 in. Water Pump (PW 210) at Broome	Sept. 7
Aug. 18	639A/1972	Holden HT Utility (PW 1725) at Wyndham	Sept. 7
Aug. 18	640A/1972	Poiniar Rock Drill (PW 99) at Wyndham	Sept. 7 Sept. 7
Ang. 18	641A/1972	Bedford 30 ewt. Truck (IJOI 826) at Wundham	Sept. 7
Ang. 18	642A/1972	Pointar Bock Drill (PW 100) at Windham	Sept. 7
Aug. 18	643A/1972	Screwing Machine (PW 6) at Wundham	
Ang. 18	644A/1972	Lighthurn 34 cu. ft. Concrete Mixer (PW 220) at Wundham	Sept. 7
Aug. 18	645A/1972	Landroven Utility 100 in $W/D/DW (100) \rightarrow W$	Sept. 7
Ang. 18	647A/1972	Toilet and Ablution Block at Namogin Comping Records	Sept. 7
Aug. 18	654A/1972	Lincoln Portable Wolding Plant (MDD 400) -+ 413	Sept. 7
Aug. 18	655A/1972	Coates Vibrating Rollers (2 only) Caterpillar Tandem Tractor at Port Hedland	Sept. 7
Aug. 18	656A/1972	Landrovers 109 in. W/B (2 only) Caravans 13 ft. 6 in. (2 only) at Agriculture	Sept. 7
0	,	Denartment Ruchmond	Sant 7
Ang. 25	664A/1972	Unserviceable Motor and Cycle Tymes and Motor Walson at The D. (1	Sept. 7
Ang. 25	672A/1972	Seran Brass (approx 1.500 lb) of M W P. Loftwa Stuget	Sept. 7
Ang. 25	681A/1972	Landrover (1101/157) of South Double	Sept. 7
Aug. 25	682A/1972	Caravans 12 ft x 7 ft (2 only) at Mines Carlicle	Sept. 7
Aug. 25	687A/1972	Caravans 12 ft. x 7 ft. (2 only) at Mines, Carlisle	Sept. 7
Ang. 25	673A/1972	200 NV Philips Metalix Deep X-Raw Therapy Unit at D D U	Sept. 7
Aug. 25	674A/1972		Sept. 14
Aug. 25	675A/1972		Sept. 14
Aug. 25	676A/1972		Sept. 14
Aug. 25	677A/1972		Sept. 14
Aug. 25	678A/1972	Holdon Litzlitz (MRD) 000 at Changements	Sept. 14
Ang. 25	680A/1972	Lodger 10 (1/12 Ten Bolles (MDD 525) + 13 + D + 1	Sept. 14
Aug. 25	COT 1 1000	Ledger 10/12 Ton Roller (MRD 535) at East Perth	Sept. 14
Aug. 25	COC 1 /1000	Bedford 30 cwt. Truck (UQC 411) at Wyndham	Sept. 14
	080A/1972	Landrover Utility 109 in. W/B (UQC 421) at Wyndham	Sept. 14

STATE TENDER BOARD OF WESTERN AUSTRALIA-continued. For Sale by Tender-continued.

f ADate of dvertising	Schedule No.	D. For Sale	
1972			1972
Sept. 1	698A/1972	Pacific Vibrating Roller (M.R.D. 552) at East Perth	Sept. 14
Sept. 1	$699 A' / 1972 \dots$	20 in. Trailer Wheels and Axle Assembly; Electric Motors; Scrap Steel-	-
•	,	Copper-Brass; Earth Mover Cutting Edge; Miscellaneous Vehicle Parts,	
		etc. at East Perth	Sept. 14
Sept. 1	701A/1972	Finsbury 2 in. Pumping Plant (P.W. 285) re-called at East Perth	Sept. 14
Sept. 1	$702 A' / 1972 \dots$	Howard Rotary Hoe (M.R.D. 419) at East Perth	Sept. 14
Sept. 1	$697 A/1972 \dots$	Landrover Utility (M.R.D. 1650) re-called at Carnarvon	Sept. 21
Sept. 1	$700 \text{A}' / 1972 \dots$	Holden 1969 Station Sedan (UQC 928) at Derby Hospital	Sept. 21
Aug. 11	608A/1972	Purchase of Cobalt 60 Radiotherapy Source-R.P.H	Oct. 12

Tenders addressed to the Chairman, State Tender Board, 74 Murray Street, Perth, will be received for the abovementioned schedules until 10 a.m. on the dates of closing.

Tenders must be properly endorsed on envelopes otherwise they are liable to rejection.

Tender forms and full particulars may be obtained on application at the Tender Board Office, 74 Murray Street, Perth and at points of inspection. No Tender necessarily accepted.

W. J. ROBINSON, Chairman, Tender Board.

Accepted Tenders

Schedule No.	Contractor	Particulars	Department Concerned	Rate
310A/72 369A/72	Various Simpson Pope Ltd	Supply Draft Gear and Couplers as specified Supply Room Air Conditioning Units from 1 July, 1972 to 30 June, 1975	W.A.G.R Various	Details on application Details on application
372A/72	Mctters Ltd	Supply Electric and Gas Ranges from 1 July,	State Housing	Details on application
378A/72	Pioneer Quarries Pty.	1972 to 30 June, 1973 Supply Metal Ballast as specified	Commission W.A.G.R	Details on application
419A/72	Ltd. Various	Supply 4 only Front End Loaders as	M.R.D	Details on application
420A/72	Coates & Co. Ltd	specificd Supply 5 only Smooth Drum Vibrating Rollers as specified	M.R.D	At \$7,140 each
$445 \mathrm{A}/72$	Charcoal, Iron & Steel	Supply Crushed Rock Screenings as specified	M.R.D	Details on application
487A/72	Industry International Fisheries	Supply Fish from 1 October, 1972 to 30 September, 1973	Various	Details on application
499A/72	Pty. Ltd. Warman Equipment	Supply Sewage Pumping Machinery as specified	M.W.B	Details on application
506A/72	Chamberlain John	Supply 5 only Rear End Loaders as specified	M.R.D	For the sum of \$39,8 25
525A/72	Deere Pty. Ltd. Various	Supply Wecdicides for Kununurra from 24 August, 1972 to 30 June, 1973	P.W.D	Details on application
531A/72	Hamiltons-London	Supply Paint and Wall Brushes from 1 Oct- ober, 1972 to 30 September, 1973	Various	Details on application
536A/72	Brush Co. International Paper	Supply Nurses Disposable Caps from 1 Oct- ober, 1972 to 30 September 1973	Royal Perth Hospital	At \$2.90 per 100
537A/72	Merchants Various	Supply Paper Bags and Bed Pan Covers from 1 October, 1972 to 30 September,	Royal Perth Hospital	Details on application
539A/72	Steel Mains Pty. Ltd.	1973 Supply Steel Piles for Port Hedland as specified	P.W.D	Details on application
509A/72	Miniug & Nautical	Purchase and removal of 6,000 ft. 7/8 in.	M.W.B	For the sum of \$660
513A/72	Gear H. Willmann	dia. Wire Rope at Welshpool Purchase and removal of Falcon Utility MRD 1720 at Port Heddend	M.R.D	For the sum of \$450
515A/72	Various	MRD 1729 at Port Hedland Purchase and removal of Holden Van and Utilities at Gnangara	Forests	Details on application
516A/72	I. J. Sharpe	Purchase and removal of Chamberlain	Forests	For the sum of \$175
517A/72	Cooper Motors	Tractor UQE 678 at Ludlow Purchase and removal of Holden Utility	Forests	For the sum of \$457
518A/72	Commercial Auto Sales	UQE 463 at Como Purchase and removal of Landrover	Forests	For the sum of \$213
519A/72	Pty. Ltd. Various	UQE 662 at Dwellingup Purchase and removal of Trucks, Land-	Forests	Details on application
521A/72	Cooper Motors	rover, Tractor and Grader at Manjimup Purchase and removal of Holden Utility M.R.D. 098 at Port Hedland	M.R.D	For the sum of \$332
522A/72	Cooper Motors	Purchase and removal of Holden Utility MRD 1994 at Port Hedland	M.R.D	For the sum of \$607
523A/72	Various	Purchase and removal of Air Compressors	Mines	Details on application
529A/72	Yee Yen Lwoy	at East Perth Purchase and removal of Bcdford JH 3 ton Truck UQF 860 at Derby	Medical	For the sum of \$132
552A/72	Various	Purchase and removal of Bedford Tip Truck, Torana and Tractor at Shenton Park	M.W.B	Details on application
$555 \mathrm{A}/72$	F. G. Buck	Purchase and removal of Holden Station Sedan UQC 560 at Derby	Medical	For the sum of \$605
		Cancellation of Contract		
371A/72	S. Sirko	Cancellation of Contract for Purchase and removal of Finsbury Pumping Plant PW 285		
445A/72	Snowstone Pty. Ltd	Cancellation of Contract for supply Crushed Rock Screenings	M.R.D.	

GOVERNMENT PRINTING OFFICE OF W.A. TENDERS FOR GOVERNMENT PRINTING

Tenders are invited for supply of the undermentioned stores.

Tenders close at Wembley, Monday 11th September, 1972, at 10.00 a.m.

Tender No.	Particulars of Stores or Service						
XS 206	100,000 brochures "Perth Western Australia", City of Light. Printed in 4 colour process. Saddle stapled and folded. Size 8½ in. x 3 9/16ths in. when folded.						
XS 207	50,000 Computer Cards printed continuous on Special Offset 159 G.S.M. Printed 2 up 2 to view. Perforate every 5½ in. and folded every 11 in. Sprocketted outer edges. Size 5½ in. x 13 in						
XS 208	30,000 continuous N.C.R. Console Paper in 3 parts, original plain, duplicate green stripe and triplicate red stripe. Perforate every 4 ¹ / ₄ in. and folded every 8 ¹ / ₂ in. Sprocketted outer edges. To be numbered from 131,001 up. Size 4 ¹ / ₄ in. x 8 ¹ / ₂ in.						
XS 209	150,000 1 part continuous Treasury Expenditure Cheques. Printed 2 to view in Brown and Yellow inks on one side only on White Bond. Perforate every 3 2/3rds in. and folded every 11 in. Sprocketted outer edges. Size 3 2/3rds in. x 15 in.						
XS 210	120,000 continuous "Index Cards". Traffic Points Demerit Sheet. Printed in Black ink 6 up on M.G. Litho. Perforate and folded every 11 in. Sprocketted outer edges. Size 11 in. x 13 in.						
XS 211	4,000 continuous Stationery Forms A.R. 4. Printed in Black ink on Blue Bank. Perforate and folded every 8½ in. and sprocketted outer edges. Size 8½ in. x 8½ in.						

Tenders are to be addressed to the Government Printer, Government Printing Office, Station Street, Wembley, and are to be endorsed with the Tender No.

Tender forms, envelopes and full particulars may be obtained on application at the Government Printing Office, Station Street, Wembley.

GOVERNMENT PRINTING OFFICE OF W.A.

ACCEPTANCE OF TENDERS

Tender No.	Particulars of Stores	Successful Tenderer		Amount
XS 188	100,000 Cont. Electoral Claim Acknowledgement Cards	Lamson & Paragon		\$812
XS 189	20,000 Forms "Grants for the Conveyance of Children to School	New Formula Print	•····	\$32
XS 190	20,000 Forms "Resignation and Retirement "	New Formula Print		\$32
XT 1112	10,000 Catalogue Amendment Sheets	New Formula Print	•···	\$22
ERRATUM				
XT 1109 XT 1110	10,000 1 part Cont. Form E. 1 5,000 1 part Cont. Form E. 3	Lamson & Paragon Lamson & Paragon	}	\$105

WILLIAM C. BROWN, Government Printer.

APPOINTMENTS.

(Under section 6 of the Registration of Births, Deaths and Marriages Act, 1961-1965.)

Registrar General's Office, Perth, 23rd August, 1972.

THE following appointments have been approved:-

R.G. No. 84/61.—Sergeant Keith Morris Blight has been appointed as Assistant District Registrar of Births and Deaths for the Williams Registry District to maintain an office at Kondinin vice Sergeant F. D. K. Glossop. This appointment dates from 9th August, 1972.

R.G. No. 120/61.—Senior Constable Leslie Andrew McMillan has been appointed as Assistant District Registrar of Births and Deaths for the Northam Registry District to maintain an office at Wyalkatchem vice Sergeant E. J. Tuckey. This appointment dates from 14th August, 1972.

R.G. No. 115/61.—Senior Constable Eric Walter Couzens has been appointed as Assistant District Registrar of Births and Deaths for the Williams Registry District to maintain an office at Wickepin vice Sergeant W. A. Darlington. This appointment dates from 17th August, 1972. R.G. No. 107/61.—Sergeant Peter Brennan has been appointed as Assistant District Registrar of Births and Deaths for the Katanning Registry District to maintain an office at Ravensthorpe pending the appointment of a permanent appointee. This appointment dates from 18th August, 1972.

R.G. No. 64/61.—Mr. Alan Henry Lee has been appointed as Assistant District Registrar of Births, Deaths and Marriages for the East Coolgardie Registry District to maintain an office at Coolgardie during the absence on leave of Mr. L. Pavlinovich. This appointment dates from 18th August, 1972.

R.G. No. 83/61.—Senior Constable Noel Charles Plunkett has been appointed as Assistant District Registrar of Births and Deaths for the Katanning Registry District to maintain an office at Kojonup during the absence on leave of Senior Constable B. M. Martin. This appointment dates from 25th August, 1972.

R.G. No. 36/61.—Mr. Phillip Harry Jose has been appointed as Acting District Registrar of Births, Deaths and Marriages for the Fremantle Registry District to maintain an office at Fremantle during the absence on sick leave of Mr. L. J. O'Hara. This appointment dates from 28th August, 1972.

> C. A. OCKERBY, Registrar General.

1 September, 1972.]

MINING ACT, 1904

Department of Mines, Perth, 23rd August, 1972.

IT is hereby notified that, in accordance with the provisions of the Mining Act, 1904, His Excellency the Governor in Executive Council has been pleased to deal with the undermentioned Leases, Licenses to Treat Tailings, Authorities to Mine and Temporary Reserves.

G. H. COOPER, Under Secretary for Mines.

The undermentioned application for a Gold Mining Lease was approved conditionally :---

Goldfield			District					No. of Application		
Broad Arrow				 					 2353W	

 $The \ undermentioned \ applications \ for \ Mineral \ Leases \ were \ approved \ conditionally:---$

	Goldfi	eld			Distr	District			No. of Application	
Coolgardie			 	Coolgardie					15/293 to 15/325 inc.	

The forfeiture of the undermentioned Gold Mining Lease for non-payment of rent, published in the Government Gazette of 17th December, 1971, was declared cancelled, and the lessee reinstated as of his former estate :----

Goldfield	District	No. of Lease	Lessee
Mt. Margaret	 Mt. Malcolm	1850C	C. B. Sheperdson, A. T. Parker

The undermentioned applications for Licenses to Treat Tailings were approved conditionally :----

No.	Licensee	Goldfield	Locality
29/9 (1861H)	I. V. Binaldi	North Coolgardie Coolgardie Peak Hill	Comet Vale Bonnievale Peak Hill

The undermentioned applications for Authorities to Mine on reserved and Exempted land were approved conditionally :----

No.	Occupant	Authorised Holding	Goldfield	Locality
13/70 (5813H) 39/47	Anaconda Australia Inc Australian Selection (Proprietary) Ltd.	Mineral Claim 470 Mineral Claim 1250F	East Murchison Mt. Margaret	Sir Samuel Murrin Murrin
39/101 47/166	B. O. Bagworth Bamboo Creek Gold Mines No Lia- bility	Prospecting Area 1731F Mineral Claim 1873WP	Mt. Margaret West Pilbara	Deep Well Hong Kong Well
45/390 and 45/392	O. G. Jaffrey, R. D. Bellairs	Mineral Claims 45/6233 and 45/6235	Pilbara	Turkey Camp Creek
20C/69 (3124H)	D. R. Murray, M. R. Sullivan, W. D. Detez	Mineral Claim 240C	Mt. Margaret	Doyle Well

The undermentioned applications for Authorities to Mine on Reserved and Exempted Land were refused :----

No.	Occupant	Authorised Holdings	Goldfield
6B/70 (5796H), 7B/70 (5669H), 8B/70 (5670H), 9B/70 (5771H) 37/185	S. A. MacDonald, B. A. Woiner J. Straw	Mineral Claims 1627B, 1628B, 1629B and 1630B Prospecting Area 2811C	East Murchison Mt. Margaret

The Rights of Occupancy for the undermentioned Temporary Reserves have been renewed :----

No.	Occupant	Term	Locality
4980H	Kennecott Explorations (Australia) Ptv. Ltd.	12 months to 19/6/73	Situated at Warralong in the Pilbara Goldfield
4770H	Kitchener Mining Corporation Ltd	12 months to 23/2/73	Situated at Mt. Edgar in the Pilbara Goldfield
3697H	The Broken Hill Proprietary Company Limited	12 months to 12/5/73	Situated at Mt. Monger in the East Coolgardie Goldfield
3516H	The Broken Hill Proprietary Company Limited	12 months to 30/6/73	Situated at Yarraloola in the Ashburton Goldfield

MINING ACT, 1904. (Regulation 180.)

Warden's Office,

Coolgardie, 14th July, 1972.

TAKE notice that it is the intention of the Warden of the Goldfield or Mineral Field mentioned hereunder, on the date mentioned, to issue out of the Warden's Court an order authorising the cancellation of registration of the undermentioned Mining Tenements in accordance with Regulation 180 of the Mining Act, 1904. An order may issue in the absence of the registered holder, but should he desire to object to such order he must, before the date mentioned, lodge at the Warden's Office an objection containing the grounds of such objection, and, on the date mentioned, the Warden will proceed to hear and determine the same, in accordance with the evidence then submitted.

> C. ZEMPILAS, Warden.

To be heard at the Warden's Court, Coolgardie, on Wednesday, the 20th day of September, 1972.

No.; Name of Registered Holder; Address; Reason for Cancellation.

COOLGARDIE GOLDFIELD.

Mineral Claims.

- 36—Horan, Terence James; Post Office Box 4, Norseman; non-payment of rent and no Miner's Right.
- 67—Condren, Bernard; 288 Burt Street, Boulder; non-payment of rent and no Miner's Right.
- 100—Pryce, Lionel Douglas; Mary Street, Merredin; non-payment of rent and no Miner's Right.
 - Hamilton, William; Mary Street, Merredin; non-payment of rent and no Miner's Right.
- 218—International Nickel Australia Limited; Box X2294, G.P.O. Perth; non-payment of rent.
- 219—International Nickel Australia Limited; Box X2294, G.P.O. Perth; non-payment of rent.
- 223—International Nickel Australia Limited; Box X2294, G.P.O. Perth; non-payment of rent.
- 224—International Nickel Australia Limited; Box X2294, G.P.O. Perth; non-payment of rent.
- 426—Norseman Gold Mines No Liability; 643 Murray Street, West Perth; non-payment of rent.
- 428—Norseman Gold Mines No Liability; 643 Murray Street, West Perth; non-payment of rent.
- 431—Norseman Gold Mines No Liability; 643 Murray Street, West Perth; non-payment of rent.
- 438A—Norseman Gold Mines No Liability; 643 Murray Street, West Perth; non-payment of rent.
- 439—Norseman Gold Mines No Liability; 643 Murray Street, West Perth; non-payment of rent.
- 440—Norseman Gold Mines No Liability; 643 Murray Street, West Perth; non-payment of rent.
- 441—Norseman Gold Mines No Liability; 643 Murray Street, West Perth; non-payment of rent.
- 444—Norseman Gold Mines No Liability; 643 Murray Street, West Perth; non-payment of rent.
- 445—Norseman Gold Mines No Liability; 643 Murray Street, West Perth; non-payment of rent.
- 446—Norseman Gold Mines No Liability; 643 Murray Street, West Perth; non-payment of rent.

- 447—Norseman Gold Mines No Liability; 643 Murray Street, West Perth; non-payment of rent.
- 532—N.G.M. Proprietary Limited; 643 Murray Street, Perth; non-payment of rent.
- 544—Norseman Gold Mines No Liability; 643 Murray Street, West Perth; non-payment of rent.
- 546—Norseman Gold Mines No Liability; 643 Murray Street, West Perth; non-payment of rent.
- 547—Norseman Gold Mines No Liability; 643 Murray Street, West Perth; non-payment of rent.
- 901—Westfield Minerals (W.A.) N.L.; 81 St. George's Terrace, Perth; non-payment of rent.
- 902—Westfield Minerals (W.A.) N.L.; 81 St. George's Terrace, Perth; non-payment of rent.
- 903—Westfield Minerals (W.A.) N.L.; 81 St. George's Terrace, Perth; non-payment of rent.
- 904—Westfield Minerals (W.A.) N.L.; 81 St. George's Terrace, Perth; non-payment of rent.
- 978—Harvey, William Henry; 768 Torren's Road, Rosewater, S.A.; non-payment of rent.
- 979—Harvey, William Henry; 768 Torren's Road, Rosewater, S.A.; non-payment of rent.
- 980—Harvey, William Henry; 768 Torren's Road, Rosewater, S.A.; non-payment of rent.
- 981—Harvey, William Henry; 768 Torren's Road. Rosewater, S.A.; non-payment of rent.
- 1178—Harvey, William Henry; 768 Torren's Road, Rosewater (S.A.); non-payment of rent.
- 1584A—Harvey, William Henry; 768 Torren's Road, Rosewater (S.A.); non-payment of rent.
- 1585—Harvey, William Henry; 768 Torren's Road, Rosewater (S.A.); non-payment of rent.
- 1586—Newmont Proprietary Limited; 440 Collins Street, Melbourne; non-payment of rent.
 1587—Newmont Proprietary Limited; 440 Collins Street, Melbourne; non-payment of rent.
 1588—Newmont Proprietary Limited; 440 Collins Street Melbourne; non-payment of rent.
- Street, Melbourne; non-payment of rent.
 1589—Newmont Proprietary Limited; 440 Collins Street, Melbourne; non-payment of rent.
 1590—Newmont Proprietary Limited; 440 Collins Street, Melbourne; non-payment of rent.
 1591—Newmont Proprietary Limited; 440 Collins Street, Melbourne; non-payment of rent.
 1592—Newmont Proprietary Limited; 440 Collins Street, Melbourne; non-payment of rent.
 1593—Newmont Proprietary Limited; 440 Collins Street, Melbourne; non-payment of rent.
 1593—Newmont Proprietary Limited; 440 Collins Street, Melbourne; non-payment of rent.
 1594—Newmont Proprietary Limited; 440 Collins Street, Melbourne; non-payment of rent.
 1595—Newmont Proprietary Limited; 440 Collins Street, Melbourne; non-payment of rent.
 1596—Newmont Proprietary Limited; 440 Collins Street, Melbourne; non-payment of rent.
 1596—Newmont Proprietary Limited; 440 Collins Street, Melbourne; non-payment of rent.
 1596—Newmont Proprietary Limited; 440 Collins Street, Melbourne; non-payment of rent.
 1596—Newmont Proprietary Limited; 440 Collins Street, Melbourne; non-payment of rent.
 1598—Newmont Proprietary Limited; 440 Collins Street, Melbourne; non-payment of rent.
 1598—Newmont Proprietary Limited; 440 Collins Street, Melbourne; non-payment of rent.
 1598—Newmont Proprietary Limited; 440 Collins Street, Melbourne; non-payment of rent.
 1599—Newmont Proprietary Limited; 440 Collins
- 1598—Newmont Proprietary Limited; 440 Collins Street, Melbourne; non-payment of rent.
 1599—Newmont Proprietary Limited; 440 Collins Street, Melbourne; non-payment of rent.
 1600—Newmont Proprietary Limited; 440 Collins Street, Melbourne; non-payment of rent.
 1636—Newmont Proprietary Limited; 440 Collins Street, Melbourne; non-payment of rent.
 1637—Newmont Proprietary Limited; 440 Collins Street, Melbourne; non-payment of rent.
 1638—Newmont Proprietary Limited; 440 Collins Street, Melbourne; non-payment of rent.
 1638—Newmont Proprietary Limited; 440 Collins Street, Melbourne; non-payment of rent.
 1639—Newmont Proprietary Limited; 440 Collins Street, Melbourne; non-payment of rent.
 1648—Newmont Proprietary Limited; 440 Collins Street, Melbourne; non-payment of rent.
 1649—Newmont Proprietary Limited; 440 Collins Street, Melbourne; non-payment of rent.
 1649—Newmont Proprietary Limited; 440 Collins Street, Melbourne; non-payment of rent.
 1649—Newmont Proprietary Limited; 440 Collins Street, Melbourne; non-payment of rent.
 1650—Newmont Proprietary Limited; 440 Collins Street, Melbourne; non-payment of rent.
- 1651—Newmont Proprietary Limited; 440 Collins Street, Melbourne; non-payment of rent.

- 1652—Newmont Proprietary Limited; 440 Collins Street, Melbourne; non-payment of rent.
- Williams, Peter John; 19 Howard Street, 1683 -Perth; non-payment of rent.
- -Williams, Peter John; 19 Howard Street, 1684-Perth; non-payment of rent.
- 1740—McIntyre Mines (Australia) Pty. Ltd.; 16 St. George's Terrace, Perth; non-payment of rent.
- 1741-McIntyre Mines (Australia) Pty. Ltd.; 16 St. George's Terrace, Perth; non-payment of rent.
- 1833—Cornelius, Raymond Francis; Richardson Street, Boulder; non-payment of rent and no Miner's Right.
 - Harvey, Peter Masterson; Richardson Street, Boulder; non-payment of rent and no Miner's Right.
- 1834-Cornelius, Raymond Francis; Richardson Street, Boulder; non-payment of rent and no Miner's Right.
 - Harvey, Peter Masterson; Richardson Street, Boulder; non-payment of rent and no Miner's Right.
- 1879-McIntyre Mines (Australia) Pty. Ltd.; 16 St. George's Terrace, Perth; non-payment of rent.
- 1880—McIntyre Mines (Australia) Pty. Ltd.; 16 St. George's Terrace, Perth; non-payment of rent.
- 1881-McIntyre Mines (Australia) Pty. Ltd.; 16 St. George's Terrace, Perth; non-payment of rent.
- 1882-McIntyre Mines (Australia) Pty. Ltd.; 16 St. George's Terrace, Perth; non-payment of rent.
- 1883—McIntyre Mines (Australia) Pty. Ltd.; 16 St. George's Terrace, Perth; non-payment of rent.
- 1884-McIntyre Mines (Australia) Pty. Ltd.; 16 St. George's Terrace, Perth; non-payment of rent.
- 2302-McIntyre Mines (Australia) Pty. Ltd.; 16 St. George's Terrace, Perth; non-payment of rent.
- 2303-McIntyre Mines (Australia) Pty. Ltd.; 16 St. George's Terrace, Perth; non-payment of rent.
- 2409-West Coast Holdings Ltd.; 16 St. George's Terrace, Perth; non-payment of rent.
- 2410-West Coast Holdings Ltd.; 16 St. George's Terrace, Perth; non-payment of rent.
- 2411-West Coast Holdings Ltd.; 16 St. George's Terrace, Perth; non-payment of rent.
- 2412-West Coast Holdings Ltd.; 16 St. George's Terrace, Perth; non-payment of rent.
- 2413-West Coast Holdings Ltd.; 16 St. George's Terrace, Perth; non-payment of rent.
- 2414-West Coast Holdings Ltd.; 16 St. George's
- Terrace, Perth; non-payment of rent. 2415—West Coast Holdings Ltd.; 16 St. George's Terrace, Perth; non-payment of rent.
- 2417—West Coast Holdings Ltd.; 16 St. George's Terrace, Perth; non-payment of rent. 2418—West Coast Holdings Ltd.; 16 St. George's
- -West Coast Holdings Ltd.; 16 St. George's Terrace, Perth; non-payment of rent. -West Coast Holdings Ltd.; 16 St. George's Terrace, Perth; non-payment of rent. -West Coast Holdings Ltd.; 16 St. George's 2419
- 2420 Terrace, Perth; non-payment of rent. -Nickel Mines Limited; 38 Boundary Street,
- 2674-
- Kalgoorlie; non-payment of rent. –Nickel Mines Limited; 38 Boundary Street, Kalgoorlie; non-payment of rent. –Nickel Mines Limited; 38 Boundary Street, 2675-2676
- Kalgoorlie; non-payment of rent. 2677
- -Nickel Mines Limited; 38 Boundary Street, Kalgoorlie; non-payment of rent. 2873 -
- Gold & Base Metals Exploration Ptv. Limited; 8 Collins Street, Melbourne; non-
- Jinnied, 8 Collins Street, Melbourne; non-payment of rent and no Miner's Right.
 -Gold & Base Metals Exploration Pty. Limited; 8 Collins Street, Melbourne; non-payment of rent and no Miner's Right.
 -Gold & Base Metals Exploration Pty. Limited; 8 Collins Street, Melbourne; non-payment of rent and no Miner's Right. 2874
- 2875-Gold

- 2876-Gold & Base Metals Exploration Pty. Limited; 8 Collins Street, Melbourne; nonpayment of rent and no Miner's Right.
- 2877—Gold & Base Metals Exploration Pty. Limited, 8 Collins Street, Melbourne; non-payment of rent and no Miner's Right.
- old & Base Metals Exploration Pty. Limited; 8 Collins Street, Melbourne; non-payment of rent and no Miner's Right. 2878-–Gold
- 2833-Wales, Darren Wright; 53 Lewis Street, Kalgoorlie; non-payment of rent and no Miner's Right.
- 2884—Wales, Darren Wright; 53 Lewis Street, Kalgoorlie; non-payment of rent and no Miner's Right.
- 2885-Wales, Darren Wright; 53 Lewis Street, Kalgoorlie; non-payment of rent and no Miner's Right.
- -Wales, Darren Wright; 53 Lewis Street, Kalgoorlie; non-payment of rent and no 2886 Miner's Right.
- 2887-Wales, Darren Wright; 53 Lewis Street, Kalgoorlie; non-payment of rent and no Miner's Right.
- 2888—Wales, Darren, Wright; 53 Lewis Street, Kalgoorlie; non-payment of rent and no Miner's Right.
- 2891-Wales, Darren Wright; 53 Lewis Street, Kalgoorlie; non-payment of rent and no Miner's Right.
- 2892-Wales, Darren Wright; 53 Lewis Street. Kalgoorlie; non-payment of rent and no Miner's Right.
- 2893-Wales, Darren Wright; 53 Lewis Street, Kalgoorlie; non-payment of rent and no Miner's Right.
- 2894-Wales, Darren Wright; 53 Lewis Street, Kalgoorlie; non-payment of rent and no Miner's Right.
- 2898-Mining Advisers Pty. Limited; 43 Ventnor Avenue, West Perth; non-payment of rent.
- 2899—Mining Advisers Pty. Limited; 43 Ventnor Avenue, West Perth; non-payment of rent.
- 2900-Mining Advisers Pty. Limited; 43 Ventnor Avenue, West Perth; non-payment of rent.
- 2901-Mining Advisers Pty. Limited; 43 Ventnor Avenue, West Perth; non-payment of rent.
- 2902-Mining Advisers Pty. Limited; 43 Ventnor Avenue, West Perth; non-payment of rent.
- 2903—Mining Advisers Pty. Limited; 43 Ventnor Avenue, West Perth; non-payment of rent.
- -Mining Advisers Pty. Limited; 43 Ventnor 2904 -Avenue, West Perth; non-payment of rent.
- -Mining Advisers Pty. Limited; 43 Ventnor 2905 -Avenue, West Perth; non-payment of rent.

- 2906—Mining Advisers Pty. Limited, 43 Ventue, Avenue, West Perth; non-payment of rent.
 2907—Mining Advisers Pty. Limited; 43 Ventuor Avenue, West Perth; non-payment of rent.
 2924—Freeman, Peter; c/- Peat, Marwick, Mitchell & Co., 447 Collins Street, Melbourne; nonpayment of rent.
- -Freeman, Peter; c/- Peat, Marwick, Mitchell 2925-& Co., 447 Collins Street, Melbourne; nonpayment of rent.
- -Freeman, Peter; c/- Peat, Marwick, Mitchell 2926 -& Co., 447 Collins Street, Melbourne; non-
- payment of rent. 2927—Freeman, Peter; c/- Peat, Marwick, Mitchell & Co., 447 Collins Street, Melbourne; nonpayment of rent.
- 2928—Freeman, Peter; c/- Peat, Marwick, Mitchell & Co., 447 Collins Street, Melbourne; non-payment of rent.
- 2929—Freeman, Peter; c/- Peat, Marwick, Mitchell & Co., 447 Collins Street, Melbourne; nonpayment of rent.
- -Freeman, Peter; c/- Peat, Marwick, Mitchell & Co., 447 Collins Street, Melbourne; non-2930 payment of rent.
- 2932-Freeman, Peter; c/- Peat, Marwick, Mitchell & Co., 447 Collins Street, Melbourne; nonpayment of rent.
- 2933—Freeman, Peter; c/- Peat, Marwick, Mitchell & Co., 447 Collins Street, Melbourne; nonpayment of rent.

- 2934—Thomas, Neil; c/- Peat, Marwick, Mitchell & Co., 447 Collins Street, Melbourne; nonpayment of rent.
- 2944-Branicki, Alfred; 459 Little Collins Street, Melbourne; non-payment of rent and no Miner's Right.
- 2945-Branicki, Alfred; 459 Little Collins Street, Melbourne; non-payment of rent and no Miner's Right.
- 2976-Epis, Mario; 19 Hopkins Street, Boulder; non-payment of rent and no Miner's Right. Lightfoot, Phillip Ross; Post Office Box 504, Kalgoorlie; non-payment of rent and no Miner's Right.
- 2986—Wildcat Explorations Pty. Ltd.; 30 Ord Street, West Perth; non-payment of rent and no Miner's Right.
- 2987-Wildcat Explorations Pty. Ltd.; 30 Ord Street, West Perth; non-payment of rent and no Miner's Right.
- 2988—Wildcat Explorations Pty. Ltd.; 30 Ord Street, West Perth; non-payment of rent and no Miner's Right.
- 2989—Wildcat Explorations Pty. Ltd.; 30 Ord Street, West Perth; non-payment of rent and no Miner's Right.
- 2990—Wildcat Explorations Pty. Ltd.; 30 Ord Street, West Perth; non-payment of rent and no Miner's Right.
- 2991—Wildcat Explorations Pty. Ltd.; 30 Ord Street, West Perth; non-payment of rent and no Miner's Right.
- 2992—Wildcat Explorations Pty. Ltd.; 30 Ord Street, West Perth; non-payment of rent and no Miner's Right.
- 2993—Wildcat Explorations Pty. Ltd.; 30 Ord Street, West Perth; non-payment of rent and no Miner's Right.
- 2994—Wildcat Explorations Pty. Ltd.; 30 Ord Street, West Perth; non-payment of rent and no Miner's Right.
- 2995—Wildcat Explorations Pty. Ltd.; 30 Ord Street, West Perth; non-payment of rent and no Miner's Right.
- 2996—Wildcat Explorations Pty. Ltd.; 30 Ord Street, West Perth; non-payment of rent and no Miner's Right.
- 2997—Wildcat Explorations Pty. Ltd.; 30 Ord Street, West Perth; non-payment of rent and no Miner's Right.
- 2998—Wildcat Explorations Pty. Ltd.; 30 Ord Street, West Perth; non-payment of rent and no Miner's Right.
- 2999—Wildcat Explorations Pty. Ltd.; 30 Ord Street, West Perth; non-payment of rent and no Miner's Right.
- 3004—Wildcat Explorations Pty. Ltd.; 30 Ord Street, West Perth; non-payment of rent
- Street, West Perth; non-payment of rent and no Miner's Right.
 3008—Campbell Taylor Pty. Limited; 14th Floor, St. Jame's Hall, 169 Phillip Street, Sydney; non-payment of rent and no Miner's Right.
 3009—Campbell Taylor Pty. Limited; 14th Floor, St. Jame's Hall, 169 Phillip Street, Sydney; non-payment of rent and no Miner's Right.
 3010—Campbell Taylor Pty. Limited; 14th Floor, St. Jame's Hall, 169 Phillip Street, Sydney; non-payment of rent and no Miner's Right.
 3010—Campbell Taylor Pty. Limited; 14th Floor, St. Jame's Hall, 169 Phillip Street, Sydney; non-payment of rent and no Miner's Right.
 3011—Campbell Taylor Pty Limited; 14th Floor, St.
- 3011—Campbell Taylor Pty Limited; 14th Floor, St. Jame's Hall, 169 Phillip Street, Sydney, non-payment of rent and no Miner's Right.
- 3020-N.O.A. Pty. Ltd.; 55 St. George's Terrace, Perth; non-payment of rent and no Miner's Right.
- 3021—N.O.A. Pty. Ltd.; 55 St. George's Terrace, Perth; non-payment of rent and no Miner's Right.
- 3022-N.O.A. Pty. Ltd.; 55 St. George's Terrace, Perth; non-payment of rent and no Miner's Right.
- 3023-N.O.A. Pty. Ltd.; 55 St. George's Terrace, Perth; non-payment of rent and no Miner's Right.
- 3024-N.O.A. Pty. Ltd.; 55 St. George's Terrace, Perth; non-payment of rent and no Miner's Right.

- 3025—N.O.A. Pty. Ltd.; 55 St. George's Terrace, Perth; non-payment of rent and no Miner's Right.
- 3026-N.O.A. Pty. Ltd.; 55 St. George's Terrace, Perth; non-payment of rent and no Miner's Right.
- 3027-N.O.A. Pty. Ltd.; 55 St. George's Terrace, Perth; non-payment of rent and no Miner's Right.
- 3028-N.O.A. Pty. Ltd.; 55 St. George's Terrace, Perth; non-payment of rent and no Miner's Right.
- 3048—Epis, Mario; 19 Hopkins Street, Boulder; non-payment of rent and no Miner's Right.
- 3049—Epis, Mario; 19 Hopkins Street, Boulder; non-payment of rent and no Miner's Right.
- 3050-Epis, Mario; 19 Hopkins Street, Boulder; non-payment of rent and no Miner's Righł.
- 3051-Epis, Mario; 19 Hopkins Street, Boulder; non-payment of rent and no Miner's Right.
- 3052-Epis, Mario, 19 Hopkins Street, Boulder; non-payment of rent and no Miner's Right.
- 3053—Epis, Mario; 19 Hopkins Street, Boulder; non-payment of rent and no Miner's Right.
- 3054-Epis, Mario; 19 Hopkins Street, Boulder; non-payment of rent and no Miner's Right.
- 3055—McMahon, Norman Geoffrey; 10th Floor, St. George's Court, 16 St. George's Terrace, Perth; non-payment of rent.
- 3056-McMahon, Norman Geoffrey; 10th Floor, St. George's Court, 16 St. George's Terrace, Perth; non-payment of rent.
- 3057-McMahon, Norman Geoffrey; 10th Floor, St. George's Court, 16 St. George's Terrace, Perth; non-payment of rent.
- 3058—McMahon, Norman Geoffrey, 10th Floor, St. George's Court, 16 St. George's Terrace, Perth; non-payment of rent.
- 3059-McMahon; Norman Geoffrey, 10th Floor, St. George's Court, 16 St. George's Terrace,
- Perth; non-payment of rent. 3060—McMahon, Norman Geoffrey; 10th Floor, St. George's Court, 16 St. George's Terrace, Perth; non-payment of rent.
- 3061—McMahon, Norman Geoffrey; 10th Floor, St. George's Court, 16 St. George's Terrace, Perth: non-payment of rent.
- 3062-McMahon, Norman Geoffrey, 10th Floor, St. George's Court, 16 St. George's Terrace, Perth; non-payment of rent.
- 3063-McMahon; Norman Geoffrey; 10th Floor, St. George's Court, 16 St. George's Terrace, Perth; non-payment of rent.
- 3069—Gold & Base Metals Exploration Pty. Limited; 8 Collins Street, Melbourne; nonpayment of rent and no Miner's Right.
- -Gold & Base Metals Exploration Pty. Limited; 8 Collins Street, Melbourne; non-3070payment of rent and no Miner's Right.
- 3071—Gold & Base Metals Exploration Pty.
 1071—Gold & Base Metals Exploration Pty.
 1072—Gold & Base Metals Exploration Pty.
- Limited: 8 Collins Street, Melbourne; non-
- 3078—McMahon, Norman Geoffrey, 10th Floor, St. George's Court, 16 St. George's Terrace,
- Perth; non-payment of rent. 3079—McMahon, Norman Geoffrey; 10th Floor, St. George's Court, 16 St. George's Terrace, Perth; non-payment of rent.
- 3080-McMahon, Norman Geoffrey; 10th Floor, St. George's Court, 16 St. George's Terrace, Perth; non-payment of rent. 3081—McMahon, Norman Geoffrey; 10th Floor, St.
- George's Court, 16 St. George's Terrace, Perth; non-payment of rent.
- 3082-McMahon, Norman Geoffrey; 10th Floor, St. George's Court, 16 St. George's Terrace, Perth; non-payment of rent.

- 3083-McMahon, Norman Geoffrey; 10th Floor, St. George's Court, 16 St. George's Terrace, Perth; non-payment of rent.
- 3084-McMahon, Norman Geoffrey; 10th Floor, St. George's Court, 16 St. George's Terrace, Perth; non-payment of rent.
- 3085-McMahon, Norman Geoffrey; 10th Floor, St. George's Court, 16 St. George's Terrace, Perth; non-payment of rent.
- 3137-Golden Bullet Mining Corporation Pty. Ltd.; 9-16 Morton Street, Wollstonecraft; nonpayment of rent.
- 3138-Golden Bullet Mining Corporation Pty. Ltd.; 9-16 Morton Street, Wollstonecraft; nonpayment of rent.
- 3139-Golden Bullet Mining Corporation Pty. Ltd.; 9-16 Morton Street, Wollstonecraft; nonpayment of rent.
- 3140-Golden Bullet Mining Corporation Pty. Ltd.; 9-16 Morton Street, Wollstonecraft; nonpayment of rent.
- 3141—Golden Bullet Mining Corporation Pty. Ltd.; 9-16 Morton Street, Wollstonecraft; nonpayment of rent.
- 3142-Golden Bullet Mining Corporation Pty. Ltd.; 9-16 Morton Street, Wollstonecraft; nonpayment of rent.
- 3143—Golden Bullet Mining Corporation Pty. Ltd.; 9-16 Morton Street, Wollstonecraft; nonpayment of rent.
- 3144—Golden Bullet Mining Corporation Pty. Ltd.; 9-16 Morton Street, Wollstonecraft; nonpayment of rent.
- 3145-Golden Bullet Mining Corporation Pty. Ltd.; 9-16 Morton Street, Wollstonecraft; nonpayment of rent.
- 3146-Golden Bullet Mining Corporation Pty. Ltd.; 9-16 Morton Street, Wollstonecraft; nonpayment of rent.
- 3147-Golden Bullet Mining Corporation Pty. Ltd.; 9-16 Morton Street, Wollstonecraft; nonpayment of rent.
- 3279-Flavelle, Alan John, 2 Edgehill Street, Scarborough; non-payment of rent and no Miner's Right.
 - Bowen, Kevin, 25 Valley Road, Kalamunda; non-payment of rent and no Miner's Right.
- 3280-Flavelle, Alan John; 2 Edgehill Street, Scarborough; non-payment of rent and no Miner's Right.
 - Bowen, Kevin, 25 Valley Road, Kalamunda; non-payment of rent and no Miner's Right.
- 3293-Baker, Lawrence Winston, 119 Riverton Drive, Rossmoyne; non-payment of rent and no Miner's Right.
 - Rumble, Peter Henry, 88A Reynolds Road, Mt. Pleasant; non-payment of rent and no Miner's Right.
 - Allen, Leslie Charles; 88A Reynolds Road, Mt. Pleasant; non-payment of rent and no Miner's Right.
- 3294-Baker, Lawrence Winston, 119 Riverton Drive, Rossmoyne; non-payment of rent and no Miner's Right.
 - Rumble, Peter Henry; 88A Reynolds Road, Mt. Pleasant; non-payment of rent and no Miner's Right.
 - Allen, Leslie Charles, 88A Reynolds Road, Mt. Pleasant; non-payment of rent and no Miner's Right.
- 3295-Baker, Lawrence Winston; 119 Riverton Drive, Rossmoyne; non-payment of rent and no Miner's Right.
 - Rumble, Peter Henry; 88A Reynolds Road, Mt. Pleasant; non-payment of rent and no Miner's Right
 - Allen, Leslie Charles; 88A Reynolds Road, Mt. Pleasant; non-payment of rent and no Miner's Right.
- 3298-McMahon, Norman Geoffrey, 10th Floor, St. George's Court, 16 St. George's Terrace, Perth; non-payment of rent.
- 3299—McMahon, Norman Geoffrey, 10th Floor, St. George's Court, 16 St. George's Terrace, Perth; non-payment of rent.

- 3300-McMahon, Norman Geoffrey; 10th Floor, St. George's Court, 16 St. George's Terrace, Perth; non-payment of rent.
- 3301-McMahon, Norman Geoffrey; 10th Floor, St. George's Court, 16 St. George's Terrace, Perth; non-payment of rent.
- 3302—McMahon, Norman Geoffrey; 10th Floor, St. George's Court, 16 St. George's Terrace, Perth; non-payment of rent.
- 3303-McMahon, Norman Geoffrey; 10th Floor, St. George's Court, 16 St. George's Terrace, Perth; non-payment of rent.
- 3304-McMahon, Norman Geoffrey; 10th Floor, St. George's Court, 16 St. George's Terrace, Perth; non-payment of rent.
- 3305-McMahon, Norman Geoffrey; 10th Floor, St. George's Court, 16 St. George's Terrace, Perth; non-payment of rent.
- 3306-McMahon, Norman Geoffrey; 10th Floor, St. George's Court, 16 St. George's Terrace, Perth; non-payment of rent.
- 3307—McMahon, Norman Geoffrey; 10th Floor, St. George's Court, 16 St. George's Terrace, Perth; non-payment of rent.
- 3308—McMahon, Norman Geoffrey; 10th Floor, St. George's Court, 16 St. George's Terrace, Perth; non-payment of rent.
- 3309-McMahon, Norman Geoffrey; 10th Floor, St. George's Court, 16 St. George's Terrace, Perth; non-payment of rent.
- 3310-Golden Bullet Mining Corporation Pty. Ltd.; 9-16 Morton Street, Wollstonecraft; nonpayment of rent.
- 3327-Chello Pty. Ltd.; 1441 Albany Highway, Cannington; non-payment of rent and no
- Miner's Right. 3356—Lehne, Walter Frederick; 133 Scarborough Beach Road, Mt. Hawthorn; non-payment of rent and no Miner's Right. Terrell; John Wayne; 133 Scarborough
 - Beach Road, Mt. Hawthorn; non-payment of rent and no Miner's Right. errell, John Wayne; 133 Scarborough Beach Road, Mt. Hawthorn; non-payment
- 3357-Terrell, of rent and no Miner's Right.
 - Lehne, Walter Frederick; 133 Scarborough Beach Road, Mt. Hawthorn; non-payment of rent and no Miner's Right.
- 3358—Lehne, Walter Frederick; 133 Scarborough Beach Road, Mt. Hawthorn; non-payment
 - of rent and no Miner's Right. errell, John Wayne; 133 Scarborough Beach Road, Mt. Hawthorn; non-payment Terrell, of rent and no Miner's Right.
- 3359—Lehne, Walter Frederick; 133 Scarborough Beach Road, Mt. Hawthorn; non-payment
 - of rent and no Miner's Right. errell, John Wayne; 133 Scarborough Beach Road, Mt. Hawthorn; non-payment Terrell. of rent and no Miner's Right.
- 3360-Lehne, Walter Frederick; 133 Scarborough Beach Road, Mt. Hawthorn; non-payment
 - of rent and no Miner's Right. errell, John Wayne; 133 Scarborough Beach Road, Mt. Hawthorn; non-payment Terrell,
- of rent and no Miner's Right. 3361—Lehne, Walter Frederick; 133 Scarborough Beach Road, Mt. Hawthorn; non-payment of rent and no Miner's Right. errell, John Wayne; 133
 - Terrell. Scarborough Beach Road, Mt. Hawthorn; non-payment of rent and no Miner's Right.
- 3362—Lehne, Walter Frederick; 133 Scarborough Beach Road, Mt. Hawthorn; non-payment of rent and no Miner's Right.
 Terrell, John Wayne; 133 Scarborough
 - Beach Road, Mt. Hawthorn; non-payment of rent and no Miner's Right.
- 3363—Lehne, Walter Frederick; 133 Scarborough Beach Road, Mt. Hawthorn; non-payment of rent and no Miner's Right. errell, John Wayne; 133
 - Terrell, Scarborough Beach Road, Mt. Hawthorn; non-payment of rent and no Miner's Right.
- of rent and no Miner's Right. 3364--Lehne, Walter Frederick; 133 Scarborough Beach Road, Mt. Hawthorn; non-payment of rent and no Miner's Right. Terrell, John Wayne; 133 Scarborough Beach Road, Mt. Hawthorn; non-payment of rent and no Miner's Right.

- 3365-Lehne, Walter Frederick; 133 Scarborough Beach Road, Mt. Hawthorn; non-payment
 - of rent and no Miner's Right. Terrell, John Wayne; 133 Scarborough Beach Road, Mt. Hawthorn; non-payment of rent and no Miner's Right.
- 3366-Lehne, Walter Frederick; 133 Scarborough Beach Road, Mt. Hawthorn; non-payment
 - of rent and no Miner's Right. Terrell, John Wayne; 133 Scarborough Beach Road, Mt. Hawthorn; non-payment of rent and no Miner's Right.
- 3370—Kennedy, Ronald Edward; 341 Huntriss Road, Doubleview; non-payment of rent and no Miner's Right.
- 3372—Kennedy, Ronald Edward; 341 Huntriss Road, Doubleview; non-payment of rent and no Miner's Right.
- 3374—Kennedy, Ronald Edward; 341 Huntriss Road, Doubleview; non-payment of rent and no Miner's Right.
- 3375-Kennedy, Ronald Edward; 341 Huntriss Road, Doubleview; non-payment of rent and no Miner's Right.
- 3376—Kennedy, Ronald Edward; 341 Huntriss Road, Doubleview; non-payment of rent and no Miner's Right.
- 3377—Kennedy, Ronald Edward; 341 Huntriss Road, Doubleview; non-payment of rent and no Miner's Right.
- 3378—Kennedy, Ronald Edward; 341 Huntriss Road, Doubleview; non-payment of rent and no Miner's Right.
- 3381—Kennedy, Ronald Edward; 341 Huntriss Road, Doubleview; non-payment of rent and no Miner's Right.
- 3382-Kennedy, Ronald Edward; 341 Huntriss Road, Doubleview; non-payment of rent and no Miner's Right.
- 3383—Kennedy, Ronald Edward; 341 Huntriss Road, Doubleview; non-payment of rent and no Miner's Right.
- 3384-Southern and Western Mines N.L.; 477A Hannan Street, Kalgoorlie; non-payment of rent and no Miner's Right.
- 3385-Southern and Western Mines N.L.; 477A Hannan Street, Kalgoorlie; non-payment of rent and no Miner's Right.
- 3386-Southern and Western Mines N.L.; 477A Hannan Street, Kalgoorlie; non-payment of rent and no Miner's Right. 3387—Kennedy, Ronald Edward. 341 Huntriss Road, Doubleview; non-payment of rent
- and no Miner's Right.
- 3388—Kennedy, Ronald Edward; 341 Huntriss Road, Doubleview; non-payment of rent and no Miner's Right.
- 3389-Kennedy, Ronald Edward; 341 Huntriss Road, Doubleview; non-payment of rent and no Miner's Right.
- 3390-Kennedy, Ronald Edward; 341 Huntriss Road, Doubleview; non-payment of rent and no Miner's Right.
- 3403—Kennedy, Ronald Edward; 341 Huntriss Road, Doubleview; non-payment of rent and no Miner's Right.
- 3404-Kennedy, Ronald Edward; 341 Huntriss Road, Doubleview; non-payment of rent and no Miner's Right.
- 3405-Kennedy, Ronald Edward; 341 Huntriss Road, Doubleview; non-payment of rent and no Miner's Right.
- 3406—Kennedy, Ronald Edward; 341 Huntriss Road, Doubleview; non-payment of rent and no Miner's Right.
- 3407—Kennedy, Ronald Edward; 341 Huntriss Road, Doubleview; non-payment of rent and no Miner's Right.
- 3408—Kennedy, Ronald Edward; 341 Huntriss Road, Doubleview; non-payment of rent and no Miner's Right.
- 3411—Kennedy, Ronald Edward; 341 Huntriss Road, Doubleview; non-payment of rent and no Miner's Right.
- 3426-Kia Ora Gold Corporation No Liability; 120 Currie Street, Adelaide; non-payment of rent.

- 3427-Kia Ora Gold Corporation No Liability; 120 Currie Street, Adelaide; non-payment of rent.
- 3428-Kia Ora Gold Corporation No Liability; 120 Currie Street, Adelaide; non-payment of rent.
- 3429-Kia Ora Gold Corporation No Liability; 120 Currie Street, Adelaide; non-payment of rent.
- 3430-Kia Ora Gold Corporation No Liability; 120 Currie Street, Adelaide; non-payment of rent.
- 3431-Kia Ora Gold Corporation No Liability; 120 Currie Street, Adelaide; non-payment of rent.
- 3432—Kennedy, Ronald Edward; 341 Huntriss Road, Doubleview; non-payment of rent and no Miner's Right.
- 3433—Kennedy, Ronald Edward; 341 Huntriss Road, Doubleview; non-payment of rent and no Miner's Right.
- 3434—Kennedy, Ronald Edward; 341 Huntriss Road, Doubleview; non-payment of rent and no Miner's Right.
- 3435—Kennedy, Ronald Edward; 341 Huntriss Road, Doubleview; non-payment of rent and no Miner's Right.
- 3436—Kennedy, Ronald Edward; 341 Huntriss Road, Doubleview; non-payment of rent and no Miner's Right.
- 3437—Kennedy, Ronald Edward; 341 Huntriss Road, Doubleview; non-payment of rent and no Miner's Right.
- 3438—Kennedy, Ronald Edward; 341 Huntriss Road, Doubleview; non-payment of rent and no Miner's Right.
- 3439-Kennedy, Ronald Edward; 341 Huntriss Road, Doubleview; non-payment of rent and no Miner's Right.
- 3440—Kennedy, Ronald Edward; 341 Huntriss Road, Doubleview; non-payment of rent and no Miner's Right.
- 3441—Kennedy, Ronald Edward; 341 Huntriss Road, Doubleview; non-payment of rent non-payment of rent and no Miner's Right.
- 3442—Kennedy, Ronald Edward; 341 Huntriss Road, Doubleview; non-payment of rent and no Miner's Right.
- 3443—Kennedy, Ronald Edward; 341 Huntriss Road, Doubleview; non-payment of rent and no Miner's Right.
- 3468—Symonds, Murray; Lot 18, Lowanna Way, South Kelmscott; non-payment of rent non-payment of rent and no Miner's Right.
- 3469—Symonds, Murray; Lot 18, Lowanna Way, South Kelmscott; non-payment of rent and no Miner's Right.
- 3470—Symonds, Murray, Lot 18, Lowanna Way, South Kelmscott; non-payment of rent and no Miner's Right.
- 3471—Symonds, Murray, Lot 18, Lowanna Way, South Kelmscott; non-payment of rent and no Miner's Right.
 3472—Symonds, Murray; Lot 18, Lowanna Way, South Kelmscott; non-payment of rent
- and no Miner's Right.
- 3473—Otter Explorations N.L.; 110 Alfred Street, Milsons Point (N.S.W.); non-payment of rent and no Miner's Right.
- 3474—Otter Explorations N.L.; 110 Alfred Street, Milsons Point (N.S.W.); non-payment of rent and no Miner's Right.
- 3475—Otter Explorations N.L.; 110 Alfred Street, Milsons Point (N.S.W.); non-payment of rent and no Miner's Right.
 3476—Otter Explorations N.L.; 110 Alfred Street, Milsons Point (N.S.W.); non-payment of rent and no Miner's Right.
- 3477—Other Explorations N.L.; 110 Alfred Street, Milsons Point (N.S.W.); non-payment of rent and no Miner's Right.
- -Otter Explorations N.L.; 110 Alfred Street, Milsons Point (N.S.W.); non-payment of rent and no Miner's Right. 3478-
- 3479—Otter Explorations N.L.; 110 Alfred Street, Milsons Point (N.S.W.); non-payment of rent and no Miner's Right.

- 3480—Otter Explorations N.L.; 110 Alfred Street, Milsons Point (N.S.W.); non-payment of rent and no Miner's Right.
- 3481—Otter Explorations N.L.; 110 Alfred Street, Milsons Point (N.S.W.); non-payment of rent and no Miner's Right.
- 3482—Otter Explorations N.L.; 110 Alfred Street, Milsons Point (N.S.W.); non-payment of rent and no Miner's Right.
- 3483—Otter Explorations N.L.; 110 Alfred Street, Milsons Point (N.S.W.); non-payment of rent and no Miner's Right.
- 3484—Otter Explorations N.L.; 110 Alfred Street, Milsons Point (N.S.W.); non-payment of rent and no Miner's Right.
- 3485—Otter Explorations N.L.; 110 Alfred Street, Milsons Point (N.S.W.); non-payment of rent and no Miner's Right.
- 3486—Otter Explorations N.L.; 110 Alfred Street, Milsons Point (N.S.W.); non-payment of rent and no Miner's Right.
- 3487—Otter Explorations N. L.; 110 Alfred Street, Milsons Point (N.S.W.); non-payment of rent and no Miner's Right.
- 3488—Otter Explorations N.L.; 110 Alfred Street, Milsons Point (N.S.W.); non-payment of rent and no Miner's Right.
- -Otter Explorations N.L.; 110 Alfred Street, Milsons Point (N.S.W.); non-payment of rent and no Miner's Right. 3489 -
- 3490—Otter Explorations N.L.; 110 Alfred Street, Milsons Point (N.S.W.); non-payment of rent and no Miner's Right.
- 3491—Otter Explorations N.L.; 110 Alfred Street, Milsons Point (N.S.W.); non-payment of rent and no Miner's Right. non-payment of
- 3492—Otter Explorations N.L.; 110 Alfred Stret, Milsons Point (N.S.W.); non-payment of rent and no Miner's Right.
- 3493—Otter Explorations N.L.; 110 Alfred Street, Milsons Point (N.S.W.); non-payment of rent and no Miner's Right.
- 3494—Otter Explorations N. L.; 110 Alfred Street, Milsons Point (N.S.W.); non-payment of rent and no Miner's Right.
- 3504—Goldfields Concrete Supplies Pty. Ltd.; 136 Boulder Road, Kalgoorlie; non-payment of rent and no Miner's Right.
 - Hennecker, Brian Austin; 34 Victoria Street,
 - Hennecker, Brian Austin; 34 Victoria Street, Kalgoorlie; non-payment of rent and no Miner's Right.
 Brennan, William George; 110 Campbell Street, Kalgoorlie; non-payment of rent and no Miner's Right.
 Gray, Vivian Frank; 277 Burt Street, Boulder: pon-payment of rent and po
 - Boulder; non-payment of rent and no Miner's Right.
- 3505—Goldfields Concrete Supplies Pty. Ltd.; 136 Boulder Road, Kalgoorlie; non-payment of rent and no Miner's Right. Hennecker, Brian Austin; 34 Victoria Street,
 - Kalgoorlie; non-payment of rent and no Miner's Right.
 - Brennan, William George; 110 Campbell Street, Kalgoorlie; non payment of rent
 - and no Miner's Right. Gray, Vivian Frank; 277 Burt Street, Boul-der; non-payment of rent and no Miner's Right.
- 3506—Goldfields Concrete Supplies Pty. Ltd.; 136 Boulder Road, Kalgoorlie; non-payment of rent and no Miner's Right.
 - Hennecker, Brian Austin; 34 Victoria Street, Kalgoorlie; non-payment of rent and no Miner's Right.
 - Brennan, William George; 110 Camppen Street, Kalgoorlie; non-payment of rent and no Miner's Right.
 - Gray, Vivian Frank; 277 Burt Street, Boul-der; non-payment of rent and no Miner's Right.
- 15/3547—Target Minerals N.L.; c/- Robinson, Cox & Co., 20 Howard Street, Perth; nonpayment of rent and no Miner's Right.
- 15/3548—Target Minerals N.L.; c/- Robinson, Cox & Co., 20 Howard Street, Perth; nonpayment of rent and no Miner's Right.

- 15/3549-Target Minerals N.L.; c/- Robinson, Cox & Co., 20 Howard Street, Perth; nonpayment of rent and no Miner's Right.
- 15/3550—Target Minerals N.L.; c/- Robinson, Cox & Co., 20 Howard Street, Perth; nonpayment of rent and no Miner's Right.
- 15/3551—Target Minerals N.L.; c/- Robinson, Cox & Co., 20 Howard Street, Perth; non-
- payment of rent and no Miner's Right. -Target Minerals N.L.; c/- Robinson, Cox & Co., 20 Howard Street, Perth; non-payment of rent and no Miner's Right. 15/3552-
- 15/3553-Target Minerals N.L.; c/- Robinson, Cox & Co., 20 Howard Street, Perth; nonpayment of rent and no Miner's Right.
- 15/3554—Target Minerals N.L.; c/- Robinson, Cox & Co., 20 Howard Street, Perth; nonpayment of rent and no Miner's Right.
- 15/3555—Target Minerals N.L.; c/- Robinson, Cox & Co., 20 Howard Street, Perth; nonpayment of rent and no Miner's Right.
- 15/3556—Target Minerals N.L.; c/- Robinson, Cox & Co., 20 Howard Street, Perth; non-payment of rent and no Miner's Right.
- 15/3557-Target Minerals N.L.; c/- Robinson, Cox & Co., 20 Howard Street, Perth; nonpayment of rent and no Miner's Right.
- 15/3558-Target Minerals N.L.; c/- Robinson, Cox & Co., 20 Howard Street, Perth; nonpayment of rent and no Miner's Right.
- 15/3559—Target Minerals N.L.; c/- Robinson, Cox & Co., 20 Howard Street, Perth; nonpayment of rent and no Miner's Right.
- 15/3560-Target Minerals N.L.; c/- Robinson, Cox & Co., 20 Howard Street, Perth; nonpayment of rent and no Miner's Right.
- 15/3561—Target Minerals N.L.; c/- Robinson, Cox & Co., 20 Howard Street, Perth; non-payment of rent and no Miner's Right.
- 15/3562—Target Minerals N.L.; c/- Robinson, Cox & Co., 20 Howard Street, Perth; nonpayment of rent and no Miner's Right.
- 15/3563 --Target Minerals N.L.; c/- Robinson, Cox & Co., 20 Howard Street, Perth; nonpayment of rent and no Miner's Right.
- 15/3564—Target Minerals N.L.; c/- Robinson, Cox & Co., 20 Howard Street, Perth; nonpayment of rent and no Miner's Right.
- 15/3565--Target Minerals N.L.; c/- Robinson, Cox & Co., 20 Howard Street, Perth; nonpayment of rent and no Miner's Right.
- 15/3566—Target Minerals N.L.; c/- Robinson, Cox & Co., 20 Howard Street, Perth; nonpayment of rent and no Miner's Right.
- 15/3567—Target Minerals N.L.; c/- Robinson, Cox & Co., 20 Howard Street, Perth; nonpayment of rent and no Miner's Right.
- 15/3568—Target Minerals N.L.; c/- Robinson, Cox & Co., 20 Howard Street, Perth; nonpayment of rent and no Miner's Right.
- 15/3569-Target Minerals N.L.; c/- Robinson. Cox & Co., 20 Howard Street, Perth; non-payment of rent and no Miner's Right.
- 15/3570—Target Minerals N.L.; c/- Robinson, Cox & Co., 20 Howard Street, Perth; nonpayment of rent and no Miner's Right.
- 15/3571—Target Minerals N.L.; c/- Robinson, Cox & Co., 20 Howard Street, Perth; nonpayment of rent and no Miner's Right.
- 15/3607—Target Minerals N.L.; c/- Robinson, Cox & Co., 20 Howard Street, Perth; nonpayment of rent and no Miner's Right.
- 15/3608-Target Minerals N.L.; c/- Robinson, Cox & Co., 20 Howard Street, Perth; nonpayment of rent and no Miner's Right.
- 15/3609-Target Minerals N.L.; c/- Robinson, Cox & Co., 20 Howard Street, Perth; non-payment of rent and no Miner's Right.
- 15/3610-Target Minerals N.L.; c/- Robinson, Cox & Co., 20 Howard Street, Perth; nonpayment of rent and no Miner's Right. 15/3611—Target Minerals N.L.; c/- Robinson, Cox
- & Co., 20 Howard Street, Perth; nonpayment of rent and no Miner's Right.

Prospecting Areas.

15/8466—French, Graham Robert; 37 George
Street, Kalgoorlie; no Miner's Right.
15/8471—French, Laurence Gordon, 37 George
Street, Kalgoorlie; no Miner's Right.
15/8473-Eldridge, John; c/o 16 John Street,
Armadale; no Miner's Right.
15/8477-Howarth, George Alfred; Woodward
Street, Coolgardie: no Miner's Right.

- 15/8478-Regan, Francis Edward; 13 Gordan
- Street, Kalgoorlie; no Miner's Right. -Baker, Mavis Winifred; Post Office Box 15/848029, Coolgardie; no Miner's Right.
- Lingwood, Walter Ross; 1 Halse Crescent, 15/8482-Melville Heights; no Miner's Right. Lingwood, Joy Christine; 1 H
- 15/8483-Halse Crescent, Melville Heights; no Miner's Right.
- 15/8486--Iles, Victor Alexander, 211 Burt Street, Boulder; no Miner's Right. -Rulyancich, George; 12'
- 127 15/8490Cheetham George; Street, Kalgoorlie; no Miner's Right. -Purchase, Keith Charles; Post Office,
- 15/8499-

Coolgardie; no Miner's Right.

Garden Areas.

- 92-Lister, Anthony George, Post Office, Widgiemooltha; non-payment of rent and no Miner's Right.
- 93-Turle, Eileen Isobel, c/o Post Office, Hopetoun; non-payment of rent.
- 96-Urlich, Milenko; Higginsville; non-payment of rent.

Water Rights.

581-Murray, Robert Ernest; Mandilla Station, Widgiemooltha; non-payment of rent and no Miner's Right.

Quarrying Areas.

- 2-Jay Pastoral Co., Post Office Box 19, Kambalda; non-payment of rent and no Miner's Right.
- 3—Ready Mixed Concrete (W.A.) Pty. Ltd.; Post Office Box 20, Bentley; non-payment

- Post Office Box 20, Bentley; non-payment of rent and no Miner's Right.
 4—Ready Mixed Concrete (W.A.) Pty. Ltd.; Post Office Box 20, Bentley; non-payment of rent and no Miner's Right.
 5—Ready Mixed Concrete (W.A.) Pty. Ltd.; Post Office Box 20, Bentley; non-payment of rent and no Miner's Right.
 6—Ready Mixed Concrete (W.A.) Pty. Ltd.; Post Office Box 20, Bentley; non-payment of rent and no Miner's Right. of rent and no Miner's Right.
- 10-Ready Mixed Concrete (W.A.) Pty. Ltd.;
- 10—Ready Mixed Concrete (W.A.) Pty. Ltd.; Post Office Box 20, Bentley; non-payment of rent and no Miner's Right.
 11—Ready Mixed Concrete (W.A.) Pty. Ltd.; Post Office Box 20, Bentley; non-payment of rent and no Miner's Right.
 15/23—Boucher, Harold; Bayley Street, Coolgar-die; non-payment of rent.
 15/24—Jay Pastoral Co.; Post Office Box 19, Kam-halda: non-payment of rent and no
- balda; non-payment of rent and no Miner's Right.
- 15/25-Jay Pastoral Co.; Post Office Box 19, Kambalda; non-payment of rent and no Miner's Right.
- 15/26-Jay Pastoral Co.; Post Office Box 19, Kambalda; non-payment of rent and no Miner's Right.

Mineral Claims.

Kununalling District.

- 9S-Kennecott Explorations (Australia) Pty. Ltd.; 190 Hay Street, East Perth; nonpayment of rent and no Miner's Right. -Kennecott Explorations (Australia) Pty. Ltd.; 190 Hay Street, East Perth; nonpayment of rent and no Miner's Right. 11S—Kennecott Explorations (Australia) Pty. Ltd.; 190 Hay Street, East Perth; nonpayment of rent and no Miner's Right.
- 12S—Kennecott Explorations (Australia) Pty. Ltd.; 190 Hay Street, East Perth; nonpayment of rent and no Miner's Right.

13S-Kennecott Explorations (Australia) Pty. Ltd.; 190 Hay Street, East Perth; nonpayment of rent and no Miner's Right. 14S—Kennecott Explorations (Australia) Pty. Ltd.; 190 Hay Street, East Perth; nonpayment of rent and no Miner's Right. 15S—Kennecott Explorations (Australia) Pty. Ltd.; 190 Hay Street, East Perth; nonpayment of rent and no Miner's Right. 16S—Kennecott Explorations (Australia) Pty. Ltd.; 190 Hay Street, East Perth; nonpayment of rent and no Miner's Right. 17S—Kennecott Explorations (Australia) Pty. Ltd.; 190 Hay Street, East Perth; nonpayment of rent and no Miner's Right. 18S-Kennecott Explorations (Australia) Pty. Ltd.; 190 Hay Street, East Perth; nonpayment of rent and no Miner's Right. 19S—Kennecott Explorations (Australia) Pty. Ltd.; 190 Hay Street, East Perth; non-payment of rent and no Miner's Right. 20S-Kennecott Explorations (Australia) Pty. Ltd.; 190 Hay Street, East Perth; nonpayment of rent and no Miner's Right. 21S—Kennecott Explorations (Australia) Pty. Ltd.; 190 Hay Street, East Perth; nonpayment of rent and no Miner's Right. 22S-Kennecott Explorations (Australia) Pty. Ltd.; 190 Hay Street, East Perth; nonpayment of rent and no Miner's Right. 23S-Kennecott Explorations (Australia) Pty. Ltd.; 190 Hay Street, East Perth; non-payment of rent and no Miner's Right. 24S—Kennecott Explorations (Australia) Pty. Ltd.; 190 Hay Street, East Perth; nonpayment of rent and no Miner's Right. 25S—Kennecott Explorations (Australia) Pty. Ltd.; 190 Hay Street, East Perth; nonpayment of rent and no Miner's Right. -Kennecott Explorations (Australia) Pty. Ltd.; 190 Hay Street, East Perth; non-26S payment of rent and no Miner's Right. 27S—Kennecott Explorations (Australia) Pty. Ltd.; 190 Hay Street, East Perth; non-payment of rent and no Miner's Right. 28S—Kennecott Explorations (Australia) Pty. Ltd.; 190 Hay Street, East Perth; nonpayment of rent and no Miner's Right. 29S—Kennecott Explorations (Australia) Pty. Ltd.; 190 Hay Street, East Perth; nonpayment of rent and no Miner's Right. -Kennecott Explorations (Australia) Pty. 30S -Ltd.; 190 Hay Street, East Perth; non-payment of rent and no Miner's Right. -Kennecott Explorations (Australia) Pty. Ltd.; 190 Hay Street, East Perth; non-34Spayment of rent and no Miner's Right. -Kennecott Explorations (Australia) Pty. Ltd.; 190 Hay Street, East Perth; non-35S-Ltd.; 190 Hay Street, East Perth; non-payment of rent and no Miner's Right.
36S—Kennecott Explorations (Australia) Pty. Ltd.; 190 Hay Street, East Perth; non-payment of rent and no Miner's Right.
37S—Kennecott Explorations (Australia) Pty. Ltd.; 190 Hay Street, East Perth; non-payment of rent and no Miner's Right.
38S—Kennecott Explorations (Australia) Pty. Ltd.; 190 Hay Street, East Perth; non-payment of rent and no Miner's Right. Ltd.; 190 Hay Street, East Perth; non-payment of rent and no Miner's Right. 39S—Kennecott Explorations (Australia) Pty. Ltd.; 190 Hay Street, East Perth; nonpayment of rent and no Miner's Right. 40S—Kennecott Explorations (Australia) Pty. Ltd.; 190 Hay Street, East Perth; nonpayment of rent and no Miner's Right. 41S—Kennecott Explorations (Australia) Pty. Ltd.; 190 Hay Street, East Perth; non-payment of rent and no Miner's Right. 42S—Kennecott Explorations (Australia) Pty. Ltd.; 190 Hay Street, East Perth; non-payment of rent and no Miner's Right.
 43S—Kennecott Explorations (Australia) Pty. Ltd.; 190 Hay Street, East Perth; non-payment of rent and no Miner's Right.
 44S—Kennecott Explorations (Australia) Pty. Ltd.; 190 Hay Street, East Perth; non-

payment of rent and no Miner's Right.

97S—Halford, Iris Elvie; Credo Station, via
Coolgardie; non-payment of rent and no Miner's Right.
Ball, Evan Temple; Black Flag Station,
via Kalgoorlie; non-payment of rent and
no Miner's Right. Halford, William Henry; Black Flag Sta-
tion, via Kalgoorlie; non-payment of
rent and no Miner's Right.
98S—Halford, Iris Elvie; Credo Station, via Coolgardie; non-payment of rent and
no Miner's Right.
Ball, Evan Temple; Black Flag Station,
via Kalgoorlie; non-payment of rent and no Miner's Right.
Halford, William Henry; Black Flag Sta-
tion, via Kalgoorlie; non-payment of rent and no Miner's Right.
100S—Kennecott Explorations (Australia) Pty.
Ltd.; 190 Hay Street, East Perth: non-
payment of rent and no Miner's Right.
101S—Kennecott Explorations (Australia) Pty. Ltd.; 190 Hay Street, East Perth; non-
payment of rent and no Miner's Right.
102S—Kennecott Explorations (Australia) Pty.
Ltd.; 190 Hay Street, East Perth; non-
payment of rent and no Miner's Right. 103S—Kennecott Explorations (Australia) Pty.
Ltd.; 190 Hay Street. East Perth: non-
payment of rent and no Miner's Right.
104S—Kennecott Explorations (Australia) Pty. Ltd; 190 Hay Street, East Perth; non-
payment of rent and no Miner's Right.
106S—Kennecott Explorations (Australia) Ptv.
Ltd; 190 Hay Street, East Perth; non- payment of rent and no Miner's Right.
108S—Kennecott Explorations (Australia) Pty.
Ltd; 190 Hay Street, East Perth; non-
payment of rent and no Miner's Right.
109S—Kennecott Explorations (Australia) Pty. Ltd; 190 Hay Street, East Perth; non-
payment of rent and no Miner's Right.
110S—Kennecott Explorations (Australia) Pty. Ltd; 190 Hay Street, East Perth; non-
payment of rent and no Miner's Right.
238S—Kennecott Explorations (Australia) Ptv.
Ltd; 190 Hay Street, East Perth; non- payment of rent and no Miner's Right.
241S—Kennecott Explorations (Australia) Pty.
Ltd; 190 Hay Street, East Perth; non- payment of rent and no Miner's Right.
247S—Kennecott Explorations (Australia) Pty.
Ltd; 190 Hay Street, East Perth; non- payment of rent and no Miner's Right.
248S—Kennecott Explorations (Australia) Ptv
248S—Kennecott Explorations (Australia) Pty. Ltd; 190 Hay Street, East Perth; non- payment of rent and no Miner's Right.
249S_Kennecott Explorations (Australia) Bty
249S—Kennecott Explorations (Australia) Pty. Ltd; 190 Hay Street, East Perth; non- payment of rent and no Miner's Right.
250S—Kennecott Explorations (Australia) Pty. Ltd; 190 Hay Street, East Perth; non-
payment of rent and no Miner's Right.
251S—Kennecott Explorations (Australia) Pty.
Ltd; 190 Hay Street, East Perth; non- payment of rent and no Miner's Right.
252S—Kennecott Explorations (Australia) Pty.
Ltd; 190 Hay Street, East Perth: non-
payment of rent and no Miner's Right.
262S—Halford, Iris Elvie; Credo Station, via Coolgardie; non-payment of rent and on
Miner's Right.
Ball, Evan Temple; Black Flag Station,
via Kalgoorlie; non-payment of rent and no Miner's Right.
Halford, William Henry; Black Flag Sta-
tion, via Kalgoorlie; non-payment of rent and no Miner's Right.
263S—Halford, Iris Elvie; Credo Station, via
Coolgardie; non-payment of rent and on
Miner's Right. Ball, Evan Temple; Black Flag Station,
via Kalgoorlie; non-payment of rent and
no Miner's Right. Halford, William Henry; Black Flag Sta-
monton ,

tion. via Kalgoorlie; non-payment of rent and no Miner's Right.

- 265S-Halford, Iris Elvie; Credo Station, via Coolgardie; non-payment of rent and on Miner's Right. Ball, Evan Temple; Black Flag Station,
 - via Kalgoorlie; non-payment of rent and no Miner's Right.
 - Halford, William Henry; Black Flag Sta-tion, via Kalgoorlie; non-payment of rent and no Miner's Right.
- 266S-Halford, Iris Elvie; Credo Station, via Coolgardie; non-payment of rent and on Miner's Right.
 - Ball, Evan Temple; Black Flag Station, via Kalgoorlie; non-payment of rent and no Miner's Right.
 - Halford, William Henry; Black Flag Station, via Kalgoorlie; non-payment of rent and no Miner's Right.
- 267S-Halford, Iris Elvie; Credo Station, via Coolgardie; non-payment of rent and on Miner's Right.
 - Ball, Evan Temple; Black Flag Station, via Kalgoorlie; non-payment of rent and no Miner's Right.
 - Halford, William Henry; Black Flag Station, via Kalgoorlie; non rent and no Miner's Right. non-payment of
- 268S-Halford, Iris Elvie; Credo Station, via Coolgardie; non-payment of rent and on Miner's Right.
 - Ball, Evan Temple; Black Flag Station, via Kalgoorlie; non-payment of rent and no Miner's Right.
 - Halford, William Henry; Black Flag Sta-tion, via Kalgoorlie; non-payment of rent and no Miner's Right.
- 269S-Halford, Iris Elvie; Credo Station, via Coolgardie; non-payment of rent and no Miner's Right.
 - Ball, Evan Temple; Black Flag Station, via Kalgoorlie; non-payment of rent and no Miner's Right.
 - Halford, William Henry; Black Flag Sta-tion, via Kalgoorlie; non-payment of rent and no Miner's Right.
- 307S-Kennecott Explorations (Australia) Pty. Ltd; 190 Hay Street, East Perth; nonpayment of rent and no Miner's Right.
- 308S—Kennecott Explorations (Australia) Pty. Ltd; 190 Hay Street, East Perth; non-payment of rent and no Miner's Right.
- 309S-Kennecott Explorations (Australia) Pty.
- Ltd; 190 Hay Street, East Perth; non-payment of rent and no Miner's Right. 312S—Amax Mining (Australia) Inc.; 185 St. George's Terrace, Perth; non-payment of rent.
- 313S—Amax Mining (Australia) Inc.; 185 St. George's Terrace, Perth; non-payment of rent.
- 320S-Amax Mining (Australia) Inc.; 185 St. George's Terrace, Perth; non-payment of rent.
- 321S-Amax Mining (Australia) Inc.; 185 St. George's Terrace, Perth; non-payment of rent.
- 443S-Clements, Kenneth; 3 Tamara Road, City Beach; non-payment of rent and no Miner's Right.
- -Clements, Kenneth; 3 Tamara Road, City 4445non-payment of rent and no Beach; Miner's Right.
- -Clements, Kenneth; 3 Tamara Road, City 445S -Beach; non-payment of rent and no Miner's Right.
- 446S—Clements, Kenneth; 3 Tamara Road, City Beach; non-payment of rent and no Miner's Right.
- 447S-Clements, Kenneth; 3 Tamara Road, City Beach; non-payment of rent and no Miner's Right.
- 448S-Clements, Kenneth; 3 Tamara Road, City Beach; non-payment of rent and no Miner's Right.
- 62 St. John's Road, -Masling, Ronald; 4815-
- 4815—Mashing, Rohald, 62 St. John's Rodd, Heckenberg, (N.S.W.); non-payment of rent and no Miner's Right.
 4825—Masling, Ronald; 62 St. John's Road, Heckenberg, (N.S.W.); non-payment of rent and no Miner's Right.

- 483S—Masling, Ronald; 62 St. John's Road, Heckenberg, (N.S.W.); non-payment of rent and no Miner's Right.
- 484S—Masling, Ronald; 62 St. John's Road, Heckenberg, (N.S.W.); non-payment of rent and no Miner's Right.
- 485S-Masling, Ronald; 62 St. John's Road, Heckenberg, (N.S.W.); non-payment of rent and no Miner's Right.
- 486S—Masling, Ronald; 62 St. John's Road, Heckenberg, (N.S.W.); non-payment of rent and no Miner's Right.
- 487S—Masling, Ronald; 62 St. John's Road, Heckenberg, (N.S.W.); non-payment of rent and no Miner's Right.
- 488S—Masling, Ronald; 62 St. John's Road, Heckenberg, (N.S.W.); non-payment of rent and no Miner's Right.
- 489S—Masling, Ronald; 62 St. John's Road, Heckenberg, (N.S.W.); non-payment of rent and no Miner's Right.
- 490S-Kennecott Explorations (Australia) Pty. Ltd.; 190 Hay Street, East Perth; nonpayment of rent and no Miner's Right. 491S—Kennecott Explorations (Australia) Pty. Ltd.; 190 Hay Street, East Perth; nonpayment of rent and no Miner's Right. 4938—Kennecott Explorations (Australia) Pty. Ltd.; 190 Hay Street, East Perth; nonpayment of rent and no Miner's Right. 495S—Kennecott Explorations (Australia) Pty. Ltd.; 190 Hay Street, East Perth; non-payment of rent and no Miner's Right.
 496S—Kennecott Explorations (Australia) Pty. Ltd.; 190 Hay Street, East Perth; nonpayment of rent and no Miner's Right. 497S—Kennecott Explorations (Australia) Pty. Ltd.; 190 Hay Street, East Perth; nonpayment of rent and no Miner's Right. 498S-Kennecott Explorations (Australia) Pty. Ltd.; 190 Hay Street, East Perth; nonpayment of rent and no Miner's Right. 499S—Kennecott Explorations (Australia) Pty. Ltd.; 190 Hay Street, East Perth; nonpayment of rent and no Miner's Right. 500S—Kennecott Explorations (Australia) Pty. Ltd.; 190 Hay Street, East Perth; nonpayment of rent and no Miner's Right. 501S—Kennecott Explorations (Australia) Pty. Ltd.; 190 Hay Street, East Perth; nonpayment of rent and no Miner's Right. 502S—Kennecott Explorations (Australia) Pty. Ltd.; 190 Hay Street, East Perth; nonpayment of rent and no Miner's Right. 505S—Kennecott Explorations (Australia) Pty. Ltd.; 190 Hay Street, East Perth; nonpayment of rent and no Miner's Right. 506S—Lindfield, Norman William; 8 Tupper Street, Kalgoorlie; non-payment of rent and no Miner's Right. Mulder, Theodorus Johannes; 68 Lyall Street, Kalgoorlie; non-payment of rent and no Miner's Right. 507S—Lindfield, Norman William; 8 Tupper Street, Kalgoorlie; non-payment of rent and no Miner's Right. Mulder, Theodorus Johannes; 68 Lyall Street, Kalgoorlie; non-payment of
 - rent and no Miner's Right.
- 508S—Lindfield, Norman William; 8 Tupper Street, Kalgoorlie; non-payment of rent and no Miner's Right.
 - Mulder, Theodorus Johannes; 68 Lyall Street, Kalgoorlie; non-payment of rent and no Miner's Right.
- 509S—Lindfield, Norman William; 8 Tupper Street, Kalgoorlie; non-payment of rent
 - and no Miner's Right. Mulder, Theodorus Johannes; 68 Lyall Street, Kalgoorlie; non-payment of rent and no Miner's Right.
- 510S—Lindfield, Norman William; 8 Tupper Street, Kalgoorlie; non-payment of rent and no Miner's Right. Mulder, Theodorus Johannes; 68 Lyall
 - Kalgoorlie; non-payment of Street, rent and no Miner's Right.

- 511S—Lindfield, Norman William; 8 Tupper Street, Kalgoorlie; non-payment of rent
 - and no Miner's Right. Mulder, Theodorus Johannes; 68 Lyall Street, Kalgoorlie; non-payment of rent and no Miner's Right.
- 512S-Montani. Don; 68 Collins Street, Kalgoorlie; non-payment of rent and no Miner's Right.
- 513S—Clements, Kenneth; 3 Tamara Road, City Beach; non-payment of rent and no Miner's Right.
- 514S—Clements, Kenneth; 3 Tamara Road, City Beach; non-payment of rent and no Miner's Right.
- 665S—Bond Corporation Pty. Ltd.; Exchange Building, St. George's Terrace, Perth; non-payment of rent and no Miner's Right.
- 666S—Bond Corporation Pty. Ltd.; Exchange Building, St. George's Terrace, Perth; non-payment of rent and no Miner's Right.
- 667S—Bond Corporation Pty. Ltd.; Exchange Building, St. George's Terrace, Perth; non-payment of rent and no Miner's Right.
- 668S-Bond Corporation Pty. Ltd.; Exchange Building, St. George's Terrace, Perth; non-payment of rent and no Miner's Right.
- 669S—Bond Corporation Pty. Ltd.; Exchange Building, St. George's Terrace, Perth; non-payment of rent and no Miner's Right.
- 670S-Bond Corporation Pty. Ltd.; Exchange Building, St. George's Terrace, Perth; non-payment of rent and no Miner's Right.
- 671S—Bond Corporation Pty. Ltd.; Exchange Building, St. George's Terrace, Perth; non-payment of rent and no Miner's Right.
- 672S—Bond Corporation Ptyl Ltd.; Exchange Building, St. George's Terrace, Perth; non-payment of rent and no Miner's Right.
- 673S—Bond Corporation Pty. Ltd.; Exchange Building, St. George's Terrace, Perth; non-payment of rent and no Miner's Right.
- 674S—Bond Corporation Pty. Ltd.; Exchange Building, St. George's Terrace, Perth; non-payment of rent and no Miner's Right.
- 694S—Halford, Iris Elvie; Credo Station, via Coolgardie; non-payment of rent and no Miner's Right. Ball, Evan Temple; Black Flag Station, via
 - Kalgoorlie; non-payment of rent and no Miner's Right.
 - Halford, William Henry; Black Flag Sta-tion, via Kalgoorlie; non-payment of rent and no Miner's Right.
- 695S—Halford, Iris Elvie; Credo Station, viz Coolgardie; non-payment of rent and no Miner's Right.
 - Ball, Evan Temple; Black Flag Station, via Kalgoorlie; non-payment of rent and no Miner's Right.
 - Halford, William Henry; Black Flag Sta-tion, via Kalgoorlie; non-payment o: rent and no Miner's Right.
- 739S-Bryden, John Ross; 82 Robert Street Kalgoorlie; non-payment of rent and no Miner's Right. Daly, Michael; 108 Duke Street, Scar
 - borough; non-payment of rent and no Miner's Right.
 - Norriss, Mark; 108 Duke Street, Scar-borough; non-payment of rent and no Miner's Right.
 - Dimer, Rolick; 107 Wittenoom Street Boulder; non-payment of rent and ne Miner's Right.

- 740S-Bryden, John Ross; 82 Robert Street, Kalgoorlie; non-payment of rent and
 - no Miner's Right. Daly, Michael; 108 Duke Street, Scarborough; non-payment of rent and no Miner's Right.
 - Norriss, Mark; 108 Duke Street, Scarborough; non-payment of rent and no Miner's Right.
 - imer, Rolick; 107 Wittenoom Street, Boulder; non-payment of rent and no Miner's Right. Dimer.
- 742S-Bryden, John Ross; 82 Robert Street, Kalgoorlie; non-payment of rent and no Miner's Right. Daly, Michael; 108 Duke Street, Scar
 - borough; non-payment of rent and no Miner's Right.
 - Norriss, Mark; 108 Duke Street, Scar-borough; non-payment of rent and no Miner's Right.
 - Dimer, Rolick; 107 Wittenoom Street, Boulder; non-payment of rent and no Miner's Right.
- Alfred 815S—Gittens, Stephen; 101 Epsom Avenue, Belmont; non-payment of rent and no Miner's Right. Gittens, Keith, 101 Epsom Avenue, Bel
 - non-payment of rent and no mont: Miner's Right.
- 816S-Gittens, Alfred Stephen; 101 Epsom Avenue, Belmont; non-payment of rent and no Miner's Right.
 - Gittens, Keith; 101 Epsom Avenue, Belmont; non-payment of rent and no Miner's Right.
- 817S—Gittens, Alfred Stephen; 101 Epsom Avenue, Belmont; non-payment of rent and no Miner's Right.
 - Gittens, Keith; 101 Epsom Avenue, Bel-mont; non-payment of rent and no Miner's Right.
- 857S—Research and Exploration Management Proprietary Limited; 190 Hay Street, East Perth; non-payment of rent and no Miner's Right.
- 858S—Research and Exploration Management Proprietary Limited; 190 Hay Street, East Perth; non-payment of rent and no Miner's Right.
- 859S—Research and Exploration Management Proprietary Limited; 190 Hay Street, East Perth; non-payment of rent and no Miner's Right. 16/870—Allday, Edwin; c/o Stone James & Co.,
- Cathedral Square, Perth; non-payment of rent and no Miner's Right.
- 16/871—Allday, Edwin; c/o Stone James & Co., Cathedral Square, Perth; non-payment of rent and no Miner's Right.
- 16/872—Allday, Edwin; c/o Stone James & Co., Cathedral Square, Perth; non-payment of rent and no Miner's Right.
 16/873—Allday, Edwin; c/o Stone James & Co., Cathedral Square, Perth; non-payment
- of rent and no Miner's Right.
- 16/874—Allday, Edwin; c/o Stone James & Co., Cathedral Square, Perth; non-payment of rent and no Miner's Right.
- 16/875—Allday, Edwin; c/o Stone James & Co., Cathedral Square, Perth; non-payment of rent and no Miner's Right.
- 16/876—Allday, Edwin; c/o Stone James & Co., Cathedral Square, Perth; non-payment of rent and no Miner's Right.
 16/899—North Coast Mining Ltd.; 16-18 Hunter Street, Sydney; non-payment of rent and no Miner's Right.
 16/000 North Coast Mining Ltd.; 16-18 Hunter
- 16/900-North Coast Mining Ltd.; 16-18 Hunter Street, Sydney; non-payment of rent and no Miner's Right.
- 16/901—North Coast Mining Ltd.; 16-18 Hunter Street, Sydney; non-payment of rent and no Miner's Right.
 16/902—North Coast Mining Ltd.; 16-18 Hunter
- Street, Sydney; non-payment of rent and no Miner's Right.
- 16/903—North Coast Mining Ltd.; 16-18 Hunter Street, Sydney; non-payment of rent and no Miner's Right.

- 16/904-North Coast Mining Ltd.; 16-18 Hunter street, Sydney; non-payment of rent and no Miner's Right.
- 16/905-North Coast Mining Ltd.; 16-18 Hunter Street, Sydney; non-payment of rent and no Miner's Right.
 - 621S-Munyard, Edward; 2 Federal Road, Kalgoorlie; non-payment of rent. Kean, Ian Arthur; 2 Federal Road, Kalgoorlie; non-payment of rent.

Water Rights.

- 59S—Mt. Burges Pty. Ltd.; c/o W. H. Halford, Black Flag Station, via Kalgoorlie; non-payment of rent and no Miner's Right.
 60S—Mt. Burges Pty. Ltd.; c/o W. H. Halford, Black Flag Station, via Kalgoorlie; non-payment of rent and no Black Flag Station.
- payment of rent and no Miner's Right.

Prospecting Areas.

1820S-Moore, Peter John; 74 MacDonald Street, Kalgoorlie; no Miner's Right.

MINING ACT, 1904.

Appointments.

Department of Mines,

Perth, 23rd August, 1972.

HIS Excellency the Governor in Executive Council has been pleased to make the following appointments:

Senior Constable Kevin Cuthbert Gorman as Bailiff of the Warden's Court, Marble Bar, vice Senior Constable Murray William Drayton, transferred to date from the 2nd June, 1972.

Bruce Michael Zilko as Acting Mining Regis-trar, Cue, during the absence of a Mining Registrar to date from the 7th July, 1972.

> G. H. COOPER Under Secretary for Mines.

COMPANIES ACT, 1961-1971. (Section 260 (1).)

Notice of Meeting of Creditors.

Sheet Metals (Northam) Pty. Ltd.

NOTICE is hereby given that a meeting of Crediheld at the offices of Byfield, Thornton, Beavis & Pallot, 129 Fitzgerald Street, Northam at 3.30 p.m. on Wednesday 13th September, 1972.

Agenda:

- (1) To receive from the Company in General Meeting a resolution that the Company by reason of its liabilities cannot continue its business.
- (2) To consider the statement of affairs of the Company as provided by the provisions of Section 260 (4) of the Companies Act.
- (3) To approve a liquidator for the purpose of winding up the affairs and disposing of the Assets of the Company.
- (4) To consider and if thought fit appoint a committee of Inspection.
- (5) To fix the remuneration of the proposed liquidator or to delegate such power to the Committee of Inspection if appointed.

Dated this 22nd day of August, 1972.

Note: A person is not entitled to vote as a Creditor at the meeting unless he has lodged a proof of the debt which he claims to be due to him from the Company.

BYFIELD, THORNTON, BEAVIS & PALLOT, Public Accountants, Northam and West Perth.

COMPANIES ACT, 1961-1971.

Notice of Appointment of Provisional Liquidator. In the matter of Kingfisher Pools (W.A.) Pty. Ltd. ORDER for appointment of an Official Liquidator as Provisional Liquidator made the 24th day of August, 1972.

Name and address of Provisional Liquidator:

John Graham Morris,

36 Outram Street,

West Perth 6005.

E. M. HEENAN & CO., Solicitors for the Petitioner.

COMPANIES ACT, 1961-1971.

In the matter of 883 Wellington Street, Pty. Limited (in voluntary liquidation)—Members winding-up.

NOTICE is hereby given that at the Extraordinary General Meeting of 883 Wellington Street Pty. Limited duly convened and held at 1 Nicholson Street, Melbourne, in the State of Victoria, on the 25th day of August, 1972, the following Resolution was proposed and passed as a Special Resolution:

That the company be wound up voluntarily. Dated this 28th day of August, 1972.

R. W. BETTS,

Liquidator.

COMPANIES ACT, 1961-1971. (Section 254 (2).)

Four Peaks Pty. Ltd.

AT a general meeting of members of Four Peaks Pty. Ltd., duly convened and held on 28th August, 1972, the special resolution set out below was duly passed:—

That the company be wound up voluntarily and that Mr. Hanesworth Arthur Walton of 156 St. George's Terrace, Perth, W.A., be appointed Liquidator for the purposes of such winding up, and that his remuneration be fixed on a time basis at the rates set down by the Institute of Chartered Accountants in Australia.

Dated this 28th day of August, 1972. H. A. WALTON,

Liquidator.

COMPANIES ACT, 1961-1971. (Section 206 (4).)

Notice of Meeting of Creditors.

Huts Bros. Reinforcements Pty. Ltd. (Official Manager Appointed.)

NOTICE is hereby given that, pursuant to section 206 (4) of the Companies Act, 1961-1971, a Meeting of the Creditors of Huts Bros. Reinforcements Pty. Ltd. (Official Manager Appointed) will be held at the offices of Garland Brown & Co., Sixteenth Floor, T. & G. Building, 37 St. George's Terrace, Perth on Wednesday the 13th day of September, 1972, at 3.30 p.m. to consider and if thought fit, pass, the undermentioned Special Resolution:—

That the Company be wound up voluntarily and that a Liquidator be appointed.

Dated this 29th day of August, 1972.

R. W. BROWN,

Official Manager. (Garland Brown & Co., 16th Floor, 37 St. George's Terrace, Perth.)

COMPANIES ACT, 1961-1971. (Section 254 (2).)

Resolution for Voluntarily Winding-up. Great Southern Abattoirs Ltd.

ON Monday, 28th August, 1972, at the Annual General Meeting of Shareholders of Great Southern Abattoirs Ltd., of which not less than twenty one days notice calling the meeting had been given the following Special Resolution of which notice had been given to the shareholders in the notice calling the meeting was unanimously passed by all shareholders present at that meeting:—

That the Company be wound up voluntarily and Mr. John Spicer Yull of Third Floor, Pastoral House, 156 St. George's Terrace, Perth, Chartered Accountant, be and is hereby appointed Liquidator at a remuneration in accordance with the scale of fees laid down by the Institute of Chartered Accountants in Australia.

Dated this 29th day of August, 1972.

C. L. B. McWHIRTER, Secretary.

COMPANIES ACT, 1961-1971.

Notice of Intention to Declare a Second and Final Dividend.

Hawthorn Furnishers Pty. Ltd.

Scheme of Arrangement. NOTICE is hereby given that as Trustee of the abovenamed company I, Rodney Michael Evans, Chartered Accountant of Melsom, Wilson & Partners, 11th Floor, T & G Building, 37 St. George's Terrace, Perth 6000 intend to declare a Second and Final Dividend in this matter.

Creditors must prove their debts by the 18th September, 1972.

Dated at Perth this 1st day of September, 1972.

R. M. EVANS,

Trustee.

(Melsom, Wilson & Partners, 11th Floor, T & G Building, 37 St. George's Terrace, Perth 6000.)

IN THE SUPREME COURT OF WESTERN AUSTRALIA.

Probate Jurisdiction.

In the matter of the Will of Thomas Orton Croudace, late of 101 Thomas Street, Nedlands, in the State of Western Australia, Retired Mining Engineer, deceased.

CREDITORS and other persons having claims (to which sertion 63 of the Trustees Act, 1962, relates) in respect of the Estate of the abovenamed deceased who died on the 8th day of September, 1971, at Nedlands in the State of Western Australia are required by the Executors of his estate, Barbara Croudace, of 101 Thomas Street, Nedlands, Widow and Thomas Michael Croudace, of 135 Broome Street, Cottlesloe, Architect, to send particulars of their claims to them at the address hereunder by the 29th day of September, 1972, after which date the Executors may convey or distribute the assets, having regard only to the claims of which they then have notice.

FRANK UNMACK, & CULLEN, 45 Market Street, Fremantle 6160 Western Australia, Solicitors for the Estate.

PUBLIC TRUSTEE ACT, 1941-1972.

NOTICE is hereby given that pursuant to section 14 of the Public Trustee Act, 1941-1972, the Public Trustee has elected to administer the estates of the undermentioned deceased persons.

Dated at Perth the 29th day of August, 1972.

A. E. MARSHALL,

Public Trustee,

565 Hay Street, Perth.

Name of Deceased; Occupation; Address; Date of Death; Date Election filed.

Jeffs, Emily Clarissa; Married Woman; Kwolyin; 27/3/48; 23/8/72.

Kongras, James; Fish Shop Proprietor; Leederville; 12/6/72; 23/8/72.

Retired Labourer; Dalkeith; Hoff. Theodore: 17/5/72; 23/8/72.

Crocker, Ernest Munro; Retired Government Employee; Inglewood; 27/4/72; 23/8/72.

Judd, Charles; Retired Labourer; Geraldton; 28/6/72; 25/8/72.

Smits, Arnold Jajina; Locomotive Driver; Goldsworthy; 26/4/72; 25/8/72.

TRUSTEES ACT, 1962.

Notice to Creditors and Claimants.

CREDITORS and other persons having claims (to which section 63 of the Trustees Act relates) in respect of the estates of the undermentioned de-ceased persons are required to send particulars of their claims to me on or before the respective dates shown hereunder after which dates I may convey or distribute the assets, having regard only to the claims of which I then have notice.

> A. E. MARSHALL, Public Trustee, 565 Hay Street, Perth.

Name; Address and Occupation; Date of Death; Last Date for Claims.

Arnold, Arthur Frederick; formerly of 39 Holland Street, Wembley, late of St. John of God Hos-pital, retired secretary; 30/7/72; 16/10/72.

Arnold, Stephen Leslie; 175 Safety Bay Road, Safety

- Bay, retired marine engineer; 5/7/72; 16/10/72. Bailey, Clara; Charles Jenkins Hospital, Rowe-
- thorpe, Bentley, widow, 29/6/72; 16/10/72. Bindiwallialli, Maggie; Numbala Nunga Nursing
- Home, Derby, spinster; 14/7/72; 2/10/72.
- Brandenburg, Hilda Rosa; 4A Central Avenue, Maylands, Divorcee; 16/6/72; 16/10/72.
- Fell, Leslie Raymond; 36 Johnston Street, Collie, retired inspector; 3/8/72; 9/10/72.
- Fuller, Michael; 18 Carrington Street, North Perth, diesel fitter; 6/3/72; 9/10/72.
- Gibson, Harry William; 86 Redfern Street, North Perth, retired Commonwealth Civil Servant; 16/8/72; 16/10/72.
- Hatton, Francis William; 33 Kathleen Street, Bassendean, retired moulder; 30/7/72; 16/10/72.
- Huckson, Mary Edith Lavinia; 9 Caringa Flats, Bus-selton, widow; 4/7/72; 9/10/72.
- Hunter, Thelma Priscilla; 19 Southerland Close, Guildford, married woman; 15/7/72; 16/10/72.
- Jane, James Allan; 67 Milne Street, Bayswater, shopfitter; 11/8/72; 16/10/72.
- Kelliher, Emily Clara Grace; 25 Gr Narrogin, Widow; 13/8/72; 9/10/72. Grey Street,
- Kenyon, Cecil Lionel; 48 Beechboro Road, Bayswater, retired Hospital Collector; 9/8/72; 16/10/72.
- Kluth, Nellie Louise; formerly of 168 Main Street, Osborne Park, late of Deloraine Hospital, 47 Queens Street, Mt. Lawley, widow; 16/8/72; 16/10/72.
- Lindop, George Walter; 81 North Road, Bassendean, retired Marine Serviceman; 14/8/72; 16/10/72.
- Manuel, Ethel; 13 Franklin Street, Swanbourne, widow; 8/8/72; 16/10/72.

Lopez, Manuel; 35 Parsons Avenue, Manning, retired painted; 10/7/72; 16/10/72.

- Mitchell, Gabrielle Victoria; Flat 12, 181 Oxford Street, Leederville, widow; 7/8/72; 16/10/72.
- O'Shea, Roy Vincent; 19 Anborough Street, Doubleview, retired Commonwealth Public Servant; 17/7/72; 16/10/72.
- Parsons, Hazel Frances; Davies Road, Claremont, spinster; 9/7/72; 16/10/72.
- Pidcock, Elsie Eunice Eva; 54 Roseberry Street, Bayswater, widow; 3/6/72; 16/10/72.
- Privett, Bruce Edward; Lot 852 Brazier Street, Denmark, saw filer; 16/6/72; 9/10/72.
- Pyett, William Milton; "Woodstock" Rest Home, Barker Road, Subiaco, compositor; 27/7/72; 16/10/72.

- Radford, Margaret Ada; 428 Vincent Street, West Leederville, married woman; 12/8/72; 16/10/72.
- Reeves, Margery Doris; 10 Harvey Street, Mosman Park, widow; 20/7/72; 16/10/72.
- Reilly, Stanley William; 15 Orient Street, South Fremantle, retired stationary engine driver; 11/8/72; 16/10/72.
- Roberts, Mena Pearl; Flat 5, 53 Outram Street, West Perth, spinster; 20/6/72; 16/10/72.
- Rowson, Kenneth; Christmas Island, Engineer, 27/7/72; 16/10/72.
- Richard; Coolgardie, retired miner; Saunders, 17/7/72; 9/10/72.
- Schreurs, Joseph Johannes; Millbrook Farm, Williams Road, Dwellingup, invalid pensioner; 11/7/72; 9/10/72.
- Sarah Elizabeth; Skeels. 14 Mountpropsect
- Crescent, Maylands, widow; 10/7/72; 16/10/72. Storen, Joseph James Andrew; 14 Waylen Road, Shenton Park, P.M.G. Employee; 7/8/72; 16/10/72.
- Symes, Gertrude Jane; formerly of 9 Forrest Road, Armadale, late of Braille Hospital, 61 Kitchener Road, Victoria Park, widow; 21/6/72; 16/10/72.
- Walker, Arthur James; formerly of 13 Cemy Way, Kewdale, late of Lathlain Nursing Home, Carlisle, retired miner; 24/7/72; 16/10/72.
- White, William Henry; 414 Lord Street, Mount Lawley, retired storeman; 6/7/72; 16/10/72.
- Wright, Alan Stuart; 20 Rodstead Street, Bunbury, retired dairy farmer; 14/8/72; 9/10/72.

BANKRUPTCY ACT, 1966-1969.

Part X-No. 72/72/X.

Notice of Execution of Deed.

Bankruptcy District of the State of Western Australia.

Re Dudley Randell and Margaret Loyal Randell, 40 York Road, Northam, and previously trading as "D. & M. L. Randell, Cartage Contractors, of 53 Altair Street, Southern Cross."

NOTICE is hereby given that the abovenamed Debtors have executed a Deed of Arrangement to Colin Reginald Beavis, Public Accountant, of 11 Outram Street, West Perth, in the State of Western Australia, and the same is now lying for inspection at the offices of Byfield, Thornton, Beavis & Pallott, 11 Outram Street, West Perth.

Dated at Perth this 22nd day of August, 1972.

C. R. BEAVIS, Trustee.

(Byfield, Thornton, Beavis & Pallot, 11 Outram Street, West Perth and 129 Fitzgerald Street, Northam.)

BANKRUPTCY ACT, 1966.

Form A 22.

(Section 218 (1) (a) (i), (2) (a); Rule 81.)

Notice to Creditors of Execution of Deed of Arrangement.

TAKE notice that Helmut Karl Klvana and Edith Giselle Klvana, of 40 Clovelley Crescent, Lynwood, trading as Poste Haste of Cannington, Nedlands and South Perth, have executed a deed of arrangement with me as trustee on the 29th day of August, 1972, and that the deed is now lying for inspection at this address.

Dated this 29th day of August, 1972.

R. G. HUME, Trustee.

(Morris and Hume, Chartered Accountants, 36 Outram Street, West Perth, W.A. 6005.)

E	NTY-SEVENTH PARLIAMENT OF W RN AUSTRALIA ACTS AND ACT AM MENTS.	/EST- END-
	rd Session: 14 March, 1972-2 June, 1 Nos. 1 to 43.	972,
Act		\mathbf{Per}
No.		Copy
1.	W.A. Marine (assented to $8/5/72$)	10c
2.	Presbyterian Church of Aust. (as- sented to 8/5/72)	10c
3. 4.	Education (assented to 8/5/72) Parks and Reserves (assented to	10c
5.	8/5/72) Beekeepers (assented to 8/5/72)	10c 10c
6.	Bee Industry Compensation (as- sented to 8/5/72)	10c
7.	Police (assented to $25/5/72$))	10c
8.	Housing Loan Guarantee (assented to 25/5/72)	10c
9.	Constitution Acts Amendment (as- sented to 25/5/72)	10c
10.	Legal Contribution Trust (assented to 25/5/72)	10c
11.	Pig Industry Compensation (assented to 25/5/72)	10c
12.	Zoological Gardens Act, 1972 (New Act) Repeals 62 Vict. No. 32 1898 (assented to 25/5/72)	10c
13.	Construction Safety Act, 1912 (New Act) (assented to 25/5/72)	40c
14.	Transfer of Land (assented to $25/5/72$)	100
15.	Gas Standards Act, 1972 (New Act) Repeals No. 75 of 1946-56 (as-	10c
16.	sented 26/5/72) Gas Undertakings (assented to 26/5/72)	10c
17. 18.	Justices (assented to 26/5/72) Judges Salaries and Pensions (as-	10c
10	sented to $26/5/72$) Public Works (assented to $26/5/72$)	10c 10c
19. 20.	Traffic (assented to 26/5/72)	10c
20.20.21.	Criminal Code (See also No. $41/72$)	100
	(assented to 26/5/72)	10c
22.	State Housing (assented to $26/5/72$)	10c
23. 24.	Public Service (assented to 26/5/72) Aboriginal Affairs Planning Auth- ority Act, 1972 (New Act) (assented	10c
25.	to 9/6/72) State Trading Concerns (assented	30c
26.	West Kambalda Railway Act, 1972	10c
27.	(New Act) (assented to $9/6/72$) Child Welfare (No. 2) (assented to $0/6/72$)	10c 10c
28.	9/6/72) Public Trustee (assented to $9/6/72$)	10c
29.	Wood Distillation, Charcoal Iron and Steel (assented to 9/6/72)	10c
30.	Iron Ore (Goldsworthy-Nimingarra) Agreement Act, 1972 (New Act)	
31.	(assented to $16/6/72$) Community Welfare Act, 1972 (New	50c
20	Act) (assented to $16/6/72$) Stamp (assented to $16/6/72$)	10c 10c
32. 33.	Hospitals (assented to 16/6/72)	20c
34.	Town Planning and Development (assented to 16/6/72)	10c
35. 36.	Main Roads (assented to $16/6/72$) Iron Ore (Rhodes Ridge) Agreement	10c
20.	Act, 1972 (New Act) (assented to	
37.	16/6/72) Iron Ore (Mt. Bruce) Agreement Act, 1972 (New Act) (assented to	60c
3 8.	16/6/72) Iron Ore (Wittenoom) Agreement Act 1972 (New Act) (assented to	60c

Iron Ore (Wittenoom) Agreement Act, 1972 (New Act) (assented to 16/6/72) 60c 38.

Acts of Parliament, 1972-continued.

	Acts of Parliament, 1972—continued.	
Act		\mathbf{Per}
No.		Copy
3 9.	Iron Ore (Hamersley Range) (as-	10.
	sented to 16/6/72)	10c
40.	District Courts (assented to $16/6/72$)	10c
41.	Criminal Code (No. 2) (assented to	
	16/6/72)	10c
42.	Motor Vehicle (Third Party Insur-	
	ance) (assented to 16/6/72)	10c
43.	Metropolitan Water Supply, Sewer-	
	age and Drainage (assented to	
	16/6/72)	10c

CONTENTS.

Agriculture, Department of 3387-8, 34 Albany Port Authority 3391-2, 3392-5, 3432, Audit Act 33 Bank Holidays Proclaimed 33 Bank Holidays Proclaimed 33 Bank Holidays Proclaimed 33 Bank Holidays Proclaimed 33 Building Societies Act 34 Cemeteries Act 3387, Child Welfare 3387, Commissioners for Declarations 3387, Community Welfare Act 346 Constitution Act 346 Corown Law Department 346 Corown Law Department 346 Pactories and Shops 33 Feeding Stuffs Act 348 Fertiliser Act 3430, Health Department of 3386-7, Land Acquisitions 3386-7, 3389-90, 3400-21, 343 Laour, Department of 3386-7, 3389-90, 3400-21, 343 Land Act 3386-7, 3389-90, 3400-21, 343 Lacal Government Department 3386-7, 3389-90, 3400-21, 343 Local Government Department 3386-7, 3389-90, 3400-21, 343 Local Government Department 3386-7, 3389-90, 3400-21, 343	3429 3458 91-2 385-6 3471 3427 3454 3385-6 3389 3398 3398 3398 3398 3398 3398 339
Albany Port Authority 3391-2, 3392-5, 3432, Audit Act 33 Bank Holidays Proclaimed 33 Bank Holidays Proclaimed 33 Bank Holidays Proclaimed 33 Bank Holidays Proclaimed 33 Bush Fires Act 34 Cemeteries Act 3487, Child Welfare 33 Community Welfare Act 3367, Community Welfare Act 346 Constitution Act 346 Crown Law Department 34 Deceased Persons' Estates 34 Esperance Port Authority—Regulations amended 37 Factories and Shops 33 Feeding Stuffs Act 33	3429 3458 91-2 385-6 3471 3427 3454 3385-6 3389 3398 3398 3398 3398 3398 3398 339
Ballding Societies Act 34 Cemeteries Act 3387, Chief Secretary's Department 33 Commissioners for Declarations 33 Community Welfare Act 346 Constitution Act 346 Crown Law Department 34 Deceased Persons' Estates 34 Esperance Port Authority—Regulations amended 34 Factories and Shops 33	3471 3427 21-7 3454 885-6 3389 3398 3398 3398 3398 3398 3398 339
Ballding Societies Act 34 Cemeteries Act 3387, Chief Secretary's Department 33 Commissioners for Declarations 33 Community Welfare Act 346 Constitution Act 346 Crown Law Department 34 Deceased Persons' Estates 34 Esperance Port Authority—Regulations amended 34 Factories and Shops 33	3471 3427 21-7 3454 885-6 3389 3398 3398 3398 3398 3398 3398 339
Ballding Societies Act 34 Cemeteries Act 3387, Chief Secretary's Department 33 Commissioners for Declarations 33 Community Welfare Act 346 Constitution Act 346 Crown Law Department 34 Deceased Persons' Estates 34 Esperance Port Authority—Regulations amended 34 Factories and Shops 33	3471 3427 21-7 3454 885-6 3389 3398 3398 3398 3398 3398 3398 339
Commissioners for Declarations Community Welfare Act Companies Act Constitution Act Crown Law Department Deceased Persons' Estates Esperance Port Authority—Regulations amended Factories and Shops Feeding Stuffs Act	3398 3388 39-70 3388 3397 470-1 3430 388-8 3455
Commissioners for Declarations	3398 3388 39-70 3388 3397 470-1 3430 388-8 3455
Commissioners for Declarations 346 Companies Act 346 Constitution Act 346 Crown Law Department 34 Deceased Persons' Estates 34 Sperance Port Authority—Regulations amended 34 Factories and Shops 33 Fredding Stuffs Act 33 Foreliser Act 5 Forstrive Act 338 Harbour and Light Department 3430, Hospitals Act 338 Labour, Department of 3386 Land Acquisitions 3386-7, Land Agents Act 3386-7, Land Titles 3386-7, Regulations amended 34 Local Courts Act 34 Local Courts Act 34 Local Courts Act 34 Local Courts Act 34	3398 3388 3388 339-70 3388 3397 470-1 3430 3430 3432 3455 3455 3455 3455 3400 3390 3432 3400 3388 3432 3400 3388 3432 3410 3392 3410
Community Welfare Act 346 Companies Act 346 Constitution Act 346 Crown Law Department 346 Deceased Persons' Estates 34 Esperance Port Authority—Regulations amended 37 Factories and Shops 33 Feeding Stuffs Act 38 Forestry 3430, Health Department 3430, Hospitals Act 3398 Labour, Department of 3398 Land Acquisitions 3386-7, Land Acquisitions 3386-7, Land Agents Act 3386-7, Land Surveyors Act—Guidance of Surveyors 829 Regulations amended 34 Local Courts Act 34 Local Courts Act 34	3388 39-70 3388 3397 470-1 3430 3430 3455 3455 3455 3400 3390 3432 3400 33432 3400 3388 3430 3432 3400 3388 3432 3400 3390 3432 3400 3393 3400 3393 3400 3393 3400 3388 3455 3400 3390 3400 3432 3400 3402 3400 3402 3400 3402 3400 3402 3400 3402 3400 3400 3402 34000 3400 3400 3400 3400 3400 34
Companies Act 346 Constitution Act 346 Constitution Act 346 Crown Law Department 346 Deceased Persons' Estates 34 Factories and Shops 33 Feeding Stuffs Act 53 Forestry 54 Harbour and Light Department 3430, Health Department 3430, Hospitals Act 3386 Land Acquisitions 3386-7, Land Agents Act 3386-7, 3389-90, 3400-21, 343 Licensed Surveyors Act—Guidance of Surveyors 3400-21, 343 Local Courts Act 347, 3387-30, 3400-21, 343 Local Courts Act 346-7, 3389-90, 3400-21, 343	39-70 3388 3397 3430 388-8 3455 3455 3455 3490 3390 3432 3430 3432 3430 33432 3430 33432 3430 3388 3433 3410 3388 3433 3410
Constitution Act 34 Drown Law Department 34 Deceased Persons' Estates 34 Esperance Port Authority—Regulations amended 33 Featories and Shops 33 Feeding Stuffs Act 33 Foreliser Act Fisheries Forestry 3388 Labour, Department of 3398 Lad Acquisitions 3386-7, Land Agents Act 3386-7, Land Titles 3386-7, Licensed Surveyors Act—Guidance of Surveyors 3400-21, 343 Local Courts Act 33 Local Courts Act 34	3388 3397 470-1 3430 388-8 3455 3455 3400 3390 3432 3400 3432 3400 3388 3433 3400 3388 3433 3392 3410
Crown Law Department 34 Deceased Persons' Estates 34 Esperance Port Authority—Regulations amended 33 Factories and Shops 33 Freeding Stuffs Act 34 Forestry 34 Harbour and Light Department 3430, Hospitals Act 3398 Labour, Department of 3398 Land Acquisitions 3400-21, 343 Land Agents Act 3386-7, 3389-90, 3400-21, 343 Licensed Surveyors Act—Guidance of Surveyors 8 Regulations amended 34 Local Courts Act 34 Local Courts Act 34	3397 470-1 3430 388-8 3455 3455 3400 3390 3432 3400 3388 3400 3388 3400 3388 3400 3388 3400 3388 3400 3388 3400 3390 34000 3400 3400 34000 3400 3400 3400 3400 34
Deceased Persons Estates 34 Seperance Port Authority—Regulations amended 33 Factories and Shops 33 Feeding Stuffs Act 33 Fisheries 54 Forestry 3430, Harbour and Light Department 3430, Hospitals Act 3388 Labour, Department of 3388 Land Acquisitions 3386-7, Land Agents Act 3386-7, Lands Department 3386-7, Lands Department 3400-21, Land Surveyors' Regulations amended 3400-21, Land Surveyors Act—Guidance of Surveyors 3286-7, Regulations amended 34 Local Courts Act 33 Local Courts Act 34 Local Courts Act 34	170-1 3430 388-8 3455 3455 3400 3390 3432 3400 3432 3400 3388 3433 3433 3433 3433 3433 3433
Aperance Port Authonicy—Regulations amended 33 Feeding Stuffs Act 33 Feeding Stuffs Act 7 Fisheries Act 7 Fisheries 3430, Harbour and Light Department 3430, Health Department 3430, Health Department of 3398 Labour, Department of 3398 Labour, Department of 3386-7, 3389-90, 3400-21, 343 Licensed Surveyors Act—Guidance of Surveyors Regulations amended 340 Local Courts Act 33 Local Courts Act 338 Local Courts Act 3387 Local Courts Act 3387 Loc	3430 388-8 3455 3400 3390 3432 3400 3432 3400 3400 3388 3433)3-10 3392 3410
Recentling Stuffs Act Constraint Co	3455 3455 3400 3390 3432 3400 3432 3400 3432 3400 3388 3433)3-10 3392 3410
Fertiliser Act Fisheries Forestry Harbour and Light Department Harbour, Department Land Acquisitions Land Acquisitions Land Act Surveyors' Regulations amended Add Agents Act Land Surveyors' Regulations amended State Land Surveyors' Act Lands Department 3386-7, 3389-90, 3400-21, 343 Licensed Surveyors Act Regulations amended 34 Local Courts Act 34 Local Courts Act 34 Local Courts Act 34	3455 3400 3390 3432 3400 3432 3400 3388 3433 3433)3-10 3392 3410
Fisheries Porestry Harbour and Light Department 3430, Harbour and Light Department 3398 Hospitals Act 3398 Labour, Department of 340, Land Acquisitions 340, Land Acquisitions 340, Land Acquisitions 340, Land Agents Act 3386-7, Land Titles 3386-7, Lands Department 3386-7, 3389-90, 3400-21, 343 Licensed Surveyors Act—Guidance of Surveyors 340, Regulations amended 34 Local Courts Act 33 Local Covernment 372, 2300-1, 244	3400 3390 3432 3400 3-400 3388 3433)3-10 3392 3410
Porestry 3430, Harbour and Light Department 3430, Health Department 3398 Jospitals Act 3398 Jabour, Department of 3398 Jand Acquisitions 340, Jand Acquisitions 340, Jand Act—Surveyors' Regulations amended 340, Jand Agents Act 3386-7, Jand Titles 3386-7, 3389-90, 3400-21, 343 Jcensed Surveyors Act—Guidance of Surveyors 3400-21, 343 Jcensed Surveyors Act—Guidance of Surveyors 340, Regulations amended 340, Jocal Courts Act 340, Jocal Covernment 3287, Jocal Covernment 3287, Jane Thenartment 3287,	3390 3432 3400 -400 3388 3433)3-10 3392 3410
Harbour and Light Department 3430, Health Department 3398 Lospitals Act 3398 abour, Department of 3398 and Acquisitions 340, and Act—Surveyors' Regulations amended 340, and Agents Act 3386-7, and Speartment 3386-7, 3389-90, 3400-21, 343, Jcensed Surveyors Act—Guldance of Surveyors 340, Regulations amended 340, Jocal Courts Act 338, Oral Covernment 3287, 3287, 329,	3432 3400 3400 3388 3433 3433 33-10 3392 3410
Health Department 3398 Iospitals Act 3398 Jabour, Department of 340 and Acquisitions 340 and Act—Surveyors' Regulations amended 340 and Agents Act 3386-7, and Titles 3386-7, 3389-90, 3400-21, 343 Jcensed Surveyors Act—Guidance of Surveyors 3400-21, 343 Actensed Surveyors Act—Guidance of Surveyors 3400-21, 343 Accal Courts Act 340 Actal Courts	3400 3-400 3388 3433)3-10 3392 3410
Iospitals Act 3398 abour, Department of 3398 and Acquisitions 340 and Act—Surveyors' Regulations amended 340 and Agents Act 3386-7, 3389-90, 3400-21, 343 icensed Surveyors Act—Guidance of Surveyors 326-7, 3389-90, 3400-21, 343 icensed Surveyors Act—Guidance of Surveyors 340 Regulations amended 34 occal Courts Act 34	3-400 3388 3433)3-10 3392 3410
ABOULT, Department of	3388 3433 3-10 3392 3410
and Acquisitions 340 and Act—Surveyors' Regulations amended 340 and Agents Act 3386-7, and Titles 3386-7, ands Department 3386-7, Jcensed Surveyors Act—Guidance of Surveyors Surveyors Regulations amended 34 Jocal Courts Act 34 Acta Covernment 3287 3287 3287	3433 3-10 3392 3410
Land Agents Act	3392 3410
and Titles	3410
Lands Department	0310
Licensed Surveyors Act—Guidance of Surveyors Regulations amended	36-40
Regulations amended	
Local Courts Act	411-3
ocal Government Department 3387 3300-1 344	397-8
	10-54
City of Perth Zoning By-laws	451-2
Main Roads	135-6
Marketing of Potatoes Act	3387
Medical Department	3-400
Metropolitan Region Planning 34	128-9
Mines Department 345	3330 59_60
Municipalities 3390-1. 344	40-54
City of Perth Zoning By-laws	451-2
Navigable Waters Act	3432
Notices of Intention to Resume Land 343	35-40
Notice of Intention to Sell Resumed Land	3429
Offenders Probation and Parole Act	3397
Volter of Interior to Sen Resumed Land	38-91
Plant Diseases Act	154-5
Regulations amended	3454
Police Department	3400
Freimers Department	222270
Frociamations	202-0 302-7
Public Service Holidays	3305
Public Trustee	470-1
Public Service Board 33 Public Service Holidays 34 Public Trustee 34 Public Works Department 342	29-35
Registrar General	3458
Resumptions	433-4
Rural Reconstruction Scheme Act	3455
Sale of Land	3432
Sale of Land for Non-payment of Rates	3442
State Housing Act	3415
Surveyors' Licensing Board 3403-9, 34	411-3
remporary Allocation of Portfolios	3391
Tender Board	1-004
Public Works Department 342 Registrar General 342 Resumptions 34 Rural Reconstruction Scheme Act 3429 Sale of Land for Non-payment of Rates 3403-9, 34 State Housing Act 3403-9, 34 Temporary Allocation of Portfolios 3403-9, 34 Tenders Board 342 Tenders for Government Printing 3431, 3456-7, Town Planning 34 Traffic Act 34	3458
Tenders Invited 2421 2456 7	3430
1014010 1119160 3431, 3430-7,	0400 497-0
Traffic Act.	3400
Traffic Act	3410
Transfer of Land Act-Guidance of Surveyors	0-110
Regulations amended	3410
Treasury	391-2
Trustees Act	470-1
Vermin Act Western Australian Marine Act—Rgulations amended	3455
Western Australian Marine Act—Rgulations amended	

3472