

Governmen Mazette

OF

WESTERN AUSTRALIA

(Published by Authority at 3.30 p.m.)

No. 631

PERTH: FRIDAY, 23rd AUGUST

[1974

Prisons Act, 1903-1971. PROCLAMATION

WESTERN AUSTRALIA, By His Excellency Air Commodore Hughie Idwal
To Wit:
H. I. EDWARDS,
Governor.
[L.S.]

Excellent Order of the Bath, Companion of the
Distinguished Service Order, Officer of the Most
Excellent Order of the British Empire, Distinguished Flying Cross, Governor in and over the
State of Western Australia and its Dependencies
in the Commonwealth of Australia.

WHEREAS it is enacted by section 8 of the Prisons Act, 1903-1971, that the Governor may, by proclamation in the Government Gazette declare any building, enclosure or place to be a gaol; and whereas it is enacted by that section that every gaol so proclaimed shall thereupon be a prison within the meaning and for the purposes of that Act: Now, therefore, I, the Governor, acting with the advice and consent of the Executive Council, do hereby declare all that land situate in West Perth and known as the West Perth Work Release Hostel being the land more particularly delineated and coloured green on Public Works Plan No. P.W.D. WA 48517-21 and all buildings and premises erected or standing on that land to be a gaol.

Given under my hand and the Public Seal of the said State, at Perth, this 14th day of August, 1974.

By His Excellency's Command,

M. E. STEPHENS, Chief Secretary.

GOD SAVE THE QUEEN !!!

Western Australian Marine Act, 1948-1973. PROCLAMATION

WESTERN AUSTRALIA,
To Wit:
H. I. EDWARDS,
Governor.
[L.S.]

Excellenty Air Commodore Hughie Idwal
JEdwards, Victoria Cross, Companion of the Most
Honourable Order of the Bath, Companion of the
Distinguished Service Order, Officer of the Most
Excellent Order of the British Empire, Distinguished Flying Cross, Governor in and over the
State of Western Australia and its Dependencies
in the Commonwealth of Australia.

WHEREAS it is provided (inter alia) by section 99 of the Western Australian Marine Act, 1948-1973, that there is conferred upon such Local Courts as may be proclaimed by the Governor for the purpose, jurisdiction to hear and determine inquiries,

appeals and references under the Act; and that a Local Court exercising the jurisdiction shall be a court of record, and be called a Court of Marine Inquiry; and whereas it appears to me, the Governor, that the Local Court sitting at Geraldton should be a Court proclaimed for the purposes of that section: Now, therefore, I, the Governor, acting with the advice and consent of the Executive Council and in exercise of the powers conferred by that section, do hereby proclaim the Local Court sitting at Geraldton to be a Local Court for the purpose of having and exercising the jurisdiction conferred on Local Courts by section 99 of the Act.

Given under my hand and the Public Seal of the said State, at Perth, this 14th day of August, 1974.

By His Excellency's Command.

D. H. O'NEIL. Minister for Works.

GOD SAVE THE QUEEN !!!

Land Act, 1933-1972.

PROCLAMATION

WESTERN AUSTRALIA, By His Excellency Air Commodore Hughle Idwal To Wit:
H. I. EDWARDS,
Governor.
[L.S.]
Governor.
[L.S.]
Excellent Order of the Bath, Companion of the Distinguished Service Order, Officer of the Most Excellent Order of the British Empire, Distinguished Flying Cross, Governor in and over the State of Western Australia and its Dependencies in the Commonwealth of Australia.

Corres. 3674/55, V.2.

WHEREAS by section 31 of the Land Act, 1933-1972, the Governor may by Proclamation and subject to such conditions as may be expressed therein, classify as of Class A any lands of the Crown reserved to Her Majesty for any of the purposes specified in the said section; and whereas it is deemed expedient that the addition to Class "A" Reserve No. 24309 for the purpose of "Recreation and Camping" as described hereunder, should be classified as of Class A: Now, therefore I. the classified as of Class A: Now, therefore, I, the

Governor with the advice of Executive Council do by this my Proclamation classify as of Class A the land described hereunder.

Given under my hand and the Public Seal of the said State, at Perth, this 14th day of August, 1974.

By His Excellency's Command,

K. A. RIDGE, Minister for Lands.

GOD SAVE THE QUEEN !!!

Schedule,

All that portion shown hachured red on Lands and Surveys Miscellaneous Plan 722 and containing an area of about 11.5411 hectares. (Plan: F153-4 (Cockburn Road, Kwinana).)

Land Act, 1933-1972.

PROCLAMATION

WESTERN AUSTRALIA, By His Excellency Air Commodore Hughie Idwal Edwards, Victoria Cross, Companion of the Most Honourable Order of the Bath, Companion of the Distinguished Service Order, Officer of the Most Excellent Order of the British Empire, Distinguished Flying Cross, Governor in and over the State of Western Australia and its Dependencies in the Commonwealth of Australia.

Corres. 3674/55, V.2.

WHEREAS by section 31 of the Land Act, 1933-1972, the Governor may by Proclamation and subject to such conditions as may be expressed therein, classify as of Class A any lands of the Crown reserved to Her Majesty for any of the purposes served to Her Majesty for any of the purposes specified in the said section; and whereas it is deemed expedient that the addition to Class "A" Reserve No. 24308 for the purpose of "Recreation and Camping" as described hereunder, should be classified as of Class A: Now, therefore, I, the Governor with the advice of Executive Council do by this my Proclamation classify as of Class A the land described hereunder. the land described hereunder.

Given under my hand and the Public Seal of the said State, at Perth, this 14th day of August, 1974.

By His Excellency's Command,

K. A. RIDGE, Minister for Lands.

GOD SAVE THE QUEEN !!!

Schedule.

All that portion shown hachured red on Lands and Surveys Miscellaneous Plan 723 and containing an area of about 1.8945 hectares. (Plan F185-4 (Cockburn Road, Kwinana).)

Land Act, 1933-1972.

PROCLAMATION

WESTERN AUSTRALIA, To Wit:
H. I. EDWARDS,
Governor.
[L.S.]

By His Excellency Air Commodore Hughie Idwal
JEdwards, Victoria Cross, Companion of the Most
Honourable Order of the Bath, Companion of the
Distinguished Service Order, Officer of the Most
Excellent Order of the British Empire, Distinguished Flying Cross, Governor in and over the
State of Western Australia and its Dependencies
in the Commonwealth of Australia.

Corres. 272/62.

WHEREAS by section 31 of the Land Act, 1933-1972, the Governor may by Proclamation and subject to such conditions as may be expressed therein, classify as of Class A any lands of the Crown reserved to Her Majesty for any of the purposes specified in the said section; and whereas it is deemed expedient that the addition to Class "A" Reserve No. 26247 for the purpose of "National Park" as described hereunder, should be classified as of Class A: Now, therefore, I, the Governor with the advice of Executive Council do by this my Proclamation classify as of Class A the land described hereunder.

Given under my hand and the Public Seal of the said State, at Perth, this 14th day of August, 1974.

By His Excellency's Command,

K. A. RIDGE, Minister for Lands.

GOD SAVE THE QUEEN !!

Schedule.

Canning Location 2604 containing an area of 1.0110 hectares. (Plan M242-4 (near Nelson Crescent, Lesmurdie).)

Land Act, 1933-1972.

PROCLAMATION

(Resumption)

WESTERN AUSTRALIA,
To Wit:
H. I. EDWARDS,
Governor.
[L.S.]

By His Excellency Air Commodore Hughie Idwal
JEdwards, Victoria Cross, Companion of the Most
Honourable Order of the Bath, Companion of the
Distinguished Service Order, Officer of the Most
Excellent Order of the British Empire, Distinguished Flying Cross, Governor in and over the
State of Western Australia and its Dependencies
in the Commonwealth of Australia.

Corres. 2993/70.

WHEREAS by section 109 of the Land Act, 1933-1972, the Governor may resume, for any purpose as in the public interest he may think fit, any portion of land held as a Pastoral Lease: And whereas Leases 3114/483, 3114/604 and 3114/635 described in the schedule hereto should be resumed for the purpose of road: Now, therefore, I, the Governor with the advice and consent of the Executive Council de by this are purposential resume portion of cil do by this my proclamation resume portion of Pastoral Leases 3114/483, 3114/604 and 3114/635 for the purpose aforesaid.

Given under my hand and the Public Seal of the said State at Perth, this 31st day of July, 1974.

By His Excellency's Command,

K. A. RIDGE. Minister for Lands.

GOD SAVE THE QUEEN !!!

Schedule.

That portion of Pastoral Lease No's 3114/483, 3114/604 and 3114/635 containing about 550 hectares, 291 hectares and 337 hectares respectively as delineated and coloured red on Miscellaneous Plan 470. (Public Plans Munro and Lagrange 1:250,000.)

Public and Bank Holidays Act, 1972.

PROCLAMATION

WESTERN AUSTRALIA, By His Excellency Air Commodore Hughie Idwal To Wit:
H. I. EDWARDS,
Governor.
[L.S.]
Governor.
[L.S.]
Excellent Order of the Bath, Companion of the Distinguished Service Order, Officer of the Most Excellent Order of the British Empire, Distinguished Flying Cross, Governor in and over the State of Western Australia and its Dependencies in the Commonwealth of Australia.

PURSUANT to the provisions of paragraph (a) of subsection (1) of section 7 of the Public and Bank Holidays Act, 1972, I, the Governor acting with the advice and consent of the Executive Council, do hereby appoint the day specified in the first column

of the schedule below to be a bank holiday within the district or locality shown opposite in the second

Given under my hand and the Public Seal of the said State, at Perth, this 14th day of August, 1974.

By His Excellency's Command,

W. L. GRAYDEN. Minister for Labour and Industry.

GOD SAVE THE QUEEN !!!

Schedule.

Column 1 (Appointed day)

Column 2 (Townsite)

27th August, 1974 4th September, 1974 11th September, 1974 12th September, 1974 4th October, 1974

Geraldton Morawa Moora Dalwallinu Narrogin

Education Act Amendment Act (No. 3), 1972. PROCLAMATION

WESTERN AUSTRALIA, By His Excellency Air Commodore Hughie Idwal Jedwards, Victoria Cross, Companion of the Most Honourable Order of the Bath, Companion of the Distinguished Service Order, Officer of the Most Excellent Order of the British Empire, Distinguished Flying Cross, Governor in and over the State of Western Australia and its Dependencies in the Commonwealth of Australia.

WHEREAS it is enacted by section 2 of the Education Act Amendment Act (No. 3), 1972 that the Act shall come into operation on a date to be fixed by proclamation: Now, therefore, I, the Governor, actcouncil, do hereby fix the day on which this proclamation is published in the Government Gazette as the date on which the Education Act Amendment Act (No. 3), 1972, shall come into operation.

Given under my hand and the Public Seal of the said State, at Perth, this 14th day of August, 1974.

By His Excellency's Command,

G. C. MacKINNON, Minister for Education.

GOD SAVE THE QUEEN !!!

AT a Meeting of the Executive Council held in the Executive Council Chambers, at Perth, this 31st day of July, 1974, the following Order in Council was authorised to be issued:-

Local Government Act, 1960-1973. ORDER IN COUNCIL.

L. & S. Corres. 2993/70.

WHEREAS by section 288 of the Local Government Act, 1960-1973, it shall be lawful for the Governor, on request by a Council of a Municipal District, by Order published in the Government Gazette to declare any lands reserved or acquired for use by the public or used by the public as a street, way, public place, bridge or thoroughfare, under the care, control, and management of the Council, or lands comprised in a private street, constructed and maintained to the satisfaction of the Council, or lands comprised in a private street of which the public has had uninterrupted use for of which the public has had uninterrupted use for a period of not less than ten years, as a public street and if the Council thinks fit, that the Governor shall declare the width of the carriageway and footpaths of the public street; and whereas the Shire of Broome has requested that certain lands named and described in the schedule heremoter which have been reserved for a street within under, which have been reserved for a street within its municipal district be declared a public street: Now, therefore, His Excellency the Governor by and with the advice and consent of the Executive Council, doth hereby declare the said lands to be a public street, and such land shall, from the date of this Order, be absolutely dedicated to the public as a street within the meaning of any law now or hereafter in force.

F. P. KNIGHT, Clerk of the Council.

Schedule.

Road No. 15214 (Great Northern Highway): A strip of land 100.58 metres wide commencing at the 245 mile peg within Pastoral Lease 3114/483 and extending as shown coloured red on Lands and Surveys Miscellaneous Plan 470 northward through the said lease and Pastoral Leases 3114/604 and 3114/635 to terminate within the lastmentioned Lease. (Public Plans Munro and Lagrange 1:250,000.)

AT a Meeting of the Executive Council held in the Executive Council Chamber, at Perth, this 14th day of August, 1974, the following Orders in Council were authorised to be issued:—

Child Welfare Act, 1947-1972.

ORDER IN COUNCIL.

WHEREAS by section 19(2)(a) of the Child Welfare Act, 1947-1972, it is provided that the Governor may appoint such persons, male or female, as he may think fit, to be members of any particular Children's Court and may determine the respective seniorities of such members; and whereas by section 19(1)(b)(ii) of the said Act the Governor may amend, vary or revoke any such appointment: Now, therefore, His Excellency the Governor by and with the advice and consent of the Executive Council doth hereby appoint the persons named in the Schedule attached hereto to be Members of the Children's Court at the place mentioned.

> F. P. KNIGHT, Clerk of the Council.

Schedule.

Collie: Mervyn Philip Bevan, Thelma Margaret Johnston, Reginald Leslie Smith and Harold William Williams.

Child Welfare Act, 1947-1972. ORDER IN COUNCIL.

WHEREAS by section 19(2)(a) of the Child Welfare Act, 1947-1972, it is provided that the Governor may appoint such persons, male or female, as he may think fit, to be members of any particular Children's Court and may determine the respective seniorities of such members; and whereas by section 19(1)(b)(ii) of the said Act the Governor may amend, vary or revoke any such appointment: Now, therefore, His Excellency the Governor by and with the advice and consent of the Executive Council doth hereby appoint the persons named in the Schedule attached hereto to be Members of the Children's Court at the place mentioned.

F. P. KNIGHT, Clerk of the Council.

Schedule.

Derby: Douglas Patrick D'Antoine, Colin Charles Webber, Joseph Bernardus Kelderman, Robert Archibald Skuthorpe and William John Loane.

Child Welfare Act, 1947-1972. ORDER IN COUNCIL.

WHEREAS by section 19(2)(a) of the Child Welwhereas by section 19(2)(a) of the Child Welfare Act, 1947-1972, it is provided that the Governor may appoint such persons, male or female, as he may think fit, to be members of any particular Children's Court and may determine the respective seniorities of such members; and whereas by section 19(1)(b)(ii) of the said Act the Governor may amend, vary or revoke any such appointment: Now, therefore, His Excellency the Governor by and with the advice and consent of Governor by and with the advice and consent of the Executive Council doth hereby appoint Adele June Jensen as a Member of the Children's Court at Dampier and doth hereby revoke the appointment of Adele June Jensen as a Member of the Children's Court at Tom Price.

F. P. KNIGHT, Clerk of the Council.

Child Welfare Act, 1947-1972. ORDER IN COUNCIL.

WHEREAS by section 19(2)(a) of the Child Welfare Act, 1947-1972, it is provided that the Governor may appoint such persons, male or female, as he may think fit, to be members of any particular Children's Court and may determine the respective seniorities of such members; and whereas by section 19(1)(b)(ii) of the said Act the Governor may amend, vary or revoke any such appointment: Now, therefore, His Excellency the Governor by and with the advice and consent of the Executive Council doth hereby appoint Margaret Wort as a Member of the Children's Court at Paraburdoo.

F. P. KNIGHT, Clerk of the Council.

Child Welfare Act, 1947-1972. ORDER IN COUNCIL.

WHEREAS by section 19(2)(a) of the Child Welfare Act, 1947-1972, it is provided that the Governor may appoint such persons, male or female, as he may think fit, to be members of any particular Children's Court and may determine the respective seniorities of such members; and whereas by section 19(1)(b)(ii) of the said Act the Governor may amend, vary or revoke any such appointment: Now, therefore, His Excellency the Governor by and with the advice and consent of the Executive Council doth hereby appoint the persons named in the Schedule hereto to be Members of the Children's Court at the place mentioned.

F. P. KNIGHT, Clerk of the Council.

Schedule.

Port Hedland: Robert Clifford Cottier and John Brown McDonald.

Poisons Act, 1964-1970. ORDER IN COUNCIL.

P.H.D. 398/74; Ex. Co. 2307.

WHEREAS by section 21 of the Poisons Act, 1964-1970, it is provided, inter alia, that the Governor may from time to time by Order in Council, amend any of the Schedules referred to in section 20 of that Act by the transference of any substance from any Schedule to any other Schedule; and whereas it is now expedient to transfer a substance from the Seventh Schedule to the Fourth Schedule: Now, therefore, His Excellency the Governor, acting with the advice and consent of the Executive Council, and in exercise of the powers under section 21 of the Poisons Act, 1964-1970, doth hereby amend the Fourth Schedule and Seventh Schedule by the transfer of the substance L-DOPA from the Seventh Schedule to the Fourth Schedule to the Act so that it appears immediately under the substance LAUDEXIUM METHYL SULPHATE.

F. P. KNIGHT, Clerk of the Council.

Land Act, 1933-1972. ORDERS IN COUNCIL.

WHEREAS by section 33 of the Land Act, 1933-1972, it is made lawful for the Governor to direct that any Reserve shall vest in and be held by any Municipality, Body Corporate, or other person or persons to be named in the Order, in trust for any of the purposes set forth in section 29 of the said Act, or for the like or other public purposes to be specified in such Order and with power of subleasing; and whereas it is deemed expedient, as follows:—

Corres. 7062/04, V2.—That Class "A" Reserve No. 9633 should vest in and be held by the Shire of Mandurah in trust for the purpose of "Recreation".

(The previous Order in Council dated 12th January 1954, is hereby superseded.)

Corres. 609/14.—That Reserve No. 32191 should vest in and be held by the Shire of Dalwallinu in trust for the purpose of "Club, Club Premises and Staff Residence".

(The previous Order in Council dated $25 \mathrm{th}$ July, 1973 is hereby superseded.)

Corres. 2293/73.—That Reserve No. 32685 should vest in and be held by the Shire of Dalwallinu in trust for the purpose of "Kindergarten".

Now, therefore, His Excellency the Governor, by and with the advice and consent of the Executive Council, doth hereby direct that the beforementioned Reserves shall vest in and be held by the abovementioned bodies, in trust for the purposes aforesaid, with power to the said bodies, subject to the approval in writing of the Minister for Lands being first obtained, to lease the whole or any portion of the said Reserves for any term not exceeding 21 years from the date of the lease subject nevertheless to the powers reserved to him by section 37 of the said Act.

F. P. KNIGHT, Clerk of the Council.

Land Act, 1933-1972. ORDER IN COUNCIL.

Corres. 4335/52.

WHEREAS by section 33 of the Land Act, 1933-1972, it is made lawful for the Governor to direct that any Reserve shall vest in and be held by any Municipality, Body Corporate, or other person or persons to be named in the Order, in trust for any of the purposes set forth in section 29 of the said Act, or for the like or other public purposes to be specified in such Order and with power of subleasing; and whereas it is deemed expedient that Reserve No. 32805 should vest in and be held by the Western Australian Tertiary Education Commission in trust for the purpose of "Advanced Education Centre": Now, therefore, His Excellency the Governor, by and with the advice and consent of the Executive Council, doth hereby direct that the beformentioned Reserve shall vest in and be held by the Western Australian Tertiary Education Centre" with Power to the said Western Australian Tertiary Education Centre" with Power to the said Western Australian Tertiary Education Commission to lease the whole or any portion of the said reserve for any term not exceeding 21 years from the date of the lease subject nevertheless to the powers reserved to him by section 37 of the said Act.

F. P. KNIGHT, Clerk of the Council.

Land Act, 1933-1972. ORDER IN COUNCIL.

Corres. 3985/53.

WHEREAS by section 33 of the Land Act, 1933-1972, it is made lawful for the Governor to direct that any Reserve shall vest in and be held by any Muncipality, Body Corporate, or other person or persons to be named in the Order, in trust for any of the purposes set forth in section 29 of the said Act, or for the like or other public purposes to be specified in such Order and with power of subleasing; and whereas it is deemed expedient that Reserve No. 24041 should vest in and be held by the Minister for Works in trust for the purpose of "Harbour Purposes: Now, therefore, His Excellency the Governor, by and with the advice and consent of the Executive Council, doth hereby direct that the beforementioned Reserve shall vest in and be held by the Minister for Works in trust for "Harbour Purposes" with power to the said Minister for Works to lease the whole or any portion of the said Reserve for any term not exceeding 50 years from the date of the lease subject nevertheless to the powers reserved to him by section 37 of the said Act.

(The previous Order in Council dated 13th August, 1969 is hereby superseded.)

F. P. KNIGHT, Clerk of the Council. Land Act, 1933-1972. ORDER IN COUNCIL.

Corres. 6329/07, V.3.

WHEREAS by section 33 of the Land Act, 1933-1972, it is made lawful for the Governor to direct that any Reserve shall vest in and be held by any Municipality, Body Corporate, or other person or persons to be named in the Order, in trust for any of the purposes set forth in section 29 of the said Act, or for the like or other public purposes to be specified in such Order and with power of subleasing; and whereas it is deemed expedient that Reserve No. 29082 should vest in and be held by the Port Hedland Port Authority in trust for the purpose of "Harbour and Port purposes and other purposes ancillary thereto or in connection therewith" but subject to—

- (i) the lease dated the 26th day of March, 1969, of Port Hedland Lot 1393 (as delienated and shown on Lands and Surveys Department Original Plan 10762), and the licences therein mentioned granted by the Minister for Works (in whom that lot and licensed land was then vested under section 33 of the said Act) to Leslie Salt Co. under and pursuant to the provisions of the Leslie Solar Salt Agreement Act, 1966; and
- (ii) to the provisions of the Leslie Solar Salt Industry Agreement Act, 1966.

Now, therefore, His Excellency the Governor, by and with the advice and consent of the Executive Council, doth hereby direct that the beforementioned Reserve shall vest in and be held by Port Hedland Port Authority in trust for the purpose of "Harbour and Port purposes and other purposes ancillary thereto or in connection therewith" but subject to—

- (i) the Lease dated the 26th day of March, 1969, of Port Hedland Lot 1393 (as delineated and shown on Lands and Surveys Department Original Plan 10762), and the licenses therein mentioned granted by the Minister for Works (in whom that lot and licensed land was then vested under section 33 of the said Land Act) to Leslie Salt Co. under and pursuant to the provisions of the Leslie Solar Salt Agreement Act, 1966; and
- (ii) to the provisions of the Leslie Solar Salt Industry Agreement Act, 1966;

and subject thereto with power to the said authority to lease that Reserve or any portion thereof subject to and in accordance with the provisions of the Port Hedland Port Authority Act, 1970 (as amended from time to time) subject nevertheless to the powers reserved to him by section 37 of the said Land Act. (The previous Order in Council dated 11th September, 1973, is hereby revoked).

F. P. KNIGHT, Clerk of the Council.

Land Act, 1933-1972.
ORDER IN COUNCIL.

Corres. 2972/72.

WHEREAS by section 33 of the Land Act, 1933-1972, it is inter alia, made lawful for the Governor by Order in Council, to direct that any land reserved pursuant to the provisions of this Act shall be granted in fee simple to any person (as defined in the said section) subject to the condition that the person shall not lease or mortgage the whole or any part of the land without the consent of the Governor and subject to such other conditions and limitations as the Governor shall deem necessary to ensure that the land is used for the purpose for which the land is reserved as aforesaid; and whereas it is deemed expedient that Reserve No. 32315 (North Beach Lots 555, 557 and 558) should, subject as aforesaid by granted in fee simple to the Perth Congregation of Jehovah's Witnesses Incorporated to be held in trust for "Church Site (Jehovah's Witness)": Now, there-

for, His Excellency the Governor by and with the advice and consent of the Executive Council doth hereby direct that the beforementioned reserve shall be granted in fee simple to the aforesaid body, to be held in trust for the aforesaid purpose, subject to the condition that the land shall not be leased or mortgaged in whole or in part without the consent of the Governor.

F. P. KNIGHT, Clerk of the Council.

Land Act, 1933-1972. ORDERS IN COUNCIL.

WHEREAS by section 33 of the Land Act, 1933-1972, it is made lawful for the Governor to direct that any Reserve shall vest in and be held by any Municipality, Body Corporate, or other person or persons to be named in the order in trust for the like or other public purposes to be specified in such order; and whereas it is deemed expedient, as follows:—

Corres. 1229/01.—That Reserve No. 539 should vest in and be held by the Shire of Gingin in trust for the purpose of "Water and Stopping Place".

Corres. 1124/87.—That Reserve No. 1224 should vest in and be held by the Shire of Gingin in trust for the purpose of "Camping".

Corres. 3117/08.—That Reserve No. 7955 should vest in and be held by the Town of Kalgoorlie in trust for the purpose of "Senior Citizens Centre".

Corres. 8423/05.—That Reserve No. 9892 should vest in and be held by the Minister of Water Supply, Sewerage and Drainage in trust for the purpose of "Water".

Corres. 4879/06.—That Reserve No. 10341 should vest in and be held by the Shire of West Arthur in trust for the purpose of "Recreation".

Corres. 3213/93.—That Reserve No. 11697 should vest in and be held by the Shire of Gingin in trust for the purpose of "Water".

Corres. 2378/11.—That Reserve No. 13343 should vest in and be held by the Shire of Narrogin in trust for the purpose of "Gravel".

Corres. 733/26.—That Reserve No. 20020 should vest in and be held by the Shire of Narrogin in trust for the purpose of "Gravel".

Corres. 1088/33.—That Reserve No. 21066 should vest in and be held by the Shire of Narrogin in trust for the purpose of "Gravel".

Corres. 2275/69.—That Reserve No. 29907 should vest in and be held by the Shire of Narrogin in trust for the purpose of "Quarry (Gravel)".

Corres. 2862/69.—That Reserve No. 30973 should vest in and be held by the City of Stirling in trust for the purpose of "Public Recreation".

Corres. 581/98.—That Reserve No. 31717 should vest in and be held by the Shire of Coolgardie in trust for the purpose of "Rubbish Depot Site".

Corres. 1579/72.—That Reserve No. 31789 should vest in and be held by the City of Stirling, in trust for the purpose of "Public Recreation".

Corres. 524/72.—That Reserve No. 31919 should vest in and be held by the Shire of Boulder in trust for the purpose of "Municipal Purposes".

Corres. 716/67.—That Reserve No. 31933 should vest in and be held by the City of Stirling in trust for the purpose of "Public Recreation".

Corres. 4295/69.—That Reserve No. 32144 should vest in and be held by the Shire of Roebourne in trust for the purpose of "Tree Nursery".

Corres. 1323/73.—That Reserve No. 32388 should vest in and be held by the City of Stirling in trust for the purpose of "Public Recreation".

Corres. 2037/71.—That Reserve No. 32532 should vest in and be held by the Shire of Wanneroo in trust for the purpose of "Public Recreation".

Corres. 1064/71.—That Reserve No. 32567 should vest in and be held by the Shire of Wanneroo in trust for the purpose of "Public Recreation".

Corres. 2473/70.—That Reserve No. 32575 should vest in and be held by the Shire of Wanneroo in trust for the purpose of "Public Recreation".

Corres. 1837/74.—That Reserve No. 32594 should vest in and be held by the Shire of Boulder in trust for the purpose of "Park and Civil Defence".

Corres. 4076/68.—That Reserve No. 32656 should vest in and be held by the Shire of Rockingham in trust for the purpose of "Public Recreation".

Corres. 433/73.—That Reserve No. 32791 should vest in and be held by The Agriculture Protection Board of Western Australia in trust for the purpose of "Chemical Store (Agriculture Protection Board)".

Corres. 2169/74.—That Reserve No. 32799 should vest in and be held by the Minister of Water Supply, Sewerage and Drainage in trust for the purpose of "Water Supply Depot".

Corres. 858/73.—That Reserve No. 32809 should vest in and be held by the Town of Kalgoorlie in trust for the purpose of "Recreation".

Now, therefore, His Excellency the Governor, by and with the advice and consent of the Executive Council, doth hereby direct that the beforementioned Reserves shall vest in and be held by the abovementioned bodies, in trust for the purposes aforesaid, subject nevertheless to the powers reserved to him by section 37 of the said Act.

F. P. KNIGHT, Clerk of the Council.

Forests Act, 1918. ORDER IN COUNCIL.

Forests 182/69; Lands 1591/39.

WHEREAS by the Forests Act, 1918, it is provided that the Governor may by Order in Council dedicate any Crown lands as State Forests within the meaning and for the purpose of that Act: Now, therefore, His Excellency the Governor with the advice and consent of the Executive Council doth hereby dedicate the area described in the schedule hereto as an addition to State Forest No. 24 within the meaning and for the purposes of the said Act.

F. P. KNIGHT, Clerk of the Council.

Schedule.

The area of 2.0234 hectares, formerly Reserve No. 6062. (Public Plan Collie 40, Sheet 2.)

(The notice which appeared in the Government Gazette dated 26th July, 1974, is hereby superseded).

Public Works Act, 1902-1972. Northampton Hospital. ORDER IN COUNCIL.

P.W. 958/74.

IN pursuance of the powers confirmed in section 11 of the Public Works Act, 1902-1972, His Excellency the Governor acting by and with the advice of the Executive Council doth hereby authorise the Hon. Minister for Works to undertake, construct or provide Northampton Hospital on the land coloured green on PWD.WA 48660 which may be inspected at the office of the Minister for Works, Perth.

F. F. KNIGHT, Clerk of the Council.

Country Areas Water Supply Act, 1947-1964.

Abolition of Lake Grace Country Water Area and Extension of Great Southern Towns Country Water Area.

ORDER IN COUNCIL.

P.W.W.S. 1175/69.

UNDER section 8 of the Country Areas Water Supply Act, 1947-1964, the Country Water Area constituted, defined and now subsisting as a Country Water Area under and for the purpose of that Act under the name or designation shown in the First Schedule hereunder of this Order is hereby abolished.

Whereas it is enacted by section 8 of the Country Areas Water Supply Act, 1947-1964, that the Governor may, by Order in Council alter or extend the boundaries of a Country Water Area: Now, therefore, His Excellency the Governor, by and with the consent of the Executive Council, doth hereby extend the boundaries of the Great Southern Towns Country Water Area as presently constituted, so as to include in that water area the portion of the State defined in the Second Schedule hereunder.

F. P. KNIGHT, Clerk of the Council.

First Schedule.

Abolition of Lake Grace Country Water Area.

Lake Grace Country Water Area as originally constituted and defined by Order in Council published in the Government Gazette dated 18th January 1957 and as amended by subsequent Orders in Council published in the Government Gazettes dated 14th March 1958 and 12th September 1969 as shown bordered in brown and marked A on Plan P.W.D., W.A. 48579-1-1.

Second Schedule.

Extension of Great Southern Towns Country Water Area.

All that portion of land bounded by lines starting at the northeastern corner of Williams Location 10206, a point on the present boundary of the Great Southern Towns Country Water Area and extending southerly along the eastern boundary of that location to the prolongation westerly of the northern boundary of Location 14944; thence easterly to and easterly and southerly along boundaries of that location to the northern boundary of Location 13391; thence easterly and southerly along boundaries of that location and southerly along the eastern boundary of Location 15011 northernmost northwestern corner of Location 15014; thence easterly and generally southerly along boundaries of that Location and generally southerly along the western side of Boad Number southerly along the western side of Road Number 7307 to the prolongation westerly of the northern boundary of Location 10985; thence easterly to and easterly, southerly and generally westerly along boundaries of that location to the prolongation northerly of the eastern boundary of Location 10983 (Reserve 23881); thence southerly to and along that boundary and southerly and westerly along boundaries of Location 10988 to the prolongation northerly of the western boundary of Location 10993; thence southerly to and along that boundary and the western boundary of Location 9501 and onward to a northern boundary of the northeastern severance of Location 12627; thence southeasterly and southerly along boundaries of that severance and onward to the northwestern corner of Location 13167; thence southerly along the western boundary of that location and onward to the northern boundary of Location 13032; thence easterly and southerly along boundaries of that location to the prolongation westerly of the southern boundary of Location 12939; thence easterly to and along that boundary to the pro-longation northerly of the western boundary of Location 12930; thence southerly to and along that boundary to a northern boundary of Location 13975; thence westerly along that boundary and onward to the northeastern corner of Location 13165; thence southerly, westerly, again southerly and again westerly along boundaries of that location to the prolongation northwesterly of the northernmost northeastern boundary of Location 12722 (Reserve 18384); thence southeasterly to and generally southeasterly along boundaries of that location to the northern corner of Location 15546; thence generally southeasterly and gener-ally westerly along boundaries of that location to a southern boundary of Location 12722 aforesaid; thence generally westerly along boundaries of that location and onward to the southeastern boundary

of Location 12790; thence southwesterly, westerly and northerly along boundaries of that location to the northeastern corner of Location 12022; thence westerly along the northern boundary of that location to its northwestern corner; thence northwest-erly to the southeastern corner of Location 14146; thence westerly along the southern boundary of that location and onward to the prolongation southerly of the northernmost eastern boundary of southerly of the northernmost eastern boundary of Location 9747; thence northerly to and along that boundary and onward to the northern side of Road Number 8424; thence westerly along that side and onward to the southernmost southeastern corner of Location 11879; thence westerly and generally northeasterly along southern and northwestern boundaries of that location to the southwestern corner of Location 8984; thence generally western corner of Location 8984; thence generally northerly along western boundaries of that location and Location 10154 and onward to the southernmost southwestern corner of Location 10158; thence generally northwesterly along the southernmost southwestern boundaries of that location and northerly along its western boundary to the south-western corner of Location 10159; thence northerly along the western boundaries of that location and Locations 10161 to 10163 inclusive to the prolongation easterly of the easternmost southern boundary of Location 10170; thence westerly to and along that boundary and onward to and along the westernmost southern boundary of that location to the eastern side of Road Number 9528; thence generally northerly along that side and onward to the southern boundary of Location 12516; thence westerly and northerly along boundaries of that location to the westernmost southern boundary of Location 12933; thence westerly along that boundary to the southernmost southeastern corner of Location 15078; thence westerly, northerly, again westerly, again northerly and easterly along boundaries of that location to the southwestern corner of Location 15018; thence northerly along the western boundary of that location and onward to the southeastern corner of Location 15101; thence westerly and northerly along boundaries of that location to the southern boundary of Location 14973; thence generally westerly along that boundary and the southern boundaries of Location 15431 to the southeastern corner of Location 15128; thence northerly along the eastern boundary of that location to the southeastern corner of Location 15102; thence westerly and northerly along boundaries of that location and northerly along western boundaries of Locations 14341 and 10104 to the northwestern corner of the last mentioned location, a point on the present boundary of the Great Southern Towns Country Water Area afore-said and thence generally easterly along that boundary to the starting point, as bordered in green and marked B on Plan P.W.D., W.A. 48579-1-1 and

Country Towns Sewerage Act, 1948-1967.

Sewerage—Mandurah—Reticulation Area No. 2B.

ORDER IN COUNCIL.

P.W.W.S. 320/74.

WHEREAS by the Country Towns Sewerage Act, 1948-1967, it is provided that before undertaking the construction of sewerage works the Minister shall submit plans, descriptions, books of reference and estimates of the proposed works to the Governor for approval; and that if they are approved the Governor may forthwith by Order in Council empower the Minister to undertake the construction of the proposed works: Now, therefore, His Excellency the Governor, with the advice of the Executive Council, hereby approves of the plans, descriptions, books of reference and estimates marked on Plan P.W.D. W.A. 48515-1-1 for the construction of Mandurah Sewerage Scheme—Reticulation Area No. 2B, which was duly submitted for approval, and hereby empowers the Minister to undertake the construction of the said works.

F. P. KNIGHT, Clerk of the Council. Country Towns Sewerage Act, 1948-1967. Sewerage—Mandurah—Extension to Health Services Centre.

ORDER IN COUNCIL.

P.W.W.S. 596/74.

HIS Excellency the Governor in Executive Council, acting pursuant to the powers conferred by the Country Towns Sewerage Act, 1948-1967, has been pleased to approve of the Minister for Water Supply, Sewerage and Drainage undertaking the construction of the works described in the schedule hereunder; and to exempt the works from the operations of sections 12, 13, 14, 15 and 16 of the Act.

F. P. KNIGHT, Clerk of the Council.

Schedule.

Description of the proposed works:

375 millimetres, 150 millimetres and 100 millimetres diameter reticulation pipe sewers with manholes and all other appurtenances connected therewith.

The locality in which the proposed works will be constructed:

Portion of the Shire of Mandurah south of Peel Street, between Ormsby Terrace and Mandurah Terrace.

The purposes for which the proposed works are to be constructed and the parts of the area intended to be sewered:

- 1. For the disposal of waste water and to connect premises to the main sewer.
- 2. The Health Services Centre situated on Location 2283; the Shire of Mandurah offices situated on Reserve 28472 being Location 2034 and the toilet and change rooms situated on "A" Class Reserve 9633 being Location 2047, as shown on Plan P.W.D., W.A. 48631-1-1.

Note: Construction of the proposed works on "A" Class Reserve 9633 is subject to satisfactory arrangements being made for occupation of the land.

Water Boards Act, 1904-1969.

Busselton Water Board—Proposed Loan of \$30 000.

ORDER IN COUNCIL.

P.W.W.S. 14/69.

WHEREAS by the Water Boards Act, 1904-1969, a Water Board may, with the approval of the Governor, borrow money for the construction of works for the storage, distribution and supply of water: Now, therefore, His Excellency the Governor, with the advice and consent of the Executive Council, hereby approves, under the provisions of section 113 of the Water Boards Act, 1904-1969, of the Busselton Water Board borrowing the sum of thirty thousand dollars (\$30 000) from the Commonwealth Savings Bank of Australia, repayable with interest by thirty (30) half-yearly instalments over a period of fifteen (15) years, with interest at a rate of eight point eight per cent (8.8%) per annum, for the purpose of financing the works referred to in Busselton Water Board Plan Loan No. 23 and approved by Order in Council on 18th June, 1974, and published in the Government Gazette on 21st June, 1974.

F. P. KNIGHT, Clerk of the Council.

Local Government Act, 1960-1973.

Shire of Northam.

Valuation and Rating.

ORDER IN COUNCIL.

L.G. 50/61.

HIS Excellency the Governor acting by and with the advice and consent of the Executive Council, pursuant to the powers conferred by subsection (8) of section 533 of the Local Government Act, 1960-1973, doth hereby Order that the Shire of Northam is authorised to adopt valuations assessed on the annual value of the rateable land in its district, particulars whereof are set forth in the schedule to this Order.

F. P. KNIGHT, Clerk of the Council.

Schedule.

Avon Location 5501. Avon Location 1678.

Metropolitan Water Supply, Sewerage and Drainage Act, 1909-1972.

Metropolitan Water Supply.

ORDER IN COUNCIL.

M.W.B. 825835/74.

WHEREAS by the Metropolitan Water Supply, Sewerage and Drainage Act, 1909-1972, it is provided that, subject to the provisions of the Act, the Metropolitan Water Supply, Sewerage and Drainage Board shall, with the approval of the Governor, have power to construct provide and extend Water Works, Sewerage Works and Metropolitan Main Drainage Works; and whereas the preliminary requirements of the said Act have been complied with and plans sections and estimates in respect of the works hereinafter mentioned have been submitted to and approved by the Governor in Council: Now, therefore, His Excellency the Governor by and with the advice and consent of the Executive Council, does hereby empower the Metropolitan Water Supply, Sewerage and Drainage Board to undertake the construction of the following works under the said Act, namely:—

Town of Canning-Bentley.

305 mm Feeder Main in Bungaree Road.

The construction of a three hundred and five millimetre water main about nine hundred and seventy-five metres in length—complete with valves and all other necessary apparatus, and shown on plan M.W.B. 12707.

This Order in Council shall take effect from the 23rd day of August, 1974.

F. P. KNIGHT, Clerk of the Executive Council.

COMMITTEE OF INQUIRY.

Premier's Department, Perth, 19th August, 1974.

IT is hereby notified for public information that His Excellency the Governor in Executive Council has appointed—

- (a) Gerald Keall, of Law Chambers, Cathedral Square, Perth, to be a member and the chairman;
- (b) George Strickland, of 85 Esplanade, South Perth, to be a member;
- (c) Ronald Francis Carroll, of 74 Burke Drive, Attadale to be a member;
- (d) Ernest Cosmo Manea, of 205 Spencer Street, Bunbury, to be a member; and
- (e) John Ronald Ewing, of State Taxation Department, Central Government Building St. George's Terrace, Perth, to be a member.

of a Committee of Inquiry to enquire into all forms of rates and taxes attached to land valuation and in particular to examine—

- (1) What are the anomalies of the present system of valuations used for—
 - (a) land taxes;
 - (b) metropolitan region improvement tax;
 - (c) local authority rating;
 - (d) water supply, sewerage and drainage rating?

- (2) Can the anomalies be rectified? If so, in what manner?
- (3) Examine and report on the advantages and disadvantages of—
 - (a) annual value base;
 - (b) unimproved value base,

for existing rates and taxes imposed.

- (4) What are the advantages and disadvantages of—
 - (a) a flat annual charge for each zoning of land;
 - (b) a rate or tax using as a base personal gross income of all occupiers of a residential unit and the gross income of occupiers of commercial and industrial properties?
- (5) Report on other alternative rating and taxes bases which could be used.
- (6) Recommend the use of the most appropriate base or bases to give the most equitable treatment of tax and ratepayers on the basis that those with the greatest resources should make the greatest contribution.
- (7) What system of applying a rate or tax to the base should be used for—
 - (a) land tax;
 - (b) metropolitan region improvement tax;
 - (c) local authority rating;
 - (d) water, sewerage and drainage rating?
- (8) Should a uniform scale of charges for water, sewerage and drainage be applied to the whole State? If so, is it a feasible proposition?
- (9) Examine and report on the heavy relative burden placed on initial developers and occupants of land and recommend any corrective action required.
- (10) Report on any other improved method by which the Government may raise revenue to meet the cost of administration, debt servicing, operating and maintenance expenses for essential services provided by State and local authorities.

F. P. KNIGHT, Acting Under Secretary.

Premier's Department, Perth, 23rd August, 1974.

IT is hereby notified for public information that His Excellency the Governor in Executive Council has:—

Approved of the following appointments to the Commission of the Peace for the State of Western Australia

Mrs. Phyllis Dorothea Hutchinson, of 67 Richardson Street, Boulder.

Nunzio Castiglione, of 2 Reen Street, St. James, and W.A. Italian Club (Inc.), 225 Fitzgerald Street, Perth.

Accepted the following resignations from the Commission of the Peace for the State of Western Australia.

Philip Alexas Gerick, of Meekatharra.

Jack Wiluna Howard, of Albion Downs Station, via Leonora.

EX OFFICIO JUSTICE OF THE PEACE.

IT is hereby notified for public information that Ian Gilbert Handcock of 28 Allen Street, East Fremantle, Mayor of the Town of East Fremantle, has been appointed under section 9 of the Justices Act, 1902-1972, to be a Justice of the Peace for the Fremantle Magisterial District during his term of office as Mayor of the Town of East Fremantle.

F. P. KNIGHT, Acting Under Secretary Premier's Department.

LAND AGENTS ACT, 1921.

Application for License in the First Instance.

To the Court of Petty Sessions at Perth:

I, WARREN JOHN LUCAS of 20 Dakin Street, Daglish, Business Manager, having attained the age of twenty-one years, hereby apply (on behalf of Roger Lucas Estates a firm of which I am a member) for a license to carry on the business of a land agent under the Land Agents Act, 1921. The principal place of business will be at 25 Roberts Street, Osborne Park, W.A. 6017.

Dated the 12th day of August, 1974.

W. J. LUCAS (Jnr.), Signature of Applicant.

Appointment of Hearing.

I hereby appoint the 24th day of September, 1974, at 2.15 o'clock in the afternoon as the time for the hearing of the foregoing application at the Court of Petty Sessions at Perth.

Dated the 12th day of August, 1974.

C. F. ROBERTS, Clerk of Petty Sessions.

Objection to the granting of the application may be served on the applicant and the Clerk of Petty Sessions at any time prior to seven days before the date appointed for the hearing.

LAND AGENTS ACT, 1921.

Application for License in the First Instance.

To the Court of Petty Sessions at Perth:

I, ROBERT JAMES ARMSTRONG, of 3 Gunbower Road, Mt. Pleasant, Estate Agent, having attained the age of twenty-one years, hereby apply on my behalf (on behalf of Raymond O. Jones Estate Agency a firm of which I am a member), for a license to carry on the business of a land agent under the Land Agents Act, 1921. The principal place of business will be at 1275 Albany Highway, Cannington.

Dated the 25th day of July, 1974.

R. J. ARMSTRONG, Signature of Applicant.

Appointment of Hearing.

I hereby appoint the 10th day of September, 1974, at 2.15 o'clock in the afternoon as the time for the hearing of the foregoing application at the Court of Petty Sessions at Perth.

Dated the 15th day of August, 1974.

C. F. ROBERTS, Clerk of Petty Sessions.

Objection to the granting of the application may be served on the applicant and the Clerk of Petty Sessions at any time prior to seven days before the date appointed for the hearing.

LAND AGENTS ACT, 1921.

Application for Transfer of a License.

To the Court of Petty Sessions at Perth:

I, RAYMOND OWEN JONES of 87 South Terrace, Como, hereby apply on behalf of a firm Raymond O. Jones Estate Agency, the partners of which are Raymond Owen Jones, Robert James Armstrong, Edward Sukys and Kevin Vincent Mackey, for the license currently issued to Raymond Owen Jones, on behalf of a firm Raymond O. Jones Estate Agency, to be transferred to me to carry on business as a Land agent at 1275 Albany Highway, Cannington.

Dated the 30th day of July, 1974.

R. O. JONES,
Signature of Applicant (Transferee).

I, Raymond Owen Jones concur in this application.

R. O. JONES, Signature of Transferor.

Appointment of Hearing.

I hereby appoint the 10th day of September. 1974, at 2.15 o'clock in the afternoon as the time for the hearing of the foregoing application at the Court of Petty Sessions at Perth.

Dated the 15th day of August, 1974.

C. F. ROBERTS, Clerk of Petty Sessions.

Objection to the granting of the license may be served on the applicant and the Clerk of Petty Sessions at any time prior to seven days before the date appointed for the hearing.

Public Service Board, Perth, 21st August, 1974.

THE following promotions have been approved:—
J. Palermo, Clerk C-IV, to be Clerk, C-II-1,
Audit Department, as from August 9, 1974.

- P. H. Jose, Clerk, C-II-2, Relieving Staff Branch, to be Clerk in Charge, C-II-3, Records Section, Clerical Branch, Chief Secretary's Department, as from August 9, 1974.
- R. A. Peers, District Registrar, C-II-5/6, Perth Registry Branch, Administrative Division, to be Deputy Registrar General, C-II-8, Administrative Division, Registrar General's Office, Chief Secretary's Department, as from July 19, 1974.
- R. A. Sheppard, Cashier Titles Office, C-II-2, Accounts Branch, to be Trust Officer Grade 3, C-II-3, Group Three Section, Trust Branch, Public Trust Office, Crown Law Department, as from July 5, 1974.
- P. J. Johnsen, Inspector Grade 3 Mandurah, G-VII-1/3, to be Inspector Grade 2, G-II-1, Fisheries Inspection Branch, Department of Fishieries and Fauna, as from July 12, 1974.
- J. G. Keenan, Private Secretary, C-II-5/6, Minister's Office, to be Export Marketing Officer, C-II-6/7, Export Marketing Section, Industries Branch, Division of Industries, Department of Industrial Development, as from July 26, 1974.
- D. K. Buttel, Clerk to Industrial Commissioner, C-II-3, Industrial Registrar's Office, to be Senior Clerk, C-II-4, Services Section, Clerical Branch, Department of Labour and Industry, as from April 12, 1974.
- I. F. Taylor, Graduate Assistant, C-II-2/3, Graduate Assistants' Branch, Public Service Board, to be Clerk, C-II-4, General Section, Clerical Branch, Department of Labour, as from August 16, 1974.
- L. M. White, Clerk, C-IV, Attached Branch, to be Complaints Officer, C-II-1, Consumer Protection Bureau, Department of Labour and Industry, as from April 19, 1974.
- R. C. Atkinson, Clerk, C-II-2, General Section, Accounts Branch, Treasury Department, to be Clerk, C-II-2/3, Organisation and Methods Branch, Metropolitan Water Board, as from May 24, 1974.
- T. R. F. Prestage, Engineer, Level 1, Irrigation and Drainage Branch, Engineering Division, Public Works Department, to be Engineer, Level 2, Construction Branch, Engineering Division, Metropolitan Water Board, as from June 7, 1974.
- S. Toohey, Clerk, C-II-1, Accounts Branch, Forests Department, to be Clerk, C-II-1, Hostels and Day Centres, Mental Health Services, as from July 26, 1974.
- B. M. Zilko, Assistant Branch Manager, C-II-5, Kalgoorlie Branch, State Government Insurance Office, to be Relieving Mining Registrar, C-II-3/4, Kalgoorlie, Outstations Branch, Department of Mines, as from August 9, 1974.
- D. J. Carrie, General Assistant, G-VII-1, Plan Records Section, Design Office, Public Works Department, to be General Assistant, G-VII-3, Stores Section, Police Department, as from August 9, 1974
- G. M. Barrodeen, Clerk Relieving, C-IV, Clerical Branch, Administrative Division, Department of Labour and Industry, to be Clerk Records, C-II-1, Clerical Section, Community Health Services, Public Health Department, as from July 19, 1974.

- D. G. Hancock, Graduate Assistant, C-II-2/3, Graduate Assistants' Branch, Public Service Board, to be Senior Clerk, C-II-4, Clerical Section, Community Health Services, Public Health Department, as from July 19, 1974.
- W. S. Coleman, Clerk, C-II-1, Clerical Section, Accounts Branch, Department of Lands and Sur-veys, to be Clerk, C-II-2, Industrial and Research Branch, Public Service Board, as from August 23, 1974.
- D. B. McInnes, Engineer, Level 1, Officers Attached, to be Engineer, Level 2, Executive Section, Planning Design and Investigation Branch, Engineering Division, Public Works Department, as from August 9, 1974.
- J. Griffiths, Planning Officer, Level 1, Development Control Section, Statutory Planning and Property Branch, to be Planning Officer, Level 2, Special Projects Section, Town Planning Department, as from May 10, 1974.
- THE following resignations have been accepted:-Name; Department; Date.

Haberley, C.; Education; 8/7/74. Lewis, P.; Lands and Surveys; 25/7/74. Wilkinson, G. R.; Medical; 8/8/74. Tas, C.; Motor Vehicles; 9/8/74. Newell, J. C. G.; Public Health; 23/8/74.

Newell, J. C. G.; Public Health; 23/8/74.
Robertson, M.; Public Health; 23/8/74.
Howson, L. M.; Public Works; 5/9/74.
Burke, K. L.; State Government Insurance Office; 8/8/74.
Currell, J. L.; State Government Insurance Office; 19/7/74.
Bowden, R. V.; State Housing Commission; 9/8/74

9/8/74.

McCarthy, R. W.; State Housing Commission; 12/9/74.

Davies, G.; Tourism; 16/8/74.

THE following retirements have been approved:-Meadley, G. R. W.; Agriculture; 12/11/74. Clarke, R. M.; Public Health; 23/7/74. Riley, W. A.; Public Health; 5/9/74.

following appointments have been confirmed:-

Name; Position; Department; Date. Chapman, Barry Ernest; Field Assistant, G-VI; Agriculture; 29/10/73.

Seah, Henry Kim Haut; Field Assistant, G-VI; Agriculture; 11/2/74.

Srdarev, Michael John; Inspector Grade 4, G-VII-1/2; Agriculture; 10/12/73. Ackland, Gary John; Clerk, C-IV; Audit;

22/2/74.

Bevans, Linda Sue; Comptometrist, C-V; Audit; 18/2/74.

Gianfrancesco, Gaetano; Clerk, C-IV; Audit;

13/2/74. Smith, John Pirie; Clerk, C-IV; Community Welfare; 16/1/74.

Drain, Rosemary Gaye; Clerical Assistant, C-VI; Crown Law; 14/1/74.

Klarich, John Anthony; Clerk, C-IV; Crown Law; 3/1/74.

McGregor, Kim Maxwell; Clerk, C-IV; Crown Law; 2/1/74

Law; 2/1/74.
Quinn, John Loftus David; Clerk, C-IV; Crown Law; 26/11/73.
Rand, Sherri Suzanne; Clerical Assistant, C-VI; Crown Law; 17/12/73.
Thomson, James Austin; Legal Officer Grade 2, Level 2; Crown Law; 30/1/73.
Angus, Maxwell James; Superintendent of Research, Level 2; Education; 1/10/73.
Catri, Ann Cynthia; Typist, C-V; Education; 10/12/73.
Duncan, Henry Francis; Superintendent of Technical Education, Level 2; Education; 11/10/73. 11/10/73.

Sailing, Debra Karen; Accounting Machinist, C-V; Education; 2/4/73. Limb, Christopher John; Senior Research

Officer, C-II-10; Fuel and Power Commission; 11/2/74.

Berryman, Margaret Gerarda Maria; Clerk Typist, C-V; Government Stores; 4/2/74. Hermans, Robert John; Clerk, C-IV; Government Stores; 21/1/74.

Owen, Dorothy Alice; Typist, C-V; Government Stores; 21/2/74.

Roberts, Alfred; Clerk, C-IV; Government Stores; 2/2/74.

Sewell, Kimberley Heath; Clerk, C-IV; Government Stores; 14/1/74.

Syme, Wayne John; Clerical Assistant, C-VI; Government Stores: 18/2/74.

Government Stores; 18/2/74.
Bullock, Peter James; Clerk, C-IV; Lands and

Surveys; 23/11/73.
Coppin, Ross; Examiner, Level 1; Lands and Surveys; 15/2/74.

Humphry, Karen Raylee; Typist, C-V; Lands and Surveys; 7/1/74. Robinson, Trevor Gordon; Examiner, Level 1;

Lands and Surveys; 15/2/74.

Lee, James Tee Beng; Clerk, C-IV; Medical; 21/2/74.

Stapleton, Arthur Thomas, Clerk, C-IV; Medical; 1/12/73.

Cai; 1/12/43.

Duncan, Elaine Janette; Welfare Officer, Level
1; Mental Health Services; 19/2/74.

Higgs, Peter Morris; Clerk, C-IV; Mental
Health Services; 19/2/74.

Hunter, Barry Glen; Psychologist Grade 2,
Level 1; Mental Health Services; 21/1/74.

Level 1; Mental Health Services; 21/1/74.
May, Francine Elizabeth; Psychologist Grade 2,
Level 1; Mental Health Services; 18/2/74.
Banting, Brett James; Clerk, C-IV; Metropolitan Water Board; 8/2/74.
Chang, David Shang Yu; Engineering Assistant
Grade 3, G-II-2/3; Metropolitan Water
Board; 14/12/73.
Glance Jeffery: Clerk C-IV: Metropolitan

Glance, Jeffery; Clerk, C-IV; Metropolitan Water Board; 18/2/74.

Vanderwal, Paul Adrian; Engineer, Level 1; Metropolitan Water Board; 29/1/74.

Dunne, Gerard; Clerical Assistant,

Mines; 4/2/74.

Hammett, Peter Henry John; Petroleum Engineer, Level 4; Mines; 7/1/74.

Ridley, Barry John; Cartographic Draftsman, Level 1; Mines; 15/2/74.
Brinkmann, Basil; M.D.L. Examiner, G-II-1;
Motor Vehicles; 26/10/73.
Parker, Stephen; Clerk, C-IV; Motor Vehicles;
1/12/73.

Polkinghorne, Jack; Vehicle Examiner, G-II-1; Motor Vehicles; 5/11/73. Wood, Peter John; Clerk, C-IV; Police;

Wood, Peter 21/1/74.

Rayner, Marilyn Gaye; Typist, C-V; Tourism; 11/12/73.

Brindley, Linda Louise; Dental Therapist, G-I; Public Health; 4/2/74.

Bordessa, Anne Dorothy; Laboratory Technologist, Level 1; Public Health; 14/1/74.

Dickinson, Jacqueline Mary; Laboratory Assis-

tant, G-X; Public Health; 20/9/73; Schofield, Catherine Louise; Laboratory At tendant, G-XIII; Public Health; 15/2/74.

tendant, G-XIII; Public Health; 15/2/74.

Jenkins, Colin George; Clerk, C-IV; Public Service Board; 18/2/74.

Boudville, Kevin William; Engineering Draftsman, Level 1; Public Works; 15/2/74.

Bourke, Sandra Margaret; Clerical Assistant, C-VI; Public Works; 18/2/74.

Elliss, Raymond John; Engineering Draftsman, Level 1: Public Works: 15/2/74

Elliss, Raymond John; Engineering Draftsman, Level 1; Public Works; 15/2/74.
Tucker, Lance Harold; Quantity Surveyor; Public Works; 15/2/74.
Van Der Mey, Alice Margareth; Typist, C-V; Public Works; 29/1/74.
Thiel, Uwe William; Clerk, C-IV; Registrar General's; 4/10/73.
Blackford, Peter Robert; Clerk, C-IV; State Government Insurance Office; 11/2/74.
Chave, Ronald Angus; Clerk, C-IV; State Government Insurance Office; 1/2/74. ernment Insurance Office; 1/2/74.

Kenworthy, John Harold; Assessor, G-II-4; State Government Insurance Office; State C 29/10/73. Office;

Penny, Warren Lindley; Clerk, C-IV; State

Government Insurance Office; 7/1/74.

Muir, Frederick Norman; Clerk, C-IV; State
Housing Commission; 19/2/74.

Young, Leslie Arthur; Clerk, C-IV; State Housing Commission; 21/2/74.

Korenew, Lana; Clerical Assistant, C-VI; State Taxation; 19/2/74.

Whiter, Patricia Ann; Typist, C-V; Tourism; 29/1/74.

Dwyer, Peter Leonard; Clerk, C-IV; Town Planning; 18/2/74.

Plaining, 102/14.
Polinelli, John William; Clerk, C-IV; Town Planning; 4/2/74.
Rayner, Mark Geoffrey; Cartographic Draftman, Level 1; Town Planning; 15/2/74.

Wildy, Marise Lee; Drafting Assistant, G-XI;

Town Planning; 18/2/74.
Ritson, Peter; Assistant Divisional Forest Officer, Level 1; Forests; 7/1/74.

THE following offices have been created:

Item 01 6565, Senior Adviser, Level 4, Rangeland Management Branch, Soils Division, Department of Agriculture.

Item 34 0266, Technical Officer, G-II-2, Transport and Industry Section, Administrative Division, Town Planning Department.

Item 34 0393, Planning Assistant, Level 1, Development Control Section, Statutory Planning and Property Branch, Town Planning Department.

Items 39 0091, 0092, Research Officer, Level 1 Research Section, Department of Environmental Protection.

THE following offices have been abolished:

Item 34 0265, Planning Assistant, Level 1, Transport and Industry Section, Administrative Division, Town Planning Department.

Item 34 0392, Planning Officer, Level 1, Development Control Section, Statutory Planning and Property Branch, Town Planning Department.

Items 39 0085, 0086, Research Officer, Level 2, Research Section, Department of Environmental Protection.

THE title and/or classification of the following offices have been amended:

Item 09 3003, Vacant, Mental Deficiency Branch, Professional Division, Mental Health Services, amended from Deputy Physician Superintendent (Salary Agreement 12/72), Level 3, to Deputy Superintendent (Agreement 8/73), Level 6, with effect from August 12, 1974.

Item 10 1052, occupied by R. I. Farrar, Field Division, Department for Community Welfare, amended from Social Worker, Level 1 to Item 10 1139, Graduate Welfare Officer, Level 2/8, with effect from June 14, 1974.

Item 18 0225, Clerk Records, Vacant, Administrative Branch, Division of Industries, Department of Industrial Development, amended from C-II-1 to C-II-2, with effect from August 13, 1974.

Item 22 7554, occupied by R. M. Davies, Services Section, Engineering Design Branch, Metropolitan Water Board, amended from Senior Engineering Draftsman, Level 2, to Senior Engineering Draftsman (Special), Level 3, with effect from July 1, 1974.

Item 27 0770, Senior Tourist Officer, occupied by A. W. Stirling, Melbourne Travel Centre, Tourist Services Branch, Department of Tourism, amended from C-II-2 to C-II-3, with effect from April 7, 1974.

HIS Excellency the Governor in Executive Council has appointed the following day to be a Public Service Holiday for officers in the metropolitan area only:-

Wednesday, September 25, 1974 (Show Day).

HIS Excellency the Governor in Executive Council has amended the date of the following Public Service Holiday at the place specified in lieu of the holiday granted in the metropolitan area for the Royal Agricultural Show held at Claremont

Tuesday, August 27, 1974 (Geraldton Race Day).

G. H. COOPER. Chairman, Public Service Board.

VACANCIES IN THE PUBLIC SERVICE

Department Item No.		Position	Classn.	Salary			
Claring Avenuet 20, 4074				\$			
Closing August 30, 1974 Chief Secretary's	04 0050	District Registrar, Perth Registry Branch, Registrar General's Office	C-II-5/6	9 064–9 910			
Community Welfare	10 0660	Clerk, Accounts Branch	C-II-4	8 523-8 794			
Corrections	05 1100	Superintendent, Geraldton Institution	G-II-7/8	10 140-11 308			
Industrial Development	18 0040	Private Secretary, Minister's Office	C-II-5/6	9 064-9 910			
Industrial Development	18 0001	Co-ordinator, Administrative Division (a) (f) (g)	Level 5	25 630			
Labour and Industry	19 1053	Clerk to Industrial Commissioner, Industrial Registrar's Office	C-II-3	8 003-8 258			
Lands and Surveys	20 5940	Senior Cartographic Draftsman, Geodetic Section, Mapping Branch, Surveyor General's Division	Level 2	9 332-10 039			
Medical	07 1780	Clerk Assistant, Expenditure Section, Accounts Branch	C-II-3	8 003-8 258			
Mines	23 0377	Clerk, General Section, Registration Branch	C-II-2	7 524-7 753			
Motor Vehicles	40 2210 2225	Clerk Automatic Data Processing Section	C-II-2	7 524–7 753			
Public Health	08 0770	Deputy Chief Health Surveyor, Inspection Health Act Branch (p)	G-II-9	11 619–11 925			
Public Works	29 0016	Costing and Finance Officer, Administrative Division	C-II-7	10 196-10 772			
Public Works	29 3080	District Officer Water Supply Southern Cross, Kalgoor- lie Country Water Supply Branch, Engineering Division	G-II-4	8 457-8 727			
Public Works	29 7477	Quantity Surveyor, Quantity Estimating and Specifications Section, Services Branch, Architectural Division (a) (j)	Level 2	9 578–10 544			
State Housing Commission	32 1565	Inspector, Merredin Country Office, General Branch (a)	G-VII-3	6 397-6 759			
State Housing Commission	32 1575	Collector, Merredin Country Office, General Branch	C-II-1	7 060-7 294			
State Housing Commission	32 1962	Clerk, Tenancy Section, Sales Tenancy and Estate Management Branch	C-II-3	8 003-8 258			
Tourism	27 0090	Clerk, Internal Audit Branch	C-II-3	8 003-8 258			

VACANCIES IN THE PUBLIC SERVICE—continued

.Department	Item No.	Position	Classn.	Salary
Closing September 6, 1974				\$
Crown Law	11 0600	Cashier Titles Office, Accounts Branch	C-II-2	7 524-7 753
Crown Law	12 1057	Clerk, Accounts Branch, Public Trust Office	C-II-2	7 524-7 753
Corrections	05 0057	Social Work Supervisor Student Unit, Social Work and Welfare Section, Treatment and Training Branch (a) (i)	Level 3	10 544-11 350
Lands and Surveys	20 0360	Clerk. Records Section, Clerical Branch	C-II-1	7 060-7 294
Lands and Surveys	20 2270	Clerk, Clerical Section, Accounts Branch	C-II-1	7 060-7 294
Mental Health Services	09 1915	Senior Occupational Therapist, Professional Section, Heathcote Hospital (e)	Level 2	9 332-9 578
Mental Health Services	09 3072 3073	Medical Officer, Trrabeena Clinic, Mental Deficiency Branch (a) (c)	Level 1	12 900-15 832
Mines	23 0017	Administrative Assistant, Administrative Division	C-II-5	9 064-9 334
Mines	23 4861	Geophysical Assistant, Geological Survey Division (a) (h)	G-II-1/2	6 983-7 692
Public Works	29 1265	Paying Officer, Pay Office Section, Expenditure Branch, Accounts Division	C-II-3	8 003-8 258
Public Works	29 5710	District Officer Irrigation Kununurra, Irrigation and Drainage Branch, Engineering Division (d)	G-II-5/6	8 992-9 849
State Electoral	15 00 3 0	Senior Registrar	C-II-5	9 064-9 334

The possession of, or progress towards, an appropriate tertiary level academic qualification will be considered a factor, increasing in importance with the level of classification, when determining efficiency of applicants in the Clerical Division.

- (a) Applications also called outside the Service under section 24.
- (c) Qualified Medical Practitioner registered in or eligible for registration in Western Australia.
- (d) The possession of, or substantial progress towards the Diploma of Civil Engineering or approved equivalent qualification will be considered an important factor when determining efficiency for this position.
- (e) Associateship in Occupational Therapy (W.A.I.T.) or equivalent qualification from an approved school of occupational therapy.
 - (f) Closing date extended for one week.
 - (y) Appropriate tertiary qualifications and a wide knowledge of the State of Western Australia.

 Permanent Head of the Department of Industrial Development. This entails close relationship with other Government Departments and leaders of industry. The appointee will be required to earry out a leading role in the future development of the State.
- (h) Sound practical experience in the operating and servicing of modern electronic equipment. Recognised trade qualifications an advantage.
 - Eligibility for full membership of the Australian Association of Social Workers.
 A substantial period of professional practice and experience of student supervision required.
- (j) Membership by examination of an approved Institute of Quantity Surveyors. To qualify, applicants must have extensive experience in all types of quantity surveying work.
 - (p) Minimum requirements are Royal Society of Health Diplomas in Health, Meat and Other Foods and Health Technology.

Applications are called under section 34 of the Public Service Act, 1904–1973, and are to be addressed to the Chairman, Public Service Board, and should be made on the prescribed form, obtainable from the offices of the various Permanent Heads of Departments.

23rd August, 1974.

G. H. COOPER, Chairman, Public Service Board.

ERRATUM.

Crown Law Department, Perth, 16th August, 1974.

IN the list of persons appointed as Commissioners for Declarations published on page 2944 of the *Government Gazette* No. 60 issued on 9th August, 1974, for Anthony Clark to read Anthony Clarke.

R. M. CHRISTIE, Under Secretary for Law.

Crown Law Department, Perth, 21st August, 1974.

THE Hon. Minister for Justice has approved the appointment and cancellation of the following persons as Commissioners for Declarations under the Declarations and Attestations Act, 1913-1962:—

Appointments:

Archer, Gavin Stanley—Bayswater.
Carpenter, Ian William—Geraldton.
Daly, Hyacinth Picton—Meekatharra.
Davis, Roger Victor—Lynwood.
Halvorson, Louis Allan Raymond—Waterman.
Menezes, Beatrice Lilian—Wembley Downs.
Miles, Jeffrey George—Dianella.
Morgan, Graeme Lloyd—Mount Barker.
Oakley, Joyce Winifred—Riverton.

Parker, Noel—Attadale.
Porter, Alan Jack—South Perth.
Smith, David George—City Beach.
Turton, Raymond Charles—Wembley.
Waldron-Brown, Kelvin John—Tarcoola, via Geraldton.
Watson, Joy Roberta—Applecross.

Cancellations:

Baxter, George Whitehaven—Mt. Lawley. Carver, Shundy—Floreat Park.

R. M. CHRISTIE, Under Secretary for Law.

INDECENT PUBLICATIONS ACT, 1902-1973.

I. MATTHEW ERNEST STEPHENS, Chief Secretary, being the Minister administering the Indecent Publications Act, 1902-1973, upon consideration of a report of the State Advisory Committee on Publications that the publications specified in the Schedule below are, for the purposes of paragraph (a) of subsection (1) of section 9 of that Act, undesirable reading for persons under the age of eighteen years and should be classified as restricted publications, and, acting in exercise of the powers conferred by subsection (1) of section 10 of that Act do hereby determine that the publications

specified in the Schedule below shall be classified as restricted publications for the purposes of that

Dated this 13th day of August, 1974.

M. E. STEPHENS, Chief Secretary.

Schedule.

Name of Publication; Publisher.

Penthouse Feb. 1974; Bob Guccione.

Viva Feb. 1974;—Bob Guccione. Men Only Vol. 39, No. 3; Paul Raymond Publications Ltd.

The Lure of Lesbos; Franklin Publishing Co. Ltd. The Lustful Turk; Franklin Publishing Co. Ltd. The Lure of Lust; Tallis Press Ltd. London.

INDECENT PUBLICATIONS ACT, 1902-1973.

Chief Secretary's Department, Perth, 21st August, 1974.

HIS Excellency the Governor acting with the advice and consent of Executive Council and under the provisions of subsection (6) of section 7 of the Indecent Publications Act, 1902-1973, has been pleased to appoint Robert Andrew Hannah, of 182 Coode Street, Como, to the vacant office of member of the State Advisory Committee on Publications for the residue of the term of Dorothy Coade Lilley (also known as Hewett) whose office as such a member became vacant by her resignation in accordance with the Act.

> M. E. STEPHENS. Chief Secretary.

FIRE BRIGADES ACT, 1942-1972.

Chief Secretary's Department, Perth, 21st August, 1974.

HIS Excellency the Governor in Executive Council, acting under the provisions of section 35 of the Fire Brigades Act, 1942-1972, has been pleased to make the regulations set out in the Schedule hereunder.

> C. W. CAMPBELL, Secretary.

Schedule.

Regulations.

Principal regulations.

1. In these regulations the Fire Brigades Act Regulations reprinted pursuant to the Reprinting of Regulations Act, 1954, and published in the Government Gazette on the 12th February, 1973, and amended from time to time thereafter by notices so published are referred to as the principal regulations.

Reg. 211 amended.

- Regulation 211 of the principal regulations is amended—
 - (a) as to paragraph (c), by substituting for the words "five hundred and seventy-five" in line six, the words "seven hundred and twenty-five"; and
 - (b) as to paragraph (d), by substituting for the words "three hundred" in the last line, the words "four hundred".

POISONS ACT, 1964.

Department of Public Health, Perth, 16th August, 1974.

P.H.D. 264/65; Ex. Co. 2295.

HIS Excellency the Governor in Council has pursuant to section 8 of the Poisons Act, 1964, appointed Dr F. Heyworth as a deputy member to the Poisons Advisory Committee for the period expiring 28th April, 1975.

K. J. M. CARRUTHERS Commissioner of Public Health.

HEALTH ACT, 1911-1973.

Department of Public Health, Perth, 14th August, 1974.

P.H.D. 249/66.

THE cancellation of the appointment of Mr S. R. Sampey as Health Surveyor to the Shire of Yilgarn is hereby notified.

K. J. M. CARRUTHERS, Commissioner of Public Health.

HEALTH ACT, 1911-1973.

Department of Public Health. Perth, 20th August, 1974.

P.H.D. 292/63.

THE appointment of Mr. G. W. Squire as Health Surveyor to the City of Perth as from 26th August is approved.

K. J. M. CARRUTHERS, Commissioner of Public Health.

HEALTH ACT, 1911-1973.

Department of Public Health, Perth, 20th August, 1974.

P.H.D. 251/67.

THE cancellation of the appointment of Mr. G. Goldsworthy as Health Surveyor to the Shire of Chapman Valley is hereby notified.

The appointment of Mr. C. E. Lyttelton-Chubb as Health Surveyor to the Shire of Chapman Valley is approved.

K. J. M. CARRUTHERS, Commissioner of Public Health.

HEALTH ACT, 1911-1973.

Department of Public Health, Perth, 20th August, 1974.

P.H.D. 134/67.

THE appointment of Mr. G. O. Berzins as Health Surveyor to the Shire of Cue is approved.

The cancellation of the appointment of Mr. E. D. Ralph as Health Surveyor to the Shire of Cue is hereby notified.

> K. J. M. CARRUTHERS, Commissioner of Public Health.

HEALTH ACT, 1911-1973.

Department of Public Health, Perth, 20th August, 1974.

P.H.D. 203/67.

THE appointment of Mr. J. Lanigan as Health Surveyor to the Shire of Harvey is approved.

> K. J. M. CARRUTHERS, Commissioner of Public Health.

HEALTH ACT, 1911-1973.

Department of Public Health, Perth, 20th August, 1974.

P.H.D. 2028/59.

THE cancellation of the appointment of Mr. S. R. Sampey as Health Surveyor to the Shire of Kojon-up is hereby notified.

The appointment of Mr. D. E. Vaughan as Health Surveyor to the Shire of Kojonup as from 9th September, 1974, is approved.

The appointment of Mr. H. S. Coward as Health Surveyor as from the 12th August is approved.

K. J. M. CARRUTHERS, Commissioner of Public Health.

HEALTH ACT, 1911-1973.

Department of Public Health, Perth, 20th August, 1974.

P.H.D. 1083/58.

THE appointment of Mr. G. O. Berzins as Health Surveyor to the Shire of Mount Magnet is approved.

The cancellation of the appointment of Mr. E. D. Ralph as Health Surveyor to the Shire of Mount Magnet is hereby notified.

K. J. M. CARRUTHERS, Commissioner of Public Health.

CHIROPRACTORS ACT, 1964.

Department of Public Health, Perth, 19th August, 1974.

P.H.D. 316/65; Ex. Co. 2299.

HIS Excellency the Governor in Council has appointed, pursuant to section 7(2) of the Chiropractors Act 1964, the persons mentioned in the Schedule hereto to be members of the Chiropractors Registration Board for the term of three years expiring 20th July, 1977.

K. J. M. CARRUTHERS, Commissioner of Public Health.

Schedule.

P. L. Sharp, J. R. Tunney and C. E. Watson.

HOSPITALS ACT, 1927-1973.

Medical Department, Perth, 14th August, 1974.

CD 1.9.

HIS Excellency the Governor in Executive Council has been pleased to appoint under the provisions of the Hospitals Act, 1927-1973 the following persons as members of the Cunderdin District Hospital Board of Management for a period of three years ending 31st July, 1977:—

Messrs J. S. Rogers and G. Lindsay. Mesdames L. Lundy and B. M. Jasper.

> H. R. SMITH, Director of Administration Medical and Health Services.

HOSPITALS ACT, 1927-1973.

Medical Department, Perth, 14th August, 1974.

DU 1.9.

HIS Excellency the Governor in Executive Council has been pleased to appoint under the provisions of the Hospitals Act, 1927-1973 the following persons as members of the Dumbleyung District Memorial Hospital Board of Management for a period of one year ending 31st July, 1975:—

Messrs J. E. Cook, M. A. Bennett, F. M. Walter, H. P. Webb, K. J. Leece, L. Roberts and V. J. McIntyre.

Mesdames L. J. Williams, R. Ramm, T. P. Edwards and K. J. Ward.

H. R. SMITH, Director of Administration Medical and Health Services.

HOSPITALS ACT, 1927-1973.

Medical Department, Perth, 14th August, 1974.

GM 1.9.

HIS Excellency the Governor in Executive Council has been pleased to appoint under the provisions of the Hospitals Act, 1927-1973 the following persons as members of the Goomalling District Hospital Board of Management for a period of one year ending 31st July, 1975:—

Messrs T. P. Dale, R. King, G. H. Evans, R. M. Clarke, O. A. Shepherd, J. F. Schell, H. W. Hardman, E. G. Morgan and J. J. Ryan. Mesdames C. L. Smith and D. I. Coulthard.

H. R. SMITH, Director of Administration Medical and Health Services.

HOSPITALS ACT, 1927-1973.

Medical Department, Perth, 14th August, 1974.

KK 19

HIS Excellency the Governor in Executive Council has been pleased to appoint under the provisions of the Hospitals Act, 1927-1973, the following persons as members of the Kukerin District Hospital Board of Management for a period of one year ending 31st July, 1975:—

Messrs A. D. Davidson, D. A. Timperley, R. J. Lukins, A. D. Joyce, P. W. Adams, M. M. Pike, T. C. Murphy and D. Sharpe.

Mesdames A. Heard, J. Taylor and G. Ditch-

H. R. SMITH, Director of Administration Medical and Health Services.

HOSPITALS ACT, 1927-1973.

Medical Department, Perth, 14th August, 1974.

LS 1.9.

HIS Excellency the Governor in Executive Council has been pleased to appoint, under the provisions of the Hospitals Act, 1927-1973, Dr. K. J. M. Carruthers as a member of the Board of Management of the Lakes Hospital for the period ending 30th September, 1976.

H. R. SMITH, Director of Administration, Medical and Health Services.

HOSPITALS ACT, 1927-1973.

Medical Department, Perth, 14th August, 1974.

PG 1.9.

HIS Excellency the Governor in Executive Council has been pleased to appoint under the provisions of the Hospitals Act, 1927-1973, the following persons as members of the Pingelly District Hospital Board of Management for a period of two years ending 31st July, 1976:—

Messrs. G. Blechynden, J. P. Marshall, E. O. Lange and Mrs. M. P. Page.

H. R. SMITH, Director of Administration, Medical and Health Services.

${\bf HOSPITALS\ ACT,\ 1927-1973}.$

Medical Department, Perth, 14th August, 1974.

QR 1.9.

HIS Excellency the Governor in Executive Council has been pleased to appoint under the provisions of the Hospitals Act, 1927-1973, the following persons as members of the Quairading District Hospital Board of Management:—

(i) for a period of two years ending 31st July 1976—

Messrs. L. G. Adamson, D. A. Fraser and A. W. Pead.

(ii) for a period of one year ending 31st July 1975—

Messrs. P. J. Davies, F. C. Simpson and D. T. Stone.

H. R. SMITH, Director of Administration, Medical and Health Services.

HOSPITALS ACT, 1927-1973.

Medical Department, Perth, 14th August, 1974.

RP 1.9.

HIS Excellency the Governor in Executive Council has been pleased to appoint under the provisions of the Hospitals Act, 1927-1973, Dr. K. J. M. Carruthers as a member of the Royal Perth Hospital Board of Management for the period ending 31st July, 1975, vice Dr. D. J. R. Snow, resigned.

H. R. SMITH, Director of Administration, Medical and Health Services.

HOSPITALS ACT, 1927-1973.

Medical Department, Perth, 14th August, 1974.

WL 1.9.

HIS Excellency the Governor in Executive Council has been pleased to appoint under the provisions

of the Hospitals Act, 1927-1973, the following persons as members of the Williams District Hospital Board of Management for a period of three years ending 31st July, 1977:—

Messrs. H. F. Lynch and J. A. Woodward.

H. R. SMITH, Director of Administration, Medical and Health Services.

HOSPITALS ACT, 1927-1973.

Medical Department, Perth, 14th August, 1974.

YG 1.9.

HIS Excellency the Governor in Executive Council has been pleased to appoint under the provisions of the Hospitals Act, 1927-1973, the following persons as members of the Yalgoo Nursing Post Board of Management for a period of one year ending 31st July, 1975:—

Messrs. W. J. Japham, R. L. Heath and K. Leggett.

Mesdames J. Thurkle, O. Clark, J. Lapham, D. Hamilton, E. Warr, E. Vallance and M. M. Seaman.

H. R. SMITH, Director of Administration, Medical and Health Services.

HEALTH ACT, 1911-1973.

Shire of Kondinin.

P.H.D. 1860/65; Ex. Co. 2309.

WHEREAS under the Health Act, 1911-1973, the Governor may cause to be prepared Model By-Laws for all or any of the purposes of the said Act; and whereas Model By-Laws described as Series "A", have been prepared, and amended from time to time and reprinted, pursuant to the Reprinting of Regulations Act, 1954, in the Government Gazette on the 17th July 1963; and whereas a Local Authority may adopt such Model By-Laws with or without modification: Now, therefore the Shire of Kondinin, being a Local Authority within the meaning of the Act, doth hereby resolve and determine that the aforesaid by-laws shall be adopted together with the amendments published in the Government Gazette on the 20th March 1964, 8th January 1965, 14th April 1966, 28th November 1968, 17th December 1968, 7th March 1969, 13th August 1969, 18th August 1971, 7th September 1971, 21st December 1973 and 22nd March 1974 without modification.

H. G. RAE,
President.
M. J. JONES,
Shire Clerk.

Approved by His Excellency the Governor in Executive Council, this 14th day of August, 1974.

F. P. KNIGHT, Clerk of the Council.

NURSES ACT, 1968-1973.

Public Health Department, Perth, 16th August, 1974.

P.H.D. 18/73; Ex. Co. 2308.

HIS Excellency the Governor in Executive Council, acting pursuant to the provisions of the Nurses Act, 1968-1973, and upon the recommendation of the Nurses Board of Western Australia, has been pleased to make the regulations set out in the Schedule hereunder.

K. J. M. CARRUTHERS, Commissioner of Public Health.

Schedule

Regulations.

Principal regulations. 1. In these regulations the Nurses Regulations, 1973, published in the Government Gazette on the 20th December, 1973, as amended by notice so published on the 22nd March, 1974, are referred to as the principal regulations.

Reg. 17 amended. 2. Subregulation (2) of regulation 17 of the principal regulations is amended by substituting for the words "average availability" the words "average daily availability".

Reg. 48 amended. 3. Subregulation (1) of regulation 48 of the principal regulations is amended by substituting for the sixth item "First Progressional Examination" the words "First Professional Examination".

Reg. 49 amended.

4. Paragraph (b) of regulation 49 of the principal regulations is amended by substituting for the fee "\$10 per meeting" the passage "\$10 per Board meeting".

TRAFFIC ACT, 1919 (AS AMENDED).

The Municipality of the Shire of Exmouth.

By-Law Relating to Taxi Car Fares and Charges.

IN pursuance of powers conferred upon it by the abovementioned Act and all other powers enabling it, the Commissioner of the Municipality of the Shire of Exmouth hereby records having resolved on the 22nd March, 1974, to make and submit for confirmation by the Governor, the following By-law prescribing taxi car fares and charges:—

- 1. (a) Fares and charges for taxi cars fitted with meters shall be in accordance with the provisions of the Traffic (Taxi Cars) Regulations 1966 (as amended).
 - (b) Other Taxi Cars,

Kilometre rate for each .2 kilometre-4 cents.

Minimum Charge-50 cents.

Detention charge for each 5 minutes or part thereof-25 cents.

Extra passengers in excess of five each per kilometre travelled—2 cents.

Special Hiring Charges:

Weddings:

Funerals:

Vehicles exceeding 1372 kg tare weight.

Not more than \$15 nor less than \$10 for first hour or part thereof, plus \$2 per quarter hour or part thereof, thereafter.

\$4 for first hour or part thereof plus 75 cents per quarter hour or part thereof, thereafter.

Vehicles not exceeding 1372 kg tare weight.

\$10 for first hour or part thereof, plus \$2 per quarter hour or part thereof, thereafter. \$3 for first hour or part thereof, plus 75 cents per quarter hour or part thereof, thereafter.

Compilation of distances shall be for kilometres travelled by the taxi car from the point of engagement to the destination and for the return journey to the point of engagement, whether or not the taxi car is occupied by a passenger during the whole of that journey.

Penalty: Every person who by act or omission contravenes this By-Law is guilty of an offence and is liable to a penalty not exceeding forty (\$40) dollars.

Dated this 22nd day of March, 1974.

Common Seal of the Shire of Exmouth was hereunto affixed pursuant to the resolution of the Shire in the presence of—

[L.S.]

J. P. K. MURDOCH, Commissioner.

K. J. GRAHAM,

Shire Clerk.

Recommended-

R. J. O'CONNOR, Minister for Traffic Safety.

Approved by His Excellency the Governor in Executive Council this 31st day of July, 1974.

F. P. KNIGHT, Clerk of the Council.

Western Australia.

BUILDING SOCIETIES ACT, 1920 (AS AMENDED).

NOTICE is hereby given that a Building Society called the Oceanic Building Society is duly registered under the provisions of the above Act.

Dated the 15th day of August, 1974.

B. S. BROTHERSON, Registrar of Building Societies.

FISHERIES ACT, 1905-1973. (Sections 9 and 11.)

NOTICE.

- I, MATTHEW ERNEST STEPHENS, being the responsible Minister of the Crown for the time being charged with the administration of the Fisheries Act, 1905-1973, acting in exercise of the powers conferred by section 9 and 11 of the Act hereby—
 - (a) prohibit the taking of any fish whatsoever by means of fishing lines known as or called "long lines or bultows" or "set lines", or any line other than a line held in the hand or a rod and line, in the waters specified in the schedule hereto; and

(b) cancel the notices relating to those portions of Western Australian waters specified in the schedule below published in the Government Gazette on 15th December, 1967.

M. E. STEPHENS, Minister for Fisheries and Fauna.

Schedule.

- (1) Warnbro Sound (Safety Bay) FD 54/45: The whole of the waters of Warnbro Sound (Safety Bay), including the waters surrounding the offshore rocks and islets, bounded on the north by a line drawn from Mersey Point and extending seawards to a position 1600 metres west of that point; thence by a line drawn in a generally southerly direction to a position 2400 metres west of Becher Point; thence by a line drawn in an easterly direction to the said Becher Point.
- (2) Metropolitan Beaches FD 54/45: The waters of the Indian Ocean commencing at the North Mole at Fremantle and extending in a northerly direction to the Marina at Two Rocks with a width seawards of 1 600 metres from high water mark.
- (3) Inland Waters FD 54/45: The waters of every estuary, inlet, river, stream, brook, creek, lake or lagoon together with their tributaries and affluents, and weirs and dams within Western Australia.

FISHERIES ACT, 1905-1973

(Sections 10 and 11)

NOTICE

- I, MATTHEW ERNEST STEPHENS, Minister for Fisheries and Fauna hereby give notice pursuant to Section 10 and Section 11 of the Fisheries Act, 1905-1973 that—
 - (a) the taking of fish by means of nets in the waters specified in Column 1 of the Schedule is prohibited at all times other than the times specified in relation thereto in Column 2 of the Schedule; but
 - (b) the species listed in Column 3 of the schedule may be taken at the times shown in those waters by the means specified in relation thereto in column 4 of the schedule,
 - (c) the notice relating to those portions of Western Australian waters specified in the schedule below published in the Government Gazette on August 2, 1968 is hereby cancelled.

M. E. STEPHENS,

Minister for Fisheries and Fauna.

SCHEDULE

Column 1 Waters Where Fishing Restrictions Apply	Column 2 Permitted Times	Column 3 Permitted Species	Column 4 Permitted Means (a) hand trawl nets (b) hand scoop nets; and (c) dip nets	
Area 1. Swan River FD 365/66 (a) The waters of the Swan River and of its affluents and tributaries from the Perth Causeway upwards to the Railway Bridge at Guildford.	Nil	Prawns at any time		
		Crabs at any time	(a) drop nets; and (b) hand scoop nets	
		Marron during the period commencing on Decem- ber 16 in any year and ending on April 30 in the next following year both dates inclusive	(a) drop nets; and (b) hand scoop nets	
(b) The waters of the Swan River and of its affluents and tributaries from the Middle Swan Bridge connecting the	Nil	Prawns at any time	(a) hand trawl nets; (b) hand scoop nets; and (c) dip nets	
Middle Swan Road upwards to its source.		Crabs at any time	(a) drop nets; and (b) hand scoop nets	

Schedule—continued.

					Marron during the period commencing on Decem- ber 16 in any year and cuding on April 30 of the next following year both dates inclusive	(a) drop nets; and (b) hand scoop nets
(c) The waters of the Swan River and of its affluents and tributaries from a line drawn from the south-western	Nil			••••	Prawns at any time	(a) hand trawl nets (b) hand scoop nets; and (c) dip nets
extremity of Point Resolution to the south-western extremity of the Point Walter Jetty (situate at Point Walter)					Crabs at any time	(a) drop nets; and (b) hand scoop nets
downwards to a line drawn from the western extremity of the South Mole to the western extremity of the North Mole at Fremantle.					Marron during the period commencing on Decem- ber 16 in any year and ending on April 30 in the next following year, both dates inclusive	(a) drop nets; and (b) hand scoop nets
(d) All that portion of the Swan River bounded by lines starting from the southeastern corner of Harper Square and extending west-north-	Nil		••••		Prawns at any time	(a) hand trawl nets; (b) hand scoop nets; and (c) dip nets
westerly and north-northeasterly along boundaries of that square to the					Crabs at any time	(a) drop nets; and (b) hand scoop nets
right bank of the Swan River aforesaid; thence generally south-westerly downwards along that bank to the eastern side of Narrows Bridge; thence southerly along that side to the left bank of the Swan River aforesaid; thence generally southeasterly upwards along that bank to a point situate in prolongation northeasterly on the northwestern side of Darley Street, and thence north-northeasterly to the starting point.					Marron during the period commencing Decem- ber 16 in any year and ending on April 30 of the next following year, both dates inclusive	(a) drop nets; and (b) (hand scoop nets
(c) The waters of the Swan River situate within 100 metres of the Mends Street, Coode Street, Como, Applecross, Point	Nil	••			Prawns at any time	(a) hand trawl nets (b) hand scoop nets; and (c) dip nets
Walter and Nedlands Jetties.					Crabs at any time	(a) drop nets; and (b) hand scoop nets
					Marron during the period commencing on December 16 in any year and ending on April 30 in the next following year, both dates inclusive.	(a) drop nets; and (b) hand scoop nets
rea 2. Canning River FD 365/66 (a) All that portion of the Canning River situated within 100 metres each side of the Canning Bridge.	Nil	,,		••••	Prawns at any time	(a) hand trawl nets; (b) hand scoop nets; and (c) dip nets
					Crabs at any time	(a) drop nets; and (b) hand scoop nets
					Marron during the period commencing on Decem- ber 16 in any year and ending on April 30 of the next following year, both dates inclusive	(a) drop nets; and (b) hand scoop nets
(b) The waters of the Cauning River and of its affluents and tributaries upwards to its source from a line drawn from the northern extremity of Second Avenue, Rossmoyne extending in a northerly direction across the river to the southern extremity of Sulman Avenue.	Nil			•••	Prawns at any time	(a) hand trawl nets (b) hand scoop nets; and (c) dip nets
					Crabs at any time	(a) drop nets; and (b) hand scoop nets
					Marron during the period commencing on Decem- ber 16 in any year and ending on April 30 in the next following year, both dates inclusive	(a) drop nets; and (b) hand scoop nets

FISHERIES ACT, 1905-1973 (Sections 10 and 11)

NOTICE

I, MATTHEW ERNEST STEPHENS, Minister for Fisheries and Fauna hereby give notice pursuant to Section 10 and Section 11 of the Fisheries Act, 1905-1973, that-

- (a) the taking of fish by means of nets in the waters specified in Column 1 of the Schedule is prohibited at all times other than the times specified in relation thereto in Column 2 of the schedule; but
- (b) the species listed in Column 3 of the schedule may be taken at the times shown in these waters by the means specified in relation thereto in column 4 of the schedule;
- (c) the notices relating to these portions of Western Australian waters specified in the schedule below published in the Government Gazette on the 28th January, 1966, 4th March, 1966, 11th August, 1967 and 23rd May, 1969, are hereby cancelled.

M. E. STEPHENS,
Minister for Fisheries and Fauna.

Schedule							
Column 1 Waters Where Fishing Restrictions Apply		Colum Permitted			Column 3 Permitted Species	Column 4 Permitted Means	
Area 1. Channel Entrance FD 87/39, 46/35 The water of the Channel Entrance to Peel Inlet (Mandurah) bounded on the south by lines drawn in an easterly direction from the south-eastern corner Murray Location No. 5 to the southern extremity of Channel Island; thence to the south western extremity of Creery Island and by its southern foreshore along the high water mark to the eastern extremity of that island; thence by a line drawn in a north-easterly direction to a point on the foreshore of the mainland, and including the waters of the Indian Ocean lying within a radius of 800 metres of the north-erumost extremity of the mole situated on the west side of the channel entrance to Peel Inlet.	Nil				Prawns at any time	(a) hand scoop nets; (b) dip nets; (c) hand trawl nets which do not exceed 4 metres in length and which have neshes of not less than 16 millimetres and not more than 25 millimetres. (d) other nets for the taking of prawns if they— (i) do not exceed 4 metres in length and have meshes of not less than 16 millimetres and not nore than 25 millimetres (ii) are set— (A) not less than 4 metres away from any other prawn net; and (B) not less than 8 metres away from the platform of the Mandurah Bridge.	
	P. Control of Control				Crabs at any time	(a) Drop nets; and (b) hand scoop nets.	
Area 2. Serpentine River FD 87/39 The waters of the Serpentine River including its tributaries, and the waters of Peel Inlet lying north east and southeast of a line drawn from a point on the eastern foreshore of Peel Inlet situated east of the southernmost point of Goongoolup	Nil				Prawns during the period commencing on the 1st day of December in any year and ending on the 30th April next following.	(a) Hand trawl nets; (b) Hand scoop nets; and (c) dip nets	
Island and extending in a westerly direc- tion 800 metres; thence in a northerly direction to the foreshore of Peel Inlet to a					Crabs at any time	(a) drop nets; and (b) hand secop nets	
point lying west of the western side of the entrance to the Serpentine River.					Marron during the period commencing on the 16th December in any year and ending on the 30th April next.	(a) drop nets; and (b) hand scoop nets	
Area 3. Murray River FD 46/35. 87/39 The Murray River and the Dandalup River including their tributaries.	Ni			••••	Prawns during the period commencing on the 1st December in any year and ending on the 30th April next following.	(a) Hand scoop nets; and (b) dip nets	
					Crabs at any time	(a) Drop nets; and (b) hand scoop nets	
					Marron during the period commencing on the 16th December in any year and ending on the 30th April the next following.	(a) drop nets; and (b) hand scoop nets	

Schedule-continued.

Area 4. Harvey River and Harvey Estuary FD 87/39 The waters of the Harvey River and that portion of the Harvey Estuary south of a line, being the prolongation easterly to the eastern shore of the estuary of the northern boundary of Murray Location No. 479.	Nil	Prawns during the period commencing on the 1st December in any year and ending on the 30th April next following	(a) hand scoop nets; and (b) dip nets
NO. TIU.		Crabs at any time	(a) drop nets: and (b) hand scoop nets
		Marron during the period commencing on the 16th December in any year and ending on the 30th April the next follow- ing	(a) Drop nets; and (b) hand scoop nets
Area 5. Peel and Harvey Estuary FD 87/39 The waters of Peel Inlet and Harvey Estuary excepting the areas defined in parts 1, 2 and 4 of this schedule.	The period commencing on the 1st April in any year and ending the 30th September next following from the hour of 7 in the forenoon	Prawns during the period commencing on the 1st December in any year and ending on the 30th April next following.	(a) hand trawl nets; (b) hand scoop nets; and (c) dip nets
	on each Sunday in each week until the hour of 8 in the forenoon on the Friday next following; and the period commencing on the 1st October in any year until the 31st March next following. From the hour of 5 in the forenoon on each Sunday in each week until the hour of 8 in the forenoon on the Friday next following.	Crabs at any time	(a) drop nets; and (b) hand scoop nets
		Marron during the period commencing on the 16th December in any year and ending on the 30th April next following.	(a) drop nets; and (b) hand scoop nets

TRANSFER OF LAND ACT, 1893. (AS AMENDED).

Application A591183.

TAKE notice that Leendert Lommers, Hospital Orderly and Faserina Lommers, Married Woman both of 240 Avon Terrace, York as joint tenants have made application to be registered under the Transfer of Land Act, 1893 as amended as the proprietors of an estate in fee simple in possession in the following piece of land situate in the York district and being:—

York Town Lot 50 containing 4054 square metres: Bounded on the west by part of the eastern boundary of Avon Terrace measuring 33.59 metres on the north by the southern boundary of York Town Lot 51 measuring 120.70 metres on the east by part of the western boundary of Reserve No. 19039 measuring 33.59 metres and on the south by the northern boundary of York Town Lot 49 measuring 120.70 metres.

And further take notice that all persons other than the applicant claiming to have any estate right title or interest in the above piece of land and desiring to object to the said application are hereby required to lodge in this Office on or before the 7th day of October next a Caveat forbidding the said land being brought under the operation of the said Act.

E. R. SPURLING, Acting Registrar of Titles.

Office of Titles, Perth, this 20th day of August, 1974.

(Parker & Parker, Perth, Solicitors for the Applicant.)

FORFEITURES.

THE following leases and licenses together with all rights, title and interest therein have this day been forfeited to the Crown under the Land Act, 1933-1972, for the reasons stated:—

Name; Lease or License; District; Reason; Corres.; Plan.

Currie, E. G.; 3116/5492; Kalgoorlie Lot 3566; non-compliance with conditions; 2252/73; Kalgoorlie-Boulder, Sheet 2.

Deelen, M. M.; 3116/5438; Ledge Point Lot 90; non-compliance with conditions: 170/67; Townsite.

Ettridge, G. W.; 3116/5594; Exmouth Lot 848; non-compliance with conditions; 2290/70; 95/300.

McDonald, L. G.; 3116/5180; Exmouth Lot 386; non-compliance with conditions; 3430/71; Townsite, Sheet !

Perth Diocesan Trust ; 3117/3963; Avon Location 28315; non-colliance with conditions; 1507/66; Toodyay 40, Sheet 2.

Richardsons Engineering (W.A.) Pty. Ltd.; 45A/1929; Roebourne Lot 532; non-compliance ith conditions; 482/72; Townsite.

Thomas, T. F.; 3116/5501; Exmouth Lot 830; non-

Thomas, T. F.; 3116/5501; Exmouth Lot 830; non-compliance with conditions; 2630/72; Townsite, Sheet 1.

Turner, K. J. & I. L.; 338/11527; Lancelin Lot 440; non-payment of instalments; 807/73; Townsite.

Yewers, A. L.; 338/10265; Morawa Lot 396; noncompliance with conditions; 1190/69; Townsite.

> F. W. BYFIELD, Under Secretary for Lands.

22nd August, 1974.

RESERVES.

Department of Lands and Surveys, Perth, 23rd August, 1974.

HIS Excellency the Governor in Executive Council has been pleased to set apart as Public Reserves the land described below for the purposes therein set forth.

Corres. 1837/74.

BOULDER.—No. 32594 (Park and Civil Defence), Lot No. 3405 (1.3784 hectares.) (Original Plan 13015, Plan Kalgoorlie-Boulder, Sheet 3 (Hamilton and Forrest Streets, Boulder).)

Corres. 4335/52.

BUNBURY.—No 32805 (Advanced Education Centre), Lot No. 560 (11.602 2 hectares). (Diagram 80441, Plan B117-4 (Underwood Street).)

Corres, 2843/65.

CANNING.—No. 32793 (Use and Requirements of the Town of Canning), Loc. No. 2548 (8457 square metres). (Diagram 80453, Plan F45-4 (Doric Street and Corinthian Road West, Riverton).)

Corres. 450/07.

DUNDAS.—No. 1713 (Trigonometrical Station), an area of 4047 square metres identified as Station No. B24. (Plan 40/80.)

Corres. 880/73.

EXMOUTH.—No. 32806 (Drain), Lot No. 868 (1.1491 hectares). (Original Plan 13217, Plan Exmouth Sheet 1 (Maidstone Crescent).)

Corres. 1693/68.

GNOWANGERUP.—No. 32797 (Use and Requirements of the Government Employees Housing Authority), Lot No. 171 (1012 square metres). (Plan Gnowangerup Townsite (Whitehead Road).)

Corres. 2293/73.

KALANNIE.—No. 32685 (Kindergarten), Lot No. 46 as shown bordered red on the Reserve Face Sheet of Lands and Surveys File 2293/73 (1475 square metres). (Plan Kalannie Townsite (Bussell and Locke Streets).)

Corres. 858/73.

KALGOORLIE.—No. 32809 (Recreation), Lot No. 3595 (42.4382 hectares). (Original Plan 13246, Plans Hannans 2000 CF 37/28:37; 28:38, 28:39, 49/80 (Bourke Street).)

Corres. 433/73.

KOJONUP.—No. 32791 (Chemical Store (Agriculture Protection Board)), Loc. No. 9196 (2730 square metres). (Original Plan 13251, Plan Gnowangerup 1:50 000 A3.)

Corres. 1823/73.

LAVERTON.—No. 32808 (Use and Requirements of the Shire of Laverton), Lot Nos. 251, 271, 298, 339, 344 and 366 (4838 square metres). (Plan Laverton 04.33, 04.34.)

Corres. 2169/74.

LEONORA.—No. 32799 (Water Supply Depot), Lot Nos. 106 and 114 (2 024 square metres). (Plan Leonora Townsite (Rochester Street).)

Corres. 1628/74.

MELBOURNE.—No. 32794 (Water), Loc. No. 3885 (7833 square metres). (Diagram 70243, Plan Cervantes 3.19 and 20.)

Corres. 2575/74.

NERIDUP.—No. 32796 (Government Requirements), Loc. No. 463 (98.464 6 hectares). (Original Plan 13242, Plan 401/80.)

Corres. 2630/74.

NERIDUP.—No. 32800 (Conservation of Fauna (Bird Sanctuary)), Loc. No. 255 (20.264 7 hectares). (Original Plan 9350, Plan 425/80 B.2.)

Corres. 2631/74.

NERIDUP.—No. 32801 (Water), Loc. No. 257 (36.576 0 hectares), (Original Plan 9350, Plan 425/80, B.3.)

Corres. 2632/74.

NERIDUP.—No. 32802 (Gravel), Loc. No. 258 (240.4010 hectares). (Original Plan 9351, Plan 425/80 A.B.3.)

Corres. 2633/74.

NERIDUP.—No. 32803 (Water), Loc. No. 260 (20.2318 hectares). (Original Plan 9351, Plan 425/80 B.3.)

Corres. 2634/74.

NERIDUP.—No. 32804 (Government Requirements), Loc. No. 262 (185.1512 hectares). (Original Plan 9352, Plan 425/80 A.3.)

Corres. 581/98.

NGALBAIN.—No. 31717 (Rubbish Depot Site), Loc. No. 42 (20.535 3 hectares). (Original Plan 12255, Plan 40/80.)

Corres. 771/41.

SWAN.—No. 32792 (Government Requirements), Loc. No. 4650 (4047 square metres), (Plan Perth 2000 BG 34/07. 33 and 34 (Kitchener Street, Trigg).)

Corres. 3294/22.

SWAN.—No. 32795 (Water Supply), Loc. No's 3775, 3776, 3777 and 4150 (3.389 3 hectares). (Plan M166-4 (Elizabeth and Forrest Avenues and Sherington Road, Mahogany Creek).)

Corres. 2076/73.

SWAN.—No. 32807 (Conservation of Flora), Loc. No. 3873 (181.2986 hectares). Diagram 80671, Plan 28/80 E.1.)

F. W. BYFIELD, Under Secretary for Lands.

AMENDMENT OF RESERVES.

Department of Lands and Surveys, Perth, 23rd August, 1974.

HIS Excellency the Governor in Executive Council has been pleased to approve, under section 37 of the Land Act, 1933-1972, as follows:—

Corres. 3051/83, V.4.—Of the amendment of Reserve No. 670 (at Bunbury) "Municipal Endowment" to exclude Bunbury Lots 438 and 439 and of its area being reduced by 70.3242 hectares, accordingly. (Plan B100-4 (Ocean Drive).)

Corres. 3051/83, V.4.—Of the amendment of Reserve No. 670 (at Bunbury) "Bunbury Endowment" to exclude the area as comprised in Bunbury Lot 560 and as surveyed and shown on Lands and Surveys Diagram 80441 and of its area being reduced by 9.8903 hectares, accordingly. (Plan B117-4 (Bussell Highway).)

Corres. 482/31.—Of the amendment of Reserve No. 1399 (Fitzroy District) "Water and Stopping Place" to agree with recalculation of area and of its area being reduced to about 69 hectares, accordingly. (Plan Derby 4 mile.)

Corres. 4879/06.—Of the amendment of Reserve No. 10341 (Darkan Lot 133) "Recreation" to include Darkan Lot 187 and of its area being increased to 3.1641 hectares, accordingly. (Plan Darkan Townsite (Coalfields Road).)

Corres. 3294/22.—Of the amendment of Reserve No. 18262 (Mundaring Lots 229 and 235) "Excepted from Sale" to include Mundaring Lots 228 and 232 and of its area being increased to 2.358 5 hectares, accordingly. (Plan M166-4 (Humphry, Selkirk and Patton Roads, Mundaring).)

Corres. 482/31.—Of the amendment of Reserve No. 20667 (Fitzroy Location 20) "Aerial Landing Ground" to agree with recalculation of area and of its area being reduced to about 336 hectares, accordingly. (Plan Derby 4 mile.)

Corres. 3794/29.—Of the amendment of Reserve No. 20842 (Beacon Lot 189) "Recreation" to agree with recalculation of area and of its area being reduced to 11.682 3 hectares, accordingly, (Plan Beacon Townsite (Baxter Street).)

Corres. 2594/37.—Of the amendment of Reserve No. 22162 (Kalgoorlie Lot 3280) "Railway Water Supply" to exclude that portion comprised in Kalgoorlie Lot 3595 as surveyed and shown on Original Plan 13246 and of its area being reduced to 4406 square metres, accordingly. (Plan Hannan CF37/28:37, 28:38, 23:39 (Bourke Street).)

Corres. 6787/47.—Of the amendment of Reserve No. 22741 (Kojonup Location 8800) "Sanitary and Rubbish Depot" to exclude that portion designated as Kojonup Location 9196 and the area shown coloured dark brown, both as surveyed and shown on Lands and Surveys Original Plan 13251 and of its area being reduced to about 31.931 0 hectares, accordingly. (Plan Gnowangerup 1:50 000.)

Corres. 2442/53.—Of the amendment of Reserve No. 23840 (Kalgoorlie Lots 2811, 2896 and 3380) "Arboretum" to exclude the area surveyed and shown coloured mid brown on Original Plan 13246 and of its area being reduced to 24.058 6 hectares, accordingly. (Plan Hannans CF37/28:37, 28:38, 28:30, 49/80 (Bourke Street).)

Corres. 3985/53.—Of the amendment of Reserve No. 24041 (at Wyndham) "Harbour Purposes" to include Wyndham Lots 654, 719 and 896 and of its area being increased to 86.2584 hectares, accordingly. (Plan Wyndham, Sheets 1 and 2.)

Corres. 6818/24.—Of the amendment of Reserve No. 25017 (Bowelling Lots 1, 2, 15 and 16) "Community Centre" to exclude Bowelling Lots 1 and 2 and of its area being reduced to 4046 square metres, accordingly. (Plan Bowelling Townsite (Coalfields Road))

Corres. 1718/64.—Of the amendment of Reserve No. 27412 (Exmouth Lot 303) "Schoolsite" to exclude that portion as comprised in Exmouth Lot 868 surveyed and shown on Original Plan 13217 and of its area being reduced to 2.520 7 hectares, accordingly. (Plan Exmouth, Sheet 1 (Maidstone Crescent).)

Corres. 1248/65.—Of the amendment of Reserve No. 27648 (Exmouth Lot 6) "Caravan Park" to exclude that portion as comprised in Exmouth Lot 868 surveyed and shown on Original Plan 13217 and of its area being reduced to 2.9363 hectares, accordingly. (Plan Exmouth, Sheet 1 (Murat Road).)

Corres, 1247/65.—Of the amendment of Reserve No. 29164 (Exmouth Lot 7) "Park (Shelter Strip)" to exclude that portion as comprised in Exmouth Lot 868 surveyed and shown on Original Plan 13217 and of its area being reduced to 1.275 8 hectares, accordingly. (Plan Exmouth, Sheet 1 (Lefroy Street).)

Corres. 3416/69.—Of the amendment of Reserve No. 30089 (Exmouth Lot 370) "Shire Depot" to include Exmouth Lot 727 and of its area being increased to 1.9425 hectares, accordingly. (Pian Exmouth, Sheet 1 (Pellew Street).)

Corres. 1649/68.—Of the amendment of Reserve No. 30330 (Exmouth Lot 722) "Park" to exclude that portion as comprised in Exmouth Lot 868 surveyed and shown on Original Plan 13217 and of its area being reduced to 1129 square metres, accordingly. (Plan Exmouth, Sheet, 1 (Maidstone Crescent).)

Corres. 1151/68.—Of the amendment of Reserve No. 31044 (Bunbury Lot 494) "Technical School Site" to include part of the area formerly road closed by notice which appeared in the Government Gazette dated 14th June, 1974, and of its area being increased to 8.7343 hectares, accordingly. (Plan B117-4 (Underwood Street).)

Corres. 2843/65.—Of the amendment of Reserve No. 31485 (Canning Location 2398) "School Site" to exclude that portion surveyed and shown on Lands and Surveys Diagram 80453 as Canning Location 2548 and of its area being reduced to 4.7769 hectares, accordingly. (Plans F29-4, F45-4 (Leach Highway and Corinthian Road West, Riverton).)

Corres. 1701/72.—Of the amendment of Reserve No. 31788 (Swan Location 8780) "Drain" to comprise Swan Location 8934 as surveyed and shown on Lands and Surveys Diagram 80405 in lieu of Location 8780 and of its area being reduced to 5125 square metres, acordingly. (Plan P156-4 (Cresswell Road).)

Corres. 1579/72.—Of the amendment of Reserve No. 31789 (Swan Location 8781) "Recreation" to comprise Swan Location 8935 as surveyed and shown on Lands and Surveys Diagram 80405 in lieu of Location 8781 and of its area being increased to 2.5471 hectares, accordingly. (Plan P156-4 (Cornwall Street).)

Corres 524/72.—Of the amendment of Reserve No. 31919 (Boulder Lot 3391) "Civil Defence" to exclude the area now surveyed and shown as Boulder Lot 3405 on Original Plan 13015 and of its area being reduced to 2.1335 hectares, accordingly. (Plan Kalgoorlie-Boulder, Sheet 3 (Forrest and Hamiltion Streets, Boulder).)

F. W. BYFIELD, Under Secretary for Lands.

CHANGE OF PURPOSE OF RESERVES.

Department of Lands and Surveys, Perth, 23rd August, 1974.

HIS Excellency the Governor in Executive Council has been pleased to approve, under section 37 of the Land Act, 1933-1972, as follows:—

Corres. 3117/08.—Of the purpose of Reserve No. 7955 (Kalgoorlie Lots 205 and 206) being changed from "Municipal Purposes" to "Senior Citizens Centre". (Plan Kalgoorlie 29:38 (Forrest Street).)

Corres. 8423/05.—Of the purpose of Reserve No. 9892 (Kalgoorlie Lots 2713 and 2714) being changed from "Goldfields Water Supply Administration" to "Water". (Plan Kalgoorlie 29:39 (Mystery Street).)

Corres. 3294/22.—Of the purpose of Reserve No. 18262 (Mundaring Lots 228, 229, 232 and 235) being changed from "Excepted from Sale" to "Government Requirements". (Plan M166-4.)

Corres. 733/26.—Of the purpose of Reserve No. 20020 (Williams Location 12696) being changed from "Timber (Mallet)" to "Gravel". (Plan Highbury 1:50 000.)

Corres. 1088/33.—Of the purpose of Reserve No. 21066 (Williams Locations 7127, 10288, 10360 and 15572) being changed from "Timber (Mallet)" to "Gravel". (Plans Yilliminning 1:50 000 385B/40 E2.)

Corres. 2862/69.—Of the purpose of Reserve No. 30973 (Swan Locations 8570 and 8906) being changed from "Recreation" to "Public Recreation". (Plan Perth 2000 34/09.35 (Pendine Street, Hamersley).)

Corres. 1579/72.—Of the purpose of Reserve No. 31789 (Swan Location 8935) being changed from "Recreation" to "Public Recreation". (Plan P156-4 (Cornwall Street, Dianella).)

Corres. 524/72.—Of the purpose of Reserve No. 31919 (Boulder Lot 3391) being changed from "Civil Defence" to "Municipal Purposes". (Plan Kalgoorlie-Boulder, Sheet 3 (Hamilton Street).)

Corres. 716/67.—Of the purpose of Reserve No. 31933 (Swan Location 8868) being changed from "Recreation" to "Public Recreation". (Plan P170/4 (Talbot Road, Osborne Park).)

Corres. 1717/87.—Of the purpose of Reserve No. 32143 (Warranine Suburban Lots 129 and 130) being changed from "Government Requirements" to "Recreation and Picnic Ground". (Plan Northam 40, Sheet 3 (near Clackline Road).)

Corres. 609/14.—Of the purpose of Reserve No. 32191 (Dalwallinu Lot 542) being changed from "Club and Club Premises Site" to "Club, Club Premises and Staff Residence". (Plan Dalwallinu Townsite (near Myers Street).)

Corres. 1323/73.—Of the purpose of Reserve No. 32388 (Swan Location 8960) being changed from "Recreation" to "Public Recreation". (Plan Perth 2000 34/10.36 (Eccles Place and Ardleigh Crescent, Hamersley).)

Corres. 2037/71.—Of the purpose of Reserve No. 32532 (Swan Location 9003) being changed from "Recreation" to "Public Recreation". (Plan Swan 35/07:01 (Nimrod Place, Hillarys).)

Corres. 1064/71.—Of the purpose of Reserve No. 32567 (Swan Location 9029)) being changed from "Recreation" to "Public Recreation". (Plan Swan 2000 BG35/07.02 (Rosette Close, Craigie).)

Corres. 2473/70.—Of the purpose of Reserve No. 32575 (Swan Location 9031) being changed from "Recreation" to "Public Recreation". (Plan Swan 2000 BG35/07.02 (Madana Place, Craigie).)

F. W. BYFIELD, Under Secretary for Lands.

REVOCATION OF ORDERS IN COUNCIL.

Department of Lands and Surveys, Perth, 23rd August, 1974.

It is hereby notified for general information that His Excellency the Governor in Executive Council has been pleased to revoke as follows:—

Corres. 3315/09.—That portion of the Order in Council issued under Executive Council Minute No. 2737 dated 10th August, 1910, whereby Reserve Nos. 539, 1224 and 11697 were placed under the control and management of the Gingin Road Board for the purposes of "Water and Stopping Place", "Camping" and "Water", respectively and to approve of the cancellation of the appointment of the Gingin Road Board to control and manage the said reserves, accordingly.

Corres. 4879/06.—The Order in Council issued under Executive Council Minute No. 101 dated 15th January, 1929, whereby Reserve No. 10341 (at Darkan) was vested in the West Arthur Road Board in trust for the purpose of "Recreation" and to approve of the cancellation of the relevant Vesting Order accordingly.

Corres. 7872/19.—The Order in Council dated 26th November, 1919, whereby Reserve No. 17346 was vested in the Hon. the Minister for Water Supply, Sewerage and Drainage in trust for the purpose of "Water" and to approve of the cancellation of the relevant Vesting Order accordingly.

Corres. 1036/63.—That portion of the Order in Council i sued under Executive Council Minute No. 1655 dated 26th June, 1972, whereby Reserve No. 27228 (at Darkan) was vested in the Minister for Community Welfare in trust for "Community Welfare Purposes" and to approve of the cancellation of the relevant Vesting Order accordingly.

Corres. 524/72.—The Order in Council issued under Executive Council Minute No. 1066 dated 4th April, 1973, whereby Reserve No. 31919 (at Boulder) was vested in the Shire of Boulder in trust for the purpose of "Civil Defence" and to approve of the cancellation of the relevant Vesting Order accordingly.

F. W. BYFIELD, Under Secretary for Lands.

CANCELLATION OF RESERVES.

Department of Lands and Surveys, Perth, 23rd August, 1974.

HIS Excellency the Governor in Executive Council has been pleased to approve, under section 37 of the Land Act, 1933-1972, as follows:—

Corres. 6330/96.—Of the cancellation of Reserve No. 4057 (Norseman Lots 457 and 458) "Public Utility". (Plan Norseman Townsite (Hicks and Brockman Street).)

Corres. 9614/98.—Of the cancellation of Reserve No. 6370 (Norseman Lots 461 and 462) "Public Utility". (Plan Norseman Townsite (Simon Street).)

Corres. 9614/98.—Of the cancellation of Reserve No. 6393 (Norseman Lots 447 and 448) "Public Utility". (Plan Norseman Townsite (Brockman Street).)

Corres. 1906/13.—Of the cancellation of Reserve No. 14902 (Ora Banda Lots 102 and 105) "Excepted from Sale". (Plan Ora Banda Townsite (Johnson Street),)

Corres. 7872/19.—Of the cancellation of Reserve No. 17346 (Ngalbain District) "Water". (Plan 40/80)

Corres. 493/31.—Of the cancellation of Reserve No. 20678 (King Location 201) "Aerial Landing Ground". (Plan Lissadell 4 mile.)

Corres. 840/39.—Of the cancellation of Reserve No. 22030 (Canning Location 1023) "Telephone Exchange". (Plan K65-4 (Albany Highway, Gosnells).)

Corres. 4039/52.—Of the cancellation of Reserve No. 23632 (Hines Hill Lot 84) "Rubbish Disposal". (Plan Hines Hill Townsite.)

Corres. 1426/45.—Of the cancellation of Reserve No. 25899 (King Location 204) "Aerodrome". (Plan Lissadell 4 mile.)

Corres. 590/63.—Of the cancellation of Reserve No. 26852 (Kununura lot 598) "Public Buildings (Commonwealth)". (Plan Kununura Townsite (Konkerberry and Messmate Drives).)

Corres. 1036/63.—Of the cancellation of Reserve No. 27228 (Darkan Lot 187) "Community Welfare Purposes", (Plan Darkan Townsite (Coalfields Road).)

Corres. 3051/83, V4.—Of the cancellation of Reserve No. 32195 (Bunbury Lot 543) "Use and Requirements of the Town of Bunbury". (Plan B100-4, B116-4 (Ocean Drive and Hastie Street).)

1529/70. —Of the cancellation of Reserve No. 32668 (at Kwinana) "Public Recreation". (Plan R10-4 (Foster Court-Calista).)

F. W. BYFIELD, Under Secretary for Lands.

AMENDMENT OF BOUNDARIES.

Calingiri Townsite

Department of Lands and Surveys, Perth, 23rd August, 1974.

Corres. 6440/14,V3.—It is hereby notified that His Excellency the Governor in Executive Council has been pleased to approve, under section 10 of the Land Act, 1933-1972, of the amendment of the boundaries of Calingiri Townsite to include the area described in the schedule hereunder.

F. W. BYFIELD, Under Secretary for Lands.

Schedule.

All that portion of land bounded by lines starting from the northeastern corner of Calingiri Townsite Lot 53 (Reserve 24418), a point on the present boundary of Calingiri Townsite, and extending northerly along the prolongation of the eastern boundary of that lot to the southeastern corner of Melbourne Location 3978 (Reserve 32193); thence westerly along the southern boundary of that location and onwards for a distance of 117.34 metres; thence 270 degrees 8 minutes, 521.47 metres to a point on the eastern boundary of Location 3962 (Reserve 26577); thence southerly and southeasterly along boundaries of that location to the north western corner of Calingiri Townsite Lot 41, a point on the present boundary of Calingiri Townsite, and thence westerly along that boundary to the starting point. (Public Plans Calingiri Townsite 32/80.)

CANCELLATION OF PALGARRUP TOWNSITE

Department of Lands and Surveys, Perth, 23rd August, 1974.

Corres. 8317/08,V2.—It is hereby notified that His Excellency the Governor in Executive Council has been pleased to declare, under section 10 of the Land Act, 1933-1972, that Palgarrup Townsite shall cease to exist. (Plan Palgarrup Townsite 439C/40,)

F. W. BYFIELD, Under Secretary for Lands,

INDUSTRIAL DEVELOPMENT (RESUMPTION OF LAND) ACT, 1945.

Dedication of Land.

Department of Lands and Surveys, Perth, 23rd August, 1974.

Corres. 512/60.—His Excellency the Governor in Executive Council has been pleased to approve, under section 11 of the Industrial Development (Resumption of Land) Act, 1945, of the dedication of Canning Location 1759 to the purpose of the said Act. (Plan M241-4 (Anderson Road, Forrestfield))

F. W. BYFIELD, Under Secretary for Lands.

SALE OF UNIVERSITY ENDOWMENT LANDS

Department of Lands and Surveys, Perth, 23rd August, 1974.

Corres. 492/61.—It is hereby notified for general information that His Excellency the Governor in Executive Council has been pleased to approve under the provisions of the University Endowment Act Amendment Act, 1927 of the sale of the undermentioned land:—

Portion of North Fremantle Town Lot 174 and being Lot 3 on Diagram 46839 and being part of the land in Certificate of Title Volume 1138, Folio 844.

F. W. BYFIELD, Under Secretary for Lands.

PARKS AND RESERVES ACT, 1895-1972.

National Parks Board of Western Australia.

Department of Lands and Surveys, Perth, 5th July, 1974.

HIS Excellency the Governor in Executive Council, acting pursuant to the provisions of the Parks and Reserves Act, 1895-1972, has been pleased to approve of the by-laws made by the National Parks Board of Western Australia set forth in the schedule hereunder.

F. W. BYFIELD, Under Secretary for Lands.

Schedule.

BY-LAWS.

Principal by-laws.

1. In these by-laws the National Parks Board By-laws, 1963, published in the Government Gazette on the 29th May, 1963, and amended from time to time thereafter by notices so published are referred to as the principal by-laws.

By-law 34

- 2. By-law 34 of the principal by-laws is amended-
 - (a) as to sub-bylaw (1), by inserting after the passage "John Forrest National Park" the passage, "Walyunga National Park"; and
 - (b) by adding after sub-bylaw (5) a new sub-bylaw as follows:—
 - (6) The fees and charges to be paid within the Geikie Gorge National Park are as follows—

	Ф
Camping Site (daily)	 0.50
Boating Trips—	
First Trip—	
Adults	 2.50
Children under 15 years of age	 1.00
Second or subsequent trip-	
Adults	 1.50
Children under 15 years of age	 0.50

The above by-laws were duly passed at a meeting of the National Parks Board of Western Australia held on the 21st day of June, 1974.

C. F. H. JENKINS, President.

F. G. SMITH,

Director.

OPEN FOR SALE.

Ravensthorpe Lot 38.

Department of Lands and Surveys, Perth, 23rd August, 1974.

Corres. 4317/55.

HIS Excellency the Governor in Executive Council has been pleased to approve under section 45A of the Land Act, 1933-1972, of Ravensthorpe Lot 38 being made available for sale in fee simple for the purpose of "Extensions to Hotel-Motel" at the purchase price of three hundred dollars (\$300) and subject to the following conditions:—

The purchaser shall erect on the lot purchased Hotel-Motel Extensions to comply with Legal Authority by-laws within two years

from the date of sale. If this condition shall not have been complied with in the time prescribed, the land shall be absolutely forfeited together with all purchase money and fees that may have been paid.

A transfer of the License will not be approved nor a Crown Grant issued for the lot until the purchaser has complied with the building condition.

Applications, accompanied by a deposit of \$30 must be lodged at the Department of Lands and Surveys, Perth, on or before Wednesday, 18th September, 1974.

Balance of purchase money shall be paid within twelve months from the date of approval of the application by four quarterly instalments on the first days of January, April, July and October, All applications lodged on or before the closing date will be treated as having been received on that date, and if there are more applications than one for the lot, the application to be granted will be decided by the Land Board.

(Plan Ravensthorpe Townsite (Spence Street).)
F. W. BYFIELD,
Under Secretary for Lands.

OPEN FOR SALE. Chidlow Lot 217.

Department of Lands and Surveys, Perth, 23rd August, 1974.

Corres. 6057/50.

HIS Excellency the Governor in Executive Council has been pleased to approve under section 45A of the Land Act, 1933-1972, of Chidlow Lot 217 being made available for sale in fee simple for "Residential Purposes" at the purchase price of one thousand eight hundred dollars (\$1800) and subject to the following conditions:—

- The purchaser shall erect on the lot purchased a residence to comply with Local Authority by-laws within two years from the date of sale. If this condition shall not have been complied with in the time prescribed, the land shall be absolutely forfeited together with all purchase money and fees that may have been paid.
- A transfer of the License will not be approved nor a Crown Grant issued for the lot until the purchaser has complied with the building condition.

Applications, accompained by a deposit of \$180 must be lodged at the Department of Lands and Surveys, Perth, on or before Wednesday, 18th September, 1974.

Balance of purchase money shall be paid within twelve months from the date of approval of the application by four quarterly instalments on the first days of January, April, July and October.

All applications lodged on or before the closing date will be treated as having been received on that date, and if there are more applications than one for the lot, the application to be granted will be decided by the Land Board.

(Plan Chidlow Townsite (Tottenham Street).)

F. W. BYFIELD, Under Secretary for Lands.

NOW OPEN.

Coolgardie Lot 2116.

Department of Lands and Surveys, Perth, 23rd August, 1974.

Corres. 1867/36.

HIS Excellency the Governor in Executive Council has been pleased to approve under section 45A of the Land Act, 1933-1972, of Coolgardie Lot 2116 being made "Now Open" for sale in fee simple at the purchase price of three hundred dollars (\$300.00) and subject to the payment for improvements at valuation, in cash, should the successful applicant be other than the former lessee.

Applications must be lodged at the Department of Lands and Surveys, Perth.

If there are more applications than one for the lot, the application to be granted will be decided by the Land Board.

(Plan Coolgardie 9:11 (Ellis and Renou Streets).)

F. W. BYFIELD, Under Secretary for Lands.

OPEN FOR SALE.

Morawa Lots 387, 405, 406 and 407.

Department of Lands and Surveys,

Perth, 23rd August, 1974.

Corres, 5425/50.

HIS Excellency the Governor in Executive Council has been pleased to approve under section 45A of the Land Act, 1933-1972, of Morawa Lots 387, 405,

406 and 407 being made available for sale in fee simple for Residential Purposes only at the purchase price of three hundred and fifty dollars (\$350.00) per lot and subject to the following conditions:—

- The purchaser shall erect on the lot purchased a residence to comply with local authority by-laws within two years from the date of sale. If this condition shall not have been complied with in the time prescribed, the land shall be absolutely forfeited together with all purchase money and fees that may have been paid.
- A transfer of the license will not be approved nor a Crown grant issued for the lot until the purchaser has complied with the building condition.

Applications, accompanied by a deposit of thirty-five dollars (\$35.00) per lot, must be lodged at the Department of Lands and Surveys, Perth, on or before Wednesday, 18th September, 1974.

Balance of purchase money shall be paid within twelve months from the date of approval of the application by four quarterly instalments on the first days of January, April, July and October.

All applications lodged on or before the closing date will be treated as having been received on that date, and if there are more applications than one for any lot, the application to be granted will be decided by the Land Board.

(Plan Morawa Townsite (Tubby Street).)

F. W. BYFIELD, Under Secretary for Lands.

OPEN FOR SALE.

Nyabing Lots 106, 114, 115 and 116.

Department of Lands and Surveys,
Perth, 23rd August, 1974.

Corres. 4405/51.

HIS Excellency the Governor in Executive Council has been pleased to approve under section 45A of the Land Act, 1933-1972, of Nyabing Lots 106, 114, 115 and 116 being made available for sale in fee simple for "Residential Purposes" at the purchase price of two hundred dollars (\$200.00) per lot and subject to the following conditions:—

- (a) The purchaser shall erect on the lot purchased a residence to comply with local authority by-laws within two years from the date of sale. If this condition shall not have been complied with in the time prescribed, the land shall be absolutely forfeited together with all purchase money and fees that may have been paid.
 - A transfer of the license will not be approved nor a Crown grant issued for the lot until the purchaser has complied with the building condition.
- (b) The purchaser of each lot shall fill the lot to a level specified by the local authority, if required.
- (c) A limit of one lot per person shall apply and for the purposes of this condition, husband and wife are deemed to be one.

Applications, accompanied by a deposit of twenty dollars, must be lodged at the Department of Lands and Surveys, Perth, on or before Wednesday, 18th September, 1974.

Balance of purchase money shall be paid within twelve months from the date of approval of the application by four quarterly instalments on the first days of January, April, July and October.

All applications lodged on or before the closing date will be treated as having been received on that date, and if there are more applications than one for any lot, the application to be granted will be decided by the Land Board.

(Plan Nyabing Townsite (Bourke and George Streets).)

F. W. BYFIELD, Under Secretary for Lands.

LAND OPEN FOR SELECTION

Department of Lands and Surveys,

Perth, 23rd August, 1974.

IT is hereby notified, for general information, that the areas scheduled hereunder are available for selection under Part V of the Land Act, 1933-1972, and the regulations appertaining thereto, subject to the provisions of the said Act.

Applications must be lodged at the Department of Lands and Surveys, Pertli, not later than the date specified but may be lodged before such date if so desired.

All applications lodged on or before such date will be treated as having been received on the closing day, and if there are more applicants than one for any block, the application to be granted will be determined by the Land Board. Any lands remaining unselected will continue available until applied for or otherwise dealt with.

If a Land Board sitting becomes necessary, the applicants for the blocks will be duly notified of the date, time, and place of the meeting of the Board, and there shall be an interval of at least seven days between the closing date and the sitting of the Board

SCHEDULE

APPLICATIONS TO BE LODGED NO LATER THAN WEDNESDAY, 28th AUGUST, 1974

District and Location No.	tion No. Area Price		Plan	Corres. No.	Locality
Oldfield 1245 (i) (j)	hectares 601 · 982 5	\$4 463,00 purchase price (incl. Survey fee)	422/80	1167/74	Near Stokes Inlet

- (i) Available under Section 53 of the Land Act.
- (j) Subject to Mining Conditions.

F. W. BYFIELD, Under Secretary for Lands.

LAND OPEN FOR SELECTION

Department of Lands and Surveys, Perth, 23rd August, 1974.

IT is hereby notified, for general information, that the areas scheduled hereunder are available for selection under Part V of the Land Act, 1933-1971, and the regulations appertaining thereto, subject to the provisions of the said Act.

Applications must be lodged at the Department of Lands and Surveys, Perth, not later than the date specified but may be lodged before such date if so desired.

All applications lodged on or before such date will be treated as having been received on the closing day, and if there are more applicants than one for any block, the application to be granted will be determined by the Land Board. Any lands remaining unselected will continue available until applied for or otherwise dealt with.

If a Land Board sitting becomes necessary, the applicants for the blocks will be duly notified of the date, time, and place of the meeting of the Board, and there shall be an interval of at least seven days between the closing date and the sitting of the Board.

SCHEDULE

APPLICATIONS TO BE LODGED NO LATER THAN WEDNESDAY, 18th SEPTEMBER, 1974

District and Location No.	Area	Price	Plan	Corres. No.	Locality
Којопир 9183 (і) (ј) (т)	hectares 62·040 8	\$530,00 purchase price (incl. Survey fee)	Nyabing 1:50 000	2752/13	About 7 kilometres N.E. of Nyabing Townsite

- (i) Available under Section 53 of the Land Act.
- (j) Subject to Mining Conditions.
- (m) Available to adjoining holders and holders of nearby land who are capable, in the opinion of the Minister, of conveniently working their land and this land as one holding.

F. W. BYFIELD, Under Secretary for Lands.

OPEN FOR PASTORAL LEASING. (Under Part VI of the Land Act, 1933-1972.)

North West Division—Forrest District.

Corres. 6102/49, V.3.

IT is notified for general information that the area of approximately 38.753 hectares as described in the Schedule below, has been made available for Pastoral Leasing as from Wednesday 2nd October, 1974, subject to the conditions that a Pastoral Lease of this land, may only be granted to a lessee of land in the same locality.

Applications, accompanied by a deposit of \$50.50 must be lodged at the Department of Lands and Surveys, Perth, not later than Wednesday 2nd October, 1974.

In accordance with the provisions of the Land Act this land is made available for pastoral leasing at an interim rental of \$1.00 per thousand acres. The final rent will be fixed by the Minister on the advice of the Pastoral Appraisement Board.

All applications lodged on or before that date will be treated as having been received on the closing date, and if there are more applications than one for the area, the application to be granted will be decided by the Land Board.

F. W. BYFIELD, Under Secretary for Lands.

Schedule.

North West Division—Forrest District.

All that portion of land bounded by lines starting from a point situate at the intersection of the northeastern boundary of Forrest Location 65, (Lease 3116/3687,) and a southern boundary

of Pastoral Lease 3114/709: thence east five thousand three hundred and fifty four metres; thence south seven thousand two hundred and ninety six metres; thence east five thousand eight hundred and twenty eight metres; thence north nine thousand three hundred and eighty five metres; thence east four thousand six hundred and four metres; thence south thirteen thousand four hundred metres; thence east seven thousand two hundred and four metres; thence south fourteen thousand six hundred and ninety three metres; thence west fifteen thousand and nine metres and thence generally northwesterly along the northeastern boundary of Forrest Location 65, (Lease 3116/3687,) to the starting point. Excluding Forrest Locations 21, 22, 23, 24, Reserve Number 13622 and Road. Area: 38 753 hectares. (Plan Marble Bar 1:250:000.)

OPEN FOR PASTORAL LEASING.

Under Part VI of the Land Act, 1933-1972.

North West Division-Lyons and Teano Districts.

Corres, 1860/73, 23rd August, 1974.

IT is notified for general information that the areas as described in the Schedule below, have been made available for Pastoral Leasing as from Wednesday 2nd October, 1974, subject to the conditions that a Pastoral Lease of this land, may only be granted to a lessee of land in the same locality.

Applications, accompanied by the respective deposits as shown on the schedule hereunder must be lodged at the Department of Lands and Surveys, Perth, not later than Wednesday 2nd October, 1974.

In accordance with the provisions of the Land Act this land is made available for pastoral leasing at an interim rental of \$1.00 per thousand acres. The final rent will be fixed by the Minister on the advice of the Pastoral Appraisement Board.

All applications lodged on or before that date will be treated as having been received on the closing date, and if there are more applications than one for the respective area, the application to be granted will be decided by the Land Board.

W. BYFIELD, Under Secretary for Lands.

Schedule.

Area "A" Lyons District.

All that portion of land bounded on the West by Pastoral Lease 3114/639 (Yinnetharra), on the North by Pastoral Lease 3114/715 (Mt. Phillip) on the East by Pastoral Leases 3114/827 (Mt. James) and 3114/731 (Dalgety Downs) and on the South by Pastoral Lease 3114/731 (Dalgety Downs). Area: About 32,914 hectares (about 81,300 acres). Deposit—\$43.50.

Area "B" Lyons District.

All that portion of land bounded on the South, West and North by Pastoral Lease 3114/731 (Dalgety Downs) and on the East by Pastoral Lease 3114/887 (Mt. James). Area: About 4 379 hectares (about 10 816 acres). Deposit—\$8.00.

Area "C" Lyons District.

Area Co Lyons District.

All that portion of land bounded on the West by Pastoral Lease 3114/715 (Mt. Phillip), on the North and East by Pastoral Lease 3114/770 (Cobra) and on the South by Pastoral Lease 3114/887 (Mt. James). Area: About 19 700 hectares (about 48 659 acres). Deposit—\$27.00.

Area "D" Lyons District.

All that portion of land bounded on the South and West by Pastoral Lease 3114/887 (Mt. James) and on the North and East by Pastoral Lease 3114/816 (Waldburg). Area: about 2 253 hectares (about 5 565 acres). Deposit—\$5.50.

Area "E" Teano District.

All that portion of land bounded on the South and West by Pastoral Lease 3114/816 (Waldburg), on the North by Pastoral Lease 3114/525 (Mt. Augustus) and on the East by Pastoral Lease 3114/787 (Woodlands). Area: about 11867 hectares (about 29311 acres). Deposit-\$17.50.

(Plans Mt. Egerton and Mt. Phillip.)

LOCAL GOVERNMENT ACT, 1960-1973.

Regazettal of Closure of Roads.

WHEREAS Alexander Gordon Burns, Jeannette Burns, Dorothy Rose Bissett and Leslie David Bissett, being the owners of the land over or along which the undermentioned road extends have applied to the Town of Albany to close the said road which is more particularly described herewarder, that is to say: under, that is to say:

Albany.

Corres. 1555/66.

A.311. (a) All that portion of Geake Street, Albany surveyed and shown on Lands and Surveys Diagram 80122 as Plantagenet Locations 7218 and

(b) The whole of the road widening surveyed and bordered blue on Lands and Surveys Diagram 80122.

(Public Plan A13-4.)

(The notice published in the Government Gazette dated 14th June, 1974, page 1900, is hereby superseded.)

WHEREAS the Conservator of Forests, being the owner of the land over or along which the undermentioned road extends has applied to the Shire of Harvey to close the said road which is more particularly described hereunder, that is to say:-

Harvey.

Corres. 742/08, V 2.

H.72. All that portion of Road No. 3451 through Wellington Location 5015 and 1533 and portion of State Fore t No. 14; from a northwestern boundary of location 5015 to a point situate 210 degrees 29 minutes, 137.78 metres from the southernmost northwestern corner of Road No. 15115. Plan 383C/40 D3.) (Public

(The notice published in the Government Gazette dated 9th August, 1974, page 2953, is hereby superseded.)

And whereas the Council has assented to the said applications; and whereas the Governor in Executive Council has approved these request; it is hereby notified that the said roads are hereby closed.

> F. W. BYFIELD. Under Secretary for Lands,

LOCAL GOVERNMENT ACT, 1960-1973.

Closure of Roads.

WHEREAS the Shire of Belmont and Minister of Water Supply, Sewerage and Drainage, being the owners of the land over or along which the undermentioned road extends have applied to the Shire of Belmont to close the said road which is more particularly described hereunder, that is to say:-

Belmont.

Corres. 3055/60.

B.897. All that portion of Sydenham Street (Road No. 6610) plus widenings excluding the intersecting pertion of Robinson Avenue (Read No. 2716) along the southeastern boundaries of Swan Location 8638 (Reserve 31134) and lot 32 of Location 34; from the northeastern side of Belmont Avenue (Road No. 2717) to a line, being parallel with, and 15.088 metres from the southwestern side of Abernethy Road (Road No. 2715). (Public Pian P222-4.) WHEREAS Millars (W.A.) Pty. Ltd., being the owner of the land over or along which the undermentioned road extends has applied to the Shire of Boulder to close the said road which is more particularly described hereunder, that is to say:—

Boulder.

Corres. 2309/73.

B.890. All that portion of Right of Way along the northeastern boundaries of Kalgoorlie lots 1069 and 1072; from a line in prolongation northeasterly of the northwestern boundary of the said lot 1069 to a line joining the eastern corner of lot 1072 and the southern corner of lot 1071. (Public Plan Kalgoorlie-Boulder, Sheet 2.)

WHEREAS the Minister for Lands, being the owner of the land over or along which the undermentioned road extends has applied to the Shire of Busselton to close the said road which is more particularly described hereunder, that is to say:—

Busselton

Corres. 3320/65.

B.886. All that portion of road number 12177, now comprised in the drain reserve as shown coloured pink on Lands and Surveys Diagram 71990. (Public Plan 413A/40.)

WHEREAS Margaret Eva Kahan, being the Executor of the Will of Raoul Robellaz Kahan, R. Stevenson Pty. Ltd. and William Thomas Norrish and Gordon Ronald Adams, being the owners of the land over or along which the undermentioned roads extend have applied to the Shire of Kojonup to close the said roads which are more particularly described hereunder, that is to say:—

Kojonup.

Corres. 773/72.

K.742. (a) All that portion of surveyed road along the western boundaries of Kojonup Locations 1891 and 2108, part of the northern boundary and the eastern boundary of Location 35, from the southeastern side of Road No. 351 to the northern side of Road No. 811.

(b) All that portion of surveyed road along part of the northern boundary and the eastern boundary of Kojonup Location 2188; from the eastern boundary of Location 2755 to the north eastern side of Road No. 811. (Public Plan Kojonup 1:50 000 C2 Carlecatup 1:50 000 A2.)

WHEREAS Maurice Bertram Brown and Michael Gerard Lynch, being the owners of the land over or along which the undermentioned road extends have applied to the Shire of Kondinin to close the said road which is more particularly described hereunder, that is to say:—

Kondinin.

Corres. 2784/73.

K.750. All that portion of surveyed road through Roe Locations 1455 and 1318; from a line in prolongation northerly of the eastern side of Road No. 9408 to the northwestern side of Road No. 11146. (Public Plan: 346/80 A.4.)

WHEREAS the Minister for Lands, being the owner of the land over or along which the undermentioned road extends has applied to the Shire of Yilgarn to close the said road which is particularly described hereunder, that is to say:—

Yilgarn.

Corres. 2311/73.

Y.169. (a) The whole of the partly surveyed road along the northern boundary of Jilbadji Location 636; from the southwestern side of Road No. 9924 to its terminus at a line in prolongation northward of the western boundary of the said Location.

(b) The whole of the surveyed road, along part of the western boundary of Jilbadji Location 497, now comprised in Location 932, surveyed and shown bordered green on Original Plan 13211.

(Public Plan 23/80 A and B 1.)

WHEREAS the Minister for Lands, being the owner of the land over or along which the undermentioned road extends has applied to the Shire of Manjimup to close the said road which is particularly described hereunder, that is to say:—

Manjimup.

Corres. 4188/68.

M.874. All those portions of road shown coloured blue on Lands and Surveys Miscellaneous Plan No. 657. (Public Plans 453c/40 and 453/80.)

WHEREAS the Minister for Lands, being the owner of the land over or along which the undermentioned road extends has applied to the Shire of Dandaragan to close the said road which is more particularly described hereunder, that is to say:—

Dandaragan.

Corres. 1629/74.

D.551. (a) All that portion of Beach Road now comprised in Cervantes lot 270, as surveyed on Lands and Surveys Original Plan 11307.

(b) All that portion of road bounded by lines starting from a point situate on the northern side of Beach Road 105 degrees 33 minutes, 131.68 metres, from the eastern alignment of Granada Drive and extending 105 degrees 33 minutes, about 115.87 metres; thence 251 degrees 34 minutes, about 89.92 metres; thence 296 degrees 34 minutes, 8.53 metres and thence 341 degrees 34 minutes, 58.56 metres to the starting point.

(Public Plan Cervantes Regional.)

This notice hereby supersedes the notice published in the *Government Gazette* dated 9th August, 1974, page 2953.

And whereas the Council has assented to the said applications; and whereas the Governor in Executive Council has approved these requests; it is hereby notified that the said roads are hereby closed

F. W. BYFIELD, Under Secretary for Lands.

LOCAL GOVERNMENT ACT, 1960-1973.

Department of Lands and Surveys, Perth, 23rd August, 1974.

IT is hereby declared that, pursuant to the resolution of the City of Fremantle, passed at a meeting of the Council held on or about 14th August, 1972, the undermentioned lands have been set apart, taken, or resumed under section 17 of the Public Works Act, 1902, for the purpose of a new read, that is to say:—

Fremantle.

2878/69 (R.4398).

Road No. 15216 (Parry Street). A strip of land 15.09 metres wide, widening as delineated and coloured dark brown on Lands and Surveys Diagram 80588, commencing at the northwestern corner of Fremantle Lot 461 and extending as surveyed southerly along the western boundaries of the said lot and lot 1602 (Reserve No. 17684) to and along the western boundaries of lots 1603 (Reserve No. 17684) and 484 to the northern side of Holdsworth Street.

Reserve No. 17684 is hereby reduced by 638 square metres.

(Public Plan F56-2N.E.)

IT is hereby declared that, pursuant to the resolution of the City of South Perth, passed at a meeting of the Council held on or about 26th September, 1972, the undermentioned lands have been set apart, taken, or resumed under section 17 of the Public Works Act, 1902, for the purpose of a new road, that is to say:—

South Perth.

L. & S. 853/73 (MR945), M.R.D. 594/71.

Road No. 124 (Canning Highway—Widening of part). Those portions of Swan Location 37 as delineated and coloured dark brown on Original Plan 13184.

171 square metres being resumed from Swan Location 37.

(Notice of intention to resume gazetted 14th September, 1973.)

(Public Plan P237-4.)

IT is hereby declared that, pursuant to the resolution of the Shire of Boyup Brook, passed at a meeting of the Council held on or about 14th August, 1972, the undermentioned lands have been set apart, taken, or resumed under section 17 of the Public Works Act, 1902, for the purpose of a new road, that is to say:—

Boyup Brook.

5068/47 (R.4409).

Road No. 15223. (i) A strip of land 20.12 metres wide commencing on the eastern side of Road No. 4209 within Crown land and extending as surveyed generally south eastward through the said Crown land to the southwestern corner of Nelson Location 1849.

(ii) Widening and Deviation of part. That portion of Crown land as delineated and coloured mid brown on Original Plan 13093.

Road No. 4209 (widening of part). That portion of Crown land as delineated and coloured mid brown on Original Plan 13093.

(Public Plan 438/40 DE2.)

IT is hereby declared that, pursuant to the resolution of the Shire of Dardanup, passed at a meeting of the Council held on or about 13th March, 1972, the undermentioned lands have been set apart, taken, or resumed under section 17 of the Public Works Act, 1902, for the purpose of a new road, that is to say:—

Daidanup.

4216/68 (R.4389).

Road No. 179 (widening of part). That portion of Collie Agricultural Area Lot 3 as delineated and coloured dark brown on Lands and Surveys Diagram 80521.

487 square metres being resumed from Collie Agricultural Area Lot 3.

(Public Plan B104-4.)

IT is hereby declared that, pursuant to the resolution of the Shires of Kalamunda and Armadale-Kelmscott, passed at a meeting of the Council held on or abeat 9th June, 1970, and 28th September, 1970, respectively the undermentioned lands have been set apart, taken, or resumed under section 17 of the Public Works Act, 1902, for the purpose of a new road, that is to say:—

Kalamunda-Armadale-Kelmscott.

786/43 (R.4406).

Road No. 6564 (widening of part). Those portions of Crown Land as delineated and coloured mid brown on Lands and Surveys Diagram 61574 and Original Plan 12294. (Public Plan K84-4.)

IT is hereby declared that, pursuant to the resolution of the Shire of Koorda, passed at a meeting of the Council held on or about 19th October, 1972, the undermentioned lands have been set apart, taken, or resumed under section 17 of the

Public Works Act, 1902, for the purpose of a new road, that is to say:—

Koorda.

590/15 (R.4402).

Road No. 15218. (i) A strip of land 20.12 metres wide, widening as delineated and coloured dark brown on Lands and Surveys Diagram 67954 commencing at the northeastern corner of Ninghan Location 2651 and extending as surveyed southerly along the western boundaries of the said location and location 146 to the southwestern corner of the last mentioned location. That portion of Road No. 5196 contained in Diagram 67954 is hereby superseded.

(ii) Widening of part. That portion of Ninghan Location 146 as delineated and coloured dark brown on Lands and Surveys Diagram 80345.

2.5809 hectares being resumed from Ninghan Location 146.

(Public Plan 56/80 D2.)

IT is hereby declared that, pursuant to the resolution of the Shire of Manjimup, passed at ε meeting of the Council held on or about 14th September, 1961, the undermentioned lands have been set apart, taken, or resumed under section 17 of the Public Works Act, 1902, for the purpose of a new road, that is to say:—

Manjimup.

2719/61 (MR946), M.R.D. 967/61.

Road No. 12992. (i) (Extension). A strip of land 20.12 metres wide, widening in part, leaving the eastern terminus of the present road on a southern boundary of State Forest No. 48 and extending as surveyed north eastward along the said boundary of the said State Forest to the western boundary of Walpole River Foreshore Reserve, then recommence on the eastern boundary of the said foreshore reserve and extending as surveyed north eastwards and eastwards along a southern boundary of Class "A" Reserve No. 31362, Reserve 21092 and the former Reserve to the western side of Road No. 10426.

(ii) Widenings and Deviations of part. Those portions of Crown Land, State Forest No. 48, Walpole Foreshore River Reserve, Crown Land, Reserve No. 21092 and Crown Land as delineated and coloured dark brown on Original Plan 9007.

Road No. 14834. A strip of land varying in width commencing on the southern side of a surveyed road on the northern boundary of Walpole Lot 231 and extending as delineated and coloured dark brown on Lands and Surveys Diagram 68460 southerly along the western severance of the said lot to a northern boundary of Class "A" Reserve No. 31362.

Reserve 21092 and Class "A" Reserve No. 31362 are hereby reduced by 5 266 square metres and 2.1193 hectares respectively.

State Forest No. 48 is hereby reduced by 1.4873 hectares accordingly.

(Public Plan Walpole Townsite and 453C/40.)

IT is hereby declared that, pursuant to the resolution of the Shire of Manjimup, passed at a meeting of the Council held on or about 19th September, 1972, the undermentioned lands have been set apart, taken, or resumed under section 17 of the Public Works Act, 1902, for the purpose of a new road, that is to say:—

Manjimup.

2467/72 (R.4407).

Road No. 3491 (Re-Gazettal to agree with Resurvey). A strip of land 20.12 metres wide, widening at its commencement, commencing on the eastern side of Road No. 3438 within State Forest No. 38 and extending as delineated and coloured mid brown on Original Plan 13098 south eastward through the said State Forest to the western boundary of Nelson Location 12150 (Public Plan 443A/40 A2.)

IT is hereby declared that, pursuant to the resolution of the Shire of Tammin, passed at a meeting of the Council held on or about 26th August, 1970, the undermentioned lands have been set apart, taken, or resumed under section 17 of the Public Works Act, 1902, for the purpose of a new road, that is to say:—

Tammin.

3443/11 (R.4408).

Road No. 15222. A strip of land 20.12 metres wide, widening at its terminus, commencing on a northern boundary of Avon Location 13769 and extending as delineated and coloured dark brown on Lands and Surveys Diagram 75926 southwestward through the said location and Location 10642 to the western boundary of the last mentioned location.

Road No. 10007. (i) Extension. A strip of land 20.12 metres wide leaving the terminus of the present road at the southwestern corner of Aven Location 11507 and extending generally westward to and along the southern boundaries of Locations 27483 (Reserve No. 23586), 27481 (Reserve No. 21603) and again 27483 to the southwestern corner of the lastmentioned location.

- (ii) Widening of part. That portion of Avon Location 11486 as delineated and coloured dark brown on Lands and Surveys Diagram 75927.
- 1.3406 hectares being resumed from Avon Location 13769.
- 519 square metres being resumed from Avon Location 10642.
- 1.2799 hectares being resumed from Avon Location 11486.

(Public Plans Kellerberrin 2434-IV A1 and 2 and Yorkrakine 2435-III.)

TT is hereby declared that, pursuant to the resolution of the Shire of Toodyay, passed at a meeting of the Council held on or about 6th November, 1972, the undermentioned lands have been set apart, taken, or resumed under section 17 of the Public Works Act, 1902, for the purpose of a new road, that is to say:—

Toodyay.

6297/05 (R.4403).

Road No. 753 (widening of part). That portion of Norman Estate Lot 24 as delineated and coloured dark brown on Lands and Surveys Diagram 80344.

1525 square metres resumed from Norman Estate Lot 24.

(Public Plan 27A/40 C2.)

IT is hereby declared that, pursuant to the resolution of the Shire of Toodyay, passed at a meeting of the Council held on or about 17th June, 1974, the undermentioned lands have been set apart, taken, or resumed under section 17 of the Public Works Act, 1902, for the purpose of a new road, that is to say:—

Toodyay.

5282/00 (R.4405),

Road No. 1147 (widening of part). That portion of the Clackline-Bolgart Discontinued Railway extending southeastwards from a line in prolongation northeastward of the southernmost southeastern boundary of portion of Avon location U3 on Land Titles Office Diagram 6203 to a southwestern corner of Lot 34A of Avon Location U3.

Road No. 15219. A strip of land varying in width (formerly portion of the Clackline-Bolgart Discontinued Railway) commencing at the northeastern corner of the portion of Avon Location U3 on Land Titles Office Diagram 6203 and extending southerly along the eastern boundary of the said location to a line in prolongation northeastward of the southernmost southeastern boundary of that location.

(Public Plan Toodyay 40, Sheet 2.)

IT is hereby declared that, pursuant to the resolution of the Shire of Yilgarn, passed at a meeting of the Council held on or about 17th December, 1971, the undermentioned lands have been set apart, taken, or resumed under section 17 of the Public Works Act, 1902, for the purpose of a new road, that is to say:—

Yilgarn.

2453/72 (MR947), M.R.D. 1266/71.

Road No. 15220. (i) A strip of land varying in width commencing at the northwestern corner of Yilgarn Agricultural Area Lot 17 and extending as surveyed and as delineated and coloured midbrown on Original plan 13151 generally southerly along the western boundaries of the said lot and Yilgarn Location 54, Lease 3116/5620 to the northwestern boundary of Southern Cross Lot 715, thence southwesterly along the northwestern boundaries of the said lot and Lot 714, to and along the northwestern boundary of Lot 713 to the north side of Arcturus Street.

(ii) Widening of part. That portion of Southern Cross Lot 713 as delineated and coloured dark brown on Original Plan 13151.

Road No. 15221. A strip of land varying in width commencing on the northern boundary of Southern Cross Lot 708 (Reserve No. 5917) and extending as delineated and coloured mid brown on Original Plan 13151 southeastward through the said lot to its southern boundary.

5061 square metres being resumed from Southern Cross Lot 713.

Reserve No's. 8849, 2950, 31426 and 5917 are hereby reduced by 1564 square metres, 1.4466 hectares, 3556 square metres and 6438 square metres accordingly.

(Notice of intention to resume gazetted 24th May, 1974.)

(Public Plan Southern Cross Townsite North.)

And whereas His Excellency the Governor has declared that the said lands have been set apart, taken, or resumed for the purpose of the said roads, and that plans of the said lands might be inspected at the Department of Lands and Surveys, Perth, it is hereby notified that the lands described above are roads within the meaning of the Local Government Act, 1960-1973, subject to the provisions of the said Act.

Dated this 14th day of August, 1974.

By Order of His Excellency,

K. A. RIDGE, Minister for Lands.

Forests Department, Perth, 6th August, 1974.

HIS Excellency the Governor in Council has approved the following:—

Resignations:

Birch, Darryl William, Technical Assistant, level F.2, Forests Department, Como. as from the close of business on 26th June, 1974.

Hardy, Jacqueline Lea, Clerical Assistant, level FC.2, Forests Department, Margaret River, as from the close of business on 6th September, 1974.

Appointments:

Smith, Bethwyn Joy, to the permanent staff as Laboratory Assistant, level FL.1, Forests Department, Como, as from 18th August, 1974, subject to six months probation, medical examination. X-Ray and Superannuation or Life Assurance.

Sinibaldi, Rosalba, to the permanent staff as Technical Assistant, level F.2 (F), Forests Department, Como, as from 21st July, 1974, subject to six months probation, medical examination, X-Ray and Superannuation or Life Assurance.

Confirmation of Appointment:

Davis, Jennifer, to the permanent staff as Clerical Assistant, level FC.2, Forests Department Harvey, as from 17th January, 1974.

B. J. BEGGS, Conservator of Forests.

BUSH FIRES ACT, 1954. (Section 38.)

Appointment of Bush Fire Control Officers.

Bush Fires Board,
Perth, 15th August, 1974.

IT is hereby notified that the following Shires have appointed the following persons as Bush Fire Control Officers for their municipalities:—

Chittering: J. Clark.

Wyndham-East Kimberley: D. Baldwin. Bassendean: T. Williams and B. Beech.

The following appointments have been cancelled:—

Wyndham-East Kimberley: R. Bulstrode. Bassendean: M. Wayman and M. Weir.

> J. A. W. ROBLEY, State Bush Fire Control Officer.

BUSH FIRES ACT, 1954. (Section 38.)

Chief and Deputy Fire Control Officer.

Bush Fires Board,
Perth, 15th August, 1974.

IT is hereby notified that the Bush Fires Board has approved of the appointment of Mr. E. J. Johansen as Deputy Chief Fire Control Officer for the Shire of Meekatharra. The appointment of Mr. G. S. Coate as Deputy Chief Fire Control Officer for the Shire of Meekatharra has been cancelled.

J. A. W. ROBLEY, State Bush Fire Control Officer.

BUSH FIRES ACT, 1954. Katanning Shire Council.

NOTICE is hereby given that all owners and or occupiers of land within the Shire of Katanning must prepare firebreaks on or before the 29th October, 1974.

Breaks of not less than eight (8) feet in width must be provided around all property boundaries, but where this is found impracticable, breaks must be prepared as near as possible to such boundaries.

Buildings and Haystacks.

A firebreak at least eight (8) feet wide shall be cleared within one chain of the perimeter of any buildings or haystacks.

Firebreaks must be cleared of all scrub, stubble and any inflammable material and thereafter to maintain such firebreaks clear of all inflammable material until the 15th day of April, 1975.

By Order of the Council,

W. E. BROUGHTON, Shire Clerk.

BUSH FIRES ACT, 1954.

Shire of Three Springs.

Notice to Owners and/or Occupiers of Land in the Shire of Three Springs.

NOTICE is hereby given that all owners and/or occupiers of land within the Shire of Three Springs are required to prepare firebreaks and remove inflammable materials on or before the 1st day of October, 1974, and thereafter to maintain such firebreaks clear of all inflammable materials until the 15th day of April, 1975.

Agricultural Land: On or before the 1st day of October 1974, plough, scarify, cultivate or otherwise clear, and thereafter maintain free of all

inflammable material until the 15th day of April, 1975, firebreaks of not less than six feet in width in the following positions on the land owned by or occupied by you:—

- (a) Inside and along the whole of the situated boundaries of the property or properties occupied by you;
- (b) where buildings or haystacks are situated on the property, additional firebreaks not less than six feet in width must be provided within five chains of the perimeter of such buildings or haystacks, in such a manner as to completely encircle the building or haystacks.
- (c) Variations: Where the land of an owner or occupier, on the boundary abuts an area where it is impracticable to construct a firebreak due to natural causes i.e. Salt Lakes, Breakaways and the like an alternative firebreak may be installed provided that a Fire Control Officer appointed by the Council has inspected and given approval for the alternative firebreak location.
- (d) Developmental Areas and Sand Plain Blocks situated to the west of the Geraldton Highway. A firebreak of not less than thirty feet in width must be installed on the boundaries of all undeveloped scrub country on or before the 1st day of October, 1974, and thereafter maintained free of all infiammable material until the 15th day of April, 1975.

Townsite Land Three Springs and Arrino: On or before the 15th day of November, 1974:—

- (a) Vacant Blocks: On blocks that are less than one half of one acre in size all infiammable material to be cleared off the block, and the block to be maintained in a totally cleared state until the 15th day of April, 1975.
- (b) On blocks exceeding one half of one acre size, provide and maintain until the 15th day of April, 1975 a firebreak of not less than six feet in width on every boundary of the block.
- (c) Blocks containing Buildings or dwellings: Provide and maintain until the 15th day of April, 1975 an effective firebreak of not less than three feet in width around the perimeter of all buildings or groups of buildings and inside along the boundary of the land.
- (d) Variation: Where due to the location of the land it is impracticable to install firebreaks as required an alternative position may be used provided that a Fire Control Officer appointed by the Council has inspected and approved of the alternative location.

The penalty for failing to comply with this notice is a fine of not less than \$10 nor more than \$200 and a person in default is also liable, whether prosecuted or not, to pay the cost of performing the work directed in this notice if it is not carried out by the owner or occupier by the date required by this notice.

By Order of the Council,

H. J. WALSTER, Shire Clerk.

BUSH FIRES ACT, 1954.

Notice to all Owners and/or Occupiers of Land in the Shire of Victoria Plains.

Pursuant to the powers contained in section 33 of the above Act. you are hereby required, on or before the 15th day of October, 1974, to clear of all inflammable material firebreaks not less than eight feet wide in the positions indicated in paragraphs numbered 1, 2, 3, 4 and 5 to this notice and not less than one chain wide in the position as indicated in the paragraph numbered 6 to this notice on all rural and townsite land owned or occupied by

you, and thereafter to maintain the firebreaks clear of all inflammable material up to and including the 1st day of April, 1975.

- Immediately inside all external boundaries of the land and;
- (2) In such other positions as is necessary to divide land in excess of 1500 acres into areas each not exceeding 1000 acres, each completely surrounded by a firebreak and;
- (3) Immediately surrounding any part of the
- land used for pasture or crop and; Immediately surrounding all buildings, haystacks and fuel ramps situated on the land and;
- (5) Immediately surrounding any drum or drums situated on the land which are normally used for the storage of fuel, whether they contain fuel or not; and
- (6) Immediately surrounding all bush which has been bulldozed, chained or prepared in any similar manner for clearing by burning (whether you intend to burn the bush or not).

If it is considered to be impracticable for any reason to clear firebreaks as required by this notice, you may apply to the Council or its duly authorised officer not later than the 5th day of October, 1974, for permission to provide firebreaks in alternative positions on the land. If permission is not granted by the Council or its duly authorised officer, you shall comply with the requirements of this notice.

The penalty for failing to comply with this notice is a fine of not less than \$10 nor more than \$200 and a person in default is also liable, whether prosecuted or not, to pay the cost of performing the work directed in this notice if it is not carried out by the owner or occupier by the date required by this notice.

If the requirements of this notice are carried out by burning, such burning must be in accordance with the relevant provisions of the Bush Fires Act.

By Order of the Council,

F. B. COOPER, Shire Clerk.

13th August, 1974.

BUSH FIRES ACT, 1954. (Section 33.)

Shire of Nannup.

Notice to all Owners and/or Occupiers of Land in the Shire of Nannup.

PURSUANT to the powers contained in section 33 of the above Act, you are hereby required on or before the 15th day of December, 1974 and thereafter up to and including the 1st day of April, 1975 (a) to have firebreaks clear of all inflammable material not less than two metres wide in the following positions on all land owned or occupied by you and additionally (b) to have the whole of any land as described in paragraph B1 hereunder as is owned or occupied by you clear of all inflammable material:-

- A. Rural Land (all land within the Shire other than land within townsites or within areas subdivided for residential purposes).
 - inside all (1) Immediately external boundaries of the land; and
 - (2) Immediately surrounding all buildings and/or haystacks situated on the land.
- B. Urban Land (all land within townsites or within areas subdivided for residential purposes):
 - (1) Where the area of the land is two thousand square metres or less you shall remove all inflammable material from the whole of the land; and
 - (2) Where the area of the land exceeds two thousand square metres you shall clear of all inflammable material firebreaks at least two metres wide immediately inside all external

- boundaries of the land and also immediately surrounding all buildings and/or haystacks or groups of buildings and/or haystacks situated on the land.
- (3) Where a fuel depot is situated on any land for commercial purposes you shall remove all inflammable material from all land occupied by drums used for the storage of inflammable liquid, whether the drums contain inflammable liquid or not, including the land on which ramps for holding the drums are constructed and to a distance of three metres outside the perimeter of any drum, stack of drums, or drum ramp.
- C. Private Pine Plantings: Any pines planted for commercial purposes constitutes a pine plantation and you are hereby required to clear of all inflammable materials firebreaks not less than twenty metres wide around all private plantations.

If it is considered to be impracticable for any reason to clear firebreaks or to remove inflammable material from the land as required by this notice, you may apply to the Council or its duly authorised officer not later than the 8th day of December, 1974 for permission to provide firebreaks in alternative positions or to take alternative action to abate fire hazards on the land.

If permission is not granted by the Council or its duly authorised officer you shall comply with the requirements of this notice.

The penalty for failure to comply with this notice is a fine of not less than \$10 or more than \$200 and a person in default is also liable whether prosecuted or not to pay the cost of performing the work directed in this notice, if it is not carried out by the owner or occupier by the date required by this notice.

If the requirements of this notice are carried out by burning such burning must be in accordance with the relevant provisions of the Bush Fires Act.

By Order of the Council,

D. F. BOULTER, Shire Clerk.

BUSH FIRES ACT, 1954.

Notice to all Owners and/or Occupiers of Land in the Shire of Woodanilling.

PURSUANT to the powers contained in section 33 of the above Act you are hereby required, on or before the 15th day of November, 1974, and thereafter up to and including the 31st day of March, 1975, to have a firebreak not less than the width specified, in the following positions on all land owned or occupied by you:

- Rural Land:
 - 1.1 Immediately inside all external boundaries of all cleared or part cleared land (not less than 8 feet wide);
 - Parallel to and one chain from the boundary of any railway reserve (not less than 8 feet wide);
 - In such other positions as is necessary to divide land in excess of 400 acres into areas not exceeding 400 acres, each completely surrounded by a firebreak (not less than 8 feet wide);
 - Immediately surrounding any part of the land used for crop (not less than 8 feet wide);
 - Immediately surrounding all buildings, haystacks, fuel ramps, storage tanks and drums situated on the land (not less than 16 feet wide).
- 2. Townsite Land:
 - 2.1 All blocks less than half of one acre, have the whole of the land clear of all inflammable material.

2.2 Where the area of land exceeds one half an acre have a firebreak not less than 8 feet in width, immediately inside and around all external boundaries of the land.

If it is considered to be impracticable for any reason to clear firebreaks as required by this notice, you may apply to the Council or its Chief Fire Control Officer not later than the 1st day of November for permission to provide firebreaks in alternative positions on the land. If permission is not granted by this Council or its Chief Bush Fire Control Officer, you shall comply with the requirements of this Notice.

The penalty for failing to comply with this notice is a fine of not less than \$10 nor more than \$200 and a person in default is also liable, whether prosecuted or not, to pay the cost of performing the work directed in this notice, if it is not carried out by the owner or occupier by the date required by this notice.

If the requirements of this notice are carried out by burning, such burning must be in accordance with the relevant provisions of the Bush Fires Act.

By Order of the Council,

K. L. HILL, Shire Clerk.

BUSH FIRES ACT, 1954. (Section 33.)

Shire of Gingin.

Notice to Owners and Occupiers of Land in the Shire of Gingin.

PURSUANT to the Powers contained in section 33 of the above Act, you are hereby required on or before the 8th day of November, 1974, to clear of all inflammable material, firebreaks as set out hereunder on all land owned or occupied by you and thereafter to maintain the firebreaks clear of inflammable material up to and including the 11th day of April, 1975.

- 1. Rural Land: In respect of land owned or occupied by you other than within a townsite you shall—
 - (a) clear firebreaks not less than 3.5 metres (12 feet) wide—
 - (i) immediately inside all external boundaries of the land; and
 - (ii) completely surrounding and not more than 100 metres (5 chain) from the perimeter of all buildings situated on the land; and
 - (b) clear firebreaks not less than 20 metres (1 chain) wide immediately surrounding the land on which bush has been bulldozed, chained or prepared in any similar manner for clearing by burning (whether you intended to burn the bush or not); and
 - (c) Pine Plantations:
 - (i) clear firebreaks not less than 20 metres (1 chain) immediately inside all external boundaries of the land.
 - (ii) internal firebreaks 20 metres (1 chain) wide surrounding compartments of 100 hectares maximum (250 acres).
- 2. Fuel Depots: You shall clear of all inflammable material firebreaks at least 3 metres (10 feet) wide so as to completely surround the perimeter of land occupied by drums used for the storage of inflammable liquids, whether the drums contain inflammable liquid or not, including any land on which ramps for holding the drums are constructed. You shall also clear of all inflammable material all the land within the firebreak required by this paragraph; and
- 3. Urban Land: (All land within the Gingin Townsite), you shall—
 - (a) where the area of land is less than 2 hectares (4 acres), clear of all inflammable

- material firebreaks at least 1 metre (3 feet) wide immediately inside all external boundaries of the land; and
- (b) where the area of the land exceeds 2 hectares (4 acres), clear of all inflammable material firebreaks at least 2 metres (6 feet) wide immediately inside all external boundaries of the land.

If it is considered to be impractical for any reason to clear firebreaks as required by this notice, you may apply to the Council or its duly authorised Officer not later than the 25th day of October, 1974, for permission to provide firebreaks in alternative positions on the land. If permission is not granted by the Council or its duly appointed Officer, you shall comply with the requirements of this notice.

Dated this 15th day of August, 1974.

By Order of the Council,

N. H. V. WALLACE, Shire Clerk.

TOWN PLANNING AND DEVELOPMENT ACT, 1928 (AS AMENDED).

Shire of Carnarvon Interim Development Order No. 4.

T.P.B. 26/10/2/3.

NOTICE is hereby given that His Excellency the Governor in Executive Council has approved of the extension of the Shire of Carnarvon Interim Development Order No. 4 for a further period of 12 months from 31st August, 1974, pursuant to the provisions of section 7B of the Town Planning and Development Act, 1928 (as amended).

E. P. THIEL, Secretary, Town Planning Board. 19th August, 1974.

TOWN PLANNING AND DEVELOPMENT ACT, 1928 (AS AMENDED).

Notice that a Town Planning Scheme Amendment has been Prepared and is Available for Inspection.

City of Perth.

Second Amendment to King and Murray Streets Access Way Town Planning Scheme.

T.P.B. 859/2/10/4, Pt. 1.

NOTICE is hereby given that the Council of City of Perth in pursuance of its powers under the Town Planning and Development Act, 1928 (as amended) has prepared a Town Planning Scheme amendment for the purpose of adding a new clause 16A to amend the traffic control provisions in Part IV of the Scheme.

All plans and documents setting out and explaining the amendment have been deposited at Council House, 27-29 St. George's Terrace, Perth and will be open for inspection without charge during the hours of 8.30 a.m. to 5,00 p.m. on all days of the week except Saturdays, Sundays and Public Holldays until and including the 13th September, 1974.

The plans and documents have also been deposited at the office of the Town Planning Department, Perth and will similarly be open for inspection for the same period between the hours of 10 a.m. and 4 p.m.

Any person desirous of objecting to the amendment should set forth in writing his/her objections and lodge them with Town Clerk, City of Perth, 27-29 St. George's Terrace, Perth, 6000, on or before the 13th September, 1974.

G. O. EDWARDS, Town Clerk. TOWN PLANNING AND DEVELOPMENT ACT, 1928 (AS AMENDED).

Notice that a Town Planning Scheme Amendment has been Prepared and is Available for Inspection.

Town of Cockburn District Zoning Scheme No. 1—Amendment No. 1.

T.P.B. 853/2/23/5, Pt. 1.

NOTICE is hereby given that the Cockburn Town Council in pursuance of its powers under the Town Planning and Development Act, 1928 (as amended) has prepared a Town Planning Scheme amendment for the purpose of rezoning all the lots within the super block bounded by Rockingham Road, Newton Street, Fremantle-Mandurah-Pinjarra Controlled Access Highway Reserve and Barrington Street from Rural to Residential with the exception of Lots 29 and 32 corner Rockingham Road and Barrington Street Pt. Lot 12 Rockingham Road for a depth of 100.584 metres and Pt. Lot 8 corner Rockingham Road and Newton Street.

All plans and documents setting out and explaining the amendment have been deposited at Council Offices, corner Rockingham and Forrest Roads, Hamilton Hill and will be open for inspection without charge during the hours of 9.00 a.m. to 4.00 p.m. on all days of the week except Saturdays, Sundays and Public Holidays until and including the 23rd November, 1974.

The plans and documents have also been deposited at the office of the Town Planning Department, Perth and will similarly be open for inspection for the same period between the hours of 10 a.m. and 4 p.m.

Any person desirous of objecting to the amendment should set forth in writing his/her objections and lodge them with Town Clerk, Town of Cockburn, P.O. Box 21, Hamilton Hill 6163, on or before the 23rd November, 1974.

A. J. ARMAREGO, Town Clerk.

TOWN PLANNING AND DEVELOPMENT ACT, 1928 (AS AMENDED).

Notice that a Town Planning Scheme Amendment has been Prepared and is available for Inspection.

Town of Narrogin Town Planning Scheme No. 1—Amendment No. 8.

T.P.B. 853/4/2/3, Pt. 6.

NOTICE is hereby given that the Narrogin Town Council in pursuance of its powers under the Town Planning and Development Act, 1928 (as amended) has prepared a Town Planning Scheme amendment for the purpose of rezoning Narrogin Town Lot South Part 94 corner Federal and Furnival Streets from Residential to "Office".

All plans and documents setting out and explaining the amendment have been deposited at Town Council Offices, Earl Street, Narrogin and will be open for inspection without charge during the hours of 10 am. to 4 p.m. on all days of the week except Saturdays, Sundays and Public Holidays until and including the 23rd September, 1974.

The plans and documents have also been deposited at the office of the Town Planning Department, Perth, and will similarly be open for inspection for the same period between the hours of 10 a.m. and 4 p.m.

Any person desirous of objecting to the amendment should set forth in writing his/her objections and lodge them with Town Clerk, Town of Narrogin, P.O. Box 188, Narrogin 6312, on or before the 23rd September, 1974.

M. E. BADDELEY, Town Clerk. TOWN PLANNING AND DEVELOPMENT ACT, 1928 (AS AMENDED).

Notice that a Town Planning Scheme Amendment has been Prepared and is Available for Inspection. Shire of Armadale-Kelmscott—Town Planning Scheme No. 1—Amendment No. 13.

T.P.B. 853/2/22/1, Pt. 12.

NOTICE is hereby given that the Armadale-Kelmscott Shire Council in pursuance of its powers under the Town Planning and Development Act, 1928 (as amended) has prepared a Town Planning Scheme amendment for the purpose of rezoning lots 75 and 76 Third Road on the corner with Prospect Road from Single Residential to Commercial-District Shopping.

All plans and documents setting out and explaining the amendment have been deposited at Shire Council Offices, Jull Street, Armadale, and will be open for inspection without charge during the hours of 9.00 a.m. to 4.00 p.m. on all days of the week except Saturdays, Sundays and Public Holidays until and including the 23rd November, 1974.

The plans and documents have also been deposited at the office of the Town Planning Department, Perth and will similarly be open for inspection for the same period between the hours of 10 a.m. and 4 p.m.

Any person desirous of objecting to the amendment should set forth in writing his/her objections and lodge them with Shire Clerk, Shire of Armadale-Kelmscott, P.O. Box 69, Armadale 6112, on or before the 23rd November, 1974.

A. E. RASMUSSEN, Shire Clerk.

Note: This notice replaces that published in the Government Gazette (No. 24) date 29th March, 1974, which is hereby cancelled.

TOWN PLANNING AND DEVELOPMENT ACT, 1928 (AS AMENDED).

Notice that a Town Planning Scheme Amendment has been Prepared and is Available for Inspection. Shire of Armadale-Kelmscott—Town Planning Scheme No. 1—Amendment No. 19.

T.P.B. 853/2/22/1, Pt. 17.

NOTICE is hereby given that the Armadale-Kelmscott Shire Council in pursuance of its powers under the Town Planning and Development Act, 1928 (as amended) has prepared a Town Planning Scheme amendment for the purpose of rezoning Pt. Lot 2 South-West Highway from Single Residential to Special Group Housing.

All plans and documents setting out and explaining the amendment have been deposited at Shire Council Office, Jull Street, Armadale and will be open for inspection without charge during the hours of 9.00 a.m. to 4.00 p.m. on all days of the week except Saturdays, Sundays and Public Holidays until and including the 23rd November, 1974.

The plans and documents have also been deposited at the office of the Town Planning Department, Perth and will similarly be open for inspection for the same period between the hours of 10 a.m. and 4 p.m.

Any person desirous of objecting to the amendment should set forth in writing his/her objections and lodge them with Shire Clerk, Shire of Armadale-Kelmscott, P.O. Box 69, Armadale 6112, on or before the 23rd November, 1974.

A. E. RASMUSSEN, Shire Clerk.

TOWN PLANNING AND DEVELOPMENT ACT, 1928 (AS AMENDED).

Notice that a Town Planning Scheme Amendment has been Prepared and is Available for Inspection. Shire of Bayswater Town Planning Scheme No. 13—Amendment No. 18.

T.P.B 853/2/14/16, Pt 18.

NOTICE is hereby given that the Bayswater Shire Council in pursuance of its powers under the Town Planning and Development Act, 1928 (as amended) has prepared a Town Planning Scheme amendment for the purpose of rezoning Lot 121 on Plan 2683 (1) Swan Loc. V Garratt Road from Residential to Car Park.

All plans and documents setting out and explaining the amendment have been deposited at Shire Office, Slade Street, Bayswater and will be open for inspection without charge during the hours of 9.30 a.m. to 4.00 p.m. on all days of the week except Saturdays, Sundays and Public Holidays until and including the 23rd November, 1974.

The plans and documents have also been deposited at the office of the Town Planning Department, Perth and will similarly be open for inspection for the same period between the hours of 10 a.m. and 4 p.m.

Any person desirous of objecting to the amendment should set forth in writing his/her objections and lodge them with Shire Clerk, Shire of Bayswater, P.O. Box 27, Bayswater 6053, on or before the 23rd November, 1974.

A. A. PATERSON, Shire Clerk.

TOWN PLANNING AND DEVELOPMENT ACT, 1928 (AS AMENDED).

Notice that a Town Planning Scheme Amendment has been Prepared and is Available for Inspection. Shire of Belmont Town Planning Scheme No. 6— Amendment No. 25.

T.P.B. 8532/15/5, Pt. W.

NOTICE is hereby given that the Belmont Shire Council in pursuance of its powers under the Town Planning and Development Act, 1928 (as amended) has prepared a Town Planning Scheme amendment for the purpose of rezoning Lots 153 to 156 inclusive corner of Lapage and Barker Streets, Belmont for Private Clubs and Institutions—Frail Aged Persons Home.

All plans and documents setting out and explaining the amendment have been deposited at Administration Offices, 209 Great Eastern Highway, Belmont and will be open for inspection without charge during the hours of 9.00 a.m. to 4.00 p.m. on all days of the week except Saturdays, Sundays and Public Holidays until and including the 23rd September, 1974.

The plans and documents have also been deposited at the office of the Town Planning Department, Perth and will similarly be open for inspection for the same period between the hours of 10 a.m. and 4 p.m.

Any person desirous of objecting to the amendment should set forth in writing his/her objections and lodge them with Shire Clerk, Shire of Belmont, P.O. Box 164, Belmont 6104, on or before the 23rd September, 1974.

R. H. FARDON, Shire Clerk.

TOWN PLANNING AND DEVELOPMENT ACT, 1928 (AS AMENDED).

Notice that a Planning Scheme has been Prepared and is Available for Inspection.

Shire of Kalamunda Town Planning Scheme No. 9A
—Forrestfield Urban Development Zone.

T.P.B. 853/2/24/12.

NOTICE is hereby given that the Kalamunda Shire Council in pursuance of its powers under the Town Planning and Development Act, 1928 (as amended), has prepared a Planning Scheme with reference to Forrestfield Urban Development Zone for the purpose of—

- (a) making land available for residential purposes and for the other purposes shown on the Scheme Map,
- (b) planning within the Scheme Area suitable roads,
- (c) ensuring the proper drainage of the roads and of those parts of the Scheme Area which require drainage or other such works,

- (d) facilitating and co-ordinating progressive subdivision and development of land within the Scheme Area,
- (e) making provision for land to be used for Public Open Space and drainage purposes,
- (f) making provision for the reticulation of water throughout the Scheme Area,
- (g) making provision for the establishment of sewage disposal facilities throughout the Scheme Area,
- (h) providing for the sharing of the costs of the Scheme among the owners of land in the Scheme Area.

All plans and documents setting out and explaining the Planning Scheme have been deposited at Council Offices, Canning Road, Kalamunda and will be open for inspection without charge during the hours of 9.00 a.m. to 4.30 p.m. on all days of the week except Saturdays, Sundays and Public Holidays, until and including the 13th September, 1974.

The maps and other documents have also been deposited at the office of the Town Planning Department, Perth, and will similarly be open for inspection for the same period between the hours of 10 a.m. and 4 p.m.

Any person desirous of objecting to the Planning Scheme should set forth in writing his/her objections and lodge them with Shire Clerk, Shire of Kalamunda, P.O. Box 42, Kalamunda 6076, on or before the 13th September, 1974.

L. F. O'MEARA, Shire Clerk.

Note: Town Planning Scheme No. 9A replaces No. 9 which is not being proceeded with.

TOWN PLANNING AND DEVELOPMENT ACT, 1928 (AS AMENDED).

Advertisement of Approved Town Planning Scheme Amendment.

Shire of Wyndham-East Kimberley Town Planning Scheme No. 2—Amendment No. 5.

T.P.B. 853/7/5/2, Pt. E.

IT is hereby notified for public information, in accordance with section 7 of the Town Planning and Development Act, 1928 (as amended), that the Minister for Urban Development and Town Planning approved the Shire of Wyndham-East Kimberley Town Planning Scheme amendment on the 19th August, 1974, for the purpose of adding the following additional proviso to Clause 4.3 of Part 4 of the Scheme:—

provided further that the Council may, at its discretion, permit crossings or vehicular access to lots fronting Parry Creek Road between Coolibah Drive and Bandicoot Drive.

W. L. GRANDISON, President.C. T. CASSIDY, Shire Clerk.

TOWN PLANNING AND DEVELOPMENT ACT, 1928 (AS AMENDED).

Notice that a Town Planning Scheme Amendment has been Prepared and is Available for Inspection.

City of Fremantle Town Planning Scheme No. 2—Amendment No. 32.

T.P.B. 853/2/5/4, Pt. 29.

NOTICE is hereby given that the Council of the City of Fremantle, in pursuance of its powers under the Town Planning and Development Act, 1928 (as amended), has prepared a Town Planning

Scheme amendment for the purpose of re-appraising the zoning provisions relating to the North Ward and also an amendment to the Text which specifies that the approval for multiple unit residential development in any G.R. Zone shall be granted only at Council's discretion.

All plans and documents setting out and explaining the amendments have been deposited at Civic Administration Hall, corner William and Newman Streets, Fremantle, and will be open for inspection without charge during the hours of 8.30 a.m. to 5.00 p.m. on all days of the week except Saturdays, Sundays and public holidays until and including the 23rd November, 1974.

The plans and documents have also been deposited at the office of the Town Planning Department, Perth, and will similarly be open for inspection for the same period between the hours of 10 a.m. and 4 p.m.

Any person desirous of objecting to the amendment should set forth in writing his/her objections and lodge them with Town Clerk, City of Fremantle, P.O. Box 324, Fremantle 6160, on or before the 23rd November, 1974.

S. W. PARKS, Town Clerk. TOWN PLANNING AND DEVELOPMENT ACT, 1928 (AS AMENDED).

Advertisement of Resolution Deciding to Prepare a Town Planning Scheme.

Shire of Belmont.

Gabriel Street Town Planning Improvement Scheme No. 10.

NOTICE is hereby given that the Belmont Shire Council of Belmont, on 12th August, 1974, passed the following resolution:—

Resolved that the Town Planning Board, in pursuance of section 19 of the Town Planning and Development Act, 1928 (as amended), prepare the above Town Planning Scheme with reference to an area situate within the Shire of Belmont and enclosed within the inner edge of black border on a plan now produced to the Board and marked and certified by Ralph Henry Fardon under his hand dated the 12th August, 1974, as "Scheme Area Map".

Dated this 19th day of August, 1974.

RALPH H. FARDON, Shire Clerk and Municipal Manager.

METROPOLITAN REGION SCHEME.

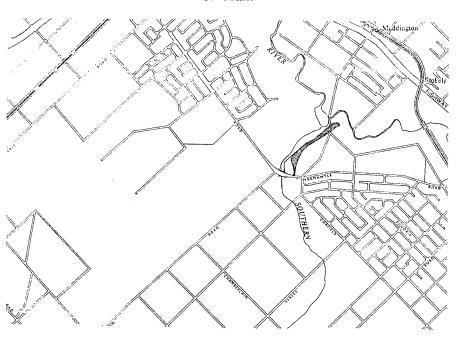
Notice

Files 823.2.25.1; 807.2.25.69; 34906.

NOTICE is hereby given in accordance with the provisions of Clause 15 of the Metropolitan Region Scheme that the Metropolitan Region Planning Authority on 10th July, 1974, by resolution of that Authority altered the boundary of land reserved for Parks and Recreation to include it in the Urban Zone in the manner set out in the accompanying schedule.

D. M. STOTTER, Acting Secretary, Metropolitan Region Planning Authority.

Schedule.



URBAN ZONE

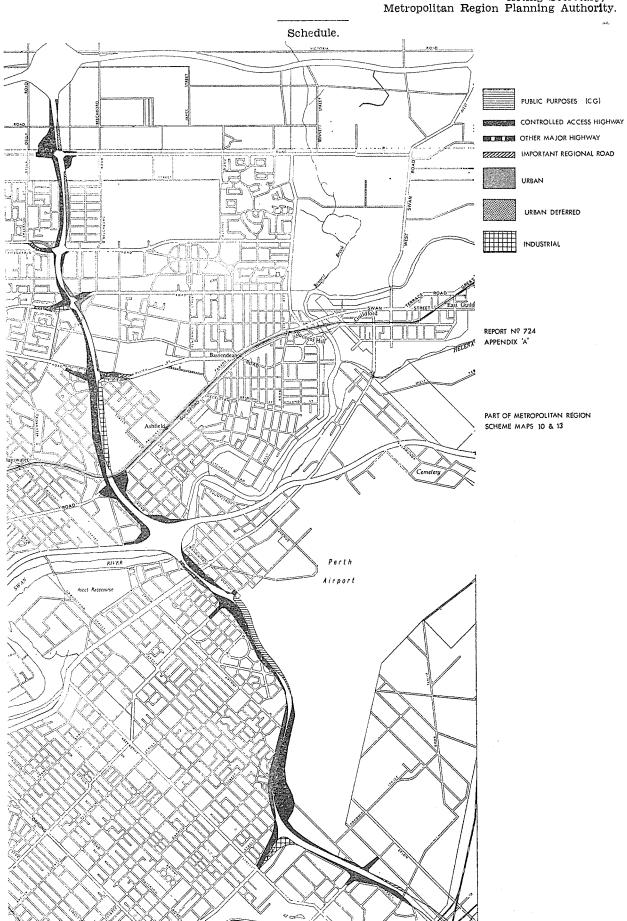
REPORT Nº 774 APPENDIX PART OF METROPOLITAN REGION SCHEME MAP 16

METROPOLITAN REGION SCHEME. Notice.

File: 402.2.1.5 Vol. 3.

NOTICE is hereby given, that in accordance with the provisions of Clause 15 of the Metropolitan Region Scheme, the Metropolitan Region Planning Authority on 12th December, 1973 by resolution of that Authority amended the Zoning and Reservation boundaries of the Controlled Access Highway in the manner set out in the accompanying schedule.

D. M. STOTTER, Acting Secretary, Metropolitan Region Planning Author**i**ty



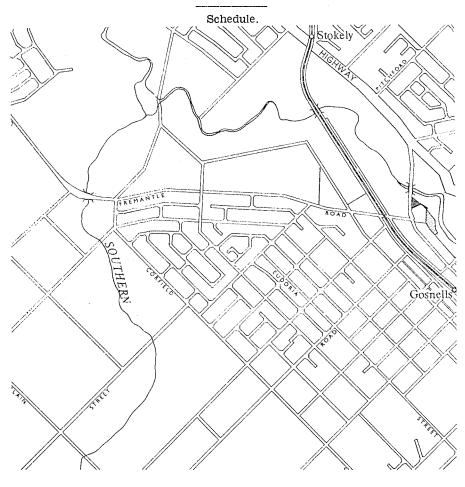
METROPOLITAN REGION SCHEME.

Notice.

Files 853.2.25.1 Pt 40; 823.2.25.1.

NOTICE is hereby given in accordance with the provisions of Clause 15 of the Metropolitan Region Scheme that the Metropolitan Region Planning Authority on 10th July 1974 by resolution of that Authority adjusted the zoning and reserve boundary in the manner set out in the accompanying Schedule.

D. M. STOTTER,
Acting Secretary,
Metropolitan Region Planning Authority.





PARKS & RECREATION

REPORT Nº 780

APPENDIX A



URBAN

PART OF METROPOLITAN REGION SCHEME MAP 16

PUBLIC WORKS DEPARTMENT

Tenders, closing at Perth at 2.30 p.m. on the dates mentioned hereunder are invited for the following works.

Tenders are to be addressed to "The Hon. Minister for Works, c/o Contract Office, Public Works Department, corner King's Park Road and Havelock Street, West Perth," and are to be endorsed "Tender".

The highest, lowest, or any tender will not necessarily be accepted.

Contract No.		Project	Closing Date	Conditions now Available a	
19308		Exmouth Junior High School Developing, Test Pumping and Equipping Existing Test Bore—Supplying and Installing Above Ground Storage Tank, Reticulation Pump and Associated Fittings	27/8/74	P.W.D., West Perth P.W.D., Geraldton P.W.D., Port Hedland	
19309	****	Meekatharra School of the Air—Supply, Delivery and Installation of Packaged Air Conditioning Unit complete with Supply and Return Air Ductwork and Ancillary Fittings to New Building	27/8/74	P.W.D., West Perth P.W.D., Kalgoorlie P.W.D., Geraldton	
19310	••••	Albany Senior High School—Rebuilding of Fire Damaged Section	17/9/74	Documents available 21/8/7 on approval after regi tration by 2.30 p.m. of Tuesday, 13/8/74	

PUBLIC WORKS DEPARTMENT—continued.

Contrac	et No.	Project	Closing Date	Conditions now Available at
19314		Gnowangerup Junior High School—Staff Toilets and Students' Showers	27/8/74	P.W.D., West Perth Gnowangerup Police Station P.W.D. (A.D.), Albany
19317	••••	Dampier Hospital—Additions	3/9/74	P.W.D., West Perth Dampier Police Station P.W.D. (A.D.), Pt. Hedland
19320		Sir Charles Gairdner Hospital—Perth Medical Centre, Diagnostic Unit Partitions (sub-contract)	27/8/74	P.W.D., West Perth
19321	••••	Southern Cross Courthouse—Police Station and Quarters— Erection—Recall of Tenders to complete the project	3/9/74	P.W.D., West Perth P.W.D. (A.D.), Merredin Mining Registrar, Southern Cross
19322	••••	Dampier Hospital—Proposed Extensions Electrical Services	3/9/74	P.W.D., West Perth P.W.D. (A.D.), Pt. Hedland P.W.D. (A.D.), Geraldton
19323 19324		Hillman Primary School—Erection (Recall) Dalwallinu—Rural & Industries Bank—Electrical Installation	27/8/74 27/8/74	P.W.D., West Perth P.W.D., West Perth P.W.D. (A.D.), Geraldton
19325	••••	Albany Senior High School—Restoration of Fire Damage— Electrical Installation	27/8/74	P.W.D., West Perth P.W.D., Albany
19326*		Geraldton Agriculture Department, District Office—Alterations and Additions—Effluent Disposal	3/9/74	P.W.D., West Perth P.W.D. (A.D.), Geraldton
19327	••••	Forrestfield High School—Erection—Fixed Furniture Contract	27/8/74	P.W.D., West Pertli
19328	••••	Newton Moore High School—Science Laboratory	27/8/74	P.W.D., West Perth
19330	••••	Wongan Hills Senior High School—Additions 73/74—Library Resource Centre (Recall)	3/9/74	P.W.D., West Perth Police Station, Wongan Hill P.W.D. (A.D.), Northam
19331	••••	South Hedland No. 2 Primary School—Erection 6 Classrooms and Admin.	10/9/74	P.W.D., West Pertli P.W.D. (A.D.), Port Hedland
19332		Merredin High School—Additions 1974—Science Laboratory	3/9/74	P.W.D., West Pertli P.W.D. (A.D.), Merredin
19333	••••	Anzac Terrace Primary School, Bassendean—3 Classrooms— Covered Assembly and Office and Dental Therapy Unit	27/8/74	P.W.D., West Perth
19334	••••	Shelley Primary School—New Six Classroom and Administration—Electrical Installation	27/8/74	P.W.D., West Perth
19335	••••	Girrawheen Primary School—New Six Classroom and Administration—Electrical Services Installation	27/8/74	P.W.D., West Perth
19336	••••	King Edward Memorial Hospital—Block "B" Boiler Room, Supply and Commissioning of Water Softener, Chemical Injection Systems, Tanks, Pumps and Associated Equip- ment	27/8/74	P.W.D., West Pertli
19337†		Zoological Gardens, South Perth—New Administration Building, Aluminium Doors and Windows	5/9/74	P.W.D., West Perth
19338		Lockridge Junior Primary School—Additions 1974—Electrical Installation	10/9/74	P.W.D., West Perth
19339		Weld Square Primary School—Additions—4 Classrooms and Resource Centre	10/9/74	P.W.D., West Perth
19341	****	South Hedland No. 2 Primary School—Air Conditioning and Mechanical Ventilation consisting of air cooled packaged air conditioners, ducted supply systems and exhaust systems to teaching and administration blocks	17/9/74	P.W.D., West Perth P.W.D., Geraldton P.W.D., Hedland
19342		Kulin Junior High School—Additions 73/74	10/9/74	P.W.D., West Perth P.W.D. (A.D.), Narrogin Police Station Kulin
19340	 .	Wyndham Junior High School—Additions—Administration Extensions	24/9/74	P.W.D., West Perth P.W.D., Wyndham P.W.D., Kunmurra P.W.D., Derby P.W.D., Port Hedland
19344		Fremantle Hospital, Samson Ward School Room—Additions— 1974	10/9/74	P.W.D., West Perth
19345†		Churchlands Teachers' College, Stage 2C—Cafeteria/Recreation and Student Assoc. Admin. (nominated sub contract) Aluminium Wall Panels	19/9/74	P.W.D., West Perth
19346‡		Eastern Goldfields High School—Stage II—Erection	17/9/74	P.W.D., West Perth P.W.D. (A.D.), Kalgoorlie

^{*} Deposits on Documents.

[†] Tenders close at the W.A. Government Tender Board, 74 Murray Street, Perth at 10.00 a.m. ‡ Deposit on Documents, \$100.00.

ESPERANCE PORT AUTHORITY ACT, 1968.

Notice.

P.W. 1005/66.

WHEREAS it is enacted by section 20 of the Esperance Port Authority Act, 1968 that for the purpose of the Act, the term "the Port" means so much of the Port of Esperance as is contained within the boundaries described in the schedule to the Act, or as altered from time to time by the Governor, and by the proviso that the Governor may, from time to time by notification in the Government Gazette, alter the boundaries of the Port: Now, therefore, His Excellency the Governor, acting with the advice and consent of the Executive Council, and in exercise of the powers conferred upon him by the Act, doth hereby alter the boundaries as they at present exist, by including in the Port, the area more particularly described and delineated in the schedule hereunder.

Schedule.

Inclusion in Esperance Port Authority Port Area: Reserve 28207, being Esperance lot 909 as shown on OP 13185.

Approved by His Excellency the Governor in Executive Council this 14th day of August, 1974.

F. P. KNIGHT, Clerk of the Council.

ALBANY PORT AUTHORITY ACT, 1926-1967.

Public Works Department, Perth, 20th August, 1974.

P.W. 1180/66.

HIS Excellency the Governor in Executive Council has been pleased to appoint Basil Charles Bolt to replace Kenneth Robert Smith as a member of the Albany Port Authority under the Albany Port Authority Act, 1926-1967, and subject to any amendment thereof, for the remainder of the term of three years ending 31st October, 1976.

T. J. LEWIS, Under Secretary for Works.

ments at any time.

SHIPPING AND PILOTAGE ACT, 1967.

H. & L. 53/65.

IT is hereby notified for public information that His Excellency the Governor in Executive Council, in accordance with section 4 of the Shipping and Pilotage Act, 1967, has been pleased to approve the appointment of Christopher Raymond Shuttleworth as a pilot at the port of Dampier.

T. J. LEWIS, Under Secretary for Works.

ERRATUM.

Public Works Act, 1902-1972.

Order in Council.

P.W. 864/70.

NOTICE is hereby given that the heading—South Hedland Primary School—set out in the Order in Council published in the Government Gazette dated 9th August, 1974, page 2937, was in error and should have read as follows:—

Girrawheen Primary School.

Dated this 23rd day of August, 1974.

T. J. LEWIS, Under Secretary for Works.

PUBLIC WORKS ACT, 1902-1972.

Sale of Land.

P.V.O. 378/74.

NOTICE is hereby given that His Excellency the Governor has authorised under section 29(7) of the Public Works Act, 1902-1972, the sale by public auction or private contract of the land hereinafter described, such land being no longer required for the purpose for which it is held.

Land.

Katanning Lot 831 and being part of the land contained in Certificate of Title Volume 270, Folio 72A.

Dated this 23rd day of August, 1974.

T. J. LEWIS, Under Secretary for Works.

WATER BOARDS ACT, 1904-1969.

Bunbury Water Board.

WHEREAS by the Water Boards Act, 1904-1969, the Bunbury Water Board in exercise and by virtue of the powers conferred by the said Act and of all other powers in that behalf vested in or exerciseable by the said Board makes the following amendment to the Bunbury Water Area By-laws published in the Government Gazette on the 11th November, 1949 and amended in the Gazette of 21st February, 1963.

Schedule 1 is hereby deleted and in lieu thereof the following schedule is substituted—

Schedule 1.

Schedule of prices of Water.

	Amount of Fee.
Building Services (metered or non-metered).	•
3. (a) Buildings etc. brick, stone, concrete, if cost of building etc.—	
Under \$100	0.50
\$100 and under \$400	1.00
\$400 and under \$2 000, one-fourth $(\frac{1}{4})$ per cent	
on cost of building etc. with minimum of \$2 000 and over, one-fourth per cent on cost of building etc. up to \$2 000 plus one-tenth per cent on cost over \$2 000 Brick Veneer buildings etc.—50% of the above fees.	2.00
(b) Buildings etc. wood and/or iron and asbestos with brick chimneys, or lath and plaster linings—If cost of building—	
under \$400	0.50
\$400 and under \$1 000	1.00
\$1 000 and over	2.00

Note: These charges shall apply to new buildings. Should the Board specially meter a service, water shall be allowed in return for building fee at 9 cents per kilolitre. Provided no charge shall be made where a metered service has been in existence for a period of one year or more and a building of a value not less than \$2 000 has been erected on the land for a like period. In cases where supply is drawn through an existing metered service, water shall be allowed in return for the building fee paid at 9 cents per kilolitre.

Made and passed by resolution of the Bunbury Water Board at a meeting of the Board held on the 12th August, 1974.

The Common Seal of the Bunbury Water Board was hereunto affixed in the presence of—

P. J. USHER,

Mayor.

[L.S.]

W. J. CARMODY, Secretary.

P.V.O. 923/66

Metropolitan Water Supply, Sewerage and Drainage Board Act, 1909-1972; Public Works Act, 1902-1972.

LAND ACQUISITION

Metropolitan Water Supply-Compensating Basin-Cannington

NOTICE is hereby given, and it is hereby declared, that the several pieces or parcels of land described in the Schedule hereto—being all in the Canning District—have, in pursuance of the written approval under the Public Works Act, 1902–1972, and consent under the Metropolitan Water Supply, Sewerage and Drainage Board Act, 1909–1972, of His Excellency the Governor, acting by and with the advice of the Executive Council, dated the 14th day of August 1974, been compulsorily taken and set apart for the purposes of the following public work, namely:—Metropolitan Water Supply—Compensating Basin—Cannington.

And further notice is hereby given that the said pieces or parcels of land so taken and set apart are shown marked off on Plan, P.W.D., W.A., 48674, which may be inspected at the Office of the Minister for Works, Perth.

And it is hereby directed that the said lands shall vest in the Metropolitan Water Supply. Sewerage and Drainage Board for an estate in fee simple in possession for the public work herein expressed, freed and discharged from all trusts, mortgages, charges, obligations, estates, interests, rights-of-way, or other easements whatsoever.

SCHEDULE

No. on Plan P.W.D., W.A No. 48674	. Owner or Reputed Owner	Description	Area
1	Canning District Road Board	That portion of Derisleigh Street on Diagram 39152 and being part of the land comprised in Certificate of Title Volume 628 Folio 189	$832~\mathrm{m}^2$
2	Her Majesty	Portion of Canning Location 105 as is comprised in Diagram 39152 and being part of the land contained in Certificate of Title Volume 1272 Folio 747	$336~\mathrm{m}^2$
3	Robert Exton Treasure and Frederick Keith Warner Executors of the will of Charles William Treasure (de- ceased) and Metropolitan Water Supply, Sewerage and Drainage Board (purchaser under Contract of Sale)	Portion of Cauning Location 284 as is comprised in Diagram 39152 and being part of the land contained in Certificate of Title Volume 931 Felio 170	$2~092~\mathrm{m}^\circ$

Certified correct this 7th day of August, 1974.

D. H. O'NEIL, Minister for Works. H. I. EDWARDS, Governor in Executive Council.

Dated this 14th day of August, 1974.

M.R.D. 69/73

Main Roads Act, 1930-1972; Public Works Act, 1902-1972

NOTICE OF INTENTION TO TAKE OR RESUME LAND

THE Minister for Works hereby gives notice, in accordance with the provisions of Section 17 (2) of the Public Works Act, 1902–1972, that it is intended to take or resume, under section 17 (1) of that Act, the pieces or parcels of land described in the Schedule hereto, and being all in the Cannington District, for the purpose of the following public work, namely, truncation at the intersection of Albany Highway and Nicholson Road, and that the said pieces or parcels of land are marked off on Plan M.R.D., W.A., 7420–237–1, which may be inspected at the Office of the Commissioner of Main Roads, Waterloo Crescent, East Perth.

SCHEDULE

No.	Owner or Reputed Owner	Occupier or Reputed Occupier	Description	Area (approx.)
1	Donald Charles McKenna, Joan Reima Merle Mc- Kenna, Barrington Kir- by and Catherine Ann Kirby	D. C. and J. R. M. McKenna, and B. and C. A. Kirby	Portion of Canning Location 6, being part of Lot 1 on Diagram 41858 (Certificate of Title Volume 1330, Folio 247)	$27~\mathrm{m^2}$
Date	d this 19th day of August, 197	4.	W. J. ALLAN Secretary, N	Iain Roads.

M.R.D. 451/72

Main Roads Act, 1930-1972; Public Works Act, 1902-1972

NOTICE OF INTENTION TO TAKE OR RESUME LAND

THE Minister for Works hereby gives notice, in accordance with the provisions of section 17 (2) of the Public Works Act, 1902–1972, that it is intended to take or resume, under section 17 (1) of that Act, the pieces or parcels of land described in the Schedule hereto, and being all in the Glen Forrest District, for the purpose of the following public work, namely, widening Great Eastern Highway, and that the said pieces or parcels of land are marked off on Plan M.R.D., W.A. 7031–576–6, which may be inspected at the Office of the Commissioner of Main Roads, Waterloo Crescent, East Perth.

SCHEDULE

No.	Owner or Reputed Owner	Occupier or Reputed Occupier	Description	Area (approx.)
1	June Youle Mercer	J. Y. Mercer	Portion of Lot 7 of Swan Location 2195 (Certificate of Title Volume 1205, Folio 49)	l 454 m²
2	Daphne Youle Sadlier	D. Y. Sadlier	Portion of Swan Location 2195 (Certificate of Title Volume 1205, Folio 50)	$1~965~\mathrm{m}^2$
3	Denis Henry Page and Patricia Ruth Page	D. H. and P. R. Page	Portion of Swan Location 2194 (Certificate of Title Volume 1044, Folio 818)	40 m ²
4	Peter William Taylor and Margaret Mabel Taylor	P. W. and M. M. Taylor	Portion of Swan Location 2193 (Certificate of Title Volume 203, Folio 85A)	1 264 m²
5	Douglas Clifford Whitburn	D. C. Whitburn	Portion of Swan Location 1997 (Certificate of Title Volume 1314, Folio 20)	$1~239~\mathrm{m}^2$
6	Ronald James Bone and Dorothy May Bone	R. J. and D. M. Bone	Portion of Glen Forrest Lot 161 (Certificate of Title Volume 1044, Folio 682)	371 m^2
7	Joseph Soroczynski	J. Soroczynski	Portion of Greenmount Lot 159 (Certificate of Title Volume 1344, Folio 687)	$1~507~\mathrm{m}^2$
8	Viktor Goldowski and Fel- iksa Goldowski	V. and F. Goldowski	Portion of Greenmount Lot 160 (Certificate of Title Volume 1057, Folio 749)	594 m^2
9	Cornelius Krygsman and Johanna Christina Krygs- man	C. and J. C. Krygsman	Portion of Glen Forrest Lot 163 (Certificate of Title Volume 1143, Folio 582)	$541~\mathrm{m}^2$
10	Franciszek, Grzejozczyk	F. Grzejozczyk	Portion of Glen Forrest Lot 164 (Certificate of Title Volume 700, Folio 193)	$1~580~\mathrm{m}^2$
11	Phillip Lawrence Stanley	P. L. Stanley	Portion of Glen Forrest Lot 154 (Certificate of Title Volume 1032, Folio 843)	$1~795~{\rm m}^2$
12	Helen Matilda Stanley	H. M. Stanley	Portion of Greenmount Lot 82 (Certificate of Title Volume 1001, Folio 53)	$2\ 724\ \mathrm{m^2}$
13	Roelf Jacob Jager and Ann Jager	R. J. and A. Jager	Portion of Lot 14 of Greenmount Lot 83 (Certificate of Title Volume 1194, Folio 203)	227 m^2
14	Michael John Phillips and Sandra Mary Phillips	M. J. and S. M. Phillips	Portion of Lot 15 of Greenmount Lot 83 (Certificate of Title Volume 1195, Folio 506)	75 m^2

M.R.D. 360/74

Main Roads Act, 1930-1972; Public Works Act, 1902-1972

NOTICE OF INTENTION TO TAKE OR RESUME LAND

THE Minister for Works hereby gives notice, in accordance with the provisions of section 17 (2) of the Public Works Act, 1902–1972, that it is intended to take or resume, under section 17 (1) of that Act, the pieces or parcels of land described in the Schedule hereto, and being all in the Boyanup District, for the purpose of the following public work, namely, widening the North Boyanup Road, and that the said pieces or parcels of land are marked off on Plan M.R.D., W.A., 7302–98, which may be inspected at the Office of the Commissioner of Main Roads, Waterloo Crescent, East Perth.

SCHEDULE

No.	Owner or Reputed Owner	Occupier or Reputed Occupier	Description	Area (approx.)
1	Laurence Julian Hamilton Sanders	L. J. H. Sanders	Portion of Boyanup AA Lot 29 (Certificate of Title Volume 1061, Folio 915)	$3~614~\mathrm{m}^2$
2	Hugh Kilpatrick	H. Kilpatrick	Portion of Boyanup AA Lot 32 (Certificate of Title Volume 1185, Folio 269)	$9\ 393\ \mathrm{m^2}$
3	Alan Michael Sier and Ruth Judith Sier	A. M. and R. J. Seir	Portion of Wellington Location 281 (Certificate of Title Volume 7, Folio 271A)	1·0984 ha
4	Bridget May Lovegrove, Patrick Francis Reilly and Dora Mary Hurst	B. M. Lovegrove, P. F. Reilly and D. M. Hurst	Portion of Boyanup Town Lots 46, 47 and 48 (Certificate of Title Volume 1111 Folio 810)	$3~851~\mathrm{m}^2$
5	Ena Myrtle Mary Fowler	E. M. M. Fowler	Portion of Boyanup Town Lot 1 on Diagram 13515 (Certificate of Title Volume 1164, Folio 74)	$455~\mathrm{m}^2$

Dated this 20th day of August, 1974.

W. J. ALLAN, Secretary, Main Roads.

M.R.D. 689/72

Main Roads Act, 1930-1972; Public Works Act, 1902-1972

NOTICE OF INTENTION TO TAKE OR RESUME LAND

THE Minister for Works hereby gives notice, in accordance with the provisions of section 17 (2) of the Public Works Act, 1902–1972, that it is intended to take or resume, under section 17 (1) of that Act, the pieces or parcels of land described in the Schedule hereto, and being all in the Wyndham District, for the purpose of the following public work, namely, proposed Wyndham Townsite Bypass Road, and that the said pieces or parcels of land are marked off on Plan M.R.D., W.A., 7234–191, 192 & 193, which may be inspected at the Office of the Commissioner of Main Roads, Waterloo Crescent, East Perth.

SCHEDULE

No.	Owner o	or Rep	uted	Owner	Оссиріег	or Rep	uted	Oc	cupier	Description	Area (approx.)
1	Crown				Crown	••••	•••		•…	Wyndham Lot 469 (Certificate of Title Volume 1238, Folio 388)	$1~237~\mathrm{m}^2$
Date	ed this 19th	n day o	f Aug	nst, 197	74.		an amhdrafacha an d			W. J. ALLAN, Secretary, M	ain Roads.

BUNBURY PORT AUTHORITY ACT, 1909-1967. Application for Lease of Land.

IN accordance with the provisions of section 25 of the Bunbury Port Authority Act it is hereby advertised that an application has been received from Mr. B. M. Craven for the lease of an area of land for boat-building purposes. Dated this 24th day of July, 1974.

B. W. MASON, Managing Secretary.

METROPOLITAN WATER SUPPLY SEWERAGE AND DRAINAGE BOARD.

Metropolitan Water Supply.

Notice of Intention.

M.W.B. 815036/74.

NOTICE is hereby given, pursuant to section 20 of the Metropolitan Water Supply Sewerage and Drainage Act, 1909-1972 of the intention of the Board to undertake the construction and provision of the following works, namely:—

Shire of Wanneroo.

610 mm Distribution Main, Blackall Drive, Greenwood.

Description of Proposed Works:

The construction of a six hundred and ten millimetre diameter water main about nine hundred and thirty metres in length complete with valves and all other necessary apparatus.

The Localities in which the Proposed Works will be Constructed or Provided:

Commencing at the junction of Kilcairn Place and Coolibah Drive within Part lot 848 and proceeding thence in a general northerly direction along Coolibah Drive to the junction of Blackall Drive, Garnkirk Road and Coolibah Drive, thence in a north easterly direction along Blackall Drive to and across lot 850 and into Swan Location 8803, thence in a general northerly direction across Swan

Location 8803, lot 850 and Part lot 154 being Part of the Hepburn Avenue Controlled Access Highway Reserve and terminating thereat.

The route of the proposed main will conform with the proposed subdivision for this locality.

The above works and localities are shown on Plan $M.W.B.\ 12829.$

The Purpose for which the Proposed Works are to be Constructed or Provided:

To augment the supply of water to the Green-wood area.

The Times when and Place at which Plans, Sections and Specifications may be Inspected:

At the office of the Board, corner of Kings Park Road and Havelock Street West Perth, for one month on and after the 23rd day of August, 1974 between the hours of 9.00 a.m. and 3.30 p.m.

H. E. J. HEWITT, General Manager.

Note.

Sections 22 and 23 of the Metropolitan Water Supply, Sewerage and Drainage Act, 1909-1972 provide that:—

- (a) Any local authority or person interested may lodge a written objection with the Board against the construction or provision of the proposed works, within one month after the date of publication of the above notice.
- (b) If, after that month has expired, the objections lodged are not sufficient to require approval to be withheld and provided other requirements of the Act have been complied with, the Governor may make an Order, to be notified in the Gazette, empowering the Board to undertake the construction of the proposed works.

SHIRE OF COOLGARDIE.

STATEMENT OF RECEIPTS AND PAYMENTS FOR THE YEAR ENDED 30th JUNE, 1973.

	Re	eceipts	3 .			
75 . 4						\$
Rates						197 184.92
Licenses						34 068 44
Government Grants						129 610.90
Commonwealth Aid F					••••	34 851.00
Income from Proper	tу					31 075.78
Sanitation Charges Cemetery Receipts						28 149.28 150.00
Vermin Receipts						1 249.89
Other Fees						1 072.50
All other Revenue					••••	79 942.93
iii omei wevende			••••	••••		15 544.55
						\$537 355.64
	Pag	yment	3 .			
Administration:						\$
Staff Section						46 708 14
Members' Section						4 090.10
Debt Service						84 230.91
Unemployment Relie						28 595 09
Public Works and Se	rvices	:				
Roads—						40 000 41
Construction	••			••••		46 966.41 24 107.25
Maintenance Street Lightin				••••	••••	9 486.28
Street Cleani					••••	11 967.77
Reserves	**@					13 932.54
	netion	i and	Equi			
Buildings: Constr				pment		67 773.61
Buildings: Constr Buildings: Mainte				pment		
Buildings: Constr Buildings: Mainte Cost	nance	and	Opera	pment ting		67 773.61
Buildings: Constr Buildings: Mainte Cost Public Works Overhe	nance	and under		pment ting ated)		67 773.61 43 279.13
Buildings: Constr Buildings: Mainte Cost	nance ads (c (ove	and under r allo	Opera alloc	pment ting ated)	; 	67 773.61 43 279.13 2 978.89 508.42 29 364.83
Buildings: Constr Buildings: Mainte Cost Public Works Overhe Plant Operating Cost	nance ads (c (ove	and under r allo	Opera alloc cated)	pment ting ated)	; 	67 773.61 43 279.13 2 978.89 508.42 29 364.83 36.00
Buildings: Constr Buildings: Mainte Cost Public Works Overhe Plant Operating Cost Plant, Machinery and	nance ads (c (ove	and under r allo ls	Opera alloc cated)	pment ting ated)	; 	67 773.61 43 279.13 2 978.89 508.42 29 364.83 36.00 2 157.33
Buildings: Constr Buildings: Mainte Cost Public Works Overhe Plant Operating Cost Plant, Machinery and Cemetery Building Control Traffic Control	nance ads (c (ove d Too	and under r allo ls 	Opera alloc cated)	pment ting ated)		67 773.61 43 279.13 2 978.89 508.42 29 364.83 36.00 2 157.33 4 468.92
Buildings: Constr Buildings: Mainte Cost Public Works Overhe Flant Operating Cost Plant, Machinery and Cemetery Building Control Traffic Control Sanitation	enance eads (t (ove d Too	and under r allo ls	Opera alloc cated) 	pment ting ated) 		43 279.13 2 978.89 508.42 29 364.83 36.00 2 157.33 4 468.92 29 844.36
Buildings: Construction Buildings: Mainte Cost Public Works Overhellant Operating Cost Plant, Machinery and Cemetery Building Control Traffic Control Sanitation Health Services Health Services	enance eads (to (ove d Too 	and under r allo ls	Opera alloc cated) 	pment ting ated) 		67 773.61 43 279.13 2 978.89 508.42 29 364.83 36.00 2 157.33 4 468.92 29 844.36 8 141.50
Buildings: Constr Buildings: Mainte Cost	enance	and under r allo ls	Opera alloc cated) 	pment ting ated) 		67 773.61 43 279.13 2 978.89 508.42 29 364.83 36.00 2 157.33 4 468.92 29 844.36 8 141.50 1 107.07
Buildings: Constr Buildings: Mainte Cost	enance eads (c (ove d Too s	and under r allo ls	Opera alloc cated) 	pment ting ated) 		67 773.61 43 279.13 2 978.89 508.42 29 364.83 36.00 2 157.33 4 468.92 29 844.36 8 141.50 1 107.07 9 604.74
Buildings: Constructions and constructions and constructions and constructions are constructed by the construction and complete control constructions and complete control construction and construction and construction and construction constructions and construction constructions and construction constructions and constructions constructions are constructed by the construction construction constructions are constructed by the construction construction construction construction constructions are constructed by the construction constru	enance eads (c (ove d Too s	and under r allo ls	Opera alloc cated)	pment ting ated) 		67 773.61 43 279.13 2 978.89 508.42 29 364.83 36.00 2 157.33 4 468.92 29 844.36 8 141.50 1 107.07 9 604.74 23 116.00
Buildings: Constr Buildings: Mainte Cost	enance eads (c (ove d Too s	and under r allo ls	Opera	pment ting ated) 		67 773.61 43 279.13 2 978.89 — 508.42 29 364.83 36.00 2 157.33 4 468.92 29 844.36 8 141.50 177.07 9 604.74 23 116.397
Buildings: Construction Buildings: Mainte Cost	enance eads (c (ove d Too rvices	and under r allo ls	Opera alloc cated)	pment ting ated) 		67 773.61 43 279.13 2 978.89 508.42 29 364.83 36.00 2 157.33 4 468.92 29 844.36 8 141.50 1 107.07 9 604.74 23 116.00 38 763.97 1 858.13
Buildings: Constr Buildings: Mainte Cost	enance eads (c (ove d Too rvices	and under r allo ls	Opera	pment ting ated) 		67 773.61 43 279.13 2 978.89 — 508.42 29 364.83 36.00 2 157.33 4 468.92 29 844.36 8 141.50 177.07 9 604.74 23 116.397
Buildings: Construction Buildings: Mainte Cost	enance eads (c (ove d Too rvices	and under r allo ls	Opera alloc cated)	pment ting ated) 		67 773.61 43 279.13 2 978.89 508.42 29 364.83 36.00 2 157.33 4 468.92 29 844.36 8 141.50 1 107.07 9 604.74 23 116.00 38 763.97 1 858.13 242.28
Buildings: Construction Buildings: Mainte Cost	enance eads (c (ove d Too rvices	and under r allo ls	Opera alloc cated)	pment ting ated) 		67 773.61 43 279.13 2 978.89 508.42 29 364.83 36.00 2 157.33 4 468.92 29 844.36 8 141.50 1 107.07 9 604.74 23 116.00 38 763.97 1 858.13
Buildings: Construction Buildings: Mainte Cost	enance ends (c (ove d Too s rvices rs	and under r allo ls	Opera alloc cated)	pment ting ated) 		67 773.61 43 279.13 2 978.89 508.42 29 364.83 36.00 2 157.33 4 468.92 29 844.36 8 141.50 1 107.07 9 604.74 23 116.00 38 763.97 1 858.13 242.28
Buildings: Construction Buildings: Mainte Cost	enance ands (c. (ove d. Too s rvices rs	and under r allo ls	Opera alloc cated)	pment ting ated) 		67 773.61 43 279.13 2 978.89 — 508.42 29 364.83 36.00 2 157.33 4 468.92 29 844.36 8 141.50 1 107.07 9 604.74 23 116.00 38 763.97 1 558.13 242.28 \$532 312.83
Buildings: Constructions and Construction State Public Works Overheller Volenting Cost Plant, Machinery and Cemetery European Cometery European Control European Control Health Services Vermin Bonuses Grants and Donation Payments to C.A.R. Other Works and Se All other Expenses Refunds and Transfe	enance ands (c. (ove d. Too s rvices rs	and under r allo is	Opera alloc cated)	pment ting ated) 		67 773.61 43 279.13 2 978.89 508.42 29 364.83 36.00 2 157.33 4 468.92 29 844.36 8 141.50 1 107.07 9 604.74 23 116.00 38 763.97 1 858.13 242.28 \$532 312.83
Buildings: Constructions and Const Mainte Cost Mainte Plant Operating Cost Plant, Machinery and Cemetery Europe Control Maintenant Control Maintenant Control Mealth Services Wermin Bonuses Grants and Donation Payments to C.A.R. Other Works and Se All other Expenses Refunds and Transfe	enance ends (c (ove d Too s rvices rs	and under r allo ls	Opera alloc cated)	pment ting ated) 		67 773.61 43 279.13 2 978.89 — 508.42 29 364.83 36.00 2 157.33 4 468.92 29 844.36 8 141.50 1 107.07 9 604.74 23 116.00 38 763.97 1 558.13 242.28 \$532 312.83
Buildings: Construction Buildings: Mainte Cost	enance ends (c (ove d Too s rvices rs	and under r allo ls	Opera alloc cated)	pment ting ated) 		67 773.61 43 279.13 2 978.89 508.42 29 364.83 36.90 2 157.33 4 468.92 29 844.36 8 141.50 1 107.9 604.74 23 116.00 38 763.97 1 858.13 242.28 \$532 312.83
Buildings: Construction Buildings: Mainte Cost	mance ads (c) (ove d) Too rvices ry 7/72 ((ment	and under r allo ls	Opera alloc cated)	pment ting ated) 		67 773.61 43 279.13 2 978.89 508.42 29 364.83 36.00 2 157.33 4 468.92 29 844.36 8 141.50 1 107.07 9 604.74 23 116.00 38 763.97 1 858.13 242.28 \$532 312.83 \$\$52 521.12 532 312.83
Buildings: Construction Buildings: Mainte Cost	mance ads (c) (ove d) Too rvices ry 7/72 ((ment	and under r allo ls	Opera alloc cated)	pment ting ated) 		67 773.61 43 279.13 2 978.89 508.42 29 364.83 36.90 2 157.33 4 468.92 29 844.36 8 141.50 1 107.9 604.74 23 116.00 38 763.97 1 858.13 242.28 \$532 312.83

47 478.31

Balance 30th June, 1973 (Debit)

BALANCE SHEET AS AT 30th JUNE, 1973. Assets.

							S
						142	207.73
sets						8	495.62
							726.86
							174.54
				••••		1 184	472.63
					\$	1 337	077.38
	:	Liabilit	ies.				\$
ties						72	968.80
abilit	ies					3	992.52
lities							449.35
mula	tion	Accou	nt	••••		346	666.71
					\$	1 337	077.38
	ties abilit	ties	Liabilit ties abilities	Liabilities.	Liabilities. ties	\$ Liabilities. ties	sets 8 1

We hereby certify that the figures and particulars above are correct.

J. F. COTTER,
President.
B. G. WILLOUGHBY,
Shire Clerk.

I have examined the books and accounts of the Shire of Coolgardie for the year ended 30th June, 1973.

I certify that the annual statements correspond with the books of account, vouchers and documents submitted for audit and are, in my opinion, correct, subject to my report.

N. WOOD, Government Inspector of Municipalities.

SHIRE OF MUKINBUDIN.

STATEMENT OF RECEIPTS AND PAYMENTS FOR THE YEAR ENDED 30th JUNE, 1974.

FOR THE Y	EAR E	NDED	30th	JUNE	2. 197	N 1 D 14.
		eceipts				
	rt	COSTDA	٠.			\$
Rates						62 122.07
Licenses			••••	••••		28 027.15
Government Grants	••••	••••	••••	••••		34 724.67
C.A.R. Fund Grants Income from Proper			••••	••••		48 041.00 11 731.88
Sanitation Charges Sanitation Charges Fines and Penalties Vermin Receipts Cemetery Receipts Other Fees Plant Sold Commissions Contribution to Work Private Works All other Expenditu	. Uy					1 067.40
Fines and Penalties						265.00
Vermin Receipts						497.45
Cemetery Receipts						51.50
Other Fees		••••			••••	508.70 7 267.34
Commissions						202.98
Contribution to Work	s					1 325.60
Private Works						2 752.40
All other Expenditu	re					537.32
						0100 100 AC
						\$199 122.46
	Pa	yment	s.			
		J				\$
Administration Membership Section Debt Service						14 931.78
Membership Section						1 037.30
Debt Service Public Works and Se						34 528.93 66 315.57
Buildings Construct	irvices	nd Mr	inten	ance		8 413.64
Swimming Pool Expe	nditu	re				9 942.33
Town Planning Expe	nditu	re				829.00
Furniture Purchase						695.56
Health Services						2 903.35
Vermin Services		••••		• • • • •		2 036.04 412.85
Traffic Control	• • • •	••••				1 937 75
Cemetery Expenditur	e					1 937.75 119.37
Plant and Tools Purc	hased					6 059.34
Operation Costs Una	allocat	ed				75.12
Materials Costs Una	llocate	ed				136.33
Payment to C.A.R.	Fund		••••	••••		
Transfer to Long Se	rvico	Τ.ροπο	Pasa	rwo		69.05 1 200.00
Private Works Expendent	diture	200070		170		1 975.84
All other Expenditu	re					824.79
Debt Service Public Works and Se Buildings: Construct Swimming Pool Expe Town Planning Expe Furniture Purchase Health Services Vermin Services Wermin Services Cemetery Expenditur Plant and Tools Pur Operation Costs Una Materials Costs Una Payment to C.A.R. Donations and Gran Transfer to Long Se Private Works Expend All other Expenditur						
						\$178 556.69
	CIT	MMAR	70"			
	80	MINIME	, I .			\$
Opening Balance (E	Debit)					17 423.49
Payments as per Sta		at				178 556.69
-						
						195 980.18
Receipts as per State	ement			••••		199 122.46
Credit Balance as at	30/6	/74				\$3 142.28
Orear Barance as a	, 00, 4,		••••		,	
BALANCE SE	IEET	AS AT	30th	JUNI	ī, 19	74.
		Assets.		/	,	
	•					\$
Current Assets						10 075.75
Non-current Assets						30 517.65
Deferred Assets						9 981.42
Fixed Assets						391 134.01
Total Assets						\$441 708.83
20001 1100000						
	Lia	abilitie	s.			
						177 250 20
Current Liabilities						17 359.36 1 234.21
Non-current Liabiliti Deferred Liabilities						227 105.98
Pererror manifeles						

\$245 699.55

\$468 425.97

and the state of t	GHZEITE, W.M. 3191
SUMMARY.	Liabilities.
Total Assets 441 708.83 Total Liabilities 225 699.55	Current Liabilities 10 098.89 Non-current Liabilities 2 536.09
Municipal Accumulation Account (Surplus) \$196 009.28	
We hereby certify that the figures and particulars shown	\$310 481.2
above are correct. A. H. WATKINS,	SUMMARY.
President. A. K. EARL,	Total Assets 306 703.5. Total Liabilities
Shire Clerk.	Municipal Accumulation Account (surplus) \$3 777.7
I have examined the books of the Shire of Mukinbudin for the year ended 30th June, 1974, and hereby certify that the statements mentioned above correspond with the books of accounts, vouchers and documents submitted for audit and are, in my opinion, correct, subject to my report.	Contingent Liability: The amount of interest included in loan debentures issued, payable over the life of th loans, and not shown under the heading loan liability is approximately \$137 972 of which \$1 422 is repayable by Government Departments. TRUST FUND.
K. ROBARTSON, Government Inspector of Municipalities.	Receipts.
	Balance Brought Forward 1/7/73 558.4 Sundry Receipts 56 121.1
	\$56 6 79.6
SHIRE OF VICTORIA PLAINS	Payments.
MUNICIPAL FUND.	Sundry Payments 54.584. Bank Balance Carried Forward 30/6/74 Cr. 2 115.1
STATEMENT OF RECEIPTS AND PAYMENTS FOR THE YEAR ENDED 30th JUNE, 1974. Receipts.	\$56 679.6
Rates 54 222.13	LOAN CAPITAL FUND.
Licenses 33 365.92	STATEMENT OF RECEIPTS AND PAYMENTS FOR TH YEAR ENDED 30th JUNE, 1974.
C.A.R. Grants 53 503.00 Income from Property 17 092.60	Receipts.
Covernment Grants and Recoups 52 688.42	Balance Brought Forward 1/7/73 Cr. 1 551.0 Loans Raised 106 000.0
Vermin Receipts	\$107 561.0
Loan Repayments Recoups (Govt.) 11 499.10 Loan Repayments Recoups (Other) 4 384.00	Payments.
1 1 2 2 2 2 2 2 2 2	\$ Sundry Payments 104 936.8
Commissions 506.29 Sale of Capital Assets 26 152.60	Sundry Payments
Prees Sold	\$107 561.0
Other Reccipts	RESERVE FUND (LONG SERVICE LEAVE). STATEMENT OF RECEIPTS AND PAYMENTS FOR TH YEAR ENDED 30th JUNE, 1974.
Payments. Administration: \$ \$	Receipts.
Staff Section 22 459.27 Allocated to Works 15 013.61	Balance Brought Forward 1/7/73 Cr. 18.9 Transfer from Municipal Fund 400.6 Interest
Members' Section 1 150.85 Debt Service 50 122.63	\$420.8
Public Works and Services	Payments.
Town Planning	Long Service Leave Paid
Sanitation 1 090.90 Prevention of Disease 85.04	Balance Carried Forward 30/6/74 Cr. 420.8
vermin Services 2 008.70	· · · · · · · · · · · · · · · · · · ·
Sush Fire Control 900.86	We certify that the above figures and particulars as correct.
(unallocated) 3 938.13	W. H. GARRIGAN, President.
Purchase of Plant 26 069.00 Purchase of Tools (unallocated) 300.85 Plant Operating Costs	F. B. COOPER, Shire Clerk.
	-
Payment to C.A.R. Fund 27 871.57	I have examined the books and accounts of the Shir of Victoria Plains for the year ended 30th June, 1974.
Donations and Grants 2537.51 Private Works and Costs 6591.57 Frees Purchased 432.08	certify that the annual statements mentioned above correspond with the books of account, vouchers an documents submitted for audit, and are in my opinio
Commonwealth Unemployment Re- lief Grant 3 099.10	correct, subject to my report.
D.A.A. Special Works Project Grant 6 470.18 Drum Account 18.00	M. J. BREMAN, Government Inspector of Municipalities.
Fransfer to Reserve Fund (L.S.L.) 400.00	
\$268 <u>265.83</u>	SHIRE OF WONGAN-BALLIDU.
SUMMARY.	MUNICIPAL FUND.
Credit Balance 7 538.12 Receipts as per Statement 262 664.73	STATEMENT OF RECEIPTS AND PAYMENTS FOR TH
270 202.85	YEAR ENDED 30th JUNE, 1974. Receipts.
Payments as per Statement 268 265.83	\$ 140,000 4
Credit Balance 30/6/74 \$1 937.02	Hates 149 256.4 Licenses 61 327.7 Government Grants and Recoups 123 536.0
BALANCE SHEET 30th JUNE, 1974.	Income from Property
Assets.	Fines and Penalties 1443.2 Cemetery Receipts 76.0
Current Assets 6862.84	Cemetery Receipts 76.0 Vermin Receipts 74.7 Other Fees:
Yon-current Assets 5 160.25 Deferred Assets 52 338.38 Asserve Fund Contra 420.88	Traffic Act 1 162 7 Health Act 2 092.8
Reserve Fund Contra 420.88 Fixed Assets 241 921.20	All other Revenue 79 794.5
\$306 703 55	\$468 425.97

\$306 703.55

	Pa	aymen	ts.			
						\$
Administration					• • • • •	37 760.87
Debt Service						114 982.23
	rvices	••		••••		143 793.65
Buildings:						97 000 00
Maintenance	••••	••••				27 998.09
Construction	****	••••	••••		••••	3 175.78 66.38
Library Services Water Supplies		• • • • •	••••			347.86
	••••		****	• • • • • • • • • • • • • • • • • • • •	••••	5 314.15
Health Services					••••	
Sanitation			••••	• • • • • • • • • • • • • • • • • • • •	••••	1 251.66
Vermin Services	••••				••••	4 473.79
Traffic Control	••••	••••			••••	6 059.32
Cemetery Account		••••	.,	• • • •	••••	311.00
Building Control					••••	140.00
Public Works Overhe		••••			••••	2 792.47
Plant, Machinery, To			••••			356.84
Unallocated Operation		ts .		••••		1 245.44
Materials (over alloca						- 71.75
Payments to C.R.T.					••••	53 328.52
Donations and Gran						2 809.84
All other Expenditur	e					63 855.10
						\$469 991.24
	SUA	/MAR	v			\$469 991.24
	sun	IMAR	Y.			
Credit Balance 1/7/7			Υ.			\$
Credit Balance 1/7/7	3		Y. 			
			Y. 			\$ 6 641.62
	3		Y. 			\$ 6 641.62 468 425.97
Receipts as per State	3 ment					\$ 6 641.62 468 425.97 475 067.59
Receipts as per State	3		Y			\$ 6 641.62 468 425.97
Receipts as per State Payments as per Sta	3 ment	 t				\$ 6 641.62 468 425.97 475 067.59
Receipts as per State Payments as per Sta	3 ment temen ance EET A	 t 30/6/7				\$ 6 641.62 468 425.97 475 067.59 469 991.24 \$5 076.35
Receipts as per State Payments as per Sta Credit Bal	3 ment temen ance EET A	 t 30/6/7				\$ 6 641.62 468 425.97 475 067.59 469 991.24 \$5 076.35
Receipts as per State Payments as per Sta Credit Bal	3 ment temen ance EET A	 t 30/6/7				\$ 6 641.62 468 425.97 475 067.59 469 991.24 \$5 076.35
Payments as per State Payments as per Sta Credit Bal BALANCE SHI	3 ment temen ance EET A	t 30/6/7 AS AT ssets.	 44 30th	 JUNE		\$ 6 641.62 468 425.97 475 067.59 469 991.24 \$5 076.35 74. \$ 15 818.46 145 709.76
Payments as per State Credit Bal BALANCE SHI Current Assets	3 ment temen ance EET A	 t 30/6/7 AS AT ssets.	 74 30th	 JUNE		\$ 6 641.62 468 425.97 475 067.59 469 991.24 \$5 076.35 44. \$ 15 818.46 145 709.76 555 275.32
Payments as per State Payments as per State Credit Bal BALANCE SHI Current Assets Non-current Assets	3 ment temen ance EET A	 t 30/6/7 AS AT ssets. 	 30th	JUNE	 !, 197 	\$ 6 641.62 468 425.97 475 067.59 469 991.24 \$5 076.35 74. \$ 15 818.46 145 709.76
Payments as per State Payments as per State Credit Bal BALANCE SHI Current Assets Non-current Assets Deferred Assets	3 ment temen ance EET A	 t 30/6/7 AS AT ssets. 	 74 30th 	 JUNE 	 1, 197	\$ 6 641.62 468 425.97 475 067.59 469 991.24 \$5 076.35 44. \$ 15 818.46 145 709.76 555 275.32
Payments as per State Payments as per State Credit Bal BALANCE SHI Current Assets Non-current Assets Deferred Assets	ment temen ance EET A	 t 30/6/7 AS AT ssets. 	 74 30th 	 JUNE 	 1, 197	\$ 6 641.62 468 425.97 475 067.59 469 991.24 \$5 076.35 74. \$ 15 818.46 145 709.76 555 275.32 744 651.24

SUMMARY 1 461 454.78 1 058 908.10 Total Total Assets Liabilities Municipal Accumulation Surplus

Current Liabilities

Non-current Liabilities Deferred Liabilities

We hereby certify that the figures and particulars above are correct.

J. B. ACKLAND, President.

21 841.46

33 409 36 1 003 657.28

\$1 058 908.10

T. E. JENSEN, Shire Clerk.

I have examined the books of the Shire of Wongan-Ballidu for the year ended 30th June, 1974, and hereby certify that the statements mentioned above correspond with the books of accounts, vouchers and documents submitted for audit, and are in my opinion, correct subject to my reports.

M. R. ANSTEY, Government Inspector of Municipalities.

ERRATUM.

LOCAL GOVERNMENT ACT, 1960-1973.

Town of Kalgoorlie.

Notice of Intention to Borrow.

CORRECTION, notice appearing in the Government Gazette of the 16th August, 1974, (No. 62 page 3093)

Proposed Loan No. 84, "\$33 000 for a period of ten (10) years" should read "\$33 500 for a period of ten (10) years.'

H. A. HAMMOND, Mayor.

D. R. MORRISON, Town Clerk.

LOCAL GOVERNMENT ACT, 1960-1973.

Gosnells Town Council.

Memorandum of Imposing Rates.

To whom it may concern:

At a meeting of the Council of the Town of Gosnells held on the 12th August, 1974, it was resolved that the rates and charges specified hereunder should be imposed on all rateable property

within the District of the Town of Gosnells in accordance with the provisions of the Local Government Act, 1960-1973.

Dated this 23rd day of August, 1974.

A. A. MILLS, Mayor.

Schedule of Rates Levied on the Unimproved Value. General Rate:

- A General rate of 2.037 cents in the dollar on all rateable land within the Town except that declared Urban Farm Lands.
- A General rate of 1.631 cents in the dollar on all properties declared Urban Farm Lands at the 12th August, 1974.

Sanitary Charges: For each weekly service \$39.00 per annum. Additional removals each \$1.00 per removal.

Rubbish Charge: For each weekly service \$13.00 per service per annum.

Discount: 5 per cent. on current General Rates paid within 30 days of the date of service.

LOCAL GOVERNMENT ACT, 1960-1973.

Shire of Bayswater

Memorandum of Imposing Rates.

To whom it may concern:

AT a meeting of the Bayswater Shire Council held on the 16th July, 1974, it was resolved that the rates and charges specified hereunder should be imposed on all rateable property within the district of the Shire and within the Special Rating Areas of the Shire as defined in the Government Gazette of 16th July, 1971 in accordance with the provisions of the Local Government Act, 1960-1973.

Dated this 20th day of August, 1974.

A. P. HINDS Shire President.

Schedule.

General Rate: 2.15 cents in the \$ on the unimproved value.

Special Rating Areas-

Schedules IA, IB, IC, ID, IE, IF and IG: 4.15 cents in the \$ on the unimproved value.

Schedules 2A and 2B: 4.15 cents in the \$ on the unimproved value

Rubbish Charges (One service per week):

\$13 per annum—Household.

\$26 per annum-Business.

LOCAL GOVERNMENT ACT, 1960-1973 AND HEALTH ACT, 1911-1973.

Shire of Boddington.

Memorandum of Imposing Rates.

To whom it may concern:

AT a meeting of the Boddington Shire Council held on the 9th August, 1974, it was resolved that the rates and charges specified hereunder should be imposed on all rateable property within the municipality of the Shire of Boddington in accordance with the provisions of the Local Government Act, 1960-1973, and Health Act, 1911-1973.

Dated this 19th day of August, 1974.

H. E. CARROTTS, President.

Schedule of Rates Levied.

General Rate:

- 2.12 cents in the dollar on unimproved values throughout the district including Mining Tenements.
- cents in the dollar on annual values throughout the district.

Minimum Rate:

Boddington & Ranford Townsites—\$20 per lot. Rural Area—\$20 per Assessment. Mining Tenements—\$20 per tenement.

Discount: 5% on Current rates if paid on or before 30th September, 1974.

Rubbish Removal Service:

Boddington & Ranford Townsites—\$10.40 per annum for one standard size bin per week. Additional Removals: \$10.40 per annum per service.

LOCAL GOVERNMENT ACT, 1960-1973.

Shire of Busselton.

Memorandum of Imposing Rates.

To whom it may concern:

AT a meeting of the Busselton Shire Council held on 14th August, 1974 it was resolved that the rates specified hereunder should be imposed on all rateable property within the district of the Shire of Busselton in accordance with the provisions of the Local Government Act, 1960-1973. J. TORRENT,
President.

P. S. HOLGATE, Shire Clerk.

Schedule of Rates Levied.

General Rate: 3.305 cents in the dollar on the unimproved value.

Minimum rate: 20 dollars per assessment.

Rubbish charge: Seven Dollars per annum for one standard rubbish bin removal each week.

LOCAL GOVERNMENT ACT, 1960-1973.

Shire of Carnarvon.

Memorandum of Imposing Rates.

To whom it may concern:

AT a meeting of the Carnarvon Shire Council held on the 29th July, 1974, it was resolved that the rates specified hereunder shall be imposed on all rateable property within the District of the Municipality for the 1974/75 Financial Year in accordance with the provisions of the Local Government Act, 1960-1973, Health Act 1911, Country Town Sewerage Act, 1948 and Plant Diseases Act, 1914.

Dated this 14th day of August, 1974.

E. G. MEIKLEJOHN, President.

A. J. TAYLOR, Shire Clerk.

Schedule of Rates Levied.

General Rate:

13.5 cents in the \$ on annual values, plus 13.0 cents in the \$ on annual values, in the Morgan Town Sewerage Area.

4.3 cents in the \$ on unimproved values.

Differential Rates:

Fruit Fly Baiting Scheme:

.28 cents in the \$ on annual values in the Commercial, South, Babbage Island and East Wards.

1.8 cents in the \$ on Annual Values in the Plantation Ward.

Tourist and Town Promotion:

.55 cents in the \$ on Annual Values in the Commercial, South and Babbage Island and East Wards.

Minimum Rate:

\$20.00 on any lot, location or other piece of land.

Electricity Rate:

1/4% on income from power sales. $1\frac{1}{4}\%$ on income from lighting sales. Annual Rubbish Charge: \$10.40 per annum per bin removed (weekly service) payable in advance by owners of property, except where the property is owned by the Council in which case the charge is payable in advance by the occupier.

LOCAL GOVERNMENT ACT, 1960-1973.

Shire of Chittering.

Memorandum of Imposing Rates.

To whom it may concern:

AT a meeting of the Chittering Shire Council held on the 9th August, 1974, it was resolved that the rates specified hereunder should be imposed on all rateable property within the district of the Shire of Chittering in accordance with the provisions of the Local Government Act, 1960-1973.

Dated this 19th day of August, 1974.

E. C. GRAY,

President.

R. W. HERBERT,

Shire Clerk.

Schedule of Rates Levied.

General Rate: 2.1c in the dollar on the unimproved value.

Minimum Rate: Twenty dollars per one assessment.

LOCAL GOVERNMENT ACT, 1960-1973.

Shire of Coorow.

Memorandum of Imposing Rates.

To whom it may concern:

AT a meeting of the Coorow Shire Council, held on 13th August, 1974, it was resolved that the rates specified hereunder should be imposed on all rateable property within the district of the Municipality in accordance with the provisions of the Local Government Act, 1960-1973.

Dated this 15th day of August, 1974.

A. D. FROST, President.

Schedule of Rates Levied.

General Rate: 5.75c in the \$1 of unimproved capital value.

Minimum Rate: \$20.00 per lot or location.

Rubbish Removal Charge (Coorow Townsite):

Per Domestic Premise—\$23.00 per annum.

Per Business Premise-\$55.00 per annum.

Per Seasonal Service only-\$15.00 and \$10.00 per annum.

LOCAL GOVERNMENT ACT, 1960-1973.

Shire of Corrigin.

Memorandum of Imposing Rates.

To whom it may concern:

AT a meeting of the Corrigin Shire Council held on the 14th day of August, 1974, it was resolved that the rates and charges specified hereunder should be imposed on the rateable value of all rateable property within the district, in accordance with the provisions of the Local Government Act, 1960-1973.

D. C. TURNER, President.

C. A. BOX.

Shire Clerk.

Schedule of Rates Levied.

Rural Lands:

On unimproved values, 2.1 cents in the dollar. Bullaring Hall rate, 0.181 cent in the dollar.

Corrigin, Bilbaring, Bulyee, Lomos and Bullaring: General rate on the annual value, 11.6 cents in the dollar.

Bullaring Hall rate in the Bullaring Townsite. annual value, 4.6 cents in the dollar.

LOCAL GOVERNMENT ACT, 1960-1973.

Shire of Cunderdin.

Memorandum of Imposing Rates for Financial Year 1974/75.

AT a meeting of the Cunderdin Shire Council held on 16th August, 1974, it was resolved that the various rates should be levied on the rateable value of all property within the Shire of Cunderdin, in accordance with the provisions of the Local Government Act, 1960-1973.

J. M. LUNDY,
President.
N. J. ALCOCK,
Shire Clerk.

Schedule of Rates Levied.

General Rate:

West Ward:

1.606 cents in the \$ on unimproved values. 14.44 cents in the \$ on annual values.

Central Ward:

1.7 cents in the \$ on unimproved values. 14.83 cents in the \$ on annual values.

Sewerage Rate:

Central Ward: Specified areas, 15 cents in the \$ on annual values.

Minimum Rate: A minimum rate of \$10.00 shall apply in respect to each original location or town lot or the residue thereof, and in respect to each and every sub-lot alienated therefrom, within the boundaries of the townsites of Cunderdin and Meckering.

Rubbish Charges:

\$15.00 per annum per service. \$7.00 for each additional service.

LOCAL GOVERNMENT ACT, 1960-1973. Shire of Dalwallinu.

Memorandum of Imposing Rates.

To whom it may concern:

AT the meeting of the Dalwallinu Shire Council held on the 12th August, 1974, it was resolved that the rates specified hereunder should be imposed on all rateable properties within the Municipality for the financial year 1974-1975, in accordance with the provisions of the Local Government Act, 1960-1973.

Dated this 19th day of August, 1974.

H. L. ATKINSON, President.

Schedule of Rates Levied.

General Rate in Rural Areas: 3.58 cents in the \$ on the unimproved value.

General Rate in all Townsites: 16.09 cents in the \$ on the annual value.

Minimum Rates:

Townsites except Dalwallinu (\$8) Eight Dollars per Lot.

Dalwallinu Townsite (\$12) Twelve Dollars per Lot.

Discount: 5 per cent discount on the Rates paid before the 30th September, 1974.

Electric Light Concession Rate:

 $1\frac{1}{4}$ per cent on gross receipts of light sales. $\frac{1}{4}$ per cent on gross receipts of power sales.

Sanitary and Rubbish Charges (one removal per week):

All townsites 52 at 20 cents (\$10.40 per annum) Rubbish.

Casual Sanitary Removals: 50 cents per pan.

Sullage Water:

50 cents per 100 gallons.

90 cents per 100 gallons. (For business premises where no pump is provided).

LOCAL GOVERNMENT ACT, 1960-1973, AND HEALTH ACT, 1911-1973.

Shire of Goomalling.

Memorandum of Imposing Rates.

To whom it may concern:

AT a meeting of the Goomalling Shire Council held on the 13th day of August, 1974, it was resolved that the rates specified hereunder should be imposed on all rateable property within the district of the shire in accordance with the provisions of the Local Government Act, 1960-1973, and the Health Act, 1911-1973, for the period 1st July, 1974, to 30th June, 1975.

Dated this 15th day of August, 1974.

T. G. MILLSTEED, President.

Schedule of Rates Levied.

North Ward: 2.44 cents in the dollar on unimproved value.

Central Ward: 2.44 cents in the dollar on unimproved value.

South Ward: 2.44 cents in the dollar on unimproved value.

Town Ward: 18.24 cents in the dollar on annual value.

Minimum Rate: \$16.00 per assessment throughout the Shire.

Garbage Charge:

Domestic—\$10.00 per annum per standard bin removal per week.

Business—\$10.00 per annum per standard bin removal per week.

Minimum—\$10.00 per annum.

Pensioners—One standard bin removal per week—no charge.

LOCAL GOVERNMENT ACT, 1960-1973.

Shire of Greenough.

Memorandum of Imposing Rates.

To whom it may concern:

AT a Meeting of the Greenough Shire Council, held on 16th August, 1974, it was resolved that the rates specified hereunder should be imposed on rateable property within the Shire, in accordance with the provisions of the Local Government Act, 1960-1973.

Dated this 19th day of August, 1974.

E. V. SEWELL, President.

Schedule of Rates Levied.

General Rate: 2.0 cents in the \$1 on Unimproved Values.

Prescribed Area Rate: 2.3 cents in the \$1 on Unimproved Values.

Minimum Rate: \$15 per assessment on rateable land within the District.

Rubbish Charge:

Mount Tarcoola: \$16 per annum weekly removal of one regulation rubbish bin.

Drummonds Cove: \$18 per annum weekly removal of one regulation rubbish bin.

LOCAL GOVERNMENT ACT, 1960-1973, AND HEALTH ACT, 1911-1973.

Shire of Harvey.

Memorandum of Imposing Rates and Charges.

To whom it may concern:

AT a meeting of the Harvey Shire Council held on the 12th August, 1974, it was resolved that the rates specified hereunder should be imposed on all rateable property within the district of the Shire of Harvey in accordance with the provisions of the Local Government Act, 1960-1973 and Health Act, 1911-1973.

Dated this 14th day of August, 1974.

D. P. ECKERSLEY, President.

Schedule.

General Rate:

1.077 cents in the \$ on unimproved values with the exception of the subdivisions at Myalup Beach and Binningup Beach.

3.697 cents in the \$ on unimproved values on the land contained in the subdivision at Myalup Beach.

1.707 cents in the \$ on unimproved values on the land contained in the subdivisions at Binningup Beach.

21.46 cents in the \$ on annual values (townsites of Harvey, Wokalup, Yarloop, Benger, Brunswick Junction and Roelands).

Minimum Rate:

\$20.00 per assessment.

Rubbish Charge:

\$8.60 per annum for one weekly service.

LOCAL GOVERNMENT ACT, 1960-1973.

Shire of Katanning.

Memorandum of Imposing Rates.

To whom it may concern:

AT a meeting of the Katanning Shire Council held on the 13th August, 1974, it was resolved that the rates as specified hereunder should be imposed on all rateable property within the Shire of Katanning in accordance with the provisions of the Local Government Act, 1960-1973.

Dated this 14th day of August, 1974.

W. E. BROUGHTON, Shire Clerk.

Schedule of Rates Levied.

Central Ward—6.25 cents in the \$ on the unimproved value.

Country Wards—3.215 cents in the \$ on the unimproved value.

Sanitary Charge—\$34.00 per annum for each pan removed weekly.

Refuse Charge—\$12.00 per annum for one weekly removal.

Minimum Rate-\$10.00 per assessment.

LOCAL GOVERNMENT ACT, 1960-1973 AND HEALTH ACT, 1911-1973.

Shire of Kondinin.

Memorandum of Imposing Rates.

To whom it may concern:

AT a meeting of the Kondinin Shire Council held on Thursday, 15th August, 1974 it was resolved that the rates specified hereunder should be imposed on all rateable property within the district of the Municipality in accordance with the provisions of the Local Government Act, 1960-1973 and Health Act, 1911-1973.

H. G. RAE, President.

Schedule of rates levied.

General Rate: 4.31 cents in the \$ on unimproved values.

Kondinin, Hyden and Karlgarin townsites 18c in the \$ on annual values.

Minimum Rate: \$15.00 per lot or location.

Rubbish Service: \$12.00 per annum for removal of one standard bin weekly.

Septic tank cleaning: \$20.00 per service.

Sullage Water: \$13.00 per service.

Shire of Koorda.

Memorandum of Imposing Rates.

LOCAL GOVERNMENT ACT, 1960-1973.

To whom it may concern:

AT a Meeting of the Koorda Shire Council held on the 14th August, 1974 it was resolved that the rates specified hereunder should be imposed on all rateable property within the Shire in accordance with the provisions of the Local Government Act, 1960-1973.

W. J. McNEE,

President.

W. FELGATE, Shire Clerk.

15th August, 1974.

Schedule of Rates Levied.

General Rate: Rural Lands \$0.0429, in the \$ on the unimproved values of properties.

Mineral Leases: \$0.0429 in the \$ U.V.

Kulja, Dukin and Mollerin Townsites: \$0.0429 in the \$ on the unimproved values of properties.

Koorda Townsites: \$0.156 75 in the \$ on the annual values of properties.

Minimum Rate: Twenty dollars (\$20) per block). Rubbish Removal Charge: \$12.00 per annum for one standard bin per week.

LOCAL GOVERNMENT ACT, 1960-1973.

Shire of Laverton.

Memorandum of Making and Levying Rates for 1974-75.

To whom it may concern:

AT a meeting of the Laverton Shire Council held on the 16th day of August, 1974, it was resolved that the various rates should be levied on the rateable value of all rateable property within the respective wards, towns and prescribed areas of the Laverton Shire as specified in the schedule hereunder in accordance with section 548 of the Local Government Act, 1960-1973.

Dated this 19th day of August, 1974.

J. C. MACPHERSON, President.

D. R. B. BURNS, Shire Clerk.

Schedule of Rates Levied.

General Rate:

Net annual value—25c in the \$. Unimproved capital value—7.5c in the \$.

Electricity Concession 1.25%, Gas Concession .25%.

Sanitary: \$25.00 per pan per annum.

Rubbish:

\$15.00 per annum per house.

\$30.00 per annum per commercial property.

\$40.00 per annum for hotel and hospital.

Valuations: Taxation Department Values, fixed in 1968 with additions of 1970, 1971, 1972, 1973 and 1974, have been adopted for the 1974-75 financial year.

Electricity:

Current:

1 to 500 units 6.5 c per unit, 501 units and more per month 6.0 c per unit,

with a discount of 2c per unit for payment within 14 days.

D. R. B. BURNS, Shire Clerk.

(4)--40438

LOCAL GOVERNMENT ACT, 1960-1973.

Memorandum of Imposing Rates.

Municipality of Shire of Manjimup.

To whom it may concern:

AT a meeting of the Manjimup Shire Council, held on the 15th of August, 1974, it was resolved that the rates specified hereunder should be imposed on all rateable property within the district of the Municipality in accordance with the provisions of the Local Government Act, 1960-1973.

W. A. KAMMANN,

President.

Date 15th August, 1974.

Schedule of Rates Levied.

25c in the \$ on all rateable lands on annual values; and

5.15c in the \$ on all rateable lands on unimproved values, both subject to a minimum charge vide Section 552 of \$20 per lot or other piece of any land.

LOCAL GOVERNMENT ACT 1960-1973.

Shire of Mingenew.

Memorandum of Imposing Rates.

To whom it may concern:

AT a meeting of the Mingenew Shire Council held on 14th August, 1974, it was resolved that the rates specified hereunder should be imposed on all rateable properties within the district of the Shire for the financial year 1974-75, in accordance with the provisions of the Local Government Act, 1960-1973.

Dated this 16th day of August, 1974.

W. C. K. PEARSE, President.

Schedule of Rates Levied.

General Rate in Rural Areas: 4.60 cents in the dollar on the unimproved value.

Townsites:

Mingenew: 25 cents in the dollar on the annual value.

Yandanooka: 15 cents in the dollar on the annual value.

Minimum Rate: Mingenew Townsite \$4 per lot.

Discount: 5 per cent on current rates paid in full on or before 31st December, 1974.

LOCAL GOVERNMENT ACT, 1960-1973.

Shire of Sandstone.

Memorandum for Imposing Rates.

AT the meeting of the Sandstone Shire Council, held on Saturday, the 17th August, 1974, it was resolved that the Rates and Charges hereunder specified should be imposed on all rateable property within the Shire, in accordance with the provisions of the Local Government Act, 1960-1973.

Dated this the 21st August, 1974.

P. D. LEFROY,

President.

C. F. LAWSON,

Shire Clerk.

Schedule of Rates Levied.

General Rate:

Annual Value—20 cents in the dollar.

Unimproved Values Pastoral—5 cents in the dollar.

Prescribed Area (West of the Vermin Proof Fence)— $5\frac{1}{4}$ cents in the dollar.

Mineral claims unimproved values—5 cents in the dollar.

Health Services:

Sanitary Charges: 50 cents per pan per week, Minimum \$26.00 p.a.

Rubbish Charges: 25 cents per bin per week, Minimum \$12.00 p.a.

Electricity Charges: \$2.00 per week. Varied hours of operation or until such time as the Shire Power Supply, is transferred to the S.E.C. Towns and Country Scheme.

LOCAL GOVERNMENT ACT, 1960-1973 AND HEALTH ACT, 1911-1973.

Shire of Serpentine-Jarrahdale.

Memorandum of Imposing and Levying Rates.

To whom it may concern:

AT a meeting of the Serpentine-Jarrahdale Shire Council held on the 12th day of August, 1974, it was resolved that the rates should be levied on the rateable value of all rateable property within the Shire as specified in the schedule hereunder in accordance with the provisions of the Local Government Act, 1960-1973.

Dated this 12th day of August, 1974.

H. C. KENTISH, President.

Schedule of Rates Levied.

General Rate:

- 2.053 cents in the dollar on the unimproved value of the whole of the District with the exception of the prescribed area of the townsites of Jarrahdale, Serpentine and Mundijong and Millars (W.A.) Pty. Ltd. prescribed area, Jarrahdale.
- 6.25 cents in the dollar on the unimproved values in the prescribed area of the townsite of Jarrahdale.
- 6.16 cents in the dollar on the unimproved values in the prescribed area of the townsite of Serpentine.
- 3.35 cents in the dollar on the unimproved values in the prescribed area of the townsite of Mundijong.
- 25 cents in the dollar on the annual values of the prescribed area of Millars (W.A.) Pty. Ltd., Jarrahdale,

Minimum Rate of \$20.00 per assessment.

Discount at the rate of $2\frac{1}{2}$ per cent to be allowed on all rates paid on or before the 30th September, 1974.

Rubbish Charge: To be levied on those properties within the townsites of Jarrahdale, Serpentine and Mundijong—\$11.44 per annum for one weekly service.

LOCAL GOVERNMENT ACT, 1960-1973.

Shire of Tammin.

Memorandum of Imposing Rates.

To whom it may concern:

AT a meeting of the Tammin Shire Council held on 15th August, 1974 it was resolved that the rates specified hereunder should be imposed on all rateable property within the Shire of Tammin in accordance with the provisions of the Local Government Act, 1960-1973.

B. R. NOCK,
President.
G. E. JONES,
Shire Clerk.

Schedule of Rates Levied.

General Rate:

2.55c in the \$ on unimproved values in Rural Areas

20c in the \$ on annual values in Tammin Townsite. Discount: 5% on current rates if paid on or before 11th October, 1974.

Rubbish Charges:

\$10.40 per annum for one service weekly. Pensioners to be entitled to a 50% reduction on this charge.

LOCAL GOVERNMENT ACT, 1960-1973.

Shire of Williams.

Memorandum of Imposing Rates.

To whom it may concern:

AT a meeting of the Williams Council held on the 14th day of August, 1974, it was resolved that the rates specified hereunder should be imposed on all rateable property within the District of the Municipality for the financial year 1974-75, in accordance with the provisions of the Local Government Act 1960-1973.

Dated this 14th day of August, 1974.

E. H. SPRAGG, President.

Schedule of Rates Levied.

General Rate in Rural Areas: 2.8c in the \$ on Unimproved value.

General Rate in all Townsites: 22c in the \$ on Annual Rental values.

Minimum Rate \$10.00.

LOCAL GOVERNMENT ACT, 1960-1973, AND HEALTH ACT, 1911-1973.

Shire of Wiluna.

Memorandum of Imposing Rates.

To whom it may concern:

AT a meeting of the Wiluna Shire Council held on the 16th of August, 1974, it was resolved that the rates specified hereunder should be imposed on all rateable property within the district in accordance with the provisions of the Local Government Act, 1960-1973, and the Health Act, 1911-1973.

Dated this 16th day of August, 1974.

G. M. LUKIN

President.

L. P. STRUGNELL, Shire Clerk.

Schedule of Rates Levied.

General Rates:

25 cents in the dollar on annual value. 6.25 cents in the dollar on unimproved value. Minimum Rate: \$10.00 per assessment.

Sanitary Service Charges: \$1.00 per pan removal. Rubbish Removal Charges: \$26.00 per annum or 50 cents per bin.

LOCAL GOVERNMENT ACT, 1960-1973, AND HEALTH ACT, 1911-1973.

Shire of Woodanilling.

Memorandum of Imposing Rates.

To whom it may concern:

AT a meeting of the Woodanilling Shire Council, held on the 13th August, 1974, it was resolved that the rates specified hereunder should be imposed on all rateable property within the municipality in accordance with the provisions of the Local Government Act, 1960-1973, and the Health Act, 1911-1973.

Dated this 16th day of August, 1974.

F. M. SHACKLEY,

President.

K. L. HILL,

Shire Clerk.

Schedule of Rates Levied.

General Rates:

 $4.769 \ \text{cents-in}$ the dollar on the unimproved capital values.

16.791 cents in the dollar on the annual values.8.309 cents in the dollar on the unimproved capital values for Urban Farmland.

Minimum Rates:

\$5.00 for each assessment.

Discount:

3 per cent on all current rates paid on or before the 11th October, 1974.

Sanitation Charges:

Rubbish Removals \$8.00 per annum. Casual Removals 25 cents per removal.

LOCAL GOVERNMENT ACT, 1960-1973.

City of South Perth.

Notice of Intention to Borrow.

Proposed Loan (No. 114) of \$40 000.

PURSUANT to section 610 of the above Act, the City of South Perth hereby gives notice that it proposes to borrow by the sale of debentures the sum of \$40 000 repayable at the office of the Council by forty equal half-yearly instalments to cover principal and interest. The purpose of the loan is the alterations and extensions to office and Council Chambers (part cost).

Plans and specifications and an estimate of the cost of the said work are open for inspection of ratepayers at the office of the Council during normal office hours for 35 days from the date of publication hereof in the Government Gazette.

Dated the 19th day of August, 1974.

J. G. BURNETT, Mayor.

P. A. BENNETTS, Town Clerk.

LOCAL GOVERNMENT ACT, 1960-1973.

City of South Perth.

Notice of Intention to Borrow.

Proposed Loan (No. 115) of \$6 000.

PURSUANT to section 610 of the above Act, the City of South Perth hereby gives notice that it proposes to borrow by the sale of debentures the sum of \$6 000 repayable at the office of the Council by thirty equal half-yearly instalments to cover principal and interest. The purpose of the loan is for reserve improvements (Neil McDougall Park, Second Stage) part cost.

Plans and specifications and an estimate of the cost of the said work are open for inspection of ratepayers at the office of the Council during normal office hours for 35 days from the date of publication hereof in the Government Gazette.

Dated this 19th day of August, 1974.

J. G. BURNETT, Mayor.

P. A. BENNETTS, Town Clerk.

LOCAL GOVERNMENT ACT, 1960-1973.

Town of Claremont.

Notice of Intention to Borrow.

Proposed Loan (No. 96) of \$15 000.

PURSUANT to section 610 of the Local Government Act, 1960-1973, the Council of the Town of Claremont hereby gives notice that it proposes to borrow the sum of \$15 000 by the sale of a debenture, repayable at the National Bank of Australasia Limited, Claremont by forty (40) half-yearly instalments of principal and interest over a period

of twenty (20) years. The purpose of the loan is to finance the provision of seating in the members' area at the Claremont Oval.

Plans and specifications and details of cost as required by section 609 of the abovementioned Act are open for inspection at the office of the Council, 308 Stirling Highway, Claremont during business hours for thirty-five days after the publication of this notice.

Dated this 19th day of August, 1974.

R. E. PACKINGTON, Mayor.

D. E. JEFFERYS,

J. E. JEFFERYS, Town Clerk.

Note: As the Claremont Football Club (inc.) has agreed to meet the repayments of principal and interest the cost of this loan will not be a charge against the ratepayers.

LOCAL GOVERNMENT ACT, 1960-1973.

Shire of Augusta-Margaret River.

Notice of Intention to Borrow.

Proposed Loan (No. 73) of \$20000.

PURSUANT to section 610 of the Local Government Act, 1960-1973, the Shire of Augusta-Margaret River hereby give notice of its intention to borrow money, by the sale of a debenture on the following terms and for the following purpose: \$20 000 (twenty thousand dollars) for a period of 20 years repayable at the Bank of New South Wales, Margaret River, by 40 (forty) half yearly repayments. Purpose: Extension of caravan park facilities at Augusta.

Note: Annual repayments of interest and principal will be met by income from the Caravan Park.

Plans and specifications and estimate of costs as required by section 609 of the abovenamed Act, are open for inspection at the office of the Council in Margaret River, during business hours for a period of 35 days after publication of this notice.

Dated the 13th day of August, 1974.

R. C. VANSITTART,
President.
J. D. REIDY-CROFTS,
Shire Clerk.

LOCAL GOVERNMENT ACT, 1960-1973.

Shire of Dalwallinu.

Notice of Intention to Borrow.

Proposed Loan (No. 65) of \$30 000.

PURSUANT to section 610 of the Local Government Act, 1960-1973, the Dalwallinu Shire Council hereby gives notice that it proposes to borrow money by the sale of debentures on the following terms and for the following purpose: \$30 000 for a term of 20 years repayable at the Rural & Industries Bank of W.A., Perth, by 20 equal half yearly instalments of principal and interest. Purpose: Purchase of portion of Melbourne Location 1904 for use by a Veterinary Surgeon.

A statement showing the proposed expenditure required by section 609, is open for inspection of ratepayers in the Office of the Council, during office hours, for 35 days after publication of this notice.

Dated this 20th day of August, 1974.

H. L. ATKINSON,
President.
R. A. L. BROOMHALL,
Shire Clerk.

LOCAL GOVERNMENT ACT, 1960-1973.

Shire of Greenough.

Notice of Intention to Borrow.

Proposed Loan (No. 12) of \$30 000.

PURSUANT to section 610 of the Local Government Act, 1960-1973, the Shire of Greenough hereby gives notice of its intention to borrow money by the sale of a debenture or debentures on the following terms and for the following purpose: \$30 000 for 7 years at a rate of interest not exceeding nine and nine-tenths per cent (9.9%) per annum repayable at the Bank of New South Wales Geraldton, by 14 equal half-yearly instalments of principal and interest. Purpose: Purchase of grader.

Specifications and the estimates of cost as required by section 609 of the Act, are available for inspection at the office of the Council during business hours for thirty-five (35) days after publication of this notice.

Dated this 19th day of August, 1974.

E. V. SEWELL,
President.
K. H. FOSKEW,
Shire Clerk.

LOCAL GOVERNMENT ACT, 1960-1973.

Shire of Kalamunda.

Notice of Intention to Borrow.

Proposed Loan (No. 119) for \$34 000.

PURSUANT to section 609 and 610 of the Local Government Act, 1960-1973, the Council of the Municipality of the Shire of Kalamunda hereby gives notice that it proposes to borrow money by the sale of a debenture or debentures on the following term and for the following purposes: \$34 000 for the period of five years at the current rate of interest, repayable at the office of the Council, Kalamunda, by 10 half yearly instalments of principal and interest. Purpose: Purchase of Plant. Lending Body: Motor Vehicle Insurance Trust.

Estimates and statements as required by section 609, are open for inspection by ratepayers at the office of the Council during office hours for a period of thirty-five (35) days after the publication of this Notice.

Dated this 21st day of August, 1974.

G. C. SPRIGGS,
President.
L. F. O'MEARA,
Shire Clerk.

LOCAL GOVERNMENT ACT, 1960-1973.

Shire of Mukinbudin.

Notice of Intention to Borrow.

Proposed Loan (No. 59) of \$10 000.

PURSUANT to section 610 of the Local Government Act, 1960-1973, the Municipality of the Shire of Mukinbudin hereby gives notice that it proposes to borrow money by the sale of debentures on the following terms and for the following purpose: \$10 000 for a period of 4 years repayable at the Bank of New South Wales, Mukinbudin in eight (8) half-yearly instalments of principal and interest. Purpose: Plant Purchase.

Plans, specification and estimates required by section 609 are available for inspection at the office of the Council during usual office hours for a period of thirty-five (35) days after the publication of this notice.

Dated this 14th day of August, 1974.

A. H. WATKINS,

President. A. K. EARL,

Shire Clerk.

LOCAL GOVERNMENT ACT, 1960-1973.

Shire of Northampton.

Notice of Intention to Borrow.

Proposed Loans (No. 66) of \$18 000 and (No. 68) of \$45 000.

PURSUANT to section 610 of the Local Government Act, 1960-1973, the Council of the Shire of Northampton hereby gives notice that it proposes to borrow money by the sale of debentures for the following purposes:—

Loan 66 of \$18 000: Repayable at the National Bank of Northampton, over a period of 10 years at a rate of interest of 9.85 per cent per annum by twenty equal half-yearly instalments of principal and interest. Purpose: Purchase of Northampton town lot 8 (two parts) and part Northampton town lot 9. (Certificate of Titles Vol. 1040, Folio 695, Vol. 611, Folio 14; Vol. 611, Folio 149, for future Civic Centre.

Loan 68 of \$45 000: Repayable at the National Bank, Northampton, over a period of 5 years at a rate of interest of 10.3 per cent per annum by ten equal half yearly instalments of principal and interest. Purpose: Purchase of road making plant being loaders, roller and compressor.

Plans, specifications, estimates and statements as required by section 609 are open for inspection at the office of the Council during the office hours for 35 days from publication of this notice.

Dated this 16th day of August, 1974.

A. J. McKAY,
President.
R. CHARLTON,
Shire Clerk.

LOCAL GOVERNMENT ACT, 1960-1973.

Shire of Wiluna.

Notice of Intention to Borrow.

Proposed Loan (No. 9) of \$7000.

PURSUANT to section 610 of the Local Government Act, 1960-1973, the Wiluma Shire Council hereby gives notice of its intention to borrow money by the sale of debentures on the following terms and for the following purpose: \$7000 for 7 years at the current rate of interest, repayable by half-yearly instalments at the Office of the Council in fourteen equal payments of principal and interest. Purpose: Renovation and additions to staff housing.

Specifications and estimates of costs as required by section 609 may be inspected at the Shire Office for a period of 35 days after the publication of this notice.

Dated this 16th day of August, 1974.

G. M. LUKIN,
President.
L. P. STRUGNELL,
Shire Clerk.

LOCAL GOVERNMENT ACT, 1960-1973.

Shire of Wongan-Ballidu.

Proposed Loan (No. 73) of \$100 000.

PURSUANT to section 610 of the Local Government Act, 1960-1973, the Wongan-Ballidu Shire Council hereby gives notice that it proposes to borrow money by the sale of debentures on the following terms and for the following purpose: \$100 000 for 30 years repayable at the A.N.Z. Bank Wongan Hills by 60 half-yearly instalments of principal and interest. Purpose: Connection of premises in Wongan Hills to the deep sewerage mains.

The statement required by section 609 is open for inspection at the council office Wongan Hills during office hours for 35 days after publication of this notice.

Note: As repayments of this loan will be made by those using money from it for connections, no charge will be made against the rate-payers.

J. B. ACKLAND,
President.
T. E. JENSEN,
Shire Clerk.

CEMETERIES ACT, 1897-1972.

Kalgoorlie Cemetery Board.

Department of Local Government, Perth, 16th August, 1974.

L.G. 434/67.

IT is hereby notified for public information that His Excellency the Governor pursuant to the provisions of the Cemeteries Act, 1897-1972, has appointed—

Reverend N. Apthorp,
Father J. J. Bianchini,
Cr. S. A. Collins,
Cr. C. B. C. Jones,
Cr. C. Vlahos,
Mr. I. Vukovich,

Mr. D. R. Morrison; and

Mr. R. Taylor,

as trustees to control and manage the Kalgoorlie Cemetery Board and has cancelled all previous appointments.

> R. C. PAUST, Secretary for Local Government.

LOCAL GOVERNMENT ACT, 1960-1973.

Town of Geraldton.

Lease of Land.

Department of Local Government, Perth, 16th August, 1974.

L.G. 26/64.

IT is hereby notified for public information that His Excellency the Governor has directed, under the provisions of section 267 (3) of the Local Government Act, 1960-1973, that the Geraldton Town Council may lease Lot 1390 Reserve 32732 to the Geraldton Croquet Club for a period of 15 years without calling public tenders.

R. C. PAUST, Secretary for Local Government.

LOCAL GOVERNMENT ACT, 1960-1973.

Shire of Roebourne.

Lease of Land.

Department of Local Government, Perth, 16th August, 1974.

LG. 391/71

IT is hereby notified for public information that His Excellency the Governor has directed, under the provisions of section 267 (3) of the Local Government Act, 1960-1973, that the Roebourne Shire Council may lease Lot 173 Roe Street, Roebourne (Reserve 31289) to the Roebourne District Tourist Association Inc. for a period of 21 years without calling public tenders.

R. C. PAUST, Secretary for Local Government.

LOCAL GOVERNMENT ACT, 1960-1973.

Shire of Dalwallinu.

Loans.

Department of Local Government, Perth, 16th August, 1974.

L.G. 110/70B.

IT is hereby notified for public information that His Excellency the Governor has approved of the construction of a Bar Manager's residence for the

Dalwallinu Sports Club Inc. on Reserve No. 32191 Dalwallinu Lot 542 being declared a work and undertaking for which money may be borrowed under Part XXVI of the Local Government Act, 1960-1973, by the Dalwallinu Shire Council.

R. C. PAUST, Secretary for Local Government.

LOCAL GOVERNMENT ACT, 1960-1973.

Shire of Leonora.

Loans

Department of Local Government, Perth, 16th August, 1974.

LG. 82/72.

IT is hereby notified for public information that His Excellency the Governor has approved of the installation of additional generating equipment and the extension of the Council's power house being declared a work and undertaking for which money may be borrowed under the provisions of Part XXVI of the Local Government Act, 1960-1973, by the Leonora Shire Council.

R. C. PAUST, Secretary for Local Government.

LOCAL GOVERNMENT ACT, 1960-1973.

Shire of Mingenew.

Loans.

Department of Local Government, Perth, 16th August, 1974.

L.G. 78/72.

IT is hereby notified for public information that His Excellency the Governor has approved of the extension of State Electricity Commission mains to two farming properties under Scheme No. Morawa 4050 being declared a work and undertaking for which money may be borrowed under Part XXVI of the Local Government Act, 1960-1973, by the Mingenew Shire Council.

R. C. PAUST, Secretary for Local Government.

LOCAL GOVERNMENT ACT, 1960-1973.

Shire of Beverley.

Sale of Land.

Department of Local Government, Perth, 16th August, 1974.

LG. 180/65.

IT is hereby notified for public information that His Excellency the Governor has directed under the provisions of section 266 of the Local Government Act, 1960-1973, that the Beverley Shire Council may sell Beverley Lots 290 and 291, Lot 1 on Diagram 32176 Certificate of Title Volume 1309, Folio 270 by private treaty.

R. C. PAUST, Secretary for Local Government.

LOCAL GOVERNMENT ACT, 1960-1973.

Shire of East Pilbara.

Sale of Land.

Department of Local Government, Perth, 16th August, 1974.

L.G. 301/74.

IT is hereby notified for public information that His Excellency the Governor has directed under the provisions of section 266 of the Local Government Act, 1960-1973, that the East Pilbara Shire Council may sell Marbel Bar Lot 252, Certificate of Title Volume 1350, Folio 147 to the Department of Public Health by private treaty.

R. C. PAUST, Secretary for Local Government.

LOCAL GOVERNMENT ACT, 1960-1973.

Shire of Kalamunda.

Sale of Land.

Department of Local Government, Perth, 16th August, 1974.

L.G. 233/65.

IT is hereby notified for public information that His Excellency the Governor has directed under the provisions of section 266 of the Local Government Act, 1960-1973, that the Kalamunda Shire Council may sell Lot 63 Cootamundra Way, Maida Vale, Certificate of Title Volume 511, Folio 135A by private treaty.

R. C. PAUST, Secretary for Local Government.

LOCAL GOVERNMENT ACT, 1960-1973.

Shire of Narembeen.

Sale of Land.

Department of Local Government, Perth, 16th August, 1974.

L.G. 485/57.

IT is hereby notified for public information that His Excellency the Governor has directed under the provisions of section 266 of the Local Government Act, 1960-1973 that the Narembeen Shire Council may sell lot 46 Currall Street, Narembeen, Certificate of Title Volume 1127 Folio 642 to John David McCutcheon by private treaty.

R. C. PAUST, Secretary for Local Government.

LOCAL GOVERNMENT ACT, 1960-1973.

The Municipality of the Shire of Williams.

By-Laws Relating to Sick Leave.

L.G. 337/74.

IN pursuance of the powers conferred upon it by the above mentioned Act and all other powers enabling it, the Council of the above Municipality hereby records having resolved on the 10th day of April 1974, to make and submit for confirmation by the Governor the following by-law:—

That the employees of the Shire of Williams shall be permitted to accumulate sick leave to a maximum accumulation of six months.

Further, that any sick leave not taken from the 1st day of July, 1974, shall be credited to the employee and form part of the six months maximum accumulation.

The Common Seal of the Municipality was hereto affixed this 8th day of May, 1974, in the presence of—

E. H. SPRAGG, President.

[L.S.]

D. H. TINDALE, Shire Clerk.

Recommended-

C. RUSHTON, Minister for Local Government.

Approved by His Excellency the Governor in Executive Council this 14th day of August, 1974.

F. P. KNIGHT, Clerk of the Council.

LOCAL GOVERNMENT ACT, 1960-1973.

The Municipality of the Shire of Peppermint Grove.

By-laws Relating to Plot Ratios, Maximum Height and Site Coverage.

L.G. 155/64.

IN pursuance of the powers conferred upon it by the abovementioned Act and of all other powers enabling it, the Council of the abovementioned Municipality hereby records having resolved on the 17th day of June 1974, to revoke the following by-laws:—

By-laws Relating to Plot Ratios, Maximum Height and Site Coverage appearing in the Government Gazette dated the 31st March 1965.

Dated this 18th day of June, 1974.

The Common Seal of the Shire of Peppermint Grove was hereunto affixed in the presence of—

> J. D. CLARKSON, President.

[L.S.]

T. WORSLEY, Shire Clerk.

Recommended-

C. RUSHTON, Minister for Local Government.

Approved by His Excellency the Governor in Executive Council this 14th day of August, 1974.

F. P. KNIGHT, Clerk of the Council.

INDUSTRIAL ARBITRATION ACT, 1912-1973.

Department of Labour and Industry, Perth, 31st July, 1974.

IT is hereby notified for public information that His Excellency the Governor in Executive Council has approved under the provisions of section 106 of the Industrial Arbitration Act, 1912-1973, the appointment of William Baird and Noel Ross Whitehead as Industrial Inspectors for the purpose of securing the observance of the provisions of that Act and Awards and Agreements, as from 8th July, 1974.

W. GRAYDEN, Minister for Labour and Industry.

TOURIST ACT, 1973.

Department of Tourism, Perth, 19th August, 1974.

HIS Excellency the Governor in Council has been pleased to approve under section 6, subsection 5 of the Tourist Act, 1973—

(a) remuneration of the Members of Tourist Advisory Council as follows:—

Full Day—

Chairman—\$35.00. Members—\$28.00.

Half Day-

Chairman—\$25.00. Members—\$18.00.

These rates to be adjusted in accordance with the standard fees as determined from time to time by the Public Service Board.

The following conditions apply to Government Officers:—

- (a) No fee to be paid where the activities of the Board or Committee on which the officer serves are directly related to the duties of his position.
- (b) 50% of the fees for private members are to be paid to the officer where the activities are extraneous to his position.
- (b) Allowances to the Members of the Tourist Advisory Council in respect to travelling and other incidental expenses incurred in carrying out these functions at a rate applicable at the time for officers in the Public Service.

W. GRAYDEN, Minister for Tourism.

WORKERS' COMPENSATION ACT 1912-1973.

Hospital Charges.

WHEREAS under the provisions of paragraph (d) of the proviso to paragraph (c) of Clause 1 of the First Schedule to the Workers' Compensation Act, 1912-1973, it is enacted that the compensation payable to an injured worker to cover hospital charges shall not exceed that from time to time determined by the Workers' Compensation Board: Now, therefore, the Board in exercise of the power conferred by the Act, doth hereby determine that as from the 1st day of September, 1974, the hospital charges referred to in proviso (d) to paragraph (c) of Clause 1 of the First Schedule to the Workers' Compensation Act, 1912-1973, shall not exceed—

- (1) Thirty Dollars (\$30.00) per day for hospitals wherever situated while the injured worker necessarily and properly remains in hospital, provided that this rate shall be regarded as a maximum rate and the rate in each case shall not exceed the general rate chargeable for treatment in cases other than workers' compensation cases in a public ward bed in a public hospital, or a ward bed in a private hospital;
- (2) for outpatient attendance fee the sum of Three Dollars Fifty Cents (\$3.50) per treatment;
- (3) for operating theatre fees, such amount as would normally be payable to the hospital concerned in cases other than workers' compensation cases, or in a public hospital the sum of Nine Dollars (\$9.00).

Passed by a resolution of the Workers' Compensation Board at a meeting of the said Board held on the 13th day of August, 1974.

NEWTON W. MEWS, Chairman.

W. P. MARK,

Member.

P. L. J. NORRIS,

Member.

CONSTITUTION ACT, 1889-1950. (Section 74.)

Department of Agriculture, South Perth, 16th August, 1974.

Agric. 416/74.

IT is hereby published for general information that Laurence Maxwell Delamare and Francis Patrick McGrath have been appointed as officers empowered to Appoint for the Department of Agriculture.

E. N. FITZPATRICK, Director of Agriculture.

MARKETING OF LAMB ACT, 1971.

Department of Agriculture, South Perth, 16th August, 1974.

Agric. 96/71.

HIS Excellency the Governor in Executive Council has been pleased to appoint John Desmond Tighe under the Marketing of Lamb Act, 1971, as a member of the Western Australian Lamb Marketing Board, for the unexpired term of appointment of Reginald Clarence Thomas Davies (deceased).

E. N. FITZPATRICK, Director of Agriculture.

DAIRY INDUSTRY ACT, 1973.

IT is hereby notified for public information that, in pursuance of the provisions of the Dairy Industry Act, 1973, the Dairy Industry Authority of Western Australia has fixed for all Dairy Areas the undermentioned price for milk for the production of cream, rate for the transport of milk for the production of cream and prices for cream, as from the dates stated hereunder.

Maximum charge for transport of milk supplied for the production of cream from dairies to treatment plants as from August 31, 1974, at the rate of 0.76 cents per gallon.

Minimum price to be paid to dairymen by milk vendors at treatment plants for milk supplied for the production of cream as from August 31, 1974, at the rate of 28.00 cents per gallon.

Minimum price to be paid to dairymen for cream as from August 31, 1974, at the rate of \$2.45 per gallon.

For Whipping Cream (minimum milk fat content 40%) which is Sold in Bulk, in Bottles, or in Containers Other than Bottles—with the exception of Two Hundred Millilitre Bottles and Two Hundred Millilitre Containers Other than Bottles.

Maximum price to be charged by milk vendors to other milk vendors (milkmen) as from September 1, 1974, at the rate of \$4.38 per gallon.

Maximum price to be charged by milk vendors to milk shops as from September 1, 1974, at the rate of \$4.63 per gallon.

Maximum price to be charged consumers as from September 1, 1974, at the rate of 66 cents per pint, or 33 cents per half-pint, or 22 cents per third-pint.

For Whipping Cream (minimum milk fat content 40%) which is Sold in Two Hundred Millilitre Bottles or Two Hundred Millilitre Containers Other than Bottles.

Maximum price to be charged by milk vendors to other milk vendors (milkmen) as from September 1, 1974, at the rate of 95.62 cents per litre.

Maximum price to be charged by milk vendors to milk shops as from September 1, 1974, at the rate of 101.00 cents per litre.

Maximum price to be charged consumers as from September 1, 1974, at the rate of 23 cents per 200 millilitres.

For Cream (minimum milk fat content 35%) which is Sold in Bulk, in Bottles, or in Containers Other than Bottles—WITH THE EXCEPTION of Two Hundred Millilitre Bottles and Two Hundred Millilitre Containers Other than Bottles.

Maximum price to be charged by milk vendors to other milk vendors (milkmen) as from September 1, 1974, at the rate of \$3.89 per gallon.

Maximum price to be charged by milk vendors to milk shops as from September 1, 1974, at the rate of \$4.14 per gallon.

Maximum price to be charged consumers as from September 1, 1974, at the rate of 60 cents per pint, or 30 cents per half-pint, or 20 cents per third-pint.

For Cream (minimum milk fat content 35%) which is Sold in Two Hundred Millilitre Bottles or Two Hundred Millilitre Containers Other than Bottles.

Maximum price to be charged by milk vendors to other milk vendors (milkmen) as from September 1, 1974, at the rate of 85.20 cents per litre.

Maximum price to be charged by milk vendors to milk shops as from September 1, 1974, at the rate of 90.64 cents per litre.

Maximum price to be charged consumers as from September 1, 1974, at the rate of 21 cents per 200 millilitres.

For Cream Mixture (minimum milk fat content 35%) or Thickened Cream (minimum milk fat content 35%) which is Sold in Bulk, in Bottles, or in Containers Other than Bottles.

Maximum price to be charged by milk vendors to other milk vendors (milkmen) as from September 1, 1974, at the rate of \$4.20 per gallon.

Maximum price to be charged by milk vendors to milk shops as from September 1, 1974, at the rate of \$4.52 per gallon.

Maximum price to be charged consumers as from September 1, 1974, at the rate of 66 cents per pint, or 33 cents per half-pint, or 22 cents per third-pint.

For Scalded Cream (minimum milk fat content 48%) which is Sold in Bulk, in Bottles, or in Containers Other than Bottles.

Maximum price to be charged by milk vendors to other milk vendors (milkmen) as from September 1, 1974, at the rate of \$5.90 per gallon.

Maximum price to be charged by milk vendors to milk shops as from September 1, 1974, at the rate of \$6.40 per gallon.

Maximum price to be charged consumers as from September 1, 1974, at the rate of 92 cents per pint, or 46 cents per half-pint, or 37 cents per eight ounces.

L. FRANKLIN, Manager.

DAIRY INDUSTRY ACT, 1973.

IT is hereby notified for public information that, in pursuance of the provisions of the Dairy Industry Act, 1973, the Dairy Industry Authority of Western Australia has fixed the undermentioned prices for milk and rates for transport and treatment of milk, other than cream, as from the dates stated hereunder.

METROPOLITAN DAIRY AREA, with the exception of Cockburn No. 137 District, Shire of Kalamunda, Shire of Mundaring, Shire of Serpentine-Jarrahdale, Swan District.

Maximum charge for transport of milk from dairies to treatment plants outside the metropolitan area as from August 31, 1974, at the rate of 3.45 cents per gallon.

Minimum price to be paid to dairymen by milk vendors at treatment plants outside the metropolitan area as from August 31, 17974, at the rate of 59.37 cents per gallon.

Maximum charge for the treatment of milk at treatment plants outside the metropolitan area as from August 31, 1974, at the rate of 4.40 cents per gallon.

Maximum charge for the transport of milk from treatment plants outside the metropolitan area to treatment plants in the metropolitan area as from August 31, 1974, at the rate of 3.40 cents per gallon.

Maximum price to be charged milk vendors by other milk vendors at treatment plants in the metropolitan area for milk received for treatment from treatment plants outside the metropolitan area as from August 31, 1974, at the rate of 67.17 cents per gallon.

Maximum charge for transport of milk from dairies north of Pinjarra to treatment plants in the metropolitan area as from August 31, 1974, at the rate of 5.90 cents per gallon.

Minimum price to be paid to dairymen for milk supplied direct to milk vendors at treatment plants in the metropolitan area as from August 31, 1974, at the rate of 65.50 cents per gallon.

For Milk which is Sold in Bulk.

Maximum price to be charge by milk vendors to other milk vendors (milkmen) as from September 1, 1974, at the rate of 86.00 cents per gallon.

Minimum price to be charged by milk vendors (milkmen) to the State or the Commonwealth, any department, authority, agency or instrumentality of the State or the Commonwealth, any public or private hospital, or any school or other institution approved by the Minister as from September 1, 1974—

For daily deliveries up to 15 gallons at the rate of 103.15 cents per gallon.

For daily deliveries over 15 to 100 gallons at the rate of—90.79 cents per gallon.

For dally deliveries over 100 gallons at the rate of 88.90 cents per gallon.

Maximum price to be charged by milk vendors to milk shops as from September 1, 1974, at the rate of 103.15 cents per gallon.

Maximum price to be charged consumers as from September 1, 1974, at the rate of 116.00 cents per gallon.

For Milk which is Sold in One Pint Bottles.

Maximum price to be charged by milk vendors to other milk vendors (milkmen) as from September 1, 1974, at the rate of 90.00 cents per gallon.

Minimum price to be charged by milk vendors (milkmen) to the State or the Commonwealth, any department, authority, agency or instrumentality of the State or the Commonwealth, any public or private hospital, or any school or other institution approved by the Minister as from September 1, 1974—

For daily deliveries of up to 10 gallons at the rate of 102.85 cents per gallon.

For daily deliveries over 10 to 20 gallons at the rate of 99.13 cents per gallon.

For daily deliveries over 20 to 50 gallons at the rate of 92.08 cents per gallon.

For daily deliveries over 50 gallons at the rate of 91.73 cents per gallon.

Maximum price to be charged by milk vendors to milk shops as from September 1, 1974, at the rate of 102.85 cents per gallon.

Maximum price to be charged consumers as from September 1, 1974, at the rate of 15 cents per pint.

For Milk which is Sold in One Pint Containers Other than Bottles.

Maximum price to be charged by milk vendors to other milk vendors (milkmen) as from September 1, 1974, at the rate of 106.00 cents per gallon.

Maximum price to be charged by milk vendors to milk shops as from September 1, 1974, at the rate of 118.85 cents per gallon.

Maximum price to be charged consumers as from September 1, 1974, at the rate of 17 cents per pint.

For Milk which is Sold in One Quart Containers Other than Bottles.

Maximum price to be charged by milk vendors to other milk vendors (milkmen) as from September 1, 1974, at the rate of 102.00 cents per gallon.

Maximum price to be charged by milk vendors to milk shops as from September 1, 1974, at the rate of 114.85 cents per gallon.

Maximum price to be charged consumers as from September 1, 1974, at the rate of 33 cents per quart.

For Milk which is Sold in Half Pint Bottles or Half Pint Tetrahedron Containers.

Maximum price to be charged by milk vendors to other milk vendors (milkmen) as from September 1, 1974, at the rate of 101.00 cents per gallon.

Maximum price to be charged by milk vendors to milk shops as from September 1, 1974, at the rate of 114.00 cents per gallon.

Maximum price to be charged consumers as from September 1, 1974, at the rate of 8.5 cents per half pint for quantities of one pint or multiples thereof and 9 cents for a half pint only. Provided that, where the milk is delivered by a milkman to any consumer, the price shall be computed on the weekly quantities supplied.

For Milk which is Sold in Half Pint Containers Other than Half Pint Bottles and Half Pint Tetrahedron Containers.

Maximum price to be charged by milk vendors to other milk vendors (milkmen) as from September 1, 1974, at the rate of 118.00 cents per gallon.

Maximum price to be charged by milk vendors to milk shops as from September 1, 1974, at the rate of 130.75 cents per gallon.

Maximum price to be charged consumers as from September 1, 1974, at the rate of 9.5 cents per half pint for quantities of one pint or multiples thereof and 10 cents for a half pint only. Provided that, where the milk is delivered by a milkman to any consumer, the price shall be computed on the weekly quantities supplied.

For Milk which is Sold in Two Hundred Millilitre Bottles or Two Hundred Millilitre Containers Other than Bottles.

Maximum price to be charged by milk vendors to other milk vendors (milkmen) as from September 1, 1974, at the rate of 23.23 cents per litre.

Maximum price to be charged by milk vendors to milk shops as from September 1, 1974, at the rate of 26.45 cents per litre.

Maximum price to be charged consumers as from September 1, 1974, at the rate of 6.5 cents per 200 millilitres for quantities of 400 millilitres or multiples thereof and 7 cents for 200 millilitres only. Provided that, where the milk is delivered by a milkman to any consumer, the price shall be computed on the Weekly quantities supplied.

Cockburn No. 137 District—Rottnest, Carnac and adjacent islands.

For Milk which is Sold in One Pint Containers Other than Bottles.

Maximum price to be charged consumers as from September 1, 1974, at the rate of 18 cents per pint.

For Milk which is Sold in One Quart Containers Other than Bottles.

Maximum price to be charged consumers as from September 1, 1974, at the rate of 35 cents per quart.

Shire of Kalamunda (western portion, bounded by a line starting from the intersection of the centreline of Kelvin Road with the Gosnells Shire boundary, thence northerly along that centreline to the intersection with the centreline of Crystal Brook Road, thence northerly and then easterly along that centreline to the intersection with the centreline of Weishpool Road, thence easterly along that centreline to the intersection with the centreline of Pomeroy Road, thence northerly and easterly along that centreline to the intersection with the centreline of Canning Road, thence northerly along that centreline to the intersection with the centreline of Grove Road, thence easterly along that centreline to the intersection with the centreline of Gladstone Road, thence generally northerly along that centreline to the inter-section with the centreline of King Road, thence northerly along that centreline and along the prolongation of the centreline of Roach Road to a point on a southern boundary of the National Park at Gooseberry Hill, thence easterly along that boundary to a point in prolongation of that boundary on the right-hand bank of Piesse Gully, thence northerly and northeasterly along that bank to a point on the Mundaring Shire boundary.)

All that portion of land bounded by the above description and the boundaries of the Shire of Mundaring District, the Swan-Metropolitan District, the Shire of Belmont District, the Shire of Canning District and the Shire of Gosnells District.

For Milk which is Sold in Bulk.

Maximum price to be charged by milk vendors to other milk vendors (milkmen) as from September 1, 1974, at the rate of 86.00 cents per gallon.

Maximum price to be charged by milk vendors to milk shops as from September 1, 1974, at the rate of 103.15 cents per gallon.

Maximum price to be charged consumers as from September 1, 1974, at the rate of 116.00 cents per gallon.

For Milk which is Sold in One Pint Bottles.

Maximum price to be charged by milk vendors to other milk vendors (milkmen) as from September 1, 1974, at the rate of 90.00 cents per gallon.

Maximum price to be charged by milk vendors to milk shops as from September 1, 1974, at the rate of 102.85 cents per gallon.

Maximum price to be charged consumers as from September 1, 1974, at the rate of 15 cents per pint.

For Milk which is Sold in One Pint Containers Other than Bottles.

Maximum price to be charged by milk vendors to other milk vendors (milkmen) as from September 1, 1974, at the rate of 106.00 cents per gallon.

Maximum price to be charged by milk vendors to milk shops as from September 1, 1974, at the rate of 118.85 cents per gallon.

Maximum price to be charged consumers as from September, 1, 1974, at the rate of 17 cents per pint.

For Milk which is Sold in One Quart Containers Other than Bottles.

Maximum price to be charged by milk vendors to other milk vendors (milkmen) as from September 1, 1974, at the rate of 102.00 cents per gallon.

Maximum price to be charged by milk vendors to milk shops as from September 1, 1974, at the rate of 114.85 cents per gallon.

Maximum price to be charged consumers as from September 1, 1974, at the rate of 33 cents per quart.

For Milk which is Sold in Half Pint Containers Other than Half Pint Bottles and Half Pint Tetrahedron Containers.

Maximum price to be charged by milk vendors to other milk vendors (milkmen) as from September 1, 1974, at the rate of 118.00 cents per gallon.

Maximum price to be charged by milk vendors to milk shops at the rate of 130.75 cents per gallon.

Maximum price to be charged consumers as from September 1, 1974, at the rate of 9.5 cents per half pint for quantities of one pint or multiples thereof and 10 cents for a half pint only. Provided that, where the milk is delivered by a milkman to any consumer, the price shall be computed on the weekly quantities supplied.

For Milk which is Sold in Two Hundred Millilitre Bottles or Two Hundred Millilitre Containers Other than Bottles.

Maximum price to be charged by milk vendors to other milk vendors (milkmen) as from September 1, 1974, at the rate of 23.23 cents per litre.

Maximum price to be charged by milk vendors to milk shops as from September 1, 1974, at the rate of 26.45 cents per litre.

Maximum price to be charged consumers as from September 1, 1974, at the rate of 6.5 cents per 200 millilitres for quantities of 400 millilitres and multiples thereof and 7 cents for 200 millilitres only. Provided that, where the milk is delivered by a milkman to any consumer, the price shall be computed on the weekly quantities supplied.

Shire of Kalamunda (with the exception of the western portion described above).

For Milk which is Sold in Bulk.

Maximum price to be charged by milk vendors to other milk vendors (milkmen) as from September 1, 1974, at the rate of 86.00 cents per gallon.

Maximum price to be charged by milk vendors to milk shops as from September 1, 1974, at the rate of 107.15 cents per gallon.

Maximum price to be charged consumers as from September 1, 1974, at the rate of 120.00 cents per gallon.

For Milk which is Sold in One Pint Bottles.

Maximum price to be charged by milk vendors to other milk vendors (milkmen) as from September 1, 1974, at the rate of 90.00 cents per gallon.

Maximum price to be charged by milk vendors to milk shops as from September 1, 1974, at the rate of 106.85 cents per gallon.

Maximum price to be charged consumers as from September 1, 1974, at the rate of 15.5 cents per pint for quantities of two pints or multiples thereof and 16 cents for a single pint. Provided that, where the milk is delivered by a milkman to any consumer, the price shall be computed on the weekly quantities supplied.

For Milk which is Sold in One Pint Containers Other than Bottles.

Maximum price to be charged by milk vendors to other milk vendors (milkmen) as from September 1, 1974, at the rate of 106.00 cents per gallon.

Maximum price to be charged by milk vendors to milk shops as from September 1, 1974, at the rate of 122.85 cents per gallon.

Maximum price to be charged consumers as from September 1, 1974, at the rate of 17.5 cents per pint for quantities of two pints or multiples thereof and 18 cents for a single pint. Provided that, where the milk is delivered by a milkman to any consumer, the price shall be computed on the weekly quantities supplied.

For Milk which is Sold in One Quart Containers Other than Bottles.

Maximum price to be charged by milk vendors to other milk vendors (milkmen) as from September 1, 1974, at the rate of 102.00 cents per gallon.

Maximum price to be charged by milk vendors to milk shops as from September 1, 1974, at the rate of 118.85 cents per gallon.

Maximum price to be charged consumers as from September 1, 1974, at the rate of 34 cents per quart.

For Milk which is Sold in Half Pint Containers Other than Half Pint Bottles and Half Pint Tetrahedron Containers.

Maximum price to be charged by milk vendors to other milk vendors (milkmen) as from September 1, 1974, at the rate of 118.00 cents per gallon.

Maximum price to be charged by milk vendors to milk shops at the rate of 130.75 cents per gallon.

Maximum price to be charged consumers as from September 1, 1974, at the rate of 9.5 cents per half pint for quantities of one pint or multiples thereof and 10 cents for a half pint only. Provided that, where the milk is delivered by a milkman to any consumer, the price shall be computed on the weekly quantities supplied.

For Milk which is Sold in Two Hundred Millilitre Bottles or Two Hundred Millilitre Containers Other than Bottles.

Maximum price to be charged by milk vendors to other milk vendors (milkmen) as from September 1, 1974, at the rate of 23.23 cents per litre.

Maximum price to be charged by milk vendors to milk shops as from September 1, 1974, at the rate of 26.45 cents per litre.

Maximum price to be charged consumers as from September 1, 1974, at the rate of 6.5 cents per 200 millilitres for quantities of 400 millilitres and multiples thereof and 7 cents for 200 millilitres only. Provided that, where the milk is delivered by a milkman to any consumer, the price shall be computed on the weekly quantities supplied.

Shire of Mundaring (western portion, bounded by a line starting from the intersection of the centreline of Nelson Road with the Kalamunda Shire boundary, thence northerly along that centreline to the intersection with the centreline of Ryecroft Road, thence westerly along that centreline to the intersection with the centreline of Hardston Road, thence northerly along that centreline and its prolongation to intersect with the centreline of Brook Road, thence westerly along that centreline and its prolongation to intersect with the centreline of Ferguson Road, thence northeasterly along that centreline and onwards northerly along the centreline of Newman Road to the inter-section with the centreline of Marine Road, thence due north from that point to the intersection with the centreline of the Great Eastern Highway, thence westerly along that centreline to the intersection with the centreline of the No. 1 entrance to the John Forrest National Park, thence due north from that point to the Shire of Mundaring boundary).

All that portion of land bounded by the above and the boundaries of Swan District, Midland District, Swan-Metropolitan District and Shire of Kalamunda District.

For Milk which is Sold in Bulk

Maximum price to be charged by milk vendors to other milk vendors (milkmen) as from September 1, 1974, at the rate of 86.00 cents per gallon.

Maximum price to be charged by milk vendors to milk shops as from September 1, 1974, at the rate of 103.15 cents per gallon.

Maximum price to be charged consumers as from September 1, 1974, at the rate of 116.00 cents per gallon.

For Milk which is Sold in One Pint Bottles.

Maximum price to be charged by milk vendors to other milk vendors (milkmen) as from September 1, 1974, at the rate of 90.00 cents per gallon.

Maximum price to be charged by milk vendors to milk shops as from September 1, 1974, at the rate of 102.85 cents per gallon.

Maximum price to be charged consumers as from September 1, 1974, at the rate of 15 cents per pint.

For Milk which is Sold in One Pint Containers Other than Bottles.

Maximum price to be charged by milk vendors to other milk vendors (milkmen) as from September 1, 1974, at the rate of 106.00 cents per gallon.

Maximum price to be charged by milk vendors to milk shops as from September 1, 1974, at the rate of 118.85 cents per gallon.

Maximum price to be charged consumers as from September 1, 1974, at the rate of 17 cents per pint.

For Milk which is Sold in One Quart Containers Other than Bottles.

Maximum price to be charged by milk vendors to other milk vendors (milkmen) as from September 1, 1974, at the rate of 102.00 cents per gallon.

Maximum price to be charged by milk vendors to milk shops as from September 1, 1974, at the rate of 114.85 cents per gallon.

Maximum price to be charged consumers as from September 1, 1974, at the rate of 33 cents per quart.

For Milk which is Sold in Half Pint Containers Other than Half Pint Bottles and Half Pint Tetrahedron Containers.

Maximum price to be charged by milk vendors to other milk vendors (milkmen) as from September 1, 1974, at the rate of 118.00 cents per rallon

Maximum price to be charged by milk vendors to milk shops at the rate of 130.75 cents per gallon.

Maximum price to be charged consumers as from September 1, 1974, at the rate of 9.5 cents per half pint for quantities of one pint or multiples thereof and 10 cents for a half pint only. Provided that, where the milk is delivered by a milkman to any consumer, the price shall be computed on the weekly quantities supplied.

For Milk which is Sold in Two Hundred Millilitre Bottles or Two Hundred Millilitre Containers Other than Bottles.

Maximum price to be charged by milk vendors to other milk vendors (milkmen) as from September 1, 1974, at the rate of 23.23 cents per litre.

Maximum price to be charged by milk vendors to milk shops as from September 1, 1974, at the rate of 26.45 cents per litre.

Maximum price to be charged consumers as from September 1, 1974, at the rate of 6.5 cents per 200 millilitres for quantities of 400 millilitres and multiples thereof and 7 cents for 200 millilitres only. Provided that, where the milk is delivered by a milkman to any consumer, the price shall be computed on the weekly quantities supplied.

Shire of Mundaring (with the exception of the western portion described above).

For Milk which is Sold in Bulk.

Maximum price to be charged by milk vendors to other milk vendors (milkmen) as from September 1, 1974, at the rate of 90.00 cents per gallon.

Maximum price to be charged by milk vendors to milk shops as from September 1, 1974, at the rate of 107.15 cents per gallon.

Maximum price to be charged consumers as from September 1, 1974, at the rate of 120.00 cents per gallon.

For Milk which is Sold in One Pint Bottles.

Maximum price to be charged by milk vendors to other milk vendors (milkmen) as from September 1, 1974, at the rate of 94.00 cents per gallon.

Maximum price to be charged by milk vendors to milk shops as from September 1, 1974, at the rate of 110.85 cents per gallon.

Maximum price to be charged consumers as from September 1, 1974, at the rate of 16 cents per pint.

For Milk which is Sold in One Pint Containers Other than Bottles.

Maximum price to be charged by milk vendors to other milk vendors (milkmen) as from September 1, 1974, at the rate of 110.00 cents per gallon.

Maximum price to be charged by milk vendors to milk shops as from September 1, 1974, at the rate of 126.85 cents per gallon.

Maximum price to be charged consumers as from September 1, 1974, at the rate of 18 cents per pint.

For Milk which is Sold in One Quart Containers Other than Bottles.

Maximum price to be charged by milk vendors to other milk vendors (milkmen) as from September 1, 1974, at the rate of 106.00 cents per gallon.

Maximum price to be charged by milk vendors to milk shops as from September 1, 1974, at the rate of 122.85 cents per gallon.

Maximum price to be charged consumers as from September 1, 1974, at the rate of 35 cents per quart.

For Milk which is Sold in Half Pint Containers Other than Half Pint Bottles and Half Pint Tetrahedron Containers.

Maximum price to be charged by milk vendors to other milk vendors (milkmen) as from September 1, 1974, at the rate of 118.00 cents per gallon.

Maximum price to be charged by milk vendors to milk shops at the rate of 130.75 cents per gallon.

Maximum price to be charged consumers as from September 1, 1974, at the rate of 9.5 cents per half pint for quantities of one pint or multiples thereof and 10 cents for a half pint only. Provided that, where the milk is delivered by a milkman to any consumer, the price shall be computed on the weekly quantities supplied.

For Milk which is Sold in Two Hundred Millilitre Bottles or Two Hunded Millilitre Containers Other than Bottles.

Maximum price to be charged by milk vendors to other milk vendors (milkmen) as from September 1, 1974, at the rate of 23.23 cents per litre.

Maximum price to be charged by milk vendors to milk shops as from September 1, 1974, at the rate of 26.45 cents per litre.

Maximum price to be charged consumers as from September 1, 1974, at the rate of 6.5 cents per 200 millilitres for quantities of 400 millilitres and multiples thereof and 7 cents for 200 millilitres only. Provided that, where the milk is delivered by a milkman to any consumer, the price shall be computed on the weekly quantities supplied.

Shire of Serpentine-Jarrahdale. For Milk which is Sold in Bulk.

Maximum price to be charged by milk vendors to other milk vendors (milkmen) as from September, 1, 1974, at the rate of 90.00 cents per gallon.

Maximum price to be charged by milk vendors to milk shops as from September 1, 1974, at the rate of 107.15 cents per gallon.

Maximum price to be charged consumers as from September 1, 1974, at the rate of 120.00 cents per gallon.

For Milk which is Sold in One Pint Bottles.

Maximum price to be charged by milk vendors to other milk vendors (milkmen) as from September 1, 1974, at the rate of 94.00 cents per gallon.

Maximum price to be charged by milk vendors to milk shops as from September 1, 1974, at the rate of 110.85 cents per gallon.

Maximum price to be charged consumers as from September 1, 1974, at the rate of 16 cents per pint.

For Milk which is Sold in One Pint Containers Other than Bottles.

Maximum price to be charged by milk vendors to other milk vendors (milkmen) as from September 1, 1974, at the rate of 110.00 cents per gallon.

Maximum price to be charged by milk vendors to milk shops as from September 1, 1974, at the rate of 126.85 cents per gallon.

Maximum price to be charged consumers as from September 1, 1974, at the rate of 18 cents per pint.

For Milk which is Sold in One Quart Containers Other than Bottles.

Maximum price to be charged by milk vendors to other milk vendors (milkmen) as from September 1, 1974, at the rate of 106.00 cents per gallon.

Maximum price to be charged by milk vendors to milk shops as from September 1, 1974, at the rate of 122.85 cents per gallon.

Maximum price to be charged consumers as from September 1, 1974, at the rate of 35 cents per quart.

For Milk which is Sold in Half Pint Containers Other than Half Pint Bottles and Half Pint Tetrahedron Containers.

Maximum price to be charged by milk vendors to other milk vendors (milkmen) as from September 1, 1974, at the rate of 118.00 cents per gallon.

Maximum price to be charged by milk vendors to milk shops at the rate of 130.75 cents per gallon.

Maximum price to be charged consumers as from September 1, 1974, at the rate of 9.5 cents per half pint for quantities of one pint or multiples thereof and 10 cents for a half pint only. Provided that, where the milk is delivered by a milkman to any consumer, the price shall be computed on the weekly quantities supplied.

For Milk which is Sold in Two Hundred Millilitre Bottles or Two Hundred Millilitre Containers Other than Bottles.

Maximum price to be charged by milk vendors to other milk vendors (milkmen) as from September 1, 1974, at the rate of 23.23 cents per litre

Maximum price to be charged by milk vendors to milk shops as from September 1, 1974, at the rate of 26.45 cents per litre.

Maximum price to be charged consumers as from September 1, 1974, at the rate of 6.5 cents per 200 millilitres for quantities of 400 millilitres and multiples thereof and 7 cents for 200 millilitres only. Provided that, where the milk is delivered by a milkman to any consumer, the price shall be computed on the weekly quantities supplied.

Swan District (southern portion, bounded by the right bank of the Swan River from the point where it meets the boundary of the Midland District, thence westward along that bank to the right bank of Bennett Brook, thence northward along that bank to where it meets the northern boundary of the Bassendean District, thence westward along that boundary to the eastern boundary of Bayswater No. 45 District, thence northward along that boundary and the eastern boundary of Bayswater No. 43 District to the northern boundary of the lastmentioned district, thence westward

along that boundary to part of the eastern boundary of Osborne Park No. 2 District, thence northward along that boundary to part of the northern boundary of that district, thence westward along that boundary to part of the eastern boundary of that district, thence along that boundary to the centreline of Victoria Road, thence easterly along that centreline to a point on the centreline of West Swan Road, thence eastward to the point of entry of the right bank of Jane Brook into the Swan River, thence easterly by the right bank of Jane Brook to the Mundaring District boundary, thence southwesterly along that boundary and the boundary of the Midland District to the starting point.)

For Milk which is Sold in Bulk.

Maximum price to be charged by milk vendors to other milk vendors (milkmen) as from September 1, 1974, at the rate of 86.00 cents per gallon.

Maximum price to be charged by milk vendors to milk shops as from September 1, 1974, at the rate of 103.15 cents per gallon.

Maximum price to be charged consumers as from September 1, 1974, at the rate of 116.00 cents per gallon.

For Milk which is Sold in One Pint Bottles.

Maximum price to be charged by milk vendors to other milk vendors (milkmen) as from September 1, 1974, at the rate of 90.00 cents per gallon.

Maximum price to be charged by milk vendors to milk shops as from September 1, 1974, at the rate of 102.85 cents per gallon.

Maximum price to be charged consumers as from September 1, 1974, at the rate of 15 cents per pint.

For Milk which is Sold in One Pint Containers Other than Bottles.

Maximum price to be charged by milk vendors to other milk vendors (milkmen) as from September 1, 1974, at the rate of 106.00 cents per gallon.

Maximum price to be charged by milk vendors to milk shops as from September 1, 1974 at the rate of 118.85 cents per gallon.

Maximum price to be charged consumers as from September 1 1974, at the rate of 17 cents per pint.

For Milk which is Sold in One Quart Containers Other than Bottles.

Maximum price to be charged by milk vendors to other milk vendors (milkmen) as from September 1, 1974, at the rate of 102.00 cents per gallon.

Maximum price to be charged by milk vendors to milk shops as from September 1, 1974, at the rate of 114.85 cents per gallon.

Maximum price to be charge consumers as from September 1, 1974, at the rate of 33 cents per quart.

For Milk which is Sold in Half Pint Containers Other than Half Pint Bottles and Half Pint Tetrahedron Containers.

Maximum price to be charge by milk vendors to other milk vendors (milkmen) as from September, 1, 1974, at the rate of 118.00 cents per gallon.

Maximum price to be charged by milk vendors to milk shops at the rate of 130.75 cents per gallon.

Maximum price to be charged consumers as from September 1, 1974, at the rate of 9.5 cents per half pint for quantities of one pint or multiples thereof and 10 cents for a half pint only. Provided that, where the milk is delivered by a milkman to any consumer, the price shall be computed on the weekly quantities supplied.

For Milk which is Sold in Two Hundred Millilitre Bottles or Two Hundred Millilitre Containers Other than Bottles.

Maximum price to be charged by milk vendors to other milk vendors (milkmen) as from September 1, 1974, at the rate of 23.23 cents per litre.

Maximum price to be charged by milk vendors to milk shops as from September 1, 1974, at the rate of 26.45 cents per litre.

Maximum price to be charged consumers as from September 1, 1974, at the rate of 6.5 cents per 200 millilitres for quantities of 400 millilitres and multiples thereof and 7 cents for 200 millilitres only. Provided that, where the milk is delivered by a milkman to any consumer, the price shall be computed on the weekly quantities supplied.

Swan District (with the exception of the southern portion described above).

For Milk which is Sold in Bulk.

Maximum price to be charged by milk vendors to other milk vendors (milkmen) as from September 1, 1974, at the rate of 90.00 cents per gallon.

Maximum price to be charged by milk vendors to milk shops as from September 1, 1974, at the rate of 107.15 cents per gallon.

Maximum price to be charged consumers as from September 1, 1974, at the rate of 120.00 cents per gallon.

For Milk which is Sold in One Pint Bottles.

Maximum price to be charged by milk vendors to other milk vendors (milkmen) as from September 1, 1974, at the rate of 94.00 cents per gallon.

Maximum price to be charged by milk vendors to milk shops as from September 1, 1974, at the rate of 110.85 cents per gallon.

Maximum price to be charged consumers as from September 1, 1974, at the rate of 16 cents per pint.

For Milk which is Sold in One Pint Containers Other than Bottles.

Maximum price to be charged by milk vendors to other milk vendors (milkmen) as from September 1, 1974, at the rate of 110.00 cents per gallon.

Maximum price to be charged by milk vendors to milk shops as from September 1, 1974, at the rate of 126.85 cents per gallon.

Maximum price to be charged consumers as from September 1, 1974, at the rate of 18 cents per pint.

For Milk which is Sold in One Quart Containers Other than Bottles.

Maximum price to be charged by milk vendors to other milk vendors (milkmen) as from September 1, 1974, at the rate of 106.00 cents per gallon.

Maximum price to be charged by milk vendors to milk shops as from September 1, 1974, at the rate of 122.85 cents per gallon.

Maximum price to be charged consumers as from September 1, 1974, at the rate of 35 cents per quart.

For Milk which is Sold in Half Pint Containers Other than Half Pint Bottles and Half Pint Tetrahedron Containers.

Maximum price to be charged by milk vendors to other milk vendors (milkmen) as from September 1, 1974, at the rate of 118.00 cents per gallon.

Maximum price to be charged by milk vendors to milk shops at the rate of 130.75 cents per gallon.

Maximum price to be charged consumers as from September 1, 1974, at the rate of 9.5 cents per half pint for quantities of one pint or multiples thereof and 10 cents for a half pint only. Provided that, where the milk is delivered by a milkman to any consumer, the price shall be computed on the weekly quantities supplied.

For Milk which is Sold in Two Hundred Millilitre Bottles or Two Hundred Millilitre Containers Other than Bottles.

Maximum price to be charged by milk vendors to other milk vendors (milkmen) as from September 1, 1974, at the rate of 23.23 cents per litre.

Maximum price to be charged by milk vendors to milk shops as from September 1, 1974, at the rate of 26.45 cents per litre.

Maximum price to be charged consumers as from September 1, 1974, at the rate of 6.5 cents per 200 millilitres for quantities of 400 millilitres and multiples thereof and 7 cents for 200 millilitres only. Provided that, where the milk is delivered by a milkman to any consumer, the price shall be computed on the weekly quantities supplied.

SOUTH-WEST COASTAL DAIRY AREA.

Shire of Chittering (Bindoon Townsite and north of Bindoon Townsite).

For Milk which is Sold in Bulk.

Maximum price to be charged by milk vendors to other milk vendors (milkmen) as from September 1, 1974, at the rate of 102.40 cents per gallon.

Maximum price to be charged by milk vendors to milk shops as from September 1, 1974, at the rate of 119.15 cents per gallon.

Maximum price to be charged consumers as from September 1, 1974, at the rate of 132.00 cents per gallon.

For Milk which is Sold in One Pint Bottles.

Maximum price to be charged by milk vendors to other milk vendors (milkmen) as from September 1, 1974, at the rate of 122.00 cents per gallon.

Maximum price to be charged by milk vendors to milk shops as from September 1, 1974, at the rate of 134.85 cents per gallon.

Maximum price to be charged consumers as from September 1, 1974, at the rate of 19 cents per pint.

For Milk which is Sold in One Pint Containers Other than Bottles.

Maximum price to be charged by milk vendors to other milk vendors (milkmen) as from September 1, 1974, at the rate of 138.00 cents per gallon.

Maximum price to be charged by milk vendors to milk shops as from September 1, 1974, at the rate of 150.85 cents per gallon.

Maximum price to be charged consumers as from September 1, 1974, at the rate of 21 cents per pint.

For Milk which is Sold in One Quart Containers Other than Bottles.

Maximum price to be charged by milk vendors to other milk vendors (milkmen) as from September 1, 1974, at the rate of 134.00 cents per gallon.

Maximum price to be charged by milk vendors to milk shops as from September 1, 1974, at the rate of 146.85 cents per gallon.

Maximum price to be charged consumers as from September 1, 1974, at the rate of 41 cents per quart.

For Milk which is Sold in Half Pint Containers Other than Half Pint Bottles and Half Pint Tetrahedron Containers.

Maximum price to be charged by milk vendors to other milk vendors (milkmen) as from September 1, 1974, at the rate of 150.00 cents per gallon.

Maximum price to be charged by milk vendors to milk shops at the rate of 162.75 cents per gallon.

Maximum price to be charged consumers as from September 1, 1974, at the rate of 11.5 cents per half pint for quantities of one pint or multiples thereof and 12 cents for a half pint only. Provided that, where the milk is delivered by a milkman to any consumer, the price shall be computed on the weekly quantities supplied.

Shire of Chittering (with the exception of Bindoon Townsite and north of Bindoon Townsite).

For Milk which is Sold in Bulk.

Maximum price to be charged by milk vendors to other milk vendors (milkmen) as from September 1, 1974, at the rate of 90.00 cents per gallon.

Maximum price to be charged by milk vendors to milk shops as from September 1, 1974, at the rate of 107.15 cents per gallon.

Maximum price to be charged consumers as from September 1, 1974, at the rate of 120.00 cents per gallon.

For Milk which is Sold in One Pint Bottles.

Maximum price to be charged by milk vendors to other milk vendors (milkmen) as from September 1, 1974, at the rate of 94.00 cents per gallon.

Maximum price to be charged by milk vendors to milk shops as from September 1, 1974, at the rate of 110.85 cents per gallon.

Maximum price to be charged consumers as from September 1, 1974, at the rate of 16 cents per pint.

For Milk which is Sold in One Pint Containers Other than Bottles.

Maximum price to be charged by milk vendors to other milk vendors (milkmen) as from September 1, 1974, at the rate of 110.00 cents per gallon

Maximum price to be charged by milk vendors to milk shops as from September 1, 1974, at the rate of 126.85 cents per gallon.

Maximum price to be charged consumers as from September 1, 1974, at the rate of 18 cents per pint.

For Milk which is Sold in One Quart Containers Other than Bottles.

Maximum price to be charged by milk vendors to other milk vendors (milkmen) as from September 1, 1974, at the rate of 106.00 cents per gallon.

Maximum price to be charged by milk vendors to milk shops as from September 1, 1974, at the rate of 122.85 cents per gallon.

Maximum price to be charged consumers as from September 1, 1974, at the rate of 35 cents per quart.

For Milk which is Sold in Half Pint Containers Other than Half Pint Bottles and Half Pint Tetrahedron Containers.

Maximum price to be charged by milk vendors to other milk vendors (milkmen) as from September 1, 1974, at the rate of 118.00 cents per gallon.

Maximum price to be charged by milk vendors to milk shops at the rate of 130.75 cents per gallon.

Maximum price to be charged consumers as from September 1, 1974, at the rate of 9.5 cents per half pint for quantities of one pint or multiples thereof and 10 cents for a half pint only. Provided that, where the milk is delivered by a milkman to any consumer, the price shall be computed on the weekly quantities supplied.

Shire of Collie, Shire of Dardanup. For Milk which is Sold in Bulk.

Maximum price to be charged by milk vendors to other milk vendors (milkmen) as from September 1, 1974, at the rate of 86.00 cents per gallon.

Maximum price to be charged by milk vendors to milk shops as from September 1, 1974, at the rate of 103.15 cents per gallon.

Maximum price to be charged consumers as from September 1, 1974, at the rate of 116.00 cents per gallon.

For Milk which is Sold in One Pint Bottles.

Maximum price to be charged by milk vendors to other milk vendors (milkmen) as from September 1, 1974, at the rate of 90.00 cents per gallon.

Maximum price to be charged by milk vendors to milk shops as from September 1, 1974, at the rate of 102.85 cents per gallon.

Maximum price to be charged consumers as from September 1, 1974, at the rate of 15 cents per pint.

For Milk which is Sold in One Pint Containers Other than Bottles.

Maximum price to be charged by milk vendors to other milk vendors (milkmen) as from September 1, 1974, at the rate of 106.00 cents per gallon.

Maximum price to be charged by milk vendors to milk shops as from September 1, 1974, at the rate of 118.85 cents per gallon.

Maximum price to be charged consumers as from September 1, 1974, at the rate of 17 cents per pint.

For Milk which is Sold in One Quart Containers
Other than Bottles.

Maximum price to be charged by milk vendors to other milk vendors (milkmen) as from September 1, 1974, at the rate of 102.00 cents per gallon.

Maximum price to be charged by milk vendors to milk shops as from September 1, 1974, at the rate of 114.85 cents per gallon.

Maximum price to be charged consumers as from September 1, 1974, at the rate of 33 cents per quart.

For Milk which is Sold in Half Pint Containers Other than Half Pint Bottles and Half Pint Tetrahedron Containers.

Maximum price to be charged by milk vendors to other milk vendors (milkmen) as from September 1, 1974, at the rate of 118.00 cents per gallon.

Maximum price to be charged by milk vendors to milk shops at the rate of 130.75 cents per gallon.

Maximum price to be charged consumers as from September 1, 1974, at the rate of 9.5 cents per half pint for quantities of one pint or multiples thereof and 10 cents for a half pint only. Provided that, where the milk is delivered by a milkman to any consumer, the price shall be computed on the weekly quantities supplied.

For Milk which is Sold in Two Hundred Millilitre Bottles or Two Hundred Millilitre Containers Other than Bottles.

Maximum price to be charged by milk vendors to other milk vendors (milkmen) as from September 1, 1974, at the rate of 22.68 cents per litre.

Maximum price to be charged by milk vendors to milk shops as from September 1, 1974, at the rate of 26.45 cents per litre.

Maximum price to be charged consumers as from September 1, 1974, at the rate of 6.5 cents per 200 millilitres for quantities of 400 millilitres and multiples thereof and 7 cents for 200 millititres only. Provided that, where the milk is delivered by a milkman to any consumer, the price shall be computed on the weekly quantities supplied.

For Milk which is Sold in One Third Pint Bottles or One Third Pint Containers Other than Bottles.

Maximum price to be charged by milk vendors to other milk vendors (milkmen) as from September 1, 1974, at the rate of 108.65 cents per gallon.

Maximum price to be charged by milk vendors to milk shops as from September 1, 1974, at the rate of 126.97 cents per gallon.

Maximum price to be charged consumers as from September 1, 1974, at the rate of 6.5 cents per third pint for quantities of two-thirds of a pint or multiples thereof and 7 cents for a single third pint. Provided that, where the milk is delivered by a milkman to any consumer, the price shall be computed on the weekly quantities supplied.

Shire of Gingin.

For Milk which is Sold in One Pint Bottles.

Maximum price to be charged by milk vendors to other milk vendors (milkmen) as from September 1, 1974, at the rate of 114.00 cents per gallon.

Maximum price to be charged by milk vendors to milk shops as from September 1, 1974, at the rate of 126.85 cents per gallon.

Maximum price to be charged consumers as from September 1, 1974, at the rate of 18 cents per pint.

For Milk which is Sold in One Pint Containers Other than Bottles.

Maximum price to be charged by milk vendors to other milk vendors (milkmen) as from September 1, 1974, at the rate of 130.00 cents per gallon.

Maximum price to be charged by milk vendors to milk shops as from September 1, 1974, at the rate of 142.85 cents per gallon.

Maximum price to be charged consumers as from September 1, 1974, at the rate of 20 cents per pint.

For Milk which is Sold in One Quart Containers Other than Bottles.

Maximum price to be charged by milk vendors to other milk vendors (milkmen) as from September 1, 1974, at the rate of 126.00 cents per gallon.

Maximum price to be charged by milk vendors to milk shops as from September 1, 1974, at the rate of 138.85 cents per gallon.

Maximum price to be charged consumers as from September 1, 1974, at the rate of 39 cents per quart.

For Milk which is Sold in Half Pint Containers Other than Half Pint Bottles and Half Pint Tetrahedron Containers.

Maximum price to be charged by milk vendors to other milk vendors (milkmen) as from September 1, 1974, at the rate of 142.00 cents per gallon.

Maximum price to be charged by milk vendors to milk shops at the rate of 154.75 cents per gallon.

Maximum price to be charged consumers as from September 1, 1974, at the rate of 11 cents per half pint.

Shire of Harvey (Brunswick Junction portion).

Minimum price to be paid to dairymen by milk vendors as from August 31, 1974, at the rate of 59.37 cents per gallon.

For Milk which is Sold in Bulk.

Maximum price to be charged by milk vendors to other milk vendors (milkmen) as from September 1, 1974, at the rate of 85.00 cents per gallon.

Maximum price to be charged by milk vendors to milk shops as from September 1, 1974, at the rate of 99.15 cents per gallon.

Maximum price to be charged consumers as from September 1, 1974, at the rate of 112.00 cents per gallon.

For Milk which is Sold in One Pint Bottles.

Maximum price to be charged by milk vendors to other milk vendors (milkmen) as from September 1, 1974, at the rate of 89.00 cents per gallon.

Maximum price to be charged by milk vendors to milk shops as from September 1, 1974, at the rate of 102.85 cents per gallon.

Maximum price to be charged consumers as from September 1, 1974, at the rate of 15 cents per pint.

For Milk which is Sold in One Pint Containers Other than Bottles.

Maximum price to be charged by milk vendors to other milk vendors (milkmen) as from September 1, 1974, at the rate of 105.00 cents per gallon .

Maximum price to be charged by milk vendors to milk shops as from September 1, 1974, at the rate of 118.85 cents per gallon.

Maximum price to be charged consumers as from September 1, 1974, at the rate of 17 cents per pint.

For Milk which is Sold in One Quart Containers Other than Bottles.

Maximum price to be charged by milk vendors to other milk vendors (milkmen) as from September 1, 1974, at the rate of 101.00 cents per gallon.

Maximum price to be charged by milk vendors to milk shops as from September 1, 1974, at the rate of 114.85 cents per gallon.

Maximum price to be charged consumers as from September 1, 1974, at the rate of 33 cents per quart.

For Milk which is Sold in Half Pint Containers Other than Half Pint Bottles and Half Pint Tetrahedron Containers.

Maximum price to be charged by milk vendors to other milk vendors (milkmen) as from September 1, 1974. at the rate of 117.00 cents per gallon.

Maximum price to be charged by milk vendors to milk shops at the rate of 130.75 cents per gallon.

Maximum price to be charged consumers as from September 1, 1974, at the rate of 9.5 cents per half pint for quantities of one pint or multiples thereof and 10 cents for a half pint only. Provided that, where the milk is delivered by a milkman to any consumer, the price shall be computed on the weekly quantities supplied.

For Milk which is Sold in Two Hundred Millilitre Bottles or Two Hundred Millilitre Containers Other than Bottles.

Maximum price to be charged by milk vendors to other milk vendors (milkmen) as from September 1, 1974, at the rate of 22.41 cents per litre.

Maximum price to be charged by milk vendors to milk shops as from September 1, 1974, at the rate of 26.45 cents per litre.

Maximum price to be charged consumers as from September 1, 1974, at the rate of 6.5 cents per 200 millilitres for quantities of 400 millilitres and multiples thereof and 7 cents for 200 millilitres only. Provided that, where the milk is delivered by a milkman to any consumer, the price shall be computed on the weekly quantities supplied.

For Milk which is Sold in One Third Pint Bottles or One Third Pint Containers Other than Bottles.

Maximum price to be charged by milk vendors to other milk vendors (milkmen) as from September 1, 1974, at the rate of 107.57 cents per gallon.

Maximum price to be charged by milk vendors to milk shops as from September 1, 1974, at the rate of 126.97 cents per gallon.

Maximum price to be charged consumers as from September 1, 1974, at the rate of 6.5 cents per third pint for quantities of two-thirds of a pint or multiples thereof and 7 cents for a single third pint. Provided that, where the milk is delivered by a milkman to any consumer, the price shall be computed on the weekly quantities supplied.

Shire of Harvey (Nanga Brook Portion, Hoffman's Mill Portion).

For Milk which is Sold in Bulk,

Maximum price to be charged by milk vendors to other milk vendors (milkmen) as from September 1, 1974, at the rate of 93.00 cents per gallon.

Maximum price to be charged by milk vendors to milk shops as from September 1, 1974, at the rate of 111.15 cents per gallon.

Maximum price to be charged consumers as from September 1, 1974, at the rate of 124.00 cents per gallon.

For Milk which is Sold in One Pint Bottles.

Maximum price to be charged by milk vendors to other milk vendors (milkmen) as from September 1, 1974, at the rate of 97.00 cents per gallon.

Maximum price to be charged by milk vendors to milk shops as from September 1, 1974, at the rate of 110.85 cents per gallon.

Maximum price to be charged consumers as from September 1, 1974, at the rate of 16 cents per pint.

For Milk which is Sold in One Pint Containers Other than Bottles.

Maximum price to be charged by milk vendors to other milk vendors (milkmen) as from September 1, 1974, at the rate of 113.00 cents per gallon.

Maximum price to be charged by milk vendors to milk shops as from September 1, 1974, at the rate of 126.85 cents per gallon.

Maximum price to be charged consumers as from September 1, 1974, at the rate of 18 cents per pint.

For Milk which is Sold in One Quart Containers Other than Bottles.

Maximum price to be charged by milk vendors to other milk vendors (milkmen) as from September 1, 1974, at the rate of 109.00 cents per gallon.

Maximum price to be charged by milk vendors to milk shops as from September 1, 1974, at the rate of 122.85 cents per gallon.

Maximum price to be charged consumers as from September 1, 1974, at the rate of 35 cents per quart.

For Milk which is Sold in Half Pint Containers Other than Half Pint Bottles and Half Pint Tetrahedron Containers.

Maximum price to be charged by milk vendors to other milk vendors (milkmen) as from September 1, 1974, at the rate of 125.00 cents per gallon.

Maximum price to be charged by milk vendors to milk shops at the rate of 138.75 cents per gallon.

Maximum price to be charged consumers as from September 1, 1974, at the rate of 10 cents per half pint.

Shire of Harvey (with the exception of Brunswick Junction portion, Nanga Brook portion, Hoffman's Mill portion).

Minimum price to be paid to dairymen by milk vendors as from August 31, 1974, at the rate of 59.37 cents per gallon.

For Milk which is Sold in Bulk.

Maximum price to be charged by milk vendors to other milk vendors (milkmen) as from September 1, 1974, at the rate of 86.00 cents per gallon.

Maximum price to be charged by milk vendors to milk shops as from September 1, 1974, at the rate of 103.15 cents per gallon.

Maximum price to be charged consumers as from September 1, 1974, at the rate of 116.00 cents per gallon.

For Milk which is Sold in One Pint Bottles.

Maximum price to be charged by milk vendors to other milk vendors (milkmen) as from September 1, 1974, at the rate of 90.00 cents per gallon.

Maximum price to be charged by milk vendors to milk shops as from September 1, 1974, at the rate of 102.85 cents per gallon.

Maximum price to be charged consumers as from September 1, 1974, at the rate of 15 cents per pint.

For Milk which is Sold in One Pint Containers
Other than Bottles.

Maximum price to be charged by milk vendors to other milk vendors (milkmen) as from September 1, 1974, at the rate of 106.00 cents per gallon.

Maximum price to be charged by milk vendors to milk shops as from September 1, 1974, at the rate of 118.85 cents per gallon.

Maximum price to be charged consumers as from September 1, 1974, at the rate of 17 cents per pint.

For Milk which is Sold in One Quart Containers Other than Bottles.

Maximum price to be charged by milk vendors to other milk vendors (milkmen) as from September 1, 1974, at the rate of 102.00 cents per gallon.

Maximum price to be charged by milk vendors to milk shops as from September 1, 1974, at the rate of 114.85 cents per gallon.

Maximum price to be charged consumers as from September 1, 1974, at the rate of 33 cents per quart.

For Milk which is Sold in Half Pint Containers Other than Half Pint Bottles and Half Pint Tetrahedron Containers.

Maximum price to be charged by milk vendors to other milk vendors (milkmen) as from September, 1, 1974, at the rate of 118.00 cents per gallon.

Maximum price to be charged by milk vendors to milk shops at the rate of 130.75 cents per gallon.

Maximum price to be charged consumers as from September 1, 1974, at the rate of 9.5 cents per half pint for quantities of one pint or multiples thereof and 10 cents for a half pint only. Provided that, where the milk is delivered by a milkman to any consumer, the price shall be computed on the weekly quantities supplied.

For Milk which is Sold in Two Hundred Millilitre Bottles or Two Hundred Millilitre Containers Other than Bottles.

Maximum price to be charged by milk vendors to other milk vendors (milkmen) as from September 1, 1974, at the rate of 22.68 cents per litre.

Maximum price to be charged by milk vendors to milk shops as from September 1, 1974, at the rate of 26.45 cents per litre.

Maximum price to be charged consumers as from September 1, 1974, at the rate of 6.5 cents per 200 millilitres for quantities of 400 millilitres and multiples thereof and 7 cents for 200 millilitres only. Provided that, where the milk is delivered by a milkman to any consumer, the price shall be computed on the weekly quantities supplied.

For Milk which is Sold in One Third Pint Bottles or One Third Pint Containers Other than Bottles.

Maximum price to be charged by milk vendors to other milk vendors (milkmen) as from September 1, 1974, at the rate of 108.65 cents per gallon.

Maximum price to be charged by milk vendors to milk shops as from September 1, 1974, at the rate of 126.97 cents per gallon.

Maximum price to be charged consumers as from September 1, 1974, at the rate of 6.5 cents per third pint for quantities of two-thirds of a pint or multiples thereof and 7 cents for a single third pint. Provided that, where the milk is delivered by a milkman to any consumer, the price shall be computed on the weekly quantities supplied.

Shire of Mandurah.

For Milk which is Sold in Bulk.

Maximum price to be charged by milk vendors to other milk vendors (milkmen) as from September 1, 1974, at the rate of 90.67 cents per gallon.

Maximum price to be charged by milk vendors to milk shops as from September 1, 1974, at the rate of 107.15 cents per gallon.

Maximum price to be charged consumers as from September 1, 1974, at the rate of 120.00 cents per gallon.

For Milk which is Sold in One Pint Bottles.

Maximum price to be charged by milk vendors to other milk vendors (milkmen) as from September 1, 1974, at the rate of 97.00 cents per gallon.

Maximum price to be charged by milk vendors to milk shops as from September 1, 1974, at the rate of 110.85 cents per gallon.

Maximum price to be charged consumers as from September 1, 1974, at the rate of 16 cents per pint.

For Milk which is Sold in One Pint Containers Other than Bottles.

Maximum price to be charged by milk vendors to other milk vendors (milkmen) as from September 1, 1974, at the rate of 113.00 cents per gallon.

Maximum price to be charged by milk vendors to milk shops as from September 1, 1974, at the rate of 126.85 cents per gallon.

Maximum price to be charged consumers as from September 1, 1974, at the rate of 18 cents per pint.

For Milk which is Sold in One Quart Containers Other than Bottles.

Maximum price to be charged by milk vendors to other milk vendors (milkmen) as from September 1, 1974, at the rate of 109.00 cents per gallon.

Maximum price to be charged by milk vendors to milk shops as from September 1, 1974, at the rate of 122.85 cents per gallon.

Maximum price to be charged consumers as from September 1, 1974, at the rate of 35 cents per quart.

For Milk which is Sold in Half Pint Containers Other than Half Pint Bottles and Half Pint Tetrahedron Containers.

Maximum price to be charged by milk vendors to other milk vendors (milkmen) as from September 1, 1974, at the rate of 125.00 cents per gallon.

Maximum price to be charged by milk vendors to milk shops at the rate of 138.75 cents per gallon.

Maximum price to be charged consumers as from September 1, 1974, at the rate of 10 cents per half pint.

Shire of Murray, Shire of Waroona.

Minimum price to be paid to dairymen by milk vendors as from August 31, 1974, at the rate of 59.37 cents per gallon.

For Milk which is Sold in Bulk.

Maximum price to be charged by milk vendors to other milk vendors (milkmen) as from September 1, 1974, at the rate of 90.00 cents per gallon.

Maximum price to be charged by milk vendors to milk shops as from September 1, 1974, at the rate of 107.15 cents per gallon.

Maximum price to be charged consumers as from September 1, 1974, at the rate of 120.00 cents per gallon.

For Milk which is Sold in One Pint Bottles.

Maximum price to be charged by milk vendors to other milk vendors (milkmen) as from September 1, 1974, at the rate of 96.17 cents per gallon.

Maximum price to be charged by milk vendors to milk shops as from September 1, 1974, at the rate of 110.85 cents per gallon.

Maximum price to be charged consumers as from September 1, 1974, at the rate of 16 cents per pint.

For Milk which is Sold in One Pint Containers Other than Bottles.

Maximum price to be charged by milk vendors to other milk vendors (milkmen) as from September 1, 1974, at the rate of 112.17 cents per gallon.

Maximum price to be charged by milk vendors to milk shops as from September 1, 1974, at the rate of 126.85 cents per gallon.

Maximum price to be charged consumers as from September 1, 1974, at the rate of 18 cents per pint.

For Milk which is Sold in One Quart Containers Other than Bottles.

Maximum price to be charged by milk vendors to other milk vendors (milkmen) as from September 1, 1974, at the rate of 108.17 cents per gallon.

Maximum price to be charged by milk vendors to milk shops as from September 1, 1974, at the rate of 122.85 cents per gallon.

Maximum price to be charged consumers as from September 1, 1974, at the rate of 35 cents per quart.

For Milk which is Sold in Half Pint Containers Other than Half Pint Bottles and Half Pint Tetrahedron Containers.

Maximum price to be charged by milk vendors to other milk vendors (milkmen) as from September 1, 1974, at the rate of 124.17 cents per gallon.

Maximum price to be charged by milk vendors to milk shops at the rate of 138.75 cents per gallon.

Maximum price to be charged consumers as from September 1, 1974, at the rate of 10 cents per half pint.

SOUTH COASTAL DAIRY AREA.

Town of Albany, Shire of Albany, Shire of Denmark, Shire of Plantagenet.

Maximum charge for transport of milk from dairies to treatment plant at Albany as from August 31, 1974, at the rate of 5.43 cents per gallon

Minimum price to be paid to dairymen by milk vendors at treatment plant at Albany as from August 31, 1974, at the rate of 65.50 cents per gallon.

For Milk which is Sold in Bulk.

Maximum price to be charged by milk vendors to other milk vendors (milkmen) as from September 1, 1974, at the rate of 86.00 cents per gallon.

Maximum price to be charged by milk vendors to milk shops as from September 1, 1974, at the rate of 103.15 cents per gallon.

Maximum price to be charged consumers as from September 1, 1974, at the rate of 116.00 cents per gallon.

For Milk which is Sold in One Pint Bottles.

Maximum price to be charged by milk vendors to other milk vendors (milkmen) as from September 1, 1974, at the rate of 90.00 cents per gallon.

Maximum price to be charged by milk vendors to milk shops as from September 1, 1974, at the rate of 102.85 cents per gallon.

Maximum price to be charged consumers as from September 1, 1974, at the rate of 15 cents per pint.

For Milk which is Sold in One Pint Containers Other than Bottles.

Maximum price to be charged by milk vendors to other milk vendors (milkmen) as from September 1, 1974, at the rate of 106.00 cents per gallon.

Maximum price to be charged by milk vendors to milk shops as from September 1, 1974, at the rate of 118.85 cents per gallon.

Maximum price to be charged consumers as from September 1, 1974, at the rate of 17 cents per pint.

For Milk which is Sold in One Quart Containers Other than Bottles.

Maximum price to be charged by milk vendors to other milk vendors (milkmen) as from September 1, 1974, at the rate of 102.00 cents per gallon.

Maximum price to be charged by milk vendors to milk shops as from September 1, 1974, at the rate of 114.85 cents per gallon.

Maximum price to be charged consumers as from September 1, 1974, at the rate of 33 cents per quart.

For Milk which is Sold in Half Pint Bottles or Half Pint Tetrahedron Containers.

Maximum price to be charged by milk vendors to other milk vendors (milkmen) as from September 1, 1974, at the rate of 101.00 cents per gallon.

Maximum price to be charged by milk vendors to milk shops as from September 1, 1974, at the rate of 114.00 cents per gallon.

Maximum price to be charged consumers as from September 1, 1974, at the rate of 8.5 cents per half pint for quantities of one pint or multiples thereof and 9 cents for a half pint only. Provided that, where the milk is delivered by a milkman to any consumer, the price shall be computed on the weekly quantities supplied.

For Milk which is Sold in Half Pint Containers Other than Half Pint Bottles and Half Pint Tetrahedron Containers.

Maximum price to be charged by milk vendors to other milk vendors (milkmen) as from September 1, 1974, at the rate of 118.00 cents per gallon.

Maximum price to be charged by milk vendors to milk shops at the rate of 130.75 cents per gallon.

Maximum price to be charged consumers as from September 1, 1974, at the rate of 9.5 cents per half pint for quantities of one pint or multiples thereof and 10 cents for a half pint only. Provided that, where the milk is delivered by a milkman to any consumer, the price shall be computed on the weekly quantities supplied.

For Milk which is Sold in Two Hundred Millilitre Bottles or Two Hundred Millilitre Containers Other than Bottles.

Maximum price to be charged by milk vendors to other milk vendors (milkmen) as from September 1, 1974, at the rate of 23.23 cents per litre.

Maximum price to be charged by milk vendors to milk shops as from September 1, 1974, at the rate of 26.45 cents per litre.

Maximum price to be charged consumers as from September 1, 1974, at the rate of 6.5 cents per 200 millilitres for quantities of 400 millilitres and multiples thereof and 7 cents for 200 millilitres only. Provided that, where the milk is delivered by a milkman to any consumer, the price shall be computed on the weekly quantities supplied.

Shire of Augusta-Margaret River, Shire of Balingup, Shire of Boyup Brook, Shire of Busselton, Shire of Bridgetown, Shire of Capel, Shire of Donnybrook, Shire of Greenbushes, Shire of Nannun

Minimum price to be paid to dairymen by milk vendors as from August 31, 1974, at the rate of 59.37 cents per gallon.

For Milk which is Sold in Bulk.

Maximum price to be charged by milk vendors to other milk vendors (milkmen) as from September 1, 1974, at the rate of 85.00 cents per gallon.

Maximum price to be charged by milk vendors to milk shops as from September 1, 1974, at the rate of 103.15 cents per gallon.

Maximum price to be charged consumers as from September 1, 1974, at the rate of 116.00 cents per gallon.

For Milk which is Sold in One Pint Bottles.

Maximum price to be charged by milk vendors to other milk vendors (milkmen) as from September 1, 1974, at the rate of 96.33 cents per gallon.

Maximum price to be charged by milk vendors to milk shops as from September 1, 1974, at the rate of 110.85 cents per gallon.

Maximum price to be charged consumers as from September 1, 1974, at the rate of 16 cents per pint.

For Milk which is Sold in One Pint Containers Other than Bottles.

Maximum price to be charged by milk vendors to other milk vendors (milkmen) as from September 1, 1974, at the rate of 112.33 cents per gallon.

Maximum price to be charged by milk vendors to milk shops as from September 1, 1974, at the rate of 126.85 cents per gallon.

Maximum price to be charged consumers as from September 1, 1974, at the rate of 18 cents per pint.

For Milk which is Sold in One Quart Containers
Other than Bottles.

Maximum price to be charged by milk vendors to other milk vendors (milkmen) as from September 1, 1974, at the rate of 108.33 cents per gallon.

Maximum price to be charged by milk vendors to milk shops as from September 1, 1974, at the rate of 122.85 cents per gallon.

Maximum price to be charged consumers as from September 1, 1974, at the rate of 35 cents per quart.

For Milk which is Sold in Half Pint Containers Other than Half Pint Bottles and Half Pint Tetrahedron Containers.

Maximum price to be charged by milk vendors to other milk vendors (milkmen) as from September 1, 1974, at the rate of 124.33 cents per gallon.

Maximum price to be charged by milk vendors to milk shops at the rate of 138.75 cents per gallon.

Maximum price to be charged consumers as from September 1, 1974, at the rate of 10 cents per half pint.

For Milk which is Sold in Two Hundred Millilitre Bottles or Two Hundred Millilitre Containers Other than Bottles.

Maximum price to be charged by milk vendors to other milk vendors (milkmen) as from September 1, 1974, at the rate of 23.96 cents per litre.

Maximum price to be charged by milk vendors to milk shops as from September 1, 1974, at the rate of 28.95 cents per litre.

Maximum price to be charged consumers as from September 1, 1974, at the rate of 7 cents per 200 millilitres.

For Milk which is Sold in One Third Pint Bottles or One Third Pint Containers Other than Bottles.

Maximum price to be charged by milk vendors to other milk vendors (milkmen) as from September 1, 1974, at the rate of 114.60 cents per gallon.

Maximum price to be charged by milk vendors to milk shops as from September 1, 1974, at the rate of 138.97 cents per gallon.

Maximum price to be charged consumers as from September 1, 1974, at the rate of 7 cents per third pint.

Shire of Manjimup.

Minimum price to be paid to dairymen by milk vendors as from August 31, 1974, at the rate of 59.37 cents per gallon.

Minimum price to be paid to dairymen by milk vendors for milk, brine cooled by the dairyman, as from August 31, 1974, at the rate of 63.20 cents per gallon.

For Milk which is Sold in Bulk.

Maximum price to be charged by milk vendors to other milk vendors (milkmen) as from September 1, 1974, at the rate of 85.00 cents per gallon.

Maximum price to be charged by milk vendors to milk shops as from September 1, 1974, at the rate of 99.15 cents per gallon.

Maximum price to be charged consumers as from September 1, 1974, at the rate of 112.00 cents per gallon.

For Milk which is Sold in One Pint Bottles.

Maximum price to be charged by milk vendors to other milk vendors (milkmen) as from September 1, 1974, at the rate of 96.33 cents per gallon.

Maximum price to be charged by milk vendors to milk shops as from September 1, 1974, at the rate of 110.85 cents per gallon.

Maximum price to be charged consumers as from September 1, 1974, at the rate of 16 cents per pint.

For Milk which is Sold in One Pint Containers Other than Bottles.

Maximum price to be charged by milk vendors to other milk vendors (milkmen) as from September 1, 1974, at the rate of 112.33 cents per gallon.

Maximum price to be charged by milk vendors to milk shops as from September 1, 1974, at the rate of 126.85 cents per gallon.

Maximum price to be charged consumers as from September 1, 1974, at the rate of 18 cents per pint.

For Milk which is Sold in One Quart Containers Other than Bottles.

Maximum price to be charged by milk vendors to other milk vendors (milkmen) as from September 1, 1974, at the rate of 108.33 cents per gallon.

Maximum price to be charged by milk vendors to milk shops as from September 1, 1974, at the rate of 122.85 cents per gallon.

Maximum price to be charged consumers as from September 1, 1974, at the rate of 35 cents per quart.

For Milk which is Sold in Half Pint Containers Other than Half Pint Bottles and Half Pint Tetrahedron Containers.

Maximum price to be charged by milk vendors to other milk vendors (milkmen) as from September 1, 1974, at the rate of 124.33 cents per gallon.

Maximum price to be charged by milk vendors to milk shops at the rate of 138.75 cents per gallon.

Maximum price to be charged consumers as from September 1, 1974, at the rate of 10 cents per half pint.

For Milk which is Sold in Two Hundred Millilitre Bottles or Two Hundred Millilitre Containers Other than Bottles.

Maximum price to be charged by milk vendors to other milk vendors (milkmen) as from September 1, 1974, at the rate of 23.96 cents per litre.

Maximum price to be charged by milk vendors to milk shops as from September 1, 1974, at the rate of 26.45 cents per litre.

Maximum price to be charged consumers as from September 1, 1974, at the rate of 6.5 cents per 200 millilitres for quantities of 400 millilitres and multiples thereof and 7 cents for 200 millilitres only. Provided that, where the milk is delivered by a milkman to any consumer, the price shall be computed on the weekly quantities supplied.

For Milk which is Sold in One Third Pint Bottles or One Third Pint Containers Other than Bottles.

Maximum price to be charged by milk vendors to other milk vendors (milkmen) as from September 1, 1974, at the rate of 114.60 cents per gallon.

Maximum price to be charged by milk vendors to milk shops as from September 1, 1974, at the rate of 126.97 cents per gallon.

Maximum price to be charged consumers as from September 1, 1974, at the rate of 6.5 cents per third pint for quantities of two-thirds of a pint or multiples thereof and 7 cents for a single third pint. Provided that, where the milk is delivered by a milkman to any consumer, the price shall be computed on the weekly quantities supplied.

Town of Bunbury Nos. 1-30 Districts. For Milk which is Sold in Bulk.

Maximum price to be charged by milk vendors to other milk vendors (milkmen) as from September 1, 1974, at the rate of 86.00 cents per gallon.

Maximum price to be charged by milk vendors to milk shops as from September 1, 1974, at the rate of 103.15 cents per gallon.

Maximum price to be charged consumers as from September 1, 1974, at the rate of 116.00 cents per gallon.

For Milk which is Sold in One Pint Bottles.

Maximum price to be charged by milk vendors to other milk vendors (milkmen) as from September 1, 1974, at the rate of 90.00 cents per gallon.

Maximum price to be charged by milk vendors to milk shops as from September 1, 1974, at the rate of 102.85 cents per gallon.

Maximum price to be charged consumers as from September 1, 1974, at the rate of 15 cents per pint.

For Milk which is Sold in One Pint Containers Other than Bottles.

Maximum price to be charged by milk vendors to other milk vendors (milkmen) as from September 1, 1974, at the rate of 106.00 cents per gallon.

Maximum price to be charged by milk vendors to milk shops as from September 1, 1974, at the rate of 118.85 cents per gallon.

Maximum price to be charged consumers as from September 1, 1974, at the rate of 17 cents per pint.

For Milk which is Sold in One Quart Containers Other than Bottles.

Maximum price to be charged by milk vendors to other milk vendors (milkmen) as from September 1, 1974, at the rate of 102.00 cents per gallon.

Maximum price to be charged by milk vendors to milk shops as from September 1, 1974, at the rate of 114.85 cents per gallon.

Maximum price to be charged consumers as from September 1, 1974, at the rate of 33 cents per quart.

For Milk which is Sold in Half Pint Containers Other than Half Pint Bottles and Half Pint Tetrahedron Containers.

Maximum price to be charged by milk vendors to other milk vendors (milkmen) as from September 1, 1974, at the rate of 118.00 cents per gallon.

Maximum price to be charged by milk vendors to milk shops at the rate of 130.75 cents per gallon.

Maximum price to be charged consumers as from September 1, 1974, at the rate of 9.5 cents per half pint for quantities of one pint or multiples thereof and 10 cents for a half pint only. Provided that, where the milk is delivered by a milkman to any consumer, the price shall be computed on the weekly quantities supplied.

For Milk which is Sold in Two Hundred Millilitre Bottles or Two Hundred Millilitre Containers Other than Bottles.

Maximum price to be charged by milk vendors to other milk vendors (milkmen) as from September 1, 1974, at the rate of 22.68 cents per litre.

Maximum price to be charged by milk vendors to milk shops as from September 1, 1974, at the rate of 26.45 cents per litre.

Maximum price to be charged consumers as from September 1, 1974, at the rate of 6.5 cents per 200 millilitres for quantities of 400 millilitres and

multiples thereof and 7 cents for 200 millilitres only. Provided that, where the milk is delivered by a milkman to any consumer, the price shall be computed on the weekly quantities supplied.

For Milk which is Sold in One Third Pint Bottles or One Third Pint Containers Other than Bottles.

Maximum price to be charged by milk vendors to other milk vendors (milkmen) as from September 1, 1974, at the rate of 108.65 cents per gallon.

Maximum price to be charged by milk vendors to milk shops as from September 1, 1974, at the rate of 126.97 cents per gallon.

Maximum price to be charged consumers as from September 1, 1974, at the rate of 6.5 cents per third pint for quantities of two-thirds of a pint or multiples thereof and 7 cents for a single third pint. Provided that, where the milk is delivered by a milkman to any consumer, the price shall be computed on the weekly quantities supplied.

INNER WHEATBELT DAIRY AREA.

Shire of Beverley, Town of Northam, Shire of Northam, Shire of Toodyay, Shire of York.

For Milk which is Sold in Bulk.

Maximum price to be charged by milk vendors to other milk vendors (milkmen) as from September 1, 1974, at the rate of 95.25 cents per gallon.

Maximum price to be charged by milk vendors to milk shops as from September 1, 1974, at the rate of 113.15 cents per gallon.

Maximum price to be charged consumers as from September 1, 1974, at the rate of 126.00 cents per gallon.

For Milk which is Sold in One Pint Bottles.

Maximum price to be charged by milk vendors to other milk vendors (milkmen) as from September 1, 1974, at the rate of 105.90 cents per gallon.

Maximum price to be charged by milk vendors to milk shops as from September 1, 1974, at the rate of 122.85 cents per gallon.

Maximum price to be charged consumers as from September 1, 1974, at the rate of 17.5 cents per pint for quantities of two pints or multiples thereof and 18 cents for a single pint. Provided that, where the milk is delivered by a milkman to any consumer, the price shall be computed on the weekly quantities supplied.

For Milk which is Sold in One Pint Containers Other than Bottles.

Maximum price to be charged by milk vendors to other milk vendors (milkmen) as from September 1, 1974, at the rate of 121.90 cents per gallon.

Maximum price to be charged by milk vendors to milk shops as from September 1, 1974, at the rate of 138.85 cents per gallon.

Maximum price to be charged consumers as from September 1, 1974, at the rate of 19.5 cents per pint for quantities of two pints or multiples thereof and 20 cents for a single pint. Provided that, where the milk is delivered by a milkman to any consumer, the price shall be computed on the weekly quantities supplied.

For Milk which is Sold in One Quart Containers Other than Bottles.

Maximum price to be charged by milk vendors to other milk vendors (milkmen) as from September 1, 1974, at the rate of 117.90 cents per gallon.

Maximum price to be charged by milk vendors to milk shops as from September 1, 1974, at the rate of 134.85 cents per gallon.

Maximum price to be charged consumers as from September 1, 1974, at the rate of 38 cents per quart.

For Milk which is Sold in Half Pint Containers Other than Half Pint Bottles and Half Pint Tetrahedron Containers.

Maximum price to be charged by milk vendors to other milk vendors (milkmen) as from September 1, 1974, at the rate of 131.90 cents per gallon.

Maximum price to be charged by milk vendors to milk shops at the rate of 146.75 cents per gallon.

Maximum price to be charged consumers as from September 1, 1974, at the rate of 10.5 cents per half pint for quantities of one pint or multiples thereof and 11 cents for a half pint only. Provided that, where the milk is delivered by a milkman to any consumer, the price shall be computed on the weekly quantities supplied.

For Milk which is Sold in Two Hundred Millilitre Bottles or Two Hundred Millilitre Containers Other than Bottles.

Maximum price to be charged by milk vendors to other milk vendors (milkmen) as from September 1, 1974, at the rate of 25.76 cents per litre.

Maximum price to be charged by milk vendors to milk shops as from September 1, 1974, at the rate of 28.95 cents per litre.

Maximum price to be charged consumers as from September 1, 1974, at the rate of 7 cents per 200 millilitres.

Shire of Boddington, Shire of Brookton, Shire of Pingelly, Shire of Wandering.

For Milk which is Sold in Bulk.

Maximum price to be charged by milk vendors to other milk vendors (milkmen) as from September 1, 1974, at the rate of 99.25 cents per gallon.

Maximum price to be charged by milk vendors to milk shops as from September 1, 1974, at the rate of 117.15 cents per gallon.

Maximum price to be charged consumers as from September 1, 1974, at the rate of 130.00 cents per gallon.

For Milk which is Sold in One Pint Bottles.

Maximum price to be charged by milk vendors to other milk vendors (milkmen) as from September 1, 1974, at the rate of 109.90 cents per gallon.

Maximum price to be charged by milk vendors to milk shops as from September 1, 1974, at the rate of 126.85 cents per gallon.

Maximum price to be charged consumers as from September 1, 1974, at the rate of 18 cents per pint.

For Milk which is Sold in One Pint Containers Other than Bottles.

Maximum price to be charged by milk vendors to other milk vendors (milkmen) as from 1st September, 1974, at the rate of 125.90 cents per gallon.

Maximum price to be charged by milk vendors to milk shops as from 1st September, 1974, at the rate of 142.85 cents per gallon.

Maximum price to be charged consumers as from 1st September, 1974, at the rate of 20 cents per pint.

For Milk which is Sold in One Quart Containers Other than Bottles.

Maximum price to be charged by milk vendors to other milk vendors (milkmen) as from 1st September, 1974, at the rate of 121.90 cents per gallon.

Maximum price to be charged by milk vendors to milk shops as from 1st September, 1974, at the rate of 138.85 cents per gallon.

Maximum price to be charged consumers as from 1st September, 1974, at the rate of 39 cents per quart.

For Milk which is Sold in Half Pint Containers Other than Half Pint Bottles and Half Pint Tetrahedron Containers.

Maximum price to be charged by milk vendors to other milk vendors (milkmen) as from 1st September, 1974, at the rate of 136.47 cents per gallon.

Maximum price to be charged by milk vendors to milk shops at the rate of 154.75 cents per gallon.

Maximum price to be charged consumers as from 1st September, 1974, at the rate of 11 cents per half pint.

For Milk which is Sold in Two Hundred Millilitre Bottles or Two Hundred Millilitre Containers Other than Bottles.

Maximum price to be charged by milk vendors to other milk vendors (milkmen) as from 1st September, 1974, at the rate of 25.76 cents per litre.

Maximum price to be charged by milk vendors to milk shops as from 1st September, 1974, at the rate of 28.95 cents per litre.

Maximum price to be charged consumers as from 1st September, 1974, at the rate of 7 cents per 200 millilitres.

Shire of Broomehill, Shire of Cuballing.

For Milk which is Sold in Bulk.

Maximum price to be charged by milk vendors to other milk vendors (milkmen) as from September 1, 1974, at the rate of 103.45 cents per gallon.

Maximum price to be charged by milk vendors to milk shops as from September 1, 1974, at the rate of 121.15 cents per gallon.

Maximum price to be charged consumers as from September 1, 1974, at the rate of 134.00 cents per gallon.

For Milk which is Sold in One Pint Bottles.

Maximum price to be charged by milk vendors to other milk vendors (milkmen) as from September 1, 1974, at the rate of 105.90 cents per gallon.

Maximum price to be charged by milk vendors to milk shops as from September 1, 1974, at the rate of 122.85 cents per gallon.

Maximum price to be charged consumers as from September 1, 1974, at the rate of 17.5 cents per pint for quantities of two pints or multiples thereof and 18 cents for a single pint. Provided that, where the milk is delivered by a milkman to any consumer, the price shall be computed on the weekly quantities supplied.

For Milk which is Sold in One Pint Containers Other than Bottles.

Maximum price to be charged by milk vendors to other milk vendors (milkmen) as from September 1, 1974, at the rate of 121.90 cents per gallon.

Maximum price to be charged by milk vendors to milk shops as from September 1, 1974, at the rate of 138.85 cents per gallon.

Maximum price to be charged consumers as from September 1, 1974, at the rate of 19.5 cents per pint for quantities of two pints or multiples thereof and 20 cents for a single pint. Provided that, where the milk is delivered by a milkman to any consumer, the price shall be computed on the weekly quantities supplied.

For Milk which is Sold in One Quart Containers Other than Bottles.

Maximum price to be charged by milk vendors to other milk vendors (milkmen) as from September 1, 1974, at the rate of 117.90 cents per gallon.

Maximum price to be charged by milk vendors to milk shops as from September 1, 1974, at the rate of 134.85 cents per gallon.

Maximum price to be charged consumers as from September 1, 1974, at the rate of 38 cents per quart

For Milk which is Sold in Half Pint Containers Other than Half Pint Bottles and Half Pint Tetrahedron Containers.

Maximum price to be charged by milk vendors to other milk vendors (milkmen) as from September 1, 1974, at the rate of 133.90 cents per gallon.

Maximum price to be charged by milk vendors to milk shops at the rate of 154.75 cents per gallon.

Maximum price to be charged consumers as from September 1, 1974, at the rate of 11 cents per half pint.

For Milk which is Sold in Two Hundred Millilitre Bottles or Two Hundred Millilitre Containers Other than Bottles.

Maximum price to be charged by milk vendors to other milk vendors (milkmen) as from September 1, 1974, at the rate of 23.96 cents per litre.

Maximum price to be charged by milk vendors to milk shops as from September 1, 1974, at the rate of 26.45 cents per litre.

Maximum price to be charged consumers as from September 1, 1974, at the rate of 6.5 cents per 200 millilitres for quantities of 400 millilitres and multiples thereof and 7 cents for 200 millilitres only. Provided that, where the milk is delivered by a milkman to any consumer, the price shall be computed on the weekly quantities supplied.

For Milk which is Sold in One Third Pint Bottles or One Third Pint Containers Other than Bottles

Maximum price to be charged by milk vendors to other milk vendors (milkmen) as from September 1, 1974, at the rate of 114.60 cents per gallon.

Maximum price to be charged by milk vendors to milk shops as from September 1, 1974, at the rate of 126.97 cents per gallon.

Maximum price to be charged consumers as from September 1, 1974, at the rate of 6.5 cents per third pint for quantities of two-thirds of a pint or multiples thereof and 7 cents for a single third pint. Provided that, where the milk is delivered by a milkman to any consumer, the price shall be computed on the weekly quantities supplied.

Shire of Carnamah, Shire of Coorow, Shire of Dandaragan, Shire of Irwin, Shire of Mingenew, Shire of Moora, Shire of Three Springs, Shire of Victoria Plains.

For Milk which is Sold in Bulk.

Maximum price to be charged by milk vendors to other milk vendors (milkmen) as from September 1, 1974, at the rate of 102.40 cents per gallon.

Maximum price to be charged by milk vendors to milk shops as from September 1, 1974, at the rate of 119.15 cents per gallon.

Maximum price to be charged consumers as from September 1, 1974, at the rate of 132.00 cents per gallon.

For Milk which is Sold in One Pint Bottles.

Maximum price to be charged by milk vendors to other milk vendors (milkmen) as from September 1, 1974, at the rate of 122.00 cents per gallon.

Maximum price to be charged by milk vendors to milk shops as from September 1, 1974, at the rate of 134.85 cents per gallon.

Maximum price to be charged consumers as from September 1, 1974, at the rate of 19 cents per pint.

For Milk which is Sold in One Pint Containers Other than Bottles.

Maximum price to be charged by milk vendors to other milk vendors (milkmen) as from September 1, 1974, at the rate of 138.00 cents per gallon.

Maximum price to be charged by milk vendors to milk shops as from September 1, 1974, at the rate of 150.85 cents per gallon.

Maximum price to be charged consumers as from September 1, 1974, at the rate of 21 cents per pint.

For Milk which is Sold in One Quart Containers Other than Bottles.

Maximum price to be charged by milk vendors to other milk vendors (milkmen) as from September 1, 1974, at the rate of 134.00 cents per gallon.

Maximum price to be charged by milk vendors to milk shops as from September 1, 1974, at the rate of 146.85 cents per gallon.

Maximum price to be charged consumers as from September 1, 1974, at the rate of 41 cents per quart.

For Milk which is Sold in Half Pint Containers Other than Half Pint Bottles and Half Pint Tetrahedron Containers.

Maximum price to be charged by milk vendors to other milk vendors (milkmen) as from September 1, 1974, at the rate of 150.00 cents per gallon.

Maximum price to be charged by milk vendors to milk shops at the rate of 162.75 cents per gallon.

Maximum price to be charged consumers as from September 1, 1974, at the rate of 11.5 cents per half pint for quantities of one pint or multiples thereof and 12 cents for a half pint only. Provided that, where the milk is delivered by a milkman to any consumer, the price shall be computed on the weekly quantities supplied.

Shire of Cranbrook, Shire of Gnowangerup, Shire of Tambellup.

For Milk which is Sold in Bulk.

Maximum price to be charged by milk vendors to other milk vendors (milkmen) as from September 1, 1974, at the rate of 102.00 cents per gallon.

Maximum price to be charged by milk vendors to milk shops as from September 1, 1974, at the rate of 119.15 cents per gallon.

Maximum price to be charged consumers as from September 1, 1974, at the rate of 132.00 cents per gallon

For Milk which is Sold in One Pint Bottles.

Maximum price to be charged by milk vendors to other milk vendors (milkmen) as from September 1, 1974, at the rate of 119.26 cents per gallon.

Maximum price to be charged by milk vendors to milk shops as from September 1, 1974, at the rate of 134.85 cents per gallon.

Maximum price to be charged consumers as from September 1, 1974, at the rate of 19 cents per pint.

For Milk which is Sold in One Pint Containers Other than Bottles.

Maximum price to be charged by milk vendors to other milk vendors (milkmen) as from September 1, 1974, at the rate of 135.26 cents per gallon.

Maximum price to be charged by milk vendors to milk shops as from September 1, 1974, at the rate of 150.85 cents per gallon.

Maximum price to be charged consumers as from September 1, 1974, at the rate of 21 cents per pint.

For Milk which is Sold in One Quart Containers Other than Bottles.

Maximum price to be charged by milk vendors to other milk vendors (milkmen) as from September 1, 1974, at the rate of 131.26 cents per gallon.

Maximum price to be charged by milk vendors to milk shops as from September 1, 1974, at the rate of 146.85 cents per gallon.

Maximum price to be charged consumers as from September 1, 1974, at the rate of 41 cents per quart.

For Milk which is Sold in Half Pint Containers Other than Half Pint Bottles and Half Pint Tetrahedron Containers.

Maximum price to be charged by milk vendors to other milk vendors (milkmen) as from September 1, 1974, at the rate of 147.26 cents per gallon.

Maximum price to be charged by milk vendors to milk shops at the rate of 162.75 cents per gallon.

Maximum price to be charged consumers as from September 1, 1974, at the rate of 11.5 cents per half pint for quantities of one pint or multiples thereof and 12 cents for a half pint only. Provided that, where the milk is delivered by a milkman to any consumer, the price shall be computed on the weekly quantities supplied.

For Milk which is Sold in Two Hundred Millilitre Bottles or Two Hundred Millilitre Containers Other than Bottles.

Maximum price to be charged by milk vendors to other milk vendors (milkmen) as from September 1, 1974, at the rate of 29.23 cents per litre.

Maximum price to be charged by milk vendors to milk shops as from September 1, 1974, at the rate of 33.95 cents per litre.

Maximum price to be charged consumers as from September 1, 1974, at the rate of 8 cents per 200 millilitres.

Town of Geraldton, Shire of Chapman Valley, Shire of Greenough.

For Milk which is Sold in Bulk.

Maximum price to be charged by milk vendors to other milk vendors (milkmen) as from September 1, 1974, at the rate of 102.40 cents per gallon.

Maximum price to be charged by milk vendors to milk shops as from September 1, 1974, at the rate of 119.15 cents per gallon.

Maximum price to be charged consumers as from September 1, 1974, at the rate of 132.00 cents per gallon.

For Milk which is Sold in One Pint Bottles.

Maximum price to be charged by milk vendors to other milk vendors (milkmen) as from September 1, 1974, at the rate of 122.00 cents per gallon.

Maximum price to be charged by milk vendors to milk shops as from September 1, 1974, at the rate of 134.85 cents per gallon.

Maximum price to be charged consumers as from September 1, 1974, at the rate of 19 cents per pint.

For Milk which is Sold in One Pint Containers Other than Bottles.

Maximum price to be charged by milk vendors to other milk vendors (milkmen) as from September 1, 1974, at the rate of 130.00 cents per gallon.

Maximum price to be charged by milk vendors to milk shops as from September 1, 1974, at the rate of 142.85 cents per gallon.

Maximum price to be charged consumers as from September 1, 1974, at the rate of 20 cents per pint.

For Milk which is Sold in One Quart Containers Other than Bottles.

Maximum price to be charged by milk vendors to other milk vendors (milkmen) as from September 1, 1974, at the rate of 130.00 cents per gallon.

Maximum price to be charged by milk vendors to milk shops as from September 1, 1974, at the rate of 142.85 cents per gallon.

Maximum price to be charged consumers as from September 1, 1974, at the rate of 40 cents per quart.

For Milk which is Sold in Half Pint Containers Other than Half Pint Bottles and Half Pint Tetrahedron Containers.

Maximum price to be charged by milk vendors to other milk vendors (milkmen) as from September 1, 1974, at the rate of 150.00 cents per gallon.

Maximum price to be charged by milk vendors to milk shops at the rate of 162.75 cents per gallon.

Maximum price to be charged consumers as from September 1, 1974, at the rate of 11.5 cents per half pint for quantities of one pint or multiples thereof and 12 cents for a half pint only. Provided that, where the milk is delivered by a milkman to any consumer, the price shall be computed on the weekly quantities supplied.

Shire of Katanning, Shire of Kojonup, Town of Narrogin, Shire of Narrogin, Shire of Wagin, Shire of West Arthur, Shire of Williams, Shire of Woodanilling.

For Milk which is Sold in Bulk.

Maximum price to be charged by milk vendors to other milk vendors (milkmen) as from September 1, 1974, at the rate of 95.45 cents per gallon.

Maximum price to be charged by milk vendors to milk shops as from September 1, 1974, at the rate of 113.15 cents per gallon.

Maximum price to be charged consumers as from September 1, 1974, at the rate of 126.00 cents per gallon.

For Milk which is Sold in One Pint Bottles.

Maximum price to be charged by milk vendors to other milk vendors (milkmen) as from September 1, 1974, at the rate of 97.90 cents per gallon.

Maximum price to be charged by milk vendors to milk shops as from September 1, 1974, at the rate of 114.85 cents per gallon.

Maximum price to be charged consumers as from September 1, 1974, at the rate of 16.5 cents per pint for quantities of two pints or multiples thereof and 17 cents for a single pint. Provided that, where the milk is delivered by a milkman to any consumer, the price shall be computed on the weekly quantities supplied.

For Milk which is Sold in One Pint Containers Other than Bottles.

Maximum price to be charged by milk vendors to other milk vendors (milkmen) as from September 1, 1974, at the rate of 113.90 cents per gallon,

Maximum price to be charged by milk vendors to milk shops as from September 1, 1974, at the rate of 130.85 cents per gallon.

Maximum price to be charged consumers as from September 1, 1974, at the rate of 18.5 cents per pint for quantities of two pints or multiples thereof and 19 cents for a single pint. Provided that, where the milk is delivered by a milkman to any consumer, the price shall be computed on the weekly quantities supplied.

For Milk which is Sold in One Quart Containers Other than Bottles.

Maximum price to be charged by milk vendors to other milk vendors (milkmen) as from September 1, 1974, at the rate of 109.90 cents per gallon.

Maximum price to be charged by milk vendors to milk shops as from September 1, 1974, at the rate of 126.85 cents per gallon.

Maximum price to be charged consumers as from September 1, 1974, at the rate of 36 cents per quart.

For Milk which is Sold in Half Pint Containers Other than Half Pint Bottles and Half Pint Tetrahedron Containers.

Maximum price to be charged by milk vendors to other milk vendors (milkmen) as from September 1, 1974, at the rate of 125.90 cents per gallon.

Maximum price to be charged by milk vendors to milk shops at the rate of 146.75 cents per gallon.

Maximum price to be charged consumers as from September 1, 1974, at the rate of 10.5 cents per half pint for quantities of one pint or multiples thereof and 11 cents for a half pint only. Provided that, where the milk is delivered by a milkman to any consumer, the price shall be computed on the weekly quantities supplied.

For Milk which is Sold in Two Hundred Millilitre Bottles or Two Hundred Millilitre Containers Other than Bottles.

Maximum price to be charged by milk vendors to other milk vendors (milkmen) as from September 1, 1974, at the rate of 23.96 cents per litre.

Maximum price to be charged by milk vendors to milk shops as from September 1, 1974, at the rate of 26.45 cents per litre.

Maximum price to be charged consumers as from September 1, 1974, at the rate of 6.5 cents per 200 millilitres for quantities of 400 millilitres and multiples thereof and 7 cents for 200 millilitres only. Provided that, where the milk is delivered by a milkman to any consumer, the price shall be computed on the weekly quantities supplied.

For Milk which is Sold in One Third Pint Bottles or One Third Pint Containers Other than Bottles.

Maximum price to be charged by milk vendors to other milk vendors (milkmen) as from September 1, 1974, at the rate of 114.60 cents per gallon.

Maximum price to be charged by milk vendors to milk shops as from September 1, 1974, at the rate of 126.97 cents per gallon.

Maximum price to be charged consumers as from September 1, 1974, at the rate of 6.5 cents per third pint for quantities of two-thirds of a pint or multiples thereof and 7 cents for a single third pint. Provided that, where the milk is delivered by a milkman to any consumer, the price shall be computed on the weekly quantities supplied.

Shire of Northampton (with the exception of Kalbarri portion).

For Milk which is Sold in Bulk.

Maximum price to be charged by milk vendors to other milk vendors (milkmen) as from September 1, 1974, at the rate of 102.40 cents per gallon.

Maximum price to be charged by milk vendors to milk shops as from September 1, 1974, at the rate of 119.15 cents per gallon.

Maximum price to be charged consumers as from September 1, 1974, at the rate of 132.00 cents per gallon.

For Milk which is Sold in One Pint Bottles.

Maximum price to be charged by milk vendors to other milk vendors (milkmen) as from September 1, 1974, at the rate of 130.00 cents per gallon.

Maximum price to be charged by milk vendors to milk shops as from September 1, 1974, at the rate of 142.85 cents per gallon.

Maximum price to be charged consumers as from September 1, 1974, at the rate of 20 cents per pint.

For Milk which is Sold in One Pint Containers Other than Bottles.

Maximum price to be charged by milk vendors to other milk vendors (milkmen) as from September 1, 1974, at the rate of 138.00 cents per gallon.

Maximum price to be charged by milk vendors to milk shops as from September 1, 1974, at the rate of 150.85 cents per gallon.

Maximum price to be charged consumers as from September 1, 1974, at the rate of 21 cents per pint.

For Milk which is Sold in One Quart Containers Other than Bottles.

Maximum price to be charged by milk vendors to other milk vendors (milkmen) as from September 1, 1974, at the rate of 138.00 cents per gallon.

Maximum price to be charged by milk vendors to milk shops as from September 1, 1974, at the rate of 150.85 cents per gallon.

Maximum price to be charged consumers as from September 1, 1974, at the rate of 42 cents per quart.

For Milk which is Sold in Half Pint Containers Other than Half Pint Bottles and Half Pint Tetrahedron Containers.

Maximum price to be charged by milk vendors to other milk vendors (milkmen) as from September 1, 1974, at the rate of 158.00 cents per gallon.

Maximum price to be charged by milk vendors to milk shops at the rate of 170.75 cents per gallon.

Maximum price to be charged consumers as from September 1, 1974, at the rate of 12 cents per half pint.

Shire of Northampton (Kalbarri portion).

For Milk which is Sold in One Pint Containers Other than Bottles.

Maximum price to be charged consumers as from September 1, 1974, at the rate of 23 cents per pint.

For Milk which is Sold in One Quart Containers Other than Bottles.

Maximum price to be charged consumers as from September 1, 1974, at the rate of 46 cents per quart.

For Milk which is Sold in Half Pint Containers Other than Half Pint Bottles and Half Pint Tetrahedron Containers.

Maximum price to be charged consumers as from September 1, 1974, at the rate of 13 cents per half pint.

CENTRAL DAIRY AREA.

Shire of Bruce Rock, Shire of Corrigin, Shire of Cunderdin, Shire of Dalwallinu, Shire of Dowerin, Shire of Goomalling, Shire of Kellerberrin, Shire of Kondinin, Shire of Koorda, Shire of Kulin, Shire of Merredin, Shire of Mount Marshall, Shire of Mukinbudin, Shire of Narembeen, Shire of Nungarin, Shire of Quairading, Shire of Tammin, Shire of Trayning, Shire of Westonia, Shire of Wongan-Ballidu, Shire of Wyalkatchem.

For Milk which is Sold in Bulk.

Maximum price to be charged by milk vendors to other milk vendors (milkmen) as from September 1, 1974, at the rate of 102.00 cents per gallon.

Maximum price to be charged by milk vendors to milk shops as from September 1, 1974, at the rate of 119.15 cents per gallon.

Maximum price to be charged consumers as from September 1, 1974, at the rate of 132.00 cents per gallon.

For Milk which is Sold in One Pint Bottles.

Maximum price to be charged by milk vendors to other milk vendors (milkmen) as from September 1, 1974, at the rate of 124.70 cents per gallon.

Maximum price to be charged by milk vendors to milk shops as from September 1, 1974, at the rate of 138.85 cents per gallon.

Maximum price to be charged consumers as from September 1, 1974, at the rate of 19.5 cents per pint for quantities of two pints or multiples thereof and 20 cents for a single pint. Provided that, where the milk is delivered by a milkman to any consumer, the price shall be computed on the weekly quantities supplied.

For Milk which is Sold in One Pint Containers Other than Bottles.

Maximum price to be charged by milk vendors to other milk vendors (milkmen) as from September 1, 1974, at the rate of 140.70 cents per gallon.

Maximum price to be charged by milk vendors to milk shops as from September 1, 1974, at the rate of 154.85 cents per gallon.

Maximum price to be charged consumers as from September 1, 1974, at the rate of 21.5 cents per pint for quantities of two pints or multiples thereof and 22 cents for a single pint. Provided that, where the milk is delivered by a milkman to any consumer, the price shall be computed on the weekly quantities supplied.

For Milk which is Sold in One Quart Containers Other than Bottles.

Maximum price to be charged by milk vendors to other milk vendors (milkmen) as from September 1, 1974, at the rate of 136.70 cents per gallon.

Maximum price to be charged by milk vendors to milk shops as from September 1, 1974, at the rate of 150.85 cents per gallon.

Maximum price to be charged consumers as from September 1, 1974, at the rate of 42 cents per quart.

For Milk which is Sold in Half Pint Containers Other than Half Pint Bottles and Half Pint Tetrahedron Containers.

Maximum price to be charged by milk vendors to other milk vendors (milkmen) as from September 1, 1974, at the rate of 152.70 cents per gallon.

Maximum price to be charged by milk vendors to milk shops at the rate of 170.75 cents per gallon.

Maximum price to be charged consumers as from September 1, 1974, at the rate of 12 cents per half pint.

Shire of Dumbleyung, Shire of Wickepin (with the exception of Yealering Portion).

For Milk which is Sold in Bulk.

Maximum price to be charged by milk vendors to other milk vendors (milkmen) as from September 1, 1974, at the rate of 103.45 cents per gallon.

Maximum price to be charged by milk vendors to milk shops as from September 1, 1974, at the rate of 121.15 cents per gallon.

Maximum price to be charged consumers as from September 1, 1974, at the rate of 134.00 cents per gallon.

For Milk which is Sold in One Pint Bottles.

Maximum price to be charged by milk vendors to other milk vendors (milkmen) as from September 1, 1974, at the rate of 105.90 cents per gallon.

Maximum price to be charged by milk vendors to milk shops as from September 1, 1974, at the rate of 122.85 cents per gallon.

Maximum price to be charged consumers as from September 1, 1974, at the rate of 17.5 cents per pint for quantities of two pints or multiples thereof and 18 cents for a single pint. Provided that, where the milk is delivered by a milkman to any consumer, the price shall be computed on the weekly quantities supplied.

For Milk which is Sold in One Pint Containers Other than Bottles.

Maximum price to be charged by milk vendors to other milk vendors (milkmen) as from September 1, 1974, at the rate of 121.90 cents per gallon.

Maximum price to be charged by milk vendors to milk shops as from September 1, 1974, at the rate of 138.85 cents per gallon.

Maximum price to be charged consumers as from September 1, 1974, at the rate of 19.5 cents per pint for quantities of two pints or multiples thereof and 20 cents for a single pint. Provided that, where the milk is delivered by a milkman to any consumer, the price shall be computed on the weekly quantities supplied.

For Milk which is Sold in One Quart Containers Other than Bottles.

Maximum price to be charged by milk vendors to other milk vendors (milkmen) as from September 1, 1974, at the rate of 117.90 cents per gallon.

Maximum price to be charged by milk vendors to milk shops as from September 1, 1974, at the rate of 134.85 cents per gallon.

Maximum price to be charged consumers as from September 1, 1974, at the rate of 38 cents per quart.

For Milk which is Sold in Half Pint Containers Other than Half Pint Bottles and Half Pint Tetrahedron Containers.

Maximum price to be charged by milk vendors to other milk vendors (milkmen) as from September 1, 1974, at the rate of 133.90 cents per gallon.

Maximum price to be charged by milk vendors to milk shops at the rate of 154.75 cents per gallon.

Maximum price to be charged consumers as from September 1, 1974, at the rate of 11 cents per half pint.

For Milk which is Sold in Two Hundred Millilitre Bottles or Two Hundred Millilitre Containers Other than Bottles..

Maximum price to be charged by milk vendors to other milk vendors (milkmen) as from September 1, 1974, at the rate of 23.96 cents per litre.

Maximum price to be charged by milk vendors to milk shops as from September 1, 1974, at the rate of 26.45 cents per litre.

Maximum price to be charged consumers as from September 1, 1974, at the rate of 6.5 cents per 200 millilitres for quantities of 400 millilitres and multiples thereof and 7 cents for 200 millilitres only. Provided that, where the milk is delivered by a milkman to any consumer, the price shall be computed on the weekly quantities supplied.

For Milk which is Sold in One Third Pint Bottles or One Third Pint Containers Other than Bottles.

Maximum price to be charged by milk vendors to other milk vendors (milkmen) as from September 1, 1974, at the rate of 114.60 cents per gallon.

Maximum price to be charged by milk vendors to milk shops as from September 1, 1974, at the rate of 126.97 cents per gallon.

Maximum price to be charged consumers as from September 1, 1974, at the rate of 6.5 cents per third pint for quantities of two-thirds of a pint or multiples thereof and 7 cents for a single third pint. Provided that, where the milk is delivered by a milkman to any consumer, the price shall be computed on the weekly quantities supplied.

Shire of Lake Grace, Shire of Nyabing-Pingrup. For Milk which is Sold in Bulk.

Maximum price to be charged by milk vendors to other milk vendors (milkmen) as from September 1, 1974, at the rate of 106.00 cents per gallon.

Maximum price to be charged by milk vendors to milk shops as from September 1, 1974, at the rate of 123.15 cents per gallon.

Maximum price to be charged consumers as from September 1, 1974, at the rate of 136.00 cents per gallon.

For Milk which is Sold in One Pint Bottles.

Maximum price to be charged by milk vendors to other milk vendors (milkmen) as from September 1, 1974, at the rate of 138.00 cents per gallon.

Maximum price to be charged by milk vendors to milk shops as from September 1, 1974, at the rate of 150.85 cents per gallon.

Maximum price to be charged consumers as from September 1, 1974, at the rate of 21 cents per pint.

For Milk which is Sold in One Pint Containers Other than Bottles.

Maximum price to be charged by milk vendors to other milk vendors (milkmen) as from September 1, 1974, at the rate of 154.00 cents per gallon.

Maximum price to be charged by milk vendors to milk shops as from September 1, 1974, at the rate of 166.85 cents per gallon.

Maximum price to be charged consumers as from September 1, 1974, at the rate of 23 cents per pint.

For Milk which is Sold in One Quart Containers Other than Bottles.

Maximum price to be charged by milk vendors to other milk vendors (milkmen) as from September 1, 1974, at the rate of 150.00 cents per gallon.

Maximum price to be charged by milk vendors to milk shops as from September 1, 1974, at the rate of 162.85 cents per gallon.

Maximum price to be charged consumers as from September 1, 1974, at the rate of 45 cents per quart.

For Milk which is Sold in Half Pint Containers Other than Half Pint Bottles and Half Pint Tetrahedron Containers.

Maximum price to be charged by milk vendors to other milk vendors (milkmen) as from September 1, 1974, at the rate of 166.00 cents per gallon.

Maximum price to be charged by milk vendors to milk shops as from September 1, 1974, at the rate of 178.75 cents per gallon.

Maximum price to be charged consumers as from September 1, 1974, at the rate of 12.5 cents per half pint for quantities of one pint or multiples thereof and 13 cents for a half pint only. Provided that, where the milk is delivered by a milkman to any consumer, the price shall be computed on the weekly quantities supplied.

Shire of Morawa, Shire of Mullewa, Shire of Perenjori.

For Milk which is Sold in Bulk.

Maximum price to be charged by milk vendors to other milk vendors (milkmen) as from September 1, 1974, at the rate of 102.40 cents per gallon.

Maximum price to be charged by milk vendors to milk shops as from September 1, 1974, at the rate of 119.15 cents per gallon.

Maximum price to be charged consumers as from September 1, 1974, at the rate of 132.00 cents per gallon.

For Milk which is Sold in One Pint Bottles.

Maximum price to be charged by milk vendors to other milk vendors (milkmen) as from September 1, 1974, at the rate of 122.00 cents per gallon.

Maximum price to be charged by milk vendors to milk shops as from September 1, 1974, at the rate of 134.85 cents per gallon.

Maximum price to be charged consumers as from September 1, 1974, at the rate of 19 cents per pint.

For Milk which is Sold in One Pint Containers Other than Bottles.

Maximum price to be charged by milk vendors to other milk vendors (milkmen) as from September 1, 1974, at the rate of 138.00 cents per gallon.

Maximum price to be charged by milk vendors to milk shops as from September 1, 1974, at the rate of 150.85 cents per gallon.

Maximum price to be charged consumers as from September 1, 1974, at the rate of 21 cents per pint.

For Milk which is Sold in One Quart Containers Other than Bottles.

Maximum price to be charged by milk vendors to other milk vendors (milkmen) as from September 1, 1974, at the rate of 134.00 cents per gallon.

Maximum price to be charged by milk vendors to milk shops as from September 1, 1974, at the rate of 146.85 cents per gallon.

Maximum price to be charged consumers as from September 1, 1974, at the rate of 41 cents per quart.

For Milk which is Sold in Half Pint Containers Other than Half Pint Bottles and Half Pint Tetrahedron Containers.

Maximum price to be charged by milk vendors to other milk vendors (milkmen) as from September 1, 1974, at the rate of 150.00 cents per gallon.

Maximum price to be charged by milk vendors to milk shops at the rate of 162.75 cents per gallon.

Maximum price to be charged consumers as from September 1, 1974, at the rate of 11.5 cents per half pint for quantities of one pint or multiples thereof and 12 cents for a half pint only. Provided that, where the milk is delivered by a milkman to any consumer, the price shall be computed on the weekly quantities supplied.

Shire of Wickepin (Yealering portion).

For Milk which is Sold in One Pint Bottles.

Maximum price to be charged by milk vendors to other milk vendors (milkmen) as from September 1, 1974, at the rate of 113.90 cents per gallon.

Maximum price to be charged by milk vendors to milk shops as from September 1, 1974, at the rate of 130.85 cents per gallon.

Maximum price to be charged consumers as from September 1, 1974, at the rate of 18.5 cents per pint for quantities of two pints or multiples thereof and 19 cents for a single pint. Provided that, where the milk is delivered by a milkman to any consumer, the price shall be computed on the weekly quantities supplied.

For Milk which is Sold in One Pint Containers Other than Bottles.

Maximum price to be charged by milk vendors to other milk vendors (milkmen) as from September 1, 1974, at the rate of 129.90 cents per gallon.

Maximum price to be charged by milk vendors to milk shops as from September 1, 1974, at the rate of 146.85 cents per gallon.

Maximum price to be charged consumers as from September 1, 1974, at the rate of 20.5 cents per pint for quantities of two pints or multiples thereof and 21 cents for a single pint. Provided that, where the milk is delivered by a milkman to any consumer, the price shall be computed on the weekly quantities supplied.

For Milk which is Sold in One Quart Containers Other than Bottles.

Maximum price to be charged by milk vendors to other milk vendors (milkmen) as from September 1, 1974, at the rate of 125.90 cents per gallon.

Maximum price to be charged by milk vendors to milk shops as from September 1, 1974, at the rate of 142.85 cents per gallon.

Maximum price to be charged consumers as from September 1, 1974, at the rate of 40 cents per quart.

For Milk which is Sold in Half Pint Containers Other than Half Pint Bottles and Half Pint Tetrahedron Containers.

Maximum price to be charged by milk vendors to other milk vendors (milkmen) as from September 1, 1974, at the rate of 141.90 cents per gallon.

Maximum price to be charged by milk vendors to milk shops at the rate of 162.75 cents per gallon.

Maximum price to be charged consumers as from September 1, 1974, at the rate of 11.5 cents per half pint for quantities of one pint or multiples thereof and 12 cents for a half pint only. Provided that, where the milk is delivered by a milkman to any consumer, the price shall be computed on the weekly quantities supplied.

EASTERN GOLDFIELDS DAIRY AREA.

Town of Boulder, Town of Kalgoorlie, Shire of Kalgoorlie, Shire of Coolgardie.

Minimum price to be paid to dairymen by milk vendors as from August 31, 1974, at the rate of 74.08 cents per gallon.

For Milk which is Sold in Bulk.

Maximum price to be charged by milk vendors to other milk vendors (milkmen) as from September 1, 1974, at the rate of 98.00 cents per gallon.

Maximum price to be charged by milk vendors to milk shops as from September 1, 1974, at the rate of 115.15 cents per gallon.

Maximum price to be charged consumers as from September 1, 1974, at the rate of 128.00 cents per gallon.

For Milk which is Sold in One Pint Bottles.

Maximum price to be charged by milk vendors to other milk vendors (milkmen) as from September 1, 1974, at the rate of 103.33 cents per gallon.

Maximum price to be charged by milk vendors to milk shops as from September 1, 1974, at the rate of 118.85 cents per gallon.

Maximum price to be charged consumers as from September 1, 1974, at the rate of 17 cents per pint.

For Milk which is Sold in One Pint Containers Other than Bottles.

Maximum price to be charged by milk vendors to other milk vendors (milkmen) as from September 1, 1974, at the rate of 119.33 cents per gallon.

Maximum price to be charged by milk vendors to milk shops as from September 1, 1974, at the rate of 134.85 cents per gallon.

Maximum price to be charged consumers as from September 1, 1974, at the rate of 19 cents per pint.

For Milk which is Sold in One Quart Containers Other than Bottles.

Maximum price to be charged by milk vendors to other milk vendors (milkmen) as from September 1, 1974, at the rate of 115.33 cents per gallon.

Maximum price to be charged by milk vendors to milk shops as from September 1, 1974, at the rate of 130.85 cents per gallon.

Maximum price to be charged consumers as from September 1, 1974, at the rate of 37 cents per quart.

For Milk which is Sold in Half Pint Containers Other than Half Pint Bottles and Half Pint Tetrahedron Containers.

Maximum price to be charged by milk vendors to other milk vendors (milkmen) as from 1st September, 1974, at the rate of 131.33 cents per gallon.

Maximum price to be charged by milk vendors to milk shops at the rate of 146.75 cents per gallon.

Maximum price to be charged consumers as from 1st September, 1974, at the rate of 10.5 cents per half pint for quantities of one pint or multiples thereof and 11 cents for a half pint only. Provided that, where the milk is delivered by a milkman to any consumer, the price shall be computed on the weekly quantities supplied.

For Milk which is Sold in Two Hundred Millilitre Bottles or Two Hundred Millilitre Containers Other than Bottles.

Maximum price to be charged by milk vendors to other milk vendors (milkmen) as from 1st September, 1974, at the rate of 25.73 cents per litre.

Maximum price to be charged by milk vendors to milk shops as from 1st September, 1974, at the rate of 28.95 cents per litre.

Maximum price to be charged consumers as from 1st September, 1974, at the rate of 7 cents per 200 millilitres.

Shire of Dundas.

For Milk which is Sold in Bulk.

Maximum price to be charged by milk vendors to other milk vendors (milkmen) as from September 1, 1974, at the rate of 105.84 cents per gallön.

Maximum price to be charged by milk vendors to milk shops as from 1st September, 1974, at the rate of 125.15 cents per gallon.

Maximum price to be charged consumers as from 1st September, 1974, at the rate of 138.00 cents per gallon.

For Milk which is Sold in One Pint Bottles.

Maximum price to be charged by milk vendors to other milk vendors (inilkmen) as from 1st September, 1974, at the rate of 127.88 cents per gallon.

Maximum price to be charged by milk vendors to milk shops as from 1st September, 1974, at the rate of 142.85 cents per gallon.

Maximum price to be charged consumers as from 1st September, 1974, at the rate of 20 cents per pint.

For Milk which is Sold in One Pint Containers Other than Bottles.

Maximum price to be charged by milk vendors to other milk vendors (milkmen) as from 1st September, 1974, at the rate of 143.88 cents per gallon.

Maximum price to be charged by milk vendors to milk shops as from 1st September, 1974, at the rate of 158.85 cents per gallon.

Maximum price to be charged consumers as from 1st September, 1974, at the rate of 22 cents per pint.

For Milk which is Sold in One Quart Containers Other than Bottles.

Maximum price to be charged by milk vendors to other milk vendors (milkmen) as from 1st September, 1974, at the rate of 139.88 cents per gallon.

Maximum price to be charged by milk vendors to milk shops as from 1st September, 1974, at the rate of 154.85 cents per gallon.

Maximum price to be charged consumers as from 1st September, 1974, at the rate of 43 cents per quart.

For Milk which is Sold in Half Pint Containers Other than Half Pint Bottles and Half Pint Tetrahedron Containers.

Maximum price to be charged by milk vendors to other milk vendors (milkmen) as from 1st September, 1974, at the rate of 155.88 cents per gallon.

Maximum price to be charged by milk vendors to milk shops at the rate of 178.75 cents per gallon.

Maximum price to be charged consumers as from 1st September, 1974, at the rate of 12.5 cents per half pint for quantities of one pint or multiples thereof and 13 cents for a half pint only. Provided that, where the milk is delivered by a milkman to any consumer, the price shall be computed on the weekly quantities supplied.

Shire of Yilgarn.

For Milk which is Sold in Bulk.

Maximum price to be charged by milk vendors to other milk vendors (milkmen) as from 1st September, 1974, at the rate of 102.00 cents per gallon.

Maximum price to be charged by milk vendors to milk shops as from 1st September, 1974, at the rate of 119.15 cents per gallon.

Maximum price to be charged consumers as from 1st September, 1974, at the rate of 132.00 cents per gallon.

For Milk which is Sold in One Pint Bottles.

Maximum price to be charged by milk vendors to other milk vendors (milkmen) as from 1st September, 1974, at the rate of 125.00 cents per gallon.

Maximum price to be charged by milk vendors to milk shops as from 1st September, 1974, at the rate of 138.85 cents per gallon.

Maximum price to be charged consumers as from 1st September, 1974, at the rate of 19.5 cents per pint for quantities of two pints or multiples thereof and 20 cents for a single pint. Provided that, where the milk is delivered by a milkman to any consumer, the price shall be computed on the weekly quantities supplied.

For Milk which is Sold in One Pint Containers Other than Bottles.

Maximum price to be charged by milk vendors to other milk vendors (milkmen) as from 1st September, 1974, at the rate of 130.85 cents per gallon.

Maximum price to be charged by milk vendors to milk shops as from 1st September, 1974, at the rate of 146.85 cents per gallon.

Maximum price to be charged consumers as from 1st September, 1974, at the rate of 20.5 cents per pint for quantities of two pints or multiples thereof and 21 cents for a single pint. Provided that, where the milk is delivered by a milkman to any consumer, the price shall be computed on the weekly quantities supplied.

For Milk which is Sold in One Quart Containers Other than Bottles.

Maximum price to be charged by milk vendors to other milk vendors (milkmen) as from 1st September, 1974, at the rate of 126.85 cents per gallon.

Maximum price to be charged by milk vendors to milk shops as from 1st September, 1974, at the rate of 142.85 cents per gallon.

Maximum price to be charged consumers as from 1st September, 1974, at the rate of 40 cents per quart.

For Milk which is Sold in Half Pint Containers Other than Half Pint Bottles and Half Pint Tetrahedron Containers.

Maximum price to be charged by milk vendors to other milk vendors (milkmen) as from 1st September, 1974, at the rate of 142.85 cents per gallon.

Maximum price to be charged by milk vendors to milk shops at the rate of 162.75 cents per gallon.

Maximum price to be charged consumers as from 1st September, 1974, at the rate of 11.5 cents per half pint for quantities of one pint or multiples thereof and 12 cents for a half pint only. Provided that, where the milk is delivered by a milkman to any consumer, the price shall be computed on the weekly quantities supplied.

L. FRANKLIN, Manager.

MARKETING OF POTATOES ACT, 1946 (AS AMENDED).

(Regulation 11 (7).)

Certificate of Eelection of Candidate where Number of Candidates Nominated does not Exceed Number to be Elected.

To The Western Australian Potato Marketing Board, Perth:

I, JOHN FERGUSON McINTYRE, being the Returning Officer duly appointed under and for the purposes of the regulations made under the Marketing of Potatoes Act, 1946 (as amended), do hereby certify:

- (1) That in connection with the nomination of candidates for election as Members of The Western Australian Potato Marketing Board received up to 12 o'clock noon on Wednesday the 7th day of August, 1974, being the last day for the nomination of candidates for such election to be held on the 9th day of September, 1974, under section 8 (1) of the said Act the following candidate was nominated, namely:—
 - John Peter Manoni of Albany, Potato Grower.
- (2) That the nomination form of the said candidate was in order as required by the regulations; that the candidate was eligible for nomination and election, and that the persons who signed the nomination form as proposer and seconder were competent so to sign the same.
- (3) That the number of candidates so nominated did not exceed the number of candidates to be elected as Members of the said The Western Australian Potato Marketing Board; and
- (4) That the said John Peter Manoni is the person now elected as such elective member as required by the said Act for appointment by the Governor as a member of the said Board.

Dated the 7th day of August, 1974.

J. F. McINTYRE, Returning Officer.

PLANT DISEASES ACT, 1914-1969; NOXIOUS WEEDS ACT, 1950-1970; VERMIN ACT, 1919-1965; STOCK DISEASES (REGULATIONS) ACT. 1968-1969.

Department of Agriculture, South Perth, 16th August, 1974.

Agric. 1018/73.

HIS Excellency the Governor in Executive Council has been pleased to approve the appointment of Christopher Barrett as an Inspector under section 7 (1) of the Plant Diseases Act, 1914-69, Section 6 of the Noxious Weeds Act, 1950-70, Section 9 of the Vermin Act, 1919-65 and Section 8 of the Stock Diseases (Regulations) Act, 1968-69.

E. N. FITZPATRICK, Director of Agriculture.

VERMIN ACT, 1918-1971.

Coolgardie-Kalgoorlie-Menzies Combined Vermin Board.

To whom it may concern:

AT a meeting of the Coolgardie-Kalgoorlie-Menzies Combined Vermin Board held on the 20th July, 1974, it was resolved that the rates as specified hereunder should be levied on the unimproved value of all Pastoral Properties in the Shires of Coolgardie, Kalgoorie and Menzies.

E. J. USHER, Chairman. G. McLEAN, Secretary.

Schedule of Rates Levied.

1 cent in the dollar on unimproved values.

STATE TENDER BOARD OF WESTERN AUSTRALIA Tenders for Government Supplies

Date of Advertising	Schedule No. Supplies Required			
1974			1974	
Aug. 9	545A/1974	Detergents for Government Institutions for period 1/11/74 to 31/10/75	Aug. 29	
Aug. 9	548A [′] /1974	Four Wheel Drive Vans—Long Wheel Base—M.W.B	Ang. 29	
Aug. 16	564A/1974	Auto Analyser Flame Photometer (Government Chemical Laboratories)	Aug. 29	
Aug. 16	565A/1974	Blank Plastic Cattle Ear Tags (100 000 approximately)—Agricultural Depart-	J	
Aug. 16	567A/1974	ment	Aug. 29 Aug. 29	
Aug. 16	568A/1974	Sterile Scalpel Blades (12 month period)—Royal Perth Hospital	Aug. 29	
Aug. 16	573A/1974	Refrigerated Water Units (12 month period)—Public Works Department	Aug. 29	
lug. 16		Bottom Wolded Polyton Pleasin Page (1 month of the Works Department		
		Bottom Welded Polytex Plastic Bags (1 year period)—Royal Perth Hospital	Ang. 29	
Aug. 16	575A/1974	Files and Rasps (1 year period)	Aug. 29	
lug. 16	578A/1974	Base Radio Sets and Mobile Transceivers—Bush Fires Board	Aug. 29	
Aug. 16	563A/1974	Paper Serviettes; Paper Towelling (Rolls); Interfold Paper Towels and Dispensers (12/13 month period)	Sept. 5	
lug. 16	576A/1974	Multipoint Recorders for M.W.B. Control Metering Programme (1974/75)	Sept. 5	
ug. 23	585A/1974	Centrifuge and Ultracentrifuge—Agric. Dept	Sept. 5	
Aug. 23	587A/1974	Mobile Sphygmomanometers (30 only)—R.P.H.	Sept. 5	
ug. 9	546A/1974	Construction of Omnibus Bodies—65 only—M.T.T	Sept. 12	
nig. 23	579A/1974	Electrical Crane, Hoists and End Carriage Crane Kit for Wungong Dam Intake	Sept. 12	
.ug. 23	58 3 A/1974	Shaft Driven Vertical Pumping Units Driven by Diesel Engines (18 only) and Spare Diesel Engines, Pumps, Parts and Tools (P.W.W.S.)	Sept. 12	
Aug. 23	586A/1974	To the total terms of the terms		
ug. 23	589A/1974	Drafting, Photographic, Photocopying and Plan Printing Material Mobile Radioisotope Measuring Equipment—R.P.H	Sept. 19 Sept. 26	
16	566A/1974	Scour Emergency Gate, Tracks and guides for Wungong Dam	Sept. 26	
		Services Required		
uly 19	502A/1974	System for monitoring supervision and remote control of Engineering Services —Perth Medical Centre	Cl	
Ang. 23	584A/1974	Perentin Medical Centre	Sept. 5	
g. 20	584A/1974	Recapping of Tyres—W.A.G.R. Commission	Sept. 12	
		For Sale by Tender		
Date of Advertising	Schedule No.	For Sale	Date of Closing	
1974			1974	
.ug. 9	550A/1974	Moore Scoopniobile Loader LD5 at East Perth (MRD 940)	Aug. 29	
ug. 9	555A/1974	Chamberlain Tractor with Canopy and Tow Bar (PW 292) at East Perth	Aug. 29	
ug. 16	577A/1974	Motor Driven Cardiac Catheter Cradle (RPH)	Aug. 29	
ng. 16	569A/1974	TT 11 TTC CL. C 1 (DYTT 10HA) (TO 1	Sept. 5	
ng. 16	570A/1974	TO 10 100 (FT 1 (PROVED) (PROVED	Sept. 5	
.ug. 16		Bedford 30 cwt Truck (PW 1278) at Wyndham		
		Morris Steam Locomotive Crane (PW 6) at Wyndham	Sept. 5	
.ug. 23	581A/1974	Two (2) only "Honda" Lighting Plants (MRD 479 and MRD 480) at East Perth	Sept. 5	
g. 23	582A/1974	Ford 3 Ton Table Top, Hafflinger Road/Rail, Mini Moke Road/Rail and A.E.C. Prime Mover (W.A.G.R.) at East Perth	Sept. 5	
.ug. 23	591A/1974	Ajax Pump and Crompton Parkinson Motor (re-called) at R.P.H. Shenton Park		
.ug. 23	580A/1974	"Dunlite" 2KVA and "Honda" E3000 Lighting Plants (MRD 412 and	Sept. 5	
.ug. 20	500tt/1014	MPD 479) of Companyon	0	
00	500 A /1074	MRD 473) at Carnaryon	Sept. 12	

Aug. 23 Aug. 23 Sept. 12 Sept. 12 Sept. 12 590A/1974 Miscellaneous Surplus Equipment at Agriculture Department, South Perth Tenders addressed to the Chairman, State Tender Board, 74 Murray Street, Perth, will be received for the abovementioned

Landrover L.W.B. Utility (UQJ 339) at Wyndham

schedules until 10 a.m. on the dates of closing. Tenders must be properly endorsed on envelopes otherwise they are liable to rejection.

Tender forms and full particulars may be obtained on application at the Tender Board Office, 74 Murray Street, Perth and at points of inspection.

No Tender necessarily accepted.

588A/1974

S. F. FELDMAN,

Chairman, Tender Board.

ACCEPTANCE OF TENDERS

Schedule No.	Contractor	Particulars	Department Concerned	Rate	
248A/74	Searle Nucleonics	Supply—1 only View Gamma Imaging Device as specified	Sir Charles Gairdner Hos- pital	For the sum of \$61 500	
335A/74	Harrisons and Cross- field Ltd.	Supply—Sodium Silico Fluoride as specified	M.W.B	At \$182.70 per tonne	
351A/74	Calorex Pty. Ltd	Supply—Pressure Reducing Valves as speci- fied	M.W.B	At \$16 870.00 each	
452A/74	Plasser Aust. P/L	Purchase and Removal—"Plassermatic" Tamping Machine at Midland	W.A.G.R	For the sum of \$10 500	
483A/74	S. A. Wild	Purchase and Removal—Holden Statiou Sedau UQH 537 at Wyndham	P.W.D	For the sum of \$1 099.37	
491A/74	W. A. Barr	Purchase and Removal—Toyota Utility UQA 587 at Marble Bar	Mines	For the sum of \$105	
499A/74	Soltoggio Bros	Purchase and Removal—Bedford 30 cwt. Truck UQF 319 at East Perth	M.R.D	For the sum of \$638	
		Cancellation of Contract			
129A/74	Trailezy Pty. Ltd	Supply of 18 ft. Boat and Trailer Item 1 (c) Trailer	Fisheries and Fauna		

GOVERNMENT PRINTING OFFICE OF W.A. TENDERS FOR GOVERNMENT PRINTING

Tenders are invited for supply of the undermentioned stores. Tenders close at Wembley, Monday, 2nd September, 1974 at 10.00 a.m.

Tender 1	No.	Particulars of Stores or Service
XS 794 XS 796		 Box Continuous 1113/1 part Data Listing Paper, for Police Stationery Stores. 2000 3 Part continuous—Salaries Advice Slips for Police Stationery Stores, Printed in black ink on NCR. paper (Tenderer to supply) 3 to view Finished size 12 in. x 10 in.
XS 795		2 000 1 Part continuous—Schedule Sheets for Police Stationery Stores. Printed in black ink, perforated and folded every 11 in. Finished size 7½ in x 11 in. Tenderer to supply stock.
XS 797		10 000 16 page Hire-Drive Vehicle Brochures. 222 mm x 92 mm, for Tourism. Stock for insides and preprinted covers to be supplied.
XT 1402		200 books of 100 in duplicate, form 0011 for Metropolitan Water Supply. Printed blue feints and black, numbered, perforated and quarter bound stiff flush. 260 mm x 203 mm. Stock for insides to be supplied by Government Printer.
XT 1403		3 000 1215/2 continuous salary sheets for State Housing Commission.
XT 1404		5 000 sheets 1212/2 lined listing for State Housing Commission.
XT 1405	****	10 000 4 in. x 9 in. continuous payment advice slips for State Housing Commission.

Tenders are to be addressed to the Government Printer, Government Printing Office, Station Street, Wembley and are to be endorsed with the Tender No.

ACCEPTANCE OF TENDERS

Tender No.		Particulars of Stores	Successful Tenderer	Amount	
XS 780	50 000 Fanapart sets—Advice of Disposal of Motor Vehicle New Formula Printing Service Forms, for Dept. of Motor Vehicles		\$ 690.00		
XS 781	••••	370 Pads of 3 kinds for Treasury ADP. Centre	New Formula Printing Service	222,20	
XS 782	••••	10 000 Sheets 1115/3 part plain listing paper for Treasury ADP.	Barclay & Sharland	318,00	
XS 784		100 books of 100 in triplicate—Consignment Note and Freight Voucher	New Formula Printing Service	142.00	
XS 785	****	Printing and Folding of 22 000 Science for Secondary Schools Book One. Body only. For Education Pub- lications	General Printing Co	3 194.00	
XS 786	••••	Printing and Folding of 12 000 Science for Secondary Schools Book Two. Body Only. For Education Pub- lications	General Printing Co	2 366.00	
XT 1387		40 000 Fanapart sets in Quadruplicate Sundry Charges Form 1021. For Metropolitan Water Supply	Sovereign Print	984.00	
XT 1388	•	12 000 Cheque forms (non-computer) for Main Roads Department.	Lamson Paragon	249.00	

WILLIAM C. BROWN,
Government Printer.

APPOINTMENTS.

(Under section 6 of the Registration of Births, Deaths and Marriages Act, 1961-1965.)

> Registrar General's Office, Perth, 21st August, 1974.

THE following appointments have been approved:—

R.G. No. 462/72.—Sergeant Thomas Leslie Corker has been appointed as Assistant District Registrar of Births and Deaths for the East Kimberley Registry District to maintain an office at Kununurra vice Sergeant H. Wilson. This appointment dates from 16th July, 1974.

R.G. No. 43/72.—Mr. Ernest William Dwyer has been appointed as District Registrar of Births, Deaths and Marriages for the Swan Registry District to maintain an office at Midland during the absence on leave of Mr. A. N. Deas. This appointment dates from 5th August, 1974.

R.G. No. 49/68.—Mr. Gregory Francis Walsh has been appointed as District Registrar of Births, Deaths and Marriages for the Murray Registry District to maintain an office at Pinjarra during the absence on leave of Mr. R. W. Caddy. This appointment dates from 12th August, 1974.

R.G. No. 109/71.—Mr. P. J. McDermott has been appointed as Assistant District Registrar of Births and Deaths for the Merredin Registry District to maintain an office at Southern Cross during the absence on leave of Mr. R. L. Maiklem. This appointment dates from 14th August, 1974.

R.G. No. 48/68.—Mr. Trevor John Robinson has been appointed as Deputy District Registrar of Births, Deaths and Marriages for the Perth Registry District to maintain an office at Perth during the absence on other duties of Mr. J. H. Fenner. This appointment dates from 19th August, 1974.

R.G. No. 108/72.—Constable Ronald Gilbert Jones has been appointed as Assistant District Registrar of Births and Deaths for the Gascoyne Registry District to maintain an office at Shark Bay during the absence of Senior Constable G. F. Hoare. This appointment dates from 21st August, 1974.

E. C. RIEBELING, Registrar General,

Tender forms, envelopes and full particulars may be obtained on application at the Government Printing Office, Station Street Wembley.

MINING ACT, 1904

Department of Mines, Perth, 14th August, 1974.

IN accordance with the provisions of the Mining Act, 1904, His Excellency the Governor in Executive Council has been pleased to deal with the undermentioned Leases, Authorities to Mine, Licenses to Treat Tailings and Temporary Reserves.

B. M. ROGERS, Under Secretary for Mines.

The undermentioned applications for Leases were approved conditionally:—

		GOLD M	IINING LEASES				
Goldfield	Di	strict	No. of Applications				
East Coolgardie	East Coolgan Mount Malco Mount Morg Meekatharra Kurnalpi Marble Bar	olm ans 	26/6756, 26/6766, 26/6768 and 26/6806 37/2041 39/649 and 39/668 51/2136, 51/2140 and 51/2154 28/481 to 28/489 45/1462 and 45/1464 59/1313 77/4724 to 77/4726 and 77/4728				
		MINE	RAL LEASES				
Goldfield	Di	strict		No. of App	lications		
Mount Margaret	Mount Marg	aret	38/53 and 38/63.				
The surrenders of the undermo	entioned Leas	es were accepted	:				
		GOLD M	INING LEASES				
Goldfield		District	No. of Lea	ıse	Lessees		
East Murchison Mount Margaret Mount Margaret Murchison Pilbara Yilgarn Yilgarn Yilgarn Yilgarn Yilgarn	Mount Ma Mount Ma Day Dawr Marble Ba	leolm r 	1392 37/2025 37/2026 21/725 to 21/728 45/1451 77/4653 77/4655		P. R. Rumble R. Abbott A. A. Scaffidi R. J. Watson D. R. Adamson R. N. Kelly A. J. Kelly K. H. Piper		
		MINE	RAL LEASE				
Goldfield		District	No. of Lea	se	Lessee		
Coolgardie	Coolgardie		177		J. Andrewartha		
		COAL M	INING LEASES				
Goldfield		No. of	f Leases		Lessee		
outh West Mineral Field 70/718, 70/725 and			70/726 J. A. Griffiths				
The undermentioned Leases w	ere renewed fo		of twenty-one years from	n the 1st Ja	nuary, 1974 :		
Gold		No. of Leases					
Dundas			1854, 1855, 1856 and	1857			
		MINE	RAL LEASES				
Gold	field			No. of]	Leases		
Phillips River			410 and 411				

MINING ACT, 1904—continued.

The undermentioned Mineral Leases were declared forfeited for breach of labour conditions, and prior right of application is granted under Section 107, subsection (1):—

Goldfield	AVVIAGA A PARTITION OF THE PARTITION OF	No. of Leases		L	essees		Peı		whom prior right ication is granted	nt of
Peak Hill	8	32P and 83P	Amalgam	et Au	stralia Lim	ited	Bri	an Saund	lers	
The undermentioned	l applicati	ions for Authority to Mine	on Reserve	ed an	d Exempted	l Lands w	ere a	pproved	conditionally :	
No.		Occupant			Autho	rised Hold	ling		Goldfield	
08/102 Kinetic Mining Ltd. MC 08/211 08/106 and 08/107 Great Boulder Mines Limited MC's 08/21 63/134 M. D. McCarthy, K. M. Trimble and M. D. MC 63/288 37/319 Derry Michener & Booth Pty. Ltd. MC 37/435 38/1214 Asarco (Australia) Pty. Ltd. MC 38/675 38/1221 to 38/1224 Asarco (Australia) Pty. Ltd. MC's 38/68 39/112 and 39/113 Morgans Gold Mines Limited MC's 39/43 51/211 Teton Mining and Exploration Pty. Ltd. MC 51/286 Spargo's Exploration N.L. MC 29/332 70/469 Ilmenite Proprietary Limited MC 946H 70/470 Ilmenite Proprietary Limited MC 947H 47/169 and 47/170 Bamboo Creek Gold Mines No Liability and Horizon Explorations Limited MC's 47/28 47/230 and 47/231 Australian Inland Exploration Company Inc. MC's 47/30 47/289 Australian Inland Exploration Company Inc. MC 47/231 Amax Exploration (Australia) Inc. MC 59/494					152 and 0 265 and 0 32 58 806 to 38, 323 and 3 31 22 882 and 4 066 and 4 13	8/21: 8/22:	53	hburton hburton hburton hburton undas . Margaret . Margaret . Margaret trchison orth Coolgardie uth West Mineral uth West Pilbara est Pilbara est Pilbara		
The undermentione	d applicat	ion for Authority to Mine	on Reserve	ed and	d Exempted	Lands w	as re	fused :—		
No.		Occupant Authorised Hol			Holding Go			Goldfield		
74/32		R. G. Curry		M.C.	74/966 Ph			Phillips	nillips River	
The undermentione	d applicat	ions for Licenses to Remo	ve Tailings	were	approved :					
No.		Licensee				Locality			Goldfield	_
15/37 (2361H) 15/38 (2362H) 15/39 (2363H)	porated Metals Exploration Limited and Freeport of Australia Incorporated Burbanks					Coolgardie Coolgardie Coolgardie				
The undermentione	d applicat	tion for a License to Treat	and Remo	ve Ta	ilings was a	pproved:				
No.		License	Licensee			Locality			Goldfield	
77/50 (2338H)	/50 (2338H) J. S. Lehman & R. C. Witcombe					Chandle	r		Yilgarn	
The undermentione	d applicat	tion for a License to Treat	Mining Ma	aterial	was appro	ved :				
No.	No.			see			Locality		Goldfield	
21/11 (2 33 4H)	(2334H) R. H. Gomm Pinnacles Mine				ne	Murchison				
The undermentione	d applicat	tion for a License to Remo	ve and Tre	eat Ta	ilings was a	pproved :	_		_	
No.		License	e			L	ocali	ty	Goldfield	
15/42 (2366H)	D. R. I	Darby			O. R. Darby Burbanks Coo					

MINING ACT, 1904—continued.

The undermentioned applications for Licenses to Treat Tailings were refused :-

	No.			Licen	isee	_		Goldfield	
77/45 (2326H) 77/53 (2373H)		 	 W. G. Finn P. D. Morgan				 Yilgarn Yilgarn		

The rights of occupancy for the undermentioned Temporary Reserves have been granted :-

No.	Occupant	Term	Locality		
5946H	Dampier Mining Company Limited	12 months from the date of this notification	Situated at Mabel Downs in the Kimberley Goldfield		
5951H, 5952H and 5953H	Dampier Mining Company Limited	12 months from the date of this notification	Situated at Wandagee Station and Hill Spring Station; Hill Spring Station; and Hill Spring Station and Nardathunna Station respec- tively in the Gascoyne Goldfield		
5954H	Esso Exploration and Production Australia Inc.	12 months from the date of this notification	Situated 40 kilometres North North East of Nullagine in the Pilbara Goldfield		
5955H	Esso Exploration and Production Australia Inc.	12 months from the date of this notification	Situated at Nullagine in the Pilbara Goldfield		

The rights of occupancy for the undermentioned Temporary Reserves have been renewed :-

No.	Occupant	Term	Locality		
4321H, 4323H, 4324H, 4981H and 4983H	Cliffs International Inc	For a further period expiring on 27/7/75	Situated in the West Pilbara Goldfield		
5608H	M.I.M. Holdings Limited	For a further period expiring on 27/7/75	Situated at Mt. Newman in the West Pilbara Goldfield		
5610H	Amax Bauxite Corporation	For a further period expiring on 30/6/75	Situated in the West Kimberley and Kimberley Goldfields		
5611H	Amax Bauxite Corporation	For a further period expiring on 30/6/75	Situated in the West Kimberley Gold-field		
5612H, 5613H 5614H	Amax Bauxite Corporation	For a further period expiring on 30/6/75	Situated in the Kimberley Goldfield		
5800H	Hamersley Iron Pty. Limited	For a further period expiring on 19/7/75	Situated at Mt. Tom Price in the West Pilbara Goldfield		

MINING ACT, 1904. (Regulation 180.)

Warden's Office, Marble Bar, 30th July, 1974.

TAKE notice that it is the intention of the Warden of the Goldfield or Mineral Field mentioned hereunder, on the date mentioned, to issue out of the Warden's Court an order authorising the cancellation of registration of the undermentioned Mining Tenements in accordance with Regulation 180 of the Mining Act, 1904. An order may issue in the absence of the registered holder, but should he desire to object to such order he must, before the date mentioned, lodge at the Warden's Office an objection containing the grounds of such objection, and, on the date mentioned, the Warden will proceed to hear and determine the same in accordance with the evidence then submitted.

T. E. MULLIGAN, Warden

To be heard at the Warden's Court, Marble Bar, on Thursday, the 12th day of September, 1974.

PILBARA GOLDFIELD.

Marble Bar District.

Mineral Claims.

No.; Name of Registered Holder; Address; Reason for Cancellation.

5552—Baker, John Chaffey; G.P.O. Box H520, Perth; non-payment of rent and no Miner's Right. Marshall, William Walter; G.P.O. Box H520, Perth; non-payment of rent and no Miner's Right.

Fletcher, Paul Rodney; G.P.O. Box H520, Perth; non-payment of rent and no Miner's Right.

MINING ACT, 1904. (Regulation 180.)

Warden's Office, Mount Magnet, 23rd July, 1974.

TAKE notice that it is the intention of the Warden of the Goldfield or Mineral Field mentioned hereunder, on the date mentioned, to issue out of the Warden's Court an order authorising the cancellation of registration of the undermentioned Mining Tenements in accordance with Regulation 180 of the Mining Act, 1904. An order may issue in the absence of the registered holder, but should he desire to object to such order he must, before the date mentioned, lodge at the Warden's Office an objection containing the grounds of such objection, and, on the date mentioned, the Warden will proceed to hear and determine the same, in accordance with the evidence then submitted.

T. MULLIGAN, Warden.

To be heard at the Warden's Court, Mount Magnet, on the 16th day of September, 1974.

YALGOO GOLDFIELD.

Mineral Claims.

- No.; Name of Registered Holder; Address; Reason for Cancellation.
 - 654—Worth, Frank; c/o W. Johnson and Assoc., Suite 7, 7th Floor, Casablanca Building, Adelaide Terrace, Perth, W.A.; non-payment of rent and no Miner's Right.
- 3758—Jingellic Minerals (W.A.) Pty. Ltd.; c/Robinson & Co., 40 Howard Street, Perth,
 W.A.; non-payment of rent and no Miner's
 Right.

MINING ACT, 1904.

Appointments.

Department of Mines, Perth, 14th August, 1974.

HIS Excellency the Governor in Executive Council has been pleased to make the following appointments:—

Roderick Rosslyn Ambrose as Mining Registrar, Collie, from November 20, 1973.

Ross Ernest Monger as Acting Mining Registrar, Collie during the absence of the Mining Registrar on leave, from August 5, 1974.

- Sergeant Allen William Phillips as Bailiff of the Warden's Court, Norseman, from June 6, 1974.
- Ian Geoffrey Martin as Warden, from August 12, 1974.
- Garry George Halliwell as Chairman of the Western Australian Coal Industry Tribunal for a period of two years from October 2, 1974 to October 1, 1976.

B. M. ROGERS, Under Secretary for Mines.

GOVERNMENT RAILWAYS ACT, 1904-1973.

Railway Appeal Board.

HIS Excellency the Governor in Executive Council has been pleased to approve of the following appointments to the Railway Appeal Board constituted under the Government Railways Act, 1904 and amendments thereto:—

Colin Neil Boys, Stipendiary Magistrate as Chairman vice William Arthur Petterson, deceased and Terence Roy McGuigan, Stipendiary Magistrate as Deputy Chairman vice Colin Neil Boys, Stipendiary Magistrate with effect from 18th July, 1974.

> R. J. PASCOE, Commissioner of Railways.

GOVERNMENT RAILWAYS ACT, 1904-1973.

Western Australian Government Railways Commission, Perth, 15th August, 1974.

HIS Excellency the Governor in Executive Council acting pursuant to the provisions of sections 73 and 98 of the Government Railways Act, 1904-1973 has been pleased to make the regulations set out in the Schedule hereunder.

R. J. PASCOE,

Commissioner, Western Australian Government Railways.

Schedule.

Regulations.

Principal regulations.

1. In these regulations the Government Railways Act Regulations, published in the *Government Gazette* on the 3rd May, 1955 are referred to as the principal regulations.

Reg. 2 amended. 2. Regulation 2 of the principal regulations is amended, in line two, by substituting for the passage "1904-1954." the passage "1904.".

Reg. 3 substituted

- 3. The principal regulations are amended by revoking regulation 3 and substituting the following new regulation:—
 - 3. For the purpose of section 73 of the Act the appointment to any office in the Department shall be subject to the Minister if the office is an office specified in the Schedule to these regulations.

Schedule added. 4. The principal regulations are amended by adding after regulation 3 the following Schedule— $\,$

Schedule.

Secretary for Railways.
Chief Civil Engineer.
Chief Mechanical Engineer.
Chief Traffic Manager.
Comptroller of Accounts and Audit.
Comptroller of Stores.
Commercial Manager.

COMPANIES ACT, 1961-1973.

In the Supreme Court of Western Australia, 1974.

Company No. 62.

In the matter of the Companies Act, 1961-1973 and in the matter of Layton Geophysical Consultants Pty. Ltd.

NOTICE is hereby given that a petition for various relief including in the alternative the winding up of the abovenamed company by the Supreme Court was on the 7th day of August, 1974 presented by Alexander Solo Sabitay and that the said petition is directed to be heard before the Supreme Court

sitting at Perth at the hour of 10.30 a.m. on the 23rd day of September, 1974 and any creditor or contributory of the said company desiring to support or oppose the making of an order on the said petition may appear at the time of hearing by himself or by his Counsel for that purpose; and a copy of the petition will be furnished to any creditor or contributory of the said company requiring the same by the undersigned on payment of the regulated charge for the same. The petitioner's address is 224 Oceanic Drive City Beach in the State of Western Australia. The petitioner's solicitors are Messrs. Muir Williams Nicholson & Co. of Law Chambers, Cathedral Square, Perth.

Note: Any person who intends to appear on the hearing of the said petition must serve on or send by post to the abovenamed solicitors notice in writing of his intention to do so. The notice must state the name and address of the firm and must be signed by the person or firm, or his or their solicitor (if any) and must be served or if posted must be sent by post in sufficient time to reach the abovenamed petitioners or its solicitors not later than 4 o'clock in the afternoon of the 20th day of September, 1974.

COMPANIES ACT, 1961-1973.

(Section 230 (1) (a) and (b).)

Chapman & Jose (1972) Pty. Ltd.

No. S501/73.

Notice of Winding-up Order.

IN the matter of Chapman & Jose (1972) Pty. Ltd. Winding-up Order made the 5th day of August, 1974

Name and Address of Liquidator: John Graham Morris, 36 Outram Street, West Perth.

PARKER & PARKER, Solicitors for the Petitioner.

COMPANIES ACT, 1961-1973. (Section 254 (2).)

Notice of Passing of Resolution for Voluntary Winding-up.

J. P. Barnett & Sons Pty. Ltd. (Receiver & Manager Appointed).

NOTICE is hereby given that at a meeting of the members of J. P. Barnett & Sons Pty. Ltd. (receiver & manager appointed), duly convened and held at the offices of Garland Brown & Co., 16th Floor, T & G Building, 37 St. George's Terrace, on the 30th day of July, 1974, and of the creditors of that company held on the 13th day of August, 1974, the following special resolution was duly passed, viz:—

That the company be wound up voluntarily and that Ronald Wyndham Brown and Ross Stewart Norgard, Chartered Accountants, be appointed joint liquidators.

Dated at Perth this 14th day of August, 1974.

R. W. BROWN and R. S. NORGARD, Joint Liquidators.

(Garland Brown & Co., Hungerfords, Chartered Accountants, 16th Floor, T & G Building, 37 St. George's Terrace, Perth, W.A. 6000.)

COMPANIES ACT, 1961-1973.

Graham's Transport Pty. Ltd. (in Liquidation). PERSONS having claims against the abovenamed company are required to prove their debts on or before Friday 27th, September, 1974.

Proofs of Debt must be submitted in accordance with Form 75 or Form 76 in the Second Schedule to the Companies Regulations 1962 and accompanied by supporting vouchers setting out details of the amounts claimed.

The Liquidator's address for service of Proofs of Debt is c/o C.P. Bird & Associates, 18 St. George's Terrace, Perth.

Claimants failing to prove will be excluded from any distribution made prior to proof.

Dated this 16th day of August, 1974.

N. E. GUTHRIE, Liquidator.

(C. P. Bird & Associates, Chartered Accountants, 18 St. George's Terrace, Perth.)

COMPANIES ACT, 1961-1973.

Notice of Meeting of Creditors.

Demesne Development Company Pty. Ltd. (in Liquidation).

NOTICE is hereby given that, pursuant to subsection (1) of section 259 of the Companies Act, 1961-1973, a meeting of the creditors of Demesne Development Company Pty. Ltd. (in Liquidation) will be held at the offices of Messrs. Binder, Hamlyn & Co., Chartered Accountants, 12 St. George's Terrace, Perth, on Wednesday, 28th August, 1974, at 10.00 a.m. Agenda:

- (1) To consider the Statement of Affairs of the Company.
- (2) A director and the secretary shall attend the meeting and disclose to the meeting the company's affairs and the circumstances leading up to the winding-up.
- (3) To consider and if thought fit, appoint some other person to be liquidator for the purpose of winding-up the affairs and distributing the assets of the company instead of the liquidator appointed by the company.
- (4) To consider and if thought fit, appoint a committee of inspection.

Dated at Perth this 19th day of August, 1974.

J. C. BINGHAM, Liquidator.

(Binder, Hamlyn & Co., Chartered Accountants, 12 St. George's Terrace, Perth, W.A. 6000.)

COMPANIES ACT, 1961-1973. (Section 272.)

N. J. Dixon Pty. Ltd. (in Liquidation).

Notice of Final Meeting.

NOTICE is hereby given that the final meeting of members and creditors of N. J. Dixon Pty. Ltd. (in Liquidation) will be held at the offices of Coopers & Lybrand, Chartered Accountants, Fifth Floor, 220 St. George's Terrace, Perth, on Tuesday the 24th day of September, 1974, at 11.30 a.m. for the purpose of receiving the liquidator's final account and report on the winding up.

Dated this 20th day of August, 1974.

M. A. LEVI, Liquidator.

COMPANIES ACT, 1961-1973. (Section 254(2).)

Seale & Stenhouse Pty. Ltd.

AT a general meeting of members of Seale & Stenhouse Pty. Ltd. duly convened and held on 15th August, 1974 the special resolution set out below was passed:—

That the company be wound up voluntarily by the distribution of the assets in cash or in specie and that Mr. Maurice Alexander Levi of Fifth Floor, 220 St. George's Terrace, Perth, W.A., be appointed Liquidator for the purpose of such winding up.

Dated this 20th day of August, 1974.

M. A. LEVI, Liquidator.

COMPANIES ACT, 1961-1973.

(Section 254(2).)

City Leaseholds Pty. Limited.

AT a general meeting of members of City Leaseholds Pty. Limited duly convened and held on 16th August, 1974, the special resolution set out below was passed—

That the company be wound up voluntarily and that Bruce Edward Owens, Chartered Accountant of 78 Northbourne Avenue, Canberra City, A.C.T. be and is hereby appointed liquidator for the purposes of such winding up.

Dated this 16th day of August, 1974.

B. E. OWENS, Liquidator.

COMPANIES ACT, 1961-1973.

(Section 272.)

Seale & Stenhouse Pty. Limited (in Liquidation).

Notice of Final Meeting.

NOTICE is hereby given that a final meeting of members of Seale & Stenhouse Pty. Limited (in Liquidation) will be held on Friday, 27th September, 1974 at 3 p.m. at the office of Coopers & Lybrand, Fifth Floor, 220 St. George's Terrace, Perth, W.A., for the purpose of receiving the liquidator's final account and report of the winding up.

Dated at Perth this 22nd day of August, 1974.

M. A. LEVI, Liquidator.

COMPANIES ACT, 1961-1973.

Seale & Stenhouse Pty. Limited (in Liquidation).

Notice to Creditors.

THE abovenamed company was placed in liquidation on 15th August, 1974. Creditors of the company are advised that the 13th September, 1974 has been fixed as the date by which claims must be submitted to—

M. A. Levi, Fifth Floor, 220 St. George's Terrace, Perth, W.A. 6000.

Dated this 22nd day of August, 1974.

M. A. LEVI, Liquidator.

TRUSTEES ACT, 1962.

Notice to Creditors and Claimants.

CREDITORS and other persons having claims (to which section 63 of the Trustees Act, 1962 relates) in respect of the estates of the undermentioned deceased persons are required by The Perpetual Executors Trustees and Agency Company (W.A.) Limited, of 89 St. George's Terrace, Perth to send particulars of their claims to the Company by the undermentioned date after which date the said Company may convey or distribute the assets having regard only to the claims of which the Company then has notice.

Claims for the following expire 27th September, 1974:—

- Gibson, Thomas, late of 38 Morgan Street, Shenton Park, Minister of Religion. Died 2nd, 3rd or 4th March, 1974.
- Hack, Beverley Roy, late of Unit 7, 7 Napier Street, Cottesloe but formerly of Cottesloe Hotel, Cottesloe, Retired Wool Buyer. Died 26th October, 1973.
- Holmes, William Henry, late of 47 Lilly Street, South Fremantle, Cake Baker. Died 19th May, 1974.
- Kean, Mary, late of 32 Parliament Place, West Perth, Spinster. Died 26th May, 1974.
- Waldie, William George, late of Unit 5, 30 Victoria Avenue, Claremont, but formerly of 18 Rothsay Crescent, Mount Lawley, Retired Company Director. Died 30th June, 1974.
- Warren Silvister Francis, late of 202 Carrington Street, Hilton Park, Pensioner. Died 4th March, 1974.

Dated at Perth this 20th day of August, 1974.
The Perpetual Executors Trustees and Agency Company (W.A.) Limited,

B. A. BUTCHER, Manager.

TRUSTEES ACT, 1962.

Notice to Creditors and Claimants.

CREDITORS and other persons having claims (to which section 63 of the Trustees Act relates) in respect of the estates of the undermentioned deceased persons are required to send particulars of their claims to me on or before the respective dates shown hereunder after which dates I may convey or distribute the assets, having regard only to the claims of which I then have notice.

Dated this 19th day of August, 1974.

A. E. MARSHALL, Public Trustee. 565 Hay Street, Perth.

Name; Address and Occupation; Date of Death; Last Date for Claims.

Barron, Kenneth Peter; formerly of 10 Coode Street, Mount Lawley, late of Claremont, Retired Labourer; 29/3/74; 7/10/74.

Batt, Loris Virginia; 35 Toorak Road, Rivervale, Divorcee; 26/7/74; 7/10/74.

Carmody, Lorien; Lily Creek, Kununurra, Spinster; 4/6/73; 23/9/74.

Castlehow, Ronald George; 141 Forrest Street, Boulder, Club Secretary; 5/6/74; 30/9/74.

Cooper, William Charles; 84 Johnson Street, Collie, Retired Civil Servant; 13/5/74; 30/9/74.

Craig, Francis Albert; 71 Park Street, Como, Retired Railway Officer; 17/7/74; 7/10/74.

Cumming, Colin Campbell; 43 Battle Street, Mosman Park, Retired Prospector; 8/6/74; 7/10/74.

Dobson, Leslie James Gilbert; 75 Swan Road, Attadale, Retired Storekeeper; 4/7/74; 7/10/74.

Godwin, Leonard; 117 Wood Street, Inglewood, Retired Storekeeper; 1/7/74; 7/10/74.

Greaves, Joseph; Swanbourne, Retired Farmer; 3/9/73; 23/9/74.

Harrop, John Gerard; 47 Commercial Road, Shenton Park, Retired P.M.G. Employee; 3/7/74; 7/10/74.

Hawkins, Kenneth James; 222 Healy Road, Hamilton Hill; Professional Fisherman; 2/4/74; 7/10/74.

Hoare, Muriel; Flat 13, 39 Angelo Street, South Perth, Widow; 29/6/74; 7/10/74.

Janes, Gladys Ida; 499 Fitzgerald Street, North Perth, Married Woman; 20/6/74; 7/10/74.

Jennings, Sylvia; Embleton Hospital, Widow; 4/5/74; 30/9/74.

Laine, Usko Johannes; 188 Shenton Street, Geraldton, Retired Fisherman; 4/5/74; 30/9/74.

Martin, Walter Roy; 127 Wittenoom Street, Collie, Retired W.A.G.R. Employee; 9/11/71; 30/9/74.

McGillivray, Fanny Maud; Gwenyfred Nursing Home, 62 Gwenyfred Road, South Perth, Widow; 19/7/74; 7/10/74.

Noble, Lorna; 27 Simpson Street, Geraldton, Married Woman; 23/4/73; 30/9/74.

Portsmouth, Benjamin Charles William; 7 Westfield Street, Maddington, Retired Salesman; 18/7/74; 7/10/74.

Rodgers, Emily Keziah; 99 Mackie Street, Victoria Park, Widow; 23/7/74; 7/10/74.

Shields, Michael; 15 Lawrence Avenue, West Perth, Retired W.A.G.R. Employee; 18/1/74; 23/9/74.

Stevenson, George; 104 Astley Street, Gosnells, Pensioner; 31/7/74; 7/10/74.

Stuart-Robertson, Mary Frayne (also known as Stuart, Mary; also known as Robertson, Mary); Flat 7, 130 Mounts Bay Road, Perth, Widow; 8/7/74; 7/10/74.

Tracey, David Francis; Flat A1, Newman Drive, Newman, Shovel Operator; 29/5/74; 30/9/74.

Weir, William Wallace; formerly of "Aldon Court", Unit 3, 18 Kintail Road, Applecross, late of Royal Perth Hospital, Retired Public Servant; 5/8/74; 7/10/74. Whitehead, Richard; 188 Anzac Road, Shenton Park, Retired Shop Assistant; 29/7/74; 7/10/74.

Whitford, Norah Helen; 3 Dixon Road, Kalamunda, Married Woman; 24/7/74; 30/9/74.

BANKRUPTCY ACT, 1966-1970. Part X.

In the Supreme Court of Western Australia Exercising Federal Jurisdiction in Bankruptcy.

Bankruptcy District of the State of Western Australia.

No. 70 of 1973, Part X.

Re Lawrence Alwyn Hall previously trading with another as Kewdale Transport Pool Pty. Ltd.

Notice of Intention to Declare a First Dividend. NOTICE is hereby given that as Trustees of the property of the abovenamed Debtor, we, Ronald Wyndham Brown and Ross Stewart Norgard, Chartered Accountants, 16th Floor, 37 St. George's Terrace, Perth, intend to declare a First Dividend in this matter. Creditors must prove their debts by the 30th August, 1974.

Dated at Perth this ninth day of August, 1974. R. W. BROWN & R. S. NORGARD, Joint Trustees.

(Hungerfords, Garland Brown & Co., Chartered Accountants, 16th Floor, T. & G. Building, 37 St. George's Terrace, Perth, W.A. 6000.)

REPORT OF THE HONORARY ROYAL COMMISSION OF INQUIRY INTO THE TREATMENT OF ALCOHOL AND DRUG DEPENDENTS IN WESTERN AUSTRALIA, 1973.

(Hon. R. J. L. Williams, M. L. C., Chairman.)

Prices-

Counter Sales-\$1.50 Mailed-\$1.70

DIGEST OF WESTERN AUSTRALIAN INDUSTRIAL GAZETTES

Volumes 1 to 10-1921-1930

Prices-

Counter Sales—\$5.00 Mailed (Aust. wide)—\$5.30

Page
Agriculture, Department of 3168-87 Albany Port Authority 3152 Appointments 3120, 3121-3, 3189
Bankruptcy Act 3196 Bullding Societies Act 3129 Bunbury Port Authority 3155 Bush Fires Act 3143-5
Chief Secretary's Department 3113, 3125 Child Welfare Act 3115-6 Commissioners for Declarations 3124 Community Welfare 315-6 Companies Act 3193-5 Constitution Act 3163 Country Areas Water Supply Act 318-9 Country Towns Sewerage Act 3119 Crown Law Department 3124
Dairy Industry Act—Milk Prices 3168-87 Deceased Persons' Estates 3195-6
Education Act Amendment Act (No. 3), 1972—Day of Coming into Operation 3115 Education Department 3115 Electoral 3187 Esperance Port Authority 3152
Fire Brigades Act 3125 Fisheries 3129-32 Forestry 3118, 3142-3
Harbour and Light Department 3113 Health Department 3116, 3125-6, 3127-8 Hospitals Act 3126-7
Indecent Publications Act 3125 Industrial Development (Resumption of Land) Act 3136 Industrial Arbitration Act 3167
Justices of the Peace
Labour, Department of 3114, 3167 Land Acquistions 3153 Land Agents Act 3121 Land Titles 3132 Lands Department 3113-4, 3115, 3116-8, 3132-42 Local Government Department 3119-20, 3156-67 Municipal By-laws 3166-7
Main Roads 3154-5 Marketing of Lamb Act 3168 Marketing of Potatoes Act 3187 Medical Department 3126-8 Metropolitan Region Planning 3148-50 Metropolitan Water Supply, etc. 3120, 3155-6 Mines Department 3190-3 Motor Vehicle, Department of 3128 Municipalities 3119-20, 3156-67
Notices of Intention to Resume Land
Orders in Council 3115-20, 3152
Parks and Reserves Act—By-laws 3136 Poisons Act 3116, 3125 Premier's Department 3120 Committee of Inquiry 3120 Prisons Act 3113 Proclamations 3113-5 Public and Bank Holidays Act 314-5 Public Service Board 3121-4 Public Service Holidays 3123 Public Trustee 3195-6 Public Works Department 3118-9, 3150-3, 3155
Railways
Shipping and Pilotage Act 3152
Tender Board 3188 Tenders Accepted 3188 Tenders for Government Printing 3189 Tenders Invited 3150-1, 3188 Tourist Act 3167 Town Planning 3145-8 Traffic Act—By-laws 3128 Transfer of Land Act 3132 Trustees Act 3195-6
Vermin Act
Water Boards Act

CONTENTS.