

Chavernmen Bazette

OF

WESTERN AUSTRALIA

(Published by Authority at 3.30 p.m.)

No. 44]

PERTH: FRIDAY, 11th JULY

[1975

Land Act, 1933-1972.

PROCLAMATION

WESTERN AUSTRALIA, By His Excellency Commodore James Maxwell Ramsay, Commander of the Most Excellent Order of the British Empire, Distinguished Service Cross, Lieutenant Governor and Administrator, and Administrator, Lieutenant Governor and Administrator in and over the State of Western Australia and its Dependencies in the Commonwealth of Australia.

Corres. 2137/97 V.2.

WHEREAS by section 31 of the Land Act, 1933-1972, the Governor may by Proclamation and sub-ject to such conditions as may be expressed therein, ject to such conditions as may be expressed therein, classify as of Class A any lands of the Crown reserved to Her Majesty for any of the purposes specified in the said section; and whereas it is deemed expedient that Reserve No. 8581 for the purpose of "Zoological Gardens" as described hereunder, should be classified as of Class A: Now, therefore I, the Lieutenant Governor and Administrator with the advice of Executive Council ministrator with the advice of Executive Council do by this my Proclamation classify as of Class A the land described hereunder.

Given under my hand and the Public Seal of the said State, at Perth, this 2nd day of July, 1975.

By His Excellency's Command,

K. A. RIDGE, Minister for Lands.

GOD SAVE THE QUEEN !!!

Schedule.

Perth Suburban lot 438 containing an area of 5 564 square metres.

(Plan: P236-4. (Labouchere Road, South Perth).)

Land Act, 1933-1972.

PROCLAMATION

WESTERN AUSTRALIA, By His Excellency Commodore James Maxwell Ramsay, Commander of the Most Excellent Order of the British Empire, Distinguished Service Cross, Lieutenant Governor and Administrator.

IL.S.1

By His Excellency Commodore James Maxwell Ramsay, Commander of the Most Excellent Order of the British Empire, Distinguished Service Cross, Lieutenant Governor and Administrator in and over the State of Western Australia and its Dependences in the Commonwealth of Australia.

Corres. 2137/97 V.2.

WHEREAS by section 31 of the Land Act, 1933-1972, the Governor may by Proclamation and subject to such conditions as may be expressed therein, classify as of Class A any lands of the Crown reserved to Her Majesty for any of the purposes specified in the said section; and whereas it is deemed expedient that Reserve No. 22503 for the purpose of "Zoological Gardens" as described hereunder, should be classified as of Class A: Now, therefore I, the Lieutenant Governor and Administrator with the advice of Executive Council do by this my Proplemation classify as of Class A. do by this my Proclamation classify as of Class A the lands described hereunder.

Given under my hand and the Public Seal of the said State, at Perth, this 2nd day of July, 1975.

By His Excellency's Command,

K. A. RIDGE, Minister for Lands.

GOD SAVE THE QUEEN !!!

Schedule.

Perth Suburban lots 108, 121, 122, 326 to 330 inclusive containing a total area of 17.3256 hectares.

(Plan P236-4, (Mill Point Road, South Perth).)

Land Act, 1933-1972. PROCLAMATION

WESTERN AUSTRALIA, By His Excellency Commodore James Maxwell
To Wit:
J. M. RAMSAY,
Lieutenant Governor
and Administrator.
and Administrator.
[L.S.]

Corres. 1478/72.

WHEREAS by section 31 of the Land Act, 1933-1972, the Governor may by Proclamation and subject to such conditions as my be expressed therein, classify as of Class A any lands of the Crown reserved to Her Majesty for any of the purposes specified in the said section; and whereas it is deemed expedient that Reserve No. 33466 for the purpose of "Conservation of Flora and Fauna" should be classified as of Class A: Now, therefore I, the Lieutenant Governor and Administrator with the advice of Executive Council do by this my Proclamation classify as of Class A the lands described hereunder.

Given under my hand and the Public Seal of the said State, at Perth, this 2nd day of July, 1975.

By His Excellency's Command,

K. A. RIDGE, Minister for Lands.

GOD SAVE THE QUEEN !!!

Schedule.

The areas distinguished as Victoria Locations 11111 and 11112 as coloured red on Lands and Surveys Miscellaneous Plan 620 containing a total area of about 5131 hectares.

(Plans 156/80; 161/80.)

Land Act, 1933-1972. PROCLAMATION

(Resumption.)

WESTERN AUSTRALIA, By His Excellency Commodore James Maxwell To Wit:
J. M. RAMSAY,
Lieutenant Governor and Administrator.
and Administrator.
[L.S.1]

By His Excellency Commodore James Maxwell from the Most Excellent Order of the British Empire, Distinguished Service Cross, Lleutenant Governor and Administrator In and over the State of Western Australia and its Dependencies in the Commonwealth of Australia.

Corres. 1393/68.

WHEREAS by section 109 of the Land Act, 1933-WHEREAS by section 109 of the Land Act, 1933-1972, the Governor may resume, for any purpose as in the public interest he may think fit, any portion of land held as a Pastoral Lease; and whereas it is deemed expedient that the portion of Pastoral Leases 3114/671 and 3114/974 described in the schedule hereto should be resumed for the purpose of read. Now therefore I the for the purpose of road: Now therefore, I the Lieutenant Governor and Administrator with the advice and consent of the Executive Council do by this my proclamation resume portion of Pas-toral Leases 3114/671 and 3114/974 for the purpose aforesaid.

Given under my hand and the Public Seal of the said State at Perth, this 2nd day of July, 1975.

By His Excellency's Command,

K. A. RIDGE. Minister for Lands.

GOD SAVE THE QUEEN !!!

Schedule.

- of Pastoral Lease (1) That portion 3114/671 containing about 10 hectares as delineated and coloured red on Miscellaneous Plan 470.
- That portion of Pastoral Lease No. 3114/974 containing about 122 hectares as (2) That delineated and coloured red on Miscellaneous Plan 470.

(Public Plan-Mt. Bruce 1:250 000.)

AT a meeting of the Executive Council held in the Executive Council Chambers, at Perth on the twenty-first day of May, 1975, the following Order in Council was authorised to be issued:—

Constitution Act. 1889-1970. ORDER IN COUNCIL.

WHEREAS section 74 of the Constitution Act, 1889-1970 provides, inter alia, that the Governor in Council may vest in heads of departments, or other officers or persons within the State, power to make minor appointments to public offices under the Government of the State: Now therefore, His Excellency the Lieutenant Governor acting with the advice and consent of the Executive Council hereby vests in Bernard Kenneth Bowen, Director, Department of Fisheries and Wildlife and in any person temporarily appointed to perform the normal duties of the said Bernard Kenneth Bowen during his absence or incapacity, the power to make appointments in respect of the Department specified in Column 1 of the Schedule hereto, of employees in the categories specified respectively in Column 2 of the Schedule hereto in relation to those Departments on such terms and conditions of the section tions as are contained from time to time in the award specified respectively in Column 3 of the Schedule hereto in relation to those categories of employees.

R. D. DAVIES. Clerk of the Council.

	Schedule.	
Column 1	Column 2	Column 3
	Category of	Award or
Department	Employee	Agreement
Fisheries and	Labourers	AWU Government
Wildlife		Construction and
		Maintenance
		Award
	Rangers	National Parks Award
	Drivers	Transport Workers' (Govt.) Award
	Tea Attendants	Cafeteria, Catering and Tea
		Atendants
		Award
	Cleaners	Cleaners and
	Caretakers	Caretakers
		(Govt.)
		Award

AT a meeting of the Executive Council held in the Executive Council Chambers, at Perth, on the 2nd July, 1975, the following Orders in Council were authorised to be issued:

> Health Act, 1911-1975. ORDER IN COUNCIL.

P.H.D. 98/75; Ex. Co. 1721.

WHEREAS in accordance with section 60 of the Health Act, 1911-1975, His Excellency the Governor has received details of a plan for the installation of a sewer within the townsite of Dalwallinu, and is satisfied that the scheme is formulated in and is satisfied that the scheme is formulated in accordance with the provisions of the Health Act, 1911-1975 and that the cost and provisions for repayment justify the undertaking, and that the works, if carried out in the manner designed, will be of benefit to that portion of the district which the works are intended to serve: Now, therefore, His Excellency the Lieutenant Governor and Administrator, by and with the advice and and Administrator, by and with the advice and consent of the Executive Council, doth hereby order that the Shire of Dalwallinu, being the local authority for the district, be empowered to undertake the construction of the said works.

Approved by His Excellency the Lieutenant Governor and Administrator in Executive Council this 2nd day of July, 1975.

R. D. DAVIES, Clerk of the Council.

Local Government Act, 1960-1975.

ORDER IN COUNCIL.

WHEREAS by section 288 of the Local Government Act, 1960-1975, it shall be lawful for the Governor, on request by a Council of a Municipal District, by Order published in the Government Gazette to declare any lands reserved or acquired for use by the public or used by the public as a street, way, public place, bridge or thoroughfare, under the care, control, and management of the Council, or lands comprised in a private street, constructed and maintained to the satisfaction of the Council, or lands comprised in a private street of which the public has had uninterrupted use for a period of not less than ten years, as a public street and if the Council thinks fit, that the Governor shall declare the width of the carriageway and footpaths of the public street; and whereas the Council mentioned in the schedule hereto has requested that certain lands named and described in the schedule hereunder, which have been reserved for streets within the said Council, be declared public streets: Now, therefore, His Excellency the Lieutenant Governor and Administrator, by and with the advice and consent of the Executive Council, doth hereby declare the said lands to be public streets, and such land shall, from the date of this Order, be absolutely dedicated to the public as streets within the meaning of any law now or hereafter in force

R. D. DAVIES, Clerk of the Council.

Schedule.

Shire of West Pilbara.

L. & S. Corres. 1393/68.—Road No. 14619 (Extension). A strip of land 100.58 metres wide leaving the terminus of the present road within Pastoral Lease 3114/671 and extending as shown on Lands and Surveys Miscellaneous Plan 470, northward through the said Pastoral Lease and Crown land, Lease 3116/3467, Crown land and lease 3114/974 to the western side of the Tom Price-Dampier Railway within the lastmentioned lease. (Public Plan Mt. Bruce 1:250000.)

Land Act, 1933-1972. ORDERS IN COUNCIL.

WHEREAS by section 33 of the Land Act, 1933-1972, it is made lawful for the Governor to direct that any Reserve shall vest in and be held by any Municipality, Body Corporate, or other person or persons to be named in the order in trust for the like or other public purposes to be specified in such order; and whereas it is deemed expedient as follows:—

Corres. 11927/05.—That Reserve No. 10163 should vest in and be held by the Shire of West Pilbara in trust for the purpose of "Shire Office Site".

Corres. 12326/11.—That Reserve No. 13880 should vest in and be held by the Shire of West Pilbara in trust for the purpose of "Shire Purposes and Camping".

Corres. 4397/99 V.2.—That Reserve No. 15195 should vest in and be held by the Shire of Collie in trust for the purpose of "Recreation and Parking".

Corres. 4662/25.—That Reserve No. 19059 should vest in and be held by the Shire of West Pilbara in trust for the purpose of "Sanitary Site".

Corres. 9272/97.—That Reserve No. 21999 should vest in and be held by the Shire of West Pilbara in trust for the purpose of "Recreation (Tennis Courts)".

Corres. 5783/52.—That Class "A" Reserve No. 23756 should vest in and be held by The Western Australian Wild Life Authority in trust for the purpose of "Conservation of Flora and Fauna".

Corres. 4605/53.—That Reserve No. 23865 should vest in and be held by the Shire of West Pilbara in trust for the purpose of "Park and Recreation".

Corres. 4606/53.—That Reserve No. 23866 should vest in and be held by the Shire of West Pilbara in trust for the purpose of "Shire Purposes".

Corres. 2048/55.—That Reserve No. 24239 should vest in and be held by the Shire of West Pilbara in trust for the purpose of "Recreation (Children's Playground)".

Corres. 4414/55.—That Reserve No. 24405 should vest in and be held by the Shire of West Pilbara in trust for the purpose of "Recreation and Caravan Park".

Corres. 4662/25.—That Reserve No. 24685 should vest in and be held by the Shire of West Pilbara in trust for the purpose of "Refuse and Sanitary Site"

Corres. 3356/57.—That Reserve No. 24858 should vest in and be held by the Shire of West Pilbara in trust for the purpose of "Shire Purposes".

Corres. 452/60 That Reserve No. 25793 should vest in and be held by the Shire of West Pilbara in trust for the purpose of "Park".

Corres. 1452/58.—That Reserve No. 26089 should vest in and be held by the Shire of West Pilbara in trust for the purpose of "Municipal Purposes".

Corres. 2332/63.—That Reserve No. 27373 should vest in and be held by the Shire of West Pilbara in trust for the purpose of a "Site for a Gun Club and Club Premises".

Corres. 2894/68.—That Reserve No. 29544 should vest in and be held by the Shire of Mundaring in trust for the purpose of "Public Recreation".

Corres. 3136/69.—That Reserve No. 30567 should vest in and be held by the Town of Gosnells in trust for the purpose of "Kindergarten Site".

Corres, 2345/70.—That Reserve No. 32812 should vest in and be held by the Metropolitan Water Supply, Sewerage and Drainage Board in trust for the purpose of "Drain".

Corres. 2335/74.—That Reserve No. 33009 should vest in and be held by the Shire of Wanneroo in trust for the purpose of "Public Recreation".

Corres. 1394/74.—That Reserve No. 33010 should vest in and be held by the Shire of Wanneroo in trust for the purpose of "Public Recreation".

Corres. 3663/70.—That Reserve No. 33022 should vest in and be held by the Shire of Wanneroo in trust for the purpose of "Public Recreation".

Corres. 567/73.—That Reserve No. 33065 should vest in and be held by the Shire of Wanneroo in trust for the purpose of "Public Recreation".

Corres. 2649/72.—That Reserve No. 33069 should vest in and be held by the Shire of Wanneroo in trust for the purpose of "Public Recreation".

Corres. 3303/73.—That Reserve No. 33070 should vest in and be held by the Shire of Wanneroo in trust for the purpose of "Public Recreation".

Corres. 2430/64.—That Reserve No. 33080 should vest in and be held by the Shire of Wanneroo in trust for the purpose of "Public Recreation".

Corres. 7528/96.—That Reserve No. 33096 should vest in and be held by the Shire of Irwin in trust for the purpose of "Recreation (Arts, Crafts, and Youth Activities) and Tourist Information Centre".

Corres. 1283/74.—That Reserve No. 33111 should vest in and be held by the Shire of Wanneroo in trust for the purpose of "Public Recreation".

Corres. 763/72.—That Reserve No. 33179 should vest in and be held by the Metropolitan Water Supply, Sewerage and Drainage Board in trust for the purpose of "Drain".

Corres. 968/72.—That Reserve No. 33203 should vest in and be held by the Shire of Harvey in trust for the purpose of "Public Recreation".

Corres. 2590/74.—That Reserve No. 33299 should vest in and be held by the Shire of Rockingham in trust for the purpose of "Public Recreation".

Corres. 4422/74.—That Reserve No. 33455 should vest in and be held by The Western Australian Wild Life Authority in trust for the purpose of "Conservation of Flora and Fauna".

Corres. 1539/75.—That Reserve No. 33461 should vest in and be held by the Shire of Gnowangerup in trust for the purpose of "Recreation".

Corres. 3136/73.—That Reserve No. 33462 should vest in and be held by the Metropolitan Water Supply, Sewerage and Drainage Board in trust for the purpose of "Sewerage."

Corres. 1478/72.—That Class "A" Reserve No. 33466 should vest in and be held by The Western Australian Wild Life Authority in trust for the purpose of "Conservation of Flora and Fauna".

Corres. 2277/72.—That Reserve No. 33474 should vest in and be held by the Shire of Exmouth in trust for the purpose of "Protection of Buildings and Use of Youth Organisations".

Corres. 1478/72.—That Reserve No. 33475 should vest in and be held by The Western Australian Wild Life Authority in trust for the purpose of "Conservation of Flora and Fauna".

Corres. 1798/70.—That Reserve No. 33479 should vest in and be held by the Minister for Works in trust for the purpose of "Community Health Purposes".

Corres. 1768/74.—That Reserve No. 33484 should vest in and be held by the Metropolitan Water Supply, Sewerage and Drainage Board in trust for the purpose of "Sewerage Pumping Station".

Corres. 1485/74.—That Reserve No. 33490 should vest in and be held by the Minister of Water Supply, Sewerage and Drainage in trust for the purpose of Drainage.

Corres. 2427/73.—That Reserve No. 33511 should vest in and be held by the Town of Mosman Park in trust for the purpose of "Drainage".

Corres. 3359/73.—That Reserve No. 33512 should vest in and be held by the Shire of Exmouth in trust for the purpose of "Gravel".

Corres. 1563/73.—That Reserve Nos. 33513, 33514 and 33515 should vest in and be held by the Minister of Water Supply, Sewerage and Drainage in trust for the purpose of "Bore Site".

Now, therefore, His Excellency the Lieutenant Governor and Administrator, by and with the advice and consent of the Executive Council, doth hereby direct that the beforementioned Reserves shall vest in and be held by the abovementioned bodies, in trust for the purposes aforesaid, subject nevertheless to the powers reserved to him by section 37 of the said Act.

R. D. DAVIES, Clerk of the Council.

Land Act, 1933-1972.

ORDER IN COUNCIL.

Corres. 2434/84, V3.

WHEREAS by section 34 of the Land Act, 1933-1972, it is made lawful for the Governor, by Order in Council, without issuing any deed of grant, to place any Reserve under the control of any Municipality, Road Board, or other person or persons, as a Board of Management, and to empower such Board to make, repeal, and alter bylaws for the control and management of such Reserves, and prescribe fees for depasturing thereon or other use thereof, and for other purposes, such by-laws to be approved by the Governor and published in the Government Gazette; and whereas it is deemed expedient that Reserve No. 19291 for Common at Onslow should be placed under the control of the Shire of West Pilbara as a Board of Management: Now, therefore, His Excellency the Lieutenant Governor and Administrator by and with the advice and consent of the Executive Council, doth hereby place the beforementioned Reserve under the control of the Shire of West Pilbara as a Board of Management, and doth empower such Board to make, repeal, or alter by-laws for the control and management of the said Reserve; for prescribing fees for depasturing thereon or other use thereof; for directing the manner in which such fees shall be imposed, paid, collected, and disposed of, and to impose penalties not exceeding in any case \$10 for any breach thereof, and \$4 a day for a continuing breach, but not more than \$40 in the aggregate.

R. D. DAVIES, Clerk of the Council. Land Act, 1933-1972. ORDERS IN COUNCIL.

WHEREAS by section 33 of the Land Act, 1933-1972, it is made lawful for the Governor to direct that any Reserve shall vest in and be held by any Municipality, Body Corporate, or other person or persons to be named in the Order, in trust for any of the purposes set forth in Section 29 of the said Act, or for the like or other public purposes to be specified in such Order and with power of subleasing; and whereas it is deemed expedient, as follows:—

Corres. 4604/53.—That Reserve No. 23864 should vest in and be held by the Shire of West Pilbara in trust for the purpose of "Sports Ground, Racecourse and Caravan Park".

Corres, 1341/59.—That Reserve No. 25551 should vest in and be held by the Shire of Albany in trust for the purpose of "Recreation".

Corres. 2511/33.—That Reserve No. 33493 should vest in and be held by the Shire of Armadale-Kelmscott in trust for the purpose of "Hallsite (Scouts)".

Corres. 1656/72.—That Reserve No. 33497 should vest in and be held by the Shire of Port Hedland in trust for the purpose of "Go Kart Racing Club Site".

Corres. 1614/73.—That Reserve No. 33502 should vest in and be held by the Shire of Halls Creek in trust for the purpose of "Small Bore Rifle Range".

Corres. 2234/73.—That Reserve No. 33518 should vest in and be held by the Shire of Roebourne in trust for the purpose of "Club and Club Premises Site".

Now, therefore, His Excellency the Lieutenant Governor and Administrator, by and with the advice and consent of the Executive Council, doth hereby direct that the beforementioned Reserves shall vest in and be held by the abovementioned bodies, in trust for the purposes aforesaid, with power to the said bodies, subject to the approval in writing of the Minister for Lands being first obtained, to lease the whole or any portion of the said Reserves for any term not exceeding 21 years from the date of the lease subject nevertheless to the powers reserved to him by section 37 of the said Act.

R. D. DAVIES, Clerk of the Council.

Land Act, 1933-1972.

ORDERS IN COUNCIL.

WHEREAS by section 33 of the Land Act, 1933-1972, it is made lawful for the Governor to direct that any Reserve shall vest in and be held by any Municipality, Body Corporate, or other person or persons to be named in the Order, in trust for any of the purposes set forth in section 29 of the said Act, or for the like or other public purposes to be specified in such Order and with power of sub-leasing; and whereas it is deemed expedient, as follows:—

Corres. 105/16 V.2.—That Reserve No. 16833 should vest in and be held by the Aboriginal Lands Trust in trust for the purpose of "Use and Benefit of Aborigines".

Corres. 1498/61.—That Reserve No. 27280 should vest in and be held by the Minister for Works in trust for the purpose of "Public Buildings".

Now, therefore, His Excellency the Lieutenant Governor and Administrator, by and with the advice and consent of the Executive Council, doth hereby direct that the beforementioned Reserves shall vest in and be held by the abovementioned bodies in trust for the purposes aforesaid, with power to the said bodies to lease the whole or any portion of the said Reserve for any term subject nevertheless to the powers reserved to him by section 37 of the said Act.

R. D. DAVIES, Clerk of the Council.

Land Act, 1933-1972. ORDERS IN COUNCIL.

WHEREAS by section 33 of the Land Act, 1933-1972, it is, inter alia, made lawful for the Governor by Order in Council to direct that any land reserved pursuant to the provisions of this Act shall be granted in fee simple to any person (as defined in the said section) subject to the condition that the person shall not lease or mortgage the whole or any part of the land without the consent of the Governor and subject to such other conditions and limitations as the Governor shall deem necessary to ensure that the land is used for the purpose for which the land is reserved as aforesaid; and whereas it is deemed expedient as follows:—

Corres. 1137/24.—That Reserve No. 30832 (Kalgoorlie lots 2975 and 3585) should be granted in fee simple to the Little Sisters of the Poor Western Australia Incorporated to be held in trust for the purpose of "Day Centre for Aboriginals".

Corres. 118/69.—That Reserve No. 33485 should be granted in fee simple to The Federation of Western Australian Police and Citizens Youth Clubs (Inc.) to be held in trust for the purpose of "Extension to Youth Centre".

Corres. 1687/72.—That Reserve 33503 (Kent Location 2007) should be granted in fee simple to the Boxwood Hill Golf Course Incorporated to be held in trust for the purpose of "Recreation, Golf Course".

Now, therefore, His Excellency the Lieutenant Governor and Administrator by and with the advice and consent of the Executive Council, doth hereby direct that the beforementioned reserves shall be granted in fee simple to the abovementioned bodies, to be held in trust for the purposes aforesaid, subject to the condition that the land shall not be leased or mortgaged in whole or in part without the consent of the Governor.

R. D. DAVIES, Clerk of the Council.

Local Government Act, 1960-1973. ORDERS IN COUNCIL.

WHEREAS by section 288 of the Local Government Act, 1960-1973, it shall be lawful for the Governor, on request by a Council of a Muncipal District, by Order published in the Government Gazette to declare any lands reserved or acquired for use by the public or used by the public as a street, way, public place, bridge or thoroughfare, under the care, control, and management of the Council, or lands comprised in a private street, constructed and maintained to the satisfaction of the Council, or lands comprised in a private street of which the public has had uninterrupted use for a period of not less than ten years, as a public street and if the Council thinks fit, that the Governor shall declare the width of the carriageway and footpaths of the public street; and whereas the Councils mentioned in the schedule hereto have requested that certain lands named and described in the said schedule, which have been reserved for streets within the said Councils, be declared public streets: Now, therefore, His Excellency the Lieutenant Governor and Administrator, by and with the advice and consent of the Executive Council, doth hereby declare the said lands to be public streets, and such land shall, from the date of this Order, be absolutely dedicated to the public as streets within the meaning of any law now or hereafter in force.

> R. D. DAVIES. Clerk of the Council.

Schedule.

City of Stirling.

L. & S. Corres. 1173/75 (R4732).

Road No. 4231 (Alexander Drive—Widenings of part): Those truncations abutting Lots 1569 and 1593 and 1399 and 1400 as shown coloured brown on Land Titles Office Plans 4873 and 4468 respectively. (Public Plan P188-4).

L & S. Corres. 3168/70 (R4745).

Road No. 15414 (Beach Road): A strip of land 50.29 metres wide, widening at its commencement, commencing on the western side of Road No. 7354 on the eastern boundaries of Lots 83 and 84 of Swan Location I and extending as shown coloured green on Land Titles Office Plan 10702 generally westward through the said lots and lots 79, 49, 44, 7 and 8 all of Location I, through Location 1315 and along the northeastern boundaries of Lots 386, 442, 441, 440, 439 and part of Lot 433 of Swan Location 1315 (Land Titles Office Plan 10031) to terminate at a point 125.85 metres, northwestwards of the northeastern corner of Lot 386 on the last mentioned plan. (Public Plan P91-4, P107-4 and P108-4).

Town of Bunbury.

L. & S Corres. 1324/74 (R4730).

Road No. 15329 (Widening of part): That portion of Lot 29 of Leschenault Location 26 as shown coloured brown on Land Titles Office Diagram 13339. (Public Plan B101-4).

Town of Geraldton.

L. & S. Corres. 2683/65 (R4683).

Road No. 13452 (i) (Extension): A strip 10.06 metres wide leaving the northwestern terminus of the present road at the southwestern corner of Lot 21 of Geraldton Town Lot 603 (Land Titles Office Diagram 26737) and extending as shown coloured brown and marked "R.O.W." on the said Diagram, northwestward along the southwestern boundary of the said lot and through Geraldton Town Lot 603, being the subject of C/T 1314/976, to the western boundary of the last mentioned lot.

(ii) (Widening of part): That portion of Geraldton Town Lot 604 as shown coloured brown and marked "R.O.W." on Land Titles Office Diagram 11969. (Public Plan G20-4).

Shire of Belmont

L. & S. Corres. 4304/74 (R4731).

Road No. 15407 (Wheatley Street): A strip of land 20.12 metres wide, widening at its commencement and terminus, commencing at the northeastern corner of Lot 55 of Canning Location 2 (Land Titles Office Plan 8844) on the northwestern side of Road No. 9038 and extending as shown coloured pink and brown and marked "R.O.W." on the said Plan and Diagrams 34296, 32771 and 45896, northwestwards and westwards along the northeastern and northern boundaries of the said lot and the northern boundaries of Lots 54, 53, 52 to and along the northern boundaries of Lots 64, 65 and 45 to the southeastern side of Road No. 12591. (Public Plan P238-4).

Shire of Kalamunda.

L. & S. Corres. 230/69 (MR 1003) M.R.D. 181/68. Road No. 15397 (Maida Vale Road): A strip of land 20.12 metres wide commencing on the southern side of Road No. 2484 on the northern boundaries of Lots 1 and 2 of Swan Location 2776 (Land Titles Office Diagram 17430) and extending southerly as delineated and coloured dark brown on Original Plan 11891 through the said lots and lot 4 on the said Land Titles Office Diagram, and Lots 485, 486, 21, 553 and 552 of Swan Location 28 (Land Titles Office Plans 4684, 9254 and Diagram 31928) to the northwestern boundary of Lot 551 of the last mentioned location. (Public Plan P208-4 and P224-4).

Forests Act, 1918. ORDER IN COUNCIL.

F.D. 490/72; L. & S. 1550/74.

WHEREAS by the Forests Act, 1918, it is provided that a dedication under the said Act of Crown Land as a State Forest may be revoked in whole or in part in the following manner—

- (a) The Governor shall cause to be laid on the Table of each House of Parliament a proposal for such revocation.
- (b) After such proposal has been laid before Parliament the Governor, on a resolution being passed by both Houses that such

proposal be carried out, shall by Order in Council revoke such dedication.

And whereas His Excellency the Lieutenant Governor and Administrator did cause to be laid on the Table of each House of Parliament, his proposal dated the seventeenth day of October, 1974, for the revocation in part of the dedication of Crown Lands as State Forest; and whereas after such proposal had been laid before Parliament a resolution was passed by both Houses that such proposal should be carried out: Now, therefore, His Excellency the Lieutenant Governor and Administrator with the advice and consent of the Executive Council doth hereby revoke in part the dedication of Crown Land as State Forest No. 65 described in the schedule hereto.

R. D. DAVIES, Clerk of the Council.

Schedule.

State Forest No. 65—Swan Location 9204 on L. & S. Plan 1A/40.

Forests Act, 1918. ORDER IN COUNCIL.

F.D. 460/72; L. & S. 2922/74.

WHEREAS by the Forests Act, 1918, it is provided that a dedication under the said Act of Crown Land as a State Forest may be revoked in whole or in part in the following manner—

- (a) The Governor shall cause to be laid on the Table of each House of Parliament a proposal for such revocation.
- (b) After such proposal has been laid before Parliament the Governor, on a resolution being passed by both Houses that such proposal be carried out, shall by Order in Council revoke such dedication.

And whereas His Excellency the Lieutenant Governor and Administrator did cause to be laid on the Table of each House of Parliament, his proposal dated the seventeenth day of October, 1974, for the revocation in part of the dedication of Crown Lands as State Forest; and whereas after such proposal had been laid before Parliament a resolution was passed by both Houses that such proposal should be carried out: Now, therefore, His Excellency the Lieutenant Governor and Administrator with the advice and consent of the Executive Council doth hereby revoke in part the dedication of Crown Land as State Forest No. 36 described in the schedule hereto.

R. D. DAVIES, Clerk of the Council.

Schedule.

State Forest No. 36—An area of approximately 4.4 hectares, situated about 8.4 kilometres southwest of Manjimup Townsite. Bounded by lines commencing at the southwestern corner of Nelson Location 9698 and extending northeasterly 232 metres along the southeastern boundary of that location; thence 155 degrees 192 metres; thence 245 degrees 232 metres and thence 335 degrees 192 metres to the starting point.

On Plan 442B/40 E1.

Forests Act, 1918. ORDER IN COUNCIL.

Forests File 1445/32; Lands and Surveys File 2552/32.

WHEREAS by the Forests Act, 1918 it is provided that the Governor may by Order in Council declare any Crown lands as Timber Reserve within the meaning and for the purposes of that Act or may revoke in whole or part any such reservation: Now, therefore His Excellency the Lieutenant Governor and Administrator with the advice and consent of

the Executive Council doth hereby partially revoke Timber Reserve No. 97 /25 by excising therefrom the area described in the schedule hereunder.

R. D. DAVIES, Clerk of the Council.

Schedule.

All that portion extending south from a line in prolongation eastward of the southern boundary of Nelson Location 13046 to the northern side of Graphite Road (Road No. 12368). (Public Plan 439C/40 E4.)

Forests Act, 1918. ORDER IN COUNCIL.

Forests File 129/75; Lands File 859/07 V.2. WHEREAS by the Forests Act, 1918, it is provided that the Governor may by Order in Council declare any Crown Lands as Timber Reserves within the meaning and for the purposes of that Act: Now, therefore, His Excellency the Lieutenant Governor and Administrator with the advice and consent of the Executive Council doth hereby declare the area described in the schedule hereto shall be set apart as Timber Reserve No. 206/25 within the meaning

R. D. DAVIES, Clerk of the Council.

Schedule.

and for the purposes of the said Act.

All that portion of land bounded by lines starting from the southwestern corner of Nelson Location 2736 and extending easterly along the southern boundary of that location to a southwestern side of Road Number 5360; thence generally southeasterly along southwestern sides of that road to a point in prolongation southwesterly of the southeastern boundary of Location 8315; thence north-easterly to and generally northeasterly along southeastern boundaries of that location to the northwestern corner of Location 11346; thence southerly and easterly along boundaries of that location and onwards to the western boundary of Location 1695; thence southerly along that boundary and the western boundary of Location 1806 to the northern boundary of Location 1942; thence westerly along that boundary and onwards to and along the northern boundary of Location 2689 to a northern boundary of Jayes Road; thence generally westerly, generally southwesterly and again generally westerly along northern sides of that road to the southernmost southeastern corner of Location 8790; thence northerly and easterly along boundaries of that location to the southwestern corner of Location 8791; thence easterly, northerly and northwesterly along boundaries of that location to the northern corner of the lastmentioned location; thence northwesterly, northeasterly, northerly and westerly along boundaries of Location 8789 to an eastern boundary of Location 2314 and thence northerly along that boundary to the starting point.

Area: About 661.5447 hectares excluding Road Numbers 2070, 5360, 14912, and 14913.

(Public Plans 415D/40 A4, 438A/40 A1.)

Water Boards Act, 1904-1969.
Busselton Water Board.
ORDER IN COUNCIL.

P.W.W.S. 250/58.

WHEREAS by the Water Boards Act, 1904-1969, the Governor is empowered by Order in Council to constitute a Water Board for a Water Area constituted under the Act; and whereas by an Order in Council dated 5th January, 1951, the Governor did constitute the Busselton Water Board as defined in that Order in Council: Now, therefore, His Excellency the Lieutenant Governor and Administrator by and with the consent of the Execu-

tive Council doth hereby appoint Richard Campbell McBride to be a member of the Busselton Water Board under the Water Boards Act, 1904-1969, and subject to any amendment thereof for a term of three years as from 1st June, 1975.

R. D. DAVIES, Clerk of the Council.

Metropolitan Water Supply Sewerage and Drainage Act, 1909-1975.

Metropolitan Water Supply.

ORDER IN COUNCIL

M.W.B. 846839/75.

WHEREAS by The Metropolitan Water Supply, Sewerage and Drainage Act, 1909-1975, it is provided that, subject to the provisions of the Act, the Metropolitan Water Supply, Sewerage and Drainage Board shall, with the approval of the Lieutenant Governor and Administrator, have power to contruct provide and extend Water Works, Sewerage Works and Metropolitan Main Drainage Works, and whereas the preliminary requirements of the said Act have been complied with and plans sections and estimates in respect of the works hereinafter mentioned have been submitted to and approved by the Lieutenant Governor and Administrator in Council: Now therefore His Excellency the Lieutenant Governor and Administrator by and with the advice and consent of the Executive Council, does hereby empower the Metropolitan Water Supply, Sewerage and Drainage Board to undertake the construction of the following works under the said Act, namely:—

City of Perth—Perth Central—205 mm Main in Murray Street.

The construction of a two hundred and five millimetre water main about ninety five metres in length—complete with valves and all other necessary apparatus, and shown on plan M.W.B. 13147.

This Order in Council shall take effect from the 11th day of July, 1975.

R. D. DAVIES, Clerk of the Executive Council.

Metropolitan Water Supply Sewerage and Drainage Act, 1909-1975.

Metropolitan Sewerage.

ORDER IN COUNCIL

M.W.B. 682969/74.

WHEREAS by The Metropolitan Water Supply, Sewerage and Drainage Act, 1909-1975, it is provided that, subject to the provisions of the Act, the Metropolitan Water Supply, Sewerage and Drainage Board shall, with the approval of the Lieutenant Governor and Administrator, have power to contruct provide and extend Water Works, Sewerage Works and Metropolitan Main Drainage Works, and whereas the preliminary requirements of the said Act have been complied with and plans sections and estimates in respect of the works hereinafter mentioned have been submitted to and approved by the Lieutenant Governor and Administrator in Council: Now therefore His Excellency the Lieutenant Governor and Administrator by and with the advice and consent of the Executive Council, does hereby empower the Metropolitan Water Supply, Sewerage and Drainage Board to undertake the construction of the following works under the said Act, namely:—

Reticulation Area No. 17A Morley.

The construction of three hundred and five, two hundred and thirty, one hundred and fifty and one hundred millimetre diameter reticulation pipe sewers together with manholes and all other apparatus connected therewith, and shown on plan M.W.B. 13081A as amended.

This Order in Council shall take effect from the 11th day of July, 1975.

R. D. DAVIES, Clerk of the Executive Council. Metropolitan Water Supply Sewerage and Drainage Act, 1909-1975.

ORDER IN COUNCIL

M.W.B. 569731/71.

WHEREAS by The Metropolitan Water Supply, Sewerage and Drainage Act, 1909-1975, it is provided that, subject to the provisions of the Act, the Metropolitan Water Supply, Sewerage and Drainage Board shall, with the approval of the Lieutenant Governor and Administrator, have power to contruct provide and extend Water Works, Sewerage Works and Metropolitan Main Drainage Works, and whereas the preliminary requirements of the said Act have been complied with and plans sections and estimates in respect of the works hereinafter mentioned have been submitted to and approved by the Lieutenant Governor and Administrator in Council: Now therefore His Excellency the Lieutenant Governor and Administrator by and with the advice and consent of the Executive Council, does hereby empower the Metropolitan Water Supply, Sewerage and Drainage Board to undertake the construction of the following works under the said Act, namely:—

Town of Gosnells—Rising Main from Thornlie Pumping Station No. 3 Warton Road,

The construction of a 450 mm nominal diameter rising main and all apparatus connected therewith, and shown on Plan M.W.B. 13172.

This Order in Council shall take effect from the 11th day of July, 1975.

R. D. DAVIES, Clerk of the Executive Council.

SALARIES AND ALLOWANCES TRIBUNAL.

THE Government of Western Australia has established a Salaries and Allowances Tribunal under an Act of Parliament to inquire into and:—

- (a) determine the remuneration to be paid to Ministers of the Crown, the Parliamentary Secretary of the Cabinet, officers and members of the Parliament, stipendiary magistrates, officers in the Special Division of the State Public Service and the holders of certain statutory offices;
- (b) report on the remuneration payable to Judges of the Supreme Court and Judges of the District Court of Western Australia.

Interested persons, organisations and associations are invited to provide written submissions for consideration by the Tribunal in respect of any of the categories mentioned above. Submissions should be sent to:—

Mr. D. G. Doig, Secretary, Salaries and Allowances Tribunal, 15th Floor, Superannuation Building, 32 St. George's Terrace, Perth 6000.

The closing date for submissions is 23 rd July, 1975.

Further information is available on request from the Secretary, Telephone 25 0231, Extension 577.

LAND AGENTS ACT, 1921.

Application for License in the First Instance.

To the Court of Petty Sessions at Perth:

I, WALTER CHARLES PEARCE-SHORTEN, of 8 Olympic Place, Ardross, Perth, Land Agent, having attained the age of twenty-one years, hereby apply on my behalf for a license to carry on the business of a land agent under the Land Agents Act, 1921. The principal place of business will be at 9th Floor, Exchange House, 68 St. George's Terrace, Perth.

Dated the 25th day of June, 1975.

W. C. PEARCE-SHORTEN, Signature of Applicant,

Appointment of Hearing.

I hereby appoint the 19th day of August, 1975, at 2.15 o'clock in the afternoon as the time for

the hearing of the foregoing application at the Court of Petty Sessions at Perth.

Dated the 30th day of May, 1975.

D. MANEA, Clerk of Petty Sessions.

Objection to the granting of the application may be served on the applicant and the Clerk of Petty Sessions at any time prior to seven days before the date appointed for the hearing.

INQUIRY AGENTS LICENSING ACT, 1954.

Application for License in First Instance.

To the Court of Petty Sessions at Fremantle: I, IAN REID, of 18 Ridley Way, Medina, occupation Inquiry Agent, having attained the age of twentyone years, hereby apply on my own behalf for a renewal of a license under the abovementioned Act. The principal place of business will be at 18 Ridley Way, Medina.

I am the holder of a current license issued under the Act.

Dated the 1st day of July, 1975.

IAN REID, Signature of Applicant.

Appointment of Hearing.

I hereby appoint the 6th day of August, 1975, at 10.00 o'clock in the forenoon as the time for the hearing of the foregoing application at the Court of Petty Sessions at Fremantle.

Dated the 2nd day of July, 1975.

C. S. MacPHAIL Clerk of Petty Sessions.

Objection to the granting of the application may be served on the applicant and the Clerk of Petty Sessions at any time prior to seven days before the date appointed for the hearing.

LAND AGENTS ACT, 1921.

Application for Transfer of a License.

To the Court of Petty Sessions at Northam: To the Court of Petty Sessions at Northam:

I, LESLIE CHARLES NORRISH, of 69 Duke Street, Northam, hereby apply on behalf of a firm "P. Norrish & Co." the partners of which are Catherine Marion Norrish, of 11 Burgoync Street, Northam, Wendie Judith Norrish, of 69 Duke Street, Northam and myself the said Leslie Charles Norrish, for the license currently issued to myself the said Leslie Charles Norrish as Executor of the Will of Percival Charles Norrish (deceased) on behalf of a firm "P. Norrish & Co.", to be transferred to me to carry on business as a Land Agent at 194-196 Fitzgerald Street, Northam.

Dated the 23rd day of June, 1975.

L. NORRISH, Signature of Applicant (Transferse).

I, Leslie Charles Norrish Executor of the Will of Percival George Norrish concur in this application.

> L. NORRISH Signature of Transferor.

Appointment of Hearing.

I hereby appoint the 8th day of August, 1975, at 9.30 o'clock in the forencen as the time for the hearing of the foregoing application at the Court of Petty Sessions at Northam.

Dated the 3rd day of July, 1975.

S. ARMSTRONG, Clerk of Petty Sessions.

Objection to the granting of the license may be served on the applicant and the Clerk of Petty Sessions at any time prior to seven days before the date appointed for the hearing.

LAND AGENTS ACT, 1921.

Application for Transfer of a License.

To the Court of Petty Sessions at Perth: I, BRENDAN JOSEPH STEPHENSON COWAIN, of 5 Grogan Road, Newburn, hereby apply as nominee of Perpetual Property Agency Pty. Ltd. for the license currently issued to me this applicant Brendan Joseph Stephenson Cowain on my own account to be transferred to me to carry on business as a land agent at 49 Hampden Road, Nedlands.

Dated the 2nd day of July, 1975.

B. J. S. COWAIN, Signature of Applicant (Transferee). Brendan Joseph Stephenson Cowain as nominee of Perpetual Property Agency Pty. Ltd.

I, Brendan Joseph Stephenson Cowain, concur in this application.

> B. J. S. COWAIN, Signature of Transferor. Brendan Joseph Stephenson Cowain in his personal capacity.

Appointment of Hearing.

I hereby appoint the 19th day of August, 1975, at 2.15 o'clock in the afternoon as the time for the hearing of the foregoing application at the Court of Petty Sessions at Perth.

Dated the 8th day of July, 1975

D. MANEA, Clerk of Petty Sessions.

Objection to the granting of the license may be served on the applicant and the Clerk of Petty Sessions at any time prior to seven days before the date appointed for the hearing.

> Public Service Board, Perth, 9th July, 1975.

THE following promotions have been approved:-

- R. W. Hogg, Laboratory Technician Grade 2, G-II-1/4, Mineral Branch to be Chemist and Research Officer, Level 1, Foods, Drugs and Toxicology Branch, Government Chemical Laboratories, Department of Mines, as from December 20, 1974.
- C. M. Polanski, Laboratory Technician Grade 2, G-II-1/4 to be Chemist and Research Officer, Level 1, Foods, Drugs and Toxicology Branch, Government Chemical Laboratories, Department of Mines, as from December 20, 1974.
- M. C. Wauchope, Graduate Assistant, C-II-2/3, Graduate Assistants Branch, Public Service Board to be Research Officer Grade 2, C-II-5/6, Research Section, Research and Budgeting Branch, Treasury Department as from May 2, 1975.
- I. F. Taylor, Clerk, C-II-4, General Section, Clerical Branch, Department of Labour and Industry to be Research Officer Grade 2, C-II-5/6, Research Section, Research and Budgeting Branch, Treasury Department as from May 2, 1975.

THE following resignations have been accepted:— Name; Department; Date.

Bin Swani, M.; Community Welfare; 21/5/75. Black, G. W.; Crown Law; 10/6/75. White, W. B.; Crown Law; 30/5/75. Anstey, M. R.; Local Government; 18/7/75. Barbour, R. H.; Mental Health Services; Barbour, R. H.; Mental Hea 20/6/75. Webster, K. R.; Police; 20/6/75. Webster, K. R.; Police; 20/6/75.
Koops, L. G.; Public Health; 27/6/75.
Liddelow, J. A.; Public Health; 11/7/75.
Sheen, R. M.; Public Health; 4/8/75.
Stevens, G. D.; Public Service Board; 27/6/75.
Smith, R. M.; Public Works; 11/7/75.
Stewart, F. A.; Public Works; 26/6/75.

- La Bianca, M.; State Government Insurance Office; 24/12/74.
 Puglisi, J.; State Housing Commission; 27/6/75.
 Marshall, W. S.; Treasury; 27/6/75.
 Wright, C. J.; Workers' Compensation Board; 27/6/75.
- THE following retirements have been approved:-White, S. R.; Education; 8/7/75. Wauchope, G. W.; Public Works; 11/7/75.
- THE following appointments have been confirmed:-
 - Name; Position; Department; Date.
 - Chapman, Phillip John; Clerk, C-IV, Agri-culture; 10/1/75.

 - Fotakis, Sheryl Denise; Telephonist, C-IV; Agriculture; 22/11/74. Goddard, Toni Michelle; Clerk Typist, C-V; Agriculture; 21/5/74.
 - Hebbard, William James; Clerk, C-IV; Agriculture; 24/9/74.
 - MacPhail, Duncan John; Clerk, C-IV; Agri-
 - culture; 6/1/75.

 Pitman, David Roy; Laboratory Assistant,
 G-X; Agriculture; 15/7/74.

 Quick, Derrick Henry; Clerk, C-IV; Registrar
 - General's Office, Chief Secretary's; 11/11/74.
 - Dimmitt, Aubyn Mark; Social Worker, Level 1; Community Welfare; 1/12/74. McGee, Patricia Josephine; Typist Kalgoorlie, C-V; Community Welfare; 1/1/75. McGill, Isobel Margaret; Clerical Assistant, C-VI; Community Welfare; 1/1/75.

 - Murray, Neville James; Graduate Welfare Officer, Level 2/8; Community Welfare; 21/10/74.

 - Avice-Demay, Marie Christiane; Typist, C-V; Crown Law; 4/2/74. McQuoid, Lee Effinay; Clerical Assistant, C-VI; Crown Law; 29/4/74. Northrop, Elsie Rosabell; Typist, C-V; Com-

 - munity Welfare; 1/1/75.

 O'Sullivan, Kathleen Ethel; Library Assistant,
 Level 1; Crown Law; 20/5/74.

 Pearce, Joanne Helen; Typist, C-V; Crown

 - Law; 1/1/75.
 Breeden, Allan Geoffrey; Inspector Grade 3
 Mandurah, G-VII-1/3; Fisheries and
 Wildlife; 13/12/74.
 - Mutter, John David; Inspector Grade 3, G-VII-1/3; Fisheries and Wildlife; 13/12/74.
 - Smith, Raymond Leigh; Warden Grade 1 Onslow, G-II-1/2; Fisheries and Wildlife; 7/10/74.
 - Tyler, Nigel xwell; Inspector Grade 3, Wildlife and Fisheries; Maxwell; G-VII-1/3; 13/12/74.
 - Webber, Bruce McLean: Inspector Grade 3 Geraldton, G-VII-1/3; Wildlife and Fisheries; 13/12/74.
 - Thompson, Margaret Joyce; Typist, C-V; Labour and Industry; 2/1/75.
 - Cass. Vivienne Cheryl; Clinical Psychologist, Level 1; Mental Health Services; 1/12/74.
 - Greenberg, June; Mental Health Assistant, G-II-1; Mental Health Services; 6/1/75.
 - McAlinden, Wayne Telfer; Mental Health Assistant, G-II-1; Mental Health Services; 11/12/74.
 - Nutt, Paul Arthur; Clerk, C-IV; Mental Health Services; 30/11/74.
 - Francesco Joseph; Trainee Draftsman; Metropolitan Engineering Water Board; 15/2/74.
 - Dixon, Stephen Bruce; Trainee Engineering Draftsman; Metropolitan Water Board; 15/2/74.
 - Jeffers, Peter William; Trainee Cartographic Draftsman; Metropolitan Water Board; 15/2/74.
 - Leahy, Miles Kenneth; Trainee Cartographic Draftsman; Metropolitan Water Board; 15/2/74.
 - Mirkovic, Milan; Trainee Cartographic Draftsman; Metropolitan Water Board; 15/2/74.

- Ownes, Denis Mostyn; Trainee Engineering Draftsman; Metropolitan Water Board; 15/2/74.
- Perrett, Douglas Graeme; Trainee Engineering Draftsman; Metropolitan Water Board;
- Stoltze, Trevor Robert; Trainee Engineering Draftsman; Metropolitan Water Board; 15/2/74.
- Tondut, John Kenneth; Engineer, Level 1; Metropolitan Water Board; 1/12/74.
- Bradley, Craig Redmond; Trainee Cartographic Draftsman; Mines; 15/2/74.
- Humberston, Robin Leslie; Clerk, C-IV; Mines; 1/1/75.
- Sly, Ian John; Clerk, C-IV; Mines; 1/1/75.
- Turnbull, Ronald; Laboratory Technician Grade 2, G-II-1/4; Mines; 11/11/74. Bagonavicius, Aleksander; Medical
- nologist, Level 1; Public Health; 1/12/74. lacci, Vanda; Laboratory Attendant,
- Gallacci.
- G-XIII; Public Health; 1/11/74.
 Grimshaw, Dorothy; Laboratory Assistant,
 G-X; Public Health; 1/1/75.
 Hollett, Peter; Medical Technologist, Level 1;
- Public Health; 1/12/74.
- Palcic, Nada; Laboratory Attendant, G-XIII; Public Health; 1/10/74.
- Rogers, Beryl Francis Vanessa; Typist, C-V; Public Health; 9/11/74.
- Spinks, Edna Joan; Laboratory A G-XIII; Public Health; 27/11/74 Attendant.
- Ambler, Sydney Lionel; Clerk, C-IV; Public Works; 1/1/75.

 Bauskis, Edwin; Clerk Relieving, C-IV; Public Works; 1/1/75.
- Bignell, Roy Milton; Clerk, C-IV; Public Works; 1/1/75.
 Brown, John; Clerk, C-IV; Public Works;
- 1/1/75.
- Elliot, Joan Patricia; Drafting Assistant, G-XI;
- Public Works; 6/1/75.
 Ford, Keith Donald; Clerk, C-IV; Public Works; 1/1/75.
- WORKS; 1/1/7b.
 Forkin, John Patrick; Clerk, C-IV; Public Works; 1/1/75.
 Giddings, Jeffrey Clemow; Drafting Assistant, G-XI; Public Works; 2/12/74.
 Mander, Jane; Drafting Assistant, G-XI; Public Works; 26/5/74.
 Rodereda, Cyril William; Trainee Valuer; Public Works; 15/2/74.
 Young Elaine Barbara: Accounting Machinist

- Young, Elaine Barbara; Accounting Machinist, C-V; Public Works; 1/1/75. Baxter, Pauline Rose; Clerical Assistant, C-VI;
- State Government Insurance Office;

- State Government Insurance Office; 1/1/75.

 Farrar, Shirley Adrienne; Typist, C-V; State Government Insurance Office; 1/1/75.

 Fitzgerald, Michael Patrick; Clerk, C-IV; State Government Insurance Office; 1/1/75.

 Littlejohn, Leanne Maree; Clerical Assistant, C-VI; State Government Insurance Office; 22/7/74.

 O'Brien, Kerry Eileen; Telephonist, C-VI; State Government Insurance Office:
- Telephonist, C-VI; Insurance Office; Government Insurance State 1/1/75.
- Waring, Terence Francis; Clerk, C-IV; State Government Insurance Office; 17/10/74.
 Beven, John Eugene; Clerk, C-IV; State Housing Commission; 1/1/75.
 Hill, Colleen Rose; Clerical Assistant, C-VI; State Housing Commission; 26/8/74.
 Shaw, John Stanley; Technical Officer Grade
- 2, G-II-1/2; State Housing Commission; 2/12/74.
- Woods, Eric Walter; Technical Officer Grade 1, G-II-2/3; State Housing Commission; 11/11/74.
- Parker, Renee; Clerical Assistant, C-VI; State Taxation; 2/1/75. Busch, Helen Muriel: Tourist Officer, C-IV;
- Tourism; 22/11/74.
- Bazzica, Stewart Albert; Clerk, C-IV; Treasury; 10/12/74.
 Currie, Glynis; Accounting Machinist, C-V; Treasury; 6/12/74.
- Friesema, Maryke; Data Processing Operator, C-V; Treasury; 4/9/74.

THE following offices have been created:-

Item 01 0847, Typist, C-V, Correspondence Section, Clerical Branch, Department of Agriculture.

Item 10 1074, Social Worker, Level 1, Field Division Department for Community Welfare.

Item 14 0926, Typist, C-V, Guidance and Special Education Section, Clerical Branch, Administrative Division Education Department.

Item 14 0927, Clerk Typist, C-V, Guidance and Special Education Section, Clerical Branch, Administrative Division, Education Department.

Item 09 3099, Graduate Welfare Officer, Level 2/8, Professional Sub-Section, Irrabeena Clinic Section, Mental Deficiency Branch, Professional Division, Mental Health Services.

Item 22 0851, Accounting Services Officer, C-II-6, Accounting Services Branch, Accounts Division, Metropolitan Water Board.

Item 22 1031, Supervisor, C-III-2, Data Processing Sub-Section, Automatic Data Processing Section, Accounting Services Branch, Accounts Division, Metropolitan Water Board.

Item 22 1151, Accounting Machinist in Charge, C-III-3, Accounting Machinists' Section, Accounting Services Branch, Accounts Division Metropolitan Water Board.

Items 22 1194, 1195, Machinists, C-V, Accounting Machinists' Section, Accounting Services Branch, Accounts Division, Metropolitan Water Board.

Item 22 1201, Senior Typist, C-III-1, Typists' Section, Accounting Services Branch, Accounts Division, Metropolitan Water Board.

Items 22 1511, 1512, 1513, 1514, 1515, 1516, 1517, 1518, 1519, 1521, 1522, 1523, 1524, 1526, 1527, Clerk, C-IV, Seasonal and Reserve Section, Accounting Services Branch, Accounting Division, Metropolitan Water Board.

Items 22 1434, 1435, 1436, 1445, Clerical Assistant, C-VI, Relieving Staff Section, Accounting Services Branch, Accounts Division, Metropolitan Water Board.

Item 22 1955, Clerical Assistant, C-VI, General Processes Sub-Section, Rating Section, Revenue Branch, Accounts Division, Metropolitan Water Board.

Items 22 2070, Clerical Assistant, C-VI, Rating Adjustments Sub-Section, Rating Section, Revenue Branch, Accounts Division, Metropolitan Water Board.

Items 22 2170, 2175, Clerical Assistant, C-VI, New Ratings Sub-Section, Rating Section, Revenue Branch, Accounts Division, Metropolitan Water Board.

Item 22 2261, Clerk, C-II-1, Consumers Section, Revenue Branch, Accounts Division, Metropolitan Water Board.

Items 22 2331, 2335, 2341, 2345, Clerical Assistant, C-VI, Consumers Section, Revenue Branch, Accounts Division, Metropolitan Water Board.

Item 22 2505, Clerical Assistant, C-VI, Mail and Counter Enquiries Sub-Section, Enquiries and Applications Section, Revenue Branch, Accounts Division, Metropolitan Water Board.

Item 22 2855, Clerical Assistant, C-VI, Clerical Sub-Section, Meter Reading Section, Revenue Branch, Accounts Division, Metropolitan Water Board.

Item 22 3159, Clerk, C-II-1, Tenancy Ownership Section, Revenue Branch, Accounts Division, Metropolitan Water Board.

Items 22 3220, 3225, 3230, 3235, 3240, Clerical Assistant, C-VI, Tenancy Ownership Section, Revenue Branch, Accounts Division, Metropolitan Water Board.

Items 22 3375, 3380, 3385, 3390, 3395, Clerical Assistant, C-VI, Mail Remittances Section, Revenue Branch, Accounts Division, Metropolitan Water Board.

Item 40 0005, Deputy Chief Executive Officer, A-I-6, Administrative Division, Road Traffic Authority.

Item 40 0043, Secretary Stenographer, C-III-2/3, Administrative Division, Road Traffic Authority.

Item 35 1555, Accounting Machinist, C-V, Accounting Machinists' Section, Accounts Branch, Treasury Department.

THE following Offices have been abolished:-

Item 10 1147, Graduate Welfare Officer, Level 2/8, Field Division, Department for Community Welfare.

Item 22 1170, Clerk, C-II-4, Seasonal Duties Section, Revenue Branch, Accounts Division, Metropolitan Water Board.

Items 22 1235, 1240, 1245, 1250, Clerk, C-IV, Seasonal Duties Section, Revenue Branch, Accounts Division, Metropolitan Water Board.

Item 22 2620, Accounting Machinist, C-III-4, Accounting Machinists' Section, Revenue Branch, Accounts Division, Metropolitan Water Board.

Item 22 2630, Senior Accounting Machinist, C-III-2, Accounting Machinists' Section, Revenue Branch, Accounts Division, Metropolitan Water Board.

Items 22 2650, 2640, Accounting Machinist, C-III-1, Accounting Machinists' Section, Revenue Branch, Accounts Division, Metropolitan Water Board.

Item 22 2830, Accounting Machinist, C-V, Accounting Machinists' Section, Revenue Branch, Accounts Division, Metropolitan Water Board.

THE title and classification of the following office have been amended:—

Item 08 0130, occupied by G. Hepworth, Occupational Health Branch, Professional Division, Public Health Department amended from Laboratory Assistant, G-X to Laboratory Technician, G-II-1/4 with effect from May 16, 1975.

Ex. Co. 1861.

HIS Excellency the Lieutenant Governor and Administrator in Executive Council has appointed the following day to be a Public Service Holiday at the place specified in lieu of the holiday granted in the metropolitan area for the Royal Agricultural Show held at Claremont.

Monday, August 4, 1975—Marble Bar Cup Day.

G. H. COOPER, Chairman Public Service Board.

IT is hereby advised that the promotion of K. J. Dwyer, Department of Labour and Industry which appeared in the *Government Gazette* of June 27, 1975 should have read as follows:—

K. J. Dwyer, Industrial Inspector, C-II-1/2, Industrial Section to be Clerk to Industrial Commissioner, C-II-3, Industrial Registrar's Office, Department of Labour and Industry as from April 11, 1975.

VACANCIES IN THE PUBLIC SERVICE

Department	Item No.	Position	Classn.	Salary
Closing July 18, 1975				\$
Agriculture	01 7797	Assistant Argentine Ant Control Officer, Entomology	G-II-1	7 531-7 799
Crown Law	11 1220	Branch, Biological Services Division (a) (ll) (mm) Legal Officer Grade 1, Crown Solicitor's Office (a) (ff)	Level 3	14 780-16 902
Education	14 0410 39 0015	District Superintendent, Professional Branch (a) (cc) Professional Assistant, Executive Branch (ee)	Level 2 Level I	16 472–19 684 7 965–11 364
ment Labour and Industry	19 0755	Inspector Grade 1, Factories and Shops Section, In-	G-II-4/5	9 213-10 132
Labour and Industry	19 0769	spection and Technical Services Branch (gg) Inspector Grade 2 Relieving, Factories and Shops Section, Inspection and Technical Services Branch (gg)	G-II-3	8 625-8 911
Labour and Industry Local Government	19 1105 21 0023	Typist, Industrial Registrar's Office Administrative Assistant, Administrative Division	C-III-I C-II-5	6 583-6 741 9 905-10 214
Medical	07 1968	Clerk, Revenue Section, Accounts Branch	C-II-I	7 618-7 885
Metropolitan Water Board	22 7104	Designing Engineer, Drainage Design Section, Engineer- ing Design Branch, Engineering Division	Level 2	12 137–13 346
Metropolitan Water Board	22 7434	Survey Technician, Services Section, Engineering Design Branch, Engineering Division	G-II-1/2	7 531–8 340
Mines	23 3495	Chemist and Research Officer, Foods, Drugs and Toxicology Branch, Government Chemical Laboratories (a) (nn)	Level I	7 965–11 364
Road Traffic Authority Public Health	40 4570 08 2270	Clerk, Staff and Salaries Section, Accounts Division Physiotherapist, Community Health Centres Branch	C-II-3 Level I	8 695–8 985 7 965–11 364
Public Health	08 2280	(a) (qq) (pp) Medical Social Worker, Community Health Centres	Level I	7 965–11 364
Public Health	08 2290	Branch (a) (rr) (pp) Occupational Therapist, Community Health Centres	Level I	7 965–11 364
Public Health	08 2300	Branch (a) (oo) (pp) Secretary, Community Health Centres Branch (a) (pp)	C-III-I	6 583-6 741
Public Works	29 3000	District Officer Water Supply Three Springs, Central Districts Section, Country Water Supply Branch, Engineering Division (a) (c) (y)	G-II-3	8 625-8 911
Public Works	29 5681	Survey Technician, Irrigation and Drainage Branch, Engineering Division (a) (hh) (ii) (jj)	G-II-1/2	7 531-8 340
Public Works	29 8295	Senior Works Manager, Construction Section, Construc- tion and Maintenance Branch, Architectural Division	G-II-8	12 128-12 466
Treasury Treasury	35 0001 35 3570	(z) Under Treasurer, Administrative Division Assistant Programmer, Programming Section, Data	Special 5 C-II-2/3	28 992 8 147-8 985
Treasury	35 3658	Processing Centre (kk) Shift Supervisor, Processing Section, Data Processing	C-II-4	9 288-9 598
Agriculture Public Health	01 1560 08 2310	Centre (dd) Cashier, Accounts Branch Clerical Assistant, Community Health Centres Branch	C–II–2 C–VI	8 147-8 409 2 617 (15 years)-
State Government Insurance Office	31 1451	(a) (pp) Assessor Motor Vehicles, Claims Section, Claims and Clerical Branch (a) (ss) (tt)	G-II-4	5 923 9 213-9 520
Closing July 25, 1975 Agriculture	01 5337	Adviser, Plant Breeding Section, Agronomy Branch, Wheat and Sheep Division (a) (d)	Level 2	11 879-12 991
Community Welfare	10 1438	Children's Programme Co-Ordinator Field Division (a) (k) (l)	G-II-1/5	7 531–10 132
Crown Law	12 0020	Deputy Public Trustee, Administrative Division, Public Trust Office	A-I-2	15 981
Education	14 1062 1063	Clerk, Special Services Section, Clerical Branch	C-II-2	8 147-8 409
Education Education	14 4911	Clerk Relieving, Staff Section, Clerical Branch Clerk, Leederville Technical College, Technical Educa-	C-II-I C-II-I	7 618–7 885 7 618– 7 885
Education	14 6225	tion Division Clerk, Education Supplies Branch, Technical Education	C-II-2	8 147-8 409
Fisheries and Wildlife	16 0420	Division Technical Assistant, Fauna Research Branch (a) (f) (g)	G-VII-I/3	2 598 (15 years) 7 275
Industrial Development	70 0000	Clerk, Minister's Office	C-II-2	8 147-8 409
Labour and Industry Labour and Industry	. 19 0090	Secretary, Stenographer, Minister's Office Industrial Inspector, Industrial Section	C-III-2/3 C-II-1/2	6 895–7 544 7 618–8 409
Labour and Industry Labour and Industry	. 19 0117	Clerk Relieving, General Section, Clerical Branch Senior Investigations Officer (Statutes), Consumer	C-II-2 C-II-4	8 147-8 409 9 288-9 598
T.1 1T.1 4	10.0400	Protection Bureau Secretary to Council, Consumer Protection Bureau		9 288-9 598
Labour and Industry	. 19 0498	Senior Clerk, Consumer Protection Bureau	C-II-3	8 695-8 985
Labour and Industry	0621 0626 0632	Inspector, Machinery Section, Inspection and Technical Services Branch (a) (i)	Level I	9 248-10 532
Lands and Surveys		Chief Liaison Officer (Operations), Bush Fires Board	G-II-6	10 475-10 801
Mental Health Services Mental Health Services	. 09 0245	Psychologist, Professional Division (a) (j) Education Extension Officer, Community Development Centre (a) (e)	Level 1	7 965–11 364 7 965–11 364
Mental Health Services		Head of Training and Evaluation Service, Community Development Centre (a) (r)	Level 2	11 624-12 991
Mental Health Services Metropolitan Water Board	. 09 1451 22 7025	Secretary, Graylands Hospital Senior Engineering Draftsman, Sewerage Design Section, Engineering Design Branch, Engineering Divi-	C-II-5 Level 2	9 905–10 214 11 652–12 285

VACANCIES IN THE PUBLIC SERVICE—continued

Department Item No.		Item No.	$\operatorname{Position}$	Classn.	Salary	
Closing July 25, 1	975		_			\$
Mines			23 0590	Clerk, Records Branch	C-II-2	8 147-8 409
Premier's			26 0035	Clerk, Administrative Division	C-II-2	8 147-8 409
Premier's			26 0400	Official Secretary, Government House (a) (p) (q)	A-I-1	15 265
Public Health			08 0015	Clerk, Administrative Division	C-II-1	7 618-7 885
Public Health			08 0050	Deputy Commissioner, Professional Division (a) (u)	Level 7	27 283
Public Health			08 0115	Scientific Officer, Occupational Health Branch (a) (o)	Level 2	11 879-12 991
Public Health			08 0480	Typist, Typists' Branch	C-III-1	6 583-6 741
Public Health			08 2222	Registrar, Clerical Section, Dental Health Service	C-II-2	8 147-8 409
Public Health			08 3161	Laboratory Technologist Relieving, Relieving Tech-	Level 1	7 965-11 364
			3163	nologist Section, State Health Laboratories (a) (h)		
Public Health			08 3700	Laboratory Technologist, Microbiology Section, State Health Laboratories (a) (h)	Level 1	7 965-11 364
Public Health		•	08 4770 5045 5225	Laboratory Technologist, Branch Laboratories Section, State Health Laboratories (a) (h) (m)	Level 1	7 965-11 364 (n)
Public Works			29 8055	Principal Assistant Construction, Construction and Maintenance Branch, Architectural Division	Level 7	19 596
Public Works			29 9007	Electrical Supervisor Relieving, Electrical Engineering Design and Construction Branch, Architectural Divi- sion (a) (s) (t)	G-II-4/5	9 213–10 132
State Housing Co	mmiss	ion	32 3800	Clerk, Collections Section, Accounts Branch	C-II-1	7 618-7 885
Town Planning			34 0022	Administrative Assistant, Administrative Division	C-II-4	9 288-9 598
Treasury			36 1890	Clerk in Charge, Correspondence Record and Staff Branch, Government Stores Department	C-II-3	8 695–8 985

The possession of, or progress towards, an appropriate tertiary level academic qualification will be considered a factor, increasing in importance with the level of classification, when determining efficiency of applicants in the Clerical Division.

- Applications also called outside the Service under section 24.
- Background in water supply work essential with minimum of 5 years relevant experience.
- Degree in Agricultural Science or equivalent. Considerable experience in Plant breeding. Applicants with professional training and experience in the social sciences who:

have human relationship skills. have imagination and initiative.

are prepared to undertake extensive country travelling.

- have a knowledge of rural communities in W.A. are urged to apply.
- Junior Certificate or equivalent and aptitude for field and laboratory work. Preference for a Leaving Certificate. LOCATION: Based at the W.A. Fauna Research Centre near Wanneroo but will be required to carry out duties in the field throughout the areas inhabited by kangaroos.

 Associateship of Australian Institute of Medical Technologists or equivalent qualification.
- Applicants must have served an engineering apprenticeship with three years subsequent experience in the engineering field and been engaged during that time in:

 (a) manufacture and repair of engines, boilers and machinery and preferably hold a Diploma in Engineering from a recognised technical institution or a Ministry of Transport Certificate as a Marine Engineer;
 - OR(b) practical and technical training in electrical, structural and mechanical engineering and subsequent practical experience in crection and maintenance of lifts and ability to make calculations, drawings and technical reports of lift practices.
- Bachelor of Psychology Degree from the University of Western Australia or qualifications deemed equivalent.
- Certificate in recreation work preferred. Formal training in youth activities required plus experience in children's play activities. Current Driver's licence necessary.
- (l) Stationed in Perth but required to visit country areas.
 (m) LOCATION: Position No. 08 4770 Derby
 Position No. 08 5045 Merredin
 Position No. 08 5225 Wyndham
- Appropriate district allowance.
- Tertiary qualifications, and experience in the field of noise level survey work and/or noise abatement in industry.
- Experience at a senior level in general administration and knowledge of protocol required. Experience in the manage-
- ment of an official residence is desirable. LOCATION: Government House, St. George's Terrace, Perth.
- Professional training and experience in the social sciences. Applicants require: small group leadership skills

administrative skills

- ability to work in a team.

 (s) "A" or "B" Grade Electrical Workers Licence as issued by the Electrical Workers Board of Western Australia.
- Current Driver's Licence is necessary.

 LOCATION: Must be prepared to reside in any part of the State as and when required by the department.

 Wastern Australia together with a postgraduate qualification in Medical degree eligible for registration within Western Australia, together with a postgraduate qualification in Public An additional qualification in medical administration would be an advantage.
- ACCOMMODATION: Departmental accommodation available.
- (z) Preference will be given to applicants who are registered under the Builders' Registration Act (1939-1970) or equivalent.
 (cc) Applicants should possess a University Degree or its equivalent with academic qualifications in Education. They should possess both teaching and administrative experience in primary education. Additional experience would be an advantage. Proven capacity to formulate and implement educational policies is essential.
- (dd) Applicants required to work shifts and have programming experience.
- University degree or equivalent with preference given to applicants with a background of science and economics.
- (ff) Legal practitioner admitted and entitled to practise in Western Australia.
- Legal practitioner from outside the State whose qualifications for admission in Western Australia have been approved by The Barristers' Board, subject to compliance with residential and other formalities.

 (gg) Applicants must have passed prescribed examination in accordance with section 12(5) of the Factories and Shops Act.
- (lih) Progress towards a Diploma in Engineering Surveying (4 or 5 units) or an approved equivalent academic qualification,
 - Six years relevant experience.
- (ii) LOCATION: Harvey.(jj) ACCOMMODATION: A house will be made available.

VACANCIES IN THE PUBLIC SERVICE—continued

(kk) R.S.V. Office to be classified C-II-4 and if necessary retitled on completion of 4 years satisfactory continuous service therein by occupant. To revert to C-II-2/3 on becoming vacant.

Junior Certificate. Considerable experience in the control and eradication of Argentine Ants in W.A.

(mm) LOCATION: South Perth.

(nn) University degree acceptable for Graduate or Associate membership of the Royal Australian Chemical Institute. Relevant experience desirable.

(ac) Associateship or degree in Occupational Therapy (W.A.I.T.) or equivalent qualification. Eligibility for registration with Western Australian Occupational Therapy Board.

(pp) LOCATION: Mandurah Community Health Centre.

(qq) Diploma of Physiotherapy. Eligibility for registration with Western Australian Physiotherapists Board.

(rr) Eligibility for full membership of the Australian Association of Social Workers.

(ss) Experience in motor vehicle damage assessing and knowledge of conditions of motor vehicle policies. Practical and technical knowledge of motor vehicles, local motor trade and repairers' standards of work and charges.

(tt) Located in Perth but may be required to visit any part of the State at short notice.

Applications are called under section 34 of the Public Service Act, 1904-1975, and are to be addressed to the Chairman, Public Service Board, and should be made on the prescribed form, obtainable from the offices of the various Permanent Heads of Departments.

G. H. COOPER

11th July, 1975.

Chairman, Public Service Board.

MAIN ROADS DEPARTMENT.

Assistant Research Officer.

Salary: \$8 147-\$8 985 according to qualifications and experience.

Qualifications: Preference will be given to applicants with a University Degree, preferably in Economics or Commerce.

Duties: Carry out research investigations into Economics and financing of road programming including assessment of future

road needs and preparation of reports. A detailed Statement of Duties is available on request from the Personnel Officer. Location: Economics Finance and Research

Section, Perth. Applications: In writing, together with details of qualifications and experience and copies of references to be addressed to the Personnel Officer, Main Roads Department, G.P.O. Box X2255, Perth 6001. Quote reference C10/2. Close July 16, 1975.

PUBLIC SERVICE ARBITRATION ACT, 1966

DETERMINATION

FREMANTLE PORT AUTHORITY—GENERAL

PURSUANT to Section 12 of the Public Service Arbitration Act, 1966 the Fremantle Port Authority hereby determines the salaries or salary ranges appropriate to officers covered by the Fremantle Port Authority General Officers Salaries Agreement No. 20 of 1975, shall in the terms of such agreement, and as indicated by classification, be as follows:-

				Classifi	cation	Salary
Title of Office	Name of O	fficer		27/6/74	28/6/74	Excluding Allowances
Engineering						\$
Maintenance Supervisor Works Supervisor—Mechanical Electrical Supervisor Plant Inspector Electrical Technician Drafting Assistant	Rule, C. P Bertram, A. T. Payne, E. A. K. Cooper, L. F Bruce, R. J Matthews, L			G-II-8/9 G-II-7/8 G-II-5/6 G-II-4/5 G-II-1/5 G-XI	G-II-8/9 G-II-7/8 G-II-5/6 G-II-4/5 G-II-1/5 G-XI	11 090 9 305 9 014 7 622 7 107 6 148
	112000110110, 121			0 211	G 211	0 110
Cargo Handling Wharf Superintendent Wharf Superintendent Wharf Superintendent Cargo Movement Officer Assistant Wharf Superintendent	Main, G Doig, D. A Price, F. H. F Nicol, W Keir, L. G Bryan, C. N Martin, C Griffiths, I. R			G-II-11 G-II-11 G-II-5/6 Min. G-II-2 G-II-2 G-II-2 G-II-2 G-II-2	G-II-11 G-II-11 G-II-11 G-II-5/6 Min. G-II-2 G-II-2 G-II-2 G-II-2	12 401 12 401 12 401 8 729 7 107 7 107 7 107 7 107
Nautical Assistant to Harbour Master Small Craft Superintendent Shipping Water Attendant Assistant Shipping Water Attendant Assistant Shipping Water Attendant Fire Protection Officer	Robins, G. F Corkhill, T. R Fortescue, A. P. Ferris, A. J. R Green, N. F Hogan-Smith, L. E.		· ····· · ····	G-II-2 G-VII-3 G-II-1 G-VII-1/3 G-VII-1/3 G-II-1/2	G-II-2 G-VII-3 G-II-1 G-VII-1/3 G-VII-1/3 G-II-1/2	6 825 5 947 6 383 5 924 5 924 6 857
Public Relations						
Hostess Hostess Hostess	Auguste, P Buontempo, M. Breda, M			G-VIII G-VIII G-VIII	G-VIII G-VIII G-VIII	4 608 2 952 2 625
Administrative	•					
General Assistant	Latham, H. S			G-II-1	G-II-1	6 383

Crown Law Department, Perth, 9th July, 1975.

THE Hon. Minister for Justice has approved the appointment of the following persons as Commissioners for Declarations under the Declarations and Attestations Act, 1913-1962:

Fiocco, Francis Stephen; Geraldton. Harty, Brian Francis; Geraldton. Monk, Quentin Beverley, Floreat Park.

R. M. CHRISTIE, Under Secretary for Law.

Crown Law Department, Perth, 9th July, 1975.

HIS Excellency the Lieutenant Governor and Administrator in Council under the provisions of section 34 (d) of the Interpretation Act, 1918-1957, has appointed Kevin William Parsons to act as Deputy Registrar of the District Court of Western Australia held at Albany as from the 30th June, 1975 during the absence on leave of Edward Charles Holmes.

> R. M. CHRISTIE, Under Secretary for Law.

Crown Law Department, Perth, 9th July, 1975.

HIS Excellency the Lieutenant Governor and Administrator in Council under the provisions of section 34 (d) of the Interpretation Act, 1918-1957, has appointed Gregory Francis Walsh to act as Deputy Registrar of the District Court of West-ern Australia held at Derby, as from 30th June, 1975 during the absence of William Beaumont White.

R. M. CHRISTIE, Under Secretary for Law.

DISTRICT COURT OF WESTERN AUSTRALIA ACT, 1969-1972.

Criminal Sittings at Port Hedland.

IT is hereby notified for public information that the Chairman of Judges has appointed Monday the 28th day of July, 1975 at the hour of 10.00 o'clock in the forenoon for the commencement of the Criminal Sittings of the District Court at Port Hedland.

Dated this 9th day of July, 1975.

R. M. CHRISTIE, Under Secretary for Law.

ELECTORAL ACT, 1907-1973.

Electoral Department, Perth, 9th July, 1975.

THE Hon. Minister for Justice, pursuant to section 7 of the Electoral Act, 1907-1973, and the authority delegated to him by the Governor thereunder, has approved of the appointment of Wesley Nicol. For purchase the delegation of the section of th Nigel Earp as substitute to discharge the duties of Returning Officer for the Moore Electoral District during the absence on other duties of Mr. Peter Ross Manning as from 9th July, 1975.

J. F. McINTYRE, Chief Electoral Officer.

Chief Secretary's Office, Perth, 2nd July, 1975.

P.D. 148/71.

HIS Excellency the Lieutenant Governor and Administrator in Executive Council approved the appointment, pursuant to section 17 of the Prisons Act, 1903-1971, of:

Mr. C. T. Cassidy, J.P.

Mr. S. J. Crossley, J.P.

Mr. R. H. Maclannan, J.P.

as Prison Visitors to the Wyndham Regional Prison for the remainder of the year December, 1975. ending 31st

C. W. CAMPBELL, Secretary. Chief Secretary's Office, Perth, 2nd July, 1975.

P.D. 297/62.

HIS Excellency the Lieutenant Governor and Administrator in Executive Council appointed Mr. Neville Brice Wells, minister of the Churches of Christ in Western Australia, as Protestant Chaplain (part-time) to the Department of Corrections from 1st July, 1975.

> C. W. CAMPBELL, Secretary.

STREET COLLECTIONS (REGULATION) ACT, 1940.

> Chief Secretary's Office, Perth, 20th June, 1975.

C.S.D. 127/71.

NOTICE is hereby given that the following dates have been allocated for Street Collections in the Metropolitan Area during the period between the 1st July and the 31st December, 1975.

July; 11, 13, 18, 25. August; 1, 8, 17, 22, 29. September; 5, 12, 19, 26. October; 3, 10, 17, 18-19, 24, 31. November; 7, 14, 21, 28. December; 5, 12, 19.

C. W. CAMPBELL, Secretary Chief Secretary's Department.

HEALTH ACT, 1911-1975.

Department of Public Health, Perth, 7th July, 1975.

P.H.D. 739/71/7; Ex. Co. 1877

HIS Excellency the Lieutenant Governor and Administrator in Council has, pursuant to the Prevention of Cruelty to Animals Act and Control of Vivisection Regulations, 1959, authorised Mrs. D. A. Griffiths to perform operations and other experiments on animals for a period of twelve months commencing 8th June, 1975.

> J. C. McNULTY, Commissioner of Public Health.

HEALTH ACT, 1911-1975. Department of Public Health, Perth, 3rd July, 1975.

P.H.D. 146/67.

THE appointment of Mr. D. K. Steel as Health Surveyor to the Town of Albany is approved.

> J. C. McNULTY, Commissioner of Public Health.

HEALTH ACT, 1911-1975.

Department of Public Health, Perth, 25th June, 1975.

P.H.D. 203/67.

THE appointment of Mr. J. Turnbull as Health Surveyor to the Shire of Harvey for the period 16th June to 11th July, 1975, is approved.

The cancellation of Mr. D. Cox as Health Sureyor to the Shire of Harvey is hereby notified.

J. C. McNULTY, Commissioner of Public Health.

HEALTH ACT, 1911-1975.

Department of Public Health, Perth, 4th July, 1975.

P.H.D. 228/69.

THE cancellation of the appointment of Mr. G. O. Berzins as Health Surveyor to the Shires of Meekatharra, Mount Magnet, Morawa and Cue is hereby notified.

J. C. McNULTY, Commissioner of Public Health.

HEALTH ACT, 1911-1975.

Town of Canning.

P.H.D. 769/61; Ex. Co. 1873.

P.H.D. 769/61; Ex. Co. 1873. WHEREAS it is provided in the Health Act, 1911-1975, that a local authority may, of its own motion by resolution adopt with or without modification the whole or any portion of by-laws caused to be prepared by the Governor under the provisions of section 343 (1) of the Act; and whereas Model By-laws described as Series "A" prepared in accordance with those provisions and duly amended, have, pursuant to the Reprinting of Regulations Act, 1954, been reprinted with amendments to and including that published in the Government Gazette of 25th June, 1963, and further amended by notices published in the Government Gazette of 7th November, 1963, 20th March, 1964, 16th June, 1964, and 8th January, 1965; and whereas the Town of Canning resolved and determined that the said Model By-laws as so reprinted and published in the Government Gazette of 17th July, 1963, together with the amendments thereto should be adopted and notice thereof was published in the Government Gazette of 8th February, 1967, at page 419; and whereas in the Government Gazette of 8th February, 1967, at page 419; and whereas the Town of Canning wishes to amend the said by-laws: Now, therefore, the Town of Canning doth hereby resolve and determine that the said Model By-laws so amended and adopted shall be further amended in the following manner:-

PART I.—GENERAL SANITARY PROVISIONS.

The principal by-laws are amended as follows:-

By-law 19 is amended by the addition thereto of the following-Sub-Bylaw (7): "No person shall illegally deposit or dispose of any rubbish at a place other than a place set aside by the Town of Canning Local Authority for that purpose.'

Dated the 28th day of April, 1975. The Common Seal of Town of Canning was hereunto affixed by authority of a by resolution of the Council in the presence of---

[L.S.]

E. CLARK.

Mayor.

N. I. DAWKINS,

Town Clerk.

Approved by His Excellency the Lieutenant Governor and Administrator in Executive Council this 2nd day of July, 1975.

R. D. DAVIES Clerk of the Council.

HEALTH ACT, 1911-1975.

Shire of Greenough

Model Health By-laws Series "A".

P.H.D. 1810/62; Ex. Co. 1871.

IN pursuance of the powers conferred upon it by the abovementioned Acts and of all other powers enabling it, the Council of the abovementioned Municipality hereby records having resolved on the 18th April, 1975 to make and submit for confirmation by the Governor the following by-laws.

PART I.—GENERAL SANITARY PROVISIONS.

By-law 19 is deleted and the following new by-law is inserted in its place.

- (a) No person other than an authorised employee of the Council or a person authorised in writing by the Council shall enter or be on any land or premises used by the Council for the depositing or rubbish, garbage or refuse except for the purpose of depositing of rubbish, garbage, or refuse.
- (b) No person shall deposit rubbish, refuse or garbage other than at a position on the land designated by an employee of the Council or as indicated by signs.
- (c) No person shall interfere with or remove any material or thing whatsoever at any time from land used by the Council for the deposit of rubbish, refuse or garbage.
- (d) No person shall light or cause to be burnt any rubbish, refuse or garbage on any land used by the Council for the deposit of rubbish, refuse or garbage except at a specified site designated by the Council under such conditions as the Council may impose.
- (e) No person shall deposit any vehicle body or any other material not readily compressible on any land under the control of the local authority except at such place or places as are set aside for the purpose and in accordance with such conditions as the Council may from time to time impose.
- (f) All vehicle bodies and wrecks shall be cut into three (3) sections before being deposited at a site set aside for the depositing of such materials,

(g) A person who deposits or disposes of any rubbish, refuse or garbage or any unwanted material at a place other than a place set aside by the Council for the purpose commits an offence.

[L.S.]

E. V. SEWELL, President.

K. H. FOSKEW Shire Clerk.

Approved by His Excellency the Lieutenant Governor and Administrator in Executive Council this 2nd day of July, 1975.

R. D. DAVIES. Clerk of the Council.

HEALTH ACT, 1911-1975.

Shire of Kellerberrin.

P.H.D. 160/63; Ex. Co. 1872.

WHEREAS under the provisions of the Health Act, 1911, as amended a WHEREAS under the provisions of the Heath Act, 1911, as afficient a local authority may make or adopt by-laws and may alter, amend or repeal any by-laws so made or adopted: Now, therefore, the Shire of Kellerberrin, being a local authority within the meaning of the Act and having adopted the Model By-laws described as Series "A" as published in the Government Gazette on 17th July, 1963 doth hereby resolve and determine that the said adopted by-laws shall be amended as follows:—

PART I.—GENERAL SANITARY PROVISIONS.

After By-law 14 insert a new by-law 14A to read as follows:-

Placement of Rubbish Receptacles.

- 14A. (i) Every occupier shall cause such rubbish receptacle to be placed no more than three (3) metres from the boundary access nearest to point of rubbish collection on the day of the rubbish collection.
 - (ii) Notwithstanding the provision of Clause (i) of this by-law the Council may permit a rubbish receptacle to be placed in any other position, if the age or health of the occupier, would render compliance with this by-law unduly onerous.
 - (iii) It shall be the responsibility of the Local Authority to notify occupiers by public notice the normal day of collection of refuse for any given area in the local authority.

Passed at a meeting of the Kellerberrin Shire Council this 20th day of May, 1975.

[L.S.]

J. K. WALSH,

President.

B. R. THOMPSON

Shire Clerk.

Approved by His Excellency the Lieutenant Governor and Administrator in Executive Council this 2nd day of July, 1975.

> R. D. DAVIES Clerk of the Council,

HOSPITALS ACT, 1927-1973.

WHEREAS by section 22 of the Hospitals Act, 1927-1973, a Board, in respect of any public hospital under its control, may from time to time make by-laws not inconsistent with that Act as to any of the matters specified in subsection (1) of that section; and whereas the Minister of Public Health controls and is the Board pursuant to section 7 of that Act of the public hospitals specified in the First Schedule hereunder and has pursuant to section 22 of that Act made a bylaw 16 in respect of each of the public hospitals in the First Schedule hereunder which by-law was published in the Government Gazette on the 30th August, 1974: Now, therefore, the Minister of Public Health being the Board of having the control of each of the public hospitals specified in the First Schedule hereunder does hereby revoke the by-law 16 published in the

Government Gazette on the 30th August, 1974, in respect of those hospitals and substitute therefor in respect of those hospitals the by-law set forth in the Second Schedule hereunder.

Resolved this 3rd day of July, 1975.

NORMAN E. BAXTER,

Minister of Public Health as the Board of each of the public hospitals above referred to.

First Schedule. Mount Henry Hospital and Sunset Hospital.

Second Schedule.

16. The fees payable for the hospital service granted in or by the hospital shall be at the following rates:—

								Per Day \$
								No Charge
Other Patients	****							30.00
Nursing Home	Beds:							
Patients receiving	ng Inte	ensive	Nursir	ng Car	е			15.10
Patients not rec	eiving	Intens	ive Nu	ırsing	Care			12.10
Ambulant Beds	:							
All Patients	••••				****			4.40
	Patients receiving Patients not recommendate Ambulant Beds	Pensioners Other Patients Nursing Home Beds: Patients receiving Interpatients not receiving Ambulant Beds: All Patients	Pensioners Other Patients Nursing Home Beds: Patients receiving Intensive Patients not receiving Intens Ambulant Beds: All Patients	Pensioners Other Patients Nursing Home Beds: Patients receiving Intensive Nursir Patients not receiving Intensive Nursir Patients Beds: All Patients	Pensioners	Pensioners Other Patients Nursing Home Beds: Patients receiving Intensive Nursing Care Patients not receiving Intensive Nursing Care Ambulant Beds: All Patients	Pensioners Other Patients Nursing Home Beds: Patients receiving Intensive Nursing Care Patients not receiving Intensive Nursing Care Ambulant Beds: All Patients	Pensioners

HOSPITALS ACT, 1927-1973.

WHEREAS by section 22 of the Hospitals Act, 1927-1973, a Board, in respect of any public hospital under its control, may from time to time make by-laws not inconsistent with that Act as to any of the matters specified in subsection (1) of that section; and whereas the Minister of Public Health controls and is the Board pursuant of section 7 of that Act of the public hospitals specified in the First Schedule hereunder and has pursuant to section 22 of that Act made a by-law 16 in respect of the public hospitals specified in the First Schedule hereunder which by-law was published in the Government Gazette on the 30th August, 1974: Now, therefore, the Minister of Public Health being the Board of and having the control of the public hospitals specified in the First Schedule hereunder does hereby revoke the by-law 16 published in the Government Gazette on the 30th August, 1974, in respect of those public hospitals and substitute therefor in respect of those public hospitals the by-law set forth in the Second Schedule hereunder.

Resolved this 3rd day of July, 1975.

NORMAN E. BAXTER, Minister of Public Health as the Board of each of the public hospitals above referred to.

Par Day

First Schedule.

Albany Regional Hospital, Bunbury Regional Hospital and Northam Regional Hospital.

Second Schedule.

By-law.

16. The fees payable for hospital service granted in or by the hospital shall be at the following rates:—

										Pe.	Day
(a)	Hospital Bed	46.									φ
(a)			41 1	· - 4	****						
	Patients to	wnom	me	MOTOL	venic	ie (.T.D	ira Pa	rty 11	asuran	ce)	
	Act, 1943 (a	s amei	nded)	applie	s						30.00
	Patients to	whom	section	on 31A	of t	he Hos	spitals	Act.	1927-19	973	
											30.00
	Other Patier	ats									
	Single Bed										45.00
	All Other Be					• • • • • • • • • • • • • • • • • • • •		K - 44		• • • • •	
								****		••••	30.00
(d)	Outpatient		: :								
	Attendance]										3.50
	Minor Opera	tions									6.00
	Other Items									Δ:	t Cost
(-)	Munaina Hon	na Dad			••••					11	
(6)	Nursing Hon					_					
	Patients rece								****		15.10
	Patients not	receiv	ing Ir	ntensiv	e Nur	sing Ca	are	•			12.10

HOSPITALS ACT, 1927-1973.

WHEREAS by section 22 of the Hospitals Act, 1927-1973, a Board, in respect of any public hospital under its control, may from time to time make by-laws not inconsistent with that Act as to any of the matters specified in subsection (1) of that section; and whereas the Minister of Public Health controls and is the Board pursuant to section 7 of that Act of the public hospitals specified in the First Schedule hereunder and has pursuant to section 22 of that Act made a by-law 16 in respect of each of the public hospitals specified in the First Schedule hereunder which by-law was published in the Government Gazette on the 30th August, 1974: Now, therefore, the Minister of Public Health being the Board of and having the control of each of the public hospitals specified in the First Schedule hereunder does hereby revoke the by-law 16 published in the Government Gazette on the 30th August, 1974, in respect of those public hospitals and substitute therefor in respect of those public hospitals the by-law set forth in the Second Schedule hereunder.

Resolved this 3rd day of July, 1975.

NORMAN E. BAXTER,

Minister of Public Health as the Board of each of the public hospitals above referred to.

First Schedule.

Coolgardie District Hospital and Port Hedland Nursing Home.

Second Schedule.

16. The fees payable for the hospital service granted in or by the hospital shall be at the following rates:—

Patients Receiving Intensive Nursing Care. Per Day \$ 15.10 Patients Not Receiving Intensive Nursing Care. Per Day \$ 12.10

LIST OF MARINE COLLECTORS LICENSES.

Issued during the period 1/4/75 to 30/5/75.

Name; Address; Date; License.

Alliston, Philip John; Exmouth; 21/5/75; 6964.

Baillie, Colin Stanley; 76 Altair Street, Southern Cross; 15/4/75; 6878.

Baker, James Edward; Lot 227 Mason Street, Cranbrook; 8/5/75; 6892.

Bawden, John Henry; 53 York Street, Boulder; 17/4/75; 6880.

Bonomi, Isidoro; 43 Huntie Street, Kalgoorlie; 17/4/75; 6881.

Butterly, Daryl James; 18 Forward Street, Goomalling; 28/4/75; 6888.

Butcher, Robin McBurnie; 5 Jose Street, Corrigin; 10/4/75; 6875.

Carrabba, Luigi; Eas Wyndham; 16/4/75; 6879.

Collins, William Belida; Mary Street, Northampton; 12/5/75; 6895.

Collins, Walter Michael; Kukerin; 8/5/75; 6893.

Cunningham, Roy Dennis; 18 Clarke Road, Morley; 27/5/75; 6908.

Cornell, Edward Ainsley; Murchison River, Kalbarri; 16/5/75; 6902.

Dalley, Basil Charles; 2 North Street, Swanbourne; 18/4/75; 6882.

Delamotte, Sydney Edward; 33 Marian Street, Innaloo; 19/6/75; 6913.

Dixon, Kenneth Evan; 20 Hammersley Street, Esperance; 11/4/75; 6876.

Du-Plessis, Frederick George; 155 Bussell Highway, Margaret River; 21/4/75; 6883.

Goode, Brian; 9 Lenane Street, Moora; 23/6/75; 6915.

Goodliffe, Robert Charles; 127 Sholl Street, Roebourne; 26/5/75; 6906.

Kelly, Allan James; Zero Avenue, Wittenoom; 9/4/75; 6873.

Kousins, Sydney; 40 Learoyd Street, Mt. Lawley; 9/4/75; 6872.

Kuczynski, Szymon; 61 Lanark Street, Mt. Lawley; 9/4/75; 6871.

Latham, Francis Edward; Tammin; 12/5/75; 6896. McKenzie, Robert Davison; 6 Munsie Avenue, Daglish; 12/6/75; 6912.

Mahoney, Douglas Joseph; 330 Stirling Street, Perth; 11/4/75; 6877.

Michael, Edward; Dampier Terrace, Broome: 8/5/75; 6891.

Morris, Reginald John; 1 Crowther Street, Bayswater; 11/6/75; 6911.

Nilsen, Eric Edward; 61 Hotham Street, Meltham; 10/4/75; 6874.

Paterniti, Gaetano; 115 Garratt Road, Bayswater; 24/4/75; 6887.

Powell, Arthur George; Jerramungup; 8/5/75; 6890. Paynter, John; Lake King; 16/5/75; 6903.

Rackley, George Ernest; 31 Central Avenue, Beaconsfield; 12/5/75; 6897.

Raison, Mervyn Cyril; Lot 73 Shield Street, Tammin; 23/6/75; 6914.

Reynolds, Leonard; 39 Bennett Street, Lake Grace; 8/5/75; 6889.

Ryan, George Marcel; 1 Grey Street, Bayswater; 14/5/75; 6900.

Scadden, Jack; Sholl Street, Roebourne; 26/5/75; 6905.

Sobott, Jack Bruno; 64 Stockley Road, Bunbury; 21/4/75; 6885.

Timewell, Rodney Maxwell; 9 Quince Way, Coolbellup; 21/4/75; 6886.

Tope, Rodney George; 56 Valentine Avenue, Dianella; 3/6/75; 6909.

Truran, Joseph; Yellowdine, via Southern Cross; 21/4/75; 6884.

Tweedale, George; Lot 282 Bernard Street, Mt. Helena; 14/5/75; 6898.

Weaire, James Harold; Herbert Street, Toodyay; 26/5/75; 6907.

Wilkes, Ernest Alfred 6 Monfitt Street, Mandurah; 4/6/75; 6910.

White, Kathleen Annie; Pingaring; 14/5/75; 6899.

Woodcock, Wilfred John Charles; Northampton; 8/5/75; 6894.

PROMOTIONS.

Police Commissioner's Office, Perth, 8th July, 1975.

HIS Excellency the Lieutenant Governor and Administrator in Council, has approved promotions in the Western Australian Police Force to have effect from the dates shown.

To be Superintendent:-

Senior Inspector W. T. R. Connolly—1/7/75. Senior Inspector W. C. Handmer—6/9/75.

To be Senior Inspector:—

Inspector R. W. Sexton—1/7/75. Inspector B. H. Larsen—6/9/75.

To be Inspector:-

First Class Sergeant C. J. Cooksley—No. 2157, 1/7/75.

First Class Sergeant E. D. Brown—No. 2165, 1/7/75.

First Class Sergeant F. N. Styants—No. 2166, 1/7/75.

First Class Sergeant R. A. Molloy—No. 2167, 6/9/75.

A. L. M. WEDD, Commissioner of Police.

July 7, 1975.

Police Department, Perth, 8th July, 1975.

HIS Excellency the Lieutenant Governor and Administrator in Council, has approved of the following retirement from the Western Australian Police Force to have effect from the 16th June, 1975:—

Superintendent W. H. Grigo.

A. L. M. WEDD, Commissioner of Police.

POLICE ACT, 1892-1975.

Police Department, Perth, 30th June, 1975.

ACTING pursuant to the powers conferred by section 9 of the Police Act, 1892-1975, I have made the orders set out in the Schedule hereunder.

G. O. A. LEITCH, Acting Commissioner of Police.

ACTING pursuant to the powers conferred by section 9 of the Police Act, 1892-1975, I have approved the orders set out in the Schedule hereunder.

R. J. O'CONNOR, Minister for Police.

Dated the 30th day of June, 1975.

Schedule.

Police Standing Orders.

Principal orders.

1. In these standing orders the Police Standing Orders, 1968, as printed in the *Government Gazette* on the 22nd July, 1968, and also published in the special *Police Gazette* on the 7th August, 1968, and thereafter amended from time to time by notices so printed and published are referred to as the principal orders

Order 505 substitutions. 2. The principal orders are amended by substituting for order 505 the following order—

Composition of Board of Selectors.

- 505. The Board of Selectors referred to in order 504 shall consist of—
 - (a) two Assistant Commissioners, the senior of whom shall be Chairman; and
 - (b) the Chief Superintendent

and in the absence of one of the Assistant Commissioners or the Chief Superintendent, the Commissioner may appoint the Officer in Charge of the Metropolitan Police District to be a member of the Board.

ROAD TRAFFIC ACT, 1974.

Road Traffic Authority, Perth, 4th July, 1975.

HIS Excellency the Lieutenant Governor and Administrator in Executive Council, acting pursuant to the powers conferred by the Road Traffic Act, 1974, has been pleased to make the regulations set out in the Schedule hereto.

R. J. COURT, Chairman, Road Traffic Authority.

Schedule.

Regulations.

Principal 1. In these regulations the Road Traffic (Drivers' Licences) Regulations, 1975 published in the Government Gazette on the 29th May, 1975 are referred to as the principal regulations.

Reg. 14 added.

2. The principal regulations are amended by adding after regulation 13, the following regulation—

Drivers, seventyfive years or more.

- 14. (1) The prescribed intervals for the purpose of subsection (7) of section 48 of the Act are—
 - (a) before the first renewal of a driver's licence after a licence holder has reached 75 years of age;
 - (b) before the first renewal of a driver's licence after a licence holder has reached 78 years of age; and
 - (c) before each renewal of a driver's licence, after a licence holder has reached 80 years of age.

SCHEDULE—continued.

(2) Where a person has, within a period of three years immediately prior to the first renewal of his licence after reaching the age of 75 years, complied with the requirements of paragraph (c) of subsection (2) of section 42 of the Act, or of paragraph (c) of subsection (2) of section 23 of the Traffic Act, 1919, then the provisions of paragraph (a) of subregulation (1) of this regulation shall not apply.

Second Schedule substitution. 3. The principal regulations are amended by substituting for the Second Schedule, the following Schedule—

Second Schedule.

Item No.	Authority	Nature of Offence	Points
1.	Road Traffic Act, S. 61	Dangerous driving, first offence	9
2.	Road Traffic Act, S. 89	Unauthorised use of a motor vehicle	9
3.	Road Traffic Act, S. 54	Failing to stop at scene of an accident	9
4.	Road Traffic Code, Part X	Exceeding the speed limit by more than 45 km/h	5
5.	Road Traffic Code, Part X	Exceeding the speed limit by more than 30 km/h but not more than 45 km/h	4
5A.	Road Traffic Code, Part X	Exceeding the speed limit by more than 15 km/h but not more than 30 km/h	2
6.	Road Traffic Code, Part VI	Failing to yield right of way	3
7.	Road Traffic Act, S. 62	Careless driving, first offence	4
8.	Road Traffic Code, R. 201	Failing to obey signal of a patrolman	3
9.	Road Traffic Code, R. 401	Failing to obey traffic control signal (light)	3
10.	Road Traffic Code, R. 402	Failing to obey traffic sign	2
11.	Road Traffic Code, Part V	Failing to keep to the left	3
12.	Road Traffic Code, Part V	Racing another driver	3
13.	Road Traffic Code, Part V	Improperly overtaking another vehicle	3
14.	Road Traffic Code, Part V	Failing to permit another driver to overtake	3
15.	Road Traffic Code, R. 701	Failing to give way at a pedestrian crossing	3
16.	Road Traffic Code, R. 105	Driving a vehicle which has been declared unroadworthy	3
17.	Road Traffic Code, R. 802	Making improper right turn	2
18.	Road Traffic Code, R. 803	Failing to give proper signal	2
19.	Road Traffic Code, R. 401- 506-801-802	Improper driving in a laned highway	2
20.	Road Traffic Code, R. 509	Following too closely behind an- other vehicle	2

ROAD TRAFFIC ACT, 1974.

Road Traffic Authority, Perth, 4th July, 1975.

HIS Excellency the Lieutenant Governor and Administrator in Executive Council, acting pursuant to the powers conferred by the Road Traffic Act, 1974, has been pleased to make the regulations set out in the Schedule hereunder.

R. J. COURT, Chairman, Road Traffic Authority.

Schedule.

Regulations.

Principal 1. In these regulations the Vehicle Standards Regulations, 1975, published in the Government Gazette on the 29th May, 1975 are referred to as the principal regulations.

Reg. 1006 amended.

- 2. Regulation 1006 of the principal regulations is amended by substituting for subregulation (3) the following subregulation—
 - (3) Every rear vision mirror fitted to vehicles of two tonnes gross vehicle weight and over, except passenger cars and derivatives thereof, shall be at least 150 square centimetres in area.

Regs. 1806, 1807, 1808 and 1809 revoked. 3. The principal regulations are amended by revoking regulations 1806, 1807, 1808 and 1809.

FISHERIES ACT, 1905-1975. (Sections 9 and 11.)

NOTICE

I, PETER VERNON JONES, Minister for Fisheries and Wildlife hereby give notice pursuant to Section 9 and Section 11 of the Fisheries Act 1905–1975 that

(a) the taking of fish by means of nets in the waters specified in Column 1 of the Schedule is prohibited at all times other than the times specified in relation thereto in Column 2 of the schedule; but
(b) the species listed in Column 3 of the schedule may be taken at the times shown in these waters by the means specified in relation thereto in Column 4 of the schedule,

(c) the notice relating to those portions of Western Australian waters specified in the schedule below published in the Government Gazette on the 28th June, 1974 is hereby cancelled; and the proclamations relating to those portions of Western Australian waters specified in the schedule below published in the Government Gazette on the 18th January, 1952; 29th November, 1940 and 20th December, 1940 are hereby cancelled.

Dated at Perth this 25th day of June, 1975.

P. V. JONES. Minister for Fisheries and Wildlife.

SCHEDULE Column 4 Column 3 Column 2 Permitted Times Column 1 Permitted Species Permitted Means Waters where Fishing Restrictions Apply Area 1. Moore River (F.D. 727/74) (a) hand trawl nets;(b) hand scoop nets; and (a) The waters of the Moore River between its Nil Prawns at any time junction with the sea and Boebabbie Bridge (c) dip nets situate approximately 13 kilometres by water from the mouth of the said river Crabs at any time (a) drop nets; and (b) hand scoop nets (a) drop nets; and(b) hand scoop nets (b) The waters of the Indian Ocean lying sea-Marron during the period wards within a radius of 800 metres of the commencing on December in any 16thmouth of the Moore River year and ending on 30th April of the next following year Lancelin (F.D. 727/74) Area 2. (a) drop nets; and All that portion of water bounded by lines Nil Crabs at any time (b) hand scoop nets starting from a point on the high water mark of the Indian Ocean, situate west of the light tower at 31 degrees south latitude, 115 degrees 20 minutes east longitude as shown on Admiralty Chart 1033 corrected to 1967, and extending generally southerly and easterly along that high water mark to the eastern boundary of Reserve 21760; thence southwesterly to the high water mark at the southernmost point of Edwards Island; thence generally northerly along that mark on the eastern shore of that island to its northernmost point; thence northerly to the high water mark at the southernmost point of Lancelin Island; thence generally northerly along that mark on the eastern shore of that island to its northernmost point; and thence northeasterly to the starting point. (Public Plans: 30/80, Lancelin) Area 3. Greenough River (F.D. 727/74)

The whole of the waters of the Greenough Nil (a) hand trawl nets; Prawns at any time (b) hand scoop nets; and River (c) dip nets (a) drop nets; and Crabs at any time (b) hand scoop nets Geraldton Harbour (F.D. 45/40, 727/74) (a) hand trawl nets; All that portion of Geraldton Harbour de-lineated and shown coloured in red on Lands and Nil Prawns at any time (b) hand scoop nets; and (c) dip nets Surveys Miscellaneous Plan 713 (a) drop nets; and Crabs at any time (b) hand scoop nets Area 5. Bowes River (F.D. 727/74)

The whole of the waters of the Bowes River (a) hand trawl nets; Nil Prawns at any time (b) hand scoop nets; and and its tributaries (c) dip nets Crabs at any time (a) drop nets; and (b) hand scoop nets Area 6. Murchison River (F.D. 727/74) (a) The whole of the waters of the Murchison (a) hand trawl nets; Nil Prawns at any time (b) hand scoop nets; River (c) dip nets Crabs at any time (a) droop nets; and (b) The waters of the Indian Ocean within a 800 metre radius of the northwesternmost point of the southern bank at the mouth of (b) hand scoop nets the Murchison River

FISHERIES ACT, 1905-1975.

(Sections 9 and 11)

NOTICE

F&W 638/75

- I, PETER VERNON JONES, being the responsible Minister of the Crown charged for the time being with the administration of the Fisheries Act, 1905–1975 acting in exercise of the powers conferred by Sections 9 and 11 of the Act hereby declare that:—
 - (a) the taking of fish by means of nets in the waters specified in Column 1 of the Schedule hereto is prohibited at all times other than the times specified in relation thereto in Column 2 of the Schedule; but
 (b) the species listed in Column 3 of the Schedule may be taken at the times shown in these waters by the means specified

 - in relation thereto in Column 4 of the Schedule,
 (c) the notices relating to those portions of Western Australian Waters specified in the Schedule below published in the Government Gazette on May 27, 1966; April 28, 1967 and May 23, 1969 are hereby cancelled.

Dated at Perth this 25th day of June, 1975.

P. V. JONES, Minister for Fisheries and Wildlife.

SCHEDULE

Column 1 Waters where Fishing Restrictions Apply	Column 2 Permitted Times	Column 3 Permitted Species	Column 4 Permitted Means
Arca 1. Channel Entrance Oyster Harbour F.D. 81/39, 50/20 The waters of Channel Entrance between King George's Sound and Oyster Harbour, south of a line drawn in an easterly direction from a point on the foreshore 200 metres north of Emu	Nil	Prawns at any time	(a) hand trawl nets; (b) hand scoop nets; and (c) dip nets
Point to a line drawn in an easterly direction from a point on the foreshore 200 metres south of Emu Point		Crabs at any time	(a) drop nets; and (b) hand scoop nets
Area 2. Oyster Harbour F.D. 81/39, 50/20 All that portion of Oyster Harbour coloured red on Lands and Surveys Miscellaneous Plan 709. Lands and Surveys Public Plan 451C/40.	The period commencing May 1 in any year until October 31 next following, both	Prawns at any time	(a) Hand trawl nets; (b) hand scoop nets; and (c) dip nets
	dates inclusive	Crabs at any time	(a) drop nets; and (b) hand scoop nets.
Area 3. Oyster Harbour F.D. 81/39, 50/20 All that portion of Oyster Harbour coloured blue on Lands and Surveys Miscellaneous Plan 709. Lands and Surveys Public Plan 451C/40	The period commencing May 1 in any year until October 31 next following, both	Prawns at any time	(a) hand trawl nets;(b) hand scoop nets; and(c) dip nets
	dates inclusive	Crabs at any time	(a) drop nets; and (b) hand scoop nets
		All species between 6.00 p.m. each day and 7.00 a.m. on the following day, both times inclusive	Haul nets
Area 4. Princess Royal Harbour F.D. 50/20 All that portion of Princess Royal Harbour delineated and shown bordered in red on Lands and Surveys Miscellaneous Plan 714.	Nil	Prawns at any time	(a) hand trawl nets;(b) hand scoop nets; and(c) dip nets
		Crabs at any time	(a) drop nets; and (b) hand scoop nets
		All species	Drop nets not greater than 2 metres in diameter
Area 5. King River F.D. 81/39, 50/20 The waters of the King River (including tributaries) upwards from the southeastern side of the Lower King River Bridge (situate about 60 metres northwesterly from Point Henty).	Nil	Prawns at any time	(a) hand trawl nets; (b) hand scoop nets; and (c) dip nets
ov medies northwesterly from Tomic Henry).		Crabs at any time	(a) drop nets; and (b) hand scoop nets
		Marron during the period commencing December 16 in any year and ending on April 30 next follow- ing, both dates in- clusive	(a) drop nets; and (b) hand scoop nets

SCHEDULE—continued.

Column I Waters where Fishing Restrictions Apply	Column 2 Permitted Times	Column 3 Permitted Species	Column 4 Permitted Means
Area 6. Kalgan River F.D. 81/39, 50/20 The waters of the Kalgan River (including its tributaries) upwards from the southern side of the Lower Kalgan River Bridge (situate about 60 metres north from White Island).	Nil	Prawns at any time	(a) hand trawl nets;(b) hand sooop nets; and(c) dip nets
oo metres north from white Island).	Crabs at any time	(a) drop nets; and (b) hand scoop nets	
		Marron during the period commencing December 16 in any year and ending on April 30 next follow- ing both dates in- clusive	
Area 7. Taylors Inlet (Nanarup) F.D. 59/25 The waters of Taylors Inlet and the waters of all rivers, streams and creeks flowing into the Inlet	Nil	Prawns at any time	(a) hand trawl nets; (b) hand scoop nets; and (c) dip nets
		Crabs at any time	(a) drop nets; and (b) hand scoop nets

FISHERIES ACT, 1905-1975.

Department of Fisheries and Wildlife, Perth, 25th June, 1975.

F. and W. 644/75.

THE Minister for Fisheries and Wildlife, pursuant to the powers conferred by section 10 of the Fisheries Act, 1905-1975, does hereby declare as follows:—

(a) That with respect to all nets, a net of not more than 365 metres in length having meshes throughout of not less than 63 millimetres shall, when used or intended to be used for catching all species of fish in the waters of the Vasse and Wonnerup Estuaries, be a lawful net.

The proclamation dated the 13th day of October, 1965, published in the *Government Gazette* on 22nd October, 1965, is hereby cancelled.

P. V. JONES, Minister for Fisheries and Wildlife.

FORFEITURES.

THE following leases and licenses, together with all rights, title and interest therein, have this day been forfeited to the Crown under the Land Act, 1933-1972 for the reasons stated.

9th July, 1975.

F. W. BYFIELD, Under Secretary for Lands.

Name; Lease or License; District; Reason; Corres. No.; Plan.

Bunter, F. H.; 3116/5376; Nanson Lots 70-86; non-payment of rent; 436/73; Townsite.

Mennear, A. K. & E. M.; 347/5508; Sussex Location 3621; non-compliance with conditions; 2195/63; 440A/40 C2.

Philmore, J. & Peters, J. C. as executors of the estate of R. Fewster deceased; 55/712; Swan Location 1501; non-compliance with conditions; 7497/97; 28/80.

Smith, M. M.; 3116/5185; Golf Course Big Bell Lot 239; non-compliance with conditions; 1317/39; Townsite.

Whiting, K. A.; 3116/5531; special lease Wellstead Lot 14 for depot and workshop; non-compliance with conditions; 3133/73; Townsite.

ERRATUM.

In Government Gazette (No. 37) of 13th June, 1975 page 1863 the notice of forfeiture commencing.

Swinburn, T.; 353/1813; Denham Estate Lot 447; non-payment of instalment; 571/72; 452C/40D4.

Should have read as follows:---

Swinburn, T.; 353/1813; Denmark Estate Lot 947; non-payment of instalment; 571/72; 452C/ 40D4.

RESERVES.

Department of Lands and Surveys, Perth, 11th July, 1975.

HIS Excellency the Lieutenant Governor and Administrator in Executive Council has been pleased to set apart as Public Reserves the land described below for the purposes therein set forth.

Corres. 4313/74.

ALBANY.—No. 33452 (Holiday Home "Rotary Club of Albany East Incorporated"), Lot No. 926 (647 square metres). (Plan Pt. Redmond 255-4—Hunter Street.)

Corres. 2511/33.

ARMADALE.—No. 33493 (Hallsite "Scouts"), Lot No. 2 (2023 square metres). (Plan K161-4 near Townley Street.)

Corres. 1798/70.

BROOME.—No. 33479 (Community Health Purposes), Lot No. 846 (913 square metres), (Diagram 72858; Plan Broome Sheet 2—Hopton Street.)

Corres. 1614/73.

BULARA.—No. 33502 (Small Bore Rifle Range), Loc. No. 23 (1.6240 hectares). (Diagram 81052; Plan Gordon Downs 4 mile.)

Corres. 1768/74.

CANNING.—No. 33484 (Sewerage Pumping Station), Loc. No. 2614 (562 square metres). (Original Plan 13474; Plan F28-4—Roebuck Drive, Manning)

Corres. 3240/73.

DENHAM.—No. 33517 (Depot Site "Shire of Shark Bay"), Lot No. 223 (6035 square metres). (Diagram 81247; Plan Denham Townsite—Francis Road.)

Corres. 1832/75.

DERBY.—No. 33519 (Community Health Services), Lot Nos. 444 and 448 (4 046 square metres). (Plan 35/1; Plan Derby Townsite—Stanley Street.)

Corres. 1563/73.

ESPERANCE.—No. 33513 (Bore Site), Lot No. 702 (3 600 square metres). (Original Plan 13238; Plan E124-4—Downes Street.)

Corres. 1563/73.

ESPERANCE.—No. 33514 (Bore Site), Lot No. 703 (1829 square metres). (Original Plan 13238; Plan E124-4—Downes, Thompson Streets.)

Corres. 1563/73.

ESPERANCE.—No. 33515 (Bore Site), Lot No. 704 (4045 square metres). (Original Plan 13238; Plan E124-4—Thompson Street.)

Corres. 1629/75.

FITZGERALD.—No. 33501 (Conservation of Flora and Fauna), Loc. No. 1592 (203.4065 hectares). (Original Plan 13475; Plan 392/80D1.)

Corres, 118/69.

GERALDTON.—No. 33485 (Extension to Youth Centre), Lot No. 2359 (757 square metres). (Diagram/Original Plan 10333; Plan G20-4—Marine Terrace.)

Corres. 1676/74.

KALBARRI.—No. 33498 (Rubbish Disposal Site), Lot No. 397 (3.2667 hectares). (Diagram 81191; Plan Kalbarri 26.12 and Regional—Porter Street.)

Corres. 2234/73.

KARRATHA.—No. 33518 (Club and Club Premises Site), Lot No. 1455 (9574 square metres). (Diagram 81204; Plan Karratha 25.23—Searipple Road.)

Corres. 1539/75.

KENT.—No. 33461 (Recreation), Loc. No. 2019 (2.4485 hectares). (Diagram 80817; Plan 446/80 E.1.—near Boxwood Hill Townsite.)

Corres. 1687/72.

KENT.—No. 33503 (Recreation, Golf Course), Loc. No. 2007 (34.6715 hectares). (Diagram 80817; Plan 446/80—near Boxwood Hill Townsite.)

Corres. 2277/72.

LYNDON.—No. 33474 (Protection of Buildings and Use of Youth Organisations), Loc. Nos. 93 and 94 (7.1201 hectares). (Original Plan 13479; Plan Onslow 1:250000.)

Corres 3359/73.

LYNDON.—No. 33512 (Gravel), Loc. No. 108 (19.549 6 hectares). (Diagram 81211; Plan Onslow 1:250 000.)

Corres. 641/75.

MOSMAN PARK.—No. 33465 (Water Supply), Lot No. 609 (409 square metres). (Reserve Diagram No. 13; Plan F25-4—McCabe and Hanlin Streets, Mosman Park.)

Corres. 2427/73

MOSMAN PARK.—No. 33511 (Drainage), Lot No. 604 (115 square metres). (Diagram 80224; Plan F9-4—Edith Street, Mosman Park.)

Corres. 1485/74.

MOULYINNING.—No. 33490 (Water Supply Pipeline), Lot No. 38 (5 143 square metres). Original Plan 13454; Plan Moulyinning Townsite—Slant Road.)

Corres. 1644/75.

NELSON.—No. 33451 (Gravel), Loc. No. 13060 (26.520 6 hectares). (Original Plan 13453; Plan 454B/40 E.1.—Double Bridge Road.)

Corres. 4422/74.

NELSON.—No. 33455 (Conservation of Flora and Fauna), Loc. No. 12681 (270.4843 hectares). (Plan 443/80—Cowerup Road.)

Corres. 9130/19.

NELSON.—No. 33491 (Recreation), Loc. Nos. 11262 and 13138 (4.7322 hectares). (Diagrams 59555, 81228 respectively; Plan 414C/40 Townsite—near Balingup.)

Corres, 1258/75.

NELSON.—No. 33495 (Government Requirements), Loc. No. 12936 (52.0553 hectares). (Original Plan 10781; Plan 454B/40 E.2.)

Corres. 1259/75.

NELSON.—No. 33496 (Government Requirements), Loc. No. 12942 (100.991 8 hectares). (Original Plan 11509; Plan 454B/40 E2.)

Corres. 2219/73.

NORSEMAN.—No. 33499 (Use and Requirements of the Shire of Dundas), Lot No. 25 (1012 square metres). (Original Plan Norseman 88; Plan Norseman Townsite—Angove Street.)

Corres. 1640/69.

PLANTAGENET.—No. 33307 (Recreation), Loc. No. 7251 (3.722 2 hectares). (Original Plan 13369; Plan Elleker Townsite.)

Corres. 1761/24.

PLANTAGENET.—No. 33520 (Recreation and Parkland), Loc. No. 7254 (7.6700 hectares). (Diagram 81218; Plan 446/80 D.1.)

Corres. 1762/24.

PLANTAGENET.—No. 33521 (Recreation and Parkland), Loc. No. 2634 (64.823 0 hectares). (Original Plan Plantagenet 301; Plan 446/80 D.1.)

Corres. 1656/72.

PORT HEDLAND.—No. 33497 (Go Kart Racing Club Site), Lot No. 2529 (7.620 6 hectares). (Diagram 81206; Plan Port Hedland Regional Sheet 6 —West Coastal Highway.)

Corres. 3136/73.

SWAN.—No. 33462 (Sewerage), Loc. No. 9097 (5.1416 hectares). (Original Plan 13459; Plans Perth BG 34/08.40, Swan 35/08.01, 02.03—near Okely and Robertson Roads, Wanneroo.)

Corres. 1478/72.

VICTORIA.—No. 33466 (Conservation of Flora and Fauna), Loc. Nos. 11111 and 11112 inclusive (about 5131 hectares). (Miscellaneous Plan 620; Plans 156/80; 161/80.)

Corres. 1478/72.

VICTORIA.—No. 33475 (Conservation of Flora and Fauna), Loc. Nos. 11113 and 11114 (about 1735 hectares). (Miscellaneous Plan 620; Plans 156/80 and 161/80.

Corres. 1853/63.

WELLINGTON.—No. 33480 (Use and Requirements of Government Employees' Housing Authority), Loc. No. 5178 (1170 square metres). (Diagram 81242; Plan 383A/40—near Wagerup Townsite.)

Corres. 3423/13.

WOOROLOO.—No. 33487 (Government Requirements), Lot No. 41 (42.2077 hectares), (Reserve Plan No. 6; Plan Wooroloo Townsite—Mayo Road.)

Corres. 3346/60.

WYNDHAM.—No. 33486 (Depot Site "Public Works Department"), Lot Nos. 611 and 1366 (1.6103 hectares). (Original Plan 9210; Diagram 81231; Plan Wyndham Sheet 2—Reginald Street.)

F. W. BYFIELD, Under Secretary for Lands.

REGAZETTAL AND AMENDMENT OF RESERVE No. 12674.

Department of Lands and Surveys, Perth, 11th July, 1975.

Corres. 2741/10.

HIS Excellency the Lieutenant Governor and Administrator in Executive Council has been pleased to approve, under section 37 of the Land Act, 1933 of the regazettal and amendment of Reserve No. 12674 "Water" to comprise the area shown on Lands and Surveys Reserve Diagram No. 27 and of its area being reduced to about 1691.5677 hectares accordingly. (Plan Laverton 1:250 000.)

F. W. BYFIELD, Under Secretary for Lands.

AMENDMENT OF RESERVES.

Department of Lands and Surveys, Perth, 11th July, 1975.

HIS Excellency the Lieutenant Governor and Administrator in Executive Council has been pleased to approve, under section 37 of the Land Act, 1933-1972, as follows:—

Corres. 8545/OO.—Of the amendment of Reserve No. 7420 (at Laverton) "Hospital" to comprise Laverton lot 213 as surveyed and shown on Original Plan 13363 and of its area being reduced to 3.5485 hectares, accordingly. (Plans Laverton 04.33; 04.34.)

Corres. 11765/O4v5.—Of the amendment of Reserve No. 9701 (Victoria District) "De Grey—Mullewa Stock Route" to exclude the area now distinguished as Victoria location 11112 and of its area being reduced by about 2927 hectares accordingly. (Plans 156/80 and 161/80.)

Corres. 13703/05.—Of the amendment of Reserve No. 10095 to exclude the area described in the schedule hereto and of its area being reduced by about 40.063 9 hectares accordingly.

Schedule.

All that portion of Reserve No. 10095 bounded by lines starting at the southernmost corner of that reserve and extending northerly along the western boundary of that reserve to its intersection with the southern boundary of Reserve 6999; thence easterly along the prolongation of the last mentioned boundary to its intersection with the southeastern boundary of Reserve No. 10095 and thence southwesterly along that boundary to the starting point. (Plan Laverton 1:250 000.)

Corres. 3282/05.—Of the amendment of Reserve No. 11122 (Broome lot 477) "Use and Benefit of Aborigines" to agree with recalculation of area and of its area being reduced to about 26.304 6 hectares, accordingly. (Plan Broome Regional—near Cable Beach Road.)

Corres. 3781/97.—Of the amendment of Reserve No. 14275 (Avon District) "Timber (State Forest)" to exclude Avon location 28482 and the area marked Road both as surveyed and shown on Lands and Surveys Diagram 81095 and of its area being reduced to about 2020.8920 hectares accordingly. (Plan Toodyay 40 Sheet 4.)

Corres. 4397/99 v.2.—Of the amendment of Reserve No. 15195 "Recreation" to comprise Collie Lot 2044 as surveyed and shown on Original Plan 13415 in lieu of Collie Lots 453, 455 and 1202 and of its area being increased to 10.261 7 hectares accordingly. (Plans Collie 31.29, 32.29—River Avenue.)

Corres. 4393/12.—Of the amendment of Reserve No. 17731 (Denmark Estate Lot 208) "Rifle Range" to exclude that portion as comprised in Torbay Agricultural Area Lot 239 as surveyed and shown on Lands and Surveys Diagram 81183 and of its area being reduced to 17.4956 hectares accordingly. (Plan 457A/40—North Hortons Road.).

Corres. 7679/03.—Of the amendment of Reserve No. 20359 (Wyndham lot 411) "Cemetery" to exclude that portion as comprised in Wyndham lot 1366 as surveyed and shown on Lands and Surveys Diagram 81231 and of its area being reduced to 1.4323 hectares accordingly. (Plan Wyndham Sheet 2—Reginald Street.)

Corres. 6344/19.—Of the amendment of Reserve No. 20641 "Excepted from Sale" to comprise Canning Location 2616 as surveyed and shown on Lands and Surveys Original Plan 13478 and of its area being increased to 59.6837 hectares accordingly. (Plan M243-4—Mitchell Road, Bickley.)

Corres. 2511/33.—Of the amendment of Reserve No. 21152 (Canning Location 969 and Armadale lot 2) "Recreation" to exclude Armadale lot 2 and of its area being reduced to 8.0937 hectares, accordingly. (Plan K161-4—Townley Street.)

Corres. 1808/37.—Of the amendment of Reserve No. 21801 (Broome lot 640) "Community Welfare Purposes" to comprise Broome lot 640 as surveyed and shown on Lands and Surveys Diagram 81182 and of its area being reduced to 6.4291 hectares accordingly. (Plan Broome Sheet 2—Dora Street).

Corres. 12146/04.—Of the amendment of Reserve No. 21951 (Geraldton lots 57 and 2359) "Government Buildings" to exclude Geraldton lot 2359 and of its area being reduced to 1366 square metres, accordingly. (Plan G20-4—Marine Terrace).

Corres. 1231/47.—Of the amendment of Reserve No. 22698 (at Albany) "Public Utility, Residential and Business Area" to exclude the area distinguished as Albany lot 926 and of its area being reduced by 647 square metres, accordingly. (Plan Pt. Redmond 255-4—Hunter Street).

Corres. 5028/49.—Of the amendment of Reserve No. 23136 (Bulara District) "Common" to exclude the areas surveyed and shown on Lands and Surveys Diagram 81052 as Bulara Locations 22 and 23 and of its area being reduced by 3.247 8 hectares, accordingly. (Plan Gordon Downs 4 Mile).

Corres. 779/59.—Of the amendment of Reserve No. 25301 (Narrogin lot 1548) "Natives" to comprise Narrogin lot 1548 as surveyed and shown on Lands and Surveys Diagram 80831 and of its area being increased to 10.2353 hectares accordingly. (Plan Narrogin 11.37, 11.38—Great Southern Highway).

Corres. 4350/52.—Of the amendment of Reserve No. 25746 (Swan locations 7007, 7550, 8001) "Recreation" to exclude that portion now comprised in Swan location 9097 surveyed and shown on Lands and Surveys Original Plan 13459 and of its area being reduced to about 110.659 3 hectares accordingly. (Plan Swan 35/08.01, 02.03—near Robertson Road, Wanneroo).

Corres. 4826/51.—Of the amendment of Reserve No. 25467 (Mosman Park Lot 590) "Schoolsite (Buckland Hill)" to exclude the area shown on Lands and Surveys Reserve Diagram No. 13 as Mosman Park Lot 609 and of its area being reduced to 3.4912 hectares accordingly. (Plan F25-4—McCabe and Hanlin Streets, Mosman Park).

Corres. 1341/59.—Of the amendment of Reserve No. 25551 (Plantagenet Locations 6681 and 6682) to comprise Plantagenet Location 6681, 6682 and 7331 as shown bordered red on Lands and Surveys Reserve Diagram No. 28 and of its area being increased to about 12.8269 hectares accordingly. (Plan A60-4—Frenchman Bay Road).

Corres. 2942/61.—Of the amendment of Reserve No. 26622 (Canning location 1896) "Recreation and Drainage" to exclude the area as surveyed and shown on Original Plan 13474 as Canning location 2614 and to comprise Canning location 1896 as surveyed and shown on the said Plan and of its area being reduced to 7923 square metres accordingly. (Plan F28-4—Roebuck Drive, Manning).

Corres. 2460/65.—Of the amendment of Reserve No. 28462 (Swan locations 3230, 8172 and 8926) "Moore River National Park" to include Swan location 8833 as shown on Original Plan 13054 and of its area being increased to about 17546 hectares accordingly. (Plan 30/80 F.1).

Corres. 1853/63.—Of the amendment of Reserve No. 28473 (Wellington Location 4992) "Schoolsite" to exclude Wellington Location 5178 and the area shown coloured brown both as surveyed and shown on Lands and Surveys Diagram 81242 and of its area being reduced to 4.0953 hectares accordingly. (Plan 383A/40—near Wagerup Townsite).

Corres. 2966/61.—Of the amendment of Reserve No. 28806 (Canning Location 2108) "drainage" to exclude the area surveyed and shown on Lands and Surveys Diagram 81259 as Canning Location 2662 and of its area being reduced to 553 square metres accordingly. (Plan F62-4—High, Johnston Roads, Lynwood).

Corres. 1778/30V.2.—Of the amendment of Reserve No. 29883 (Plantagenet Location 7129) "Waychinicup River Catchment Area" to include Plantagenet Location 3383 and of its area being increased to 6604.469 7 hectares, accordingly. (Plan 450/80 A.B.2.3.).

Corres. 1664/68.—Of the amendment of Reserve No. 30311 Karnup lots 12 to 27 (inclusive) and 37 "Camping" to comprise Karnup lots 12 to 27 (inclusive) and 39 in lieu of Karnup lots 12 to 27 (inclusive) and 37 and of its area remaining unaltered. (Plan Karnup Townsite).

Corres. 5207/00V.4.—Of the amendment of Reserve No. 30806 (at Cottesloe) "Institutional Purposes" to comprise Cottesloe Lots 225 and 346 as surveyed and shown on Original Plan 11975 and of its area being reduced to 1.660 0 hectares, accordingly. (Plan F8-4, F24-4—Curtin Avenue, Mosman Park).

Corres. 2234/73.—Of the amendment of Reserve No. 32320 (Karratha lot 489) "Recreation and Playing Fields" to exclude the area surveyed and shown on Lands and Surveys Diagram 81204 as Karratha lot 1455 and of its area being reduced to 11.983 5 hectares accordingly. (Plan Karratha 25.23—Searipple Road).

Corres. 1461/70.—Of the amendment of Reserve No. 32858 (Swan location 8889) "Parks and Recreation" to exclude that portion now comprised in Swan location 9097 surveyed and shown on Lands and Surveys Original Plan 13459 and of its area being reduced to 51.8672 hectares accordingly. (Plans Perth BG 34/08.40; Swan 35/08.01, 02.03—near Okely Road, Wanneroo).

Corres. 3965/74.—Of the amendment of Reserve No. 32953 (Swan Location 9128) "Drainage" to include Swan Locations 8838 and 9030 and of its area being increased to 1.430 6 hectares accordingly. (Plans Perth 2000; BG 34/14.32, 15.32—Havenvale Crescent, Dianella).

Corres. 2886/67.—Of the amendment of Reserve No. 33328 (Kellerberrin Lots 397 and 400) "Aged Persons Homes" to agree with the recalculation of area and of its area being reduced to 2028 square metres accordingly. (Plan Kellerberrin 03.21—Cornell Street).

F. W. BYFIELD, Under Secretary for Lands.

CHANGE OF PURPOSE OF RESERVES.

Department of Lands and Surveys, Perth, 11th July, 1975.

HIS Excellency the Lieutenant Governor and Administrator in Executive Council has been pleased to approve, under section 37 of the Land Act, 1933-1972, as follows:—

Corres 2137/97 V.2.—Of the purpose of Reserve No. 8581 (Perth Suburban Lot 438) being changed from "Acclimatization Society" to "Zoological Gardens". (Plan Perth 236-4 (Labouchere Road, South Perth).)

Corres. 12326/11.—Of the purpose of Reserve No. 13880 (Onslow Lot 202) from "Road Board Purposes and Camping" to "Shire Purposes and Camping". (Plan Onslow Townsite.)

Corres. 4397/99 V.2.—Of the purpose of Reserve No. 15195 (Collie Lot 2044) being changed from "Recreation" to "Recreation and Parking".

Corres. 105/16 V.2—Of the purpose of Reserve No. 16833 (Muchamulla Agricultural Area Lots 22, 26, 33 and 37 inclusive; Melbourne Locations 3408 to 3411 inclusive) being changed from "Aborigines" to "Use and Benefit of Aborigines". (Plan 31/80 B.C. 1, 58/80 B.C. 4.)

Corres. 612/22.—Of the purpose of Reserve No. 17969 (Greenmount Lot 176) being changed from "Picnic and Camping Ground to "Park". (Plan M163-4 (Leithdale Road, Darlington).)

Corres. 6344/19.—Of the purpose of Reserve No. 20641 (Canning Location 2616) being changed from "Excepted from Sale" to "Water Supply". (Plan M243-4 (Mitchell Road, Bickley).)

Corres. 2137/97 V.2.—Of the purpose of Reserve No. 22503 (Perth Suburban Lots 108, 121, 122, 326 to 330 inclusive) being changed from "Zoological and Acclimatization" to "Zoological Gardens". (Plan P236-4 (Mill Point Road, South Perth)

Corres. 4606/53.—Of the purpose of Reserve No. 23866 (Wittenoom Lots 213 to 216 inclusive) being changed from "Road Board Purposes" to "Shire Purposes". (Plan Wittenoom Townsite.)

Corres. 3356/57.—Of the purpose of Reserve No. 24858 (Wittenoom Lots 101 and 102) being changed from "Road Board Purposes" to "Shire Purposes". (Plan Wittenoom Townsite (Third Street).)

Corres. 452/60.—Of the purpose of Reserve No. 25793 (Windell Location 9) being changed from "Public Utility" to "Park". (Plan Mt. Bruce 1:250 000 (near Wittenoom).)

Corres. 1498/61.—Of the purpose of Reserve No. 27280 (Albany Lots 264, 265 and 266) being changed from "School Hostel Site" to "Public Buildings". (Plan A28-4 (West Street).)

Corres. 7528/96.—Of the purpose of Reserve No. 33096 (Dongara Lot 73) being changed from "Recreation (Arts, Crafts and Youth Activities)" to "Recreation (Arts, Crafts and Youth Activities) and Tourist Information Centre". (Plan Dongara Townsite (Hosken Street).)

F. W. BYFIELD, Under Secretary for Lands.

CANCELLATION OF RESERVES.

Department of Lands and Surveys, Perth, 11th July, 1975.

HIS Excellency the Lieutenant Governor and Administrator in Executive Council has been pleased to approve, under section 37 of the Land Act, 1933-1972, as follows:—

Corres. 1478/72.—Of the cancellation of Reserve No. 413 (Victoria District) "Watering Place for Stock". (Plan 161/80.)

Corres. 264/91.—Of the cancellation of Reserve No. 1900 (Victoria District) "Access to Water". (Plans 161/80.)

Corres. 4618/97.—Of the cancellation of Reserve No. 4320 (Nelson District) "Water". (Plan 415D/40 A.4.)

Corres. 9813/97.—Of the cancellation of Reserve No. 5229 (North Fremantle Lot P10) "Approach to Bridge". (Plan F41, Swan Street.)

Corres. 2603/98.—Of the cancellation of Reserve No. 6072 (North Fremantle Lot 63) "Rechabites Hall". (Plan F24-4 Nicolay Road.)

Corres. 8692/98.—Of the cancellation of Reserve No. 8041 (Kalamunda Lots 232, 237 and 247) "Excepted from Sale". (Plan M210-4 Burns and Byron Roads.)

Corres. 8421/03.—Of the cancellation of Reserve No. 9052 (Elleker lot 80) "Railway Purposes". (Plan Elleker Townsite.)

Corres. 959/07.—Of the cancellation of Reserve No. 10790 (Nelson District) "Timber for Government Requirements", (Plan 415D/40,)

Corres. 695/08.—Of the cancellation of Reserve No. 11258 (Three Springs Lot 58) "Public Buildings (Commonwealth)". (Plan Three Springs Townsite, Railway Road.)

Corres. 644/09V2.—Of the cancellation of Reserve No. 12902 (Victoria District) "Travellers and Stock". (Plans 156/80 and 161/80.)

Corres. 9103/12.—Of the cancellation of Reserve No. 14957 (Nelson District) "Timber—Government Requirements". (Plans 415D/40 A.4, 438A/40 A.1.)

Corres. 3935/13.—Of the cancellation of Reserve No. 15210 (Torbay Lot 79) "Recreation and Agricultural Hall". (Plan 457A/40, North Hortons Road.)

Corres. 4882/13.—Of the cancellation of Reserve No. 15503 (Elleker lot 77) "Church Site (Roman Catholic)". (Plan Elleker Townsite.)

Corres. 3416/15.—Of the cancellation of Reserve No. 16424 (Elleker lot 79) "Church Site (Anglican)". (Plan Elleker Townsite.)

Corres. 3252/26.—Of the cancellation of Reserve No. 19296 (Canning Location 927) "Schoolsite". (Plan M243-4, Mitchell Road, Bickley.)

Corres. 476/17 V.2.—Of the cancellation of Reserve No. 22472 (Collie Lot 1188) "Recreation". (Plan Collie 32.29, near Bridge Street.)

Corres. 6611/49.—Of the cancellation of Reserve No. 23034 (Collie Lot 1816) "Children's Playground". (Plan Collie 32.29, Raymond Street.)

Corres. 1640/69.—Of the cancellation of Reserve No. 30348 (Elleker lots 84 and 85) "Government Requirements". (Plan Elleker Townsite.) Corres. 3965/74.—Of the cancellation of Reserve No. 31943 (Swan Location 8838) "Drain". (Plan Perth 2000, BG 34/14.32, 15.32, Havenvale Crescent, Dianella.)

Corres. 3965/74.—Of the cancellation of Reserve No. 32568 (Swan Location 9030) "Drain". (Plan Perth 2000, BG 34/14.32, 15.32, Havenvale Crescent, Dianella.)

Corres. 2843/65.—Of the cancellation of Reserve No. 32793 (Canning Location 2548) "Use and Requirements of the Town of Canning". (Plan F45-4, Doric Street, Riverton.)

Corres. 529/55.—Of the cancellation of Reserve No. 33263 (Carnarvon Lots 655, 835, 920 and 921) "Use and Requirements of the Shire of Carnarvon". (Plan Carnarvon Central, Butcher Street.)

F. W. BYFIELD, Under Secretary for Lands.

REVOCATION OF PORTION OF ORDERS IN COUNCIL.

Department of Lands and Surveys, Perth, 11th July, 1975.

IT is hereby notified for general information that His Excellency the Lieutenant Governor and Administrator in Executive Council has been pleased to revoke as follows:—

Corres. 4618/97.—That portion of the Order in Council issued under Executive Council Minute No. 3181 dated 14th September, 1910, whereby Reserve No. 4320 (Nelson District) was placed under the control of the Upper Blackwood Road Board and has approved of the cancellation of the appointment of that body as a Board of Management to control and manage the said reserve.

Corres. 11927/05.—The Order in Council issued under Executive Council Minute No. 3057 dated 22nd May, 1918, whereby Reserve No. 10163 (Onslow Lot 159) was placed under the control and management of the Ashburton Road Board for the purpose of "Road Board Office Site" and to approve of the cancellation of the appointment of that body as a Board of Management to control and manage the said reserve.

Corres. 5237/05.—That portion of the Order in Council issued under Executive Council Minute No. 1618 dated 26th August, 1931, whereby Reserve No. 12902 (Woondenooka Spring) was placed under the control of the Mullewa Road Board and has approved of the cancellation of the appointment of that body as a Board of Management to control and manage the said reserve.

F. W. BYFIELD, Under Secretary for Lands.

REVOCATION OF ORDERS IN COUNCIL.

Department of Lands and Surveys, Perth, 11th July, 1975.

IT is hereby notified for general information that His Excellency the Lieutenant Governor and Administrator in Executive Council has been pleased to revoke, as follows:—

Corres. 5432/09V.2.—The Order in Council issued under Executive Council Minute No. 244 dated 27th January, 1950 whereby Reserve No. 12936 (Victoria locations 7289 and 7391) was placed under the control of the Mullewa Road Board and has approved of the cancellation of the appointment of that body as a Board of Management to control and manage the said reserve.

Corres. 12326/11.—The Order in Council isued under Executive Council Minute No. 3071 dated 22nd May, 1918 whereby Reserve No. 13880 (Onslow Lot 202) was placed under the control and managementment of the Ashburton Road Board for "Road Board Purposes and Camping" and to approve of the cancellation of the appointment of that body as a Board of Management.

Corres. 3935/13.—The Order in Council issued under Executive Council Minute No. 3472 dated 6th December, 1916 whereby Reserve No. 15210 (Torbay Lot 79) was vested in James Hortin, Phillip W. May, Walter J. Sampson, James Knapp and Alfred Norman Puls in trust for the purpose of "Recreation and Agricultural Hall" and to approve of the cancellation of the relevant Vesting Order accordingly.

Corres. 2434/84V3.—The Order in Council issued under Executive Council Minute No. 2591 dated 8th September, 1926 whereby Reserve No. 19291 was placed under the control and management of the Ashburton Road Board for the purpose of "Common" and to approve of the cancellation of the appointment of that body as a Board of Management to control and manage the said reserve.

Corres. 9272/97.—The Order in Council issued under Executive Council Minute No. 1120 dated 25th May, 1939 whereby Reserve No. 21999 (Onslow Lots 315 and 316) was vested in the Ashburton Road Board in trust for the purpose of "Recreation (Tennis Courts)" and to approve of the cancellation of the relevant Vesting Order accordingly.

Corres. 476/17 V.2.—The Order in Council issued under Executive Council Minute No. 388 dated 25th February, 1948 whereby Reserve No. 22472 (Collie Lot 1188) was vested in the Municipal Council of Collie in trust for the purpose of "Recreation" and to approve of the cancellation of the relevant Vesting Order accordingly.

Corres. 6611/49.—The Order in Council issued under Executive Council Minute No. 90 dated 13th January, 1950 whereby Reserve No. 23034 (Collie Lot 1816) was placed under the control of the Municipal Council of Collie for the purpose of "Children's Playground" and to approve of the cancellation of the appointment of that body as a Board of Management to control and manage the said reserve.

Corres. 4604/53.—The Order in Council issued under Executive Council Minute No. 2051 dated 5th September, 1968, whereby Reserve No. 23864 (Wittenoom Lot 359) was vested in the Shire of Tableland in trust for the purpose of "Sports Ground, Racecourse and Caravan Park" and to approve of the cancellation of the relevant Vesting Order accordingly.

Corres. 4605/53.—The Order in Council issued under Executive Council Minute No. 2562 dated 17th December, 1953 whereby Reserve No. 23865 (Wittenoom Lot 355) was vested in the Tableland Road Board in trust for the purpose of "Park and Recreation" and to approve of the cancellation of the relevant Vesting Order accordingly.

Corres. 4606/53.—The Order in Council issued under Executive Council Minute No. 2567 dated 17th December, 1953 whereby Reserve No. 23866 (Wittenoom Lots 213 to 216 inclusive) was vested in the Tableland Road Board in trust for "Road Board Purposes" and to approve of the cancellation of the relevant Vesting Order accordingly.

Corres. 2048/55.—The Order in Council issued under Executive Council Minute No. 1408 dated 21st July, 1955 whereby Reserve No. 24239 (Onslow Lot 314) was vested in the Shire of Ashburton in trust for the purpose of "Recreation (Children's Playground)", and to aprove of the cancellation of the relevant Vesting Order accordingly.

Corres. 4414/55.—The Order in Council issued under Executive Council Minute No. 1804 dated 1st September, 1965 whereby Reserve No. 24405 (Onslow Lots 301, 302, 304, 404, 450 and 451) was vested in the Shire of Ashburton in trust for the purpose of "Recreation and Caravan Park" and to approve of the cancellation of the relevant Vesting Order, accordingly.

Corres. 3356/57.—The Order in Council issued under Executive Council Minute No. 2160 dated 8th November, 1957 whereby Reserve No. 24858 (Wittenoom Lots 101 and 102) were vested in the Tableland Road Board in trust for "Road Board Purposes" and to approve of the cancellation of the relevant Vesting Order accordingly.

Corres. 1341/59.—The Order in Council issued under Executive Council Minute No. 327 dated 10th February 1960 whereby Reserve No. 25551 (Plantagenet Locations 6681 and 6682) was vested in the Albany Road Board in trust for the purpose of "Recreation" and to approve of the cancellation of the relevant Vesting Order accordingly.

Corres. 1452/58.—The Order in Council issued under Executive Council Minute No. 1912 dated 27th September, 1961 whereby Reserve No. 26089 (Onslow Lot 424) was vested in the Shire of Ashburton in trust for "Municipal Purposes" and to approve of the cancellation of the relevant Vesting Order accordingly.

Corres. 2332/63.—The Order in Council issued under Executive Council Minute No. 2650 dated 16th December, 1964 whereby Reserve No. 27373 (Windell Location 15) was vested in the Shire of Tableland in trust for the purpose of a "Site for a Gun Club and Club Premises" and to approve of the cancellation of the relevant Vesting Order accordingly.

Corres. 7528.—The Order in Council issued under Executive Council Minute No. 1456 dated 4th June, 1975 whereby Reserve No. 33096 (Dongara Lot 73) was vested in the Shire of Irwin in trust for the purpose of "Recreation (Arts, Crafts and Youth Activities)" and to approve of the cancellation of the relevant Vesting Order accordingly.

F. W. BYFIELD, Under Secretary for Lands.

STATE HOUSING ACT, 1946.

Cancellation of Dedication.

Department of Lands and Surveys, Perth, 8th July, 1975.

Corres. 847/44 V3.

IT is hereby notified that His Excellency the Lieutenant Governor and Administrator in Executive Council has been pleased to cancel under the provisions of the State Housing Act, 1946, the dedication of the lands described in the following schedule.

F. W. BYFIELD, Under Secretary for Lands.

Schedule.

Lot or Location No.; Corres. No. Cockburn Sound Location 910; 2422/35. Cockburn Sound Location 1821; 1563/56. Swan Location 6212; 4260/56. Swan Location 7324; 1329/61. Wellington Location 4776; 1336/58. Geraldton Lot 518; 3467/94 V3. Geraldton Lot 1683; 261/60.

CANCELLATION OF DEDICATION.

Department of Lands and Surveys, Perth, 11th July, 1975.

Corres. 5750/49.

HIS Excellency the Lieutenant Governor and Administrator in Executive Council has been pleased to cancel, under the provisions of the State Housing Act, 1946, the dedication of Derby Lots 444 and 448 to the purpose of the said Act.

(Public Plan Derby Townsite (Stanley Street),

F. W. BYFIELD, Under Secretary for Lands.

NAMING OF STREETS.

Shire of Armadale-Kelmscott.

Department of Lands and Surveys, Perth, 11th July, 1975.

Corres. 324/54.

IT is hereby notified for general information that His Excellency the Lieutenant Governor and Administrator in Executive Council has been pleased to approve under section 10 of the Land Act, 1933-1972, of the naming of streets in the Shire of Armadale-Kelmscott as set out in the schedule hereunder.

F. W. BYFIELD, Under Secretary for Lands.

Schedule.

Name: Description.

Beenyup Road—All that portion of Road No. 8972 commencing from the southeastern side of the South Western Highway (Road No. 122) and extending eastward along the northern boundaries of Cockburn Sound Location 632 and portion of Location 616 to its terminus on the northern boundary of the said Location 616.

Abernethy Road—All that portion of Road No. 8972 commencing from the northwestern side of the South Western Highway (Road No. 122) and extending westward along the northern boundaries of Lot 1 of Cockburn Sound Location 560 (Office of Titles Plan 5149), portion of Location 560, through the Armadale-Byford Railway Reserve and again along portion of Location 560, and onwards to and along the northern boundaries of lot 15 (Diagram 9644) and again Location 560; thence northwesterly along the northeastern boundaries of Lot 13 of Serpentine Agricultural Area Lot 11 (Diagram 32074), Lot 21 of Lot 12 (Diagram 38573), Lots 1 to 3 inclusive of Lot 13 (Plan 8207) and Lots 4 to 7 inclusive of Lot 14 (Plan 8207); thence southwesterly along the northwestern boundaries of Peel Estate Lot 221, Lots 220 and 1254; thence again westward along the northern boundaries of Lots 218, 217, 216, 1256 and 215, through the Main Drain Reserve and along the northern boundary of Lot 214 to the northwestern corner of the said Lot 214. (Public Plans F238-4, F239-4, F240-4, K225-4).

NAMING OF STREET.

Shire of Woodanilling.

Department of Lands and Surveys, Perth, 11th July, 1975.

Corres. 2072/71.

IT is hereby notified for general information that His Excellency the Lieutenant Governor and Administrator in Executive Council has been pleased to approve under section 10 of the Land Act, 1933-1972, of the name Quartermaine Road being applied to all that portion of surveyed road; commencing from the southern corner of Kojonup Location 5646 and extending northward along the eastern boundaries of the said Location 5646 and Location 5646 an

(Public Plan Woodanilling 1.50 000).

F. W. BYFIELD, Under Secretary for Lands.

CHANGE OF NAME OF STREET.

Shire of Armadale-Kelmscott.

Department of Lands and Surveys, Perth, 11th July, 1975.

Corres. 3612/70.

IT is hereby notified for general information that His Excellency the Lieutenant Governor and Administrator in Executive Council has been pleased to approve, under section 10 of the Land Act, 1933-1972 of the change of name of Priess Place to Pries Place; commencing from a line in prolongation northeasterly of the northwestern boundary of Lot 79 of Canning Location 31 (Office of Titles Plan 9569) and extending southwesterly along the southeastern boundaries of Lots 79 to 83, inclusive, (Plan 9569) to terminate as a culde-sac on the northwestern boundary of Lot 84 (Plan 9569).

(Public Plan K97-4).

F. W. BYFIELD, Under Secretary for Lands. CHANGE OF NAME OF STREET.

Shire of Kalamunda.

Department of Lands and Surveys, Perth, 11th July, 1975.

Corres. 1446/68.

IT is hereby notified for general information that His Excellency the Lieutenant-Governor and Administrator in Executive Council has been pleased to approve, under section 10 of the Land Act, 1933-1972, of the change of name of Moffat Road to Moffett Road; commencing from the southern side of Welshpool Road (Road No. 4645) and extending southward along the eastern boundary of Kalamunda Lot 146 (Reserve 12083) and onwards southeasterly through Lot 148 (Reserve 28532) and along the northeastern boundary of the said Lot 148 to the northwestern side of Mabel Road.

(Public Plan K18-4.)

F. W. BYFIELD, Under Secretary for Lands.

CHANGE OF NAME OF STREET.

Shire of Mandurah.

Department of Lands and Surveys, Perth, 11th July, 1975.

Corres. 5337/52 V.2.

IT is hereby notified for general information that His Excellency the Lieutenant Governor and Administrator in Executive Council has been pleased to approve, under section 10 of the Land Act, 1933-1972, of the change of name of Scrivener Drive to Marsh Place; commencing from the southeastern side of McLarty Road and extending southwestward along the northwestern boundaries of Lots 13, 12, 11 and 10 of Murray Location 66 (Office of Titles Plan 9412); thence southeastward along the southwestern boundary of the said Lot 10 and Lots 9 and 8 (Plan 9412), Location 1632 (Reserve 31989) and Lot 4 (Plan 9412) and onward to the northwestern corner of Lot 2 (Plan 7472); thence southwestward along the northwestern boundary of the said Lot 2 and a northwestern boundary of the said Lot 2 and a northwestern boundary of Lot 32 (Plan 10140) to terminate on a northeastern boundary of the said Lot 32.

(Public Plan Pi39-4).

F. W. BYFIELD, Under Secretary for Lands.

CHANGE OF NAME OF STREETS.

Shire of Wandering.

Department of Lands and Surveys, Perth, 11th July, 1975.

Corres. 1923/73.

IT is hereby notified for general information that His Excellency the Lieutenant Governor and Administrator in Executive Council has been pleased to approve under section 10 of the Land Act, 1933-1972, of the change of name of roads within the Shire of Wandering as shown delineated in green on Lands and Surveys Miscellaneous Plan 750 and as set out in the schedule hereunder.

Schedule.

Portion of Pumphrey—Narrogin Road to read Pumphrey Road.

Pingelly Road and Portion of Pumphrey— Narrogin Road to read York-Williams Road.

Portion of Pumphrey—Narrogin Road to read Wandering-Narrogin Road.

(Public Plan 379B/40, 379C/40).

F. W. BYFIELD, Under Secretary for Lands.

CHANGE OF NAME OF STREETS.

Shire of Williams.

Department of Lands and Surveys, Perth, 11th July 1975.

Corres 2078/71.

IT is hereby notified for general information that His Excellency the Lieutenant Governor and Administrator in Executive Council has been pleased to approve under section 10 of the Land Act, 1933-1972, of the change of name of roads within the Shire of Williams as shown delineated in green on Lands and Surveys Miscellaneous Plan 691 and as set out in the schedule hereunder.

Schedule.

Congelin Road to read York—Williams Road. Pingelly Road to read York—Williams Road. (Public Plan 384C/40).

F. W. BYFIELD, Under Secretary for Lands.

LAND PURCHASE BOARD.

Cancellation and Appointments of Members.

Department of Lands and Surveys, Perth, 11th July, 1975.

Corres. 11996/03 V.3.

IT is hereby notified that His Excellency the Lieutenant Governor and Administrator in Executive Council has been pleased under section 120 of the Land Act, 1933-1972, to approve of—

- (a) the cancellation of the appointment of Richard Alan Ruttle and Victor Lewis Steffanoni as members of the Land Purchase Board,
- (b) the appointment of Messrs. Gerald Ian Gauntlett, David Paxton Fischer, Ivan Henry Ritchie, Harold Webb and Ian Ambrose Wilkins as members of the Land Purchase Board.

F. W. BYFIELD, Under Secretary for Lands.

ZOOLOGICAL GARDENS ACT, 1972. INTERPRETATION ACT, 1918.

Appointment.

Department of Lands and Surveys, Perth, 11th July, 1975.

Corres. 3296/98 V.3.

HIS Excellency the Lieutenant Governor and Administrator in Executive Council acting under the provisions of the Zoological Gardens Act, 1972 and the Interpretation Act, 1918, has been pleased to appoint Professor Robert Hugh Dunlop to hold office as a member of the Zoological Gardens Board for a term ending 31st October, 1975 and cancel the like appointment of Robert Dunlop Royce resigned.

F. W. BYFIELD, Under Secretary for Lands.

BOXWOOD TOWNSITE.

Amendment of Boundaries.

Department of Lands and Surveys, Perth, 11th July, 1975.

Corres. 1267/61.

IT is hereby notified that His Excellency the Lieutenant Governor and Administrator in Executive Council has been pleased to approve, under section 10 of the Land Act, 1933-1972, of the amendment of the boundaries of Boxwood Hill Townsite to exclude Kent locations 2007 and 2019 as surveyed and shown on Lands and Surveys Diagram 80817.

(Public Plan: Boxwood Hill Townsite).

F. W. BYFIELD, Under Secretary for Lands.

AMENDMENT AND REDESCRIPTION OF BOUNDARIES.

Busselton Townsite.

Department of Lands and Surveys, Perth, 11th July, 1975.

Corres. 7563/12.

IT is hereby notified that His Excellency the Lieutenant Governor and Administrator in Executive Council has been pleased to approve, under section 10 of the Land Act, 1933-1972, of the amendment and redescription of the boundaries of Busselton Townsite, to comprise the area described in the Schedule hereto.

Schedule.

All that portion of land bounded by lines starting from the intersection of the prolongation northerly of the western boundary of Broadwater Suburban Area Lot 29 with the High Water Mark of Geographe Bay and extending generally northeasterly along that mark to the western boundary of Busselton Town Lot 322; thence northwesterly, northeasterly and generally southeasterly along boundaries of that lot to the High Water Mark aforesaid: thence again generally northeasterly along said; thence again generally northeasterly along that mark to the northeastern corner of Sussex Location 4339 (Reserve 26354) as shown on Land Titles Office Plan 6436; thence southeasterly along the northeastern boundary of that location and onwards to and along the easternmost northeastern boundary of Lot 50 to the northern side of Road Number 13670; thence southeasterly crossing that road to the westernmost corner of Lot 25 that road to the westernmost corner of Lot 25 of Location 1 as shown on Land Titles Office Plan 8483; thence southeasterly along the westernmost southwestern boundary of that lot to its westernmost southwestern corner; thence southwestern that the content of th its westernmost southwestern corner; thence southwesterly to the northernmost corner of Part of Lot 3 as shown on Land Titles Office Diagram 5583; thence southwesterly and southerly along boundaries of that lot to the northernmost corner of Lot 2 as shown on Land Titles Office Plan 3557; thence southwesterly along the northwestern boundary of that lot to the eastern side of Ford Road, thence southerly along that side and onwards to a point situate in prolongation easterly of the southern boundary of Busselton Suburban Lot 28, thence westerly to and westerly along the southern boundary of that lot and Lot 27 to the southeastern corner of the last mentioned lot; thence westerly along the southern side of lot; thence westerly along the southern side of the eastern section of Fairlawn Road and onwards crossing the Vasse River to and along the southern side of the western section of Fairlawn Road to the northeastern corner of Sussex Location 377; thence southerly, westerly and northerly along boundaries of that location to the southern side of the western section of Fairlawn Road aforesaid; thence westerly along that side to the western side of West Street; thence northerly along that side to the left bank of the New River; thence generally westerly along that bank to the eastern side of Queen Elizabeth Avenue; thence southerly along that side to the prolongation northeasterly of the southeastern boundary of Location 4348; thence southwesterly to and generally southwesterly along southeastern boundaries of that location and locations 4315 and 4352 to the southern corner of the last mentioned location; thence southwesterly to and along the southeastern boundaries of Lot 65 of Location 6 as shown on Land Titles Office Diagram 36883 and Location 4561 to the southernmost southeastern corner of Lot 95 of Location 6 as shown on Land Titles Office Plan 6014; thence southwesterly, northerly, westerly, again northerly and again westerly along boundaries of that lot and onwards to the southeastern corner of Lot 51 as shown on Land Titles Office Plan 4916; thence westerly along southern boundaries of that lot and Lots 31, 46, 55 and 56 to the eastern side of Dolphin Road; thence northerly along that side to the northwestern side of Bussell Highway; thence generally westerly along that side to the southeastern corner of Broadwater Suburban Lot 24; thence northerly along the eastern boundary of that lot and the eastern boundaries of Sussex locations 123 and 180 to a point situate in prolongation westerly of the southern boundary of Broadwater Suburban Lot 29; thence

easterly to the southwestern corner of that lot, and thence northerly along the western boundary of Suburban Lot 29 and onwards to the starting point.

Land and Surveys Public Plans:

Busselton 1:2000—25.37, 25.36, 25.35, 25.34, 24.34, 24.35, 24.36, 23.36, 23.35, 23.34, 22.34, 22.35.

Broadwater Suburban Area $1:2\ 000-21.25$. Busselton Townsite 413B/40.

F. W. BYFIELD, Under Secretary for Lands.

CUNDERDIN TOWNSITE.

Amendment of Boundaries.

Department of Lands and Surveys, Perth, 11th July, 1975.

Corres No. 11854/04.

It is hereby notified that His Excellency the Lieutenant Governor and Administrator in Executive Council has been pleased to approve, under Section 10 of the Land Act, 1933-1972, of the amendment of the boundaries of Cunderdin Townsite to include the widening of Main Street, Road No. 15386, as delineated and coloured mid brown on Lands and Surveys Original Plan 13381.

Public Plan: Cunderdin Townsite),

F. W. BYFIELD, Under Secretary for Lands.

AMENDMENT AND REDESCRIPTION OF BOUNDARIES.

Laverton Townsite

Department of Lands and Surveys, Perth, 11th July, 1975.

Corres. No. 5949/99V3.

IT is hereby notified that His Excellency the Lieutenant Governor and Administrator in Executive Council has been pleased to approve under Section 10 of the Land Act, 1933-1972, of the amendment and redescription of the boundaries of Laverton Townsite, to comprise the area described in the Schedule hereto.

Schedule.

All that portion of land bounded by lines starting from a point situate 673.47 metres north and 971.94 metres east of the northwestern corner of Reserve 7420 and extending 181 degrees 47 minutes, 1 475.06 metres; thence 271 degrees 47 minutes, 1 342.8 metres; thence 1 degree 47 minutes, 1 475.06 metres and thence 91 degrees 47 minutes, 1 342.8 metres to the starting point.

(Public Plans: Laverton Regional; Laverton 04.33 1:2000; Laverton 04.34 1:2000).

F. W. BYFIELD, Under Secretary for Lands.

Department of Lands and Surveys, Perth, 1st July, 1975.

IT is hereby notified for general information that the Land Board has determined that the following application for land shall be granted.

Exmouth Lots to be Leased for the Purpose of "Paddocking Horses and Grazing".

Exmouth Lot 613 containing 4 hectares to Ronald Albert Beauchamp of 14 Falls Street, Exmouth, W.A.

Exmouth Lot 860 containing 3 hectares to William Harry Ruby of c/o P.O. Box 78, Exmouth. W.A.

Exmouth Lot 861 containing 3 hectares to David Allan Richardson of c/o P.O. Box 72 Exmouth, W.A.

Exmouth Light Industrial Lots.

Exmouth Lot 838 containing 933 square metres to Harold Harmond Dodd and Kathleen Anne Dodd both of 34 Victoria Street, Guildford, W.A.

Exmouth Lot 839 containing 928 square metres to Ulrich Rudat of c/o P.O. Box 269, Exmouth, W.A.

Geraldton Lot 2644 to be leased for the purpose of "Light Industry" and containing 4851 square metres to Terence Albert Powell and Margaret Elsie Powell both of 12 Gilmore Street, Tarcoola, Geraldton, W.A.

F. W. BYFIELD, Under Secretary for Lands.

NOW OPEN.

Broome Lot 981.

Department of Lands and Surveys, Perth, 11th July, 1975.

Corres. 3025/71.

HIS Excellency the Lieutenant Governor and Administrator in Executive Council has been pleased to approve under section 45A of the Land Act, 1933-1972, of Broome Lot 981 being made "Now Open" for sale in fee simple at the purchase price of one thousand dollars (\$1 000) and subject to the payment for improvements at valuation, in cash, should the successful applicant be other than the former lessee.

Applications must be lodged at the Department of Lands and Surveys, Perth.

If there are more applications than one for the lot, the application to be granted will be decided by the Land Board.

(Plan Broome Regional.)

F. W. BYFIELD, Under Secretary for Lands.

NOW OPEN.

Canning Location 2662.

Department of Lands and Surveys, Perth, 11th July, 1975.

Corres. 2966/61.

HIS Excellency the Lieutenant Governor and Administrator in Executive Council has been pleased to approve under section 45A of the Land Act, 1933-1972, of Canning Location 2662 being made "Now Open" for sale in fee simple at the purchase price of five thousand dollars (\$5000).

Applications must be lodged at the Department of Lands and Surveys, Perth.

If there are more applications than one for the lot, the application to be granted will be decided by the Land Board.

(Plan F62-4 (High and Johnston Roads, Lynwood).)

F. W. BYFIELD, Under Secretary for Lands.

NOW OPEN.

Exmouth Lot 715.

Department of Lands and Surveys, Perth, 11th July, 1975.

Corres. 3114/67, V.2.

HIS Excellency the Lieutenant Governor and Administrator in Executive Council has been pleased to approve under section 45A of the Land Act, 1933-1972, of Exmouth Lot 715 being made "Now Open" for sale in fee simple at the purchase price of four thousand dollars (\$4 000) and subject to the payment for improvements at valuation, in cash, should the successful applicant be other than the former lessee.

Applications must be lodged at the Department of Lands and Surveys, Perth.

If there are more applications than one for the lot, the application to be granted will be decided by the Land Board.

(Plan Exmouth Sheet 2 (Warne Street).)

F. W. BYFIELD, Under Secretary for Lands.

NOW OPEN.

Karratha Lot 902.

Department of Lands and Surveys, Perth, 11th July, 1975.

Corres. 779/75.

HIS Excellency the Lieutenant Governor and Administrator in Executive Council has been pleased to approve under section 45A of the Land Act, 1933-1972, of Karratha Lot 902 being made "Now Open" for sale in fee simple at the purchase price of sixty dollars (\$60) plus a service premium of sixty thousand dollars (\$60 000) which is in addition to the purchase price subject to the following condition:—

The purchaser shall erect on the lot purchased a residence to comply with Local Authority by-laws within two years from the date of sale. If this condition shall not have been complied with in the time prescribed, the land shall be absolutely forfeited together with all purchase money and fees that may have been paid.

A transfer of the License will not be approved nor a Crown Grant issued for the lot until the purchaser has complied with the building condition.

Applications must be lodged at the Department of Lands and Surveys, Perth.

If there are more applications than one for the lot, the application to be granted will be decided by the Land Board.

(Plan Karratha 25.23 (Walcott Way).)

F. W. BYFIELD, Under Secretary for Lands.

NOW OPEN.

Roebourne Lot 466.

Department of Lands and Surveys, Perth, 11th July, 1975.

Corres. 1675/75.

HIS Excellency the Lieutenant Governor and Administrator in Executive Council has been pleased to approve under section 45A of the Land Act, 1933-1972, of Roebourne Lot 466 being made "Now Open" for sale in fee simple at the purchase price of five hundred dollars (\$500) and subject to the payment for improvements at valuation, in cash, should the successful applicant be other than the former lessee.

Applications must be lodged at the Department of Lands and Surveys, Perth.

If there are more applications than one for the lot, the application to be granted will be decided by the Land Board.

(Plan Roebourne 10.25.)

F. W. BYFIELD, Under Secretary for Lands.

NOW OPEN.

Seabird Lot 34.

Department of Lands and Surveys, Perth, 11th July, 1975.

Corres, 3792/68.

HIS Excellency the Lieutenant Governor and Administrator in Executive Council has been pleased to approve under section 45A of the Land Act, 1933-1972, of Seabird Lot 34 being made "Now Open" for sale in fee simple at the purchase price of five hundred dollars (\$500) and subject to the payment for improvements at valuation, in cash, should the successful applicant be other than the former lessee.

Applications must be lodged at the Department of Lands and Surveys, Perth.

If there are more applications than one for the lot, the application to be granted will be decided by the Land Board.

(Plan Seabird Townsite (McCormick Street),) F. W. BYFIELD, Under Secretary for Lands.

OPEN FOR SALE.

Jurien Lots 343 to 347 (inclusive).

Department of Lands and Surveys,
Perth, 11th July, 1975.

Corres. 3530/70.

HIS Excellency the Lieutenant Governor and Administrator in Executive Council has been pleased to approve under section 45A of the Land Act, 1933-1972, of Jurien Lots 343 to 347 (inclusive) being made available for sale in fee simple, as one holding, for "Tourist Apartments and Holiday Cottages" at the purchase price of eleven thousand two hundred and fifty dollars (\$11 250) and subject to the following conditions:—

- (a) The purchaser shall erect on the lots purchased "Tourist Apartments and Holiday Cottages" to comply with Local Authority by-laws within two years from the date of sale. If this condition shall not have been complied with in the time prescribed, the land shall be absolutely forfeited together with all purchase money and fees that may have been paid.
 - A transfer of the License will not be approved nor a Crown Grant issued for the lot until the purchaser has complied with the building condition.
- (b) Intending applicants shall submit with their application an outline plan, drawn to scale, showing proposed development within two years from the date of sale.

No person in the service of the Government of the State is allowed to purchase or lease Crown lands without the previous permission of the Governor in writing.

Applications, accompanied by a deposit of \$1 250 must be lodged at the Department of Lands and Surveys, Perth, on or before Wednesday, 6th August, 1975.

Balance of purchase money shall be paid within twelve months from the date of approval of the application by four quarterly instalments on the first days of January, April, July and October.

All applications lodged on or before the closing date will be treated as having been received on that date, and if there are more applications than one for the lots, as one holding, the application to be granted will be decided by the Land Board. (Plan Jurien Townsite (Dalton Street).)

F. W. BYFIELD, Under Secretary for Lands.

NAMING OF COLLINGWOOD PARK.

Portion of Reserve No. 32341.

Department of Lands and Surveys, Perth, 9th July, 1975.

Corres. 1185/63.

IT is hereby notified for general information that the name of "Collingwood Park" has been applied to the land contained in portion of Reserve No. 32341 (Albany Lot 1193) as shown on Lands and Surveys Miscellaneous Plan 793. (Public Plans Albany 14-4, Redmond 254-4.)

F. W. BYFIELD, Under Secretary for Lands.

LOCAL GOVERNMENT ACT, 1960-1975.

Amendment of Resumption.

Department of Lands and Surveys, Perth, 11th July, 1975.

Lands and Surveys File 504/69. THE notice appearing at page 1367 of Government Gazette dated May 16, 1975 is hereby amended to read 15.420 3 hectares being resumed from Yandanooka Estate Lot 135 in lieu of 15.561 2 hectares as published.

K. A. RIDGE, Minister for Lands.

LOCAL GOVERNMENT ACT, 1960-1975.

Amendment of Resumption.

Department of Lands and Surveys,
Perth, 11th July, 1975.

Lands and Surveys File 1341/73.

THE notice appearing under Road No. 28 at page 1874 of Government Gazette dated June 13, 1975, is hereby amended to read "Original Plan 8091" in lieu of Original Plan 8092 as published.

K. A. RIDGE, Minister for Lands.

LOCAL GOVERNMENT ACT, 1960-1975.

Closure of Roads.

WHEREAS, Minister for Lands, being the owner of the land over or along which the undermentioned roads extend has applied to the City of Fremantle to close the said roads which are more particularly described hereunder, that is to say:—

Fremantle.

Corres. 2425/63.

F.25. (a) Portion of Swan Street; from the eastern alignment of Napier Road east to that line extending northwestward from the northern boundary of North Fremantle Lot P7 which fixed the western limit of the section of Swan Street closed by the operation of Act No. 53 of 1963.

- (b) Portion of De Lisle Street; from the southern side of Tydeman Road (Road No. 14156) southward to its terminus at North Fremantle Lot 170.
- (c) The whole of Lukin Road; from the western side of De Lisle Street westerly to its terminus. (Public Plan: F40-4).

WHEREAS, Minister for Lands, being the owner of the land over or along which the undermentioned roads extend has applied to the Town of Albany to close the said roads which are more particularly described hereunder, that is to say:—

Albany.

Corres. 1816/72.

A.323. (a) All those portions of Watkins Road and Palmer Street (delineated and bordered blue on Original Plan 13308).

- (b) All that portion of Watkins Road now comprised in Albany Lot 1246 (delineated and bordered pink on Original Plan 13308).
- (c) All that portion of Palmer Street plus widening along the southeastern boundary of Albany Suburban Lot A22 and the southeastern and northeastern boundaries of Lot 1150 (Reserve No. 27192) from a line joining the southwestern corner of Lot A22 to a northwestern corner of Class "A" Reserve 2682 to the southwestern side of Burt Street. (Public Plan: A29-4).

WHEREAS, Minister for Lands, being the owner of the land over or along which the undermentioned road extends has applied to the Shire of Augusta-Margaret River to close the said road which is more particularly described hereunder, that is to say:—

Augusta-Margaret River.

Corres. 327/87.

A.327. All that portion of the road bounded by lines starting from the intersection of the western boundary of Road No. 15119 with the southern boundary of Road No. 208 and extending southeasterly 30.58 metres; thence 178 degrees 0 minutes, 63.29 metres; thence 270 degrees 1 minute, 30.23 metres; thence 0 degrees 2 minutes, 86.66 metres; thence 96 degrees 53 minutes, 7.36 metres to the starting point. (Public Plan: 441A/40 B1-).

WHEREAS, Minister for Lands, being the owner of the land over or along which the undermentioned roads extend has applied to the Shire of Boulder to close the said roads which are more particularly described hereunder, that is to say:—

Boulder.

Corres. 1724/03.

B.913. (a) The whole of Road No. 9956, as delineated and coloured mid-brown on Lands and Surveys Diagram 60577.

- (b) The whole of Road No. 1349, commencing from the southeastern side of Road No. 1067 and extending southeasterly along the southwestern boundaries of Boulder Town Lots R.671 and R.672, thence northeasterly along the southeastern boundary of the said Lot R.672 to the southwestern side of Road No. 1067.
- (c) All those portions of Road Nos. 1687 and 1067 commencing from a line in prolongation southerly of the eastern side of Road No. 1668 and extending easterly along the southern side of the Boulder Kamballie Railway Reserve, thence southeasterly, northeasterly and again southeasterly through vacant Crown land to a line in prolongation southwesterly of the northwestern side of Road No. 2502. (Public Plans: Kalgoorlie-Boulder, Sheet 3. and 49/80).

WHEREAS, Minister for Lands, being the owner of the land over or along which the undermentioned road extends has applied to the Shire of Boulder to close the said road which is more particularly described hereunder, that is to say:—

Boulder.

Corres. 2111/74.

- B916. (a) The whole of Auckland Way and all that portion of Davidson Street now comprised in Boulder Lots 3596 and 3602 surveyed and shown bordered green and pink respectively in Lands and Surveys Diagram 81010.
- (b) The whole of the truncations at the corners of Lionel Street and Davidson Street and Hughes Street and Davidson Street at the eastern and southern corners of Kalgoorlie Lot 3507 (Reserve 30821) and as surveyed and shown coloured brown on Lands and Surveys Diagram 74452. (Public Plan: Kalgoorlie-Boulder and Environs 29.36, 30.36.

WHEREAS, Alfred Gordon Reinke, Albert Francis Ladyman and Leslie Ladyman Pty. Limited, being the owners of the land over or along which the undermentioned roads extend have applied to the Shire of Broomehill to close the said roads which are more particularly described hereunder, that is to say:—

Broomehill.

Corres. 3325/69.

B.867 (a) All that portion of surveyed road along the western boundaries of Kojonup Locations 1084, 1082, part of the southern boundary of the said Location 1082 and the western boundary of Location 1083; from the northwestern corner of Location 1084 to the southwestern corner of Location 1083.

(b) All that portion of surveyed road along an eastern, a southern and another eastern boundary of the central severance of Location 2550; from the northeastern corner of the said severance to its southern most southeastern corner. (Public Plan Carlecatup 1:50 000.)

WHEREAS, Clive Graeme Reid, being the owner of the land over or along which the undermentioned road extends has applied to the Shire of Capel to close the said road which is more particularly described hereunder, that is to say:—

Capel.

Corres. 3469/18.

C.856. All that portion of surveyed road adjacent to Wellington Location 2480 and as surveyed and shown bordered blue on Lands and Surveys Diagram 81009. (Public Plan 413B/40 F1.)

WHEREAS, Minister for Lands, being the owner of the land over or along which the undermentioned roads extend has applied to the Shire of Dandaragan to close the said roads which are more particularly described hereunder, that is to say:—

Dandaragan.

Corres. 1629/74.

D.566. (a) All that portion of Catalonia Street, Aragon Street and surveyed Way plus widenings now comprised in Cervantes Lot 229 (Reserve 30838), surveyed and shown on Original Plan 11307.

- (b) All that portion of Aragon Street now comprised in Cervantes Lot 271 (Reserve 30823) surveyed and shown on Original Plan 11307.
- (c) All that portion of Green Street now comprised in Cervantes Lots 264 and 265, surveyed and shown on Original Plan 11307.
- (d) All that portion of Brown Street now comprised in Cervantes Lots 265 to 269 inclusive, surveyed and shown on Original Plan 11307. (Public Plan Cervantes Sheet 4.20.)

WHEREAS the Minister for Lands, being the owner of the land over or along which the undermenroad extends has applied to the Shire of East Pilbara to close the said road which is more particularly described hereunder, that is to say:—

East Pilbara.

Corres. 1970/21.

E.155. The whole of Road No. 6438, leaving Road No. 6436 at the 35 mile post on the Telegraph Line and extending in an east-southeasterly direction to and along the northern side of Stock Route Reserve No. 9700 to a point about 1207 metres eastward of Survey Mark No. C.68. (Public Plans Yarrie and Port Hedland 1:250000.)

WHEREAS, Trevor Clarence Head, William James Head, Francis Clune, Brian Bernard Kelly and Pamela Merle Kelly, being the owners of the land over or along which the undermentioned road extends have applied to the Shire of Gingin to close the said road which is more particularly described hereunder, that is to say:—

Gingin.

Corres. 2298/63.

G.561. The whole of the surveyed road along part of a northern boundary of Swan Location 5294; from the northwestern alignment of Road No. 11507 to its terminus at the eastern boundary of Location 1918. (Public Plan 31/80 D3.)

WHEREAS, Robert Brian Jolley, Dorothy Edith Joan Jolley and Gilbert Dunbar Warren, being the owners of the land over or along which the undermentioned road extends have applied to the Shire of Katanning to close the said road which is more particularly described hereunder, that is to say:—

Katanning.

Corres. 284/39.

K.767. All that portion of surveyed road along the northern boundary of Kojonup Location 675; from the northwestern corner of the said Location to its northeastern corner. (Public Plan: Coyrecup 1:50 000).

WHEREAS, The Minister for Lands, being the owner of the land over or along which the undermentioned road extends has applied to the Shire of Katanning to close the said road which is more particularly described hereunder, that is to say:—

Katanning.

Corres. 2288/72.

K.770. All that portion of Dore Street (Road No. 7376) as surveyed and shown bordered blue on Lands and Surveys Diagram 80815. (Public Plan: Katanning Townsite, north sheet).

WHEREAS, The Shire of Kent, being the owner of the land over or along which the undermentioned road extends has applied to the Shire of Kent to close the said road which is more particularly described hereunder, that is to say:—

Kent.

Corres. 4671/54.

K769. All that portion of Road No. 8315 now comprised in Pingrup lot 87 as delineated and shown bordered pink on Lands and Surveys Diagram 81098. (Public Plan: Pingrup Townsite).

WHEREAS, Florence Mary Wilson and Michael Henry Brooker, being the owners of the land over or along which the undermentioned roads extend have applied to the Shire of Lake Grace to close the said roads which are more particularly described hereunder, that is to say:—

Lake Grace.

Corres. 1385/73.

L.83. (a) All that portion of surveyed road along the northern boundaries of Roe Location 84; from a line in prolongation northerly of the western boundary of the said location to a line in prolongation northerly of the eastern boundary of the said location.

(b) All that portion of surveyed road along the western boundary of Roe Locations 82 and 83 and through Location 85; from a line in prolongation westerly of the northern boundary of Location 82 to a line in prolongation southerly of the eastern boundary of the northeastern severance of Location 85. (Public Plan: 406/80 C1).

WHEREAS, Arthur Thomas Reeve, Edward Roy Liddelow, Keith Donald Liddelow and Edward John Liddelow, being the owners of the land over or along which the undermentioned road extends have applied to the Shire of Manjimup to close the said road which is more particularly described hereunder, that is to say:—

Manjimup.

Corres. 6893/05.

M.887. All that portion of Road No. 2138 along the southern and eastern boundary of Nelson Location 10839 and the southern boundary of Location 7361; from the eastern boundary of Location 1277 to a line joining the southeastern corner of Location 7361 and the northeastern corner of Location 1706. (Public Plan: 439C/40 F4).

This notice hereby supersedes Road Closure Notice No. M.887 appearing in the Government Gazette dated 16th May, 1975.

WHEREAS, Severino Cavazzi, being the owner of the land over or along which the undermentioned road extends has applied to the Shire of Plantagenet to close the said road which is more particularly described hereunder, that is to say:—

Plantagenet.

Corres. 3154/50v2.

P659. The whole of the surveyed road through Plantagenet location 3581, from the eastern boundary of the said location to its southern boundary. (Public Plan: 451A/40 B 1 & 2).

WHEREAS, the Commonwealth of Australia, being the owner of the land over or along which the undermentioned road extends has applied to the Shire of Swan to close the said road which is more particularly described hereunder, that is to say:—

Swan.

Corres. 429/86.

S.184. All that portion of Talbot Road (Surveyed on Land Titles Office Plan 4553 (1)), along the northeastern boundary of Lot 1, of Helena location 20a (Land Titles Office Plan 10245) from a line in prolongation north easterly of the northwestern boundary of Lot 1 to a line in prolongation westerly of the southern boundary of Swan location 8779. (Public Plan: P176-4).

WHEREAS, Florence Maud Gittins, George Thomas Hull and James Robert Hull, being the owners of the land over or along which the undermentioned road extends have applied to the Shire of Tambellup to close the said road which is more particularly described hereunder, that is to say:—

Tambellup.

Corres. 4187/74.

T.196. All that portion of Road No. 8444 along the northwestern boundary of Kojonup Location 2574, the northern boundary of Location 7279 and the northeastern boundary of Location 623; commencing from and terminating on the southern side of Road No. 12546, excluding the intersection of the prolongation northward of the road along the western boundary of Location 7279. (Public Plan 436A/40 A2.)

WHEREAS, Thomas Guiton Pauley, Geoffrey Drummond Smith, Veronica Margaret Leeson, Bernard Dudley Leeson and Wayne Mervyn Leeson, being the owners of the land over or along which the undermentioned roads extend have applied to the Shire of Wickepin to close the said roads which are more particularly described hereunder, that is to say:—

Wickepin.

Corres. 964/14.

W.1003. (a) The whole of the surveyed road and the whole of Road No. 5081 along the northern boundary of the northwestern serverance of Wickepin Agricultural Area Lot 70, the northern and northeastern boundaries of Lot 418, excluding the intersecting portion of Road No. 1995, the northeastern boundary of Lots 453 and 460 (all part Reserve No. 18952), the northeastern and northwestern boundaries of the western severance of Lot 23, part of the northern boundary of Williams Location 13919, the northern and northeastern boundaries of Lot 465 and the northeastern boundary of Lot 74 (Reserve No. 2175); from the eastern boundary of Location 11622 to a line joining the northeastern corner of the said Lot 74 and the southeastern corner of Lot 448.

(b) The whole of the surveyed road along the northwestern boundary of Wickepin Agricultural Area Lot 448; from the northeastern side of the road described in (a) above to a line joining the northwestern corner of the said Lot 448 and the easternmost corner of Lot 24. (Public Plans Woyerling 1: 50 000 B3 and Yilliminning 1:50 000 B-CL)

WHEREAS, George Francis Stanyford Cowcher, Elizabeth Cowcher, George Brown Hogg, John Barry Hogg, Frank Adolph Groth, Dorothy Ellen Groth, Gregory Williams, Douglas Bothwell Medlen, Alan McKenzie Sattler, Olive Jane Hall, Arthur Hall, Reginald Ernest Atherton, Vincent Patrick Kain, William Murray Haddrick, being the owners of the land over or along which the undermentioned roads extend have applied to the Shire of Williams to close the said roads which are more particularly described hereunder, that is to say:—

Williams.

Corres. 346/07.

W.989. (a) The whole of the surveyed road along the southern boundary of Williams Location 4640, along part of the western boundary of Location 4643 and along the southern boundaries of Locations 4643 and 12605; from the southwestern corner of Location 4640 to the southeastern corner of Location 12605.

- (b) The whole of the surveyed road along the western boundary of the southern severance of Williams Location 2661; from the northern boundary of Location 11796 to the southwestern side of Road No. 3415.
- (c) The whole of the surveyed road plus widening including portion of Road Nos. 3415, 4058 and 3001 along the western boundary of Williams Location 12648; thence southeasterly along the southewestern boundary of that location, through Locations 2661 and 2659; thence eastward along part of the southern boundary of Location 2659 and onward along the southern boundary of Location 2679; from the northwestern corner of Location 12648 to a line in prolongation northerly of the western boundary of Location 14353.
- (d) The whole of the surveyed road and all that portion of Road No. 3001, along the most northern boundary of Williams Location 4196; from the eastern boundary of Location 2344 to a line in prolongation northeasterly of the northwestern side of Road No. 4847.
- (e) The whole of the surveyed road along the eastern boundary of Williams Location 6176; from the northeastern corner of the said location to its southeastern corner.
- (f) All that portion of surveyed road along the eastern boundary of Williams Location 2655; from the southern side of Road No. 4847 to a line in prolongation eastward of the southern boundary of the said Location 2655.

- (g) The whole of the surveyed road along the eastern boundary of Williams Location 4770; from the northeastern corner of the said Location to its southeastern corner.
- (h) All that portion of surveyed road extending northward along the eastern boundary of Williams Location 2659, excluding the intersecting portion of Road No. 3020, and along the eastern boundary of Location 2658; from the northern side of the road described in (c) above to the northeastern corner of Location 2658.
- (i) All that portion of Road No. 6285 plus widenings along part of the southern and eastern boundary of Location 2393 and through Location 9685; from the northwestern corner of Location 2665 to a line joining the southeastern corner of Location 2394 with the northernmost northwestern corner of the southern severance of Location 9685.
- (j) The whole of the surveyed road extending eastward through Williams Location 4777, along the northern boundary of Location 4775, 2481 and 2563; from the eastern side of the road described in (i) above to the northeastern corner of Location 2563.
- (k) The whole of the surveyed road along part of the western boundary of Williams Location 4776; from the northern side of the road described in (j) above to the southern side of Road No. 3020.
- (1) All that portion of Road No. 3020 plus widenings commencing from the southeastern side of Road No. 15145 and extending generally easterly through Williams Location 4777 thence northward along part of the eastern boundary of that location to rejoin the southeastern side of Road No. 15145.
- (m) The whole of the surveyed road along the southern boundary of Locations 2759, 2760, part of the western boundary of and the whole of the southern boundary of Location 3967; from the eastern side of the road described in (1) above to the southeastern corner of Location 3967.
- (n) All that portion of surveyed road along part of the western boundary of Williams Location 2416, the western boundary of Locations 2575 and 4507, the western and southwestern boundaries of Location 4707, the western boundary of Locations 2562, 2479 and 2478 excluding the intersecting portion of Road No. 3001, along part of the southern boundary of Location 2478 and along the most western boundary of Location 4722; from the southern side of Road No. 2127 to a line in prolongation westerly of the southern boundary of Location 4722.
- (o) The whole of the surveyed road along part of the southern boundary of Williams Location 4507 and through and along the southern boundary of the northern severance of Location 4708; from the eastern side of the road described in (n) above to the southwestern side of Albany Highway (Road No. 6963).
- (p) The whole of Road No. 3341 along the northern and part of the western boundary of Williams Location 4705, the northern boundary of Location 2480 and the eastern boundary of Location 2562; from the western side of Albany Highway (Road No. 6963) to its terminus along the western boundary of Location 4706. (Public Plans: 384C/40, 385D/40, 410B/40 and 409A/40.)

WHEREAS The State Housing Commission, Sydney Scott, Violet Evelen Scott, Wesfarmers Properties Pty. Ltd., Donald Jesse Dellar and Marion Lorraine Dellar, being the owners of the land over or along which the undermentioned roads extend have applied to the Shire of Wongan-Ballidu to close the said roads which are more particularly described hereunder, that is to say:—

Wongan-Ballidu.

Corres. 3880/64.

W1010. (a) The whole of the surveyed way along the northwestern boundaries of Wongan Hills lots 313 and 314; from the northeastern side of Ackland Street to the western side of lot 315.

(b) All that portion of surveyed way along the northeastern boundary of Wongan Hills lot 312; from the southeastern corner of the said lot to its northeastern corner. (Public Plan: Wongan Hills 24.23.)

And whereas the Council has assented to the said applications. And whereas the Lieutenant Governor and Administrator in Executive Council has approved these requests; it is hereby notified that the said roads are hereby closed.

F. W. BYFIELD, Under Secretary for Lands.

LOCAL GOVERNMENT ACT, 1960-1975.

Department of Lands and Surveys, Perth, 11th July, 1975.

IT is hereby declared that, pursuant to the resolution of the Shire of Manjimup, passed at a meeting of the Council held on or about 27th November, 1973, the undermentioned lands have been set apart, taken or resumed under Section 17 of the Public Works Act, 1902, for the purpose of a new road, that is to say:—

Manjimup.

1218/74 (R 4763).

Road No. 15423 (i) (Mitchell Dean Road): A strip of land varying in width, commencing at the northwestern corner of Nelson Location 9067 and extending as surveyed generally southerly along the western boundaries of the said Location and Location 9066, to and along the western boundaries of Locations 11121 and 7696, through Location 7694 and again along the western boundaries of Locations 7697, 7698, 9030, 7961, through Location 12034 and along the western boundary of Location 9028 to the northern boundary of Road No. 12368.

(ii) (Deviation of part): A strip of land varying in width leaving the western side of the present road within Nelson Location 12034 and extending as delineated and coloured dark brown on Original Plan 13446 southerly through the said location to the northern side of Road No. 12368.

1.8564 hectares being resumed from Nelson Location 12034.

Public Plan 439C/40).

And whereas His Excellency the Lieutenant Governor and Administrator has declared that the said lands have been set apart, taken, or resumed for the purpose of the said roads, and that plans of the said lands might be inspected at the Department of Lands and Surveys, Perth, it is hereby notified that the lands described above are roads within the meaning of the Local Government Act, 1960, subject to the provisions of the said Act.

Dated this 2nd day of July, 1975.

By Order of His Excellency.

K. A. RIDGE, Minister for Lands.

LOCAL GOVERNMENT ACT, 1960-1975.

Department of Lands and Surveys, Perth, 7th July, 1975.

IT is hereby declared that, pursuant to the resolution of the Shire of Manjimup, passed at a meeting of the Council held on or about 1st June, 1964, the undermentioned lands have been set apart, taken, or resumed under section 17 of the Public Works Act, 1902, for the purpose of a new road, that is to say:—

Manjimup.

3886/67 (R3878).

Road No. 4923 (i) (Franklin Street—Widening of part): Those portions of Reserve No. 21763 as delineated and coloured dark brown on Original Plan 10199.

(ii) (Extension): A strip of land 40.23 metres wide, leaving the terminus of the present road within Reserve No. 21763 and extending as delineated and coloured dark brown on Original Plan 10199 southwestward through the said Reserve to the northwestern corner of Manjimup Lot 689.

Road No. 4682 (widening of part): That portion of Reserve No. 21763 as delineated and coloured dark brown on Original Plan 10199.

Road No. 13770: A strip of land 40.23 metres wide, widening in parts, commencing on the southern side of Road No. 4923 within Reserve No. 21763 and extending as delineated and coloured dark brown on Original Plan 10199 southerly through the said Reserve and Nelson Location 2034 to the northern side of Road No. 309.

Road No. 309 (Widening of part): That portion of Nelson Location 7827 (Reserve No. 15063) as delineated and coloured dark brown on Original Plan 10199.

Reserve Nos 21763 and 15063 are hereby reduced by 9.9503 hectares and 2469 square metres accordingly.

1.224.2 hectares being resumed from Nelson location 2034.

(The notice appearing on page 1412 of the Government Gazette dated 23rd May, 1975, is hereby superseded.)

(Public Plans: Manjimup 30.09, 31.09, 31.10 and 32.08.)

And whereas His Excellency the Lieutenant Govnor and Administrator has declared that the said lands have been set apart, taken, or resumed for the purpose of the said roads, and that plans of the said lands might be inspected at the Department of Lands and Surveys, Perth, it is hereby notified that the lands described above are roads within the meaning of the Local Government Act, 1960, subject to the provisions of the said Act.

Dated this 21st day of May, 1975.

By Order of His Excellency,

K. A. RIDGE, Minister for Lands.

LOCAL GOVERNMENT ACT, 1960-1975.

Department of Lands and Surveys, Perth, 11th July, 1975.

IT is hereby declared that, pursuant to the resolution of the Shire of Cranbrook, passed at a meeting of the Council held on or about 20th September, 1974, the undermentioned lands have been set apart, taken, or resumed under section 17 of the Public Works Act, 1902, for the purpose of a new road, that is to say:—

Cranbrook.

4173/74 (R 4746).

Road No. 15415 (i) A strip of land 20.12 metres wide, commencing on the southern boundary of Hay Location 346 and extending as surveyed northwestward through the said location to the southwestern corner of Location 150, thence northerly along the western boundary of the latter mentioned Location to its northwestern corner then westward northwestward and northward along the southern, southwestern and western boundaries of Location 964 to its northwestern corner. Portion of Road No. 1044 is hereby supergooded

(ii) (Deviation of part) A strip of land varying in width, commencing on the western side of the present road on an eastern boundary of Hay Location 346 and extending as delineated and coloured dark brown on Lands and Surveys Diagram 81116, northwestward through the said Location to rejoin the present road on its southern side.

9 897 square metres being resumed from Hay Location 346.

(Public Plan: 444/80 D.1.)

IT is hereby declared that, pursuant to the resolution of the Shire of Dardanup, passed at a meeting of the Council held on or about 25th September, 1974, the undermentioned lands have been set apart, taken, or resumed under section 17 of the Public Works Act, 1902, for the purpose of a new road, that is to say:—

Dardanup.

10936/98 (R 4733).

Road No. 952 (Widening of part) That portion of Wellington Location 3330 as delineated and coloured dark brown on Lands and Surveys Diagram 81108.

Road No. 50 (Widening of part) That portion of Wellington Location 624 as delineated and coloured dark brown on Lands and Surveys Diagram 81108.

 $3\,513$ square metres being resumed from Wellington Location 3330.

470 square metres being resumed from Wellington Location 624.

(Public Plan 411D/40.)

IT is hereby declared that, pursuant to the resolution of the Shire of Denmark, passed at a meeting of the Council held on or about 24th September, 1973, the undermentioned lands have been set apart, taken, or resumed under section 17 of the Public Works Act, 1902, for the purpose of a new road that is to say:—

Denmark.

2521/73 (R.4750).

Road No. 7407 (i) (William Bay Road Extension). A strip of land varying in width commencing on the western side of the present road within Plantagenet Location 2466 and extending as delineated and coloured dark brown on Original Plans 13456 and 13457, generally southerly through the said location and Class "A" Reserve No. 24482 to terminate in the said Reserve.

(ii) (Widening of parts). Those portions of Reserve No. 12046, Crown land and Plantagenet Location 2466 as delineated and coloured dark brown on Original Plan 13456.

Reserve No. 12046 and Class "A" Reserve No. 24482 are hereby reduced by 3 984 square metres and 12.140 6 hectares respectively.

1.820 2 hectares being resumed from Plantagenet Location 2466.

(Public Plan 456B/40.)

IT is hereby declared that, pursuant to the resolution of the Shire of Esperance, passed at a meeting of the Council held on or about 1st August, 1974, the undermentioned lands have been set apart, taken, or resumed under section 17 of the Public Works Act, 1902, for the purpose of a new road, that is to say:—

Esperance.

2917/74 (R.4749).

Road No. 15417. (i) A strip of land 40.23 metres wide, commencing at the northeastern corner of Esperance Location 1741 and extending as surveyed generally southerly along the eastern boundary of the said location to is southeastern corner; thence eastward and southerly along part of the northern and eastern boundaries of Reserve No. 28170 to a southeastern corner of the said Reserve.

- (ii) (Deviations of part). (a) A strip of land varying in width, leaving the southeastern side of the present road within Esperance Location 1742 and extending as delineated and coloured dark brown on Original Plan 13447 southerly to rejoin the present road on the western boundary of Location 1742.
- (b) A strip of land varying in width leaving a southern side of the present road within Esperance Location 1741 and extending as delineated and coloured dark brown on Original Plan 13447 and as surveyed, southeasterly through the said location, Location 1742 and Reserve No. 28170 to rejoin the present road on its western side.

(iii) (Widening of part). That portion of Esperance Location 1742 as delineated and coloured dark brown on Original Plan 13447.

Reserve No. 28170 is hereby reduced by 2.6607 hectares.

1.517 hectares being resumed from Esperance Location 1742.

1.2909 hectares being resumed from Esperance Location 1741.

(Public Plan 424/80 A4.)

IT is hereby declared that, pursuant to the resolution of the Shire of Kalamunda, passed at a meeting of the Council held on or about 13th March, 1975, the undermentioned lands have been set apart, taken, or resumed under section 17 of the Public Works Act, 1902, for the purpose of a new road, that is to say:—

Kalamunda.

2296/59 (R.4747).

Road No. 6457 (widening of part). That portion of Reserve No. 27800 as shown coloured red on Lands and Surveys Miscellaneous Plan 735.

Reserve No. 27800 is hereby reduced by about 5.0829 hectares.

(Public Plan M243-4 and K3-4.)

IT is hereby declared that, pursuant to the resolution of the Shire of Lake Grace, passed at a meeting of the Council held on or about 17th July, 1968, and 2nd June, 1970, the undermentioned lands have been set apart, taken, or resumed under section 17 of the Public Works Act, 1902, for the purpose of a new road, that is to say:—

Lake Grace.

1487/68 (R.3812)

Road No. 15408 (Stubbs Street). A strip of land varying in width, commencing on the eastern side of South Road on the western boundary of Williams Location 14092 and extending as delineated and coloured dark brown on Original Plan 11440 generally eastward through the said location, to and through Locations 14028 (Reserve No. 18058) and 13088 to the northern side of Absolon Street, on the southern boundary of the lastmentioned location.

Road No. 15409. A strip of land 20.12 metres wide, widening at is commencement, commencing on the northern side of Absolon Street on the southern boundary of Williams Location 14092 and extending as delineated and coloured light and dark brown on Original Plan 11929 northward through the said location to terminate within that location.

Reserve No. 18058 is hereby reduced by $1.001\,6$ hectares accordingly.

3.8370 hectares being resumed from Williams Location 14092.

1.1003 hectares being resumed from Williams Location 13088:

(Public Plan Lake Grace Townsite.)

IT is hereby declared that, pursuant to the resolution of the Shire of Wickepin, passed at a meeting of the Council held on or about 3rd December, 1974, the undermentioned lands have been set apart, taken, or resumed under section 17 of the Public Works Act, 1902, for the purpose of a new road, that is to say:—

Wickepin.

4563/74 (R.4741).

Road No. 4515 (widening of part). That portion of Avon Location 23720 as delineated and coloured dark brown on Lands and Surveys Diagram 81148.

1.779 4 hectares being resumed from Avon Location 23720.

(Public Plan Malyalling 1:50 000.)

IT is hereby declared that, pursuant to the resolution of the Shire of Wyndham-East Kimberley, passed at a meeting of the Council held on or about 22nd August 1972, the undermentioned lands have been set apart, taken, or resumed under section 17 of the Public Works Act, 1902, for the purpose of a new road, that is to say:—

Wyndham-East Kimberley.

Lands and Surveys 1371/74 (MR997) M.R.D. 689/

Road No. 13971 (Foreshore Road—widening of parts). Those portions of Wyndham Lots 405 (Reserve No. 29708), Reserve No. 24041 and Crown Land as delineated and coloured dark and mid brown on Original Plan 13372.

Road No. 15405 (Foreshore Road). A strip of land varying in width, commencing on the southern side of Road No. 13971 within Crown Land and extending as delineated and coloured mid brown on Original Plan 13372 southerly and eastward through the said Crown land to a western side of the Great Northern Highway.

Road No. 15406 (Foreshore Road). A strip of land varying in width, commencing on the northern side of Road No. 11469 at the southeastern corner of Wyndham Lot 469 and extending as delineated and coloured dark brown on Original Plan 13372 northerly and northeastward, inside and along the eastern boundary of the said lot, through Lot 1232 (Reserve No. 24041) to the western side of Road No. 13948.

Reserve Nos. 24041 and 29708 are hereby reduced by 9143 square metres and 735 square metres respectively.

1236 square metres being resumed from Wyndham Lot 469.

(Notice of intention to resume gazetted 23rd August, 1974.)

(Public Plan Wyndham Townsite, Sheet 1.)

And whereas His Excellency the Lieutenant Governor and Administrator has declared that the said lands have been set apart, taken, or resumed for the purpose of the said roads, and that plans of the said lands might be inspected at the Department of Lands and Surveys, Perth, it is hereby notified that the lands described above are roads within the meaning of the Local Government Act, 1960, subject to the provisions of the said Act.

Dated this 2nd day of July, 1975.

By Order of His Excellency,

K. A. RIDGE, Minister for Lands.

LICENSED SURVEYORS ACT, 1909-1958. Western Australia.

IT is hereby notified for general information that an examination for candidates wishing to qualify for registration as Licensed Surveyors in Western Australia, under the provisions of the abovementioned Act, will be conducted in the Conference Room, Ground Floor, Department of Lands and Surveys, Cathedral Avenue, Perth, commencing on Monday, the 4th August, 1975, at 9 a.m.

Written application, together with the Statutory fee, must be in the hands of the Secretary not later than 5 p.m. on Friday, the 25th July, 1975.

S. J. STOKES,

Secretary Land Surveyors' Licensing Board, Department of Lands and Surveys, Perth.

METRIC CONVERSION ACT, 1972-1973

(Section 6)

NOTICE

T.P.B. 853/2/19/3

I, EDGAR CYRIL RUSHTON, Minister for Urban Development and Town Planning, acting pursuant to the powers conferred by Section 6 of the Metric Conversion Act, 1972–1973 and with the approval of the Lieutenant Governor and Administrator, do hereby amend the town planning scheme referred to in Part 1 of the Schedule to this notice in the manner set forth in Part 2 of that Schedule with effect on and from the date of the publication of this notice in the Government Gazette.

Dated this 19th day of May, 1975.

E. C. RUSHTON, Minister for Urban Development and Town Planning.

SCHEDULE

PART 1—TOWN PLANNING SCHEME

Town Planning Scheme No. 1 adopted by the Council of the municipality of the Shire of Peppermint Grove under the provisions of the Town Planning and Development Act, 1928 and published in the Government Gazette on the 30th March, 1961 and amended from time to time thereafter in the manner prescribed by that Act.

PART 2-AMENDMENTS

Provision amende	əd	${f Amendment}$
Clause 12		Delete "twenty feet" in lines 4 and 5, substitute "6 m".
Clause 13C		Delete "twelve feet" in line 3 of paragraph (i), substitute "3 · 7 m".
Clause 13G		Delete "18 feet by 8 feet" in lines 3 and 4 of paragraph (ii), substitute "5.5 m by 2.5 m".
Clause 13G		Delete "20 sq. ft." where it appears in "Use 3—Licensed Hotels" in Table I, substitute "2 m2".
Clause 13G		Delete "1 000 sq. ft." wherever it appears in "Use 11—Warehouses, showrooms etc." in Table I, substitute "100 m2".
Clause 13G		Delete "500 sq. ft." where it appears in "Use 12—Light Industry" in Table I, substitute "50 m2".
Clause 13G	•	Delete "1 000 sq. ft." where it appears in "Use 13—Shops" in Table I, substitute "100 m2".
Clause 13G		Delete "400 sq. ft." where it appears in "Usc 14—Administration, commercial etc." in Table I, substitute
		"40 m ² ".
Clause 14		Delete "(30) thirty feet" in lines 1 and 2 of paragraph (a), substitute "9 m".
Clause 14		Delete "30 feet" in line 6 of paragraph (a), substitute "9 m".
Clause 14		Delete "(10) ten feet" in line 1 of paragraph (b), substitute "3 m".
Clause 14		Delete "(20) twenty feet" in lines 4 and 5 of paragraph (b) substitute "6 m".
Clause 14		Delete "(10) ten feet" in line 1 of paragraph (c), substitute "3 m".
Clause 14		Delete "10 feet" in line 7 of paragraph (c), substitute "3 m".
Clause 14		Delete "(30) thirty feet" in line I of paragraph (d), substitute "9 m".
Clause 15		Delete "(10) ten feet" in line 4 and line 5, substitute "3 m".
Clause 20		Delete "8 000 square feet" in lines 3 and 4 of paragraph (a), substitute "740 m2".
Clause 20	•	Delete "one acre" in line 4 of paragraph (b), substitute "4 000 m2".
Clause 20		Delete "two acres" in line 5 of paragraph (b), substitute "8 000 m2".
Clause 20		Delete "2 000 square feet" in line 3 of paragraph (c), substitute "200 m2".
Clause 20		Delete "(20) twenty feet" in line 4 of paragraph (c), substitute "6 m".

Approved by His Excellency the Lieutenant Governor and Administrator in Executive Council this 4th day of June, 1975.

R. D. DAVIES,

Clerk of the Council.

METRIC CONVERSION ACT, 1972-1973

(Section 6)

NOTICE

T.P.B. 853/2/26/2

I, EDGAR CYRIL RUSHTON, Minister for Urban Development and Town Planning, acting pursuant to the powers conferred by Section 6 of the Metric Conversion Act, 1972–1973, and with the approval of the Lieutenant Governor and Administrator, do hereby amend the town planning scheme referred to in Part 1 of the Schedule to this notice in the manner set forth in Part 2 of that Schedule with effect on and from the date of the publication of this notice in the Government Gazette.

Dated this 19th day of May, 1975.

E. C. RUSHTON, Minister for Urban Development and Town Planning.

SCHEDULE

PART I.—TOWN PLANNING SCHEME

The Town Planning Scheme adopted by the Council of the municipality of the Shire of Kwinana under the provisions of the Town Planning and Development Act, 1928 and published in the Government Gazette on the 19th March, 1971 and amended from time to time thereafter in the manner prescribed by that Act.

PART 2—AMENDMENTS

Provision amended	$\mathbf{Amend}_{\mathbf{ment}}$

SCHEDULE—continued

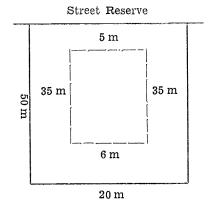
Provision Amended

Amendment

Clause 5.3

Delete all that portion of Clause 5.3 after Table II, substitute the following

"(1) The maximum permissable plot ratio shall be the ratio of the central area of the Lot enclosed by the minimum setbacks from all boundaries as determined by Council, plus ten per cent. (10%) of that central area, to the area of the lot.



A^L is the area of the lot; A° is the central area of the lot enclosed by setbacks from boundaries.

Diagram 1.

Example: For a lot of 1000 m² with dimensions as shown on Diagram 1.

Max. Per. P.R.
$$=$$
 $\frac{507 + 50}{1000}$ $=$ $\frac{557}{1000} =$ 0.557

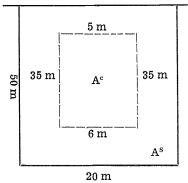
Clause 5.4

Delete all of Clause 5.4, substitute the following.

"5.4 Maximum permissible lot coverage:

The maximum permissible lot coverage of any Lot, except Occupancy Classes 1, 1A and II shall be the area of that lot minus the area contained between the boundaries and the minimum setbacks from all boundaries as specified in clause 5.5.

Maximum Permissible Lot Coverage
$$=$$
 $\frac{A^c}{A^L}$ \times 100 \times Street Reserve \times 100 \times 100



Where, A^L is the area of the Lot;

A^S is the area contained
between boundaries and
setbacks;

A^C = (A^L - A^S) is the

 $A^{c} = (A^{L} - A^{S})$ is the central area of the lot.

Diagram 2

Example: For a lot of 1000 m² with dimensions as shown in Diagram 2.

Max. Per. L.C. =
$$\frac{507 \times 100}{1000}$$
 = 50.7%

[&]quot;Here follows new Tables set out in the same manner as the original Table but with metric quantities in place of imperial quantities,"

SCHEDULE—continued

Provision amended	Amendment
-------------------	-----------

Clause 5.5 ... Delete Table III, substitute the following Table

TABLE III-Minimum Setback from Boundary

		Minin	num Setbacl	k from Boun	daries (in m	etres) for Lo	t Area	
Occupancy Class	Fre	ont	Each	Side	$ m R\epsilon$	ear	Side Abbuting each Side Street	
	Less than 1 000 m ²	More than 1 000 m ²	Less than 1 000 m ²	More than 1 000 m ²	Less than 1 000 m ²	More than 1 000 m ²	Less than 1 000 m ²	More than 1 000 m ²
I Private Dwelling	9 m	9 m	min. or a	storey, 3 m s (1) below te-storeyed	7·5 m	7.5 m	4·5 m	4.5 m
IA Duplex		9 m		3 m per storev	****	7.5 m		4.5 m
II Residential Flat Building:				storey				
(1) Flats		9 m		3 m per storey		9 m		9 m
(2) Patio House	9 m		Nil		6 m		1	ends of each
III Residential Building		9 m	••••	3 m per storey		7.5 m		9 m
IV Dwelling attached to a building of another class	Α.	 		r alama	Aan	redominant	 	lasa
יידוי דו איר דו איר די	3 m	predominar 6 m	ıt occupane, Nil	y class 4.5 m	I 6 m	$6 \mathrm{m}$	оссирансу с : 4·5 m	l 6 m
V Office Building VI Shop	3 m	9 m	Nil	9 m	6 m	9 m	4.5 m	9 m
VII Warehouse	9 m	9 m	3 m	3 m	6 m	6 m	6 m	6 m
VIII Factory:	o m	0 111	0 111	0 111	0 111	0	0 111	
(1) Hazardous or noxious		-			and the second			
Industry	9 m	15 m	4.5 m	6 m	9 m	9 m	9 m	9 m
(2) Other Industries	9 m	9 m	3 m	3 m	6 m	6 m	6 m	6 m
IX Public Building	9 m	9 m	3 m	4.5 m	6 m	6 m	4.5 m	9 m
X Outbuilding	As	predominai	nt occupanc	y class	As p	redominant	occupancy o	elass

⁽¹⁾ Minimum 2·5 m on one side and 1·5 m on the other or, where a garage is incorporated in the side of the structure, 1·5 m on each side.

```
Clause 5 \cdot 6 \dots
                   .... Delete "Sq. ft." in line 5, substitute "m2",
Clause 5 · 6 ....
                        Delete "400 sq. ft." in line 2 of paragraph (1), substitute "40 m2".
Clause 5 \cdot 6 ....
                   .... Delete "550 sq. ft." in line 2 of paragraph (2), substitute "50 m2".
Clause 5 · 6 ....
                   .... Delete "750 sq. ft." in line 2 of paragraph (3), substitute "70 m2".
Clause 5 · 6 ....
                   .... Delete "850 sq. ft." in line 2 of paragraph (4), substitute "80 m2".
                        Delete " 950 sq. ft." in line 2 of paragraph (5), substitute "90 m^2".
Clause 5 \cdot 6 ....
Clause 5 \cdot 7 \dots
                        Delete "20 sq. ft." where it appears in "Occupancy Class III—Residential Buildings: (1)" of Table IV, sub-
                          stitute "2 m2".
                        Delete "200 sq. ft." where it appears in "Occupancy Class III—Resential Buildings: (2)" of Table IV, substitute "20 m²".
Clause 5 · 7 ....
Clause 5 · 7 ....
                        Delete "400 sq. ft." where it appears in "Occupancy Class V-Office Building" of Table IV, substitute
                           40 m2"
                        Delete "1,000 sq. ft." where it appears in "Occupancy Class VII—Warehouse" in Table IV, substitute "100 m2".
Clause 5 · 7 ....
Clause 5 \cdot 7 \dots
                        Delete 500 sq. ft." where it appears in "Occupancy Class VIII-Factory: (1)" of Table IV, substitute "50 m""
                        Delete "1,000 sq. ft." where it appears in "Occupancy Class VIII—Factory: (2)" of Table IV, substitute
Clause 5 \cdot 7 \dots
Clause 5 \cdot 10
                        Delete "three feet" in line 1, substitute "0.9m".
Clause 5·10
                        Delete "three feet" in line 6, substitute "0.9m".
Clause 5·10
                        Delete "fifteen feet" in line 11, substitute "4.5 m".
Clause 5·10
                        Delete "six feet" in line 15, substitute "1.8 m".
Clause 5·14
                        Delete "80 perches" in line 1 of paragraph (1), substitute "2 000 m2".
Clause 5·14
                        Delete "80 perches" in line 1 of paragraph (2), substitute "2 000 m2".
```

METRIC CONVERSION ACT, 1972-1973

(Section 6)

NOTICE

T.P.B. 853/2/25/4

I, EDGAR CYRIL RUSHTON, Minister for Urban Development and Town Planning, acting pursuant to the powers conferred by Section 6 of the Metric Conversion Act, 1972–1973 and with the approval of the Lieutenant Governor and Administrator, do hereby amend the town planning scheme referred to in Part 1 of the Schedule to this notice in the manner set forth in Part 2 of that Schedule with effect on and from the date of the publication of this notice in the Government Gazette.

Dated this 19th day of May, 1975.

E. C. RUSHTON, Minister for Urban Development and Town Planning.

SCHEDULE

PART 1-TOWN PLANNING SCHEME

Town Planning Scheme No. 1 adopted by the Council of the municipality of the Town of Gosnells under the provisions of the Town Planning and Development Act, 1928 and published in the Government Gazette on the 17th May, 1968 and amended from time to time thereafter in the manner prescribed by that Act.

PART 2-AMENDMENTS

Provision	Amen	ded	Amendment
Clause 5			Delete "one half horse power" in line 3 of paragraph (b) of the definition "Home occupation", substitute "0·4 kw".
Clause 5		••••	Delete "1½ horse power" in lines 5 and 6 of paragraph (b) of the definition "Home occupation", substitute "1·25 kw".
Clause 5			Delete "200 square feet" in line 4 and 5 of paragraph (c) of the definition "Home occupation", substitute "20 m2".
Clause 5			Delete "2 (two) square feet" in lines 3 and 4 of paragraph (e) of the definition "Home occupation", substitute " $0 \cdot 2$ m ² ".
Clause 5			Delete "500 square feet" in line 7 of paragraph (f) (ii) of the definition "Home occupation", substitute "50 m2".
Clause 5			Delete "25 feet" in line 10 of paragraph (f) (ii) of the definition "Home occupation", substitute "7.5 m".
Clause 5			Delete "50 gallons" in line 2 of paragraph (i) of the definition "Home occupation", substitute "250 litres".
Clause 23		•	Delete "sixty-six (66) feet" in line 5 of paragraph (1), substitute "20 m".
Clause 23			Delete "eight thousand five hundred (8 500) square feet" in lines 6 and 7 of paragraph (1), substitute "800 m2"
Clause 23			Delete "fifty-six feet" in lines 2 and 3 of paragraph (3), substitute "17 m".
Clause 23		•	Delete "thirty (30) feet" in line 3 of paragraph (3), substitute "9 m".
Clause 23			Delete "forty-nine (49) feet six (6) inches" in line 5 of paragraph (3), substitute "15 m".

[&]quot;Here follows new Tables set out in the same manner as the original Tables but with the metric quantities in place of imperial quantities."

Table No. 5—Delete Table No. 5, substitute the following table.

TABLE 5-RESIDENTIAL "A" ZONE

Minimum Lot Area	Minimum	Maximum No. of Dwelling	Maximum Plot	Minimum	Minimum Set Backs From Boundaries			
	Effective Frontage	Units D.U.	Ratio P.R.	Number of Car Spaces	Front	Side(s)	Rear	
750 m²	18 m	1 (Single Family Detached Unit)	0.30	2 per D.U.	7.5 m	Minimum 2.5 m on one side and 0.9 m on the other or where a garage is incorporated in the side of the structure 0.9 m on each side	7·5 m	
l 350 m²	20 m	2 (duplex)	0.30	2 per D.U.	7.5 m	3m per Storey each side	7·5 m	

Table No. 6-Delete Table No. 6, substitute the following Table.

Minimum Lot Area	Minimum Effective Frontage	Maximum No. of Dwelling Units	Maximum Plot Ratio	Minimum No. of Car Spaces		mum setbacks from Bo	ındaries				
		D.U.	P.R.	Car Spaces	Front	Side(s)	l_ Rear				
680 m²	18 m	1 (Single Family Detached Unit)	,		7·5 m	Minimum 2.5 m on one side and 1.5 m on the other or where a garage is incorporated in the side of the structure 1.5 m on each side					
1 000 m ²	20 m	2 (Duplex)	0.30	2 per D.U.	7.5 m	3m per Storey each side	7.5 m				
$1\ 250\ { m m}^2$	23 m	3 (Triplex)	0.30	2 per D.U.	9 m	,, ,, ,, ,,	7·5 m				
1 500 m ²	25 m	4 (GR Quadruplex)	0.30	2 per D.U.	9 m	,, ,, ,, ,,	7.5 m				
2 000 m ²	30 m	Multiple	0.30	5 D.U. or less	9 m	>> >> >>	9 m				
2 500 m ²	35 m	Multiple	P.R. increases 0.000625 for	—8 spaces. 6-20 D.U.— 1.5 spaces for	9 m	" " "	9 m				
3 000 m ²	40 m	Multiple	each 25 m^2	each 25 m^2	each 25 m^2	each 25 m^2		each D.U. Over 20 D.U.	9 m	>> >> >>	9 m
4 000 m ²	50 m	Multiple	lot area between 2 000 m ² and 1 ha	-30 spaces plus 1 · 25 spaces for each D.U. in excess of 20	9 m	33 33 33 33	9 m				
l ha	60 m	Multiple	0.5	" "	9 m	" " " "	9 m				
		dwelling units	own as "patio ho	ouses", are submi with the consent	tted for a r	houses, such as are minimum group of 4 m Planning Board, a					
300 m ²	12 m	1 (Single Family Patio House)		1 per D.U.	6 m	Nil between Patio Houses 3 m at end of each row					
			SCHEDULE-	-continued							
ovision amend	ed			Amendment	_						
ovision amendo use 24		27 perches (7,350 ·	75 sq. ft.)" in lin			the note to Table No.	5. subst				

Clause 24 Delete "27 perches (7,350·75 sq. ft.)" in line 4 of the first paragraph of the note to Table No. 5, substitute "680 ms". Clause 24 Delete "40 perches (10,890 sq. ft.)" wherever it appears in the note to Table No. 5, substitute "1000 ms". Clause 24 Delete "24 acres" in line 3 of the third last paragraph, substitute "1 ha". Clause 24 Delete "25 feet" in line 6 of the second last paragraph, substitute "6 m". Clause 24 Delete "40 acres" in line 4 of the second last paragraph, substitute "6 m". Clause 24 Delete "40 perches" in line 3 of paragraph (i), substitute "30 m". Clause 24A Delete "90 perches" in line 2 of paragraph (i), substitute "300 ms". Clause 24A Delete "90 perches" in line 3 of paragraph (i), substitute "900 ms". Clause 24A Delete "91 perches" in line 3 of paragraph (i), substitute "900 ms". Clause 24A Delete "30 ft." wherever it appears in paragraph (i), substitute "9 m". Clause 24A Delete "30 ft." in line 3 of paragraph (i), substitute "6 m". Clause 24A Delete "25 ft." in line 3 of paragraph (i) (b), substitute "6 m". Clause 24A Delete "26 ft." in line 3 of paragraph (i) (b), substitute "6 m". Clause 24A Delete "27 ft." in line 3 of paragraph (i) (i), substitute "6 m". Clause 24A Delete "20 ft." in line 3 of paragraph (i) (i), substitute "6 m". Clause 24A Delete "20 ft." in line 3 of paragraph (ii), substitute "6 m". Clause 24A Delete "40 ft." in line 4 of paragraph (ii) (i), substitute "3". Clause 24A Delete "40 ft." in line 3 of paragraph (ii) (i), substitute "6 m". Clause 24A Delete "40 ft." in line 3 of paragraph (ii) (i), substitute "6 m". Clause 24A Delete "40 square ft." in lines 2 and 3 of the fifth paragraph (i), substitute "6 m". Clause 25 Delete "40 square ft." in lines 2 and 3 of the fifth paragraph (i), substitute "6 m". Clause 25 Delete "40 square ft." in lines 2 and 3 of paragraph (i), substitute "6 m". Clause 26 Delete "in line 10 paragraph (ii) (ii), substitute "6 m". Clause 30 Delete "ii line 3 of paragraph (ii), substitute "15 m". Clause 31 Delete	Provision amended	Amendment
Clause 24 Delete "30 perches (10,890 sq. ft.)" wherever it appears in the note to Table No. 5, substitute "1 000 m2". Clause 24 Delete "22 acres" in line 3 of the third last paragraph, substitute "1 ha". Clause 24 Delete "25 acres" in line 4 of the second last paragraph, substitute "8 ha". Clause 24 Delete "25 acres" in line 4 of the second last paragraph, substitute "75 m". Clause 24 Delete "80 feet" in line 6 of the last paragraph, substitute "90 m". Clause 24A Delete "80 perches" in line 2 of paragraph (i), substitute "300 m". Clause 24A Delete "99 feet" in line 3 of paragraph (i), substitute "300 m". Clause 24A Delete "90 perches" in line 6 and 7 of paragraph (i), substitute "300 m". Clause 24A Delete "90 feet" in line 3 of paragraph (i), substitute "9 m". Clause 24A Delete "90 fe." in line 6 of paragraph (v) (a), substitute "9 m". Clause 24A Delete "90 fe." in line 6 of paragraph (v) (a), substitute "9 m". Clause 24A Delete "90 ft." in line 4 of paragraph (v) (b), substitute "3 m". Clause 24A Delete "10 ft." in line 4 of paragraph (v) (b), substitute "3 m". Clause 24A Delete "10 where it appears under the heading "Minimum Distance Apart" of paragraph (vi), substitute "3 m. Clause 24A Delete "10 where it appears in paragraph (vi) (b), substitute "7.5". Clause 24A Delete "40 where it appears in paragraph (vi) (b), substitute "7.5". Clause 24A Delete "40 where it appears in paragraph (vi) (b), substitute "7.5". Clause 24A Delete "40 where it appears in paragraph (vi) (b), substitute "7.5". Clause 24A Delete "40 square ft." in line 3 of paragraph (vi) (b), substitute "7.5". Clause 25 Delete "40 square ft." in line 3 of paragraph (vi) (b), substitute "7.5". Clause 26 Delete "50 feet" in line 4 of paragraph (vi) (b), substitute "7.5". Clause 27 Delete "50 feet" in line 4 of paragraph (vi) (b), substitute "7.5". Table No. 4 Delete "50 feet" in line 4 of paragraph (vi) (b), substitute "10 m". Clause 31 Delete "18 ft. x 8 ft." in line 3 of paragraph (vi) (b), substitute "10 m". Clause 32 Del		
Clause 24 Delete "24 acres" in line 3 of the third last paragraph, substitute "1 ha", Clause 24 Delete "25 feet" in line 6 of the last paragraph, substitute "6 ha", Clause 24 Delete "25 feet" in line 10 of the last paragraph, substitute "6 m", Clause 24 Delete "80 perches" in line 2 of paragraph (i), substitute "30 om "0. Clause 24A Delete "80 perches" in line 10 of the last paragraph, substitute "30 m", Clause 24A Delete "80 perches" in line 6 and 7 of paragraph (ii), substitute "30 m", Clause 24A Delete "30 ft." wherever it appears in paragraph (y) (a), substitute "90 m", Clause 24A Delete "30 ft." wherever it appears in paragraph (y) (a), substitute "6 m", Clause 24A Delete "20 ft." in line 3 of paragraph (y) (a), substitute "6 m", Clause 24A Delete "10", in line 4 of paragraph (y) (b), substitute "6 m", Clause 24A Delete "10", where it appears under the heading "Minimum Distance Apart" of paragraph (yi), substitute "3", Clause 24A Delete "10", where it appears in paragraph (yi) (b), substitute "7.5", Clause 24A Delete "25" where it appears in paragraph (yi) (b), substitute "7.5", Clause 24A Delete "40" where it appears in paragraph (yi) (b), substitute "7.5", Clause 24A Delete "40" where it appears in paragraph (yi) (b), substitute "7.5", Clause 25 Delete "40 square ft." in line 2 and 3 of the fifth paragraph, substitute "5 m", Clause 25 Delete "two thousand (2,000) square feet' in line 6 of paragraph (1), substitute "5 m", Clause 26 Delete "50 feet' in line 6 of paragraph (3), substitute "15 m", Clause 26 Delete "50 feet' in line 6 of paragraph (3), substitute "5 m", Delete "50 feet' in line 6 of paragraph (4), substitute "5 m", Delete "50 feet' in line 6 of paragraph (4), substitute "6 m", Delete "50 feet' in line 6 of paragraph (4), substitute "6 m", Clause 31 Delete "60 feet' in line 6 of paragraph (1), substitute "15 m", Delete "50 feet' in line 6 of paragraph (1), substitute "15 m", Delete "50 feet' in line 6 of paragraph (1), substitute "15 m", Delete "50 feet' in line 6 of paragraph (1), substitute	· · · · · · · · · · · · · · · · · · ·	
Clause 24 Delete "22 acres" in line 3 of the third last paragraph, substitute "8 ha". Clause 24 Delete "25 feet" in line 6 of the last paragraph, substitute "8 ha". Clause 24 Delete "40 revery feet" in line 10 of the last paragraph, substitute "6 m". Clause 24A Delete "80 perches" in line 2 of paragraph (i), substitute "2000 m2". Clause 24A Delete "80 perches" in line 3 of paragraph (i), substitute "300 m2". Clause 24A Delete "12 perches" in line 6 and 7 of paragraph (ii), substitute "300 m2". Clause 24A Delete "30 ft." wherever it appears in paragraph (v) (a), substitute "6 m". Clause 24A Delete "20 ft." in line 6 of paragraph (v) (a), substitute "6 m". Clause 24A Delete "20 ft." in line 3 of paragraph (v) (b), substitute "6 m". Clause 24A Delete "10," in line 4 of paragraph (v) (b), substitute "6 m". Clause 24A Delete "10," in line 4 of paragraph (v) (b), substitute "6 m". Clause 24A Delete "10," in line 4 of paragraph (v) (b), substitute "6 m". Clause 24A Delete "10," where it appears under the heading "Minimum Distance Apart" of paragraph (vi), substitute "metres." Clause 24A Delete "40," where it appears in paragraph (vi) (b), substitute "12". Clause 24A Delete "40 where it appears in paragraph (vi) (c), substitute "12". Clause 24A Delete "40 where it appears in paragraph (vi) (c), substitute "12". Clause 24A Delete "40 square ft." in line 2 of paragraph (v) (b), substitute "12". Clause 25 Delete "streen (16) feet six (6) inches" in line 5 of paragraph (1), substitute "5 m". Clause 25 Delete "streen (16) feet six (6) inches" in line 5 of paragraph (1), substitute "5 m". Clause 26 Delete "streen (16) feet six (6) inches" in line 5 of paragraph (1), substitute "5 m". Clause 27 Delete "streen (16) feet six (6) inches" in line 5 of paragraph (1), substitute "5 m". Clause 28 Delete "10 in 4 of paragraph (10, substitute "15 m". Clause 31 Delete "50 feet" in line 4 of paragraph (10, substitute "15 m". Delete "50 feet" in line 4 of paragraph (1), substitute "6 m". Delete "50 sq. ft." where	Clause 24	Delete "40 perches (10.890 sq. ft.)" wherever it appears in the note to Table No. 5, substitute "1 000 m2".
Clause 24 Delete "20 acres" in line 4 of the second last paragraph, substitute "6 m". Clause 24 Delete "25 feet" in line 6 of the last paragraph, substitute "6 m". Clause 24A Delete "80 perches" in line 2 of paragraph (i), substitute "30 m". Clause 24A Delete "99 feet" in line 3 of paragraph (i), substitute "30 m". Clause 24A Delete "99 feet" in line 3 of paragraph (i), substitute "30 m". Clause 24A Delete "99 feet" in line 3 of paragraph (i), substitute "30 m". Clause 24A Delete "12 perches" in line 6 and 7 of paragraph (i) (a), substitute "0 m". Clause 24A Delete "25 ft.," in line 3 of paragraph (v) (a), substitute "7 5 m". Clause 24A Delete "10 ft.," in line 3 of paragraph (v) (b), substitute "7 5 m". Clause 24A Delete "10 ft.," in line 3 of paragraph (v) (b), substitute "6 m". Clause 24A Delete "10 ft.," in line 3 of paragraph (v) (c), substitute "3 m". Delete "10 ft.," in line 3 of paragraph (v) (c), substitute "3 m". Delete "10 ft.," in line 3 of paragraph (v) (c), substitute "3 m". Delete "40" where it appears in paragraph (vi) (c), substitute "7 5". Clause 24A Delete "40" where it appears in paragraph (vi) (c), substitute "12". Delete "40" where it appears in paragraph (vi) (c), substitute "12". Delete "40 quare ft." in line 2 and 3 of the fifth paragraph, substitute "5 m". Clause 25 Delete "40" where it appears in paragraph (vi) (c), substitute "12". Delete "40" where it appears in paragraph (v) (c), substitute "5 m". Clause 25 Delete "50 feet" in line 4 of paragraph (3), substitute "5 m". Clause 26 Delete "50 feet" in line 4 of paragraph (4), substitute "6 m". Clause 31 Delete "30 feet" in line 4 of paragraph (4), substitute "6 m". Delete "30 feet" in line 4 of paragraph (4), substitute "6 m". Table No. 4 Delete "20 sq. ft." where it appears in "Use 13. Shops", substitute "19 m2". Delete "30 feet" in line 4 of paragraph (4), substitute "6 m". Delete "150 sq. ft. where it appears in "Use 13. Shops", substitute "19 m2". Delete "150 sq. ft. where it appears in "Use 13. Shops", substitute "19 m2". Delet	Clause 24	Delete "2; acres" in line 3 of the third last paragraph, substitute "1 ha".
Clause 24 Delete "25 feet" in line 6 of the last paragraph, substitute "6 m". Clause 24A Delete "Wentry feet" in line 10 of the last paragraph, substitute "6 m". Clause 24A Delete "80 perches" in line 2 of paragraph (i), substitute "2 000 m²". Clause 24A Delete "30 ft." wherever it appears in paragraph (ii), substitute "30 m". Clause 24A Delete "30 ft." wherever it appears in paragraph (v) (a), substitute "6 m". Clause 24A Delete "20 ft." in line 6 of paragraph (v) (a), substitute "6 m". Clause 24A Delete "20 ft." in line 3 of paragraph (v) (b), substitute "6 m". Clause 24A Delete "10," in line 4 of paragraph (v) (b), substitute "6 m". Clause 24A Delete "10," in line 4 of paragraph (v) (b), substitute "7 m". Clause 24A Delete "10," where it appears under the heading "Minimum Distance Apart" of paragraph (vi), substitute "metros." Clause 24A Delete "10," where it appears in paragraph (vi) (b), substitute "7.5". Clause 24A Delete "40, where it appears in paragraph (vi) (b), substitute "7.5". Clause 24A Delete "40," where it appears in paragraph (vi) (b), substitute "7.5". Clause 24A Delete "40 square ft." in line 2 and 3 of the fifth paragraph, substitute "3.7 m2". Clause 25 Delete "sixteen (16) feet six (6) inches" in line 5 of paragraph (1), substitute "5 m". Clause 25 Delete "sixteen (16) feet six (6) inches" in line 5 of paragraph (1), substitute "5 m". Clause 26 Delete "so feet" in line 6 of paragraph (3), substitute "15 m". Clause 30 Delete "so feet" in line 6 of paragraph (3), substitute "15 m". Clause 31 Delete "50 feet" in line 6 of paragraph (4), substitute "5 m". Delete "50 feet" in line 6 of paragraph (4), substitute "5 m". Delete "50 feet" in line 6 of paragraph (4), substitute "15 m". Clause 31 Delete "60 feet" in line 6 of paragraph (4), substitute "6 m". Delete "50 feet" in line 6 of paragraph (6), substitute "10 m". Delete "10 feet" in line 6 of paragraph (6), substitute "10 m". Delete "10 feet" in line 6 of paragraph (6), substitute "10 m". Delete "10 feet" in line 6 of	Clause 24	Delete "20 acres" in line 4 of the second last paragraph, substitute "8 ha".
Clause 24A Delete "So perches" in line 10 of the last paragraph, 2 who substitute "30 00 m2". Clause 24A Delete "90 feet" in line 3 of paragraph (i), substitute "30 00 m2". Clause 24A Delete "90 feet" in line 6 and 7 of paragraph (i), substitute "30 00 m2". Clause 24A Delete "30 ft." wherever it appears in paragraph (i), substitute "30 00 m2". Clause 24A Delete "25 ft." in line 6 of paragraph (y) (a), substitute "9 m2. Clause 24A Delete "26 ft." in line 3 of paragraph (y) (b), substitute "6 m2. Clause 24A Delete "10 ft." in line 4 of paragraph (y) (b), substitute "3 m2. Clause 24A Delete "10 ft." in line 4 of paragraph (y) (b), substitute "3 m2. Clause 24A Delete "10" where it appears under the heading "Minimum Distance Apart" of paragraph (vi), substitute "6 m2. Clause 24A Delete "10" where it appears in paragraph (vi) (b), substitute "7.5". Clause 24A Delete "40" where it appears in paragraph (vi) (b), substitute "12". Clause 24A Delete "40" where it appears in paragraph (vi) (b), substitute "12". Clause 25 Delete "sixteen (16) feet ix (6) inches" in line 5 of paragraph (1), substitute "3 m3. Clause 25 Delete "sixteen (16) feet ix (6) inches" in line 6 of paragraph (1), substitute "5 m3. Clause 26 Delete "sixteen (16) feet ix (6) inches" in line 6 of paragraph (1), substitute "5 m3. Clause 26 Delete "sixteen (16) feet ix (6) inches" in line 6 of paragraph (1), substitute "5 m3. Clause 26 Delete "sixteen (16) feet ix (6) inches" in line 6 of paragraph (1), substitute "5 m3. Clause 26 Delete "sixteen (16) feet ix (6) inches" in line 6 of paragraph (1), substitute "5 m3. Clause 27 Clause 28 Delete "sixteen (16) feet ix (6) inches" in line 6 of paragraph (1), substitute "5 m3. Clause 31 Delete "90 feet" in line 8 of paragraph (3), substitute "6 m3. Clause 32 Delete "18 ft. x 8 ft." in line 8, substitute "5 f m x 2 f m3. Table No. 4 Delete "10 os, ft." where it appears in "Use 12. Light Industry, General Industry", substitute "60 m2". Table No. 4 Delete "10 os, ft. whe	Clause 24	Delete "25 feet" in line 6 of the last paragraph, substitute "7.5 m".
Clause 24A Delete "99 feet" in line 3 of paragraph (i), substitute "30 m". Clause 24A Delete "12 perches" in line 6 and 7 of paragraph (i), substitute "300 m²". Clause 24A Delete "30 ft." wherever it appears in paragraph (v) (a), substitute "7.5 m". Clause 24A Delete "25 ft." in line 6 of paragraph (v) (a), substitute "6 m". Clause 24A Delete "10 ft." in line 4 of paragraph (v) (c), substitute "6 m". Clause 24A Delete "10 ft." in line 4 of paragraph (v) (c), substitute "3 m". Clause 24A Delete "10 ft." in line 4 of paragraph (v) (c), substitute "3". Clause 24A Delete "10" where it appears under the heading "Minimum Distance Apart" of paragraph (vi), substitute "6.5" where it appears in paragraph (vi) (c), substitute "7.5". Clause 24A Delete "40" where it appears in paragraph (vi) (c), substitute "7.5". Clause 24A Delete "40" where it appears in paragraph (vi) (c), substitute "12". Clause 24A Delete "40" where it appears in paragraph (vi) (c), substitute "3.7 m²". Clause 24A Delete "40" where it appears in paragraph (vi) (c), substitute "12". Clause 25 Delete "sixteen (16) feet six (6) inches" in line 5 of paragraph (1), substitute "5 m". Clause 25 Delete "ixiteen (16) feet six (6) inches" in line 3 of paragraph (1), substitute "200 m²". Clause 26 Delete "50 feet" in line 6 of paragraph (3), substitute "15 m". Clause 31 Delete "18 ft. x 8 ft." in line 3, substitute "6.5 m x 2.5 m". Table No. 4 Delete "20 feet" in line 6 of paragraph (4), substitute "6.5 m". Table No. 4 Delete "135 sq. ft." where it appears in "Use 1. Warehouses, Showyooms, storage yards and Motor Transport depots including incidental offices on premises used for such purposes", substitute "10 m²". Table No. 4 Delete "100 sq. ft." where it appears in "Use 12. Light Industry, General Industry", substitute "10 m²". Table No. 4 Delete "100 sq. ft." where it appears in "Use 12. Light Industry, General Industry" substitute "10 m²". Clause 32A Delete "600 sq. ft." where it appears in "Use 12. Light Industry, General Industry" substi	Clause 24	Delete "twenty feet" in line 10 of the last paragraph, substitute "6 m".
Clause 24A Delete "99 feet" in line 3 of paragraph (i), substitute "30 m". Clause 24A Delete "30 ft." wherever it appears in paragraph (v) (a), substitute "9 m". Clause 24A Delete "25 ft." in line 6 of paragraph (v) (a), substitute "7.5 m". Clause 24A Delete "26 ft." in line 3 of paragraph (v) (a), substitute "6 m". Clause 24A Delete "10 ft." in line 4 of paragraph (v) (c), substitute "6 m". Clause 24A Delete "10 ft." in line 4 of paragraph (v) (c), substitute "3 m". Clause 24A Delete "10 ft." in line 4 of paragraph (vi) (c), substitute "3 m". Clause 24A Delete "10" where it appears in paragraph (vi) (b), substitute "7.5". Clause 24A Delete "40" where it appears in paragraph (vi) (c), substitute "7.5". Clause 24A Delete "40" where it appears in paragraph (vi) (c), substitute "7.5". Clause 24A Delete "40" where it appears in paragraph (vi) (c), substitute "7.5". Clause 25 Delete "40" where it appears in paragraph (vi) (c), substitute "10". Clause 25 Delete "sixteen (16) feet six (6) inches" in line 5 of paragraph (1), substitute "200 m2". Clause 26 Delete "sixteen (16) feet six (6) inches" in line 5 of paragraph (1), substitute "5 m". Clause 26 Delete "50 feet" in line 4 of paragraph (3), substitute "15 m". Clause 31 Delete "50 feet" in line 4 of paragraph (4), substitute "6 m". Clause 31 Delete "10 feet" in line 4 of paragraph (4), substitute "15 m". Table No. 4 Delete "250 sq. ft." where it appears in "Use 3. Motels," substitute "1 on m2". Table No. 4 Delete "1000 sq. ft." where it appears in "Use 11. Warehouses, Showrooms, storago yards and Motor Transport depots including incidental offices on premises used for such purposes", substitute "10 m2". Clause 32A Delete "10 sq. ft. where it appears in "Use 12. Light Industry, General Industry' substitute "14 m2". Clause 33 Delete "60 sq. ft." where it appears in "Use 12. Light Industry, General Industry' substitute "15 m". Clause 33 Delete "60 sq. ft." where it appears in "Use 14. Administration, commercial and professional offices", substitut		Delete "80 perches" in line 2 of paragraph (i), substitute "2 000 m ² ".
Clause 24A Delete "12 perches" in line 6 and 7 of paragraph (i) (i), substitute "300 m2". Clause 24A Delete "25 ft." in line 6 of paragraph (v) (a), substitute "7·5 m". Clause 24A Delete "25 ft." in line 6 of paragraph (v) (b), substitute "6 m". Clause 24A Delete "10 ft." in line 3 of paragraph (v) (b), substitute "3 m". Clause 24A Delete "10 ft." in line 3 of paragraph (v) (b), substitute "3 m". Clause 24A Delete "10 ft." in line 3 of paragraph (v) (b), substitute "3 m". Clause 24A Delete "10" where it appears in paragraph (vi) (b), substitute "7·5". Clause 24A Delete "25" where it appears in paragraph (vi) (b), substitute "7·5". Clause 24A Delete "40" where it appears in paragraph (vi) (b), substitute "7·5". Clause 24A Delete "40" where it appears in paragraph (vi) (c), substitute "7·5". Clause 25 Delete "40 square ft." in line 2 and 3 of the fifth paragraph, substitute "5 m". Clause 25 Delete "40 square ft." in line 2 and 3 of the fifth paragraph (1), substitute "5 m". Clause 25 Delete "sixteen (16) feet six (6) inches" in line 5 of paragraph (1), substitute "5 m". Clause 26 Delete "50 feet" in line 6 of paragraph (3), substitute "6 m". Clause 26 Delete "50 feet" in line 4 of paragraph (4), substitute "6 m". Clause 26 Delete "20 feet" in line 4 of paragraph (4), substitute "6 m". Clause 27 Delete "20 feet" in line 4 of paragraph (4), substitute "6 m". Clause 28 Delete "30 feet" in line 4 of paragraph (3), substitute "15 m". Table No. 4 Delete "50 sq. ft." where it appears in "Use 3. Motels," substitute "10 m2". Table No. 4 Delete "50 sq. ft." where it appears in "Use 11. Warehouses, Showrooms, storage yards and Motor Transport depots including incidental offices on premises used for such purposes", substitute "10 m2". Table No. 4 Delete "10 sq. ft." where it appears in "Use 11. Marehouses, Showrooms, storage yards and Motor Transport depots incidental offices on premises used for such purposes", substitute "10 m2". Table No. 4 Delete "10 sq. ft. where it appears in "Use 12. Light Industr	Clause 24A	Delete "99 feet" in line 3 of paragraph (i), substitute "30 m".
Clause 24A Delete "30 ft." wherever it appears in paragraph (v) (a), substitute "9 m". Clause 24A Delete "50 ft." in line 3 of paragraph (v) (b), substitute "6 m". Clause 24A Delete "10 ft." in line 4 of paragraph (v) (b), substitute "6 m". Clause 24A Delete "10 ft." in line 4 of paragraph (v) (c), substitute "3 m". Clause 24A Delete "10 ft." in line 4 of paragraph (v) (c), substitute "3 m". Clause 24A Delete "10" where it appears under the heading "Minimum Distance Apart" of paragraph (vi), substitute "10". Clause 24A Delete "25" where it appears in paragraph (vi) (b), substitute "12". Clause 24A Delete "40" where it appears in paragraph (vi) (c), substitute "12". Clause 25 Delete "40 square ft." in lines 2 and 3 of the fifth paragraph (1), substitute "3 of paragraph (1), substitute "12". Clause 25 Delete "sixteen (16) feet six (6) inches" in line 6 of paragraph (1), substitute "200 m2". Clause 25 Delete "sixteen (16) feet six (6) inches" in line 6 of paragraph (1), substitute "200 m2". Clause 25 Delete "sixteen (16) feet six (6) inches" in line 6 of paragraph (1), substitute "200 m2". Clause 26 Delete "50 feet" in line 6 of paragraph (3), substitute "15 m". Clause 26 Delete "50 feet" in line 6 of paragraph (3), substitute "6 m". Clause 31 Delete "18 ft. x 8 ft." in line 3, substitute "5 5 m x 2 · 5 m". Table No. 4 Delete "18 ft. x 8 ft." in line 3, substitute "5 5 m x 2 · 5 m". Table No. 4 Delete "500 sq. ft." where it appears in "Use 3. Motels," substitute "1 · 9 m2". Table No. 4 Delete "100 sq. ft." where it appears in "Use 4. Licenced Hotels," substitute "1 · 9 m2". Table No. 4 Delete "100 sq. ft." where it appears in "Use 1. Light Industry, General Industry", substitute "100 m2". Table No. 4 Delete "100 sq. ft." where it appears in "Use 1. Light Industry, General Industry", substitute "12 belete "135 sq. ft. where it appears in "Use 12. Light Industry, General Industry, substitute "14 m2". Clause 32A Delete "100 feet" in line 3 of paragraph (b), substitute "3 m". Clause 33 Delete "100		Delete "12 perches" in line 6 and 7 of paragraph (ii), substitute "300 m2".
Clause 24A Delete "20 ft." in line 3 of paragraph (v) (b), substitute "6 m". Clause 24A Delete "ft) ft." in line 4 of paragraph (v) (c), substitute "3 m". Delete "ft." where it appears under the heading "Minimum Distance Apart" of paragraph (vi), substitute "metres." Delete "10" where it appears in paragraph (vi) (a), substitute "7.5". Delete "25" where it appears in paragraph (vi) (b), substitute "12". Delete "40" where it appears in paragraph (vi) (c), substitute "12". Delete "40 where it appears in paragraph (vi) (c), substitute "12". Delete "40 square ft." in lines 2 and 3 of the fifth paragraph, substitute "3.7 m2". Clause 25 Delete "sixteen (16) feet six (6) inches" in line 5 of paragraph (1), substitute "5 m". Clause 25 Delete "sixteen (16) feet six (6) inches" in line 3 of paragraph (1), substitute "500 m2". Clause 26 Delete "sixteen (16) feet six (6) inches" in line 3 of paragraph (2), substitute "5 m". Clause 26 Delete "So feet" in line 6 of paragraph (4), substitute "6 m". Clause 27 Delete "18 ft. x 8 ft." in line 3, substitute "15 m". Clause 28 Delete "20 feet" in line 6 of paragraph (4), substitute "6 m". Clause 31 Delete "18 ft. x 8 ft." in line 3, substitute "15 m". Table No. 4 Delete "250 sq. ft." where it appears in "Use 3. Motels," substitute "1.9 m2". Table No. 4 Delete "250 sq. ft." where it appears in "Use 11. Warchouses, Showrooms, storage yards and Motor Transport depots including incidental offices on premises used for such purposes", substitute "100 m2". Table No. 4 Delete "150 sq. ft. where it appears in "Use 12. Light Industry, General Industry", substitute "50 m2". Table No. 4 Delete "150 sq. ft. where it appears in "Use 12. Light Industry, General Industry", substitute "50 m2". Table No. 4 Delete "150 sq. ft. where it appears in "Use 13. Shops", substitute "12.5 m2". Clause 32A Delete "600 feet" in line 2 of paragraph (b), substitute "15 m". Clause 33 Delete "600 feet" in line 2 of paragraph (b), substitute "15 m". Clause 35 Delete "600 feet" in line 3 of parag		Delete "30 ft." wherever it appears in paragraph (v) (a), substitute "9 m".
Clause 24A Delete "20 ft." in line 3 of paragraph (v) (b), substitute "6 m". Clause 24A Delete "ft) ft." in line 4 of paragraph (v) (c), substitute "3 m". Delete "ft." where it appears under the heading "Minimum Distance Apart" of paragraph (vi), substitute "metres." Delete "10" where it appears in paragraph (vi) (a), substitute "7.5". Delete "25" where it appears in paragraph (vi) (b), substitute "12". Delete "40" where it appears in paragraph (vi) (c), substitute "12". Delete "40 where it appears in paragraph (vi) (c), substitute "12". Delete "40 square ft." in lines 2 and 3 of the fifth paragraph, substitute "3.7 m2". Clause 25 Delete "sixteen (16) feet six (6) inches" in line 5 of paragraph (1), substitute "5 m". Clause 25 Delete "sixteen (16) feet six (6) inches" in line 3 of paragraph (1), substitute "500 m2". Clause 26 Delete "sixteen (16) feet six (6) inches" in line 3 of paragraph (2), substitute "5 m". Clause 26 Delete "So feet" in line 6 of paragraph (4), substitute "6 m". Clause 27 Delete "18 ft. x 8 ft." in line 3, substitute "15 m". Clause 28 Delete "20 feet" in line 6 of paragraph (4), substitute "6 m". Clause 31 Delete "18 ft. x 8 ft." in line 3, substitute "15 m". Table No. 4 Delete "250 sq. ft." where it appears in "Use 3. Motels," substitute "1.9 m2". Table No. 4 Delete "250 sq. ft." where it appears in "Use 11. Warchouses, Showrooms, storage yards and Motor Transport depots including incidental offices on premises used for such purposes", substitute "100 m2". Table No. 4 Delete "150 sq. ft. where it appears in "Use 12. Light Industry, General Industry", substitute "50 m2". Table No. 4 Delete "150 sq. ft. where it appears in "Use 12. Light Industry, General Industry", substitute "50 m2". Table No. 4 Delete "150 sq. ft. where it appears in "Use 13. Shops", substitute "12.5 m2". Clause 32A Delete "600 feet" in line 2 of paragraph (b), substitute "15 m". Clause 33 Delete "600 feet" in line 2 of paragraph (b), substitute "15 m". Clause 35 Delete "600 feet" in line 3 of parag		Delete "25 ft." in line 6 of paragraph (v) (a), substitute "7.5 m".
Clause 24A Clause 25 Clause 26 Clause 26 Clause 27 Clause 27 Clause 28 Clause 28 Clause 29 Clause 29 Clause 29 Clause 29 Clause 20 Clause 20 Clause 20 Clause 20 Clause 20 Clause 20 Clause 21 Clause 25 Clause 26 Clause 27 Clause 27 Clause 28 Clause 29 Clause 29 Clause 29 Clause 20 Clause 21 Clause 20 Clause 30 Clause 31 Clause 32 Clause 32 Clause 33 Clause 35 Clause 37 Clause 37 Clause 38 Clause 38 Clause 39 Clause 39 Clause 30		Delete "20 ft." in line 3 of paragraph (v) (b), substitute "6 m".
Clause 24A Clause 25 Clause 26 Clause 26 Clause 26 Clause 26 Clause 26 Clause 26 Clause 27 Clause 27 Clause 28 Clause 28 Clause 28 Clause 28 Clause 29 Clause 29 Clause 26 Clause 26 Clause 27 Clause 27 Clause 28 Clause 28 Clause 29 Clause 29 Clause 29 Clause 20 Clause 20 Clause 20 Clause 20 Clause 20 Clause 20 Clause 21 Clause 21 Clause 22 Clause 23 Clause 26 Clause 27 Clause 28 Clause 29 Clause 29 Clause 20 Clause 20 Clause 20 Clause 20 Clause 21 Clause 21 Clause 21 Clause 22 Clause 23 Clause 24 Clause 25 Clause 26 Clause 26 Clause 27 Clause 27 Clause 28 Clause 29 Clause 29 Clause 29 Clause 31 Clause 31 Clause 32 Clause 31 Clause 32 Clause 32 Clause 32 Clause 32 Clause 33 Clause 32 Clause 33 Clause 35 Clause 36 Clause 36 Clause 37 Clause 36 Clause 37 Clause 38 Clause 38 Clause 39 Clause 30 Clause 35 Clause 35 Clause 36 Clause 37 Clause 37 Clause 38 Clause 38 Clause 38 Clause 39 Clause 30 Clause 30 Clause 30 Clause 35 Clause 36 Clause 37 Clause 37 Clause 38 Clause 38 Clause 39 Clause 30 Claus		Delete "10 ft." in line 4 of paragraph (v) (c), substitute "3 m".
Clause 24A Delete "10" where it appears in paragraph (vi) (a), substitute "3". Clause 24A Delete "40" where it appears in paragraph (vi) (b), substitute "7.5". Clause 24A Delete "40" where it appears in paragraph (vi) (c), substitute "12". Delete "40 square ft." in lines 2 and 3 of the fifth paragraph, substitute "3.7 m2". Clause 25 Delete "sixteen (16) feet six (6) inches" in line 5 of paragraph (1), substitute "200 m2". Clause 25 Delete "sixteen (16) feet six (6) inches" in line 6 of paragraph (2), substitute "5 m". Clause 26 Delete "50 feet" in line 6 of paragraph (3), substitute "15 m". Clause 26 Delete "50 feet" in line 6 of paragraph (3), substitute "6 m". Clause 26 Delete "10 feet" in line 6 of paragraph (3), substitute "15 m". Clause 31 Delete "20 feet" in line 6 of paragraph (4), substitute "6 m". Table No. 4 Delete "250 sq. ft." where it appears in "Use 3. Motels," substitute "25 m2". Table No. 4 Delete "20 sq. ft." where it appears in "Use 11. Warehouses, Showrooms, storage yards and Motor Transport depots including incidental offices on premises used for such purposes", substitute "10 m2". Table No. 4 Delete "100 sq. ft." where it appears in "Use 11. Light Industry, General Industry, substitute "50 m2". Table No. 4 Delete "150 sq. ft." where it appears in "Use 13. Shops", substitute "12 5 m2". Clause 32A Delete "ten feet" in line 3 of paragraph (b), substitute "1 2 m". Clause 33 Delete "fifty (50) feet" in line 2 of paragraph (f), substitute "1 2 m". Clause 33 Delete "30 ft." in line 2 of paragraph (b), substitute "9 m". Clause 35 Delete "fifty (50) feet" in line 2 of paragraph (b), substitute "9 m". Clause 35 Delete "fifty (50) feet" in line 3 of paragraph (b), substitute "9 m". Clause 35 Delete "fifty (50) feet" in line 6 of paragraph (b), substitute "9 m". Clause 35 Delete "fifty (50) feet" in line 6 of paragraph (b), substitute "4 5 m". Clause 35 Delete "fifty (50) feet" in line 6 of paragraph (b), substitute "4 fm".	Clause 24A	Delete "ft." where it appears under the heading "Minimum Distance Apart" of paragraph (vi), substitute
Clause 24A Clause 24A Delete "40" where it appears in paragraph (vi) (c), substitute "12". Clause 25 Clause 25 Clause 25 Clause 25 Delete "40 square ft." in lines 2 and 3 of the fifth paragraph, substitute "3 · 7 m2". Clause 25 Clause 25 Delete "sixteen (16) feet six (6) inches" in line 5 of paragraph (1), substitute "200 m2". Clause 25 Delete "sixteen (16) feet six (6) inches" in line 6 of paragraph (2), substitute "200 m2". Clause 26 Delete "sixteen (16) feet six (6) inches" in line 3 of paragraph (1), substitute "200 m2". Clause 26 Delete "50 feet" in line 6 of paragraph (3), substitute "15 m". Clause 26 Delete "18 ft. x 8 ft." in line 3, substitute "5 · 5 m x 2 · 5 m". Table No. 4 Delete "500 sq. ft." where it appears in "Use 4. Licenced Hotels," substitute "1 · 9 m2". Delete "135 sq. ft." where it appears in "Use 12. Light Industry, General Industry", substitute "50 m2". Delete "150 sq. ft. where it appears in "Use 12. Light Industry, General Industry", substitute "100 m2". Delete "150 sq. ft. where it appears in "Use 14. Administration, commercial and professional offices", substitute "14 m2". Clause 32A Delete "four feet" in line 3 of paragraph (b), substitute "1 · 2 m". Clause 33 Delete "four feet" in line 2 of paragraph (d), substitute "1 · 2 m". Clause 33 Delete "fifty (50) feet" in line 2 of paragraph (d), substitute "9 m". Clause 35 Delete "thirty (30) feet" in line 3 of paragraph (d), substitute "9 m". Clause 35 Delete "fifteen (15) feet" in line 6 of paragraph (b), substitute "9 m". Clause 35 Delete "fifteen (15) feet" in line 6 of paragraph (d), substitute "9 m". Clause 35 Delete "thirty (30) feet" in line 6 of paragraph (d), substitute "9 m". Clause 35 Delete "thirty (30) feet" in line 5 of paragraph (d), substitute "9 m".		
Clause 24A Clause 24A Clause 24A Delete "40 square ft." in lines 2 and 3 of the fifth paragraph, substitute "3·7 m²". Clause 25 Delete "sixteen (16) feet six (6) inches" in line 5 of paragraph (1), substitute "5 m". Clause 25 Delete "sixteen (16) feet six (6) inches" in line 6 of paragraph (1), substitute "200 m²". Clause 25 Delete "sixteen (16) feet six (6) inches" in line 6 of paragraph (2), substitute "200 m²". Clause 26 Delete "50 feet" in line 6 of paragraph (3), substitute "15 m". Clause 26 Delete "20 feet" in line 4 of paragraph (3), substitute "6 m". Clause 31 Delete "18 ft. x 8 ft." in line 3, substitute "5·5 m x 2·5 m". Table No. 4 Delete "20 sq. ft." where it appears in "Use 3. Motels," substitute "19 m²". Table No. 4 Delete "500 sq. ft." where it appears in "Use 11. Warehouses, Showrooms, storage yards and Motor Transport depots including incidental offices on premises used for such purposes", substitute "100 m²". Delete "135 sq. ft." where it appears in "Use 12. Light Industry, General Industry", substitute "50 m²". Delete "135 sq. ft." where it appears in "Use 12. Light Industry, General Industry", substitute "14 m²". Clause 32A Delete "150 sq. ft. where it appears in "Use 14. Administration, commercial and professional offices", substitute "14 m²". Clause 33 Delete "four feet" in line 2 of paragraph (b), substitute "1 m". Clause 33 Delete "6fity (50) feet" in line 2 of paragraph (b), substitute "15 m". Clause 35 Delete "6fiteen (15) feet" in line 3 of paragraph (a), substitute "9 m". Clause 35 Delete "fitteen (15) feet" in line 6 of paragraph (b), substitute "3 m". Clause 35 Delete "fitteen (15) feet" in line 6 of paragraph (b), substitute "6 m". Clause 35 Delete "thirty (30) feet" in line 6 of paragraph (d), substitute "9 m".	C12	Delete "10" where it appears in paragraph (vi) (a), substitute "3".
Clause 24A Delete "40 square ft." in lines 2 and 3 of the fifth paragraph, substitute "3 7 m". Clause 25 Delete "sixteen (16) feet six (6) inches" in line 6 of paragraph (1), substitute "200 m". Clause 25 Delete "sixteen (16) feet six (6) inches" in line 3 of paragraph (2), substitute "5 m". Clause 26 Delete "50 feet" in line 6 of paragraph (3), substitute "15 m". Clause 31 Delete "18 ft. x 8 ft." in line 3, substitute "15 m". Table No. 4 Delete "250 sq. ft." where it appears in "Use 3. Motels," substitute "1 9 m". Table No. 4 Delete "200 sq. ft." where it appears in "Use 4. Licenced Hotels," substitute "1 9 m". Table No. 4 Delete "100 sq. ft." where it appears in "Use 1. Licenced Hotels," substitute "1 00 m². Table No. 4 Delete "500 sq. ft." where it appears in "Use 1. Licenced Hotels," substitute "1 00 m². Table No. 4 Delete "500 sq. ft." where it appears in "Use 12. Light Industry, General Industry", substitute "50 m². Delete "150 sq. ft. where it appears in "Use 12. Light Industry, General Industry", substitute "14 m². Clause 32A Delete "150 sq. ft. where it appears in "Use 14. Administration, commercial and professional offices", substitute "14 m². Clause 33 Delete "four feet" in line 3 of paragraph (b), substitute "1 2 m". Clause 33 Delete "four feet" in line 2 of paragraph (a), substitute "1 m". Clause 35 Delete "30 feet" in line 2 of paragraph (b), substitute "9 m". Clause 35 Delete "fifteen (15) feet" in line 6 of paragraph (b), substitute "9 m". Clause 35 Delete "fifteen (15) feet" in line 6 of paragraph (d), substitute "4 5 m". Clause 35 Delete "fifteen (15) feet" in line 6 of paragraph (d), substitute "9 m". Clause 35 Delete "thirty (30) feet" in line 6 of paragraph (d), substitute "9 m". Clause 35 Delete "thirty (30) feet" in line 6 of paragraph (d), substitute "9 m".		Delete "25" where it appears in paragraph (vi) (b), substitute "7.5".
Clause 25 Delete "sixteen (16) feet six (6) inches" in line 5 of paragraph (1), substitute "5 m". Clause 25 Delete "two thousand (2,000) square feet" in line 6 of paragraph (2), substitute "200 m". Clause 26 Delete "50 feet" in line 6 of paragraph (3), substitute "15 m". Clause 26 Delete "20 feet" in line 4 of paragraph (4), substitute "6 m". Clause 31 Delete "25 sq. ft." in line 3, substitute "5 m x 2 5 m". Table No. 4 Delete "25 sq. ft." where it appears in "Use 3. Motels," substitute "19 m". Table No. 4 Delete "20 sq. ft." where it appears in "Use 11. Warehouses, Showrooms, storage yards and Motor Transport depots including incidental offices on premises used for such purposes", substitute "50 m2". Table No. 4 Delete "135 sq. ft." where it appears in "Use 12. Light Industry, General Industry", substitute "50 m2". Delete "150 sq. ft. where it appears in "Use 13. Shops", substitute "12 5 m2". Clause 32A Delete "150 sq. ft. where it appears in "Use 14. Administration, commercial and professional offices", substitute "14 m2". Clause 33 Delete "four feet" in line 3 of paragraph (b), substitute "1 2 m". Clause 33 Delete "30 feet" in line 2 of paragraph (b), substitute "15 m". Clause 35 Delete "60 feet" in line 6 of paragraph (b), substitute "9 m". Clause 35 Delete "fifteen (15) feet" in line 3 of paragraph (c), substitute "9 m". Clause 35 Delete "fifteen (15) feet" in line 6 of paragraph (d), substitute "4 fem". Clause 35 Delete "fifteen (15) feet" in line 6 of paragraph (d), substitute "3 m". Clause 35 Delete "thirty (30) feet" in line 6 of paragraph (d), substitute "4 fem". Clause 35 Delete "thirty (30) feet" in line 6 of paragraph (d), substitute "4 fem".	O1	Delete "40" where it appears in paragraph (vi) (c), substitute "12".
Clause 25		Delete "40 square ft." in lines 2 and 3 of the fifth paragraph, substitute "3.7 m ² ".
Clause 25 Delete "sixteen (16) feet six (6) inches" in line 3 of paragraph (2), substitute "5 m". Clause 26 Delete "50 feet" in line 6 of paragraph (3), substitute "15 m". Clause 27 Delete "20 feet" in line 4 of paragraph (4), substitute "6 m". Clause 31 Delete "18 ft. x 8 ft." in line 3, substitute "5 5 m x 2 · 5 m". Table No. 4 Delete "250 sq. ft." where it appears in "Use 3. Motels," substitute "1 · 9 m2". Table No. 4 Delete "1,000 sq. ft." where it appears in "Use 11. Warehouses, Showrooms, storage yards and Motor Transport depots including incidental offices on premises used for such purposes", substitute "100 m2". Table No. 4 Delete "500 sq. ft." where it appears in "Use 12. Light Industry, General Industry", substitute "50 m2". Table No. 4 Delete "150 sq. ft. where it appears in "Use 13. Shops", substitute "12 · 5 m2". Clause 32A Delete "150 sq. ft. where it appears in "Use 14. Administration, commercial and professional offices", substitute "14 m2". Clause 33 Delete "four feet" in line 3 of paragraph (b), substitute "1 · 2 m". Clause 33 Delete "fifty (50) feet" in line 2 of paragraph (a), substitute "9 m". Clause 35 Delete "fifteen (15) feet" in line 3 of paragraph (b), substitute "9 m". Clause 35 Delete "fifteen (15) feet" in line 6 of paragraph (b), substitute "4 · 5 m". Clause 35 Delete "fifteen (15) feet" in line 6 of paragraph (b), substitute "9 m". Clause 35 Delete "fifteen (15) feet" in line 6 of paragraph (b), substitute "4 · 5 m". Clause 35 Delete "thirty (30) feet" in line 6 of paragraph (b), substitute "9 m". Clause 35 Delete "thirty (30) feet" in line 6 of paragraph (b), substitute "9 m".		Delete "sixteen (16) feet six (6) inches" in line 5 of paragraph (1), substitute "5 m".
Clause 26 Delete "50 feet" in line 6 of paragraph (3), substitute "15 m". Clause 31 Delete "20 feet" in line 4 of paragraph (4), substitute "6 m". Delete "18 ft. x 8 ft." in line 3, substitute "5 5 m x 2 · 5 m". Table No. 4 Table No. 5 Delete "500 sq. ft." where it appears in "Use 11. Warehouses, Showrooms, storage yards and Motor Transport depots including incidental offices on premises used for such purposes", substitute "100 m2". Delete "500 sq. ft." where it appears in "Use 12. Light Industry, General Industry", substitute "50 m2". Delete "135 sq. ft." where it appears in "Use 13. Shops", substitute "12 · 5 m2". Delete "150 sq. ft. where it appears in "Use 14. Administration, commercial and professional offices", substitute "14 m2". Clause 32A Delete "four feet" in line 3 of paragraph (b), substitute "3 m". Clause 33 Delete "60 feet" in line 2 of paragraph (a), substitute "1 · 2 m". Clause 33 Delete "30 feet" in line 1 of paragraph (b), substitute "9 m". Clause 35 Delete "60 feet" in line 6 of paragraph (b), substitute "9 m". Clause 35 Delete "60 feet" in line 5 of paragraph (b), substitute "4 · 5 m". Clause 35 Delete "60 feet" in line 5 of paragraph (b), substitute "3 m". Clause 35 Delete "60 feet" in line 6 of paragraph (b), substitute "9 m". Clause 35 Delete "60 feet" in line 6 of paragraph (b), substitute "9 m". Clause 35 Delete "60 feet" in line 6 of paragraph (b), substitute "9 m". Clause 35 Delete "60 feet" in line 6 of paragraph (c), substitute "9 m".		Delete "two thousand (2,000) square feet" in line 6 of paragraph (1), substitute "200 m ² ".
Clause 26 Delete "20 feet" in line 4 of paragraph (4), substitute "6 m". Clause 31 Delete "18 ft. x 8 ft." in line 3, substitute "5·5 m x 2·5 m". Table No. 4 Delete "25 o sq. ft." where it appears in "Use 3. Motels," substitute "1·9 m". Table No. 4 Delete "20 sq. ft." where it appears in "Use 4. Licenced Hotels," substitute "1·9 m". Table No. 4 Delete "1,000 sq. ft." where it appears in "Use 11. Warehouses, Showrooms, storage yards and Motor Transport depots including incidental offices on premises used for such purposes", substitute "100 m2". Table No. 4 Delete "500 sq. ft." where it appears in "Use 12. Light Industry, General Industry", substitute "50 m2". Delete "150 sq. ft. where it appears in "Use 14. Administration, commercial and professional offices", substitute "14 m2". Clause 32A Delete "four feet" in line 3 of paragraph (b), substitute "3 m". Clause 33 Delete "fifty (50) feet" in line 2 of paragraph (a), substitute "1 m". Clause 35 Delete "30 feet" in line 3 of paragraph (b), substitute "9 m". Clause 35 Delete "fiften (15) feet" in line 3 of paragraph (b), substitute "4 m". Clause 35 Delete "fiften (15) feet" in line 5 of paragraph (b), substitute "4 m". Clause 35 Delete "fiften (15) feet" in line 5 of paragraph (b), substitute "3 m". Clause 35 Delete "thirty (30) feet" in line 5 of paragraph (b), substitute "3 m". Clause 35 Delete "thirty (30) feet" in line 6 of paragraph (b), substitute "3 m". Clause 35 Delete "thirty (30) feet" in line 6 of paragraph (b), substitute "3 m".	CII OR	
Clause 31 Delete "18 ft. x 8 ft." in line 3, substitute "5.5 m x 2.5 m". Table No. 4 Delete "250 sq. ft." where it appears in "Use 3. Motels," substitute "1.9 m2". Delete "20 sq. ft." where it appears in "Use 4. Licenced Hotels," substitute "1.9 m2". Delete "1,000 sq. ft." where it appears in "Use 11. Warehouses, Showrooms, storage yards and Motor Transport depots including incidental offices on premises used for such purposes", substitute "100 m2". Table No. 4 Delete "500 sq. ft." where it appears in "Use 12. Light Industry, General Industry", substitute "50 m2". Delete "135 sq. ft." where it appears in "Use 13. Shops", substitute "12.5 m2". Delete "150 sq. ft. where it appears in "Use 14. Administration, commercial and professional offices", substitute "14 m2". Clause 32A Delete "four feet" in line 3 of paragraph (b), substitute "3 m". Clause 33 Delete "fifty (50) feet" in line 2 of paragraph (a), substitute "1 m". Clause 35 Delete "30 feet" in line 3 of paragraph (b), substitute "9 m". Clause 35 Delete "fifteen (15) feet" in line 3 of paragraph (b), substitute "4.5 m". Clause 35 Delete "fifteen (15) feet" in line 5 of paragraph (b), substitute "4.5 m". Clause 35 Delete "fifteen (15) feet" in line 5 of paragraph (b), substitute "3 m". Clause 35 Delete "thirty (30) feet" in line 5 of paragraph (d), substitute "3 m". Clause 35 Delete "thirty (30) feet" in line 5 of paragraph (d), substitute "3 m". Clause 35 Delete "thirty (30) feet" in line 6 of paragraph (d), substitute "9 m".		Delete "50 feet" in line 6 of paragraph (3), substitute "15 m".
Table No. 4 Table	C1	Delete "20 feet" in line 4 of paragraph (4), substitute "6 m".
Table No. 4 Table		Delete "18 ft. x 8 ft." in line 3, substitute "5·5 m x 2·5 m".
Table No. 4 Table	fm 1.1 3.7 /	Delete "250 sq. ft." where it appears in "Use 3. Motels," substitute "25 m ² ".
port depots including incidental offices on premises used for such purposes", substitute "100 m2". Table No. 4 Table Monard No. 10		Delete "20 sq. ft." where it appears in "Use 4. Licenced Hotels," substitute "1.9 m".
Table No. 4 Table	Table No. 4	Detect 1,000 sq. it. where it appears in Use 11. Warehouses, Showrooms, storage yards and Motor Trans-
Table No. 4 Table No. 4	Table No. 4	port depois including nicidential offices on premises used for such purposes, substitute 100 m ² .
Table No. 4 Delete "150 sq. ft. where it appears in "Use 14. Administration, commercial and professional offices", substitute "14 m²". Clause 32A Clause 33 Delete "four feet" in line 2 and 3 of paragraph (b), substitute "15 m". Clause 33 Clause 33 Delete "fifty (50) feet" in line 2 of paragraph (a), substitute "15 m". Clause 33 Delete "30 feet" in line 1 of paragraph (b), substitute "9 m". Clause 35 Delete "30 feet" in line 6 of paragraph (d), substitute "9 m". Clause 35 Delete "fifteen (15) feet" in line 6 of paragraph (b), substitute "9 m". Clause 35 Delete "thirty (30) feet" in line 6 of paragraph (b), substitute "9 m". Clause 35 Delete "thirty (30) feet" in line 5 of paragraph (b), substitute "3 m". Clause 35 Delete "thirty (30) feet" in line 6 of paragraph (d), substitute "9 m".	FT 77 37 4	Delete 500 sq. 16. where it appears in Ose 12. Light industry, General industry, substitute 50 in .
Stitute "14 m²". Clause 32A Delete "ten feet" in line 3 of paragraph (b), substitute "3 m". Clause 32A Delete "four feet" in line 2 and 3 of paragraph (f), substitute "1·2 m". Clause 33 Delete "fifty (50) feet" in line 2 of paragraph (a), substitute "15 m". Clause 33 Delete "30 feet" in line 1 of paragraph (b), substitute "9 m". Clause 35 Delete "30 ft." in line 6 of paragraph (a), substitute "9 m". Clause 35 Delete "fifteen (15) feet" in line 3 of paragraph (b), substitute "9 m". Clause 35 Delete "fifteen (15) feet" in line 6 of paragraph (b), substitute "4·5 m". Clause 35 Delete "ten (10) feet" in line 5 of paragraph (c), substitute "3 m". Clause 35 Delete "thirty (30) feet" in line 6 of paragraph (d), substitute "9 m".		Delete 130 sq. 16. where it appears in Use 13. Sinops, substitute 12.5 m ⁻ .
Clause 32A Delete "ten feet" in line 3 of paragraph (b), substitute "3 m". Clause 33 Delete "fifty (50) feet" in line 2 of paragraph (a), substitute "15 m". Clause 33 Delete "30 feet" in line 1 of paragraph (b), substitute "9 m". Clause 33 Delete "30 fet." in line 6 of paragraph (d), substitute "9 m". Clause 35 Delete "thirty (30) feet" in line 3 of paragraph (a), substitute "9 m". Clause 35 Delete "fifteen (15) feet" in line 6 of paragraph (b), substitute "4.5 m". Clause 35 Delete "ten (10) feet" in line 5 of paragraph (c), substitute "3 m". Clause 35 Delete "ten (10) feet" in line 6 of paragraph (d), substitute "3 m".	14610 140. 1	stitute "14 m2"
Clause 32 Delete "four feet" in lines 2 and 3 of paragraph (f), substitute "1·2 m". Clause 33 Delete "fifty (50) feet" in line 2 of paragraph (a), substitute "15 m". Clause 33 Delete "30 feet" in line 1 of paragraph (b), substitute "9 m". Clause 35 Delete "30 feet" in line 6 of paragraph (d), substitute "9 m". Clause 35 Delete "fifteen (15) feet" in line 6 of paragraph (a), substitute "4·5 m". Clause 35 Delete "fifteen (15) feet" in line 5 of paragraph (b), substitute "4·5 m". Clause 35 Delete "ten (10) feet" in line 5 of paragraph (d), substitute "3 m". Clause 35 Delete "ten (10) feet" in line 6 of paragraph (d), substitute "9 m".	Clause 32A	
Clause 33 Delete "fifty (50) feet" in line 2 of paragraph (a), substitute "15 m". Clause 33 Delete "30 feet" in line 1 of paragraph (b), substitute "9 m". Clause 35 Delete "30 ft." in line 6 of paragraph (d), substitute "9 m". Clause 35 Delete "thirty (30) feet" in line 3 of paragraph (a), substitute "9 m". Clause 35 Delete "fifteen (15) feet" in line 6 of paragraph (b), substitute "4 · 5 m". Clause 35 Delete "thirty (30) feet" in line 5 of paragraph (d), substitute "3 m". Clause 35 Delete "thirty (30) feet" in line 6 of paragraph (d), substitute "9 m".		Delete "four feet" in lines 2 and 3 of naragraph (f), substitute 5 in .
Clause 33 Delete "30 feet" in line 1 of paragraph (b), substitute "9 m". Clause 33 Delete "30 ft." in line 6 of paragraph (d), substitute "9 m". Clause 35 Delete "thirty (30) feet" in line 3 of paragraph (a), substitute "9 m". Clause 35 Delete "fifteen (15) feet" in line 6 of paragraph (b), substitute "4 · 5 m". Clause 35 Delete "ten (10) feet" in line 5 of paragraph (c), substitute "3 m". Clause 35 Delete "thirty (30) feet" in line 6 of paragraph (d), substitute "9 m".	CII 00	Delete "fifty (50) feet," in line 2 of nangaranh (a) substitute "12 m."
Clause 33 Delete "30 ft." in line 6 of paragraph (d), substitute "9 m". Clause 35 Delete "thirty (30) feet" in line 3 of paragraph (a), substitute "9 m". Clause 35 Delete "fifteen (15) feet" in line 6 of paragraph (b), substitute "4 · 5 m". Clause 35 Delete "to (10) feet" in line 5 of paragraph (c), substitute "3 m". Clause 35 Delete "thirty (30) feet" in line 6 of paragraph (d), substitute "9 m".		Delete "30 feet" in line 1 of paragraph (h) substitute "0 m"
Clause 35 Delete "thirty (30) feet" in line 3 of paragraph (a), substitute "9 m". Clause 35 Delete "fifteen (15) feet" in line 6 of paragraph (b), substitute "4 · 5 m". Clause 35 Delete "thirty (30) feet" in line 5 of paragraph (c), substitute "3 m". Clause 35 Delete "thirty (30) feet" in line 6 of paragraph (d), substitute "9 m".		Delete "30 ft." in line 6 of paragraph (3), substitute "9 m".
Clause 35 Delete "fifteen (15) feet" in line 6 of paragraph (b), substitute "4·5 m". Clause 35 Delete "ten (10) feet" in line 5 of paragraph (c), substitute "3 m". Clause 35 Delete "thirty (30) feet" in line 6 of paragraph (d), substitute "9 m".	CI 05	Delete "thirty (30) feet" in line 3 of paragraph (a), substitute "9 m".
Clause 35 Delete "ten (10) feet" in line 5 of paragraph (c), substitute "3 m". Clause 35 Delete "thirty (30) feet" in line 6 of paragraph (d), substitute "9 m".		Delete "fifteen (15) feet" in line 6 of paragraph (b), substitute "4-5 m"
Clause 35 Delete "thirty (30) feet" in line 6 of paragraph (d), substitute "9 m".		Delete "ten (10) feet" in line 5 of paragraph (c), substitute "3 m".
Clause 36 Delete "fifteen (15) feet" in lines 9 and 10, substitute "4.5 m".	CIT OF	Delete "thirty (30) feet" in line 6 of paragraph (d), substitute "9 m".
		Delete "fifteen (15) feet" in lines 9 and 10, substitute "4.5 m".

Approved by His Excellency the Lieutenant Governor and Administrator in Executive Council this 4th day of June, 1975.

R. D. DAVIES,

Clerk of the Council.

METRIC CONVERSION ACT, 1972-1973

(Section 6)

NOTICE

T.P.B. 853/2/15/7.

I, EDGAR CYRIL RUSHTON, Minister for Urban Development and Town Planning, acting pursuant to the powers conferred by Section 6 of the Metric Conversion Act, 1972–1973 and with the approval of the Lieutenant Governor and Administrator, do hereby amend the town planning scheme referred to in Part 1 of the Schedule to this notice in the manner set forth in Part 2 of that Schedule with effect on and from the date of the publication of this notice in the Government Gazette.

Dated this 19th day of May, 1975.

E. C. RUSHTON, Minister for Urban Development and Town Planning.

SCHEDULE

PART 1.-TOWN PLANNING SCHEME

Town Planning Scheme No. 6 adopted by the Council of the municipality of the Shire of Belmont under the provisions of the Town Planning and Development Act, 1928 and published in the Government Gazette on the 17th November, 1972 and amended from time to time thereafter in the manner prescribed by that Act.

PART 2-AMENDMENTS

Provision amended

Amendment

"Here follows new Tables set out in the same manner as the original Tables but with the metric quantities in place of imperial quantities."

Clause 3.4 Delete Bulk and Location Control Table, substitute the following table.

BULK AND LOCATION CONTROLS

Use	Minimum Lot Area	Minimum Effective Frontage	Maximum Plot Ratio	Site	Minimum Number of Car Spaces		Minimum Setback from Boundaries		
Single Family detached dwelling	$680~\mathrm{m}^2$	18 m	· 4 0	•40	2	Front: Back: Side:	7.5 m In accordance with the provisions of the Uniform Building By-laws. 2.5 m minimum one side, 1.5 m on the other*		
Duplex	900 m²	20 m	•40	•40	2 per unit	Front: Back: Side:	7.5 m In accordance with the provisions of the Uniform Building By-laws. 2.5 m minimum both sides*		
Triplex	1 250 m ²	20 m	·40	•40	2 per unit	Front: Back: Side:	$7\cdot 5$ m In accordance with the provisions of the Uniform Building By-laws. $2\cdot 5$ m minimum both sides*		
Quadruplex	1 500 m ²	25 m	•40	•40	2 per unit	Front: Back: Side:	$7 \cdot 5$ m In accordance with the provisions of the Uniform Building By-laws. $2 \cdot 5$ m minimum both sides*		

Where comprehensive architectural plans and designs of houses, such as are commonly known as "patio houses", are submitted for a minimum group of 4 dwelling units, the Council has, with the consent of the Town Planning Board, a discretion to modify standards as follows:

Patio Houses	$300~\mathrm{m}^2$	12 m	•35	•35	l per unit	Back:	6 m 6 m Nil between patio houses, 3 m at the eneach row.	nds of
				ı	1		· ·	

Where comprehensive architectural plans and designs are submitted for multi-unit development with a lot area exceeding I ha, the Hon. Minister may, after considering reports from the Council and the Town Planning Board, modify any standard, other than the plot ratio if he is satisfied that the modifications are both socially and aesthetically desirable.

Where comprehensive subdivision plans and development designs are submitted for precincts or neighbourhoods with a minimum area of 8 ha, the Hon. Minister may, after considering reports from the Council and the Town Planning Board, modify any standard, if he is satisfied that the modifications are both socially and aesthetically desirable.

^{*} Where a garage is incorporated in the structure, 1.5 m on each side.

Clause $3 \cdot 5$

Delete Bulk and Location Control Table, substitute the following table.

BULK AND LOCATION CONTROLS

Use	Minimum Lot Area	Minimum Effective Frontage	Maximum Plot Ratio	Maximum Site Coverage	Minimum Number of Car Spaces	Minimum Setback from Boundaries
Single family detached house (one dwelling unit)	$450~\mathrm{m}^2$	15 m	•40	•40	2	Front: 6 m Back: 6 m Side: 1.5 m per storey each side
Duplex or two dwelling units	600 m ²	15 m	·40	•40	2 per unit	Front: 6 m Back: 6 m Side: 1.5 m per storey each side
Triplex, Quadruplex, Flats and Town Houses		of the Uni hectare is of car par	form Buildi NOT exceed king spaces	ng By-laws ed on any o provided sh	providing th ne parcel of l all be detern	the General Residential Zone Class 5 (GR5) Controls to a population density equivalent of 250 persons per and and providing further, that the minimum number ined on the basis of 2 spaces for each of the first five anal dwelling unit thereafter.

Provision amen	\mathbf{ded}	Amendment
Clause 3.7		Delete "2 000 square feet" in line 11, substitute "186 m2".
Clause 3.8.3		Delete "half an acre" in line 2 and line 13 of paragraph (a), substitute "2 000 m2".
Clause 3.8.3		Delete "100 feet" in line 4 and line 14 of paragraph (a), substitute "30 m".
Clause 3.8.3		Delete "50 feet" in line 6, of paragraph (c), substitute "15 m".
Clause 3.8.3		Delete "25 feet" in line 9 of paragraph (c), substitute "7.5 m".
Clause 3.9.3		Delete "50 feet" in line 5 and line 13 of paragraph (3), substitute "15 m".
Clause 3.9.3		Delete "30 feet" in line 12 and line 17 of paragraph (3), substitute "9 m".
Clause 3.9.3		Delete "40 perches" in line 16 of paragraph (3), substitute "1 000 m ² ".
Clause 3.9.4		Delete "1 000 sq. ft." wherever it appears in the schedule, substitute "100 m2".
Clause 3.9.4		Delete "500 sq. ft." wherever it appears in the schedule, substitute "50 m²".
Clause 5.2		Delete "18 ft. x 8 ft." in line 3, substitute "5·5 m x 2·5 m".

Table II—Delete Table II, substitute the following Table.

TABLE II

	TABLE II
Use	Number of Parking Spaces
1. Dwellings, duplex, triplex and quadruplex houses and flats	As set down in Part III
2. Other residential buildings 3. Motels	I to every 4 persons the building is designed to accommodate. I to each room used as a bedroom plus I to each 25 m² of gross floor area of service buildings.
4. Licensed Hotels	200 or one to every 2 m ² gross of bar and lounge floor area, whichever is the greater.
 5. Hospitals 6. Theatres, cinemas, halls and non-residential clubs, Night Clubs and restaurants 	1 to every 4 patients' beds plus employee parking. 1 to every 4 persons whom the building is designed to accommodate.
7. Churches 8. Educational Establishments	1 to every 4 persons whom the building is designed to accommodate. 1 to each member of the teaching staff.
 Motor Repair Stations and Service Stations Warehouses, showrooms, storage yards and carriers depots including incidental offices on premises used for such purposes 	1 to each working bay plus 2 to each person employed on-site. 1 to each 100 m² of open space used for such purposes and 1 to each 100 m² of gross floor area; or one to every 2 persons to be employed whichever is the greater.
11. Industry	1 to each 50 m ² of open space used for such purposes and 1 to each 50 m ² of gross floor area; or one to every 2 persons to be employed, whichever is the greater.
12. Shops	8 per 100 m ² of gross floor area. 1 to each 40 m ² of floor area or 2 to every 2 employees, whichever is the greater.
 14. Taverns 15. Taverns of gross floor area less than 186 m² within Proposed Town Centre or Business Zones 	1 to every 2 m² of gross bar and lounge floor area. 1 to every 2 m² of gross bar and lounge floor area. Where in the opinion of Council such development will be integrated with existing commercial development and parking will be shared by virtue of the variance in peak trading hours, Council may give approval to development with a minimum of 30 spaces.
16. Winehouses	1 to every 2 m ² of gross bar and lounge floor area. Where in the opinion of Council such development will be integrated with existing commercial development and parking will be shared by virtue of the variance in peak trading hours, Council may give approval to development with a minimum of 15 spaces.
17. Cabarets	100 or 1 to every 2 m ² of gross floor area, whichever is the greater.
Clause 5.8.3 Delete "2 square feet" in line 1 Clause 5.8.4 Delete "2 square feet" in line 2 Clause 5.8.4 Delete "one lineal foot" in line Clause 5.8.4 Delete "20 feet" in line 2 of par	e 1 of paragraph (2), substitute "1 m²". of paragraph (3), substitute "0·2 m²". 2 and 3 in paragraph (3), substitute "2 square metres". 3 of paragraph (3), substitute "one linear metre". cagraph (4), substitute "6 m".

METRIC CONVERSION ACT, 1972-1973

(Section 6)

NOTICE

T.P.B. 853/2/5/5

I, EDGAR CYRIL RUSHTON, Minister for Urban Development and Town Planning, acting pursuant to the powers conferred by Section 6 of the Metric Conversion Act, 1972–1973 and with the approval of the Lieutenant Governor and Administrator, do hereby amend the town planning Scheme referred to in Part 1 of the Schedule to this notice in the manner set forth in Part 2 of that Schedule with effect on and from the date of the publication of this notice in the Government Gazette.

Dated this 21st day of May, 1975.

E. C. RUSHTON, Minister for Urban Development and Town Planning.

SCHEDULE

PART 1-TOWN PLANNING SCHEME

Town Planning Scheme No. 2 adopted by the Council of the municipality of the City of Fremantle under the provisions of the Town Planning and Development Act, 1928 and published in the *Government Gazette* on the 4th September, 1970 and amended from time to time thereafter in the manner prescribed by that Act.

PART 2—AMENDMENTS

Provision amend	led	Amendment
Clause 1.7		Delete "200 square feet" in line 1 of paragraph (c) of the definition "home occupation", substitute "20 m2".
Clause 1.7		Delete "two (2) square feet" in lines 1 and 2 of paragraph (e) of the definition "home occupation", substitute "0·2 m²".
Clause 3.6		Delete "450 square feet" in line 2, substitute "42 m²".
Clause 3.6		Delete "650 square feet" in line 3, substitute "60 m²".
Clause 5.1		Delete "40 feet" in line 5 of paragraph (1), substitute "12 m".
Clause 5.1		Delete "50" in line 1 of paragraph (1) (a) (ii), substitute "15 m".
Clause 5.1		Delete "thirty feet" in line 3 of paragraph (1) (b), substitute "9 m".
Clause 5.1		Delete "50'" in line 1 of paragraph (I) (b) (ii), substitute "15 m".
Clause 5.1		Delete "500 square feet" in lines 3 and 4 of paragraph (3) (a), substitute "46 m ² ".
Clause 5.1		Delete "500 square feet" in line 3 of paragraph (3) (b), substitute "46 m ² ".
Clause 5.1		Delete "500 square feet" in line 2 of paragraph (4), substitute "46 m²".
Clause 5.1		Delete "six feet" in line 1 of paragraph (5), substitute "1.8 m".
Clause 5.4		Delete "2 feet 6 inches" in line 4 of paragraph (1), substitute "0.75 m".
"Here follo	ws ne	w Table set out in the same manner as the original Table but with the metric quantities in place of the imperial

"Here follows new Table set out in the same manner as the original Table but with the metric quantities in place of the imperial quantities."

Table 2—Site Restrictions Delete Table 2, substitute the following Table.

TABLE 2 SITE RESTRICTIONS

Zones	Use Classes	Maximum Plot Ratio	Site Coverage	Parking Requirements
Central Business	Office	5.0	100%	Minimum 50 cars per hectare Maximum 1 car space per 37 m² floor area
	Showroom Retail Shopping	$3 \cdot 0 \\ 5 \cdot 0 \\ (\text{Where Building Line}$	100% 100%	Nil Nil
	Composite Develop- ment in C.B. Zone— Retail or Office	By-law has been implemented) $2 \cdot 0$	75%	
Residential	Section Residential Section As per Uniform	Plot Ration and Site C	l Coverage and	l Parking—All as per GR6
Retail Shopping General Industry	Building By-laws	1·0 1·0	50% 75%	1 car space per 12·5 m² of gross floor area 1 car space per 46 m² of floor area or 1 car space
Warehousing		4.0	100%	per 2 employees as decided by the Council 1 car space per 90 m ² or 1 car space per 2 employees as decided by the Council.
Professional Chambers		1.0	33%	5 car spaces per suite 1 space per unit or 1 space per 25 m ² of service
	Calla	••••	••••	building as decided by the Council
	Licensed Hotels			1 space per teacher 1 space per bedroom plus 1 space per 1 85 m ⁵ Bar or Lounge Area
	Hospitals			1 space per 4 beds and 1 space per employee

METRIC CONVERSION ACT, 1972-1973

(Section 6)

NOTICE

T.P.B. 853/2/18/3.

I, EDGAR CYRIL RUSHTON, Minister for Urban Development and Town Planning, acting pursuant to the powers conferred by Section 6 of the Metric Conversion Act, 1972–1973 and with the approval of the Lieutenant Governor and Administrator, do hereby amend the town planning scheme referred to in Part 1 of the Schedule to this notice in the manner set forth in Part 2 of that Schedule with effect on and from the date of the publication of this notice in the Government Gazette.

Dated this 21st day of May, 1975.

E. C. RUSHTON, Minister for Urban Development and Town Planning

SCHEDULE

PART 1-TOWN PLANNING SCHEME

The Town Planning Scheme adopted by the Council of the municipality of the Town of Mosman Park under the provisions of the Town Planning and Development Act, 1928 and published in the Government Gazette on the 23rd June, 1972 and amended from time to time thereafter in the manner prescribed by that Act.

PART 2—AMENDMENTS

Provision amended	Amendment
-------------------	-----------

"Here follows new Tables set out in the same manner as the original Tables but with metric quantities in place of the imperial quantities."

Clause 3.4 ... Delete "Bulk and Location Controls" Table, substitute the following Table.

Use	Minimum	Minimum	Maximum	Maximum	Minimum	Minimum
	Lot	Effective	Plot	Site	No. of	Setback from
	Area	Frontage	Ratio	Coverage	Car Spaces	Boundaries
Single family detached house	680 m²	18·0 m	•40	·40	2	Front: 7.5 m Back: 7.5 m Side: 2.5 m one side 1.5 m on the other*

^{*} Where a garage is incorporated in the structure, 1.5 metres on each side.

Clause 3.5 ... Delete "Bulk and Location Controls" Table, substitute the following Table.

Use	Minimum Lot Area	Minimum Effective Frontage	Maximum Plot Ratio	Maximum Site Coverage	Minimum No. of Car Spaces	Minimum Setback from Boundaries
Single family detached dwelling	680 m²	18·0 m	·40	· 4 0	2	Front: 7.5 m Back: 7.5 m Side: 2.5 m one side 1.5 m on the other*
Duplex	900 m²	20 m	·40	·40	2 per unit	Front: 7.5 m Back: 7.5 m Side: 2.5 m one side 1.5 m on the other*

^{*} Where a garage is incorporated in the structure 1.5 metres on each side. The Council may, however, permit minor departures from the standards in cases where such departures would in no way detract from the amenities of the locality, nor diminish the privacy, aspect or view enjoyed by adjoining properties.

SCHEDULE—continued

Provision amended	Amendment

Clause 3.6 ... Delete "Bulk and Location Controls" Table, substitute the following Table.

Use	Minimum Lot Area	Minimum Effective Frontage	Maximum Plot Ratio	Maximum Site Coverage	Minimum No. of Car Spaces	Minimum Setback from Boundaries
Single family detached dwelling	680 m²	18·0 m	•40	•40	2	Front: 7.5 m Back: 7.5 m Side: 1.5 m per storey each side
Duplex, Triplex, Quadruplex, Flats, and Town Houses	General Build not exceeded spaces shall b	ing By-laws prov on any one parcel e determined on	viding that a pop l of land, and, pro	ulation density e viding further th spaces for each	equivalent of 200 at the minimum	Ontrols of the Uniform O persons per hectare is number of car parking dwelling units and 1.5

Clause 3.7 Delete "Bulk and Location Controls" Table, substitute the following Table.

Use	Minimum Lot Area	Minimum Effective Frontage	Maximum Plot Ratio	Maximum Site Coverage	Minimum No. of Car Spaces	Minimum Setback from Boundaries
Single family detached house (one dwelling unit)	$450~\mathrm{m^2}$	15 m	•40	•40	2	Front: 6 m Back: 6 m Side: 1.5 m per storey each side
Duplex or two dwelling units	$600~\mathrm{m}^2$	15 m	•40	•40	2 per unit	Front: 6 m Back: 6 m Side: 1.5 m per storey each side
Triplex or three dwelling units	680 m²	15 m	•40	•40	2 per unit	Front: 6 m Back: 6 m Side: 1·5 m per storey each side
Quadruplex or four dwelling units	750 m²	15 m	•40	•40	2 per urit	Front: 6 m Back: 6 m Side: 1.5 m per storey each side
Five dwelling units	950 m²	18 m	•40	•40	2 per unit	Front: 6 m Back: 6 m Side: 1.5 m per storey each side
Flats and Town Houses	Uniform Gene hectare is not car parking sp	eral Building By exceeded on any paces provided sh	-laws providing t one parcel of lar	hat a population id, and providing on the basis of 2	density equival further, that the spaces for each o	3 (GR6) Controls of the ent of 250 persons per the minimum number of of the first five dwelling

```
Delete "50 persons per acre" in line 11, substitute "125 persons per hectare".

Delete "4·25 acres" in line 1, substitute "1·7 ha".

Delete "4½ acres" in line 1 and line 6, substitute "1·8 ha".

Delete "18 ft. x 8 ft." in line 2, substitute "5·5 m x 2·5 m".

Delete "250 sq. ft." where it appears in "Use 3.—Motels" in Table II, substitute "25 m2".

Delete "20 sq. ft." where it appears in "Use 4.—Licensed Hotels" in Table II, substitute "2 m2".

Delete "1,000 sq. ft." wherever it appears in "Use 10.—Warehouses, showrooms etc." in Table II, substitute "100 m2".
Clause 3.8 ....
Clause 3.9 ....
Clause 3.13
                                                 •---
Clause 5.2 ....
Clause 5.3 ....
Clause 5.3 ....
Clause 5.3 ....
                                                            Delete "500 sq. ft." where it appears in "Use 11.—Industry" in Table II, substitute "50 m²".

Delete "135 sq. ft." where it appears in "Use 12.—Shops" in Table II, substitute "12·5 m²".

Delete "400 sq. ft." where it appears in "Use 13.—Administrative, commercial etc." in Table II, substitute "40 m²".
Clause 5.3 ....
Clause 5.3 ....
                                                             Delete "30 ft." in line 1, substitute "9 m".
Delete "31 feet" in line 3, substitute "9 · 5 m".
Delete "40 sq. ft." in line 4, substitute "4 m2".
Clause 5.9 ....
Clause 5.10
Clause 5.12
```

METRIC CONVERSION ACT, 1972-1973

(Section 6) NOTICE

T.P.B. 853/2/17/8.

I. EDGAR CYRIL RUSHTON, Minister for Urban Development and Town Planning, acting pursuant to the powers conferred by Section 6 of the Metric Conversion Act. 1972–1973 and with the approval of the Lieutenant Governor and Administrator, do hereby amend the town planning scheme referred to in Part 1 of the Schedule to this notice in the manner set forth in Part 2 of that Schedule with effect on and from the date of the publication of this notice in the Government Gazette.

Dated this 21st day of May, 1975.

E. C. RUSHTON,

Minister for Urban Development and Town Planning

SCHEDULE

PART 1—TOWN PLANNING SCHEME

Town Planning Scheme No. 2 adopted by the Council of the municipality of the City of Melville under the provisions of the Town Planning and Development Act, 1928 and published in the *Government Gazette* on the 30th June, 1972 and amended from time to time thereafter in the manner prescribed by that Act.

PART 2—AMENDMENTS

Provision amend	ded	Amendment
Clause 1.57		Delete "300 square feet" wherever it appears in paragraph (d), substitute "28 m2".
Clause 1.57		Delete "20 feet" in line 5 of paragraph (d), substitute "6 m".
Clause 1.57		Delete "two (2) square feet" in lines 2 and 3 of paragraph (f), substitute "0.2 m2".
Clause 1.57		Delete "four (4) tons" in line 3 of paragraph (h), substitute "four (4) tonnes".
Clause 4.2		Delete "25 feet" in line 4 of paragraph (d), substitute "7.5 m".
Clause 4.2		Delete "13 feet 2.4 inches" in lines 5 and 6 of paragraph (d), substitute "4 m".
Clause 4.2		Delete "20 links" in line 4 of paragraph (e), substitute "4 m".
Clause 4.9		Delete "five acres" in line 6, substitute "2 ha".
Clause 4.11		Delete "four tons" in line 5 of paragraph (a), substitute "four tonnes".
Clause 4.11	••••	Delete "four tons" in line 4 of paragraph (b), substitute "four tonnes".
Clause 4.12		Delete "30 hundredweight" in line 3 of paragraph (b) (i) (a), substitute "1.5 tonnes".
Clause 4.14		Delete "30 feet" in line 2 of paragraph two, substitute "9 m".
Clause 4.15		Delete "10 feet" in line 8, substitute "3 m". Delete "8 feet by 18 feet" in line 3 of paragraph (1), substitute "2·5 m by 5·5 m".
Clause 4.22 Clause 4.22		Delete "8 feet by 22 feet" in line 3 of paragraph (2), substitute "2.5 m by 7 m".
Clause 4.22	• • • •	Delete "20 feet" in line 2 of paragraph (4), substitute "6 m".
Clause 4.22		Delete "12 feet" in line 3 of paragraph (4), substitute "3·5 m".
Clause 4.22		Delete "400 square feet" where it appears in paragraph (B), substitute "37 m2".
Clause 4.22		Delete "100 linear feet" in line 3 of paragraph (9) (a), substitute "30 m".
Clause 4.22		Delete "10 feet" in line 4 of paragraph (9) (b), substitute "3 m".
Clause 4.27		Delete "450 square feet" where it appears, substitute "42 m2".
Clause 4.27		Delete "600 square feet" where it appears, substitute "56 m ² ".
Clause 4.27		Delete "750 square feet" where it appears, substitute "70 m2".
Clause 4.27		Delete "830 square feet" where it appears, substitute "77 m2".
Clause 4.27		Delete "80 square feet" where it appears, substitute "7.5 m2".
Clause 4.29		Delete "112 feet" in line 4, substitute "34 m".
Clause 4.30		Delete "50 feet" in line 2 of paragraph (3) (a), substitute "15 m".
Clause 4.31		Delete "two square feet" in line I, substitute "two square metres".
Clause 4.31	••••	Delete "one square foot" in lines 2 and 3 of paragraph (1), substitute "one square metre".
Clause 4.31.1		Delete "10 feet" in lines I and 2 of paragraph (b), substitute "3 m".
Clause 4.31.1	• • • • • • • • • • • • • • • • • • • •	Delete "15 feet" in lines 2 and 3 of paragraph (b) (ii), substitute "4.5 m".
Clause 4.31.1 Clause 4.32		Delete "25 ft" in line 1 of paragraph (j), substitute "7.5 m". Delete "30 feet" in line 4 of paragraph (1), substitute "9 m".
Clause 4.32		Delete "40 feet" in line 3 of paragraph (1), substitute "12 m".
Clause 4.32	••••	Delete "50 feet" in line 5 of paragraph (1) (b), substitute "15 m".
Clause 4.32		Delete "100 feet" in line 3 of paragraph (2) (d), substitute "30 m".
Clause 4.32.1		Delete "15 feet" in line 2 of paragraph (a) (i), substitute "4-5 m".
Clause 4.32.1		Delete "20 feet" in line 2 of paragraph (b) (i), substitute "6 m".
Clause 4.32.1		Delete "5 feet" in line 4 of paragraph (b) (i), substitute "1.5 m".
Clause 4.35		Delete "twenty (20) feet" in line 5 of paragraph (1), substitute "6 m".
Clause 4.35		Delete "two (2) feet" in lines 9 and 10 of paragraph (1), substitute "0.6 m".
Clause 4.36		Delete "2.5 acres" in line 2 of paragraph (a), substitute "1 hectare".
Clause 4.36		Delete "nine acres" where it appears in paragraph (b) (1), substitute " 3.642 hectares".
Clause 4.36		Delete "9 acres" where it appears in paragraph (b) (1), substitute "3.642 hectares".
Clause 4.36		Delete "1,440 perches" where it appears in paragraph (b) (1), substitute "36 420 m2".
Clause 4.36		1440
		Delete "— = 1.44 perches" where it appears in paragraph (b) (1), substitute
		$1000 \\ 36 \ 420$
		$"==36.42 \text{ m}^2$ ".
		1 000
Clause 4.36		Delete "5·33 perches" wherever it appears in paragraph (b) (1) and (b) (2), substitute "134·8 m²".
Clause 4.36		Delete "one-quarter acre" in lines 10 and 11 of paragraph (b) (2), substitute "1 000 m ² ".
Clause 4.36		Delete "2.6 perches" in line 12 of paragraph (b) (2), substitute "66 m2".
Clause 4.37		Delete "20 feet" in line I of paragraph (a) (i), substitute "6 m".
Clause 4.37	****	Delete "44 feet" in lines 1 and 2 of paragraph (b) (ii), substitute "13.5 m".
Clause 4.37	****	Delete "30 feet" in line 3 of paragraph (b) (ii), substitute "9 m".
Clause 4.37		Delete "50 feet" in line 2 of paragraph (c) (i), substitute "15 m".

"Here follows new Tables set out in the same manner as the original Tables but with metric quantities in place of imperial quantities."

Table No. 1—Delete Table No. 1, substitute the following Table.

Table No. 1 SINGLE RESIDENTIAL ZONE—SR3

Minimum	Minimum Effective	Maximum No. of		Minimum No.	Minimum Setbacks from Boundaries			
Lot Area	Frontage	Dwelling Units (D.U.)	Plot Ratio (P.R.)	of Car Spaces	Front	Side(s)	Rear	
750 m ²	18 m	I (Single family detached unit)	0·3 for single storey 0·4 for two	2 per D.U.	9.0 m	4 m combined 2.5 m on one side and 1.5 m on the other	7.5 m	
1 000 m ²	20 m Conr	Duplex nection to deep sew	storeys erage required for	2 per D.U. other than single resid	9.0 m dences.	" "	7.5 m	

Table No. 2—Delete Table No. 2, substitute the following Table.

Table No. 2 GENERAL RESIDENTIAL ZONE-CLASS 4 (GR 4)

Minimum Effective		Maximum Plot Ratio	Minimum No.	Minimum Setbacks from Boundaries			
Lot Area	Frontage	Dwelling Units (D.U.)	(P.R.)	of Car Spaces	Front	Side(s)	Rear
680 m²	18 m	1 (Single family detached unit)	0.30	2 per D.U.	7·5 m	Minimum 2.5 m on one side and 1.5 m from the other or where a garage is incorporated in the side of the structure, 1.5 m on each side	7·5 m
1 000 m ²	20 m	2 (G.R. Duplex)	$0 \cdot 30$	2 per D.U.	7.5 m	3 m per storey each side	7.5 m
$1\ 250\ m^2$	23 m	3 (G.R. Triplex)	$0 \cdot 30$	2 per D.U.	9.0 m	3 m per storey each side	7.5 m
1 500 m ²	25 m	4 (G.R. Quad-	0.30	2 per D.U.	9·0 m	3 m per storey each side	7.5 m
2 000 m ²	30 m	Multiple		5 D.U. or less— 8 spaces 6–20 D.U. —1 ·5 spaces for each D.U.	9·0 m	3 m per storey each side	9·0 m
2 500 m ²	35 m	Multiple	P.R. increases	Over 20 D.U.—	9.0 m	3m per storey each side	9.0 m
3 000 m ²	40 m	Multiple	0.000025 for each metre	30 spaces plus 1·25 spaces for	9.0 m	3 m per storey each side	9.0 m
4 000 m ²	50 m	Multiple	increase in Lot Area between 2 000 m ² and 1 · 1 ha	each D.U. in excess of 20	9·0 m	3 m per storey each side	9·0 m
$1\ 000\ m^2$	60 m	Multiple	0.50	,, ,, ,,	9·0 m	3 m per storey each side	9.0 m

Where comprehensive architectural plans and designs of houses such as are commonly known as "patio houses", are submitted for a minimum group of 4 dwelling units, the Council has with the consent of the Town Planning Board, a discretion to modify standards as follows:

300 m^2	12 m	1 (Single family	0.35	l per D.U.	6.0 m Nil between patio houses 6.0 m
l		patio house)		_	3 m at ends of each row

Where comprehensive architectural plans and designs are submitted for multi-unit development with a lot area exceeding 1.0 ha, the Minister may, after considering reports from the Council and Town Planning Board, modify any standard, other than the plot ratio, if he is satisfied that the modifications are both socially and aesthetically desirable.

Where comprehensive subdivision plans and development designs are submitted for precincts or neighbourhoods with a minimum area of $8\cdot 0$ ha, the Minister may, after considering reports from the Council and the Town Planning Board, modify any standard, if he is satisfied that the modifications are both socially and aesthetically desirable.

Deep sewerage connection necessary for other than single residences.

Table No. 3-Delete Table No. 3, substitute the following Table

Table No. 3 GENERAL RESIDENTIAL ZONE—CLASS 5 (GR 5)

Minimum	Minimum Effective	Maximum No. of		Minimum No.	Minimum Setbacks from Boundaries				
Lot Area	Frontage	Dwelling Units (D.U.)	(P.R.)	Plot Ratio (P.R.) of Car Spaces		Side(s)	Rear		
450 m^2	16 m	1 (Single family detached unit)	0.35	2 per D.U.	7·5 m	1.5 m per storey each side	7.5 m		
$900 \ m^{2}$	20 m	2 (G.R. Duplex)	0.35	2 per D.U.	7.5 m	1.5 m per storey each side	7.5 m		
1 200 m ²	23 m	3 (G.R. Triplex)	0.35	2 per D.U.	9.0 m	1.5 m per storey each side	7.5 m		
$1~500~\mathrm{m}^2$	25 m	4 (G.R. Quad- ruplex)	0.35	2 per D.U.	9.0 m	1.5 m per storey each side	7.5 m		
$2~000~{\rm m}^2$	30 m	Multiple	0.35		9.0 m	1.5 m per storey each side	9.0 m		
$\frac{2500 \text{ m}^2}{2}$	35 m	Multiple	P.R. increases	5 D.U. or less—8	9.0 m	1.5 m per storey each side	9.0 m		
$3\ 000\ m^2$	40 m	Multiple	0.000 15 for	spaces. 5-20 D.U.	9.0 m	1.5 m per storey each side	9.0 m		
$4\ 000\ m^2$	40 m	Multiple	each metre in-	-1.5 spaces for	9.0 m	1.5 m per storey each side	9.0 m		
$6\ 000\ m^2$	40 m	Multiple	crease in Lot	each D.U.	9.0 m	1.5 m per storey each side	9.0 m		
$8\ 000\ m^2$	40 m	Multiple	Area between	Over 20 D.U.—30	9.0 m	1.5 m per storey each side	9.0 m		
9 000 m ²	40 m	1.4	2 000 m ² and 9 000 m ²	spaces plus 1·25 spaces for each D.U. in excess of	9·0 m	1.5 m per storey each side	9·0 m		

Where comprehensive architectural plans and designs of houses, such as are commonly known as "row houses", are submitted for minimum group of 4 dwelling units, the Council has, with the consent of the Town Planning Board, a discretion to modify standards as follows:

230 m^2	10 m	l (Single family row house)	0.50	1 per D.U.	6.0 m	Nil between row houses 1.5 m at ends of each	6.0 m
				l .		row	-

Where comprehensive architectural plans and designs are submitted for multi unit development with a lot area exceeding 1.0 ha, the Minister may, after considering reports from the Council and the Town Planning Board, modify any standard, other than plot ratio, if he is satisfied that the modifications are both socially and aesthetically desirable.

Where comprehensive subdivision plans and development designs for precincts or neighbourhoods are submitted for a minimum area of 4 · 0 ha, the Minister may, after considering reports from the Town Planning Board, modify any standard, if he is satisfied that the modifications are both socially and aesthetically desirable.

Connection to deep sewerage for other than single residences.

Table No. 4—Delete Table No. 4, substitute the following Table.

Table No. 4

	Min.	Min.	Minimur	n Setback	from Boundaries	Max. Plot	Max. Site	Minimum No. of Car Spaces	Remarks
Type of Building	Area	Frontage	Front	Rear	Sides	Ratio	Cover- age	Milliania 100, of Car Spaces	
Boardiug aud/or Lodging Houses	2 000 m²	30 m	12 m	9 m	3 m per storey each side	0.66	0 · 25	1 per person the building is designed to accommodate	All other Acts and Bylaws to be complied with. Parking may be in undercroft with consent of Responsible Auth.
Hostels	2 000 m²	30 m	12 m	9 m	3 m per storey each side	0.66	0.25	1 per every 3 persons the building is designed to accommodate.	" "
Clubs (Non Sporting)	4 000 m²	40 m	12 m	9 m	3 nı per storey each side	0.66	0.25	To be based on proposed usage. Dining—facilities 1 space per 2 seats per table. Dancing—1 space for every 2 people on total floor space. Recreation—depending on type. Requirements can be combined with maximum figure to apply.	
Clubs (Sporting)	Ву	Special A	pplication	to and AI	proval of the Resp	onsible A	uthority 0.33	1 space for every 1.5 m of	
Churches, Church Halls, Public Halls and Similar uses	2 000 m²	30 m	12 m	9 m	3 in per storey each side	0.99	0.39	pew length for churches. Capacity and use of halls determine min. requirement. Outdoor sporting facilities to be based on usage proposals.	
Licensed Hotels	12 000 m ⁵	60 m	18 m	9 m	3m per storey each side with a max. of 25 m	0.66	0.25	i space for every 2 m² of floor space in bars, lounges and other drinking areas roofed or otherwise. Where more than 10 living units are provided an additional space per unit must be provided.	
Unlicensed Hotels	8 000 m ²	50 m	15 m	9 m	3 m per storey each side	0.66	0.25	1 space for each bedroom plus 1 space for each person employed on site	
Private Hospitals (other than "C" Class & Convalescent Homes) "C" Class Hospitals	4 000 m²	40 m	15 m	12 m	7.5 m combined min. 3 m	0.60	0.60	1 space per bed plus one space for each staff member including doctors	
24 beds and below	2 000 m ²	25 m	12 m	7.5 m	7.5 m combined niin. 3 m	0.60	0.60	1 space per 2 beds plus 1 space for each member of	
For every additional bed over 24	+50 m	² unaltered	plus 0·06 m per bed		7.5 m combined min. 3 m	0.60	0.60	staff including doctors	
Doctors and Dentists Surgeries or Clinics or other Para Medical Uses	Sub	ject to req	1*	of Medica	 l and Para Medical 	0.30 provision	0·30	3 spaces per medical professional person on duty on site plus 1 space per doctor etc. plus 1 space per staff member. All other pro- fessions—Office zone requirements plus	
Private Schools	12 000 m	2 80 m	All other	requireme	nts to be negotiate	d to speci	ification o	customer parking. f responsible authority as cond I space per staff mem- ber plus pick up and set down areas for students. Where senior students are permitted to park private vehicles—to be assessed by	
Kindergarten			9 m	6 m	6 m each side	0.66	0.25	responsible authority 1 space per teacher and/ or parents on roster plus safe pick up and set down areas directed by respon- sible authority.	
Motels	Use as	per definit	ion and p	arking in a	accordance with Mo	del Mote	l By-laws	plus one space per staff memb	er.

All other types of development not listed above or controlled by other provisions of this scheme to be negotiated with the responsible authority on rezoning and/or application for a development permit. All these mentioned uses subject to connection to deep sewerage.

Approved by His Excellency the Lieutenant Governor and Administrator in Executive Council this 4th day of June, 1975.

R. D. DAVIES, Clerk of the Council.

METRIC CONVERSION ACT, 1972-1973

(Section 6)

NOTICE

T.P.B. 853/2/2/3

I, EDGAR CYRIL RUSHTON, Minister for Urban Development and Town Planning, acting pursuant to the powers conferred by Section 6 of the Metric Conversion Act, 1972–1973 and with the approval of the Lieutenant Governor and Administrator, do hereby, amend the town planning scheme referred to in Part 1 of the Schedule to this notice in the manner set forth in Part 2 of that Schedule with effect on and from the date of the publication of this notice in the Government Gazette.

SCHEDULE

PART 1—TOWN PLANNING SCHEME

The Town Planning Scheme adopted by the Council of the municipality of the Town of Claremont under the provisions of the Town Planning and Development Act, 1928 and published in the Government Gazette on the 7th April, 1967 and amended from time to time thereafter in the manner prescribed by that Act.

PART 2—AMENDMENTS

Provision amended	Amendment
Clause 1.11	Delete "200 square feet" in line 1 of paragraph (c), substitute "20 m ² ". Delete "two (2) square feet" in line 2 of paragraph (e), substitute "0·2 m ² ". Delete "twenty-five feet" in line 5 of the passage commencing "SETBACKS FOR LOTS WITH MULTIPLE STREET FRONTAGES", substitute "7·5 m".

"Here follows new Tables set out in the same manner as the original Tables, but with the metric quantities in place of imperial quantities."

SINGLE RESIDENTIAL ZONE S.R.3—Delete Table, substitute the following Table.

SINGLE RESIDENTIAL ZONE S.R.3

	Single Family Residence	Duplex
Minimum Site Area	680 m ²	1 000 m ²
Minimum Frontage	18 m	20 m
Maximum No. Dwelling Units	One	Two
Maximum Plot Ratio	•30	•30
Maximum Site Coverage	•30	•30
Minimum No. Car Spaces	Two	Four
Minimum Natural Planting and Pedestrian Space	50%	50%
Minimum Set-back from Site Boundaries— (a) Front (b) Side (c) Rear	7.5 m $2.5 m minimum one side.$ $Combined - 4.0 m$ $7.5 m$	7.5 m 3.0 m per storey each side. 7.5 m

SINGLE RESIDENTIAL ZONE S.R.3 (GROUP HOUSES)—Delete Table, substitute the following Table.

SINGLE RESIDENTIAL ZONE S.R.3 (GROUP HOUSES)

Use	Dwelling House	Duplex	Patio House	Terrace House
Minimum Lot Area Necessary	680 m²	900 m²	370 m ²	220 m²
Minimum Effective Frontage	18 m	20 m	10 m	6 m
Maximum Plot Ratio	•30	•35	•35	•50
Maximum Site Coverage	.30	•30	•35	·35
Minimum No. of Car Parking Spaces per Dwelling Unit	2	2	2	2
Minimum Natural Planting and Pedestrian Space	50%	50%	50%	50%
Minimum Set-back from Boundaries—				
(a) Front	7.5 m 2.5 m on one side and 1.5 m on the other (i)	7.5 m 1.5 m per storey each side	$7 \cdot 5 \text{ m}$ $1 \cdot 0 \text{ m}$	7·5 m Nil
(c) Rear	7.5 m	7 · 5 m	7.5 m (ii)	7.5 m (ii)

GENERAL RESIDENTIAL ZONE G.R.4—Delete Table, substitute the following Table. GENERAL RESIDENTIAL ZONE G.R.4

		111111111111111111111111111111111111111	ECITION III	112 2011 2						
Standard Requirements	Minimum Lot Area									
Square Metres	680	1 000	1 500	2 000	2 500	3 000	4 000	10 000		
Minimum Effective Frontage	18 m	20 m	25 m	30 m	35 m	40 m	50 m	60 m		
Maximum No. Dwelling Units	l (Single Family)	(Duplex)	4 (Quad- ruplex)	Multiple						
Maximum Plot Ratio	•30	•30	•30	•30	increase i	n Lot Area	000625 for e between 2 0) to a maxin	$00 \text{ m}^2 \text{ and}$		
Maximum Site Coverage	•30	•30	·30	•30	•30	•30	•30	•30		
Maximum No. of Car Spaces per Dwelling Unit	2	2	2		dwelling Over 20	units—1·5 s dwelling uni	less—8 spacespaces per dwarf ts—30 spaces ing unit in ex	elling unit s plus 1 25		
Minimum Natural Planting and Pedestrian Space	50% of the Pedestria	e lot area sl n space, inc	hall be desig luding acces	ned, develoj s driveways	ped and mai between stre	ntained as r	natural plant t and setbacl	ing and line.		
Minimum Setbacks from Boundaries— (a) Front (b) Side	7.5 m $4.0 m con$ $2.5 m min$		9·0 m	9·0 m 3 m per s	9.0 m storey each s	9·0 m	9·0 m	9·0 m		
(c) Rear	one side (7.5 m	9·0 m	9 · 0 m	9·0 m	9·0 m	9·0 m		

⁽i) and where a garage is incorporated in the side of the structure 1.5 m on each side

SCHEDULE—continued

Provision amended		Amendment
Second paragraph following the G.R. 4 code	Delete "2½ acres" in line 2, substitute "1 hec	tare".
Third paragraph following the G.R. 4 code	Delete "20 acres" in line 3, substitute "8 hec	tares".
Table for Group Houses (Patio Houses)	Delete table, substitute the following table.	
,	Minimum Lot Area 30	00 m^2
		2 m
	Maximum No. Dwelling Units O	ne (single family patio house)
		35
	Maximum Site Coverage 35	5 per cent
	Minimum No. Car Spaces O	ne per dwelling unit
	Minimum Natural Planting and 50	0 per cent of Lot Area
	Pedestrian Spaces	•
	Minimum Set-back from site	
	Boundries—	
	(a) Front 6	·0 m
	(b) Side N	il between patio houses 3.0 m at end of each row
	(c) Rear 6	·0 m

GENERAL RESIDENTIAL ZONE G.R.5—Delete Table, substitute the following Table. GENERAL RESIDENTIAL ZONE G.R.5

		GENERA	TICHTY ILE	DEMILIAL	ZONE	7.10.0				
Standard Requirements	Minimum Lot Area									
Square Metres	450	900	1 500	2 000	2 500	3 000	4 000	6 000	8 000	9 000
Minimum Effective Frontage	16·0 m	20·0 m	25·0 m	30·0 m	35·0 m	40·0 m	40·0 m	40·0 m	40·0 m	40·0 m
Maximum No. Dwelling Units	1	(Duplex)	4 (Quad- ruplex)			1	Mult	iple	-	
Maximum Plot Ratio	•35	•35	•35	•35	Plot Ratio increases ·00375 for each 25 m² increase in Lot area between 2 000 m² and 9 000 m² to a maximum of 1 ·4					
Maximum Site Cover	•30	.30	•30		_	_	See b	elow		
Minimum No. of Car Spaces per Dwelling Unit	2	2	2		5 dwelling units or less—8 spaces. 6—20 dwelling units—1.5 spaces per dwelling unit. Over 20 dwelling units 30 spaces plus 1.25 for each dwelling unit in excess of 20		ver 2Ö			
Minimum set-backs from Boundaries— (a) Front	7.5 m	7.5 m	1	9·0 m	9·0 m	9·0 m	9·0 m	9·0 m	9·0 m	9·0 m
(b) Side (c) Rear		$7.5 \mathrm{m}$		9.0 m	9·0 m	9.0 m	9.0 m	9.0 m	9.0 m	9.0 m
Minimum Natural Planting and Pedestrian Space		the Lot ar								

Table for Group Houses (row houses)—Delete table, substitute the following table.

```
Minimum Lot Area
Minimum Effective Frontage
                                          10 m
                                          One (Single family row houses)
Maximum No. Dwelling Units
                                 ....
Maximum Plot Ratio
                                          .50
                                          35 per cent
Maximum Site Coverage ....
Minimum No. Car Spaces ....
Minimum Natural Planting and
                                          One per dwelling unit
                                          50 per cent of Lot Area
pedestrian space
Minimum Set-backs
                                Site
  Boundaries
     (a) Front
(b) Side
                                          6.0 m
                                          Nil between row houses 1.5 m at ends
                           ....
                                  ....
                                             of each row
                                          6.0 m
     (c) Rear
                    ....
```

${\tt SCHEDULE}-continued$

Provision amended	Amendment
First paragraph	Delete "24 acres" in line 2, substitute "9 000 m²
following the table	
for Group Houses (row houses)	
Second paragraph	Delete "10 acres" in line 3, substitute "4 hectares".
following the table	Delicities To World III IIII of passessand - I I I I I I I I I I I I I I I I I I
for Group Houses	
(row houses)	
Fifth paragraph	Delete "30 feet" in line 4, substitute "9 m".
following the table	
for Group Houses (row houses)	
Sixth paragraph	Delete "60 feet" in line 1 of sub-paragraph (b), substitute "18 m".
following the table	20,000 00 1000 1100 101 100 101 101 101 1
for Group Houses	
(row houses)	
Clause 3.2.1	Delete "120 feet" in line 8 of paragraph (c), substitute "37 m".
Clause 3.2.1	Delete "18 feet" in line 5 and line 6 of paragraph (e), substitute "5.5 m". Delete "8 feet" in line 5 of paragraph (e), substitute "2.5 m".
Clause 3.2.1 Clause 3.2.1	Delete "25 feet" in line 5 of paragraph (f), substitute "7.5 m".
Clause 3.2.1 Clause 3.2.1	Delete "500 square feet" in lines 2 and 3 of paragraph (g), substitute "46 m2".
Clause 3.2.2	Delete "thirty feet" in line 5 of paragraph (c), substitute "9 m".
Clause 3.6	Delete "25 ft" wherever it appears in the Schedule, substitute "7.5 m".
Clause 3.6	Delete "20 ft" wherever it appears in the Schedule, substitute "6 m".
Clause 3.6	Delete "30 ft" wherever it appears in the Schedule, substitute "9 m".
Clause 3.6	Delete "10 ft". in line 3 and line 4 of paragraph (ii), substitute "3 m". Delete "9 perches" in line 3 of paragraph (d), substitute "220 m2".
Clause 3.7.1 Clause 5.2	Delete '18 ft. x 8 ft.' in line 2, substitute "5·5 m x 2·5 m."
Clause 5.2 Clause 5.3	Delete "250 sq. ft." where it appears in "Table II—Use 3. Motels", substitute "25 m²".
Clause 5.3	Delete "20 sq. ft" where it appears in "Table II—Use 4. Licensed hotels", substitute "2 m".
Clause 5.3	Delete "1,000 sq. ft." wherever it appears in "Table II—Use II. Wharehouses, showrooms, substitute
	"100 m ² ".
Clause 5.3	Delete "500 sq. ft." where it appears in "Table II—Use 12. Light industry", substitute "50 m ² ".
Clause 5.3	Delete "200 sq. ft." where it appears in "Table II—Use 13(a). Shops", substitute "200 m²". Delete "100 sq. ft." where it appears in "Table II—Use 13(b) Shops", substitute "10 m²".
Clause 5.3 Clause 5.3	Delete "400 sq. ft." where it appears in "Table II—Use 14. Administrative, commercial and professional
Olause 9.3	offices", substitute "40 m2".
	V

Approved by His Excellency the Lieutenant Governor and Administrator in Executive Council this 4th day of June, 1975.

R. D. DAVIES, Clerk of the Council.

METRIC CONVERSION ACT, 1972-1973

(Section 6)

NOTICE

T.P.B. 853/2/8/3 I, EDGAR CYRIL RUSHTON, Minister for Urban Development and Town Planning, acting pursuant to the powers conferred by section 6 of the Metric Conversion Act, 1972–1973 and with the approval of the Lieutenant Governor and Administrator, do hereby amend the town planning scheme referred to in Part 1 of the Schedule to this notice in the manner set forth in Part 2 of that Schedule with effect on and from the date of publication of this notice in the Government Gazette.

Dated this 21st day of May, 1975.

E. C. RUSHTON. Minister for Urban Development and Town Planning.

SCHEDULE

PART 1—TOWN PLANNING SCHEME

The Town Planning Scheme adopted by the Council of the municipality of the City of Nedlands under the provisions of the Town Planning and Development Act, 1928 and published in the Government Gazette on the 5th May 1967 and amended from time to time thereafter in the manner prescribed by that Act.

**		PART 2—AMENDMENTS
Provision amend	led	Amendment
Clause 3 · 2		Delete "eight (8) feet" in line 4 of the second paragraph of the passage "Setbacks for Lots with Multiple Street Frontages", substitute "2.5 m".
Clause 3 · 2		Delete "33 feet" in line 4 and line 7 of the second paragraph of the passage "Setbacks for Lots with Multiple
Clause 3 · 2	•	Delete "one foot" in lines 5 and 6 of the second paragraph of the passage "Setbacks for Lots with Multiple Street Proptages" substitute "0.3 m"
Clause 3.2		Delete "three (3) feet" in line 6 of the second paragraph of the passage "Setbacks for Lots with Multiple
Clause 3.2		Delete "15 feet" in line 8 of the second paragraph of the passage "Setbacks for Lots in the Multiple Street Frontages", substitute "4.5 m".

[&]quot;Here follows new Tables set out in the same manner as the original Tables but with metric quantities shown in place of imperial quantities.

SCHEDULE—continued

Provision amended		Amendment
Clause 3.2 Delete "Residential A Zone	e" Table. subs	titute the following Table.
	RESIDENT	IAL A ZONE
Minimum Site Area		680 m ²
Minimum Frontage		18 m
Maximum No. Dwellir	g Units*	One (Single Family Residence)
Maximum Plot Ratio		UBB
Maximum Site Covera		UBB
Minimum No. Car Spa		2
Minimum Natural P Pedestrian Space Minimum Setback fron	lanting and	50 per cent lot area
Boundaries—		
(a) Front**	••••	$9 \cdot 0 \text{ m}$
(b) Side		2.5 metres to one side and 1.5 metres the other for single storey dwellings. In the case of dwellings of more than one storey the provision of Uniform Building By-law No. 11.4 (1) (b) (iii) (iv) shall apply
(c) Rear		7.5 m

.... Delete "Residential B Zone" Table, substitute the following Table. Clause 3.2 RESIDENTIAL B ZONE

							Permitted Uses				
	Standar	rd Requ	irements				*Single Family Residence	Duplex			
Minimum Site Are Minimum Frontag	e						680 m² 18 m	900 m² 20 m			
Maximum Plot Ra Maximum Site Cov Minimum No. of C	verage .						$\begin{matrix} \text{UBB} \\ \text{UBB} \\ 2 \end{matrix}$	UBB UBB			
Minimum Natural Minimum Setback	Planting	and Ped	lestrian S	pace	****	••••	50% lot area	2 per dwelling unit $50%$ lot area			
(a) Front (b) Side				••••		•	9 m 2.5 metres to one side and 1.5 metres the other for single storey dwellings. In the case	9 m 5 m combined $2 \cdot 5 \text{ m minimum each side}$			
(c) Rear			• • • • • • • • • • • • • • • • • • • •				of more than one storey the provision of Uniform Building By-law No. 11·4 (1) (b) (iii) (iv) shall apply 7.5 m	7·5 m			

^{*} Subject to the provisions of paragraph 3(5) hereunder.

Clause 3.2 Delete "General Residential Zone G.R.5" Table, substitute the following Table. GENERAL RESIDENTIAL ZONE G.R. A

		GENERA	L RESII	ENTIAL	ZONE	3.R. 5 ————					
Standard Requirements	Minimum Lot Area										
Square Metres	450	900	20 25 30 2 4	2 500	3 000	4 000	6 000	8 000	9 000		
Minimum Effective Frontage— metres	16	20	25	30	35	40	40	40	40	40	
Maximum No. Dwelling Units	1	(Duplex)	(Quad-				Mul	ltiple			
Maximum Plot Ratio	•35	•35	•35	•35	Plot ratio increase ·00375 for each 25 m² increase in Lot Area between 2 000 m² and 9 000 m² to maximum of 1 · 4					ease in ximum	
Minimum No. of Car Spaces per Dwelling Unit	2	2	2		D.U.	or less— Over 20 n excess o	8 spaces. 8 D.U.—30 of 20	5—20 D.U spaces pl	.—1·5 spa us 1·25 f	aces per or each	
Minimum Natural Plant and Pedestrian Space	50% of pedest	the lot ar	ea shall b , includin	e designe g access o	l ————d, develop Iriveways	ed and m	aintained street alig	as natura nment an	I planting d setback	and line	
Minimum Setbacks from Boundaries—metres Front	9	9	9	9	9	9	9	9	9	9	
Side Rear	1 · 5 per 7 · 5	storey eac	ch side 9	9	9	9	9	9	9	9	

^{*} Subject to the provisions of paragraph 3(5) hereunder

** Where the majority of dwellings in a section of a street has a setback of
6 m or less the Council may vary the minimum front setback from the
front boundary.

SCHEDULE—continued

Provision amen	led Amendment					
Clause 3.2		Delete "2½ acres" in line 2 of the first paragraph following the G.R. 5. Table, substitute "9 000 m²".				
Clause 3.2		Delete "10 acres" in line 3 of the second paragraph following the G.K. 5. Table, substitute 4 ha				
Clause 3.2	****	Delete "30 feet" in line 4 of the fourth paragraph following the G.R. 5. Table, substitute "9 m".				
Clause 3.2		Delete "60 feet" in line I of paragraph (b) of the last paragraph, substitute "18 m".				
Clause 3.4		Delete "30 ft" in line 2 of Note: 2 to Table I—Zoning Table, substitute "9 m".				
Clause 3.4		Delete "100 sq. ft" in line 3 of Note: 3 to Table I—Zoning Table, substitute "9 m ² ".				
Clause 3.5	•	To $1/\sqrt{(000 - 1)^2}$ in $10 - 9$ of nonograph (i) substitute $(800 - 2)^2$				
Clause 3.5		Delete "66 ft" in line I of paragraph (ii), substitute "20 m".				
Clause 3.5		The wall was a superior for the lines I and 2 of nanograph (iii) substitute "56 m2"				
Clause 3.6		Delete "450 sq. ft" in line 3, substitute "40 m ² ".				
Clause 3.6		T_{i} T_{i				
Clause 3.6		Delete "750 sq. ft" in line 5, substitute "70 m2".				
Clause 3.8		To 1 4 (190 for 1) in line I of paragraph (h) substitute "0 m"				
Clause 5.4		Delete "16 ft 6 in" in line I of paragraph (iii), substitute "5 m".				
Clause 5.4		To 1 4 600 ft 0 in 22 in line I of nonognoph (iv) substitute (2.5 m)				
Clause 5.4		Delete "15 ft 0 in" in line I of paragraph (v), substitute "4.5 m".				
Clause 5.4		Delete "16 ft 6 in" in line 6 and line 11 of paragraph (vii), substitute "5 m".				

Approved by His Excellency the Lieutenant Governor and Administrator in Executive Council this 4th day of June, 1975.

R.D. DAVIES, Clerk of the Council.

METRIC CONVERSION ACT, 1972-1973

(Section 6)

NOTICE

T.P.B. 853/2/14/21.

I, EDGAR CYRIL RUSHTON, Minister for Urban Development and Town Planning, acting pursuant to the powers conferred by Section 6 of the Metric Conversion Act, 1972–1973 and with the approval of the Lieutenant Governor and Administrator, do hereby amend the town planning scheme referred to in Part 1 of the Schedule to this notice in the manner set forth in Part 2 of that Schedule with effect on and from the date of the publication of this notice in the Government Gazette.

Dated this 21st day of May, 1975.

E. C. RUSHTON, Minister for Urban Development and Town Planning.

SCHEDULE

PART 1—TOWN PLANNING SCHEME

Town Planning Scheme No. 13 adopted by the Council of the municipality of the Shire of Bayswater under the provisions of the Town Planning and Development Act, 1928 and published in the Government Gazette on the 17th November, 1972 and amended from time to time thereafter in the manner prescribed by that Act.

PART 2—AMENDMENTS

Provision amended			Amendment
Clause 8 Clause 8 Clause 8 Clause 8 Clause 33 Clause 33			Delete "200 square feet" in line 2 of paragraph (c) of the definition "Home Occupation", substitute "20 m2". Delete "two square feet" in line 3 of paragraph (e) of the definition "Home Occupation", substitute "0·2 m2". Delete "12 perches" in line 4 of the definition "Patio Houses", substitute "300 m2". Delete "9 perches" in line 4 of the definition "Row Houses", substitute "220 m2". Delete "500 square feet" in line 2, substitute "46 m2". Delete "700 square feet" in line 4, substitute "65 m2".
Clause 35 Clause 35 Clause 35 Clause 37 Clause 37 Clause 37			Delete "500 square feet" in line 5 of paragraph (a) (ii), substitute "46 m²". Delete "ten feet" in line 2 of paragraph (a) (iii), substitute "3 m". Delete "2 tons" in line 3 of paragraph (c), substitute "2 tonnes". Delete "eighteen feet by eight feet" in line 3 of paragraph (1) (f), substitute "5·5 m by 2·5 m". Delete "27 perches" in lines 2 and 3 of paragraph (3), substitute "680 m²". Delete "49 feet 6 inches" in line 4 of paragraph (3), substitute "15 m".

[&]quot;Here follows new Table set out in the manner as the original Table but with the metric quantities in place of imperial quantities."

BUILDING TABLE, delete Building Table, substitute the following Table.

BUILDING TABLE

Column No. 1	Column No. 2	Column No. 3	Column No. 4	Column No. 5	Column No. 6	Column No. 7	Column No. 8	Column No. 9	Column No. 10	Column No. 11
Nature of use or purpose	Minimum area of parcel of land	Minimum street frontage	Minimum distance of building from street alignment (except in cases of corner lots)	Minimum distance of building from each side boundary of lot	Minimum distance of building from rear boundary of lot	Materials of which all walls and party walls are to be constructed	Number of paved spaces or garages to be provided	Maximum site coverage	Maximum plot ratio	Special conditions
1. Dwelling House	See U.B. By-laws	15 m	7.5 m	Ref. U.B. By-laws	7·5 m		Refer to	Uniform Building	By-laws	
2. Single Storey Duplex House	1 000 m²	21 m (unsewered) 20 m (sewered)	7·5 m	2·5 m if no garages or carports are provided	7·5 m	Brick, stone or concrete	Refer to	Uniform Building	By-laws	Minimum winter sub-soil water Table of 4·5 m
3. Two Storey Duplex House	1 000 m²	21 m (unsewered) 20 m (sewered)	7·5 m	6 m	7·5 m	Brick, stone of concrete	Refer to	Uniform Building	By-laws	below natural ground in unsewered areas
4. Flats			Refer to U1	niform Building By-la	lws	Brick, stone of concrete	Refer to	Uniform Building	By-laws	The building shall be con- nected to sewer
5. Lodging House, Hostel	2 000 m ²	30 m	9 m	3 m	3 m	Brick, stone or concrete	l per each lodger or border for which the lodg- ing or boarding house or hostel is registered	.3		The building shall be con- nected to sewer
6. Clubs	2 000 m²	40 m	11·5 m	3 m	3 m	Brick, stone or concrete	l per 10 m ² of floor space	•3	1	
7. Secondary Schools	6 hectares or less by special ap- approval of Council	200 m	11·5 m	6 m	6 m	Brick, stone or concrete	1·25 per class- room	·25	· 25	
8. Primary Schools	1.4 hectares or less by special approval of Council	80 m	11·5 m	6 m	6 m	Brick, stone or concrete	1·25 per class- room	•25	·25	
9. Kindergarten or Child Minding Centres		s					••••	.3		See Child Wel- fare Care Centre Regulations, 1968

Column No.	1 Column No. 2	Column No. 3	Column No. 4	Column No. 5	Column No. 6	Column No. 7	Column No. 8	Column No. 9	Column No. 10	Column No. 11
Nature of us or purpose	Minimum area of parcel of land	Minimum street frontage	Minimum distance of building from street alignment (except in cases of corner lots)	Minimum distance of building from each side boundary of lot	Minimum distance of building from rear boundary of lot	Materials of which all walls and party walls are to be constructed	Number of paved spaces or garages to be provided	Maximum site coverage	Maximum plot ratio	Special conditions
10. Houses of Worship, Church Ha Public Hal Theatres, Museums	2 000 m ² .	30 m	11·5 m	3 m	3 m	Brick, stone or concrete	One for every 5 seats	.3	.3	
11. Private Hospital a Rest Home		permission of the Council is given for a lesser street frontage	15 m except where special permission of the Council is given to an exist- ing building	4·5 m	4·5 m	Brick, stone or concrete	1 per every two beds	-4	·5	The building shall be con- nected to a sewe
12. Infant Health Cli	1 000 m²	20 m	11·5 m	3 m		Brick, stone or concrete	5	•3	.3	
13. Medical Clinics	2 000 m²	30 m	11·5 m	••••		Brick, stone or concrete	20	•3	•3	****
14. Doctors or Dentists Surgery	1 000 m ²	20 m	11.5 m			Brick, stone or concrete	5 per patients use	•3	·3	
15. Offices		5 m	11·5 m		3 m	Brick, stone or concrete	I per 37 m² lett- able space plus an additional one-third of this require- ment for clients use	•6	1	

Column No. 1	Column No. 2	Column No. 3	Column No. 4	Column No. 5	Column No. 6	Column No. 7	Column No. 8	Column No. 9	Column No. 10	Column No. 1
Nature of use or purpose	Minimum area of parcel of land	Minimum street frontage	Minimum distance of building from street alignment (except in cases of corner lots)	Minimum distance of building from each side boundary of lot	Minimum distance of building from rear boundary of lot	Materials of which all walls and party walls are to be constructed	Number of paved spaces or garages to be provided	Maximum site coverage	Maximum plot ratio	Special conditions
6. Shops		5 m	11·5 m from front of cantilever verandah. See Clause 39 (3) for corner lots	••••			If total shop floor area is under 100 m²: 1 parking space for every 20 m² of floor area; if between 100 m² and under 225 m²: 1 m² of parking space for every 1 m² of floor area; if 225 m² and over and under 450 m²: 2 m² of parking space for every 1 m² of floor area; if 450 m² and over: 3 m² of parking area for every 1 m² of floor area; if 450 m² and over: 3 m² of parking area for every 1 m² of floor area			Minimum floor area 46 m ²
7. Service Stations	1 500 m ²	37 m	11·5 m	3 m if adjacent to Residential lots	3 m if adjacent to Residential lots	Brick, stone or concrete		.3	•3	
(8. Libraries (not including bookshops or lending libraries conducted as part of a bookshop)	2 000 m ²	30 m	11·5 m			Brick, stone or concrete	One for every 37 m ² of floor area			
9. Eating Houses			11·5 m			Brick, stone or concrete	One for every 5 seats	.3	1	

	_									
Column No. 1	Column No. 2	Column No. 3	Column No. 4	Column No. 5	Column No. 6	Column No. 7	Column No. 8	Column No. 9	Column No. 10	Column No. 1
Nature of use or purpose	e Minimum area of parcel of land	Minimum street frontage	Minimum distance of building from street alignment (except in cases of corner lots)	Minimum distance of building from each side boundary of lot	Minimum distance of building from rear boundary of lot	Materials of which all walls and party walls are to be constructed	Number of paved spaces or garages to be provided	Maximum site coverage	Maximum plot ratio	Special conditions
20. Hotel	1.6 hectares	100 m	15 m			Brick, stone or concrete	One per bed- room plus one for every 5 m ² bar and public area	Over 450 m ² o 25% site	of floor area e coverage	The building shall be con- nected to a sewer
21. Private Hotels and Private Motels and Licensed Motels		30 m	11·5 m			Brick, stone or concrete	Requirements as per By-laws. One per bed- room and one for every 3 patrons, addi- tional to Resi- dential patrons in case of Licensed Motels	-5	1	The building shall be con- nected to a sewer
22. Industrial			9 m See Clause 39 (4) for corner lots	See	Uniform Building By	y-laws	See Clause 45 to 48	·6 (Single Occu- pancy) ·5 (2 or more Occupancies)	·6 ·5 (See Clause 51)	Brick facades to all street frontages
23. Funeral Parlour	2 000 m²	40 m	11·5 m		•			•6	-6	·4 of site for Access and Parking
24. Reception Lodge	2 000 m²		11·5 m		•		One for every two guests accommodated	-3	.3	
25. Warehouse		••	9 m	••••		•		•6	•6	Brick facades to all street frontages
26. Noxious trades	4 000 m ²	••••	9 m			•…		•6	•6	Connected to sewer unless with special approval of Council

SCHEDULE—continued

Provision amended	Amendment
Clause 38	Delete "feet" in line 8, substitute "metres".
Clause 38	Delete "25" where it appears, substitute "7.5".
Clause 38	TO 1 4 (1001) 1 17 17 1 (101)
Clause 38	Delete "30" wherever it appears, substitute "9. Delete "38" wherever it appears, substitute "11.5".
Clause 38	Delete 30 wherever it appears, substitute 13.
Clause 39	Delete "15 feet" in line 5 of paragraph (1), substitute "4·5 m".
Clause 39	Delete "10 feet" in line 9 of paragraph (1), substitute "3m".
Clause 39	Delete "49 ft. 6 in." in line II of paragraph (1), substitute "15 m".
Clause 39	Delete "20 feet" in line 5 of paragraph (3), substitute "6 m".
Clause 39	Delete "twenty (20) feet" in line 6 of paragraph (4), substitute "6 m".
Clause 39	Delete "50 perches" in line 9 of paragraph (4), substitute "1 250 m ² ".
Clause 39	Delete "20 feet" in lines 11 and 12 of paragraph (4), substitute "6 m".
Clause 40	Delete "thirty-eight feet" in line 3, substitute "11 5 m".
Clause 40	Delete "twelve feet" in line 2 of paragraph (b), substitute "3·5 m".
Clause 40	Delete "two feet six inches" in lines 1 and 2 of paragraph (c), substitute "0.75 m".
Clause 41	Delete "ten feet" in line 3, substitute "3 m".
Clause 42	Delete "ten feet" in line 3 of paragraph (d), substitute "3 m".
Clause 44	Delete "six feet" in line 4 of paragraph (a), substitute "2 m".
Clause 44	Delete "30 feet" in line 2 of paragraph (b), substitute "9 m".
Clause 45	Delete "eighteen feet by eight feet" in lines 3 and 4, substitute "5.5 m by 2.5 m".
Clause 46	Delete "70 square feet in line 6 of paragraph (b) (ii), substitute "7 m2".
Clause 49	Delete "fifteen feet" in line 2 of pa agraph (4), substitute "4·5 m".
Clause 49	Delete "fifteen foot" in line 4 of paragraph (4), substitute "4.5 m".
Clause 49	Delete "ten feet" in line 7 of paragraph (4), substitute "3 m".
Clause 51	Delete "1 000 square feet" in line 1 of paragraph (a), substitute "100 m2".
Clause 51	Delete "twenty feet" in line 2 of paragraph (b), substitute "6 m".
Clause 51	Delete "one hundred square feet" in lines 3 and 4 of paragraph (d), substitute "10 m2".
Clause 51	Delete "six feet" in line 3 of paragraph (e), substitute "2 m".
Clause 52	Delete "two square feet" in lines I and 2 of paragraph (2) (b), substitute "0 2 m2".
Clause 52	Delete "four square feet" in lines 1 and 2 of paragraph (2) (c), substitute "0·4 m2".
Clause 54	Delete "four feet" in line 3, substitute "1 · 2 m".
Clause 54	Delete "twenty five feet" in lines 4 and 5, substitute "7.5 m".
Clause 57	Delete "30 links" in line 4 of paragraph (a), substitute "6 m".
Clause 57	Delete "50 links" in line 4 of paragraph (a), substitute "10 m".
Clause 57	Delete "42.4 links" in line 3 of paragraph (b), substitute "8.5 m".
Clause 57	Delete "50 links" in lines 3 and 4 of paragraph (b), substitute "10 m".
Clause 58	Delete "seventy-two feet" in lines 4 and 5, substitute "22 m".
Clause 58	Delete "sixty-six feet" in line 5, substitute "20 m".

Approved by His Excellency the Lieutenant Governor and Administrator in Executive Council this 4th day of June, 1975.

R. D. DAVIES, Clerk of the Council.

METRIC CONVERSION ACT, 1972-1973 (Section 6) NOTICE

T.P.B. 853/2/27/6.

I, EDGAR CYRIL RUSHTON, Minister for Urban Development and Town Planning, acting pursuant to the powers conferred by Section 6 of the Metric Conversion Act, 1972–1973 and with the approval of the Lieutenant Governor and Administrator, do hereby amend the town planning scheme referred to in Part 1 of the Schedule to this notice in the manner set forth in Part 2 of that Schedule with effect on and from the date of the publication of this notice in the Government Gazette.

Dated this 21st day of May, 1975.

E. C. RUSHTON,

Minister for Urban Development and Town Planning.

SCHEDULE

PART 1—TOWN PLANNING SCHEME

Town Planning Scheme No. 1 adopted by the Council of the municipality of the Shire of Mundaring under the provisions of the Town Planning and Development Act, 1928 and published in the Government Gazette on the 6th April, 1973 and amended from time to time thereafter in the manner prescribed by that Act.

PART 2-AMENDMENTS

Provision amended	Amendment	
Clause 4.2	Delete "27 perches" where it appears in the table, substitute "680 m2".	
Clause 4.2	Delete "1 rd 20 perches" where it appears in the table, substitute "1 500 m2".	
Clause 4.2	Delete "1 rd 30 perches" where it appears in the table, substitute "1 800 m2".	
Clause 4.2	Delete "2 roods" where it appears in the table, substitute "2 000 m2".	
Clause 4.4	Delete "twenty (20) chains" in line 2 of paragraph (a), substitute "400 m".	4
Clause 4.4	Delete "ten (10) chains" in line 6 of paragraph (a), substitute "200 m".	
Clause 4.6	Delete "fifty (50) feet" in line 2 of paragraph (a), substitute "15 m".	
Clause 4.6	Delete "twenty-five (25) feet" in line 6 of paragraph (b), substitute "7.5 m".	
Clause 4.10	Delete "ten (10) feet by eighteen (18) feet" in lines 2 and 3, substitute "3 m by 5 5 m".	
Clause 4.12	Delete "500 square feet" in lines 5 and 6 of paragraph (a) (ii), substitute "46 m2".	
Clause 4.12	Delete "25 feet" in lines 7 and 8 of paragraph (a) (ii), substitute "7.5 m".	
Clause 4.12	Delete "nine feet" in line 2 of paragraph (a) (iii), substitute "2·7 m".	. 1
Clause 4.13	Delete "180 square feet" in line 7 of paragraph (b), substitute "16.5 m ² ".	
Clause 4.13	Delete "50 feet" in line 2 of paragraph (f), substitute "15 m".	
Clause 4.13	Delete "thirty (30) feet" in line 3 of paragraph (i), substitute "9 m".	
Clause 4.13	Delete "twenty (20) feet" in line 5 of paragraph (i), substitute "6 m".	
Clause 4.13	Delete "six (6) feet" in line 3 of paragraph (1), substitute "1.8 m".	
Clause 4.13	Delete "43 square feet" in lines 6 and 7 of paragraph (p), substitute "4 m2".	•
Clause 5.1	Delete "two square feet" in lines 1 and 2 in paragraph (b) (ii), substitute "0.2 m2".	
Clause 5.1	Delete "four square feet" in lines 1 and 2 of paragraph (b) (iii), substitute "0.4 m2".	1
Clause 5.1	Delete "two square feet" in line 2 of paragraph (b) (iv) (c), substitute "0.2 m2".	
Clause 5.6	Delete "600 square feet" in line 2, substitute "55 m2".	

[&]quot;Here follows new Table set out in the same manner as the original Table but with the metric quantities in place of imperial quantities.'

Building Table—Delete Building Table, substitute the following table.

BUILDING TABLE

C	olumn No. 1	Column No. 2	Column No. 3	Column No. 4	Column No. 5	Column No. 6	Column No. 7	Column No. 8	Column No. 9	Column No. 10	Column No. 11
Nature of use or purpose		Minimum area of parcel of land	Minimum street frontage	Minimum distance of building from street alignment (except in cases of corner lots)	Minimum distance of building from each side boundary of lot	of building from	Materials of which all walls and party walls are to be constructed	Minimum Number of paved spaces or garages to be provided	Maximum site coverage	Maximum plot ratio	Special conditions
1.	Dwelling House	See U.B. By-laws	15 m	7.5.m ≤	See U.B. By-laws	7·5 m	See U.B. By-laws	See U.B. By-laws	See U.B. By-laws	See U.B. By-laws	
2.	Single Storey Duplex	2 000 m ² unsewered lot 1 000 m ² sewered lot	30 m unsewered lot. 20 m sewered lot	7·5 m	2.5 m if no garages or car-ports are provided	7·5 m	Brick, stone or concrete	See U.B. By-laws	See U.B. By-laws	See U.B. By-laws	See U.B. By-laws
3.	Hostel/ lodging house	3 000 m ²	30 m	9 m	3 m	3 m	Brick, stone or concrete	1 per each lodger or boarder for which the lodging or boarding house or hostel is registered 1 per each staff member	0.3	1	The building shall be connected to a sewer or suitable effluent disposal system as determined by the Health and Building Department
4.	Clubs	2 000 m ²	40 m	11·6 m	3 m	3 m	Brick, stone or concrete	1 per 10 m ² of floor space	0.3	1	As for No. 3
5.	Secondary School	6 ha	200 m	11·6 m	6 m	6 m	Brick stone, or concrete	1·25 per classroom	0.25	0.25	As for No. 3
6.	Primary School	1·4 ha or less by special Council approval	80 m	11·6 m	6 m	6 m	Brick, stone or concrete	1·25 per classroom	0.25	0.25	As for No. 3
7.	Kindergarten or Child Minding Centres							1 space for every 10 pupils	0.3	0.3	See Child Care Centre Regulations 1968
8.	Houses of Worship, Church Halls, Public Halls, Theatres, Museums	2 000 m ²	30 m	11 · 6 m	3 m	3 m	Brick, stone or concrete	1 per 5 seats	0.3	0.3	As for No. 3

Column No. 1	Column No. 2	Column No. 3	Column No. 4	Column No. 5	Column No. 6	Column No. 7	Column No. 8	Column No. 9	Column No. 10	Column No. 11
Nature of use or purpose	Minimum area of parcel of land	Minimum street frontage	Minimum distance of building from street alignment (except in cases of corner lots)	Minimum distance of building from each side boundary of lot	Minimum distance of building from rear boundary of lot	Materials of which all walls and party walls are to be constructed	Minimum Number of paved spaces or garages to be provided	Maximum site coverage	Maximum plot ratio	Special conditions
9. Private Hospital convalescent home	4 000 m ² An existing building of not less than 200 m ² may, with the special approval of Council be used if the area is not less than 3 000 m ²	40 m except where special permission of Council is given for a lesser street frontage	15 m except where special permission of Council is given to an existing building	4·5 m	4·5 m	Brick, stone or concrete	1 space for every bed plus provision for staff	· 4	·5	The building shall be connected to a sewer, or suitable effluent disposal system as determined by the Health and Building Department
10. Infant Health Clinic	1 000 m ²	20 m	11·6 m	3 m		Brick, stone or concrete	5	•3	· 3	
11. Medical Clinics	2 000 m ²	30 m	11·6 m			Brick, stone or concrete	20	•3	•3	
12. Doctors or Dentists Surgery	1 000 m ²	20 m	11·6 m			Brick, stone or concrete	5 for patients use per con- sulting room	.3	•3	
13. Offices		5 m	11·6 m	•	3 m	Brick, stone or concrete	l per 35 m ² lettable space plus an additional one-third of this requirement for clients use	.6	1	
14. Shops		5 m	9 m from front of cantilever verandah			Brick, stone or concrete	Not less than 3 m ² of parking for every 1 m ² of nett retail floor space			Minimum floor area 46 m ²
15. Service Stations	1 500 m ²	36 m	11·6 m	3m if adjacent to residential lots	3 m if adjacent to residential lots	Brick, stone or concrete	•…	.3	•3	
16. Libraries (not including bookshops or lending libraries con- ducted as part of a bookshop)	2 000 m ²	30 m	11·6 m			Brick, stone or concrete	One for every 35 m ² of floor area			

_	Column No. 1	Column No. 2	Column No. 3	Column No. 4	Column No. 5	Column No. 6	Column No. 7	Column No. 8	Column No. 9	Column No. 10	Column No. 11
	Nature of use or purpose	Minimum area of parcel of land	Minimum street frontage	Minimum distance of building from street alignment (except in cases of corner lots)	Minimum distance of building from each side boundary of lot	Minimum distance of building from rear boundary of lot	Materials of which all walls and party walls are to be constructed	Minimum Number of paved spaces or garages to be provided	Maximum site coverage	Maximum plot ratio	Special conditions
17.	Eating Houses	•	••••	11·6 m	••••	•…	Brick, stone or concrete	One for every 5 seats	.3	1	
18.	Hotel	l·4 ha	100 m	15 m			Brick, stone or concrete	l per bedroom plus one for every 4·6 m² bar and public area	Over 460 m ² of floor area 25% site coverage		Building shall be connected to a sewer or suitable effluent disposal system as determined by the Health and Building Department
19.	Private Hotels and Private Motels and Licensed Motels	4 000 m ²	30 m	11·6 m			Brick, stone or concrete	Requirements as per By-laws. I per bedroom and for every 3 patrons addi- tional to Residential patrons in case of Licensed Motels	•5	1	Building shall be connected to a sewer or suitable effluent disposal system as deter- mined by the Health and Building Department
20.	Light Industrial	2 000 m ²	See part IV of Text	9 m	See part IV of Text and U.B. By-laws	See part IV of Text and U.B. By-laws	See part IV of Text and U.B. By-laws	See part IV of Text and U.B. By-laws	.6		Brick facades to all street front- tages
21.	Funeral Parlour	2 000 m ²	40 m	11·6 m				5 for each room used as chapel room or slumber room or parlour	•6	•6	Access and parking. Brick facades to all streets
22.	Reception Lodge	2 000 m ²		11·6 m	•			One for every 2 guests accommodated	•3	.3	
23.	Warehouse			9 m				One for each 10 m ² of floor area or 1 space for every 3 employees	•6	•6	Brick facades to all street frontages

Approved by His Excellency the Lieutenant Governor and Administrator in Executive Council this 4th day of June, 1975.

R. D. DAVIES, Clerk of the Council. TOWN PLANNING AND DEVELOPMENT ACT, 1928 (AS AMENDED).

Shire of Leonora Interim Development Order No. 1. T.P.B. 26/11/9/1.

NOTICE is hereby given that His Excellency the Lieutenant Governor and Administrator in Executive Council has approved of the extension of the Shire of Leonora Interim Development Order No. 1 for a further period of 12 months from 26th June, 1975 pursuant to the provisions of Section 7B of the Town Planning and Development Act, 1928 (as amended).

W. A. TAVEIRA, Acting Secretary, Town Planning Board.

7th July, 1975.

TOWN PLANNING AND DEVELOPMENT ACT, 1928 (AS AMENDED).

Notice That a Town Planning Scheme Amendment has been Prepared and is Available for Inspection.

City of Stirling.

District Planning Scheme—Amendment No. 13. T.P.B. 853/2/20 Pt. 16.

NOTICE is hereby given that the Council of the City of Stirling in pursuance of its powers under the Town Planning and Development Act, 1928 (as amended) has prepared a Town Planning Scheme amendment for the purpose of rezoning Lot 42, Swan Location 92, Corner of Odin Road and Delawney Street from "Special (Garden) Industrial" to "Restricted Zone—Tavern and Drive-in Restaurant".

All plans and documents setting out and explaining the amendment have been deposited at Council Offices, Cedric Street, Osborne Park and will be open for inspection without charge during the hours of 9.00 a.m. to 4.00 p.m. on all days of the week except Saturdays, Sundays and Public Holidays until and including the 9th September, 1975.

The plans and documents have also been deposited at the office of the Town Planning Department, Perth and will similarly be open for inspection for the same period between the hours of 10 a.m. and 4 p.m.

Any person desirous of objecting to the amendment should set forth in writing his/her objections and lodge them with The Town Clerk, City of Stirling, Cedric Street, Osborne Park, W.A. 6017, on or before the 9th September, 1975.

L. A. EASTON, Town Clerk.

TOWN PLANNING AND DEVELOPMENT ACT, 1928 (AS AMENDED).

Notice That a Town Planning Scheme Amendment has been Prepared and is Available for Inspection.

City of Stirling.

Town Planning Scheme No. 31—Balcatta Amendment No. 2.

T.P.B. 853/2/20/31 Pt. B.

NOTICE is hereby given that the Council of the City of Stirling in pursuance of its powers under the Town Planning and Development Act, 1928 (as amended) has prepared a Town Planning Scheme amendment for the purpose of altering Clause 10 of the Scheme Text to read as follows:—

10. The lots created by the re-survey of the Scheme area in accordance with the Scheme Map (hereinafter called 'new lots') shall be valued for each sub area as at the date which 'old lots' for the particular sub area are resumed for the purposes of the Scheme, on the basis that all works to be undertaken as part of the Scheme have been carried out.

All plans and documents setting out and explaining the amendment have been deposited at Council Offices, Cedric Street, Osborne Park and will be open for inspection without charge during the hours

of 9.00 a.m. to 4.00 p.m. on all days of the week except Saturdays, Sundays, and Public Holidays until and including the 1st August, 1975.

The plans and documents have also been deposited at the office of the Town Planning Department, Perth and will similarly be open for inspection for the same period between the hours of 10 a.m. and 4 n.m.

Any person desirous of objecting to the amendment should set forth in writing his/her objections and lodge them with The Town Clerk, City of Stirling, Cedric Street, Osborne Park, W.A. 6017, on or before the 1st August, 1975.

L. A. EASTON, Town Clerk.

TOWN PLANNING AND DEVELOPMENT ACT, 1928 (AS AMENDED).

Advertisement of Approved Town Planning Scheme Amendment.

Town of Bunbury.

Town Planning Scheme No. 5—Amendment No. 93.

T.P.B. 853/6/2/6 Pt. 63.

IT is hereby notified for public information, in accordance with Section 7 of the Town Planning and Development Act, 1928 (as amended), that the Minister for Urban Development and Town Planning approved the Town of Bunbury Town Planning Scheme Amendment on the 3rd July, 1975 for the purpose of rezoning Pt. Lot 433 Ocean Drive from Public and Civic Use (Hospital) to Special Site—Aged Persons Homes.

P. J. USHER,

Mayor.

W. J. CARMODY, Town Clerk.

TOWN PLANNING AND DEVELOPMENT ACT, 1928 (AS AMENDED).

Notice that a Town Planning Scheme Amendment has been Prepared and is Available for Inspection.

Town of Cockburn

District Zoning Scheme No. 1—Amendment Nos. 15 and 16.

T.P.B. 853/2/23/5 Pts. 17 and 14.

NOTICE is hereby given that the Cockburn Town Council in pursuance of its powers under the Town Planning and Development Act, 1928 (as amended) has prepared a Town Planning Scheme amendment for the purpose of rezoning land as follows:—

- (a) Amendment No. 15—Lot 727 Southend Road on Diagram 45531, Cockburn Sound Location 3, from "Residential" to "Multi-Residential";
- (b) Amendment No. 16—Lot 725 Chesham Way, Hamilton Hill on Diagram 45529 Cockburn Sound Location 3, from "Single Residential" to "Multi-Residential".

All plans and documents setting out and explaining the amendment have been deposited at Council Offices, cnr. Rockingham and Forrest Roads, Hamilton Hill and will be open for inspection without charge during the hours of 9.00 a.m to 4.00 p.m. on all days of the week except Saturdays, Sundays and Public Holidays until and including the 1st August, 1975.

The plans and documents have also been deposited at the office of the Town Planning Department, Perth and will similarly be open for inspection for the same period between the hours of 10 a.m, and 4 p.m.

Any person desirous of objecting to the amendment should set forth in writing his/her objections and lodge them with Town Clerk, Town of Cockburn, P.O. Box 21, Hamilton Hill, W.A. 6163, on or before the 1st August, 1975.

A. J. ARMAREGO, Town Clerk. TOWN PLANNING AND DEVELOPMENT ACT, 1928 (AS AMENDED).

Advertisement of Approved Town Planning Scheme Amendment.

Shire of Collie.

Town Planning Scheme No. 1—Amendment No. 11. T.P.B. 853/6/8/1 Pt. 9.

IT is hereby notified for public information, in accordance with section 7 of the Town Planning and Development Act, 1928 (as amended), that the Minister for Urban Development and Town Planning approved the Shire of Collie Town Planning Scheme Amendment on the 3rd July, 1975, for the purpose of rezoning Lots 1 and 2 and Lots 10 to 16 inclusive Wittenoom Street, from Commercial "B" to Residential.

L. G. PIAVANINI,
President.

L. J. CHRISTINGER, Shire Clerk.

TOWN PLANNING AND DEVELOPMENT ACT, 1928 (AS AMENDED).

Notice that a Town Planning Scheme Amendment has been Prepared and is Available for Inspection.

Shire of Kalamunda.

District Town Planning Scheme—Amendment Nos. 7 and 8.

T.P.B. 853/2/24/13 Pts. 7 and 8.

NOTICE is hereby given that the Kalamunda Shire Council in pursuance of its powers under the Town Planning and Development Act, 1928 (as amended) has prepared a Town Planning Scheme amendment for the following purposes:—

- (a) Amendment No. 7—Amending Clauses 30.3 and 31 (e) (ii) of the Scheme Text so as to allow certain types of open carports in "Residental C" and "D" zones to be constructed on side boundaries in conformity with the requirements of the Uniform Building By-laws.
- (b) Amendment No. 8—Rezoning Lot 3 Coral Road, Kalamunda, from Public Buildings to Residential "C".

All plans and documents setting out and explaining the amendment have been deposited at Council Offices, Canning Road, Kalamunda and will be open for inspection without charge during the hours of 9.00 a.m. to 4.30 p.m. on all days of the week except Saturdays, Sundays and Public Holidays until and including the 1st August, 1975.

The plans and documents have also been deposited at the office of the Town Planning Department, Perth and will similarly be open for inspection for the same period between the hours of 10 a.m. and 4 p.m.

Any person desirous of objecting to the amendment should set forth in writing his/her objections and lodge them with The Shire Clerk, Shire of Kalamunda, P.O. Box 42 Kalamunda, W.A. 6076, on or before the 1st August, 1975.

L. F. O'MEARA, Shire Clerk.

TOWN PLANNING AND DEVELOPMENT ACT, 1928 (AS AMENDED).

Notice that a Town Planning Scheme Amendment has been Prepared and is Available for Inspection.

Shire of Kwinana.

Town Planning Scheme Amendment No. 6. T.P.B. 853/2/26/1 Pt. 6.

NOTICE is hereby given that the Kwinana Shire Council in pursuance of its powers under the Town Planning and Development Act, 1928 (as amended) has prepared a Town Planning Scheme amendment for the purpose of rezoning Lots C91/92, C59, C79,

C102, C103, C104, Westbrook Street, and Lots C347/348, C359/360 Calista Avenue from "Public Purposes" to "Residential".

All plans and documents setting out and explaining the amendment have been deposited at Council Offices, Medina Avenue, Medina and will be open for inspection without charge during the hours of 9.00 a.m. to 5.00 p.m. on all days of the week except Saturdays, Sundays and Public Holldays until and including the 11th October, 1975.

The plans and documents have also been deposited at the office of the Town Planning Department, Perth and will similarly be open for inspection for the same period between the hours of 10 a.m. and 4 p.m.

Any person desirous of objecting to the amendment should set forth in writing his/her objections and lodge them with The Shire Clerk, Shire of Kwinana, P.O. Box 21, Kwinana 6167, on or before the 11th October, 1975.

L. G. BAKER, Shire Clerk.

METROPOLITAN REGION TOWN PLANNING SCHEME ACT, 1959-1974.

Metropolitan Region Scheme.

Notice of Amendment.

NOTICE is hereby given pursuant to section 31 of the Metropolitan Region Town Planning Scheme Act that the Minister for Urban Development and Town Planning has given his preliminary approval to an amendment to the Metropolitan Region Scheme relating to the "Mussel Pool" area in the Shire of Swan.

The Amendment provides for the land currently zoned rural to be reserved for parks and recreation.

A copy of map numbered 10/8 depicting the Amendment is available for inspection, free of charge from the 30th day of June, 1975 during normal hours of business when the offices are open to the public at the following places:—

Town Planning Department. 22 St. George's Terrace, Oakleigh Building, Perth.

City of Perth, Council House, 27-29 St. George's Terrace, Perth.

City of Fremantle, Civic Administration Hall, Fremantle.

Shire of Swan, Administrative Centre, Great Northern Highway, Middle Swan.

Midland Town Hall, Great Northern Highway, Midland.

State Reference Libary, 40 James Street, Perth.

and please take notice that any person wishing to object to the amendment to the Scheme may do so by lodging an objection in writing on the prescribed form.

Forms of objection are available at the places of exhibition of the Amendment of the Scheme and shall be lodged with the Secretary, Metropolitan Region Planning Authority at 7th Floor, Oakleigh Building, 22 St. George's Terrace, Perth, at any time on or before the 30th day of September, 1975.

H. DAVID, Secretary,

Metropolitan Region Planning Authority.

PUBLIC WORKS DEPARTMENT

Tenders, closing at Perth at 2.30 p.m. on the dates mentioned hereunder are invited for the following works.

Tenders are to be addressed to "The Hon. Minister for Works, c/o Contract Office, Public Works Department, corner King's Park Road and Havelock Street, West Perth," and are to be endorsed "Tender".

The highest, lowest, or any tender will not necessarily be accepted.

Contract	t No.	Project	Closing Date	Conditions now Available at
19773		G. & A. W. S. Shackelton Reticulation—225 m ³ R. C. Circular Roofed Tank	15/7/75	P.W.D., West Perth
19775	••••	The Rural & Industries Bank of W.A., Wagin—Alterations, Repairs and Renovations	15/7/75	P.W.D., West Perth P.W.D., Narrogin Clerk of Courts, Wagin
19776		Rossmoyne Senior High School—Resource Centre—Heating Ventilation Service—Extension to Gas Service	15/7/75	P.W.D., West Perth
19777	****	Rockingham High School—Stage 4—Mechanical Ventilating and Heating	15/7/75	P.W.D., West Perth
19778	••••	Beachlands (Geraldton) Primary School—Library Resource Centre	15/7/75	P.W.D., West Perth P.W.D. (A.D.), Geraldton
19779	•…•	Karratha High School—Air Conditioning and Remodelling	15/7/75	P.W.D., West Perth P.W.D. (A.D.), Port Hedlan Police Station, Karratha
19780	••••	Bluff Point Primary School—New Classroom Additions— Electrical Installation—Nominated Sub Contract	15/7/75	P.W.D., West Perth
19781		Rockingham Senior High School—Stage 4—Electrical Installation—Nominated Sub Contract	15/7/75	P.W.D., West Perth
19782		Department of Community Welfare—Cue-Kyarra Hostel—New Reinforced Suspended Ceilings	15/7/75	P.W.D., West Perth P.W.D., Port Hedland P.W.D., Geraldton
19783	•…•	Karratha High School—Mechanical Engineering Services— Air Conditioning, Mechanical Exhaust and Dust Extract Systems	22/7/75	P.W.D., West Perth P.W.D. Port Hedland
19784		96 Gregory Street Geraldton—Purchase and Removal of Residence	22/7/75	P.W.D. West Perth, P.W.D. (A.D.), Geraldton
19785		South Willetton School—Erection—6 Teaching Areas and Admin. Block	22/7/75	P.W.D., West Perth
19786	• • • • •	Greenwood High School—Stage I—Electrical Installation	22/7/75	P.W.D., West Perth
19787		Winterfold Primary School—Pre-Primary Centre	15/7/75	P.W.D., West Perth
19788		Art Gallery—Conversion of C.I.B. Offices to Administration— Air conditioning	22/7/75	P.W.D., West Perth
19789		W.A. Government Buildings—Annual Planting Contract	22/7/75	P.W.D., West Perth
19790		Onslow—Department for Community Welfare, Gilliamia Hostel—Upgrading, Repairs and Renovations	5/8/75	P.W.D., West Perth
19791		Pinjarra—Murray Districts Aboriginal Association Centre— Hall and Amenities	5/8/75	P.W.D., West Perth
19792		W.A. Government Buildings—Annual Grassing Contract	29/7/75	P.W.D., West Perth
19793		Cottesloe—Department for Community Welfare, McCall Centre—New Kindergarten	22/7/75	P.W.D., West Perth
19794*		Forrestfield High School—Stage II—Blocks D. and E. (Ext.)	22/7/75	P.W.D., West Perth
19795		Port Hedland Courthouse—Alterations and Additions	12/8/75	P.W.D., West Perth P.W.D. (A.D.) Port Hedlan
19796		Manjimup Senior High School—Pre-vocational Centre	5/8/75	P.W.D., West Perth P.W.D. (A.D.), Bunbury Manjimup Clerk of Courts
19797		East Carnaryon Primary School—Pre-Primary Centre	5/8/75	P.W.D., West Perth P.W.D. (A.D.), Carnarvon P.W.D. (A.D.), Geraldton P.W.D. (A.D.), Port Hedlan
19798		Cadoux Pumping Station—Additions, 1975	5/8/75	P.W.D., West Perth P.W.D. (A.D.), Northam
19799	••••	Roebourne—Old Gaol—Additional Transportable Accommodation	12/8/75	P.W.D., West Perth
19800		East Carnaryon Primary School—Pre-Primary Centre— Electrical Installation	12/8/75	P.W.D., West Perth P.W.D. (A.D.), Carnaryon P.W.D. (A.D.), Port Hedlan
19801		Craigie Primary School—6 Classroom Block—Electrical Installation, 1975	5/8/75	P.W.D. (A.D.), Geraldton P.W.D., West Perth
19802		Dudley Park Primary School—Electrical Installation	5/8/75	P.W.D., West Perth
19803		Girrawheen High School—Stage 3—Additions—Electrical Installation	5/8/75	P.W.D., West Perth
19804		South Willetton Primary School—Electrical Installation	5/8/75	P.W.D., West Perth
19805		Balga Technical School—Minor Works (Workshop Acoustic Treatment, Plumbers Work Area, Car Park and Recreation	29/7/75	P.W.D., West Perth
10000		Areas)	a	
19806 19807		Girrawheen High School—Stage 3—Mechanical Services Forrestfield High School—Block D. and E. (Extensions)—	5/8/75 5/8/75	P.W.D., West Perth P.W.D., West Perth
		Mechanical Services Lease of Canterbury Court Car Park and Service Station	5/8/75	
19808				P.W.D., West Perth

^{*} Deposit on Documents, \$50.

ACCEPTANCE OF TENDERS

Contrac No	t	Project	Contractor	Amount
19729	.,	Purchase and Removal of Residence 155 Waterloo Street (Lot 269) Tuart Hill	M. J. Marsden	\$ 210.00
19668		Royal Perth Hospital—New North Block	Forwood Down W.A. Pty. Ltd.	222 745.00
19720		Forrestfield High School—Additions Stage II—Electrical Installation	W. & G. Janissen	30 617.00
19724	••••	Kelmscott—Connell Avenue Primary School—6 Classrooms and Covered Assembly—Electrical Installation	W. & G. Janissen	10 227.00
19723		Kalamunda Senior High School—Hall and Gymnasium— Electrical Installation	J. L. Hendry Pty. Ltd	43 357.00
19758		Rockingham Hospital—Pumping Station, Rising Main, Sewerage—Drainage and Roadworks	Prestige Contractors Pty. Ltd.	310 083.00
19710		Kalamunda High School—Hall/Gymnasium	Kalyara Constructions (W.A.) Pty. Ltd.	311 486.00
$19743 \\ 19745$		Calista Primary School—Library Resource Centre Jarrahdale Primary School—Alterations and Additions to	Frank Swann Pty. Ltd C. N H. Scalise Building Co.	50 976.00 27 900.00
19742		Create Pre-Primary Centre 75 Mirrabooka High School—Library Resource Centre	Marcon Constructions Pty. Ltd.	155 950.00
19733		Greenwood High School—Mechanical Engineering Services	Make All Metal Industries Pty. Ltd.	64 297.00
19677		Geraldton Senior High School—Hall/Gymnasium	Geraldton Building Co. Pty. Ltd.	331 553.00
19683		Collie District Hospital—Electrical, Renovations and Repairs 1975	O'Donnell Griffin Pty. Ltd	20 774.00
19732		State Government Insurance Office—State Insurance House, 185 Hay Street, Perth—New Kitchen to 15th and 16th Floors	Geo A. Esslemont & Son	84 592.00
19719		Craigie High School—Mechanical Engineering Services	S. W. Hart & Co. Pty. Ltd.	63 487.00
4873		South Willetton Primary School—Gas Installation	State Electricity Commission	1500.00
19756		Mirrabooka Senior High School—Library Resource Centre 1975— Electrical Services Installation	Osborne Electrical Industries Pty. Ltd.	23 619.00
19751		Rossmoyne Senior High School—Library Resource Centre— Electrical Installation	W. & G. Janissen	12 858.00
19754	•…	Bunbury High School—Classroom Conversions—Electrical Installation	Bunbury Electrical Services Ptv. Ltd.	31 250.00
4871	•	Scarborough Primary School—Gas Services	Western Gas (73)	4.565.00
4872		Searborough Primary School-Door and Window Hardware	Parker Black Pty. Ltd	$2\ 023.15$
19735		Walliston Primary School—6 Classrooms and Covered Assembly— Electrical Installation	C. J. Wheeler	11 019.00
19749		Gosnells High School—Stage one—Electrical Installation	Universal Electrical Service Co.	130 679.00

PUBLIC WORKS ACT, 1902-1972. Notice of Intention to Sell Resumed Land. Kellerberrin Native School.

P.W.W.S. 403/19.

NOTICE is hereby given that the piece or parcel of land described in the schedule hereto is no longer required for the purpose for which it was resumed and is available for sale under the provisions of section 29 of the Public Works Act, 1902-1972.

A person who immediately prior to the taking of the land referred to, had an estate in fee simple in that land may, within three months after the publication of this Notice in the Government Gazette and in accordance with the provisions of Section 29(3) of the Public Works Act, 1902-1972, apply to the Minister for Works at the office of the Department of Public Works for an option to purchase the land, but such application shall be subject to the provisions of Section 29(3)(ca) of that Act.

Schedule.

That portion of Avon Location 3666 the subject of Diagram 12357 and being the whole of the land contained in Certificate of Title Volume 1082 Folio 573

Dated this 11th day of July, 1975.

T. J. LEWIS, Under Secretary for Works.

PUBLIC WORKS ACT, 1902-1972. Sale of Land.

P.V.O. 17/73.

NOTICE is hereby given that His Excellency the Lieutenant Governor and Administrator has authorised under section 29 (7) of the Public Works Act, 1902-1972, of the sale by public auction or private contract of the land hereinafter described, such land being no longer required for the work for which it was taken.

Land.

Portion of Canning Location 13 being part of Lot 420 on Plan 3327 and being the whole of the land contained in Certificate of Title Volume 1232 Folio 698.

Dated this 11th day of July, 1975.

T. J. LEWIS, Under Secretary for Works.

PUBLIC WORKS ACT, 1902-1972. Sale of Land.

P.V.O. 755/71.

NOTICE is hereby given that His Excellency the Lieutenant Governor and Administrator has authorised under section 29 (7) of the Public Works Act, 1902-1972, of the sale by public auction or private contract of the land hereinafter described, such land being no longer required for the work for which it was taken.

Land.

Portion of North Fremantle Lot P21 being Lot 13 on Diagram 47002 and being part of the land contained in Certificate of Title Volume 269 Folio 5.

Dated this 11th day of July, 1975.

T. J. LEWIS, Under Secretary for Works.

PUBLIC WORKS ACT, 1902-1972. Eastern Railway, West Perth.

Sale of Land.

P.V.O. 866/71.

NOTICE is hereby given that His Excellency the Lieutenant Governor and Administrator has authorised under section 29 (5) of the Public Works Act, 1902-1972, of the sale by public auction or private contract of the land hereinafter described, such land being no longer required for the work for which it was taken.

Land

Railway Reserve, being portion of Perth Town Lot V38 on Diagram 2922 as is more particularly delineated and coloured green on Plan P.W.D., W.A. 48954 and being formerly part of the land comprised in Certificate of Title Volume 440 Folio 120.

Dated this 11th day of July, 1975.

T. J. LEWIS, Under Secretary for Works.

NAVIGABLE WATERS REGULATIONS.

Swimming Areas

Harbour and Light Department, Fremantle, 30th June, 1975.

ACTING pursuant to the powers conferred by Regulation 10A of the Navigable Waters Regulations, the Harbour and Light Department, by this notice, defines and sets aside the following area of Navigable Waters for the purpose of swimming only.

Shire of Woodanilling-Lake Queerearup.

All that section of water extending from the point of rocks on the east side of the area known as the swimming and picnic area in a northerly direction for 70 metres, then in a westerly direction for 70 metres and then in a southerly direction for 70 metres meeting at a point on the shore.

C. J. GORDON, Manager.

NAVIGABLE WATERS REGULATIONS.

Water Ski Areas.

Harbour and Light Department, Fremantle, 30th June, 1975.

ACTING pursuant to the powers conferred by Regulation 48A of the Navigable Waters Regulations, the Harbour and Light Department, by this notice defines and sets aside the following area of Navigable Waters for the purpose of Water Ski-ing.

Lake Queerearup.

All the waters of Lake Queerearup leased to the Shire of Woodanilling with the exception of an area set aside as a swimming area extending from the point of rocks on the east side of the area known as the swimming and picnic area in a northerly direction for 70 metres, then in a westerly direction for 70 metres and then in a southerly direction for 70 metres meeting at a point on the shore.

C. J. GORDON, Manager.

NAVIGABLE WATERS REGULATIONS.

Water Ski Areas.

Harbour and Light Department, Fremantle, 8th July, 1975.

ACTING pursuant to the powers conferred by Regulation 48A of the Navigable Waters Regulations, the Harbour and Light Department by this notice, defines and sets aside the following area of Navigable Waters for the purpose of water skiing, and orders that bathing be prohibited.

Lake Gnangara.

All the waters of Gnangara Lake with the exception of an area set aside for swimming and boating and in the southern portion lying southward of an imaginary line drawn from the northernmost point of part of location 887 situated south of Sydney Road and extending to the northernmost point of Uganda Road survey.

C. J. GORDON, Manager.

M.R.D. 238/75

Main Roads Act, 1930-1974; Public Works Act, 1902-1972

NOTICE OF INTENTION TO TAKE OR RESUME LAND

THE Minister for Works hereby gives notice, in accordance with the provisions of section 17 (2) of the Public Works Act, 1902–1972, that it is intended to take or resume, under section 17 (1) of that Act, the pieces or parcels of land described in the Schedule hereto, and being all in the Dardanup District, for the purpose of the following public work, namely, re-aligning Moore Road, and that the said pieces or parcels of land are marked off on Plan M.R.D., W.A. 7502–54, which may be inspected at the Office of the Commissioner of Main Roads, Waterloo Crescent, East Perth.

SCHEDULE

No.	Owner or Repu	ted Owner	Occupier or R	eputed Occupier	Description	Area (approx.)
1	C.S.B.P. & Farm	ners Ltd	C.S.B.P. & F	Farmers Ltd	Portion of Leschenault Location 10, being part of Lot 5 on Plan 7878 (Certificate of Title Volume 1272, Folio 836)	11·171 4 ha
2	James Gelmi		J. Gelmi	**** ****	Portion of Boyanup Agricultural Area Lot 354, being part of Lot 1 on Diagram 46933 (Certificate of Title Volume 1388, Folio 534)	1·531 9 ha
3	James Gelmi		J. Gelmi		Portion of Boyanup Agricultural Area Lots 353 and 354, being part of Lot 4 on Diagram 46933 (Certificate of Title Volume 1388, Folio 537)	1·676 8 ha

L. & S. (R. 3520) 386/29

Public Works Act, 1902; Local Government Act, 1960

NOTICE OF INTENTION TO TAKE OR RESUME LAND

THE Minister for Works hereby gives notice, in accordance with the provisions of section 17 (2) of the Public Works Act, 1902, that it is intended to compulsorily acquire, on behalf of the Town of Canning, under section 17 (1) of that Act, the several pieces or parcels of land described in the Schedule hereto, for Road Purposes, and that the said pieces or parcels of land are marked off on Original Plan 11783, copies of which may be inspected at the Office of the Minister for Lands, Perth, and at the Office of the Town of Canning.

SCHEDULE

No.	Owner or Reputed Owner	Occupier or Reputed Occupier	Description	Area
1	J. J. O'Donnell Pty. Ltd.	J. J. O'Donnell Pty. Ltd.	Portion of Canning Location 2 and being part of Lot 160 on Plan 2731 (Certificate of Title Volume 1090, Folio 438)	13 m²
2	J. J. O'Donnell Pty. Ltd.	J. J. O'Donnell Pty. Ltd.	Portion of Canning Location 2 and being part of Lot 161 on Plan 2731 (Certificate of Title Volume 1090, Folio 439)	35 m^2
3	J. J. O'Donnell Pty. Ltd.	J. J. O'Donnell Pty. Ltd.	Portion of Canning Location 2 and being part of Lot 162 on Plan 2731 (Certificate of Title Volume 1280, Folio 981)	58 m ²
4	J. J. O'Donnell Pty. Ltd.	J. J. O'Donnell Pty. Ltd.	Portion of Canning Location 2 and being part of Lot 28 on Diagram 12279 (Certi- ficate of Title Volume 1136, Folio 904)	81 m ²
5	Winifred May Grafton	W. M. Grafton	Portion of Canning Location 2 and being part of Lot 187 on Plan 2731 (Certificate of Title Volume 169, Folio 55A)	76 m ²
6	Bentley Shopping Centre Pty. Ltd.	Caveat A667706 The Na- tional Mutual Life Asso- ciation of Australasia Limited	Portion of Canning Location 2 and being part of Lot 20 the subject of Diagram 43102 (Certificate of Title Volume 1327, Folio 967)	2 684 m²
7	The National Mutual Life Association of Austral- asia Ltd.	The National Mutual Life Association of Austral- asia Ltd.	Portion of Canning Location 2 and being part of Lot 20 the subject of Diagram 43102 (Certificate of Title Volume 1327, Folio 968)	2 684 m ²
8	J. J. O'Donnell Pty. Ltd.	J. J. O'Donnell Pty. Ltd.	Portion of Canning Location 2 and being part of Lot 29 on Diagram 12279 (Certi- ficate of Title Volume 1136, Folio 930)	73 m ²

Dated this 11th day of July, 1975.

F. W. BYFIELD, Under Secretary for Lands.

METROPOLITAN WATER SUPPLY, SEWERAGE AND DRAINAGE BOARD.

Metropolitan Water Supply.

Notice of Intention.

M.W.B. 810984/75.

NOTICE is hereby given, pursuant to section 20 of the Metropolitan Water Supply, Sewerage and Drainage Act 1909-1975 of the intention of the Board to undertake the construction and provision of the following works, namely:—

City of Perth.

1 065 mm Bold Park Inlet Main—Pressure Reducing Valve Installation, Alderbury Street, Floreat Park.

Description of Proposed Works:

The construction of a pressure reducing valve installation and ancillary works.

The Localities in which the Proposed Works will be Constructed or Provided:

The proposed installation will be located in Alderbury Street near the junction of Salvado Road and Alderbury Street and as shown on Plan M.W.B. 13379.

The Purpose for which the Proposed Works are to be Constructed or Provided:

To augment the supply of water to the Floreat Park area.

The Times when and Place at which Plans, Sections and Specifications may be Inspected:

At the office of the Board, corner of Kings Park Road and Havelock Street, West Perth, for one month on and after the 11th day of July, 1975, between the hours of 9.00 a.m. and 3.30 p.m.

H. E. J. HEWITT, General Manager.

NOTE.

Sections 22 and 23 of the Metropolitan Water Supply, Sewerage and Drainage Act, 1909-1975 provide that:—

- (a) Any local authority or person interested may lodge a written objection with the Board against the construction or provision of the proposed works, within one month after the date of publication of the above notice.
- (b) If, after that month has expired, the objections lodged are not sufficient to require approval to be withheld and provided other requirements of the Act have been complied with, the Governor may make an Order, to be notified in the Gazette, empowering the Board to undertake the construction of the proposed works.

SHIRE OF KALAMUNDA.

STATEMENT OF RECEIPTS AND PAYMENTS YEAR

STATEMENT			PTS Oth JU			YMEN'	rs	YEAR
		B	eceipt	s.				
Rates							588	\$ 714.76
Rates Licenses Government G							253	191.71
								866.65
Income from	Proper	tv	Grant					831.00 220.24
Income from Sanitations Fines and Per Other Revenue	277						43	315.02
Fines and Per	nalties			••••				478.51 299.33
Ounce the venture					••••		110	
Tota	al Rec	eipts				\$	1 950	917.22
		Pa	yment	s.				
Administration	Cto ff					\$ 863.10		\$
Administration Less Alloca	tion t	ю Р.	wo	ver-	140 6	003.10		
neaus-Pr	oporme	n	applica	able				
to road v Revenu					34 5	97.16		
Loan	•				14 8	360.07		
Administration	Mem	here'	Sect	ion			96	405.87 134.94
Debt Service							250	966.79
Administration Debt Service Public Works a Swimming Cen	and Se	rvice	S					358.22
Library Operat	ions	perau		****			17	167.05 167.00
Library Operati	ons	****						541.01
Dog Control Parks and Re Parks and Re	 eserves	Мa	intena	nce			76	939.37 617.38
Parks and Re	eserves	Con	astruct	ion			22	392.13
Building Const	ruction	n an	d Equ				12	133.10
ment	enance	e						246.96
Town Planning	····						26	854.35
Bush Fire Cor	trol						83 9	$986.54 \\ 407.68$
Traffic Control			****				43	606.67
Building Contr	:OI						27	697.60 775.87
T GOILG WOLKS	Overm	eau			142 7	88.66 88.66	U	113.01
Less Allocated	to Wor	ks an	d Serv	ces	142 7	88.66		
Administration	Applic	able	to Ro	ad-				_
works Less Allocated						57.23		
Less Allocated	to Ro	aus	••••		494	57.23		
Less Plant De	precia	tion	Alloca	ted		C		406.40
Plant Operation	ry and 1 Costs	. 'I'00 s	IS		104.3	68.01	82	848.34
Plant, Machine Plant Operation Less Allocated	to Wor	ks an	d Servi	ices	104 3	68.01		
Materials:								_
Purchases					142 1	09.68		
Less Alloca Services	ted to	o W		and	140.0	96.47		
		••••			140 0	30.41	1	213.21
Commonwealth	Aid I	Road	Fund				189	050.56
Donations and Statutory							7	348.16
Statutory Non-statuto Other Expendi	ry			,,,,				588.16
Other Expendi	ture	••••	••••	••••			600	395.80
Tota	l Pay	ment	s			\$2	100	675.36
		SU	MMAR	Υ.				
Cradit Bank Ba	lamas					~		\$
Credit Bank Ba Plus Receipts a	s per	Stat	ement			C1	950	494.24 917.22
	o por	2000	0110					
Less Payments	as nei	Sta	temen	ŧ.		1	968	411.46
Debit Bank Bal	ance a	ıs at	30/6/7	4 (O	erdra	ıwn)	\$132	263.90
BALAN	CE SH	EET	AS AT	30th	JUN	Æ, 197	4,	
			Assets.					
Current Assets							153	\$ 400.66
Non-current A	ssets		****				419	697.31
Deferred Assets Fixed Assets		••••						649.13 596.35
		••••						
Tota	l Asse	ets		••••		\$1	639	343.45
		Lia	bilitie	s.				
Current Liabilit							100	\$ 262.00
Bank Over Sundry Cre	arait ditors						18	263.90 606.07
Bank Over Sundry Cre Non-current Li	abilitie	s					303	304.55
Deferred Liabil	ities					1	390	660.81
Tota	l Liab	ilitie	s			\$1	844	835.33
		SIII	MM AR	v				

SUMMARY. Municipal Accumulation Account (Deficit) \$205 491.88

We hereby certify that the figures and particulars in these statements are correct. $\,$

G. C. SPRIGGS, President.

L. F. O'MEARA, Shire Clerk.

Date: 18th March, 1975.

Total Assets Total Liabilities

I certify having examined the books and accounts of the Shire of Kalamunda, also compared the statements of "Receipts and Payments", "Adjustment Account" and

"Balance Sheet", also supporting statements, and found same to be correct, in accordance with the books, accounts and documents produced.

Date: 21st March, 1975.

C. J. GRIGG, A.A.S.A., Auditor.

SHIRE OF NANNUP.

STATEMENT OF RECEIPTS AND PAYMENTS FOR THE YEAR ENDED 30th JUNE, 1974.

Municipal Fund.

				cipal				
			\mathbf{R}	eceip	ts.			
								15.070.00
Rates Licenses			••••					15 970.83 17 354.34
Licenses Governmer	nt Gi	rant	s			****		35 450.20
C.A.R. Fu	nd							19 045.00
Income fr	om P	rope	erty					4 145.35
Health Sei	rvices	- 177					••••	2 130.58 31.72
Cemetery	Recei	artie	s					108.00
Other Fee	S	200						222.90
All Other	Reve	enue						2 712.05
Governmer C.A.R. Fu: Income fr Health Ser Fines and Cemetery Other Fee All Other Refunds 1	v et							437.99
								\$97 608.96
			Pa	ymer	ıts.			
Administra	tion:							\$ 6 252,15
Staff Membe		• • • • •		••••				408.98
Debt Serv								6 317 95
Public Wo	rks a	nd	Service	s				57 331.54 1 364.04
Public Wo Parks, Ga	rdens							1 364.04
Buildings:								372.28
Constru Mainte	nance							662.66
Library								762.03
Health Ser	vices							146.60
Sanitation		• • • •			****			888.48
Vermin Bush Fire				• • • •			• • • • •	$928.47 \\ 21.72$
Traffic Co	ntrol	TUI	••••					2 011.53
								53.63
Plant, Mac	chiner	у, '	Tools		****			301.56
Materials	_		. ,					249.86
Main Road Donations	s Tru					• • • •	• • • • • • • • • • • • • • • • • • • •	14 029.00 1 050.82
All Other								826.07
IIII Ouici					••••			
								\$93 979.37
			CITT	MMA:	ρV			
			201	ATTATAT	LUI.			\$
Cash at	Bank	1/7	7/73	.,,,				5 982.25
								97 608.96
								103 591.21
Less Exper	ditur	^						
Dess Exper	iuibui							93 979 37
Surplus		е		•…•			••••	93 979,37
								93 979,37 \$9 611.84
_								\$9 611.84
_								\$9 611.84
_			 HEET A	 AS A'	 T 30th			\$9 611.84
ВА	LANC	 ES	 HEET <i>A</i>	 AS A'	 T 30th	 JUN	 E, 19'	\$9 611.84 74.
ВА	LANC	 ES	 HEET <i>A</i>	 AS A'	 T 30th 	 JUN 	 E , 19'	\$9 611.84 74. \$ 9 611.84
ВА	LANC	 ES	 HEET <i>A</i>	 AS A'	 T 30th 	 JUN 	 E, 19 ^r 	\$9 611.84 9 611.84 2 842.72
ВА	LANC	 ES	 HEET <i>A</i>	 AS A'	 T 30th 	 JUN 	 E, 19 ⁷ 	\$9 611.84 74. \$ 9 611.84 2 842.72 1 355.33 36 472.33
Current Assundry De Stock on I	LANC ssets btors Hand t Ass ids Pi	E S	HEET A	AS A'	 T 30th 	 JUN 	 E, 19 ^r 	\$9 611.84 74. \$ 9 611.84 2 842.72 1 355.33 36 472.33
Current As Sundry De Stock on I Non-curren C.A.R. Fun Deferred A	ssets btors Hand t Ass ids Pi	E S	HEET A	AS A'	 T 30th 	 JUN 	 E, 19' 	\$9 611.84 9 611.84 2 842.72 1 355.33 36 472.33 4 767.00 1 812.02
Current As Sundry De Stock on I Non-curren	ssets btors Hand t Ass ids Pi	E S	HEET A	AS A'	 T 30th	JUN	 E, 19' 	\$9 611.84 74. \$ 9 611.84 2 842.72 1 355.33 36 472.33
Current As Sundry De Stock on I Non-curren C.A.R. Fun Deferred A	ssets btors Hand t Ass ids Pi	E S	HEET A	AS A'	 T 30th	JUN	 E, 19'	\$9 611.84 9 611.84 2 842.72 1 355.33 36 472.33 4 767.00 1 812.02 42 181.32
Current As Sundry De Stock on I Non-curren C.A.R. Fun Deferred A	ssets btors Hand t Ass ids Pi	E S	HEET A	AS A'	 T 30th	JUN	 E, 19'	\$9 611.84 9 611.84 2 842.72 1 355.33 36 472.33 4 767.00 1 812.02
Current As Sundry De Stock on I Non-curren C.A.R. Fun Deferred A	ssets btors Hand t Ass ids Pi	E S	HEET A	AS A'	 T 30th	JUN	 E, 19'	\$9 611.84 9 611.84 2 842.72 1 355.33 36 472.33 4 767.00 1 812.02 42 181.32 \$99 042.56
Current As Sundry De Stock on I Non-curren C.A.R. Fun Deferred A Fixed Asset	ssets btors Hand t Ass ids Pi ssets ts	E S	HEET A	AS A'ssets	 T 30th	JUN	 E, 19 ^r 	\$9 611.84 9 611.84 2 842.72 1 355.33 4 767.00 1 812.02 42 181.32 \$99 042.56
Current As Sundry De Stock on I Non-curren C.A.R. Fun Deferred A Fixed Asset	ssets btors Hand t Ass ids Pi ssets ts	E S	HEET A	AS A's seets	T 30th	JUN	 E, 19'	\$9 611.84 2 842.72 1 355.33 36 472.33 4 767.00 1 812.02 42 181.32 \$99 042.56
Current As Sundry De Stock on I Non-curren C.A.R. Fun Deferred A Fixed Asset	ssets btors Hand t Ass ids Pi ssets ts	E S	HEET A	AS A'ssets	 T 30th	JUN	 E, 19'	\$9 611.84 9 611.84 2 842.72 1 355.33 4 767.00 1 812.02 42 181.32 \$99 042.56
Current Assundry De Stock on I Non-curren C.A.R. Fun Deferred A Fixed Asset	ssets btors Hand t Ass ids Pi ssets ts	E S	HEET A	AS A's sets	T 30th	JUN	 E, 19'	\$9 611.84 74. \$ 9 611.84 2 842.72 1 355.33 36 472.33 4 767.00 1 812.02 42 181.32 \$99 042.56 \$ 7 506.59 567.66 50 719.22
Current As Sundry De Stock on I Non-curren C.A.R. Fun Deferred A Fixed Asset	ssets btors Hand t Ass ids Pi ssets ts	E S	HEET A	AS A's sets	T 30th	JUN	 E, 19'	\$9 611.84 9 611.84 2 842.72 1 355.33 4 767.00 1 812.02 42 181.32 \$99 042.56
Current As Sundry De Stock on I Non-curren C.A.R. Fun Deferred A Fixed Asset	ssets btors Hand t Ass ids Pi ssets ts	E S	HEET A ammed Lia	AS A' AS Sets	T 30th	JUN	 E, 19'	\$9 611.84 74. \$ 9 611.84 2 842.72 1 355.33 36 472.33 4 767.00 1 812.02 42 181.32 \$99 042.56 \$ 7 506.59 567.66 50 719.22
Current As Sundry De Stock on I Non-curren C.A.R. Fun Deferred A Fixed Asset	ssets btors Hand t Ass ids Pi ssets ts	E S	HEET A ammed Lia	AS A's sets	T 30th	JUN	 E, 19'	\$9 611.84 9 611.84 2 842.72 1 355.33 4 767.00 1 812.02 42 181.32 \$99 042.56 \$7 506.59 567.66 50 719.22 \$58 793.47
Current As Sundry De Stock On I Non-curren C.A.R. Fun Deferred A Fixed Asset	ssets btors Hand t Ass ids Pr ssets ts abiliti t Liai abiliti	ets rogra	HEET A ammed Lia sum	AS A AS	es.	 JUN	 E, 19'	\$9 611.84 2 842.72 1 355.33 36 472.33 4 767.00 1 812.02 42 181.32 \$99 042.56 \$7 506.59 567.66 50 719.22 \$58 793.47
Current Assundry De Stock on I Non-curren C.A.R. Fun Deferred A Fixed Asset	ssets btors Hand t Ass ids Pr ssets ts abiliti t Liai abiliti	ets rogra	HEET A A ammed Lia ies	AS A	T 30th	 JUN	19'	\$9 611.84 9 611.84 2 842.72 1 355.33 4 767.00 1 812.02 42 181.32 \$99 042.56 \$7 506.59 567.66 50 719.22 \$58 793.47

We hereby certify that the figures and particulars above are correct.

Municipal Accumulation Account

J. M. McKITTRICK, President.

\$40 249.09

D. F. BOULTER, Shire Clerk.

I have examined the books and accounts of the Shire of Nannup for the year ended 30th June, 1974, and certify that the annual statements mentioned above correspond with the books of accounts, vouchers and documents submitted for audit and are in my opinion correct, subject to my report.

M. ANSTEY, Government Inspector of Municipalities.

BROOKTON-PINGELLY-CUBALLING REGIONAL TRAFFIC COUNCIL.

IT is hereby notified for public information that the appointments of Jochum Smeding and Leon Alwyn Wright as traffic inspectors for the following municipalities are hereby cancelled:—Town of Narrogin, Shire of Narrogin and Shire of Beverley.

The appointments of Ean John Pollard and Leon Alwyn Wright as traffic inspectors for the Shire of Brookton are also cancelled.

Dated this 2nd day of July, 1975.

A. W. EVANS, President.

SHIRE OF DUNDAS.

Notice of Appointment.

IT is hereby notified for public information that Mr. Trevor Charles Allen has been appointed Shire Clerk to the Shire of Dundas, effective from 11th July, 1975.

The appointment of Mr. Vernon Andrew Dunn is cancelled as from that date, owing to retirement.

C. H. ANNEAR, President.

SHIRE OF MOORA.

To Whom it may concern:

THIS is to notify that Mr. Garry Hill has been appointed authorised Officer for the purpose of litter control in accordance with section 665B of the Local Government Act.

W. O. BRYDEN, Shire Clerk.

LOCAL GOVERNMENT ACT, 1960-1975.

City of Subiaco.

Memorandum of Imposing Rates.

To whom it may concern:

AT a meeting of the Subiaco City Council, held on the 8th day of July, 1975, it was resolved that the rates specified hereunder should be imposed on all rateable property within the district of the City of Subiaco in accordance with the provisions of the Local Government Act, 1960-1974, for the year ending 30th June, 1976.

Dated the 9th July, 1975.

EVELYN H. PARKER, Mayor.

J. F. R. McGEOUGH, Town Clerk.

Schedule of Rates Levied.

General Rate: 15 cents in the dollar on the Annual Rental Valuations.

Discount of 5% will be allowed on current rates paid in full within thirty days of date of service of Rate Notice.

SHIRE OF BOYUP BROOK.

Building Surveyor.

IT is hereby notified for public information that Mr. David Edward Vaughan has been appointed Building Surveyor for the Shire of Boyup Brook.

The appointment of Mr. Alexander Francis Mac-Donell is hereby cancelled.

A. J. R. DOUST, Shire Clerk.

SHIRE OF BOYUP BROOK.

IT is hereby notified that the following appointments of Traffic Inspectors for the Shire of Boyup Brook are cancelled as from the 1st July, 1975:—

Lindsay Harwood Rowe, John Llewelyn Davies, Robert Maxwell Rankin, William Albert Lee, Ronald Stanger, Alexander David Jones, Robert John Martin, Alan Leigh Jenkinson, George Leslie Snowden, George Hurtle Webb, Peter George Mulrennan, Alexander Cameron, Leslie George Amey, Robert Francis Maunders, Thomas Herbert Griffiths.

A. J. R. DOUST, Shire Clerk.

SHIRE OF GNOWANGERUP.

Taking of Fish with Nets.

THE Bremer River from the Narrows downstream to the mouth and the Pallinup River from Millars Point downstream to the mouth, will be open for the taking of fish with nets until further notice.

Council will publish notification of closure of the Bremer River and Pallinup River when it is deemed necessary.

Nets will be licensed on inspection at Bremer Bay, Millars Point and Council Offices, Gnowangerup.

All licenses are subject to compliance with Council's by-laws. Licenses now current will remain current until midnight 11th December, 1975.

B. J. PITCHER, Shire Clerk.

LOCAL GOVERNMENT ACT, 1960-1975.

Town of Gosnells.

Notice of Intention to Borrow.

Proposed Loan (No. 173) of \$200 000.

PURSUANT to section 610 of the Local Government Act, 1960 the Council of the Town of Gosnells hereby gives notice that it proposes to borrow money by the sale of debentures repayable by half yearly instalments of principal and interest to the Bank of New South Wales, Gosnells, on the following terms and for the following purpose: Proposed Loan No. 173 of \$200 000 for a period of 15 years. Purpose: Various Road Works in the Town.

Plans, specifications, estimates and the statement required under Section 609 of the Local Government Act, 1960 are open for inspection by rate-payers at the office of the Council during normal office hours for a period of thirty-five days after publication of this notice.

A. A. MILLS,

Mayor.

G. WHITELEY, Town Clerk.

LOCAL GOVERNMENT ACT, 1960-1975.

Shire of Boulder.

Proposed Loan (No. 43) of \$30 000.

PURSUANT to section 610 of the Local Government Act, 1960-1975 the Boulder Shire Council hereby gives notice that it proposes to borrow money by the sale of a debenture on the following terms—\$30 000 for a period of fifteen (15) years, repayable at the Civic Centre, Administration Office, Davidson Street, Kalgoorlie, by thirty (30) half yearly instalments of principal and interest. Purpose: Part cost of the establishment of a Community Library for Boulder and Kalgoorlie as a joint project between the Shire of Boulder and the Town of Kalgoorlie, at present under construction on the C. Y. O'Connor Reserve No. 7315.

Plans, specifications and an estimate of costs as required by section 609 of the Local Government Act are open for inspection at the Office of the Council, Davidson Street, Kalgoorlie, during normal office hours for a period of thirty-five (35) days after publication of this notice.

Dated this 4th day of July, 1975.

E J. USHER,
President.

R. PEDDIE,

Shire Clerk.

LOCAL GOVERNMENT ACT, 1960-1975.

Shire of Boyup Brook.

Notice of Intention to Borrow.

Proposed Loan (No. 70) of \$2000.

PURSUANT to section 610 of the Local Government Act, 1960-1975, the Boyup Brook Shire Council hereby gives notice that it proposes to borrow the sum of \$2000 by the sale of debentures payable at the Shire Office, Boyup Brook, by half yearly instalments of principal and interest for the following period and purpose—\$2000 for a period of ten years. Purpose: Recreation Facilities-Pistol Club Range and Buildings.

Estimates and statements required by section 609 are available for inspection at the Council Office, Boyup Brook, during business hours for a period of 35 days after publication of this

Rating: The Boyup Brook Pistol Club have accepted responsibility for the repayment of the loan, consequently, there will be no levy against the ratepayers.

Dated this 7th Day of July, 1975.

J. A. FORBES. President.

A. J. R. DOUST, Shire Clerk.

LOCAL GOVERNMENT ACT, 1960-1975. Shire of Coorow

Proposed Loan (No. 57) of \$10 000.

PURSUANT to section 610 of the Local Government Act, 1960-1975, the Coorow Shire Council hereby gives notice of its intention to borrow money by the sale of debentures on the following terms and for the following purpose: \$10 000 for a period of five (5) years payable to the Bank of New South Wales Carnamah in ten (10) equal half-yearly instalments of principal and interest. Purpose: Sealing of approx. 2.2. mile Coorow Town Streets.

Specifications and estimates of the cost thereof, together with the Statement required by section 609 of the Act are open for inspection at the Office of the Council during ordinary business hours for 35 days after the publication of this notice.

Dated this 4th day of July, 1975.

A. D. FROST, President.

F. A. SIMPSON. Shire Clerk.

LOCAL GOVERNMENT ACT, 1960-1975. Shire of Kalamunda.

Notice of Intention to Borrow.

Proposed Loan (No. 123) of \$10,000.

PURSUANT to section 609 and 610 of the Local Government Act, 1960-1975, the Council of the Municipality of the Shire of Kalamunda hereby gives notice that it proposes to borrow money by the sale of a debenture or debentures on the following term and for the following purposes: \$10 000 for the period of ten years at the current rate of interest, repayable at the office of the Council, Kalamunda, by twenty half-yearly instalments of principal and interest. Purpose: Property ments of principal and interest. Purpose: Property

Estimates and statements as required by section 609 are open for inspection by ratepayers at the office of the Council during office hours for a period of thirty-five (35) days after the publication of this notice.

Dated this 26th day of June, 1975.

and Parks-Kindergarten.

G. C. SPRIGGS, President.

L. F. O'MEARA, Shire Clerk.

LOCAL GOVERNMENT ACT, 1960-1975. Shire of Victoria Plains.

Notice of Intention to Borrow.

Proposed Loan (No. 53) of \$10,000.

PURSUANT to section 610 of the Local Government Act, 1960-1975, the Council of the Shire of Victoria Plains hereby gives notice that it proposes to borrow money by the sale of debenture on the following terms and for the following purpose: \$10 000 for a period of ten years repayable at the Bank of New South Wales, Bolgart, by twenty equal half-yearly instalments of principal and interest. Purpose: Road Construction.

Plans, specifications and estimates and the statement required by section 609 are open for inspection at the Office of the Council during business hours for 35 days after the publication of this notice.

Dated this eighth day of July, 1975.

W. H. GARRIGAN, President.

F. B. COOPER, Shire Clerk.

LOCAL GOVERNMENT ACT, 1960-1975.

Shire of Cuballing.

Proposed Loan (No. 34) of \$35 000.

PURSUANT to section 610 of the Local Government Act, 1960-1975, the Council of the Shire of Cuballing hereby gives notice that it proposes to borrow money by sale of debenture on the following terms and for the following purposes: \$35,000 (thirty-five thousand dollars) for seven years, payable by fourteen equal half-yearly instalments of principal and interest. Medium Heavy Grader. Purpose: Purchase of

Plans and specifications, required by section 609 of the Act are open for inspection at the office of the Council, Campbell Street, Cuballing, during business hours for 35 days after publication of this notice.

Dated 7th day of July, 1975.

L. G. GROUT, President.

F. J. GOULD, Shire Clerk.

LOCAL GOVERNMENT ACT, 1960-1975. Shire of Wyalkatchem.

Proposed Loan (No. 35) of \$38 000.

PURSUANT to section 610 of the Local Govern-PURSUANT to section 610 of the Local Government Act, 1960-1975, the Wyalkatchem Shire Council hereby gives notice of its intention to borrow money by sale of debentures on the following terms and for the following purpose: \$38 000 for five (5) years repayable by ten (10) equal instalments of principal and interest at the Office of the Council. Purpose: Purchase of plant.

Plans and specifications and estimate of cost_as required by section 609 of the Act are open for inspection at the Office of the Council, during office hours, for 35 days after the publication of this notice.

Dated this 4th day of July, 1975.

L. S. O. DAVIES, Shire President.

R. H. SOLOSY, Shire Clerk

LOCAL GOVERNMENT ACT, 1960-1975.

City of Perth.

Closure of Private Street.

Department of Local Government,
Perth, 7th May, 1975.

L.G. P-4-8B.

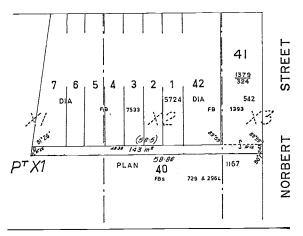
NOTICE is hereby given in pursuance of the provisions of section 297A of the Local Government Act, 1960-1975, that His Excellency the Lieutenant Governor and Administrator has approved of the closing of a private street in accordance with a resolution passed by the Perth City Council that the private street being portion of the land coloured brown on Diagram 5724 and being the land alone remaining in Certificate of Title Volume 82 Folio 116 and being portion of the land coloured brown on Diagram 542 and being part of the land alone remaining in Certificate of Title Volume 75 Folio 123, be closed and the land contained therein be allocated to the adjoining Lot 41 Royal Street, as shown on the Schedule hereunder.

R. C. PAUST, Secretary for Local Government.

Schedule.

Diagram No. 48629.

ROYAL STREET



LOCAL GOVERNMENT ACT, 1960-1975. Municipal Elections.

Department of Local Government, Perth, 2nd July, 1975.

IT is hereby notified, for general information, in accordance with section 129 of the Local Government Act, 1960-1975, that the following persons have been elected Members of the undermentioned Municipalities to fill the vacancies shown in the particulars hereunder:—

Date of Election; Member Elected: Surname; Christian Name; Ward; Occupation; How vacancy occurred: (a) Effluction of time; (b) Resignation; (c) Death; Name of Previous Member; Remarks.

Shire of Tambellup.

13/6/75; Woithe, Angus William; East; Farmer; (a); Marsh G. A.; Extraordinary. Unopposed.

Shire of Wickepin.

- 2/5/75; Astbury, John; South; Farmer; (a); Astbury, J.; Unopposed.
- 2/5/75; Swainston, Michael; North; Farmer; (a); Gribble, R. C.; Unopposed.
- 2/5/75; Simpson, Andrew Downie; West; Farmer; (a); Simpson, A. D.; Unopposed.

Shire of Wagin.

13/6/75; Abbott, Geoffrey Alfred; South West; Farmer; (b); Abbott, G. A.; Extraordinary. Unopposed.

Shire of Carnamah.

- 2/5/75; Brimson, Douglas James; Eneabba; farmer; (a); Brimson, D. J.; Unopposed.
- 2/5/75; Bentley, Russell Joseph; Yarra; farmer; (a); Haig, E.; —.

Shire of Murchison.

- 28/4/75; Keogh, Peter Henry Walford; North; Pastoralist: (b); Keogh, J. W. S.; —.
- 28/4/75; Blood, Alan; North; Pastoralist; (a); Armstrong, N. C.; —.
- 28/4/75; Maslen, Peter Eric; South; Pastoralist; (a); Maslen, K. G.; —.
- 28/4/75; Scott, Robert Charles; South; Pastoralist; (a); Scott, R. C.; —.

Shire of Augusta-Margaret River.

- 2/5/75; Mann, Colin William; Blackwood; Store-keeper; (a); Mann, C. W.; Unopposed.
- 2/5/75; Melville; Stewart Frank; Cowaramup; Farmer; (a); Melville, S.F.; Unopposed.
- 24/5/75; Kniveton, Godfrey Fallowes; East; Farmer; (a); Kniveton, G. F.; —.
- 24/5/75; Challis, Harry Martin; Karridale; Builder; (a); Challis, H. M.; —

Shire of Kondinin.

6/6/75; Wilkins, Barry Winton; East; Farmer; (a); Thompson, R.; —.

Shire of Meekatharra.

- 28/4/75; White, Maitland; Country; Pastoralist; (a); White, M.; Unopposed.
- 28/4/75; Brown, William James; Town; Businessman; (a); Brown, W. J.; Unopposed.
- 28/4/75; Keegan, Patrick Joseph; Town; Station Master (b); Gale, A. F.; Extraordinary. Unopposed.

Shire of Kellerberrin.

- 2/5/75; Walsh, John Kenneth; East; Farmer; (a); Walsh, J. K.; Unopposed.
- 2/5/75; Pascoe, Phillip James; South; Farmer; (a); Pascoe, P. J.; Unopposed.
- 2/5/75; Stevens, Phillip; Kellerberrin; Carrier; (a); Stevens, P.; Unopposed.

Shire of Laverton.

- 24/5/75; Francis, Brian Milton; Town; Mine Engineer; (a); Leahy, T. A. D.; —.
- 24/5/75; MacPherson, John Cluney; Country; Pastoralist; (a); MacPherson, J. C.; —.

City of Fremantle.

- 24/5/75; Cattalini, John Angelo; South; Pharmacist; (a); Cattalini, J. A.; —.
- 24/5/75; Fletcher, Esme Kathleen; Beaconsfield; Home Duties; (a); Fletcher, E. K.; —.
- 24/5/75; Higham, Robert Ernest; City; Estate Agent; (a); Higham, R. E.; —.
- 24/5/75; MacGill, Gerard; North; Schoolteacher; (a); Bullen, M. H.; —.
- 24/5/75; Stone, Sarah May; East; Secretary; (a); Stone, S. M.; —.
- 24/5/75; Whittington, Donald James; Hilton; Managing Law Clerk; (a); Notley, F. W.; —.

Town of Albany.

- 24/5/75; Richards, John Arthur; West; School-teacher; (a); Richards, J. A. Unopposed.
- 24/5/75; Seymour, William Henry; East; Life Assurance Consultant; (a); Seymour, W. H.; Unopposed.
- 24/5/75; Markey, Kevin Maxwell; North; District Manager; (a); Markey, K. M.; —.
- 24/5/75; Martin, Margaret Rose; North-East; Part Time Teacher, Home Duties; (a); Bolt, B. C.;

City of Melville.

- 24/5/75; Smith, Cedric Lewis; Palmyra-Melville; Business Manager; (a); Smith, C. L.; —.
- 24/5/75; Wray, Barry William; Bicton-Attadale; Garage Proprietor; (a); Wray, B. W.; —.
- 24/5/75; Day, Murray; Applecross-Mt. Pleasant; Managing Director; (a); Day, M.; —.
- 24/5/75; Putnin, Bernard; City; Public Accountant; (a); Putnin, B.; —.
- 24/5/75; August, Ashley Gordon; Southern; Bank Manager; (a); Williams, M. B. J.; —.

Shire of Menzies.

- 24/5/75; Finlayson, John Evans Harvey; Ularring; Pastoralist; (a) Cock, F. J.; Unopposed.
- 24/5/75; Craig, Kevin Charles; Menzies; Prospector; (a); Malloch, M. H. V.; —.

Town of Canning.

- 24/5/75; Chesson, Martin T.; West; Departmental Manager; (a); Simenson, D.; Unopposed.
- 24/5/75; Hagan, Raymond; River; Landscape Contractor; (a); Hagan, R.; Unopposed.
- 24/5/75; Roberts, George G.; East; Computer Engineer; (a); Clarke, N. J.; Unopposed.
- 24/5/75; Butler, Ronald; North; Welder; (a); Sheehan, T. W.; —.
- 24/5/75; Chesson, Sydney J.; South; Company Manager; —; Additional Member; —.
- 24/5/75; Pannell, Marjorie J.; Central; Teacher; (a); Delle-Donne, J.; —.

Shire of Mullewa.

- 2/5/75; Brenkley, Douglas James; West; Farmer; (a); Brenkley, D. J.; Unopposed.
- 2/5/75; Bone, George Ronald; East; Farmer; (a); Bone, G. R.; Unopposed.
- 2/5/75; Keeffe, Raymond Charles; South West; Farmer; (a); Keeffe, R. C.; Unopposed.
- 2/5/75; Freeman, Peter Timothy; South; Farmer; (a); Freeman, P. T.; Unopposed.

Shire of Kondinin.

- 2/5/75; Ray, Allen William; Karlgarin; Farmer; (a); Ray, A. W.; Unopposed.
 2/5/75; Mouritz, Richard Benjamin; Hyden; Farmer; (a); Mouritz, R. B.; Unopposed.

Shire of Port Hedland

- 24/5/75; Langley, Derrick Thomas; —; Civil Servant; (a); Langley, D. T.; —.
- 24/5/75; Cottier, Robert Clifford; —; Business Manager; (a); Cottier, R. C.; —.
- 24/5/75; Nicholls, Patricia June; —; Company Secretary; (a); Nicholls, P. J.; —. Shire of Wyndham-East Kimberley.
- 24/5/75; Gray, Arthur Donald; —; Engineer; (a); Gray, A. D.; -
- 24/5/75; Bremner, Sinclair; —; Dentist; (a); Bremner, S.; -
- 24/5/75; Johns, Kevin; —; Plant Inspector; (a); Johns, K.; -

Shire of Boddington.

- 24/5/75; Pollard, Alexander Roy; North; Farmer; (a); Pollard, A. R.; Unopposed.
- 24/5/75; Sherry, Stanley Beaufort; Central; Farmer; (a); Price, L. P.; —.
- 24/5/75; Taylor, Gerald Edward; South; Farmer; (a); Littleton, H. C.; —.

Shire of West Arthur.

- 24/5/75; Watkins, Edward Alexander Glyn; North East; Farmer; (a); Watkins, E. A. G.; Unopposed.
- 24/5/75; Doudle, Philip Henry; North West; Farmer; (a); Doudle, P. H.; Unopposed.
- 24/5/75; Vanzetti, Anthony; South East; Farmer; (a); Vanzetti, A.; Unopposed.

Shire of Wanneroo.

- 24/5/75; Searson, Charles Joseph; North; Agent; (a); Searson, C. J.; Unopposed.
- 24/5/75; Morrison, George Alexander; South West; Engineer; (a); Doyle, P. K.; —.
- 24/5/75; Ivan, Raymond John; Central; Sales Representative; (a); Hayes, M. J.; -
- 24/5/75; Wishart, Frederick James; South; Assurance Agent; (a); Wishart, F. J.;

Shire of Mundaring.

- 24/5/75; Barrett-Lennard, Donald; Glen Forrest; Grazier; (b); Barnacle, R. H. S.; —.
- 24/5/75; Bosworth, Henry; Chidlow; Mining Engineer; (a); Bosworth, H.; —.

- 24/5/75; Herzfeld, Thomas Alexander; Darlington; Civil Engineer; (a); Robertson, J. M.; —.
- 24/5/75; Lamont, David Reginald; Mundaring; Insurance Agent; (a); Lamont, D. R.; —.
- 24/5/75; Verhoogt, Egilius Wilhelmus; Chidlow; Farmer; (b); Heesters, A. C. A.; —.

Shire of Greenough.

- 24/5/75; Allen, Graeme Ross; North; Farmer; (a); Allen, G. R.; Unopposed.
- 24/5/75; Gaskin, Albert Thomas; East; Farmer; (a); Gaskin, A. T.; —.
- 24/5/75; Hatch, Sydney John; South; Estate Agent; (a); Hatch, S. J.; —.
- 24/5/75; Smith, Walter; West; Retired; (a); Eastough, K. B.; —.
- 24/5/75; Pettit, Leslie Percival; West; Farmer; --; -; New Seat.

Shire of Boulder.

- 24/5/75; Henderson, Peter; —; Manager; (a); Henderson, P.; -
- 24/5/75; Schwabe, Alison Margaret; —; Housewife-Teacher; (a); Keddy, N. W.; —.
- 24/5/75; Seinor, Quenton Leo; —; Cartage Contractor; (a); Seinor, Q. L.; —.
- 24/5/75; Daws, Douglas Charles; —; Draftsman; (a); Daws, D. C.; —.
- 24/5/75; Kenneally, William Joseph; —; Surface Foreman; (a); Kenneally, W. J.; —.

Shire of Irwin.

- 24/5/75; House, Mary Angela; Town; Housewife; (a); Norrish, C. J.; —.
- 24/5/75; Barrett, Donald Francis; Denison; Farmer; —; —; New Seat.
- 24/5/75; Dempster, Edward Henry; North; Farmer; (a); Bygrave, L. R.; —
- 24/5/75; Gillam, Arthur John; South East; Farmer; (a); Gillam, A. J.; -

Shire of Bayswater.

- 24/5/75; Thompson, Robert Learmonth; North; Newsagent; (a); Thompson, R. L.; —.
- 24/5/75; O'Hara, Patrick Robert; North; Records Officer; (a); O'Hara, P. R.;
- 24/5/75; Hinds, Arthur Patrick; Central; Business Manager; (a); Hinds, A. P.; Unopposed.
- 24/5/75; Naylor, William John, Central; Building Supervisor; (b); Smith, M. J.; Unopposed.
- 24/5/75; Cook, Robert Arthur; West; Business Proprietor; (a); Cook, R. A.; —.

Shire of Sandstone.

- 18/4/75; Lefroy, Phillip DeCourcy; Pastoralist; (a); Lefroy, P. D.; Unopposed.
- 18/4/75; Ross, Donald Barker; Town; Pastoralist; (a); Ross, D. B.; Unopposed.

Shire of Dumbleyung.

- 20/6/75; Edwards, George; Merilup; Farmer; (b); Pike, M. M.; Extraordinary.
- 20/6/75; Kay, Oliver; Kukerin; Farmer; (b); Nenke, C. E.; Extraordinary.

City of Perth.

21/6/75; Hemery, Robert Charles; Central; Consultant; (b); Bingemann, G. A.; Extraordinary.

Shire of Upper Gascoyne.

- 28/4/75; McTaggart, Lachlan; Central; Pastoralist; (a); McTaggart, L.; Unopposed.
- 28/4/75; Collins, Ross Montague; Town; Pastoralist; (b); McTaggart, D. A.; Unopposed.

Shire of Chapman Valley

- 13/6/75; Exten, Ronald Kenneth; North; Farmer; (a); Williamson, D. K.; Extraordinary. Unopposed.
- 2/5/75; Batten, Walter John; Yuna; Farmer; (a); Batten, W. J.; Unopposed.
- 2/5/75; Crook, Roger Rankin; South East; Farm Manager; (a); Sheilds, E. G.; Unopposed.

Town of Northam.

24/5/75; Ham, Kenneth Mawson; District; Elec-

trician; (a); Ham, K. M.; —.

24/5/75; Swarbrick, Gordon; District; Upholsterer; (a); Swarbrick, G.; —.

24/5/75; Chamberlain, Eric Harold; District Sur-

veyor; (a); Spark, L.; —. 24/5/75; Bulloch, John Henry; District; Retired; (a); Bulloch, J. H.; —.

R. C. PAUST, Secretary for Local Government.

LOCAL GOVERNMENT ACT, 1960-1975.

Town of Bassendean.

Lease of Land.

Department of Local Government, Perth, 2nd July, 1975.

L.G. BS-4-4.

IT is hereby notified for public information that His Excellency the Lieutenant Governor and Administrator has directed, under the provisions of section 267 (3) of the Local Government Act, 1960-1975 that the Bassendean Town Council may lease portion of Reserve 21150 to the Bassendean Bowling Club (Inc.) for a period of 15 years, without calling public tenders.

The Notice appearing in the Government Gazette of the 13th June, 1975, page 1889 is hereby cancelled.

R. C. PAUST, Secretary for Local Government.

LOCAL GOVERNMENT ACT, 1960-1975.

Town of Geraldton.

Lease of Land.

Department of Local Government, Perth, 2nd July, 1975.

IT is hereby notified for public information that His Excellency the Lieutenant Governor and Administrator has directed, under the provisions of section 267(3) of the Local Government Act, 1960-1975, that the Geraldton Town Council may lease Lot 92, being part of Geraldton Town Lot 801 to Basil Guidara, for a period of 2 years without calling public tenders.

R. C. PAUST, Secretary for Local Government.

LOCAL GOVERNMENT ACT, 1960-1975.

Town of Geraldton.

Lease of Land.

Department of Local Government, Perth, 2nd July, 1975.

L.G. G-4-4A.

IT is hereby notified for public information that His Excellency the Lieutenant Governor and Administrator has directed, under the provisions of section 267(3) of the Local Government Act, 1960-1975, that the Geraldton Town Council may lease Pt. Lot 817 Marine Terrace to T. A. and W. P. Cooper for a period of 5 years, without calling public tenders.

R. C. PAUST, Secretary for Local Government.

LOCAL GOVERNMENT ACT, 1960-1975.

Shire of Gnowangerup.

Lease of Land.

Department of Local Government, Perth, 2nd July, 1975.

L.G. GN-4-4.

IT is hereby notified for public information that His Excellency the Lieutenant Governor and Administrator has directed, under the provisions of section 267(3) of the Local Government Act, 1960-1975, that the Gnowangerup Shire Council may lease a 116.5 hectare portion of Reserve 511 as shown on Kent District Plan 447180 to the Bremer Bay Sports Club for a period of 20 years without calling public tenders.

R. C. PAUST, Secretary for Local Government.

LOCAL GOVERNMENT ACT, 1960-1975.

Town of Bassendean.

Department of Local Government. Perth, 2nd July, 1975.

L.G. BS-3-8.

IT is hereby notified for public information that His Excellency the Lieutenant Governor and Administrator has approved of extensions to the Clubrooms of the Bassendean Bowling Club (Inc.) on Reserve 21150, being declared a work and undertaking for which money may be borrowed under the provisions of Part XXVI of the Local Covernment Act 1960 1975 by the December 19 Government Act, 1960-1975, by the Bassendean Town Council.

The Notice appearing in the Government Gazette of 13th June, 1975, page 1889 is hereby cancelled.

R. C. PAUST, Secretary for Local Government.

LOCAL GOVERNMENT ACT, 1960-1975.

Town of East Fremantle.

Department of Local Government, Perth, 2nd July, 1975.

L.G. EF-3-8

IT is hereby notified for public information that His Excellency the Lieutenant Governor and Administrator has approved of additions to Club-rooms at Wauhop Park Soccer Ground on Reserve 22365 being declared a work and undertaking for which money may be borrowed under the provisions of Part XXVI of the Local Government Act, 1960-1975, by the East Fremantle Town Council.

> R. C. PAUST, Secretary for Local Government.

LOCAL GOVERNMENT ACT, 1960-1975.

Shire of West Pilbara.

Loans

Department of Local Government, Perth, 2nd July, 1975.

L.G. WP-3-8.

IT is hereby notified for public information that His Excellency the Lieutenant Governor and Administrator has approved of the purchase of the Wittenoom Power Supply being declared a work and undertaking for which money may be borrowed under the provisions of Part XXVI of the Local Government Act, 1960-1975, by the West Pilbara Shire Council.

R. C. PAUST. Secretary for Local Government.

LOCAL GOVERNMENT ACT, 1960-1975.

Municipal Engineers' Examination Committee

Department of Local Government, Perth, 2nd July, 1975.

L.G. 521/61.

HIS Excellency the Lieutenant Governor and Administrator in Executive Council, acting under the provisions of section 159 of the Local Government Act, 1960-1975, and the Local Government (Qualification of Municipal Officers) Regulations, 1961, has terminated the appointment of Robert John Mofflin, B.E., A.M.I.E. (Aust.), Assistant Commissioner of Main Roads, as a deputy member of the Municipal Engineers' Examination Committee.

> R. C. PAUST. Secretary for Local Government.

LOCAL GOVERNMENT ACT, 1960-1975. Town of Albany. Overdraft.

> Department of Local Government, Perth, 2nd July, 1975.

IT is hereby notified for public information that His Excellency the Lieutenant Governor and Administrator has approved, pursuant to the provisions of section 600 of the Local Government Action 1975 of the Albany Town Council obtaining visions of section 600 of the Local Government Act, 1960-1975, of the Albany Town Council obtaining an advance of \$25 000 from a bank by means of a special overdraft for the purpose of financing Town Planning Development Schemes 2 to 11.

R. C. PAUST,

Secretary for Local Government.

LOCAL GOVERNMENT ACT, 1960-1975. Shire of Peppermint Grove Rating Exemption. Department of Local Government. Perth, 2nd July, 1975.

L.G. 124/75.

HIS Excellency the Lieutenant Governor and Administrator, in Executive Council, acting pursuant to the provisions of subsection (8) of section 532 of the Local Government Act, 1960-1975, has been pleased to declare exempt from Municipal Rates—Cottesloe Bowling Club land, Lots 3 and 4—Section X—Swan Location 84.

> R. C. PAUST, Secretary for Local Government.

LOCAL GOVERNMENT ACT, 1960-1975.

Shire of Bayswater. Sale of Land.

Department of Local Government, Perth, 2nd July, 1975.

L.G. BW-4-6.

IT is hereby notified for public information that His Excellency the Lieutenant Governor and Administrator has directed under the provisions of section 266 of the Local Government Act, 1960-1975, that the Bayswater Shire Council may sell portion of Swan Location 1308 being Lot 12 on Diagram 48525 and being part of the land contained in Certificate of Title Volume 1180 Folio 84 to the Church of Christ, Western Australia, by private treaty.

R. C. PAUST, Secretary for Local Government.

LOCAL GOVERNMENT ACT, 1960-1975. Uniform Building By-laws.

General Residential Zone-Class (G.R.),

IT is hereby notified for public information that it is my intention to vary the site requirements of By-law 11.13 of the Uniform Building By-laws—General Residential Zone—Class (GR4), pursuant to the authority contained in By-law 11.14 of the said by-laws, in respect of the following land within the City of Fremantle:—

Lots 3 and 4 Edmund Street, Beaconsfield by reducing lot area requirement from 680 m² to a minimum of 612 m² and the lot frontage requirement from 18 m to a minimum of 12.9 m.

Interested persons wishing to object to the proposed variation may submit such objections to-

Secretary for Local Government, Oakleigh Building,

22 St. George's Terrace, Perth. 6000

within 28 days from the date of this publication.

E. C. RUSHTON, Minister for Local Government,

LOCAL GOVERNMENT ACT, 1960-1975. Municipal Election.

> Department of Local Government, Perth, 9th July, 1975.

IT is hereby notified, for general information, in accordance with section 129 of the Local Government Act, 1960-1975, that the following persons have been elected Members of the undermentioned Municipalities to fill the vacancies shown in the particulars hereunder:

Municipality; Date of Election; Member Elected:
Surname; Christian Name; Ward; Occupation; How vacancy occurred: (a) Effluxion of time; (b) Resignation; (c) Death; Name of Previous Member; Remarks.

Shire of Coorow.

2/5/75; Bothe, Richard Baxter; Town; Farmer; (a); Bothe, R. B.; —,

2/5/75; Falconer, Raymond George; Warradarge; Farmer; (a); Falconer, R. G.; —

2/5/75; Halden, Leslie Charles; Coastal, Fisherman; (a); Morphett, D. I.;

> R. C. PAUST, Secretary for Local Government.

METRIC CONVERSION ACT, 1972-1973.

(Section 6.)

NOTICE.

L.G. GS-7-24, GS-7-21.

I. G. GS-7-24, GS-7-21.

I. EDGAR CYRIL RUSHTON, being the Minister administering the Local Government Act, 1960-1975, in exercise of the powers conferred under section 6 of the Metric Conversion Act, 1972-1973, with the approval of the Lieutenant Governor and Administrator, do hereby amend the By-law for the Regulation and Licensing of Hawkers made by the Council of the Town of Gosnells published in the Government Gazette on the ninth day of April, 1959 in the manner set out in the Schedule to this notice with effect on and from the day that this Notice is published in the Government Gazette.

Dated this 25th day of June, 1975.

E. C. RUSHTON, Minister for Local Government.

Schedule.

Provision Amended. Amendment. By-law 9 ... Delete "200 yards" in line 1, substitute "180 metres".

Approved by His Excellency the Lieutenant Governor and Administrator in Executive Council this 2nd day of July, 1975.

R. D. DAVIES. Clerk of the Council,

METRIC CONVERSION ACT, 1972-1973.

(Section 6.)

NOTICE.

L.G. GS-7-24, GS-7-18.

I, EDGAR CYRIL RUSHTON, being the Minister administering the Local Government Act, 1960-1975, in exercise of the powers conferred under section 6 of the Metric Conversion Act, 1972-1973, with the approval of the Lieutenant Governor and Administrator, do hereby amend the by-laws Relating to Fencing and Obstructions at Intersections made by the Council of the Town of Gosnells published in the Government Gazette on the sixth day of February, 1964 in the manner set out in the Schedule to this Notice with effect on and from the day that this Notice is published in the Government Gazette.

Dated this 25th day of June, 1975.

E. C. RUSHTON, Minister for Local Government.

Schedule.

		Schedule.		
Provision Amended.		Amendment.		
By-law 2		Delete "three feet" in line 3, substitute "1 metre".		
By-law 2		Delete "ten feet" in line 4, substitute "3 metres".		
By-law 2		Delete "six feet" in line 4, substitute "1.8 metres".		
By-law 6		Delete "ten feet" in line 6, substitute "3 metres".		
By-law 8		Delete "thirty feet" in line 3, substitute "9 metres".		
By-law 8		Delete "three feet" in line 5, substitute "1 metre".		
First Schedule	(a)	Delete "5 in. x 5 in. x 5 ft." in line 2, substitute "125 millimetres x 125 millimetres x 1.5 metres".		
First Schedule	(a)	Delete "5 in. x 5 in. x 6 ft." in line 3, substitute "125 millimetres x 125 millimetres x 1.8 metres".		
First Schedule		Delete "27 feet" in line 4, substitute "8.2 metres".		
First Schedule	(a)	Delete "5 in. x 3 in. x 5 ft." in line 4, substitute "125 millimetres x 75 millimetres x 1.5 metres".		
First Schedule	(a)	Delete "5 in. x 3 in. x 6 ft." in line 5, substitute "125 millimetres x 75 millimetres x 1.8 metres".		
First Schedule	(a)	Delete "nine foot" in line 5, substitute " 2.75 metres".		
First Schedule	(a)	Delete "2½ in." in line 6, substitute "62 milli- metres".		
First Schedule	(a)	Delete "two feet" in line 7, substitute "600 milli- metres".		
First Schedule	(a)	Delete "4 in. x 2 in." in line 8, substitute "100 millimetres x 50 millimetres".		
First Schedule	(a)	Delete "3 in. x 2 in." in line 9, substitute "75 millimetres x 50 millimetres".		
First Schedule	(a)	Delete "6 in. x 1 in. x 18 in." in lines 10 and 11, substitute "150 millimetres x 25 millimetres x 450 millimetres".		
First Schedule	(a)	Delete "3 in. x 2 in." in line 13, substitute "75 millimetres x 50 millimetres".		
First Schedule	(a)	Delete "3 in. x ¾ in." in line 16, substitute "75 millimetres x 19 millimetres".		
First Schedule	(a)	Delete "3 ft. 6 in. to 5 ft. in line 17, sustitute "1.1 metres to 1.5 metres".		
First Schedule	(a)	Delete "3 in. x \(\frac{3}{4}\) in. x 5 ft." in line 18, substitute "75 millimetres x 19 millimetres x 1.5 metres".		
First Schedule	(a)	Delete "three inches" in line 19, substitute "75 millimetres".		
First Schedule	(b)	Delete "5 in. x 5 in. x 6 ft." in line 2, substitute "125 millimetres x 125 millimetres x 1.8 metres".		
First Schedule	(b)	Delete "5 in. x 3 in. x 6 ft." in line 3, substitute "125 millimetres x 75 millimetres x 1.8 metres".		
First Schedule	(b)	Delete "nine foot" in line 3, substitute "2.7 metres".		
First Schedule		Delete "2½ in." in line 4, substitute "62 millimetres".		
First Schedule		Delete "two feet" in line 5, substitute "600 milli- metres".		
First Schedule	(b)	Delete "4 in. x 2 in." in line 6, substitute "100 millimetres x 50 millimetres".		
First Schedule	(b)	Delete "3 in. x 2 in." in line 7, substitute "75 milli- metres x 50 millimetres".		
First Schedule	(b)	Delete "60 in. x 1 in. x 18 in." in lines 8 and 9, substitute "150 millimetres x 25 millimetres x 450 millimetres".		
First Schedule	(b)	Delete "3 in. x 2 in." in line 11, substitute "75 millimetres x 50 millimetres".		

Schedule—continued.

Provision amende	d.	Amendment.		
First Schedule (b)		Delete "3 in. x \(\frac{3}{4} \) in. x 5 ft." in line 13, substitute "75 millimetres x 19 millimetres x 1.5 metres".		
First Schedule (b)		Delete "three inches" in line 14, substitute "75 millimetres".		
Second Schedule		Delete "24 inches" in line 2, substitute "600 millimetres".		
Second Schedule		Delete "48 inches" in line 2, substitute "1.2 metres".		
Second Schedule		Delete "12 feet" in line 3, substitute "3.6 metres".		
Second Schedule		Delete "3 ft. 6 in." in lines 3 and 4, substitute "1.1 metres".		
Second Schedule		Delete "10 chains" in line 5, substitute "200 metres".		
Second Schedule		Delete "half-inch" in line 6, substitute "12 millimetres".		
Second Schedule		Delete "12½ gauge" in paragraph (a), substitute "2.5 millimetre diameter".		
Second Schedule		Delete "six feet long by four inches" in line 2, substitute "1.8 metres long x 100 millimetres".		
Second Schedule		Delete "five inches" in line 3, of paragraph (b), substitute "125 millimetres".		
Second Schedule	•••	Delete "seven feet six inches" in line 1 of paragraph (c), substitute "2.3 metres".		
Second Schedule	****	Delete "six inches" in lines 1 and 2 of paragraph (c), substitute "150 millimetres".		

Approved by His Excellency the Lieutenant Governor and Administrator in Executive Council this 2nd day of July, 1975.

R. D. DAVIES, Clerk of the Council.

METRIC CONVERSION ACT, 1972-1973.

(Section 6.) NOTICE.

L.G. G.S.-7-24, G.S.-7-11.

I, EDGAR CYRIL RUSHTON, being the Minister administering the Local I, EDGAR CYRIL RUSHTON, being the Minister administering the Local Government Act, 1960-1975, in exercise of the powers conferred under section 6 of the Metric Conversion Act, 1972-1973, with the approval of the Lieutenant Governor and Administrator, do hereby amend the Old Motor Vehicles By-laws (No. 2) made by the Council of the Town of Gosnells published in the Government Gazette on the twenty-eighth day of October, 1971 in the manner set out in the Schedule to this Notice with effect on and from the day that this Notice is published in the Government Gazette.

Dated this 25th day of June, 1975.

E. C. RUSHTON, Minister for Local Government.

Schedule.

Provision Amended.	Amendment.
By-law 6 (1) (b)	Delete "six (6) feet" in lines 1 and 2 and substitute "1.8 metres".
By-law 6 (2)	Delete "two (2) acres", substitute "0.81 ha".
By-law 6 (3)	Delete "acre" in line 1, substitute "0.4 ha".
By-law 6 (3)	Delete "20 ft." in line 3, substitute "6 metres".
By-law 6 (3)	Delete "20 ft. and 40 ft." in line 4, substitute "6 metres and 12 metres".
By-law 6 (3)	Delete "40 ft." in line 5, substitute "12 metres".
By-law 6 (4)	Delete "thirty (30) feet" in lines 1 and 2, substitute "nine (9) metres".
By-law 6 (4)	Delete "ten (10) feet" in line 2, substitute "three (3) metres".

Approved by His Excellency the Lieutenant Governor and Administrator in Executive Council this 2nd day of July, 1975.

R. D. DAVIES, Clerk of the Council.

METRIC CONVERSION ACT, 1972-1973.

(Section 6.) NOTICE.

L.G. MG-7-25; L.G. 589/53.

I, EDGAR CYRIL RUSHTON, being the Minister administering the Ceme-I, EDGAR CYRIL ROSHTON, being the Minister authinistering the Centeries Act, 1897-1972, in exercise of the powers conferred under section 6 of the Metric Conversion Act, 1972-1973, with the approval of the Lieutenant Governor and Administrator, do hereby amend the By-laws for the Management of the Mundaring Public Cemetery—Reserve No. 10083—made by the Council of the Municipality of the Shire of Mundaring published in the Government Gazette on the third day of January, 1941 and amended from time to time in the manner set out in the Schedule to this Notice with effect on and from the day that this Notice is published in the Government Gazette.

Dated this 25th day of June, 1975.

E. C. RUSHTON, Minister for Local Government.

Schedule.

Provision Amended.	Amendment.	
By-law 6	Delete "six feet" in line 1, substitute "1.8 metres".	
By-law 6	Delete "3 feet" in line 3, substitute "1 metre".	
By-law 29	Delete "4 in." in line 6, substitute "100 millimetres".	
Schedule "A"	Delete "8 ft. x 4 ft." in line 2 of paragraph (c), substitute "2.4 metres x 1.2 metres".	
Schedule "A"	Delete "8 ft. x 8 ft." in line 3 of paragraph (c), substitute "2.4 metres x 2.4 metres".	
Schedule "A"	Delete "8 ft. x 4 ft." in line 5 of paragraph (c), substitute "2.4 metres x 1.2 metres".	
Schedule "A"	Delete "8 ft. x 8 ft." in line 7 of paragraph (c), substitute "2.4 metres x 2.4 metres".	
Schedule "A"	Delete "6 feet" in line 8 of paragraph (c), substitute "1.8 metres".	
Schedule "A"	Delete "foot" in line 9 of paragraph (c), substitute "0.3 metre".	

Approved by His Excellency the Lieutenant Governor and Administrator in Executive Council this 2nd day of July, 1975.

R. D. DAVIES, Clerk of the Council.

METRIC CONVERSION ACT, 1972-1973. (Section 6.)

NOTICE.

L.G. MG-7-25; L.G. 70/54.

I, EDGAR CYRIL RUSHTON, being the Minister administering the Cemeteries Act, 1897-1972, in exercise of the powers conferred under section 6 of the Metric Conversion Act, 1972-1973, with the approval of the Lieutenant Governor and Administrator, do hereby amend the By-laws relating to the Management of the Wooroloo Public Cemetery—Reserve No. 9954—made by the Council of the Municipality of the Shire of Mundaring published in the Government Gazette on the second day of January, 1920 and amended from time to time in the manner set out in the Schedule to this Notice with effect on and from the day that this Notice is published in the Government Gazette.

Dated this 25th day of June, 1975.

E. C. RUSHTON, Minister for Local Government.

Schedule.

Provision Amended.		Amendment.	
By-law 7		Delete "6 ft" in line 1, substitute "1.8 metres".	
By-law 7		Delete "3 ft" in line 3, substitute "1 metre".	
Schedule "A"		Delete "8 ft x 4 ft" in line 3 of paragraph (c), substitute "2.4 metres x 1.2 metres".	
Schedule "A"		Delete "8 ft x 8 ft" in line 4 of paragraph (c), substitute "2.4 metres x 2.4 metres".	
Schedule "A"		Delete "8 ft x 4 ft" in line 6 of paragraph (c), substitute "2.4 metres x 1.2 metres".	
Schedule "A"		Delete "8 ft x 8 ft" in line 8 of paragraph (c), substitute "2.4 metres x 2.4 metres".	
Schedule "A" .		Delete "6 ft" in line 9 of paragraph (c), substitute "1.8 metres".	
Schedule "A" .		Delete "foot" in line 10 of paragraph (c), substitute "0.3 metre".	
Schedule "D" .		Delete "feet long" in line 14, substitute "metres long".	
Schedule "D" .		Delete "feet broad" in lines 14 and 15, substitute "metres broad".	
Schedule "E" .		Delete "feet long" in line 10, substitute "metres long".	
Schedule "E" .		Delete "feet broad" in line 11, substitute "metres broad".	

Approved by His Excellency the Lieutenant Governor and Administrator in Executive Council this 2nd day of July, 1975.

R. D. DAVIES, Clerk of the Council.

METRIC CONVERSION ACT, 1972-1973.

(Section 6.)

NOTICE.

L.G. CL7-25, CL7-26.

I. G. CL7-25, CL7-26.

I. EDGAR CYRIL RUSHTON, being the Minister administering the Local Government Act, 1960-1975, in exercise of the powers conferred under section 6 of the Metric Conversion Act, 1972-1973, with the approval of the Lieutenant Governor and Administrator, do hereby amend the By-laws Relating to Signs, Hoardings, Billposting and Blinds—By-law No. 119—made by the Council of the Municipality of the Town of Claremont published in the Government Gazette on the twenty-seventh day of February, 1962 and amended from time to time in the manner set out in the Schedule to this Notice with effect on and from the day that this Notice is published in the Government Gazette. the Government Gazette.

Dated this 25th day of June, 1975.

E. C. RUSHTON, Minister for Local Government.

Schedule.

Provision Amended.	Amendment.
By-law 5	Delete "nine feet" in line 2 of paragraph (1), substitute "2.75 metres".
By-law 11	Delete "15 inches" in line 3, substitute "380 millimetres".
By-law 11	Delete "three-inch" in line 3, substitute "75 millimetres".
By-law 12	Delete "two feet" in paragraph (a), substitute "610 millimetres".
By-law 13	Delete "eight feet" in line 1 of paragraph (a) substitute "2.4 metres".
By-law 13	Delete "nine and one-third square feet" in lines 1 and 2 of paragraph (a), substitute "1 square metre".
By-law 13	Delete "24 inches" in line 2 of paragraph (a), substitute "610 millimetres".
By-law 13	Delete "1201b" in paragraph (b), substitute "55 kilograms".
By-law 13	Delete "12 inches" in line 1 of paragraph (c), substitute "305 millimetres".
By-law 13	Delete "four feet six inches" in lines 1 and 2 of paragraph (c), substitute "1.37 metres".
By-law 13	Delete "12 inches" in line 2 of paragraph (c), substitute "305 millimetres".
By-law 13	Delete "three feet" in line 2 of paragraph (c), substitute "910 millimetres".
By-law 13	Delete "12 inches" in line 1 of paragraph (d), substitute "305 millimetres".
By-law 13	Delete "nine feet" in line 1 of paragraph (d), substitute "2.75 metres".
By-law 13	Delete "12 inches" in line 2 of paragraph (d), substitute "305 millimetres".
By-law 13	Delete "six feet" in line 2 of paragraph (d), substitute "1.8 metres".
By-law 14 (1)	Delete the table of paragraph (b), and substitute the following table—
	Minimum Distance of Sign above Street of Sign Less than 7.6 metres 610 millimetres 7.6 metres to 9.1 metres 760 millimetres more than 9.1 metres 910 millimetres
By-law 14 (1)	Delete "two feet" in line 1 of paragraph (c), substitute "610 millimetres".
By-law 14 (1)	Delete "two feet" in line 1 of paragraph (d), substitute "610 millimetres".
By-law 14 (1)	Delete "nine inches" in line 3 of paragraph (d), substitute "230 millimetres".
By-law 14 (1)	Delete "one inch" in line 4 of paragraph (d), substitute "25 millimetres".
By-law 14 (1)	Delete "three inches" in line 4 of paragraph (d), substitute "75 millimetres".
By-law 14 (3)	Delete "four feet" in paragraph (b), substitute "1.2 metres".
By-law 15	Delete "10 feet" in paragraph (a), substitute "3 metres".
By-law 15	Delete "three feet" in line 1 of paragraph (b), substitute "910 millimetres".
By-law 15	Delete "10 feet" in line 4 of paragraph (b), substitute "3 metres".
By-law 15	Delete "two feet" in line 6 of paragraph (b), substitute "610 millimetres".

SCHEDULE—continued.

Provision	Amen	ided.		Amendment.
By-law	15		•	Delete "six feet" in line 1 of paragraph (g), substitute "1.8 metres".
By-law	15			Delete "eight feet" in line 1 of paragraph (d), substitute "2.4 metres".
By-law	15			Delete "five feet" in line 2 of paragraph (d), substitute "1.5 metres".
By-law	15			Delete "12 feet" in line 1 of paragraph (f), substitute "3.7 metres".
By-law	16			Delete "three feet" in line 1 of paragraph (b), substitute "910 millimetres".
By-law	16			Delete "three feet six inches" in line 2 of paragraph (b), substitute "1 metre".
By-law	17			Delete "six inches" in lines 1 and 2, substitute "150 millimetres".
By-law	17	••••		Delete "two feet six inches" in line 2, substitute "760 millimetres".
By-law	18			Delete "15 feet" in paragraph (a), substitute "4.5 metres".
B <u>y</u> -law	18			Delete the table of paragraph (c), and substitute the following table— Height of Main Building Above Ground Level at Point Where Sign is to be Erected 4.5 metres to 6 metres 6 metres to 12 metres 12 metres to 18 metres 4.5 metres 18 metres upwards 6 metres
By-law	18			Delete "150 feet" in paragraph (d), substitute "45 metres".
By-law	19 (1)			Delete "nine feet" in line 1 of paragraph (a) substitute "2.75 metres".
By-law	19 (1)		••••	Delete "20 feet" in lines 1 and 2 of paragraph (a) substitute "6 metres".
By-law	19 (1)			Delete "eight feet six inches" in line 1 of paragraph (b), substitute "2.6 metres".
By-law	19 (1)		•	Delete "43 square feet" in line 3 of paragraph (b) substitute "4 square metres".
By-law	20	•…		Delete the table of paragraph (b), and substitute the following table—
				Maximum Diameter of Width of Clock Height of Bottom of Clock above Footway 2.75 metres to 3.7 metres 3.7 metres to 6 metres 6 metres to 12 metres Maximum Diameter of Width of Clock Face and Depth of Clock Including Lettering 460 millimetres 760 millimetres 1.07 metres
Dr. low	00			12 metres and over 1.52 metres Delete "one foot" in subparagraph (i) of para-
By-law			••••	graph (d), substitute "305 millimetres". Delete "six feet" in subparagraph (ii) of para-
By-law			••••	graph (d), substitute "1.8 metres". Delete "nine feet" in paragraph (e), substitute
By-law			••••	"2.75 metres". Delete "six feet eight inches" in line (i) of para-
By-law		••••	••••	graph (b), substitute "2 metres". Delete "six feet" in subparagraph (i) of para-
By-law				graph (a), substitute "1.8 metres". Delete "four feet" in subparagraph (ii) of para-
By-law		••••		graph (a), substitute "1.2 metres". Delete "nine feet" in paragraph (c), substitute
By-law		••••	••••	"2.75 metres". Delete "twenty (20) feet" in line 2 of subpara-
By-law				graph (iv) of paragraph (b), substitute "6 metres".
By-law	25A	••••	•…	Delete "twenty (20) feet" in line 3 of subparagraph (iv) of paragraph (b), substitute "6 metres".
By-law	31			Delete "one-quarter inch to a foot" in lines 6 and 7 of paragraph (2), substitute "1:50".
Third S	chedul	е	••••	Delete "6d per square foot" in paragraph (a) of Clause 2, substitute "5 cents per 0.1 square metre".

Approved by His Excellency the Lieutenant Governor and Administrator in Executive Council this 2nd day of July, 1975.

R. D. DAVIES, Clerk of the Council.

CONSUMER AFFAIRS ACT, 1971-1975.

Department of Labour and Industry, Perth, 2nd July, 1975.

IT is hereby notified for public information that His Excellency the Lieutenant Governor and Administrator in Executive Council has appointed Mr. Norman Richard Fletcher of 28 Marradong Street, Mt. Lawley under the provisions of section 15 of the Consumer Affairs Act, 1971-1975, to be the Commissioner for Consumer Affairs for a term of seven years from the 1st July, 1975.

H. A. JONES, Under Secretary for Labour and Industry.

NOXIOUS WEEDS ACT, 1950-1972.

Agriculture Protection Board, South Perth, 3rd July, 1975.

UNDER the powers granted by section 7 (1) and 56 (1) of the Noxious Weeds Act, 1950-1972, the Agriculture Protection Board hereby declares:—

Artichoke thistle (Cynara cardunculus L.) to be a primary noxious weed in the State of Western Australia: and Apple of Sodom (Solanum sodomaeum L.) to be a secondary noxious weed within the boundaries of the Shire of Augusta-Margaret River.

Passed by resolution of the Agriculture Protection Board at the ordinary meeting of the said Board held on June 23, 1975.

E. N. FITZPATRICK, Chairman.

PLANT DISEASES ACT, 1914-1969.

Department of Agriculture, South Perth, 2nd July, 1975.

Agric. 2028/64.

HIS Excellency the Lieutenant Governor and Administrator in Executive Council has been pleased to cancel the appointment of Owen Brentward Speight as an Inspector under section 7(1) of the Plant Diseases Act, 1914-1969.

E. N. FITZPATRICK, Director of Agriculture.

FERTILISERS ACT, 1928-1955. FEEDING STUFFS ACT, 1928-1951. PLANT DISEASES ACT, 1914-1969.

> Department of Agriculture, South Perth, 2nd July, 1975.

Agric. 346/65.

HIS Excellency the Lieutenant Governor and Administrator in Executive Council has been pleased to approve the appointment of John Stephen Fry as an Inspector under the Fertilisers Act, 1928-1955, Feeding Stuffs Act, 1928-1951, and Plant Diseases Act, 1914-1969.

E. N. FITZPATRICK, Director of Agriculture,

BULK HANDLING ACT, 1967-1974.

Department of Agriculture, South Perth, 2nd July, 1975.

Agric. 573/75.

IT is hereby notified for general information that His Excellency the Lieutenant Governor and Administrator in Executive Council, acting under the provisions of the Bulk Handling Act, 1967-1974 has fixed the following charges to be made in return for the services of Co-Operative Bulk Handling Limited in the receipt, handling, storage and delivery of grain grown in 1974.

		Charges per Tonn	e
		Wheat	Barley
		\$	\$
(1)	Handling	4.22	4.98
(2)	Delivery by the Company at Terminals	2.35	2.56
(3)	Storage (after 15th day of March)	0.0256	0.0307
(4)	Transport	Actual amount incurr- culated to the neare- hundredth part of per tonne.	st one-
(5)	Overtime, Engine Hire and Demurrage	Subject to the provision the Bulk Handlin 1967-1974 relating to lity for payment of charges, these charge be made at actual of	g Act, liabi- these es shall
(6)	Special Services (By arrangement with the Company)		_
	E	N. FITZPATRICK, Director of Agricult	ure.

ABATTOIRS ACT, 1909-1970.

Department of Agriculture, South Perth, 2nd July, 1975.

Agric. 187/67.

HIS Excellency the Lieutenant Governor and Administrator in Executive Council has been pleased to approve under the provisions of section 12 (9) of the Abattoirs Act, 1909-1970, of the remuneration of the members of the Midland Junction Abattoir Board at the following rates with effect from 1st January, 1975:—

Chairman; \$2 500 per annum. Members; \$1 250 per annum.

> E. N. FITZPATRICK, Director of Agriculture.

ARTIFICIAL BREEDING BOARD ACT, 1965-1968.

Department of Agriculture, South Perth, 2nd July, 1975.

Agric. 621/71.

HIS Excellency the Lieutenant Governor and Administrator in Executive Council has been pleased to approve under the provisions of section 7 of the Artificial Breeding Board Act, 1965-1968, of the remuneration of the members of the Artificial Breeding Board at the following rates with effect as from 1st January, 1975:—

Chairman; \$1500 per annum.

Members; \$45 full day; \$30 half day.

E. N. FITZPATRICK, Director of Agriculture.

MARKETING OF BARLEY ACT, 1946-1965.

Department of Agriculture, South Perth, 2nd July, 1975.

Agric. 175/66.

HIS Excellency the Lieutenant Governor and Administrator in Executive Council has been pleased to approve under the provisions of section 10 of the Marketing of Barley Act, 1946-1965, of the remuneration of the members of the Western Australian Barley Marketing Board at the following rates with effect from 1st January, 1975:—

Chairman; \$60 full day; \$40 half day. Members; \$45 full day; \$30 half day.

> E. N. FITZPATRICK, Director of Agriculture.

MARKETING OF EGGS ACT, 1945-1975.

Department of Agriculture, South Perth, 2nd July, 1975.

Agric. 680/72.

HIS Excellency the Lieutenant Governor and Administrator in Executive Council has been pleased to approve under the provisions of section 11 of the Marketing of Eggs Act, 1945-1975, of the remuneration of the members of Western Australian Egg Marketing Board at the following rates with effect from 1st January, 1975:—

Chairman; \$2 500 per annum.

Other Members; \$1250 per annum.

E. N. FITZPATRICK, Director of Agriculture.

MARKETING OF POTATOES ACT, 1946-1966.

Department of Agriculture, South Perth, 2nd July, 1975.

Agric. 2038/64.

HIS Excellency the Lieutenant Governor and Administrator in Executive Council has been pleased to approve under the provisions of section 11 of the Marketing of Potatoes Act, 1946-1966, of the remuneration of the members of the Western Australian Potato Marketing Board at the following rates with effect from 1st January 1975. rates with effect from 1st January, 1975:-

Chairman; \$3 000 per annum. Members; \$45 full day.

E. N. FITZPATRICK,

Director of Agriculture.

METROPOLITAN MARKET ACT, 1926-1969.

Department of Agriculture, South Perth, 2nd July, 1975.

Agric. 109/73.

HIS Excellency the Lieutenant Governor and Administrator in Executive Council has been pleased to approve under the provisions of section 8 of the Metropolitan Market Act, 1926-1969, of the remuneration of the members of the Metropolitan Market Trust at the following rates with effect from 1st January, 1975.—

Chairman; \$1500 per annum.

Members; \$45 full day meeting; \$30 half day meeting.

E. N. FITZPATRICK. Director of Agriculture.

SEED MARKETING ACT, 1969-1971.

Department of Agriculture, South Perth, 2nd July, 1975.

Agric. 941/70.

HIS Excellency the Lieutenant Governor and Administrator in Executive Council has been pleased to approve under the provisions of section 14 of the Seed Marketing Act, 1969-1971, of the remuneration of the members of the Western Australian Seed Board at the following rates with effect from 1st January, 1975:—

Chairman; \$60 full day; \$40 half day. Members; \$45 full day; \$30 half day.

> E. N. FITZPATRICK, Director of Agriculture.

WHEAT DELIVERY QUOTAS ACT, 1969-1974.

Department of Agriculture South Perth, 1st July, 1975.

Agric. 55/72.

IT is hereby notified for public information that, acting pursuant to section 10 of the Wheat Delivery Quotas Act, 1969-1974, the Minister for Agriculture has approved the following fees for members of the Wheat Quotas Committee:-

Chairman; Nil.

Members; \$45 full day; \$30 half day.

E. N. FITZPATRICK, Director of Agriculture.

VERMIN ACT, 1918-1973.

Agriculture Protection Board. South Perth, 3rd July, 1975.

WHEREAS it is enacted, inter alia, by section 140 (1) of the Vermin Act, 1918-1973, that the Agriculture Protection Board may, from time to time, declare any class or classes of animal bird or insect, where at large or not, to be vermin in respect of the whole or any part of the State; and may, in like manner, vary or cancel any declaration so made: Now, therefore, the Agriculture Protection Board, acting under the above powers:—

Declares Mink (Mustela vison) and Raccoons (Procyon lotor) to be vermin in the State of Western Australia; and cancels the declaration of Regent (Smoker) Parrots (Polytelis anthopeplus) as vermin in the Shires of Broomehill, Gingin, Narrogin, Victoria Plains and Wickepin.

Passed by resolution of the Agriculture Protection Board at the ordinary meeting of the said Board held on June 23, 1975.

> E. N. FITZPATRICK, Chairman.

VERMIN (DECLARED BIRDS) REGULATIONS,

Notice.

THE Agriculture Protection Board of Western Australia, acting pursuant to the Vermin (Declared Birds) Regulations, 1975, hereby declares the birds or classes of birds specified in the Schedule to this notice to be declared birds or declared classes of birds for the purposes of the Vermin (Declared Birds). Descriptions 1975 Birds) Regulations, 1975, and classifies those birds or classes of birds as coming within the respective categories set forth in that Schedule in relation to the whole of the State.

Schedule.

Category 1. Declared birds or declared classes of birds that may be imported and kept if—

(a) a permit; and

(b) a licence under the Fauna Conservation Act, 1950,

have been issued to the applicant in respect of the bird or class of birds-

(Alisterus scapularis) King Parrot, Eastern king, Australian king parrot, Queensland king, King lory, Red lory, Scarlet and green parrot.

(Amadina fasciata) Cutthroat Finch, Ribbon finch.

(Carduelis cucullata) hooded Siskin, Venezualian siskin, Red siskin.

(Carduelis spinus) Siskin, European siskin, Aberdevine, Barley bird.

(Estrilda melpoda) Orange-Cheeked Waxbill, Fawn-breasted waxbill.

(Glossopsitta concinna) Musk Lorikeet, Redcrowned lorikeet, Red-eared lorikeet, Green keet, Green leek, King parrot.

(Glossopsitta pusilla) Little Lorikeet, Redfaced lory, Red-faced lorikeet, Little keet, Jerryang, Gizzie.

(Oena capensis) Namaqua Dove, Cape dove, Masked dove, Harlequin dove (masked and Cape).

(Phasianus colchicus) Ring-Necked Pheasant, Pheasant, Black pheasant, Chinese ringnecked pheasant, Mongolian pheasant, Tarim pheasant, Caucasian ring-necked pheasant, Prince of Wales' pheasant.

(Platycercus eximius) Eastern Rosella (Golden Mantled), Common rosella, Red-headed rosella, Red rosella, Rosella, Rosey rosella, Golden-mantled rosella, Golden-mantled parakeet, Nonpariel parrot, Rosehill parakeet.

(Platycerus Elegans) Crimson Rosella, Crimson parrot, Campbell parakeet, Red lory, lowry or parrot, Pennants parakeet, Mountain lory or parrot.

- (Poicephalus meyeri) Brown Parrot.
- (Psittacula alexandri) Moustached Parakeet, Red-breasted parakeet, Red-breasted parrot.
- (Psittacula eupatria) Alexandrine Parakeet, Large Indian parakeet.
- (Struthio camelus) Ostrich,
- $(Trichoglossus\ chlorolepidotus)\ Scaly-Breasted$ Lorikeet, Green and gold lorikeet, Green and yellow lorikeet, Greenie, Gold and green lory, Scaly-breasted lory, Green keet, Green parrot or lorikeet.
- (Trichoglossus haematodus) Rainbow Lorikeet, Blue-mountain parrot or lorikeet, Bluemountain lory, Blue-bellied lorikeet.
- Category 2. Declared birds or declared classes of birds that have been imported and which may be kept, but which shall not be imported after this notice takes effect-
 - (Acanthis cannabina) Linnet.
 - (Agapornis fischeri) Fischer's Lovebird, African lovebird.
 - (Agapornis lilianae) Nyasa Lovebird, African lovebird, Lilian's lovebird, Nyassaland lovebird.
 - (Agapornis personata) Masked Lovebird African lovebird, Yellow collared lovebird, Black-masked lovebird.
 - (Agapornis roseicollis) Peach-faced lovebird, African lovebird, Rosy-faced lovebird.
 - (Alauda arvensis) Skylark, English skylark, Ground lark, Common lark, Field lark.
 - (Alectoris graeca) Chukor Partridge, Chukor, Chukka partridge.
 - (Amandava amandava) Strawberry Finch, Red avadavat, Scarlet avadavat, Indian avadavat, Bombay avadavat, Avadavat, Tiger finch, Javan avadavat, Golden-bellied avadavat, Red munia, Red waxbill.
 - (Amadina erythrocephala) Red-Headed Finch, Aberdeen finch, Red-headed amadina.
 - (Amandava formosa) Green Avadavat, Green munia, Amaduvada.
 - (Carduelis chloris) Green Finch, Green linnet. (Columbagallina talpacoti) Ruddy Grounddove, Talpacoti.
 - (Cyanoramphus auriceps) Yellow-Fronted Parakeet, Yellow kakariki.
 - (Cyanoramphus novaezelandiae) Red-Fronted Parakeet, Red-fronted kakariki.
 - (Estrilda astrild) Waxbill, St. Helena Waxbill, Common waxbill, Red-eared waxbill.
 - (Estrilda troglodytes) Black-rumped Waxbill, Red-browned finch, Senegal waxbill.
 - (Euplectes albonotatus) White-Winged Window Bird.
 - (Euplectes axillaris) Fan-Tailed Widow-Bird, Red-shouldered whydah.
 - (Euplectes macrourus) Yellow-Mantled Widow Bird, Yellow-shouldered widow-bird, Golden-shouldered whydah.
 - (Foudia madagascariensis) Madagascar Weaver• Madagascar cardinal, Madagascar fody.
 - (Fringilla coelebs) Chaffinch, Apple bird, Chaffey.
 - (Leiothrix lutea) Red-Billed Leiothrix, Pekin robin, Chinese hill-tit.
 - (Lonchura bicolor) Rufous-Backed Mannikin, Black and white mannikin.
 - cucullata) (Lonchura Bronze Mannikin, Bronze-winged mannikin, Hooded weaver.
 - (Lonchura fringilloides) Magpie Mannikin.
 - nchura maja) White-H White-headed mannikin, (Lonchura White-Headed Munia, White-headed nun, Pale-headed mannikin.
 - (Lonchura malabarica) White-throated Munia, Common silverbill, African silverbill, Indian silverbill.

- (Lonchura malacca) Black-Headed Munia, Black-headed mannikin or nun, Tri-coloured mannikin or nun, Three-coloured munia or mannikin.
- (Lonchura punctulata) Spice Finch, Spotted munia, spice bird, Rice bird or finch, Scaly-breasted munia.
- White-Backed (Lonchura striata) White-backed mannikin, Sharp-tailed munia or finch, Striated mannikin or finch or munia, Bengalese (mannikin).
- (Myiopsitta monachus) Monk Parakeet, Quaker parrot, Quaker parakeet, Green parakeet.
- (Padda oryzivora) Java Sparrow, Rice bird or finch, Paddy finch.
- (Psittacula krameri) Rose-Ringed Parakeet, Indian ringneck, Indian ringneck parrot or parakeet, Ringneck parrot or parakeet, African ringnecked parakeet, Rose-ringed parakeet.
- (Pyrrhula pyrrhula) Bullfinch, European bullfinch, Black-headed bully, Black-cap, Bud-bird or finch.
- (Serinus mozambicus) Yellow-fronted Canary, Green singing finch, Mozambique canary, Yellow-eyed canary.
- (Streptopelia decaocto) Collared Turtle Dove, Pink-headed dove, Indian ring dove, In-dian turtle dove, Blonde-turtle dove, Bar-bary dove (favm and white) bary dove (fawn and white.)
- (Vidua chalybeata) Combassou, Steel finch, Senegal finch or waxbill, Green indigobird, Village combassou.
- Exotic birds other than the birds specified in Category 1 or Category 3 of this notice that are not declared exempt by declaration published in the Government Gazette of the 8th November, 1974 or any declaration in substitution thereof.
- Category 3. Birds or classes of birds that shall not be imported or kept-
 - (Acridotheres tristis) Indian Myna, Indian house mynah, Calcutta mynah, Common Myna, Common mynah.
 - (Lophortyx californicus) Californian Quail.
 - (Passer domesticus) House Sparrow, Sparrow. (Passer montanus) Tree Sparrow, Mountain
 - Sparrow, Chocolate-head, sparrow, Copper-head.
 - (Ploceus, Euplectes and Foudia spp.) Weavers all species except (Euplectes albonotatus) White-winged Widow bird, (Euplectes axillaris) Fan tailed Widow bird, (Euplectes macrourus) Yellow-mantled Widow bird and (Foudia madagascariensis) Madagascar Weaver.
 - (Pycnonotus jocosus) Red-whiskered Bulbul, Red-eared bulbul.
 - (Quelea quelea) Red-billed Quelea, Red-billed weaver, Red-billed dioch, Sudan dioch, Black-faced dioch, Quelea bird.
 - (Sturnus vulgaris) Starling, Common starling, Black starling, Brown starling, Grey starling.
 - (Turdus ericetorum) Song Thrush, English song thrush, Garden thrush.
 - (Turdus merula) Blackbird.

Passed by resolution of the Agriculture Protection Board of Western Australia at a meeting held on the 1st July, 1975.

E. N. FITZPATRICK, Chairman.

The Agriculture Protection Board of Western Australia.

NOTE: Applications for permits to keep or import, as the case may be, any of the birds specified in this notice may be made to the Agriculture Protection Board of Western Australia, Jarrah Road, South Perth, W.A. 6151.

A person who imports or keeps a declared bird or declared class of birds without a permit on and after the 30th August, 1975 commits an offence against the regulations.

AERIAL SPRAYING CONTROL ACT, 1966-1973.

NOTICE.

(Section 9.)

I, RICHARD CHARLES OLD, Minister for Agriculture, being of the opinion that the areas in the State specified in the Schedule to this notice should be declared hazardous areas for the purposes of the Aerial Spraying Control Act, 1966-1973, and acting under the provisions of section 9 of that Act, hereby declare—

- (1) the areas of the State specified in the Schedule to this notice to be hazardous areas for the purposes of the Act; and
- (2) that while the areas to which this notice relates remain hazardous areas a person shall not carry out or cause or permit to be carried out any aerial spraying with any agricultural chemical in or over those areas a person shall not carry out or cause or permit to be carried out lations.

Schedule.

- 1. All that land bounded by a circular line twelve miles radius from Mount Scott in the Geraldton townsite commencing on the western coast of the State north from Buller River and ending at the Midland Railway line south from Georgina Siding from which point the boundary continues in a straight line to the mouth of the Greenough River.
- 2. All that land bounded by lines starting from the junction of Ida Street and Anzac Terrace in the Shire of Bassendean, extending east to the southeast corner of Swan Location 3218; thence north to the southeast corner of Swan Location 1339; thence west to the northwest corner of Swan Location 277; thence south to the starting point.
- 3. The following King District Locations in the Kimberley Division as constituted and defined by section 28 of the Land Act, 1933:—

203, 205 to 221 each location inclusive, 227 to 229 each location inclusive, 231 to 247 each location inclusive, 249, 251 to 261 each location inclusive, 263, 264, 267 to 271 each location inclusive, 273, 276 to 283 each location inclusive, 288 to 291 each location inclusive, 293 to 296 each location inclusive, 299, 303, 304, 306, 317 to 319 each location inclusive, 323 and 383 to 387 each location inclusive.

Dated this 2nd day of July, 1975.

R. C. OLD, Minister for Agriculture.

(The chemicals commonly known by the names or expressions set forth below are prescribed as agricultural chemicals under the Aerial Spraying Control Regulations—

Dieldrin Aldrin Chlordane MCPA 2, 4-D 2, 4-DB 2, 4, 5-T Dicamba Fenoprop (2, 4, 5-TP) 4 CPA Picloram).

AERIAL SPRAYING CONTROL ACT, 1966-1973.

Department of Agriculture, South Perth, 2nd July, 1975.

HIS Excellency the Lieutenant Governor and Administrator in Executive Council acting pursuant to the provisions of section 19 of the Aerial Spraying Control Act, 1966-1973, has been pleased to make the regulations set forth in the schedule below.

E. N. FITZPATRICK, Director of Agriculture.

Schedule.

Regulations.

- 1. In these regulations the Aerial Spraying Control Regulations published in the *Government Gazette* on the 31st March, 1971 and amended by a notice so published on the 21st September, 1972 are referred to as the principal regulations.
- 2. Regulation 2 of the principal regulations is amended by deleting the passage "Preliminary—regs. 1-3." and substituting the passage "Preliminary—regs. 1-3A.".
- 3. The principal regulations are amended by adding after regulation 3 the following regulation— $\,$
 - 3A. The chemicals commonly known by the names or expressions set forth in the Fourth Schedule are prescribed as agricultural chemicals for the purposes of the definition "agricultural chemical" in section 3 of the Act. .
- 4. The Third Schedule to the principal regulations is amended by deleting the passage "and 323" in the last line of item 3 and substituting the passage ", 323 and 383 to 387 each location inclusive".

5. The principal regulations are amended by adding after the Third Schedule a Schedule as follows— $\,$

Fourth Schedule.

Dieldrin
Aldrin
Chlordane
MCPA
2, 4-D
2, 4-DB
2, 4, 5-T
Dicamba
Fenoprop (2, 4, 5-TP)
4 CPA
Picloram

STATE TENDER BOARD OF WESTERN AUSTRALIA

Tenders for Government Supplies

Date of Advertising Schedule No.		Supplies Required	
1975			1975
June 6	378A/1975	Magnetic Flow Meters and Instrumentation—M.W.B	July 17
June 6	384A/1975	Control and Monitoring Equipment for Kalamunda Hills Watering System—	July 17
June 20	401A/1975	M.W.B Sewage Pumping Machinery—M.W.B	July 17
June 27	415A/1975	Disposable Oxygen Masks (1 year period)—R.P.H	July 17
June 27	416A/1975	Computer Terminals (Supply, delivery and installation) (1 year period)—	ouly 17
	11011/1010	Medical Department	July 17
June 27	420A/1975	Medical Department	July 17
June 27	422A/1975	Dustless Chalk (1 year period)—Education Department	July 17
July 4	425A/1975	Blue Shirting Material (10 000 metres)—Department of Corrections	July 17
July 4	444A/1975	Nominal 1 950 mm Reinforced Concrete Internal Flush Joint Z Class Pipe in	ouly 17
J		2 044 m lengths (approx. 1 500 m)—M.W.B	July 17
May 30	368A/1975	Automatic Pressurised In-Line Screening Equipment—M.W.B.	July 24
June 27	417A/1975	Electric Sewage Pumping Sets, Vertical Drive, Coupled Type (2 only)—M.W.B.	July 24
June 27	419A/1975	2 Door Aluminium Control Metering Cabinets (12 only)—M.W.B	July 24
July 4	424A/1975	Brushes for Painters' Use (1 year period)	July 24
July 4	429A/1975	Nurses' Disposable Caps (1 year period)—R.P.H.	July 24
July 4	436A/1975	Frozen Green Peas (1 year period)	July 24
May 30	369A/1975	Fluoride Dosing Equipment—M.W.B	July 31
June 20	405A / 1975	Anthracite for Wanneroo Ground Water Treatment Plant—M.W.B	July 31
July 4	437A/1975	Sodium Hypochlorite Solution for M.W.B.—40 000 litres (1 year period)	July 31
July 4	438A / 1975	Submersible Pumping Equipment for Wanneroo Shallow Artesian Wells	July 31
July 4	443A/1975	Electric Motors—approx. 44 only—90 kw to 2·2 kw—4 and 2 pole—P.W.W.S.	0 41, 01
		(1 year period)	July 31
July 4	445A/1975	380 mm diameter Swing Check Reflux Valves for Sewerage—M.W.B	July 31
July 11	461A/1975	Mobile Image Intensifier X-ray Equipment—Fremantle Hospital	July 31
July 11	464A/1975	Portable Image Intensifier X-ray Equipment—Sir Charles Gairdner Hospital	July 31
July 11	462A/1975	Filtered Air Compressors (2 only) for Filters at Wanneroo Water Treatment	
		Works—M.W.B	Aug. 7
July 11	463A/1975	Electrically driven horizontal Centrifugal Pumping Units (2 only)—M.W.B	Aug. 7

For Sale by Tender

Date of Advertising Schedule No.		For Sale	
1975			1975
June 27	411A/1975	Houses (Timber framed weatherboard Construction)—House Nos. 77 and 682 Myalup Settlement—Forests Department	July 17
June 27	412A/1975	Houses (Timber framed weatherboard construction)—House Nos. 371 and 169 Mundaring Settlement—Forests Department	·
June 27	413A/1975	Bedford 30 cwt. Truck (Cab and Chassis) at Pardelup Prison Farm via Mt.	July 17
July 4	432A/1975		July 17
T 1" 4			July 17
July 4	434A/1975	(PW 1883): Dodge 3 ton Table Top Truck (PW 1732) and 1972 Holden	
July 4	440A/1975	Station Sedan (PW 2130) at East Perth 3 in. Finsbury Pumping Plant (PW 314) and Flyght Submersible Pumping	July 17
oury 1	310M/1070	Plant (DW 247) at Fact Porth	T 1 18
July 4	441A/1975	Plant (PW 347) at East Perth	July 17
July 4	446A/1975		July 17
July 1	11011/1010	Bedford JI 30 cwt. Truck Cab and Chassis only (UQF 779) at East Perth	T 1 1H
July 4	426A/1975		July 17
July 4	427A/1975		July 24
oury 1	121M/1010	Driven of Mount Porlies	T 1 0/
July 4	430A/1975	Landrower Truels (DW 1400) at Ducomes	July 24
July 4	431A/1975		July 24
July 4	433A/1975	10H1 T 3 TT/11/ T TT/D /TT/O T 400\ / TT/ 31	July 24
July 4	435A/1975	1001 TO 1 O 4 TO 4 TO 4 TY / TYOT OLOV 4 411 TO 4 1 TO 4	July 24
July 4	439A/1975	1971 Dodge 2 ton Escort van (ex UQL 018) at Albany Regional Prison 1972 Ford Utility (UQL 611) and 1972 Holden Station Sedan (UQL 824) at	July 24
oury i	100A/1010	Karratha	T I 04
July 4	442A/1975	Karratha	July 24
July 11	449A/1975		July 24
July 11	450A/1975	Portable Lubrication Unit (MRD 617) at East Perth Battery Charger (MRD 573) at East Perth	July 24
July 11	450 1 / 1000	Saran Aluminium (approx. 10 tappes) at Wambler	July 24
July 11	4 MM 4 / / 1 OM M	Scrap Aluminium (approx. 10 tonnes) at Wembley	July 24
July 11	457A/1975	Broomwade Air Compressor (PW 205) at East Perth	July 24

STATE TENDER BOARD OF WESTERN AUSTRALIA—continued

For Sale by Tender-continued.

$\begin{array}{c} \textbf{Date of} \\ \textbf{Advertising} \end{array}$	Schedule No.	Supplies Required		
1975			1975	
July 11	458A/1975	1970 Falcon Station Sedan (UQI 294) at East Perth	July 24	
July 11	459A/1975	1971 HG Holden Utility (ex UQK 547); 1968 Mercedes Benz SWB 4 x 4 Truck (ex UQG 298) and 1971 International model C1600 4 x 4 Truck (ex UQJ 746)	·	
		at Carlisle	July 24	
July 11	460A/1975	Scrap Brass (approx. 70 kg) at South Fremantle	July 24	
July 11	466A/1975	Tritter Verge Mower (MRD 431) at East Perth	July 24	
July 11	447A/1975	1967 Toyota SWB 4 x 4 (UQE 632); 1965 Toyota SWB 4 x 4 (UQE 946) and	•	
•	,	1966 Landrover SWB 4 x 4 (UQE 507) at Gnangara	July 31	
July 11	448A/1975	VJ Dodge Utility (PW 2172) at Port Hedland	July 31	
July 11	451A/1975	Commer Prime Mover (MRD 1531) at East Perth	July 31	
July 11	453A/1975	Albion Prime Mover (MRD 686) at East Perth	July 31	
July 11	454A/1975	Commer VB8 Prime Mover (MRD 1361) at Port Hedland	July 31	
July 11	455A/1975	Timberjack 4 wheel drive Logging Skidder (UQA 075) at Collie	July 31	
July 11	456A/1975	VJ Valiant Station Sedan (PW 2247); Dodge 30 cwt. Van (PW 1786) and	·	
,		International C1600 5 ton Truck (PW 1735) at Port Hedland	July 31	
July 11	465A/1975	Miscellaneous Drilling Equipment; Wire Rope; Diamond Drilling Equipment; Hardware; Tools; Automotive Parts; Bolts; Pipe and Fittings; Tents; Stretches; Caustic Soda; 3 Ton Triple Gear Chain Blocks; Pipe	v	
		Cutter; Core Boxes; 3 Ton Yoke Pull-Lift, etc. at Carlisle	July 31	

Tenders addressed to the Chairman, State Tender Board, 74 Murray Street, Perth, will be received for the abovementioned schedules until 10 a.m. on the dates of closing.

Tenders must be properly endorsed on envelopes otherwise they are liable to rejection.

Tender forms and full particulars may be obtained on application at the Tender Board Office, 74 Murray Street, Perth and at points of inspection.

No Tender necessarily accepted.

S. F. FELDMAN, Chairman, Tender Board.

ACCEPTANCE OF TENDERS

Schedule No.	Contractor	Particulars	Department Concerned	Rate
182A/75	Evans Deakin Market- ing Group	Supply—Water Meters	M.W.B	Details on application
190A/75	Hardman Chemicals Pty. Limited	Supply—Sodium Silico Fluoride (approx. 240 metric tonnes)	M.W.B	\$200 per tonne
207A/75 208A/75	Grove Bookshop Various	Supply—Books Supply—Library Books from 3/7/75 to 31/5/76	Education Education	Details on application Details on application
226A/75 248A/75 310A/75 370A/75	Various Rays Wood Supply Various Tip Top Bakeries	Supply—Roller Bearings and Axleboxes Supply—Firewood from 1/7/75 to 30/6/76 Supply—Material for Police Uniforms Supply—Bread from 1/8/75 to 31/7/76	W.A.G.R Various Police Various	Details on application Details on application Details on application Details on application
$320\mathrm{A}/75$	(Perth) Pty. Ltd. Various	Purchase and Removal—Falcon Panel Van (UQK 407) and Holden Station Sedan	P.W.D	Details on application
321A/75	W. & P. Machinery	(UQK 231) at Karratha Purchase and Removal—B.H.B. Fork Lift (UQG 441) at East Perth	P.W.D	For the sum of \$4 028
331A/75	A. B. Gibbs	Purchase and Removal—Chamberlain Super 70 Tractor (UQF 572) at East Perth	M.R.D	For the sum of \$1 500
334A/75	Bermuda Motors	Purchase and Removal—Cortina 'L' Sedan 1973 model (UQM 830) at Como	Forests	For the sum of \$1 850.50
335A/75	Various	Purchase and Removal—Various Motor Vehicles at Wyndham	P.W.D	Details on application
538A/75	Various	Purchase and Removal—Holden Utility (UQE 821) and Ford Falcon Utility (UQO	Forests	Details on application
340A/75	G. Barnett	000) at Gnangara Purchase and Removal—Holden Torana Sedan (UQG 572) at East Perth	Public Health	For the sum of \$726
360A/75	R. G. Johanson	Purchase and Removal—Toyota Land- cruiser (UQL 912) at East Perth	Comm. Health	For the sum of \$3 070
373A/75	Soltoggio Bros	Purchase and Removal—Ledger Steel Barrel Roller 6/8 Ton (UQF 423) at East Perth	M.R.D	For the sum of \$368
374A/75	Soltoggio Bros	Purchase and Removal—Aveling Barford Steel Roller (UQF 505) at East Perth	M.R.D	For the sum of \$588
375A/75	R. Brown	Purchase and Removal—McDonald Roller 10/12 ton (UQF 105) at East Perth	M.R.D	For the sum of \$655
376A/75	J. A. & G. M. Woods	Purchase and Removal—Chamberlain Super 70 Tractor (UQF 576) at East Perth	M.R.D	For the sum of \$1 061
382A/75	B.S.A. Motor Cycle Club of W.A. (Inc.)	Purchase and Removal—Galion Grader (UQF 731) at East Perth	M.R.D	For the sum of \$1 055
386A/75	F. L. Brown	Purchase and Removal—Atlas Copeo Air Compressor at East Perth	M.R.D	For the sum of \$860
	1	Services Required	1	1
350A/75	Various	Making and Trimming of Female Prison Officers Uniforms (2 year period)	Corrections	Details on application
		Cancellation of Contract	1	!
248A/75	H. & D. J. Higgs	Supply of Firewood from 1/7/75 to 30/6/76	Various	

GOVERNMENT PRINTING OFFICE OF W.A.

TENDERS FOR GOVERNMENT PRINTING

Tenders are invited for the supply of the undermentioned stores.

Tenders close at Wembley, 21st July, 1975 at 10.00 a.m.

Tender No.		Particulars of Stores		
XS 1166		100 books—form AD 298, for Department of Agriculture. Printed, numbered, perforated and quarter bound. Finished size 165 mm x 223 mm. Government Printer to supply stock.		
XS 1167		200 books—"Accommodation Guides" for Department of Tourism. Printed, numbered, perforated and quarter bound. Finished size 110 mm x 203 mm. Tenderer to supply NCR stock.		
XS 1168		200 books—form ED 113, for Public Works Department. Printed, numbered, perforated and quarter bound. Finished size 330 mm x 210 mm. Tenderer to supply NCR stock.		
XS 1169		150 books—form AD 413, for Department of Agriculture. Printed, perforated and quarter bound. Finished size 330 mm x 203 mm. Government Printer to supply stock.		
XS 1170	••••	75 books of 100 in triplicate form P 53, for Police Stationery Store. Printed, numbered, perforated and quarter bound. Finished size 240 mm x 255 mm. Government Printer to supply stock.		
XT 1717		200 books—form PWWS 218, for Public Works Water Supply. Printed, numbered, perforated and quarter bound. Finished size 325 mm x 210 mm. Government Printer to supply stock.		
XT 1718	•	20 000 continuous 5 part Order Sets, for Government Stores. Printed, numbered and interleaved with One Time Carbon. Finished size 203 mm x 230 mm. Tenderer to supply stock.		

Tenders are to be addressed to the Government Printer, Government Printing Office, Station Street, Wembley and are to be endorsed with the Tender No.

Tender forms, envelopes and full particulars may be obtained on application at the Government Printing Office, Station Street. Wembley.

ACCEPTANCE OF TENDERS

Tender No.		Particulars of Stores	Successful Tenderer	Amount
				<u> </u>
XS 1160		100 books—form HLLS 22, for Hospital Laundry and Linen Service	New Formula Printing Service	127
XS 1161		200 books-form PW 115, for Public Works Department	New Formula Printing Service	342
XS 1163	•	6 books—Kalgoorlie Police Salaries Account Cheques	Sands and McDougall	52
XT 1703		30 books—form PWWS 217, for Public Works Water Supply	Sovereign Print	78
XT 1704		10 000 loose leaf Cash Orders, for the Transport Commission	Lamson Paragon	207
XT 1705		600 books—form FD 283/1975, for Forests Supplies	Pilpel & Co	985
XT 1707	••••	5 000 Buff system cards, form MRD 236, for Main Roads Department	Lamson Paragon	112
XT 1708		200 books—form 55/50/8240, for Rail Stores Midland	Lamson Paragon	221

WILLIAM C. BROWN, Government Printer.

APPOINTMENTS.

(Under section 6 of the Registration of Births, Deaths and Marriages Act, 1961-1965.)

> Registrar General's Office, Perth, 9th July, 1975.

THE following appointments have been approved:—

R.G. 44/68.—Mr. Wesley Nigel Earp has been appointed as District Registrar of Births, Deaths and Marriages for the Moora Registry District to maintain an office at Moora vice Mr. P. R. Manning. This appointment dates from 30th June, 1975.

R.G. 27/68.—Mr. Kevin William Parsons has been appointed as District Registrar of Births, Deaths and Marriages for the Plantagenet Registry District to maintain an office at Albany during the absence on leave of Mr. C. E. Holmes. This appointment dates from 30th June, 1975.

E. C. RIEBELING, Registrar General.

MINES REGULATION ACT, 1946.

Department of Mines, Perth, 18th June, 1975.

HIS Excellency the Lieutenant Governor and Administrator in Executive Council has been pleased to make the following appointment:—

Reginald James Tuffin, as Special Inspector of Mines (Machinery) in accordance with the provisions of section 6 of the Mines Regulation Act, to date from 12th May, 1975.

B. M. ROGERS, Under Secretary for Mines.

MINING ACT, 1904. (Regulation 180.)

Warden's Office, Southern Cross, 21st May, 1975.

TAKE notice that it is the intention of the Warden of the Goldfield or Mineral Field mentioned hereunder, on the date mentioned, to issue out of the Warden's Court an order authorising the cancellation of registration of the under mentioned Mining Tenements in accordance with Regulation 180 of the Mining Act, 1904. An order may issue in the absence of the registered holder, but should he desire to object to such order he must, before the date mentioned, lodge at the Warden's Office an objection containing the grounds of such objection, and, on the date mentioned, the Warden will proceed to hear and determine the same, in accordance with the evidence then submitted.

F. C. ROBINS, Warden.

To be heard at the Warden's Court, Southern Cross, on Friday, 29th day of August, 1975.

YILGARN GOLDFIELD.

Mineral Claims.

- No.; Name of Registered holder; Address; Reason for Cancellation.
- 58—James, Allan Dimmick; Swan Modelling Works, King Street, Bayswater; nonpayment of rent and no Miners Right.
- 1479—Finlayson, Ross Harvey; Eenuin Station, Bullfinch; non-payment of rent and no Miners Right.
 - Finlayson, John Evans Harvey; Eenuin Station, Bullfinch; non-payment of rent and no Miners Right.
 - Norrie, David Athol; Eenuin Station, Bullfinch; non-payment of rent and no Miners Right.
 - Norrie, Jane Venn; Eenuin Station, Bullfinch; non-payment of rent and no Miners Right.
- 1480—Finlayson, Ross Harvey; Eenuin Station, Bullfinch; non-payment of rent and no Miners Right.
 - Finlayson, John Evans Harvey; Eenuin Station, Bullfinch; non-payment of rent and no Miners Right.
 - Norrie, David Athol; Eenuin Station, Bullfinch; non-payment of rent and no Miners Right.
 - Norrie, Jane Venn; Eenuin Station, Bull-finch; non-payment of rent and no Miners Right.
- 1586—Prindiville, Bernard Francis; 8 Stone Street, South Perth; non-payment of rent and no Miners Right.
- 1594—Prindiville, Bernard Francis; 8 Stone Street, South Perth; non-payment of rent and no Miners Right.
- 1654PP—Aprelia Pty. Ltd; P.O. Box 19, Southern Cross; non-payment of rent.
 - Armanasco, Guiseppi; P.O. Box 19, Southern Cross; non-payment of rent and no Miners Right.
 - Armanasco, Domenic, P.O. Box 19, Southern Cross; non-payment of rent and no Miners Right.
 - Kelly, James Henry; P.O. Box 19, Southern Cross; non-payment of rent and no Miners Right.
 - Piper, Keith Howard; P.O. Box 19, Southern Cross; non-payment of rent and no Miners Right.
- 1655PP—Aprelia Pty. Ltd.; P.O. Box 19, Southern Cross; non-payment of rent and no Miners Right,

- Armanasco, Guiseppi; P.O. Box 19, Southern Cross; non-payment of rent and no Miners Right.
- Armanasco, Domenic, P.O. Box 19, Southern Cross; non-payment of rent and no Miners Right.
- Kelly, James Henry; P.O. Box 19, Southern Cross; non-payment of rent and no Miners Right.
- Piper, Keith Howard; P.O. Box 19, Southern Cross; non-payment of rent and no Miners Right.
- 1880PP—Carnicelli, Eric Howard; 50 Spica Street, Southern Cross; non-payment of rent.
 - 1897—Couper, Robert Stephen; 26 Blackwall Reach Parade, Bicton; non-payment of rent and no Miners Right.
 - Grahame, John Hamilton; P.O. Box 11, Corrigin; non-payment of rent and no Miners Right.
 - McIntyre, John Nicholas; Kulin; non-payment of rent and no Miners Right. Minigutti, Angelo; Kulin; non-payment of rent and no Miners Right.
 - 1898—Couper, Robert Stephen, 26 Blackwall Reach Parade, Bicton; non-payment of rent and no Miners Right.
 - Grahame, John Hamilton; P.O. Box 11, Corrigin; non-payment of rent and no Miners Right.
 - McIntyre, John Nicholas; Kulin; non-payment of rent and no Miners Right. Minigutti, Angelo; Kulin; non-payment of rent and no Miners Right.
 - 2474—Couper, Robert Stephen; 26 Blackwall Reach Parade, Bicton; non-payment of rent and no Miners Right.
 - Grahame, John Hamilton; P.O. Box 11, Corrigin; non-payment of rent and no Miners Right.
 - McIntyre, John Nicholas; Kulin; nonpayment of rent and no Miners Right. Minigutti, Angelo; Kulin; non-payment of rent and no Miners Right.
 - 2475—Prindiville, Bernard Francis; 8 Stone Street, South Perth; non-payment of rent and no Miners Right.
 - 2476—Prindiville, Bernard Francis; 8 Stone Street, South Perth; non-payment of rent and no Miners Right.
 - 2523—Kinetic Mining Ltd.; c/o Casper & Casper, 524 Hay Street, Perth; non-payment of rent and no Miners Right.
 - 2587—Prindiville, Bernard Francis; 8 Stone Street, South Perth; non-payment of rent and no Miners Right.
 - 2589—Prindiville, Bernard Francis; 8 Stone Street, South Perth; non-payment of rent and no Miners Right.
 - 3153—Williamson, John Bernard; Antares Street, Southern Cross; non-payment of rent and no Miners Right.
 - Morrison, Kimberly John Taylor; 77 Hay Street, Subiaco; non-payment of rent and no Miners Right.
 - Martin, Robert Paul Bernard; 77 Hay Street, Subiaco; non-payment of rent and no Miners Right.
 - Martin, John Joseph; 77 Hay Street, Subiaco; non-payment of rent and no Miners Right.
 - 3159—Williamson, John Bernard; Antares Street, Southern Cross; non-payment of rent and no Miners Right,

- Morrison, Kimberly John Taylor; 77 Hay Street, Subiaco; non-payment of rent and no Miners Right.
- Martin, Robert Paul Bernard; 77 Hay Street, Subiaco; non-payment of rent and no Miners Right.
- Martin, John Joseph; 77 Hay Street, Subiaco; non-payment of rent and no Miners Right.
- 3160—Williamson, John Bernard; Antares Street, Southern Cross; non-payment of rent rent and no Miners Right.
 - Morrison, Kimberly John Taylor; 77 Hay Street, Subiaco; non-payment of rent and no Miners Right.
 - Martin, Robert Paul Bernard; 77 Hay Street, Subiaco; non-payment of rent and no Miners Right.
 - Martin, John Joseph; 77 Hay Street, Subiaco; non-payment of rent and no Miners Right.
- 3161—Williamson, John Bernard; Antares Street, Southern Cross; non-payment of rent and no Miners Right.
 - Morrison, Kimberly John Taylor; 77 Hay Street, Subiaco; non-payment of rent and no Miners Right.
 - Martin, Robert Paul Bernard; 77 Hay Street, Subiaco; non-payment of rent and no Miners Right.
 - Martin, John Joseph; 77 Hay Street, Subiaco; non-payment of rent and no Miners Right.
- 3162—Williamson, John Bernard; Antares Street, Southern Cross; non-payment of rent and no Miners Right.
 - Morrison, Kimberly John Taylor; 77 Hay Street, Subiaco; non-payment of rent and no Miners Right.
 - Martin, Robert Paul Bernard; 77 Hay Street, Subiaco; non-payment of rent and no Miners Right.
 - Martin, John Joseph; 77 Hay Street, Subiaco; non-payment of rent and no Miners Right.
- 3163—Williamson, John Bernard; Antares Street, Southern Cross; non-payment of rent and no Miners Right.
 - Morrison, Kimberly John Taylor; 77 Hay Street, Subiaco; non-payment of rent.
 - Martin, Robert Paul Bernard; 77 Hay Street, Subiaco; non-payment of rent and no Miners Right.
 - Martin, John Joseph; 77 Hay Street, Subiaco; non-payment of rent and no Miners Right.
- 3438—Lenane, Leslie Keith; Bindi Bindi; nonpayment of rent and no Miners Right. Parkin, Frederick; Clarke Street, Bunbury; non-payment of rent and no Miners Right.
 - Lenane, Albert Henry; Bindi Bindi; non-payment of rent and no Miners Right.
- 3439—Lenane, Leslie Keith; Bindi Bindi; nonpayment of rent and no Miners Right. Parkin, Frederick; Clarke Street, Bunbury; non-payment of rent and no Miners Right.
 - Lenane, Albert Henry; Bindi Bindi; non-payment of rent and no Miners Right.
- 3440—Lenane, Leslie Keith; Bindi Bindi; nonpayment of rent and no Miners Right. Parkin, Frederick; Clarke Street, Bunbury; non-payment of rent and no Miners Right.

- Lenane, Albert Henry; Bindi Bindi; non-payment of rent and no Miners Right.
- 3441—Lenane, Leslie Keith; Bindi Bindi; nonpayment of rent and no Miners Right. Parkin, Frederick; Clarke Street, Bunbury; non-payment of rent and no Miners Right.
 - Lenane, Albert Henry; Bindi Bindi; non-payment of rent and no Miners Right.
- 3442—Lenane, Leslie Keith; Bindi Bindi; nonpayment of rent and no Miners Right. Parkin, Frederick; Clarke Street, Bunbury; non-payment of rent and no Miners Right.
 - Lenane, Albert Henry; Bindi Bindi; non-payment of rent and no Miners Right.
- 3443—Lenane, Leslie Keith; Bindi Bindi; nonpayment of rent and no Miners Right. Parkin, Frederick; Clarke Street, Bunbury; non-payment of rent and no Miners Right.
 - Lenane Albert Henry; Bindi Bindi; non-payment of rent and no Miners Right.
- 3480—Williamson, John Bernard; Antares Street, Southern Cross; non-payment of rent and no Miners Right.
 - Morrison, Kimberly John Taylor; 77 Hay Street, Subiaco; non-payment of and no Miners Right.
 - Martin, Robert Paul Bernard; 77 Hay Street, Subiaco; non-payment of rent and no Miners Right.
 - Martin, John Joseph; 77 Hay Street, Subiaco; non-payment of rent and no Miners Right.
- 3481—Williamson, John Bernard; Antares Street, Southern Cross; non-payment of rent and no Miners Right.
 - Morrison, Kimberly John Taylor; 77 Hay Street, Subiaco; non-payment of rent and no Miners Right.
 - Martin, Robert Paul Bernard; 77 Hay Street, Subiaco; non-payment of rent and no Miners Right.
 - Martin, John Joseph; 77 Hay Street, Subiaco; non-payment of rent and no Miners Right.
- 3482—Williamson, John Bernard; Antares Street, Southern Cross; non-payment of rent and no Miners Right.
 - Morrison, Kimberly John Taylor; 77 Hay Street, Subiaco; non-payment of rent and no Miners Right.
 - Martin, Robert Paul Bernard; 77 Hay Street, Subiaco; non-payment of rent and no Miners Right.
 - Martin, John Joseph; 77 Hay Street, Subiaco; non-payment of rent and no Miners Right.
- 77/4040—Endeavour Oil Company N.L.; 232 Victoria Parade, East Melbourne Victoria; nonpayment of rent.
- 77/4046—Birimbah Minerals Pty. Ltd.; P.O. Box 324, Broadway N.S.W.; non-payment of rent and no Miners Right.
- 77/4047—Birimbah Minerals Pty. Ltd.; P.O. Box 324, Broadway N.S.W.; non-payment of rent and no Miners Right.
- 77/4048—Birimbah Minerals Pty. Ltd.; P.O. Box 324, Broadway N.S.W.; non-payment of rent and no Miners Right.

- 77/4049—Birimbah Minerals Pty. Ltd.; P.O. Box 324, Broadway, N.S.W.; non-payment of rent and no Miners Right.
- 77/4050—Birimbah Minerals Pty. Ltd.; P.O. Box 324, Broadway, N.S.W.; non-payment of rent and no Miners Right.
- 77/4051—Birimbah Minerals Pty. Ltd.; P.O. Box 324, Broadway, N.S.W.; non-payment of rent and no Miners Right.
- 77/4052—Birimbah Minerals Pty. Ltd.; P.O. Box 324, Broadway, N.S.W.; non-payment of rent and no Miners Right.
- 77/4053—Birimbah Minerals Pty. Ltd.; P.O. Box 324, Broadway, N.S.W.; non-payment of rent and no Miners Right.
- 77/4054—Birimbah Minerals Pty. Ltd.; P.O. Box 324, Broadway, N.S.W.; non-payment of rent and no Miners Right.
- 77/4055—Birimbah Minerals Pty. Ltd.; P.O. Box 324, Broadway, N.S.W.; non-payment of rent and no Miners Right.
- 77/4056—Birimbah Minerals Pty. Ltd.; P.O. Box 324, Broadway, N.S.W.; non-payment of rent and no Miners Right.
- 77/4057—Birimbah Minerals Pty. Ltd.; P.O. Box 324, Broadway, N.S.W.; non-payment of rent and no Miners Right.
- 77/4071—Southmont Survey Equipment Co. Pty. Ltd.; 334 Rokeby Road, Subiaco, nonpayment of rent and no Miners Right.
 - D.V. Field Pty. Ltd.; 334 Rokeby Road, Subiaco; non-payment of rent and no Miners Right.
- 77/4461—West Quest Exploration Pty. Ltd.; c/-Rankin, Wilson and Burrage, 189 St. George's Terrace, Perth; non-payment of rent and no Miners Right.
- 77/4463—West Quest Exploration Pty. Ltd.; c/-Rankin, Wilson and Burrage, 189 St. George's Terrace, Perth; non-payment of rent and no Miners Right.
- 77/4469—West Quest Exploration Pty. Ltd.; c/-Rankin, Wilson and Burrage, 189 St. George's Terrace, Perth; non-payment of rent and no Miners Right.
- 77/4472—West Quest Exploration Pty. Ltd.; c/-Rankin, Wilson and Burrage, 189 St. George's Terrace, Perth; non-payment of rent and no Miners Right.
- 77/4475—West Quest Exploration Pty. Ltd.; c/-Rankin, Wilson and Burrage, 189 St. George's Terrace, Perth; non-payment of rent and no Miners Right.
- 77/4478—West Quest Exploration Pty. Ltd.; c/-Rankin, Wilson and Burrage, 189 St. George's Terrace, Perth; non-payment of rent and no Miners Right.
- 77/4481—West Quest Exploration Pty. Ltd.; c/-Rankin, Wilson and Burrage, 189 St. George's Terrace, Perth; non-payment of rent and no Miners Right.
- 77/4506—West Quest Exploration Pty. Ltd.; c/-Rankin, Wilson and Burrage, 189 St. George's Terrace, Perth; non-payment of rent and no Miners Right.
- 77/4507—West Quest Exploration Pty. Ltd.; c/-Rankin, Wilson and Burrage, 189 St. George's Terrace, Perth; non-payment of rent and no Miners Right.

- 77/4508—West Quest Exploration Pty. Ltd.; c/-Rankin, Wilson and Burrage, 189 St. George's Terrace, Perth; non-payment of rent and no Miners Right.
- 77/4509—West Quest Exploration Pty. Ltd.; c/-Rankin, Wilson and Burrage, 189 St. George's Terrace, Perth; non-payment of rent and no Miners Right.
- 77/4510—West Quest Exploration Pty. Ltd.; c/-Rankin, Wilson and Burrage, 189 St. George's Terrace, Perth; non-payment of rent and no Miners Right.
- 77/4527—West Quest Exploration Pty. Ltd.; C/-Rankin, Wilson and Burrage, 189 St. George's Terrace, Perth; non-payment of rent and no Miners Right.
- 77/4529—West Quest Exploration Pty. Ltd.; C/-Rankin, Wilson and Burrage, 189 St. George's Terrace, Perth; non-payment of rent and no Miners Right.
- 77/4531—West Quest Exploration Pty. Ltd.; C/-Rankin, Wilson and Burrage, 189 St. George's Terrace, Perth; non-payment of rent and no Miners Right.
- 77/4533—West Quest Exploration Pty. Ltd.; C/-Rankin, Wilson and Burrage, 189 St. George's Terrace, Perth; non-payment of rent and no Miners Right.
- 77/4674—Ivey, Walter Alexander; Bodallin; non-payment of rent and no Miners Right.

 Borona, Lawrence Joseph; Moorine Rock; non-payment of rent and no Miners Right.

 Dickson, Warren Leonard; Spica Street, Southern Cross; non-payment of rent and no Miners Right.
- 77/4798—Amax Exploration (Australia) Inc.; 200 St. George's Terrace, Perth; non-payment of rent.
- 77/4799—Amax Exploration (Australia) Inc.; 200 St. George's Terrace, Perth; non-payment of rent.
- 77/4800—Amax Exploration (Australia) Inc.; 200 St. George's Terrace, Perth; non-payment of rent.
- 77/4801—Amax Exploration (Australia) Inc.; 200 St. George's Terrace, Perth; non-payment of rent.
- 77/4802—Amax Exploration (Australia) Inc.; 200 St. George's Terrace, Perth; non-payment of rent.
- 77/4803—Amax Exploration (Australia) Inc.; 200 St. George's Terrace, Perth; non-payment of rent.
- 77/4804—Amax Exploration (Australia) Inc.; 200 St. George's Terrace, Perth; non-payment of rent.
- 77/4805—Amax Exploration (Australia) Inc.; 200 St. George's Terrace, Perth; non-payment of rent.
- 77/4806—Katanning Holdings Ltd.; 220 St. George's
 Terrace, Perth; non-payment of rent,
 and no Miners Right.
 Krasenstein Margaret Robin: 20 Mel-
 - Krasenstein, Margaret Robin; 20 Melrose Crescent, Mount Lawley; non-payment of rent and no Miners Right.
- 77/4807—Katanning Holdings Ltd.; 220 St. George's Terrace, Perth; non-payment of rent, and no Miners Right. Krasenstein, Margaret Robin; 20 Mel
 - rose Crescent, Mount Lawley; nonpayment of rent and no Miners Right.

- 77/4808—Katanning Holdings Ltd.; 220 St. George's Terrace, Perth; non-payment of rent, and no Miners Right.
 - Krasenstein, Margaret Robin; 20 Melrose Crescent, Mount Lawley; nonpayment of rent and no Miners Right.
- 77/4930—Amax Exploration (Australia) Inc.; 200 St. George's Terrace, Perth; nonpayment of rent.
- 77/4931—Amax Exploration (Australia) Inc.; 200 St. George's Terrace, Perth; nonpayment of rent.
- 77/4932—Amax Exploration (Australia) Inc.; 200 St. George's Terrace, Perth; nonpayment of rent.
- 77/4933—Amax Exploration (Australia) Inc.; 200 St. George's Terrace, Perth; nonpayment of rent.
- 77/4934—Amax Exploration (Australia) Inc.; 200 St. George's Terrace, Perth; nonpayment of rent.
- 77/4935—Amax Exploration (Australia) Inc.; 200 St. George's Terrace, Perth; nonpayment of rent.
- 77/4936—Amax Exploration (Australia) Inc.; 200 St. George's Terrace, Perth; nonpayment of rent.
- 77/4937—Amax Exploration (Australia) Inc.; 200 St. George's Terrace, Perth; nonpayment of rent.
- 77/4938—Amax Exploration (Australia) Inc.; 200 St. George's Terrace, Perth; nonpayment of rent.
- 77/4939—Amax Exploration (Australia) Inc.; 200 St. George's Terrace, Perth; nonpayment of rent.
- 77/4940—Amax Exploration (Australia) Inc.; 200 St. George's Terrace, Perth; nonpayment of rent.
- 77/4941—Amax Exploration (Australia) Inc.; 200 St. George's Terrace, Perth; nonpayment of rent.
- 77/4942—Amax Exploration (Australia) Inc.; 200 St. George's Terrace, Perth; nonpayment of rent.
- 77/4943—Amax Exploration (Australia) Inc.; 200 St. George's Terrace, Perth; nonpayment of rent.
- 77/4944—Amax Exploration (Australia) Inc.; 200 St. George's Terrace, Perth; nonpayment of rent.
- 77/4945—Amax Exploration (Australia) Inc.; 200 St. George's Terrace, Perth; nonpayment of rent.
- 77/4946—Amax Exploration (Australia) Inc.; 200 St. George's Terrace, Perth; nonpayment of rent.
- 77/4947—Amax Exploration (Australia) Inc.; 200 St. George's Terrace, Perth; nonpayment of rent.
- 77/4948—Amax Exploration (Australia) Inc.; 200 St. George's Terrace, Perth; nonpayment of rent.
- 77/4949—Amax Exploration (Australia) Inc.; 200 St. George's Terrace, Perth; nonpayment of rent.
- 77/4950—Amax Exploration (Australia) Inc.; 200 St. George's Terrace, Perth; nonpayment of rent.
- 77/4951—Amax Exploration (Australia) Inc.; 200 St. George's Terrace, Perth; nonpayment of rent.
- 77/4952—Amax Exploration (Australia) Inc.; 200 St. George's Terrace, Perth; nonpayment of rent.
- 77/4987—Amax Exploration (Australia) Inc.; 200 St. George's Terrace, Perth; nonpayment of rent.

- 77/4988—Amax Exploration (Australia) Inc.; 200 St. George's Terrace, Perth; nonpayment of rent.
- 77/4989—Amax Exploration (Australia) Inc.; 200 St. George's Terrace, Perth; nonpayment of rent.
- 77/4990—Amax Exploration (Australia) Inc.; 200 St. George's Terrace, Perth; nonpayment of rent.
- 77/4991—Amax Exploration (Australia) Inc.; 200 St. George's Terrace, Perth; nonpayment of rent.
- 77/4992—Amax Exploration (Australia) Inc.; 200 St. George's Terrace, Perth; nonpayment of rent.
- 77/4993—Amax Exploration (Australia) Inc.; 200 St. George's Terrace, Perth; nonpayment of rent.
- 77/4994—Amax Exploration (Australia) Inc.; 200 St. George's Terrace, Perth; nonpayment of rent.
- 77/4995—Amax Exploration (Australia) Inc.; 200 St. George's Terrace, Perth; nonpayment of rent.
- 77/4996—Amax Exploration (Australia) Inc.; 200 St. George's Terrace, Perth; nonpayment of rent.
- 77/4997—Amax Exploration (Australia) Inc.; 200 St. George's Terrace, Perth; nonpayment of rent.
- 77/4998—Amax Exploration (Australia) Inc.; 200 St. George's Terrace, Perth; nonpayment of rent.
- 77/4999—Amax Exploration (Australia) Inc.; 200 St. George's Terrace, Perth; nonpayment of rent.
- 77/5000—Amax Exploration (Australia) Inc.; 200 St. George's Terrace, Perth; nonpayment of rent.
- 77/5001—Amax Exploration (Australia) Inc.; 200 St. George's Terrace, Perth; nonpayment of rent.
- 77/5002—Amax Exploration (Australia) Inc.; 200 St. George's Terrace, Perth; nonpayment of rent.
- 77/5003—Amax Exploration (Australia) Inc.; 200 St. George's Terrace, Perth; nonpayment of rent.
- 77/5004—Amax Exploration (Australia) Inc.; 200 St. George's Terrace, Perth; nonpayment of rent.
- 77/5005—Amax Exploration (Australia) Inc.; 200 St. George's Terrace, Perth; nonpayment of rent.
- 77/5006—Amax Exploration (Australia) Inc.; 200 St. George's Terrace, Perth; nonpayment of rent.
- 77/5007—Amax Exploration (Australia) Inc.; 200 St. George's Terrace, Perth; nonpayment of rent.
- 77/5008—Amax Exploration (Australia) Inc.; 200 St. George's Terrace, Perth; nonpayment of rent.
- 77/5021—Amax Exploration (Australia) Inc.; 200 St. George's Terrace, Perth; nonpayment of rent.
- 77/5022—Amax Exploration (Australia) Inc.; 200 St. George's Terrace, Perth; nonpayment of rent.
- 77/5023—Amax Exploration (Australia) Inc.; 200 St. George's Terrace, Perth; nonpayment of rent.
- 77/5024—Amax Exploration (Australia) Inc.; 200 St. George's Terrace, Perth; nonpayment of rent.
- 77/5025—Amax Exploration (Australia) Inc.; 200 St. George's Terrace, Perth; nonpayment of rent.

- 77/5026—Amax Exploration (Australia) Inc.; 200 St. George's Terrace, Perth; nonpayment of rent.
- 77/5043—Amax Exploration (Australia) Inc.; 200 St. George's Terrace, Perth; nonpayment of rent.
- 77/5044—Amax Exploration (Australia) Inc.; 200 St. George's Terrace, Perth; nonpayment of rent.
- 77/5045—Amax Exploration (Australia) Inc.; 200 St. George's Terrace, Perth; nonpayment of rent.
- 77/5046—Amax Exploration (Australia) Inc.; 200 St. George's Terrace, Perth; nonpayment of rent.
- 77/5047—Amax Exploration (Australia) Inc.; 200 St. George's Terrace, Perth; nonpayment of rent.
- 77/5048—Amax Exploration (Australia) Inc.; 200 St. George's Terrace, Perth; nonpayment of rent.
- 77/5049—Amax Exploration (Australia) Inc.; 200 St. George's Terrace, Perth; nonpayment of rent.
- 77/5056—Spargos Exploration N.L.; P.O. Box 427, Kalgoorlie; non-payment of rent.
- 77/5076—Amax Exploration (Australia) Inc.; 200 St. George's Terrace, Perth; nonpayment of rent.
- 77/5077—Berven, Robert James, 23 Riverview Street, South Perth; non-payment of rent and no Miners Right.
- 77/5090—Amax Exploration (Australia) Inc.; 200 St. George's Terrace, Perth; nonpayment of rent.
- 77/5091—Amax Exploration (Australia) Inc.; 200 St. George's Terrace, Perth; nonpayment of rent.
- 77/5092—Amax Exploration (Australia) Inc.; 200 St. George's Terrace, Perth; nonpayment of rent.
- 77/5093—Amax Exploration (Australia) Inc.; 200 St. George's Terrace, Perth; nonpayment of rent.
- 77/5094—Amax Exploration (Australia) Inc.; 200 St. George's Terrace, Perth; nonpayment of rent.
- 77/5101—Amax Exploration (Australia) Inc.; 200 St. George's Terrace, Perth; nonpayment of rent.
- 77/5102—Amax Exploration (Australia) Inc.; 200 St. George's Terrace, Perth; nonpayment of rent.
- 77/5103—Amax Exploration (Australia) Inc.; 200 St. George's Terrace, Perth; nonpayment of rent.
- 77/5104—Amax Exploration (Australia) Inc.; 200 St. George's Terrace, Perth; nonpayment of rent.
- 77/5105—Amax Exploration (Australia) Inc.; 200 St. George's Terrace, Perth; nonpayment of rent.
- 77/5106—Amax Exploration (Australia) Inc.; 200 St. George's Terrace, Perth; nonpayment of rent.
- 77/5107—Amax Exploration (Australia) Inc.; 200 St. George's Terrace, Perth; nonpayment of rent.
- 77/5109—Amax Exploration (Australia) Inc.; 200 St. George's Terrace, Perth; nonpayment of rent.
- 77/5110—Amax Exploration (Australia) Inc.; 200 St. George's Terrace, Perth; nonpayment of rent.
- 77/5112—Amax Exploration (Australia) Inc.; 200 St. George's Terrace, Perth; nonpayment of rent.

- 77/5121—Amax Exploration (Australia) Inc.; 200 St. George's Terrace, Perth; nonpayment of rent.
- 77/5122—Amax Exploration (Australia) Inc.; 200 St. George's Terrace, Perth; nonpayment of rent.
- 77/5123—Amax Exploration (Australia) Inc.; 200 St. George's Terrace, Perth; nonpayment of rent.
- 77/5126—Miller, Joseph Laurence; Marvel Loch; non-payment of rent and no Miners Right.
- 77/5127—Burnett, Kaye Elizabeth; 68 Railway Parade, Bassendean; non-payment of rent and no Miners Right.
- 77/5128—Burnett, Kaye Elizabeth; 68 Railway Parade, Bassendean; non-payment of rent and no Miners Right.
- 77/5129—Burnett, Kaye Elizabeth; 68 Railway Parade, Bassendean; non-payment of rent and no Miners Right.
- 77/5130—Burnett, Kaye Elizabeth; 68 Railway Parade, Bassendean; non-payment of rent and no Miners Right.
- 77/5131—Burnett, Kaye Elizabeth; 68 Railway Parade, Bassendean; non-payment of rent and no Miners Right.
- 77/5133—Burnett, Kaye Elizabeth; 68 Railway Parade, Bassendean; non-payment of rent and no Miners Right.
- 77/5134—Burnett, Kaye Elizabeth; 68 Railway Parade, Bassendean; non-payment of rent and no Miners Right.
- 77/5135—Burnett, Kaye Elizabeth; 68 Railway Parade, Bassendean; non-payment of rent and no Miners Right.
- 77/5136—Burnett, Kaye Elizabeth; 68 Railway Parade, Bassendean; non-payment of rent and no Miners Right.
- 77/5137—Burnett, Kaye Elizabeth; 68 Railway Parade, Bassendean; non-payment of rent and no Miners Right.
- 77/5138—Burnett, Kaye Elizabeth; 68 Railway Parade, Bassendean; non-payment of rent and no Miners Right.
- 77/5139—Burnett, Kaye Elizabeth; 68 Railway Parade, Bassendean; non-payment of rent and no Miners Right.
- 77/5140—Burnett, Kaye Elizabeth; 68 Railway Parade, Bassendean; non-payment of rent and no Miners Right.
- 77/5141—Burnett, Kaye Elizabeth; 68 Railway Parade, Bassendean; non-payment of rent and no Miners Right.
- 77/5142—Burnett, Kaye Elizabeth; 68 Railway Parade, Bassendean; non-payment of rent and no Miners Right.
- 77/5143—Burnett, Kaye Elizabeth; 68 Railway Parade, Bassendean; non-payment of rent and no Miners Right.
- 77/5144—Couper Robert Stephen; P.O. Box 118, Kulin; non-payment of rent and no Miners Right.
 - Grahame, John Hamilton; P.O. Box 118, Kulin; non-payment of rent and no Miners Right.
 - McIntyre, John Nicholas; P.O. Box 118, Kulin; non-payment of rent and no Miners Right.
- 77/5145—Jones, Wayne Richard; Suite 15, 6th Floor, 196 Adelaide Terrace, Perth; non-payment of rent.
- 77/5146—Jones, Wayne Richard; Suite 15, 6th Floor, 196 Adelaide Terrace, Perth; non-payment of rent.
- 77/5147—Jones, Wayne Richard; Suite 15, 6th Floor, 196 Adelaide Terrace, Perth; non-payment of rent.

- 77/5148—Jones, Wayne Richard; Suite 15, 6th Floor, 196 Adelaide Terrace, Perth; non-payment of rent.
- 77/5149—Jones, Wayne Richard; Suite 15, 6th Floor, 196 Adelaide Terrace, Perth; non-payment of rent.
- 77/5150—Jones, Wayne Richard; Suite 15. 6th Floor, 196 Adelaide Terrace, Perth; non-payment of rent.
- 77/5151—Jones, Wayne Richard; Suite 15, 6th Floor, 196 Adelaide Terrace, Perth; non-payment of rent.
- 77/5152—Jones, Wayne Richard; Suite 15. 6th Floor, 196 Adelaide Terrace, Perth; non-payment of rent.
- 77/5153—Jones, Wayne Richard; Suite 15, 6th Floor, 196 Adelaide Terrace, Perth; non-payment of rent.
- 77/5154—Jones, Wayne Richard; Suite 15, 6th Floor, 196 Adelaide Terrace, Perth; non-payment of rent.
- 77/5155—Jones, Wayne Richard; Suite 15, 6th Floor, 196 Adelaide Terrace, Perth; non-payment of rent.
- 77/5156—Jones, Wayne Richard; Suite 15, 6th Floor, 196 Adelaide Terrace, Perth; non-payment of rent.
- 77/5157—Jones, Wayne Richard; Suite 15, 6th Floor, 196 Adelaide Terrace, Perth; non-payment of rent.
- 77/5158—Jones, Wayne Richard; Suite 15, 6th Floor, 196 Adelaide Terrace, Perth; non-payment of rent.
- 77/5159—Jones, Wayne Richard; Suite 15, 6th Floor, 196 Adelaide Terrace, Perth; non-payment of rent.
- 77/5160—Jones, Wayne Richard; Suite 15, 6th Floor, 196 Adelaide Terrace, Perth; non-payment of rent.
- 77/5161—Jones, Wayne Richard; Suite 15, 6th Floor, 196 Adelaide Terrace, Perth; non-payment of rent.
- 77/5162—Jones, Wayne Richard; Suite 15, 6th Floor, 196 Adelaide Terrace, Perth; non-payment of rent.
- 77/5163—Jones, Wayne Richard; Suite 15, 6th Floor, 196 Adelaide Terrace, Perth; non-payment of rent.
- 77/5164—Jones, Wayne Richard; Suite 15, 6th Floor, 196 Adelaide Terrace, Perth; non-payment of rent.
- 77/5165—Jones, Wayne Richard; Suite 15. 6th Floor, 196 Adelaide Terrace, Perth; non-payment of rent.
- 77/5166—Jones, Wayne Richard; Suite 15, 6th Floor, 196 Adelaide Terrace, Perth; non-payment of rent.
- 77/5167—Jones, Wayne Richard; Suite 15, 6th Floor, 196 Adelaide Terrace, Perth; non-payment of rent.
- 77/5168—Jones, Wayne Richard; Suite 15, 6th Floor, 196 Adelaide Terrace, Perth; non-payment of rent.
- 77/5169—Jones, Wayne Richard; Suite 15, 6th Floor, 196 Adelaide Terrace, Perth; non-payment of rent.
- 77/5170—Jones, Wayne Richard; Suite 15, 6th Floor, 196 Adelaide Terrace, Perth; non-payment of rent.
- 77/5171—Jones, Wayne Richard; Suite 15, 6th Floor, 196 Adelaide Terrace, Perth; non-payment of rent.
- 77/5172—Jones, Wayne Richard; Suite 15, 6th Floor, 196 Adelaide Terrace, Perth; non-payment of rent.
- 77/5173—Jones, Wayne Richard; Suite 15, 6th Floor, 196 Adelaide Terrace, Perth; non-payment of rent.
- 77/5174—Jones, Wayne Richard; Suite 15, 6th Floor, 196 Adelaide Terrace, Perth; non-payment of rent.

- 77/5175—Jones, Wayne Richard; Suite 15, 6th Floor, 196 Adelaide Terrace, Perth; non-payment of rent.
- 77/5176—Jones, Wayne Richard; Suite 15, 6th Floor, 196 Adelaide Terrace, Perth; non-payment of rent.
- 77/5177—Jones, Wayne Richard; Suite 15, 6th Floor, 196 Adelaide Terrace, Perth; non-payment of rent.
- 77/5178—Jones, Wayne Richard; Suite 15, 6th Floor, 196 Adelaide Terrace, Perth; non-payment of rent.
- 77/5179—Jones, Wayne Richard; Suite 15, 6th Floor, 196 Adelaide Terrace, Perth; non-payment of rent.
- 77/5180—Jones, Wayne Richard; Suite 15, 6th Floor, 196 Adelaide Terrace, Perth; non-payment of rent.
- 77/5181—Jones, Wayne Richard; Suite 15, 6th Floor, 196 Adelaide Terrace, Perth; non-payment of rent.
- 77/5182—Jones, Wayne Richard; Suite 15, 6th Floor, 196 Adelaide Terrace, Perth; non-payment of rent.
- 77/5183—Jones, Wayne Richard; Suite 15, 6th Floor, 196 Adelaide Terrace, Perth; non-payment of rent.
- 77/5184—Jones, Wayne Richard; Suite 15, 6th Floor, 196 Adelaide Terrace, Perth; non-payment of rent.
- 77/5185—Jones, Wayne Richard; Suite 15, 6th Floor, 196 Adelaide Terrace, Perth; non-payment of rent.
- 77/5186—Jones, Wayne Richard; Suite 15, 6th Floor, 196 Adelaide Terrace, Perth; non-payment of rent.
- 77/5187—Jones, Wayne Richard; Suite 15, 6th Floor, 196 Adelaide Terrace, Perth; non-payment of rent.
- 77/5188—Jones, Wayne Richard; Suite 15, 6th Floor, 196 Adelaide Terrace, Perth; non-payment of rent.
- 77/5189—Jones, Wayne Richard; Suite 15, 6th Floor, 196 Adelaide Terrace, Perth; non-payment of rent.
- 77/5190—Jones, Wayne Richard; Suite 15, 6th Floor, 196 Adelaide Terrace, Perth; non-payment of rent.
- 77/5191—Jones, Wayne Richard; Suite 15, 6th Floor, 196 Adelaide Terrace, Perth; non-payment of rent.
- 77/5192—Jones, Wayne Richard; Suite 15, 6th Floor, 196 Adelaide Terrace, Perth; non-payment of rent.
- 77/5193—Jones, Wayne Richard; Suite 15, 6th Floor, 196 Adelaide Terrace, Perth; non-payment of rent.
- 77/5194—Jones, Wayne Richard; Suite 15, 6th Floor, 196 Adelaide Terrace, Perth; non-payment of rent.
- 77/5195—Jones, Wayne Richard; Suite 15, 6th Floor, 196 Adelaide Terrace, Perth; non-payment of rent.
- 77/5196—Jones, Wayne Richard; Suite 15, 6th Floor, 196 Adelaide Terrace, Perth; non-payment of rent.
- 77/5197—Jones, Wayne Richard; Suite 15, 6th Floor, 196 Adelaide Terrace, Perth; non-payment of rent.
- 77/5198—Jones, Wayne Richard; Suite 15, 6th Floor, 196 Adelaide Terrace, Perth; non-payment of rent.
- 77/5199—Jones, Wayne Richard, Suite 15, 6th Floor, 196 Adelaide Terrace, Perth; non-payment of rent.
- 77/5200—Jones, Wayne Richard; Suite 15, 6th Floor, 196 Adelaide Terrace, Perth; non-payment of rent.
- 77/5201—Jones, Wayne Richard; Suite 15, 6th Floor, 196 Adelaide Terrace, Perth; non-payment of rent.
- 77/5202—Jones, Wayne Richard; Suite 15, 6th Floor, 196 Adelaide Terrace, Perth; non-payment of rent.

- 77/5203—Jones, Wayne Richard; Suite 15, 6th Floor, 196 Adelaide Terrace, Perth; non-payment of rent.
- 77/5204—Jones, Wayne Richard; Suite 15, 6th Floor, 196 Adelaide Terrace, Perth; non-payment of rent.
- 77/5244—Amoco Minerals Australia Company; 5 Mill Street, Perth; non-payment of rent and no Miners Right.
- 77/5247—Amoco Minerals Australia Company; 5 Mill Street, Perth; non-payment of rent and no Miners Right.
- 77/5248—Amoco Minerals Australia Company; 5 Mill Street, Perth; non-payment of rent and no Miners Right.
- 77/5251—Amoco Minerals Australia Company; 5 Mill Street, Perth; non-payment of rent and no Miners Right.
- 77/5252—Amoco Minerals Australia Company; 5 Mill Street, Perth; non-payment of rent and no Miners Right.
- 77/5253—Amoco Minerals Australia Company; 5 Mill Street, Perth; non-payment of rent and no Miners Right.
- 77/5254—Amoco Minerals Australia Company; 5 Mill Street. Perth; non-payment of rent and no Miners Right.
- 77/5255—Amoco Minerals Australia Company; 5 Mill Street, Perth; non-payment of rent and no Miners Right.
- 77/5258—Amoco Minerals Australia Company; 5 Mill Street, Perth; non-payment of rent and no Miners Right.
- 77/5259—Amoco Minerals Australia Company; 5 Mill Street, Perth; non-payment of rent and no Miners Right.
- 77/5260—Amoco Minerals Australia Company; 5 Mill Street, Perth; non-payment of rent and no Miners Right.
- 77/5261—Amoco Minerals Australia Company; 5 Mill Street, Perth; non-payment of rent and no Miners Right.
- 77/5262—Amoco Minerals Australia Company; 5 Mill Street, Perth; non-payment of rent and no Miners Right.
- 77/5263—Amoco Minerals Australia Company; 5 Mill Street, Perth; non-payment of rent and no Miners Right.
- 77/5265—Amoco Minerals Australia Company; 5 Mill Street, Perth; non-payment of rent and no Miners Right.
- 77/5266—Amoco Minerals Australia Company; 5 Mill Street, Perth; non-payment of rent and no Miners Right.
- 77/5267—Amoco Minerals Australia Company; 5 Mill Street, Perth; non-payment of rent and no Miners Right.
- 77/5268—Amoco Minerals Australia Company; 5 Mill Street, Perth; non-payment of rent and no Miners Right.
- 77/5269—Amoco Minerals Australia Company; 5 Mill Street, Perth; non-payment of rent and no Miners Right.
- 77/5270—Amoco Minerals Australia Company; 5 Mill Street, Perth; non-payment of rent and no Miners Right.
- 77/5271—Amoco Minerals Australia Company; 5 Mill Street, Perth; non-payment of rent and no Miners Right.
- 77/5272—Amoco Minerals Australia Company; 5 Mill Street, Perth; non-payment of rent and no Miners Right.
- 77/5273—Amoco Minerals Australia Company; 5 Mill Street, Perth; non-payment of rent and no Miners Right.
- 77/5274—Amoco Minerals Australia Company; 5 Mill Street, Perth; non-payment of rent and no Miners Right.
- 77/5275—Amoco Minerals Australia Company; 5 Mill Street, Perth; non-payment of rent and no Miners Right.
- 77/5276—Amoco Minerals Australia Company; 5 Mill Street, Perth; non-payment of rent and no Miners Right.

- 77/5277—Amoco Minerals Australia Company; 5 Mill Street, Perth; non-payment of rent and no Miners Right.
- 77/5278—Amoco Minerals Australia Company; 5 Mill Street, Perth; non-payment of rent and no Miners Right.
- 77/5279—Amoco Minerals Australia Company; 5 Mill Street, Perth; non-payment of rent and no Miners Right.
- 77/5280—Amoco Minerals Australia Company; 5 Mill Street, Perth; non-payment of rent and no Miners Right.
- 77/5281—Amoco Minerals Australia Company; 5 Mill Street, Perth; non-payment of rent and no Miners Right.
- 77/5282—Amoco Minerals Australia Company; 5 Mill Street, Perth; non-payment of rent and no Miners Right.
- 77/5283—Amoco Minerals Australia Company; 5 Mill Street, Perth; non-payment of rent and no Miners Right.
- 77/5284—Amoco Minerals Australia Company; 5 Mill Street, Perth; non-payment of rent and no Miners Right.
- 77/5285—Amoco Minerals Australia Company; 5 Mill Street, Perth; non-payment of rent and no Miners Right.
- 77/5286—Amoco Minerals Australia Company; 5 Mill Street, Perth; non-payment of rent and no Miners Right.
- 77/5287—Amoco Minerals Australia Company; 5 Mill Street, Perth; non-payment of rent and no Miners Right.
- 77/5288—Amoco Minerals Australia Company; 5 Mill Street, Perth; non-payment of rent and no Miners Right.
- 77/5289—Amoco Minerals Australia Company; 5 Mill Street, Perth; non-payment of rent and no Miners Right.
- 77/5290—Amoco Minerals Australia Company; 5 Mill Street, Perth; non-payment of rent and no Miners Right.
- 77/5291—Amoco Minerals Australia Company; 5 Mill Street, Perth; non-payment of rent and no Miners Right.
- 77/5293—Amoco Minerals Australia Company; 5 Mill Street, Perth; non-payment of rent and no Miners Right.
- 77/5294—Amoco Minerals Australia Company; 5 Mill Street, Perth; non-payment of rent and no Miners Right.
- 77/5295—Amoco Minerals Australia Company; 5 Mill Street, Perth; non-payment of rent and no Miners Right.
- 77/5296—Amoco Minerals Australia Company; 5 Mill Street, Perth; non-payment of rent and no Miners Right.
- 77/5297—Amoco Minerals Australia Company; 5 Mill Street, Perth; non-payment of rent and no Miners Right.
- 77/5298—Amoco Minerals Australia Company; 5 Mill Street, Perth; non-payment of rent and no Miners Right.
- 77/5299—Amoco Minerals Australia Company; 5 Mill Street, Perth; non-payment of rent and no Miners Right.
- 77/5300—Amoco Minerals Australia Company; 5 Mill Street, Perth; non-payment of rent and no Miners Right.
- 77/5301—Amoco Minerals Australia Company; 5 Mill Street, Perth; non-payment of rent and no Miners Right.
- 77/5302—Amoco Minerals Australia Company; 5 Mill Street, Perth; non-payment of rent and no Miners Right.
- 77/5303—Amoco Minerals Australia Company; 5 Mill Street, Perth; non-payment of rent and no Miners Right.
- 77/5304—Amoco Minerals Australia Company; 5 Mill Street, Perth; non-payment of rent and no Miners Right.
- 77/5305—Amoco Minerals Australia Company; 5 Mill Street, Perth; non-payment of rent and no Miners Right.

- 77/5330—Jones, Wayne Richard; Suite 15, 6th Floor, 196 Adelaide Terrace, Perth; non-payment of rent.
- 77/5331—Jones, Wayne Richard; Suite 15, 6th Floor, 196 Adelaide Terrace, Perth; non-payment of rent.
- 77/5332—Jones, Wayne Richard; Suite 15, 6th Floor, 196 Adelaide Terrace, Perth; non-payment of rent.
- 77/5333—Jones, Wayne Richard; Suite 15, 6th Floor, 196 Adelaide Terrace, Perth; non-payment of rent.
- 77/5334—Jones, Wayne Richard; Suite 15, 6th Floor, 196 Adelaide Terrace, Perth; non-payment of rent.
- 77/5335—Jones, Wayne Richard; Suite 15, 6th Floor, 196 Adelaide Terrace, Perth; non-payment of rent.
- 77/5336—Jones, Wayne Richard; Suite 15, 6th Floor, 196 Adelaide Terrace, Perth; non-payment of rent.
- 77/5337—Jones, Wayne Richard; Suite 15, 6th Floor, 196 Adelaide Terrace, Perth; non-payment of rent.
- 77/5338—Jones, Wayne Richard; Suite 15, 6th Floor, 196 Adelaide Terrace, Perth; non-payment of rent.
- 77/5339—Jones, Wayne Richard; Suite 15, 6th Floor, 196 Adelaide Terrace, Perth; non-payment of rent.
- 77/5340—Jones, Wayne Richard; Suite 15, 6th Floor, 196 Adelaide Terrace, Perth; non-payment of rent.
- 77/5341—Jones, Wayne Richard; Suite 15, 6th Floor, 196 Adelaide Terrace, Perth; non-payment of rent.
- 77/5342—Jones, Wayne Richard; Suite 15, 6th Floor, 196 Adelaide Terrace, Perth; non-payment of rent.
- 77/5343—Jones, Wayne Richard; Suite 15, 6th Floor, 196 Adelaide Terrace, Perth; non-payment of rent.
- 77/5344—Jones, Wayne Richard; Suite 15, 6th Floor, 196 Adelaide Terrace, Perth; non-payment of rent.
- 77/5345—Jones, Wayne Richard; Suite 15, 6th Floor, 196 Adelaide Terrace, Perth; non-payment of rent.
- 77/5346—Jones, Wayne Richard; Suite 15, 6th Floor, 196 Adelaide Terrace, Perth; non-payment of rent.
- 77/5347—Jones, Wayne Richard; Suite 15, 6th Floor, 196 Adelaide Terrace, Perth; non-payment of rent.
- 77/5348—Jones, Wayne Richard; Suite 15, 6th Floor, 196 Adelaide Terrace, Perth; non-payment of rent.
- 77/5349—Jones, Wayne Richard; Suite 15, 6th Floor, 196 Adelaide Terrace, Perth; non-payment of rent.
- 77/5350—Jones, Wayne Richard; Suite 15, 6th Floor, 196 Adelaide Terrace, Perth; non-payment of rent.
- 77/5351—Jones, Wayne Richard; Suite 15, 6th Floor, 196 Adelaide Terrace, Perth; nonpayment of rent.
- 77/5367—Jones, Wayne Richard; Suite 15, 6th Floor, 196 Adelaide Terrace, Perth; nonpayment of rent.
- 77/5371—Jones, Wayne Richard; Suite 15, 6th Floor, 196 Adelaide Terrace, Perth; nonpayment of rent.
- 77/5372—Jones, Wayne Richard; Suite 15, 6th Floor, 196 Adelaide Terrace, Perth; nonpayment of rent.
- 77/5373—Jones, Wayne Richard; Suite 15, 6th Floor, 196 Adelaide Terrace, Perth; nonpayment of rent.
- 77/5374—Jones, Wayne Richard; Suite 15, 6th Floor, 196 Adelaide Terrace, Perth; nonpayment of rent.
- 77/5375—Jones, Wayne Richard; Suite 15,6th Floor, 196 Adelaide Terrace, Perth; nonpayment of rent.

- 77/5377—Jones, Wayne Richard; Suite 15, 6th Floor, 196 Adelaide Terrace, Perth; nonpayment of rent.
- 77/5378—Jones, Wayne Richard; Suite 15, 6th Floor, 196 Adelaide Terrace, Perth; nonpayment of rent.
- 77/5379—Jones, Wayne Richard; Suite 15,6th Floor, 196 Adelaide Terrace, Perth; nonpayment of rent.
- 77/5380—Jones, Wayne Richard; Suite 15, 6th Floor, 196 Adelaide Terrace, Perth; nonpayment of rent.
- 77/5381—Jones, Wayne Richard; Suite 15, 6th Floor, 196 Adelaide Terrace, Perth; nonpayment of rent.
- 77/5382—Jones, Wayne Richard; Suite 15,6th Floor, 196 Adelaide Terrace, Perth; nonpayment of rent.
- 77/5383—Jones, Wayne Richard; Suite 15, 6th Floor, 196 Adelaide Terrace, Perth; nonpayment of rent.
- 77/5384—Jones, Wayne Richard; Suite 15, 6th Floor, 196 Adelaide Terrace, Perth; nonpayment of rent.
- 77/5385—Jones, Wayne Richard; Suite 15, 6th Floor, 196 Adelaide Terrace, Perth; nonpayment of rent.
- 77/5386—Jones, Wayne Richard; Suite 15, 6th Floor, 196 Adelaide Terrace, Perth; nonpayment of rent.
- 77/5393—Jones, Wayne Richard; Suite 15, 6th Floor, 196 Adelaide Terrace, Perth; nonpayment of rent.
- 77/5397—Jones, Wayne Richard; Suite 15, 6th Floor, 196 Adelaide Terrace, Perth; nonpayment of rent.
- 77/5398—Jones, Wayne Richard; Suite 15, 6th Floor, 196 Adelaide Terrace, Perth; nonpayment of rent.
- 77/5400—Jones, Wayne Richard; Suite 15, 6th Floor, 196 Adelaide Terrace, Perth; nonpayment of rent.
- 77/5401—Jones, Wayne Richard; Suite 15, 6th Floor, 196 Adelaide Terrace, Perth; nonpayment of rent.
- 77/5404—Jones, Wayne Richard; Suite 15, 6th Floor, 196 Adelaide Terrace, Perth; nonpayment of rent.
- 77/5484—Jones, Wayne Richard; Suite 15, 6th Floor, 196 Adelaide Terrace, Perth; nonpayment of rent.
- 77/5550—Costeo, Katinka; 4 Clancy Way, Thornlie; non-payment of rent and no Miners Right.
 - Costeo, Yanna; 4 Clancy Way, Thornlie; non-payment of rent and no Miners Right.
 - Costeo, Florence; 4 Clancy Way, Thornlie; non-payment of rent and no Miners Right.
 - Lovatt, Lorraine Dawn; 4 Clancy Way, Thornlie; non-payment of rent and no Miners Right.
- 77/5570—Tenneco Australia Inc.; 11th Floor, 505 St. Kilda Road, Melbourne Victoria; non-payment of rent and no Miners Right.
- 77/5571—Tenneco Australia Inc.; 11th Floor, 505 St. Kilda Road, Melbourne, Victoria; non-payment of rent and no Miners Right.
- 77/5575—Tenneco Australia Inc.; 11th Floor, 505 St. Kilda Road, Melbourne, Victoria; non-payment of rent and no Miners Right.
- 77/5577—Tenneco Australia Inc.; 11th Floor, 505 St. Kilda Road, Melbourne, Victoria; non-payment of rent and no Miners Right.
- 77/5578—Tenneco Australia Inc.; 11th Floor, 505 St. Kilda Road, Melbourne, Victoria; non-payment of rent and no Miners Right.

- 77/5675—Tenneco Australia Inc.; 11th Floor, 505 St. Kilda Road, Melbourne, Victoria; non-payment of rent and no Miners Right.
- 77/5687—Tenneco Australia Inc.; 11th Floor, 505 St. Kilda Road, Melbourne, Victoria; non-payment of rent and no Miners Right.
- 77/5688—Tenneco Australia Inc.; 11th Floor, 505 St. Kilda Road, Melbourne, Victoria; non-payment of rent and no Miners Right.
- 77/5689—Tenneco Australia Inc.; 11th Floor, 505 St. Kilda Road, Melbourne, Victoria; non-payment of rent and no Miners Right.
- 77/5690—Tenneco Australia Inc.; 11th Floor, 505 St. Kilda Road, Melbourne, Victoria; non-payment of rent and no Miners Right.
- 77/5700—Tenneco Australia Inc.; 11th Floor, 505 St. Kilda Road, Melbourne, Victoria; non-payment of rent and no Miners Right.
- 77/5701—Tenneco Australia Inc.; 11th Floor, 505 St. Kilda Road, Melbourne, Victoria; non-payment of rent and no Miners Right.
- 77/5702—Tenneco Australia Inc.; 11th Floor, 505 St. Kilda Road, Melbourne, Victoria; non-payment of rent and no Miners Right.
- 77/5703—Tenneco Australia Inc.; 11th Floor, 505 St. Kilda Road, Melbourne, Victoria; non-payment of rent and no Miners Right.
- 77/5704—Tenneco Australia Inc.; 11th Floor, 505 St. Kilda Road, Melbourne, Victoria; non-payment of rent and no Miners Right.
- 77/5709—Tenneco Australia Inc.; 11th Floor, 505 St. Kilda Road, Melbourne, Victoria; non-payment of rent and no Miners Right.
- 77/5715—Tenneco Australia Inc.; 11th Floor, 505 St. Kilda Road, Melbourne, Victoria; non-payment of rent and no Miners Right.
- 77/5716—Tenneco Australia Inc.; 11th Floor, 505 St. Kilda Road, Melbourne, Victoria; non-payment of rent and no Miners Right.
- 77/5717—Tenneco Australia Inc.; 11th Floor, 505 St. Kilda Road, Melbourne, Victoria; non-payment of rent and no Miners Right.
- 77/5718—Tenneco Australia Inc.; 11th Floor, 505 St. Kilda Road, Melbourne, Victoria; non-payment of rent and no Miners Right.
- 77/5719—Tenneco Australia Inc.; 11th Floor, 505 St. Kilda Road, Melbourne, Victoria; non-payment of rent and no Miners Right.
- 77/5720—Tenneco Australia Inc.; 11th Floor, 505 St. Kilda Road, Melbourne, Victoria; non-payment of rent and no Miners Right.
- 77/5728—Tenneco Australia Inc.; 11the Floor, 505 St. Kilda Road, Melbourne, Victoria; non-payment of rent and no Miners Right.
- 77/5738—Amax Exploration (Australia) Inc.; 200 St. George's Terrace, Perth; nonment of rent.
- 77/5741—Tenneco Australia Inc.; 11th Floor, 505 St. Kilda Road, Melbourne, Victoria; non-payment of rent and no Miners Right.
- 77/5744—Amax Exploration (Australia) Inc.; 200 St. George's Terrace, Perth; nonpayment of rent.

- 77/5745—Amax Exploration (Australia) Inc.; 200 St. George's Terrace, Perth; nonpayment of rent.
- 77/5746—Amax Exploration (Australia) Inc.; 200 St. George's Terrace, Perth; nonpayment of rent.
- 77/5750—Amax Exploration (Australia) Inc.; 200 St. George's Terrace, Perth; nonpayment of rent.
- 77/5831—Otter Exploration N.L.; Suite 15, 6th Floor, 196 Adelaide Terrace, Perth; non-payment of rent and no Miners Right.
 - Jones, Wayne Richard; Suite 15, 6th Floor, 196 Adelaide Terrace, Perth; non-payment of rent.
- 77/5832—Otter Exploration N.L.; Suite 15, 6th Floor, 196 Adelaide Terrace, Perth; non-payment of rent and no Miners Right.
 - Jones, Wayne Richard; Suite 15, 6th Floor, 196 Adelaide Terrace, Perth; non-payment of rent.
- 77/5833—Otter Exploration N.L.; Suite 15, 6th Floor, 196 Adelaide Terrace, Perth; non-payment of rent and no Miners Right.
 - Jones, Wayne Richard; Suite 15, 6th Floor, 196 Adelaide Terrace, Perth; non-payment of rent.
- 77/5834—Otter Exploration N.L.; Suite 15, 6th Floor, 196 Adelaide Terrace, Perth; non-payment of rent and no Miners Right.
 - Jones, Wayne Richard; Suite 15, 6th Floor, 196 Adelaide Terrace, Perth; non-payment of rent.
- 77/5846—Loncar, Anthony Mathew; 23 Broderick Street, Karrinyup; non-payment of rent and no Miners Right.
- 77/5847—Loncar, Anthony Mathew; 23 Broderick Street, Karrinyup; non-payment of rent and no Miners Right.
- 77/5859—Podgorski, John, P.O. Box 242, Merredin; non-payment of rent.
 - Roads, Terrance Ernest; P.O. Box 242, Merredin; non-payment of rent.
 - Fogarty, Robert Douglas; P.O. Box 242, Merredin; non-payment of rent.
- 77/5864—International Nickel Australia Limited; 1205 Hay Street, West Perth; nonpayment of rent.
- 77/5865—International Nickel Australia Limited; 1205 Hay Street, West Perth; nonpayment of rent.
- 77/5866—International Nickel Australia Limited; 1205 Hay Street, West Perth; nonpayment of rent.
- 77/5867—International Nickel Australia Limited; 1205 Hay Street, West Perth; nonpayment of rent.
- 77/5868—International Nickel Australia Limited; 1205 Hay Street, West Perth; nonpayment of rent.
- 77/5869—International Nickel Australia Limited; 1205 Hay Street, West Perth; nonpayment of rent.
- 77/5870—International Nickel Australia Limited; 1205 Hay Street, West Perth; nonpayment of rent.

Quarrying Areas.

- 6—Charcoal Iron & Steel Industry Board of Management; Wundowie; non-payment of rent.
- 8—Good, Colin Gordon; Bullfinch; non-payment of rent.

Garden Areas.

42—Pringle, Thomas Milne; Bullfinch; non-payment of rent.

Residence Areas.

1124—Panizza, Pasqualino; Marvel Loch; no Miners Right.

MINING ACT, 1904. (Regulation 180.)

Warden's Office, Carnarvon, 18th April, 1975.

TAKE notice that it is the intention of the Warden of the Goldfield or Mineral Field mentioned hereunder, on the date mentioned, to issue out of the Warden's Court an order authorising the cancellation of registration of the undermentioned Mining Tenements in accordance with Regulation 180 of the Mining Act, 1904. An order may issue in the absence of the registered holder, but should he desire to object to such order he must, before the date mentioned, lodge at the Warden's Office an objection containing the grounds of such objection, and, on the date mentioned, the Warden will proceed to hear and determine the same, in accordance with the evidence then submitted.

P. M. BUCK, Warden.

To be heard at the Warden's Court, Carnarvon on Friday, the 8th day of August, 1975.

No.; Name of Registered Holder; Address; Reason for Cancellation.

ASHBURTON GOLDFIELD.

Mineral Claims.

- 54—Camp, Frederick John; 15 Forrest Street, Geraldton; non-payment of rent.
- 67—Range Mines Pty. Ltd.; C/- Jododex Australia Pty. Ltd.; 1205 Hay Street, West Perth; non-payment of rent.
 Atkinson, David James; 15 Forrest Street,

Geraldton; non-payment of rent.

- 86—Brindal, Allen Edmund; 47 Searle Road, Applecross; non-payment of rent.
- 104—Kinetic Mining Ltd.; 524 Hay Street, Perth; non-payment of rent.
- 109—Watson, Kingsley Lincoln; C/- Aerial Surveys Pty. Ltd.; P.O. Box 15, Wembley; non-payment of rent.
- 114—Donnelly, Maxine Aillen; C/- P.O. Carnarvon; non-payment of rent.
 Tonkin, Ian Arthur; C/- P.O. Carnarvon; non-payment of rent.
- 149—Lorne, Norman; 114 Hill Street, Meekatharra; non-payment of rent.
- 164—Andrews, Maurie Jeffrey; Morawa; non-payment of rent.
 Sermon, Geoffrey Herbert; Morawa; non-payment of rent.
- 165—Camp, Stanley George; 15 Forrest Street, Geraldton; non-payment of rent. Shepheard, Leonard Wisely; 15 Forrest Street, Geraldton; non-payment of rent. Camp, Frederick John; 15 Forrest Street, Geraldton; non-payment of rent.
- 218—Strong, Aubrey Peta; C/- P.O. Carnarvon; non-payment of rent.
- 248—Rose, William; P.O. Box 163, Carnarvon; non-payment of rent.
- 320—Soklich, Franc;
 326 Kenwick Road, Maddington;
 non-payment of rent.
 Hazlett, James Edward;
 326 Kenwick Road, Maddington;
 non-payment of rent.
- 321—Soklich, Franc;
 326 Kenwick Road, Maddington;
 non-payment of rent.
 Hazlett, James Edward;
 326 Kenwick Road, Maddington;
 non-payment of rent
- 577—Atkinson, David James; 15 Forrest Street, Geraldton; non-payment of rent.
 - Camp, Frederick John; 15 Forrest Street, Geraldton; non-payment of rent.
 - Camp, Stanley George; 15 Forrest Street, Geraldton; non-payment of rent.
 - Shepheard, Leonard Wisely; Shepheards Hotel, Geraldton; non-payment of rent.

- 694—Money, Glenn Griffen Venn; C/- Lyndon Station via Carnarvon; non-payment of rent.
 - Cullen, Peter Francis Matthew; C/- Lyndon Station via Carnarvon; non-payment of rent.
 - D'Arcy, Norman Timothy Lavellen; C/-Lyndon Station via Carnarvon; nonpayment of rent.
- 695—Money, Glenn Griffen Venn; C/- Lyndon Station via Carnarvon; non-payment of rent.
 - Cullen, Peter Francis Matthew; C/- Lyndon Station via Carnarvon; non-payment of rent.
 - D'Arcy, Norman Timothy Lavellen; C/-Lyndon Station via Carnarvon; nonpayment of rent.
- 822—Clark, Edwin William; Box 6, Ravensthorpe; non-payment of rent.
- 823—Clark, Edwin William; Box 6, Ravensthorpe; non-payment of rent.
- 03/912—Evangelisti, Rento; 360 Fitzgerald Street, North Perth; non-payment of rent. Sabbadini, Gianfranco; 360 Fitzgerald Street, North Perth; non-payment of rent.
 - Sabbadini, Rolando; 360 Fitzgerald Street, North Perth; non-payment of rent.
 - Sabbadini, Remo; 360 Fitzgerald Street, North Perth; non-payment of rent. Slabey, Julius; 360 Fitzgerald Street, North Perth; non-payment of rent.
- 08/913—Evangelisti, Rento; 360 Fitzgerald Street, North Perth; non-payment of rent. Sabbadini, Gianfranco; 360 Fitzgerald Street, North Perth; non-payment of
 - Sabbadini, Rolando; 360 Fitzgerald Street, North Perth; non-payment of rent.
 - Sabbadini, Remo; 360 Fitzgerald Street, North Perth; non-payment of rent. Slabey, Julius; 360 Fitzgerald Street, North Perth; non-payment of rent.
- 08/1244—S.E.L.F. Mining Pty. Ltd.; 360 Fitzgerald Street, North Perth; non-payment of rent.
- 08/1275—Higgins, Timothy Smiddy; 15 Wingate Avenue, Hazelmere; non-payment of rent.
- 08/1289—Kinetic Mining Ltd.; 8th Floor, 2 St. George's Terrace, Perth; non-payment of rent.
- 08/1290—Kinetic Mining Ltd.; 8th Floor, 2 St. George's Terrace, Perth; non-payment of rent.
- 08/1292—Kinetic Mining Ltd.; 8th Floor, 2 St. George's Terrace, Perth; non-payment of rent.
- 08/1293—Kinetic Mining Ltd.; 8th Floor, 2 St. George's Terrace, Perth; non-payment of rent.
- 08/1294—Kinetic Mining Ltd.; 8th Floor, 2 St. George's Terrace, Perth; non-payment of rent.
- 08/1349—Evangelisti, Renato; 360 Fitzgerald Street, North Perth; non-payment of rent
 - Sabbadini, Rolando; 360 Fitzgerald Street, North Perth; non-payment of rent. Sabbadini, Gianfranco; 360 Fitzgerald Street, North Perth; non-payment of rent.
 - Sabbadini, Remo; 360 Fitzgerald Street, North Perth; non-payment of rent.
- 08/1606—Hazlett, James Edward; 326 Kenwick Road, Maddington; non-payment of rent. Soklich, Franc: 326 Kenwick Road, Mad-
 - Soklich, Franc; 326 Kenwick Road, Maddington; non-payment of rent.
- 08/1615—Tonkin, Arthur Ian; c/o P.O. Onslow; non-payment of rent.
 Hover, Calvin William; P.O. Box 39, Onslow; non-payment of rent.

- 08/1616—Mazza, James Dino; Laverton; non-payment of rent. Shephard, Leonard Wesley; Geraldton; non-payment of rent.
- 08/1617—Mazza, James Dino; Laverton; non-payment of rent. Shephard, Leonard Wesley; Geraldton; non-payment of rent.
- 08/1618—Hazlett, James Edward; 326 Kenwick Road; Maddington; non-payment of rent. Soklich, Franc; 326 Kenwick Road, Maddington; non-payment of rent.
- 08/1620—Hazlett, James Edward; 326 Kenwick Road, Maddington; non-payment of rent. Soklich, Franc; 326 Kenwick Road, Maddington; non-payment of rent.
- 08/1621—Hazlett, James Edward; 326 Kenwick Road; Maddington; non-payment of rent. Soklich, Franc; 326 Kenwick Road, Maddington; non-payment of rent.
- 08/1622—Hazlett, James Edward; 326 Kenwick Road; Maddington; non-payment of rent. Soklich, Franc; 326 Kenwick Road, Maddington; non-payment of rent.
- 08/1623—Hazlett, James Edward; 326 Kenwick Road; Maddington; non-payment of rent. Soklich, Franc; 326 Kenwick Road, Maddington; non-payment of rent.
- 08/1624—Hazlett, James Edward; 326 Kenwick Road; Maddington; non-payment of rent. Soklich, Franc; 326 Kenwick Road, Maddington; non-payment of rent.
- 08/1625—Hazlett, James Edward; 326 Kenwick Road; Maddington; non-payment of rent. Soklich, Franc; 326 Kenwick Road, Maddington; non-payment of rent.
- 08/1626—Hazlett, James Edward; 326 Kenwick Road; Maddington; non-payment of rent. Soklich, Franc; 326 Kenwick Road, Maddington; non-payment of rent.
- 08/1627—Hazlett, James Edward; 326 Kenwick Road; Maddington; non-payment of rent. Soklich, Franc; 326 Kenwick Road, Maddington; non-payment of rent.
- 08/1628—Hazlett, James Edward; 326 Kenwick Road; Maddington; non-payment of rent. Soklich, Franc; 326 Kenwick Road, Maddington; non-payment of rent.
- 08/1629—Hazlett, James Edward; 326 Kenwick Road; Maddington; non-payment of rent. Soklich, Franc; 326 Kenwick Road, Maddington; non-payment of rent.
- 08/1630—Hazlett, James Edward; 326 Kenwick Road; Maddington; non-payment of rent. Soklich, Franc; 326 Kenwick Road, Maddington; non-payment of rent.
- 08/1631—Hazlett, James Edward; 326 Kenwick Road; Maddington; non-payment of rent. Soklich, Franc; 326 Kenwick Road, Maddington; non-payment of rent.
- 08/1632—Hazlett, James Edward; 326 Kenwick Road; Maddington; non-payment of rent. Soklich, Franc; 326 Kenwick Road, Maddington; non-payment of rent.
- 08/1633—Hazlett, James Edward; 326 Kenwick Road; Maddington; non-payment of rent. Soklich, Franc; 326 Kenwick Road, Maddington; non-payment of rent.

- 08/1634—Hazlett, James Edward; 326 Kenwick Road; Maddington; non-payment of rent.
 - Soklich, Franc; 326 Kenwick Road, Maddington; non-payment of rent.
- 08/1635—Hazlett, James Edward; 326 Kenwick Road; Maddington; non-payment of rent. Soklich, Franc; 326 Kenwick Road, Mad-
- dington; non-payment of rent.
 08/1636—Hazlett, James Edward; 326 Kenwick
 Road; Maddington; non-payment of
 rent.
 - Soklich, Franc; 326 Kenwick Road, Maddington; non-payment of rent.
- 08/1637—Hazlett, James Edward; 326 Kenwick Road; Maddington; non-payment of rent. Soklich, Franc; 326 Kenwick Road, Maddington; non-payment of rent.
- 08/1638—Hazlett, James Edward; 326 Kenwick Road, Maddington; non-payment of rent. Soklich, Franc; 326 Kenwick Road, Maddington; non-payment of rent.
- 08/1639—Hazlett, James Edward; 326 Kenwick Road, Maddington; non-payment of rent. Soklich, Franc; 326 Kenwick Road, Maddington; non-payment of rent.
- 08/1640—Hazlett, James Edward; 326 Kenwick Road, Maddington; non-payment of rent. Soklich, Franc; 326 Kenwick Road, Maddington; non-payment of rent.
- 08/1713—Piper, Keith Howard; 196 Heytesbury Road, Subiaco; non-payment of rent.
- 08/1714—Piper, Keith Howard; 196 Heytesbury Road, Subiaco; non-payment of rent.
- 08/1715—Piper, Keith Howard; 196 Heytesbury Road, Subiaco; non-payment of rent.
- 08/1749—Leonora Nickel N. L.; 2 Railway Parade, Burwood N.S.W.; non-payment of rent.
- 08/1750—Leonora Nickel N. L.; 2 Railway Parade, Burwood N.S.W.; non-payment of rent.
- 08/1751—Leonora Nickel N. L.; 2 Railway Parade, Burwood N.S.W.; non-payment of rent.
- 08/1752—Leonora Nickel N. L.; 2 Railway Parade, Burwood N.S.W.; non-payment of rent.
- 08/1759—Kinetic Mining Ltd.; 8th Floor, 2 St. George's Terrace, Perth; non-payment of rent.
- 08/1769—Hazlett, James Edward; 326 Kenwick Road, Maddington; non-payment of rent. Soklich, Franc; 326 Kenwick Road, Maddington; non payment of rent.
- 08/1770—Hazlett, James Edward; 326 Kenwick Road, Maddington; non-payment of rent. Soklich, Franc; 326 Kenwick Road, Maddington; non-payment of rent.
- 08/1771—Hazlett, James Edward, 326 Kenwick Road, Maddington; non-payment of rent. Soklich, Franc; 326 Kenwick Road, Maddington; non-payment of rent.
- 08/1790—Hover, Calvin William; P.O. Box 39, Onslow; non-payment of rent. Tonkin, Arthur Ian; C/- P.O., Onslow; non-payment of rent.
- 08/1791—Hover, Calvin William; P.O. Box 39, Onslow; non-payment of rent. Tonkin, Arthur Ian; C/- P.O., Onslow; non-payment of rent.
- 08/1792—Hover, Calvin William; P.O. Box 39, Onslow; non-payment of rent. Tonkin, Arthur Ian; C/- P.O., Onslow; non-payment of rent.
- 08/1793—Hover, Calvin William, P.O. Box 39, Onslow, non-payment of rent. Tonkin, Arthur Ian; C/- P.O., Onslow; non-payment of rent.
- 08/1876—Hawkstone Minerals Limited; 10 William Street, Perth; non-payment of rent.
- 08/1877—Hawkstone Minerals Limited; 10 William Street, Perth; non-payment of rent.
- 08/1878—Hawkstone Minerals Limited, 10 William Street, Perth; non-payment of rent.

- 08/1879—Hawkstone Minerals Limited, 10 William Street, Perth; non-payment of rent.
- 08/1895—Hover, Calvin William; P.O. Box 39, Onslow; non-payment of rent. Tonkin, Arthur Ian; C/- P.O., Onslow; non-payment of rent.
- 08/1896—Hover, Calvin William; P.O. Box 39, Onslow; non-payment of rent. Tonkin, Arthur Ian; C/- P.O., Onslow; non-payment of rent.
- 08/1897—Katanning Holdings Ltd.; 220 St. George's Terrace, Perth; non-payment of rent.
- 08/1955—Hover, Calvin William; P.O. Box 39, Onslow; non-payment of rent.
- 08/1956—Donnelly, Bernard; 127 Morrell Court, Carnarvon; non-payment of rent. Baker, Herbert John; 127 Morrell Court, Carnarvon; non-payment of rent.
- 08/1957—Donnelly, Bernard; 127 Morrell Court, Carnarvon; non-payment of rent. Baker, Herbert John; 127 Morrell Court, Carnarvon; non-payment of rent.
- 08/1958—Donnelly, Bernard; 127 Morrell Court, Carnarvon; non-payment of rent. Baker, Herbert John; 127 Morrell Court, Carnarvon; non-payment of rent.
- 08/1986—Aquitaine Australia Minerals Pty. Ltd.; 145 Elizabeth Street, Brisbane Queensland; non-payment of rent.
- 08/2044—Aquitaine Australia Minerals Pty. Ltd.; 145 Elizabeth Street, Brisbane Queensland; non-payment of rent.
- 08/2091—Tonkin, Arthur Ian; C/- P.O., Onslow; non-payment of rent. Hover, Calvin William; P.O. Box 39, Onslow; non-payment of rent.
- 08/2114—Onslow Minerals Pty. Ltd.; C/- D. M. Westlake & Assoc. Unit 4, 94 Hay Street, Subiaco; non-payment of rent.
- 08/2115—Onslow Minerals Pty. Ltd.; C/- D. M. Westlake & Assoc. Unit 4, 94 Hay Street, Subiaco; non-payment of rent.
- 08/2116—Kinetic Mining Ltd.; 4th Floor, 524 Hay Street, Perth; non-payment of rent.
- 08/2225—Kinetic Mining Ltd.; 4th Floor, 524 Hay Street, Perth; non-payment of rent.
- 08/2246—Sabbadini, Remo; 360 Fitzgerald Street,
 North Perth; non-payment of rent.
 Evangelisti, Renato; 360 Fitzgerald
 Street, North Perth; non-payment of
 rent.
 Sabbadini, Rolando; 360 Fitzgerald Street,
 - North Perth; non-payment of rent.
- 08/2271—Afmeco Pty. Ltd.; 147 Ward Street, North Adelaide, S.A.; non-payment of rent.
- 08/2272—Afmeco Pty. Ltd.; 147 Ward Street, North Adelaide, S.A.; non-payment of rent.
- 08/2273—Afmeco Pty. Ltd.; 147 Ward Street, North Adelaide, S.A.; non-payment of rent.
- 08/2274—Afmeco Pty. Ltd.; 147 Ward Street, North Adelaide, S.A.; non-payment of rent.
- 08/2275—Afmeco Pty. Ltd.; 147 Ward Street, North Adelaide, S.A.; non-payment of rent.
- 08/2276—Afmeco Pty. Ltd.; 147 Ward Street, North Adelaide, S.A.; non-payment of rent.
- 08/2277—Afmeco Pty. Ltd.; 147 Ward Street, North Adelaide, S.A.; non-payment of rent.
- 08/2278—Afmeco Pty. Ltd.; 147 Ward Street, North Adelaide, S.A.; non-payment of rent.
- 08/2279—Afmeco Pty. Ltd.; 147 Ward Street, North Adelaide, S.A.; non-payment of rent.
- 08/2280—Afmeco Pty. Ltd.; 147 Ward Street, North Adelaide, S.A.; non-payment of rent.

- 08/2281—Afmeco Pty. Ltd.; 147 Ward Street, North Adelaide, S.A.; non-payment of rent.
- 08/2282—Afmeco Pty. Ltd.; 147 Ward Street, North Adelaide, S.A.; non-payment of rent.
- 08/2283—Afmeco Pty. Ltd.; 147 Ward Street, North Adelaide, S.A.; non-payment of rent.
- 08/2284—Afmeco Pty. Ltd.; 147 Ward Street, North Adelaide, S.A.; non-payment of rent.
- 08/2285—Afmeco Pty. Ltd.; 147 Ward Street, North Adelaide, S.A.; non-payment of rent.
- 08/2286—Afmeco Pty. Ltd.; 147 Ward Street, North Adelaide, S.A.; non-payment of rent.
- 08/2287—Afmeco Pty. Ltd.; 147 Ward Street, North Adelaide, S.A.; non-payment of rent.
- 08/2289—Afmeco Pty. Ltd.; 147 Ward Street, North Adelaide, S.A.; non-payment of rent.
- 08/2290—Afmeco Pty. Ltd.; 147 Ward Street, North Adelaide, S.A.; non-payment of rent.
- 08/2312—Sabbadini, Rolando; 360 Fitzgerald Street, North Perth; non-payment of rent. Sabbadini, Remo; 360 Fitzgerald Street, North Perth; non-payment of rent. Evangelisti, Renato; 360 Fitzgerald Street, North Perth; non-payment of rent.

GASCOYNE GOLDFIELD.

Mineral Claims.

- 26—Hester, Gerald Wallace; 13 Orr Street, Carnarvon; non-payment of rent. Hester, Malcolm Phillip; 13 Orr Street, Carnarvon; non-payment of rent. Hester, William Lance; 13 Orr Street, Carnarvon; non-payment of rent. Hester, Edna Constance; 13 Orr Street, Carnarvon; non-payment of rent.
- 27—Hester, Gerald Wallace; 13 Orr Street, Carnarvon; non-payment of rent. Hester, Malcolm Phillip; 13 Orr Street, Carnarvon; non-payment of rent. Hester, Annie Enid Mary; 13 Orr Street, Carnarvon; non-payment of rent.
- 66—Cooper, Ronald Ernest; P.O. Box 34, Carnarvon; non-payment of rent.
- 67—Dorey, Gordon Thomas; P. O. Box 34, Carnarvon; non-payment of rent.
- 68—Poland, William Charles; P.O. Box 34, Carnaryon; non-payment of rent.
- 86—Andrews, Maurice Jeffrey; 33 Main Street, Meekatharra; non-payment of rent. Mouritz, Keith Dudley; 33 Main Street, Meekatharra; non-payment of rent.
- Meekatharra; non-payment of rent. 125—Nickel Mines Limited; 38 Boundary
- Street, Kalgoorlie; non-payment of rent. 126—Nickel Mines Limited; 38 Boundary
- Street, Kalgoorlie; non-payment of rent. 127—Nickel Mines Limited; 38 Boundary
- Street, Kalgoorlie; non-payment of rent.
- 135—Nickel Mines Limited; 38 Boundary Street, Kalgoorlie; non-payment of rent.
- 136—Nickel Mines Limited; 38 Boundary Street, Kalgoorlie; non-payment of rent.
- 137—Nickel Mines Limited; 38 Boundary Street, Kalgoorlie; non-payment of rent.
- 138—Nickel Mines Limited; 38 Boundary Street, Kalgoorlie; non-payment of rent.
- 282—Sturgeon, Victor Samuel; Lot 652 Consols Road, Meekatharra; non-payment of rent.
- 283—Burrows, Anthony Graeme; Lot 652 Consols Road, Meekatharra; non-payment of rent.

- 313—Bright, Frank Allan; 304 Henley Beach Road, Underdale, S.A.; non-payment of rent.
 - Bright, Thelma Jean; 304 Henley Beach Road, Underdale, S.A.; non-payment of rent.
 - Neal, Christine; 304 Henley Beach Road, Underdale, S.A.; non-payment of rent.
- 314—Bright, Frank Allan; 304 Henley Beach Road, Underdale, S.A.; non-payment of
 - Bright, Thelma Jean; 304 Henley Beach Road, Underdale, S.A.; non-payment of rent.
 - Neal, Christine; 304 Henley Beach Road, Underdale, S.A.; non-payment of rent.
- 315—Bright, Frank Allan; 304 Henley Beach Road, Underdale S.A.; non-payment of rent.
 - Bright, Thelma Jean; 304 Henley Beach Road, Underdale S.A.; non-payment of rent.
 - Neal, Christine; 304 Henley Beach Road, Underdale, S.A.; non-payment of rent.
- 316—Bright, Frank Allan; 304 Henley Beach Road, Underdale S.A.; non-payment of
 - Bright, Thelma Jean; 304 Henley Beach Road, Underdale S.A.; non-payment of rent.
 - Neal, Christine; 304 Henley Beach Road, Underdale, S.A.; non-payment of rent.
- 536-Linton, John; C/- Nickel Mines Ltd., Box 345, Kalgoorlie; non-payment of rent. Cotton, Gordon William; C/- Nickel Mines Ltd., Box 345, Kalgoorlie; non-payment of rent.
 - Spicer, William John; C/- Nickel Mines Ltd., Box 345, Kalgoorlie; non-payment of rent.
- 537-Linton, John; C/- Nickel Mines Ltd., Box
 - 345, Kalgoorlie; non-payment of rent. Cotton, Gordon William; C/- Nickel Mines Ltd., Box 345, Kalgoorlie; non-payment of rent.
 - Spicer, William John; C/- Nickel Mines Ltd., Box 345, Kalgoorlie; non-payment of rent.
- 538—Linton, John; C/- Nickel Mines Ltd., Box 345, Kalgoorlie; non-payment of rent. Cotton, Gordon William; C/- Nickel Mines Ltd., Box 345, Kalgoorlie; non-payment of rent.
 - Spicer, William John; C/- Nickel Mines Ltd., Box 345, Kalgoorlie; non-payment of rent.
- 539—Hollandia Explorations Pty. Ltd.; 304 Henley Beach Road, Underdale S.A.; non-payment of rent.
- 543—Hollandia Explorations Pty. Ltd.; 304 Henley Beach Road, Underdale S.A.; non-payment of rent.
- 575-Linton, John; C/- Nickel Mines Ltd. Box 345, Kalgoorlie; non-payment of rent.
 - Cotton, Gordon William; C/- Nickel Mines Ltd., Box 345, Kalgoorie; non-payment of rent.
 - Spicer, William John; C/- Nickel Mines Ltd., Box 345, Kalgoorlie; non-payment of rent.
- 576—Linton, John; C/- Nickel Mines Ltd. Box 345, Kalgoorlie; non-payment of rent.
 - Cotton, Gordon William; C/- Nickel Mines Ltd., Box 345, Kalgoorie; non-payment
 - of rent.

 Spicer, William John; C/- Nickel Mines Ltd., Box 345, Kalgoorlie; non-payment of rent.
- 577—Linton, John; C/- Nickel Mines Ltd., Box 345, Kalgoorlie; non-payment of rent.
 - Cotton, Gordon William; C/- Nickel Mines Ltd., Box 345, Kalgoorlie; non-payment of rent.
 - Spicer, William John; C/- Nickel Mines Ltd., Box 345, Kalgoorlie; non-payment of rent.

- 578—Linton, John; C/- Nickel Mines Ltd., Box 345, Kalgoorlie; non-payment of rent
 - Cotton, Gordon William; C/- Nickel Mines Ltd., Box 345, Kalgoorlie; non-payment
 - of rent. Spicer, William John; C/- Nickel Mines Ltd., Box 345, Kalgoorlie; non-payment of rent.
- 09/748-Elizov, Laro; 23 Beresford Road, Rosebay N.S.W.; non-payment of rent.
- 09/749—Elizov, Laro; 23 Beresford Road, Rosebay N.S.W.; non-payment of rent.
- 09/750—Elizov, Laro; 23 Beresford Road, Rosebay N.S.W.; non-payment of rent.
- Elizov, Laro; 23 Beresford Road, Rosebay N.S.W.; non-payment of rent. 09/751 -
- Elizov, Laro; 23 Beresford Road, Rosebay N.S.W.; non-payment of rent. 09/752 -
- Elizov, Laro; 23 Beresford Road, Rosebay N.S.W.; non-payment of rent. 09/753-
- 09/790—Nickel Mines Limited; 38 Boundary Street, Kalgoorlie; non-payment of rent.
- 09/968—McDonald, Allan Patrick; Mangaroon
 - Station; non-payment of rent, Munns, Ernest Arthur; Mangaroon Sta-tion; non-payment of rent.
- 09/1209-Hester, Lynette Kay; 13 Orr Street, Carnarvon; non-payment of rent.
- 09/1283-Nickel Mines Limited; 38 Boundary Street, Kalgoorlie; non-payment of rent.
- 09/1284—Nickel Mines Limited; 38 Boundary Street, Kalgoorlie; non-payment of rent.
- 09/1285-Nickel Mines Limited; 38 Boundary Street, Kalgoorlie; non-payment of rent.
- 09/1286—Nickel Mines Limited; 38 Boundary
- Street, Kalgoorlie; non-payment of rent. 09/1287—Nickel Mines Limited; 38 Boundary
- Street, Kalgoorlie; non-payment of rent. 09/1288--Nickel Mines Limited; 38 Boundary
- Street, Kalgoorlie; non-payment of rent. 09/1289—Nickel Mines Limited; 38 Boundary Street, Kalgoorlie; non-payment of rent.
- 09/1290—Nickel Mines Limited; 38 Boundary
- Street, Kalgoorlie; non-payment of rent. 09/1291-Nickel Mines Limited; 38 Boundary Street, Kalgoorlie; non-payment of rent.
- 09/1292-Nickel Mines Limited; 38 Boundary Street, Kalgoorlie; non-payment of rent.
- 09/1293-Nickel Mines Limited; 38 Boundary
- Street, Kalgoorlie; non-payment of rent. 09/1294—Nickel Mines Limited; 38 Boundary
- Street, Kalgoorlie; non-payment of rent. 09/1295-Nickel Mines Limited; 38 Boundary
- Street, Kalgoorlie; non-payment of rent. 09/1296—Nickel Mines Limited; 38 Boundary
- Street, Kalgoorlie; non-payment of rent. 09/1297—Nickel Mines Limited: 38 Boundary
- Street, Kalgoorlie; non-payment of rent. 09/1298-Nickel Mines Limited; 38 Boundary
- Street, Kalgoorlie; non-payment of rent. 09/1347—Nickel Mines Limited; 38 Boundary
- Street, Kalgoorlie; non-payment of rent. 09/1348-Nickel Mines Limited; 38 Boundary
- Street, Kalgoorlie; non-payment of rent. 09/1349-Nickel Mines Limited; 38 Boundary
- Street, Kalgoorlie; non-payment of rent. 09/1350-Nickel Mines Limited; 38 Boundary
- Street, Kalgoorlie; non-payment of rent. 09/1351—Nickel Mines Limited; 38 Boundary
- Street, Kalgoorlie; non-payment of rent. 09/1367-Nickel Mines Limited: 38 Boundary
- Street, Kalgoorlie; non-payment of rent. 09/1384—Nickel Mines Limited; 38 Boundary
- Street, Kalgoorlie; non-payment of rent. 09/1421-Nickel Mines Limited; 38 Boundary
- Street, Kalgoorlie; non-payment of rent. 09/1422-Nickel Mines Limited; 38 Boundary
- Street, Kalgoorlie; non-payment of rent. 09/1423—Nickel Mines Limited; 38 Boundary Street, Kalgoorlie; non-payment of rent.
- 09/1425—Nickel Mines Limited; 38 Boundary Street, Kalgoorlie; non-payment of rent.

- 09/1433-Nickel Mines Limited; 38 Boundary Street, Kalgoorlie; non-payment of rent.
- 09/1434—Nickel Mines Limited; 38 Boundary Street, Kalgoorlie; non-payment of rent.
- 09/1440—Nickel Mines Limited; 38 Boundary Street, Kalgoorlie; non-payment of rent.
- 09/1441—Nickel Mines Limited; 38 Boundary Street, Kalgoorlie; non-payment of rent.
- 09/1442-Nickel Mines Limited; 38 Boundary Street, Kalgoorlie; non-payment of rent.
- 09/1444—Evangelisti, Renato; 360 Fitzgerald Street, North Perth; non-payment of
 - Sabbadini, Giafranco; 360 Fitzgerald Street, North Perth; non-payment of rent.
 - Sabbadini, Remo; 360 Fitzgerald Street,
 - North Perth; non-payment of rent. Sabbadini, Rolando; 360 Fitzgerald Street, North Perth; non-payment of rent.
 - Teede, Bruce; North West Coast Highway, Carnarvon; non-payment of rent. Edney Jnr., James; North West Coast, Highway, Carnarvon; non-payment of rent.
- 09/1445—Evangelisti, Renato; 360 Fitzgerald Street, North Perth; non-payment of rent.
 - Sabbadini, Giafranco; 360 Fitzgerald Street, North Perth; non-payment of
 - Sabbadini, Remo; 360 Fitzgerald Street,
 - North Perth; non-payment of rent. Sabbadini, Rolando; 360 Fitzgerald Street, North Perth; non-payment of rent.
 - Teede, Bruce; North West Coast Highway, Carnarvon; non-payment of rent.
 - Edney Jnr., James; North West Coast Highway, Carnarvon; non-payment of
- 09/1447—Evangelisti, Renato; 360 Fitzgerald Street, North Perth; non-payment of rent.
 - Sabbadini, Giafranco; 360 Fitzgerald Street, North Perth; non-payment of
 - Sabbadini, Remo; 360 Fitzgerald Street, North Perth; non-payment of rent. Sabbadini, Rolando; 360 Fitzgerald Street, North Perth; non-payment of
 - rent. Teede, Bruce; North West Coast High-
 - way, Carnarvon; non-payment of rent. Edney Jnr., James; North West Coast Highway, Carnarvon; non-payment of
- 09/1463—Aquitaine Australia Minerals Pty. Ltd.; 145 Elizabeth Street, Brisbane Qld.; non-payment of rent.
- 09/1468—Aquitaine Australia Minerals Pty. Ltd.; 145 Elizabeth Street, Brisbane Qld.; non-payment of rent.
- 09/1469—Aquitaine Australia Minerals Pty. Ltd.; 145 Elizabeth Street, Brisbane Qld.; non-payment of rent.
- 09/1470—Aquitaine Australia Minerals Pty. Ltd.; 145 Elizabeth Street, Brisbane Qld.; non-payment of rent.
- 09/1471—Aquitaine Australia Minerals Pty. Ltd.; 145 Elizabeth Street, Brisbane Qld.; non-payment of rent.
- 09/1472—Aquitaine Australia Minerals Pty. Ltd.; 145 Elizabeth Street, Brisbane Qld.; non-payment of rent.
- 09/1473—Aquitaine Australia Minerals Pty. Ltd.; 145 Elizabeth Street, Brisbane Qld.; non-payment of rent.
- 09/1474-Aquitaine Australia Minerals Pty. Ltd.; 145 Elizabeth Street, Brisbane Qld.; non-payment of rent.
- 09/1475—Aquitaine Australia Minerals Pty. Ltd.; 145 Elizabeth Street, Brisbane Qld.; non-payment of rent.

- 09/1476—Aquitaine Australia Minerals Pty. Ltd.; 145 Elizabeth Street, Brisbane Qld.; non-payment of rent.
- Aquitaine Australia Minerals Pty. Ltd.; 09/1477-145 Elizabeth Street, Brisbane Qld.; non-payment of rent.
- 09/1478—Aquitaine Australia Minerals Pty. Ltd.; 145 Elizabeth Street, Brisbane Qld.; non-payment of rent.
- 09/1503—Aquitaine Australia Minerals Pty. Ltd.; 145 Elizabeth Street, Brisbane Qld.; non-payment of rent.
- 09/1504—Aquitaine Australia Minerals Pty. Ltd.; 145 Elizabeth Street, Brisbane Qld.; non-payment of rent.
- 09/1505—Aquitaine Australia Minerals Pty. Ltd.; 145 Elizabeth Street, Brisbane Qld.; non-payment of rent.
- 09/1509—Aquitaine Australia Minerals Pty. Ltd.; 145 Elizabeth Street, Brisbane Qld.; non-payment of rent.
- 09/1510—Aquitaine Australia Minerals Pty. Ltd.; 145 Elizabeth Street, Brisbane, Qld.; non-payment of rent.
- 09/1511—Aquitaine Australia Minerals Pty. Ltd.; 145 Elizabeth Street, Brisbane. Qld.: non-payment of rent.
- 09/1512—Aquitaine Australia Minerals Pty. Ltd.; 145 Elizabeth Street, Brisbane, Qld.; non-payment of rent.
- 09/1513—Aquitaine Australia Minerals Pty. Ltd.; 145 Elizabeth Street, Brisbane, Qld.; non-payment of rent.
- 09/1514—Aquitaine Australia Minerals Pty. Ltd.; 145 Elizabeth Street, Brisbane, Qld.; non-payment of rent.
- 09/1515—Aquitaine Australia Minerals Pty. Ltd.; 145 Elizabeth Street, Brisbane, Qld.; non-payment of rent.
- 09/1516—Aquitaine Australia Minerals Pty. Ltd.; 145 Elizabeth Street, Brisbane, Qld.; non-payment of rent.
- 09/1517—Aquitaine Australia Minerals Pty. Ltd.; 145 Elizabeth Street, Brisbane, Qld.; non-payment of rent.
- 09/1518—Aquitaine Australia Minerals Pty. Ltd.; 145 Elizabeth Street, Brisbane, Qld.; non-payment of rent.
- 09/1519—Aquitaine Australia Minerals Pty. Ltd.; 145 Elizabeth Street, Brisbane, Qld.; non-payment of rent.
- 09/1520—Aquitaine Australia Minerals Pty. Ltd.; 145 Elizabeth Street, Brisbane, Qld.; non-payment of rent.
- 09/1559—Aquitaine Australia Minerals Pty. Ltd.; 145 Elizabeth Street, Brisbane, Qld.; non-payment of rent.
- 09/1560—Carpentaria Exploration Company Pty. Ltd.; 140 Colin Street, West Perth; non-payment of rent.
 - Nevill, Aloysius Charles; Yalbra Station, Carnarvon; non-payment of rent.
 - Finlay, Henry Richard; 202 2nd Street, Wonthella; non-payment of rent. McCarthy, Edward George; 44 Tain Street, Applecross; non-payment of rent.
- 09/1561—Carpentaria Exploration Company Pty. Ltd.; 140 Colin Street, West Perth; non-payment of rent.
 - non-payment of rent.
 Nevill, Aloysius Charles; Yalbra Station,
 Carnarvon; non-payment of rent.
 Finlay, Henry Richard; 202 2nd Street,
 Wonthella; non-payment of rent.
 McCarthy, Edward George; 44 Tain
 Street, Applecross; non-payment of rent.
- 09/1562—Carpentaria Exploration Company Pty. Ltd.; 140 Colin Street, West Perth; non-payment of rent. Nevill, Aloysius Charles; Yalbra Station,
 - Carnaryon; non-payment of rent. Finlay, Henry Richard; 202 2nd Street,
 - Wonthella; non-payment of rent. McCarthy, Edward George; 44 Tain Street, Applecross; non-payment of rent.

09/1563—Carpentaria Exploration Company Pty. Ltd.; 140 Colin Street, West Perth; Ltd.; 140 Colin Street, West Perul, non-payment of rent.
Nevill, Aloysius Charles; Yalbra Station, Carnarvon; non-payment of rent.
Finlay, Henry Richard; 202 2nd Street, Wonthella; non-payment of rent.
McCarthy, Edward George; 44 Tain Street, Applecross; non-payment of rent. 09/1564—Carpentaria Exploration Company Pty. Ltd.; 140 Colin Street, West Perth; non-payment of rent. Nevill, Aloysius Charles; Yalbra Station, Carnarvon; non-payment of rent. Finlay, Henry Richard; 202 2nd Street, Wonthella; non-payment of rent. McCarthy, Edward George; 44 Tain Street, Applecross; non-payment of rent. 09/1565—Carpentaria Exploration Company Pty. Ltd.; 140 Colin Street, West Perth; non-payment of rent. Nevill, Aloysius Charles; Yalbra Station. Carnarvon; non-payment of rent. Finlay, Henry Richard; 202 2nd Street, Worthella; non-payment of rent. McCarthy, Edward George; 44 Tain Street, Applecross; non-payment of rent. 09/1566—Carpentaria Exploration Company Pty. Ltd.; 140 Colin Street, West Perth; non-payment of rent. Nevill, Aloysius Charles; Yalbra Station, Carnarvon; non-payment of rent. Finlay, Henry Richard; 202 2nd Street, Wonthella; non-payment of rent. McCarthy, Edward George; 44 Tain McCarthy, Edward George; 44 Tain Street, Applecross; non-payment of rent. 09/1567—Carpentaria Exploration Company Pty. Ltd.; 140 Colin Street, West Perth; non-payment of rent. Nevill, Aloysius Charles; Yalbra Station, Carnarvon; non-payment of rent. Finlay, Henry Richard; 202 2nd Street, Wonthella; non-payment of rent. McCarthy, Edward George; 44 Tain Street, Applecross; non-payment of rent. 09/1568—Carpentaria Exploration Company Pty. Ltd.; 140 Colin Street, West Perth; non-payment of rent.

Nevill, Aloysius Charles; Yalbra Station, Carnarvon; non-payment of rent. Finlay, Henry Richard; 202 2nd Street, Wonthella; non-payment of rent. McCarthy, Edward George; 44 Street, Applecross; non-payment of rent. 09/1569—Carpentaria Exploration Company Pty. Ltd.; 140 Colin Street, West Perth; non-payment of rent. Nevill, Aloysius Charles: Yalbra Station, Carnarvon; non-payment of rent. Finlay. Henry Richard: 202 2nd Street, Wonthella; non-payment of rent. McCarthy, Edward George: 44 Tain Street, Applecross; non-payment of rent. 09/1581-Nickel Mines Limited; 38 Boundary Street, Kalgoorlie; non-payment of rent. Mines Limited; 38 Boundary Nickel 09/1583-Street, Kalgoorlie; non-payment of rent. 09/1584----Nickel Mines Limited; 38 Boundary Street, Kalgoorlie; non-payment of rent. 09/1585—Nickel Mines Limited; 38 Boundary Street, Kalgoorlie; non-payment of rent. 09/1586-Nickel Mines Limited; 38 Boundary Street, Kalgoorlie; non-payment of rent. 09/1587—Nickel Mines Limited; 38 Boundary Street, Kalgoorlie; non-payment of rent. 09/1588—Nickel Mines Limited; 38 Boundary Street, Kalgoorlie; non-payment of rent. Mines Limited; 38 Boundary Nickel 09/1594-Street, Kalgoorlie; non-payment of rent. 09/1595-Nickel Mines Limited; 38 Boundary Street, Kalgoorlie; non-payment of rent. 09/1725—Kalinowsky, Joseph Emil; Mundijong Hotel, Mundijong; non-payment of rent.
-Uranerz (Aust.) Pty. Ltd.; 27 Oxford
Street, Leederville; non-payment of

09/1773-

09/1774—Uranerz (Aust.) Pty. Ltd.; 27 Oxford Leederville; non-payment Street, rent. (Aust.) Pty. Ltd.; 27 Oxford Leederville; non-payment of 09/1775—Uranerz Street, rent. (Aust.) Pty. Ltd.; 27 Oxford Leederville; non-payment of 09/1776—Uranerz Street, rent.

MINING ACT, 1904. (Regulation 180.)

Warden's Office Leonora, 28th April, 1975.

TAKE notice that it is the intention of the Warden of the Goldfield or Mineral Field mentioned here-under, on the date mentioned, to issue out of the Warden's Court an order authorising the cancellation of registration of the undermentioned Mining Tenements in accordance with Regulation 180 of the Mining Act, 1904. An order may issue in the absence of the registered holder, but should he desire to object to such order he must, before the date mentioned, lodge at the Warden's Office an historical participants at the Warden's Office an object to such order the warden's Office and the control of such object the warden's of such object the control of such object the warden's property of the control of such object the warden's property of the control of the con objection containing the grounds of such objection, and, on the date mentioned, the Warden will proceed to hear and determine the same, in accordance with the evidence then submitted.

> I. G. MARTIN, Warden.

To be heard at the Warden's Court, Leonora, on Wednesday, the 6th day of August, 1975.

EAST MURCHISON GOLDFIELD.

Lawlers District.

Mineral Claims.

- No.; Name of Registered Holder; Address; Reason for Cancellation.
- 25—Western Mining Corporation Limited: P.O. Box 71, Kalgoorlie; non-payment of rent.
- -Western Mining Corporation Limited; P.O. Box 71, Kalgoorlie; non-payment of
- 27-Western Mining Corporation Limited; P.O. Box 71, Kalgoorlie; non-payment of rent.
- 107-Anaconda (Australia) Inc.; P.O. Box 418, Kalgoorlie; non-payment of rent.
- 108-Anaconda (Australia) Inc.; P.O. Box 418, Kalgoorlie; non-payment of rent.
- 109-Anaconda (Australia) Inc.; P.O. Box 418, Kalgoorlie; non-payment of rent.
- 110-Anaconda (Australia) Inc.; P.O. Box 418, Kalgoorlie; non-payment of rent.
- 113—Anaconda (Australia) Inc.; P.O. Box 418, Kalgoorlie; non-payment of rent.
- 114—Anaconda (Australia) Inc.; P.O. Box 418, Kalgoorlie; non-payment of rent.
- 117-Spargo's Reward Gold Mines (1935) N.L.; P.O. Box 427, Kalgoorlie; non-payment of rent and no Miners Right.
- 131-Spargo's Reward Gold Mines (1935) N.L.; P.O. Box 427, Kalgoorlie; non-payment of rent and no Miners Right.
- 135-Spargo's Reward Gold Mines (1935) N.L.; P.O. Box 427, Kalgoorlie; non-payment of rent and no Miners Right.
- 154—Western Mining Corporation Limited; P.O. Box 71, Kalgoorlie; non-payment of rent.
- 155-Western Mining Corporation Limited; P.O. Box 71, Kalgoorlie; non-payment of rent.
- 156-Western Mining Corporation Limited; P.O. Box 71, Kalgoorlie; non-payment of rent.
- 157-Western Mining Corporation Limited; P.O. Box 71, Kalgoorlie; non-payment of

225—Cullen, Peter Francis Matthew; Weebo Station, Leonora; non-payment of rent and no Miners Right.

Money, John Robert Venn; Weebo Station, Leonora; non-payment of rent. Money, Brian Alexander Langtry Venn; Weebo Station, Leonora; non-payment of rent.

249—Cullen, Peter Francis Matthew; Weebo Station, Leonora; non-payment of rent and no Miners Right.

Money, John Robert Venn; Weebo Station, Leonora; non-payment of rent. Money, Brian Alexander Langtry Venn; Weebo Station, Leonora; non-payment of rent.

293—Western Mining Corporation Limited; P.O. Box 71, Kalgoorlie; non-payment of rent.

294—Western Mining Corporation Limited; P.O. Box 71, Kalgoorlie; non-payment of rent.

295—Western Mining Corporation Limited; P.O. Box 71, Kalgoorlie; non-payment of rent.

296—Western Mining Corporation Limited; P.O. Box 71, Kalgoorlie; non-payment of rent.

419—Alac, Mate; 22 Riley Street, Tuart Hill; non-payment of rent and no Miners Right.

477—Western Mining Corporation Limited; P.O. Box 71, Kalgoorlie; non-payment of rent.

478—Western Mining Corporation Limited; P.O. Box 71, Kalgoorlie; non-payment of rent.

479—Western Mining Corporation Limited; P.O. Box 71, Kalgoorlie; non-payment of rent.

480—Western Mining Corporation Limited; P.O. Box 71, Kalgoorlie; non-payment of rent.

481—Western Mining Corporation Limited; P.O. Box 71, Kalgoorlie; non-payment of rent.

482—Western Mining Corporation Limited; P.O. Box 71, Kalgoorlie; non-payment of rent.

483—Western Mining Corporation Limited; P.O. Box 71, Kalgoorlie; non-payment of rent.

484—Western Mining Corporation Limited; P.O. Box 71, Kalgoorlie; non-payment of rent.

485—Western Mining Corporation Limited; P.O. Box 71, Kalgoorlie; non-payment of rent.

520—Spargo's Exploration N.L.; P.O. Box 427, Kalgoorlie; non-payment of rent and no Miners Right.

669—Anaconda (Australia) Inc.; G.P.O. Box 418, Kalgoorlie; non-payment of rent.

670—Anaconda (Australia) Inc.; G.P.O. Box 418, Kalgoorlie; non-payment of rent.

671—Anaconda (Australia) Inc.; G.P.O. Box 418, Kalgoorlie; non-payment of rent.

788—Anaconda (Australia) Inc.; G.P.O. Box 418, Kalgoorie; non-payment of rent.

789—Anaconda (Australia) Inc.; G.P.O. Box 418, Kalgoorie; non-payment of rent.

790—Anaconda (Australia) Inc.; G.P.O. Box 418, Kalgoorie; non-payment of rent.

791—Anaconda (Australia) Inc.; G.P.O. Box

418, Kalgoorie; non-payment of rent. 792—Anaconda (Australia) Inc.; G.P.O. Box

418, Kalgoorie; non-payment of rent. 793—Anaconda (Australia) Inc.; P.O. Box

418, Kalgoorie; non-payment of rent.

809—Anaconda (Australia) Inc.; P.O. Box 418, Kalgoorie; non-payment of rent.

2A—Hughson, Peter James; P.O. Box 56, Leonora; non-payment of rent. Epis, James Leslie; P.O. Box 56, Leonora; non-payment of rent. Cominelli, Andrew Peter; P.O. Box 56, Leonora; non-payment of rent and no Miners Right.

Miners Right.
Sage, Russell William; P.O. Box 56, Leonora; non-payment of rent.

903—Hughson, Peter James; P.O. Box 56, Leonora; non-payment of rent. Epis, James Leslie; P.O. Box 56, Leonora;

non-payment of rent.
Cominelli, Andrew Peter; P.O. Box 56,
Leonora; non-payment of rent and no

Miners Right.
Sage, Russell William; P.O. Box 56, Leonora; non-payment of rent.

904—Hughson, Peter James; P.O. Box 56, Leonora; non-payment of rent. Epis, James Leslie; P.O. Box 56, Leonora;

Epis, James Leslie; P.O. Box 56, Leonora non-payment of rent.

Cominelli, Andrew Peter; P.O. Box 56, Leonora; non-payment of rent and no Miners Right.

Miners Right.
Sage, Russell William; P.O. Box 56, Leonora; non-payment of rent.

905—Hughson, Peter James; P.O. Box 56, Leonora; non-payment of rent.

Epis, James Leslie; P.O. Box 56, Leonora; non-payment of rent.

non-payment of rent.

Cominelli, Andrew Peter; P.O. Box 56,
Leonora; non-payment of rent and no
Miners Right.

Sage, Russell William; P.O. Box 56, Leonora; non-payment of rent.

906—Hughson, Peter James; P.O. Box 56, Leonora; non-payment of rent. Epis, James Leslie; P.O. Box 56, Leonora;

non-payment of rent. Cominelli, Andrew Peter; P.O. Box 56, Leonora; non-payment of rent and no

Miners Right.
Sage, Russell William; P.O. Box 56, Leonora; non-payment of rent.

907—Hughson, Peter James; P.O. Box 56, Leonora; non-payment of rent. Epis, James Leslie; P.O. Box 56, Leonora;

non-payment of rent.
Cominelli, Andrew Peter; P.O. Box 56,
Leonora; non-payment of rent and no
Miners Right.

Sage, Russell William; P.O. Box 56, Leonora; non-payment of rent.

908—Hughson, Peter James; P.O. Box 56, Leonora; non-payment of rent. Epis, James Leslie; P.O. Box 56, Leonora; non-payment of rent.

Cominelli, Andrew Peter; P.O. Box 56, Leonora; non-payment of rent and no Miners Right. Sage, Russell William; P.O. Box 56, Leo-

nora; non-payment of rent. 1179—Anaconda (Australia) Inc.; P.O. Box 418,

Kalgoorlie; non-payment of rent. 1180—Anaconda (Australia) Inc.; P.O. Box 418, Kalgoorlie; non-payment of rent.

1181—Anaconda (Australia) Inc.; P.O. Box 418, Kalgoorlie; non-payment of rent.

1182—Anaconda (Australia) Inc., P.O. Box 418, Kalgoorlie; non-payment of rent.

1206—Gippsland Mineral N.L.; Law Chambers, Cathedral Square, Perth; non-payment of rent and no Miners Right.

1207—Gippsland Minerals N.L.; Law Chambers, Cathedral Square, Perth; non-payment of rent and no Miners Right.

1210—Gippsland Minerals N.L.; Law Chambers, Cathedral Square, Perth; non-payment of rent and no Miners Right.

1211—Gippsland Minerals N.L.; Law Chambers, Cathedral Square, Perth; non-payment of rent and no Miners Right.

1214—Gippsland Minerals N.L.; Law Chambers, Cathedral Square, Perth; non-payment of rent and no Miners Right.

1215—Gippsland Minerals N.L.; Law Chambers, Cathedral Square, Perth; non-payment of rent and no Miners Right.

1218—Gippsland Minerals N.L.; Law Chambers, Cathedral Square, Perth; non-payment of rent and no Miners Right.

- 1219—Gippsland Minerals N.L.; Law Chambers, Cathedral Square, Perth; non-payment of rent and no Miners Right.
- 1220—Gippsland Minerals N.L.; Law Chambers, Cathedral Square, Perth; non-payment of rent and no Miners Right.
- 1221—Gippsland Minerals N.L.; Law Chambers, Cathedral Square, Perth; non-payment of rent and no Miners Right.
- 1294—Suilenroc Mining Pty. Ltd.; Suite 15, 6th Floor, 196 Adelaide Terrace, Perth; nonpayment of rent and no Miners Right.
- 1295—Suilenroc Mining Pty. Ltd.; Suite 15, 6th Floor, 196 Adelaide Terrace, Perth; nonpayment of rent and no Miners Right.
- 1297—Suilenroc Mining Pty. Ltd.; Suite 15, 6th Floor, 196 Adelaide Terrace, Perth; nonpayment of rent and no Miners Right.
- 1298—Sullenroc Mining Pty. Ltd.; Suite 15, 6th Floor, 196 Adelaide Terrace, Perth; nonpayment of rent and no Miners Right.
- 1299—Suilenroc Mining Pty. Ltd.; Suite 15, 6th Floor, 196 Adelaide Terrace, Perth; nonpayment of rent and no Miners Right.
- 1300—Suilenroc Mining Pty. Ltd.; Suite 15, 6th Floor, 196 Adelaide Terrace, Perth; nonpayment of rent and no Miners Right.
- 1460—Gippsland Minerals N.L.; Law Chambers, Cathedral Square, Perth; non-payment of rent and no Miners Right.
- 36/2145—Morgan Brokerage Pty. Ltd.; 36 Kings Park Road, West Perth; non-payment of rent and no Miners Right.
- 36/2146—Morgan Brokerage Pty. Ltd.; 36 Kings Park Road, West Perth; non-payment of rent and no Miners Right.
- 36/2147—Morgan Brokerage Pty. Ltd.; 36 Kings Park Road, West Perth; non-payment of rent and no Miners Right.
- 36/2148—Morgan Brokerage Pty. Ltd.; 36 Kings Park Road, West Perth; non-payment of rent and no Miners Right.
- 36/2254—Morgan Brokerage Pty. Ltd.; 36 Kings Park Road, West Perth; non-payment of rent and no Miners Right.
- 36/2398—Anaconda (Australia) Inc.; P.O. Box 418, Kalgoorlie; non-payment of rent.
- 36/2399—Anaconda (Australia) Inc.; P.O. Box 418, Kalgoorlie; non-payment of rent.
- 36/2407—Anaconda (Australia) Inc.; P.O. Box 418, Kalgoorlie; non-payment of rent.
- 36/2408—Anaconda (Australia) Inc.; P.O. Box 418, Kalgoorlie; non-payment of rent.
- 36/2409—Anaconda (Australia) Inc.; P.O. Box 418, Kalgoorlie; non-payment of rent.
- 36/2410—Anaconda (Australia) Inc.; P.O. Box 418, Kalgoorlie; non-payment of rent.
- 36/2719—Newmex Exploration Limited; 277 Lord Street, Perth; non-payment of rent and no Miners Right.
- 36/2720—Newmex Exploration Limited; 277 Lord Street, Perth; non-payment of rent and no Miners Right.
- 36/2767—Akada Metals Exploration Pty. Ltd.; 145 Stirling Highway, Nedlands; non-payment of rent and no Miners Right.
- 36/2769—Akada Metals Exploration Pty. Ltd.; 145 Stirling Highway, Nedlands; non-payment of rent and no Miners Right.
- 36/2770—Akada Metals Exploration Pty. Ltd.; 145 Stirling Highway, Nedlands; non-payment of rent and no Miners Right.
- 36/3298A—Spargo's Exploration N.L.; P.O. Box 427, Kalgoorlie; non-payment of rent and no Miners Right.
- 36/3309—Epis, James Leslie; P.O. Box 43, Leonora; non-payment of rent.
- 36/3319—Western Mining Corporation Limited; P.O. Box 71, Kalgoorlie; non-payment of rent.
- 36/3320—Western Mining Corporation Limited; P.O. Box 71, Kalgoorlie; non-payment of rent.

- 36/3321—Western Mining Corporation Limited; P.O. Box 71, Kalgoorlie; non-payment of rent.
- 36/3322—Western Mining Corporation Limited; P.O. Box 71, Kalgoorlie; non-payment of rent.
- 36/3323—Western Mining Corporation Limited; P.O. Box 71, Kalgoorlie; non-payment of rent.
- 36/3324—Western Mining Corporation Limited; P.O. Box 71, Kalgoorlie; non-payment of rent.
- 36/3325—Western Mining Corporation Limited; P.O. Box 71, Kalgoorlie; non-payment of rent.
- 36/3326—Western Mining Corporation Limited; P.O. Box 71, Kalgoorlie; non-payment of rent.
- 36/3327—Western Mining Corporation Limited; P.O. Box 71, Kalgoorlie; non-payment of rent.
- 36/3328—Western Mining Corporation Limited; P.O. Box 71, Kalgoorlie; non-payment of rent.
- 36/3329—Western Mining Corporation Limited; P.O. Box 71, Kalgoorlie; non-payment of rent.
- 36/3330—Western Mining Corporation Limited; P.O. Box 71, Kalgoorlie; non-payment of rent.
- 36/3331—Western Mining Corporation Limited; P.O. Box 71, Kalgoorlie; non-payment of rent.
- 36/3332—Western Mining Corporation Limited; P.O. Box 71, Kalgoorlie; non-payment of rent.
- 36/3333—Western Mining Corporation Limited; P.O. Box 71, Kalgoorlie; non-payment of rent.
- 36/3334—Western Mining Corporation Limited; P.O. Box 71, Kalgoorlie; non-payment of rent.
- 36/3335—Western Mining Corporation Limited; P.O. Box 71, Kalgoorlie; non-payment of rent.
- 36/3336—Western Mining Corporation Limited; P.O. Box 71, Kalgoorlie; non-payment of rent.
- 36/3337—Western Mining Corporation Limited; P.O. Box 71, Kalgoorlie; non-payment of rent.
- 36/3379—Anaconda (Australia) Inc.; P.O. Box 418, Kalgoorlie; non-payment of rent.
- 36/3380—Anaconda (Australia) Inc.; P.O. Box 418, Kalgoorlie; non-payment of rent.
- 36/3381—International Nickel Australia Ltd.; P.O. Box 518, West Perth; non-payment of rent.
- 36/3382—International Nickel Australia Ltd.; P.O. Box 518, West Perth; non-payment of rent.
- 36/3419—International Nickel Australia Ltd.; P.O. Box 518, West Perth; non-payment of
- 36/3421—International Nickel Australia Ltd.; P.O. Box 518, West Perth; non-payment of rent.
- 36/3422—International Nickel Australia Ltd.; P.O. Box 518, West Perth; non-payment of rent.
- 36/3423—International Nickel Australia Ltd.; P.O. Box 518, West Perth; non-payment of rent.
- 36/3424—International Nickel Australia Ltd.; P.O. Box 518, West Perth; non-payment of rent.
- 36/3425—International Nickel Australia Ltd.; P.O. Box 518, West Perth; non-payment of rent.
- 36/3426—International Nickel Australia Ltd.; P.O.

 Box 518, West Perth; non-payment of rent.

- 36/3428—International Nickel Australia Ltd.; P.O. Box 518, West Perth; non-payment of rent.
- 36/3429—International Nickel Australia Ltd.; P.O.
 Box 518, West Perth; non-payment of rent.
- 36/3430—International Nickel Australia Ltd.; P.O. Box 518, West Perth; non-payment of rent.
- 36/3431—International Nickel Australia Ltd.; P.O.
 Box 518, West Perth; non-payment of rent.
- 36/3432—International Nickel Australia Ltd.; P.O.
 Box 518, West Perth; non-payment of
- 36/3433—International Nickel Australia Ltd.; P.O.
 Box 518, West Perth; non-payment of rent.
- 36/3434—International Nickel Australia Ltd.; P.O. Box 518, West Perth; non-payment of rent.
- 36/3436—International Nickel Australia Ltd.; P.O.
 Box 518, West Perth; non-payment of rent.
- 36/3435—International Nickel Australia Ltd.; P.O. Box 518, West Perth; non-payment of rent.
- 36/3437—Money, John Robert Venn; Weebo Station, Leonora; non-payment of rent.
- 36/3442—Otter Exploration N.L.; Suite 15, 6th
 Floor, 196 Adelaide Terrace, Perth; nonpayment of rent and no Miners Right.
 Jones, Wayne Richard; Suite 15, 6th
 Floor, 196 Adelaide Terrace, Perth; nonpayment of rent and no Miners Right.
- 36/3461—Money, John Robert Venn; Weebo Station, Leonora; non-payment of rent.
- 36/3611—Money, John Robert Venn; Weebo Station, Leonora; non-payment of rent.

 Machinery Area.
 - 37—Costello, Edward; 35 Niabel Street, Geraldton; non-payment of rent and no Miners Right.

 Water Right.
 - 101—White, Noel Francis William; Leinster Downs Station, Leonora; non-payment of rent and no Miners Right.

MT. MARGARET GOLDFIELD.

Mt. Malcolm.

Mineral Claims.

- 13C—Allen, Arthur Francis; 247 Fifth Street, Wonthella; non-payment of rent and no Miners Right. Aitken, James Thomas; 247 Fifth Street,
 - Wonthella; non-payment of rent and no Miners Right.
- 62C—Western Mining Corporation Limited; P.O. Box 71, Kalgoorlie; non-payment of rent.
- 63C—Western Mining Corporation Limited; P.O. Box 71, Kalgoorlie; non-payment of rent.
- 64C—Western Mining Corporation Limited; P.O. Box 71, Kalgoorlie; non-payment of rent.
- 65C—Western Mining Corporation Limited; P.O. Box 71, Kalgoorlie; non-payment of rent.
- 66C—Western Mining Corporation Limited; P.O. Box 71, Kalgoorlie; non-payment of rent.
- 67C—Western Mining Corporation Limited; P.O. Box 71, Kalgoorlie; non-payment of rent.
- 68C—Western Mining Corporation Limited; P.O. Box 71, Kalgoorlie; non-payment of rent.
- 69C—Western Mining Corporation Limited; P.O. Box 71, Kalgoorlie; non-payment of rent.

- 70C—Western Mining Corporation Limited; P.O. Box 71, Kalgoorlie; non-payment of rent.
- 71C—Western Mining Corporation Limited; P.O. Box 71, Kalgoorlie; non-payment of rent.
- 82C—Western Mining Corporation Limited; P.O. Box 71, Kalgoorlie; non-payment of rent.
- 83C—Western Mining Corporation Limited; P.O. Box 71, Kalgoorlie; non-payment of rent.
- 113C—Nickel Mines Limited; 2 Railway Parade, Burwood, N.S.W.; non-pament of rent and no Miners Right.
- 138C—Western Mining Corporation Limited; P.O. Box 71, Kalgoorlie; non-payment of rent.
- 139C—Western Mining Corporation Limited; P.O. Box 71, Kalgoorlie; non-payment of rent.
- 140C—Western Mining Corporation Limited; P.O. Box 71, Kalgoorlie; non-payment of rent.
- 159C—Hill 50 Consolidated No Liability; 4th Floor, 524 Hay Street, Perth; non-payment of rent and no Miners Right.
- 162C—Hill 50 Consolidated No Liability; 4th Floor, 524 Hay Street, Perth; non-payment of rent and no Miners Right.
- 168C—Hill 50 Consolidated No Liability; 4th Floor, 524 Hay Street, Perth; non-payment of rent and no Miners Right.
- 169C—Hill 50 Consolidated No Liability; 4th Floor, 524 Hay Street, Perth; non-payment of rent and no Miners Right.
- 170C—Hill 50 Consolidated No Liability; 4th Floor, 524 Hay Street, Perth; non-paymet of rent and no Miners Right.
- 171C—Hill 50 Consolidated No Liability; 4th Floor, 524 Hay Street, Perth; non-payment of rent and no Miners Right.
- 244C—Western Mining Corporation Limited; P.O. Box 71, Kalgoorlie; non-payment of rent.
- 245C—Western Mining Corporation Limited; P.O. Box 71, Kalgoorlie; non-payment of rent
- 369C—Cullen, Peter Francis Matthew; Weebo Station, Leonora; non-payment of rent. Money, John Robert Venn; Weebo Station, Leonora; non-payment of rent. Money, Brian Alexander Langtry Venn; Weebo Station, Leonora; non-payment of rent.
- 370C—Cullen, Peter Francis Matthew; Weebo Station, Leonora; non-payment of rent. Money, John Robert Venn; Weebo Station, Leonora; non-payment of rent. Money, Brian Alexander Langtry Venn; Weebo Station, Leonora; non-payment of rent.
- 371C—Cullen, Peter Francis Matthew; Weebo Station, Leonora; non-payment of rent. Money, John Robert Venn; Weebo Station, Leonora; non-payment of rent.
- 372C—Cullen, Peter Francis Matthew; Weebo Station, Leonora; non-payment of rent. Money, John Robert Venn; Weebo Station, Leonora; non-payment of rent. Money, Brian Alexander Langtry Venn; Weebo Station, Leonora; non-payment of rent.
- 373C—Cullen, Peter Francis Matthew; Weebo Station, Leonora; non-payment of rent. Money, John Robert Venn; Weebo Station, Leonora; non-payment of rent. Money, Brian Alexander Langtry Venn; Weebo Station, Leonora; non-payment of rent.

- 374C—Cullen, Peter Francis Matthew; Weebo Station, Leonora; non-payment of rent. Money, John Robert Venn; Weebo Station, Leonora; non-payment of rent. Money, Brian Alexander Langtry Venn; Weebo Station, Leonora; non-payment of rent.
- 375C—Cullen, Peter Francis Matthew; Weebo Station, Leonora; non-payment of rent. Money, John Robert Venn; Weebo Station, Leonora; non-payment of rent. Money, Brian Alexander Langtry Venn; Weebo Station, Leonora; non-payment of rent.
- 376C—Cullen, Peter Francis Matthew; Weebo Station, Leonora; non-payment of rent. Money, John Robert Venn; Weebo Station, Leonora; non-payment of rent. Money, Brian Alexander Langtry Venn; Weebo Station, Leonora; non-payment of rent.
- 377C—Cullen, Peter Francis Matthew; Weebo Station, Leonora; non-payment of rent. Money, John Robert Venn; Weebo Station, Leonora; non-payment of rent. Money, Brian Alexander Langtry Venn; Weebo Station, Leonora; non-payment of rent.
- 378C—Cullen, Peter Francis Matthew; Weebo Station, Leonora; non-payment of rent. Money, John Robert Venn; Weebo Station, Leonora; non-payment of rent. Money, Brian Alexander Langtry Venn; Weebo Station, Leonora; non-payment of rent.
- 379C—Cullen, Peter Francis Matthew; Weebo Station, Leonora; non-payment of rent. Money, John Robert Venn; Weebo Station, Leonora; non-payment of rent. Money, Brian Alexander Langtry Venn; Weebo Station, Leonora; non-payment of rent.
- 380C—Cullen, Peter Francis Matthew; Weebo Station, Leonora; non-payment of rent. Money, John Robert Venn; Weebo Station, Leonora; non-payment of rent. Money, Brian Alexander Langtry Venn; Weebo Station, Leonora; non-payment of rent.
- 381C—Cullen, Peter Francis Matthew; Weebo Station, Leonora; non-payment of rent. Money, John Robert Venn; Weebo Station, Leonora; non-payment of rent. Money, Brian Alexander Langtry Venn; Weebo Station, Leonora; non-payment of rent.
- 382C—Cullen, Peter Francis Matthew; Weebo Station, Leonora; non-payment of rent. Money, John Robert Venn; Weebo Station, Leonora; non-payment of rent. Money, Brian Alexander Langtry Venn; Weebo Station, Leonora; non-payment of rent.
- 401C—Western Mining Corporation Limited; P.O. Box 71, Kalgoorlie; non-payment of rent.
- 402C—Western Mining Corporation Limited; P.O. Box 71, Kalgoorlie; non-payment of rent.
- 407C—Western Mining Corporation Limited; P.O. Box 71, Kalgoorlie; non-payment of rent.
- 408C—Western Mining Corporation Limited; P.O. Box 71, Kalgoorlie; non-payment of rent.
- 409C—Western Mining Corporation Limited; P.O. Box 71, Kalgoorlie; non-payment of rent.
- 465C—Cullen, Peter Francis Matthew; Weebo Station, Leonora; non-payment of rent. Money, John Robert Venn; Weebo Station, Leonora; non-payment of rent. Money, Brian Alexander Langtry Venn; Weebo Station, Leonora; non-payment of rent.
- 466C—Cullen, Peter Francis Matthew; Weebo Station, Leonora; non-payment of rent. Money, John Robert Venn; Weebo Station, Leonora; non-payment of rent. Money, Brian Alexander Langtry Venn; Weebo Station, Leonora; non-payment of rent.

- 675C—Western Mining Corporation Limited; P.O. Box 71, Kalgoorlie; non-payment of rent.
- 676C—Western Mining Corporation Limited; P.O. Box 71, Kalgoorlie; non-payment of rent.
- 677C—Western Mining Corporation Limited; P.O. Box 71, Kalgoorlie; non-payment of rent.
- 678C—Western Mining Corporation Limited; P.O. Box 71, Kalgoorlie; non-payment of rent.
- 679C—Western Mining Corporation Limited; P.O. Box 71, Kalgoorlie; non-payment of rent.
- 680C—Western Mining Corporation Limited; P.O. Box 71, Kalgoorlie; non-payment of rent.
- 681C—Western Mining Corporation Limited; P.O. Box 71, Kalgoorlie; non-payment of rent.
- 695C—Western Mining Corporation Limited; P.O. Box 71, Kalgoorlie; non-payment of rent.
- 1432C—Morris, John Christopher; Palace Chambers, Kalgoorlie; non-payment of rent and no Miners Right.
 - Reed, David John; Palace Chambers, Kalgoorlie; non-payment of rent and no Miners Right.
 - Stinson, Peter John; Palace Chambers, Kalgoorlie; non-payment of rent and no Miners Right.
 - Miners Right.
 Foxton, Alan John; Palace Chambers,
 Kalgoorlie; non-payment of rent and no
 Miners Right.
- 2278C—Western Mining Corporation Limited; P.O. Box 71, Kalgoorlie; non-payment of rent.
- 2279C—Western Mining Corporation Limited; P.O. Box 71, Kalgoorlie; non-payment of rent.
- 2280C—Western Mining Corporation Limited; P.O. Box 71, Kalgoorlie; non-payment of rent.
- 2281C—Western Mining Corporation Limited; P.O.
- Box 71, Kalgoorlie; non-payment of rent. 2282C—Western Mining Corporation Limited; P.O.
- Box 71, Kalgoorlie; non-payment of rent. 2285C—Western Mining Corporation Limited; P.O.
- Box 71, Kalgoorlie; non-payment of rent.
- 2307C—Lalor, Michael; 1324 Hay Street, West Perth; non-payment of rent and no Miners Right.
- 2308C—Lalor, Michael; 1324 Hay Street, West Perth; non-payment of rent and no Miners Right.
- 2309C—Lalor, Michael; 1324 Hay Street, West Perth; non-payment of rent and no Miners Right.
- 2310C—Lalor, Michael; 1324 Hay Street, West Perth; non-payment of rent and no Miners Right.
- 2311C—Lalor, Michael; 1324 Hay Street, West Perth; non-payment of rent and no Miners Right.
- 2312C—Lalor, Michael; 1324 Hay Street, West Perth; non-payment of rent and no Miners Right.
- 2313C—Lalor, Michael; 1324 Hay Street, West Perth; non-payment of rent and no Miners Right.
- 2314C—Lalor, Michael; 1324 Hay Street, West Perth; non-payment of rent and no Miners Right.
- 2315C—Lalor, Michael; 1324 Hay Street, West Perth; non-payment of rent and no Miners Right.
- 216C—Lalor, Michael; 1324 Hay Street, West Perth; non-payment of rent and no Miners Right.
- 2318C—Lalor, Michael; 1324 Hay Street, West Perth; non-payment of rent and no Miners Right.
- 2320C—Western Mining Corporation Limited; P.O. Box 71, Kalgoorlie; non-payment of rent.
- 2322C—Western Mining Corporation Limited; P.O. Box 71, Kalgoorlie; non-payment of rent.
- 2326C—Western Mining Corporation Limited; P.O. Box 71, Kalgoorlie; non-payment of rent.

- 2328C—Western Mining Corporation Limited; P.O. Box 71, Kalgoorlie; non-payment of rent.
- 2330C—Western Mining Corporation Limited; P.O. Box 71, Kalgoorlie; non-payment of rent.
- 2332C—Western Mining Corporation Limited; P.O. Box 71, Kalgoorlie; non-payment of rent.
- 2333C—Western Mining Corporation Limited; P.O. Box 71, Kalgoorlie; non-payment of rent.
- 2334C—Western Mining Corporation Limited; P.O. Box 71, Kalgoorlie; non-payment of rent.
- 2336C—Western Mining Corporation Limited; P.O. Box 71, Kalgoorlie; non-payment of rent.
- 2337C—Western Mining Corporation Limited; P.O. Box 71, Kalgoorlie; non-payment of rent.
- 2338C—Western Mining Corporation Limited; P.O. Box 71, Kalgoorlie; non-payment of rent.
- 2339C—Western Mining Corporation Limited; P.O. Box 71, Kalgoorlie; non-payment of rent.
- 2340C—Western Mining Corporation Limited; P.O. Box 71, Kalgoorlie; non-payment of rent.
- 2341C—Western Mining Corporation Limited; P.O. Box 71, Kalgoorlie; non-payment of rent.
- 2344C—Western Mining Corporation Limited; P.O. Box 71, Kalgoorlie; non-payment of rent.
- 2346C—Western Mining Corporation Limited; P.O. Box 71, Kalgoorlie; non-payment of rent.
- 2377C—Newmex Exploration Limited; 277 Lord Street, East Perth; non-payment of rent and no Miners Right.
- 2378C—Newmex Exploration Limited; 277 Lord Street, East Perth; non-payment of rent and no Miners Right.
- 2379C—Newmex Exploration Limited; 277 Lord Street, East Perth; non-payment of rent and no Miners Right.
- 2380C—Newmex Exploration Limited; 277 Lord Street, East Perth; non-payment of rent and no Miners Right.
- 2382C—Newmex Exploration Limited; 277 Lord Street, East Perth; non-payment of rent and no Miners Right.
- 2462C—Western Mining Corporation Limited; P.O. Box 71, Kalgoorlie; non-payment of rent.
- 2463C—Western Mining Corporation Limited; P.O. Box 71, Kalgoorlie; non-payment of rent.
- 2607C—Western Mining Corporation Limited; P.O. Box 71, Kalgoorlie; non-payment of rent.
- 2608C—Western Mining Corporation Limited; P.O. Box 71, Kalgoorlie; non-payment of rent.
- 2746C—Western Mining Corporation Limited; P.O. Box 71, Kalgoorlie; non-payment of rent.
- 2747C—Western Mining Corporation Limited; P.O. Box 71, Kalgoorlie; non-payment of rent.
- 2748C—Western Mining Corporation Limited; P.O. Box 71, Kalgoorlie; non-payment of rent.
- 2749C—Western Mining Corporation Limited; P.O. Box 71, Kalgoorne; non-payment of rent.
- 2750C—Western Mining Corporation Limited; P.O. Box 71, Kalgoorlie; non-payment of rent.
- 2751C—Western Mining Corporation Limited; P.O. Box 71, Kalgoorlie; non-payment of rent.

- 2752C—Western Mining Corporation Limited; P.O. Box 71, Kalgoorlie; non-payment of rent.
- 2753C—Western Mining Corporation Limited; P.O. Box 71, Kalgoorlie; non-payment of rent.
- 2754C—Western Mining Corporation Limited; P.O. Box 71, Kalgoorlie; non-payment of rent.
- 2755C—Western Mining Corporation Limited; P.O. Box 71, Kalgoorlie; non-payment of rent.
- 2756C—Western Mining Corporation Limited; P.O. Box 71, Kalgoorlie; non-payment of rent.
- 2757C—Western Mining Corporation Limited; P.O. Box 71, Kalgoorlie; non-payment of rent.
- 2758C—Western Mining Corporation Limited; P.O. Box 71, Kalgoorlie; non-payment of rent.
- 2759C—Western Mining Corporation Limited; P.O. Box 71, Kalgoorlie; non-payment of rent.
- 2760C—Western Mining Corporation Limited; P.O. Box 71, Kalgoorlie; non-payment of rent.
- 2761C—Western Mining Corporation Limited; P.O. Box 71, Kalgoorlie; non-payment of rent.
- 2762C—Western Mining Corporation Limited; P.O. Box 71, Kalgoorlie; non-payment of rent.
- 2763C—Western Mining Corporation Limited; P.O. Box 71, Kalgoorlie; non-payment of rent.
- 2764C—Western Mining Corporation Limited; P.O. Box 71, Kalgoorlie; non-payment of rent.
- 2765C—Western Mining Corporation Limited; P.O. Box 71, Kalgoorlie; non-payment of rent.
- 2766C—Western Mining Corporation Limited; P.O. Box 71, Kalgoorlie; non-payment of rent.
- 2767C—Western Mining Corporation Limited; P.O. Box 71, Kalgoorlie; non-payment of rent.
- 2768C—Western Mining Coroporation Limited; P.O. Box 71, Kalgoorlie; non-payment of rent.
- 2769C—Western Mining Corporation Limited; P.O. Box 71, Kalgoorlie; non-payment of rent.
- 2770C—Western Mining Corporation Limited; P.O. Box 71, Kalgoorlie; non-payment of rent.
- 2771C—Western Mining Corporation Limited; P.O. Box 71, Kalgoorlie; non-payment of rent.
- 2772C—Western Mining Corporation Limited; P.O. Box 71, Kalgoorlie; non-payment of rent.
- 2773C—Western Mining Corporation Limited; P.O. Box 71, Kalgoorlie; non-payment of rent.
- 2774C—Western Mining Corporation Limited; P.O. Box 71, Kalgoorlie; non-payment of rent.
- 2775C—Western Mining Corporation Limited; P.O. Box 71, Kalgoorlie; non-payment of rent.
- 2776C—Western Mining Corporation Limited; P.O. Box 71, Kalgoorlie; non-payment of rent.
- 2777C—Western Mining Corporation Limited; P.O. Box 71, Kalgoorlie; non-payment of rent.
- 2778C—Western Mining Corporation Limited; P.O. Box 71, Kalgoorlie; non-payment of rent.
- 2779C—Western Mining Corporation Limited; P.O. Box 71, Kalgoorlie; non-payment of rent.
- 2780C—Western Mining Corporation Limited; P.O. Box 71, Kalgoorlie; non-payment of rent.
- 2807C—Devine, Geoffrey Christopher; Melrose Station, Leonora; non-payment of rent and no Miners Right.
- 2808C—Devine, Geoffrey Christopher; Melrose Station, Leonora; non-payment of rent and no Miners Right.

- 2810C—Lalor, Michael; 1324 Hay Street, West Perth; non-payment of rent and no Miners Right.
- 2811C—Lalor, Michael; 1324 Hay Street, West Perth; non-payment of rent and no Miners Right.
- 2851C—Devine, Geoffrey Christopher; Melrose Station, Leonora; non-payment of rent and no Miners Right.
- 2852C—Devine, Geoffrey Christopher; Melrose Station, Leonora; non-payment of rent and no Miners Right.
- 2853C—Devine, Geoffrey Christopher; Melrose Station, Leonora; non-payment of rent and no Miners Right.
- 3607C—Amalgamated Petroleum N.L.; 505 St. Kilda Road, Melbourne; non-payment of rent and no Miners Right.
- 3608C—Amalgamated Petroleum N.L.; 505 St. Kilda Road, Melbourne; non-payment of rent and no Miners Right.
- 3609C—Amalgamated Petroleum N.L.; 505 St. Kilda Road, Melbourne; non-payment of rent and no Miners Right.
- 3610C—Amalgamated Petroleum N.L.; 505 St. Kilda Road, Melbourne; non-payment of rent and no Miners Right.
- 3622C—Amalgamated Petroleum N.L.; 505 St. Kilda Road, Melbourne; non-payment of rent and no Miners Right.
- 3625C—Amalgamated Petroleum N.L.; 505 St. Kilda Road, Melbourne; non-payment of rent and no Miners Right.
- 3626C—Amalgamated Petroleum N.L.; 505 St. Kilda Road, Melbourne; non-payment of rent and no Miners Right.
- 3627C—Amalgamated Petroleum N.L.; 505 St. Kilda Road, Melbourne; non-payment of rent and no Miners Right.
- 3629C—Amalgamated Petroleum N.L.; 505 St. Kilda Road, Melbourne; non-payment of rent and no Miners Right.
- 3630C—Amalgamated Petroleum N.I.; 505 St. Kilda Road, Melbourne; non-payment of rent and no Miners Right.
- 3633C—Amalgamated Petroleum N.L.; 505 St. Kilda Road, Melbourne; non-payment of rent and no Miners Right.
- 3634C—Amalgamated Petroleum N.L.; 505 St. Kilda Road, Melbourne; non-payment of rent and no Miners Right.
- 3635C—Amalgamated Petroleum N.L.; 505 St. Kilda Road, Melbourne; non-payment of rent and no Miners Right.
- 3636C—Amalgamated Petroleum N.L.; 505 St. Kilda Road, Melbourne; non-payment of rent and no Miners Right.
- 3637C—Amalgamated Petroleum N.L.; 505 St. Kilda Road, Melbourne; non-payment of rent and no Miners Right.
- 3638C—Amalgamated Petroleum N.L.; 505 St. Kilda Road, Melbourne; non-payment of rent and no Miners Right.
- 3639C—Amalgamated Petroleum N.L.; 505 St. Kilda Road, Melbourne; non-payment of rent and no Miners Right.
- 3640C—Amalgamated Petroleum N.L.; 505 St. Kilda Road, Melbourne; non-payment of rent and no Miners Right.
- 3641C—Amalgamated Petroleum N.L.; 505 St. Kilda Road, Melbourne; non-payment of rent and no Miners Right.
- 3642C—Amalgamated Petroleum N.L.; 505 St. Kilda Road, Melbourne; non-payment of rent and no Miners Right.
- 3643C—Amalgamated Petroleum N.L.; 505 St. Kilda Road, Melbourne; non-payment of rent and no Miners Right.
- 3645C—Amalgamated Petroleum N.L.; 505 St. Kilda Road, Melbourne; non-payment of rent and no Miners Right.
- 3646C—Amalgamated Petroleum N.L.; 505 St. Kilda Road, Melbourne; non-payment of rent and no Miners Right.

- 3648C—Amalgamated Petroleum N.L.; 505 St. Kilda Road, Melbourne; non-payment of rent and no Miners Right.
- 3650C—Amalgamated Petroleum N.L.; 505 St. Kilda Road, Melbourne; non-payment of rent and no Miners Right.
- 3654C—Amalgamated Petroleum N.L.; 505 St. Kilda Road, Melbourne; non-payment of rent and no Miners Right.
- 3658C—Amalgamated Petroleum N.L.; 505 St. Kilda Road, Melbourne; non-payment of rent and no Miners Right.
- 3660C—Amalgamated Petroleum N.L.; 505 St. Kilda Road, Melbourne; non-payment of rent and no Miners Right.
- 3670C—Amalgamated Petroleum N.L.; 505 St. Kilda Road, Melbourne; non-payment of rent and no Miners Right.
- 3672C—Amalgamated Petroleum N.L.; 505 St. Kilda Road, Melbourne; non-payment of rent and no Miners Right.
- 3673C—Amalgamated Petroleum N.L.; 505 St. Kilda Road, Melbourne; non-payment of rent and no Miners Right.
- 3674C—Amalgamated Petroleum N.L.; 505 St. Kilda Road, Melbourne; non-payment of rent and no Miners Right.
- 3675C—Amalgamated Petroleum N.L.; 505 St. Kilda Road, Melbourne; non-payment of rent and no Miners Right.
- 3676C—Amalgamated Petroleum N.L.; 505 St. Kilda Road, Melbourne; non-payment of rent and no Miners Right.
- 3685C—Amalgamated Petroleum N.L.; 505 St. Kilda Road, Melbourne; non-payment of rent and no Miners Right.
- 3686C—Amalgamated Petroleum N.L.; 505 St. Kilda Road, Melbourne; non-payment of rent and no Miners Right.
- 3689C—Amalgamated Petroleum N.L.; 505 St. Kilda Road, Melbourne; non-payment of rent and no Miners Right.
- 37/3785—Mazza, James Dino; Laverton, nonpayment of rent.
- 37/3836—Lone Star Exploration N.L.; 6th Floor, 71 Queens Road, Melbourne; nonpayment of rent and no Miners Right.
- 37/3852—Lone Star Exploration N.L.; 6th Floor, 71 Queens Road, Melbourne; nonpayment of rent and no Miners Right.
- 37/3853—Lone Star Exploration N.L.; 6th Floor, 71 Queens Road, Melbourne; nonpayment of rent and no Miners Right.
- 37/3886—Western Mining Corporation Limited; P.O. Box 71, Kalgoorlie; non-payment of rent.
- 37/3888—Western Mining Corporation Limited; P.O. Box 71, Kalgoorlie; non-payment of rent.
- 37/3889—Western Mining Corporation Limited; P.O. Box 71, Kalgoorlie; non-payment of rent.
- 37/3891—Western Mining Corporation Limited; P.O. Box 71, Kalgoorlie; non-payment of rent.
- 37/3892—Western Mining Corporation Limited; P.O. Box 71, Kalgoorlie; non-payment of rent.
- 37/3893—Western Mining Corporation Limited; P.O. Box 71, Kalgoorlie; non-payment of rent.
- 37/3894—Western Mining Corporation Limited; P.O. Box 71, Kalgoorlie; non-payment of rent.
- 37/3895—Western Mining Corporation Limited; P.O. Box 71, Kalgoorlie; non-payment of rent.
- 37/3896—Western Mining Corporation Limited: P.O. Box 71, Kalgoorlie; non-payment of rent.
- 37/3897—Western Mining Corporation Limited; P.O. Box 71, Kalgoorlie; non-payment of rent.

- 37/3898—Western Mining Corporation Limited; P.O. Box 71, Kalgoorlie; non-payment of rent.
- 37/3899—Western Mining Corporation Limited; P.O. Box 71, Kalgoorlie; non-payment of rent.
- 37/3902—Western Mining Corporation Limited; P.O. Box 71, Kalgoorlie; non-payment of rent.
- 37/3903—Western Mining Corporation Limited; P.O. Box 71, Kalgoorlie; non-payment of rent.
- 37/3904—Western Mining Corporation Limited; P.O. Box 71, Kalgoorlie; non-payment of rent.
- 37/3905—Western Mining Corporation Limited; P.O. Box 71, Kalgoorlie; non-payment of rent.
- 37/3906—Western Mining Corporation Limited; P.O. Box 71, Kalgoorlie; non-payment of rent.
- 37/3907—Western Mining Corporation Limited; P.O. Box 71, Kalgoorlie; non-payment of rent.
- 37/3908—Western Mining Corporation Limited; P.O. Box 71, Kalgoorlie; non-payment of rent.
- 37/3910—Western Mining Corporation Limited; P.O. Box 71, Kalgoorlie; non-payment of rent.
- 37/3913—Western Mining Corporation Limited; P.O. Box 71, Kalgoorlie; non-payment of rent.
- 37/3915—Western Mining Corporation Limited; P.O. Box 71, Kalgoorlie; non-payment of rent.
- 37/3919—Lone Star Exploration N.L.; 6th Floor, 71 Queens Road, Melbourne; nonpayment of rent and no Miners Right.
- 37/3920—Lone Star Exploration N.L.; 6th Floor, 71 Queens Road, Melbourne; nonpayment of rent and no Miners Right.
- 37/3936—Western Mining Corporation Limited; P.O. Box 71, Kalgoorlie; non-payment of rent.
- 37/3939—Western Mining Corporation Limited; P.O. Box 71, Kalgoorlie; non-payment of rent.
- 37/3941—Lalor, Michael; 1324 Hay Street, West Perth; non-payment of rent and no Miners Right.
- 37/3981—Lone Star Exploration N.L.; 6th Floor, 71 Queens Road, Melbourne; nonpayment of rent and no Miners Right.
- 37/3982—Lone Star Exploration N.L.; 6th Floor, 71 Queens Road, Melbourne; nonpayment of rent and no Miners Right.
- 37/4009—Amalgamated Petroleum N.L.; 505 St. Kilda Road, Melbourne; non-payment of rent and no Miners Right.
- 37/4010—Amalgamated Petroleum N.L.; 505 St. Kilda Road, Melbourne; non-payment of rent and no Miners Right.
- 37/4015—Amalgamated Petroleum N.L.; 505 St. Kilda Road, Melbourne; non-payment of rent and no Miners Right.
- 37/4018—Amalgamated Petroleum N.L.; 505 St. Kilda Road, Melbourne; non-payment of rent and no Miners Right.
- 37/4019—Amalgamated Petroleum N.L.; 505 St. Kilda Road, Melbourne; non-payment of rent and no Miners Right.
- 37/4021—Amalgamated Petroleum N.L.; 505 St. Kilda Road, Melbourne; non-payment of rent and no Miners Right.
- 37/4022—Amalgamated Petroleum N.L.; 505 St. Kilda Road, Melbourne; non-payment of rent and no Miners Right.
- 37/4024—Amalgamated Petroleum N.L.; 505 St. Kilda Road, Melbourne; non-payment of rent and no Miners Right.
- 37/4026—Amalgamated Petroleum N.L.; 505 St. Kilda Road, Melbourne; non-payment of rent and no Miners Right.

- 37/4030—Amalgamated Petroleum N.L.; 505 St. Kilda Road, Melbourne; non-payment of rent and no Miners Right.
- 37/4031—Amalgamated Petroleum N.L.; 505 St. Kilda Road, Melbourne; non-payment of rent and no Miners Right.
- 37/4033—Amalgamated Petroleum N.L.; 505 St. Kilda Road, Melbourne; non-payment of rent and no Miners Right.
- 37/4035—Amalgamated Petroleum N.L.; 505 St. Kilda Road, Melbourne; non-payment of rent and no Miners Right.
- 37/4036—Amalgamated Petroleum N.L.; 505 St. Kilda Road, Melbourne; non-payment of rent and no Miners Right.
- 37/4038—Amalgamated Petroleum N.L.; 505 St. Kilda Road, Melbourne; non-payment of rent and no Miners Right.
- 37/4040—Amalgamated Petroleum N.L.; 505 St. Kilda Road, Melbourne; non-payment of rent and no Miners Right.
- 37/4041—Amalgamated Petroleum N.L.; 505 St. Kilda Road, Melbourne; non-payment of rent and no Miners Right.
- 37/4043—Amalgamated Petroleum N.L.; 505 St. Kilda Road, Melbourne; non-payment of rent and no Miners Right.
- 37/4044—Amalgamated Petroleum N.L.; 505 St. Kilda Road, Melbourne; non-payment of rent and no Miners Right.
- 37/4045—Amalgamated Petroleum N.L.; 505 St. Kilda Road, Melbourne; non-payment of rent and no Miners Right.
- 37/4046—Amalgamated Petroleum N.L.; 505 St. Kilda Road, Melbourne; non-payment of rent and no Miners Right.
- 37/4047—Amalgamtaed Petroleum N.L.; 505 St. Kilda Road, Melbourne; non-payment of rent and no Miners Right.
- 37/4048—Amalgamated Petroleum N.L.; 505 St. Kilda Road, Melbourne; non-payment of rent and no Miners Right.
- 37/4123—Western Mining Corporation Limited; P.O. Box 71, Kalgoorlie; non-payment of rent.
- 37/4124—Western Mining Corporation Limited; P.O. Box 71, Kalgoorlie; non-payment of rent.
- 37/4125—Western Mining Corporation Limited; P.O. Box 71, Kalgoorlie; non-payment of rent.
- 37/4126—Western Mining Corporation Limited; P.O. Box 71, Kalgoorlie; non-payment of rent.
- 37/4127—Western Mining Corporation Limited; P.O. Box 71, Kalgoorlie; non-payment of rent.
- 37/4128—Western Mining Corporation Limited; P.O. Box 71, Kalgoorlie; non-payment of rent.
- 37/4129—Western Mining Corporation Limited; P.O. Box 71, Kalgoorlie; non-payment of rent.
- 37/4130—Western Mining Corporation Limited; P.O. Box 71, Kalgoorlie; non-payment of rent.
- 37/4131—Western Mining Corporation Limited; P.O. Box 71, Kalgoorlie; non-payment of rent.
- 37/4132—Western Mining Corporation Limited; P.O. Box 71, Kalgoorlie; non-payment of rent.
- 37/4133—Western Mining Corporation Limited; P.O. Box 71, Kalgoorlie; non-payment of rent.
- 37/4134—Western Mining Corporation Limited; P.O. Box 71, Kalgoorlie; non-payment of rent.
- 37/4135—Western Mining Corporation Limited; P.O. Box 71, Kalgoorlie; non-payment of rent.
- 37/4136—Western Mining Corporation Limited; P.O. Box 71, Kalgoorlie; non-payment of rent.

- 37/4137—Western Mining Corporation Limited; P.O. Box 71, Kalgoorlie; non-payment of rent.
- 37/4138—Western Mining Corporation Limited; P.O. Box 71, Kalgoorlie; non-payment of rent.
- 37/4140—Western Mining Corporation Limited; P.O. Box 71, Kalgoorlie; non-payment of rent.
- 37/4141—Western Mining Corporation Limited; P.O. Box 71, Kalgoorlie; non-payment of rent.
- 37/4143—Western Mining Corporation Limited; P.O. Box 71, Kalgoorlie; non-payment of rent.
- 37/4144—Western Mining Corporation Limited; P.O. Box 71, Kalgoorlie; non-payment of rent.
- 37/4357—Derry Michener & Booth Pty. Ltd.; G.P.O.
 Box P1235, Perth; non-payment of rent
 and no Miners Right.
- 37/4358—Derry Michener & Booth Pty. Ltd.; G.P.O. Box P1235, Perth; non-payment of rent and no Miners Right.
- 37/4385—Western Mining Corporation Limited; P.O. Box 71, Kalgoorlie; non-payment of rent.
- 37/4386—Western Mining Corporation Limited; P.O. Box 71, Kalgoorlie; non-payment of rent.
- 37/4387—Western Mining Corporation Limited; P.O. Box 71, Kalgoorlie; non-payment of rent.
- 37/4388—Western Mining Corporation Limited; P.O. Box 71, Kalgoorlie; non-payment of rent.
- 37/4389—Western Mining Corporation Limited; P.O. Box 71, Kalgoorlie; non-payment of rent.
- 37/4504—Amoco Minerals Australia Company; 5
 Mill Street, Perth; non-payment of rent
 and no Miners Right.
- 37/4505—Amoco Minerals Australia Company; 5 Mill Street, Perth; non-payment of rent and no Miners Right.
- 37/4506—Amoco Minerals Australia Company; 5 Mill Street, Perth; non-payment of rent and no Miners Right.
- 37/4507—Amoco Minerals Australia Company; 5 Mill Street, Perth; non-payment of rent and no Miners Right.
- 37/4508—Amoco Minerals Australia Company; 5 Mill Street, Perth; non-payment of rent and no Miners Right.
- 37/4509—Amoco Minerals Australia Company; 5 Mill Street, Perth; non-payment of rent and no Miners Right.
- 37/4530—Amalgamated Petroleum N.L.; 505 St. Kilda Road, Melbourne; non-payment of rent.
- 37/4531—Amalgamated Petroleum N.L.; 50 St. Kilda Road, Melbourne; non-payment of rent.
- 37/4532—Amalgamated Petroleum N.L.; 505 St. Kilda Road, Melbourne; non-payment of rent.
- 37/4533—Amalgamated Petroleum N.L.; 505 St. Kilda Road, Melbourne; non-payment of rent.
- 37/4534—Amalgamated Petroleum N.L.; 505 St. Kilda Road, Melbourne; non-payment of rent.
- 37/4535—Amalgamated Petroleum N.L.; 505 St. Kilda Road, Melbourne; non-payment of rent.
- 37/4536—Amalgamated Petroleum N.L.; 505 St. Kilda Road, Melbourne; non-payment of rent.
- 37/4537—Amalgamated Petroleum N.L.; 505 St. Kilda Road, Melbourne; non-payment of rent.

- 37/4538—Amalgamated Petroleum N.L.; 505 St. Kilda Road, Melbourne; non-payment of rent.
- 37/4539—Amalgamated Petroleum N.L.; 505 St. Kilda Road, Melbourne; non-payment of rent.
- 37/4540—Amalgamated Petroleum N.L.; 505 St. Kilda Road, Melbourne; non-payment of rent.
- 37/4541—Amalgamated Petroleum N.L.; 505 St. Kilda Road, Melbourne; non-payment of rent.
- 37/4542—Amalgamated Petroleum N.L.; 505 St. Kilda Road, Melbourne; non-payment of rent.
- 37/4543—Amalgamated Petroleum N.L.; 505 St. Kilda Road, Melbourne; non-payment of rent.
- 37/4544—Amalgamated Petroleum N.L.; 505 St. Kilda Road, Melbourne; non-payment of rent.
- 37/4545—Amalgamated Petroleum N.L.; 505 St. Kilda Road, Melbourne; non-payment of rent.
- 37/4546—Amalgamated Petroleum N.L.; 505 St. Kilda Road, Melbourne; non-payment of rent
- 37/4547—Amalgamated Petroleum N.L.; 505 St. Kilda Road, Melbourne; non-payment of rent.
- 37/4548—Amalgamated Petroleum N.L.; 505 St. Kilda Road, Melbourne; non-payment of rent.
- 37/4549—Amalgamated Petroleum N.L.; 500 St. Kilda Road, Melbourne; non-payment of rent.
- 37/4550—Amalgamated Petroleum N.L.; 505 St. Kilda Road, Melbourne; non-payment of rent.
- 37/4551—Amalgamated Petroleum N.L.; 505 St. Kilda Road, Melbourne; non-payment of rent.
- 37/4552—Amalgamated Petroleum N.L.; 505 St. Kilda Road, Melbourne; non-payment of rent.
- 37/4553—Amalgamated Petroleum N.L.; 505 St. Kilda Road, Melbourne; non-payment of rent.
- 37/4555—Money, John Robert Venn; Weebo Station, Leonora; non-payment of rent.
- 37/4556—Money, John Robert Venn; Weebo Station, Leonora; non-payment of rent.
- 37/4557—Money, John Robert Venn; Weebo Station, Leonora; non-payment of rent.
- 37/4558—Money, John Robert Venn; Weebo Station, Leonora; non-payment of rent.
- 37/4559—Money, John Robert Venn; Weebo Station, Leonora; non-payment of rent.
- 37/4624—International Nickel Australia Limited; P.O. Box 512, West Perth; non-payment of rent.
- 37/4625—International Nickel Australia Limited; P.O. Box 512, West Perth; non-payment of rent.
- 37/4626—International Nickel Australia Limited; P.O. Box 512, West Perth; non-payment of rent.
- 37/4627—International Nickel Australia Limited; P.O. Box 512, West Perth; non-payment of rent.
- 37/4628—International Nickel Australia Limited; P.O. Box 512, West Perth; non-payment of rent.
- 37/4629—International Nickel Australia Limited; P.O. Box 512, West Perth; non-payment of rent.
- 37/4630—International Nickel Australia Limited; P.O. Box 512, West Perth; non-payment of rent.
- 37/4631—International Nickel Australia Limited; P.O. Box 512, West Perth; non-payment of rent.

- 37/4632—International Nickel Australia Limited; P.O. Box 512, West Perth; non-payment of rent.
- 37/4641—Amoco Minerals Australia Company; 5 Mill Street, Perth; non-payment of rent and no Miners Right.
- 37/4646—Amalgamated Petroleum N.L.; 505 St. Kilda Road, Melbourne; non-payment of rent and no Miners Right.
- 37/4647—Amalgamated Petroleum N.L.; 505 St. Kilda Road, Melbourne; non-payment of rent and no Miners Right.
- 37/4677—Western Mining Corporation Limited; P.O. Box 71, Kalgoorlie; non-payment of rent.
- 37/4678—Western Mining Corporation Limited; P.O. Box 71, Kalgoorlie; non-payment of rent.
- 37/4679—Western Mining Corporation Limited; P.O. Box 71, Kalgoorlie; non-payment of rent.
- 37/4680—Western Mining Corporation Limited; P.O. Box 71, Kalgoorlie; non-payment of rent.
- 37/4681—Western Mining Corporation Limited; P.O. Box 71, Kalgoorlie; non-payment of rent.
- 37/4682—Western Mining Corporation Limited; P.O. Box 71, Kalgoorlie; non-payment of rent.
- 37/4683—Western Mining Corporation Limited; P.O. Box 71, Kalgoorlie; non-payment of rent.
- 37/4708—Minerals Mining and Metallurgy Limited; 23 Peel Street, Adelaide; non-payment of rent and no Miners Right.
- 37/4709—Minerals Mining and Metallurgy Limited; 23 Peel Street, Adelaide; non-payment of rent and no Miners Right.
- 37/4710—Minerals Mining and Metallurgy Limited; 23 Peel Street, Adelaide; non-payment of rent and no Miners Right.
- 37/4711—Minerals Mining and Metallurgy Limited; 23 Peel Street, Adelaide; non-payment of rent and no Miners Right.
- 37/4712—Minerals Mining and Metallurgy Limited; 23 Peel Street, Adelaide; non-payment of rent and no Miners Right.
- 37/4713—Minerals Mining and Metallurgy Limited; 23 Peel Street, Adelaide; non-payment of rent and no Miners Right.
- 37/4714—Minerals Mining and Metallurgy Limited; 23 Peel Street, Adelaide; non-payment of rent and no Miners Right.
- 37/4762—Minerals Mining and Metallurgy Limited; 23 Peel Street, Adelaide; non-payment of rent and no Miners Right.
- 37/4763—Minerals Mining and Metallurgy Limited; 23 Peel Street, Adelaide; non-payment of rent and no Miners Right.
- 37/4764—Minerals Mining and Metallurgy Limited; 23 Peel Street, Adelaide; non-payment of rent and no Miners Right.
- 37/4765—Minerals Mining and Metallurgy Limited; 23 Peel Street, Adelaide; non-payment of rent and no Miners Right.
- 37/4766—Minerals Mining and Metallurgy Limited; 23 Peel Street, Adelaide; non-payment of rent and no Miners Right.
- 37/4767—Minerals Mining and Metallurgy Limited; 23 Peel Street, Adelaide; non-payment of rent and no Miners Right.
- 37/4768—Minerals Mining and Metallurgy Limited; 23 Peel Street, Adelaide; non-payment of rent and no Miners Right.
- 37/4769—Minerals Mining and Metallurgy Limited; 23 Peel Street, Adelaide; non-payment of rent and no Miners Right.
- 37/4770—Minerals Mining and Metallurgy Limited; 23 Peel Street, Adelaide; non-payment of rent and no Miners Right.

- 37/4775—Money, John Robert Venn; Weebo Station, Leonora; non-payment of rent. Garden Areas.
 - 25C—Miller, Frederick; Leonora; non-payment of rent and no Miners Right.
 - 37/90—Muir, Peter; Leonora; non-payment of rent and no Miners Right. Water Rights.
 - 216C—Bell, John; P.O. Box 56, Leonora; non-payment of rent and no Miners Right.
 - 219C—Hadfield, Neil Winton; P.O. Box 28, Leonora; non-payment of rent.
 - 203C—McLure, James Colin; Tarmoola Station, Leonora; non-payment of rent and no Miners Right.
 - McLure, Joyce; Tarmoola Station, Leonora; non-payment of rent and no Miners Right.
 - Hyman, Samuel; Tarmoola Station, Leonora; non-payment of rent and no Miners Right.
 - Hyman Betty; Tarmoola Station, Leonora; non-payment of rent and no Miners Right.
 - Oldham, Robert Russell; 1A Clarendon Street, Cottesloe; non-payment of rent and no Miners Right.
 - Oldham, Mary Shenton; 1A Clarendon Street, Cottesloe; non-payment of rent and no Miners Right.

MT. MARGARET GOLDFIELD.

Mt. Margaret.

- 26T—Utah Development Company; 40 Richardson Street, West Perth; non-payment of rent and no Miners Right.
- 27T—Utah Development Company; 40 Richardson Street, West Perth; non-payment of rent and no Miners Right.
- 28T—Utah Development Company; 40 Richardson Street, West Perth; non-payment of rent and no Miners Right.
- 29T—Utah Development Company: 40 Richardson Street, West Perth; non-payment of rent and no Miners Right.
- 30T—Utah Development Company; 40 Richardson Street, West Perth; non-payment of rent and no Miners Right.
- 31T—Utah Development Company; 40 Richardson Street, West Perth; non-payment of rent and no Miners Right.
- 126T—Samin Limited; G.P.O. Box 2452; Adelaide; non-payment of rent.
- 134T—Samin Limited; G.P.O. Box 2452, Adelaide; non-payment of rent.
- 135T—Samin Limited; G.P.O. Box 2452, Adelaide; non-payment of rent.
- 136T—Samin Limited; G.P.O. Box 2452 Adelaide; non-payment of rent.
- 315T—Timor Oil Limited; 505 St. Kilda Road, Melbourne; non-payment of rent and no Miners Right.
- 316T—Timor Oil Limited; 505 St. Kilda Road, Melbourne; non-payment of rent and no Miners Right.
- 317T—Timor Oil Limited; 505 St. Kilda Road, Melbourne; non-payment of rent and no Miners Right.
- 318T—Timor Oil Limited; 505 St. Kilda Road, Melbourne; non-payment of rent and no Miners Right.
- 319T—Timor Oil Limited; 505 St. Kilda Road, Melbourne; non-payment of rent and no Miners Right.
- 320T—Timor Oil Limited; 505 St. Kilda Road, Melbourne; non-payment of rent and no Miners Right.
- 374T—Utah Development Company; 40 Richardson Street, West Perth, non-payment of rent and no Miners Right.

- 375T—Utah Development Company; 40 Richardson Street, West Perth; non-payment of rent and no Miners Right.
- 379T—Utah Development Company; 40 Richardson Street, West Perth; non-payment of rent and no Miners Right.
- 618T—Kia Ora Gold Corporation No Liability; P.O. Box 151, Southern Cross; nonpayment of rent.
- 648T—Kia Ora Gold Corporation No Liability; P.O. Box 151, Southern Cross; nonpayment of rent.
- 652T—Kia Ora Gold Corporation No Liability; P.O. Box 151, Southern Cross; non-payment of rent.
- 654T—Kia Ora Gold Corporation No Liability; P.O. Box 151, Southern Cross; nonpayment of rent.
- 655T—Kia Ora Gold Corporation No Liability; P.O. Box 151, Southern Cross; nonpayment of rent.
- 658T—Kia Ora Gold Corporation No Liability; P.O. Box 151, Southern Cross; non-payment of rent.
- 687T—Scamander Mining Corporation N.L.; 49
 Bay Street, Double Bay; non-payment of rent and no Miners Right.
- 696T—Scamander Mining Corporation N.L.; 49 Bay Street, Double Bay; non-payment of rent and no Miners Right.
- 697T—Scamander Mining Corporation N.L.; 49 Bay Street, Double Bay; non-payment of rent and no Miners Right.
- 700T—Scamander Mining Corporation N.L.; 49
 Bay Street, Double Bay; non-payment of rent and no Miners Right.
- 712T—Scamander Mining Corporation N.L.; 49
 Bay Street, Double Bay; non-payment of rent and no Miners Right.
- 713T—Scamander Mining Corporation N.L.; 49
 Bay Street, Double Bay; non-payment of rent and no Miners Right.
- 717T—Scamander Mining Corporation N.L.; 49
 Bay Street, Double Bay; non-payment of rent and no Miners Right.
- 726T—Nickel Mines Limited; 2 Railway Parade, Burwood; non-payment of rent and no Miners Right.
- 727T—Nickel Mines Limited; 2 Railway Parade, Burwood; non-payment of rent and no Miners Right.
- 728T—Nickel Mines Limited; 2 Railway Parade, Burwood; non-payment of rent and no Miners Right.
- 771T—Mascot Mills Limited; 61 Stewart Street, Richmond; non-payment of rent and no Miners Right.
- 772T—Mascot Mills Limited; 61 Stewart Street, Richmond; non-payment of rent and no Miners Right.
- 773T—Mascot Mills Limited; 61 Stewart Street, Richmond; non-payment of rent and no Miners Right.
- 926T—North Flinders Mines Limited; G.P.O. Box 2452, Adelaide; non-payment of rent and no Miners Right. Samin Limited; G.P.O. Box 2452, Adelaide; non-payment of rent.
- 927T—North Flinders Mines Limited; G.P.O. Box 2452, Adelaide; non-payment of rent and no Miners Right. Samin Limited; G.P.O. Box 2452, Adelaide; non-payment of rent.
- 928T—North Flinders Mines Limited; G.P.O.
 Box 2452, Adelaide; non-payment of rent and no Miners Right.
 Samin Limited; G.P.O. Box 2452, Adelaide; non-payment of rent.
- 929T—North Flinders Mines Limited; G.P.O. Box 2452, Adelaide; non-payment -of rent and no Miners Right. Samin Limited; G.P.O. Box 2452, Adelaide; non-payment of rent.

- 930T—North Flinders Mines Limited; G.P.O.
 Box 2452, Adelaide; non-payment of
 rent and no Miners Right.
 Samin Limited; G.P.O. Box 2452, Adelaide; non-payment of rent.
- 931T—North Flinders Mines Limited; G.P.O.
 Box 2452, Adelaide; non-payment of
 rent and no Miners Right.
 Samin Limited; G.P.O. Box 2452, Adelaide; non-payment of rent.
- 932T—North Flinders Mines Limited; G.P.O.
 Box 2452, Adelaide; non-payment of
 rent and no Miners Right.
 Samin Limited; G.P.O. Box 2452, Adelaide; non-payment of rent.
- 933T—North Flinders Mines Limited; G.P.O. Box 2452, Adelaide; non-payment of rent and no Miners Right. Samin Limited; G.P.O. Box 2452, Adel-
- aide; non-payment of rent.

 934T—North Flinders Mines Limited; G.P.O.
 Box 2452, Adelaide; non-payment of rent and no Miners Right.

Samin Limited; G.P.O. Box 2452, Adelaide; non-payment of rent.

- 935T—North Flinders Mines Limited; G.P.O.
 Box 2452, Adelaide; non-payment of rent and no Miners Right.
 Samin Limited; G.P.O. Box 2452, Adelaide; non-payment of rent.
- 936T—North Flinders Mines Limited; G.P.O.
 Box 2452, Adelaide; non-payment of rent and no Miners Right.
 Samin Limited; G.P.O. Box 2452, Adelaide; non-payment of rent.
- 937T—North Flinders Mines Limited; G.P.O. Box 2452, Adelaide; non-payment of rent and no Miners Right.

 Samin Limited; G.P.O. Box 2452, Adelaide; non-payment of rent.
- 938T—North Flinders Mines Limited; G.P.O.
 Box 2452, Adelaide; non-payment of rent and no Miners Right.
 Samin Limited; G.P.O. Box 2452, Adelaide; non-payment of rent.
- 939T—North Flinders Mines Limited; G.P.O.
 Box 2452, Adelaide; non-payment of rent and no Miners Right.
 Samin Limited; G.P.O. Box 2452, Adelaide; non-payment of rent.
- 940T—North Flinders Mines Limited; G.P.O. Box 2452, Adelaide; non-payment of rent and no Miners Right. Samin Limited; G.P.O. Box 2452, Adelaide; non-payment of rent.
- 941T—North Flinders Mines Limited; G.P.O. Box 2452, Adelaide; non-payment of rent and no Miners Right. Samin Limited; G.P.O. Box 2452, Adelaide; non-payment of rent.
- 942T—North Flinders Mines Limited; G.P.O. Box 2452, Adelaide; non-payment of rent and no Miners Right. Samin Limited; G.P.O. Box 2452, Adelaide; non-payment of rent.
- 943T—North Flinders Mines Limited; G.P.O. Box 2452, Adelaide; non-payment of rent and no Miners Right. Samin Limited; G.P.O. Box 2452, Adelaide; non-payment of rent.
- 944T—North Flinders Mines Limited; G.P.O. Box 2452, Adelaide; non-payment of rent and no Miners Right. Samin Limited; G.P.O. Box 2452, Adelaide; non-payment of rent.
- 945T—North Flinders Mines Limited; G.P.O. Box 2452, Adelaide; non-payment of rent and no Miners Right. Samin Limited; G.P.O. Box 2452, Adelaide; non-payment of rent.
- 946T—North Flinders Mines Limited; G.P.O. Box 2452, Adelaide; non-payment of rent and no Miners Right. Samin Limited; G.P.O. Box 2452, Adelaide; non-payment of rent.

- Flinders Mines Limited; G.P.O 947T-North Box 2452, Adelaide; non-payment of rent and no Miners Right.
 - Samin Limited; G.P.O. Box 2452, Adelaide; non-payment of rent.
- 948T—North Flinders Mines Limited; G.P.O. Box 2452, Adelaide; non-payment of rent and no Miners Right. Samin Limited; G.P.O. Box 2452, Adelnon-payment of

aide; non-payment of rent.

- 949T—North Flinders Mines Limited, G.P.O. Box 2452, Adelaide; non-payment of rent and no Miners Right. Samin Limited; G.P.O. Box 2452, Adelaide; non-payment of rent.
- 950T-North Flinders Mines Limited; G.P.O. Box 2452, Adelaide; non-payment of rent and no Miners Right. Samin Limited; G.P.O. Box 2452, Adel-aide; non-payment of rent.
- 951T—North Flinders Mines Limited; G.P.O.
 Box 2452, Adelaide; non-payment of rent and no Miners Right.
 Samin Limited; G.P.O. Box 2452, Adelaide; non-payment of rent.
- 952T-North Flinders Mines Limited; G.P.O. Box 2452, Adelaide; non-payment of rent and no Miners Right.
 Samin Limited; G.P.O. Box 2452, Adelaide; non-payment of rent.
- 953T-North Flinders Mines Limited; G.P.O. Box 2452, Adelaide; non rent and no Miners Right. non-payment of Samin Limited; G.P.O. Box 2452, Adelaide; non-payment of rent.
- 954T—North Flinders Mines Limited; G.P.O. Box 2452, Adelaide; non-payment of rent and no Miners Right. Samin Limited; G.P.O. Box 2452, Adelaide; non-payment of rent.
- 955T—North Flinders Mines Limited; G.P.O. Box 2452, Adelaide; non-payment of rent and no Miners Right. Samin Limited; G.P.O. Box 2452, Adelaide; non-payment of rent.
- 956T—North Flinders Mines Limited; G.P.O. Box 2452, Adelaide; non-payment of rent and no Miners Right.
 Samin Limited; G.P.O. Box 2452, Adelaide; non-payment of rent.
- 957T-North Flinders Mines Limited; G.P.O. Box 2452, Adelaide; non-payment of rent and no Miners Right. Samin Limited; G.P.O. Box 2452, Adelaide; non-payment of rent.
- 958T-North Flinders Mines Limited; G.P.O. Box 2452, Adelaide; non-payment of rent and no Miners Right. Samin Limited; G.P.O. Box 2452, Adelaide; non-payment of rent.
- 959T-North Flinders Mines Limited; G.P.O. Box 2452, Adelaide; non-payment of rent and no Miners Right. Samin Limited; G.P.O. Box 2452, Adelaide;

non-payment of rent.

- 960T-North Flinders Mines Limited; G.P.O. Box 2452, Adelaide; non-payment of rent and no Miners Right. Samin Limited; G.P.O. Box 2452, Adelaide; non-payment of rent.
- 961T-North Flinders Mines Limited; G.P.O. Box 2452, Adelaide; non-payment of rent and no Miners Right. Samin Limited; G.P.O. Box 2452, Adelaide; non-payment of rent.
- 962T-North Flinders Mines Limited; G.P.O. Box 2452, Adelaide; non-payment of rent and no Miners Right.
 - Samin Limited; G.P.O. Box 2452, Adelaide; non-payment of rent.
- 963T-North Flinders Mines Limited; G.P.O. Box 2452, Adelaide; non-payment of rent and no Miners Right. Samin Limited; G.P.O. Box 2452, Adelaide; non-payment of rent.

- 964T-North Flinders Mines Limited; G.P.O. Box 2452, Adelaide; non-payment of rent and no Miners Right.
 - Samin Limited; G.P.O. Box 2452, Adelaide; non-payment of rent.
- 965T-North Flinders Mines Limited; G.P.O. Box 2452, Adelaide; non-payment of rent and
 - no Miners Right. Samin Limited; G.P.O. Box 2452, Adelaide; non-payment of rent.
- 966T—North Flinders Mines Limited; G.P.O. Box 2452, Adelaide; non-payment of rent and no Miners Right.
 - Samin Limited; G.P.O. Box 2452, Adelaide; non-payment of rent.
- 967T—North Flinders Mines Limited; G.P.O. Box 2452, Adelaide; non-payment of rent and no Miners Right.

Samin Limited; G.P.O. Box 2452, Adelaide; non-payment of rent.

- 968T—North Flinders Mines Limited; G.P.O. Box 2452, Adelaide; non-payment of rent and no Miners Right. Samin Limited; G.P.O. Box 2452, Adelaide; non-payment of rent.
- 969T—North Flinders Mines Limited; G.P.O. Box 2452, Adelaide; non-payment of rent and no Miners Right.
 Samin Limited; G.P.O. Box 2452, Adelaide; non-payment of rent.
- 970T-North Flinders Mines Limited; G.P.O. Box 2452, Adelaide; non-payment of rent and no Miners Right.

 Samin Limited; G.P.O. Box 2452, Adelaide; non-payment of rent.

- 971T—North Flinders Mines Limited; G.P.O. Box 2452, Adelaide; non-payment of rent and no Miners Right.
 - Samin Limited; G.P.O. Box 2452, Adelaide: non-payment of rent.
- 972T-North Flinders Mines Limited; G.P.O. Box 2452, Adelaide; non-payment of rent and no Miners Right. Samin Limited; G.P.O. Box 2452, Adelaide:
 - non-payment of rent.
- 973T—North Flinders Mines Limited; G.P.O. Box 2452, Adelaide; non-payment of rent and no Miners Right.
 - Samin Limited; G.P.O. Box 2452, Adelaide: non-payment of rent.
- 974T—North Flinders Mines Limited; G.P.O. Box 2452, Adelaide; non-payment of rent and no Miners Right.
 - Samin Limited; G.P.O. Box 2452, Adelaide: non-payment of rent.
- 975T—North Flinders Mines Limited; G.P.O. Box 2452, Adelaide; non-payment of rent and no Miners Right. Samin Limited; G.P.O. Box 2452, Adelaide;
 - non-payment of rent.
- 976T—North Flinders Mines Limited; G.P.O. Box 2452, Adelaide; non-payment of rent and no Miners Right.
 - Samin Limited; G.P.O. Box 2452, Adelaide; non-payment of rent.
- 978T—North Flinders Mines Limited; G.P.O. Box 2452, Adelaide; non-payment of rent and no Miners Right. Samin Limited; G.P.O. Box 2452, Adelaide; non-payment of rent.
- 1370T—North Flinders Mines Limited; G.P.O. Box 2452, Adelaide; non-payment of rent and no Miners Right.
 - Samin Limited; G.P.O. Box 2452, Adelaide; non-payment of rent.
- 1371T—North Flinders Mines Limited; G.P.O. Box 2452, Adelaide; non-payment of rent and no Miners Right.
 - Samin Limited; G.P.O. Box 2452, Adelaide; non-payment of rent.
- 1372T—North Flinders Mines Limited; G.P.O. Box 2452, Adelaide; non-payment of rent and no Miners Right. Samin Limited; G.P.O. Box 2452, Adelaide; non-payment of rent.

- 1373T—North Flinders Mines Limited; G.P.O. Box 2452, Adelaide; non-payment of rent and no Miners Right.
 Samin Limited; G.P.O. Box 2452, Adelaide; non-payment of rent.
- 1374T-North Flinders Mines Limited; G.P.O. Box 2452, Adelaide; non-payment of rent and no Miners Right.
 - Samin Limited; G.P.O. Box 2452, Adelaide; non-payment of rent.
- 1375T-North Flinders Mines Limited; G.P.O. Box 2452, Adelaide; non-payment of rent and
 - no Miners Right. Samin Limited; G.P.O. Box 2452, Adelaide; non-payment of rent.
- 1376T—North Flinders Mines Limited; G.P.O. Box 2452, Adelaide; non-payment of rent and no Miners Right.
 - Samin Limited; G.P.O. Box 2452, Adelaide; non-payment of rent.
- 1377T—North Flinders Mines Limited; G.P.O. Box 2452, Adelaide; non-payment of rent and no Miners Right.
 - Samin Limited; G.P.O. Box 2452, Adelaide; non-payment of rent.
- 2114T-Timor Oil Limited; 505 St. Kilda Road, Melbourne; non-payment of rent and no Miners Right.
- 2186T—Poseidon Limited; G.P.O. Box Adelaide; non-payment of rent.
- 2187T—Poseidon Limited; G.P.O. Box Adelaide; non-payment of rent. 2452.
- 2343T—Leahy, Stephen John; Laverton; non-payment of rent and no Miners Right. Douglas, William Charles; Laverton; nonpayment of rent and no Miners Right.
- 5521T-Timor Oil Limited; 505 St. Kilda Road, Melbourne; non-payment of rent and no Miners Right.
- 5522T-Timor Oil Limited; 505 St. Kilda Road, Melbourne; non-payment of rent and no Miners Right.
- 5524T—Timor Oil Limited; 505 St. Kilda Road, Melbourne; non-payment of rent and no Miners Right.
- 5526T-Timor Oil Limited; 505 St. Kilda Road, Melbourne; non-payment of rent and no Miners Right.
- 5527T—Timor Oil Limited; 505 St. Kilda Road, Melbourne; non-payment of rent and no Miners Right.
- 5528T-Timor Oil Limited; 505 St. Kilda Road, Melbourne; non-payment of rent and no Miners Right.
- 5529T—Timor Oil Limited; 505 St. Kilda Road, Melbourne; non-payment of rent and no Miners Right.
- 5530T-Timor Oil Limited; 505 St. Kilda Road, Melbourne; non-payment of rent and no Miners Right.
- 5532A T—Timor Oil Limited; 505 St. Kilda Road, Melbourne; non-payment of rent and no Miners Right.
- 5532T-Timor Oil Limited; 505 St. Kilda Road, Melbourne; non-payment of rent and no Miners Right.
- 5533T—Timor Oil Limited; 505 St. Kilda Road, Melbourne; non-payment of rent and no Miners Right.
- 5534T-Timor Oil Limited; 505 St. Kilda Road, Melbourne; non-payment of rent and no Miners Right.
- 5535T-Timor Oil Limited; 505 St. Kilda Road, Melbourne; non-payment of rent and no Miners Right.
- 5536T—Timor Oil Limited; 505 St. Kilda Road, Melbourne; non-payment of rent and no Miners Right.
- 5537T-Timor Oil Limited; 505 St. Kilda Road, Melbourne; non-payment of rent and no Miners Right.
- 5538T-Timor Oil Limited; 505 St. Kilda Road, Melbourne; non-payment of rent and no Miners Right.

- 5539T-Timor Oil Limited; 505 St. Kilda Road, Melbourne; non-payment of rent and no Miners Right.
- 5540T—Timor Oil Limited; 505 St. Kilda Road, Melbourne; non-payment of rent and no Miners Right.
- 5541T—Timor Oil Limited; 505 St. Kilda Road, Melbourne; non-payment of rent and no Miners Right.
- 5542T—Timor Oil Limited; 505 St. Kilda Road, Melbourne; non-payment of rent and no Miners Right.
- 5543T-Timor Oil Limited; 505 St. Kilda Road, Melbourne; non-payment of rent and no Miners Right.
- 5544T—Timor Oil Limited; 505 St. Kilda Road, Melbourne; non-payment of rent and no Miners Right.
- 5546T—Timor Oil Limited; 505 St. Kilda Road, Melbourne; non-payment of rent and no Miners Right.
- 5547T—Timor Oil Limited; 505 St. Kilda Road, Melbourne; non-payment of rent and no Miners Right.
- 5549T—Timor Oil Limited; 505 St. Kilda Road, Melbourne; non-payment of rent and no Miners Right.
- 5550T-Timor Oil Limited; 505 St. Kilda Road, Melbourne; non-payment of rent and no Miners Right.
- 5551T—Timor Oil Limited; 505 St. Kilda Road, Melbourne; non-payment of rent and no Miners Right.
- 5552T-Timor Oil Limited; 505 St. Kilda Road, Melbourne; non-payment of rent and no Miners Right.
- 5553T-Timor Oil Limited; 505 St. Kilda Road, Melbourne; non-payment of rent and no Miners Right.
- 5555T-Timor Oil Limited; 505 St. Kilda Road, Melbourne; non-payment of rent and no Miners Right.
- 5556T—Timor Oil Limited; 505 St. Kilda Road, Melbourne; non-payment of rent and no Miners Right.
- 5557T-Timor Oil Limited; 505 St. Kilda Road, Melbourne; non-payment of rent and no Miners Right.
- 5558T—Timor Oil Limited; 505 St. Kilda Road, Melbourne; non-payment of rent and no Miners Right.
- 5559T-Timor Oil Limited; 505 St. Kilda Road, Melbourne; non-payment of rent and no Miners Right.
- 5560T—Timor Oil Limited; 505 St. Kilda Road, Melbourne; non-payment of rent and no Miners Right.
- 5561T-Timor Oil Limited; 505 St. Kilda Road, Melbourne; non-payment of rent and no Miners Right.
- 5562T—Timor Oil Limited; 505 St. Kilda Road, Melbourne; non-payment of rent and no Miners Right.
- 5581T-Timor Oil Limited; 505 St. Kilda Road, Melbourne; non-payment of rent and no Miners Right.
- 5582T—Timor Oil Limited; 505 St. Kilda Road, Melbourne; non-payment of rent and no Miners Right.
- -Timor Oil Limited; 505 St. Kilda Road, 38/5642-Melbourne; non-payment of rent and no Miners Right.
- 38/5643—Timor Oil Limited; 505 St. Kilda Road, Melbourne; non-payment of rent and no Miners Right.
- 38/5648-Timor Oil Limited; 505 St. Kilda Road, Melbourne; non-payment of rent and no Miners Right.
- 38/5649-Timor Oil Limited; 505 St. Kilda Road, Melbourne; non-payment of rent and no Miners Right.
- 38/5700—Poseidon Limited; G.P.O. Box 2452, Adelaide; non-payment of rent.

- -Timor Oil Limited; 505 St. Kilda Road, 38/6215-Melbourne; non-payment of rent and no Miners Right.
- -Timor Oil Limited; 505 St. Kilda Road, 38/6216-Melbourne; non-payment of rent and no Miners Right.
- 38/6379—Timor Oil Limited; 505 St. Kilda Road, Melbourne; non-payment of rent and no Miners Right.
- 38/6379A—Poseidon Limited; G.P.O. Box 2452, Adelaide; non-payment of rent. North Flinders Mines Limited; G.P.O. Box 2452, Adelaide; non-payment of rent and no Miners Right.
- -Spargo's Exploration N.L.; P.O. Box 427, Kalgoorlie; non-payment of rent and no 38/6491-Miners Right.
- 38/6504—Mitchell, Albert Edward; 6 Spencer Street, Bunbury; non-payment of rent and no Miners Right. Watts, Mervyn Arthur; 6 Spencer Street,

Bunbury; non-payment of rent and no Miners Right.

- Hughes, Stanley David; 6 Spencer Street, Bunbury; non-payment of rent and no Miners Right.
- O'Meara, Denis William; 6 Spencer Street, Bunbury; non-payment of rent and no Miners Right.
- Mort, Kevan; 6 Spencer Street, Bunbury; non-payment of rent and no Miners Right.
- Mort, Iris May; 6 Spencer Street, Bunbury; non-payment of rent and no Miners Right.
- Hughes, Lillian Emily; 6 Spencer Street, Bunbury; non-payment of rent and no Miners Right.
- Watts, Gertrude Lorraine; 6 Spencer Street, Bunbury; non-payment of rent Watts, and no Miners Right.
- 38/6530—Tenneco Australia Inc.; 505 St. Kilda Road, Melbourne; non-payment of rent and no Miners Right.
- Tenneco Australia Inc.; 505 St. Kilda Road, Melbourne; non-payment of rent 38/6531and no Miners Right.
- -Tenneco Australia Inc.; 505 St. Kilda Road, Melbourne; non-payment of rent 38/6532and no Miners Right.
- -Tenneco Australia Inc.; 505 St. Kilda Road, Melbourne; non-payment of rent 38/6533and no Miners Right.
- -Tenneco Australia Inc.; 505 St. Kilda 38/6534-Road, Melbourne; non-payment of rent and no Miners Right.
- 33/6535—Tenneco Australia Inc.; 505 St. Kilda Road, Melbourne; non-payment of rent and no Miners Right.
- 38/6536--Tenneco Australia Inc.; 505 St. Kilda Road, Melbourne; non-payment of rent and no Miners Right.
- 38/6762-International Nickel Australia Limited; P.O. Box 518, West Perth; non-payment of rent.
- 38/6763—International Nickel Australia Limited; P.O. Box 518, West Perth; non-payment of rent.
- 38/6764—International Nickel Australia Limited; P.O. Box 518, West Perth; non-payment
- 38/6765—International Nickel Australia Limited; P.O. Box 518, West Perth; non-payment of rent.
- 38/6766—International Nickel Australia Limited; P.O. Box 518, West Perth; non-payment of rent.
- 38/6771—International Nickel Australia Limited; P.O. Box 518, West Perth; non-payment of rent.
- 38/6772—International Nickel Australia Limited; P.O. Box 518, West Perth; non-payment of rent.
- 38/6773—International Nickel Australia Limited; P.O. Box 518, West Perth; non-payment of rent.

- 38/6774—International Nickel Australia Limited; P.O. Box 518, West Perth; non-payment of rent.
- 38/6775—International Nickel Australia Limited; P.O. Box 518, West Perth; non-payment of rent.
- 38/6776—International Nickel Australia Limited; P.O. Box 518, West Perth; non-payment of rent.
- 38/6777—International Nickel Australia Limited; P.O. Box 518, West Perth; non-payment of rent.
- 38/6778—International Nickel Australia Limited; P.O. Box 518, West Perth; non-payment of rent.
- 38/6779—International Nickel Australia Limited; P.O. Box 518, West Perth; non-payment of rent.
- 38/6849—Mallina Mining and Exploration N.L. P.O. Box 186, Nedlands; non-payment of rent and no Miners Right.
- 38/6870—Halligan, William Arthur; 9 Rosenberg Crescent, Kalgoorlie; non-payment of rent and no Miners Right.

Mutzig, Edward Robert; 54 Wittenoom Street, Kalgoorlie; non-payment of rent and no Miners Right.

- 38/6871—Halligan, William Arthur; 9 Rosenberg Crescent, Kalgoorlie; non-payment of rent and no Miners Right. Mutzig, Edward Robert; 54 Wittenoom Street, Kalgoorlie; non-payment of rent and no Miners Right.
- 38/6888—Halligan, William Arthur; 9 Rosenberg Crescent, Kalgoorlie; non-payment of rent and no Miners Right.
- 38/6902—Carpentaria Exploration Company Pty. Ltd.; P.O. Box 44, Kalgoorlie; nonpayment of rent.
- 38/6920-Western Mining Corporation Limited: P.O. Box 71, Kalgoorlie; non-payment of rent.
- -Western Mining Corporation Limited; P.O. Box 71, Kalgoorlie; non-payment of 38/6921rent.
- 38/6922—Western Mining Corporation Limited; P.O. Box 71, Kalgoorlie; non-payment of rent.
- Western Mining Corporation Limited; P.O. Box 71, Kalgoorlie; non-payment of 38/6923-
- 38/6924-Western Mining Corporation Limited; P.O. Box 71, Kalgoorlie; non-payment of rent.
- 38/6925—Western Mining Corporation Limited; P.O. Box 71, Kalgoorlie; non-payment of rent.
- Western Mining Corporation Limited; P.O. Box 71, Kalgoorlie; non-payment of 38/6926rent.
- 38/6928—Western Mining Corporation Limited; P.O. Box 71, Kalgoorlie; non-payment of rent.
- 38/6935-Consolidated Goldfields (Australia) Limited; P.O. Box 183, Belmont; non-payment of rent.

Garden Areas.

- 47T-Collopy, Allan Joseph; Post Office, Laverton; non-payment of rent and no Miners Right.
- 38/48—Blyth, James Noel; 17 Kitchener Road. Kalgoorlie; non-payment of rent and no Miners Right.

Water Rights.

- 113T-Leahy, Thomas Andrew Donald; Post Office, Laverton; non-payment of rent and no Miners Right.
- 196T—Green, Herbert Andrew; G.P.O. Box B94, Perth; non-payment of rent and no Miners Right.
- 199T—Green, Herbert Andrew; G.P.O. Box B94, Perth; non-payment of rent and no Miners Right.

MOUNT MARGARET GOLDFIELD.

Mt. Morgans District.

- 7F—W.A. Explorations N.L.; G.P.O. Box M939, Perth; non-payment of rent and no Miners Right.
- 8F—W.A. Explorations N.L.; G.P.O. Box M939, Perth; non-payment of rent and no Miners Right.
- 9F—W.A. Explorations N.L.; G.P.O. Box M939, Perth; non-payment of rent and no Miners Right.
- 10F—W.A. Explorations N.L.; G.P.O. Box M939, Perth; non-payment of rent and no Miners Right.
- 23F—Alac, Mate; 22 Riley Street, Tuart Hill; non-payment of rent.
- 24F—Alac, Mate; 22 Riley Street, Tuart Hill; non-payment of rent.
- 25F—Alac, Mate; 22 Riley Street, Tuart Hill; non-payment of rent.
- 26F—Alac, Mate; 22 Riley Street, Tuart Hill; non-payment of rent.
- 27F—Alac, Mate; 22 Riley Street, Tuart Hill; non-payment of rent.
- 28F—Alac, Mate; 22 Riley Street, Tuart Hill; non-payment of rent.
- 29F—Alac, Mate; 22 Riley Street, Tuart Hill; non-payment of rent.
- 306F—Finlayson, Allan Harvey; Melita Station, Leonora; non-payment of rent and no Miners Right.
- 701F—Welcome Stranger Mining Company N.L.; 20 Lincoln Highway, Port Lincoln; nonpayment of rent and no Miners Right.
- 705F—Welcome Stranger Mining Company N.L.; 20 Lincoln Highway, Port Lincoln; nonpayment of rent and no Miners Right.
- 715F—Conwest (Australia) N.L.; 32 York Street, Sydney; non-payment of rent and no Miners Right.
- 716F—Conwest (Australia) N.L.; 32 York Street, Sydney; non-payment of rent and no Miners Right.
- 717F—Conwest (Australia) N.L.; 32 York Street, Sydney; non-payment of rent and no Miners Right.
- 718F—Conwest (Australia) N.L.; 32 York Street, Sydney; non-payment of rent and no Miners Right.
- 719F—Conwest (Australia) N.L.; 32 York Street, Sydney; non-payment of rent and no Miners Right.
- 720F—Conwest (Australia) N.L.; 32 York Street, Sydney; non-payment of rent and no Miners Right.
- 721F—Conwest (Australia) N.L.; 32 York Street, Sydney; non-payment of rent and no Miners Right.
- 776F—Scamander Mining Corporation N.L.; 49
 Bay Street, Double Bay; non-payment of rent and no Miners Right.
- 777F—Scamander Mining Corporation N.L.; 49
 Bay Street, Double Bay; non-payment of rent and no Miners Right.
- 778F—Scamander Mining Corporation N.L.; 49
 Bay Street, Double Bay; non-payment of rent and no Miners Right.
- 1549F—Amad N.L.; 15 Young Street, Sydney; nonpayment of rent and no Miners Right.
- 1550F—Amad N.L.; 15 Young Street, Sydney; non-payment of rent and no Miners Right.
- 1551F—Amad N.L.; 15 Young Street, Sydney; nonpayment of rent and no Miners Right.
- 1723F—Bamboo Creek Gold Mines No Liability; P.O. Box 192, Port Hedland; non-payment of rent and no Miners Right.
- 1729F—Bamboo Creek Gold Mines No Liability; P.O. Box 192, Port Hedland; non-payment of rent and no Miners Right.

- 1730F—Bamboo Creek Gold Mines No Liability; P.O. Bex 192, Port Hedland; non-payment of rent and no Miners Right.
- 1731F—Bamboo Creek Gold Mines No Liability; P.O. Box 192, Port Hedland; non-payment of rent and no Miners Right.
- 2086F—Smith, Raymond Lovi; P.O. Box 11, Safety Bay; non-payment of rent and no Miners Right.
- 2577F—Smith, Raymond Lovi; P.O. Box 11, Safety Bay, non-payment of rent.
- 2882F—W.A. Explorations N.L.; G.P.O. Box M939; Perth; non-payment of rent and no Miners Right.
- 3113F—Morgans Gold Mines Limited; Law Chambers, Cathedral Square, Perth; non-payment of rent and no Miners Right.
- 3114F—Morgans Gold Mines Limited; Law Chambers, Cathedral Square, Perth; non-payment of rent and no Miners Right.
- 3115F—Morgans Gold Mines Limited; Law Chambers, Cathedral Square, Perth; non-payment of rent and no Miners Right.
- 39/3897—Multiquest Pty. Ltd.; 55 St. George's Terrace, Perth; non-payment of rent.
- 39/4155—Spargo's Exploration N.L.; P.O. Box 427, Kalgoorlie; non-payment of rent and no Miners Right.
- 39/4156—Dechow, Ernest; 19 Orange Tree Grove; Bennets Grove Avenue, Paddington; non-payment of rent and no Miners Right.
- 39/4157—Dechow, Ernest; 19 Orange Tree Grove, Bennets Grove Avenue, Paddington; nonpayment of rent and no Miners Right.
- 39/4249—International Nickel Southern Exploration Limited; P.O. Box 512 West Perth; non-payment of rent.
- 39/4250—International Nickel Southern Exploration Limited; P.O. Box 512 West Perth; non-payment of rent.
- 39/4251—International Nickel Southern Exploration Limited; P.O. Box 512 West Perth; non-payment of rent.
- 39/4252—International Nickel Southern Exploration Limited; P.O. Box 512 West Perth; non-payment of rent.
- 39/4253—International Nickel Southern Exploration Limited; P.O. Box 512 West Perth; non-payment of rent.
- 39/4305—International Nickel Southern Exploration Limited; P.O. Box 512 West Perth; non-payment of rent.
- 39/4306—International Nickel Southern Exploration Limited; P.O. Box 512 West Perth; non-payment of rent.
- 39/4322—Morgans Gold Mines Limited; Law Chambers, Cathedral Square, Perth; non-payment of rent and no Miners Right.
- 39/4323—Morgans Gold Mines Limited; Law Chambers, Cathedral Square, Perth; non-payment of rent and no Miners Right.
- 39/4324—Morgans Gold Mines Limited; Law Chambers, Cathedral Square, Perth; non-payment of rent and no Miners Right.
- 39/4325—Morgans Gold Mines Limited; Law Chambers, Cathedral Square, Perth; non-payment of rent and no Miners Right.
- 39/4387—International Nickel Australia Limited; P.O. Box 512, West Perth; non-payment of rent.
- 39/4388—International Nickel Australia Limited; P.O. Box 512, West Perth; non-payment of rent.
- 39/4389—International Nickel Australia Limited; P.O. Box 512, West Perth; non-payment of rent.
- 39/4390—International Nickel Australia Limited; P.O. Box 512, West Perth; non-payment of rent.

- 39/4392—International Nickel Australia Limited; P.O. Box 512, West Perth; non-payment of rent.
- 39/4393—International Nickel Australia Limited; P.O. Box 512, West Perth; non-payment of rent.
- 39/4395—International Nickel Australia Limited; P.O. Box 512, West Perth; non-payment of rent.
- 39/4396—International Nickel Australia Limited; P.O. Box 512, West Perth; non-payment of rent.
- 39/4397—International Nickel Australia Limited; P.O. Box 512, West Perth; non-payment of rent.
- 39/4398—International Nickel Australia Limited; P.O. Box 512, West Perth; non-payment of rent.
- 39/4411—International Nickel Australia Limited; P.O. Box 512, West Perth; non-payment of rent.
- 39/4412—International Nickel Australia Limited; P.O. Box 512, West Perth; non-payment of rent.
- 39/4413—International Nickel Australia Limited; P.O. Box 512, West Perth; non-payment of rent.
- 39/4414—International Nickel Australia Limited; P.O. Box 512, West Perth; non-payment of rent.
- 39/4415—International Nickel Australia Limited; P.O. Box 512, West Perth; non-payment of rent.
- 39/4416—International Nickel Australia Limited; P.O. Box 512, West Perth; non-payment of rent.
- 39/4417—International Nickel Australia Limited; P.O. Box 512, West Perth; non-payment of rent.

Water Right.

98F—Hardie; Graeme Aubrey; Barnong Station, Morawa; non-payment of rent.

NORTH COOLGARDIE GOLDFIELD.

Niagara District.

Mineral Claims.

- 262G—United Petroleum Reserve No Liability; 51 Queen Street, Melbourne; non-payment of rent and no Miners Right.
- 263G—United Petroleum Reserve No Liability; 51 Queen Street, Melbourne; non-payment of rent and no Miners Right.
- 264G—United Petroleum Reserve No Liability; 51 Queen Street, Melbourne; non-payment of rent and no Miners Right.
- 265G—United Petroleum Reserve No Liability; 51 Queen Street, Melbourne; non-payment of rent and no Miners Right.
- 266G—United Petroleum Reserve No Liability; 51 Queen Street, Melbourne; non-payment of rent and no Miners Right.
- 40/507—Spargo's Exploration N.L.; P.O. Box 427, Kalgoorlie; non-payment of rent and no Miners Right.
- 40/508—Spargo's Exploration N.L.; P.O. Box 427, Kalgoorlie; non-payment of rent and no Miners Right.
- 40/509—Spargo's Exploration N.L.; P.O. Box 427, Kalgoorlie; non-payment of rent and no Miners Right.
- 40/510—Spargo's Exploration N.L.; P.O. Box 427, Kalgoorlie; non-payment of rent and no Miners Right.
- 40/511—Spargo's Exploration N.L.; P.O. Box 427, Kalgoorlie; non-payment of rent and no Miners Right.
- 40/512—Spargo's Exploration N.L.; P.O. Box 427, Kalgoorlie; non-payment of rent and no Miners Right.
- 40/518—Spargo's Exploration N.L.; P.O. Box 427, Kalgoorlie; non-payment of rent and no Miners Right.

- 40/519—Spargo's Exploration N.L.; P.O. Box 427, Kalgoorlie; non-payment of rent and no Miners Right.
- 40/520—Spargo's Exploration N.L.; P.O. Box 427, Kalgoorlie; non-payment of rent and no Miners Right.
- 40/521—Spargo's Exploration N.L.; P.O. Box 427, Kalgoorlie; non-payment of rent and no Miners Right.
- 40/522—Spargo's Exploration N.L.; P.O. Box 427, Kalgoorlie; non-payment of rent and no Miners Right.

MINING ACT, 1904. (Regulation 180.)

Warden's Office, Meekatharra, 5th May, 1975.

TAKE notice that it is the intention of the Warden of the Goldfield or Mineral Field mentioned here-under, on the date mentioned, to issue out of the Warden's Court an order authorising the cancellation of registration of the undermentioned Mining Tenements in accordance with Regulation 180 of the Mining Act, 1904. An order may issue in the absence of the registered holder, but should he desire to object to such order he must before the date mentioned, lodge at the Warden's Office an objection containing the grounds of such objection, and, on the date mentioned, the Warden will proceed to hear and determine the same, in accordance with the evidence then submitted.

P. M. BUCK, Warden.

To be heard at the Warden's Court, Meekatharra on Wednesday the 23rd day of July, 1975.

No.; Name and Address of Registered Holder; Reason for Cancellation.

MURCHISON GOLDFIELD.

Meekatharra District.

- 25N—Norman Lorne; Meekatharra; non-payment of rent.
- 480N—Australian Consolidated Minerals N.L.; 16 St. George's Terrace, Perth; non-payment of rent and no Miners Right.
- 846N—Australian Consolidated Minerals N.L.; 16 St. George's Terrace, Perth; non-payment of rent and no Miners Right.
- 1111N—Metals Exploration Limited; 18-20 Little Collins Street, Melbourne; non-payment of rent and no Miners Right.
- 1112N—Metals Exploration Limited; 18-20 Little Collins Street, Melbourne; non-payment of rent and no Miners Right.
- 1113N—Metals Exploration Limited; 18-20 Little Collins Street, Melbourne; non-payment of rent and no Miners Right.
- 1114N—Metals Exploration Limited; 18-20 Little Collins Street, Melbourne; non-payment of rent and no Miners Right.
- 1115N—Metals Exploration Limited; 18-20 Little Collins Street, Melbourne; non-payment of rent and no Miners Right.
- 1116N—Metals Exploration Limited; 18-20 Little Collins Street, Melbourne; non-payment of rent and no Miners Right.
- 1117N—Metals Exploration Limited; 18-20 Little Collins Street, Melbourne; non-payment of rent and no Miners Right.
- 1118N—Metals Exploration Limited; 18-20 Little Collins Street, Melbourne; non-payment of rent and no Miners Right.
- 1119N—Metals Exploration Limited; 18-20 Little Collins Street, Melbourne; non-payment of rent and no Miners Right.
- 1120N—Metals Exploration Limited; 18-20 Little Collins Street, Melbourne; non-payment of rent and no Miners Right.

- 1121N—Metals Exploration Limited; 18-20 Little Collins Street, Melbourne; non-payment of rent and no Miners Right.
- 1122N—Metals Exploration Limited; 18-20 Little Collins Street, Melbourne; non-payment of rent and no Miners Right.
- 1123N—Metals Exploration Limited; 18-20 Little Collins Street, Melbourne; non-payment of rent and no Miners Right.
- 1124N—Metals Exploration Limited; 18-20 Little Collins Street, Melbourne; non-payment of rent and no Miners Right.
- 1125N—Metals Exploration Limited; 18-20 Little Collins Street, Melbourne; non-payment of rent and no Miners Right.
- 1126N—Metals Exploration Limited; 18-20 Little Collins Street, Melbourne; non-payment of rent and no Miners Right.
- 1127N—Metals Exploration Limited; 18-20 Little Collins Street, Melbourne; non-payment of rent and no Miners Right.
- 1128N—Metals Exploration Limited; 18-20 Little Collins Street, Melbourne; non-payment of rent and no Miners Right.
- 1129N—Metals Exploration Limited; 18-20 Little Collins Street, Melbourne; non-payment of rent and no Miners Right.
- 1130N—Metals Exploration Limited; 18-20 Little Collins Street, Melbourne; non-payment of rent and no Miners Right.
- 1131N—Australian Consolidated Minerals N.L.; 16 St. George's Terrace, Perth; non-payment of rent and no Miners Right.
- 1132N—Australian Consolidated Minerals N.L.; 16 St. George's Terrace, Perth; non-payment of rent and no Miners Right.
- 1133N—Australian Consolidated Minerals N.L.; 16 St. George's Terrace, Perth; non-payment of rent and no Miners Right.
- 1134N—Australian Consolidated Minerals N.L.; 16 St. George's Terrace, Perth; non-payment of rent and no Miners Right.
- 1135N—Australian Consolidated Minerals N.L.; 16 St. George's Terrace, Perth; non-payment of rent and no Miners Right.
- 1136N—Australian Consolidated Minerals N.L.; 16 St. George's Terrace, Perth; non-payment of rent and no Miners Right.
- 1137N—Australian Consolidated Minerals N.L.; 16 St. George's Terrace, Perth; non-payment of rent and no Miners Right.
- 1138N—Australian Consolidated Minerals N.L.; 16 St. George's Terrace, Perth; non-payment of rent and no Miners Right.
- 1139N—Australian Consolidated Minerals N.L.; 16 St. George's Terrace, Perth; non-payment of rent and no Miners Right.
- 1140N—Australian Consolidated Minerals N.L.; 16 St. George's Terrace, Perth; nonpayment of rent and no Miners Right.
- 1141N—Australian Consolidated Minerals N.L.; 16 St. George's Terrace, Perth; nonpayment of rent and no Miners Right.
- 1142N—Australian Consolidated Minerals N.L.; 16 St. George's Terrace, Perth; nonpayment of rent and no Miners Right.
- 1143N—Australian Consolidated Minerals N.L.; 16 St. George's Terrace, Perth; nonpayment of rent and no Miners Right.
- 1144N—Australian Consolidated Minerals N.L.; 16 St. George's Terrace, Perth; nonpayment of rent and no Miners Right.
- 1145N—Australian Consolidated Minerals N.L.; 16 St. George's Terrace, Perth; nonpayment of rent and no Miners Right.
- 1146N—Australian Consolidated Minerals N.L.; 16 St. George's Terrace, Perth; nonpayment of rent and no Miners Right.
- 1147N—Australian Consolidated Minerals N.L.; 16 St. George's Terrace, Perth; nonpayment of rent and no Miners Right.
- 1148N—Australian Consolidated Minerals N.L.; 16 St. George's Terrace, Perth; nonpayment of rent and no Miners Right.

- 1155N—Australian Consolidated Minerals N.L.; 16 St. George's Terrace, Perth; nonpayment of rent and no Miners Right.
- 1156N—Australian Consolidated Minerals N.L.; 16 St. George's Terrace, Perth; non-payment of rent and no Miners Right.
- 1157N—Australian Consolidated Minerals N.L.; 16 St. George's Terrace, Perth; non-payment of rent and no Miners Right.
- 1158N—Australian Consolidated Minerals N.L.; 16 St. George's Terrace, Perth; nonpayment of rent and no Miners Right.
- 1495N—Metals Exploration Limited; 18-20 Little Collins Street, Melbourne; Non-payment of rent and no Miners Right.
- 1496N—Metals Exploration Limited; 18-20 Little Collins Street, Melbourne; Non-payment of rent and no Miners Right.
- 1497N—Metals Exploration Limited; 18-20 Little Collins Street, Melbourne; Non-payment of rent and no Miners Right.
- 1498N—Metals Exploration No Liability; 18-20 Little Collins Street, Melbourne; Nonpayment of rent and no Miners Right.
- 1499N—Metals Exploration No Liability; 18-20 Little Collins Street, Melbourne; Nonpayment of rent and no Miners Right.
- 1500N—Metals Exploration No Liability; 18-20 Little Collins Street, Melbourne; Nonpayment of rent and no Miners Right.
- 1501N—Metals Exploration No Liability; 18-20 Little Collins Street, Melbourne; Nonpayment of rent and no Miners Right.
- 51/2767—Teton Mining & Exploration Pty. Ltd.; C/- Hancock, Woodward & Neil, 189 St. George's Terrace, Perth; Non-payment of rent and no Miners Right.
- 51/2861—Teton Mining & Exploration Pty. Ltd.; C/- Hancock, Woodward & Neil, 189 St. George's Terrace, Perth; Non-payment of rent and no Miners Right.
- 51/2862—Teton Mining & Exploration Pty. Ltd.; C/- Hancock, Woodward & Neil, 189 St. George's Terrace, Perth; Non-payment of rent and no Miners Right.
- 51/2863—Teton Mining & Exploration Pty. Ltd.; C/- Hancock, Woodward & Neil, 189 St. George's Terrace, Perth; Non-payment of rent and no Miners Right.
- 51/2864—Teton Mining & Exploration Pty. Ltd.; C/- Hancock, Woodward & Neil, 189 St. George's Terrace, Perth; Non-payment of rent and no Miners Right.
- 51/3085—Badgie Pastoral Co. Pty. Ltd.; 16 St. George's Court, Perth; Non-payment of rent and no Miners Right.
- 51/3122—Amoco Minerals Australia Company; 5 Mill Street, Perth; Non-payment of rent.
- 51/3123—Amoco Minerals Australia Company; 5 Mill Street, Perth; Non-payment of rept.
- 51/3124—Amoco Minerals Australia Company; 5 Mill Street, Perth; Non-payment of rent.
- 51/3159—Laurence Aubrey Bell; 53 Park Street, Como; non-payment of rent.

PEAK HILL GOLDFIELD.

- 43P—Leslie Thomas Parkinson; Kumarina; Non-payment of rent and no Miners Right.
- 59P—Leslie Thomas Parkinson; Kumarina; Non-payment of rent and no Miners Right.
- 63P—Leslie Thomas Parkinson; Kumarina; Non-payment of rent and no Miners Right.
- 64P—Group Explorations Limited; 177 Currie Street, Adelaide; Non-payment of rent and no Miners Right.

- 92P—Leslie Thomas Parkinson; Kumarina; Non-payment of rent and no Miners Right.
- 97P—Group Explorations Limited; 177 Currie Street, Adelaide; Non-payment of rent and no Miners Right.
- 98P—Group Explorations Limited; 177 Currie Street, Adelaide; Non-payment of rent and no Miners Right.
- 99P—Group Explorations Limited; 177 Currie Street, Adelaide; Non-payment of rent and no Miners Right.
- 103P—Maurice Jeffrey Andrews; 150 Shenton Street, Geraldton; Non-payment of rent and no Miners Right.
- 104P—Group Explorations Limited; 177 Currie Street, Adelaide; Non-payment of rent and no Miners Right.
- 124P—Group Explorations Limited; 177 Currie Street, Adelaide; Non-payment of rent and no Miners Right.
- 125P—Group Explorations Limited; 177 Currie Street, Adelaide; Non-payment of rent and no Miners Right.
- 128P—Group Explorations Limited; 177 Currie Street, Adelaide; Non-payment of rent and no miners Right.
- 190P—Westside Mines N.L.; 30 Ord Street, West Perth; Non-payment of rent and no Miners Right.
- 240P—James Cowie Russell Thom; C/- Mt. Pleasant Grazing Co.; Walkaway; Graeme James Preston; P.O. Box 18, Mingenew; Non-payment of rent and no Miners Right.
- 253P—International Nickel Australia Limited; P.O. Box 512, West Perth; Non-payment of rent.
- 254P—International Nickel Australia Limited; P.O. Box 512, West Perth; Non-payment of rent.
- 255P—International Nickel Australia Limited; P.O. Box 512, West Perth; Non-payment of rent.
- 256P—International Nickel Australia Limited; P.O. Box 512, West Perth; Non-payment of rent.
- 257P—International Nickel Australia Limited; P.O. Box 512, West Perth; Non-payment of rent.
- 258P—International Nickel Australia Limited; P.O. Box 512, West Perth; Non-payment of rent.
- 259P—International Nickel Australia Limited; P.O. Box 512, West Perth; Non-payment of rent.
- 261P—International Nickel Australia Limited; P.O. Box 512, West Perth; Non-payment of rent.
- 264P—International Nickel Australia Limited; P.O. Box 512, West Perth; Non-payment of rent.
- 266P—International Nickel Australia Limited; P.O. Box 512, West Perth; Non-payment of rent.
- 267P—International Nickel Australia Limited; P.O. Box 512, West Perth; Non-payment of rent.
- 270P—International Nickel Australia Limited; P.O. Box 512, West Perth; Non-payment of rent.
- 271P—International Nickel Australia Limited; P.O. Box 512, West Perth; Non-payment of rent.
- 272P—International Nickel Australia Limited; P.O. Box 512, West Perth; Non-payment of rent.
- 298P—International Nickel Australia Limited; P.O. Box 512, West Perth; Non-payment of rent.
- 299P—International Nickel Australia Limited; P.O. Box 512, West Perth; Non-payment of rent

- 300P—International Nickel Australia Limited; P.O. Box 512, West Perth; Non-payment of rent.
- 301P—International Nickel Australia Limited; P.O. Box 512, West Perth; Non-payment of rent.
- 304P—International Nickel Australia Limited; P.O. Box 512, West Perth; Non-payment of rent.
- 566P—International Nickel Southern Exploration Limited; P.O. Box 512, West Perth; Non-payment of rent and no Miners Right.
- 567P—International Nickel Southern Exploration Limited; P.O. Box 512, West Perth; Non-payment of rent and no Miners Right.
- 568P—International Nickel Southern Exploration Limited; P.O. Box 512, West Perth; Non-payment of rent and no Miners Right.
- 569P—International Nickel Southern Exploration Limited; P.O. Box 512, West Perth; Non-payment of rent and no Miners Right.
- 570P—International Nickel Southern Exploration Limited; P.O. Box 512, West Perth; Non-payment of rent and no Miners Right
- 571P—International Nickel Southern Exploration Limited; P.O. Box 512, West Perth; Non-payment of rent and no Miners Right.
- 572P—International Nickel Southern Exploration Limited; P.O. Box 512, West Perth; Non-payment of rent and no Miners Right.
- 573P—International Nickel Southern Exploration Limited; P.O. Box 512, West Perth; Non-payment of rent and no Miners Right.
- 574P—International Nickel Southern Exploration Limited; P.O. Box 512, West Perth; Non-payment of rent and no Miners Right.
- 717P—John Reinsma; C/- Parker & Parker, 162 St. George's Terrace, Perth; Non-payment of rent and no Miners Right.
- 1301P—Albert Edward Mitchell; Mervyn Arthur Watts; Stanley David Hughes; Denis William O'Meara; Kevan Mort; Iris May Mort; Lillian Emily Huges; Gertrude Lorraine Watts; P.O. Box 207, Bunbury; Non-payment of rent and no Miners Right.
- 1317P—James Cowie Russell Thom; C/- Mt.
 Pleasant Grazing Co., Walkaway; Graeme
 James Preston; P.O. Box 18, Mingenew;
 non-payment of rent and no Miners
 Right.
- 1318P—Jack Spencer; Louie Bondini; Meekatharra; non-payment of rent and no Miners Right.
- 1319P—John Reinsma; C/- Parker & Parker, 162 St. George's Terrace, Perth; non-payment of rent and no Miners Right.
- 52/1817—International Nickel Australia Limited; P.O. Box 512, West Perth; non-payment of rent.
- 52/1832—International Nickel Australia Limited; P.O. Box 512, West Perth; non-payment of rent.
- 52/1834—International Nickel Australia Limited; P.O. Box 512, West Perth; non-payment of rent.
- 52/1844—Ignatius Richard Quirk; 177 Currie Street, Adelaide; non-payment of rent.
- 52/1845—Ignatius Richard Quirk; 177 Currie Street, Adelaide; non-payment of rent.
- 52/1933—Westside Mines N.L.; 30 Ord Street, West Perth; non-payment of rent and no Miners Right.
- 52/1954—James Murray Jackson; P.O. Box 11. Wiluna; non-payment of rent.

- 52/1955—James Murray Jackson; P.O. Box 11, Wiluna; non-payment of rent.
- 52/1953—Westside Mines N.L.; 30 Ord Street, West Perth; non-payment of rent and no Miners Right.
- 52/1968—Frederick William Shaw; 25 Bradshaw Crescent, Manning; non-payment of rent and no Miners Right.
- 52/1969—Frederick William Shaw; 25 Bradshaw Crescent, Manning; non-payment of rent and no Miners Right.
- 52/1973—Frederick William Shaw; 25 Bradshaw Crescent, Manning; non-payment of rent and no Miners Right.
- 52/1974—Frederick William Shaw; 25 Bradshaw Crescent, Manning; non-payment of rent and no Miners Right.
- 52/1975—Frederick William Shaw; 25 Bradshaw Crescent, Manning; non-payment of rent and no Miners Right.
- 52/1976—Frederick William Shaw; 25 Bradshaw Crescent, Manning; non-payment of rent and no Miners Right.
- 52/1994—International Nickel Australia Limited; P.O. Box 512, West Perth; non-payment of rent.
- 52/1995—International Nickel Australia Limited; P.O. Box 512, West Perth; non-payment of rent.
- 52/1996—International Nickel Australia Limited; P.O. Box 512, West Perth; non-payment of rent.
- 52/1997—International Nickel Australia Limited; P.O. Box 512, West Perth; non-payment of rent.
- 52/1998—International Nickel Australia Limited; P.O. Box 512, West Perth; non-payment of rent.
- 52/2000—International Nickel Australia Limited; P.O. Box 512, West Perth; non-payment of rent.
- 52/2001—International Nickel Australia Limited; P.O. Box 512, West Perth; non-payment of rent.
- 52/2002—International Nickel Australia Limited; P.O. Box 512, West Perth; non-payment of rent.
- 52/2003—International Nickel Australia Limited; P.O. Box 512, West Perth; non-payment of rent.
- 52/2004—International Nickel Australia Limited; P.O. Box 512, West Perth; non-payment of rent.
- 52/2005—International Nickel Australia Limited; P.O. Box 512, West Perth; non-payment of rent.
- 52/2010—International Nickel Australia Limited; P.O. Box 512, West Perth; non-payment of rent.
- 52/2011—International Nickel Australia Limited; P.O. Box 512, West Perth; non-payment of rent.
- 52/2012—International Nickel Australia Limited; P.O. Box 512, West Perth; non-payment of rent.
- 52/2013—International Nickel Australia Limited; P.O. Box 512, West Perth; non-payment of rent.
- 52/2015—International Nickel Australia Limited; P.O. Box 512, West Perth; non-payment of rent.
- 52/2016—International Nickel Australia Limited; P.O. Box 512, West Perth; non-payment of rent.
- 52/2018—International Nickel Australia Limited; P.O. Box 512, West Perth; non-payment of rent
- 52/2019—International Nickel Australia Limited; P.O. Box 512, West Perth; non-payment of rent.
- 52/2020—International Nickel Australia Limited; P.O. Box 512, West Perth; non-payment of rent.

- 52/2021—International Nickel Australia Limited; P.O. Box 512, West Perth; non-payment of rent.
- 52/2022—International Nickel Australia Limited; P.O. Box 512, West Perth; Non-payment of rent.
- 52/2023—International Nickel Australia Limited; P.O. Box 512, West Perth; Non-payment of rent.
- 52/2024—International Nickel Australia Limited; P.O. Box 512, West Perth; Non-payment of rent.
- 52/2025—International Nickel Australia Limited; P.O. Box 512, West Perth; Non-payment of rent.
- 52/2026—International Nickel Australia Limited; P.O. Box 512, West Perth; Non-payment of rent.
- 52/2027—International Nickel Australia Limited; P.O. Box 512, West Perth; Non-payment of rent.
- 52/2028—International Nickel Australia Limited; P.O. Box 512, West Perth; Non-payment of rent.
- 52/2029—International Nickel Australia Limited; P.O. Box 512, West Perth; Non-payment of rent.
- 52/2036—International Nickel Australia Limited; P.O. Box 512, West Perth; Non-payment of rent.
- 52/2038—International Nickel Australia Limited; P.O. Box 512, West Perth; Non-payment of rent.
- 52/2039—International Nickel Australia Limited; P.O. Box 512, West Perth; Non-payment of rent.
- 52/2040—International Nickel Australia Limited; P.O. Box 512, West Perth; Non-payment of rent.
- 52/2041—International Nickel Australia Limited; P.O. Box 512, West Perth; Non-payment of rent.
- 52/2042—International Nickel Australia Limited; P.O. Box 512, West Perth; Non-payment of rent.
- 52/2043—International Nickel Australia Limited; P.O. Box 512, West Perth; Non-payment of rent.
- 52/2046—International Nickel Australia Limited; P.O. Box 512, West Perth; Non-payment of rent.
- 52/2047—International Nickel Australia Limited; P.O. Box 512, West Perth; Non-payment of rent.
- 52/2048—International Nickel Australia Limited; P.O. Box 512, West Perth; Non-payment of rent.
- 52/2051—International Nickel Australia Limited; P.O. Box 512, West Perth; Non-payment of rent.
- 52/2053—International Nickel Australia Limited; P.O. Box 512, West Perth; Non-payment of rent.
- 52/2054—International Nickel Australia Limited; P.O. Box 512, West Perth; Non-payment of rent.
- 52/2055—International Nickel Australia Limited; P.O. Box 512, West Perth; Non-payment of rent.
- 52/2060—International Nickel Australia Limited; P.O. Box 512, West Perth; Non-payment of rent.
- 52/2061—International Nickel Australia Limited; P.O. Box 512, West Perth; Non-payment of rent.
- 52/2070—International Nickel Australia Limited; P.O. Box 512, West Perth; Non-payment of rent.
- 52/2071—International Nickel Australia Limited; P.O. Box 512, West Perth; Non-payment of rent.
- 52/2072—International Nickel Australia Limited; P.O. Box 512, West Perth; Non-payment of rent.

- 52/2073—International Nickel Australia Limited; P.O. Box 512, West Perth; Non-payment of rent.
- 52/2074—International Nickel Australia Limited; P.O. Box 512, West Perth; Non-payment of rent.
- 52/2075—International Nickel Australia Limited; P.O. Box 512, West Perth; Non-payment of rent.
- 52/2076—International Nickel Australia Limited; P.O. Box 512, West Perth; Non-payment of rent.
- 52/2077—International Nickel Australia Limited; P.O. Box 512, West Perth; Non-payment of rent.
- 52/2078—International Nickel Australia Limited; P.O. Box 512, West Perth; Non-payment of rent.
- 52/2079—International Nickel Australia Limited; P.O. Box 512, West Perth; Non-payment of rent.
- 52/2080—International Nickel Australia Limited; P.O. Box 512, West Perth; Non-payment of rent.
- 52/2081—International Nickel Australia Limited; P.O. Box 512, West Perth; Non-payment of rent.
- 52/2082—International Nickel Australia Limited; P.O. Box 512, West Perth; Non-payment of rent.
- 52/2083—International Nickel Australia Limited; P.O. Box 512, West Perth; Non-payment of rent.
- 52/2084—International Nickel Australia Limited; P.O. Box 512, West Perth; Non-payment of rent.
- 52/2085—International Nickel Australia Limited; P.O. Box 512, West Perth; Non-payment of rent.
- 52/2086—International Nickel Australia Limited; P.O. Box 512, West Perth; Non-payment of rent.
- 52/2087—International Nickel Australia Limited; P.O. Box 512, West Perth; Non-payment of rent.
- 52/2088—International Nickel Australia Limited; P.O. Box 512, West Perth; Non-payment of rent.
- 52/2089—International Nickel Australia Limited; P.O. Box 512, West Perth; Non-payment of rent.
- 52/2090—International Nickel Australia Limited; P.O. Box 512, West Perth; Non-payment of rent.
- 52/2091—International Nickel Australia Limited; P.O. Box 512, West Perth; Non-payment of rent.
- 52/2092—International Nickel Australia Limited; P.O. Box 512, West Perth; non-payment of rent.
- 52/2093—International Nickel Australia Limited; P.O. Box 512, West Perth; non-payment of rent.
- 52/2094—International Nickel Australia Limited; P.O. Box 512, West Perth; non-payment of rent.
- 52/2095—International Nickel Australia Limited; P.O. Box 512, West Perth; non-payment of rent.
- 52/2096—International Nickel Australia Limited; P.O. Box 512, West Perth; non-payment of rent.
- 52/2097—International Nickel Australia Limited; P.O. Box 512, West Perth; non-payment of rent.
- 52/2098—International Nickel Australia Limited; P.O. Box 512, West Perth; non-payment of rent.
- 52/2099—International Nickel Australia Limited; P.O. Box 512, West Perth; non-payment of rent.
- 52/2100—International Nickel Australia Limited; P.O. Box 512, West Perth; non-payment of rent.

- 52/2109—International Nickel Australia Limited; P.O. Box 512, West Perth; non-payment of rent.
- 52/2110—International Nickel Australia Limited; P.O. Box 512, West Perth; non-payment of rent.
- 52/2111—International Nickel Australia Limited; P.O. Box 512, West Perth; non-payment of rent.
- 52/2112—International Nickel Australia Limited; P.O. Box 512, West Perth; non-payment of rent.
- 52/2113—International Nickel Australia Limited; P.O. Box 512, West Perth; non-payment of rent.
- 52/2114—International Nickel Australia Limited; P.O. Box 512, West Perth; non-payment of rent.
- 52/2115—International Nickel Australia Limited; P.O. Box 512, West Perth; non-payment of rent.
- 52/2116—International Nickel Australia Limited; P.O. Box 512, West Perth; non-payment of rent.
- 52/2117—International Nickel Australia Limited; P.O. Box 512, West Perth; non-payment of rent.
- 52/2118—International Nickel Australia Limited; P.O. Box 512, West Perth; non-payment of rent.
- 52/2124—Westside Mines N.L.; 30 Ord Street, West Perth; non-payment of rent and no Miners Right.
- 52/2125—Westside Mines N.L.; 30 Ord Street, West Perth; non-payment of rent and no Miners Right.
- 52/2126—Westside Mines N.L.; 30 Ord Street, West Perth; non-payment of rent and no Miners Right.
- 52/2127—Westside Mines N.L.; 30 Ord Street, West Perth; non-payment of rent and no Miners Right.
- 52/2128—Westside Mines N.L.; 30 Ord Street, West Perth; non-payment of rent and no Miners Right.
- 52/2129—Westside Mines N.L.; 30 Ord Street, West Perth; non-payment of rent and no Miners Right.
- 52/2130—Westside Mines N.L.; 30 Ord Street, West Perth; non-payment of rent and no Miners Right.
- 52/2131—Westside Mines N.L.; 30 Ord Street, West Perth; non-payment of rent and no Miners Right.
- 52/2132—Westside Mines N.L.; 30 Ord Street, West Perth; non-payment of rent and no Miners Right.
- 52/2181—Westside Mines N.L.; 30 Ord Street, West Perth; non-payment of rent and no Miners Right.
- 52/2182—Westside Mines N.L.; 30 Ord Street, West Perth; non-payment of rent and no Miners Right.
- 52/2183—Westside Mines N.L.; 30 Ord Street, West Perth; non-payment of rent and no Miners Right.
- 52/2184—International Nickel Australia Limited; P.O. Box 512, West Perth; non-payment of rent.
- 52/2185—International Nickel Australia Limited; P.O. Box 512, West Perth; non-payment of rent.
- 52/2186—International Nickel Australia Limited; P.O. Box 512, West Perth; non-payment of rent.
- 52/2187—International Nickel Australia Limited; P.O. Box 512, West Perth; non-payment of rent.
- 52/2188—International Nickel Australia Limited; P.O. Box 512, West Perth; non-payment of rent.
- 52/2189—International Nickel Australia Limited; P.O. Box 512, West Perth; non-payment of rent.

- 52/2190—International Nickel Australia Limited; P.O. Box 512, West Perth; non-payment of rent.
- 52/2191—International Nickel Australia Limited; P.O. Box 512, West Perth; non-payment of rent.
- 52/2192—International Nickel Australia Limited; P.O. Box 512, West Perth; non-payment of rent.
- 52/2193—International Nickel Australia Limited; P.O. Box 512, West Perth; non-payment of rent.
- 52/2194—International Nickel Australia Limited; P.O. Box 512, West Perth; non-payment of rent.
- 52/2195—International Nickel Australia Limited; P.O. Box 512, West Perth; non-payment of rent.
- 52/2196—International Nickel Australia Limited; P.O. Box 512, West Perth; non-payment of rent.
- 52/2197—International Nickel Australia Limited; P.O. Box 512, West Perth; non-payment of rent.
- 52/2198—International Nickel Australia Limited; P.O. Box 512, West Perth; non-payment of rent.
- 52/2218—International Nickel Australia Limited; P.O. Box 512, West Perth; non-payment of rent.
- 52/2219—International Nickel Australia Limited; P.O. Box 512, West Perth; non-payment of rent.
- 52/2220—International Nickel Australia Limited; P.O. Box 512, West Perth; non-payment of rent.
- 52/2221—International Nickel Australia Limited; P.O. Box 512, West Perth; non-payment of rent.
- 52/2222—International Nickel Australia Limited; P.O. Box 512, West Perth; non-payment of rent.
- 52/2223—International Nickel Australia Limited; P.O. Box 512, West Perth; non-payment of rent.
- 52/2224—International Nickel Australia Limited; P.O. Box 512, West Perth; non-payment of rent.
- 52/2225—International Nickel Australia Limited; P.O. Box 512, West Perth; non-payment of rent.
- 52/2226—International Nickel Australia Limited; P.O. Box 512, West Perth; non-payment of rent.
- 52/2246—Jack Spencer; Meekatharra; non-payment of rent.
- 52/2272—Trend Exploration Pty. Ltd.; 44th Level Australia Square, Sydney; non-payment of rent and no Miners Right.
- 52/2273—Trend Exploration Pty. Ltd.; 44th Level, Australia Square, Sydney; non-payment of rent and no Miners Right.
- 52/2274—Trend Exploration Pty. Ltd.; 44th Level, Australia Square, Sydney; non-payment of rent and no Miners Right.
- 52/2275—Trend Exploration Pty. Ltd.; 44th Level, Australia Square, Sydney; non-payment of rent and no Miners Right.
- 52/2276—Trend Exploration Pty. Ltd.; 44th Level, Australia Square, Sydney; non-payment of rent and no Miners Right.
- 52/2277—Trend Exploration Pty. Ltd.; 44th Level, Australia Square, Sydney; non-payment of rent and no Miners Right.
- 52/2278—Trend Exploration Pty. Ltd.; 44th Level, Australia Square, Sydney; non-payment of rent and no Miners Right.
- 52/2279—Trend Exploration Pty. Ltd.; 44th Level, Australia Square, Sydney; non-payment of rent and no Miners Right.
- 52/2280—Trend Exploration Pty. Ltd.; 44th Level, Australia Square, Sydney; non-payment of rent and no Miners Right.

- 52/2281—Trend Exploration Pty. Ltd.; 44th Level, Australia Square, Sydney; non-payment of rent and no Miners Right.
- 52/2282—Trend Exploration Pty. Ltd.; 44th Level, Australia Square, Sydney; non-payment of rent and no Miners Right.
- 52/2283—Trend Exploration Pty. Ltd.; 44th Level, Australia Square, Sydney: non-payment of rent and no Miners Right.
- 52/2284—Trend Exploration Pty. Ltd.; 44th Level, Australia Square, Sydney; non-payment of rent and no Miners Right.
- 52/2357—International Nickel Australia Limited; P.O. Box 512, West Perth; non-payment of rent.
- 52/2358—International Nickel Australia Limited; P.O. Box 512, West Perth; non-payment of rent.
- 52/2361—International Nickel Australia Limited; P.O. Box 512, West Perth; non-payment of rent.
- 52/2362—International Nickel Australia Limited; P.O. Box 512, West Perth; non-payment of rent.
- 52/2368—International Nickel Australia Limited; P.O. Box 512, West Perth; non-payment of rent.
- 52/2369—International Nickel Australia Limited; P.O. Box 512, West Perth; non-payment of rent.
- 52/2370—International Nickel Australia Limited; P.O. Box 512, West Perth; non-payment of rent.
- 52/2371—International Nickel Australia Limited; P.O. Box 512, West Perth; non-payment of rent.
- 52/2372—International Nickel Australia Limited; P.O. Box 512, West Perth; non-payment of rent.
- 52/2392—International Nickel Australia Limited; P.O. Box 512, West Perth; non-payment of rent.
- 52/2393—International Nickel Australia Limited; P.O. Box 512, West Perth; non-payment of rent.
- 52/2394—International Nickel Australia Limited; P.O. Box 512, West Perth; non-payment of rent.
- 52/2395—International Nickel Australia Limited; P.O. Box 512, West Perth; non-payment of rent.
- 52/2396—International Nickel Australia Limited; P.O. Box 512, West Perth; non-payment of rent.
- 52/2397—International Nickel Australia Limited; P.O. Box 512, West Perth; non-payment of rent.
- 52/2398—International Nickel Australia Limited; P.O. Box 512, West Perth; non-payment of rent.
- 52/2399—International Nickel Australia Limited; P.O. Box 512, West Perth; non-payment of rent.
- 52/2400—International Nickel Australia Limited; P.O. Box 512, West Perth; non-payment of rent.
- 52/2401—International Nickel Australia Limited; P.O. Box 512, West Perth; non-payment of rent.
- 52/2402—International Nickel Australia Limited; P.O. Box 512, West Perth; non-payment of rent.
- 52/2403—International Nickel Australia Limited; P.O. Box 512, West Perth; non-payment of rent.
- 51/2404—International Nickel Australia Limited; P.O. Box 512, West Perth; non-payment of rent.
- 52/2409—North Flinders Mines Ltd.; 25 Greenhill Road, Wayville, S.A.; non-payment of rent and no Miners Right.

- 52/2419—North Flinders Mines Ltd.; 25 Greenhill Road, Wayville, S.A.; non-payment of rent and no Miners Right.
- 52/2420—North Flinders Mines Ltd.; 25 Greenhill Road, Wayville, S.A.; non-payment of rent and no Miners Right.
- 52/2422—Graybird Gemstones (Australia) Pty. Ltd.; 45 Munt Street, Bayswater; non-payment of rent and no Miners Right.
- 52/2477—Chevron Exploration Corporation; 425 St. Kilda Road, Melbourne; non-payment of rent and no Miners Right.
- 52/2478—Chevron Exploration Corporation; 425 St. Kilda Road, Melbourne; non-payment of rent and no Miners Right.
- 52/2479—Chevron Exploration Corporation; 425 St. Kilda Road, Melbourne; non-payment of rent and no Miners Right.
- 52/2480—Chevron Exploration Corporation; 425 St. Kilda Road, Melbourne; non-payment of rent and no Miners Right.
- 52/2481—Chevron Exploration Corporation; 425 St. Kilda Road, Melbourne; non-payment of rent and no Miners Right.
- 52/2482—International Nickel Australia Limited; P.O. Box 512, West Perth; non-payment of rent.
- 52/2483—International Nickel Australia Limited; P.O. Box 512, West Perth; non-payment of rent.
- 52/2487—Trend Exploration Pty. Ltd.; 44th Level, Australia Square, Sydney; non-payment of rent and no Miners Right.
- 52/2488—Trend Exploration Pty. Ltd.; 44th Level, Australia Square, Sydney; non-payment of rent and no Miners Right.

EAST MURCHISON GOLDFIELD.

Wiluna District.

- 208J—Kennco Exploration (Australia) Pty. Ltd.; 190 Hay Street, East Perth; non-payment of rent and no Miners Right.
- 209J—Kennco Exploration (Australia) Pty. Ltd.; 190 Hay Street, East Perth; non-payment of rent and no Miners Right.
- 211J—Kennco Exploration (Australia) Pty. Ltd.; 190 Hay Street, East Perth; non-payment of rent and no Miners Right.
- 212J—Kennco Exploration (Australia) Pty. Ltd.; 190 Hay Street, East Perth; non-payment of rent and no Miners Right.
- 213J—Kennco Exploration (Australia) Pty. Ltd.; 190 Hay Street, East Perth; non-payment of rent and no Miners Right.
- 214J—Kennco Exploration (Australia) Pty. Ltd.; 190 Hay Street, East Perth; non-payment of rent and no Miners Right.
- 215J—Kennco Exploration (Australia) Pty. Ltd.; 190 Hay Street, East Perth; non-payment of rent and no Miners Right.
- 216J—Kennco Exploration (Australia) Pty. Ltd.; 190 Hay Street, East Perth; non-payment of rent and no Miners Right.
- 217J—Kennco Exploration (Australia) Pty. Ltd.; 190 Hay Street, East Perth; non-payment of rent and no Miners Right.
- 218J—Kennco Exploration (Australia) Pty. Ltd; 190 Hay Street, East Perth; non-payment of rent and no Miners Right.
- 219J—Kennco Exploration (Australia) Pty. Ltd.; 190 Hay Street, East Perth; non-payment of rent and no Miners Right.
- 220J—Kennco Exploration (Australia) Pty. Ltd.; 190 Hay Street, East Perth; non-payment of rent and no Miners Right.
- 221J—Kennco Exploration (Australia) Pty. Ltd.; 190 Hay Street, East Perth; non-payment of rent and no Miners Right.
- 222J—Kennco Exploration (Australia) Pty. Ltd.; 190 Hay Street, East Perth; non-payment of rent and no Miners Right.

- 223J—Kennco Exploration (Australia) Pty. Ltd.; 190 Hay Street, East Perth; non-payment of rent and no Miners Right.
- 224J—Kennco Exploration (Australia) Pty. Ltd.; 190 Hay Street, East Perth; non-payment of rent and no Miners Right.
- 225J—Kennco Exploration (Australia) Pty. Ltd.; 190 Hay Street, East Perth; non-payment of rent and no Miners Right.
- 226J—Kennco Exploration (Australia) Pty. Ltd.; 190 Hay Street, East Perth; non-payment of rent and no Miners Right.
- 227J—Kennco Exploration (Australia) Pty. Ltd.; 190 Hay Street, East Perth; non-payment of rent and no Miners Right.
- 228J—Kennco Exploration (Australia) Pty. Ltd.; 190 Hay Street, East Perth; non-payment of rent and no Miners Right.
- 229J—Kennco Exploration (Australia) Pty. Ltd.; 190 Hay Street, East Perth; non-payment of rent and no Miners Right.
- 230J—Kennco Exploration (Australia) Pty. Ltd.; 190 Hay Street, East Perth; non-payment of rent and no Miners Right.
- 231J—Kennco Exploration (Australia) Pty. Ltd.; 190 Hay Street, East Perth; non-payment of rent and no Miners Right.
- 760J—Pyrmont Mineral Corporation Pty. Ltd.; Box 3186, G.P.O., Sydney; non-payment of rent and no Miners Right.
- 761J—Pyrmont Mineral Corporation Pty. Ltd.; Box 3186, G.P.O., Sydney; non-payment of rent and no Miners Right.
- 762J—Pyrmont Mineral Corporation Pty. Ltd.; Box 3186, G.P.O., Sydney; non-payment of rent and no Miners Right.
- 763J—Pyrmont Mineral Corporation Pty. Ltd.; Box 3186, G.P.O., Sydney; non-payment of rent and no Miners Right.
- 764J—Pyrmont Mineral Corporation Pty. Ltd.;
 Box 3186, G.P.O., Sydney; non-payment
 of rent and no Miners Right.
- 765J—Pyrmont Mineral Corporation Pty. Ltd.; Box 3186, G.P.O., Sydney; non-payment of rent and no Miners Right.
- 766J—Pyrmont Mineral Corporation Pty. Ltd.; Box 3186, G.P.O., Sydney; non-payment of rent and no Miners Right.
- 767J—Pyrmont Mineral Corporation Pty. Ltd.; Box 3186, G.P.O., Sydney; non-payment of rent and no Miners Right.
- 768J—Pyrmont Mineral Corporation Pty. Ltd.; Box 3186, G.P.O., Sydney; non-payment of rent and no Miners Right.
- 769J—Pyrmont Mineral Corporation Pty. Ltd.; Box 3186, G.P.O., Sydney; non-payment of rent and no Miners Right.
- 1158J—Pyrmont Mineral Corporation Pty. Ltd.; Box 3186, G.P.O., Sydney; non-payment of rent and no Miners Right.
- 1159J—Pyrmont Mineral Corporation Pty. Ltd.; Box 3186, G.P.O., Sydney; non-payment of rent and no Miners Right.
- 1160J—Pyrmont Mineral Corporation Pty. Ltd.; Box 3186, G.P.O., Sydney; non-payment of rent and no Miners Right.
- 1161J—Pyrmont Mineral Corporation Pty. Ltd.; Box 3186, G.P.O., Sydney; non-payment of rent and no Miners Right.
- 1162J—Pyrmont Mineral Corporation Pty. Ltd.; Box 3186, G.P.O., Sydney; non-payment of rent and no Miners Right.
- 1163J—Pyrmont Mineral Corporation Pty. Ltd.: Box 3186, G.P.O., Sydney; non-payment of rent and no Miners Right.
- 1814J—Jones Mining N.L.; P.O. Box 541, Kalgoorlie; non-payment of rent and no Miners Right.
- 1959J—Michael Lalor; 1324 Hay Street, West Perth; non-payment of rent and no Miners Right.

- 1961J—Michael Lalor; 1324 Hay Street, West Perth; non-payment of rent and no Miners Right.
- 2481J—Amalgamated Petroleum N.L.; 11th Floor, 505 St. Kilda Road, Melbourne; nonpayment of rent and no Miners Right.
- 2484J—Amalgamated Petroleum N.L.; 11th Floor, 505 St. Kilda Road, Melbourne; nonpayment of rent and no Miners Right.
- 2485J—Amalgamated Petroleum N.L.; 11th Floor, 505 St. Kilda Road, Melbourne; nonpayment of rent and no Miners Right.
- 2488J—Amalgamated Petroleum N.L.; 11th Floor, 505 St. Kilda Road, Melbourne; nonpayment of rent and no Miners Right.
- 2489J—Amalgamated Petroleum N.L.; 11th Floor, 505 St. Kilda Road, Melbourne; nonpayment of rent and no Miners Right.
- 2492J—Amalgamated Petroleum N.L.; 11th Floor, 505 St. Kilda Road, Melbourne; nonpayment of rent and no Miners Right.
- 2493J—Amalgamated Petroleum N.L.; 11th Floor, 505 St. Kilda Road, Melbourne; nonpayment of rent and no Miners Right.
- 2494J—Amalgamated Petroleum N.L.; 11th Floor, 505 St. Kilda Road, Melbourne; nonpayment of rent and no Miners Right.
- 2497J—Amalgamated Petroleum N.L.; 11th Floor, 505 St. Kilda Road, Melbourne; nonpayment of rent and no Miners Right.
- 2498J—Amalgamated Petroleum N.L.; 11th Floor, 505 St. Kilda Road, Melbourne; nonpayment of rent and no Miners Right.
- 2499J—Amalgamated Petroleum N.L.; 11th Floor, 505 St. Kilda Road, Melbourne; nonpayment of rent and no Miners Right.
- 2501J—Amalgamated Petroleum N.L.; 11th Floor, 505 St. Kilda Road, Melbourne; nonpayment of rent and no Miners Right.
- 2502J—Amalgamated Petroleum N.L.; 11th Floor, 505 St. Kilda Road, Melbourne; nonpayment of rent and no Miners Right.
- 2503J—Amalgamated Petroleum N.L.; 11th Floor, 505 St. Kilda Road, Melbourne; non-
- payment of rent and no Miners Right. 2506J—Amalgamated Petroleum N.L.; 11th Floor, 505 St. Kilda Road, Melbourne; nonpayment of rent and no Miners Right.
- 2507J—Amalgamated Petroleum N.L.; 11th Floor, 505 St. Kilda Road, Melbourne; nonpayment of rent and no Miners Right.
- 2508J—Amalgamated Petroleum N.L.; 11th Floor, 505 St. Kilda Road, Melbourne; nonpayment of rent and no Miners Right.
- 2509J—Amalgamated Petroleum N.L.; 11th Floor, 505 St. Kilda Road, Melbourne; nonpayment of rent and no Miners Right.
- 2548J—Amalgamated Petroleum N.L.; 11th Floor, 505 St. Kilda Road, Melbourne; nonpayment of rent and no Miners Right.
- 2549J—Amalgamated Petroleum N.L.; 11th Floor, 505 St. Kilda Road, Melbourne; nonpayment of rent and no Miners Right.
- 2551J—Amalgamated Petroleum N.I.; 11th Floor, 505 St. Kilda Road, Melbourne; nonpayment of rent and no Miners Right.
- 2587J—Amalgamated Petroleum N.L.; 11th Floor, 505 St. Kilda Road, Melbourne; nonpayment of rent and no Miners Right.
- 2588J—Amalgamated Petroleum N.L.; 11th Floor, 505 St. Kilda Road, Melbourne; nonpayment of rent and no Miners Right.
- 2589J—Amalgamated Petroleum N.L.; 11th Floor, 505 St. Kilda Road, Melbourne; nonpayment of rent and no Miners Right.
- 2591J—Amalgamated Petroleum N.L.; 11th Floor, 505 St. Kilda Road, Melbourne; nonpayment of rent and no Miners Right.
- 2592J—Amalgamated Petroleum N.L.; 11th Floor, 505 St. Kilda Road, Melbourne; nonpayment of rent and no Miners Right.

- 53/2998—Epoch Minerals Exploration N.L.; 109 Pitt Street, Sydney; Non-payment of rent and no Miners Right.
- 53/2999—Epoch Minerals Exploration N.L.; 109 Pitt Street, Sydney; Non-payment of rent and no Miners Right.
- 53/3000—Epoch Minerals Exploration N.L.; 109 Pitt Street, Sydney; Non-payment of rent and no Miners Right.
- 53/3001—Epoch Minerals Exploration N.L.; 109 Pitt Street, Sydney; Non-payment of rent and no Miners Right.
- 53/3002—Epoch Minerals Exploration N.L.; 109
 Pitt Street, Sydney; Non-payment of
 rent and no Miners Right.
- 53/3003—Epoch Minerals Exploration N.L.; 109 Pitt Street, Sydney; Non-payment of rent and no Miners Right.
- 53/3590—Michael Lalor; 1324 Hay Street, West Perth; Non-payment of rent and no Miners Right.
- 53/3591—Michael Lalor; 1324 Hay Street, West Perth; Non-payment of rent and no Miners Right.
- 53/3592—Michael Lalor; 1324 Hay Street, West Perth; Non-payment of rent and no Miners Right.
- 53/3593—Michael Lalor; 1324 Hay Street, West Perth; Non-payment of rent and no Miners Right.
- 53/3594—Michael Lalor; 1324 Hay Street, West Perth; Non-payment of rent and no Miners Right.
- 53/3657—Michael Lalor; 1324 Hay Street, West Perth; Non-payment of rent and no Miners Right.
- 53/4018—Carpentaria Exploration Pty. Ltd.; 224 Dugan Street, Kalgoorlie; Non-payment of rent and no Miners Right.
- 53/4019—Carpentaria Exploration Pty. Ltd.; 224 Dugan Street, Kalgoorlie; Non-payment of rent and no Miners Right.
- 53/4021—Carpentaria Exploration Pty. Ltd.; 224 Dugan Street, Kalgoorlie; Non-payment of rent and no Miners Right.
- 53/4028—Carpentaria Exploration Pty. Ltd.; 224 Dugan Street, Kalgoorlie; Non-payment of rent and no Miners Right.
- 53/4030—Carpentaria Exploration Pty. Ltd.; 224 Dugan Street, Kalgoorlie; Non-payment of rent and no Miners Right.
- 53/4114—Carpentaria Exploration Pty. Ltd.; 224 Dugan Street, Kalgoorlie; Non-payment of rent and no Miners Right.
- 53/4184—Tenneco Australia Inc.; 190 Hay Street East, Perth; Non-payment of rent and no Miners Right.
- 53/4185—Tenneco Australia Inc.; 190 Hay Street East, Perth; Non-payment of rent and no Miners Right.
- 53/4186—Tenneco Australia Inc.; 190 Hay Street East, Perth; Non-payment of rent and no Miners Right.
- 53/4187—Tenneco Australia Inc.; 190 Hay Street East, Perth; Non-payment of rent and no Miners Right.
- 53/4188—Tenneco Australia Inc.; 190 Hay Street East, Perth; Non-payment of rent and no Miners Right.
- 53/4189—Tenneco Australia Inc.; 190 Hay Street East, Perth; Non-payment of rent and no Miners Right.
- 53/4190—Tenneco Australia Inc.; 190 Hay Street East, Perth; Non-payment of rent and no Miners Right.
- 53/4191—Tenneco Australia Inc.; 190 Hay Street East, Perth; Non-payment of rent and no Miners Right.
- 53/4192—Tenneco Australia Inc.; 190 Hay Street East, Perth; Non-payment of rent and no Miners Right.
- 53/4193—Tenneco Australia Inc.; 190 Hay Street East, Perth; Non-payment of rent and no Miners Right.

- 53/4194—Tenneco Australia Inc.; 190 Hay Street East, Perth; Non-payment of rent and no Miners Right.
- 53/4196—Tenneco Australia Inc.; 190 Hay Street East, Perth; Non-payment of rent and no Miners Right.
- 53/4198—Tenneco Australia Inc.; 190 Hay Street East, Perth; Non-payment of rent and no Miners Right.
- 53/4199—Tenneco Australia Inc.; 190 Hay Street East, Perth; Non-payment of rent and no Miners Right.
- 53/4200—Tenneco Australia Inc.; 190 Hay Street East, Perth; Non-payment of rent and no Miners Right.
- 53/4201—Tenneco Australia Inc.; 190 Hay Street East, Perth; Non-payment of rent and no Miners Right.
- 53/4202—Tenneco Australia Inc. 190; Hay Street East, Perth; Non-payment of rent and no Miners Right.
- 53/4203—Tenneco Australia Inc.; 190 Hay Street East, Perth; Non-payment of rent and no Miners Right.
- 53/4204—Tenneco Australia Inc.; 190 Hay Street East, Perth; Non-payment of rent and no Miners Right.
- 53/4205—Tenneco Australia Inc.; 190 Hay Street East, Perth; Non-payment of rent and no Miners Right.
- 53/4206—Tenneco Australia Inc.; 190 Hay Street East, Perth; Non-payment of rent and no Miners Right.
- 53/4207—Tenneco Australia Inc.; 190 Hay Street East, Perth; Non-payment of rent and no Miners Right.

MINING ACT, 1904. (Regulation 180.)

Warden's Office, Outside Proclaimed, 13th June, 1975.

TAKE notice that it is the intention of the Warden of the Goldfield or Mineral Field mentioned hereunder, on the date mentioned, to issue out of the Warden's Court an order authorising the cancellation of registration of the undermentioned Mining Tenements in accordance with Regulation 180 of the Mining Act, 1904. An order may issue in the absence of the registered holder, but should he desire to object to such order he must, before the date mentioned, lodge at the Warden's Office an objection containing the grounds of such objection, and, on the date mentioned, the Warden will proceed to hear and determine the same, in accordance with the evidence then submitted.

R. F. RASMUSSEN, Warden.

To be heard at the Warden's Court, Perth, on Wednesday the 6th day of August, 1975.

OUTSIDE PROCLAIMED GOLDFIELD.

Nature of Holding; No.; Name of Registered Holder; Address; Reason for Cancellation.

Mineral Claims.

- 5—Wingellina Nickel Aust. Limited; Suite 5, 38 East Esplanade, Manly, N.S.W.; nonpayment of rent.
- 69/908—International Nickel Australia Limited; 1205 Hay Street, West Perth; non-payment of rent.
- 69/909—International Nickel Australia Limited; 1205 Hay Street, West Perth; non-payment of rent.
- 69/910—International Nickel Australia Limited; 1205 Hay Street. West Perth; non-payment of rent.

- 69/911—International Nickel Australia Limited; 1205 Hay Street, West Perth; non-payment of rent.
- 69/964—The Aboriginal Affairs Planning Authority; 608 Murray Street, Perth; non-payment of rent.

MINING ACT, 1904. (Regulation 180.)

Warden's Office, Phillips River, 13th June, 1975.

TAKE notice that it is the intention of the Warden of the Goldfield or Mineral Field mentioned hereunder, on the date mentioned, to issue out of the Warden's Court an order authorising the cancellation of registration of the undermentioned Mining Tenements in accordance with Regulation 180 of the Mining Act, 1904. An order may issue in the absence of the registered holder, but should he desire to object to such order he must, before the date mentioned, lodge at the Warden's Office an objection containing the grounds of such objection, and, on the date mentioned, the Warden will proceed to hear and determine the same, in accordance with the evidence then submitted.

R. F. RASMUSSEN, Warden.

To be heard at the Warden's Court, Perth, on Wednesday the 6th day of August, 1975.

PHILLIPS RIVER MINERAL FIELD.

Nature of Holding; No.; Name of Registered Holder; Address; Reason for Cancellation.

- 76—Norseman Gold Mines No Liability; P.O. Box 57, Norseman; non-payment of rent.
- 77—Norseman Gold Mines No Liability; P.O. Box 57, Norseman; non-payment of rent.
- 92—Norseman Gold Mines No Liability; P.O. Box 57, Norseman; non-payment of rent.
- 133—Norseman Gold Mines No Liability; P.O. Box 57, Norseman; non-payment of rent.
- 134—Norseman Gold Mines No Liability; P.O. Box 57, Norseman; non-payment of rent.
- 135—Norseman Gold Mines No Liability; P.O. Box 57, Norseman; non-payment of rent.
- 136—Norseman Gold Mines No Liability; P.O. Box 57, Norseman; non-payment of rent.
- 137—Norseman Gold Mines No Liability; P.O. Box 57, Norseman; non-payment of rent.
- 138—Norseman Gold Mines No Liability; P.O. Box 57, Norseman; non-payment of rent.
- 280—Lalor Michael; P.O. Box 171, Esperance; non-payment of rent.
- 281—Lalor Michael; P.O. Box 171, Esperance; non-payment of rent.
- 282—Lalor Michael; P.O. Box 171, Esperance; non-payment of rent.
- 283—Lalor Michael; P.O. Box 171, Esperance; non-payment of rent.
- 284—Lalor Michael; P.O. Box 171, Esperance; non-payment of rent.
- PP285—Lalor Michael; P.O. Box 171, Esperance; non-payment of rent.
 - 286—Lalor Michael; P.O. Box 171, Esperance; non-payment of rent.
- PP287—Lalor Michael; P.O. Box 171, Esperance; non-payment of rent.
 - 288—Lalor Michael; P.O. Box 171, Esperance; non-payment of rent.

- PP289—Lalor Michael; P.O. Box 171, Esperance; non-payment of rent.
 - 290-Lalor Michael; P.O. Box 171, Esperance; non-payment of rent.
- PP291—Lalor Michael; P.O. Box 171, Esperance; non-payment of rent.
 - 507—Acton Arthur Thomas; 9 Ilumba Road, Nollamara; non-payment of rent.
 - 676-Walker Harry Dennis; Box 169, Ravensthorpe; non-payment of rent.
 - 677-Walker Harry Dennis; Box 169, Ravensthorpe; non-payment of rent.
 - 678-Walker Harry Dennis; Box 169, Ravensthorpe; non-payment of rent.
 - 679-Walker Harry Dennis; Box 169, Ravensthorpe; non-payment of rent.
 - 680-Walker Harry Dennis; Box 169, Ravensthorpe; non-payment of rent.
- PP709-Lalor Michael; P.O. Box 171, Esperance; non-payment of rent.
 - 714—Walker Harry Dennis; Box 169, Ravensthorpe; non-payment of rent.
- 74/843—Endeavour Oil Company N.L.; 232 Victoria Parade, East Melbourne; nonpayment of rent.
- 74/848—Endeavour Oil Company N.L.; 232 Victoria Parade, East Melbourne; nonpayment of rent.
- 74/849-Endeavour Oil Company N.L.; 232 Victoria Parade, East Melbourne; nonpayment of rent.
- 74/850—Endeavour Oil Company N.L.; 232 Victoria Parade, East Melbourne; nonpayment of rent.
- 74/851-Endeavour Oil Company N.L.; 232 Victoria Parade, East Melbourne; nonpayment of rent.
- 74/869—Endeavour Oil Company N.L.; 232 Victoria Parade, East Melbourne; non-payment of rent.
- 74/870-Endeavour Oil Company N.L.; 232 Victoria Parade, East Melbourne; nonpayment of rent.
- 74/1061—Kelly James Henry; Piper Keith Howard; 9 Myra Place, Shelley; non-payment of rent.
- 74/1062—Kelly James Henry; Piper Keith Howard; 9 Myra Place, Shelley; non-payment of rent.
- 74/1063—Kelly James Henry; Piper Keith Howard; 9 Myra Place, Shelley; non-payment of rent.
- 74/1064—Kelly James Henry; Piper Keith Howard; 9 Myra Place, Shelley; non-payment of rent.
- 74/1065—Kelly James Henry; Piper Keith Howard; 9 Myra Place, Shelley; non-payment of rent.
- 74/1066—Kelly James Henry; Piper Keith Howard; 9 Myra Place, Shelley; non-payment of rent.
- 74/1069—Norseman Gold Mines No Liability; P.O. Box 57, Norseman; non-payment of rent.
- 74/1070—Norseman Gold Mines No Liability; P.O. Box 57, Norseman; non-payment of
- 74/1071—Norseman Gold Mines No Liability; P.O. Box 57, Norseman; non-payment of rent.
- 74/1072-Norseman Gold Mines No Liability; P.O. Box 57, Norseman; non-payment of
- 74/1073-Norseman Gold Mines No Liability; P.O. Box 57, Norseman; non-payment of rent.
- 74/1074—Norseman Gold Mines No Liability; P.O. Box 57, Norseman; non-payment of rent.
- 74/1126—Kelly James Henry; Piper Keith Howard; 9 Myra Place, Shelley; non-payment of rent.

- 74/1190—Westside Mines N.L.; 30 Ord Street, West Perth; non-payment of rent.
- 74/1379—Kelly James Henry; Piper Keith Howard; 9 Myra Place, Shelley; non-payment of rent.
- 74/1380—Kelly James Henry; Piper Keith Howard; 9 Myra Place, Shelley; non-payment of rent.
- 74/1390—Walker Harry Dennis; Box 169, Ravensthorpe; non-payment of rent.
- 74/1391-Walker Harry Dennis; Box 169, Ravensthorpe; non-payment of rent.
- 74/1392—Walker Harry Dennis; Box 169, Ravensthorpe; non-payment of rent.
- 74/1393—Walker Harry Dennis; Box 169, Ravensthorpe; non-payment of rent.
- 74/1394—Walker Harry Dennis; Box 169, Ravensthorpe; non-payment of rent.
- 74/1395—Walker Harry Dennis; Box 169, Ravensthorpe; non-payment of rent.
- 74/1396-Walker Harry Dennis; Box 169, Ravensthorpe; non-payment of rent.
- 74/1397—Walker Harry Dennis; Box 169, Ravensthorpe; non-payment of rent.
- 74/1398-Walker Harry Dennis; Box 169, Ravensthorpe; non-payment of rent.
- 74/1399-Walker Harry Dennis; Box 169, Ravensthorpe; non-payment of rent.
- 74/1416-Walker Harry Dennis; Box 169, Ravens-
- thorpe; non-payment of rent.

 74/1422—Sulphides Exploration Pty. Ltd.; c/o
 K. Singleton, 43 Ventnor Avenue, West Perth; non-payment of rent.
- 74/1442-Jamieson Philip Richard; P.O. Box 171, Ravensthorpe; non-payment of rent.
- 74/1444—Hall Joseph James; Box 1, Ravensthorpe; non-payment of rent.

MINING ACT, 1904. (Regulation 180.)

Warden's Office, South West Mineral Field, 13th June, 1975.

TAKE notice that it is the intention of the Warden of the Goldfield or Mineral Field mentioned here-under, on the date mentioned, to issue out of the Warden's Court an order authorising the cancellation of registration of the undermentioned Mining Tenements in accordance with Regulation 180 of the Mining Act, 1904. An order may issue in the absence of the registered holder, but should he desire to object to such order he must, before the date mentioned, lodge at the Warden's Office an objection containing the grounds of such objection, and, on the date mentioned, the Warden will proceed to hear and determine the same, in accordance with the evidence then submitted.

R. F. RASMUSSEN, Warden.

To be heard at the Warden's Court, Perth, on Wednesday the 6th day of August, 1975.

SOUTH WEST MINERAL FIELD.

Nature of Holding.; No.; Name of Registered Holder; Address; Reason for Cancellation.

Dredging Claims.

- 121H—Laporte Titanium (Australia) Limited; P.O. Box 245, Bunbury; non-payment or rent.
- 269H—Reynolds, Alfred Thomas Prinsep; "The Island", Wonnerup; non-payment of rent.

- 111H—Moore Prospecting Pty. Ltd.; 1512 Albany Highway, Cannington; non-payment of rent.
- 452H—Read, Dulcie Jean; Read, Thomas Ingram; P.O. Box 18, Coorow; non-payment of rent.

- 456H—Read, Dulcie Jean; Read, Thomas Ingram; P.O. Box 18, Coorow; non-payment of rent.
- 584H—Plunkett, Thomas Scott; C/- Orange Grove Bricks Pty. Ltd., Bickley Road, Maddington; non-payment of rent.
- 585H—Le Vaux, Claude James; 14 Bullarra Road, Greenmount; Le Vaux, Wilton; 46 Smith Street, Glen Forrest; nonpayment of rent.
- 690H—Swaby, Frederick William; Coogely Hills, Mardella; non-payment of rent.
- 713H—Steel Brothers Australia Pty. Ltd.; P.O. Box 63, South Fremantle; non-payment of rent.
- 871H—Howe-Smith, James Wilfred; 53 Price Street, Denmark; non-payment of rent.
- 874H—R.D.C. Projects (W.A.) Pty. Limited; 290 Scarborough Beach Road, Osborne Park; non-payment of rent.
- 881H—Newton, Robert Fergus; Morgan, John Llewellyn; Hobbs, John; Morgan, John; C/- John Morgan, Dooka Gypsum Syndicate; Irwin; non-payment of rent.
- 904H—Gypsum Industries of Australia Pty. Ltd.; 37 St. George's Terrace, Perth; nonpayment of rent.
- 1038H—Laporte Australia Limited; 578 Murray Street, Perth; non-payment of rent.
- 1039H—Laporte Australia Limited; 578 Murray Street, Perth; non-payment of rent.
- 1040H—Messina, Salvatore; Messina Building Co. Pty. Ltd.; 1034 Wellington Street, West Perth; non-payment of rent.
- 1041H—Laporte Australia Limited; 578 Murray Street, Perth; non-payment of rent.
- 1093H—Sommerville, Charles Gladstone; 297 Great Eeastern Highway, Rivervale; Piper Walker Pty. Ltd.; 86A Collins Street, West Perth; non-payment of rent.
- 1105H—Moore, Frederick William; C/- Green Meadow Lime, P.O. Box 496, Albany; non-payment of rent.
- 1110H—Swaby, Frederick William; Coogely Hills, Mardella; non-payment of rent.
- 1116H—McAndrew, George Neil; Yelbini; non-payment of rent.
- 1191H—Silicon Quarries Pty. Ltd.; C/- General Corporation of Australia Ltd., Chelsea Village, 145 Stirling Highway, Nedlands; non-payment of rent.
- 1224H—Silicon Quarries Pty. Ltd.; C/- General Corporation of Australia Ltd., Chelsea Village, 145 Stirling Highway, Nedlands; non-payment of rent.
- 1227H—Troy, Abe; Topelberg, Ephraim; Breckler, Cecil; C/- Balcatta Limestone & Hirings, 43 Hector Street, Osborne Park; non-payment of rent.
- 1237H—Cooper Plant Hire Pty. Ltd.; Howe Street, Osborne Park; non-payment of rent.
- 1269H—Silicon Quarries Pty. Ltd.; C/- General Corporation of Australia Ltd., Chelsea Village, 145 Stirling Highway, Nedlands; non-payment of rent.
- 1284H—Bartolomei, Eliza; 29 Canning Highway, East Fremantle; Bartolomei, Peter; 134 Forrest Road, Hamilton Hill; Panizza, Giacomo; 108 Edeline Road, Spearwood; Bartolomei, Alfredo; 29 Canning Highway, East Fremantle; Bartolomei, Delia; 134 Forrest Road,

- Hamilton Hill; Panizza, Teodosia; 108 Edeline Road, Spearwood; non-payment of rent.
- 1290H—Bellombra, Vincenzo; 6 Park Street, Tuart Hill; non-payment of rent.
- 1365H—Utting, Edward Philip; 10 Keane Street, Peppermint Grove; non-payment of rent.
- 1382H—Sharpe, John Murchison; Lower Chittering; Byford Pastoral Co. Pty. Ltd.; C/- R. A. Long, Rigby & Co., 89 St. George's Terrace, Perth; Bain, Alan Evan; Yinnietharra, Via Carnarvon; Campbell, Margaret Hall; Balmoral Pony Stud, Serpentine; non-payment of rent.
- 1437H—Hawker Siddeley Building Supplies Pty. Limited; 306 Murray Street, Perth; non-payment of rent.
- 1596H—Hall, Harry Kemp; C/- Binder, Hamlyn & Co., 5th Floor, 12 St. George's Terrace, Perth; non-payment of rent.
- 1597H—Hall, Harry Kemp; C/- Binder, Hamlyn & Co., 5th Floor, 12 St. George's Terrace, Perth; non-payment of rent.
- 1629H—Skalski, Boleslaw; Morley Constructions, 32 Johnsmith Street, Morley; nonpayment of rent.
- 1665H—Ford, Edwin; C/- Mr. G. Ford, 10 Guy Place, Melville Heights; non-payment of rent.
- 1718H—Silicon Quarries Pty. Ltd.; C/- General Corporation of Australia Ltd., Chelsea Village, 145 Stirling Highway, Nedlands; non-payment of rent.
- 1824H—Jasper, John Robert; Cunderdin; Foster, Philip George; Foster, Lynley Joy; 5 Tyne Court, Safety Bay; non-payment of rent.
- 1825H—Jasper, John Robert; Cunderdin; Foster, Philip George; Foster, Lynley Joy; 5 Tyne Court, Safety Bay; non-payment of rent.
- 1827H—Cooper, Blair Athol; 12 Chipping Road, City Beach; non-payment of rent.
- 1921H—Cutts, James Edward; P.O. Box 250, Manjimup; non-payment of rent.
- 2133H—F. List and Sons Pty. Ltd.; 223 Collier Road, Bayswater; non-payment of rent.
- 2237H—Friday, Edward Arthur; 14 Mayfair Street, Mt. Claremont; non-payment of rent.
- 2443H—Universal Milling Company Pty. Ltd.; A.N.A. House, St. George's Terrace, Perth; non-payment of rent.
- 2913H—Project Mining Corporation Ltd.; 11th Level, 37 York Street, Sydney; nonpayment of rent.
- 2914H—Project Mining Corporation Ltd.; 11th Level, 37 York Street, Sydney; nonpayment of rent.
- 2916H—Project Mining Corporation Ltd.; 11th Level, 37 York Street, Sydney; nonpayment of rent.
- 2917H—Project Mining Corporation Ltd.; 11th Level, 37 York Street, Sydney; nonpayment of rent.
- 2918H—Project Mining Corporation Ltd.; 11th Level, 37 York Street, Sydney; nonpayment of rent.
- 2958H—Project Mining Corporation Ltd.; 11th Level, 37 York Street, Sydney; nonpayment of rent.
- 3001H—Project Mining Corporation Ltd.; 11th Level, 37 York Street, Sydney; nonpayment of rent.

- 3002H—Project Mining Corporation Ltd.; 11th Level, 37 York Street, Sydney; nonpayment of rent.
- 3022H—Project Mining Corporation Ltd.; 11th Level, 37 York Street, Sydney; nonpayment of rent.
- 3023H—Project Mining Corporation Ltd.; 11th Level, 37 York Street, Sydney; nonpayment of rent.
- 3024H—Project Mining Corporation Ltd.; 11th Level, 37 York Street, Sydney; nonpayment of rent.
- 3122H—Project Mining Corporation Ltd.; 11th Level, 37 York Street, Sydney; nonpayment of rent.
- 3123H—Project Mining Corporation Ltd.; 11th Level, 37 York Street, Sydney; nonpayment of rent.
- 3173H—Project Mining Corporation Ltd.; 11th Level, 37 York Street, Sydney; nonpayment of rent.
- 3187H—Project Mining Corporation Ltd.; 11th Level, 37 York Street, Sydney; nonpayment of rent.
- 3189H—Project Mining Corporation Ltd.; 11th Level, 37 York Street, Sydney; nonpayment of rent.
- 3222H—Project Mining Corporation Ltd.; 11th Level, 37 York Street, Sydney; nonpayment of rent.
- 3622H—Project Mining Corporation Ltd.; 11th Level, 37 York Street, Sydney; nonpayment of rent.
- 3720H—Project Mining Corporation Ltd.; 11th Level, 37 York Street, Sydney; nonpayment of rent.
- 4923H—McMillan, Phyllis Ogle; C/- P.O. Box 64, Cannington; non-payment of rent.
- 5030H—McMillan, Phyllis Ogle; C/- P.O. Box 64, Cannington; non-payment of rent.
- 5032H—McMillan, Phyllis Ogle; C/- P.O. Box 64, Cannington; non-payment of rent.
- 6011H—Cooper Sand Supplies Pty. Ltd.; 1731 Albany Highway, Kenwick; non-payment of rent.
- 6143H—Dolling, Herbert Paul; P.O. Box 34, Piawaning; Kowald, Martin Reinhold; 35 Albion Street, Katanning; nonpayment of rent.
- 6320H—Murray, Archibald Gordon; 53 West Coast Highway, Waterman's Bay; non-payment of rent.
- 6999H—Eatts, Robin James; John, Thomas David; Day, Robert George; C/-Harding & Associates, P.O. Box 20, Kalamunda; non-payment of rent.
- 7302H—Foster, Frederick George; Wilgarup, Via Palgarup; non-payment of rent.
- 70/8910—Project Mining Corporation Limited; 11th Level, 37 York Street, Sydney; nonpayment of rent.
- 70/8911—Project Mining Corporation Limited, 11th Level, 37 York Street, Sydney; nonpayment of rent.
- 70/8912—Project Mining Corporation Limited; 11th Level, 37 York Street, Sydney; nonpayment of rent.
- 70/10791—Fitzgerald, Kenneth Robert; Fitzgerald, Collin Kingsley; Fitzgerald, Horace; Costeo, Peter George; 247 Ewen Street, Doubleview; non-payment of rent.
- 70/11231—Harrison, George William; Harrison, George Edward; Mingenew; nonpayment of rent.
- 70/11943—Harrison, George William; Harrison, George Edward; Mingenew; non-payment of rent.
- 70/12351—Whitsed, Lloyd Norman; Bencuboin North; Gibbs, Bertram Roy; 127 Lacey Street, East Cannington; Gibbs, Harold Lacy; 121 Leake Street, Bayswater; non-payment of rent.

- 70/12960—Schmiechen, Erich; Box H 614, G.P.O., Perth; non-payment of rent.
- 70/12961—Schmiechen, Erich; Box H 614, G.P.O., Perth; non-payment of rent.
- 70/12972—Schmiechen, Erich; Box H 614, G.P.O., Perth; non-payment of rent.
- 70/13278—Schmiechen, Erich; Box H 614, G.P.O., Perth; non-payment of rent.
- 70/13279—Schmiechen, Erich; Box H 614, G.P.O., Perth; non-payment of rent.
- 70/13351—Biala Nominees Pty. Ltd.; Taxca Pty. Ltd.; Chelsea Village, 145 Stirling Highway, Nedlands; non-payment of rent.
- 70/13354—Biala Nominees Pty. Ltd.; Taxca Pty. Ltd.; Chelsea Village, 145 Stirling Highway, Nedlands; non-payment of rent.
- 70/13355—Mining Corporation Exploration N.L.; 10 William Street, Perth; Taxca Pty. Ltd.; Chelsea Village, 145 Stirling Highway, Nedlands; non-payment of rent.
- 70/13581—Giles, John Ernest; R.M.B. 307A, Boyup Brook; non-payment of rent.
- 70/13601—Biala Nominees Pty. Ltd.; Taxca Pty. Ltd.; Chelsea Village, 145 Stirling Highway, Nedlands; non-payment of rent.
- 70/13613—Odgaard Pty. Ltd.; 57 Emberson Street, Morley; non-payment of rent.
- 70/13733—Whitsed, Lloyd Norman; Bencubbin North; Gibbs Bertram Roy; 127 Lacey Street, East Cannington; Gibbs, Harold Lacy; 121 Leake Street, Bayswater; non-payment of rent.
- 70/13734—Whitsed, Lloyd Norman; Bencubbin North; Gibbs, Bertram Roy; 127 Lacey Street, East Cannington; Gibbs, Harold Lacy; 121 Leake Street, Bayswater; non-payment of rent.
- 70/13735—Whitsed, Lloyd Norman; Bencubbin North; Gibbs, Bertram Roy; 127 Lacey Street, East Cannington; Gibbs, Harold Lacy; 121 Leake Street, Bayswater; non-payment of rent.
- 70/13736—Whitsed, Lloyd Norman; Bencubbin North; Gibbs, Bertram Roy; 127 Lacey Street, East Cannington; Gibbs, Harold Lacy; 121 Leake Street, Bayswater; non-payment of rent.
- 70/13764—Caporn, Percy Robert; Nukarni; non-payment of rent.
- 70/13766—Three Springs Talc Pty. Limited; C/-191 Great Eastern Highway, Belmont; non-payment of rent.
- 70/13774—Offer, James William; "Lillyvale", Burekup; non-payment of rent.
- 70/13775—Offer, James William; "Lillyvale", Burekup; non-payment of rent.
- 70/13776—Offer, James William; "Lillyvale", Burekup; non-payment of rent.
- 70/13941—R.D.C. Projects Pty. Ltd.; 290 Scarborough Beach Road, Osborne Park; non-payment of rent.
- 70/14042—Hunt, Dudley; Hunt, Arthur; Three Springs; non-payment of rent.
- 70/14043—Hunt, Dudley; Hunt, Arthur; Three Springs; non-payment of rent.
- 70/14072—G. Korsunski Pty. Ltd.; C/- Balcatta Limestone & Hirings, 43 Hector Street, Osborne Park; non-payment of rent.
- 70/14216—Steding, Nicolas; Steding, Victoria; 48
 Potts Street, Melville Heights; nonpayment of rent.

MINING ACT, 1904. (Regulation 180.)

Warden's Office, Northamption, 19th May, 1975.

TAKE notice that it is the intention of the Warden of the Goldfield or Mineral Field mentioned hereunder, on the date mentioned, to issue out of the Warden's Court and order authorising the cancellation of registration of the undermentioned Mining Tenements in accordance with Regulation 180 of the Mining Act, 1904. An order may issue in the absence of the registered holder, but should he desire to object to such order he must, before the date mentioned, lodge at the Warden's Office an objection containing the grounds of such objection, and, on the date mentioned, the Warden will proceed to hear and determine the same, in accordance with the evidence then submitted.

K. A. PHILP, Warden.

To be heard in the Warden's Court, Northampton, on Monday, the 21st day of July, 1975.

NORTHAMPTON MINERAL FIELD.

- 38—Heinsen, Julius Johannes, 302 Marine Terrace, Geraldton; Illich, Jack Peter, Comer Street, Como; Gamble, George Edward, 136 Angelo Street, South Perth; Colley, Harold Albert, Post Office, Northampton; non-payment of rent and no Miners Right.
- 40—Cossar, Allan David, c/- Samin Limited, G.P.O. Box 4047, Adelaide; non-payment of rent.
- 41—Cossar, Allan David, c/- Samin Limited, G.P.O. Box 4047, Adelaide, non-payment of rent.
- 47—Camp, Frederick John; 15 Forrest Street, Geraldton; Camp, Stanley George, 249 Fifth Street, Wonthella; non-payment of rent and no Miners Right.
- 88—Camp, Stanley George, 249 Fifth Street, Wonthella; Shepheard, Leonard Wisely, Marine Terrace, Geraldton; non-payment of rent.
- 105—Nickel Mines Limited, 2 Railway Parade, Burwood, N.S.W.; no Miners Right.
- 107—Camp, Stanley George, 249 Fifth Street, Wonthella; non-payment of rent and no Miners Right.
- 143—Camp, Stanley George, 249 Fifth Street, Wonthella; Camp, Frederick John, 15 Forrest Street, Geraldton; Hyde, Henry Joseph, 199 Shenton Street, Geraldton; non-payment of rent and no Miners Right.
- 156—Barndon, Norman Vaughan, 55 Mark Street, Geraldton; Shields, Norman Stewart, 55 Mark Street, Geraldton; non-payment of rent and no Miners Right.
- 157—Barndon, Norman Vaughan, 55 Mark Street, Geraldton; Shields, Norman Stewart, 55 Mark Street, Geraldton; non-payment of rent and no Miners Right.
- 158—Barndon, Norman Vaughan, 55 Mark Street, Geraldton; Shields, Norman Stewart, 55 Mark Street, Geraldton; non-payment of rent and no Miners Right.
- 159—Barndon, Norman Vaughan, 55 Mark Street, Geraldton; Shields, Norman Stewart, 55 Mark Street, Geraldton; non-payment of rent and no Miners Right.
- 230—Barden, Stanley Richard, Post Office, Northampton; Radalj, Kevin John, Post Office, Northampton; non-payment of rent and no Miners Right.

- 331—Barndon, Norman Vaughan, 55 Mark Street, Geraldton; non-payment of rent and no Miners Right.
- 332—Barndon, Norman Vaughan, 55 Mark Street, Geraldton; Rogers, John Robert, 55 Mark Street, Geraldton; non-payment of rent and no Miners Right.
- 333—Barndon, Norman Vaughan, 55 Mark Street, Geraldton; Rogers, John Robert, 55 Mark Street, Geraldton; non-payment of rent and no Miners Right.
- 334—Barndon, Norman Vaughan, 55 Mark Street, Geraldton; Rogers, John Robert, 55 Mark Street, Geraldton; non-payment of rent and no Miners Right.
- 335—Barndon, Norman Vaughan, 55 Mark Street, Geraldton; Rogers, John Robert, 55 Mark Street, Geraldton; non-payment of rent and no Miners Right.
- 339—Barndon, Norman Vaughan, 55 Mark Street, Geraldton; non-payment of rent and no Miners Right.
- 365—Nickel Mines Ltd., 2 Railway Parade, Burwood, N.S.W.; non-payment of rent and no Miners Right.
- 366—Nickel Mines Ltd., 2 Railway Parade, Burwood, N.S.W.; non-payment of rent and no Miners Right.
- 367—Nickel Mines Ltd., 2 Railway Parade, Burwood, N.S.W.; non-payment of rent and no Miners Right.
- 368—Nickel Mines Ltd., 2 Railway Parade, Burwood, N.S.W.; non-payment of rent and no Miners Right.
- 447—Barndon, Norman Vaughan, 55 Mark Street, Geraldton; Gould, Quintin James, 55 Mark Street, Geraldton; non-payment of rent and no Miners Right.
- 448—Barndon, Norman Vaughan, 55 Mark Street, Geraldton; Gould, Quintin James, 55 Mark Street, Geraldton; non-payment of rent and no Miners Right.
- 449—Barndon, Norman Vaughan, 55 Mark Street, Geraldton; Gould, Quintin James, 55 Mark Street, Geraldton; non-payment of rent and no Miners Right.
- 450—Barndon, Norman Vaughan, 55 Mark Street, Geraldton; Gould, Quintin James, 55 Mark Street, Geraldton; non-payment of rent and no Miners Right.
- 451—Barndon, Norman Vaughan, 55 Mark Street, Geraldton; Gould, Quintin James, 55 Mark Street, Geraldton; non-payment of rent and no Miners Right.
- 453—Barndon, Norman Vaughan, 55 Mark Street, Geraldton; Gannon, Michael, 55 Mark Street, Geraldton; non-payment of rent and no Miners Right.
- 469—Webb, Alan John, Hampton Road, Fremantle; Webb, Elsie Irene, Hampton Road, Fremantle; Webb, Jill Anne, Hampton Road, Fremantle; Read, Maudie Annie, 1 Forrest Street, Fremantle; Hancock, Alexander David, 55 Drummond Street, Bedford; Creek, Arthur Leslie, 1 Forrest Street, Fremantle; non-payment of rent and no Miners Right.
- 471—Strong, Harold Walter, Post Office, Northampton; Strong, Aubrey Peter, Post Office, Northampton; Donald, James, Elphic Road, Bluff Point; non-payment of rent and no Miners Right.
- 472—Camp, Stanley George, 249 Fifth Street, Wonthella; Camp, Frederick John, 15 Forrest Street, Geraldton; Shepheard, Leonard Wisely, Marine Terrace, Geraldton; non-payment of rent and no Miners Right.
- 474—Gee, Irene Sarah, Post Office, Nanson; Smallcombe, Martha Jean; Box 71, Merredin; Suckling, William John, Post Office, Northampton; Suckling, Peter, Post Office, Northampton; Hatch, Elsie

- Freda, Howatharra; Jupp, Gwendoline, Harrison Street, Bluff Point; Suckling, Elsie Adelaide, Post Office, Northampton; non-payment of rent and no Miners Right.
- 475—Gee, Irene Sarah, Post Office, Nanson; Smallcombe, Martha Jean, Box 71, Merredin; Suckling, William John, Post Office, Northampton; Suckling, Peter Post Office, Northampton; Hatch, Elsie Freda, Howatharra; Jupp, Gwendoline, Harrision Street, Bluff Point; Suckling, Elsie Adelaide, Post Office, Northampton; non-payment of rent and no Miners Right.
 - 476—Suckling, Elsie Adelaide, Post Office, Northampton; non-payment of rent and no Miners Right.
- 477—Simpson, Vivian Mervyn, Post Office, Northampton; Simpson, Gloria Rita, Post Office Northampton; non-payment of rent and no Miners Right.
- 481PP—Creek, Arthur Leslie, c/- Drummonds Cove, Geraldton; Read, Maudie Annie, c/- Drummonds Cove, Geraldton; Webb, Alan John, c/- Drummonds Cove, Geraldton; Webb, Elsie Irene, c/- Drummonds Cove, Geraldton; Webb, Jill Ann, c/- Drummonds Cove, Geraldton; Hancock, Alexander David, c/- Drummonds Cove, Geraldton; Chisholm, Kevin Roy, Post Office, Northampton; Chisholm, Ernest Henry, Post Office Northampton; non-payment of rent and no Miners Right.
- 482PP—Cripps, Emma Millicent, Post Office Northampton; Cripps, Geoffrey Ian, Post Office, Northampton; Cripps, Alan John, Post Office Northampton; non-payment of rent and no Miners Right.
- 483PP—Chisholm, Ernest Henry, Post Office, Northampton; non-payment of rent and no Miners Right.
- 484PP—Chisholm, Ernest Henry, Post Office, Northampton; non-payment of rent and no Miners Right.
 - 518—Jenkin, Alexander John, Ajana; Till, James Graham, Ajana; non-payment of rent and no Miners Right.
 - 530—Webb, Alan John, c/- 55 Drummond Street, Bedford; Webb, Elsie Irene, co/- 55 Drummond Street, Bedford; Webb, Jill Anne, c/- 55 Drummond Street, Bedford; Read, Maudie Annie, c/- 55 Drummond Street, Bedford; Hancock, Alexander David, c/- 55 Drummond Street, Bedford; Creek, Arthur Leslie, c/- 55 Drummond Street, Bedford; non-payment of rent and no Miners Right.

MINING ACT, 1904. (Regulation 180.)

Warden's Office, Marble Bar, 12th May, 1975.

TAKE notice that it is the intention of the Warden of the Goldfield or Mineral Field mentioned hereunder, on the date mentioned, to issue out of the Warden's Court an order authorising the cancellation of registration of the undermentioned Mining Tenements in accordance with Regulation 180 of the Mining Act, 1904. An order may issue in the absence of the registered holder, but should he desire to object to such order he must, before the date mentioned, lodge at the Warden's Office an objection containing the grounds of such objection, and, on the date mentioned, the Warden will proceed to hear and determine the same, in accordance with the evidence then submitted.

G. L. FIELDING, Warden.

To be heard at the Warden's Court, Marble Bar, on Tuesday the 15th day of July, 1975.

Nature of Holding; No.; Name of Registered Holder; Address; Reason for Cancellation.

PILBARA GOLDFIELD.

Marble Bar District.

- 313—Richardson, Edwin Angus; 7 Dunkied Street, Floreat Park; non-payment of rent and no Miners Right.
- 429—Longreach Manganese Pty. Ltd.; 43 Ventnor Avenue, West Perth; non-payment of rent and no Miners Right.
- 445—Marshall William; Slater, John; Shaw River; non-payment of rent.
- 446—Marshall, William; Slater, John; Shaw River; non-payment of rent.
- 447—Marshall, William; Slater, John; Shaw River; non-payment of rent.
- 454—Marshall, William; Slater, John; Shaw River; non-payment of rent.
- 455—Marshall, William; Slater, John; Shaw River; non-payment of rent.
- 521—Northern Alluvials (Investments) Pty. Ltd.; 1131 Hay Street, West Perth; non-payment of rent and no Miners Right.
- 522—Northern Alluvials (Investments) Pty. Ltd.; 1131 Hay Street, West Perth; non-payment of rent and no Miners Right.
- 523—Northern Alluvials (Investments) Pty. Ltd.; 1131 Hay Street, West Perth; non-payment of rent and no Miners Right.
- 537—Northern Alluvials (Investments) Pty. Ltd.; 1131 Hay Street, West Perth; non-payment of rent and no Miners Right.
- 538—Northern Alluvials (Investments) Pty. Ltd.; 1131 Hay Street, West Perth; non-payment of rent and no Miners Right.
- 594—H. & L. Hancock Pty. Ltd.; W.A.T.C. Building, Howard Street, Perth; non-payment of rent.
- 596—J. A. Johnston & Sons Pty. Limited; G.P.O. Box X2292, Perth; non-payment of rent.
- 605—Marshall, William; Slater, John; Shaw River; non-payment of rent.
- 611—Marshall, William; Slater, John; Shaw River; non-payment of rent.
- 615—Marshall, William; Slater, John; Shaw River; non-payment of rent.
- 616—Marshall, William; Slater, John; Shaw River; non-payment of rent.
- 629—J. A. Johnston & Sons Pty. Limited; G.P.O. Box X2292, Perth; non-payment of rent.
- 640—J. A. Johnston & Sons Pty. Limited; G.P.O. Box X2292, Perth; non-payment of rent.
- 673—Stubbs, Stuart Henry; P.O. Box 10, Marble Bar; non-payment of rent.
- 706—Baker, John Chaffey; c/o G. Baker, 5 Mile Peg, Nullagine; non-payment of rent and no Miners Right.
- 710—J. A. Johnston & Sons Pty. Limited; G.P.O. Box X2292, Perth; non-payment of rent.
- 711—J. A. Johnston & Sons Pty. Limited; G.P.O. Box X2292, Perth; non-payment of rent.
- 713—Stubbs, Stuart Henry; P.O. Box 10, Marble Bar; non-payment of rent.
- 716—Stubbs, Stuart Henry; P.O. Box 10, Marble Bar; non-payment of rent.
- 717—Stubbs, Stuart Henry; P.O. Box 10, Marble Bar; non-payment of rent.
- 718—Baker, John Chaffey; c/o G. Baker, 5 Mile Peg, Nullagine; non-payment of rent and no Miners Right.
- 768—J. A. Johnston & Sons Pty. Limited; G.P.O. Box X2292, Perth; non-payment of rent.
- 769—J. A. Johnston & Sons Pty. Limited; G.P.O. Box X2292, Perth; non-payment of rent.
- 772—Capricorn Prospecting Mining Co. Pty. Ltd.; 30 Ord Street, West Perth; non-payment of rent and no Miners Right.
- 773—Capricorn Prospecting Mining Co. Pty. Ltd.; 30 Ord Street, West Perth; non-payment of rent and no Miners Right.

- 774—Capricorn Prospecting Mining Co. Pty. Ltd.; 30 Ord Street, West Perth; non-payment of rent and no Miners Right.
- 775—Capricorn Prospecting Mining Co. Pty. Ltd.; 30 Ord Street, West Perth; non-payment of rent and no Miners Right.
- 776—Capricorn Prospecting Mining Co. Pty. Ltd.; 30 Ord Street, West Perth; non-payment of rent and no Miners Right.
- 777—Capricorn Prospecting Mining Co. Pty. Ltd.; 30 Ord Street, West Perth; non-payment of rent and no Miners Right.
- 778—Capricorn Prospecting Mining Co. Pty. Ltd.; 30 Ord Street, West Perth; non-payment of rent and no Miners Right.
- 784—J. A. Johnston & Sons Pty. Limited; G.P.O. Box X2292, Perth; non-payment of rent.
- 785—J. A. Johnston & Sons Pty. Limited; G.P.O. Box X2292, Perth; non-payment of rent.
- 786—J. A. Johnston & Sons Pty. Limited; G.P.O. Box X2292, Perth; non-payment of rent.
- 818—Baker, John Chaffey; c/- G. Baker, 5 Mile Peg, Nullagine; non-payment of rent and no Miners Right.
- 827—Marshall, William; Slater, John; Shaw River; non-payment of rent.
- 828—Marshall, William; Slater, John; Shaw River; non-payment of rent.
- 884—Stubbs, Maurice Trevor; P.O. Box 10, Marble Bar; non-payment of rent.
- 890—J. A. Johnston & Sons Pty. Limited; G.P.O. Box X2292, Perth; non-payment of rent.
- 919—J. A. Johnston & Sons Pty. Limited; G.P.O. Box X2292, Perth; non-payment of rent.
- 984—Marshall, William; Slater, John; Shaw River; non-payment of rent.
- 1004—Bamboo Creek Gold Mines No Liability; P.O.
 Box 192, Port Hedland; non-payment of rent.
- 1005—Bamboo Creek Gold Mines No Liability; P.O. Box 192, Port Hedland; non-payment of rent.
- 1006—Bamboo Creek Gold Mines No Liability; P.O.
 Box 192, Port Hedland; non-payment of rent.
- 1008—Associated Minerals Pty. Ltd.; 200 St. George's Terrace, Perth; non-payment of rent and no Miners Right.
- 1009—Associated Minerals Pty. Ltd.; 200 St. George's Terrace, Perth; non-payment of rent and no Miners Right.
- 1010—Associated Minerals Pty. Ltd.; 200 St. George's Terrace, Perth; non-payment of rent and no Miners Right.
- 1013—Bamboo Creek Gold Mines No Liability; P.O. Box 192, Port Hedland; non-payment of rent.
- 1014—Bamboo Creek Gold Mines No Liability; P.O. Box 192, Port Hedland; non-payment of rent.
- 1015—Bamboo Creek Gold Mines No Liability; P.O.
 Box 192, Port Hedland; non-payment of rent.
- 1016—Bamboo Creek Gold Mines No Liability; P.O. Box 192, Port Hedland; non-payment of rent.
- 1017—Bamboo Creek Gold Mines No Liability; P.O. Box 192, Port Hedland; non-payment of rent.
- 1018—Bamboo Creek Gold Mines No Liability; P.O. Box 192, Port Hedland; non-payment of rent.
- 1020—Bamboo Creek Gold Mines No Liability; P.O. Box 192, Port Hedland; non-payment of rent.
- 1031—Johnston, Robert; G.P.O. Box X2292, Perth; non-payment of rent and no Miners Right.
- 1032—Johnston, Robert; G.P.O. Box X2292, Perth; non-payment of rent and no Miners Right.
- 1033—Coffin, Gordon; Dorph-Petersen, Charles Viggo; c/o Post Office, Marble Bar; nonpayment of rent.

- 1038—Coffin, Gordon; Dorph-Petersen, Charles Viggo; c/- Post Office, Marble Bar; nonpayment of rent.
- 1070—Stubbs, Maurice Trevor; P.O. Box 10, Marble Bar; non-payment of rent.
- 1076—Stubbs, Stuart Henry; P. O. Box 10, Marble Bar; non-payment of rent.
- 1077—Stubbs, Stuart Henry; P.O. Box 10, Marble Bar; non-payment of rent.
- 1088—Bamboo Creek Gold Mines No Liability; P.O. Box 192, Port Hedland; non-payment of rent.
- 1089—Bamboo Creek Gold Mines No Liability; P.O. Box 192, Port Hedland; non-payment of rent.
- 1102—Associated Minerals Pty. Ltd.; 200 St. George's Terrace, Perth; non-payment of rent and no Miners Right.
- 1112—Stubbs, Stuart Henry; P.O. Box 10, Marble Bar; non-payment of rent.
- 1116—Associated Minerals Pty. Ltd.; 200 St. George's Terrace, Perth; non-payment of rent and no Miners Right.
- 1171—Associated Minerals Pty. Ltd.; 200 St. George's Terrace, Perth; non-payment of rent and no Miners Right.
- 1172—Associated Minerals Pty. Ltd.; 200 St. George's Terrace, Perth; non-payment of rent and no Miners Right.
- 1173—Associated Minerals Pty. Ltd.; 200 St. George's Terrace, Perth; non-payment of rent and no Miners Right.
- 1174—Associated Minerals Pty. Ltd.; 200 St. George's Terrace, Perth; non-payment of rent and no Miners Right.
- 1209—Stubbs, Stuart Henry; P.O. Box 10, Marble Bar; non-payment of rent.
- 1392—Leopold Minerals N.L.; 4th Floor, 524 Hay Street, Perth; non-payment of rent and no Miners Right.
- 1393—Leopold Minerals N.L.; 4th Floor, 524 Hay Street, Perth; non-payment of rent and no Miners Right.
- 1394—Leopold Minerals N.L.; 4th Floor, 524 Hay Street, Perth; non-payment of rent and no Miners Right.
- 1395—Leopold Minerals N.L.; 4th Floor, 524 Hay Street, Perth; non-payment of rent and no Miners Right.
- 1398—Bamboo Creek Gold Mines No Liability; P.O. Box 192, Port Hedland; non-payment of rent.
- 1417—Bamboo Creek Gold Mines No Liability; P.O. Box 192, Port Hedland; non-payment of rent
- 1418—Associated Minerals Pty. Ltd.; 200 St. George's Terrace, Perth; non-payment of rent and no Miners Right.
- 1483—Garrod, George Robert; Wilson, Leslie John; Wodgina, via Port Hedland; non-payment of rent.
- 1484—Leopold Minerals N.L.; 4th Floor, 524 Hay Street, Perth; non-payment of rent and no Miners Right.
- 1519—Associated Minerals Pty. Ltd.; 200 St. George's Terrace, Perth; non-payment of rent and no Miners Right.
- 1520—Associated Minerals Pty. Ltd.; 200 St. George's Terrace, Perth; non-payment of rent and no Miners Right.
- 1521—Associated Minerals Pty. Ltd.; 200 St. George's Terrace, Perth; non-payment of rent and no Miners Right.
- 1522—Associated Minerals Pty, Ltd.; 200 St. George's Terrace, Perth; non-payment of rent and no Miners Right.
- 1523—Associated Minerals Pty. Ltd.; 200 St. George's Terrace, Perth; non-payment of rent and no Miners Right.
- 1528—Stubbs, Maurice Trevor; Stubbs, Stuart Henry; P.O. Box 10, Marble Bar; non-payment of rent.

- 1535—Pilbara Mining Co. No Liability; c/o Messrs. Heffernan, Somner & McLennan, Public Accountants, P.O. Box 99, West Perth; nonpayment of rent and no Miners Right.
- 1536—Pilbara Mining Co. No Liability; c/o Messrs. Heffernan, Somner & McLennan, Public Accountants, P.O. Box 99, West Perth; nonpayment of rent and no Miners Right.
- 1604—Associated Minerals Pty. Ltd.; 200 St. George's Terrace, Perth; non-payment of rent and no Miners Right.
- 1803—Lalor, Michael; P.O. Box 171, Esperance; non-payment of rent and no Miners Right.
- 1804—Lalor, Michael; P.O. Box 171, Esperance; non-payment of rent and no Miners Right.
- 1805—Lalor, Michael; P.O. Box 171, Esperance; non-payment of rent and no Miners Right.
- 1806—Lalor, Michael; P.O. Box 171, Esperance; non-payment of rent and no Miners Right.
- 1807—Lalor, Michael; P.O. Box 171, Esperance; non-payment of rent and no Miners Right.
- 1808—Lalor, Michael; P.O. Box 171, Esperance; non-payment of rent and no Miners Right.
- 1809—Lalor, Michael; P.O. Box 171, Esperance; non-payment of rent and no Miners Right.
- 1810—Lalor, Michael; P.O. Box 171, Esperance; non-payment of rent and no Miners Right.
- 1811—Lalor, Michael; P.O. Box 171, Esperance; non-payment of rent and no Miners Right.
- 1812—Lalor, Michael; P.O. Box 171, Esperance; non-payment of rent and no Miners Right.
- 1813—Lalor, Michael; P.O. Box 171, Esperance; non-payment of rent and no Miners Right.
- 1976—Stubbs. Maurice Trevor; Stubbs, Stuart Henry; P.O. Box 10, Marble Bar; non-payment of rent.
- 1977—Stubbs. Maurice Trevor; Stubbs, Stuart Henry; P.O. Box 10, Marble Bar; non-payment of rent.
- 1978—Stubbs, Maurice Trevor; Stubbs, Stuart Henry; P.O. Box 10, Marble Bar; non-payment of rent.
- 1980—Stubbs, Maurice Trevor; Stubbs, Stuart Henry; P.O. Box 10, Marble Bar; non-payment of rent.
- 2122—Johnston, Robert; G.P.O. Box X2292, Perth; non-payment of rent.
- 2123—Johnston, Robert; G.P.O. Box X2292, Perth; non-payment of rent.
- 2124—Johnston, Robert: G.P.O. Box X2292, Perth;
- non-payment of rent. 2125—Johnston, Robert; G.P.O. Box X2292, Perth; non-payment of rent.
- 2126—Wilson, Leslie John: Garrod, George Robert: Wodgina, via Port Hedland; non-payment of rent.
- 3207—United Petroleum Reserves N.L.; 51 Queen Street, Melbourne; non-payment of rent and no Miners Right.
- 3208—United Petroleum Reserves N.L.; 51 Queen Street, Melbourne; non-payment of rent and no Miners Right.
- 3209—United Petroleum Reserves N.L.; 51 Queen Street, Melbourne; non-payment of rent and no Miners Right.
- 3211—United Petroleum Reserves N.L.; 51 Queen Street, Melbourne; non-payment of rent and no Miners Right.
- 3212—United Petroleum Reserves N.L.; 51 Queen Street, Melbourne; non-payment of rent and no Miners Right.
- 3213—United Petroleum Reserves N.L.; 51 Queen Street, Melbourne; non-payment of rent and no Miners Right.
- 3214—United Petroleum Reserves N.L.; 51 Queen Street, Melbourne; non-payment of rent and no Miners Right.
- 3215—United Petroleum Reserves N.L.; 51 Queen Street, Melbourne; non-payment of rent and no Miners Right.
- 3216—United Petroleum Reserves N.L.; 51 Queen Street, Melbourne; non-payment of rent and no Miners Right

- 3453—Johnston, Robert; G.P.O. Box X2292, Perth; non-payment of rent.
- 3536—Wilson, Leslie John; Garrod, George Robert; Wodgina, via Porth Hedland; non-payment of rent.
- 3537—Wilson, Leslie John; Wodgina, via Port Hedland; non-payment of rent.
- 3917—Stubbs, Maurice Trevor; Stubbs, Stuart Henry; P.O. Box 10, Marble Bar; non-payment of rent.
- 3918—Stubbs, Maurice Trevor; Stubbs, Stuart Henry; P.O. Box 10, Marble Bar; non-payment of rent.
- 3920—Stubbs, Maurice Trevor; Stubbs, Stuart Henry; P.O. Box 10, Marble Bar; non-payment of rent.
- 3967—Bamboo Creek Gold Mines No Liability; P.O. Box 192, Port Hedland; non-payment of rent.
- 3970—Bamboo Creek Gold Mines No. Liability; P.O. Box 192, Port Hedland; non-payment of rent.
- 3971—Bamboo Creek Gold Mines No Liability; P.O. Box 192, Port Hedland; non-payment of rent.
- 3972—Bamboo Creek Gold Mines No Liability; P.O. Box 192, Port Hedland; non-payment of rent.
- 3973—Bamboo Creek Gold Mines No Liability; P.O.
 Box 192, Port Hedland; non-payment of rent.
- 3974—Bamboo Creek Gold Mines No Liability; P.O. Box 192, Port Hedland; non-payment of rent.
- 3976—Bamboo Creek Gold Mines No Liability; P.O. Box 192, Port Hedland; non-payment of rent.
- 3977—Bamboo Creek Gold Mines No Liability; P.O. Box 192, Port Hedland; non-payment of rent.
- 3979—Bamboo Creek Gold Mines No Liability; P.O. Box 192, Port Hedland; non-payment of rent.
- 3980—Bamboo Creek Gold Mines No Liability; P.O. Box 192, Port Hedland; non-payment of rent.
- 3981—Bamboo Creek Gold Mines No Liability; P.O. Box 192, Port Hedland; non-payment of
- 3982—Bamboo Creek Gold Mines No Liability; P.O. Box 192, Port Hedland; non-payment of rent.
- 3983—Bamboo Creek Gold Mines No Liability; P.O. Box 192, Port Hedland; non-payment of
- 3984—Bamboo Creek Gold Mines No Liability; P.O. Box 192, Port Hedland; non-payment of rent.
- 3985—Bamboo Creek Gold Mines No Liability; P.O. Box 192, Port Hedland; non-payment of rent.
- 3986—Bamboo Creek Gold Mines No Liability; P.O. Box 192, Port Hedland; non-payment of rent.
- 3989—Bamboo Creek Gold Mines No Liability; P.O. Box 192, Port Hedland; non-payment of rent.
- 3990—Bamboo Creek Gold Mines No Liability; P.O. Box 192, Port Hedland; non-payment of rent.
- 3991—Bamboo Creek Gold Mines No Liability; P.O. Box 192, Port Hedland; non-payment of rent.
- 3992—Bamboo Creek Gold Mines No Liability; P.O. Box 192, Port Hedland; non-payment of rent.
- 3994—Bamboo Creek Gold Mines No Liability; P.O. Box 192, Port Hedland; non-payment of rent.
- 3995—Bamboo Creek Gold Mines No Liability; P.O. Box 192, Port Hedland; non-payment of rent.

- 3996—Bamboo Creek Gold Mines No Liability; P.O. Box 192, Port Hedland; non-payment of rent.
- 4000—Bamboo Creek Gold Mines No Liability; P.O. Box 192, Port Hedland; non-payment of rent.
- 4006—Bamboo Creek Gold Mines No Liability; P.O. Box 192, Port Hedland; non-payment of rent.
- 4007—Bamboo Creek Gold Mines No Liability; P.O. Box 192, Port Hedland; non-payment of rent.
- 4008—Bamboo Creek Gold Mines No Liability; P.O. Box 192, Port Hedland; non-payment of rent.
- 4009—Bamboo Creek Gold Mines No Liability; P.O. Box 192, Port Hedland; non-payment of
- 4010—Bamboo Creek Gold Mines No Liability; P.O. Box 192, Port Hedland; non-payment of rent.
- 4011—Bamboo Creek Gold Mines No Liability; P.O. Box 192, Port Hedland; non-payment of rent.
- 4012—Bamboo Creek Gold Mines No Liability; P.O.
 Box 192, Port Hedland; non-payment of rent.
- 4013—Bamboo Creek Gold Mines No Liability; P.O. Box 192, Port Hedland; non-payment of rent.
- 4014—Bamboo Creek Gold Mines No Liability; P.O.
 Box 192, Port Hedland; non-payment of rent.
- 4015—Bamboo Creek Gold Mines No Liability; P.O. Box 192, Port Hedland; non-payment of rent.
- 4016—Bamboo Creek Gold Mines No Liability; P.O. Box 192, Port Hedland; non-payment of rent.
- 4017—Bamboo Creek Gold Mines No Liability; P.O. Box 192, Port Hedland; non-payment of rent.
- 4018—Bamboo Creek Gold Mines No Liability; P.O. Box 192, Port Hedland; non-payment of rent.
- 4490—Stubbs, Maurice Trevor; Stubbs, Stuart Henry; P.O. Box 10, Marble Bar; non-payment of rent.
- 4496—J. A. Johnston & Sons Pty. Limited; G.P.O. Box X2292, Perth; non-payment of rent.
- 4497—J. A. Johnston & Sons Pty. Limited; G.P.O. Box X2292, Perth; non-payment of rent.
- 4500—J. A. Johnston & Sons Pty. Limited; G.P.O. Box X2292, Perth; non-payment of rent.
- 4501—J. A. Johnston & Sons Pty. Limited; G.P.O. Box X2292, Perth; non-payment of rent.
- 4502—J. A. Johnston & Sons Pty. Limited; G.P.O. Box X2292, Perth; non-payment of rent.
- 4601—Bell, Peter Alexander; McGlade, Roderick; c/o Casper and Casper, 524 Hay Street, Perth; non-payment of rent and no Miners Right.
- 5165—Australian Base Metals N.L.; 16 St. George's Terrace, Perth; non-payment of rent and no Miners Right.
- 5275—Australian Base Metals N.L.; 16 St. George's Terrace, Perth; non-payment of rent and no Miners Right.
- 5276—Australian Base Metals N.L.; 16 St. George's Terrace, Perth; non-payment of rent and no Miners Right.
- 5288—United Petroleum Reserves N.L.; 51 Queen Street, Melbourne; non-payment of rent and no Miners Right.
- 5289—United Petroleum Reserves N.L.; 51 Queen Street, Melbourne; non-payment of rent and no Miners Right.
- 5290—United Petroleum Reserves N.L.; 51 Queen Street, Melbourne; non-payment of rent and no Miners Right.
- 5291—United Petroleum Reserves N.L.; 51 Queen Street, Melbourne; non-payment of rent and no Miners Right.

- 5503—Pachtman, Edward Isaac; 2 St. George's Terrace, Perth; non-payment of rent.
- 5504—Merry, Hugh Geoffrey; 12/67 Murphy Street, South Yarra; non-payment of rent.
- 5514—Bamboo Creek Gold Mines No Liability; P.O. Box 192, Port Hedland; non-payment of rent.
- 5515—Bamboo Creek Gold Mines No Liability; P.O. Box 192, Port Hedland; non-payment of rent.
- 5516—Bamboo Creek Gold Mines No Liability; P.Q. Box 192, Port Hedland; non-payment of rent.
- 5517—Bamboo Creek Gold Mines No Liability; P.O. Box 192, Port Hedland; non-payment of rent.
- 5562—Baker, John Chaffey; c/o G. Baker, 5 Mile Peg, Nullagine; Marshall, William Walter; Fletcher, Paul Rodney; G.P.O. Box H520, Perth; non-payment of rent.
- 5565—Baker, John Chaffey; c/o G. Baker, 5 Mile Peg, Nullagine; Marshall, William Walter; Fletcher, Paul Rodney; G.P.O. Box H520, Perth; non-payment of rent.
- 5568—Baker, John Chaffey; c/o G. Baker, 5 Mile Peg, Nullagine; Marshall, William Walter; Fletcher, Paul Rodney; G.P.O. Box H520, Perth; non-payment of rent.
- 45/5604—Bell, Peter Alexander; c/o Casper & Casper, 524 Hay Street, Perth; non-payment of rent and no Miners right.
- 45/5728—Westos Minerals Pty. Ltd.; G.P.O. Box X2270, Perth; non-payment of rent and no Miners Right.
- 45/5730—Westos Minerals Pty. Ltd.; G.P.O. Box X2270, Perth; non-payment of rent and no Miners Right.
- 45/5731—Westos Minerals Pty. Ltd.; G.P.O. Box X2270, Perth; non-payment of rent and no Miners Right.
- 45/5732—Westos Minerals Pty. Ltd.; G.P.O. Box X2270, Perth; non-payment of rent and no Miners Right.
- 45/5733—Westos Minerals Pty. Ltd.; G.P.O. Box X2270, Perth; non-payment of rent and no Miners Right.
- 45/5819—Associated Minerals Pty. Ltd.; 200 St. George's Terrace, Perth; non-payment of rent and no Miners Right.
- 45/5823—Associated Minerals Pty. Ltd.; 200 St. George's Terrace, Perth; non-payment of rent and no Miners Right.
- 45/6019—Associated Minerals Pty. Ltd.; 200 St. George's Terrace, Perth; non-payment of rent and no Miners Right.
- 45/6020—Associated Minerals Pty. Ltd.; 200 St. George's Terrace, Perth; non-payment of rent and no Miners Right.
- 45/6025—General Mining Corporation Ltd.; 220 St. George's Terrace, Perth; non-payment of rent and no Miners Right.
- 45/6026—General Mining Corporation Ltd.; 220 St. George's Terrace, Perth; non-payment of rent and no Miners Right.
- 45/6377—Bell, Peter Alexander; c/o Casper & Casper, 524 Hay Street, Perth; non-payment of rent and no Miners Right.
- 45/6378—Bell, Peter Alexander; c/o Casper & Casper, 524 Hay Street, Perth; non-payment of rent and no Miners Right.
- 45/6441—Sharon, Ronald; Holloway, John Nelson; 2 Kearns Crescent, Applecross; non-payment of rent and no Miners Right.
- 45/6462—Associated Minerals Pty. Ltd.; 200 St. George's Terrace, Perth; non-payment of rent and no Miners Right.
- 45/6560—Barakee Mining & Exploration Pty. Ltd.; P.O. Box 397, Port Hedland; Schiller, Edward Alexander; 23 Riverview Street, South Perth; non-payment of rent.
- 45/6561—Barakee Mining & Exploration Pty. Ltd.; P.O. Box 397, Port Hedland; Schiller, Edward Alexander; 23 Riverview Street, South Perth; non-payment of rent.

- 45/6562—Barakee Mining & Exploration Pty. Ltd.; P.O. Box 397, Port Hedland; Schiller, Edward Alexander; 23 Riverview Street, South Perth; non-payment of rent.
- 45/6563— Barakee Mining & Exploration Pty. Ltd.; P.O. Box 397, Port Hedland; Schiller, Edward Alexander; 23 Riverview Street, South Perth; non-payment of rent.
- 45/6564—Barakee Mining & Exploration Pty. Ltd.; P.O. Box 397, Port Hedland; Schiller, Edward Alexander; 23 Riverview Street, South Perth; non-payment of rent.
- 45/6565—Barakee Mining & Exploration Pty. Ltd.; P.O. Box 397, Port Hedland; Schiller, Edward Alexander; 23 Riverview Street, South Perth; non-payment of rent.
- 45/6566—Barakee Mining & Exploration Pty. Ltd.; P.O. Box 397, Port Hedland; Schiller, Edward Alexander; 23 Riverview Street, South Perth; non-payment of rent.
- 45/6567—Barakee Mining & Exploration Pty. Ltd.; P.O. Box 397, Port Hedland; Schiller, Edward Alexander; 23 Riverview Street, South Perth; non-payment of rent.
- 45/6578—Barakee Mining & Exploration Pty. Ltd.; P.O. Box 397, Port Hedland; Schiller, Edward Alexander; 23 Riverview Street, South Perth; non-payment of rent.
- 45/6579—Barakee Mining & Exploration Pty. Ltd.; P.O. Box 397, Port Hedland; Schiller, Edward Alexander; 23 Riverview Street, South Perth; non-payment of rent.
- 45/6580—Barakee Mining & Exploration Pty. Ltd.; P.O. Box 397, Port Hedland; Schiller, Edward Alexander; 23 Riverview Street, South Perth; non-payment of rent.
- 45/6615—Barakee Mining & Exploration Pty. Ltd.; P.O. Box 397, Port Hedland; Schiller, Edward Alexander; 23 Riverview Street, South Perth; non-payment of rent.
- 45/6616—Barakee Mining & Exploration Pty. Ltd.; P.O. Box 397, Port Hedland; Schiller, Edward Alexander; 23 Riverview Street, South Perth; non-payment of rent.
- 45/6647—Barakee Mining & Exploration Pty. Ltd.; P.O. Box 397, Port Hedland; Schiller, Edward Alexander; 23 Riverview Street, South Perth; non-payment of rent.
- 45/6648—Barakee Mining & Exploration Pty. Ltd.; P.O. Box 397, Port Hedland; Schiller, Edward Alexander; 23 Riverview Street, South Perth; non-payment of rent.
- 45/6649—Barakee Mining & Exploration Pty. Ltd.; P.O. Box 397, Port Hedland; Schiller, Edward Alexander; 23 Riverview Street, South Perth; non-payment of rent.
- 45/6650—Barakee Mining & Exploration Pty. Ltd.; P.O. Box 397, Port Hedland; Schiller, Edward Alexander; 23 Riverview Street, South Perth; non-payment of rent.
- 45/6651—Barakee Mining & Exploration Pty. Ltd.:
 P.O. Box 397, Port Hedland; Schiller,
 Edward Alexander; 23 Riverview Street,
 South Perth; non-payment of rent.
- 45/6659—Barakee Mining & Exploration Pty. Ltd.; P.O. Box 397, Port Hedland; Schiller, Edward Alexander; 23 Riverview Street, South Perth; non-payment of rent.
- 45/6660—Barakee Mining & Exploration Pty. Ltd.; P.O. Box 397, Port Hedland; Schiller, Edward Alexander; 23 Riverview Street, South Perth; non-payment of rent.
- 45/6661—Barakee Mining & Exploration Pty. Ltd.; P.O. Box 397, Port Hedland; Schiller, Edward Alexander; 23 Riverview Street, South Perth; non-payment of rent.
- 45/6662—Barakee Mining & Exploration Pty. Ltd.; P.O. Box 397, Port Hedland; Schiller, Edward Alexander; 23 Riverview Street, South Perth; non-payment of rent.
- 45/6675—J. A. Johnston & Sons Pty. Limited; G.P.O. Box X2292, Perth; non-payment of rent.
- 45/6676—J. A. Johnston & Sons Pty. Limited; G.P.O. Box X2292, Perth; non-payment of rent.

- 45/6680—J. A. Johnston & Sons Pty. Limited; G.P.O. Box X2292, Perth; non-payment of rent.
- 45/6684—J. A. Johnston & Sons Pty. Limited; G.P.O. Box X2292, Perth; non-payment of rent.
- 45/6685—J. A. Johnston & Sons Pty. Limited; G.P.O. Box X2292, Perth; non-payment of rent.
- 45/6687—Bell, Peter Alexander; c/o Casper & Casper, 524 Hay Street, Perth; non-payment of rent and no Miners Right.
- 45/6688—Bell, Peter Alexander; c/o Casper & Casper, 524 Hay Street, Perth; non-payment of rent and no Miners Right.
- 45/6689—Bell, Peter Alexander; c/o Casper & Casper, 524 Hay Street, Perth; non-payment of rent and no Miners Right.
- 45/6690—Bell, Peter Alexander; c/o Casper & Casper, 524 Hay Street, Perth; non-payment of rent and no Miners, Right.
- 45/6692—Bell, Peter Alexander; c/o Casper & Casper, 524 Hay Street, Perth; non-payment of rent and no Miners Right.
- 45/6697—Bell, Peter Alexander; c/o Casper & Casper, 524 Hay Street, Perth; non-payment of rent and no Miners Right.
- 45/6698—Bell, Peter Alexander; c/o Casper & Casper, 524 Hay Street, Perth; non-payment of rent and no Miners Right.
- 45/6700—Bell, Peter Alexander; c/o Casper & Casper, 524 Hay Street, Perth; non-payment of rent and no Miners Right.
- 45/6703—Bell, Peter Alexander; c/o Casper & Casper, 524 Hay Street, Perth; non-payment of rent and no Miners Right.
- 45/6710—Bell, Peter Alexander; c/o Casper & Casper, 524 Hay Street, Perth; non-payment of rent and no Miners Right.
- 45/6711—Bell, Peter Alexander; c/o Casper & Casper, 524 Hay Street, Perth; non-payment of rent and no Miners Right.
- 45/6712—Bell, Peter Alexander; c/o Casper & Casper, 524 Hay Street, Perth; non-payment of rent and no Miners Right.
- 45/6713—Bell, Peter Alexander; c/o Casper & Casper, 524 Hay Street, Perth; non-payment of rent and no Miners Right.
- 45/6714—Bell, Peter Alexander; c/o Casper & Casper, 524 Hay Street, Perth; non-payment of rent and no Miners Right.
- 45/6715—Bell, Peter Alexander; c/o Casper & Casper, 524 Hay Street, Perth; non-payment of rent and no Miners Right.
- 45/6716—Bell, Peter Alexander; c/o Casper & Casper, 524 Hay Street, Perth; non-payment of rent and no Miners Right.
- 45/6717—Bell, Peter Alexander; c/o Casper & Casper, 524 Hay Street, Perth; non-payment of rent and no Miners Right.
- 45/6725—Katanning Holdings Ltd.; 220 St. George's Terrace, Perth; non-payment of rent and no Miners Right.
- 45/6768—McLeod, Donald William; P.O. Box 139, Port Hedland; non-payment of rent.
- 45/6778—Associated Minerals Pty. Ltd.; 200 St. Georges Terrace, Perth; non-payment of rent and no Miners Right.
- 45/6877—Armstrong, Herbert John; 8 Howard Parade, Salters Point; Wilson, Hugh Bryan; 8 Jamieson Street, Swanbourne; non-payment of rent and no Miners Right.
- 45/6878—Armstrong, Herbert John; 8 Howard Parade, Salters Point; Wilson, Hugh Bryan; 8 Jamieson Street, Swanbourne; non-payment of rent and no Miners Right.
- 45/7013—Golden Iron Pty, Ltd.; 260 St. George's Terrace, Perth; non-payment of rent and no Miners Right.
- 45/7020—Patcorp Investments Limited; c/o Mining Adviser's Pty. Limited, 2nd Floor, 171 St. George's Terrace, Perth; nonpayment of rent and no Miners Right.

- 45/7021—Patcorp Investments Limited; c/o Mining Adviser's Pty. Limited, 2nd Floor, 171 St. George's Terrace, Perth; nonpayment of rent and no Miners Right.
- 45/7022—Patcorp Investments Limited; c/o Mining Adviser's Pty. Limited, 2nd Floor, 171 St. George's Terrace, Perth; nonpayment of rent and no Miners Right.
- 45/7022A—Johnston, Robert; G.P.O. Box X2292, Perth; non-payment of rent.
- 45/7023—Johnston, Robert; G.P.O. Box X2292, Perth; non-payment of rent.
- 45/7024—Johnston, Robert; G.P.O. Box X2292, Perth; non-payment of rent.
- 45/7025—Johnston, Robert; G.P.O. Box X2292, Perth; non-payment of rent.
- 45/7069—Hutton, Graeme John; c/o Mining Adviser's Pty. Limited, 2nd Floor, 171 St. George's Terrace, Perth; non-payment of rent.
- 45/7070—Hutton, Graeme John; c/o Mining Adviser's Pty. Limited, 2nd Floor, 171 St. George's Terrace, Perth; non-payment of rent.
- 45/7071—Hutton, Graeme John; c/o Mining Adviser's Pty. Limited, 2nd Floor, 171 St. George's Terrace, Perth; non-payment of rent.
- 45/7072—Hutton, Graeme John; c/o Mining Adviser's Pty. Limited, 2nd Floor, 171 St. George's Terrace, Perth; non-payment of rent.
- 45/7073—Hutton, Graeme John; c/o Mining Adviser's Pty. Limited, 2nd Floor, 171 St. George's Terrace, Perth; non-payment of rent.
- 45/7074—Hutton, Graeme John; c/o Mining Adviser's Pty. Limited, 2nd Floor, 171 St. George's Terrace, Perth; non-payment of rent.
- 45/7075—Hutton, Graeme John; c/o Mining Adviser's Pty. Limited, 2nd Floor, 171 St. George's Terrace, Perth; non-payment of rent.
- 45/7076—Hutton, Graeme John; c/o Mining Adviser's Pty. Limited, 2nd Floor, 171 St. George's Terrace, Perth; non-payment of rent.
- 45/7077—Hutton, Graeme John; c/o Mining Adviser's Pty. Limited, 2nd Floor, 171 St. George's Terrace, Perth; non-payment of rent.
- 45/7078—Hutton, Graeme John; c/o Mining Adviser's Pty. Limited, 2nd Floor, 171 St. George's Terrace, Perth; non-payment of rent
- 45/7079—Hutton, Graeme John; c/o Mining Adviser's Pty. Limited, 2nd Floor, 171 St. George's Terrace, Perth; non-payment of
- 45/7086—Placer Prospecting (Australia) Pty. Limited; c/o Mining Adviser's Pty. Limited, 2nd Floor, 171 St. George's Terrace, Perth; non-payment of rent and no Miners Right.
- 45/7094—Placer Prospecting (Australia) Pty. Limited; c/o Mining Adviser's Pty. Limited, 2nd Floor, 171 St. George's Terrace, Perth; non-payment of rent and no Miners Right.
- 45/7096—Placer Prospecting (Australia) Pty. Limited; c/o Mining Adviser's Pty. Limited, 2nd Floor, 171 St. George's Terrace, Perth; non-payment of rent and no Miners Right.
- 45/7126—Placer Prospecting (Australia) Pty. Limited; c/o Mining Adviser's Pty. Limited, 2nd Floor, 171 St. George's Terrace, Perth; non-payment of rent and no Miners Right.
- 45/7128—Marshall, William; Slater, John; Shaw River; non-payment of rent.

- 45/7130—J. A. Johnston & Sons Pty. Limited; G.P.O. Box X2292, Perth; non-payment of rent.
- 45/7144, —Jaffrey, Owen Guy, 2243 Stanley Street, South Hedland; non-payment of rent and no Miners Right.
- 45/7145—Associated Minerals Pty. Ltd.; 200 St. George's Terrace, Perth; non-payment of rent and no Miners Right.
- 45/7191—Griffiths, James Francis; Jones, Gordon Robert; P.O. Box 40, Marble Bar; nonpayment of rent.
- 45/7192—Griffiths, James Francis; Jones, Gordon Robert; P.O. Box 40, Marble Bar; nonpayment of rent.
- 45/7193—Griffiths, James Francis; Jones, Gordon Robert; P.O. Box 40, Marble Bar; nonpayment of rent.
- 45/7194—Griffiths, James Francis; Jones, Gordon Robert; P.O. Box 40, Marble Bar; nonpayment of rent.
- 45/7525—J. A. Johnston & Sons Pty. Limited; G.P.O. Box X2292, Perth; non-payment of rent.
- 45/7662—Longreach Metals N.L.; 43 Ventnor Avenue, West Perth; non-payment of rent and no Miners Right.
- 45/7663—Longreach Metals N.L.; 43 Ventnor Avenue, West Perth; non-payment of rent and no Miners Right.
- 45/7664—Longreach Metals N.L.; 43 Ventnor Avenue, West Perth; non-payment of rent and no Miners Right.
- 45/7665—Longreach Metals N.L.; 43 Ventnor Avenue, West Perth; non-payment of rent and no Miners Right.
- 45/7666—Longreach Metals N.L.; 43 Ventnor Avenue, West Perth; non-payment of rent and no Miners Right.
- 45/7667—Stevens, Percival Charles; P.O. Box 70, Roebourne; non-payment of rent.
- 45/7684—Project Mining Corporation Limited; P.O.
 Box 64, Cannington; non-payment of rent and no Miners Right.
- 45/7704—Project Mining Corporation Limited; P.Ó.
 Box 64, Cannington; non-payment of rent and no Miners Right.
- 45/7767—J. A. Johnston & Sons Pty. Limited; G.P.O. Box X2292, Perth; non-payment of rent.
- 45/7844—Ruberto, Gennaro; c/o Post Office, Marble Bar; non-payment of rent.
- 45/7845—Ruberto, Gennaro; c/o Post Office, Marble Bar; non-payment of rent.
- 45/7846—Ruberto, Gennaro; c/o Post Office, Marble Bar; non-payment of rent.
- 45/7847—Ruberto, Gennaro; c/o Post Office, Marble Bar; non-payment of rent.
- 45/7865—Project Mining Corporation Limited; P.O. Box 64, Cannington; non-payment of rent and no Miners Right.
- 45/7940—Hardy, Richard Rodger; 41 St. George's Terrace, Perth; Swift, Malcolm Bernard; P.O. Box 21, West Perth; non-payment of rent.
- 45/7941—Hardy, Richard Rodger; 41 St. Georges Terrace, Perth; Swift, Malcolm Bernard; P.O. Box 21, West Perth; non-payment of rent.
- 45/7942—Amoco Minerals Australia Company; 5 Mill Street, Perth; non-payment of rent and no Miners Right.
- 45/7943—Amoco Minerals Australia Company; 5 Mill Street, Perth; non-payment of rent and no Miners Right.
- 45/7944—Amoco Minerals Australia Company; 5 Mill Street, Perth; non-payment of rent and no Miners Right.
- 45/7945—Amoco Minerals Australia Company; 5 Mill Street, Perth; non-payment of rent and no Miners Right.

- 45/7946—Amoco Minerals Australia Company; 5 Mill Street, Perth; non-payment of rent and no Miners Right.
- 45/7947—Amoco Minerals Australia Company; 5 Mill Street, Perth; non-payment of rent and no Miners Right.
- 45/7948—Amoco Minerals Australia Company; 5 Mill Street, Perth; non-payment of rent and no Miners Right.
- 45/7949—Amoco Minerals Australia Company; 5 Mill Street, Perth; non-payment of rent and no Miners Right.
- 45/7950—Amoco Minerals Australia Company; 5 Mill Street, Perth; non-payment of rent and no Miners Right.
- Amoco Minerals Australia Company; 5 45/7951-Mill Street, Perth; non-payment of rent and no Miners Right.
- 45/7952—Amoco Minerals Australia Company; 5 Mill Street, Perth; non-payment of rent and no Miners Right.
- 45/7953----Amoco Minerals Australia Company; 5 Mill Street, Perth; non-payment of rent and no Miners Right.
- Amoco Minerals Australia Company; 5 45/7954-Mill Street, Perth; non-payment of rent and no Miners Right.
- Amoco Minerals Australia Company; 5 45/7955-Mill Street, Perth; non-payment of rent and no Miners Right.
- 45/7956—Amoco Minerals Australia Company; 5 Mill Street, Perth; non-payment of rent and no Miners Right.
- 45/7957—Amoco Minerals Australia Company; 5 Mill Street, Perth; non-payment of rent and no Miners Right.
- 45/7958—Amoco Minerals Australia Company; 5 Mill Street, Perth; non-payment of rent and no Miners Right.
- 45/7959-Amoco Minerals Australia Company; Mill Street, Perth; non-payment of rent and no Miners Right.
- 45/7960—Amoco Minerals Australia Company; 5 Mill Street, Perth; non-payment of rent and no Miners Right.
- 45/7961—Amoco Minerals Australia Company; 5 Mill Street, Perth; non-payment of rent and no Miners Right.
- 45/7962-Amoco Minerals Australia Company; 5 Mill Street, Perth; non-payment of rent and no Miners Right.
- 45/7963—Amoco Minerals Australia Company; 5 Mill Street, Perth; non-payment of rent and no Miners Right.
- 45/7964-Amoco Minerals Australia Company; 5 Mill Street, Perth; non-payment of rent and no Miners Right.
- 45/7965-Amoco Minerals Australia Company; Mill Street, Perth; non-payment of rent and no Miners Right.
- -Amoco Minerals Australia Company; 5 Mill Street, Perth; non-payment of rent and no Miners Right.
- Amoco Minerals Australia Company; 5 45/7967 -Mill Street, Perth; non-payment of rent and no Miners Right.
- 45/7968-Amoco Minerals Australia Company; 5 Mill Street, Perth; non-payment of rent and no Miners Right.
- 45/7969—Amoco Minerals Australia Company; 5 Mill Street, Perth; non-payment of rent and no Miners Right.
- 45/7970--Amoco Minerals Australia Company; 5 Mill Street, Perth; non-payment of rent and no Miners Right.
- 45/7971—Amoco Minerals Australia Company; 5 Mill Street, Perth; non-payment of rent and no Miners Right.
- 45/7972—Amoco Minerals Australia Company: 5 Mill Street, Perth; non-payment of rent and no Miners Right.
- 45/7973—Amoco Minerals Australia Company; 5 Mill Street, Perth; non-payment of rent and no Miners Right.

- -Amoco Minerals Australia Company; 5 45/7974-
- Mill Street, Perth; non-payment of rent and no Miners Right.

 Amoco Minerals Australia Company; 5

 Mill Street, Perth; non-payment of rent and no Miners Right. 45/7975
- -Amoco Minerals Australia Company; 5 Mill Street, Perth; non-payment of rent 45/7976and no Miners Right. 45/7977—Amoco Minerals Australia Company; 5
- Mill Street, Perth; non-payment of rent and no Miners Right.

Dredging Claims.

- 202—Marshall, William; Slater, John; Shaw River non-payment of rent.
- 203-Marshall, William; Slater, John; Shaw River; non-payment of rent.
- 211-Marshall, William; Slater, John; Shaw River; non-payment of rent.
- 212—Marshall, William; Slater, John; Shaw River; non-payment of rent.
- 215-Marshall, William; Slater, John; River; non-payment of rent.
- 216—Marshall, William; Slater, John; Shaw River; non-payment of rent.
- 239—Marshall, William; Slater, John; Shaw River; non-payment of rent.
- 240-Marshall, William; Slater, John; Shaw River; non-payment of rent.
- 241—Marshall, William; Slater, John; Shaw River; non-payment of rent.
- 242—Marshall, William; Slater, John; Shaw River; non-payment of rent.
- -J. A. Johnston & Sons Pty. Limited; G.P.O.
- Box X2292, Perth; non-payment of rent.
- 254—J. A. Johnston, & Sons Pty. Limited; G.P.O. Box X2292, Perth; non-payment of rent. 255-Marshall, William; Slater, John; Shaw
- River; non-payment of rent.
- 256—Marshall, William; Slater, John; River; non-payment of rent.
- 259-J. A. Johnston & Sons Pty. Limited; G.P.O. Box X2292, Perth; non-payment of rent.
- -J. A. Johnston & Sons Pty. Limited; G.P.O. Box X2292, Perth; non-payment of rent.
- 281-J. A. Johnston & Sons Pty. Limited; G.P.O. Box X2292, Perth; non-payment of rent.
- 282-J.A. Johnston & Sons Pty. Limited; G.P.O. Box X2292, Perth; non-payment of rent.
- 283-J. A. Johnston & Sons Pty. Limited; G.P.O. Box X2292, Perth; non-payment of rent.
- 284-J. A. Johnston & Sons Pty. Limited; G.P.O Box X2292, Perth; non-payment of rent.
- 285-J. A. Johnston & Sons Pty. Limited; G.P.O. Box X2292, Perth; non-payment of rent.
- 286-J. A. Johnston & Sons Pty. Limtied; G.P.O. Box X2292, Perth; non-payment of rent.
- 287—J. A. Johnston & Sons Pty. Limited; G.P.O. Box X2292, Perth; non-payment of rent.
- 295-J. A. Johnston & Sons Pty. Limited; G.P.O. Box X2292, Perth; non-payment of rent.
- 296-J. A. Johnston & Sons Pty. Limited; G.P.O. Box X2292, Perth; non-payment of rent.
- 298-J. A. Johnston & Sons Pty. Limited; G.P.O Box X2292, Perth; non-payment of rent.
- 299-J. A. Johnston & Sons Pty. Limited; G.P.O. Box X2292, Perth; non-payment of rent.
- 300-J. A. Johnston & Sons Pty. Limited; G.P.O. Box X2292, Perth; non-payment of rent.
- 301-J. A. Johnston & Sons Pty. Limited; G.P.O. Box X2292, Perth; non-payment of rent.
- 302—J. A. Johnston & Sons Pty. Limited; G.P.O. Box X2292, Perth; non-payment of rent.
- 303-J. A. Johnston & Sons Pty. Limited; G.P.O. Box X2292, Perth; non-payment of rent.
- 375-Marshall, William; Slater, John; Shaw River; non-payment of rent.
- 376—Marshall, William; Slater, John; Shaw River; non-payment of rent.
- 377—Marshall, William; Slater, John; Shaw River; non-payment of rent.

- 381—Marshall, William; Slater, John; Shaw River; non-payment of rent.
- 382—Marshall, William; Slater, John; Shaw River; non-payment of rent.
- 383—Marshall, William; Slater, John; Shaw River; non-payment of rent.
- 384—Marshall, William; Slater, John; Shaw River; non-payment of rent.
- 385—Marshall, William; Slater, John; Shaw River; non-payment of rent.
- 386—Marshall, William; Slater, John; Shaw River; non-payment of rent.
- 387—Marshall, William; Slater, John; Shaw River; non-payment of rent.
- 388—Marshall, William; Slater, John; Shaw River; non-payment of rent.
- 389—Marshall, William; Slater, John; Shaw River; non-payment of rent.
- 407—Marshall, William; Slater, John; Shaw River; non-payment of rent.
- 460—J. A. Johnston & Sons Pty Limited; G.P.O. Box X2292, Perth; non-payment of rent.
- 461—J. A. Johnston & Sons Pty. Limited; G.P.O. Box X2292, Perth; non-payment of rent.
- 477—J. A. Johnston & Sons Pty. Limited; G.P.O. Box X2292, Perth; non-payment of rent.
- 481—Stubbs, Stuart Henry; P.O. Box 10, Marble Bar; non-payment of rent.
- 487—Stubbs, Stuart Henry; P.O. Box 10, Marble Bar; non-payment of rent.
- 501—J. A. Johnston & Sons Pty. Limited; G.P.O. Box X2292, Perth; non-payment of rent.
- 502—J. A. Johnston & Sons Pty. Limited; G.P.O. Box X2292, Perth; non-payment of rent.
- 503—J. A. Johnston & Sons Pty. Limited; G.P.O.
- Box X2292, Perth; non-payment of rent. 511—Marshall, William; Slater, John; Shaw River;
- non-payment of rent.
 512—Marshall, William; Slater, John; Shaw River; non-payment of rent.
- 513—Marshall, William; Slater, John; Shaw River; non-payment of rent.
- 514—Marshall, William; Slater, John; Shaw River; non-payment of rent.
- 517—Marshall, William; Slater, John; Shaw River; non-payment of rent.
- 521—Marshall, William; Slater, John; Shaw River; non-payment of rent.
- 534—J. A. Johnston & Sons Pty. Limited; G.P.O. Box X2292, Perth; non-payment of rent.
- 536—J. A. Johnston & Sons Pty. Limited; G.P.O. Box X2292, Perth; non-payment of rent.
- 537—J. A. Johnston & Sons Pty. Limited; G.P.O. Box X2292; Perth; non-payment of rent.
- 538—J. A. Johnston & Sons Pty. Limited; G.P.O. Box X2292, Perth; non-payment of rent.
- 539—J. A. Johnston & Sons Pty. Limited; G.P.O. Box X2292, Perth; non-payment of rent.
- 540—J. A. Johnston & Sons Pty. Limited; G.P.O. Box X2292, Perth; non-payment of rent.
- 541—J. A. Johnston & Sons Pty. Limited; G.P.O. Box X2292, Perth; non-payment of rent.
- 542—J. A. Johnston & Sons Pty. Limited; G.P.O. Box X2292, Perth; non-payment of rent.
- 543—J. A. Johnston & Sons Pty. Limited; G.P.O. Box X2292, Perth; non-payment of rent.
- 547—J. A. Johnston & Sons Pty. Limited; G.P.O. Box X2292, Perth; non-payment of rent.
- 548—J. A. Johnston & Sons Pty. Limited; G.P.O. Box X2292, Perth; non-payment of rent.
- 549—J. A. Johnston & Sons Pty. Limited; G.P.O. Box X2292, Perth; non-payment of rent.
- 550—J. A. Johnston & Sons Pty. Limited; G.P.O. Box X2292, Perth; non-payment of rent.
- 551—J. A. Johnston & Sons Pty. Limited; G.P.O. Box X2292, Perth; non-payment of rent.
- 552—J. A. Johnston & Sons Pty. Limited; G.P.O. Box X2292, Perth; non-payment of rent.
- 640—Stubbs, Stuart Henry; P.O. Box 10, Marble Bar; non-payment of rent.

- 672—Henderson, James Raleigh; Henderson, Charles Brian; Henderson, James Moffat; Henderson, Elizabeth; P.O. Box 27, Port Hedland; non-payment of rent.
- 700—Henderson, James Raleigh; Henderson, Charles Brian; Henderson, James Moffat; Henderson, Elizabeth; P.O. Box 27, Port Hedland; non-payment of rent.
- 714—J. A. Johnston & Sons Pty. Limited; G.P.O. Box X2292, Perth; non-payment of rent.
- 715—J. A. Johnston & Sons Pty. Limited; G.P.O. Box X2292; Perth; non-payment of rent.
- 716—J. A. Johnston & Sons Pty. Limited; G.P.O. Box X2292, Perth; non-payment of rent.
- 717—J. A. Johnston & Sons Pty. Limited; G.P.O. Box X2292, Perth; non-payment of rent.
- 787—Mallett, George Hillary; c/o Post Office, Marble Bar; Stubbs, Maurice Trevor; P.O. Box 10, Marble Bar; non-payment of rent.
- 795—Marshall, William; Slater, John; Shaw River; non-payment of rent.
- 800—J. A. Johnston & Sons Pty. Limited; G.P.O. Box X2292; Perth; non-payment of rent.
- 802—Dorph-Petersen, Charles Viggo; Coffin, Gordon; c/o Post Office, Marble Bar; non-payment of rent.
- 45/946—Adamson, Derrick Roy; c/o G. J. Hutton, G.P.O. Box X2259, Perth; non-payment of rent.
- 45/947—Adamson, Derrick Roy; c/o G. J. Hutton, G.P.O. Box X2259, Perth; non-payment
- 45/948—Adamson, Derrick Roy; c/o G. J. Hutton, G.P.O. Box X2259, Perth; non-payment of rent.
- 45/949—Adamson, Derrick Roy; c/o G. J. Hutton, G.P.O. Box X2259, Perth; non-payment of rent.
- 45/950—Adamson, Derrick Roy; c/o G. J. Hutton, G.P.O. Box X2259, Perth; non-payment of rent.
- 45/951—Adamson, Derrick Roy; c/o G. J. Hutton, G.P.O. Box X2259, Perth; non-payment of rent.
- 45/952—Adamson, Derrick Roy; c/o G. J. Hutton, G.P.O. Box X2259, Perth; non-payment of rent.
- 45/953—Adamson, Derrick Roy; c/o G. J. Hutton, G.P.O. Box X2259, Perth; non-payment of rent.
- 45/954—Adamson, Derrick Roy; c/o G. J. Hutton, G.P.O. Box X2259, Perth; non-payment of rent.
- 45/955—Adamson, Derrick Roy; c/- G. J. Hutton, G.P.O. Box X2259, Perth, non-payment of rent.
- 45/958—Jaffrey, Owen Guy; 2243 Stanley Street, South Hedland; non-payment of rent and no Miners Right.
- 45/959—Jaffrey, Owen Guy; 2243 Stanley Street, South Hedland; non-payment of rent and no Miners Right.
- 45/961—Adamson, Derrick Roy; c/- G. J. Hutton, G.P.O. Box X2259, Perth, non-payment of rent.
- 45/962—Adamson, Derrick Roy; c/- G. J. Hutton, G.P.O. Box X2259, Perth, non-payment of rent.
- 45/963—Adamson, Derrick Roy; c/- G. J. Hutton G.P.O. Box X2259, Perth, non-payment of rent.
- 45/964—Adamson, Derrick Roy; c/- G. J. Hutton, G.P.O. Box X2259, Perth, non-payment of rent.
- 45/965—Adamson, Derrick Roy; c/- G. J. Hutton, G.P.O. Box X2259, Perth, non-payment of rent.
- 45/966—Adamson, Derrick Roy; c/- G. J. Hutton, G.P.O. Box X2259, Perth, non-payment of rent.
- 45/967—Adamson, Derrick Roy; c/- G. J. Hutton, G.P.O. Box X2259, Perth, non-payment of rent.

- 45/968—Adamson, Derrick Roy; c/- G. J. Hutton, G.P.O. Box X2259, Perth, non-payment of rent.
- 45/969—Adamson, Derrick Roy; c/- G. J. Hutton, G.P.O. Box X2259, Perth, non-payment of rent.
- 45/970—Adamson, Derrick Roy: c/- G. J. Hutton, G.P.O. Box X2259, Perth, non-payment of rent.
- 45/974—Adamson, Derrick Roy; c/- G. J. Hutton, G.P.O. Box X2259, Perth, non-payment of rent.

Machinery Areas.

- 83—Marshall, William; Slater, John; Shaw River; non-payment of rent.
- 84—Adamson, Derrick Roy; c/- G. J. Hutton, G.P.O. Box X2259, Perth; non-payment of rent.

Tailings Area.

45/16—Marshall, William; Slater, John; Shaw River; non-payment of rent.

Garden Areas.

- 75—Hebbard, Bernard Hamilton; c/- Post Office, Marble Bar; non-payment of rent.
- 88—Wilson, Reginald Harold; c/- Post Office, Marble Bar; non-payment of rent and no Miners Right.
- 90—Welsh, Helen Jean; Yarrie Station, via Marble Bar; non-payment of rent.
- 95—Forrest, William Gordon; c/- Post Office, Marble Bar; non-payment of rent and no Miners Right.
- 96—Griffiths, James Francis; c/- Post Office, Marble Bar; non-payment of rent.
- 45/101—Ball, Wambie; P.O. Box 6, Marble Bar; non-payment of rent.

Quarrying Areas.

- 32—Stubbs, Donald Stuart; P.O. Box 10, Marble Bar; non-payment of rent.
- 35—Stubbs, Donald Stuart; P.O. Box 10, Marble Bar; non-payment of rent.
- 45/48—Pioneer Concrete W.A. Pty. Ltd.; P.O. Box 93, Victoria Park; non-payment of rent.
- 45/49—Pioneer Concrete W. A. Pty. Ltd.; P.O. Box 93, Victoria Park; non-payment of rent.
- 45/50—Pioneer Concrete W.A. Pty. Ltd.; P.O. Box 93, Victoria Park; non-payment of rent.
- 45/51—Pioneer Concrete W.A. Pty. Ltd.; P.O. Box 93, Victoria Park; non-payment of rent.
- 45/52—Pioneer Concrete W.A. Pty. Ltd.; P.O. Box 93, Victoria Park; non-payment of rent.
- 45/53—Pioneer Concrete W.A. Pty. Ltd.; P.O. Box 93, Victoria Park; non-payment of rent.
- 45/54—Pioneer Concrete W.A. Pty. Ltd.; P.O. Box 93, Victoria Park; non-payment of rent.
- 45/55—Pioneer Concrete W.A. Pty. Ltd.; P.O. Box 93, Victoria Park; non-payment of rent.
- 45/56—Pioneer Concrete W.A. Pty. Ltd.; P.O. Box 93, Victoria Park; non-payment of rent.
- 45/57—Pioneer Concrete W.A. Pty. Ltd.; P.O. Box 93, Victoria Park; non-payment of rent.
- 45/60—Hayes, Arthur Leslie; P.O. Box 307, Port Hedland; non-payment of rent and no Miners Right.
- 45/61—Hayes, Arthur Leslie; P.O. Box 307, Port Hedland; non-payment of rent and no Miners Right.

Water Rights.

- 32—Stubbs, Stuart Henry; P.O. Box 10, Marble Bar; non-payment of rent.
- 39—Stubbs, Stuart Henry; P.O. Box 10, Marble Bar; non-payment of rent.
- 136—Marshall, William; Slater, John; Shaw River; non-payment of rent.
- 45/147—Russell, Harold Herbert; Radford Place, Safety Bay; non-payment of rent.

- 45/148—J. A. Johnston & Sons Pty. Limited; G.P.O., Box X2292, Perth; non-payment of rent.
- 45/154—Associated Minerals Pty. Ltd.; 200 St. George's Terrace, Perth; non-payment of rent and no Miners Right.

WEST PILBARA GOLDFIELD.

- 232WP—McLeod, Donald William; P.O. Box 139, Port Hedland; non-payment of rent.
- 305WP—Yule River Mining Pty, Ltd.; P.O. Box 192, Port Hedland; non-payment of rent and no Miners Right.
- 346WP—Cutbush, Ross Charles; P.O. Box 82, Wittenoom; non-payment of rent.
- 387WP—Dixon, John Knight; c/o Fell and Starkey, 5th Floor, Law Chambers, Perth; non-payment of rent.
- 410WP—Dixon, John Knight; c/o Fell and Starkey, 5th Floor, Law Chambers, Perth; non-payment of rent.
- 411WP—Dixon, John Knight; c/o Fell & Starkey, 5th Floor, Law Chambers, Perth; non-payment of rent.
- 412WP—Dixon, John Knight; c/o Fell & Starkey, 5th Floor, Law Chambers, Perth; non-payment of rent.
- 413WP—Dixon, John Knight; c/o Fell & Starkey, 5th Floor, Law Chambers, Perth; non-payment of rent.
- 417WP—Dixon, John Knight; c/o Fell & Starkey, 5th Floor, Law Chambers, Perth; non-payment of rent.
- 605WP—Westfield Minerals (W.A.) N.L.; P.O. Box 7195, Cloisters Square, Perth; nonpayment of rent.
- 606WP—Westfield Minerals (W.A.) N.L.; P.O. Box 7195, Cloisters Square, Perth; nonpayment of rent.
- 607WP—Westfield Minerals (W.A.) N.L.; P.O. Box 7195, Cloisters Square, Perth; nonpayment of rent.
- 633WP—Dixon, John Knight; c/o Fell & Starkey, 5th Floor, Law Chambers, Perth; non-payment of rent.
- 634WP—Dixon, John Knight; c/o Fell & Starkey, 5th Floor, Law Chambers, Perth; non-payment of rent.
- 635WP—Dixon, John Knight; c/o Fell & Starkey, 5th Floor, Law Chambers, Perth; non-payment of rent.
- 644WP—Dixon, John Knight; c/o Fell & Starkey, 5th Floor, Law Chambers, Perth; non-payment of rent.
- 645WP—Dixon, John Knight; c/o Fell & Starkey, 5th Floor, Law Chambers, Perth; non-payment of rent.
- 646WP—Dixon, John Knight; c/o Fell & Starkey, 5th Floor, Law Chambers, Perth; non-payment of rent.
- 655WP—Scamander Mining Corporation N.L.; Suite 7, 49 Bay Street, Double Bay, N.S.W.; non-payment of rent.
- 696WP—Dixon, John Knight; c/o Fell & Starkey, 5th Floor, Law Chambers, Perth; non-payment of rent.
- 725WP—Scamander Mining Corporation N.L.; Suite 7, 49 Bay Street, Double Bay, N.S.W.; non-payment of rent.
- 726WP—Scamander Mining Corporation N.L.; Suite 7, 49 Bay Street, Double Bay, N.S.W.; non-payment of rent.
- 813WP—Westfield Minerals (W.A.) N.L.; P.O. Box 7195, Cloisters Square, Perth; non-payment of rent.
- 814WP—Westfield Minerals (W.A.) N.L..; P.O. Box 7195, Cloisters Square, Perth; non-payment of rent.
- 814WP—Westfield Minerals (W.A.) N.L.; P.O. Box 7195, Cloisters Square, Perth; non-payment of rent.

- 815WP—Westfield Minerals (W.A.) N.L.; P.O. Box 7195, Cloisters Square, Perth; non-payment of rent.
- 893WP—Mitchell, Albert Edward; Hughes, Stanley David; Watts, Mervyn Arthur; P.O. Box 207, Bunbury, non-payment of rent and no Miners Right.
- 896WP—Mitchell, Albert Edward; Hughes, Stanley David; Watts, Mervyn Arthur; P.O. Box 207, Bunbury; non-payment of rent and no Miners Right.
- 1315WP—Bamboo Creek Gold Mines No Liability; Sack, Francis Roy; Sack, Ronald Francis; P.O. Box 192, Port Hedland; Adamson, Derrick Roy; P.O. Box 53, Marble Bar; non-payment of rent.
- 1316WP—Bamboo Creek Gold Mines No Liability; Sack, Francis Roy; Sack, Ronald Francis; P.O. Box 192, Port Hedland; Adamson, Derrick Roy; P.O. Box 53, Marble Bar; non-payment of rent.
- 1317WP—Bamboo Creek Gold Mines No Liability;
 Sack, Francis Roy; Sack, Ronald Francis; P.O. Box 192, Port Hedland;
 Adamson, Derrick Roy; P.O. Box 53,
 Marble Bar; non-payment of rent.
- 1377AWP—McCarthy, Edward George; Finlay, Henry Richard; 44 Tain Street, Applecross; non-payment of rent and no Miners Right.
- 1378AWP—McCarthy, Edward George; Finlay, Henry Richard; 44 Tain Street, Applecross; non-payment of rent and no Miners Right.
- 1659WP—Bamboo Creek Gold Mines No Liability; P.O. Box 192, Port Hedland; non-payment of rent.
- 1660WP—Bamboo Creek Gold Mines No Liability; P.O. Box 192, Port Hedland; non-payment of rent.
- 1661WP—Bamboo Creek Gold Mines No Liability; P.O. Box 192, Port Hedland; non-payment of rent.
- 1835WP—Bamboo Creek Gold Mines No Liability; P.O. Box 192, Port Hedland; non-payment of rent.
- 1836WP—Bamboo Creek Gold Mines No Liability; P.O. Box 192, Port Hedland; non-payment of rent.
- 1838WP—Bamboo Creek Gold Mines No Liability; P.O. Box 192, Port Hedland; non-payment of rent.
- 1839WP—Bamboo Creek Gold Mines No Liability; P.O. Box 192, Port Hedland; non-payment of rent.
- 1840WP—Bamboo Creek Gold Mines No Liability; P.O. Box 192, Port Hedland; non-payment of rent.
- 1841WP—Bamboo Creek Gold Mines No Liability; P.O. Box 192, Port Hedland; non-payment of rent.
- 1842WP—Bamboo Creek Gold Mines No Liability; P.O. Box 192, Port Hedland; non-payment of rent.
- 1846WP—Bamboo Creek Gold Mines No Liability; P.O. Box 192, Port Hedland; non-payment of rent.
- 1847WP—Bamboo Creek Gold Mines No Liability; P.O. Box 192, Port Hedland; non-payment of rent.
- 1848WP—Bamboo Creek Gold Mines No Liability; P.O. Box 192, Port Hedland; non-payment of rent.
- 1849WP—Bamboo Creek Gold Mines No Liability; P.O. Box 192, Port Hedland; non-payment of rent.
- 1850WP—Bamboo Creek Gold Mines No Liability; P.O. Box 192, Port Hedland; non-payment of rent.
- 1851WP—Bamboo Creek Gold Mines No Liability; P.O. Box 192, Port Hedland; non-payment of rent.
- 1853WP—Bamboo Creek Gold Mines No Liability; P.O. Box 192, Port Hedland; non-payment of rent.

- 1855WP—Bamboo Creek Gold Mines No Liability; P.O. Box 192, Port Hedland; non-payment of rent.
- 1857WP—Bamboo Creek Gold Mines No Liability; P.O. Box 192, Port Hedland; non-payment of rent.
- 1858WP—Bamboo Creek Gold Mines No Liability; P.O. Box 192, Port Hedland; non-payment of rent.
- 1860WP—Bamboo Creek Gold Mines No Liability; P.O. Box 192, Port Hedland; non-payment of rent.
- 1861WP—Bamboo Creek Gold Mines No Liability; P.O. Box 192, Port Hedland; non-payment of rent.
- 1862WP—Bamboo Creek Gold Mines No Liability; P.O. Box 192, Port Hedland; non-payment of rent.
- 1863WP—Bamboo Creek Gold Mines No Liability; P.O. Box 192, Port Hedland; non-payment of rent.
- 1872WP—Bamboo Creek Gold Mines No Liability; P.O. Box 192, Port Hedland; non-payment of rent.
- 1873WP—Bamboo Creek Gold Mines No Liability; P.O. Box 192, Port Hedland; non-payment of rent.
- 1874WP—Bamboo Creek Gold Mines No Liability; P.O. Box 192, Port Hedland; non-payment of rent.
- 1875WP—Bamboo Creek Gold Mines No Liability; P.O. Box 192, Port Hedland; non-payment of rent.
- 1884WP—Bamboo Creek Gold Mines No Liability; P.O. Box 192, Port Hedland; non-payment of rent.
- 1885WP—Bamboo Creek Gold Mines No Liability; P.O. Box 192, Port Hedland; non-payment of rent.
- 1886WP—Bamboo Creek Gold Mines No Liability; P.O. Box 192, Port Hedland; non-payment of rent.
- 1887WP—Bamboo Creek Gold Mines No Liability; P.O. Box 192, Port Hedland; non-payment of rent.
- 1894WP—Bamboo Creek Gold Mines No Liability; P.O. Box 192, Port Hedland; non-payment of rent.
- 1896WP—Bamboo Creek Gold Mines No Liability; P.O. Box 192, Port Hedland; non-payment of rent.
- 1897WP—Bamboo Creek Gold Mines No Liability; P.O. Box 192, Port Hedland; non-payment of rent.
- 1898WP—Bamboo Creek Gold Mines No Liability; P.O. Box 192, Port Hedland; non-payment of rent.
- 1899WP—Bamboo Creek Gold Mines No Liability; P.O. Box 192, Port Hedland; non-payment of rent.
- 1900WP—Bamboo Creek Gold Mines No Liability; P.O. Box 192, Port Hedland; non-payment of rent.
- 1901WP—Bamboo Creek Gold Mines No Liability; P.O. Box 192, Port Hedland; non-payment of rent.
- 1902WP—Bamboo Creek Gold Mines No Liability; P.O. Box 192, Port Hedland; non-payment of rent.
- 1904WP—Bamboo Creek Gold Mines No Liability; P.O. Box 192, Port Hedland; non-payment of rent.
- 1905WP—Bamboo Creek Gold Mines No Liability; P.O. Box 192, Port Hedland; non-payment of rent.
- 1906WP—Bamboo Creek Gold Mines No Liability; P.O. Box 192, Port Hedland; non-payment of rent.
- 1907WP—Bamboo Creek Gold Mines No Liability; P.O. Box 192, Port Hedland; non-payment of rent.
- 1908WP—Bamboo Creek Gold Mines No Liability; P.O. Box 192, Port Hedland; non-payment of rent.

- 1909WP—Bamboo Creek Gold Mines No Liability; P.O. Box 192, Port Hedland; non-payment of rent.
- 1910WP—Bamboo Creek Gold Mines No Liability; P.O. Box 192, Port Hedland; non-payment of rent.
- 1911WP—Bamboo Creek Gold Mines No Liability; P.O. Box 192, Port Hedland; non-payment of rent.
- 1912WP—Bamboo Creek Gold Mines No Liability; P.O. Box 192, Port Hedland; non-payment of rent.
- 1913WP—Bamboo Creek Gold Mines No Liability; P.O. Box 192, Port Hedland; non-payment of rent.
- 2070WP—Kain, Douglas; Juracich, Ivan Peter; 86 Simper Street, Wembley; non-payment of rent and no Miners Right.
- 47/2219—Westfield Minerals (W.A.) N.L.; P.O. Box 7195, Cloisters Square, Perth; non-payment of rent.
- 47/2220—Westfield Minerals (W.A.) N.L.; P.O. Box 7195, Cloisters Square, Perth; non-payment of rent.
- 47/2221—Westfield Minerals (W.A.) N.L.; P.O. Box 7195, Cloisters Square, Perth; non-payment of rent.
- 47/2244—Australian Consolidated Minerals N.L.; 16 St. George's Terrace, Perth; non-payment of rent.
- 47/2245—Australian Consolidated Minerals N.L.; 16 St. George's Terrace, Perth; non-payment of rent.
- 47/2246—Australian Consolidated Minerals N.L.; 16 St. George's Terrace, Perth; non-payment of rent.
- 47/2252—Australian Consolidated Minerals N.L.; 16 St. George's Terrace, Perth; non-payment of rent.
- 47/2253—Australian Consolidated Minerals N.L.; 16 St. George's Terrace, Perth; non-payment of rent.
- 47/2254—Australian Consolidated Minerals N.L.; 16 St. George's Terrace, Perth; non-payment of rent.
- 47/2255—Australian Consolidated Minerals N.L.; 16 St. George's Terrace, Perth; non-payment of rent.
- 47/2256—Australian Consolidated Minerals N.L.; 16 St. George's Terrace, Perth; non-payment of rent.
- 47/2257—Australian Consolidated Minerals N.L.; 16 St. George's Terrace, Perth; non-payment of rent.
- 47/2258—Australian Consolidated Minerals N.L.; 16 St. George's Terrace, Perth; non-payment of rent.
- 47/2262—Australian Consolidated Minerals N.L.; 16 St. George's Terrace, Perth; non-payment of rent.
- 47/2263—Australian Consolidated Minerals N.L.; 16 St. George's Terrace, Perth; non-payment of rent.
- 47/2264—Australian Consolidated Minerals N.L.; 16 St. George's Terrace, Perth; non-payment of rent.
- 47/2267—Australian Consolidated Minerals N.L.; 16 St. George's Terrace, Perth; non-payment of rent.
- 47/2268—Australian Consolidated Minerals N.L.; 16 St. George's Terrace, Perth; non-payment of rent.
- 47/2269—Australian Consolidated Minerals N.L.; 16 St. George's Terrace, Perth; non-payment of rent.
- 47/2630—Westfield Minerals (W.A.) N.L.; P.O. Box 7195, Cloisters Square, Perth; non-payment of rent.
- 47/2641—Westfield Minerals (W.A.) N.L.; P.O. Box 7195, Cloisters Square, Perth; non-payment of rent.
- 47/2642—Westfield Minerals (W.A.) N.L.; P.O. Box 7195, Cloisters Square, Perth; non-payment of rent.

- 47/2643—Westfield Minerals (W.A.) N.L.; P.O. Box 7195, Cloisters Square, Perth; non-payment of rent.
- 47/2723—Utah Development Company; 40 Richardson Street, West Perth; non-payment of rent.
- 47/2724—Utah Development Company; 40 Richardson Street, West Perth; non-payment of rent.
- 47/2725—Utah Development Company; 40 Richardson Street, West Perth; non-payment of rent.
- 47/2728—Utah Development Company; 40 Richardson Street, West Perth; non-payment of rent.
- 47/2729—Utah Development Company; 40 Richardson Street, West Perth; non-payment of rent.
- 47/2730—Utah Development Company; 40 Richardson Street, West Perth; non-payment of rent.
- 47/2731—Utah Development Company; 40 Richardson Street, West Perth; non-payment of rent.
- 47/2732—Utah Development Company; 40 Richardson Street, West Perth; non-payment of rent.
- 47/2735—Utah Development Company; 40 Richardson Street, West Perth; non-payment of rent.
- 47/2736—Utah Development Company; 40 Richardson Street, West Perth; non-payment of rent.
- 47/2737—Utah Development Company; 40 Richardson Street, West Perth; non-payment of rent.
- 47/2738—Utah Development Company; 40 Richardson Street, West Perth; non-payment of rent.
- 47/2739—Utah Development Company; 40 Richardson Street, West Perth; non-payment of rent.
- 47/2740—Utah Development Company; 40 Richardson Street, West Perth; non-payment of rent.
- 47/2742—Utah Development Company; 40 Richardson Street, West Perth; non-payment of rent.
- 47/2743—Utah Development Company; 40 Richardson Street, West Perth; non-payment of rent.
- 47/2744—Utah Development Company; 40 Richardson Street, West Perth; non-payment of rent.
- 47/2745—Utah Development Company; 40 Richardson Street, West Perth; non-payment of rent.
- 47/2746—Utah Development Company; 40 Richardson Street, West Perth; non-payment of rent.
- 47/2747—Utah Development Company; 40 Richardson Street, West Perth; non-payment of rent.
- 47/2748—Utah Development Company; 40 Richardson Street, West Perth; non-payment of rent.
- 47/2749—Utah Development Company; 40 Richardson Street, West Perth; non-payment of rent.
- 47/2752—Utah Development Company; 40 Richardson Street, West Perth; non-payment of rent.
- 47/2753—Utah Development Company; 40 Richardson Street, West Perth; non-payment of rent.
- 47/2754—Utah Development Company; 40 Richardson Street, West Perth; nonpayment of rent.
- 47/2755—Utah Development Company; 40 Richardson Street, West Perth; nonpayment of rent.
- 47/2756—Utah Development Company; 40 Richardson Street, West Perth; nonpayment of rent.

- 47/2757—Utah Development Company; 40 Richardson Street, West Perth; nonpayment of rent.
- 47/2758—Utah Development Company; 40 Richardson Street, West Perth; nonpayment of rent.
- 47/2759—Utah Development Company; 40 Richardson Street, West Perth; nonpayment of rent.
- 47/2760—Utah Development Company; 40 Richardson Street, West Perth; nonpayment of rent.
- 47/2761—Utah Development Company; 40 Richardson Street, West Perth; nonpayment of rent.
- 47/2857—Bamboo Creek Gold Mines No Liability; Horizon Explorations Limited; P.O. Box 192, Port Hedland; non-payment of rent.
- 47/2858—Bamboo Creek Gold Mines No Liability; Horizon Explorations Limited; P.O. Box 192, Port Hedland; non-payment of rent.
- 47/2859—Bamboo Creek Gold Mines No Liability; Horizon Explorations Limited; P.O. Box 192, Port Hedland; non-payment of rent.
- 47/2860—Bamboo Creek Gold Mines No Liability; Horizon Explorations Limited; P.O. Box 192, Port Hedland; non-payment of rent.
- 47/2861—Bamboo Creek Gold Mines No Liability; Horizon Explorations Limited; P.O. Box 192, Port Hedland; non-payment of rent.
- 47/2862—Bamboo Creek Gold Mines No Liability; Horizon Explorations Limited; P.O. Box 192, Port Hedland; non-payment of rent.
- 47/2863—Bamboo Creek Gold Mines No Liability; Horizon Explorations Limited; P.O. Box 192, Port Hedland; non-payment of rent.
- 47/2864—Bamboo Creek Gold Mines No Liability; Horizon Explorations Limited; P.O. Box 192, Port Hedland; non-payment of rent.
- 47/2865—Bamboo Creek Gold Mines No Liability; Horizon Explorations Limited; P.O. Box 192, Port Hedland; non-payment of rent.
- 47/2866—Bamboo Creek Gold Mines No Liability; Horizon Explorations Limited; P.O. Box 192, Port Hedland; non-payment of rent.
- 47/2867—Bamboo Creek Gold Mines No Liability; Horizon Explorations Limited; P.O. Box 192, Port Hedland; non-payment of rent.
- 47/2868—Bamboo Creek Gold Mines No Liability; Horizon Explorations Limited; P.O. Box 192, Port Hedland; non-payment of rent.
- 47/2869—Bamboo Creek Gold Mines No Liability; Horizon Explorations Limited; P.O. Box 192, Port Hedland; non-payment of rent.
- 47/2870—Bamboo Creek Gold Mines No Liability; Horizon Explorations Limited; P.O. Box 192, Port Hedland; non-payment of rent.
- 47/2871—Bamboo Creek Gold Mines No Liability; Horizon Explorations Limited; P.O. Box 192, Port Hedland; non-payment of rent.
- 47/2872—Bamboo Creek Gold Mines No Liability; Horizon Explorations Limited; P.O. Box 192, Port Hedland; non-payment of rent.
- 47/2873—Bamboo Creek Gold Mines No Liability; Horizon Explorations Limited; P.O. Box 192, Port Hedland; non-payment of rent.
- 47/2874—Bamboo Creek Gold Mines No Liability; Horizon Explorations Limited; P.O. Box 192, Port Hedland; non-payment of rent.
- 47/2875—Bamboo Creek Gold Mines No Liability; Horizon Explorations Limited; P.O. Box 192, Port Hedland; non-payment of rent.
- 47/2876—Bamboo Creek Gold Mines No Liability; Horizon Explorations Limited; P.O. Box 192, Port Hedland; non-payment of rent.
- 47/2877—Bamboo Creek Gold Mines No Liability; Horizon Explorations Limited; P.O. Box 192, Port Hedland; non-payment of rent.
- 47/2878—Bamboo Creek Gold Mines No. Liability; Horizon Explorations Limited; P.O. Box 192, Port Hedland; non-payment of rent.

- 47/2879—Bamboo Creek Gold Mines No Liability; Horizon Explorations Limited; P.O. Box 192, Port Hedland; non-payment of rent.
- 47/2880—Bamboo Creek Gold Mines No Liability; Horizon Explorations Limited; P.O. Box 192, Port Hedland; non-payment of rent.
- 47/2881—Bamboo Creek Gold Mines No Liability; Horizon Explorations Limited; P.O. Box 192, Port Hedland; non-payment of rent.
- 47/2882—Bamboo Creek Gold Mines No Liability; Horizon Explorations Limited; P.O. Box 192, Port Hedland; non-payment of rent.
- 47/2883—Bamboo Creek Gold Mines No Liability; Horizon Explorations Limited; P.O. Box 192, Port Hedland; non-payment of rent.
- 47/2884—Bamboo Creek Gold Mines No Liability; Horizon Explorations Limited; P.O. Box 192, Port Hedland; non-payment of rent.
- 47/2916—Bamboo Creek Gold Mines No Liability; Horizon Explorations Limited; P.O. Box 192, Port Hedland; non-payment of rent.
- 47/2917—Bamboo Creek Gold Mines No Liability; Horizon Explorations Limited; P.O. Box 192, Port Hedland; non-payment of rent.
- 47/2918—Bamboo Creek Gold Mines No Liability; Horizon Explorations Limited; P.O. Box 192, Port Hedland; non-payment of rent.
- 47/2919—Bamboo Creek Gold Mines No Liability; Horizon Explorations Limited; P.O. Box 192, Port Hedland; non-payment of rent.
- 47/2920—Bamboo Creek Gold Mines No Liability; Horizon Explorations Limited; P.O. Box 192, Port Hedland; non-payment of rent.
- 47/2921—Bamboo Creek Gold Mines No Liability; Horizon Explorations Limited; P.O. **B**ox 192, Port Hedland; non-payment of rent.
- 47/2922—Bamboo Creek Gold Mines No Liability; Horizon Explorations Limited; P.O. Box 192, Port Hedland; non-payment of rent.
- 47/2923—Bamboo Creek Gold Mines No Liability; Horizon Explorations Limited; P.O. Box 192, Port Hedland; non-payment of rent.
- 47/2924—Bamboo Creek Gold Mines No Liability; Horizon Explorations Limited; P.O. Box 192, Port Hedland; non-payment of rent.
- 47/3035—Yule River Mining Pty. Ltd.; P.O. Box 192, Port Hedland; non-payment of rent.
- 47/3036—Yule River Mining Pty. Ltd.; P.O. Box 192 Port Hedland; non-payment of rent.
- 47/3040—Fillippi, Filippo; c/o Durack & Miniere, 65 Francis Street, Perth; non-payment of rent and no Miners Right.
- 47/3041—Fillippi, Filippo; c/o Durack & Miniere, 65 Francis Street, Perth; non-payment of rent and no Miners Right.
- 47/3056—Westfield Minerals (W.A.) N.L.; P.O. Box 7195, Cloisters Square, Perth; non-payment of rent.
- 47/3121—Yule River Mining Pty. Ltd.; P. O. Box 192, Port Hedland; non-payment of rent.
- 47/3122—Yule River Mining Pty. Ltd.; P.O. Box 192, Port Hedland; non-payment of rent.
- 47/3123—Yule River Mining Pty. Ltd.; P.O. Box 192, Port Hedland; non-payment of rent.
- 47/3124—Yule River Mining Pty. Ltd.; P.O. Box 192, Port Hedland; non-payment of rent.
- 47/3125—Yule River Mining Pty. Ltd.; P.O. Box 192, Port Hedland; non-payment of rent.
- 47/3126—Yule River Mining Pty. Ltd.; P.O. Box 192, Port Hedland; non-payment of rent.
- 47/3127—Yule River Mining Pty. Ltd.; P.O. Box 192, Port Hedland; non-payment of rent.
- 47/3128—Yule River Mining Pty. Ltd.; P.O. Box 192, Port Hedland; non-payment of rent.
- 47/3129—Yule River Mining Pty, Ltd.; P.O. Box 192, Port Hedland; non-payment of rent.
- 47/3130—Yule River Mining Pty. Ltd.; P.O. Box 192, Port Hedland; non-payment of rent.
- 47/3131—Yule River Mining Pty. Ltd.; P.O. Box 192, Port Hedland; non-payment of rent.
- 47/3132—Yule River Mining Pty. Ltd.; P.O. Box 192, Port Hedland; non-payment of rent.

- 47/3133—Yule River Mining Pty. Ltd.; P.O. Box 192, Port Hedland; non-payment of rent.
- 47/3134—Yule River Mining Pty. Ltd.; P.O. Box 192, Port Hedland; non-payment of rent.
- 47/3135—Yule River Mining Pty. Ltd.; P.O. Box 192, Port Hedland; non-payment of rent.
- 47/3176—Mitchell, Albert Edward; Watts, Mervyn Arthur; Hughes, Stanley David; O'Meara, Denis William; Mort, Kevan; Mort, Iris May; Hughes, Lillian Emily; Watts, Gertrude Lorraine; 6 Spencer Street, Bunbury; non-payment of rent.
- 47/3177—Mitchell, Albert Edward; Watts, Mervyn Arthur; Hughes, Stanley David; O'Meara, Denis William; Mort, Kevan; Mort, Iris May; Hughes, Lillian Emily; Watts, Gertrude Lorraine; 6 Spencer Street, Bunbury; non-payment of rent.
- 47/3179—Mitchell, Albert Edward; Watts, Mervyn Arthur; Hughes, Stanley David; O'Meara Denis William; Mort, Kevan; Mort, Iris May; Hughes, Lillian Emily; Watts, Gertrude Lorraine; 6 Spencer Street, Bunbury; non-payment of rent.
- 47/3182—Westfield Minerals (W.A.) N.L.; P.O. Box 7195, Cloisters Square, Perth; non-payment of rent.
- 47/3183—Westfield Minerals (W.A.) N.L.; P.O. Box 7195, Cloisters Square, Perth; non-payment of rent.
- 47/3184—Westfield Minerals (W.A.) N.L.; P.O. Box 7195, Cloisters Square, Perth; non-payment of rent.
- 47/3245—North, Donald Edward; Fish, Walter George; P.O. Box 243, Exmouth; nonpayment of rent and no Miners Right.
- 47/3246—Utah Development Company; 40 Richardson Street, West Perth; non-payment of rent.
- 47/3247—Utah Development Company; 40 Richardson Street, West Perth; non-payment of rent.
- 47/3248—Utah Development Company; 40 Richardson Street, West Perth; nonpayment of rent.
- 47/3249—Utah Development Company; 40 Richardson Street, West Perth; nonpayment of rent.
- 47/3250—Utah Development Company; 40 Richardson Street, West Perth; nonpayment of rent.
- 47/3251—Utah Development Company; 40 Richardson Street, West Perth; nonpayment of rent.
- 47/3252—Utah Development Company; 40 Richardson Street, West Perth; nonpayment of rent.
- 47/3253—Utah Development Company; 40 Richardson Street, West Perth; nonpayment of rent.
- 47/3254—Hanley, Hugh; Donovan, William; P.O. Box 180, Newman; non-payment of rent.
- 47/3301—Stevens, Percival Charles; P.O. Box 70, Roebourne; non-payment of rent.
- 47/3350—Hanley, Hugh; P.O. Box 180, Newman; non-payment of rent.
- 47/3351—Hanley, Hugh; P.O. Box 180, Newman; non-payment of rent.
- 47/3352—Hanley, Hugh; P.O. Box 180, Newman; non-payment of rent.
- 47/3373—Australian Hanna Limited; 64 Thomas Street, West Perth; non-payment of rent and no Miners Right.
- 47/3374—Australian Hanna Limited; 64 Thomas Street, West Perth; non-payment of rent and no Miners Right.
- 47/3375—Australian Hanna Limited; 64 Thomas Street, West Perth; non-payment of rent and no Miners Right.
- 47/3376—Australian Hanna Limited; 64 Thomas Street, West Perth; non-payment of rent and no Miners Right.

- 47/3377—Australian Hanna Limited; 64 Thomas Street, West Perth; non-payment of rent and no Miners Right.
- 47/3378—Australian Hanna Limited; 64 Thomas Street, West Perth; non-payment of rent and no Miners Right.
- 47/3379—Australian Hanna Limited; 64 Thomas Street, West Perth; non-payment of rent and no Miners Right.
- 47/3380—Australian Hanna Limited; 64 Thomas Street, West Perth; non-payment of rent and no Miners Right.
- 47/3381—Australian Hanna Limited; 64 Thomas Street, West Perth; non-payment of rent and no Miners Right.
- 47/3383—Australian Hanna Limited; 64 Thomas Street, West Perth; non-payment of rent and no Miners Right.
- 47/3384—Australian Hanna Limited; 64 Thomas Street, West Perth; non-payment of rent and no Miners Right.
- 47/3386—Australian Hanna Limited; 64 Thomas Street, West Perth; non-payment of rent and no Miners Right.
- 47/3387—Australian Hanna Limited; 64 Thomas Street, West Perth; non-payment of rent and no Miners Right.
- 47/3393—Project Mining Corporation Limited; P.O. Box 64, Cannington; non-payment of rent and no Miners Right.

Quarrying Areas.

- 16WP—Ready Mixed Concrete (W.A.) Pty. Ltd.; P.O. Box 20, Bentley; non-payment of rent.
- 47/79—Stove, John Strange; Woodbrook Station, P.O. Box 35, Roebourne; non-payment of rent.
- 47/80—Stove, John Strange; Woodbrook Station, P.O. Box 35, Roebourne; non-payment of rent.
- 47/82—Leighton Contractors Pty. Ltd.; 22 Stirling Highway, Nedlands; non-payment of rent and no Miners Right.

Dredging Claims.

- 13WP—Thomas, Buda; P.O. Box 139, Port Hedland; non-payment of rent.
- 14WP—Egan, Paddy; P.O. Box 139, Port Hedland; non-payment of rent and no Miners Right.

PILBARA GOLDFIELD.

Nullagine District.

- 494L—Stubbs, Stuart Henry; c/- Post Office, Marble Bar; non-payment of rent.
- 561L—Patcorp Investments Limited; D.F.D. Rhodes Pty. Ltd; c/- Mining Adviser's Pty. Limited, 2nd Floor, 171 St. George's Terrace, Perth; non-payment of rent and no Miners Right.
- 620L—Patcorp Investments Limited; D.F.D. Rhodes Pty. Ltd; c/- Mining Adviser's Pty. Limited, 2nd Floor, 171 St. George's Terrace, Perth; non-payment of rent and no Miners Right.
- 621L—Patcorp Investments Limited; D.F.D. Rhodes Pty. Ltd; c/- Mining Adviser's Pty. Limited, 2nd Floor, 171 St. George's Terrace, Perth; non-payment of rent and no Miners Right.
- 622L—Patcorp Investments Limited D.F.D. Rhodes Pty. Ltd; c/- Mining Adviser's Pty. Limited, 2nd Floor, 171 St. George's Terrace, Perth; non-payment of rent and no Miners Right.
- 623L—Patcorp Investments Limited; D. F. D. Rhodes Pty. Ltd.; c/o Mining Adviser's Pty. Limited, 2nd Floor, 171 St. George's Terrace, Perth; non-payment of rent and no Miners Right.

- 624L-Patcorp Investments Limited; D. F. D. Rhodes Pty. Ltd.; c/o Mining Adviser's Pty. Limited, 2nd Floor, 171 St. George's Terrace, Perth; non-payment of rent and no Miners Right.
- 625L-Patcorp Investments Limited; D. F. D. Rhodes Pty. Ltd.; c/o Mining Adviser's Pty. Limited, 2nd Floor, 171 St. George's Terrace, Perth; non-payment of rent and no Miners Right.
- 645L-Patcorp Investments Limited; D. F. D. Rhodes Pty. Ltd.; c/o Mining Adviser's Pty. Limited, 2nd Floor, 171 St. George's Terrace, Perth; non-payment of rent and no Miners Right.
- 646L—Patcorp Investments Limited; D. F. D. Rhodes Pty. Ltd.; c/o Mining Adviser's Pty. Limited, 2nd Floor, 171 St. George's Terrace, Perth; non-payment of rent and no Miners Right.
- 647L—Patcorp Investments Limited; D. F. D. Rhodes Pty. Ltd.; c/o Mining Adviser's Pty. Limited, 2nd Floor, 171 St. George's Terrace, Perth; non-payment of rent and no Miners Right.
- 648L—Patcorp Investments Limited; D. F. D. Rhodes Pty. Ltd.; c/o Mining Adviser's Pty. Limited, 2nd Floor, 171 St. George's Terrace, Perth; non-payment of rent and no Minara Bight no Miners Right.
- 649L—Patcorp Investments Limited; D. F. D. Rhodes Pty. Ltd.; c/o Mining Adviser's Pty. Limited, 2nd Floor, 171 St. George's Terrace, Perth; non-payment of rent and no Miners Right.
- 650L-Patcorp Investments Limited; D. F. D. Rhodes Pty. Ltd.; c/o Mining Adviser's Pty. Limited, 2nd Floor, 171 St. George's Terrace, Perth; non-payment of rent and no Miners Right.
- 651L-Patcorp Investments Limited; D. F. D. Rhodes Pty. Ltd.; c/o Mining Adviser's Pty. Limited, 2nd Floor, 171 St. George's Terrace, Perth; non-payment of rent and no Miners Right.
- 652L-Patcorp Investments Limited; D. F. D. Rhodes Pty. Ltd.; c/o Mining Adviser's Pty. Limited, 2nd Floor, 171 St. George's Terrace, Perth; non-payment of rent and no Miners Right.
- 669L-Stubbs, Maurice Trevor; c/o Post Office, Marble Bar; non-payment of rent.
- 670L-Stubbs, Maurice Trevor; c/o Post Office,
- Marble Bar; non-payment of rent.

 906L—Marr, Norma Helen; P.O. Box 53, Kalgoor-lie; non-payment of rent and no Miners Right.
- 907L-Marr, Molly Kathleen; c/o Post Office, Marble Bar; non-payment of rent and no Miners Right.
- 46/2396—Mogul Mining N.L.; 10 William Street, Perth; non-payment of rent and no Miners Right.
- 46/2397-Mogul Mining N.L.; 10 William Street, Perth; non-payment of rent and no Miners Right.
- 46/2398-Mogul Mining N.L.; 10 William Street, Perth; non-payment of rent and no Miners Right.
- 46/2399-Mogul Mining N.L.; 10 William Street, Perth; non-payment of rent and no
- Miners Right.

 46/2400—Mogul Mining N.L.; 10 William Street,
 Perth; non-payment of rent and no
 Miners Right.

 46/2401—Mogul Mining N.L.; 10 William Street,
 Perth; non-payment of rent and no
 Miners Right.
- 46/2402—Mogul Mining N.L.; 10 William Street, Perth; non-payment of rent and no Miners Right.

Garden Area.

28L-Stream, Thomas; c/o Post Office, Nullagine; non-payment of rent.

Water Right.

44L-The Aboriginal Affairs Planning Authority; Wilmar House, 600 Murray Street, West Perth; non-payment of rent.

MINING ACT, 1904. (Regulation 180).

Warden's Office, Broome, 5th May, 1975.

TAKE notice that it is the intention of the Warden of the Goldfield or Mineral Field mentioned hereunder, on the date mentioned, to issue out of the Warden's Court an order authorising the cancellation of registration of the undermentioned Mining Tenements in accordance with Regulation 180 of the Mining Act, 1904. An order may issue in the absence of the registered holder, but should he desire to object to such order he must before the date mentioned, lodge at the Warden's Office an objection containing the grounds of such objection, and, on the date mentioned, the Warden will proceed to hear and determine the same, in accordance with the evidence then submitted.

I. G. MARTIN, Warden.

To be heard at the Warden's Court, Broome, on Wednesday, the 6th day of August, 1975.

No.; Name and Address of Registered Holder; Reason for Cancellation.

WEST KIMBERLEY GOLDFIELD.

Mineral Claims.

- 04/1181-Victor Kingsford Russell; 442 Murray Street, Perth; Non-payment of rent.
- 04/1300—Bruce William Gray; Kenneth Maxwell Norton; Anna Plains Station, Port Hedland; Joseph Anthony De Pledge; Mandora Station, Port Hedland; Non-payment of rent and no Miners Right.
- 04/1301—Bruce William Gray; Kenneth Maxwell Norton; Anna Plains Station, Port Hedland; Joseph Anthony De Pledge; Mandora Station, Port Hedland; Nonpayment of rent and no Miners Right.
- 04/1319—Bruce William Gray, Kenneth Maxwell Norton; Anna Plains Station, Port Hed-land; Joseph Anthony De Pledge; Mandora Station, Port Hedland; Non-payment of rent and no Miners Right.
- 04/1335—Georges Henri Brouxhoun; Vernon Fran-cis Hefferman; 17 Ord Street, West Perth; Lawrence Raymon Law-Davis; 92 Halvorsen Road, Mt. Lawley; Non-payment of rent and no Miners Right.
- 04/1517—Trend Exploration Pty. Ltd.; 14th Level, Australia Square, Sydney, N.S.W.; Nonpayment of rent.
- 04/1544—Hannan Minerals Pty. Ltd.; Box 186 Applecross; Non-payment of rent and no Miners Right.

Quarrying Areas.

- 04/2—Dampier Mining Company Ltd.; 37 St. George's Terrace, Perth; Non-payment of rent.
- 04/12—Dario De Biasi; Box 151, Derby; Non-payment of rent and no Miners Right,
- 04/13—Kimberley Colourstone Industry Pty. Ltd.; c/o Wilson, Biosep, Bowes and Craig, 24 Stirling Street, Bunbury; Non-payment of rept and no Minory Plant ment of rent and no Miners Right.
- 04/14—Kimberley Colourstone Industry Pty. Ltd.; c/o Wilson, Bishop, Bowes and Craig, 24 Stirling Street, Bunbury; non-payment of rent and no Miners Right.
- 04/15-Kimberley Colourstone Industry Pty. Ltd.; c/o Wilson, Bishhop, Bowes and Craig, 24 Stirling Street, Bunbury; Non-pay-ment of rent and no Miners Right.
- 04/16—Kimberley Colourstone Industry Pty. Ltd.; c/o Wilson, Bishhop, Bowes and Craig, 24 Stirling Street, Bunbury; Non-pay-ment of rent and no Miners Right.
- 04/17—Kimberley Colourstone Industry Pty. Ltd.; c/o Wilson, Bishop, Bowes and Craig, 24 Stirling Street, Bunbury; Non-payment of rent and no Miners Right.

MINING ACT, 1904

Department of Mines, Perth, 2nd July, 1975.

Under Secretary for Mines.

IN accordance with the provisions of the Mining Act, 1904, His Excellency the Lieutenant Governor and Administrator in Executive Council has been pleased to deal with the undermentioned Leases, Authorities to Mine, Licenses to Treat Tailings and Temporary Reserves.

B. M. ROGERS,

The undermentioned applications for Leases were approved conditionally:

			GOLD M	IINING 1	LEASES					
G	oldfield			Dist	rict			No. of Applications		
East Coolgardie Murchison Murchison Yilgarn			East Coolgar Day Dawn Meekatharra 				21/7 51/2	3815 730 to 21/745 and 21/747 2183 and 51/2184 1750		
			MINE	ERAL LE	EASE					
	Goldfield							No. of Application		
South West Minera	l Field						70/4	14 7		
The Surrenders of	the underme	entioned Gold M	Iining Leases w	vere appro	ved:					
Goldfield		No. of	Lease				Lessees	3		
Broad Arrow Mount Margaret		24/2425 and 2 39/590 and 39				g Corporati ck Prideau		l nes Samuel Samson		
The undermention	ed application	n for a Gold M	ining Lease wa	s refused	:					
		G	oldfield		No. of	`Applicatio	n			
		South West	Mineral Field	70)/132					
The undermention	ed application	ons for Authori	ty to Mine on	Reserved	and Exe	mpted Lan	ıds were a	pproved conditionally:		
No.		Occupant	_		Authoris	sed Holding	gs	Goldfield		
53/249 and 53/250 57/136 38/1239	Western Esso E	Western Mining Corporation Limited Western Mining Corporation Limited Esso Exploration and Production Australia Inc.					793	East Murchison East Murchison Mount Margaret		
20/147 and 20/148 59/96, 59/97 and 59/91	Western	Mining Corpor linders Mines L	M.C.'s M.C.'s	20/2362 59/5670	and 20/23 to 59/567	63 2	Murchison Yalgoo			
70/609	C. R. Gi	bson		M.C. 7	0/14337			South West Mineral Field		
The undermention	ed application	ons for Authori	ty to Mine on	Reserved	and Exe	mpted Lan	ds were re	efused:		
No.		Occupant			Author	ised Holdin	ıgs	Goldfield		
27/50 and 27/51 3G/69 (3953H) and 4G/69 (3954H)	Samin L F. R. Sn	imited nith, J. Bright a	nd A. Hughes	M.C.'s M.C.'s	27/1663 51G and	and 27/16 52G	65	North East Coolgardie North Coolgardie		
77/311	L. E. Jo	hnstone		P.A. 7	7/7569			Yilgarn		
The undermention	ed application	ns for Licenses	to Remove an	d Treat M	lining Ma	terial were	approved	:		
No).		Licensee			Locality		Goldfield		
58/21 (2295H) and	58/22 (2296	E. L.	Sears		Moyag	gee Mine		Murchison		
The undermention	ed Licenses t	o Treat Tailing	s were renewed	l :						
No.		Lice	ensee			Locality		Goldfield		
90 /1 /10 (STT)		rd Oil No Liab rd Oil No Liab			Craigg Ida H	iemore		Mount Margaret Mount Margaret		
The Surrender of the	he undermer	ntioned License	to Remove an	d Treat M	lining Ma	terial was	approved :			
No.		Lice	ensee			Locality		Goldfield		
57/3 5 (2355H) .	Murch	ison Gold Mine	s Pty. Ltd		Sands	tone		East Murchison		
The rights of occup	ancy for the	undermention	ed Temporary	Reserve l	ave been	renewed:				
No.	Oc	cupant		r	erm			Locality		
5936H Am	oco Mineral	s Australia Com		further 3 5/1976	period ex	piring on	Situate Gold	ed at Mulgul in the Peak Hil		

State of Western Australia. PETROLEUM ACT, 1967.

Department of Mines, Perth, 7th July, 1975.

NOTICE is hereby given that I have this day registered the surrender by West Australian Petroleum Pty. Limited of exploration permits 3, 8, 9, 14, 15, 37 and 38 to take effect pursuant to section 89 (2) of the Act, on the date this notice appears in the Government Gazette.

ANDREW MENSAROS, Minister for Mines.

Commonwealth of Australia.

PETROLEUM (SUBMERGED LANDS) ACT, 1967-1974.

State of Western Australia.

PETROLEUM (SUBMERGED LANDS) ACT, 1967. Notice of Grant of Renewal of Exploration Permit.

> Department of Mines, Perth, 9th July, 1975.

EXPLORATION permit WA-31-P held by Bocal Pty. Ltd., Woodside Oil no Liability and Shell Development (Australia) Proprietary Limited has been renewed in accordance with the provisions of the above Acts for a period of five (5) years commencing on the day after the day on which the previous permit ceased to have effect.

ANDREW MENSAROS,
Designated Authority.

COMPANIES ACT, 1961-1973.

Form 7.

(Section 254 (2).)

Notice of Resolution.

Greenwood Farm Pty. Ltd.

To the Registrar of Companies:

AT a general meeting of the members of Greenwood Farm Pty. Limited duly convened and held at 11.00 a.m. on the 17th day of June, 1975, the special resolution set out below was duly passed.

It was unanimously resolved that the company be wound up voluntarily and that Dudley Norman Allan, Chartered Accountant, be and is hereby appointed liquidator.

Dated this 1st day of July, 1975.

I. R. GUNNING, Director.

> R. KOTT, Secretary.

IN THE SUPREME COURT OF WESTERN AUSTRALIA.

1975 Company No. 44.

In the matter of the Companies Act, 1961-1973, and in the matter of Eastfield Transport Pty. Ltd. and in the matter of a Petition presented the 20th day of June, 1975.

NOTICE is hereby given that a petition for the winding up of the abovenamed Company by the Supreme Court was, on the 20th day of June, 1975, presented by the Deputy Commissioner of Taxation for the State of Western Australia, and that the said petition is directed to be heard before the Court sitting at the Supreme Court, Perth at the hour of 10.30 o'clock in the forenoon on the 8th day of August 1975; and any creditor or contributory of the said Company desiring to support or oppose the making of an order on the said petition may appear at the time of hearing by himself or his counsel for that purpose; and a copy of the petition will be furnished to any creditor or contributory of the said Company requiring the same by the undersigned on payment of the regulated charge for the same.

The Petitioner's address is The Australian Taxation Office, Australian Government Centre, 1-3 St. George's Terrace, Perth in the said State.

The Petitioner's Solicitor is Alan R. Neaves, Commonwealth Crown Solicitor of 9th Floor, Lombard House, 251 Adelaide Terrace, Perth.

ALAN R. NEAVES, Commonwealth Crown Solicitor and Solicitor for the Petitioner.

NOTE: Any person who intends to appear on the hearing of the said petition must serve on or send by post to the abovenamed Petitioner's Solicitor notice in writing of his intention so to do. The notice must state the name and address of the person, or, if a firm, the name and address of the firm, and must be signed by the person or firm, or his or their solicitor (if any), and must be served, or, if posted, must be sent by post in sufficient time to reach the abovenamed not later than four o'clock in the afternoon of Thursday the 7th day of August, 1975.

IN THE SUPREME COURT OF WESTERN AUSTRALIA.

1975 Company No. 43.

In the matter of the Companies Act, 1961-1973, and in the matter of John H. Mantle Corporation Pty. Ltd. and in the matter of a Petition presented the 13th day of June 1975.

NOTICE is hereby given that a petition for the winding up of the abovenamed Company by the Supreme Court was, on the 13th day of June 1975, presented by the Deputy Commissioner of Taxation for the State of Western Australia, and that the said petition is directed to be heard before the Court sitting at the Supreme Court, Perth at the hour of 10.30 o'clock in the forenoon on the 8th day of August 1975; and any creditor or contributory of the said Company desiring to support or oppose the making of an order on the said petition may appear at the time of hearing by himself or his counsel for that purpose; and a copy of the petition will be furnished to any creditor or contributory of the said Company requiring the same by the undersigned on payment of the regulated charge for the same.

The Petitioner's address is the Australian Taxation Office, Australian Government Centre, 1-3 St. George's Terrace, Perth in the said State.

The Petitioner's Solicitor is Alan R. Neaves, Commonwealth Crown Solicitor of 9th Floor, Lombard House, 251 Adelaide Terrace, Perth.

ALAN R. NEAVES, Commonwealth Crown Solicitor and Solicitor for the Petitioner.

NOTE: Any person who intends to appear on the hearing of the said petition must serve on or send by post to the abovenamed Petitioner's Solicitor notice in writing of his intention so to do. The notice must state the name and address of the person, or, if a firm, the name and address of the firm, and must be signed by the person or firm, or his or their solicitor (if any), and must be served, or, if posted, must be sent by post in sufficient time to reach the abovenamed not later than four o'clock in the afternoon of Thursday the 7th day of August, 1975.

IN THE SUPREME COURT OF WESTERN AUSTRALIA.

1975 Company No. 45.

In the matter of the Companies Act, 1961-1973, and in the matter of Ray Gerrard Holdings Pty. Ltd., and in the matter of a Petition presented the 20th day of June, 1975.

NOTICE is hereby given that a petition for the winding up of the abovenamed Company by the Supreme Court was, on the 20th day of June, 1975, presented by the Deputy Commissioner of Taxation for the State of Western Australia, and that the said petition is directed to be heard before the

Court sitting at the Supreme Court, Perth at the hour of 10.30 o'clock in the forenoon on the 8th day of August 1975; and any creditor or contributory of the said Company desiring to support or oppose the making of an order on the said petition may appear at the time of hearing by himself or his counsel for that purpose; and a copy of the petition will be furnished to any creditor or contributory. tributory of the said Company requiring the same by the undersigned on payment of the regulated charge for the same.

The Petitioner's address is the Australian Taxation Office, Australian Government Centre, 1-3 St. George's Terrace, Perth in the said State.

The Petitioner's Solicitor is Alan R. Neaves, Commonwealth Crown Solicitor of 9th Floor, Lombard House, 251 Adelaide Terrace, Perth.

> ALAN R. NEAVES. Commonwealth Crown Solicitor and Solicitor for the Petitioner.

NOTE: Any person who intends to appear on the hearing of the said petition must serve on or send by post to the abovenamed Petitioner's Solicitor notice in writing of his intention so to do. The notice must state the name and address of the person, or, if a firm, the name and address of the firm, and must be signed by the person or firm, or his or their solicitor (if any), and must be served, or, if posted, must be sent by post in sufficient time to reach the abovenamed not later than four o'clock in the afternoon of Thursday the 7th day of August, 1975.

COMPANIES ACT, 1961-1973.

In the matter of the Companies Act, 1961-1973 and in the matter of Exiss (Perth) Pty. Limited (In Liquidation) members final meet-

NOTICE is hereby given that in terms of section NOTICE is hereby given that in terms of section 272 of the Companies Act, 1961, a final general meeting of the company will be held at the offices of the Liquidator, 22nd Level, 6 O'Connell Street, Sydney, New South Wales, at 10 a.m. on 22nd day of August, 1975, for the purpose of having laid before it by the Liquidator, an account showing how the winding up has been conducted and the purposity of the company disposed of the property of the company disposed of.

Dated 4th July, 1975.

E. P. GROOMBRIDGE, Liquidator.

COMPANIES ACT, 1961-1973. (Section 272 (2).)

Notice of Final Meeting of Members and Creditors. Aztec Homes Pty. Ltd (in Liquidation).

NOTICE is hereby given that a final meeting of Members and Creditors of Aztec Homes Pty. Ltd. (in Liquidation) will be held at the offices of Morgan, Priddy & Keogh, 1315 Hay Street, West Perth, on Tuesday, 12th August, 1975, at 9.30 a.m.

- To consider the Liquidator's Final Account.
 To fix the Liquidator's remuneration.
 To fix a date for the destruction of records.
- General business.

Dated at West Perth this 7th day of July, 1975.

M. MORGAN, Liquidator.

COMPANIES ACT, 1961-1973. (Section 260 (2).)

Notice of Meeting of Creditors. B.F.M. Pty. Ltd.

NOTICE is hereby given that pursuant to Section 260(2) of the Companies Act, 1961-1973, a meeting of Creditors of B.F.M. Pty. Ltd. will be held at the offices of Morgan, Priddy & Keogh, 1315 Hay Street, West Perth, on Friday, 18th July, 1975, at 3.30 p.m.

Business.

To consider the following resolution as proposed at a Meeting of Members of the Company:—

That the company be wound up voluntarily and that Terence John Collinson, Chartered Accountant, be appointed liquidator.

Dated at West Perth this 7th day of July, 1975.

R. FINKELSTEIN, Director.

TRUSTEES ACT, 1962.

Louis George Minic (also known as George Minic), late of Roebourne, Plant Operator.

CREDITORS and other persons having claims (to which section 63 of the Trustees Act, 1962 relates) in respect of the Estate of the abovenamed deceased who died on the 11th July, 1973, are required by the Trustee Christopher John Seymount Metford Carr of c/o Stables & Carr, 18 St. George's Terrace, Perth, to send particulars of their claims to him by the 31st day of August, 1975, after which date the Trustee may convey or distribute the assets, having regard only to the claims of which he then has notice.

TRUSTEES ACT, 1962.

Notice to Creditors and Claimants.

CREDITORS and other persons having claims (to which section 63 of the Trustees Act, 1962 relates) in respect of the estates of the undermentioned deceased persons are required by The Perpetual Executors Trustees and Agency Company (W.A.) Limited of 89 Saint George's Terrace, Perth, to send particulars of their claims to the company by the undermentioned date after which date the said company may convey or distribute the assets having regard only to the claims of which the company then has notice.

Claims for the following expire 15th August, 1975. Brearley, Evelyn Lillian Truell, late of 39 McCallum Crescent, Applecross, Married Woman. Died 7th November, 1974.

Georgiana Amelia, late of Alfred Carson Home, Claremont, Widow. Died 18th April, 1975.

sen, John Francis, late of 295 Shepperton Road, East Victoria Park, Retired Life Assur-Hansen, ance Representative. Died 29th March, 1974.

Lehane, Myrtle Mary Ann, late of 44 Tareena Street, Hollywood, Widow. Died 8th May, 1975.

Robertson, Doreen, late of 222 Walcott Sireet, Mount Lawley, Married Woman. Died 19th April, 1975.

Sinclair, Arthur Douglas, late of 18 Bay Road, Claremont, Chartered Accountant. Died 5th May, 1975.

Claims for the following expire 22nd August, 1975. Moore, George Heath, late of Gold Gully Road, Nannup, Retired Farmer. Died 5th January,

Dated at Perth this 8th day of July, 1975.

The Perpetual Executors Trustees and Agency Company Limited, (W.A.)

> B. A. BUTCHER. Manager.

WESTERN AUSTRALIAN GOVERNMENT RAILWAYS

IT is noted for general information that with the approval of the Minister as required by section 22 of the Government Railways Act, 1904–1967 the following replaces the Distance Rates now appearing on pages 47–49 of Volume I of the Goods Rates Book dated 1st July, 1973.

PART 4—RATES
61 DISTANCE RATES

Kilometres	M Class	A Class per tonne	B Class	C Class	1st Class per tonne	2nd Class	2nd Class +25% per tonne	Kilometres
	Portonio	por conne	per sonne	per tonne	per tonne	per tonne	per tonne	
	\$	\$	\$	\$	\$	\$	\$	
1- 20 21- 30	2.80 3.30	$\frac{3.30}{4.00}$	3.60	4.00	4.00	4.60	5.80	1- 20
31- 40	3.80	4.60	$\frac{4.40}{5.20}$	$\begin{array}{c} 5.00 \\ 6.00 \end{array}$	$\substack{5.00 \\ 6.00}$	$\frac{5.90}{7.10}$	7.40 8.90	21- 30 31- 40
41- 50	4.20	5.30	6.10	6.90	6.90	8.40	10.50	41- 50
51- 60 61- 70	$\frac{4.70}{5.20}$	$\frac{5.90}{6.60}$	$\frac{6.90}{7.70}$	7.90	7.90	9.70	12.10	51- 60
71- 80	5.60	7.20	8.50	$\frac{8.80}{9.80}$	$\frac{8.80}{9.80}$	$10.90 \\ 12.20$	$13.60 \\ 15.30$	61- 70 71- 80
81- 90 91- 100	$5.80 \\ 5.90$	$\substack{7.60\\8.00}$	$8.90 \\ 9.30$	$10.50 \\ 11.20$	$10.60 \\ 11.40$	$13.50 \\ 14.70$	16.90 18.40	81- 90 91- 100
101- 110	6.10	8.30	9.70	11.90	12.20			
111- 120	6.20	8.70	10.10	12.60	13.00	$\frac{16.00}{17.30}$	$20.00 \\ 21.60$	101 110 111 120
121- 130 131- 140	$\frac{6.30}{6.50}$	$\begin{array}{c} 9.10 \\ 9.50 \end{array}$	$10.40 \\ 10.80$	$\begin{array}{c} 13.20 \\ 13.90 \end{array}$	$13.80 \\ 14.60$	$18.50 \\ 19.80$	$23.10 \\ 24.80$	121- 130 131- 140
141- 150	6.60	9.80	11.20	14.60	15.40	21.00	26.30	141- 150
151- 160	6.70	10.20	11.60	15.30	16.20	22.30	27.90	151- 160
161- 170 171- 180	$\frac{6.90}{7.10}$	$\begin{array}{c} 10.40 \\ 10.60 \end{array}$	$\frac{11.90}{12.30}$	$15.70 \\ 16.20$	$16.80 \\ 17.50$	$23.10 \\ 23.90$	$28.90 \\ 29.90$	161 170 171 180
181- 190 191- 200	7.20	10.80 11.10	$12.60 \\ 12.90$	16.60	18.10	24.80	31.00	181- 190
	7.30			17.00	18.70	25.60	32.00	191- 200
201-210 $211-220$	$7.40 \\ 7.50$	11.30 11.50	$13.30 \\ 13.60$	17.40 17.90	$\begin{array}{c} 19.30 \\ 20.00 \end{array}$	$26.40 \\ 27.20$	$\frac{33.00}{34.00}$	201- 210 211- 220
221- 230 231- 240	7.80	$11.70 \\ 11.90$	$14.00 \\ 14.30$	18.30	$20.60 \\ 21.20$	28.00	25.00	221- 230
241- 250	7.90 8.00	12.10	14.60	$\begin{array}{c} 18.70 \\ 19.20 \end{array}$	21.20	$28.90 \\ 29.70$	$\begin{array}{c c} 36.10 \\ 37.10 \end{array}$	231-240 $241-250$
251- 260	8.10	12.30	15.00	19.60	22.50	30.50	38.10	251- 260
261-270 $271-280$	$\frac{8.20}{8.50}$	$\frac{12.60}{12.80}$	$15.30 \\ 15.60$	$20.00 \\ 20.40$	$\begin{bmatrix} 23.10 \\ 23.70 \end{bmatrix}$	$\frac{31.30}{32.20}$	$\frac{39.10}{40.30}$	261- 270 271- 280
281- 290	8.60	13.00	16.00	20.90	24.40	33.00	41.30	281- 290
291- 300	8.70	13.20	16.30	21.30	25.00	33.80	42.30	291- 300
301- 310 311- 320	8.80 8.90	$\begin{bmatrix} 13.30 \\ 13.50 \end{bmatrix}$	$16.50 \\ 16.60$	$\begin{bmatrix} 21.50 \\ 21.80 \end{bmatrix}$	$25.40 \\ 25.80$	$\frac{34.30}{34.70}$	$\frac{42.90}{43.40}$	301- 310 311- 320
321- 330	9.00	13.60	16.80	22.00	26.20	35.20	44.00	321- 330
331- 340 341- 350	$9.30 \\ 9.40$	$13.70 \\ 13.80$	$16.90 \\ 17.10$	$\begin{array}{c} 22.30 \\ 22.50 \end{array}$	$26.60 \\ 27.00$	$\frac{35.70}{36.10}$	$44.60 \\ 45.10$	331- 340 341- 350
351- 360	9.50	14.00	17.20	22.70	27.40	36.60	45.80	351- 360
361- 370 371- 380	9.60	14.10	17.40 17.50	23.00	27.80	37.10	46.40	361- 370
381- 390	9.80 9.90	$14.20 \\ 14.30$	17.70	$23.20 \\ 23.50$	$28.20 \\ 28.60$	$\frac{37.50}{38.00}$	$\frac{46.90}{47.50}$	371- 380 381- 390
391- 400	10.10	14.50	17.90	23.70	29.00	38.50	48.10	391- 400
401- 410 411- 420	10.20	14.60	18.00	23.90	29.40	38.90	48.60	401- 410
411- 420 421- 430	$10.30 \\ 10.50$	$14.70 \\ 14.80$	$\begin{bmatrix} 18.20 \\ 18.30 \end{bmatrix}$	$\begin{bmatrix} 24.20 \\ 24.40 \end{bmatrix}$	$\frac{29.80}{30.20}$	$\frac{39.40}{39.80}$	49.30 49.80	411- 420 421- 430
431- 440 441- 450	$10.60 \\ 10.70$	15.00 15.10	18.50 18.60	$24.70 \\ 24.90$	30.60 31.00	$\frac{40.30}{40.80}$	50.40 51.00	431- 440 441- 450
	1					ļ	1	
451- 460 461- 470	$10.90 \\ 11.00$	15.20 15.30	$\frac{18.80}{18.90}$	$25.10 \\ 25.40$	31.40 31.80	$\begin{array}{c c} 41.20 \\ 41.70 \end{array}$	$51.50 \\ 52.10$	451- 460 461- 470
471- 480	11.20	15.50	19.10	25.60	32.20	42.20	52.80	471- 480
481- 490 491- 500	$\frac{11.30}{11.30}$	$15.60 \\ 15.70$	$19.20 \\ 19.40$	25.90 26.10	$\frac{32.60}{33.00}$	$42.60 \\ 43.10$	53.30 53.90	481- 490 491- 500
·				_				

DISTANCE RATES—continued

	<u> </u>	<u> </u>	<u> </u>			1	1	i——-
Kilometres	M Class	A Calss	B Class	C Class	1st Class	2nd Class	2nd Class	Kilometres
	per tonne	per tonne	per tonne	per tonne	per tonne	per tonne	+25% per tonne	
	8	\$	\$	\$	\$	8	\$	<u> </u>
501- 510	11.40	15.80	19.60	26.30	33.30	43.40	54.30	501- 510
511- 520 521- 530	$11.40 \\ 11.50$	$15.90 \\ 16.00$	19.70 19.90	26.60 26.80	$33.50 \\ 33.80$	43.70 44.10	54.60 55.10	511- 520 521- 630
531- 540	11.60	16.20	20.00	27.00	34.00	44.40	55.50	531- 540
541- 550	11.60	16.30	20.20	27.30	34.30	44.70	55.90	541- 550
551- 560	11.80	16.40	20.30	27.50	34.50	45.00	56.30	515- 560
561- 570 571- 580	11.80 11.90	$16.50 \\ 16.60$	$20.50 \\ 20.60$	27.70 28.00	$34.80 \\ 35.00$	$45.30 \\ 45.70$	56.60 57.10	561- 570 571- 580
581- 590	11.90	16.70	20.80	28.20	35.30	46.00	57.70	581- 590
591- 600	12.00	16.90	20.90	28.40	35.50	46.30	57.90	591- 600
601- 610	12.10	17.00	21.10	28.70	35.80	46.60	58.30	601- 610
611- 620 621- 630	$12.10 \\ 12.20$	$17.10 \\ 17.20$	$21.20 \\ 21.40$	28.90 29.10	$\frac{36.10}{36.30}$	$47.00 \\ 47.30$	$58.80 \\ 59.10$	611- 620 621- 630
631- 640	12.20	17.30	21.50	29.40	36.60	47.60	59.50	631- 640
641- 650	12.30	17.40	21.70	29.60	36.80	47.90	59.90	641- 650
651- 660 661- 670	$12.50 \\ 12.50$	17.50 17.70	21.80	29.80	37.10	48.20	60.30	651- 660
671- 680	12.60	17.70	$22.00 \\ 22.10$	30.00 30.30	$37.30 \\ 37.60$	48.60 48.90	$60.80 \\ 61.10$	661- 670 671- 680
681- 690	12.60	17.90	22.30	30.50	37.80	49.20	61.50	681- 690
691- 700	12.70	18.00	22.40	30.70	38.10	49.50	61.90	691 700
701- 710 711- 720	$12.70 \\ 12.80$	18.10 18.20	$22.60 \\ 22.70$	31.00 31.20	$\frac{38.30}{38.60}$	49.80	62.30	701- 710
721- 730	12.80	18.40	22.70	31.40	38.90	$50.20 \\ 50.50$	$62.80 \\ 63.10$	711- 720 721- 730
731- 740	12.90	18.50	23.00	31.70	39.10	50.80	63.50	731- 740
741- 750	13.00	18.60	23.20	31.90	39.40	51.10	63.90	741- 750
751- 760 761- 770	13.00	18.70	23.30	32.10	39.60	51.40	64.30	751- 760
771- 780	13.20 13.30	18.80 18.90	$23.50 \\ 23.60$	$\begin{array}{r} 32.40 \\ 32.60 \end{array}$	$\frac{39.90}{40.10}$	$51.80 \\ 52.10$	$64.80 \\ 65.10$	761- 770 771- 780
781- 790	13.30	19.10	23.80	32.80	40.40	52.40	65.50	781 790
791- 800	13.40	19.20	23.90	33.10	40.60	52.70	65.90	791- 800
810- 810 811- 820	13.40 13.50	$19.30 \\ 19.40$	24.10	33.30	40.90	53.10	66.40	801- 810
821- 830	13.50	19.40	$24.20 \\ 24.40$	33.50 33.80	$\frac{41.10}{41.40}$	$53.40 \\ 53.70$	$66.80 \\ 67.10$	811- 820 821- 830
831- 840	13.60	19.60	24.50	34.00	41.70	54.00	67.50	831- 840
841- 850	13.70	19.70	24.70	34.20	41.90	54.30	67.90	841- 850
851- 860	13.70	19.90	24.80	34.50	42.20	54.70	68.40	851- 860
861- 870 871- 880	13.90 13.90	$\begin{array}{c} 20.00 \\ 20.10 \end{array}$	$25.00 \\ 25.10$	$34.70 \\ 34.90$	$\frac{42.40}{42.70}$	55.00	68.80	861- 870
881- 890	14.00	20.10	25.10 25.30	35.20	$\frac{42.70}{42.90}$	$55.30 \\ 55.60$	69.10 69.50	871– 880 881– 890
891- 900	14.10	20.30	25.40	35.40	43.20	55.90	69.90	891- 900
901- 910	14.10	20.40	25.60	35.60	43.40	56.30	70.40	901 910
911- 920 921- 930	$14.20 \\ 14.20$	$20.60 \\ 20.70$	$25.70 \\ 25.90$	$35.90 \\ 36.10$	43.70	56.60	70.80	911- 920
931- 940	14.20	20.70	$\frac{25.90}{26.00}$	36.30	$\frac{43.90}{44.20}$	$56.90 \\ 57.20$	$71.10 \\ 71.50$	921- 930 931- 940
941- 950	14.50	20.90	26.20	36.50	44.40	57.60	72.00	941- 950
951- 960	14.50	21.00	26.30	36.80	44.70	57.90	72.40	951- 960
961- 970 971- 980	$\begin{array}{c c} 14.60 \\ 14.60 \end{array}$	$21.10 \\ 21.20$	$26.50 \\ 26.60$	$\frac{37.00}{37.20}$	45.00 45.20	58.20	72.80	961- 970
981- 990	14.70	$\frac{21.20}{21.40}$	26.80	$\frac{37.20}{37.50}$	$\frac{45.20}{45.50}$	58.50 58.80	$73.10 \\ 73.50$	971- 980 981- 990
991-1 000	14.70	21.50	26.90	37.70	45.70	59.20	74.00	991–1 000

DISTANCE RATES—continued

Kilometres	M Class per tonne	A Class per tonne	B Class per tonne	C Class per tonne	Ist Class per tonne	2nd Class per tonne	$2\mathrm{nd}$ Class $+25\%$ $\mathrm{per\ tonne}$	Kilometres
1 001-1 010 1 011-1 020	\$ 14.80 14.90	\$ 21.60 21.70	\$ 27.10 27.20	\$ 37.90 38.20	\$ 46.00 46.20	\$ 59.50 59.80	\$ 74.40 74.80	1 001-1 010 1 011-1 020
1 021-1 030 1 031-1 040 1 041-1 050	14.90 15.00 15.00	21.80 21.90 22.10	27.40 27.50 27.70	38.40 38.60 38.90	$46.50 \\ 46.70 \\ 47.00$	60.10 60.40 60.80	$75.10 \\ 75.50 \\ 76.00$	1 021-1 030 1 031-1 040 1 041-1 050
1 051-1 060 1 061-1 070 1 071-1 080 1 081-1 090 1 091-1 100	15.20 15.30 15.30 15.40 15.40	22.20 22.30 22.40 22.50 22.60	27.80 28.00 28.10 28.30 28.40	39.10 39.30 39.60 39.80 40.00	47.20 47.50 47.80 48.00 48.30	61.10 61.40 61.70 62.00 62.40	76.40 76.80 77.10 77.50 78.00	I 051-I 060 I 061-I 070 I 071-I 080 I 081-I 090 I 091-I 100
1 101-1 110 1 111-1 120 1 121-1 130 1 131-1 140 1 141-1 150	15.50 15.50 15.60 15.70 15.70	22.80 22.90 23.00 23.10 23.20	28.60 28.70 28.90 29.00 29.20	40.30 40.50 40.70 41.00 41.20	48.50 48.80 49.00 49.30 49.50	62.70 63.00 63.30 63.70 64.00	78.40 78.80 79.10 79.60 80.00	1 101-1 110 1 111-1 120 1 121-1 130 1 131-1 140 1 141-1 150
1 151-1 160 1 161-1 170 1 171-1 180 1 181-1 190 1 191-1 200	15.90 15.90 16.00 16.10 16.10	23.30 23.40 23.60 23.70 23.80	29.30 29.50 29.60 29.80 29.90	41.40 41.70 41.90 42.10 42.40	49.80 50.00 50.30 50.60 50.80	64.30 64.60 64.90 65.30 65.60	80.40 80.80 81.10 81.60 82.00	1 151-1 160 1 161-1 170 1 171-1 180 1 181-1 190 1 191-1 200
1 201-1 210 1 211-1 220 1 221-1 230 1 231-1 240 1 241-1 250	16.20 16.20 16.30 16.30 16.50	23.90 24.00 24.10 24.30 24.40	30.10 30.20 30.40 30.50 30.70	42.60 42.80 43.10 43.30 43.50	51.10 51.30 51.60 51.80 52.10	65.90 66.20 66.50 66.90 67.20	82.40 82.80 83.10 83.60 84.00	1 201-1 210 1 211-1 220 1 221-1 230 1 231-1 240 1 241-1 250
1 251-1 260 1 261-1 270 1 271-1 280 1 281-1 290 1 291-1 300	16.60 16.60 16.70 16.70 16.80	24.50 24.60 24.70 24.80 25.00	30.80 31.00 31.10 31.30 31.40	43.70 44.00 44.20 44.40 44.70	52.30 52.60 52.80 53.10 53.40	67.50 67.80 68.10 68.50 68.80	84.40 84.80 85.10 85.60 86.00	1 251-1 260 1 261-1 270 1 271-1 280 1 281-1 290 1 291-1 300
1 301-1 310 1 311-1 320 1 321-1 330 1 331-1 340 1 341-1 350 1 351-1 360 1 361-1 370 1 371-1 380 1 381-1 390 1 391-1 400	16.90 16.90 17.00 17.00 17.20 17.30 17.40 17.40 17.50	25.10 25.20 25.30 25.40 25.50 25.60 25.80 25.90 26.00 26.10	31.60 31.70 31.90 32.00 32.20 32.30 32.50 32.60 32.80 32.90	44.90 45.10 45.40 45.60 45.80 46.10 46.30 46.50 46.80 47.00	53.60 53.90 54.10 54.60 54.60 55.10 55.40 55.60 55.90	69.10 69.40 69.80 70.10 70.40 71.00 71.40 71.70 72.00	86.40 86.80 87.30 87.60 88.00 88.40 88.80 89.30 89.60 90.00	1 301-1 310 1 311-1 320 1 321-1 330 1 331-1 340 1 341-1 350 1 351-1 360 1 361-1 370 1 371-1 380 1 381-1 390 1 391-1 400
Each additional 10 kilo- metres or part there- of ADD	0.05	0.10	0.15	0.20	0.25	0.30	0.40	Each additional 10 kilo- metres or part there- of ADD

REPORT OF THE ROYAL COMMISSION INTO GAMBLING, 1974

(Commissioner Mr. P. R. Adams, Q.C.)

Prices-

Counter Sales—\$3.00
Mailed Local (Plus) \$0.60
Mailed Country (Plus) \$0.80
Eastern States Postage Rate on 2 kg.

REPORT OF THE HONORARY
ROYAL COMMISSION OF
INQUIRY INTO THE
TREATMENT OF ALCOHOL
AND DRUG DEPENDENTS IN
WESTERN AUSTRALIA, 1973.

(Hon. R. J. L. Williams, M. L. C., Chairman.)

Prices-

Counter Sales—\$1.50 Mailed—\$1.90

NOTICE.

Subscriptions are required to commence and terminate with a quarter.

The Government Gazette is published on Friday in each week, unless interfered with by public holidays or other unforeseen circumstances.

SUBSCRIPTIONS.—The subscriptions to the Government Gazette are as follows:—Annual subscriptions, \$12; nine months, \$10; six months, \$7; three months, \$4; single copy (current year), \$0.30; single copy (previous years, up to 10 years), \$0.50; over 10 years, \$0.80.

REPORT OF THE ROYAL COMMISSION "FREMANTLE PRISON" 1973.

(Commissioner, His Honour Robert E. Jones.)
Prices—

Counter Sales—\$1.50 Mailed Local—(plus) 0.55 Mailed Country—(plus) 0.62

Eastern States Postage Rate on 1kg.

Available only from Harbour and Light Department, Crane House, 185 High Street, Fremantle. Phone 35 1211.—

Navigable Waters Regulations, 1958. Regulations for Preventing Collisions at Sea.

Regulations for the Examination of Applicants for Masters, Mates, Coxswain, Engineers, Marine Motor Engine Driver's and Marine Surveyors.

CURRENT RELEASE

REPORT OF THE ROYAL COMMISSION INTO AIRLINE SERVICES IN W.A. 1975

(Commissioner Hon. Sir Reginald R. Sholl) Prices—

Counter Sales—\$5.00

Mailed Local (Plus) \$0.60

Mailed Country (Plus) \$0.80

Eastern States Postage Rate on 2 kg

REPORT OF

THE SPECIAL COMMITTEE ON THE PROPOSAL FOR A WEST-ERN AUSTRALIAN HERITAGE COMMISSION — 1975.

(Chairman-Mr. R. H. Doig)

PRICES-

COUNTER SALES — \$1.50 MAILED AUSTRALIA-WIDE — \$2.00

REPORT OF THE EGG INDUSTRY ENQUIRY OF W. A., 1973.

(Neil D. McDonald Enquirer.)

Prices-

Counter Sales—\$3.50

Mailed Local (plus)—0.60

Mailed Country (plus)—0.70

Eastern States Postage Rate on 2 kg.

THE PILBARA STUDY— REPORT ON THE INDUSTRIAL DEVELOPMENT OF THE PILBARA— JUNE 1974.

(By the Pilbara Study Group Director— E. C. R. Spooner.)

Prices-

Counter Sales—\$9.00 Mailed Local—(plus) \$0.60 Mailed Country—(plus) \$0.80 Eastern States Postage Rate on 2 kg.

Report of an Analytical Study of the proposed Corridor Plan for Perth and possible alternate approach to a regional plan for the Metropolitan area, 4th August 1971, to 31st Jan., 1972 by Paul Ritter

Price-

Counter Sales \$5.00 Mailed Australia Wide (plus) 0.48

NOTICE

STATE ELECTRICITY COMMISSION ACT 1945-1975

- INCREASE IN PRICE -

Act including amendments and current Act Amendment Act (State Energy Commission) No. 25 of 1975.

Prices-

Counter Sales—\$0.70 Mailed (plus)—\$0.35 within Australia.

ACTS AMENDMENT (STATE ENERGY COMMISSION) No. 25 of 1975.

Prices-

Counter Sales—\$0.30 Mailed (plus)—\$0.25 within Australia.

NOTICE

LOCAL GOVERNMENT ACT INDEX

TO "UNIFORM BUILDING BY-LAWS 1974"

Now Available.

Prices-

Counter Sales—\$0.20 Mailed (plus)—\$0.25 U.B.B.L. 1974 (plus Index now priced).

Prices-

Counter Sales—\$2.70

Mailed Local (plus)—\$0.54

Mailed Country (plus)—\$0.72

Eastern States—Postage rate on 1 kg.

THE PARLIAMENT OF WESTERN AUSTRALIA DIGEST 1974

28th PARLIAMENT, 1st SESSION, 1974
(A Synopsis of Legislation)
Price—\$0.40

Mailed-\$0.75

Page
Abattoirs Act
Bulk Handling Act 2428
Chief Secretary's Department 236 Commissioners for Declarations 236 Companies Act 2492-3 Constitution Act 234 Consumer Affairs Act 242 Crown Law Department 2360
Deceased Persons' Estates
Electoral Act
Feeding Stuffs Act 2428 Fertiliser Act 2428 Fisheries Act 2367-9 Forests Act 2351-2 Forfetures 2368 Fremantle Port Authority 2359
Harbour and Light Department 2414 Health Act 2348, 2360-2 Health Department 2348, 2360-4 Municipal Health By-laws 2360-2 Hospitals Act 2362-4
Inquiry Agents Licensing Act
Labour, Department of 2426 Land Act 2347-50 Land Agents Act 2353-4 Lands Department 2347-8, 2349-52, 2369-83, 2415 Licensed Surveyors Act 2383 Local Government Department 2349, 2351, 2378-83, 2416-27
Main Roads 2359, 2414 Marine Collectors Licenses 2348 Marketing of Barley Act 2428 Marketing of Eggs Act 2422 Marketing of Potatoes Act 2422 Medical Department 2362-4 Metric Conversion Act 2384-409, 2422-7 Metropolitan Market Act 2428 Metropolitan Region Planning 241 Metropolitan Water Supply, etc. 2353, 2415 Mines Department 2434-92 Mines Regulation Act 2434 Municipalities 2416-27
Navigable Waters Regulations 2414 Notices of Intention to Resume Land 2414-5 Noxious Weeds Act 2428
Orders in Council
Petroleum Act 2492 Petroleum (Submerged Lands) Act 2492 Plant Diseases Act 2428 Poisons Act 2360 Police Act 2365 Police Department 2364-6 Proclamations 2347-8 Public Service Arbitration Act 2359 Public Service Board 2354-9 Public Works Department 2412-4
Railways 2494-6 Registrar General 2434 Road Traffic Act Regulations 2365-6
Salaries and Allowances Tribunal 2353 Seed Marketing Act 2428 State Housing Act 2374 Street Collections (Regulations) Act 2360
Tender Board 2432-3 Tenders Accepted 2413, 2433, 2434 Tenders for Government Printing 2412, 2432-3, 2434 Tenders Invited 2412, 2432-3, 2434 Town Planning 2384-411 Trustees Act 2493
Vermin Act
Water Boards Act

CONTENTS.