

Government obazette

OF

# WESTERN AUSTRALIA

(Published by Authority at 3.30 p.m.)

No. 33]

PERTH: FRIDAY, 3rd JUNE

[1977

#### Liquor Act Amendment Act, 1976. PROCLAMATION

WESTERN AUSTRALIA, To Wit: WALLACE KYLE, Governor. IL.S.] By His Excellency Air Chief Marshal Sir Wallace Nyle, Knight Grand Cross of the Most Honourable Order of the Bath, Knight Commander of the Royal Victorian Order, Commander of the Most Excellent Order of the British Empire, Companion of the Distinguished Service Order, Distinguished Flying Cross, Knight of Grace of the Most Venerable Order of the Hospital of St. John of Jerusalem, Governor in and over the State of Western Australia and its dependencies in the Commonwealth of Australia.

WHEREAS it is enacted by subsection (3) section 2 of the Liquor Act Amendment Act, 1976, that the provisions of that Act, other than sections 5 and 33, shall come into operation on such date or dates as is or are, respectively, fixed by pro-clamation: Now, therefore, I, the Governor acting with the advice and consent of the Executive Council do hereby fix the 17th day of June, 1977, as the day on which all the provisions of the Liquor Act Amendment Act, 1976, other than-

- (a) paragraph (c) of section 3;
- (b) paragraph (b) of section 4;
- (c) section 5;
- (d) section 11;

(e) paragraph (a) of section 15;
(f) section 33; and
(g) sections 35 to 38 (both inclusive),

shall come into operation.

Given under my hand and the Public Seal of the said State, at Perth, this 25th day of May, 1977.

> By His Excellency's Command, D. H. O'NEIL,

Chief Secretary.

GOD SAVE THE QUEEN ! ! !

# Superannuation and Family Benefits Act, Amendment Act, 1976.

#### PROCLAMATION

By His Excellency Air Chief Marshal Sir Wallace Kyle, Knight Grand Cross of the Most Honourable Order of the Bath, Knight Commander of the Royal Victorian Order, Commander of the Most Excellent Order of the British Empire, Companion of the Distinguished Service Order, Distinguished Flying Cross, Knight of Grace of the Most Venerable Order of the Hospital of St. John of Jerusalem, Governor in and over the State of Western Australia and its dependencies in the Commonwealth of Australia. WESTERN AUSTRALIA, To Wit: WALLACE KYLE, Governor [L.S.]

WHEREAS it is enacted by subsection (2) of section 2 of the Superannuation and Family Benefits Act Amendment Act, 1976, that the provisions of that Act therein specified shall come into operation on such date or dates as is or are, respectively, fixed by proclamation: Now, therefore, I, the Governor, acting with the advice and consent of the Executive Council, do hereby fix the date on which this proclamation is published in the Government Gazette as the date on which the provisions, therein specified in subsection (2) of section 2 of the Superannuation and Family Benefits Act Amendment Act, 1976, shall come into operation.

Given under my hand and the Public Seal of the said State, at Perth, this 25th day of May, 1977.

By His Excellency's Command,

CHARLES COURT.

Treasurer.

GOD SAVE THE QUEEN ! ! !

### Supreme Court Act, 1935-1976. Juries Act, 1957-1976.

#### PROCLAMATION

WESTERN AUSTRALIA, To Wit: WALLACE KYLE, Governor. IL.S.J By His Excellency Air Chief Marshai Sir Wallace Governor. IL.S.J By His Excellency Air Chief Marshai Sir Wallace Order of the Bath, Knight Commander of the Royal Victorian Order, Commander of the Most Excellent Order of the British Empire, Companion of the Distinguished Service Order, Distinguished Flying Cross, Knight of Grace of the Most Venerable Order of the Hospital of St. John of Jerusalem, Governor in and cver the State of Western Australia and its dependencies in the Commonwealth of Australia.

WHEREAS by a proclamation published in the Government Gazette on the 22nd October, 1976, the place known as Wyndham was declared a circuit town and the jury district for the circuit court of that circuit town was determined and declared to be the jury district as specified in column two of the Second Schedule of that proclamation opposite and corresponding to that circuit mation opposite and corresponding to that circuit town: Now, therefore, I, the Governor, acting with the advice and consent of the Executive Council and acting pursuant to the provisions of section 46 of the Supreme Court Act, 1935-1976 and section 12 of the Juries Act, 1957-1976, do hereby-

- (a) cancel Wyndham as a circuit town; and
- (b) abolish the Wyndham Jury District as determined and declared in the abovementioned proclamation.
- Given under my hand and the Public Seal of the said State, at Perth, this 25th day of May, 1977.

By His Excellency's Command,

IAN MEDCALF, Attorney General.

GOD SAVE THE QUEEN ! ! !

# Local Courts Act, 1904-1976. PROCLAMATION

WESTERN AUSTRALIA, To Wit: WALLACE KYLE, Governor. LL.S.J By His Excellency Air Chief Marshal Sir Wallace rowernor. LL.S.J By His Excellency Air Chief Marshal Sir Wallace Order of the Bath, Knight Commander of the Royal Victorian Order, Commander of the Most Excellent Order of the British Empire, Companion of the Distinguished Service Order, Distinguished Flying Cross, Knight of Grace of the Most Venerable Order of the Hospital of St. John of Jerusalem, Governor in and over the State of Western Australia and its dependencies in the Commonwealth of Australia.

WHEREAS it is enacted (inter alia) by section 5 of the Local Courts Act, 1904-1976, that the Gov-ernor may, by proclamation, order that courts to be called Local Courts shall be held in such places as he thinks fit; and whereas it is further enacted (inter alia) by continue 10 of the Act that the Court *(inter alia)* by section 10 of the Act that the Court shall be held in the place appointed by the Gov-ernor once at least in such period of time as the Governor directs by proclamation: Now, therefore, I, the Governor acting with the advice and con-sent of the Executive Council and in exercise of the powers conferred upon me, by the Act, do hereby order that a Local Court shall be held at Kununurra and further I direct that such Court shall be held once at least in each period of three months after the 13th June, 1977.

Given under my hand and the Public Seal of the said State, at Perth, this 25th day of May, 1977.

By His Excellency's Command,

IAN MEDCALF, Attorney General.

GOD SAVE THE QUEEN 1 1 1

### Land Act, 1933-1972. PROCLAMATION

WESTERN AUSTRALIA, By His Excellency Air Chief Marshal Sir Wallace To Wit: WALLACE KYLE, Governor. IL.S.J UL.S.J WALLACE KYLE, Governor. Corder of the Bath, Knight Commander of the Royal Victorian Order, Commander of the Most Excellent Order of the British Empire, Companion of the Distinguished Service Order, Distinguished Flying Cross, Knight of Grace of the Most Venerable Order of the Hospital of St. John of Jerusalem, Governor in and over the State of Western Australia and its dependencies in the Commonwealth of Australia.

File No. 1452/70.

WHEREAS by section 31 of the Land Act, 1933-1972, the Governor may by Proclamation and subject to such conditions as may be expressed therein, classify as of Class A any lands of the Crown reserved to Her Majesty for any of the pur-Crown reserved to her majesty for any of the pur-poses specified in the said section; and whereas it is deemed expedient that the addition to Class "A" Reserve No. 31809 for the purpose of "Badgin-garra National Park" as described hereunder, should be classified as of Class A: Now, therefore, I, the Governor with the advice of Executive Council do by this my Proclamation classify as of Class A the lands described hereunder Class A the lands described hereunder.

Given under my hand and the Public Seal of Western Australia, at Perth, this 25th day of May, 1977.

By His Excellency's Command,

JUNE CRAIG, Minister for Lands.

GOD SAVE THE QUEEN ! ! !

#### Schedule.

Melbourne Locations 3808 and 3843 containing a total area of 2835.7720 hectares. (Plan Wongonderrah 1:50 000.)

#### Land Act, 1933-1972. PROCLAMATION

# (Resumption)

WESTERN AUSTRALIA, To Wit: WALLACE KYLE, Governor. IL.S.J Busine State S

#### Corres. 3609/64.

WHEREAS by a Proclamation dated 13th day of April, 1977, that portion of the land comprised in Pastoral Lease 3114/1056 described in the first In Pastoral Lease 3114/1056 described in the first schedule hereto was in exercise of the power con-ferred by section 109 of the Land Act, 1933-1972, resumed for the purpose of "Addition to National Park Reserve No. "B" 32853"; and whereas it is desirable that the portion of land comprised in the said lease described in the second schedule hereto abculd heretoward for the second schedule hereto should be resumed for the said purpose in lieu of the land described in the first schedule: Now, therefore, I, the Governor as aforesaid, with the advice and consent of the Executive Council, do hereby revoke the recited Proclamation of the 13th day of April, 1977, and do by this my Pro-clamation, resume that portion of the said Pastoral Lease 3114/1056, which is described in the second schedule hereto for the purpose aforesaid.

Given under my hand and the Public Seal of the said State at Perth this 25th day of May, 1977.

By His Excellency's Command,

JUNE CRAIG, Minister for Lands.

GOD SAVE THE QUEEN ! ! !

#### The First Schedule.

All that portion of land as comprised in Doongan Location 6 and as shown on Lands and Surveys Reserve Plan 84 containing an area of about 12.5620 hectares. (Plan Londonderry & Drysdale 1:250 000.)

#### The Second Schedule.

All that portion of land as comprised in Doongan Location 6 and as shown on Lands and Surveys Reserve Plan 84 containing an area of about 12 562 hectares.

(Public Plan Londonderry & Drysdale 1:250 000.)

#### Land Act, 1933-1972. PROCLAMATION (Resumption)

WESTERN AUSTRALIA, By His Excellency Air Chief Marshal Sir Wallace To Wit: WALLACE KYLE, Governor. LL.S.J Order of the Bath, Knight Commander of the Scellent Order of the British Empire, Companion of the Distinguished Service Order, Distinguished Flying Cross, Knight of Grace of the Most Venerable Order of the Hospital of St. John of Jerusalem, Governor in and over the State of Western Australia and its dependencies in the Commonwealth of Australia.

File No. 2939/64, V.2.

WHEREAS by section 109 of the Land Act, 1933-1972, the Governor may resume, for any purpose as in the public interest he may think fit, any portion of land held as a Pastoral Lease; and whereas it is deemed expedient that the portion of Pastoral Lease described in the schedule hereto should be be resumed for "Agricultural and Horticultural Purposes": Now, therefore, I, the Governor with the advice and consent of the Executive Council do by this my proclamation resume portion of Pastoral Lease No. 3114/499 Crown Lease No. 199/1936 for the purpose aforesaid.

Given under my hand and the Public Seal of Western Australia, at Perth, this 25th day of May, 1977.

> By His Excellency's Command, JUNE CRAIG, Minister for Lands.

# GOD SAVE THE QUEEN ! ! !

#### Schedule.

All that portion of land bounded by lines start-ing at a point situate 214 degrees 9 minutes, 7015.69 metres, 195 degrees 23 minutes, 2866.37 metres, 259 degrees 50 minutes 10968.17 metres, 259 degrees 49 minutes, 1696.5 metres, 259 degrees 47 minutes, 2171.63 metres and 0 degrees 0 minutes, 254.03 metres from Trigonometrical Station Gap. 47 minutes, 2171.63 metres and 0 degrees 0 minutes, 254.03 metres from Trigonometrical Station Gan-theaume (R141) and extending 0 degrees 0 minutes, 1500 metres; thence 90 degrees 0 minutes, 1 700 metres; thence 180 degrees 0 minutes, 1 193.56 metres and thence 259 degrees 47 minutes, 1 727.3 metres to the starting point as shown surveyed on Lands and Surveys Original Plan 13885, con-taining an area of 228.9464 hectares. (Plans Broome 1:250 000; Broome Regional.)

#### Dog Act, 1976. PROCLAMATION

WESTERN AUSTRALIA, To Wit: WALLACE KYLE, Governor. IL.S.J By His Excellency Air Chief Marshal Sir Wallace Ykyle, Knight Grand Cross of the Most Honourable Order of the Bath, Knight Commander of the Royal Victorian Order, Commander of the Most Excellent Order of the British Empire, Companion of the Distinguished Service Order, Distinguished Flying Cross, Knight of Grace of the Most Venerable Order of the Hospital of St. John of Jerusalem, Governor in and over the State of Western Australia and its dependencies in the Commonwealth of Australia.

L.G. 53/76.

WHEREAS it is enacted by section 2 of the Dog Act, 1976 the Governor may, by proclamation, fix a date for the coming into operation of any provision of that Act, on a date other than the date

fixed in relation to the provisions of that Act generally: Now, therefore I, the Governor, acting with the advice and consent of the Executive Council do hereby fix the 1st day of July, 1977, as the date when the provisions of section 21 of the Dog Act, 1976 shall come into operation. Given under my hand and the Public Seal of

the said State this 25th day of May, 1977.

# By His Excellency's Command,

E. C. RUSHTON, Minister for Local Government.

GOD SAVE THE QUEEN ! ! !

Cemeteries Act, 1897-1972.

Shire of Roebourne.

Cossack Public Cemetery.

#### PROCLAMATION.

WESTERN AUSTRALIA, By His Excellency Air Chief Marshal Sir Wallace To Wit: WALLACE KYLE, Governor. IL.S.] Order of the Bath, Knight Commander of the Novernor. Chief Marshal Sir Wallace fixige, Knight Grand Cross of the Most Honourable Order of the Bath, Knight Commander of the Sevellent Order of the British Empire, Companion of the Distinguished Service Order, Distinguished Flying Cross, Knight of Grace of the Most Venerable Order of the Hospital of St. John of Jerusalem, Governor in and over the State of Western Australia and its dependencies in the Commonwealth of Australia.

LG. 66/61.

WHEREAS by the provisions of the Cemeteries Act, 1897-1972, the Governor is empowered, by Proclamation in the Government Gazette, to declare any public cemetery to be closed for burials: Now, therefore I, the Governor with the advice and consent of the Executive Council, do by this Proclamation declare that Reserves 6625 and 6626 at Cossack and being a public cemetery shall be closed for burials.

Given under my hand and the Public Seal of the said State, at Perth this 25th day of May, 1977.

> By His Excellency's Command, E. C. RUSHTON, Minister for Local Government. GOD SAVE THE QUEEN ! ! !

AT a Meeting of the Executive Council held in the Executive Council Chamber, at Perth, this 25th day of May, 1977, the following Orders in Council were authorised to be issued:—

#### Securities Industry Act. 1975.

#### ORDER IN COUNCIL.

WHEREAS it is provided by section 133 (6) that the Governor may by Order in Council exempt any member of a stock exchange from compliance with all or any of the provisions of sections 59 and 60 of the Securities Industry Act, 1975, subject to such terms and conditions as are specified in the Order; and whereas it is further provided by section 133 (6) of that Act that the Governor may by like Order in Council vary or revoke any Order in Council made under that subsection; and whereas by virtue of an Order in Council published in the Government Gazette on the 5th of March, 1976 and varied by Orders in Council published on the 25th June, 1976 and 24th of December, 1976 each member for the time being of The Stock Exchange of Perth Limited is exempted from compliance with subsection (2) of section 59 of that Act on certain conditions specified in the firstmentioned Order and that exemption shall, unless sooner revoked, expire on the 30th of June, 1977: Now, therefore, His Excellency the Governor, acting by and with the advice and consent of the Executive Council and in exercise of the powers aforesaid, doth hereby order that the Order in Council published in the Government Gazette on the 5th of March, 1976 and varied by the Orders in Council published on the 25th of June, 1976 and 24th of

[3 June, 1977.

December, 1976 be further varied so that the exemption granted thereby shall, unless sooner revoked, expire on the 31st of March, 1978.

R. D. DAVIES,

# Clerk of the Council.

#### Land Act, 1933-1972. ORDERS IN COUNCIL.

WHEREAS by section 33 of the Land Act, 1933-1972, it is made lawful for the Governor to direct that any Reserve shall vest in and be held by any person or persons to be named in the order in trust for the like or other public purposes to be specified in such order; and whereas it is deemed expedient, as follows:—

File No. 2339/34.—That Reserve No. 21367 should vest in and be held by the Minister of Water Supply, Sewerage and Drainage in trust for the purpose of "Water".

File No. 2398/35.—That Reserve No. 21601 should vest in and be held by the Minister of Water Supply, Sewerage and Drainage in trust for the purpose of "Water".

File No. 1290/60.—That Reserve No. 25914 should vest in and be held by the Town of Canning in trust for the purpose of "Public Recreation".

File No. 3705/62.—That Reserve No. 27041 should vest in and be held by the Town of Canning in trust for the purpose of "Public Recreation".

File No. 3540/65.—That Reserve No. 28294 should vest in and be held by the Town of Canning in trust for the purpose of "Public Recreation".

File No. 3588/65.—That Reserve No. 28726 should vest in and be held by the Town of Canning in trust for the purpose of "Public Recreation".

File No. 1954/67.—That Reserve No. 31326 should vest in and be held by the Town of Canning in trust for the purpose of "Public Recreation".

File No. 1998/70.—That Reserve No. 32003 should vest in and be held by the Town of Canning in trust for the purpose of "Public Recreation".

File No. 1894/68.—That Reserve No. 32117 should vest in and be held by the Town of Canning in trust for the purpose of "Public Recreation".

File No. 1226/70.—That Reserve No. 32161 should vest in and be held by the Town of Canning in trust for the purpose of "Public Recreation".

File No. 862/71.—That Reserve No. 32232 should vest in and be held by the Town of Canning in trust for the purpose of "Public Recreation.

File No. 1571/71.—That Reserve No. 32502 should vest in and be held by the Town of Canning in trust for the purpose of "Public Recreation".

File No. 3640/71.—That Reserve No. 32580 should vest in and be held by the Town of Canning in trust for the purpose of "Public Recreation".

File No. 2391/72.—That Reserve No. 32705 should vest in and be held by the Town of Canning in trust for the purpose of "Public Recreation".

File No. 3992/74.—That Reserve No. 34278 should vest in and be held by the Commissioner of Main Roads in trust for the purpose of "Storage Depot (M.R.D.)".

File No. 2493/76.—That Reserve No. 34480 should vest in and be held by the Shire of Swan in trust for the purpose of "Public Recreation".

File No. 1113/77.—That Reserve No. 34658 should vest in and be held by the Shire of Augusta-Margaret River in trust for the purpose of "Park".

File No. 1362/75.—That Reserve No. 34659 should vest in and be held by The Agriculture Protection Board of Western Australia in trust for the purpose of "Use and Requirements of the Agriculture Protection Board.

File No. 3353/75.—That Reserve No. 34690 should vest in and be held by The State Housing Commission in trust for the purpose of "Sewerage Treatment Works Site". Now, therefore, His Excellency the Governor, by and with the advice and consent of the Executive Council, does hereby direct that the beforementioned Reserves shall vest in and be held by the abovementioned bodies in trust for the purposes aforesaid, subject nevertheless to the powers reserved to him by section 37 of the said Act.

> R. D. DAVIES, Clerk of the Council.

# Land Act, 1933-1972. ORDER IN COUNCIL.

#### File No. 2093/66.

WHEREAS by section 33 of the Land Act, 1933-1972, it is made lawful for the Governor to direct that any Reserve shall vest in and be held by any person or persons to be named in the Order, in trust for any of the purposes set forth in section 29 of the said Act, or for the like or other public purposes to be specified in such Order and with power of leasing; and whereas it is deemed expedient that Reserve No. 28032 should vest in and be held by the Town of Bunbury, in trust for the purpose of "Caravan Park, Camping, Beach Resort, Recreation and Aquatic Sports": Now, therefore, His Excellency the Governor, by and with the advice and consent of the Executive Council, does hereby direct that the beforementioned Reserve shall vest in and be held by the Town of Bunbury, in trust for "Caravan Park, Camping, Beach Resort, Recreation and Aquatic Sports", with power to the said Town of Bunbury, subject to the approval in writing of the Minister for Lands to each and every lease or assignment of lease being first obtained, to lease the whole or any portion thereof for any term not exceeding 21 years from the date of the lease, subject nevertheless to the powers reserved to me by section 37 of the said Act; provided that no such lease or assignment of lease shall be valid or operative until the approval of the Minister for Lands, or an officer authorised in that behalf by the Minister, has been endorsed on the Lease Instrument, or Deed of Assignment, as the case may be.

(The previous Order in Council dated March 8, 1966, is hereby superseded.)

R. D. DAVIES, Clerk of the Council.

# Land Act, 1933-1972. ORDER IN COUNCIL.

#### Corres. No. 475/59, V.2.

WHEREAS by section 33 of the Land Act, 1933-1972, it is *inter alia*, made lawful for the Governor by Order in Council, to direct that any land reserved pursuant to the provisions of this Act shall be leased for the purpose for which the land is reserved as aforesaid, by Instrument of Lease in accordance with the form in the Fourth Schedule of the Act to any person (as defined in the said Section); and whereas it is deemed expedient that Reserve No. 27297 (Bunbury Lots 441 and 573) shall be leased for a term of twenty-one years to the Koombana Bay Sailing Club (Inc.) to be held in trust for the purpose of "Use and Requirements of the Koombana Bay Sailing Club (Inc.) and Free Public Pedestrian Access": Now, therefore, His Excellency the Governor by and with the advice and consent of the Executive Council doth hereby direct that the abovementioned reserve shall be leased to the aforesaid body for the aforesaid purpose for a term of twenty-one years at a Peppercorn rental subject to the following conditions:---

(a) The lease shall be determined if at any time the Club relinquishes possession of Reserve 27296 (Bunbury Lots 440 and 558) or fails to use either Reserve for their respective purposes.

- (b) Pedestrian public shall have the right of free access to and over the whole of Lots 441 and 558 at all times.
- (c) The Club shall keep the foreshore clean and clear of rubbish and debris.
- (d) The State Energy Commission of Western Australia shall have the right to construct an oil pipe line along the foreshore frontage of Koombana Bay conditionally on such pipe line being sunk below the natural surface and being constructed in a manner and in a position which will in no way detract from the usefulness of this area for the purpose for which it is reserved, or interfere in any way with existing improvements and subject to the condition that the said Commission firstly conclusively satisfies the Minister for Lands and the oil pipe line cannot be satisfactorily located within the boundaries of the Commission's Railway Reserve and that it must be located along the foreshore.

R. D. DAVIES, Clerk of the Council.

# Land Act, 1933-1972. ORDER IN COUNCIL,

#### Corres, No. 475/59, V.2.

WHEREAS by section 33 of the Land Act, 1933-1972, it is inter alia, made lawful for the Governor by Order in Council, to direct that any land reserved pursuant to the provisions of this Act shall be granted in fee simple to any person (as defined in the said Section) subject to the condition that the person shall not lease or mortgage the whole or any part of the land without the consent of the Governor and subject to such other conditions and limitations as the Governor shall deem necessary to ensure that the land is used for the purpose for which the land is reserved as aforesaid; and whereas it is deemed expedient that Reserve No. 27296 (Bunbury Lots 440 and 558) should, subject as aforesaid be granted in fee simple to the Koombana Bay Sailing Club (Inc.) to be held in trust for the purpose of a "Site for a Yacht Club and Club Premises": Now, therefore, His Excellency the Governor by and with the advice and consent of the Executive Council doth hereby direct that the beforementioned reserve shall be granted in fee simple to the aforesaid body, to be held in trust for the aforesaid purpose, subject to the conditions that the land shall not be leased or mortgaged in whole or in part without the con-sent of the Governor and that The State Energy Commission of Western Australia shall have the right to construct an oil pipe line along the fore-shore frontage of Koombana Bay conditionally on such pipe line being sunk below the natural sur-face and being constructed in a manner and in a position which will in no way detract from the usefulness of this area for the purpose for which it is reserved, or interfere in any way with exist-ing improvements and subject to the condition that the said Commission firstly conclusively satisfies the Minister for Lands that the oll pipe line cannot be satisfactorily located within the boun-daries of the Commission's Railway Reserve and that is must be located along the foreshore.

> R. D. DAVIES, Clerk of the Council.

#### Forests Act, 1918. ORDER IN COUNCIL

#### Forests File 233/69; Lands File 2441/28.

WHEREAS by the Forests Act, 1918, it is provided that the Governor may by Order in Council dedicate any Crown lands as State Forests within the meaning and for the purpose of that Act: Now, therefore, His Excellency the Governor with the advice and consent of the Executive Council doth hereby dedicate the area described in the schedule hereto as an addition to State Forest No. 27 within the meaning and for the purposes of the said Act.

> R. D. DAVIES, Clerk of the Council.

#### Schedule.

All that portion of road closed by deviation by notice which appeared in the *Government Gazette* dated 5th March, 1976 containing an area of  $4\,153$  square metres. (Public Plan 411D/40.)

#### Forests Act, 1918. ORDER IN COUNCIL.

#### Forests File 372/73; Lands File 846/51.

WHEREAS by the Forests Act, 1918, it is provided that the Governor may by Order in Council dedicate any Crown lands as State Forests within the meaning and for the purpose of that Act: Now, therefore, His Excellency the Governor with the advice and consent of the Executive Council doth hereby dedicate the area described in the schedule hereto as addition to State Forest No. 58 within the meaning and for the purposes of the said Act.

> R. D. DAVIES, Clerk of the Council.

# Schedule.

#### SCHEDULE "A".

All that portion of land bounded by lines starting at the northwestern corner of Nelson Location State Forest Number 58, and extending southerly about 577 metres along the western boundary of that location to the centre line of Barlee Brook; thence generally southwesterly downward along that centre line to a southeastern boundary of late Location 7254, as shown surveyed on Original Plan Bridgetown 537; thence generally southwesterly along boundaries of that location to its southern-most southeastern corner; thence southeasterly along the prolongation southeasterly of the southernmost southwestern boundary of the last mentioned late Location to the prolongation north-easterly of the southeastern boundary of late Location 7250; thence southwesterly to and along that boundary and the southeastern boundaries of late Locations 7248, 7247 and 7246 and onwards to and along that southeastern boundary of late Location 7245 to the northeastern corner of late Location 6981, as shown surveyed on Original Plan Bridgetown 503; thence southeasterly along the northeastern boundaries of that late location and late Location 6980 to the northern corner of late Location 6979; thence southeasterly along the northeastern boundary of that late Location and late Locations 6978 to 6972 inclusive, as shown surveyed on Original Plan Bridgetown 502, to the northern corner of late Location 6971; thence southeasterly, southerly, generally generally westerly, again generally southerly and northwesterly along boundaries of that late location to an eastern side of Preumonia Road; thence northerly, northwesterly, generally westerly and generally north-westerly along sides of that road to the prolongation northeasterly of the northwestern side of Jangardup Road; thence southwesterly to and generally southwesterly along sides of that road to the easternmost northeastern corner of Location 12900; thence westerly and northerly along boundaries of that location and onwards to a northwestern side of Black Point Road; thence generally southwesterly along sides of that road to the northeastern corner of Location 12893 (Reserve 30625); thence westerly along the northern boundary of that location to the easternmost northeastern corner of Location 12890; thence westerly and northerly along boundaries of that location and onwards to the southeastern corner of Location 12889; thence northerly, westerly and northwesterly along boundaries of that location to the easternmost corner of Sussex Location 4449; thence northwesterly and westerly along boundaries of that location to the easternmost southeastern corner of Location 4443; thence northerly along the easternmost boundary of that location to its northeastern corner, a point on a present southern boundary of State Forest Number 58 and thence easterly, northerly, again easterly, southerly and again easterly along boundaries of that State forest to the starting point.

#### SCHEDULE "B".

All that portion of land bounded by lines starting from the easternmost northeastern corner of Nelson Location 12896 and extending southwesterly, southerly, westerly and northerly along boundaries of that location to the southeastern corner of Location 12895; thence generally northeasterly along boundaries of that location and onwards to and along the southeastern boundary of Location 12894 to the southeastern corner of Location 12900; thence northeasterly along the southeastern boundary of that location to a northwestern side of Jangardup Road and thence generally southwesterly along sides of that road to the starting point.

Total Area: 17 250 hectares excluding roads.

The areas of Reserve Nos. 15975 and 15976 are hereby reduced.

(Lands and Surveys Public Plans 439D/40, 442A/40, 440/80 and 441/80.)

# Forests Act, 1918-1976. ORDER IN COUNCIL.

#### F.D. 426/74; L. and S. 656/75.

WHEREAS by the Forests Act, 1918-1976, it is provided that a dedication under the said Act of Crown Land as a State Forest may be revoked in whole or in part in the following manner:—

- (a) the Governor shall cause to be laid on the Table of each House of Parliament a proposal for such revocation;
- (b) after such proposal has been laid before Parliament the Governor, on a resolution being passed by both Houses that such proposal be carried out, shall by Order in Council revoke such dedication;

and whereas His Excellency the Governor did cause to be laid on the Table of each House of Parliament, his proposal dated the sixth day of October, 1976, for the revocation in part of the dedication of Crown Lands as State Forest; and whereas after such proposal had been laid before Parliament a resolution was passed by both Houses that such proposal should be carried out: Now, therefore, His Excellency the Governor with the advice and consent of the Executive Council doth hereby revoke in part the dedication of Crown Land as State Forest No. 28 described in the schedule hereto.

# R. D. DAVIES,

# Clerk of the Council.

#### Schedule.

State Forest No. 28—Wellington Location 5218 together with the road shown coloured mid brown on Lands and Surveys Diagram 82216 containing an area of 47.6300 hectares. (Public Plan 414A/40.)

### Country Towns Sewerage Act, 1948-1976. Bunbury Sewerage.

Reticulation Area No. 23A and No. 16 Pumping Station and Rising Main.

#### ORDER IN COUNCIL.

#### P.W.W.S. 1464/79.

WHEREAS by the Country Towns Sewerage Act, 1948-1976, it is provided that before undertaking the construction of sewerage works the Minister shall submit plans, descriptions, books of reference and estimates of the proposed works to the Governor for approval; and that if they are approved the Governor may forthwith by Order in Council empower the Minister to undertake the construction of the proposed works: Now, therefore, His Excellency the Governor with the advice of the Executive Council doth hereby approve of the plans, descriptions, books of reference and estimates marked on plan P.W.D., W.A. 50070-1-1 for the construction of the Bunbury Sewerage Reticulation Area No. 23A and No. 16 Pumping Station and Rising Main which was duly submitted for approval and hereby empowers the Minister to undertake the construction of the said works.

> R. D. DAVIES, Clerk of the Council.

Country Towns Sewerage Act, 1948-1976. Derby Sewerage Area.

#### ORDER IN COUNCIL.

P.W.W.S. 253/66.

WHEREAS by section 4 of the Country Towns Sewerage Act, 1948-1976, the Governor may by Order in Council constitute any part or parts of the State outside the boundaries of the Metropolitan Water, Sewerage and Drainage Area as constituted and defined by the Act No. 43 of 1909 (as amended) from time to time) as a Sewerage Area: Now, therefore, His Excellency the Governor with the advice and consent of the Executive Council hereby constitutes that part of the State defined in the schedule hereunder as a Sewerage Area and assign the name of Derby Sewerage Area thereto.

> R. D. DAVIES, Clerk of the Council.

#### Schedule.

All that portion of land comprised within a circle having a radius of 5 000 metres, with its centre situate at the intersection of the centre lines of Loch and Nevill Streets, Derby Townsite, as shown bordered green on plan P.W.D., W.A. 43206-1-1.

Metropolitan Water Supply, Sewerage, and

#### Drainage Act, 1909-1976.

Metropolitan Main Drainage.

#### ORDER IN COUNCIL.

M.W.B. 487044/76.

WHEREAS by the Metropolitan Water Supply, Sewerage, and Drainage Act, 1909-1976, it is provided that, subject to the provisions of the Act, the Metropolitan Water Supply, Sewerage and Drainage Board shall, with the approval of the Governor, have power to construct provide and extend Water Works, Sewerage Works and Metropolitan Main Drainage Works; and whereas the preliminary requirements of the said Act have been complied with and plans sections and estimates in respect of the works hereinafter mentioned have been submitted to and approved by the Governor in Council: Now, therefore, His Excellency the Governor by and with the advice and consent of the Executive Council, does hereby empower the Metropolitan Water Supply, Sewerage and Drainage Board to undertake the construction of the following works under the said Act, namely:—

### Blackadder Creek Main Drain.

Improvements to Portion of Woodbridge Creek— Swan View.

Works comprise—the improvement by deepening, widening, piping and relocating as required, that portion of Woodbridge Creek between the Standard Gauge Railway and Myles Road. Works include the reconnection of the existing lateral drains. Total length of improvements is approximately 600 metres, of which 520 metres is to be piped with 1 650 mm and 1 500 mm diameter reinforced concrete pipes. Works as shown on plan M.W.B. 14361 are to be complete with all apparatus and things connected therewith and may be carried out by contractors working under instructions from Consulting Engineers working in conjunction with this Board.

This Order in Council shall take effect from the 3rd day of June, 1977.

R. D. DAVIES, Clerk of the Executive Council.

Metropolitan Water Supply, Sewerage, and Drainage Act, 1909-1976.

Metropolitan Water Supply.

ORDER IN COUNCIL.

#### M.W.B. 813681/77.

WHEREAS by the Metropolitan Water Supply, Sewerage, and Drainage Act, 1909-1976, it is provided that, subject to the provisions of the Act, the Metropolitan Water Supply, Sewerage and Drainage Board shall, with the approval of the Governor, have power to construct provide and extend Water Works, Sewerage Works and Metropolitan Main Drainage Works; and whereas the preliminary requirements of the said Act have been complied with and plans sections and estimates in respect of the works hereinafter mentioned have been submitted to and approved by the Governor in Council: Now, therefore, His Excellency the Governor by and with the advice and consent of the Executive Council, does hereby empower the Metropolitan Water Supply, Sewerage and Drainage Board to undertake the construction of the following works under the said Act, namely:—

Shire of Wanneroo.

#### 760 mm North West Gravity Outlet Main from Whitfords Reservoir.

The construction of a seven hundred and sixty millimetre diameter water main approximately two thousand eight hundred and thirty metres in length complete with valves and all other necessary apparatus, and shown on plan M.W.B. 14458. This Order in Council shall take effect from the 3rd day of June, 1977.

> R. D. DAVIES, Clerk of the Executive Council.

Metropolitan Water Supply, Sewerage, and Drainage Act, 1909-1976.

# Metropolitan Water Supply. ORDER IN COUNCIL.

#### ORDER IN COUNC.

M.W.B. 815033/77.

WHEREAS by the Metropolitan Water Supply, Sewerage, and Drainage Act, 1909-1976, it is provided that, subject to the provisions of the Act, the Metropolitan Water Supply, Sewerage and Drainage Board shall, with the approval of the Governor, have power to construct provide and extend Water Works, Sewerage Works and Metropolitan Main Drainage Works; and whereas the preliminary requirements of the said Act have been complied with and plans, sections and estimates in respect of the works hereinafter mentioned have been submitted to and approved by the Governor in Council: Now, therefore, His Excellency the Governor by and with the advice and consent of the Executive Council, does hereby empower the Metropolitan Water Supply, Sewerage and Drainage Board to undertake the construction of the following works under the said Act, namely:—

#### Shire of Rockingham.

610 mm Water Main-Rae Road-Safety Bay.

The construction of a six hundred and ten millimetre diameter water main approximately three thousand six hundred metres in length complete with valves and all other necessary apparatus, as shown on plan M.W.B. 14467.

This Order in Council shall take effect from the 3rd day of June, 1977.

R. D. DAVIES, Clerk of the Executive Council.

# Local Government Act, 1960-1976. ORDER IN COUNCIL.

MG-4-2.

WHEREAS it is enacted by section 12 of the Local Government Act, 1960-1976, that the Governor may by Order (*inter alia*) alter and adjust the boundaries of adjoining districts and sever from a district a portion of the district and annex the portion to another district which the portion adjoins; and whereas a petition bearing the common seals of the Shire of Swan, the Shire of Kalamunda and the Shire of Mundaring praying for the alteration and adjustment of the boundaries of those districts by the severance of portions of the district of the Shire of Swan and Shire of Kalamunda and the annexation of those portions to the district of the Shire of Mundaring which those portions adjoin has been effectively presented to His Excellency the Governor. Now, therefore, His Excellency the Governor, acting with the advice and consent of the Executive Council and under the provisions of section 12 of the Local Government Act, 1960-1976, doth hereby alter and adjust the boundaries of the Shire of Swan, the Shire of Kalamunda and the Shire of Mundaring by—

(a) severing-

- (i) the portion of the district of the Shire of Swan described in Part A of the Schedule to this Order; and
- (ii) the portion of the district of the Shire of Kalamunda described in Part B of the Schedule to this Order; and
- (b) annexing the portions so severed to the district of the Shire of Mundaring.

R. D. DAVIES, Clerk of the Council.

# Schedule. Part A.

TRANSFER OF TERRITORY FROM THE SHIRE OF SWAN TO THE SHIRE OF MUNDARING.

All that portion of land bounded by lines starting from the intersection of the left bank of the Helena River with a northwestern side of Ridge Hill Road, a point on a present southwestern boundary of the Shire of Mundaring and extending generally southwesterly along sides of that road to the easternmost corner of Swan Location 6726; thence generally northwesterly and generally southwesterly along boundaries of the location and generally northwesterly along northeastern boundaries of Location 7894 and western sides of Helena Valley Road to the southern boundary of Location 16; thence westerly along that boundary to an eastern boundary of portion of Bellevue-Mt. Helena Discontinued Railway, as shown on Land Titles Office Plan 7598 (1); thence northerly, southwesterly and westerly along boundaries of that portion of discontinued railway to an eastern side of Midland Road; thence northerly along that side to a southwestern corner of portion of the Bellevue-Mt. Helena Discontinued Railway as shown on Land Titles Office Diagram 5489; thence easterly and northerly along boundaries of that discontinued railway to the left bank of the Helena River, a present southwestern corner of the Shire of Mundaring and thence generally southeasterly along boundaries of that shire to the starting point. Area: about 354.709 0 hectares.

(Lands and Surveys Public Plans Perth 2000 BG34/22-29, Perth 2000 BG34/22-30, Perth 2000 BG34/23-27, Perth 2000 BG34/23-28, Perth 2000 BG34/23-29, Perth 2000 BG34/24-27, Perth 2000 BG34/24-28.)

#### Part B.

#### TRANSFER OF TERRITORY FROM THE SHIRE OF KALAMUNDA TO THE SHIRE OF MUNDARING

All that portion of land bounded by lines starting from the intersection of the left bank of the Helena River with a northwestern side of Ridge Hill Road, a point on a present southwestern boundary of the Shire of Mundaring and extending generally southwesterly along sides of that road to the prolongation westerly of the southernmost southern boundary of Land Titles Office Lot 250 of Helena Location 20a as shown on Land Titles Office Plan 4633 (2); thence easterly to and easterly, northerly and again easterly along boundaries of that lot to the westernmost corner of Lot 252 as shown on Land Titles Office Plan 4634 (1); thence easterly, southeasterly and northeasterly along boundaries of that lot to a southwestern side of Helena Valley Road; thence southeasterly, easterly and northeasterly along sides of that road and onwards to the left bank of the Helena River, a point on a present southwestern boundary of the Shire of Mundaring and thence generally northwesterly along boundaries of that Shire to the starting point. Area. about 68.193 5 hectares. (Lands and Surveys Public Plans Perth 2000 24.28, Perth 2000 24.27, Perth 2000 25.28, Perth 2000 25.27.)

> R. D. DAVIES, Clerk of the Council.

Local Government Act, 1960-1976. Shire of Kojonup. Description of Boundaries. ORDER IN COUNCIL.

LG. KO-4-2.

WHEREAS it is provided in paragraph (i) of subsection (2) of Section (12) of the Local Government Act, 1960-1976, that the Governor, upon the presentation of a petition under the Common Seal of the district concerned, may describe the boundaries of a district as existing for the time being; and whereas the municipality of the Shire of Kojonup has presented a petition praying that the boundaries of the district be described as set out in the Schedule hereunder; and whereas it is considered expedient that the prayer of the petition should be granted: Now, therefore, His Excellency the Governor, acting by and with the advice and consent of the Executive Council, does hereby describe the boundaries of the district of the municipality of the Shire of Kojonup as existing for the time being, as set out in the Schedule hereunder:

> **R**. D. DAVIES, **Clerk** of the Council.

#### Schedule.

#### REDESCRIPTION OF THE BOUNDARIES OF THE DISTRICT OF THE SHIRE OF KOJONUP.

All that portion of land bounded by lines starting at the northernmost northeastern corner of Kojonup Location 4168; thence westerly and southerly along boundaries of that location and southerly along the eastern boundary of Location 1748 to the northernmost northwestern corner of the northeastern severance of Location 4313; thence southerly and westerly along boundaries of that severance to its westernmost corner; thence south to the prolongation easterly of the north-ernmost northern boundary of Location 4483; thence westerly to the prolongation northerly of the eastern boundary of that location and southerly to and along that boundary to a northern boundary of Location 5700; thence easterly, southerly and again easterly along boundaries of that location to the western side of Warrenup Road; thence generally southwesterly and generally southerly along sides of that road and onwards to the prolongation easterly of the easternmost northern westerly, southerly and generally southwesterly along sides of that road to the southeastern corner of the eastern severance of Location 7145; thence westerly along the southern boundary of that severance to the eastern boundary of Location 3986; thence northerly, westerly and southerly along boundaries of that location to the northern side of a road passing along the northern boundaries of Locations 5509 and 5510; thence westerly along that side and onwards to the eastern boundary of Location 7267; thence northerly, westerly and southerly along boundaries of that location and southerly along the western boundary of Location 8449 and onwards to the northern boundary of the northwestern severance of Location 5723; thence westerly along that boundary to the easternmost northeastern corner of the southwestern severance of Location 6629; thence northerly to and northerly and westerly along boundaries of the northeastern severance of that location and onwards to and along the southern side of Douglas Road to the eastern boundary of Location 6102; thence northerly and westerly along boundaries of that location and westerly and southerly along boundaries of Location 5725 to the northwestern corner of Location 7475; thence southerly along the western boundary of that location and onwards to the southern side of Yellerup Road; thence westerly along that side to the northeastern corner of Location 7078: thence southerly and westerly along boundaries of that location and westerly along the southern boundary of the southeastern severance of Location 7259 to its western corner; thence westerly to and along the southern boundary of the northwestern severance of that location and onwards to the eastern boundary of Location 7079; thence generally southerly, westerly and northerly along boundaries of that location to the prolongation easterly of the northern boundary of Nelson Location 338; thence westerly to and along that boundary and onwards to the prolongation northerly of the southernmost western boundary of Location 10171; thence southerly to and along that boundary and the western boundary of Location 3554 to the prolongation easterly of the northern boundary of the northernmost severance of Location 4180; thence westerly to and along that boundary and onwards to an eastern boundary of the southern severance of Location 356; thence generally southerly, generally westerly and northerly along boundaries of that severance to the southeastern corner of Late Pastoral Lease 3575/93; thence west along the southern boundary of that late pastoral lease and onwards to the prolongation northerly of the western most western boundary of Late Pastoral Lease 2195/93; thence northerly to the southern boundary of Late Location 7110;

1641

thence easterly along that boundary to the southwestern corner of the northwestern severance of Location 8148; thence northerly along the western boundaries of that severance and Kojonup Location 6574 and onwards to the northeastern side of Mullidup Road; thence generally northwesterly and generally westerly along sides of that road to the right bank of the Tone River; thence generally northeasterly upwards along that bank to the prolongation easterly of the northern boundary of Nelson Location 6673; thence westerly to and along that boundary and the northern boundary of the northern severance of Reserve 9993 to the western side of a road passing along the eastern boundaries of Locations 6674, 3982, 6107 and 12625: thence generally northerly along sides of that road to the southeastern corner of Location 7870; thence westerly and northerly along boundaries of that location and northerly and westerly along boun-daries of the eastern severance of Location 8252 and onwards to the western side of Woodenbillup Road; thence generally northerly along sides of that road to the northeastern corner of Location 5278; thence westerly and southerly along boundaries of that location to the northeastern corner of Location 5609; thence westerly along the northern boundary of that location to its northwestern corner thence northerly to the southeastern corner of Location 7547 thence northerly, westerly and again northerly along boundaries of that location and onwards to a southeastern boundary of Location 12209; thence northeasterly, northerly, northwesterly and westerly along boun-daries of that location to the prolongation southerly of the western boundary of Location 2045; thence northerly to and northerly and easterly along boundaries of that location and onwards to and along the northern boundary of Location 3716 to its northeastern corner; thence easterly to and northerly and generally northeasterly along west-ern and northwestern boundaries of Location 12722 to its northernmost corner; thence northerly along the prolongation northerly of the eastern boundary of that location to a northwestern side of Foley Road; thence generally northerity, northerly, westerly and again northerly along sides of that road and onwards to the prolongation westerly of the southernmost boundary of the northern severance of Location 2318; thence easterly to and easterly and northerly along boundaries of that severance and northerly and westerly along boundaries of Location 1513 to the pro-longation southerly of the eastern boundary of Location 2233; (thence northerly to and along that boundary and onwards to a southern boundary of Location 2791; thence easterly and northerly along boundaries of that location and northerly along wards to the northern side of Hart Road; thence easterly along that side to the southwestern coreasterly along that side to the southwestern cor-ner of Location 2779; thence northerly along the western boundary of that location and northerly, westerly and again northerly along boundaries of Location 2716 and onwards to the southeastern boundary of Location 3762; thence northeasterly, westerly and northerly along boundaries of that westerly and northerly along boundaries of that location and northerly along eastern boundaries of Location 2287 and 2289 to the southern boundary of Location 2593; thence easterly and northerly along boundaries of that location and northerly along the leastern boundary of Location 2594 and onwards to the southern boundary of Location 2607; thence easterly and northerly along boun-daries of that location and northerly along boun-deries of that location and northerly along boundaries of that location and northerly and westerly along boundaries of Location 8515 to the south-eastern corner of Location 2610; thence northerly along eastern boundaries of that location and onwards to and along the eastern boundary of Location 2585 to its northern corner; thence northwesterly to the southern corner of Location 2577; thence northwesterly and northeasterly along boundaries of that location and northeasterly along northwestern boundaries of Location 3078 and 3077 and onwards to the right bank of the Balgarup River; thence generally northwesterly downwards along that bank and onwards to the right bank of the Blackwood River; thence generally northeasterly upwards along the right bank of the Arthur River to the prolongation westerly of the northern boundary of the western severance of Location 4407; thence easterly to and along that boundary and onwards to a northwestern corner of the eastern severance of that location; thence easterly, northerly again easterly, southerly and again easterly along boundaries of that location to a western boundary of Location 6539; thence southerly, westerly, again southerly easterly, northerly, again easterly and again southerly along boundaries of that location and on-wards to a southern side of Wongerup Road; thence generally easterly, northerly, northeasterly, and easterly along sides of that road and the southern side of Road Number 6770 to the pro-longation southerly of the western boundary of Location 3234; thence northerly to and northerly and easterly along boundaries of that location to the southeastern corner of Location 5276; thence northerly along the eastern boundary of that location to a southern side of Old Collie Road; thence generally southeasterly along sides of that road to the prolongation westerly of the southern boundary of Location 3015; thence easterly to and easterly and northerly along boundaries of that location to the southwestern corner of the western severance of Location 4800; thence westerly along the southern boundary of that severance to the northeastern corner of Location 4801; thence southerly along the eastern boundary of that location to the prolongation westerly of the northern boundary of Location 4804; thence easterly to and along that boundary and easterly and southeasterly along northern and northeastern boundaries of Location 4807 to the prolongation westerly of the southern boundary of Location 4833; thence easterly to and along that boundary and the southern boundary of Location 4832 to the south-western corner of Location 4831; thence easterly and northerly along boundaries of that location and onwards to a northern side of the Boscabel-Chittinup Road; thence generally easterly along sides of that road to the southeastern corner of Location 4851; thence northerly along the eastern boundary of that location and Locations 4852 and 4853 to a southern side of Coben Soak Road; thence easterly along southern side of that road to the northeastern corner of Location 4682; thence southeasterly along the western boundary of that location and Location 4683 to the prolongation southwesterly of a southeastern side of Road Number 2540; thence northeasterly to and generally northeasterly and generally easterly along sides of that road to the northernmost northeastern corner of Location 7158; thence southerly and easterly along boundaries of that location and onwards to the westernmost northwestern corner of Location 4845; thence easterly and northerly along boundaries of that location to a southwestern side of Road Number 2540 aforesaid; thence gen-erally easterly along sides of that road to a southwestern side of Onslow Road; thence gen-erally southeasterly along sides of that road to the northeastern corner of Location 3002; thence southerly along the eastern boundary of that location and onwards to the left bank of the Beaufort River; thence generally easterly upwards along that bank to the prolongation westerly of the northern boundary of Location 2858; thence easterly to and along that boundary and onwards to the western corner of the western severance of Location 2749; thence easterly along the northern boundary of that location and onwards to the centre-line of Boundary Road; thence southerly along that centre-line and onwards along the centre-line of a road passing along the western boundaries of Locations 2123, 1716, Reserve 9168, Locations 2745, 2896, 1845, 1024, again 1845, the western and southern boundaries of Location 910, the western boundary of Location 865, the southern boundary of Location 1656 to the prolongation northerly of the western boundary of Location 911; thence southerly to and along that boundary to the northern boundary of Location 2436; thence westerly along that boundary to the prolongation northerly of the centre-line of a road passing along the eastern boundary of Location 2437; thence southerly to and along that centre-line and onwards to the centre-line of the Kojonup-Katanning Road; thence northeasterly along that centre-line to the prolongation northerly of the western boundary of Location 1207; thence southerly to and along that boundary to the northern boundary of Location 716; thence westerly along that boundary to the prolongation northerly of the centre-line of a road passing along the westernmost western boundary of Locations 312 and 313; thence southerly to and along that centre-line and onwards to the northernmost northern boundary of Location 316; thence easterly, southerly, again easterly, again southerly, and westerly to the northeastern corner of Location 1069; thence westerly, southerly and southeasterly along boundaries of that location to the prolongation northerly of the eastern boundary of Location 1606; thence southerly to and along that boundary and onwards to the northeastern corner of Location 5947; thence southerly along the eastern boundary of that location and onwards to and southerly and westerly along boundaries of Loca-tion 2433 to the prolongation northerly of the eastern boundary of Late Kojonup Location 730; thence southerly to and along that late boundary to a northern side of the Broomehill-Kojonup road; thence westerly along that side to the prolongation northerly of the western boundary of Location 8783; thence southerly to and southerly and easterly along boundaries of that location to the prolongation northerly of the eastern boundary of Location 5466; thence southerly to and southerly and westerly along boundaries of that location to the northwestern corner of the northern severance of Location 2550; thence southerly along the western boundary of that severance and onwards to the northwestern corner of the central severance of the last mentioned location; thence southerly along the western boundary of that severance and onwards to the northwestern corner of the southern severance of Location 2550; thence southerly, easterly, again southerly, again easterly along boundaries of that severance and onwards to the southernmost southwestern corner of the central severance of location 2550; thence westerly along the southern boundary of that severance and onwards to an eastern side of Grahams Well Road; thence southerly, easterly again southerly and generally easterly along sides of that road and onwards to the western boundary of Location 3229; thence southerly along that boundary to the southeastern corner of the eastern severance of Location 5989; thence westerly along the southern boundary of that severance and onwards to a southeastern corner of the central severance of the last mentioned location; thence westerly, southerly, again westerly, again southerly and again westerly along boundaries of that severance to an eastern side of Road Number 1685; thence southerly and generally southwesterly along sides of that road to the northernmost northwestern corner of Location 6854; thence easterly and southeasterly along boundaries of that location and onwards to the northern corner of Location 6474; thence southeasterly along the northeastern boundary of that location to the northernmost northeastern corner of Location 4168 and thence westerly along the northern boundary of that location to the starting point. (Lands and Surveys Public Plans Carlecatup 1:50 000, Woodanilling 1:50 000, Boscabel 1:50000, Moodiarrup SE 1:25000, Moodiarrup SW 1:25000, Black Wood River SE 1:25 000, Qualeup NW 1:25 000, Black Wood River SE 1:25 000, Qualeup NW 1:25 000, Qualeup SW 1:25 000, Warrenup NW 1:25 000, Uannup SE 1:25 000, Uannup SW 1:25 000, Uannup NE 1:25 000, 437D/40, 438B/40, 438C/40.)

#### Local Government Act, 1960-1976. ORDER IN COUNCIL.

LG: 817/60.

IN this Order in Council the Order in Council made pursuant to section 373 of the Local Government Act, 1960-1976 and Section 11 of the Interpretation Act, 1918-1974, published in the *Government Gazette* on the 27th March, 1975 and varied by Orders in Council so published on the 30th May, 1975, the 14th May, 1976 and the 10th December, 1976, is referred to as principal Order.

Pursuant to the powers conferred by Section 373 of the Local Government Act, 1960-1976 His Excellency the Governor acting with the advice and consent of the Executive Council hereby varies the principal Order by deleting the passage:—"Shire of Nannup; whole of the district except the Central Ward and the Wheatley townsite." in the Schedule.

> R. D. DAVIES, Clerk of the Council.

#### Local Government Act, 1960-1976. ORDER IN COUNCIL.

L.G. 736/70.

IN this Order in Council the Order in Council made pursuant to section 433A of the Local Government Act, 1960-1974 and section 11 of the Interpretation Act, 1918-1974, published in the *Government Gazette* on the 31st January, 1975 and varied by Orders in Council so published on the 30th May, 1975, 27th June, 1975, 14th May, 1976 and 10th December, 1976 is referred to as the principal Order.

Pursuant to the powers conferred by section 433A of the Local Government Act, 1960-1976 His Excellency the Governor acting with the advice and consent of the Executive Council hereby varies the principal Order—

- (a) as to subparagraph (iii) of paragraph (b)-
  - (i) by deleting the word "or" after item (C), and
  - (ii) by deleting the passage "townsite;" at the end of item (D) and substituting the following passage—

townsite; or

- (E) those parts of the municipal district of the Shire of Nannup that are neither within the Central Ward nor the Wheatley townsite; ;and
- (b) as to the Schedule by deleting the passage "The Shire of Nannup; the Central Ward and the Wheatley townsite."

R. D. DAVIES, Clerk of the Council.

#### LAND AGENTS ACT, 1921,

Application for License in the First Instance.

To the Court of Petty Sessions at Bunbury:

I, BRIAN EDWARD KENNEDY, of 39 Morrissey Street, Bunbury, Land Salesman, having attained the age of twenty-one years, hereby apply on my behalf for a license to carry on the business of a land agent under the Land Agents Act, 1921. The principal place of business will be at 9 Stirling Street, Bunbury.

Dated the 27th day of May, 1977.

B. E. KENNEDY, Signature of Applicant.

#### Appointment of Hearing.

I hereby appoint the 4th day of July, 1977, at 10 o'clock in the forenoon as the time for the hearing of the foregoing application at the Court of Petty Sessions at Bunbury.

Dated the 27th day of May, 1977.

# O. SMITH,

#### Clerk of Petty Sessions.

Objection to the granting of the application may be served on the applicant and the Clerk of Petty Sessions at any time prior to seven days before the date appointed for the hearing.

#### LAND AGENTS ACT 1921.

Application for Transfer of a License.

To the Court of Petty Sessions at Perth: I, LESLIE DEAN BOULT on behalf of Griffiths & Staff Pty. Ltd. of 81 Petra Street, Palmyra, hereby apply as nominee of Griffiths & Staff Pty. Ltd., for the license currently issued to Leslie Dean Boult, on his own behalf trading as L. D. Boult, to be transferred to me to carry on business as a Land agent at Suite 4, Como Centre, 25 Preston Street, Como.

Dated the 11th day of May, 1977.

#### DEAN BOULT, Signature of Applicant (Transferee).

I, Leslie Dean Boult, concur in this application.

DEAN BOULT. Signature of Transferor.

#### Appointment of Hearing.

I hereby appoint the 5th day of July, 1977, at 2.15 o'clock in the afternoon as the time for the hearing of the foregoing application at the Court of Petty Sessions at Perth.

Dated the 27th day of May, 1977.

K. W. SHEEDY, Clerk of Petty Sessions.

Objection to the granting of the license may be served on the applicant and the Clerk of Petty Sessions at any time prior to seven days before the date appointed for the hearing.

#### Public Service Board, Perth, 1st June, 1977.

THE following promotions have been approved:-

J. M. Armstrong, Assistant Chief Veterinary Surgeon and Assistant Chief Inspector, Level 5, to be Chief of Division, Level 7, Animal Health Division, Department of Agriculture as from May 20, 1977.

20, 1977.
E. J. Haggett, Field Assistant, G-X, to be Dairy Produce Officer, G-II-2/4, Dairy Products Super-vision Branch, Dairying Division, Department of Agriculture as from April 29, 1977.
J. Hollett, Clerk, C-II-1, Public Works Depart-ment, to be Clerk, C-II-2, Accounts Branch, De-partment of Agriculture as from April 15, 1977.
S. M. Lissiman, Clerk, C-IV, to be Clerk, C-II-1, Soils Division, Department of Agriculture as from April 22, 1977

April 22, 1977. H. G. Neil, Officer In Charge, Level 5, to be

Chief of Division, Level 7, Animal Production Division, Department of Agriculture as from May, 20, 1977.

C. W. Robartson, Laboratory Technician Grade 1, G-II-5/6, to be Laboratory Technologist, Level 1, Animal Health Branch, Animal Division, Depart-ment of Agirculture as from April 1, 1977.

L. D. White, Assistant Chief of Division, Level 6, to be Chief of Division, Level 7, Regional Services Division, Department of Agriculture as from May 20, 1977.

J. F. O'Donnell, Clerk, C-II-1/2, to be Assistant Auditor, C-II-2/3, Audit Department as from May 20. 1977.

R. D. Davies, Clerk In Charge, C-II-8, to be Clerk In Charge, C-II-9, Stopped Documents Branch, Office of Title, Crown Law Department as from May 13, 1977. S. V. Gardner, Clerk, C-IV, to be Clerk Continu-ing Trusts, C-II-1/2, Trust Branch, Public Trust

Office, Crown Law Department, as from May 13, 1977.

V. Giuffre, Clerk, C-II-2, Local Government Department, to be Trust Officer Grade 3, C-II-3, Group Four Section, Trust Branch, Public Trust Office, Crown Law Department as from April 1, 1977.

1977. G. J. Munyard, Clerk, C-II-1, Crown Law De-partment, to be Clerk, C-II-1, Conveyancing Branch, Public Trust Office, Crown Law Depart-ment as from April 29, 1977. R. A. Sheppard, Trust Officer Grade 3, C-II-3, to be Trust Officer Grade 2, C-II-4, Group Three Section, Trust Branch, Public Trust Office, Crown Law Department as from May 6, 1977. G. E. Mason, Collector, C-II-1, State Housing Commission to be Registrar, C-II-2, Bunbury Tech-pical School. Technical Education Division. Edu-

nical School, Technical Education Division, Edu-cation Department as from March 25, 1977.

G. L. Roe, Social Worker, Level 1, Mental Health Services to be Social Worker, Level 1, Professional Branch, Education Department as from April 22, 1977.

I. J. Sly, Clerk, C-II-1, Department of Mines to be Registrar, C-II-1, Eastern Goldfields Technical School, Technical Education Division, Education Department as from April 1, 1977.

C. D. Marmion, Clerk Relieving, C-II-1, to be

C. D. Marmion, Clerk Relieving, C-11-1, to be Clerk, C-II-2, Clerical Section, Forests Department, as from May 13, 1977. J. M. Ellis, Clerk, C-II-2, to be Clerk, C-II-3, In-dustrial Training Branch, Department of Labour and Industry as from February 18, 1977. D. V. Wallis, O. & M. Officer, C-II-5/6, Public Service Board, to be Chief Clerk, C-II-7, General Section, Clerical Branch, Medical Department, as from May 6 1977 from May 6, 1977.

B. W. Jago, Laboratory Assistant, G-X, to be Chemist and Research Officer, Level 1, Sewerage and Drainage Branch, Engineering Division, Metropolitan Water Board, as from March 11, 1977.

P. E. Kin-Maung, Graduate Assistant, C-II-2/3, Public Service Board to be Assistant O. & M. Officer, C-II-2/3, Organisation and Methods Section, Metropolitan Water Board, as from April 29, 1977.

C. J. Murray, Trainee Graduate Assistant, C-IV, to be Graduate Assistant, C-II-2/3, Graduate Assistants Branch, Public Service Board, as from January 5, 1977.

M. V. Couper, District Officer, G-II-3, to be District Officer, Kalgoorlie, G-11-4, Upper Central Section, Operations North Branch, Engineering Division, Public Works Department, as from May 27, 1977.

G. F. Korbosky, Clerk, C-IV, to be Cashier, C-II-1, Kalgoorlie District Water Supply Office, Accounts Division, Public Works Department, as

from May 13, 1977. R. G. MacDonald, Clerk, C-IV, to be Clerk Relieving, C-II-1, Port Hedland District Water Sup-ply Office, Accounts Division, Public Works De-partment, as from May 20, 1977. G. A. Smithall, Mechanical Supervisor, G-II-4/5,

to be Senior Mechanical Supervisor, G-II-4/5, to be Senior Mechanical Supervisor, G-II-6, Con-struction and Maintenance Section, Mechanical Engineering Design and Construction Branch, Architectural Division, Public Works Department, as from March 11, 1977.

K. W. Wood, Engineering Survey Draftsman, Level 1, to be Senior Engineering Survey Drafts-man, Level 2, Composite Surveys Section, Design Branch, Engineering Division, Public Works Department, as from May 13, 1977.

D. P. Greenaway, Vehicle Examiner, G-II-1, to be Vehicle Examiner Country Branches, G-II-2, Vehicle Examination Section, Examination and Technical Services Branch, Road Traffic Authority, as from February 25, 1977.

J. A. Green, Typist, C-V, to be Senior Typist, C-III-1/2, Typists Section, Claims and Clerical Branch, State Government Insurance Office, as from May 20, 1977.

N. W. Ashley, Collector, C-IV, to be Clerk, C-II-1, Accounts Branch, State Housing Commission, as from April 29, 1977.

R. A. Elliss, Regional Housing Officer, C-II-6, to be Clerk In Charge, C-II-7, Securities Section, Administrative Branch, Finance Division, State Housing Commission, as from March 11, 1977.

R. N. Taylor, Senior Clerk, C-II-6, to be Officer in Charge, C-II-10, Land Planning and Develop-ment Branch, Development Operations Division, State Housing Commission, as from March 11, 1977.

A. M. Davey, Clerk, C-II-3, to be Senior Clerk, C-II-4, Assessing Section, Land Tax Division, State Taxation Department, as from May 27, 1977.

K. J. Brandis, Clerk, C-II-2, to be Clerk, C-II-3, Services Section, Vehicle Records Branch, Clerical Division, Road Traffic Authority, as from May 6, 1977.

V. S. Graneri, Graduate Assistant, C-II-2/3, Public Service Board to be Research Officer Grade 2, C-II-5/6, Finance Policy and Research Section, Treasury Department as from April 29, 1977.

J. Melia, Clerk, C-IV, Education Department, to be Clerk Relieving, C-II-1, Accounts Branch, Treasury Department, as from May 6, 1977.

M. Tripi, Clerk, C-IV, to be Clerk, C-II-1, Expenditure Section, Accounts Branch, Treasury Department, as from May 6, 1977.

THE following resignations have been accepted:-Name; Department; Date.

# P. D. Horn; Agriculture; 1/6/77.

- D. E. Steven; Agriculture; 20/5/77.
- G. Kallidis; Education; 13/5/77.
- D. M. Parkinson; Education; 20/5/77.
- A. P. Bott; Metropolitan Water Board; 4/5/77.
- R. J. Ferguson; Metropolitan Water Board; 13/5/77.
- B. M. Gravenall; Metropolitan Water Board; 26/5/77.
- Mumby; Metropolitan Water Y. Board: 12/5/77.
- J. Neilsen; Metropolitan Water Board; 3/5/77.
- R. F. Norrish; Metropolitan Water Board; 7/6/77.
- W. Wood; Public Health; 9/6/77.
- J. F. Anderton; Road Traffic Authority; 1/6/77.
- K. I. H. Malone; Road Traffic Authority; 9/6/77.
- S. M. Robins; Road Traffic Authority; 27/5/77. R. A. Bishop; State Government Insurance Office; 27/5/77.
- A. Farrar; State Government Insurance S. A. Fairar, State Government 1
  Office; 9/6/77.
  M. R. Bałley; Treasury; 27/5/77.
  J. M. Dore; Treasury; 27/5/77.
  D. R. Green; Treasury; 19/5/77.
  B. B. R. Katarski; Treasury; 3/6/77.
  D. R. Motteram; Treasury; 10/6/77.

THE following appointments have been confirmed:-

Name: Position: Department: Date.

- Clarke, Michael Allan; Adviser, Level 1; Agriculture; 1/12/76.
- Curnow, Roger David; Field Assistant, G-X; Agriculture; 27/9/76. Greenland, Christina; Clerical Assistant, C-IV; Agriculture; 5/7/76. Hillman, Brian John; Adviser, Level 1; Agri-culture: 1/12/76
- culture: 1/12/76. Lyons, Kimberley Alistair; Field Assistant, G-X; Agriculture; 16/8/76. McKay, Pamela Janice; Typist, C-V; Agricul-
- ture; 17/11/76.

Bennington, Lynnette Anne; Social Worker, Level 1; Community Welfare; 1/12/76.
 Holton, Jenny; Graduate Welfare Officer, Level

- 2/8; Community Welfare; 21/6/76. es, Vincent John; Graduate Welfare Officer, Level 2/8; Community Welfare; Jones.
- 22/11/76.
- Norwood, Thomas Louis; Social Worker, Level 1; Community Welfare; 1/10/76 tions; 15/11/76.
- Bell, Ian Geoffrey Terence; Laboratory Tech-nician Grade 3, G-II-1/2; Education; 19/11/76.

- 19/11/76.
  Govan, David John; Laboratory Assistant, G-X; Education; 27/9/76.
  McClumpha, Noel Lester; Clerical Assistant, C-VI; Education; 21/2/76.
  Stevenson, Neryl Margaret; Laboratory Assistant Lynwood, G-X; Education; 1/7/76.
  Reilly, Terrence Leonard; Clerk, C-IV; Forests; 29/11/76.
  Miles, Cheryl Patricia; Typist, C-V; Labour and Industry; 29/10/76.
  Groeneveld, Wayne Gregory; Drafting Assistant, G-XI; Lands and Surveys; 15/11/76.
  Dodds, Imelda Margaret; Social Worker, Level 1; Mental Health Services; 1/12/76.
  Dearle, Christine Margaret; Clerical Assistant, C-VI; Metropolitan Water Board; 2/9/76.
- C-VI; Metropolitan Water Board; 2/9/76.
- Jervis, Denise Alice; Clerical Assistant, C-VI;
- Jervis, Denise Ance; Clerical Assistant; C-VI; Metropolitan Water Board; 6/9/76;
   Pecker, Rudlof; Clerk, C-IV; Metropolitan Water Board; 30/6/75.
   Prochelle, Fernando Adolfo; Technical Officer, G-II-3/4; Metropolitan Water Board; 22/9/76.
   Thyay, Tenat Summer Denist
- Thyer, Janet Suzanne; Drafting Assistant, G-XI; Metropolitan Water Board; 27/9/76.

- G-XI; Metropolitan Water Board; 27/9/76.
  Parkinson, Beverley Anne; Typist, C-V; Police; 24/11/76.
  Coleman, Gail; Laboratory Assistant, G-X; Public Health; 11/8/76.
  Smith-Gander, Diane Lee; Laboratory Assistant, G-X; Public Health; 7/10/76.
  Baronie, Godfrey Kenneth; Assistant District Officer Kununurra, G-II-2/3; Public Works; 25/10/76.
  Connop, Lance Vincent: Clerk, C-IV: Public
- Connop, Lance Vincent; Clerk, C-IV; Public Works; 13/9/76.
- Hynes, Larry Dean; Clerk, C-IV; Public Works; 6/10/76.
- McAvan, John; Engineer, Level 1; Public Works; 1/12/76.
- Bates, Debbie Lee; Clerical Assistant, C-VI; Road Traffic Authority; 17/11/76. Brown, Linda Mary Kay; Clerk, C-IV; Road Traffic; 15/10/76.
- Boyd, Robert Gordon; Clerk, C-IV; Road Traffic Authority; 22/11/76. Sentification
- Callaway, Judith Anne; Clerical Assistant, C-VI; Road Traffic Authority; 1/10/76.
- Dunkling, Patricia Ethel May; Clerical Assist-ant, C-VI; Road Traffic Authority; ant, C-' 22/11/76.
- Hernan, Peta Marie; Clerical Assistant, C-VI; Road Traffic Authority; 29/11/76.
- Jones, Glenda Daphne; Clerk-Typist, C-V; State Government Insurance Office; State C 22/11/76.
- Hill, Roger Stephen; Planning Officer, Level 1; Town Planning; 17/5/76.
- Karvinen, Reijo Ensio; Planning Officer, Level 1; Town Planning; 1/11/76.
- Pascall, Jodie Marie; Clerk-Typist, C-V; Town Planning; 21/6/76.
- Coyne, Ian Archibald; Clerk, C-IV; Government Stores Treasury; 12/10/76.
- Wood, Elizabeth Mary; Clerical Assistant, C-VI; Government Stores Treasury; 9/9/76.
- Allia, Giuseppe; Clerk, C-IV; Workers' Com-pensation Board; 19/10/76.
- Torrens, Janelle Marie; Typist, C-V; Workers' Compensation Board; 22/11/76.

THE following offices have been created:-

Item 23 2545, Senior Petroleum Engineer, Level 5, Petroleum Technology Section, Petroleum

Branch, Department of Mines. Items 28 0130 and 28 0144, Organisation and Methods Officer, C-II-8, Organisation and Methods Section, Inspection Branch, Public Service Board. THE following office has been abolished:—

Items 28 0165 and 28 0170, Organisation and Methods Officer, C-II-5/6, Organisation and Methods Section, Inspection Branch, Public Service Board. THE title and/or classification of the following offices has been amended:—

Item 090835, vacant, Clinical Psychologist, Professional Branch, Mental Health Services amended from Level 1 to Level 2, and renumbered as item 080828, with effect from June 1, 1977.

> G. H. COOPER, Chairman, Public Service Board.

#### VACANCIES IN THE PUBLIC SERVICE

Department Item N		Position Classn.		Salary
Closing June 10, 1977 Agriculture	. 01 6729	Field Technician Grade 1, Soil Conservation Service,	G-II-5/6	<b>\$</b> 11 922–13 038
Agriculture Audit Audit	02 0192	Soils Division (1) (3) (4) Research Officer, Plant Research Division (a) (5) Auditor Grade 4, (7) (8) Environmental Officer, Evaluation Branch (a) (9)	C-II-5	9 964–13 859 12 016–12 369 9 964–13 859
ment Corrections	05 0239	Social Work Supervisor, Social Work and Welfare Section, Treatment and Training Branch (a) (10)	Level 3	15 094–16 123
Corrections	05 0240	(11) Social Work Supervisor Student Unit, Social Work and Welfare Section, Treatment and Training	Level 3	15 094–16 123
	11 0690 11 1246	Branch (a) (11) (12) Cashier Head Office, Accounts Branch Library Assistant, Crown Solicitors' Office (a) (14)	Level 1	9 382–9 690 7 144–8 419 (13)
Crown Law	11 4138	Clerk, Court of Petty Sessions, Court Offices Branch (c)	C-II-1	9 382-9 690
	11 4315 12 0480	Clerk, Licensing Court, Court Offices Branch Senior Clerk, Conveyancing Branch, Public Trust Office	C-II-1 C-II-8	9 382–9 690 14 621–14 995
Crown Law	12 1240	Relieving Officer, Relieving Staff Branch, Public Trust Office	C-II-4	11 310-11 665
Crown Law	13 0381	Photographic Technician Grade 1, Microfilm Section, Search Room, Office of Titles	G-II-2/3	9 900–10 880
Crown Law	13 0427	Clerk Checking, New Titles Endorsing Branch, Office	C-II-4	11 31011 665
Education	14 3593	of Titles Laboratory Assistant Kewdale, Senior High Schools	G-X	3 803-8 988
Education	14 6558	Branch (a) (15) Technical Assistant, Audio Visual Education Branch	G-VII-1	3 308-8 224
Labour and Industry Labour and Industry	17 0778 19 0290 19 1210 19 1658	(a) (20) Cartographic Draftsman, Drafting Branch Clerk, Services Section, Clerical Branch (c) Clerk, Public Service Arbitrator's Office (c) Technical Officer, Investigations and Complaints	C-II-2 C-II-1	9 588–12 669 9 996–10 300 9 382–9 690 9 282–10 221
Labour and Industry	19 1688	Section, Bureau of Consumer Affairs (a) (c) (40) Secretary to Council, Education and Research Sec- tion, Bureau of Consumer Affairs	C-II-4	11 310-11 665
Local Government	21 0420	Auditor and Inspector Grade 1, Inspection Branch (a)	C-II-5/6	12 016-13 119
Medical	0450 07 0070	(41) (42) (43) Deputy Principal Director of Nursing, Professional	Level 3	16 075–16 655
Mental Health Services Metropolitan Water Boa	09 2060 d 22 2000	Branch (a) (45) Typist, Armadale Clinic Clerk, Revenue Section, Services Branch, Accounts	C-III-1 C-II-2	8 194–8 376 9 996–10 300
Metropolitan Water Boa	rd 22 7340	Division Engineering Draftsman, Mechanical and Electrical Design Section, Engineering Design Branch,		9 588–12 669
Public Health	08 3189	Engineering Division (a) (46) Clerk, Clerical Section, Community and Child Health	C-II-1	9 382–9 690
Public Works	29 2270	Services Managing Clerk, Narrogin District Water Supply	C-II-4/5	11 310-12 369
Public Works	29 2561	Office, Accounts Division Clerk, Port Hedland District Water Supply Office,	C-II-1	9 382-9 690
Public Works	29 3291	Accounts Division (48) Survey Technician, Survey Research and Ground Engineering Section, Planning Design and Invest- igation Branch, Engineering Division, (a) (b) (53) (54)	G-II-1/2	(47) 9 282–10 221
Public Works	29 4010	Engineering Draftsman, Mechanical and Electrical Section, Design Branch, Engineering Division (a)	Level 1	9 588–12 669
Public Works	29 5580	(56) Officer in Charge, Clerical Section, Mechanical and Plant Branch, Engineering Division	G-II-4	11 224–11 576
Public Works	29 8086	Senior Supervisor, South Section, Construction and Maintenance Branch, Architectural Division	G-II-6	12 667-13 038
Public Works	29 7636 7641 7642	Furniture Supervisor, Furniture Section, Services Branch Architectural Division (a) (c) (57)	G-II-4	11 22411 576

.

# VACANCIES IN THE PUBLIC SERVICE-continued

Department	Item No.	Position	Classn.	Salary
Closing June 10, 1977				\$
Public Works	. 29 8663	Engineering Draftsman, Design Office, Electrical Engineering Design and Construction Branch, Architectural Division (a) (58)	Level 1	9 588-12 669
Road Traffic Authority	. 40 5498	Examiner Manjimup, Examination Section, Examin- ation and Technical Services Division (a) (59) (60)	G-II-1	9 282–9 591
Road Traffic Authority	. 40 5499	Examiner, Examination Section, Examination and Technical Services Division (a) (59) (60)	G-II-1	9 282–9 591
State Housing Commission	n 32 1413	Clerk, Central Section, Country Branch, Housing Division (c)	C-II-1	9 382–9 690
State Housing Commission	n 32 5831	Drafting Assistant, Metropolitan Section, Architec- tural Branch, Development Operations Division (a) (61)	G-XI	3 794–10 221
State Housing Commission	n 32 6709	Supervisor Grade 1, Supervision Section, Architec- tural Branch, Development Operations Division (a) (62)	G-II-4	11 224–11 57
State Housing Commission	n 32 6900	Senior Clerk, Statistics Branch, Corporate Services Division	C-II-4	11 310-11 66
State Taxation Tourism			C-II-4/5 G-VII-1/2	11 310–12 369 3 308–8 545
Closing June 17, 1977	04 4006		~ ~	
Agriculture		Field Technician Grade 2, Kununurra District Office, Clerical Branch (a) (25) (36) (37)		9 282–11 576 (24)
Agriculture	. 01 1805	Research Officer, Beef Cattle Branch, Animal Pro- duction Division (a) (2)	Level 1 OR Level 2	10 605–15 094 OR 14 447–15 719
Agriculture	. 01 2015	Field Technician Grade 2, Veterinary Services Branch,	G-II-1/4	(35) 9 282–11 5 <b>7</b> 6
Agriculture	01 5210	Animal Division (a) (25) (39) Officer in Charge, Sheep and Wool Branch, Wheat and Sheep Division (6)	Level 5	22 131
Audit Crown Law		Clerk, (c) (7) Probation and Parole Officer, Probation and Parole Office (a) (16)	C-II-1 Level 1	9 382–9 690 9 964–13 859
Education Education	11 4786	Clerk, Fremantle Court Office (c) Systems Analyst Grade 2, Automatic Data Processing Section (17)	C-II-1 C-II-5/6	9 382–9 690 12 016–13 119
Education	14 0191	Programmer Grade 2, Automatic Data Processing Section (18)	C-II-5/6	12 016-13 119
ndustrial Development	18 0470	Decentralisation Officer, Decentralisation Section, Industries Branch, Division of Industries (c)	C–II–5	12 016-12 36
Labour and Industry Medical Medical Mental Health Services Metropolitan Water Board	07 0125 07 0690	Clerk Special Nomination, Immigration Branch Social Worker, Extended Care Service (a) (19) Clerk Assistant, General Section, Clerical Branch (c) Clinical Psychologist, Professional Branch (a) (21) Revenue Officer, Revenue Branch, Accounts Division	Level 1 C–II–4 Level 1	9 382–9 690 9 964–13 859 11 310–11 665 14 156–15 094 13 492–14 243
Metropolitan Water Board	22 3440	(c) Sub-Accountant, Expenditure Branch, Accounts	C-II-9	15 394-15 793
Mines	23 4130		Level 1	9 964–13 859
Public Health		Government Chemical Laboratories (a) (22) Health Surveyor Grade 2, Inspection Meat Section,	G-II-3/4	10 552-11 576
Public Service Board	2591 28 0130	Inspection Health Act Branch (a) (23) (33) O. & M. Officer, Organisation and Methods Section,	C-II-8	14 621-14 99:
Public Service Board	28 0140	Inspection Branch O. & M. Officer, Organisation and Methods Section,	C-II-8	14 621-14 99:
Public Service Board	28 0173	Inspection Branch O. & M. Officer Organisation and Methods Section,	C-II-5/6	12 016-13 119
Public Service Board		Inspection Branch Clerk, Executive Development Centre	CII3/4	10 633-11 665
Public Works Public Works		Administrative Assistant, Administrative Division (c) Costing and Finance Officer, Administrative Division	C-II-7	13 492–14 243 13 492–14 243
Public Works		Clerk Expenditure, Kalgoorlie District Water Supply Office, Accounts Division	C-II-2	9 996-10 300
ublic Works	29 2065		C-II-1	(34) 9 382–9 690
Public Works	29 2148	Clerk Expenditure Geraldton District Water Supply	C-II-2	9 996–10 300
ublic Works	29 2567	Office, Accounts Division Clerk Expenditure Port Hedland District Water Supply Office Accounts Division	C-II-1	9 382-9 690
Public Works	29 3250	Supply Office, Accounts Division Engineer, Water Supply Investigations Section, Planning Design and Investigation Branch, Engineering Division (c)	Level 2	(47) 14 742–16 123
Public Works	29 4835	Engineer, Lower Central Section, Operations South Branch, Engineering Division (c)	Level 2	14 74216 123
State Government Insurance Office	31 0060	Assistant O. & M. Officer, Administrative Division		9 996–10 963
Town Planning	34 0332	Planning Officer, West Group Section, Statutory	(31) Level 1	9 964–13 859
Town Planning	34 0362	Planning and Property Branch (a) (26) Planning Officer, Country Section, Statutory Plan- ning and Property Branch (a) (26)	Level 3	16 966–19 074

#### VACANCIES IN THE PUBLIC SERVICE—continued

Department	Item No.	Position	Classn.	Salary
Closing June 17, 1977				
Treasury	35 0110	Research Officer Grade 2, Financial Policy and Re- search Section (c) (28)	C-II-5/6	12 016-13 119
Treasury	35 2200	Clerk, Administrative Section, Superannuation Board (c)	C-II-1	9 382–9 690
Treasury	35 3641	Shift Supervisor, Operations Section, Data Processing Centre (c) (29)	C-II-4	11 310–11 665 (30)
Road Traffic Authority	40 0230	Clerk, Plates Section, Vehicle Records Branch, Clerical Division	C-II-1	9 382-9 690
Road Traffic Authority	40 5485	Relieving Examiner, Examination Section, Exam- ination and Technical Services Division (a) (32) (60)	G-II-1	9 282–9 591

The possession of, or progress towards, an appropriate tertiary level academic qualification will be considered a factor, increasing in importance with the level of classification, when determining efficiency of applicants in the Clerical Division.

(a) Applications also called outside the Service under section 24.

(b) Promotion to date from the first working day following the retirement of the present occupant.

(c) Appointment to this position is conditional on the item being vacated by the present occupant.

- Diploma of recognised agricultural college or approved equivalent.
   Degree in Veterinary Science; or Agricultural Science, or approved equivalent and preferably, experience in interpreting research findings and disseminating applied research information in the field of beef production under Australian
- (3) At least 8 years relevant post-diplomate experience in technical and practical agriculture, including considerable experience in the provision to landholders of technical advice and services related to planning design, survey, construction and maintenance of contour farming systems and other soil and water conservation measures. Ability to train and supervise less experienced technical staff in these aspects is necessary.
- (4) LOCATION: Narrogin District Office.

- (4) EDCATION. National District office.
  (5) Tertiary degree in Science or equivalent with major in mathematics and/or statistics.
  (6) University degree in Agricultural Science or Veterinary Science. Considerable experience essential.
  (7) Experience and training in auditing an advantage.
  (8) Applicants should have a knowledge of programming and practical experience of computer audit techniques.
  (9) A Tertiary Degree. Preference will be given to graduates in one of the biological sciences. Research and field experience over a broad range of matters involving the biological sciences and an understanding of ecological systems s desirable.
- (10) Eligibility for full membership of the Australian Association of Social Workers. Experience in administration, super-vision of professional and non-professional staff and Social Work students on placement. Minimum of three years experience since graduation in case work, group work and community work. (11) LOCATION: Perth, but will be required to travel periodically to Institutions throughout the State. Own vehicle
- required for use on official business for which a motor vehicle allowance is payable. (12) Eligibility for full membership of the Australian Association of Social Workers. Extensive experience in student
- supervision (individual and group), plus experience in administration and supervision of professional and non-professional staff. Minimum of five years experience since graduation in case work, group work and community work.
   (13) Progression through the Library Assistant Range shall be subject to successful completion each year in units in the
- (1) Progression through the boundy Assistant runge shall be subject to successful completion each year in this in the Associateship in Library Studies.
   (14) University of W.A. matriculation at the Tertiary Admissions Examination, or equivalent; OR elegibility to enrol in the Associateship in Library Studies or the Graduate Diploma in Library Studies, W.A.I.T.
   (15) Achievement Certificate including intermediate passes in English, Science and an ordinary pass in Mathematics.
- Preference for progress towards Certificate of Applied Science or equivalent. Laboratory experience and trade skills and advantage
- (16) Tertiary qualifications in Social Work; OR
  - University Degree with a major in a social science subject such as Psychology or Anthropology with previous experience in Probation and Parole or relevant field.
- (17) Applicants should have proven ability in systems analysis, design and programming and possess personal qualities conductive with the requirement of continual interaction with user sections.
  (18) At least three years experience with computer programming including substantial experience with NEAT/2 COBOL AND BASIC programming, and a working knowledge of FORTRAN.
  (19) Eligibility for full membership of the Australian Association of Social Workers. Preference will be given to those
- who have special knowledge of the elderly disabled.
- (20) Eligibility for admission to appropriate technical or tertiary course.
   (21) Masters Degree in Clinical Psychology from the University of Western Australia or approved equivalent qualifications.
   (22) Tertiary degree in science with chemistry as a major subject or approved equivalent. Experience in mineral analyses
- desirable.
- (23) Royal Society of Health Diplomas in Health Inspection, Meat and other Foods. OR
  - Diploma of Environmental Health, T.E.D.;

OR

An approved equivalent.

- (24) Plus District Allowance of \$1 721 p.a. married man and \$860 p.a. single person.
- (25) Diploma from a recognised Agricultural College or approved equivalent. Minimum age 21 years.
   (26) Recognised Degree in Town and Regional Planning or other adacemic qualifications for admission to Corporate Membership of the Royal Australian Planning Institute or similar approved professional institution. Preference for applicants with experience in all aspects of planning. Additional qualifications in related fields would
- be an advantage.
- (28) Degree or equivalent in economics, commerce or arts (economics).

- (29) Applicants must have considerable experience in operating a large multi-programming computer configuration.
  (30) Position entails shift work. An allowance of \$4 · 17 per shift is payable on afternoon and night shifts.
  (31) RSV: Office to be classified C-II-4 on completion of four years satisfactory continuous service therein by occupant. To revert to C-II-2/3 on becoming vacant.

### VACANCIES IN THE PUBLIC SERVICE—continued

- (32) Qualified in the trade as a Motor Mechanic and preference given to holders of A, B, C and K classes of Motor Driver's Licence. (33) LOCATION: Metropolitan Abbattoirs.
- (34) Plus District Allowance of \$104 p.a. married man and \$52 p.a. single person.
- (35) Appointment will be made within the ranges and at the levels quoted according to qualifications and experience in relevant fields.
- (36) LOCATION: Kununurra.
   (37) ACCOMMODATION: Single accommodation available. Married accommodation may be available for rent.
   (39) LOCATION: Katanning.
- (40) Preference for possession or progress towards the completion of Diploma in Building or Builders Registration certificate. Supervisory experience in building and construction industry, preferably in the area of home building. (41) Possession of a recognised accounting qualification, or considerable progress towards acquiring such qualification.
- Experience in a Municipal Council would be an advantage.
- (42) LOCATION: Based in Perth, but the work will be almost entirely in the country districts, necessitating continuous periods away from home.(43) An allowance will be paid to cover accommodation and other travelling expenses.
- (45) Qualifications acceptable by Nurses Board of W.A. for registration as General and Midwifery Certified Nurse. Nursing Administration Diploma or other suitable higher qualification. Considerable experience in nursing administration essential.
- (46) Certificate in Electrical Drafting of the Technical Education Division or approved equivalent and a minimum of four years practical drawing office experience. (47) Plus District Allowance of \$1 523 p.a. married man and \$761 p.a. single person.
- (48) ACCOMMODATION: GEHA Housing is available.
- (53) Completion of the first stage of a full time course for a Certificate in Engineering Surveying or an approved equivalent qualification plus 2 years experience in the use of survey instruments for engineering surveys. (54) LOCATION: Perth, but survey duties cover all areas of the State for extensive periods. (56) Certificate in Electrical Drafting or equivalent, together with 4 years of appropriate drafting experience. Electrical
- trade experience desirable.
- (57) Must be indentured craftsman or have equivalent qualifications in furniture or allied fields. Specialised knowledge of methods of construction, manufacture and materials, including wood, tubular steel, sheet metal, upholstery and textiles, used in construction of furniture and equipment. Sound technical knowledge in installation of floor coverings
- and window treatments. Minimum of five years experience in staff control.
  (58) Certificate of Electrical Drafting of Technical Education or other approved equivalent qualification. Minimum of four years relevant Drawing Office experience.
  (59) Qualified in the trade as a Motor Mechanic with preference to holders of several classes of Motor Driver's Licence.
  (60) Hours of duty normally 8.00 a.m. to 4.15 p.m., Monday to Friday.
  (61) Achievement Certificate (or equivalent) including English, Social Studies and Science at Intermediate level and Maths
- at Ordinary level, plus a drawing orientated subject. In addition to the above, applicants 21 years of age and over must have a minimum of 2 years appropriate drawing
- office experience. Relative trade experience or lengthy drawing office experience will also be considered in lieu of formal qualifications.

(62) A broad knowledge of all aspects of the building industry and a current driver's licence is essential.

Applications are called under section 34 of the Public Service Act, 1904–1975, and are to be addressed to the Chairman, Public Service Board, and should be made on the prescribed form, obtainable from the offices of the various Permanent Heads of Departments.

3rd June, 1977

G. H. COOPER Chairman, Public Service Board.

#### LOCAL COURTS ACT, 1904-1976.

#### Crown Law Department, Perth, 25th May, 1977.

#### Notice.

IT is hereby notified for general information that the Hon. Attorney-General, acting pursuant to section 10 of the Local Courts Act, 1904-1976, has appointed-

- (a) Thursday, the 30th June, 1977, as the day on which the first sitting of the Local Court at Kununurra shall be held; and
- (b) the Thursday following the fourth Monday of each month, commencing from the 1st July, 1977, as the day on which the sitting of the Local Court at Kununurra shall be held.

R. M. CHRISTIE, Under Secretary for Law.

#### DISTRICT COURT OF WESTERN AUSTRALIA ACT, 1969-1975.

#### Appointment of Dates and Titles of Sittings at Kununurra, 1977.

Crown Law Department, Perth, 25th May, 1977.

CLD, 001780/70.

IT is hereby notified for public information that the Chairman of Judges of the District Court pursuant to the powers given under the District Court of Western Australia Act, 1969-1975, has appointed the Sittings of the Court at the place set down in the first column of the schedule hereunder in the jurisdiction set down in the second column thereof opposite the place the commencing day and time set down in the third and fourth column thereof respectively opposite the said place.

#### R. M. CHRISTIE, Under Secretary for Law.

The Schedule.			
Place.	Jurisdiction.	Commencing dates.	Time.
Kununurra.	Criminal and Civil.	On the following Mondays:	10.30 a.m. in each case.

#### Crown Law Department, Perth, 30th May, 1977.

CLD. 24/77.

HIS Excellency the Governor in Executive Council has appointed Warick Raymond Gerrard, of 53 Hensman Street, South Perth, as a Sworn Valuator pursuant to the provisions of section 14 of the Transfer of Land Act, 1893-1972.

> R. M. CHRISTIE, Under Secretary for Law.

30th May, 1977.

# Crown Law Department, Perth, 30th May, 1977.

CLD. 17/77.

HIS Excellency the Governor in Executive Council has appointed Jacques Maurice Rousset, of 33 Renwick Street, South Perth, as a Sworn Valuator pursuant to the provisions of section 14 of the Transfer of Land Act, 1893-1972.

> R. M. CHRISTIE, Under Secretary for Law.

30th May, 1977.

HEALTH ACT, 1911-1976. Department of Public Health, Perth, 24th May, 1977.

PHD. 238/67.

THE appointment of Mr. Brian Kevin Brockwell as Health Surveyor to the Shire of Port Hedland is approved. The cancellation of the appointment of Mr. Robert Mitchell as Health Surveyor to the Shire of Port Hedland is hereby notified.

> J. C. MCNULTY, Commissioner of Public Health and Medical Services.

#### ROAD TRAFFIC ACT, 1974-1976.

I, DESMOND HENRY O'NEIL, being the Minister of the Crown for the time being administering the Road Traffic Act, 1974-1976, acting pursuant to the powers conferred by subsection (2) of section 98A of that Act do hereby approve of the following type of apparatus for ascertaining the speed at which a vehicle is moving—

Speedgun model E, manufactured by C.M.I. Incorporated, of Minturn, Colorado, United States of America.

Dated at Perth this 23rd day of May, 1977. D. H. O'NEIL,

Minister for Police and Traffic.

#### ROAD TRAFFIC ACT, 1974-1976.

Road Traffic Authority, Perth, 25th May, 1977.

HIS Excellency the Governor in Executive Council, acting pursuant to the powers conferred by the Road Traffic Act, 1974-1976, has been pleased to make the regulations set out in the schedule hereunder.

R. J. COURT, Chairman, Road Traffic Authority.

### Schedule.

#### Regulations.

Principal regulation.

Reg. 3 amended.

Reg. 4 amended. lations, 1975, published in the Government Gazette on the 29th May, 1975, and amended from time to time thereafter by notices so published are referred to as the principal regulations.
2. Regulation 3 of the principal regulations is amended by

1. In these regulations the Road Traffic (Drivers' Licences) Regu-

2. Regulation 3 of the principal regulations is amended by deleting from sub-item (ii) of Class A the passage "a tare weight of 2 032 kg" and substituting the passage "an aggregate of 4 350 kg".

3. Subregulation (1) of regulation 4 of the principal regulations is amended by substituting for paragraph (b) the following paragraph:—

(b) in the case of a licence appropriate to Class B, a motor wagon or tractor (prime mover type) having an aggregate exceeding 4 350 kg or an omnibus having a tare exceeding 2 032 kg;

#### ROAD TRAFFIC ACT, 1974-1976.

Road Traffic Authority, Perth, 25th May, 1977.

HIS Excellency the Governor in Executive Council, acting pursuant to the powers conferred by the Road Traffic Act, 1974-1976, has been pleased to make the regulations set out in the Schedule hereto.

R. J. COURT, Chairman, Road Traffic Authority.

#### Schedule. Regulations.

Principal regulations.

 In these regulations the Road Traffic (Licensing) Regulations, 1975, published in the *Government Gazette* on the 29th May, 1975, and amended from time to time thereafter by notices so published are referred to as the principal regulations.

Reg. 26A amended. 2. Regulation 26A of the principal regulations is amended by inserting after subregulation (6) the following subregulation:—

(6a) Where the holder of a set of general number plates fails to return the plates to the Authority within 15 days from the expiry date of the annual fee payable pursuant to subregulation (8) of regulation 26, the Authority may retain the deposit paid pursuant to this regulation in respect of those plates.

# WILDLIFE CONSERVATION ACT, 1950-1975.

Department of Fisheries and Wildlife, Perth, 24th May, 1977.

#### Notice.

Western Australian Wildlife Authority-Flora Committee.

F. & W. 870/76.

1650

IT is hereby notified for general information that the Minister for Fisheries and Wildlife, Mr. G. C. MacKinnon, has appointed the undermentioned persons as members of the Flora Committee to advise the Western Australian Wildlife Authority on matters relating to the protection and con-servation of the native flora:---

- Mr. Bernard Kenneth Bowen—Chairman. Mr. Harold Baxter Sandford Shugg—Deputy Chairman. Mr. Bruce James Beggs. Dr. John William Green. Mr. Ray Alexander Aitken.

- Dr. Neville Marchant. Dr. Paul R. Wycherley. Professor Pate.

Mrs. Marion Blackwell.

B. K. BOWEN, Director.

WILDLIFE CONSERVATION ACT, 1950-1975.

#### Department of Fisheries and Wildlife, Perth, 24th May, 1977.

#### Notice.

Western Australian Wildlife Authority.

F. & W. 649/67.

IT is hereby notified for general information that the Minister for Fisheries and Wildlife, Mr. G. C. MacKinnon, has appointed eight (8) members to the Western Australian Wildlife Authority for a period of three (3) years commencing from June 1, 1977. Accordingly, the composition of the Western Australian Wildlife Authority for that period will be as follows:-

- Mr. Bernard Kenneth Bowen-Chairman.
- Mr. Harold Baxter Sandford Shugg-Deputy Chairman.
- Mr. Alfred Richard Tomlinson.
- Mr. Bruce James Beggs.
- Professor Albert Russell Main.
- Dr. Stephen John James Frank Davies. Dr. John William Green.
- Dr. Barry Robert Wilson.
- Mr. William Harley Burges Lacy.
- Mr. Henry George Hall. Mr. Neville Anderson Beeck.
- Mr. Raymond Alexander Aitken.

B. K. BOWEN, Director.

#### WILDLIFE CONSERVATION ACT, 1950-1975. (Section 7.)

# Department of Fisheries and Wildlife, Perth, 30th May, 1977.

F & W 676/76. IT is hereby notified for general information that the Hon. Minister for Fisheries and Wildlife, Mr. G. C. MacKinnon, has cancelled the appointment of the undermentioned persons as Honorary Wildlife Officers.

#### B. K. BOWEN, Director.

# Honorary Wildlife Officers.

Name; Last Known Address.

- Allam, Ivor John; 9 Peel Place, Albany. Aitken, J. M.; C/- Post Office, Donnybrook. Abbott, William John; Duranillin. Absolon, John Melville; 23 Boundary Road, Kalgoorlie.

- Adams, J. D.; Porongurup Road, Mt. Barker.
  Adams, W. A.; 11 First Avenue, Mt. Lawley.
  Ainsworth, A. L. H.; Pingelly.
  Atkinson, H. C.; "Coolbellup", North Lake Road, Bibra Lake, South Fremantle.
- Armstrong, John Charles; 222 Piccadilly Street, Kalgoorlie.
- Anderson, Arthur Jeffrey; Nautilus Crescent, Scarborough.

- Anderson, L. R.; 30 Edgefield Way, North Beach. Ayres, George Parker; Bornholm, via Albany. Armstrong, Stanley; Karalundi Mission, v via Meekatharra.
- Atkinson, R; 319 Pellew Street, Exmouth. Avery, Eric Leslie; Manmanning, Dowerin Shire.
- Armitage, James Frederick; "Hilla Waters", Waroona.
- Argus, Steven George; 137 Wittenoom Street, Boulder.
- Richard John; 137 Wittenoom Street, Argus. Boulder.

- Archer, Kelvin Donald; P.O. Box 7, Derby. Anderson, Murray Stewart; Duranillin. Anderson, Terrence William; C/- Ocean Beach Caravan Park, Denmark. Anderson. Archie Bradshaw; C/- Ocean Beach
- Caravan Park, Denmark. Atkinson, Joseph Vincent; Barramble Station,
- Sandstone.
- Altus, H. T.; Box 33, Broomehill
- Bach, John; 42 Gillark Street, Mandurah. Bader, Robert John; 18 Teeluk Road, Carey Park. Badger, Norman Frederick; "Nanda Downs",
- Pingrup. Badger, W. W.; Nyabing. Bailey, Isaac John; "Springhill", Quindanning, via Williams.
- Baile, E. D.; Balle Road, Canning Vale.
- Bain, Lawrence Woodlands; Woodlands Station, Meekatharra.
- Baldisseri, Frank; Allanson, via Collie. Balgarnie, Wilfred; Trangie Farm, Serpentine.
- Ball, Donald William Cuthbert; Dairbunnup, via Nyabing.
- Barrett-Lennard, Geoffrey; Annandale, Beverley. Barron. Gordon Wesley; P.O. Box 100, Boyup Brook.
- Bartholomew, Ian; 405 Grand Promenade, Dianella. Bartle, Alfred Rothon; Fouracre Street, Waroona.

- Bartram, Athol John; Dumbleyung. Bassett, Anthon T., C/- Post Office, Denham. Batey, Raymond George; 2 York Road, Northam. Beard, Lionel James; Box 86, Cunderdin. Bedford, Graeme; 22 Dalwood Court, Hamersley.
- Bell, Ronald George.
- Belfield, Peggy John; "Woonanup", Denbarker. Benn, Ralph; 17 Clydesdale Street, Como.
- Bennett, John; Forest Department, Jarrahdale. Bennett, S. B.; 94 McKenzie Street, Wembley.
- Bennington, Benjamin Richard; C/- R. & I. Bank, P.O. Box 114, Mt. Barker.
- Berger, Joffre Nicholas; 87 Clive Street, Katanning. Besenfelder, Brother Richard; LaGrange Mission, Broome.
- Bickendorf, Carl Heinz; 402 Acalifer Street, Tom Price.

Bignell, Colin Hugh; Kulikup. Black, Anthony; C/- Amax Bauxite, 180 St. George's Terrace, Perth.

Blair, Ian McDonald; Lot 331, Third Avenue, Onslow.

Blake, Denver Frank; Giralia Station, Carnarvon. Blake, Terrence Michael; P.O. Box.

- Blechynden, Frank Robus; P.O. Box 18, Beverley. Blythe, George Albert; 50 Hamilton Road, Eaton. Blythe, Barry George; 39 Talbot Road, Brunswick Junction.
- Blythe, Herbert Bedford; 2 Stinton Street, Mandurah.
- Blythe, Richard Douglas; 51 Herdsman Street, South Perth.
- Bolitho, Brian John; P.O. Box 10, Wittenoom. Bourne, T. J.; 135 Princep Crescent, Dampier. Bradley, Ivy Phyllis; "The Springs", Cervantes. Bradley, Walter John; "The Springs", Cervantes.
- Bradford, Dawson; Box 68, Narrogin.

- Bradley, Margaret Ivy; 87 Henley Street, West Swan.
- Bray, Herbert Lindo; R.M.B. 259, Cranbrook.
- Bremner, Bruce Alexander; "Berewolgal", P.O. Box 38, Waroona. Brice, William Myles; Royal George Hotel, Stirling

- Brice, William Myles; Royal George Hotel, Stirling Terrace, Albany.
  Brockman, Francis Edward; "Minninup", Capel.
  Bromby, Herbert; Box 135, Derby.
  Brown, Harold James; C/- Post Office, Jurien Bay.
  Brown, Hugh Michael; Box 174, Bridgetown.
  Brown, Leslie Walter; Ivanhoe Station, Kununurra.
  Brooks, George Harold Claude; Boyup Brook, P.O. Box 28 Box 28.
- Buddee, Paul Edgar; Headmaster, Koonawarra Primary, 161 Lockhart Street, Como. Budge, J. R.; 96 Arnott Street, Trigg. Buller, Kenneth Gordon; Perth Museum. Burgess, Ronald Ainslie; Papua New Guinea. Barnett, Michael; 37 Fisher Street, Rockingham.

- Burnett, Wesley John; Yanchep Park. Burnett, William Keith; C/- 2 Atkinson Street, Northam.

- Burt, Vaughan; 123 Hare Street, Kalgoorlie. Burrows, E. J.; Windy Harbour, via Northeliffe. Burrows, John; 66 Culeenup Road, North Yunderup. Butler, Peter Martin; C/- The Shire Clerk, Upper Gascoyne, Shire Council, Gascoyne Junction. Butscher Father Logent: Beagle Bay Mission via
- Butscher, Father Joseph; Beagle Bay Mission, via Broome.
- Caldwell, John; 56 Herald Street, Narrogin. Callow, Ronald; C/- Amax Bauxite, 180 St. George's Terrace.
- Cameron, John; 5 LaTrielle Street, Bunbury. Campbell, A. C.; Foreman, Main Roads Department, Port Hedland.
- Campbell, M. A.; 10 Robinson Street, Cooke Point, Port Hedland. Campbell, S.; Brunswick. Campbell, Robert Henry; Kimberley Downs Station,
- via Derby.
- Candelaro, Guiseppe; Jayes Road, Balingup. Capelle, M. H.; Flat 10, 82 Broadway, Nedlands. Cardon, Vivian Leigh; 6 Saladin Street, Swan-
- bourne
- Carlisle, Albert John; Cocklebiddy Motel, Cocklebiddy.
- Carrotts, Harold Ernest; C/- Post Office, Boddington.
- Carter, Horace Robert; Marbellup, via Albany, Box 212.
- Carty, Gerald; 42 Gartwick Street, Port Hedland. Catling, Timothy; "Carramar", Box 117, Post Office, Katanning. Caunt, D.; 28 Nathaniel Way, Orelia. Cavanagh, Brian Douglas; 50A Reserve Street,
- Wembley.
- Champion, K. R.; Smith Street, Galway Bay, via Busselton.
- Chandler, D. A.; 12 Digby Street, Gosnells. Chappell, B.; 7 Modena Place, Balga.
- Charsley, Philip Allington; Esperance.
- Chester, Stanley Flay; Box 34, Goomalling. Clifford, J. E.; R.M.B. 351, Bokerup, via Kojonup, Cranbrook Shire.
- Clugston, Edward Jack; 149 West Coast Highway, North Beach.
- Cluning, G. G.; Keirman Street, Mundijong. Chugg, A. C.; R.S.M. 272, Busselton.
- Coleman, Llewellyn James; 19 Loch Street, Derby.
- Collins, Robert George; Catering Section, R.A.A.F. Base, Pearce.
- Condon, Richard; P.O. Box 105, Katherine, North-ern Territory.
- Congreve, Peter; Superintendent, Yanchep National Park, Yanchep.
  Connor, Francis John; R.M.B. 175, Chowerup,
- Boyup Brook.

- Boyup Brock. Connor, Peter B.; 116 Winthrop Avenue, Crawley. Conti, Samuel John; 12 Mile Peg, Wanneroo. Copley, Wayne Keith; 23 Dugdale Street, Warwick. Cook, Sydney; Coondale, via Toodyay. Cooper, R. E.; P.O. Box 314, Carnarvon. Cooper, Joseph William; 47 Forrest Road, Capel. Cooper, Arthur Ernest; Coongan Avenue, Green-mount mount.
- Corker, Alfred Victor; "Riverglen", Kulikup.

- Corthals, Lucien; Lot 7, Ziatus Road, Wanneroo. Cottington, V.; Main Roads Department, Soils Lab. Derby.

- Coultas, David; 2 Robinson Street, Gingin. Counsel, Alan; "Riverdale", Popanyinning. Courtney, T. Marsden Snr.; Lake Mason Station, Sandstone.
- Crawford, Robert James; Carbine, via Coolgardie (left State). Grotty, James Charles; 7 Hepburn Street, Mt.
- Magnet. Crowle, William Anthony; 15 Jindurik Place, Scul-lin, A.C.T.
- Cusack, Anthony Roderick; "Capercup", Kojonup. Cuthbert, Gordon Alfred James; R.S.M. 263, Busselton.
- Cuthbert, Robert Bennett; Bokal. Curtis, Reginald Edward; "Noalimba", Box 18, Kellerberrin.
- Curtis, Robert George; 5 Johnson Street, Pingelly. Curtis, George; Pingelly. Daglish, D.; Victoria Reserve, via Kalamunda. Dale, John Edward; Yanchep National Park. Dare, R. A.; Norring Road, Wagin, P.O. Box 75.

- Davis, Arthur; Mabel Downs Station, Wyndham Port.
- Davis, Bernard Keith; 7 Linley Road, Wannanup Park, via Mandurah.
- Dawson, Cyril Gerard; 17 Egerton Street, Narrogin. Dawson, P. S.; 50 Bedwell Street, Emu Point. Dayes, Errol Gilbert; Theda Station, Wyndham. Dearlove, Harold Leslie; Dudinin.

- Deas, Alfred Normon; Cue.
- Decean, Robert Thomas; Lake Clifton, P.O. Box 25, Mandurah.
- Dell, John: Mundaring Road, Kalamunda.
- Dellar, David Peter; 16 Plumer Street, East Kalgoorlie.
- Dennis, Harold Wallace; Strickland Street, Wongan Hills. Denton, Thomas James; 26 Leonard Street,
- Beverley.
- De Pledge, W. G.; Kendenup.

Hedland.

Nedlands.

Evans, John; Dowern.

Brunswick,

- Dickens, Bernard Frederick; Pithara. Dickton, K.; 9 Raymond Street, Mt. Pleasant.
- Dodd, Victor John; 18 Lockhart Street, South
- Como. Donegan, Boyce Eric; "Cooranwarren", The Lakes, 42 Mile Peg, Great Eastern Highway. Doney, Malcolm Hughie; "Booloo", Toolibin. Dcuble, James; 2 Fifth Avenue, South Perth. Douglas, Athol Mardon; 10 Nollamara Avenue, Nol-

- lamara.
- Douglas, Robert John Bremer; 38 Goldfields Road, Castletown, Esperance. Downs, Peter; 58 Goodliffe Street, Norseman. Dowinton, B. E.; Lot 1945, Corbett Place, South Hedland.
- Drage, D. C.; 28 Albany Highway, Mt. Barker. Draper, Alexander Taylor; 8 Woodrow Street, Carey
- Park.
- Ducey, Timothy Joseph; 57 Dempster Street, Butey, Informedia Street, Street, Esperance.
   Duff, Ronald; C/- Amax Bauxite Co., 180 St. George's Terrace, Perth.
   Duffy, Kevin John; 24A Gartwick Street, Port

Duffy, William D.; 20 Mile Peg, Wanneroo. Durrant, P. S.; 14 Nicholls Avenue, Newman. Edmondson, Francis Charles; Unit 78, Kings Way

Gardens, 38 Kings Park Road, West Perth. Edmondson, Thomas Slater; 36 Archdeacon Street,

Edwards, Keith Austin; C/- P.O. Box 25, Broome. Edwards, Ronald William; Horseshoe Ton Mine, Marble Bar.

Ellard, Donald Arthur; C/- Post Office, Newdegate. Elliott, James; 19 Medula Place, Wanneroo.

Emiliani, Mario Roberto; 62 Beach Road, Bunbury. Evans, Allan Wallace; Kenilworth, West Brookton. Evans, George Henry; P.O. Box 20, Dowerin.

Ewart, Alexander John; 5 Grace Street, Ferndale. Ewart, John; 5 Grace Street, Ferndale. Farrell, Francis Robert; 6 Regent Street, Collie. Fenn, Trevor George; C/- Post Office Box 65,

- Fetzer, Joseph Andrew; 105 Penzance Street, Bassendean.
- Fickling, George Henry; Mingenew. Fitzhardinge, J.; Box 16, Dongara.
- Fleay, Thomas Owen; Toodyay.

1652

- Fletcher, Allen James; 13 Bateman Street, Mt. Pleasant.
- Ford, Denis Berwick; Box 10, Goomalling.
- Ford, Keith Donald; P.O. Box 388, Albany. Ford, John Robert; 64 Sutherland Street, Port Ford, Hedland.

- Hedland. Fowler, Graham Edwin; Box 55, Tammin. Frank, F. A.; Karribank Motel, Porongerup. Freebairn, Felix Stanley; Kulin. Frost, George; Lot 311, Loftus Street, Forrestdale. Fry, G. W.; Geraldton. Fuller, Phillip J.; 1 Ruth Street, Como. Furniss, H.; R.M.B. 335, Kojonup. Galvin (Dr); 19 Moore Street, Port Hedland. Gardiner, Frederick William; 20 MacMahon Street, Bockingham Rockingham.
- Gardner, Robert Ernest; P.O. Box 152, Kellerberrin.
- Gardiner, S.; Wellington Mill.
- Garratt, Ernest John; 255 Vincent Street, Leederville.
- Gibb, Walter Andren; F12, Cale Court, 26 Baldwin Street, Como.
- Gibbs, Albert John; Gibbs Road, Wanneroo.

- Gibbs, Charles Euston; Gibbs Road, Wanneroo. Gibbs, Earl Neville Alfred; Boyup Brook. Gibellini, Ernest Anthony; "Vampos", Palgarup, via Manjimup.
- Gifford, Frederick Albert; Jayes Road, via Bridgetown.
- Gilbertson, John; C/- Lion Park, Wanneroo.
  Gilchrist, James Wesley; 120 Great Eastern Highway, Belmont.
  Gilchrist, John Cheal; Pingelly.
  Gillzan, Ronald John; Box 77, Kulin.

- Gillzan, Ronald John; Box 77, Kulin.
  Gill, J. F.; Lot 4, Stoneville Road, Mundaring.
  Gillam, D. P.; C/- Seaforth, P.O. Box 74, Gosnells.
  Godfrey, E. G.; 17 Moyhan Road, Wattleup.
  Glass, Reginald Alexander Charles; Murchison River, c/o Post Office, Geraldton.
  Glass, William John; 116 George Road, Geraldton.
  Glasson, Colin Andrew; 522 Fitzgerald Street, North Perth.
- North Perth.

- Goldsmith, Robert Haward; Box 171, Wagin. Gordon, Stuart; Box 9, Kellerberrin. Graham, Frederick John; West Pingelly. Graham, John Vincent; Post Office, Clackline. Graham, Ross; 81 Alexander Street, Wembley. Greenslade, John Turner; Lewis Road, Forrest-field field.
- Gribble, Reginald Charles; "Long Acres", Wickepin. Grover, Victor Francis; Coogee Road, South Coogee.
- Guest, Kenneth John; Grass Patch.
- Gunson, L. G.; Walpole, Nornalup National Park, Coalmine Beach, via Walpole.
- Gurney, H. R.; Moopina Station, Eucla.
- Haldane, Andrew Donald; Mardi Station, Onslow. Harold, Kemp Hall; Mindarie Pastoral Co., Wan-
- neroo. Hall, Herbert Ellerton; c/o Samaust Pty. Ltd., 10 Stirling Highway, Nedlands. Hall, Thomas Cavers; Wellington Mill, via Dar-
- danup.
- Hallatt, Willis; Henley Street, West Swan. Hamdorf, Ray; 25 Morriett Street, Attadale.
- Hamlett, Frank James; Roebuck Plains Station, Broome.
- Hammond, Lance; 6 Pilkington Street, Port Hedland.
- Hammond, Ronald Pearson: 2 Lesser Street, West Leederville,
- Hanekamp, Bessel; Box 87, Manjimup. Harapeet, Erroll Vivian; c/o Agriculture Protection Board, Jarrah Road, Bentley. Hardie, P. G.; Boodarie Station, Port Hedland. Hardie, R. G.; 79 Tyler Street, Joondanna. Harding, David Ernest; 3 Centenial Avenue,

- Harvey
- Harper, Hillesden; Northam.
- Harris, Allan Robert; "Nammen", Dandaragan.
- Harris, Alvin Seth; Railway Parade, Glen Forest.

- Harris, George Bennet; 66 Sayer Street, Midland Junction. Harris, John William; 52 Great Northern Highway,
- Middle Swan. Harris, L. S.; 342 Willow Road, Tom Price.
- Hart, Sandra Alyson; 64 Swanview Road, Green-
- mount. Hartley, Gordon Reginald; 7 Porter Street, Gwelup.
- Harvey, Sydney Melville; 12 Bruning Road, Manning.
- Hastie, John William; Jingaling Brook, 42 Mile Peg, Perth-Toodyay Road, Toodyay. Hawkins, G. J.; Garden Island.
- Haworth, James; P.O. Box 63, Coorow.
- Haydock, Stephen; Lot 403, Lofties Street, Forrestdale. Haynes, Trevor Jonas; "Poorancup", Frankland
- River, via Cranbrook.
- Heath, L. A.; Depot Springs Station, via Sandstone.

- Hebb, Ronald James; Muja, via Collie. Hell, Gary R.; Lot 4, Edward Street, Kenwick. Henwood, David Anthony; Burnside, Coolup. Herridge, Allen Stanley; Goomalling Road, Goo-
- malling.
- Hetherington, Robert; 163 Gregory Street, Geraldton.
- Hettner, John David; R.M.B. 217, Kojonup. Hicks, Cone; 16 Millstream Way, Pannawonica.
- High, Robert Laidlow; 5 Homewood Street, Clovererdale.

- Higham, John Bateman; Burt Street, Albany. Hill, Allan Frederick; 42 Attra Street, Balcatta. Hill, Raymond; P.O. Box 84, Morawa, Pintharyka, via Morawa.
- Hind, Eric; Burracoppin. Hind, G. B.; c/o Agriculture Protection Board, Kalgoorlie.
- Hitchen, Gwyn Elystan John; 29 Charles Street, South Perth.
- Hitchins, Howard Hocking; 7 Bastom Street, Carnarvon

- Hobbs, A. W.; c/o Shire of Coorow. Hodgson, Henry John; Kulin. Hodgson, Joseph Renwick; Mayfield Road, Waroona.
- Holben, Mervin; Post Office, Cadoux. Homan, Reginald James; 26 McCallum Crescent, Applecross,

Woodlands.

Inkster.

gine.

Jefferies,

gine 6758.

Geraldton.

Kellerberrin.

Bulong, via Kalgoorlie.

cross.

- Honey, Alfred George; Bindi-Bindi. Horley, Graeme Francis; Duranillin. Horley, W. H., 19 Derick Street, West Busselton. Horton, H. J.; "Curara", Gingin.
- Humbertson, David Lloyd; 15 Martin Avenue, Riv-
- ervale. Humphrey, William; 26 Turner Street, Kalgoorlie.
- Hunt, John Leslie; 35 Kingsmill Street, Port Hedland.
- Hunter, Lindsay Diack; c/o Mt. Hawthorn Primary School, Mt. Hawthorn. Hurley, Brian John; 14 Blackbutt Street, Kam-
- balda. Hutchinson, Brian John; 11 Birchwood Avenue,

Ingram, David Joseph; Admiral Road, Bedfordale.

Jackson, Richard Charles; c/- Post Office, Nulla-

James, J.; Roy Hill Station, c/- Post Office, Nulla-

James, T. O.; P.O. Box 103, Kulin 6365. Jarvie, A. D.; Walyunga National Park, c/- Post

Johansson, Erick; c/- M.R.D., Carnarvon. Johns, Douglas Haig; Box 54, Narembeen. Johns, Norman Henry; 52 Kentail Road, Apple-

Johnston, L.; P.O. Box 2, Midland. Johnson, Sidney Arthur; Box 92, Post Office,

Jones, Charles Bartin Cecil; Hampton Hill Station,

Jolliffe, F. H.; Gifford Street, Dunsborough.

Office, Upper Swan. eries, Trevor Stanley; 166 Anderson Street,

Melville. Jack, B. J.; 214 George Road, Geraldton.

Raymond John; 22 Shelshaw Street,

- Jones, Hugh Joseph; 47 King George Street, Innaloo
- Jones, Kenneth; 4 Ashburton Avenue, Paraburdoo. Jones, Robert Henry; 46 Parkside Avenue, Mount
- Pleasant. Jones, William Leonard; 5 Gummow Street, Hamilton Hill.
- Joyce, Arthur Frank; "Wannery" Box 34, P.O., Moora.
- Jury, Richard J.; 29 McRae Road, Kalamunda.
- Keall, J. A.; 21 Circe Circle, Dalkeith.
- Keddie, Neville Scott; 35 Forrest Street, Bunbury.
- Keddy, Norman Wilfred; 47 Oberthur Street, Kalgoorlie.
- Keely, Michael Southwell; Lot 43 Hillcrest Road, Mundaring.
- Keighly, Walter Leonard; Lake Biddy, via Lake Grace.
- Kelly, Arthur Ralph; Pemberton.
- Kemp, Edwin James; Donnybrook.
- Kennedy, Murray Alfred; Millstream Station, Roebourne.
- Kennedy, Ramon Reginald; Millstream Station, Roebourne.
- Kennedy, Reginald Robert; Millstream Station,
- Reihedy, Acginald Tooler, Lines Line Roebourne. Kent, Morton Norris; Box 45, Esperance. Kerswill Michael Reginald Charles; c/- Vander Platt, North West Highway, Carnarvon. Kielbick, Michael; c/- Main Roads Department,
- Moora.
- Kilpatrick, Robert Wilson; P.O. Box 124, Narrogin. Kilverton, Thomas Conway; 21 Lindhurst Street,
- Morley.
- King, Norman Edward; Yealering.
- King, Percy Owen; "Caraban", via Gingin. Knapp, Ronald Vaughan; "Allandale", Darkan.
- Knox, John Leo; Toolibin. Kowald, Conrad Raydo; "Crystal Brook", via Kojonup.
- Kroll, Noel George; 17 Pinaster Street, Coolbinia. William Harley Burgis; Polelle Station, Lacy,
- Meekatharra. Lamont, James Scott; Holt Rock, via Newdegate. Lane, Terrance Robert; 41 Morago Crescent, Lane,
- Cloverdale. Lange, Benno Edwin; King River, via Albany.
- ge, Charles David Alwyn; Ambulance Centre, Bunbury. c/- St. John Lange,
- Lange, Ernest Oscar; Pingelly.
- Langford, Roger Anthony; Mundrobella Motel, Norseman.
- Lapham, W. J.; Selwyn Street, Yalgoo. Last, Leslie Arthur; Lot 32, Robertson Road, Wanneroo.
- Lavelle, Keith E.; 42A Starr Street, Carlisle.

- Layton, H.; Meekatharra. Ledger, David; Meda Station, Derby. Lee, John Frederick; 31 Crawshaw Crescent, South Como.
- Lee, John Graham; Toolibin, East Narrogin. Lee Steere, Herbert Harold; Koonmarra Station, Meekatharra.
- Leete, James Cecil Betts; Bamboo Spring Station, via Meekatharra.
- Lehmann, Robert Morris; "Westholme", Cranbrook.
- Leonard, Dennis John; Box 25, Carnamah. Leonard, H. V.; 171 Wellington Street, Mosman
- Park.
- Leslie, R. K.; 1 Coppin Place, South Hedland. Lewis, Malcolm Alfred; 14 Bedfordale Hill Road,
- Armadale.
- Lewis, Vernon Alfred; 37 Planet Street, Carlisle. Liddicoat, John; 33 Loxwood Street, Balga. Lilford, Frank; Peaceful Bay, via Denmark. Lister, George Francis; Widgiemooltha. Lofthouse, T.; 24 Gray Street, Narrogin. Lograp Bichard Alexander: Gibbs Boad Wannero

- Logan, Richard Alexander; Gibbs Road, Wanneroo. Logan, Geoffrey A.; 58 Hampton Street, Roebourne. Logue, Major Lochier; Walkaway.
- Loveridge, Ralph: 20A Leschenault Street, Lockyer, Albany.
- Luff Peter; 61 Dunrossil Street, Wembley Downs. Lupp, Louis Charles; 5 Round Drive, Katanning.
- Lymon, Alfred Gordon; 16 Aidgate Street, Mandurah.

McAullay, Darral Cedric; P.O. Box 25, Onslow. McCooke, Alexander Hector; "Lakeview", Brookton.

1653

- McCorkill, Douglas Gordon; Lot 1101, May Drive,
- Mt. Yokine. McCulloch, James Matthew; Hopetoun. McCutcheon, James Hugh; "Beachborough", Wonnerup, via Busselton.
- McBride, Peter Field; 55 Ridge Street, South Perth.
- McCarthy; Lot 14, Lyon Road, Jandakot. McClellan, Leslie John; 17 Jean Street, Busselton. MacDonald, D. D.; 15 Lefroy Street, Exmouth. McDonald, William Grant; 8 Sydney Hall Street,
- Narrogin. McGrath, Michael Joseph; Koordarrie Station,
- Onslow. McGregor, G. W.; Box 207 Bussell Highway, Busselton.
- McGuire, Father John; Beagle Bay Mission, P.O. Box 177. Broome 6725. McIlroy, William Arthur; "Bodmari", Esperance. McKenna, Leonard Neil; 12 Goldsworthy Road,
- Claremont.
- MacKenzie, D. H. A.; 70 The Esplanade, Esperance. McLarty, E. H.; "Edevale" Pinjarra. McLean, F. S.; "Rossmore" via Northam. McLellan, Malcolm Stuard L.; 16 Leeder Street,
- McLevie, W.; "Carawatha" Tambellup. McLevie, W.; "Carawatha" Tambellup. McMicking, John C.; P.O. Box 58, Wyndham. McPhee, Hector Henry; "The Red Dam", Lake

- Camm. MacPherson, Lindsay Cue; Ningham Station, via Wubin.
- McPherson, Norman Douglas; 108 Croydon Road, Roleystone.
- McTaggart, Lachlain; Bidgemia Station, Gascoyne Junction. Mahar, T. W.; 17 Maria Street, Mandurah.

- Main, David E.; 52 Pastore Street, Pingelly. Maley, Robert Lawrence; C/- Lore Vien Mine, Timiston.
- Mann, Geoffrey Dene; 32 Weld Street, Claremont. Manson, Colin Ross; 3 Grant Place, Port Hedland. Marshall, Ian O.; 93 Chidlow Street, Northam.
- Martin, Miles Maxwell; 53 Reynolds Road, Mt. Pleasant.

- Martin, Robert Milton; 14 Balney Street, Balga. Martin, R. S.; 28 Lola Place, Mandurah. Maslen, John Andrew; Marduthuna Station, Carnarvon.
- Mathews, Arthur Greenwood; 50 Douglas Avenue, South Perth.
- Matthews, Edmund; "Coondee" John West Brookton.
- Matthews, Roy Herbert; 129 Tyler Street, Tuart Hill.
- Meadows, George John; Flat 5, Maroonah Parkway, Crawley.
- Meadows, John Richard; 3 Meredith Way, Dianella.
- Menchetti, Lelio Angelo; 23 Mile Peg, Wanneroo. Mercer, David Fisher; 46 Westfield Road, Kelmscott.
- Michael, Lindsay Harry; RMB 321, Cranbrook, 6321.
- Miller, Frederick Bruce; Box 47, Dowerin.

Dwellingup

Borden.

Park.

Mitchell, R. G.; Mulyee Station, Port Hedland.

Moir, Douglas John; Cape Riche, via Borden. Moor, Geoffrey Arnold; 4 Kelvin Street, Maylands. Moore, Ernest James; 674 Marginate Crescent,

- Mills, Avon William; Box 446, Dangin. Mills, Thomas Avon; P.O. Box 446, Dangin. Milroy, Ian Ross; 23 Venn Street, Collie. Mitchell, Charles Bremer; "Carla Mia" Dininup. Mitchell, C. R. G.; Mulyee Station, Port Hedland.
- Mitchell, Glen Valentine; "Bickley Park", Donnybrook.

Moore, Amos Giaus; Miller's Point, Bremer Road,

Morgan, Albert Edward; 86 Rifle Street, Wagin. Morrel, Aubrey John; P.O. Box 24, Meckering 6405.

Mortimer, Robert; Upper Swan. Morton, A. C.; View Terrace, Darlington. Mowatt, W. J.; Napier Road, South Wanneroo. Moylett, Anthony; 9 Tyne Court, Safety Bay.

Muir, Barry Gordon; 45A Armagh Street, Victoria

Muir, Graham Donald; Mordallup, Manjimup. Mullighan, Brian Charles. Murdoch, James Peter Kenyon; Exmouth—Civil

- Commissioner, Shire of Exmouth.
- Murfit, Hester George; 56 Coronation Street, Merredin.
- Murray, I.; 25 Lowther Terrace, Mt. Yokine.
- Murray, John Beresford; 22 Stock Street, Mullewa.

1654

- Mutton, Arthur Henry Nute; Box 26, Wickepin. Myers, Frederick George; "Myeralla", Wubin. Nairn, P. W.; Cardup Estate, Byford. Navarra, Martin Eusebius; 221 Woodside Street,
- Doubleview. Neech, W. T.; 43 Kingsmill Street, Port Hedland. Newing, Peter Edward; Box 39, "Lemana" Tambellup.

- Newland, C. W.; Silvania Station, Meekatharra. Newman, Neil; C/- Post Office, Coolup. Newton, Phillip Bruce; 298 Preston Point, Attadale.
- Nicholls, Catherine Alexis; 15 Circe Circle, Dalkeith. Nicholson, William; Bonnie Doon, Moorine Rock.
- Noak, R. A. P.; East Bullsbrook. Nutley, Phillip Edward; Benger.
- Noris, A. W.; 42 Janet Road, Safety Bay. North, D. E.; Cnr. Murdt Road and Pellew Street, Exmouth.
- Noseda, Basil O. S. B.; New Norcia
- Oakley, Phillip Alfred; Mount Phillip Station, Carnarvon.
- O'Connor, Roderick Edward Yelverton; Annean Station, Meekatharra. Offer, Ian Whiteman; Benger.
- Offer, Lloyd Whiteman; Hamilton Road, Waterloo, 6228.
- Ogden, John Edward. Oliver, Arthur Leslie; "Beverley Times" Office, Beverley.
- O'Meara, Joseph Patrick; P.O. Box 151, Wongan Hills, 6603. Orchard, L. (Mrs); Kulja, 6470.
- Pache, Lenard Harold; 76 Gertrude Street, Ger-
- aldton.

- Packard, W. J.; Coyrecup, via Katanning.
  Palmer, John Graeme; 37 Mitchell Street, Bentley.
  Panizza, B. A.; Ethel Creek Station, Meekatharra.
  Panton, Ernest Edward; cnr. Nugent Street & Wandoo Crescent, Wongan Hills.
- Papaila, John E.; Penguin Island, Rockingham (13)
- Parke, George; Donnybrook. Parker, Hector Austin; 86 Leymour Street, Busselton.

- Parker, T.; c/o Post Office, Onslow. Parkin, E.; Ferguson. Parkin, O. E.; Napier Road, Wanneroo.
- Parsons, Edward William; Mia Mia Station, Car-
- narvon. Pascoe, Charles Henry James; 128 Kent Street, Rockingham.
- Passfield, Alfred James; Cervantes. Patterson, John Malcolm; "Burnbrae", Pingrup.
- Paterson, Robert Andrew; 20 Gibson Street, Mandurah.
- Paterson, William Murray Pryde; Yarraloola Sta-tion, Onslow.
- Payne, Norman Roy; Boyanup.
- Paynter, Raye Yvonne; c/o Post Office, Clackline.
- Pell, Arthur William Terrence; 10 Saunders Street, North Beach.
- Pember, C. C. F.; Ampol Road House, Dongara.
- Pennington, Arthur Stanley; South Wandering Road, West Pingelly. Petchell, Keith; Morbining, Beverley.
- Peters, Allan Findlay; Argyle Downs Station, via Wyndham.
- Philliphoff, Jack; 23 Lynn Street, Triggs Island. Pink, Robert Lance; Ampol Overlander, Hamelin Pool.
- Polkinghorne, Ira Garfield; Welbungin.
- Pollard, Doreen Mabel; Lot 142, Reynolds Street, Hopetoun.
- Popplewell, Alfred Hawksworth; "Attunga", Box 86, Moora.
- Potts, Colin Herbert; 16 Cheviot Street, Morley
- Powell, Arthur George; Box 61, Jarramungup 6337. Power, Gregory James; 20 Boulder Street, Bentley.

- Power, Trevor Wilfred; Marribank Baptist Mission, Katanning.
- Pratt, Herbert Lister; Forrestdale.
- Press, G.; Yanchep National Park, Yanchep.
- Price, Arthur Andrew; Boddalin.
- Prior, Montague; Kalannie. Pufcas, Jerry, 376 Charles Street, North Perth. Quilty, Basil John; Bedford Downs Station, via
- Wyndham. Radeliffe, W.; 35 Kallaney Street, Kalgoorlie. Randall, Sidney Alfred; Hopetoun.

- Reading, Stanley Nelson; Flat 7, Brine Place, 6 Talson Street, Balga 6061.
- Rees, Sydney Wynn; 17 Outram Street, West Perth. Reid, Bryan John Spencer; Forrest River Mission,
- via Wyndham. Reid, D. R.; c/o Western Mining Corporation Ltd., Leonora.
- Reilley, Ernest James Richard; Hotel Civic, Beaufort Street, Inglewood.
- Reynolds, Arthur William, Baandee, Merredin. Reynolds, Wanda Gloria (Mrs.); Baandee, Merredin.
- Riley, Julius Pablo; Mooliabeenie.
- Robert, George; Hall's Creek Shire Council, Hall's Creek
- Roberts, Clarence Charles; Box 10, Bullfinch.
- Roberts, Sean John; 8 Namon Street, North Perth.
- Robertson, Charles Marshall; Wagerup. Robinson, J. W.; P.W.D., Camballin, via Derby
- Robinson, Reginald James; Cardabia Station, Car-
- narvon.
- Roche, Andrew Robert; c/o Post Office, Lyall's Mill, via Collie. Roe, J. F.; "Noonda" Piawaning. Rogers, Christofer Frederick; 18 Hancock Street, Mandurah, P.O. Box 165, Mandurah. Rogers, Frank Arthur; 51 Second Avenue, Clare-

- mont.
- Rogers, W. J.; 54 Eastcott Street, Yarloop.
- Rome, John Joseph; C/- Post Office, Bindoon. Rose, Richard Jeffes; Quantum Downs, via Derby. Ross, Donald Barker; Sandstone.
- Rowell, Robert; Derby.
- Russell, Michael John; Cervantes via Jurien Bay, Lot 86, Iberia Street.
- Saar, Alexander John; 106 Woodrow Avenue, Dianella.
- Sandford, Jack Tipton; Fitzroy Crossing. Sanz, Father S.; Superior, Kalumburu Mission, via Wyndham.
- Saville, James Michael; C/- A.N.Z. Banking Group Ltd, Beverley.

- Scott, Erle Eugene Augustus; "Maryville", Elgin. Scott, Irwin George; Box 27, York. Scott, Keith William; Billabong Station, via Mullewa.

Scott, Terry; 34 Railway Parade, Margaret River. Scott, W. G.; Box 27, York 6302. Scott, Walter; "Ashvale", Elgin. Searles, James; Lefroy Avenue, Herne Hill. Sefton, Robert James; 8 Chesson Street, Alfred

Belmont.

Mullewa 6630.

Dianella 6062.

Maylands 6051.

Esperance.

Albany.

- Cove. Senior, T. C. M.; Lake Mason Station, Sandstone. Severin, Adrian Clifton; 38 Abernethy Road,

Sewell, Cecil Augustus; "Noombling" West Pingelly.

Sharpe, Christopher Charles; Wooreen Station, via

Shaddick, Lloyd Norris; Marshlands, West Pingelly.

Shaw, James Joseph; Nornalup. Sheppard, Richard John; 7 Remington Street,

Shilling, David Alan Hardie; 40 Wylie Crescent,

Shine, Terence John; McAlinden. Silbert, Lindsay Malcolm; 13 Inverness Crescent, Mt. Lawley.

Simenson, Jos; 137 Vincent Street, North Perth. Simmons, Edward; 6 Hay Street, Albany. Simmons, Robert Thomas; Flat 21, Maycrest Court,

Simpson, Andrew Downie; Box 74, Wickepin. Simpson, John Roy; Department of Agriculture,

Sims, Eric Ronald; 36 Brown Avenue, Embleton.

Sinagra, James Vincent; 17 Chil Grove Way, Balga.

Singleton, E. G.; P.O. Box 312, Busselton. Skinner, R. J.; P.O. Box 73, Wittenoom. Skoss, Jesse Dave; Manjimup High School. Skuthorpe, Robert Archibald; Brooking Springs Station, Fitzroy Crossing, West Kimberley District. Slattery, John A.; 55 Stirling Street, Bunbury. Smith, Aubry Bernhard. Smith, C. R.; Quangellup Road, Mt. Barker. Smith, Frank William; "Yarra Lena", Cranbrook. Smith, Grant Alton; Dampier Terrace, Broome. Smith, Noel Summerhayes; Towrana Station, Carnarvon. Smith, Raymond Vince; 39 Reserve Street, Wembley. Smith. Ronald Keith; Chocolate Hills, Beverley. Softly, Arthur; 10 Siddons Way, Booragoon. Solomon, Lawrence Monger; Box 21, Meckering. Somerset, Henry Charles Fitzroy; Balingup. Spaven, Hector George; Box 26, Beverley. Spencer, Archie Douglas; Mines Department, Port Hedland. Spurge, John Charles; 7 Cann, Road, Attadale 6156. Stanley, B.; Box 87, Brunswick Junction.

Stanley, Donald Edgar; "Bungadale", Kalannie. Stevenson, Wilfred Lawrence; Lot 49, Torgui Road, Coolbellup. Torguil

Stewart, George Arthur; 19 Ogden Street, Collie. Stewart, Joseph Tindall; Uganda Road, Lake Gnangarra.

Stewart, S. H.; Roc-Location 411, Pingaring. Stone, Ronald James. Stone, Ronald Leslie; 70 Mindara Drive, Newman. Strawbridge, Ralph; 344 Barker Road, Subiaco. Strugnell, Leslie Peter; C/- Interquip Pty Ltd, Coolgardie Road, Kalgoorlie.

Stubbs, R. L.; Leopold Downs Station, via Derby. Styles, Colin; 31a Bricknell Road, Attadale. Stuart, James; C/- Leopold Downs, Fitzroy Crossing.

Sudholz, Herman; Box 59, Brookton. Summers, Norman Clare; "Green Grove", Dongara. Summer, Charles George; RMB 373a Dinninup 6245. Sutton, Thomas; 3-5 Allenby Street, Koorda. Swann, Eric Winton; Kanandah P.M.B. Kalgoorlie. Swanson, Alexander John; 3a Reddington Way,

Brentwood.

#### NATIONAL PARKS AUTHORITY ACT, 1976.

National Parks Authority of Western Australia, Nedlands, 25th May, 1977.

HIS Excellency the Governor in Executive Council acting pursuant to the National Parks Authority Act, 1976, has been pleased to approve of the regulations made by the National Parks Authority of Western Australia and set forth in the schedule hereto.

Dr. FRANCIS G. SMITH, Director of National Parks.

#### Schedule.

#### NATIONAL PARKS AUTHORITY REGULATIONS.

#### PART I.-PRELIMINARY.

Citation. 1. These regulations may be cited as the National Parks Authority Regulations.

Arrangement. 2. These regulations are divided into Parts as follows-

PART I.-PRELIMINARY.

PART II.-PUBLIC ACCESS TO RESERVES.

PART III .-- USE OF VEHICLES, HORSES AND AIRCRAFT ON RESERVES.

PART IV .- BOATING AND SWIMMING.

- PART V .--- PROTECTION OF FLORA, FAUNA AND THE ENVIRONMENT.
- PART VI.-CAMPING.
- PART VII.--OFFENSIVE BEHAVIOUR.

PART VIII.-MISCELLANEOUS.

SCHEDULES.

Definitions,

3. In these regulations unless the context otherwise requires-"authority" means permission to do any act, matter or thing given verbally or in writing by the Authority or an authorised person;

- "authorised person" means— (a) a ranger or honorary ranger; (b) an officer or employee of the Authority; or
  - (c) any cave guide or other person authorised by the Authority to act on its behalf;

"caravan" means any vehicle adapted or designed for camping or capable of being used for a dwelling or for sleeping

purposes whether wheels are attached to the vehicle or not; "cave guide" means a person authorised by the Authority to conduct or supervise visits to a cave on a reserve;

"drive" includes ride;

"fauna" means any form of life other than plant life and includes the eggs and immature stages of fauna;

"fish" means any marine or fresh water fish or crustacean or any other form of marine animal life;

"flora" means any form of plant life (including flowers, shrubs, palms, trees, ferns, fungi, creepers and vines) and includes any part of flora and all seeds and spores thereof;

"permission" means permission of the Authority first obtained and expressed in writing;

"regulation" means one of these regulations;

"reserve" means any land vested in or under the control and management of the Authority and includes any such land that is declared to be a National Park pursuant to section 18 of the Act and any land that is the subject of an agreement entered into by the Authority pursuant to section 21 of the Act;

"subregulation" means a subregulation of the regulation in which the term is used;

"the Act" means the National Parks Authority Act, 1976.

- "traffic sign" means a sign, marking or notice displayed by the Authority pursuant to regulation 8;
- "vehicle" has the same meaning as it has in and for the purposes of the Road Traffic Act, 1974, but does not include an animal being ridden.

#### PART II.—PUBLIC ACCESS TO RESERVES.

Restriction of public access.

4. The Authority may by notice—

- (a) erected near any walking track or footpath in a reserve;
- (b) erected at the entrance to any reserve, or part of a reserve or cave within a reserve,

close that road, track, footpath, reserve, part of a reserve or cave to members of the public for such period and for such purpose as the Authority thinks fit.

Improper entry.

#### 5. (1) A person shall not without authority-

- (a) enter or attempt to enter any reserve other than through an access provided by the Authority for that purpose;
- (b) enter or remain in any part of a reserve that is for the time being closed to members of the public;
- (c) use any walking track or footpath that is for the time being closed to members of the public pursuant to regulation 4;
- (d) enter any place on a reserve set apart for the cultivation of flowers, plants, shrubs or young trees, or step or walk upon or jump across any bed or plot on a reserve in which flowers, plants or shrubs are growing;
- (e) enter any cage, pound or enclosure for the confinement of animals on a reserve.

Penalty: \$20.

(2) Where an entrance to a reserve is controlled by a gate a person shall not without authority enter the reserve through that gate unless the gate has been lawfully opened by an authorised person.

Penalty: \$50.

(3) A person shall not without lawful excuse enter any enclosure or area on a reserve in which a dwelling house or a vehicle, plant or machinery shed is located.

Penalty: \$50.

Entry to caves.

6. (1) A person shall not without permission enter any cave within a reserve unless he is accompanied by a cave guide and has paid to the cave guide or to another authorised person the fee determined by the Authority for entry to that cave.

- Penalty: \$100.
- (2) A person shall not smoke in any cave within a reserve. Penalty: \$20.

#### PART III.—USE OF VEHICLES, HORSES AND AIRCRAFT ON RESERVES.

Entry of vehicles.

Traffic

Prohibition

of certain

classes of

vehicles.

signs.

7. A person shall not drive or bring a vehicle into a reserve except on payment of the fee (if any) prescribed by these regulations for the entry of vehicles of that class to that reserve.

Penalty: \$100.

8. The Authority may erect or display signs, markings or notices regulating the use of roads and tracks on a reserve by vehicles and regulating the manner in which vehicles shall be driven on such roads and tracks.

9. (1) A person shall not without authority drive into or within, or bring into or have within a reserve—

- (a) a motor vehicle that is neither licensed under the Road Traffic Act, 1974 nor the subject of a permit issued under section 26 of that Act;
- (b) an omnibus or other motor vehicle equipped to carry more than eight passengers;

- (c) any vehicle (whether laden or not) ordinarily used for the carrying of goods, materials, merchandise, produce, machinery, freezers or other plant;
- (d) any earthmoving, drilling or cultivating vehicle or equipment.

(2) Paragraph (c) of subregulation (1) does not apply to a caravan or to a trailer that is being used for the carriage of picnicking or camping equipment.

Traffic

10. A person shall not without authority drive or have a vehicle, or suffer, allow or permit a vehicle in his possession to be driven, on any part of a reserve other than—

- (a) a formed road;
- (b) a parking area set aside by the Authority; or
- (c) a track approved by the Authority for use by vehicular traffic.
- Penalty: \$500 or, if the offence is committed on a bridle track, walking track, footpath, special area or wilderness area, \$1 000.

Closure of roads and tracks.

Traffic laws apply. 11. (1) Notwithstanding anything contained in regulation 9 or 10 the Authority may by traffic sign close a road or track on a reserve to—

(a) vehicles of all classes;

(b) vehicles other than those of a class or classes specified in the traffic sign; or

(c) vehicles of a class or classes specified in the traffic sign, for such period and for such purpose as the Authority thinks fit.

(2) A person shall not without authority drive a vehicle or suffer, allow or permit a vehicle in his possession to be driven on any road or track that is for the time being closed to vehicles of that class pursuant to subregulation (1).

12. (1) A person driving or in charge of a vehicle on a road or track on a reserve shall not do any act that would be a breach of any law of the State if that road or track were a "road" for the purposes of the Road Traffic Act, 1974.

Penalty: \$100.

(2) A person shall not drive a vehicle on a reserve in a dangerous or careless manner or without all reasonable consideration for other persons, vehicles or animals in the vicinity.

Penalty: \$200.

(3) A person shall not drive a vehicle at a speed in excess of ten kilometres per hour in any parking area, picnic site or camp site on a reserve.

Penalty: \$100.

(4) A person driving or in charge of a vehicle on a reserve shall—

 (a) obey every signal, order or direction addressed to him by a police officer or an authorized person in relation to the movement or control of traffic or the parking or standing of vehicles;

(b) comply with all traffic signs.

Penalty: \$200.

Parking of vehicles.

13. (1) A person shall not without authority park a vehicle, or cause or permit a vehicle to be parked, on a reserve other than in a part of the reserve set apart by the Authority by suitable notices or signs as a parking area, picnic site or camp site or on the side of the carriageway of a formed road.

Penalty: \$200.

(2) A person shall not park any vehicle, or cause or permit any vehicle to be parked, in a part of a reserve set apart by the Authority as a parking area during any hours specified by notice at the parking area and at the entrance to the reserve as hours during which the parking of vehicles in that parking area is prohibited.

Penalty: \$200.

Removal of vehicles. 14. (1) A vehicle that is-

- (a) parked contrary to regulation 13 or in such a position as to interfere with traffic or obstruct other vehicles on a reserve; or
- (b) apparently abandoned on a reserve,

may be removed by an authorized person to a place whether on or off the reserve appointed by the Authority for that purpose or, if no such place has been appointed, to a place on or off the reserve determined by the authorized person.

(2) A person removing a vehicle under the authority of this regulation is entitled to take such action whether by way of unlocking, entering by any means, driving or towing the vehicle or otherwise as may be reasonably necessary for the purpose of effecting the removal.

(3) The owner of a vehicle removed by the Authority under this regulation shall pay any costs incurred by the Authority in removing it and neither the Authority nor any authorized person shall be liable to the owner of the vehicle for any loss or damage arising out of or in consequence of the vehicle being so removed.
(4) The Authority may retain possession of a vehicle removed under this regulation until any amount payable under subregulation (3) is paid.

Horse riding.

15. A person shall not without authority ride or have any horse on a reserve except on a road or track open for use by vehicles or on a bridle path or other area set aside by the Authority for the riding of horses.

Penalty: \$200.

Aircraft, etc. 16. Except in an emergency a person shall not without permission—

(a) land or touch-down an aircraft or helicopter on a reserve; or

 (b) take off or ascend from, or land or touch-down on, a reserve in a glider, hang-glider, kite or balloon.
 Penalty: \$ 1000.

#### PART IV.-BOATING AND SWIMMING.

Authority to be obtained.

17. (1) A person shall not without authority have or use a boat, or row or propel a boat by any means whatsoever, on any lake, river or other waters within a reserve.

(2) The Authority may by a notice or notices posted in such place or places as it thinks fit prohibit the use of an area of waters within a reserve by—

(a) motor boats generally; or

(b) motor boats propelled by motors of a greater capacity than that specified in the notice or notices.

(3) Nothing in this Part restricts the public right of navigation over tidal water.

Navigable Waters Regulations apply. Mooring.

18. Every person using a boat on waters on a reserve shall comply with the provisions of the Navigable Waters Regulations as in force from time to time.

19. A person shall not without authority moor or anchor any boat, or cause any boat to be moored or anchored, or leave any boat unattended, on any waters within a reserve other than at a place set apart by the Authority for the mooring or anchoring of boats. Penalty: \$200.

Launching of boats.

20. A person shall not without authority launch a boat on waters within a reserve—  $\!\!\!\!$ 

- (a) other than at a place set apart for that purpose by the Authority; or
- (b) without paying to an authorised person the fee (if any) determined by the Authority for the launching of boats in that reserve.

Penalty: \$200.

Beaching of boats.

21. (1) A person shall not without authority beach a boat upon a reserve at any place other than a place set apart by the Authority for that purpose.

Penalty: \$200.

(2) Any boat beached upon a reserve shall not be moved, handled or interfered with by any person other than the owner or a person acting with the authority of the owner, but the Authority or a ranger may at any time cause to be removed, or require the owner to remove, any boat wherever placed.

(3) The Authority is not responsible for the care of, or liable for any damage to, any boat wherever beached or moored.

Abandoned boats. 22. The Authority may take possession of any boat that-

 (a) is beached at a place upon a reserve other than a place set apart by the Authority for that purpose;

(b) is drifting unattended, or is sunk; or

(c) in the opinion of the Authority or a ranger, has been abandoned,

and may remove the boat to such place as the Authority or ranger thinks fit, and the Authority at its discretion may sell or otherwise dispose of the boat without any redress to the owner thereof for any loss or inconvenience which he may suffer thereby.

Swimming areas. 23. (1) Notwithstanding any other provision of these regulations, the Authority may set apart areas within a reserve for the purposes of bathing and swimming, and may define any such area from time to time by placing posts at intervals along the shore of the area, and posting a notice or notices indicating the purposes for which the area is so set apart and the times during which it is open.

(2) A person shall not bring a boat of any description into any area set apart pursuant to the provisions of subregulation (1). Penalty: \$200.

Swimming pools.

24.Every person shall, before entering the enclosed area surrounding a swimming pool, pay to an authorised person the fee (if any) determined by the Authority for the use of that swimming pool.

Penalty: \$100.

# PART V .-- PROTECTION OF FLORA, FAUNA AND THE ENVIRONMENT. 25. A person shall not without authority injure, cut, break, deface, pull up, fell, pick, burn, remove or destroy any fiora, living

or dead, on a reserve nor remove any stake supporting any such

Protection of flora.

Bulldozing of tracks, etc.

26. A person shall not without authority-

flora or any label on or near any such flora.

(a) use or drive a bulldozer, grader or other machine or vehicle;  $\mathbf{or}$ 

(b) do any other act,

in such a manner as to make, clear or form a road, track, break, trace or path through a reserve or to widen, shape, reform or realign any existing road, track, break, trace or path through a reserve. Penalty: \$1 000.

Protection of fauna.

27. (1) A person shall not without authority-

- (a) disturb, interfere with, catch or destroy any fauna on a reserve:
- (b) disturb, interfere with or destroy any nest, spawning ground or habitat of fauna on a reserve; or
- (c) use an animal or bird for a purpose mentioned in paragraph (a) or (b) of this subregulation.
- (2) Nothing in subregulation (1) prohibits-
  - (a) the taking of fish by a person for the immediate personal consumption of the person and his family so long as the fish are taken by hand-held rod, line or net, or by drop-net and are taken in accordance with the requirements of the Fisheries Act, 1905, and the regulations thereunder; or
  - (b) the removal or destruction of feral or stray animals or birds.

Weapons, etc.

28. (1) A person shall not without permission-

- (a) carry or discharge any firearm or speargun or any other offensive weapon, device or means for the taking of fauna;
- (b) throw or release any missile or dangerous object or material of any kind:
- (c) carry, make or set any trap or snare for any fauna,

on a reserve.

(2) A person shall not without authority bring onto or have on a reserve any explosive device.

(3) A person carrying any firearm, speargun, weapon, device, missile, object, material, trap or snare mentioned in subregulation (1) or (2) without permission shall surrender it to a ranger when requested to do so.

#### Penalty: \$1 000.

Lighting of fires

29 (1) A person shall not without permission kindle, light, make or use a fire in any part of a reserve other than in a cooking stove in a picnic area or camp site or in a fireplace provided for that purpose.

Penalty: \$300.

30

(2) Nothing in subregulation (1) authorises a person to light a fire in an open fireplace in contravention of the Bush Fires Act, 1954.

Nothing in this Part prohibits the doing of any act in the

A person shall not without authority remove, cut up, damage

Control of declared course of controlling declared plants or declared animals under and in accordance with the Agriculture and Related Resources plants and animals. Protection Act, 1976.

Protection of rocks soil, etc.

Quarrying.

Rubbish.

displace, disfigure, write on or otherwise mark, or interfere with the soil, rocks or turf, on any part of a reserve. 32. A person shall not, without permission, quarry or remove any stone, gravel or earth from any part of a reserve.

Penality \$1 000.

33. A person shall not-

> (a) deposit, throw or leave any rubbish, refuse, paper, glass (broken or otherwise), food or drink container or wrapper, or litter of any kind whatsoever on a reserve except in a receptacle provided for that purpose; or

(b) break any bottle or other glass, china or similar object on a reserve.

Penalty: \$100

Pollution of water.

#### 34. A person shall not pollute or interfere with any waters or water supply on a reserve. Penalty: \$1 000.

Definitions.

PART VI.-CAMPING. 35. In this Part unless the contrary intention appears-

"camp" means to stay or lodge (whether in a camping unit or otherwise) during any period of the night between 9.00 p.m. and 6.00 a.m.;

"camping area" means a camping area set apart by the Auth-ority pursuant to subregulation (1) of regulation 36;

"camping unit" means a caravan or a tent, bivouac or temporary shelter of any kind;

"the ranger" in relation to a camping area means the ranger in charge of the reserve on which the camping area is situated.

Camping areas

36. (1) Notwithstanding any other provisions of these regula-tions, the Authority may set apart areas on a reserve for the purposes of camping and may define any such area from time to time by posting a notice or notices indicating the purpose for which the area is so set apart.

(2) A person shall not without authority camp on a reserve except in a camping area.

Penalty: \$200.

(3) A person shall not camp on a site in a camping area unless he has obtained a licence in writing from the ranger and has paid to the ranger the fee determined by the Authority for camping in that camping area.

Penalty: \$200.

ised persons not to enter camp site.

37. Where a licence has been issued under subregulation (3) of regulation 36 in respect of a site in a camping area a person shall not enter or remain on that site without the consent of the holder of the licence.

#### Penalty: \$200.

38. (1) The following provisions shall be complied with by all persons camping on reserves-

- (a) no structure of any kind of a permanent or semi-permanent nature shall be erected;
- (b) a camping unit shall not be constructed of unsightly materials, nor in a manner likely to be offensive or dangerous to other persons;
- (c) a camper shall keep the site on which he camps in a clean and sanitary condition at all times, and either shall remove all items of rubbish and empty containers from the reserve, or shall deposit them in the receptacles provided.

(2) The provisions of subregulation (1) are in addition to, and not in derogation of, any other provisions of these regula-tions governing the conduct of persons on a reserve.

#### PART VII.-OFFENSIVE BEHAVIOUR.

Damage to property.

Offensive or indecent behaviour.

39. A person shall not without authority damage, disfigure, or interfere with any road, track, footpath, fence, cage, building, toilet, shower, electrical equipment, machinery, reticulation sys-tem, rockwork, watercock, seat, table, barbecue, notice, signboard, post or firefighting or rescue equipment, or any honour box or display case or their contents.

(1) A person shall not whilst on a reserve-

- (a) assault or attempt to threaten or assault any other person; (b) use abusive or insulting language or do or engage in any
- offensive, indecent or improper act, conduct or behaviour; or
- (c) otherwise act in such a way as to cause or be likely to cause a nuisance or annoyance to other persons on the reserve.

Penalty: \$1 000.

(2) A person shall not write, draw, print, publish, record, broadcast, distribute, perform or otherwise disseminate on a reserve any indecent or obscene act or matter of any kind.

Penalty: \$1 000.

Drunken-

A person shall not enter, nor remain upon a reserve when visibly under the influence of alcoholic liquor or any other intoxicating substance.

Unauthor-

General

provisions applying to

camping.

Prohibition on bringing out authority bring onto or consume on a reserve any alcoholic liquor onto reserves. liquor.

Offensive

on entry of stock.

noises.

Penalty: \$200.

42.

(2) Subregulation (1) does not prohibit the bringing onto and consumption on a reserve of a reasonable quantity of alcoholic liquor to be consumed with food.

(1) Subject to subregulation (2) a person shall not with-

Obstruction A person shall not whilst on a reserve wilfully obstruct, 43. and annoyance. disturb, interrupt or annoy any other person in his proper use and enjoyment of the reserve.

> 44. A person shall not whilst on a reserve, by the use of any electronic, mechanical or other instrument or machine or by natural means cause or produce a noise which disturbs or annoys any other person in his proper use and enjoyment of the reserve.

# PART VIII.-MISCELLANEOUS.

Restriction 45. (1) A person shall not without permission cause, allow or suffer any horse, cattle, sheep, camel, donkey or mule to enter, stray or feed or graze upon a reserve.

Penalty: \$300.

(2) A person who has permission under subregulation (1) to allow stock to feed or graze on a reserve shall pay to the Auth-ority such fees as the Authority may from time to time determine.

(3) A person shall not without authority cause, allow or suffer any cat, dog, goat, pig, or other animal (not being an animal men-tioned in subregulation (1)) or any fowl or other bird to enter, stray or feed upon a reserve.

(4) Any cat, dog, goat, pig, fowl or other animal or bird on a reserve in contravention of subregulation (3) may be destroyed by a ranger.

Apiary sites

(1) A person shall not place a hive of bees at any site on 46. a reserve without a licence in writing issued under this regulation.

(2) Application for a licence to use an apiary site on a reserve shall be made to the Conservator of Forests and shall be accompanied by-

(a) a sketch plan showing the proposed site of the apiary and the proposed route of access to the site; and

(b) the fee determined from time to time by the Authority.

(3) On application being made to him under this regulation the Conservator of Forests may issue a licence to use the apiary site or refuse the application, as he thinks fit, but the Conservator shall not issue a licence without the approval of the Authority.

(4) A licence issued under this regulation shall be valid for one year and may be renewed annually on payment of the fee deter-mined from time to time by the Authority.

(5) A licence issued under this regulation relates solely to the placing and removal of hives of bees on a reserve and unless the licence specifies otherwise it does not confer any right to camp or extract honey on that reserve.

(6) An apiary on a reserve shall be identified in the manner required under the provisions of the Beekeepers Act, 1963.

Meetings and organised. events.

(1) A person shall not without permission organize, arrange, 47 advertise or participate in any fete, concert, race, exercise, game, sports, picnic or spectator event, or engage in public worship, or in public speaking of any kind on a reserve.

(2) For the purpose of subregulation (1), "picnic" does not include a family gathering not exceeding twelve persons in number.

A person shall not take any photographs for commercial

Photography. purposes on any reserve, unless permission is first obtained and payment made to the Authority of such fees as the Authority may

48.

require in each case. Bill sticking advertising, etc.

49. A person shall not, without permission-

- (a) post, stick, stamp, stencil or otherwise affix any placard, handbill, notice, advertisement, paper or other document on or to any rock, tree, fence, post, gate, wall, pavement, roadway, footway, or building or other structure on a reserve;
- (b) write, draw or paint on or deface any rock, tree, fence, post, gate, wall, pavement, roadway, footway, or building or other structure on a reserve; or
- (c) cause any of the acts prohibited by paragraph (a) or (b) of this regulation to be done

Distribution of printed matter.

50. A person shall not without permission distribute (whether free of charge or otherwise), or sell or carry for sale or distribution or expose for sale or distribution (whether free of charge or otherwise) any printed or written matter on a reserve.

Penalty: \$300.

Trading.

51. A person shall not sell or expose for sale any goods, wares, refreshments, fruits, nuts, confectionery, fish or other merchandise or things (whether of a like or similar nature or not) or solicit or offer to purchase bottles, on any portion of a reserve, unless permission is first obtained and payment made to the Authority of such fees as the Authority may require in each case. Penalty: \$300.

Erection of buildings.

Plant and

Lost

property.

machinery.

52. A person shall not without permission erect on a reserve any building or structure whatsoever, or any fence, pole, mast or notice. Penalty: \$1000.

A person shall not bring into, have or set up on a reserve 53. any plant or machinery for loading, unloading, extracting, processing, transporting or storing honey or beeswax, fish or meat, hides or skins or other produce, or for freezing, electrical generation, pumping, air compressing, drilling, sawing or quarrying, or for television or radio transmission or broadcasting, or for exhibiting cinematographic films or for providing any other entertainment, unless permission is first obtained and payment made to the Authority of such fees as the Authority may require in each case. Penalty: \$1 000.

54. (1) A person shall not frequent a reserve for the purpose of collecting lost or abandoned articles, and shall not gather lost or abandoned property.

Penalty: \$300.

(2) A person who finds any property of whatever description which is apparently lost or abandoned shall hand that property to a ranger, or leave it at an office of the Authority, to be returned by the ranger or the Authority to the owner on satisfactory proof of ownership, or handed over to the police at the earliest opportunity.

(3) A ranger shall, on finding or being handed valuable lost property, and having reason to believe that the owner has already left the reserve, transmit a description of the property to the nearest police station as soon as practicable.

Directions and notices to be complied with.

55. A person shall not disobey or fail to comply with-

- (a) any direction, instruction, request or requirement lawfully given or made by an authorised person in the discharge of his duty:
- (b) any notice or sign posted, erected or displayed pursuant to these regulations.

for meaning of "ranger".

Fees.

Application 56. Nothing in these regulations prevents the doing of any act, to employees matter or thing by an officer or employee of the Authority, a ranger of the Act or any other authorised person when he is acting in the discharge of his duties or the exercise of his powers as such an officer, employee, ranger or authorised person.

> (1) The fees to be paid for the admission of vehicles to a reserve are as listed in the First Schedule to these regulations.

> (2) The person in charge of a vehicle, other than an omnibus. admitted to a reserve is the person required to pay the admission fee and the owner or operator of an omnibus so admitted is required to pay the fee in respect of that vehicle.

> (3) Without prejudice to any other provision of these regulations, the Authority may levy such charges as it from time to time determines, for the use of any camp site, boat ramp, apiary site, swim-ming pool, tennis court, sports ground, car park, boat, building or other facility or convenience and for conducted boat trips, entry into caves, and the conduct of events on a reserve, and for any other purpose for which the collection of fees is contemplated by these regulations.

> (4) A person who is required by these regulations to pay a fee or who is liable to pay any charge levied pursuant to these regulations shall not refuse or fail to pay, or attempt to avoid paying, that fee or charge.

Penalty: \$100.

(5) Payment of a fee for the admission of a vehicle to a reserve shall not be required where the vehicle displays on the windscreen, or on some other part of the vehicle where it is readily visible, a label issued by the Authority indicating that the fee has been paid upon an annual basis in relation to the year or portion of the year for which the label is issued.

(6) The Authority shall upon issuing a label under subregulation (5) endorse on the label the particulars of the vehicle to which it relates.

(7) The fee to be paid for the issue of a label under subregulation (5) is the fee specified in that regard in the First Schedule to these regulations

(8) A label issued under subregulation (5) is valid for all reserves.

Appointments of rangers and honorary rangers.

58. (1) The certificate of the appointment of an officer or employee of the Authority as a ranger shall be in the form of Form 1 in the Second Schedule to these regulations.

(2) The certificate of the appointment of an honorary ranger shall be in the form of Form 2 in the Second Schedule to these regulations.

#### SCHEDULES.

#### First Schedule.

#### FEES AND CHARGES

Fees to be paid f	for the admission of	f vehicles are as	follows		\$
Motor bi	cycles				0.50
	ars, utilities, station				
	nchep National Par	к	••••		1.00
	her reserves	••••• ••••			0.50
Omnibuse	es with seating for	not more than 1	2 passengers		2.00
Omnibuse	es with seating for	more than 12 pa	assengers but	; not	
more	e than 24 passengers	s			4.00
Omnibuse	es with seating for :	more than 24 pa	ssengers		8.00
Annual f	ee for motor cycles	, motor cars, uti	lities and sta	ation	
wago	ons				5.00

Second Schedule.

Form 1.

#### CERTIFICATE OF AUTHORITY.

This is to certify that

has been duly appointed a RANGER

in accordance with the provisions of the

NATIONAL PARKS AUTHORITY ACT, 1976

and has legal authority to exercise the powers conferred on the holder of such office.

#### MINISTER FOR CONSERVATION AND THE ENVIRONMENT.

(Signature of holder)

Form 2.

#### CERTIFICATE OF AUTHORITY.

.....

This is to certify that .....

has been duly appointed an HONORARY RANGER in accordance with the provisions of the NATIONAL PARKS AUTHORITY ACT, 1976

and has legal authority to exercise the powers conferred on the holder of such office \*throughout the State/\*in the following area(s) of the State:

MINISTER FOR CONSERVATION AND THE ENVIRONMENT.

(Signature of holder)

\* Delete whichever is inapplicable.

Passed at a meeting of the National Parks Authority of Western Australia held on the 13th day of May, 1977.

C. F. H. JENKINS, President. F. G. S. SMITH, (Dr.) Director.

Approved by His Excellency the Governor in Executive Council this 25th day of May, 1977.

R. D. DAVIES, Clerk of the Council.

#### GOVERNMENT LAND SALES.

Department of Lands and Surveys, Perth, 3rd June, 1977.

File 2591/76.

THE undermentioned allotments of land are now open for sale pursuant to the provisions of Part IV of the Land Act, 1933-1972, and are to be sold by Public Auction, by Order of the Minister for Lands, at the place and on the date stated, at the upset prices and subject to the conditions specified hereunder:-

Corrigin Lot; Street; Area (square metres); Upset Price; Conditions.

- 399; Goyder Street; 271; \$500; (a) (b). 400; Goyder Street; 271; \$500; (a) (b). 401; Goyder Street; 271; \$500; (a) (b).

- 408; cnr. Goyder Street and Lynch Street; 723; \$1 000; (a) (b). 471; Lynch Street; 540; \$800; (a) (b). 472; Lynch Street; 539; \$800; (a) (b).

- Friday June 24, 1977, at Department of Lands and Surveys, Perth at 3.30 p.m.

(Plan Corrigin 12:23.)

These lots are sold subject to the following conditions:-

(a) The purchaser shall erect on the lot purchased business premises to comply with Local Authority by-laws within two years from the due date of the first instalment. If this condition has not been complied with in the time prescribed, the land shall be absolutely forfeited together with all purchase money and fees that may have been paid.

A transfer of the Licence will not be approved nor a Crown Grant issued for the lot until the purchaser has complied with the building condition.

(b) Purchases by agents will need to be ratified by the Principals.

> F. W. BYFIELD. Under Secretary for Lands.

#### FORFEITURES.

THE following leases and licenses together with all rights, title and interest therein have this day been forfeited to the Crown under the Land Act, 1933-1972, for the reasons stated:—

Name; Lease or License; District; Reason; Corres. No.; Plan.

- Bonazzi, C. (Dec'd); 5447/153; Boulder Lot 1743; non-payment of rent; 14394/03; Townsite.
  Faricich, N.; 3116/6134; Wundowie Lots 402 and 403; non-compliance with conditions; 2198/75; Townsite.
- Hislop, G. A. & E. J.; 338/13396; Jerramungup Lot 97; non-payment of instalments; 1048/58; Townsite.
- Tokelove, M. R.; 345A/3969; Badgingarra Lot 50; non-payment of instalments; 3396/76; Bad-gingarra townsite south.
- Ward, N. R.; 6083/153; Wiluna Lot 551; non-payment of rent; 1416/31; Townsite.

F. W. BYFIELD

Under Secretary for Lands.

#### FORFEITURES.

25th May, 1977.

THE following leases and licenses together with all rights, title and interest therein have this day been forfeited to the Crown under the Land Act, 1933-1972, for the reasons stated:—

Name; Lease or License; District; Reason; Corres. No.; Plan.

Bonazzi, C. (deceased); 5447/153; Boulder Lot 1743; non-payment of rent; 14394/03; Townsite.
Faricich, N; 3116/6134; Wundowie Lots 402 and 403; non-compliance with conditions; 2198/75; Townsite.

- Hislop, G. A. & E. J.; 338/13396; Jerramungup Lot 97; non-payment of instalments; 1048/58; Townsite.
- Tokelove, M. R.; 345A/3969; Badgingarra Lot 50; non-payment of instalment; 3396/76; Badgingarra Townsite South

Ward, N. R.; 6083/153; Wiluna Lot 551; non-pay-ment of rent; 1416/31; Townsite.

F. W. BYFIELD, Under Secretary for Lands.

1st June, 1977.

#### RESERVES.

# Department of Lands and Surveys, Perth, 3rd June, 1977.

HIS Excellency the Governor in Executive Council has been pleased to set apart as Public Reserves the land described below for the purposes therein set forth.

File No. 2676/71.

CANNING.—No. 34688 (Gas Regulator Station Site), Loc. No. 2667 (153 square metres). (Diagram 81744 Plan Perth 2 000 BG 34/20.19 (Welshpool Road).)

File No. 2287/72.

DARKAN AGRICULTURAL AREA.—No. 34653 (Railway Purposes), Lot No. 111 (1582 square metres). (Diagram 82249, Plan Darkan N.E. 1:25 000 (Coalfields Road).)

File No. 776/77.

PORT DENISON SUBURBAN .--- No. 34643 (Government Requirements), Lot Nos. 27 to 30 inclusive (3.9861 hectares). (Plan Port Denison Townsite (Henry Road).)

File No. 3353/75.

FITZROY CROSSING.—No. 34690 (Sewerage Treatment Works Site), Lot No. 108 (8867 square metres). (Original Plan 13953, Plan Fitzroy Cros-sing Regional (near Forrest Road).)

File No. 1362/75.

GASCOYNE .- No. 34659 (Use and Requirements of the Agriculture Protection Board), Loc. No. 334 (1 271 square metres). (Diagram 81664, Plan Carnarvon Regional.)

File No. 1112/77.

KIRUP.—No. 34654 (Drain), Lot No. 135 (7014 square metres). (Diagram 82232, Plan Kirup Townsite (Baxter Street).)

File No. 1377/77.

LEEMAN.-34655 (Pre-School Centre), Lot No. 324 (1676 square metres). (Original Plan 13818, Plan Leeman Townsite (Hibiscus Street).)

File No. 1375/77.

LEEMAN.—No. 34656 (Pedestrian Access Way), Lot No. 417 (212 square metres). (Original Plan 13820 Plan Leeman Townsite (Thomas Street).)

File No. 1113/77.

MARGARET RIVER .- No. 34658 (Park), Lot No. 153 (1065 square metres). (Diagram 82248, Plan Margaret River 2000 09.02 (Forrest Road).)

File No. 2469/76.

NORSEMAN.-No. 34660 (Use and Requirements of the Government Employees Housing Authority), Lot Nos. 277 and 568 (2024 square metres). (Plan Norseman Townsite (Roberts Street).)

File No. 793/53.

PORT DENISON.—No. 34645 (Government Requirements), Lot Nos. 253 to 257 inclusive (8 963 square metres). (Plan Port Denison Townsite (Burges Street).)

File No. 609/76.

WILLIAMS .- No. 34686 (Railway Purposes), Loc. No. 15652 (1.791 0 hectares). (Diagram 82004, Plan Pingelly 1:50 000.)

> F. W. BYFIELD, Under Secretary for Lands.

#### REVOCATION OF ORDER IN COUNCIL.

#### Reserve No. 27041.

#### Department of Lands and Surveys, Perth, 3rd June, 1977.

Corres. No. 3705/62.

IT is hereby notified for general information that His Excellency the Governor in Executive Council has been pleased to revoke the Order in Council issued under Executive Council Minute No. 3491 dated December 11, 1963, whereby Reserve No. 27041 (Canning Location 1940) was vested in the Shire of Canning in trust for the purpose of "Recreation" and to approve of the cancellation of the relevant Vesting Order accordingly.

> F. W. BYFIELD, Under Secretary for Lands.

### AMENDMENT OF RESERVES.

Department of Lands and Surveys, Perth, 3rd June, 1977.

HIS Excellency the Governor in Executive Council has been pleased to approve, under section 37 of the Land Act, 1933-1972 of the amendment of the following Reserves:—

File No. 5708/07.—No. 828 (Melbourne Locations 3418 and 3419) "Water" to include the area of land contained in the road closed by notice which appeared in the *Government Gazette* dated 5th September, 1975 and of its area being increased to 140.980 9 hectares, accordingly. (Plan: 63/80 E.4.)

File No. 6332/02.—No. 9656 (Fitzroy Location 49) "Native" to exclude that portion as surveyed and shown on Original Plan 13953 as Fitzroy Crossing Lot 108 and of its area being reduced to 956.355 2 hectares, accordingly. (Plan Fitzroy Crossing Regional (Forrest Road).)

File No. 7887/06.—No. 10435 (Narrogin lot 79) "Public Buildings" to include Narrogin lots 30 and 1213 and of its area being increased to 2 732 square metres, accordingly. (Plan Narrogin 11.36 (Federal Street).)

File No. 10356/98, V2.—No. 14493 (Plantagenet Locations 883, 3791 and 3947) "Water and Protection of Flora" to comprise Plantagenet Location 6574 as surveyed and shown on Original Plan 8482 in lieu of Location 883, 3791 and 3947 and of its area beng reduced to 297.8582 hectares, accordingly. (Plan 451A/40 A.2.)

File No. 4044/20.—No. 17505 (Swan View Suburban Lot 55) "Railways" to exclude the area comprised in Swan View Suburban Lot 56 as surveyed and shown on Lands and Surveys Diagram 82156 and of its area being reduced to 1 308 square metres accordingly. (Plan Perth 2 000 25.32 (Morrison).)

File No. 396/62.—No. 27047 (North Fremantle lots 347, 348 and 349) "Harbour Extensions" to include all that portion of land being North Fremantle lot 403 as shown bordered red on Lands and Surveys Reserve Diagram 144 and of its area being increased to about 3.7319 hectares, accordingly. (Plan Perth 2000 07.15 (Tydeman Road).)

File No. 475/59 V.2.—No. 27296 (Bunbury lot 440) "Site of Yacht Club and Club Premises" to include Bunbury lot 558 as surveyed and shown on Lands and Surveys Diagram 80980 and of its area being increased to 9 847 square metres, accordingly. (Plan B 69-4 (Koombana Bay).)

File No. 475/59, V.2.—No. 27297 (Bunbury lot 441) "Use and Requirements of the Koombana Bay Sailing Club (Inc) and Free Public Pedestrian Access" to comprise Bunbury lots 441 and 573 as surveyed and shown on Lands and Surveys Diagram Nos. 80980 and 81770 respectively and of its area being increased to 5560 square metres, accordingly. (Plan B 69-4 (near Koombana Drive).) File No. 4030/65.—No. 27882 (Gibson Lots 4, 7, 30 and 32) "Native Housing" to exclude Gibson Lots 30 and 32 and of its area being reduced to 1988 square metres, accordingly. (Plan Gibson Townsite (Doust Street).)

File No. 2093/66.—No. 28032 (Bunbury lot 458) "Caravan Park, Camping, Beach Resort, Recreation and Aquatic Sports" to include Bunbury lot 559 as surveyed and shown on Lands and Surveys Diagram 80980 and of its area being increased to 4.507 7 hectares, accordingly. (Plan B.69-4 (Koombana Drive).)

File No. 1254/67.—No. 29085 (Port Hedland Lot 952) "Sewerage and Green Belt" to agree with recalculation of area and of its area being reduced to 14.535 8 hectares, accordingly. (Plan Port Hedland, Sheet 2.)

File No. 1670/67.—No. 29289 (Victoria Locations 5610 and 8144) "Conservation of Flora" to agree with re-calculation of area and of its area being increased to about 173.212.8 hectares, accordingly. (Plan 128/80 A 1 and 2.)

F. W. BYFIELD, Under Secretary for Lands.

#### CANCELLATION OF RESERVES.

Department of Lands and Surveys, Perth, 3rd June, 1977.

HIS Excellency the Governor in Executive Council has been pleased to approve, under section 37 of the Land Act, 1933-1972, of the cancellation of the following Reserves:—

File No. 897/15.—No. 15954 (Narrogin Lot 1213) "Drain". (Plan Narrogin 11.36 (Federal Street).)

File No. 4448/21.—No. 19883 (Narrogin Lot 80) "Workers Hall and Library". (Plan Narrogin 11.36 (Federal Street).)

File No. 1133/61.—No. 26632 (Gibson Lot 27) "Church Site (Roman Catholic)". (Plan Gibson Townsite (Gibson Street).)

File No. 2583/66.—No. 28281 (Nelson Location 12769) "Church Site (Anglican)". (Plan 442B/40 F1.)

File No. 1481/68.—No. 30878 (Goomalling Lot 358) "Use and Requirements of the Shire of Goomalling". (Plan Goomalling 30.18 (Eaton Street).)

File No. 3382/76.—No. 34429 (Cranbrook Lots 169 and 176) "Use and Requirements of the Shire of Cranbrook". (Plan Cranbrook Townsite (Armstrong Street).)

F. W. BYFIELD, Under Secretary for Lands.

#### CHANGE OF PURPOSE OF RESERVES.

Department of Lands and Surveys,

#### Perth, 3rd June, 1977.

HIS Excellency the Governor in Executive Council has been pleased to approve under section 37 of the Land Act, 1933-1972, of the change of purpose of the following Reserves:—

Corres. No. 7887/06.—No. 10435 (Narrog'n Lot 79) being changed from "Government Requirements" to "Public Buildings". (Plan Narrogin 11.36 (Federal Street).)

Corres. No. 4029/25.—No. 19311 (Wellington Location 3988) being changed from "Cemetery Site and Access Thereto" to "Sand and Rubbish Depot". (Plan Moodiarrup N W 1:25 000.)

Corres. No. 1290/60.—No. 25914 (Canning Location 1781) being changed from "Recreation" to "Public Recreation". (Plan F44-4.)

Corres. No. 3705/62.—No. 27041 (Canning Location 1940) being changed from "Recreation to "Public Recreation". (Plan F30-4.)

Corres. No. 3540/65.—No. 28294 (Canning Location 2029) being changed from "Recreation" to "Public Recreation". (Plan Perth 2000 16.17.) to

Corres. No. 3588/65.—No. 28726 (Canning Loca-tion 2094) being changed from "Recreation" to "Public Recreation". (Plan Perth 2000 18.16.) to

Corres. No. 1954/67.—No. 31326 (Canning Loca-tion 2406) being changed from "Recreation" to to "Public Recreation". (Plan Perth 2000 15.16.)

Corres. No. 1998/70 .--- No. 32003 (Canning Locations 2475 and 2476) being changed from "Recrea-tion" to "Public Recreation". (Plan F46-4.)

Corres. No. 1894/68.-No. 32117 (Canning Location 2484) being changed from "Recreation" to "Public Recreation". (Plan F46-4.)

Corres. No. 1226/70.—No. 32161 (Canning Loca-tion 2519) being changed from "Recreation" to "Public Recreation". (Plan F61-4.)

Corres. No. 862/71.—No. 32232 (Canning Loca-tion 2528) being changed from "Recreation" to "Public Recreation". (Plan F46-4.)

Corres. No. 1571/71.—No. 32502 (Canning Loca-tion 2561) being changed from "Recreation" to "Public Recreation". (Plan F60-4.)

Corres. No. 3640/71.—No. 32580 (Canning Loca-tion 2574) being changed from "Recreation" to "Public Recreation". (Plan F46-4.)

Corres. No. 3992/74.—No. 34278 (Melbourne Location 3996) being changed from "Radio Trans-mitter Site (M.R.D.)" to "Storage Depot (M.R.D.)". (Plan Moora 4: 2.)

> F. W. BYFIELD. Under Secretary for Lands.

# STATE HOUSING ACT, 1946.

Cancellation of Dedication. Department of Lands and Surveys,

Perth, 3rd June, 1977.

Corres. No. 847/44, V.3.

IT is hereby notified that His Excellency the Governor in Executive Council has been pleased to cancel under the provisions of the State Housing Act, 1946, the dedication of the lands described in the following Schedule:-

#### Schedule.

Location or Lot No.; Corres. No. Cockburn Sound Location; 1927; 491/59. Swan Location; 5571; 5108/54. Swan Location; 6881; 1976/59. Boyup Brook Lot; 318; 2144/54. Merredin Lot; 649; 3875/47. North Fremantle Lot; 237; 3998/59. North Fremantle Lot; 238; 3998/59. North Fremantle Lot; 243; 3998/59. North Fremantle Lot; 244; 3998/59. North Fremantle Lot; 247; 3998/59. North Fremantle Lot; 248; 3998/59. North Fremantle Lot; 320; 3998/59.

> F. W. BYFIELD, Under Secretary for Lands.

### OPEN FOR PASTORAL LEASING. (Under Part VI of the Land Act, 1933-1972.)

North West Division-Erivilla District.

Corres. No. 608/73.

IT is notified for general information that the area of approximately 155 550 hectares as described in the Schedule below, has been made available for Pastoral Leasing subject to the conditions that a Pastoral Lease of this land, may only be granted to a lessee of land in the same locality.

Applications, accompanied by a deposit of \$195.50 must be lodged at the Department of Lands and Surveys, Perth, not later than Wednesday July 20, 1977.

Lessees are required to stock the land and as a guide to minimum development lessees are required to expend, each year, in effecting improvements an amount not less than two and one half times the annual rental.

In accordance with the provisions of the Land Act this land is made available for pastoral leasing at an interim rental of \$1.00 per thousand acres. The final rent will be fixed by the Minister on the advice of the Pastoral Appraisement Board.

Full disclosure of company structure, share-holding and trusteeship will be required for corporate bodies applying for these units.

A person in the employ of the State must apply through the Under Secretary for Lands for the Governors permission to hold this land. Written approval of the Permanent Head concerned should accompany such application.

All applications lodged on or before that date will be treated as having been received on the closing date, and if there are more applications than one for the area, the application to be granted will be decided by the Land Board.

> F. W. BYFIELD. Under Secretary for Lands.

#### Schedule.

All that portion of land bounded by lines starting at the easternmost southeastern corner of Pastoral Lease 3114/475 and extending north, west, again north, again west, again north and again west along boundaries of that lease to an eastern boundary of Pastoral Lease 3114/494; thence north and east along boundaries of that lease to a southwestern corner of Pastoral Lease 3114/847; thence east, south, again east, north again east and again south along boundaries of that lease to the westernmost northwestern corner of Pastoral Lease 3114/855; thence south, east, again south and again east along boundaries of that lease to the northwestern boundary of Reserve 4736; thence southwesterly and southeasterly along boundaries of that reserve to a northwestern side of road number 877; thence southwesterly along that side to the northernmost northeastern corner of Reserve 19696; thence westerly, southerly and easterly along boundaries of that reserve to a western boundary of Pastoral Lease 3114/1026; thence south along that boundary to the northernthence south along that boundary to the northern-most northwestern corner of Pastoral Lease 3114/458 and thence south, west, again south and again west along boundaries of that lease to the starting point, excluding Reserves 6342, 6984, 7632, 7967, 7968, 8631, 9699, 12865, 12866, 20062 (Erivilla Location 7), portion of Location 3 and roads. Area: about 155 550 hectares. (Lands and Surveys Public Plans Peak Hill and Robinson Range 1:250 000.)

#### AVAILABLE FOR SALE.

#### Capel Lot 73.

# Department of Lands and Surveys,

Perth, 3rd June, 1977.

#### File No. 929/77.

HIS Excellency the Governor in Executive Council has been pleased to approve under section 45A of the Land Act, 1933-1972, of Capel Lot 73 being made available for sale in fee simple for "Agricul-tural Purposes" at the purchase price of three hundred dollars (\$300.00), and subject to the following conditions:-

- (a) Applications, accompanied by a deposit of \$30.00 must be lodged at the Department of Lands and Surveys, Perth, on or before Wednesday, 29th June, 1977.
- (b) Balance of purchase money shall be paid within twelve months from the date of approval of the application by four quarterly instalments on the first days of January, April, July and October.

A person in the employ of the State must apply through the Under Secretary for Lands for the Governor's permission to hold this land. Written approval of the Permanent Head concerned should accompany such application.

All applications lodged on or before the closing date will be treated as having been received on that date, and if there are more applications than one for the lot, the application to be granted will be decided by the Land Board.

(Plan Capel Townsite (East Road).)

F. W. BYFIELD, Under Secretary for Lands.

#### OPEN FOR SALE. Jurien Lots. Department of Lands and Surveys, Perth, 3rd June, 1977.

Corres. No. 1766/74.

HIS Excellency the Governor in Executive Council has been pleased to approve under section 45A of the Land Act, 1933-1972, of the Jurien lots enumerated in the schedule hereunder being made available for sale in fee simple at the purchase prices as listed and subject to the payment for improvements at valuation, in cash, should the successful applicant be other than the former lessee.

Applications must be lodged at the Department of Lands and Surveys, Perth.

If there are more applications than one for the lots, the application to be granted will be decided by the Land Board.

> F. W. BYFIELD, Under Secretary for Lands.

	•		
	Sch	edule.	
Lot N	Io. Price.	Lot No.	Price.
176;	\$1 850.	387;	\$548.
414;	\$1 800.	404;	\$576.
415;	\$1 800.	390;	\$548.
418;	\$1 800.	96. \$	<b>S1 200</b> .
283;	\$2 600.	323;	\$376.
410;	\$950.	321;	\$376.
409;	\$950.	319;	\$376.
143.;	\$2 100.	316.	\$376.
408;	\$950.	406;	\$576.
407;	\$950.	201; \$	\$1 000.
181;	\$1 800.	196; ;	\$1 000.
282;	\$2 600.	159;	\$1 000.
229;	\$1 800.	144; \$	\$1 000.
220;	\$1 800.	386;	\$548.
417;	\$1 800.	401;	\$576.
399;	\$548.	331;	\$376.
394;	\$598.	327;	\$576.
393;	\$548.	329;	\$376.
395;	\$598.	333;	\$551.
396;	\$548.	325;	\$576.
383;	\$551.	369;	\$598.
356;	\$848.	314; \$	<b>\$1 276.</b>
403;	\$576.		
Plans	Jurien 03.06;	03.07 (Bower,	Cameron
aron .	Hamorelow H	Jacting Street.	

(Plans Jurien 03.06; 03.07 (Bower, Cameron, Grigson, Hamersley, Hasting Street; Westlake Way).)

#### OPEN FOR SALE. Kwinana Lot 150.

#### Department of Lands and Surveys, Perth, 3rd June, 1977.

Corres. No. 1260/70.

HIS Excellency the Governor in Executive Council has been pleased to approve under section 45A of the Land Act, 1933-1972, of Kwinana Lot 150 being made available for sale in fee simple at the purchase price of four thousand one hundred dollars \$4 100.00) and subject to the payment for improvements at valuation, in cash, should the successful applicant be other than the former lessee.

Applications must be lodged at the Department of Lands and Surveys, Perth.

If there are more applications than one for the lot, the application to be granted will be decided by the Land Board.

(Plan F250-4.)

F. W. BYFIELD, Under Secretary for Lands.

#### OPEN FOR SALE.

Meekatharra Lots 565 and 566. Department of Lands and Surveys, Perth, 3rd June, 1977.

Corres. No. 2238/71.

HIS Excellency the Governor in Executive Council has been pleased to approve under section 45A of the Land Act, 1933-1972, of Meekatharra Lots 565 and 566, as one holding, being made available for sale in fee simple at the purchase price of two hundred and twenty five dollars (\$225) and subject to the payment for improvements at valuation, in cash, should the successful applicant be other than the former lessee.

Applications must be lodged at the Department of Lands and Surveys, Perth.

If there are more applications than one for the holding the application to be granted will be decided the Land Board.

(Plan Meekatharra Townsite (Short Street).)

F. W. BYFIELD, Under Secretary for Lands.

# OPEN FOR SALE.

#### Nullagine Lot 164.

Department of Lands and Surveys,

Perth, 3rd June, 1977.

Corres. No. 1525/70.

HIS Excellency the Governor in Executive Council has been pleased to approve under section 45A of the Land Act, 1933-1972, of Nullagine Lot 164 being made available for sale in fee simple at the purchase price of two hundred dollars (\$200) and subject to the payment for improvements at valuation, in cash, should the successful applicant be other than the former lessee.

Applications must be lodged at the Department of Lands and Surveys, Perth.

If there are more applications than one for the lot, the application to be granted will be decided by the Land Board.

(Plan Nullagine Townsite (Walters Street).)

F. W. BYFIELD, Under Secretary for Lands.

# OPEN FOR SALE. Rockingham Lot 1229.

Department of Lands and Surveys, Perth, 3rd June, 1977.

Corres. No. 2195/67.

HIS Excellency the Governor in Executive Council has been pleased to approve under section 45A of the Land Act. 1933-1972, of Rockingham Lot 1229 being made available for sale in fee simple at the purchase price of eleven thousand dollars (\$11 000) and subject to the payment for improvements at valuation, in cash, should the successful applicant be other than the former lessee.

Applications must be lodged at the Department of Lands and Surveys, Perth.

If there are more applications than one for the lot, the application to be granted will be decided by the Land Board.

(Plan R25-4 (Dixon Road).)

F. W. BYFIELD, Under Secretary for Lands.

#### WITHDRAWN FROM SALE.

#### Kalgoorlie Lots R1274 and R1329.

Department of Lands and Surveys, Perth, 3rd June, 1977.

Corres. No. 1345/52, V.3.

IT is hereby notified for general information that Kalgoorlie Lots R1274 and R1329 have been withdrawn from sale under section 41A of the Land Act, 1933-1972.

> F. W. BYFIELD, Under Secretary for Lands.

#### WITHDRAWN FROM SALE.

Kununurra Lots 862, 872, 873, 1014, 1020, 1023 and 1046.

> Department of Lands and Surveys, Perth, 3rd June, 1977.

Corres. No. 289/62.

IT is hereby notified for general information that Kununurra Lots 862, 872, 873, 1014, 1020, 1023 and 1046 have been withdrawn from sale under section 41A of the Land Act, 1933-1972.

> F. W. BYFIELD, Under Secretary for Lands.

#### WITHDRAWN FROM SALE.

#### Roebourne Lot 648.

Department of Lands and Surveys, Perth, 3rd June, 1977.

Corres No. 4200/51.

IT is hereby notified for general information that Roebourne Lot 648 has been withdrawn from sale under section 41A of the Land Act, 1933-1972.

> F. W. BYFIELD, Under Secretary for Lands.

#### WITHDRAWN FROM SALE.

Wickham Lots 146, 149, 166 and 167.

Department of Lands and Surveys, Perth, 3rd June, 1977.

Corres. No. 2229/73. IT is hereby notified for general information that Wickham Lots 146, 149, 166 and 167 have been withdrawn from sale under section 41A of the Land Act, 1933-1972.

> F. W. BYFIELD, Under Secretary for Lands.

### WITHDRAWN FROM SALE. Kununurra Lot 1044.

Department of Lands and Surveys, Perth, 3rd June, 1977. Corres. No. 3769/76.

IT is hereby notified for general information that Kununurra Lot 1044 has been withdrawn from sale under section 41A of the Land Act, 1933-1972.

> F. W. BYFIELD, Under Secretary for Lands.

Under Secretary for Lands.

#### WITHDRAWN FROM SALE.

#### Morawa Lot 387.

Department of Lands and Surveys, Perth, 3rd June, 1977.

Corres. No. 1918/77.

IT is hereby notified for general information that Morawa Lot 387 has been withdrawn from sale under section 45A of the Land Act, 1933-1972.

> F. W. BYFIELD, Under Secretary for Lands.

#### APPLICATIONS FOR LEASING.

Service Trades Area—Karratha Townsite. Department of Lands and Surveys,

#### Perth, 3rd June, 1977.

Corres. No. 828/73.

APPLICATIONS are invited under Section 117 of the Land Act, 1933-1972, for the leasing of the Karratha lots listed on the schedule below for a term of 21 years at the respective annual rentals and service premiums shown on the schedule.

Service premiums as scheduled cover the provision of roads, water and power and are payable over a period of twelve months by four quarterly payments.

General Release Conditions.

- (1) The land shall not be used for other than the approved Service Trades purpose without the prior approval in writing of the Minister for Lands.
- (2) The rent shall be subject to reappraisal at the end of the seventh and fourteenth year of the term.
- (3) The lessee shall not without the previous consent in writing of the Minister for Lands assign, transfer, mortgage, sublet or part with the possession of the demised land.
- (4) The lessee shall commence construction within nine (9) months and thereafter continue construction and complete and operate approved development within two (2) years from the date of the commencement of the lease.
- (5) All buildings, erections, paving, drainage and other works shall be to the approval of the Local Authority and the lessee shall perform, discharge and execute all requisitions and works unto the demised land as are or may be required by any local or public authority operating under any statute by-law or regulation.
- (6) The lessee shall maintain existing and future improvements to the satisfaction of the Minister for Lands.
- (7) Compensation shall not be payable to the lessee in respect of any improvements effected by him on the demised land and remaining thereon at the expiration or earlier determination of the lease.
- (8) It shall be lawful for the lessee at any time within the three calendar months immediately following the expiration of the term or earlier determination of the lease, to take down, remove, and carry away any building, structures, improvements and plant the property of the lessee.
- (9) All frontages shall be treated and maintained to give an appearance aesthetically pleasing consistant with the purpose of the lease.
- (10) On determination of the lease, the lessee shall fill in, consolidate and level off any uneveness, excavation or hole cause by him during the term of the lease or by removal of his improvements and shall leave the demised land in a clean, neat and tidy condition to the satisfaction of the Minister for Lands and shall remove any or all waste matter as required by the Minister.
- (11) The lessee shall not apply for a licence to sell liquor without the prior written consent of the Minister. In the event of the granting of such a licence the rent shall be subject to immediate reappraisal.
- (12) The land shall be filled to levels specified by, and acceptable to the Minister or his nominee and the Shire Council.
- (13) The lessee shall indemnify the Minister against all claims for damage to property or persons arising from the use of the land.(14) The lessee shall at his own expense install
- (14) The lessee shall at his own expense install and maintain fire-fighting and control equipment to the approval of the Minister.
- (15) Compensation will not be payable for damage by flooding of the demised land.
- (16) The lessee shall comply with all conditions imposed by Department of Civil Aviation.

Uses which may be permitted on a service trades lot include sale yards, showrooms, stores, repair and servicing workshops, display areas, veterinary clinics, taxi depot and the like. Under the provisions of an Agreement with Farmers Stores of W.A. sites for retail purposes can be restricted to new and secondhand vehicle sales, motor parts and accessories, building materials and agricultural, mining and industrial machinery. It is also necessary for uses to conform with development standards set for the Town Centre. It is essential, therefore, that applicants note the following special release conditions:—

- (a) Applicants shall submit full details of proposed usage and development with their application. Where development is proposed over more than one lot, a staged development programme is required.
- (b) The Minister for Lands reserves the right to refuse any application on the grounds that development and usage proposals are not compatible with Town Centre standards or that intended usage conflicts with the Agreement with Farmers Stores of W.A.
- (c) A Land Board (acting as Board of Enquiry will be appointed to assess all applications received.

Applications must be lodged at the Department of Lands and Surveys, Perth, on or before Wednesday, June 29, 1977, accompanied by the deposit shown on the schedule and the appropriate development details as mentioned above. Schedule.

Karratha Lot; Area (square metres); Service Premium; Annual Rent; Deposit.
1141: 574: \$6,460: \$150: \$78,50.

1141; 574; \$6460; \$150; \$78.50.
1142; 573; \$6 450; \$150; \$78.50.
1433; 550; \$6 190; \$150; \$78.50.
1434; 972; \$10 930; \$200; \$103.50.
1435; 998; \$11 230; \$200; \$103.50.
1436; 930; \$10 460; \$200; \$103.50.
1437; 936; \$10 530; \$200; \$103.50.
1438; 874; \$9 830; \$200; \$103.50.
1439 579; \$6 510; \$150; \$78.50.
1440; 553; \$6 220; \$150; \$78.50.
1441; 530; \$5 960; \$150; \$78.50.
(Plan Karratha 24:22.)
TT 117 1

F. W. BYFIELD, Under Secretary for Lands.

#### WITHDRAWN FROM LEASING.

Yilgarn Locations 1163, 1254, 1255, 1468, 1152, 1153, 1160 and 1161.

Department of Lands and Surveys, Perth, 3rd June, 1977.

Corres. No. 3697/67.

IT is hereby notified for general information that Yilgarn Locations 1163, 1254, 1255, 1468, 1152, 1153, 1160 and 1161 have been withdrawn from Leasing under Part V of the Land Act, 1933-1972. F. W. BYFIELD,

Under Secretary for Lands.

#### DEPARTMENT OF LANDS AND SURVEYS LAND OPEN FOR SELECTION

NOTICE is hereby given, and it is hereby declared that the portions of Crown Land described in the Schedule hereto, are, in pursuance of the powers conferred to me under Part V of the Land Act, 1933, and amendments, open for selection under and subject to the provisions of that Part of the said Act.

AND further notice is hereby given that-

- (i) Applications must be lodged at the Department of Lands and Surveys, Perth, not later than the date specified in the said schedule.
- (ii) All applications lodged on or before the said date will be treated as having been received on the closing day, and if there are more applications than one for any portion of land, the application to be granted shall be determined by the Land Board.
- (iii) Any portions of land remaining unselected will continue to be available until applied for or otherwise dealt with.
- (iv) If a Land Board sitting becomes necessary to deal with the allocation of any portion of land, the applicants for same will be duly notified of the date, time and place of meeting of the Board, and there shall be an interval of at least seven days between the closing date and the sitting of the Board.
- (v) No person in the service of the Government of the State shall be allowed to purchase or lease Crown lands without the previous permission of the Governor in writing.

SCHEDULE Applications to be lodged not later than Wednesday 6th July, 1977

	Applications to be fouged not later main (realissing off our); 1777.										
Name of District and Location No.	Area in hectares	Price per ha.	Plan	File No.	Distance and Direction from Locality						
Avon Location 28521	Approx 91 · 800 0	\$16.52 ( <i>a</i> ) ( <i>d</i> ) ( <i>g</i> )	Youraling 40, Sheet 1	1253/74	Approximately 6 <sup>1</sup> / <sub>2</sub> kilometres south west of Westdale townsite						
Avon Location 28523	Approx. 37 · 472 8	\$17.36 ( <i>a</i> ) ( <i>d</i> ) ( <i>g</i> )	Youraling 40, Sheet 1	1253/74	Approximately 6 <sup>1</sup> / <sub>2</sub> kilometres south west of Westdale townsite.						
Avon Location 28522	Approx. 90·4540	16.54(a)(d)(g)	Youraling 40, Sheet 1	1253/74	Approximately 6½ kilomteeres south west of Westdale townsite						
Wellington Location 5230	11.250 3	Purchase Price \$400.00 (a) (b) (g)	Hillman SW 1:25 000	1988/98	Approximately 14 kilometres south of Hillman townsite.						

(a) Subject to Mining Conditions.

(b) Subject to payment for improvements in cash.

(c) Subject to examination of survey.

(d) Subject to survey.

(e) Subject to classification.

(f) Subject to pricing.

(g) Available to adjoining holders and holders of nearby land who are capable, in the opinion of the Minister, of conveniently working their land and this land as one holding.

#### Department of Lands and Surveys, Perth, 3rd June, 1977.

IT is hereby declared that, pursuant to the resolution of the City of South Perth, passed at a meeting of the Council held on or about May 17, 1972, the undermentioned lands have been set apart, taken, or resumed under section 17 of the Public Works Act, 1902, for the purpose of a new road, that is to say:—

#### South Perth.

#### 2076/76 MRD. 41/126-A (MR1082).

Road No. 124 (Canning Highway—Widening of Parts). Those portions of Swan Location 42 as delineated and coloured dark brown on Lands and Surveys Diagram 82149.

38 square metres being resumed from Swan Location 42.

(Notice of intention to Resume gazetted May 13, 1977.)

(Public Plan Perth 2000 13.19.)

IT is hereby declared that, pursuant to the resolution of the Town of Albany, passed at a meeting of the Council held on or about January 24, 1975, the undermentioned lands have been set apart, taken, or resumed under section 17 of the Public Works Act, 1902, for the purpose of a new road, that is to say:—

#### Albany.

1271/73 (R.5363).

Road No. 13154 (Golf Link Road). (i) (Deviation of part). A strip of land, 20 metres wide, leaving the north western side of the present road within Plantagenet Location 1154 (Part of Reserve No. 27629) and extending as delineated and coloured dark brown on Original Plan 13876 north eastward through the said Location to rejoin the western side of the present road within that Location.

(ii) Widening of part. That portion of Plantagenet Location 1130 (Part of Reserve No. 27629) as delineated and coloured dark brown on Original Plan 13876.

Reserve No. 27629 is hereby reduced by 2.5486 hectares, accordingly.

(Public Plans A14-4 and A30-4.)

IT is hereby declared that, pursuant to the resolution of the Shire of Albany, passed at a meeting of the Council held on or about December 21, 1965, the undermentioned lands have been set apart, taken, or resumed under section 17 of the Public Works Act, 1902, for the purpose of a new road, that is to say:—

#### Albany.

2968/05 (R.5227).

Road No. 1160 (Widening of parts). Those portions of Plantagenet Locations 402 and 960 as delineated and coloured dark brown on Original Plan 10515.

Road No. 2191 (Widening of parts). Those portions of Plantagenet Locations 960, 942, 2736, 2733, 536, 3103, 6803 (Reserve No. 25809) and 465 as delineated and coloured dark brown on Original Plans 10515 and 10516.

Reserve No. 25809 is hereby reduced by 5453 square metres accordingly.

200 square metres being resumed from Plantagenet Location 402.

2 924 square metres being resumed from Plantagenet Location 960.

1867 square metres being resumed from Plantagenet Location 942.

33 square metres being resumed from Plantagenet Location 2736.

665 square metres being resumed from Plantagenet Location 2733. 1454 square metres being resumed from Plantagenet Location 536.

2046 square metres being resumed from Plantagenet Location 3103.

1113 square metres being resumed from Plantagenet Location 465.

(Public Plan 457A/40 B1.)

IT is hereby declared that, pursuant to the resolution of the Shire of Broome, passed at a meeting of the Council held on or about March 9, 1977, the undermentioned lands have been set apart, taken, or resumed under section 17 of the Public Works Act, 1902, for the purpose of a new road, that is to say:

Broome.

643/76 (R.5361).

Road No. 14073 (Cable Beach Road—Widening of part). That portion of vacant Crown land as delineated and coloured dark brown on Original Plan 13844.

(Public Plans Broome Sheet 1 and Broome Regional.)

IT is hereby declared that, pursuant to the resolution of the Shire of Chittering, passed at a meeting of the Council held on or about October 9, 1975, the undermentioned lands have been set apart, taken, or resumed under section 17 of the Public Works Act, 1902, for the purpose of a new road, that is to say:—

Chittering.

2761/75 (R.5316).

Road No. 2541 (Hay Flat Road—Widening of part). Those portions of Swan Locations 1765, 1929 and 2048 as delineated and coloured dark brown on Original Plan 13910.

135 square metres being resumed from Swan Location 1765.

3907 square metres being resumed from Swan Location 1929.

159 square metres being resumed from Swan Location 2048.

(Public Plan 31/80 D3.)

IT is hereby declared that, pursuant to the resolution of the Shire of Cuballing, passed at a meeting of the Council held on or about October 14, 1976, the undermentioned lands have been set apart, taken, or resumed under section 17 of the Public Works Act, 1902, for the purpose of a new road that is to say:—

Cuballing.

3465/75 (R.5351).

Road No. 4420 (Youngs Road—Widening of part). That portion of Williams Location 3584 as delineated and coloured dark brown on Lands and Surveys Diagram 82221.

 $2040\ square$  metres being resumed from Williams Location 3584.

(Public Plan Pingelly 1:50 000.)

IT is hereby declared that, pursuant to the resolution of the Shire of Dowerin, passed at a meeting of the Council held on or about November 27, 1975, the undermentioned lands have been set apart, taken, or resumed under section 17 of the Public Works Act, 1902, for the purpose of a new road, that is to say:—

#### Dowerin.

3139/75 (R.5365).

Road No. 2994 (Widening of part). Those portions of Avon Locations 7203, 9140 and 7204 as delineated and coloured dark brown on Lands and Surveys Diagrams 82203 and 82204.

3 741 square metres being resumed from Avon Location 7203.

1 618 square metres being resumed from Avon Location 7204.

2518 square metres being resumed from Avon Location 9140.

(Public Plan 33A/40 A1.)

IT is hereby declared that, pursuant to the resolution of the Shire of Exmouth, passed at a meeting of the Council held on or about September 20, 1971, the undermentioned lands have been set apart, taken, or resumed under section 17 of the Public Works Act, 1902, for the purpose of a new road, that is to say:—

#### Exmouth.

3029/71 (R.5368).

Road No. 15788 (Charles Knife Road). A strip of land, 40 metres wide, commencing at the western side of Road No. 6021 (Murat Road) within Pastoral Lease No. 394/1052 and extending as shown coloured dark brown on Miscellaneous Diagram No. 10 generally westward through the said Pastoral Lease to terminate at an eastern boundary of Class "A" Reserve No. 27288.

About 25 hectares being resumed from Pastoral Lease No. 394/1052.

(Public Plan Yanrey 1:250 000.)

IT is hereby declared that, pursuant to the resolution of the Shire of Gingin, passed at a meeting of the Council held on or about September 23, 1975, the undermentioned lands have been set apart, taken, or resumed under section 17 of the Public Works Act, 1902, for the purpose of a new road, that is to say:—

Gingin,

2615/75 (R.5355).

Road No. 6016 (Extension). A strip of land, 20.12 metres wide, leaving the northern side of the present road at its western terminus at the southwestern corner of Swan Location 770 and extending as delineated and coloured dark brown on Lands and Surveys Diagram 82198 northward inside and along the western boundary of the said Location to terminate at its northwestern corner at the southern boundary of Location 771.

8137 square metres being resumed from Swan Location 770.

(Public Plan Gingin 40, Sheet 2.)

IT is hereby declared that, pursuant to the resolution of the Shire of Gingin, passed at a meeting of the Council held on or about April 12, 1976, the undermentioned lands have been set apart, taken, or resumed under section 17 of the Public Works Act, 1902, for the purpose of a new road, that is to say:—

#### Gingin.

1357/76 (R.5359).

Road No. 8767. (i) Widening of part, That portion of Swan Location 5902 as delineated and coloured dark brown on Lands and Surveys Diagram 82092.

(ii) Deviation of part. That portion of Swan Location 5324 as delineated and coloured dark brown on Lands and Surveys Diagram 82092.

1.327 0 hectares being resumed from Swan Location 5902.

3.050 4 hectares being resumed from Swan Location 5324.

(Public Plan 30/80 E2.)

IT is hereby declared that, pursuant to the resolution of the Shire of Kojonup, passed at a meeting of the Council held on or about March 18, 1976, the undermentioned lands have been set apart, taken, or resumed under section 17 of the Public Works Act, 1902, for the purpose of a new road, that is to say:—

#### Kojonup.

1130/76 (R.5364).

Road No. 9935 (Riverdale Road), (i) Widening of part. Those portions of Kojonup Location 4430 containing areas of 1 628 square metres and 3 003 square metres as delineated and coloured dark brown on Original Plan 13915.

(ii) Deviations of part. (a) A strip of land, varying in width, containing an area of 6 184 square metres, leaving the southern side of the present road within Kojonup Location 4430 and extending as delineated and coloured dark brown on Original Plan 13915 southeastward through part of the said Location to rejoin the southwestern side of the present road within that Location. (b) That portion of Kojonup Location 4430 containing an area of 775 square metres as delineated and coloured dark brown on Original Plan 13915. (c) A strip of land, varying in width, containing an area of 6 443 square metres, leaving the southeastern side of the present road within Kojonup Location 4430 and extending as delineated and coloured dark brown on Original Plan 13915 northeastward through part of the said Location to rejoin the southern side of the present road within that Location.

1.803.3 hectares being resumed for Kojonup Location 4430.

(Public Plan: Qualeup NW 1:25000.)

IT is hereby declared that, pursuant to the resolution of the Shire of Manjimup, passed at a meeting of the Council held on or about April 5, 1976, the undermentioned lands have been set apart, taken, or resumed under section 17 of the Public Works Act, 1902, for the purpose of a new road, that is to say:—

Manjimup.

1335/76 (R.5353).

Road No. 15784 (Fairfield Road). A strip of land 20 metres wide, widening at its commencement, comencing at the southern side of Road No. 299 (Perup Road) at a northern boundary of State Forest No. 38 and extending as delineated and coloured dark brown on Lands and Surveys Diagram 82206 southward through part of the said State Forest to terminate at the northern boundary of Nelson Location 10451.

State Forest No. 38 is hereby reduced by  $1.94 \ hectares$  accordingly.

(Public Plan 438 D/40 A4.)

IT is hereby declared that, pursuant to the resolution of the Shire of Murray, passed at a meeting of the Council held on or about September 9, 1974, the undermentioned lands have been set apart, taken, or resumed under section 17 of the Public Works Act, 1902, for the purpose of a new road, that is to say:—

#### Murray.

1887/31, V. 2 (R.5360).

Road No. 8904 (Sevelj Road deviation of part). A strip of land varying in width, leaving the southern side of the present road at the northern boundary of Lot 237 of Cockburn Sound Location 16 (Land Titles Office Plan 2087 (7)) and extending as delineated and coloured dark brown on Lands and Surveys Diagram 81286 south westward through the said Lot to rejoin the eastern side of the present road at the western boundary of that lot.

Road No. 15785. A strip of land, varying in width commencing at the western side of Road No. 15172 (Hopelands Road) at the eastern boundary of Lot a33 of Cockburn Sound Location 16 (Land Titles Office Plan 738 (1)) and extending as delineated and coloured dark brown on Lands and Surveys Diagram 81285 southwestward through the said lot to terminate at the northern side of Road No. 15173 (Sevelj Road) at the southern boundary of that lot.

2.3879 hectares being resumed from Cockburn Sound Location 16.

(Public Plan 380 A/40 C2.)

IT is hereby declared that, pursuant to the resolution of the Shire of Tambellup, passed at a meeting of the Council held on or about August 31, 1976, the undermentioned lands have been set apart, taken, or resumed under section 17 of the Public Works Act, 1902, for the purpose of a new road, that is to say:—

Tambellup.

2868/76 (R.5356).

Road No. 12518 (Wansbrough Road West). (i) Extension. A strip of land, 20.12 metres wide, leaving the eastern terminus of the present road at the southeastern corner of Plantagenet location 1473 and extending, as surveyed, northward along part of the eastern boundary of that Location, thence eastward along a southern boundary of Location 2415, thence southward along a western boundary of that Location thence again eastward along part of another southern boundary of that Location to terminate at a line in prolongation northerly of the eastern boundary of Location 2073. (That portion of Road No. 2985 is hereby superseded.)

(ii) Widening of part. Those portions of Plantagenet Locations 804 and 2415 as delineated and coloured dark brown on Lands and Surveys Diagram 82196.

1.335 2 hectares being resumed from Plantagenet Location 804.

1.300 1 hectares being resumed from Plantagenet Location 2415.

(Public Plan Tambellup SW 1:25 000.)

IT is hereby declared that, pursuant to the resolution of the Shire of Three Springs, passed at a meeting of the Council held on or about February 28, 1962, the undermentioned lands have been set apart, taken, or resumed under section 17 of the Public Works Act, 1902, for the purpose of a new road, that is to say:—

Three Springs.

666/62 (R.5271).

Read No. 11904. (i) Extension. A strip of land, 20.12 metres wide, leaving the western terminus of the present road at the southwestern corner of Victoria Location 3322 and extending, as surveyed, southwestward through Location 4720 and westward along the southern boundary of Location 4720 to terminate at the southwestern corner of that Location.

(ii) Deviation of part. A strip of land 20.12 metres wide leaving the southern side of the present road within Victoria Location 3322 and extending as delineated and coloured dark brown on Lands and Surveys Diagram 70853 southwestward through the said Location and Location 4720 thence westward inside and along the northern boundary of Location 7230 to rejoin the eastern side of the present road at the northern boundary of the last mentioned Location.

4 747 square metres being resumed from Victoria Location 3322.

1.164.8 hectares being resumed from Victoria Location 4720.

 $4\ 613$  square metres being resumed from Victoria Location 7230.

(Public Plan 123/80 E3.)

IT is hereby declared that, pursuant to the resolution of the Shire of Toodyay, passed at a meeting of the Council held on or about November 21, 1975, the undermentioned lands have been set apart, taken, or resumed under section 17 of the Public Works Act, 1902, for the purpose of a new road, that is to say:—

Toodyay.

3055/75 (R.5357).

Road No. 1431 (Widening of part). Those portions of Avon Location 5353 as delineated and coloured dark brown on Lands and Surveys Diagram 82190. 4368 square metres being resumed from Avon

Location 5353.

(Public Plan Toodyay 40, Sheet 2.)

AND whereas His Excellency the Governor has declared that the said lands have been set apart, taken or resumed for the purpose of the said roads, and that plans of the said lands might be inspected at the Department of Lands and Surveys, Perth, it is hereby notified that the lands described above are roads within the meaning of the Local Government Act, 1960-1976, subject to the provisions of the said Act.

Dated this 25th day of May, 1977.

By Order of His Excellency,

JUNE CRAIG, Minister for Lands.

BUSH FIRES ACT, 1954. (Section 38.)

Fire Control Officers.

Bush Fires Board, Perth, 25th May, 1977.

IT is hereby notified that the Manjimup Shire Council has appointed Messrs. R. V. Wren and D. Johnson as Bush Fire Control Officers in its municipal district. The appointment of W. J. Graham as a Bush Fire Control Officer for the Shire of Manjimup has been cancelled.

> J. A. W. ROBLEY, Superintendent.

#### BUSH FIRES ACT, 1954. (Section 8.)

Re-appointment of Board Members.

Bush Fires Board, Perth, 25th May, 1977.

Corres. No. 1/55.

IT is hereby notified that His Excellency the Governor acting with the advice and consent of the Executive Council and pursuant to the powers contained in section 8, of the Bush Fires Act, 1954, has re-appointed Francis John Campbell, a person nominated by the Minister for Forests, as a member of the Bush Fires Board for a period of 3 years from the 28th April, 1977 to the 27th April, 1980 inclusive.

> J. A. W. ROBLEY, Superintendent.

BUSH FIRES ACT, 1954. (Section 38.)

Fire Control Officers.

Bush Fires Board,

Perth, 31st May, 1977. IT is hereby notified that the Gosnells Town Council has cancelled the appointment of Mr. M. C. Lawrey as a Bush Fire Control Officer in its municipal district.

J. A. W. ROBLEY, Superintendent.

#### 1673

#### TOWN PLANNING AND DEVELOPMENT ACT, 1928 (AS AMENDED).

Notice that a Town Planning Scheme Amendment has been Prepared and is Available for Inspection.

City of Stirling District Planning Scheme— Amendment No. 63.

T.P.B. 853/2/20, Pt 63.

NOTICE is hereby given that the Council of the City of Stirling in pursuance of its powers under the Town Planning and Development Act, 1928 (as amended) has prepared a Town Planning Scheme amendment for the purpose of rezoning Lot 33 Scarborough Beach Road, Innaloo, from Public Use Reserve, to Office.

All plans and documents setting out and explaining the amendment have been deposited at Council Offices, Hertha Road, Stirling and will be open for inspection without charge during the hours of 9.00 a.m. to 4.00 p.m. on all days of the week except Saturdays, Sundays and Public Holidays until and including the 4th July, 1977.

The plans and documents have also been deposited at the office of the Town Planning Department, Perth and will similarly be open for inspection for the same period between the hours of 10 a.m. and 4 p.m.

Any person who desires to make a submission on the amendment should make the submission in writing in the form prescribed by the regulations and lodge it with The Town Clerk, City of Stirling, Hertha Road, Stirling, W.A. 6021, on or before the 4th July, 1977.

> L. A. EASTON, Town Clerk.

#### TOWN PLANNING AND DEVELOPMENT ACT, 1928 (AS AMENDED).

Notice that a Town Planning Scheme Amendment has been Prepared and is Available for Inspection. Town of Cockburn District Zoning Scheme No. 1— Amendment Nos. 53 and 54.

T.P.B. 853/2/23/5, Pts 53 and 54.

NOTICE is hereby given that the Cockburn Town Council in pursuance of its powers under the Town Planning and Development Act, 1928 (as amended) has prepared a Town Planning Scheme amendment for the purpose of rezoning land as follows:—

- Amendment No. 53—Reserve No. 12243 (Lot 73 Buckley Street) from General Industry to Open Space Reserve—Lakes and Drainage, as depicted on the amending plan adopted by Council on the 10th May, 1977.
- Amendment No. 54—Reserve No. 33035, Buckley Street, from Railway Reserve to Open Space Reserve—Lakes and Drainage, as depicted on the amending plan adopted by Council on the 10th May, 1977.

All plans and documents setting out and explaining the amendment have been deposited at Council Offices, 5 Boyd Crescent, Hamilton Hill and will be open for inspection without charge during the hours of 9.00 a.m. to 4.00 p.m. on all days of the week except Saturdays, Sundays and Public Holidays until and including the 24th June, 1977.

The plans and documents have also been deposited at the office of the Town Planning Department, Perth and will similarly be open for inspection for the same period between the hours of 10 a.m. and 4 p.m.

Any person who desires to make a submission on the amendment should make the submission in writing in the form prescribed by the regulations and lodge it with The Town Clerk, Town of Cockburn, P.O. Box 21, Hamilton Hill, W.A. 6163, on or before the 24th June, 1977.

A. J. ARMAREGO, Town Clerk.

#### TOWN PLANNING AND DEVELOPMENT ACT, 1928 (AS AMENDED).

Notice that a Town Planning Scheme Amendment has been Prepared and is Available for Inspection. City of Fremantle Town Planning Scheme No. 2—

Amendment No. 67.

### T.P.B. 853/2/5/4, Pt 67.

NOTICE is hereby given that the Council of the City of Fremantle in pursuance of its powers under the Town Planning and Development Act, 1928 (as amended) has prepared a Town Planning Scheme amendment for the purpose of rezoning Lot 281 corner of Hebbard Street and Winterfold Road, from Special Use Zone, Private Club and Institution, to General Residential 4.

All plans and documents setting out and explaining the amendment have been deposited at Council Offices, Civic Administration Hall, corner William and Newman Streets. Fremantle and will be open for inspection without charge during the hours of 8.30 a.m. to 5.00 p.m. on all days of the week except Saturdays, Sundays and Public Holidays until and including the 5th September, 1977.

The plans and documents have also been deposited at the office of the Town Planning Department, Perth and will similarly be open for inspection for the same period between the hours of 10 a.m. and 4 p.m.

Any person who desires to make a submission on the amendment should make the submission in writing in the form prescribed by the regulations and lodge it with The Town Clerk, City of Fremantle, P.O. Box 807, Fremantle, W.A. 6160, on or before the 5th September, 1977.

S. W. PARKS, Town Clerk.

## TOWN PLANNING AND DEVELOPMENT ACT, 1928 (AS AMENDED).

Advertisement of Approved Town Planning Scheme Amendment.

Town of Albany Town Planning Scheme No. 1-Amendment No. 53.

T.P.B. 853/5/2/1, Pt 53.

IT is hereby notified for public information, in accordance with Section 7 of the Town Planning and Development Act, 1928 (as amended) that the Minister for Urban Development and Town Planning approved the Town of Albany Town Planning Scheme Amendment on the 30th May, 1977, for the purpose of rezoning Pt Lot 3, Chester Pass Road, from Residential to Showroom/Warehouse Zone as depicted on the amending plan adopted by Council on the 27th September, 1976 and approved by the Minister for Urban Development and Town Planning.

H. J. SMITH, Mayor. F. R. BRAND, Town Clerk.

TOWN PLANNING AND DEVELOPMENT ACT, 1928 (AS AMENDED).

Notice That a Town Planning Scheme Amendment has been Prepared and is Available for Inspection.

Town of Bunbury Town Planning Scheme No. 5 —Amendment Nos. 118 and 125.

T.P.B. 853/6/2/6, Pt 118 and 125.

NOTICE is hereby given that the Bunbury Town Council in pursuance of its powers under the Town Planning and Development Act, 1928 (as amended) has prepared a Town Planning Scheme amendment for the purpose of amending the Scheme as follows:—

Amendment No. 118—Rezoning Lots 133-140 and Pt Lot 141, bounded by Goldwire, Rose, Blair and Strickland Streets, from Residential "B" to Commercial "A". Amendment No. 125—Altering Table 1 (Zoning Table) of the Scheme Text to make the use class "Industry General", a use permitted at Council's discretion in the "Port Installations" Zone, instead of a permitted use as at present.

All plans and documents setting out and explaining the amendment have been deposited at Council Offices, Stephen Street, Bunbury, and will be open for inspection without charge during the hours of 9.30 a.m. to 3.30 p.m. on all days of the week except Saturdays, Sundays and public holidays until and including the 5th September, 1977.

The plans and documents have also been deposited at the office of the Town Planning Department, Perth, and will similarly be open for inspection for the same period between the hours of 10 a.m. and 4 p.m.

Any person who desires to make a submission on the amendment should make the submission in writing in the form prescribed by the regulations and lodge it with the Town Clerk, Town of Bunbury, P.O. Box 21, Bunbury, W.A. 6230, on or before the 5th September, 1977.

> W. J. CARMODY, Town Clerk.

#### TOWN PLANNING AND DEVELOPMENT ACT, 1928 (AS AMENDED).

Advertisement of Approved Town Planning Scheme Amendment.

Town of Canning Town Planning Scheme No. 16-Amendment Nos. 97 and 98.

T.P.B. 853/2/16/18, Pts 97 and 98.

IT is hereby notified for public information, in accordance with section 7 of the Town Planning and Development Act, 1928 (as amended) that the Minister for Urban Development and Town Planning approved the Town of Canning Town Planning Scheme Amendment on the 30th May, 1977, for the purpose of rezoning land as follows:—

Amendment No. 97—Lot 180 Champlin Way, Lot 229 Liseron Way, and Lot 305 Caperton Court, all in Ferndale, from Single Residential Class 3 to General Residential Class 4.

Amendment No. 98—Lot 206 Sperry Court, Ferndale, from Single Residential Class 3 to General Residential Class 4 to enable a Triplex to be erected thereon.

E. CLARK,

Mayor. N. I. DAWKINS, Town Clerk.

### TOWN PLANNING AND DEVELOPMENT ACT, 1928 (AS AMENDED).

Notice that a Town Planning Scheme Amendment has been Prepared and is Available for Inspection. Town of East Fremantle Town Planning Scheme No. 1—Amendment No. 14.

T.P.B. 853/2/4/1, Pt 14.

NOTICE is hereby given that the East Fremantle Town Council in pursuance of its powers under the Town Planning and Development Act, 1928 (as amended) has prepared a Town Planning Scheme amendment for the purpose of rezoning Lot 62 Riverside Road, from Public Open Space to Single Residential and Group Housing.

All plans and documents setting out and explaining the amendment have been deposited at Council Offices, Town Hall, Canning Highway, East Fremantle and will be open for inspection without charge during the hours of 9.00 a.m. to 4.00 p.m. on all days of the week except Saturdays, Sundays and Public Holidays until and including the 24th June, 1977. The plans and documents have also been deposited at the office of the Town Planning Department, Perth and will similarly be open for inspection for the same period between the hours of 10 a.m. and 4 p.m.

Any person who desires to make a submission on the amendment should make the submission in writing in the form prescribed by the regulations and lodge it with The Town Clerk, Town of East Fremantle, Town Hall, Canning Highway, East Fremantle, W.A. 6158, on or before the 24th June, 1977.

> M. G. COWAN, Town Clerk.

#### TOWN PLANNING AND DEVELOPMENT ACT, 1928 (AS AMENDED).

#### Advertisement of Approved Town Planning Scheme Amendment.

T.P.B. 853/2/25/1, Pt 98.

IT is hereby notified for public information, in accordance with Section 7 of the Town Planning and Development Act, 1928 (as amended) that the Minister for Urban Development and Town Planning approved the Town of Gosnells Town Planning Scheme Amendment on the 30th May, 1977, for the purpose of rezoning Lot 109, corner of Kenwick and Belmont Roads, Kenwick from Special Site—Service Station, to shops and Local Business.

> A. A. MILLS, Mayor. G. WHITELEY, Town Clerk.

#### TOWN PLANNING AND DEVELOPMENT ACT, 1928 (AS AMENDED).

Notice that a Town Planning Scheme Amendment has been Prepared and is Available for Inspection.

Shire of Katanning Town Planning Scheme No. 1----Amendment No. 14.

T.P.B. 853/5/10/1, Pt 14.

NOTICE is hereby given that the Katanning Shire Council in pursuance of its powers under the Town Planning and Development Act, 1928 (as amended) has prepared a Town Planning Scheme amendment for the purpose of rezoning Town Lots 1 and 2 of 120 and Town Lots 3, 4 and 5 of 121 Bokarup Street, from Light Industrial to Residential.

All plans and documents setting out and explaining the amendment have been deposited at Council Offices, Katanning and will be open for inspection without charge during the hours of 9.00 a.m. to 5.00 p.m. on all days of the week except Saturdays, Sundays and Public Holidays until and including the 4th July, 1977.

The plans and documents have also been deposited at the office of the Town Planning Department, Perth and will similarly be open for inspection for the same period between the hours of 10 a.m. and 4 p.m.

Any person who desires to make a submission on the amendment should make the submission in writing in the form prescribed by the regulations and lodge it with the Shire Clerk, Shire of Katanning, P.O. Box 130, Katanning, W.A. 6317, on or before the 4th July, 1977.

> W. E. BROUGHTON, Shire Clerk.

### TOWN PLANNING AND DEVELOPMENT ACT, 1928 (AS AMENDED).

Advertisement of Approved Town Planning Scheme Amendment.

#### Shire of Northampton Town Planning Scheme No. 1—Northampton Town Site.

T.P.B. 853/3/14/3, Pt 5.

IT is hereby notified for public information, in accordance with Section 7 of the Town Planning and Development Act, 1928 (as amended) that the Minister for Urban Development and Town Planning approved the Shire of Northampton Town Planning Scheme Amendment on the 30th May, 1977 for the purpose of amending the Scheme as follows:—

- (i) Rezoning various lots in the townsite of Northampton, as depicted on the amending plan adopted by Council on the 25th day of June, 1976 and approved by the Minister for Urban Development and Town Planning; and
- (ii) Amending Clause 3.1 of the Scheme Text by adding the words "to mean the same as Table 11.13 of the Uniform Building By-laws 1974" after the words "General Residential G.R. 4".

A. J. McKAY, President. R. CHARLTON, Shire Clerk.

#### TOWN PLANNING AND DEVELOPMENT ACT, 1928 (AS AMENDED).

Notice that a Town Planning Scheme Amendment has been Prepared and is Available for Inspection.

#### Shire of Rockingham Town Planning Scheme No. 1—Amendment No. 43.

T.P.B. 853/2/28/1, Pt 43,

NOTICE is hereby given that the Rockingham Shire Council in pursuance of its powers under the Town Planning and Development Act, 1928 (as amended) has prepared a Town Planning Scheme amendment for the purpose of inserting an additional Clause 5.26 in the Scheme Text reading as follows:—

Notwithstanding the provisions of this Scheme, where a dual street frontage site, not a street intersection site, exists within the residential zones, Council shall not permit the erection of a duplex unless the site area is at least 1 000 square metres and the effective street frontages not less than 12 and 18 metres respectively.

All plans and documents setting out and explaining the amendment have been deposited at Council Offices, Council Avenue, Rockingham and will be open for inspection without charge during the hours of 9.00 a.m. to 4.00 p.m. on all days of the week except Saturdays, Sundays and Public Holidays until and including the 5th September, 1977.

The plans and documents have also been deposited at the office of the Town Planning Department, Perth and will similarly be open for inspection for the same period between the hours of 10 a.m. and 4 p.m.

Any person who desires to make a submission on the amendment should make the submission in writing in the form prescribed by the regulations and lodge it with the Shire Clerk, Shire of Rockingham, P.O. Box 42, Rockingham, W.A. 6168, on or before the 5th September, 1977.

> D. J. CUTHBERTSON, Shire Clerk.

#### TOWN PLANNING AND DEVELOPMENT ACT, 1928 (AS AMENDED).

Advertisement of Approved Town Planning Scheme Amendment.

#### Shire of Swan Town Planning Scheme No. 1— Amendment No. 14.

#### T.P.B. 853/2/21/1, Pt 15.

IT is hereby notified for public information, in accordance with section 7 of the Town Planning and Development Act, 1928 (as amended) that the Minister for Urban Development and Town Planning approved the Shire of Swan Town Planning Scheme Amendment on the 30th May, 1977, for the purpose of rezoning Lots 1, 5 and Part of Lot 3 Elvire Street, Midland, from Rural and Light Industry to Residential Q.R.5 as depicted on the amending plan adopted by Council on the 26th October, 1976, and approved by the Minister for Urban Development and Town Planning.

L. D. MARSHALL, President. FRANK L. GAWNED, Shire Clerk.

#### TOWN PLANNING AND DEVELOPMENT ACT, 1928 (AS AMENDED).

#### Advertisement of Approved Town Planning Scheme Amendment.

Shire of Wanneroo Town Planning Scheme No. 1-Amendment Nos. 77 and 93.

T.P.B. 353/2/30/1, Pts 77 and 93.

IT is hereby notified for public information, in accordance with section 7 of the Town Planning and Development Act, 1928 (as amended) that the Minister for Urban Development and Town Planning approved the Shire of Wanneroo Town Planning Scheme Amendment on the 30th May, 1977, for the purpose of rezoning land as follows:—

Amendment No. 77—Part Lot 4 of Swan Location 2579 Flynn Drive, Wanneroo, from Rural to General Residential as depicted on the amending plan adopted by Council on the 23rd day of June, 1976, and approved by the Minister for Urban Development and Town Planning.

Amendment No. 93—Part Lot 4, Swan Location 1315 Kingsley, from Rural to Residential as depicted on the amending plan adopted by Council on the 22nd day of December, 1976, and approved by the Minister for Urban Development and Town Planning.

> C. J. SEARSON, President.

N. S. BENNETTS, Shire Clerk.

TOWN PLANNING AND DEVELOPMENT ACT, 1928 (AS AMENDED).

Advertisement of Resolution Deciding to Prepare a Town Planning Scheme.

Joint Town Planning Scheme No. 1—Canning Vale Industrial Estate.

NOTICE is hereby given that the Town Council of Canning and the Town Council of Gosnells on 13th April, 1977, passed the following Resolution:—

Resolved that the Councils, in pursuance of section 7 of the Town Planning and Development Act, 1928 (as amended), prepare the above Town Planning Scheme with reference to an area situated partly within the Town of Canning and partly within the Town of Gosnells and enclosed within the inner edge of a black border on a plan now provided to the Canning Town Council and marked and certified by the Town Clerk, Town of Canning, under his hand dated the 13th April, 1977, and to the Gosnells Town Council and marked and certified by the Town Clerk, Town of Gosnells, under his hand dated the 13th April, 1977, as "Scheme Area Map".

> N. I. DAWKINS, Town Clerk,

Town of Canning.

G. N. WHITELEY, Town Clerk,

Town of Gosnells.

TOWN PLANNING AND DEVELOPMENT ACT, 1928 (AS AMENDED).

Advertisement of Resolution Deciding to prepare a Town Planning Scheme.

Town of Gosnells—Town Planning Scheme No. 11. Crandon Street Development Scheme.

NOTICE is hereby given that the Gosnells Town Council on the 24th May, 1977 passed the following resolution:---

That Council in pursuance of section 7 of the Town Planning and Development Act 1928 (as amended) prepare Town Planning Scheme No. 11 with reference to an area situated wholly within the Town of Gosnells and enclosed within the inner edge of the broken black border on a plan now produced to the Council and marked and certified by the Town Clerk under his hand dated the 5th May 1977 as "Scheme Area Map".

Dated this 27th day of May, 1977.

G. WHITELEY, Town Clerk.

#### METROPOLITAN REGION TOWN PLANNING SCHEME ACT, 1959-1976.

#### Notice.

THE Metropolitan Region Planning Authority acting under the provisions of subsection (4) of section 37A of the Metropolitan Region Town Planning Scheme Act, 1959-1976, with approval of His Excellency the Governor in Executive Council, has agreed to sell the land described in the first schedule below more particularly as shown shaded on the plan below together with the improvements thereon, at the minimum price of \$27 000.

> H. R. P. DAVID, Secretary, Metropolitan Region Planning Authority.

#### First Schedule.

Firstly, portion of Canning Location 31 and being portion of Pt Lot 12 on diagram 16629 and being the whole of the land in Certificate of Title Vol 1148 Folio 910.

Secondly, portion of Canning Location 31 and being portion of Pt Lot 8 on diagram 14740 being the whole of the land in Certificate of Title Vol. 1353 Folio 655.

1012 + 10 1012 + 10	1. 1. 1022 1. 1. 1022 1. 1. 1022 1. 1. 1022 1. 1022	
1011	1.2 1.2 1.2 1.2 1.2 1.2 1.2 1.2 1.2 1.2	RAVENSCROFT
N. 607 415	1. 10 TI. 101	(10,5)2 (10 1) (0,10 1) (0,10,1) (0,10,1) (0,10,1)
3 1010 m	1046	*. 1048. 5 1049 1050 1051 1052 1053 1054 10
10. 400 3 Cm -10	1 1 1 1 1 1 1 1 1 1 1 1 1 1 1 1 1 1 1	the second second second second second second second
3 1009 4 1	- 1025 + 1045 · 1045	
10.854		* 685 m · · · · · · · · · · · · · · · · · ·
\$ 1008 -	1026 1044	1080
685 m 4	620m* 695m* 5.	506m" 608m" 688m" 688m" 608m" 688m" 18 m"
1007	WITH STR. CONTRACT	* 1001 - 34 coom coom coom coom coom coom coom coo
697 **	1027 1043 K 4 9	1081 · 1078 1077 1078 1073, 1074 1073, 17
ш <u>5, так</u>	***	is the second se
1006 * · · ·	1028 ÷	REGINA
	i 606mi 1042	5, 12 5, 12 5, 12 5, 12 5, 12
1005 °	1029 1029 1042 1042	1083 1093 1094
1005 ° 705 °	о собат 1042 година 1029 година собат в по собат	2 2 1093 1093 1094 1095 1094 1095 1095 1095 1096 1095 1096 1095 1096 1006
1005 1005 1004	1042 1029	1083 1093 1094
1005 ° 705 °	о собат 1042 година 1029 година собат в по собат	2 1093 1093 1094 1094 1094 1096 100
1004 ×	1029 1029 1029 1030 1030 1030 1030 1030 1031 1031 1041 1042 1034 1054 1054 1054 1054 1054 1054 1055	1093 1094 1095 1093 1094 1095 1094 1095 1094 1095 1094 1095 1096 1095 1094 1095 1096 1095 1094 1095 1094 1095 1095 1095
1004 = 1003 = 1005 =	1042 1042 1029 1030 1030 1030 1030 1030 1030 1030 1030 1030 1030 1030 1030 1030 1042 1045	2 1093 1093 1094 1094 1095 1096 1096 1096 1096 1096 1096 1096 1097 1096 1006 100
1004	1042 1029 1029 1030 1030 1030 1030 1030 1031 1041 1042 1054 1054 1054 1054 1054 1054 1054 1054 1055	2 1093 1093 1093 1094 1095 1094 1095 1094 1095 1096 1096 1097 1097 1097 1097 1097 1097 1097 1097 1097 1097 1097 1097 1097 1097 1097 1096
1004	1042 1029 1029 1030 1030 1030 1030 1030 1031 1041 1042 1054 1054 1054 1054 1054 1054 1054 1054 1055	2 1093 1093 1093 1094 1095 1094 1095 1094 1095 1096 1096 1097 1097 1097 1097 1097 1097 1097 1097 1097 1097 1097 1097 1097 1097 1097 1096
1005 × 10	1029 1029 1030 1030 1041 1041 1041 1041 1041 1041 1041 1041 1041 1041 1041 1041 1041 1041 1050	2 1093 1093 1094 1094 1096 1096 1096 1097 1094 1094 1096 1097 1096 1097 1097 1097 1097 1099
1005 × 10	1042 1029 1029 1030 1030 1030 1030 1030 1031 1041 1042 1054 1054 1054 1054 1054 1054 1054 1054 1055	2 1093 1093 1094 1094 1095 1096 1096 1096 1096 1097 1097 1097 1097 1096 1097 1096 1096 1096 1096 1096 1096 1096 1096 1096 1096 1096 1096 1096 1096 1096 1097 1097 1097 1097 1097 1097 1097 1097 1097 1097 1097 1097 1097 1097 1097 1097 1097 1099 1097 1099 1097 1097 1097 1099 1009 100
1003 · · · · · · · · · · · · · · · · · ·	1022 1029 1030 1030 1031 1031 1041 1041 1041 1041 1041 1041 1041 1050	2 1093 1093 1093 1094 1095 1094 1095 1094 1095 1096 1096 1097
1003 · · · · · · · · · · · · · · · · · ·	1030 1030 1030 1030 1041 1041 1041 1041 1041 1041 1041 1041 1041 1041 1041 1041 1041 1041 1041 1041 1041 1080 108 108 108 108 108 108 1	1093 1093 1093 1094 1095 1094 1095 1094 1095 1096 1096 1097 1007
1003 · · · · · · · · · · · · · · · · · ·	1022 1029 1030 1030 1031 1031 1041 1041 1041 1041 1041 1041 1041 1041 1041 1041 1041 1041 1041 1041 105 105 105 105 105 105 105 10	2 1093 1093 1094 1094 1095 1094 1094 1095 1096 1097 1099 1097 1099 1099 1099 1099 1099 1099 1096 1099 1096 1099 1096 1099 1097 1099 1090 1000 100

## PUBLIC WORKS DEPARTMENT

Tenders, closing at Perth at 2.30 p.m. on the dates mentioned hereunder are invited for the following works. Tenders are to be addressed to "The Hon. Minister for Works, c/o Contract Office, Public Works Department, corner King's Park Road and Havelock Street, West Perth", and are to be endorsed "Tender".

The highest, lowest, or any tender will not necessarily be accepted.

Contract No.	Project	Closing Date	Conditions now Available at
20625 20626	Duncraig High School—Stage 1—Electrical Installation Norseman Hospital—Repairs and Renovations—Electrical Ser- vices	7/6/77 7/6/77	P.W.D., West Perth P.W.D., West Perth P.W.D. (A.D.), Kalgoorlie
20627	The Queen Elizabeth II Medical Centre—Podium and Ward	14/6/77	Mining Registrar, Norseman P.W.D., West Perth
	Block—Air Conditioning Fans—3rd Floor	14/6/77	P.W.D., West Perth
20628			P.W.D. (A.D.), Port Hedland P.W.D. (A.D.), Geraldton Police Station, Roebourne
20629*	Moora Hospital, Stage 1—Repairs and Renovations and Altera- tions and Additions	14/6/77	P.W.D., West Perth Clerk of Courts, Moora P.W.D. (A.D.), Geraldton
20630†	Wanneroo High School, Stage 2—Supply, Delivery and Installa- tion of Aluminium Window and Door Frames	9/6/77	P.W.D., West Perth
20631	Merredin Senior High School, Pre-vocational Centre—Erection	14/6/77	P.W.D., West Perth P.W.D. (A.D.), Merredin
20632‡	The Queen Elizabeth II Medical Centre—Podium Ward Block— Steel for Precast Concrete, Ground, 1st, 2nd, 3rd and 4th Floor levels. Doc. 4.2	7/6/77	P.W.D., West Perth
20633†	Western Australian Art Gallery—Precast Ceiling Panels and Bulkhead (Nominated Sub Contract)	16/6/77	P.W.D., West Perth
20634	King Edward Memorial Hospital—Additions Block 'B' Emer- gency Turbine Generator Set	28/6/77	P.W.D., West Perth
20635	North Inglewood Primary School—Library Extensions 1977	7/6/77	P.W.D., West Perth
20636	Perth Modern School, New Medical Centre-Erection	7/6/77	P.W.D., West Perth
20637	West Lynwood Primary School, 6 Classrooms and covered as- sembly-Erection	14/6/77	P.W.D., West Perth
20638	Allenswood Primary School—6 Classrooms and Location of Resource Centre	14/6/77	P.W.D., West Perth
20639	Northam Senior High School, Pre-Vocational Centre-Erection	21/6/77	P.W.D., West Perth P.W.D., A.D. Northam
20640†	Western Australian Art Gallery—Glazed Screens, Sliding and Hinged Doors	23/6/77	P.W.D., West Perth
20641	Northam Courthouse Alterations and Additions-Erection	21/6/77	P.W.D., West Perth P.W.D., A.D. Northam
20642	Bullcreek Primary School, 6 classrooms and Location of Re- source Centre—Erection	14/6/77	P.W.D., West Perth
20643	Norseman Hospital, Repairs, Renovation and Remodelling-	28/6/77	P.W.D., West Perth P.W.D. (A.D.), Kalgoorlie
20644	West Pilbara Water Supply, Karratha Pumping Station—Electri- cal Installation	5/7/77	P.W.D., West Perth
20645	Esperance Water Supply, Pumping Station—Thompson Street— Erection	28/6/77	P.W.D., West Perth Clerk of Courts, Esperance P.W.D. (A.D.), Kalgoorlie
20646	Perth Health Education Council, Saint Georges Hall, 508 Hay Street—Air Conditioning	21/6/77	P.W.D., West Perth
20647	Derby Leporsarium-Repairs and Renovations	5/7/77	P.W.D., West Perth P.W.D. (A.D.), Derby
20648	Wanneroo High School, Stage 2-Mechanical Services	28/6/77	P.W.D., West Perth
20649	Swan View High School, Stage 2-Mechanical Services	28/6/77	P.W.D., West Perth
20650	Wanneroo High School, Stage II—Supply, Delivery and Instal- lation of Fixed Furniture	28/6/77	P.W.D., West Perth
20651	Yarloop Hospital—Effluent Disposal	28/6/77	P.W.D., West Perth P.W.D. (A.D.), Bunbury Police Station, Yarloop
20653	Allenswood Primary School Additions 1977—Electrical Instal- lation. (Nominated Sub Contract)	28/6/77	P.W.D., West Perth
20652†	Swan View High School—Aluminium Windows and Door Frames	23/6/77	P.W.D., West Perth
20654	Tranby Primary School Additions 1977—Electrical Installation (Nominated Sub Contract)	28/6/77	P.W.D., West Perth
20655	West Lynwood Primary School Additions 1977—Electrical In- stallation (Nominated Sub Contract)	28/6/77	P.W.D., West Perth
20656	Bullcreek Primary School Additions 1977—Electrical Installation (Nominated Sub Contract)	28/6/77	P.W.D., West Perth

\* Deposit on Document \$50.

† Tenders closing at 10 a.m. at the W.A. Government Tender Board, 74 Murray Street, Perth 6000.

‡ Deposit on Document \$105.

#### PUBLIC WORKS DEPARTMENT—continued. ACCEPTANCE OF TENDERS

Contract No.	Project	Contractor	Amount
			\$
20570	Maddington High School Erection 1977—Electrical Installation	I.B.I. Industries	104 232
20598	North Beach Primary School—Alterations 1977	Universal Constructions Pty. Ltd.	39 969
20580	The Queen Elizabeth II Medical Centre (formerly Perth Medi- cal Centre) Central Plant Building Chiller No. 4 Auxiliary Equipment—Electrical Installation—Document No. 60.1.4	Electrical Switchboard Services	12 638
20585	Thornlie High School, Stage 5B-Electrical Services	A. M. Jones	2 600
20596	Forrestfield, Agriculture Protection Board—Extension to Workshop	Woodland Constructions Pty. Ltd.	22 500
20604	Safety Bay High School—Fixed Furniture	Nollamara Cabinets and Joinery	69 500
20599	Kwinana Senior High School—Repairs and Renovations 1977	M. Silver & Son Pty. Ltd	51 230
20545	Safety Bay High School, Stage 1—Erection	Jaxon Construction Pty. Ltd.	1 249 000
20591	Derby Water Supply—Construction of a 2 250 m <sup>3</sup> Reinforced Concrete Water Storage Tank	Hercules Construction Pty. Ltd.	107 450
		TILEWIS	

Under Secretary for Works.

#### PUBLIC WORKS ACT, 1902-1972. Sale of Land.

#### PVO. 142/77.

NOTICE is hereby given that His Excellency the Governor has authorised under section 29 (7) of the Public Works Act, 1902-1972, the sale by public auction or private contract of the land hereunder described, such land being no longer required for the work for which it was acquired.

Land

Morawa Lot 3 being all the land contained in Certificate of Title Volume 1029, Folio 720 and as is more particularly delineated and coloured green on Plan P.W.D., W.A. 50261.

Dated this 12th day of May, 1977.

T. J. LEWIS, Under Secretary for Works.

## PUBLIC WORKS ACT, 1902-1972.

Sale of Land. PVO. 888/73 JA.

NOTICE is hereby given that His Excellency the Governor has authorised under section 29 (7) of the Public Works Act, 1902-1972, the sale by public auction or private contract of the land hereunder described, such land being no longer required for the works for which it was acquired.

#### Land.

Portion of Peel Estate Lot 747 and being part of Lot 1 on Diagram 48965 and being part of the land contained in Certificate of Title Volume 1417. Folio 495 as is more particularly delineated and coloured green on Plan P.W.D., W.A. 50199.

Dated this 6th day of May, 1977.

T. J. LEWIS, Under Secretary for Works.

COUNTRY TOWNS SEWERAGE ACT, 1948-1976. Sewerage-Derby.

#### Reticulation Area No. 1A.

No. 1 Pumping Station and Rising Main and Waste Water Treatment Works.

## Preliminaries to Construction.

## Notice of Intention.

File No. PWWS. 317/77.

NOTICE is hereby given of the intention of the Minister for Water Supply, Sewerage, and Drain-age to undertake the construction of the Works hereinafter described by virtue of the powers contained under the provisions of the Country Towns Sewerage Act, 1948-1976.

Description of the Proposed Works:

100 millimetres, 150 millimetres and 225 millimetres diameter reticulation pipe sewers with manholes and all other appurtenances connected therewith.

2. A waste water pumping station.

3. A 150 millimetres diameter rising main.

- 4. A waste water treatment works.
- The Localities in Which the Proposed Works will be constructed:

The proposed Works will be constructed within the Shire of West Kimberley in the following localities:-

- (1) The reticulation sewers will be constructed in the area between Monger Street and Barnett Way; King Sound and May Street.
- (2) The waste water pumping station will be constructed on part of Reserve 34220 as shown on Plan P.W.D., W.A. 50176-1-1.
- (3) The rising main will commence at the pumping station and will proceed to the waste water treatment works as shown on Plan P.W.D., W.A. 50176-1-1.
- (4) The waste water treatment works will be constructed on part of Reserve 1326 as shown on Plan P.W.D., W.A. 50176-1-1.
- The Purposes for Which the Proposed Works are to be constructed:

For the collection, treatment and disposal of waste water.

The Parts of the Area Intended to be Sewered:

Those properties shown shaded on Plan P.W.D., W.A. 50176-1-1.

The Times When and Places at Which Plans, Sections and Specifications may be Inspected:

At the office of the Minister for Water Supply, Sewerage and Drainage, Public Works Department, Dumas House, 2 Havelock Street, West Perth; the irrigation and drainage office of the Public Works Department, Kununurra; and the office of the Shire of West Kimberley, Derby; for one month on and after the seventh day of June, 1977, between the hours of 10.00 a.m. and 3.30 p.m.

R. J. O'CONNOR, Minister for Water Supply,

Sewerage and Drainage.

#### NOTES:

1. Section 14 of the Country Towns Sewerage Act, 1948-1976, provides that:

- 1.1 Any local authority or person interested may object in writing to the construction of the proposed Works.
- 1.2Every such objection shall be lodged with the Minister within one month from the date of the publication of the advertise-ment in the Government Gazette.

Section 66 of the Country Towns Sewerage Act, 1948-1976, empowers the Minister to make and levy sewerage rates in respect of all rateable lands within any area in which a sewer, or any part thereof, is completed and ready for use.

4

P.V.O. 154/74

#### Town Planning and Development Act, 1928–1973; Public Works Act, 1902–1972

## LAND ACQUISITION

#### Town of Bassendean—Town Planning Scheme No. 2

NOTICE is hereby given, and it is hereby declared, that the several pieces or parcels of land described in the Schedule hereto being all in the Swan District have, in pursuance of the written consent under the Town Planning and Development Act, 1928– 1973 and approval under the Public Works Act, 1902–1972, of His Excellency the Governor, acting by and with the advice of the Executive Council, dated the 25th day of May, 1977, been compulsorily taken and set apart for the purposes of the following public work, namely:—Town of Bassendean—Town Planning Scheme No. 2.

And further notice is hereby given that the said pieces or parcels of land so taken and set apart are shown marked off on Plan P.W.D., W.A. 50239, which may be inspected at the Office of the Minister for Works, Perth. The additional information contained in the Schedule after the land descriptions is to define locality only and in no way derogates from the Transfer of Land Act description.

And it is hereby directed that the said lands shall vest in the Town of Bassendean in possession for the public work herein expressed, freed and discharged from all trusts, mortgages, charges, obligations, estates, interests, rights-of-way, or other easements whatsoever.

SCHEDU	LE
--------	----

No. on Pla P.W.D., W No. 5023	<b>.</b> A.	Owne	r or F	Reputed	l Owner			Description	Area
55	Crown		•	•····		•···		Crown land at the intersection of Ruth Crescent, Fitzgerald Street and Morley Drive	3 581 m²
56	Crown							Swan Location 4754	7 411 m²
57	Crown							Crown land at the intersection of Robinson Road, Rugby Street and Doris Crescent	1·568 2 ha
58	Crown							Crown land marked Right of Way at rear of Lots 4, 5, 6 and 7 on Plan 26191 in Walter Road	809 m²
59	Crown							Swan Location 8220 the subject of Reserve 28647	1 057 m²
60	Crown							Swan Location 4740	1 047 1 m <sup>2</sup>
61	Crown							Swan Location 6348	4 365 m²
62	Crown							Swan Location 4734	4 044 m²
63	Crown					••••	••••	All roads contained in L.T.O. Plan 11798	4.813 2 ha
64	Crown		••••					Penzance Street and Padbury Avenues East and West as contained in L.T.O. Plan 11797	9 766 m²

Certified correct this 9th day of May, 1977.

WALLACE KYLE, Governor in Executive Council.

R. J. O'CONNOR, Minister for Works. Governor in Executive Council.

Dated this 25th day of May, 1977.

P.V.O. 154/74

Town Planning and Development Act, 1928–1973; Public Works Act, 1902–1972

### LAND ACQUISITION

#### Town of Bassendean-Town Planning Scheme No. 2

NOTICE is hereby given, and it is hereby declared, that the several pieces or parcels of land described in the Schedule hereto being all in the Swan District have, in pursuance of the written consent under the Town Planning and Development Act, 1928– 1973 and approval under the Public Works Act, 1902–1972, of His Excellency the Governor, acting by and with the advice of the Executive Council, dated the 25th day of May, 1977, been compulsorily taken and set apart for the purposes of the following public work, namely:—Town of Bassendean—Town Planning Scheme No. 2.

And further notice is hereby given that the said pieces or parcels of land so taken and set apart are shown marked off on Plan P.W.D., W.A. 50239, which may be inspected at the Office of the Minister for Works, Perth. The additional information contained in the Schedule after the land descriptions is to define locality only and in no way derogates from the Transfer of Land Act description.

And it is hereby directed that the said lands shall vest in the Town of Bassendean for an estate in fee simple in possession for the public work herein expressed, freed and discharged from all trusts, mortgages, charges, obligations, estates, interests, rights-of-way, or other easements whatsoever.

No. on Plan P.W.D., W.A No. 50239		Description	Area
1	Raelene Joyce Belcastro, Janice Lorraine Pat- ricia Belcastro and Kaye Lorraine Belcastro	Portion of Swan Location 01, being Lot 2 on Diagram 30350 and being all the land con- tained in Certificate of Title Volume 1285 Folio 586 (Lot 2 Ruth Crescent)	7 408 m <sup>2</sup>
2	Percy Claude Frost and Eva Jane Frost	Portion of Swan Location 01, being that part of Lot 1 on Diagram 30350 as is contained on Plan 11798 and being part of the land con- tained in Certificate of Title Volume 1286, Folio 553 (part Lot 1 Morley Drive East)	1 236 m²

#### SCHEDULE

## SCHEDULE—continued.

No. on Plan .W.D., W.A. No. 50239	. Owner or Repute	d Owner	r	Description	Area
3	Ljubivoje Joksimovic			Portion of Swan Location 01, being Lot 310 on Plan 4504 and being all the land contained in Certificate of Title Volume 1152, Folio 184 (Lot 310 Ruth Crescent)	1·310 2 h
4	Antonio Princi, Giuseppina Princi, Vincenzo Ali Princ Elena Italiano, Vincenzo J iano	i. Raffae	le Italiano.	Portion of Swan Location 01, being Lot 309 on Plan 4504 and being all the land contained in Certificate of Title Volume 1201, Folio 896 (Lot 309 Fitzgerald Street)	2·129 6 h
5	Neela Pty. Ltd			Portion of Swan Location 01 and being Lot 307 on Plan 4504 and being all the land contained in Certificate of Title Volume 41, Folio 48A (Lot 307 Doris Crescent)	1 · 464 4 h
6	Peter John Brady			Portion of Swan Locations 01 and P, being part of Lot 325 on Plan 4504 and being all the land contained in Certificate of Title Volume 1443, Folio 969 (part Lot 325 corner Fitzgerald Street and Wicks Street)	565 9 m²
7	Marjory Rose Moorfield		•••• ••••	Portion of Swan Locations 01 and P, being Lots 326 and 327 on Plan 4504 and being all the land contained in Certificate of Title Volume 1014 Folio 872 (Lots 326 and 327 Fitzgerald Street)	2·139 9 h
8	Church of England Schools'	Trust Ind	corporated	Portion of Swan Location P, being Lots 335, 336 and 337 on Plan 4504 and being all the land contained in Certificate of Title Volume 1014, Folio 871 (Lots 335, 336 and 337 Rugby Street and Robinson Road)	3∙672 5 h
9	Ellis Walker			Portion of Swan Location P, being Lot 350 on Plan 4504 and being all the land contained in Certificate of Title Volume 1322, Folio 928 (corner Robinson Road and Rugby Street)	1·047 1 h
10	Ellis Walker	••••		Portion of Swan Location P, being Lot 351 on Plan 4504 and being all the land contained in Certificate of Title Volume 1322, Folio 929 (Lot 351 Rugby Street)	8 321 m²
11	Ellis Walker			Portion of Swan Location P, being Lot 352 on Plan 4504 and being all the land contained in Certificate of Title Volume 1322, Folio 930 (Lot 352 Rugby Street)	6 999 m²
12	Ellis Walker			Portion of Swan Location P, being Lot 353 on Plan 4504 and being all the land contained in Certificate of Title Volume 1322, Folio 931 (Lot 353 corner Walter Road and Rugby Street)	6 680 m²
13	Church of England Schools'	Trust Inc	corporated	Portion of Swan Location P, being Lot 241 on Plan 4504 and being all the land contained in Certificate of Title Volume 1014, Folio 597 (Lot 241 corner Rugby Street and Robinson Road)	1·067 4 b
14	Geoffrey Peter Dundas and Y	vonne Ar	nne Dundas	Portion of Swan Location P, being Lot 240 on Plan 4504, being all the land contained in Certificate of Title Volume 1014, Folio 662 (Lot 240 Rugby Street)	5 521 m²
15 ]	Luvine Adelaide Lucas, Ph Arthur Livingstone, Valma stone, Rule Investments F Holdings Pty. Ltd.	a Elizabe	th Living-	Portion of Swan Location P and being Lot 239 on Plan 4504 and being all the land contained in Certificates of Title Volume 62, Folio 178A, Volume 62, Folio 176A, Volume 62, Folio 177A, Volume 1333, Folio 184, Volume 1333, Folio 185 (Lot 239 Walter Road)	6 768 m²
16 1	Michael James Tierney, Gra Peter Wilkinson	eme Jan	nes Mays,	Portion of Swan Location P and being Lot 238 on Plan 4504 and being all the land contained in Certificates of Title Volume 1394, Folio 583 and Volume 1014, Folio 599 (Lot 238 Walter Road)	4 689 m²
17 (	Gidacchino Lombardi, Ant Guiseppe Pacca and Maria	onietta I Pacca	Lombardi,	Portion of Swan Location P, being Lot 237 on Plan 4504 and being all the land contained in Certificate of Title Volume 1014, Folio 598 (Lot 237 Walter Road)	4 689 m²
18 V	Valerie Gwennyth Vera Crol Clarice West, Christine Bre den	cer, Petri nda Phoe	na Judith ebe Snow-	Portion of Swan Location P, being Lots 242, 243, 244 and 245 on Plan 4504 and being all the land contained in Certificate of Title Volume 1006, Folio 659 (Lots 242, 243, 244 and 245 Robinson Road)	2·288 7 ha
19 F	Edward William Lawrence, R	lose Lawi	rence	Portion of Swan Location P, being that part of Lot 15 on Diagram 37792 as is contained in Plan 11798, being part of the land contained in Certificate of Title Volume 238, Folio 1A (part Lot 15 Walter Road)	2 512 m <sup>2</sup>

No. on Plan P.W.D., W.A No. 50239			Description	Area
20	Edward William Lawrence, Rose Lawrence	]	Portion of Swan Location P, being that part of Lot 14 on Diagram 37792 as is contained in Plan 11798 and being part of the land con- tained in Certificate of Title Volume 237, Folio	108 m²
21	Edward William Lawrence, Rose Lawrence	]	200A (Part Lot 14 Walter Road) Portion of Swan Location P, being that part of Lot 4 on Diagram 26191 as is contained in Plan 11798 and being part of the land in Certificate of Title Volume 1244, Folio 660 (Part Lot 4 Walter Road)	1 314 m <sup>a</sup>
22	Paul Raymond Frankel, Helen Loris Frankel	]	Portion of Swan Location P, being that part of Lot 5 on Diagram 26191 as is contained in Plan 11798 and being part of the land con- tained in Certificate of Title Volume 41, Folio 24A (Part Lot 5 Walter Road)	1 314 m
23	Robert William Higgs, Shirley Ann Higgs	]	Portion of Swan Location P, being that part of Lot 6 on Diagram 26191 as is contained on Plan 11798 and being part of the land con- tained in Certificate of Title Volume 1244, Folio 659 (part Lot 6 Walter Road)	587 m²
24	Stefan Dobler		Portion of Swan Location P, being that part of Lot 7 on Diagram 26191 as is contained in Plan 11798 and being part of the land con- tained in Certificate of Title Volume 1267, Folio 300 (part Lot 7 Walter Road)	
25	Giuseppe Catalucci, Elizabeth Catalucci		Portion of Swan Location P, being that part of Lot 9 on Diagram 32885 as is contained in Plan 11798 and being part of the land con- tained in Certificate of Title Volume 18, Folio 103A (part Lot 9 Walter Road)	
26	Joseph Andrew Fetzer, Catherina Fetzer	]	Portion of Swan Location P, being Lot 10 on Diagram 32885 and being all the land con- tained in Certificate of Title Volume 18, Folio 104A (Lot 10 Walter Road)	1 057 m
27	James Andrew del Piano	1	Portion of Swan Location P, being Lot 13 on Diagram 32885 and being all the land con- tained in Certificate of Title Volume 14, Folio 107A (Lot 13 Gadbrook Street)	1.044 6
28	Joseph Andrew Fetzer, Catherine Fetzer	]	Portions of Swan Location P, being Lots 246 and 247 on Plan 4504 and being all the land con- tained in Certificate of Title Volume 1065,	1.133 4
29	Ernest John Holmes	1	Folio 626 (Lots 246 and 247 Robinson Road) Portion of Swan Location P, being Lot 16 on Diagram 38447 and being all the land con- tained in Certificate of Title Volume 260, Folio 9A (Lot 16 Padbury Avenue West)	3 905 m <sup>4</sup>
30	Flora Jean Harper	1		6 609 m <sup>4</sup>
31	Joseph Andrew Fetzer, Catherine Fetzer	1	Portion of Swan Location P, being that part of Lot 229 on Plan 4504 as is contained in Plan 11798 and being part of the land contained in Certificate of Title Volume 1203, Folio 818 (part Lot 229 Padbury Avenue West)	2 320 m <sup>4</sup>
32	Anthony Clifford Newton and Lois Newton	1	Portion of Swan Location P, being that part of Lot 1 on Diagram 18519 as is contained in Plan 11798 and being part of the land con- tained in Certificate of Title Volume 1168, Folio 916 (Part Lot 1 Walter Road)	912 m²
33	Simon Lakner	I	Portion of Swan Location P, being that part of Lot 2 on Diagram 18519 as is contained in Plan 11798 and being part of the land con- tained in Certificate of Title Volume 1168, Folio 917 (Part Lot 2 Walter Road)	174 m²
34	Lily Smith, Francesco Antonio Carulli, Betsy Ann Carulli, Domenico Carulli, Robert Stephen Pippett and Edna Alice Davis	y I t		2 605 m <sup>2</sup>
35	Lily Smith, Francesco Antonio Carulli, Betsy Ann Carulli, Domenico Carulli, Rober Stephen Pippett and Edna Alice Davis	y I t	Portion of Swan Location P, being Lot 10 on Plan 5090 being all the land contained in Certificate of Title Volume 1260, Folio 346 (Lot 10 Iolanthe Street)	2 605 m <sup>2</sup>
36	Lily Smith, Francesco Antonio Carulli, Betsy Ann Carulli, Domenico Carulli, Robert Stephen Pippett and Edna Alice Davis	y F t	Portion of Swan Location P, being Lots 11, 12, 13 and 14 on Plan 5090 and being all the land contained in Certificate of Title Volume 1272, Folio 884 (Lots 13 and 14 Padbury Avenue East	1.041 2
37	Elizabeth Ellen Nazzari	F	and Lots 11 and 12 Iolanthe Street) Portion of Swan Location P, being that part of Lot 97 on Plan 3469 as is contained in Plan 11797, being part of the land contained in Certificate of Title Volume 1075, Folio 183 (Part Lot 97 Iolanthe Street)	3 183 m <sup>2</sup>

## SCHEDULE—continued.

## Schedule—continued.

No. on Plan P.W.D., W.A. No. 50239	. Owner or Reputed Owner	Description	Area
38	Dudley Joseph Palman and Chrystal Heather Palman	Portion of Swan Location P and being that part of Lot 16 on Diagram 18031 as is contained in Plan 11797 and being part of the land con- tained in Certificate of Title Volume 1185, Folio 505 (Part Lot 16 corner Walter Road and Penzance Street)	566 m
39	Walter James Fenwick	Portion of Swan Location P, being that part of Lot 17 on Diagram 18031 as is contained in Plan 11797 and being part of the land con- tained in Certificate of Title Volume 1200, Folio 821 (Part Lot 17 Walter Road)	566 m²
40	Pietro Casella and Rosolia Casella	Portion of Swan Location P, being that part of Lot 18 on Diagram 18031 as is contained in Plan 11797 and being part of the land con- tained in Certificate of Title Volume 1195, Folio 11 (Part Lot 18 Walter Road)	566 m²
41	Ethel Elizabeth Allen	Portion of Swan Location P, being that part of Lot 19 on Diagram 18031 as is contained in Plan 11797 and being part of the land con- tained in Certificate of Title Volume 1171, Folio 641 (Part Lot 19 Walter Road)	509 m²
42	John Vincent Turner and Noleen Elizabeth Turner	Portion of Swan Location P, being that part of Lot 20 on Diagram 18031 as is contained in Plan 11797 and being part of the land con- tained in Certificate of Title Volume 1184, Folio 653 (Part Lot 20 Walter Road)	528 m²
43	Francis Leonard Metherall	Portion of Swan Location P, being that part of Lot 21 on Diagram 20738 as is contained in Plan 11797 and being part of the land con- tained in Certificate of Title Volume 1200, Folio 853 (Part Lot 21 Walter Road)	707 m²
44	William Armstrong and Margaret Murray Arm- strong	Portion of Swan Location P, being that part of Lot 22 on Diagram 20738 as is contained in Plan 11797 and being part of the land con- tained in Certificate of Title Volume 1267, Folio 784 (Part Lot 22 Walter Road)	709 m²
45	Stanley John Willis	Portion of Swan Location P, being Lot 99 on Plan 3469 and being all the land contained in Certificate of Title Volume 1096, Folio 13 (Lot 99 Walter Road)	
46	Mary Kathleen Buck	Portion of Swan Location P, being Lot 98 on Plan 3469 and being all the land contained in Certificate of Title Volume 645, Folio 165 (corner Walter Road and Iolanthe Street)	3 077 m²
47	Colin Garfield Maynard and Patricia Maynard (registered proprietors) and James Lang and Thelma Lang (Purchasers under Contract of Sale)	Portion of Swan Location P, being Lot 96 on Plan 3469 and being all the land contained in Certificate of Title Volume 1102, Folio 393 (Lot 96 Iolanthe Street)	4 034 m²
48	Edwin David Kimber	Portion of Swan Location P, being that part of Lot 90 on Plan 3469 as is contained in Plan 11797 and being part of the land contained in Certificate of Title Volume 1328, Folio 82 (part Lot 90 Walter Road)	1 215 m²
49	Nelly Beatrice French	Portion of Swan Location P, being that part of Lot 90 on Plan 3469 as is contained in Plan 22797 and being part of the land contained in Certificate of Title Volume 1143, Folio 635 (part Lot 90 Walter Road)	1 215 m <sup>2</sup>
50	Paolo Renato Casotti and Angela Casotti	Portion of Swan Location P, being that part of Lot 94 on Plan 3469 as is contained in Plan 11797 and being part of the land contained in Certificate of Title Volume 1045, Folio 80 (part Lot 94 Walter Road)	2 166 m²
51	Ernest Spencer and Peter John Hawkins	Portion of Swan Location P, being Lot 93 on Plan 3469 and being all the land contained in Certificate of Title Volume 745, Folio 40 (Lot 93 Walter Road)	3 076 m <sup>2</sup>
52	Robert Frank Timms and Georgina Anne Timms	Portion of Swan Location P, being that part of Lot 92 on Plan 3469 as is contained in Plan 11797 and being part of the land contained in Certificate of Title Volume 872, Folio 20 (part Lot 92 Walter Road)	1 145 m²
53	Crown	Portion of Swan Location P, being the Right of Way on Diagram 37792 and being the whole of the land remaining in Certificate of Title Volume 1014, Folio 601 (Right of Way rear of	405 m²
54	Crown	Lot 15 Walter Road) Portion of Swan Location P, being the Right of Way on Diagram 32885 and being the whole of the land remaining in Certificate of Title Volume 1005, Folio 871 (Right of Way abutting Lots 7 and 13 Walter Road)	880 m²

Schedule-continued.

No. on Plan P.W.D., W.A No. 50239		Owner	or	Reputed	Owner		Description	Area
65	Crown						Portion of Swan Location P, being Lots 331 and 332 on Plan 4504 and being all the land in Certificate of Title Volume 54, Folio 56A (Lots 331 and 332 corner Rugby Street and Doris Crescent)	5 862 m²
66	Crown						Portion of Swan Location 01 being Lot 308 on Plan 4504 and being all the land in Certificate of Title Volume 1212, Folio 445 (Lot 308 corner Fitzgerald Street and Doris Crescent)	9 <sup>°</sup> 257 m²
67	proprie	etors) ar	nd l		for Wo	registered rks (Pur-		6 485 m²

Administration:

Certified correct this 9th day of May, 1977.

R. J. O'CONNOR, Minister for Works.

#### WALLACE KYLE, Governor in Executive Council.

Dated this 25th day of May, 1977.

#### METROPOLITAN WATER SUPPLY, SEWERAGE, AND DRAINAGE ACT, 1909-1976.

Metropolitan Water Supply Sewerage and Drainage Board Perth, 25th May, 1977.

#### M.W.B. 825832/77.

HIS Excellency the Governor in Executive Council, acting pursuant to the powers conferred by the Metropolitan Water Supply, Sewerage and Drainage Act, 1909-1976 has been pleased-

- (a) to approve of the Board carrying out the works described in the Schedule hereunder; and
- (b) to exempt the works from the provisions of Sections 20, 21, 22 and 23 of the Act.

F. ARMSTRONG, General Manager.

#### Schedule.

Metropolitan Water Supply.

#### Shire of Murray.

Construction of a three hundred and five millimetre diameter steel water main approximately six hundred metres in length complete with valves and all other necessary apparatus. Connecting the South Dandalup one thousand and sixty five millimetre diameter outlet main to the Pinjarra Supply Line all within the boundaries of Murray Location 970 as shown on plan M.W.B. 14588.

#### SHIRE OF WILUNA.

STATEMENT OF RECEIPTS AND PAYMENTS FOR THE YEAR ENDED 30th JUNE, 1976. Receipts.

						\$
Rates			 			32 228.61
Licenses			 			23.00
Governme			 			$111 \ 339.30$
	Road Trust		 			4 732.00
	rom Prope	rty	 			4 539.67
Cemetery			 	••••		1 146.00
Ochictery	receipts		 ••••		••••	3.00
Other Re	venue		 		-	14 546.29
						\$168 557.87

22 157.72 61 944.09 4 876.64 29.25 •••• 2 302.59 .... .... .... .... .... .... 4 639.77 23.13 2 464.63 .... .... .... .... .... .... 619.53 7 405.56 \$124 304.00 SUMMARY. Debit Balance 1st July, 1975 ... Less Receipts as per Statement 3 261.28 168 557.87 165 296 59 Less Payments after Statements .... 124 304.00

Payments.

Credit Balance 30th June, 1976 \$40 992.59 .... BALANCE SHEET AS AT 30th JUNE, 1976.

Assets.

Current		 	 	 61 771.14
Non-current		 	 	 8 371.52
Current		 	 	 61 771.14
Deferred Assets		 	 	 94.87
Fixed Assets	••••	 	 	 233 151.97

Total Assets \$303 389.50

#### Liabilities.

Current					6 024.02
		 	 ••••	 	
Non-curren	t	 	 	 	68.28
Deferred		 	 	 	128 219.52
					\$134 311.82

#### SUMMARY.

	Assets Liabilities			 		\$ 303 389.50 134 311.82
Munic	eipal Accun	nulation	Account	 	-	\$169 077.68

Contingent Liability: The amount of interest included in loan debentures issued, payable over the life of the loan, and not shown under the heading of Loan Liability is approximately \$65 244.62, which includes 86 cents relating to a loan repayable by the State Government, and \$9 913.13 repayable by the State Energy Commission.

G. M. LUKIN, President. A. L. SUMMERS, Shire Clerk.

I have examined the books and accounts for the Shire of Wiluna for the year ended 30th June, 1976. I certify that the Annual Statement corresponds with the Books of Accounts, Vouchers and Documents submitted for Audit, and in my opinion are correct, subject to my Report.

K. ROBARTSON, Government Inspector of Municipalities.

\$

17 098.05 743.04

....

. . . .

#### SHIRE OR IRWIN. MUNICIPAL FUND ACCOUNT. STATEMENT OF RECEIPTS AND PAYMENTS FOR THE YEAR ENDED 30th JUNE, 1976.

#### Receipts.

							Þ
Rates							 100 327.77
Licenses				•····	•····		 137.50
Governme		Grants					 96 274.68
Commonw	ealth	Unem	ployi	nent	Relief	Grants	 9 126.24
C.R.T. FI	ınd						 25 872.00
Income P	roper	rty					 15 135.28
	anita						 9 683.93
Cemetery							 132.79
Vermin							 63.30
Other Fee				ernme		t	 789.28
Traffic Act		Loour					 144.96
All Other		enue					 23 185.32
Other	100 0	enue					7 052.24
Omer							 

\$287 925.29

\$

ሐ

#### Expenditure.

Administration:						\$
CH - C						36 578.80
<b>3 6 3 5 5 5</b>						2 267.66
m ty Claumine						52 935.61
Public Works and	1 Services					116 941.20
Buildings-Constr	uction an	d M	lainten	ance		23 693.91
Water Supplies .						475.97
Health Services					· · · ·	7 179.40
Sanitation						9 974.74
Vermin Services						673.37
Bush Fire Control	ol					2 064.66
Traffic Control .						11.91
						315.19
Public Works Ove						978.75
Plant and Machin						5 426.02
Payment C.R.T. F						4 469.36
Donations and Gr	ants					205.81
Other Works and	Services					103.61
						7 444.01
Commonwealth U		lent	Relief	Grant		5 088.37
All Other Expend	diture				•••••	3 019.63
					-	\$279 847.98

#### SUMMARY.

Debit Paym	Balance ents	1/7/75 	 	  	 19 648.20 279 847.98
Less	Receipts		 	 	 299 496.18 287 925.29
Debit	Balance	30/6/76	 	 	 \$11 570.89

#### BALANCE SHEET AS AT 30/6/76. Assets.

					\$
Current Assets				 	21 061.02
Non-current Assets				 	36 812.71
Deferred Assets				 	30 120.10
Reserve Fund Assets				 	3 142.21
Fixed Assets				 	355 361.42
					\$446 497.46
	L	iabilitie	s.	-	
					\$
Current Liabilities				 	38 348.91
Non-current Liabilitie	es			 	3 198.45
Deferred Liabilities				 	371 616.61
				-	\$413 163.97
	s	JMMAR	Y.		•
					\$ 46
Total Assets				 ••••	446 497.46
Total Liabilities			••••	 	413 163.97
Municipal Accumulati	ion	Surplus		 	\$ 33 333.49

We hereby certify that the figures and particulars above are correct.

Dated 13th April, 1976.

#### N. C. SUMMERS,

President. J. PICKERING.

Shire Clerk.

I have examined the books and accounts of the Shire of Irwin for the year ended 30th June, 1976. I certify that the annual statements correspond with the books of account vouchers and documents submitted for Audit and in my opinion are correct subject to my report.

> P. SPAAPEN, Government Inspector of Municipalities.

#### DOG ACT, 1976.

#### Shire of Bruce Rock.

IT is hereby notified for public information that the following persons have been appointed authorised officers for the purpose of the Dog Act, 1976, with effect from the 12th May, 1977:-

Howard John Murphy, Lewis Edward Hills. Laurence John Tilbrook. Ann Maree Rutherford. Leslie George Tonkin.

> N. N. McDONALD, Acting Shire Clerk.

## BELMONT SHIRE COUNCIL.

#### Appointment of Poundkeeper and Security and By-laws Officer.

NOTICE is hereby given that Mr. Barry Lloyd Ashman of 13 Clerk Street, East Cannington, has been appointed as a Security and By-laws Officer and Poundkeeper to the Shire of Belmont and accordingly an authorised officer of the Council within the provisions of the Local Government Act, 1960-1976 and the Dog, Act, 1976.

> G. SWINTON BRAY, Shire Clerk.

## DOG ACT, 1976.

#### Shire of Dardanup.

IT is hereby notified for public information that Mr. Kenneth Glover has been appointed as an "Authorised Officer" and a "Dog Registration Officer" for the purpose of the above Act.

C. J. SPRAGG, Shire Clerk.

#### SHIRE OF SERPENTINE-JARRAHDALE.

THIS is to confirm that Mr. T. S. Davis has been appointed Building Surveyor to the Shire of Serpentine-Jarrahdale as from the 23rd May, 1977.

> R. J. BAKER, Shire Clerk.

#### DOG ACT, 1976.

#### Shire of Dandaragan.

NOTICE is hereby given that the Council has appointed Mr. George Stark as an authorised officer to exercise powers conferred by the Dog Act, 1976.

> I. W. STUBBS, Shire Clerk.

#### SHIRE OF KONDININ.

#### Notice.

IT is hereby notified for public information that Mr Brian Speight has been appointed a Litter Inspector for the Shire of Kondinin.

> M. J. JONES, Shire Clerk.

#### SHIRE OF MURRAY.

#### Litter Inspectors.

THIS is to notify for public information that undermentioned persons are duly appointed Honorary Litter Inspectors:-

Brian Maxwell Baker, Shire Clerk. Phillip Mervyn Harding, Councillor. William Hedley Dilley, Councillor. Alleyne Bruce Giles, Councillor.

The following appointments hereby are cancelled:

John Wilfred Sibbald, Shire Clerk (Deceased). Henry Walter Vale Nancarrow, Councillor (Retired).

Raymond John Kirkham, Councillor (Retired). Edward Charles Atkins, Councillor (Retired).

Dated 25th May, 1977.

By order of the Council,

B. F. TUCKEY, President. B. M. BAKER,

Shire Clerk.

## DOG ACT, 1976,

## Shire of Wagin.

IT is hereby notified for public information that Michael Ronald Divall has been appointed an authorised person for the purposes of the administration of the Dog Act, 1976.

> V. S. SPALDING, Shire Clerk.

#### DOG ACT, 1976.

#### Shire of Wyalkatchem.

IT is hereby notified for public information that the following persons have been appointed Authorised Officers for the purpose of the Dog Act, 1976, with effect from 19th May, 1977:-

Robert Henry Solosy. Charles Leonard Farrell. Glenys Everett. Gail Lesley Lawrence.

> R. H. SOLOSY, Shire Clerk.

## LOCAL GOVERNMENT ACT, 1960-1976. (Section 334.)

## Shire of Swan.

#### Temporary Road Closure.

COUNCIL will consider the following Notice of Motion after the expiration of 35 days from the date of this publication :--

That Council of the Municipality of the Shire of Swan seek Governor's approval for the temporary closure, for a period of ten (10) years, of that section of Joseph Road being 279.35 metres long by 20.13 metres wide abutting the eastern boundary of Lot 140 of Swan Location 1317 Gidgegannup.

Objections in writing should be directed to the undersigned in the abovementioned period.

#### FRANK L. GAWNED, Shire Clerk.

19th May, 1977.

### LOCAL GOVERNMENT ACT, 1960-1976.

Shire of Bridgetown-Greenbushes.

## Notice of Intention to Borrow.

Proposed Loan (No. 65) of \$6000

PURSUANT to section 610 of the above Act, the Shire of Bridgetown-Greenbushes hereby gives notice of its intention to borrow money by the sale of debentures on the following terms and for the following purpose: \$6 000 for a period of 5 years repayable at the Commonwealth Savings Bank, Bridgetown, by ten (10) half-yearly instal-ments. Purpose: Purchase and improvement of Lot 9 of Bridgetown Town Lot 91 for leasing to the Bridgetown Art and Craft Centre.

Specifications and estimates of cost, as required by section 609 of the Act, are available for inspection at the office of the Council during normal business hours for thirty-five (35) days after publication of this notice.

Dated this 26th day of May, 1977.

W. L. H. DOUST, President. ERIC MOLYNEUX, Shire Clerk.

#### LOCAL GOVERNMENT ACT, 1960-1976.

Town of Gosnells.

Notice of Intention to Borrow.

Proposed Loan (No. 198) of \$50 000.

PURSUANT to section 610 of the Local Government Act, 1960-1976, the Council of the Town of Gosnells hereby gives notice that it proposes to borrow money by the sale of debentures on the following terms and for the following purpose: \$50 000 for a period of five years repayable to The Motor Vehicle Insurance Trust, Perth, by halfyearly instalments of principal and interest. Purpose: Purchase of Plant.

Plans, specifications, estimates and the state-ment required under section 609 of the Local Government Act, 1960-1976, are open for inspection by ratepayers at the office of the Council during normal office hours for a period of thirty-five days after publication of this notice.

A. A. MILLS,

Mayor.

G. WHITELEY, Town Clerk.

## LOCAL GOVERNMENT ACT, 1960-1976.

Shire of West Kimberley.

## Notice of Intention to Borrow.

#### Proposed Loan (No. 63) of \$50,000.

PURSUANT to section 610 of the Local Govern-ment Act, 1960-1976, the West Kimberley Shire Council hereby gives notice that it proposes to borrow money by sale of a debenture or debentures on the following terms and for the following pur-pose: \$50 000 for five (5) years repayable at the Office of the Council, by (10) ten half-yearly instalments Purpose: Purchase of a Bulldozer.

Plans, specifications, and estimates as required by section 609 are available for inspection at the Office of the Council during business hours for 35 days after publication of this notice.

Dated this 27th day of May, 1977,

G. L. BROCKMAN,

President.

D. G. FERRIS. Shire Clerk.

#### LOCAL GOVERNMENT ACT, 1960-1976. Shire of West Kimberley. Notice of Intention to Borrow.

Proposed Loan No. (64) of \$100 000.

PURSUANT to section 610 of the Local Govern-ment Act, 1960-1976, the West Kimberley Shire ment Act, 1960-1976, the West Kimberley Shire Council hereby gives notice that it proposes to borrow money by the sale of a debenture or deben-tures on the following terms and for the following purpose: \$100 000 for twenty (20) years repayable at the Office of the Council, Derby, by forty (40) half-yearly instalments of principal and interest. Purpose: Construction of houses for Employees.

Plans, specifications and estimates as required by section 609 are available for inspection at the Office of the Council during business hours for 35 days after publication of this notice. Dated this 27th day of May, 1977.

G. L. BROCKMAN, President.

D. G. FERRIS,

Shire Clerk.

## LOCAL GOVERNMENT ACT, 1960-1976. Shire of Gnowangerup. Notice of Intention to Borrow. Proposed Loan (No. 191) of \$50 000.

PURSUANT to section 610 of the Local Government Act, 1960-1976, the Gnowangerup Shire Council hereby gives notice of intention to borrow money by the sale of debentures on the following money by the safe of dependures on the following terms and for the following purpose: (\$50 000) fifty thousand dollars, for a period of 20 years at an interest rate not exceeding 10 per cent, per annum repayable at the office of the Council Gnowangerup by 40 equal half-yearly instalments of principal and interest. Purpose: Building entonsions Lorranumgun Country Club extensions. Jerramungup Country Club.

Plans, specifications and estimate of costs as required under section 609 of the Local Government Act are available for inspection at the Office of the Council during office hours for a period of 35 days after publication of this notice.

The half-yearly repayments of principal and interest are to be met on the following basis: 75 per cent. by the Jerramungup Country Club and 25 per cent. from Council's revenue.

Dated this 26th day of May, 1977.

J. F. O'MEEHAN, President.

R. J. SIMS, Shire Clerk.

LOCAL GOVERNMENT ACT, 1960-1976. Town of Northam.

Notice of Intention to Borrow.

Proposed Loan (No. 129) of \$10 000.

PURSUANT to section 610 of the Local Govern-ment Act, 1960-1976, Council of the Town of Northam hereby gives notice that it proposes to borrow funds of up to \$10 000 by the sale of debenborrow funds of up to \$10 000 by the sale of deben-tures, repayable at the Office of the Council, Northam, by 30 equal half-yearly instalments of principal and interest. Purpose: Provision of half cost of engaging a research author to write the History of Northam. Total cost to be shared equally by the Town and Shire of Northam.

It is possible that part of cost of the project could be covered by income from sale of copies of the history.

Estimates of cost may be inspected at the Council Office for a period of 35 days after gazettal of this notice.

Dated this 1st day of June, 1977.

F. A. R. KILLICK, J. BOWEN, Town Clerk, Mayor.

## LOCAL GOVERNMENT ACT, 1960-1976.

City of Melville.

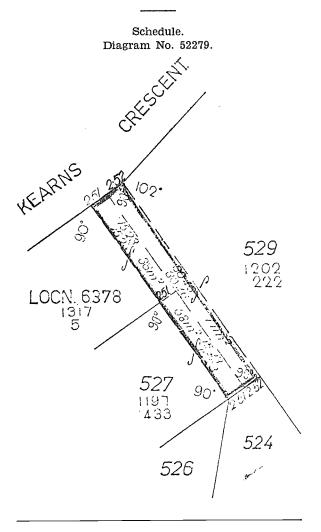
Closure of Private Street.

Department of Local Government, Perth, 29th July, 1976.

LG. ME-4-8.

NOTICE is hereby given in pursuance of the pro-visions of section 297A of the Local Government Act, 1960-1976, that His Excellency the Governor has approved of the resolution passed by the Melville City Council that the portion of the private street which is described as being portion of Swan Location 61 and being part of the right of way on Plan 5429 Certificate of Title Volume 1018, Folio 843 be closed and the land contained therein be allocated to the adjoining lots as shown on the schedule hereunder.

R. C. PAUST, Secretary for Local Government.



## LOCAL GOVERNMENT ACT, 1960-1976.

#### Town of Claremont.

Closure of Private Street.

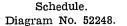
## Department of Local Government,

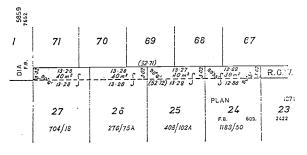
Perth, 3rd December, 1976.

LG. CL-4-8.

NOTICE is hereby given in pursuance of the pro-visions of section 297A of the Local Government Act, 1960-1976, that His Excellency the Government has approved of the resolution passed by the Clare-mont Town Council that the private street described as being portion of Swan Location 702 on deposited Plan 1808, Certificate of Title Volume 154, Folio 117 be closed and the land contained therein be allocated to the adjoining Lots 24 to 27 Chatsworth Terrace and 67 to 71 Mount Street, Claremont, as shown on the schedule hereunder.

R. C. PAUST, Secretary for Local Government.





LOCAL GOVERNMENT ACT, 1960-1976. Town of Kalgoorlie. Closure of Private Street. Department of Local Government, Perth, 24th February, 1977.

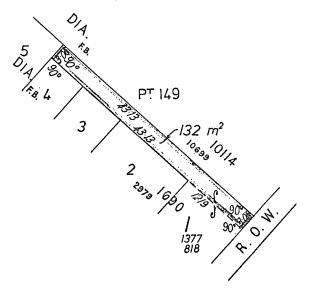
LG. K-4-8.

NOTICE is hereby given in pursuance of the pro-visions of section 297A of the Local Government Act, 1960-1976, that His Excellency the Governor has approved of the resolution passed by the Kal-goorlie Town Council that the private street described as being portion of Kalgoorlie Town Lot 150 marked R.O.W. on Diagram 1690 and being portion of the land comprised in Certificate of Title Volume 234, Folio 104 be closed and the land contained therein be allocated to the adjoining contained therein be allocated to the adjoining Lots 1-4, Wilson Street, as shown in the schedule hereunder.

R. C. PAUST, Secretary for Local Government.

Schedule.

#### Diagram No. 52280.



LOCAL GOVERNMENT ACT, 1960-1976.

Shire of Merredin.

Closure of Private Street.

#### Department of Local Government, Perth, 24th February, 1977.

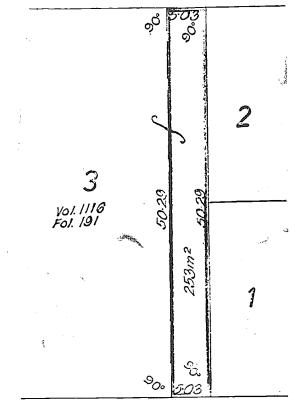
#### LG. MD-4-8.

NOTICE is hereby given in pursuance of the pro-visions of section 297A of the Local Government Visions of section 297A of the Local Government Act, 1960-1976, that His Excellency the Governor has approved of the resolution passed by the Merredin Shire Council that the private street described as being portion of Avon Location 2227, the subject of Plan 3353 and being part of the land comprised in Certificate of Title Volume 559, Edited 52 he closed could be land contained therein Folio 53 be closed and the land contained therein be allocated to the adjoining Lot 3 as shown in the schedule hereunder.

> R. C. PAUST, Secretary for Local Government.

Schedule. Diagram No. 52249.

W. R. 0.



BARRACK STREET

#### Shire of York.

#### Closure of Private Street.

#### Department of Local Government, Perth, 23rd October, 1975.

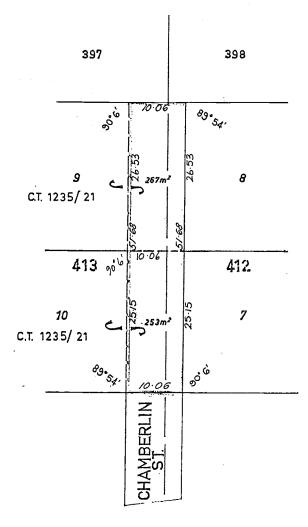
#### LG. Y-4-8.

NOTICE is hereby given in pursuance of the pro-visions of section 297A of the Local Government Act, 1960-1976, that His Excellency the Lieutenant Governor and Administrator has approved of the closing of a private street in accordance with a resolution passed by the York Shire Council that the private street which is described as part of each of York Town Lots 412 and 413 and being portion of the land coloured brown and marked Chamberlain Street on Plan 139 be closed and the allocation of the land contained therein to adjoining Lots 9 and 10 Chamberlain Street, as shown on the schedule hereunder.

> R. C. PAUST, Secretary for Local Government.

#### Schedule.

Diagram No. 52350.



(This notice supersedes that published in the Government Gazette No. 16, page 772, dated 11th March, 1977.)

#### LOCAL GOVERNMENT ACT, 1960-1976.

#### Municipal Elections.

# Department of Local Government, Perth, 25th May, 1977.

IT is hereby notified, for general information, in accordance with section 129 of the Local Government Act, 1960-1976, that the following gentlemen have been elected Members of the undermentioned Municipalities to fill the vacancies shown in the particulars hereunder:

e of Election; Member Elected: Surname; Christian Name; Ward; Occupation; How vacancy occurred: (a) Effluxion of time; (b) Resignation; (c) Death; Name of Previous Member; Remarks.

#### Shire of Kulin.

- 6/5/77; Doyle, Kevin Michael; Kulin Rock; Farmer; (a); Doyle, K. M.; Unopposed.
- 6/5/77; Lucchesi, Elisio; Central; Farmer; (a); Lucchesi, E.; Unopposed.
- 6/5/77; Jensen, Frederick John; East; Farmer; (a); Jensen, J. F.; Unopposed.
- 6/5/77; Pyne, Edwyn Raymond; Jitarning; Farmer; (a); Prater, C. J. T.; Extraordinary, unopposed.

#### Shire of Woodanilling.

- 6/5/77; Shackley, Frank Maurice; East; Farmer; (a); Shackley, F. M.; Unopposed.
- 6/5/77; Treloar, Lloyd Kitchener French; West; Farmer; (a); Treloar, L. K. F.; Unopposed.

#### Shire of Wickepin.

- 6/5/77; King, Norman Edward; North; Farmer, (a); King, N. E.; Unopposed.
- 6/5/77; McLean, Ronald James; Central; Farmer; (a); McLean, R. J.; Unopposed.
- 6/5/77; Bennier, John Colin; Wickepin; Farmer; (a); Bennier, J. C.; Unopposed.

#### Shire of Morawa.

- 6/5/77; Croot, Christopher; Canna; Farmer; (a); Croot, C.; unopposed.
- 6/5/77; Moore, Robert Lester; South; Farmer; (a); Moore, R. L.; unopposed.
- 6/5/77; Patterson, James Robert; North; Farmer; (a); Patterson, J. R.; unopposed.

#### Shire of Kellerberrin.

- 6/5/77; Smith; Colin Edgar; East; Farmer; (a); Smith, C. E.; unopposed.
- 6/5/77; Diver, Frederick Leslie; North; Farmer; (a); Diver, F. L.; unopposed.
- 6/5/77; Tiller, George William; Kellerberrin; Butcher; (a); unopposed.

#### Shire of Narembeen.

- 6/5/77; Bristow; Melvin; South; Farmer; (a); Bristow, M.; unopposed.
- 6/5/77; Currie, Brian William; Central; Farmer; (a); Currie, B. W.; unopposed.
- 6/5/77; Hatfield, Harold Richard; North; Farmer; (a); Hatfield, H. R.; unopposed.

R. C. PAUST, Secretary for Local Government.

## Municipal Engineers' Examination Committee.

#### Department of Local Government, Perth, 26th May, 1977.

LG. 521/61.

HIS Excellency the Governor in Executive Council, acting under the provisions of Section 159 of the Local Government Act, 1960-1976, and the Local Government (Qualification of Municipal Officers) Regulations, 1961-1971, has been pleased to make the following appointment:-

Councillor Rodney Charles Anderson, Swan Shire Council, Deputy Member of the Municipal Engineers' Examination Committee.

R. C. PAUST, Secretary for Local Government.

#### LOCAL GOVERNMENT ACT, 1960-1976.

### Town of Geraldton.

Sale of Land.

#### Department of Local Government, Perth, 26th May, 1977.

LG. G-4-6,

IT is hereby notified for public information that His Excellency the Governor has directed under the provisions of Section 266 of the Local Governthe provisions of Section 266 of the Local Govern-ment Act, 1960-1976, that the Geraldton Town Council may sell Lots 86 to 124 and Lots 127 to 139, being part of Lot 2634 on Plan 11570 and being the land comprised in Certificate of Title Volume 1388, Folio 257 by public auction.

R. C. PAUST, Secretary for Local Government.

#### LOCAL GOVERNMENT ACT, 1960-1976.

Town of Gosnells.

#### Sale of Land. Department of Local Government, Perth, 26th May, 1977.

LG. GS-4-6.

11 is nereby notified for public information that His Excellency the Governor has directed under the provisions of Section 266 of the Local Govern-ment Act, 1960-1976, that the Gosnells Town Council may sell Lot 11, Morris Court, Gosnells, being the land comprised in Certificate of Title Volume 1377, Folio 218 by public tender, or if unsold by private treaty within six months of the closing date of tenders. IT is hereby notified for public information that

R. C. PAUST, Secretary for Local Government.

LOCAL GOVERNMENT ACT, 1960-1976.

#### Shire of Cunderdin.

Sale of Land.

Department of Local Government, Perth, 26th May, 1977.

LG. CD-4-6.

IT is hereby notified for public information that His Excellency the Governor has directed under the provisions of Section 266 of the Local Government Act, 1960-1976, that the Cunderdin Shire Council may sell portion of Avon Location 2190 being Lot 2, the land comprised in Certificate of Title Volume 1167, Folio 752 by public tender.

R. C. PAUST, Secretary for Local Government.

#### LOCAL GOVERNMENT ACT, 1960-1976.

## Shire of Exmouth.

#### Sale of Land.

#### Department of Local Government, Perth, 26th May, 1977.

LG. EX-4-6.

IG. EA-4-0. IT is hereby notified for public information that His Excellency the Governor has directed under the provisions of Section 266 of the Local Govern-ment Act, 1960-1976, that the Exmouth Shire Council may sell Exmouth Lot 26 Learmonth Street, being the land comprised in Certificate of Title Volume 319, Folio 12A by public tender.

R. C. PAUST, Secretary for Local Government.

#### LOCAL GOVERNMENT ACT, 1960-1976.

Shire of Merredin.

#### Sale of Land.

Department of Local Government,

## Perth, 26th May, 1977.

LG. MD-4-6.

IT is hereby notified for public information that His Excellency the Governor has directed under the provisions of Section 266 of the Local Govern-ment Act. 1960-1976, that the Merredin Shire Council may sell Lot 48, being the land comprised in Certificates of Title Volume 1120, Folio 997 by public tender.

> R. C. PAUST, Secretary for Local Government,

LOCAL GOVERNMENT ACT, 1960-1976.

Shire of Merredin.

#### Sale of Land.

Department of Local Government, Perth, 26th May, 1977.

LG MD-4-6B.

IT is hereby notified for public information that His Excellency the Governor has directed under the provisions of section 266 of the Local Government Act, 1960-1976. that the Merredin Shire Council may sell the following land by public tender:

- (1) Portion each of Merredin Lots 526 and 527 and being Lots 81 and 84 on Diagram 51893 and being portion of the land com-prised in Certificate of Title Volume 1395, Folios 838 and 845.
- (2) Portion of Merredin Lot 527 and being Lot 86 on Diagram 51895 and being portion of the land comprised in Certificate of Title Volume 1395, Folio 838.

R. C. PAUST, Secretary for Local Government.

LOCAL GOVERNMENT ACT, 1960-1976.

#### Shire of Northampton.

Sale of Land.

# Department of Local Government, Perth, 26th May, 1977.

LG NR-4-6.

IT is hereby notified for public information that His Excellency the Governor has directed under the provisions of section 266 of the Local Government Act, 1960-1976, that the Northampton Shire Council may sell Kalbarri Town Lot 189, being land comprised in Certificate of Title Volume 1462, Folio 180 to Great Northern Finance Co., and D. L. and M. B. Edwards by private treaty.

R. C. PAUST, Secretary for Local Government.

#### Town of Cockburn.

#### Lease of Land.

#### Department of Local Government, Perth, 26th May, 1977.

LG CC-4-4.

IT is hereby notified for public information that His Excellency the Governor has directed under the provisions of section 267 (3) of the Local Government Act, 1960-1976, that the Cockburn Town Council may lease Reserve 8129 to the Fremantle Pistol Club (Inc.) for a period of 21 years, without calling public tenders.

> R. C. PAUST, Secretary for Local Government.

## LOCAL GOVERNMENT ACT, 1960-1976. Town of Gosnells.

Lease of Land.

#### Department of Local Government, Perth, 26th May, 1977.

LG. GS-4-4A.

IT is hereby notified for public information that His Excellency the Governor has directed, under the provisions of section 267 of the Local Government Act, 1960-1976, that the Gosnells Town Council may lease Lot 1, Hicks Street, Gosnells, to the Gosnells Football and Sportsmans Club Inc., for a period of 20 years without calling public tenders.

R. C. PAUST, Secretary for Local Government.

## LOCAL GOVERNMENT ACT, 1960-1976. Shire of Busselton.

#### Lease of Land.

Department of Local Government, Perth, 26th May, 1977.

LG. BN-4-4A.

IT is hereby notified for public information that His Excellency the Governor has directed under the provisions of section 267 (3) of the Local Government Act, 1960-1976, that the Busselton Shire Council may lease portion of Reserve 22674 to the Busselton Football Club Inc., for a period of 21 years without calling public tenders.

R. C. PAUST, Secretary for Local Government.

#### LOCAL GOVERNMENT ACT, 1960-1976.

#### Shire of Esperance.

Lease of Land.

#### Department of Local Government, Perth, 26th May, 1977.

LG. ES-4-4.

IT is hereby notified for public information that H's Excellency the Governor has directed, under the provisions of section 267 (3) of the Local Government Act, 1960-1976, that the Esperance Shire Council may lease portion of Reserve 3287 to Mr. P. A. Smith and Mrs. H. J. Dixon on behalf of Sports Incorporated, for a period of 10 years without calling public tenders.

R. C. PAUST, Secretary for Local Government.

#### LOCAL GOVERNMENT ACT, 1960-1976.

## Shire of Mundaring.

### Lease of Land.

#### Department of Local Government, Perth, 26th May, 1977.

LG. MG-4-4.

IT is hereby notified for public information that His Excellency the Governor has directed under the provisions of section 267 (3) of the Local Government Act, 1960-1976, that the Mundaring Shire Council may lease Reserve 34060 to the Mundaring Accommodation for Retired Citizens Inc., for a period of 21 years without calling public t nders.

R. C. PAUST, Secretary for Local Government.

#### LOCAL GOVERNMENT ACT, 1960-1976.

## Shire of Toodyay.

Transfer of Land.

Department of Local Government, Perth, 26th May, 1977.

LG. T-4-6.

IT is hereby notified for public information that His Excellency the Governor has directed under the provisions of section 266 of the Local Government Act, 1960-1976, that the Toodyay Shire Council may transfer Location 26970 being land comprised in Certificate of Title Volume 1057, Folio 374 to Mr. O. V. Lloyd.

> R. C. PAUST, Secretary for Local Government.

#### LOCAL GOVERNMENT ACT, 1960-1976.

Shire of Narembeen.

#### Overdraft.

Department of Local Government, Perth, 26th May, 1977.

LG. NB-3-8A.

IT is hereby notified for general information that His Excellency the Governor, has approved, under the provisions of section 600 of the Local Government Act, 1960-1976, of the Narembeen Shire Council obtaining an advance of up to \$15 000 from a bank by means of a special overdraft for the purchase and subdivision of portion of Avon Location 21205.

> R. C. PAUST, Secretary for Local Government.

## LOCAL GOVERNMENT ACT, 1960-1976.

## Shire of Swan.

Overdrafts.

Department of Local Government, Perth, 26th May, 1977.

LG. SW-3-9A.

IT is hereby notified for public information that His Excellency the Governor has approved under the provisions of section 600 of the Local Government Act, 1960-1976, of the Swan Shire Council obtaining a further advance of up to \$650 000 from a bank by means of a special overdraft to finance work associated wth the development of Stage 1 of the Council's Town Planning Scheme No. 6.

> R. C. PAUST, Secretary for Local Government.

## Shire of Coorow.

Loans.

Department of Local Government, Perth, 26th May, 1977.

LG. CW-3-8.

IT is hereby notified for public information that His Excellency the Governor has approved of Building Extensions of Club Premises for the Leeman Country Club Inc., being declared a work and undertaking for which money may be bor-rowed under the provisions of Part XXVI of the Local Government Act, 1960-1976, by the Coorow Shire Council.

R. C. PAUST, Secretary for Local Government.

#### LOCAL GOVERNMENT ACT, 1960-1976.

#### Shire of Kent.

#### Loans.

#### Department of Local Government, Perth, 26th May, 1977.

LG. KT-3-8.

IT is hereby notified for public information that His Excellency the Governor has approved of the extension of State Energy Commission Electricity Mains to two ratepayers' properties in the district, being declared a work and undertaking for which money may be borrowed under the provisions of Part XXVI of the Local Government Act, 1960-1976, by the Kent Shire Council.

R. C. PAUST, Secretary for Local Government.

#### LOCAL GOVERNMENT ACT, 1960-1976.

Shire of Leonora.

#### Loans.

#### Department of Local Government, Perth, 26th May, 1977.

LG. L-3-8.

IT is hereby notified for public information that His Excellency the Governor has approved of the up-grading of the Leonora Electrical Distribution System, being declared a work and undertaking for which money may be borrowed by the Leonora Shire Council under the provisions of Part XXVI of the Local Government Act, 1960-1976.

R. C. PAUST, Secretary for Local Government.

## LOCAL GOVERNMENT ACT, 1960-1976.

## Shire of West Kimberley.

Loans.

Department of Local Government, Perth, 26th May, 1977.

LG. WK-3-8A.

IT is hereby notified for public information that His Excellency the Governor has approved of the construction of Council employee housing, being declared a work and undertaking for which money may be borrowed under the provisions of Part XXVI of the Local Government Act, 1960-1976, by the West Kimberley Shire Council.

R. C. PAUST, Secretary for Local Government.

#### LOCAL GOVERNMENT ACT, 1960-1976.

#### Shire of Yalgoo.

Loans.

#### Department of Local Government,

Perth, 26th May, 1977.

LG. YA-3-8.

IT is hereby notified for public information that His Excellency the Governor has approved of the up-grading of the Switchboard and the re-locating of a Generator Unit at the Yalgoo Power Station, being declared a work and undertaking for which money may be borrowed under the provisions of Part XXVI of the Local Government Act, 1960-1976, by the Yalgoo Shire Council.

R. C. PAUST, Secretary for Local Government.

## LOCAL GOVERNMENT ACT, 1960-1976.

The Municipality of the City of Perth.

#### By-law No. 3.

#### By-law Relating to Streets and Footways.

P-7-30.

IN pursuance of the powers conferred upon it by the abovementioned Act and of all other powers enabling it the Council of the abovementioned Municipality hereby records having resolved on the 21st day of February, 1977, to make and submit for confirmation by the Governor the following amendments to By-law No. 3:-

1. That Clause 15 be deleted and the following new clauses substituted therefor:-

A person shall not deposit or permit to be deposited any goods, 15. 15. A person shall not deposit or permit to be deposited any goods, merchandise, article, signs, advertisements, effects or things on any part of a street or footpath provided that any goods or merchandise, including coal, charcoal, firewood, soil, fertiliser and building material may be so deposited for such period as is necessary for delivering the same into the place of delivery.

15A. A person shall not permit any goods or merchandise to remain on any street or footpath for a longer period than is necessary for delivering the same into the place of delivery.

15B. Where any goods, merchandise, articles, signs, advertisements, effects, or things are deposited on any part of a street or footpath in breach of clause 15 of this by-law the Council may take possession and remove the same to the yards of the Council and without being liable in damages or otherwise, dispose of the same at the expense of the person or persons responsible for the deposit. The Council may in a Court of responsible jurisdiction recover from the person or persons responsible for the deposit of the same the expense incurred in the taking possession, removal or disposal of the goods, merchandise, articles, signs, advertisements, effects or things.

2. That Clause 16 be deleted and the following new clause substituted therefor:—

16. A person shall not—

- (a) hang up any goods, wares, merchandise, article or thing over any street or footpath;
- (b) paint, chalk, stencil or otherwise fix any letter, word or design upon, or otherwise deface, any street or footpath.

The Common Seal of the City of Perth was hereto affixed in the presence of—

> E. H. LEE-STEERE, Lord Mayor. G. O. EDWARDS, Town Clerk.

[L.S.]

Recommended-

E. C. RUSHTON, Minister for Local Government.

Approved by His Excellency the Governor in Executive Council this 25th day of May, 1977.

R. D. DAVIES, Clerk of the Council.

## LOCAL GOVERNMENT ACT, 1960-1976.

The Municipality of the City of Stirling.

By-laws Relating to Order of Debate-Notice of Motion.

LG, ST-7-36.

IN pursuance of the powers conferred upon it the Council of the abovementioned Municipality hereby records having resolved on the 1st day of March, 1977, to make and submit for confirmation by the Governor the following By-law:—

The By-laws of the City of Stirling published in the Government Gazette of the 12th May, 1971, are hereby amended in the following manner:—

That the following additional provision be brought into By-law No. 94—
9. That the motion before Council be referred to the relevant Committee of Council (to be named) for consideration and recommendation.

Dated the 1st day of March, 1977.

The Common Seal of the City of Stirling was hereunto affixed by authority of a resolution of the Council in the presence of—

> G. A. VENVILLE, Mayor. L. A. EASTON,

Town Clerk.

[L.S.]

Recommended-

E. C. RUSHTON, Minister for Local Government.

Approved by His Excellency the Governor in Executive Council the 25th day of May, 1977.

R. D. DAVIES, Clerk of the Council.

The Municipality of the City of Stirling.

## By-laws Relating to New Street Alignment.

LG. ST-7-5D.

IN pursuance of the powers conferred upon it by the abovementioned Act and of all other powers enabling it, the Council of the abovementioned Municipality hereby records having resolved on the 19th day of October, 1976, to make and submit for confirmation by the Governor the following by-laws:—

The By-laws of the City of Stirling published in the Government Gazette of the 12th May, 1972, and amended from time to time, are hereby amended in the following manner—

The First Schedule is altered by the addition at the end thereof of the map hereunder prescribing a new street alignment for portions of North Beach Road between Cedric and Hamilton Streets, Balcatta.

Dated the 19th day of October, 1976. The Common Seal of the City of Stirling was hereunto affixed by authority of a resolution of the Council in the presence of—

[L.S.]

Recommended-

E. C. RUSHTON,

G. A. VENVILLE,

L. A. EASTON,

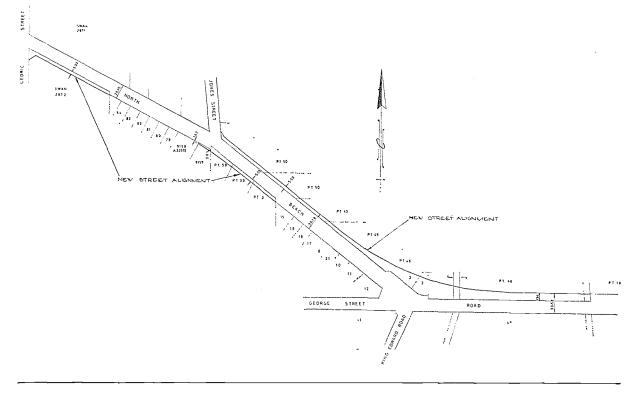
Mayor.

Town Clerk.

Minister for Local Government.

Approved by His Excellency the Governor in Executive Council this 25th day of May, 1976.

R. D. DAVIES, Clerk of the Council.



#### LOCAL GOVERNMENT ACT, 1960-1976. The Municipality of the City of Subiaco. By-laws Relating to Standing Orders—By-law No. 15.

SU-7-21.

IN pursuance of the powers conferred upon it by the abovementioned Act and of all other powers enabling it, the Council of the abovementioned Municipality hereby records having resolved on the 21st day of June, 1976, to make and submit for confirmation by the Governor the following amendments to the by-law relating to Standing Orders as published in the *Government Gazette* on the 10th day of October, 1961:—

1. Delete Clause 85 and substitute the following:-----

85. In addition to such special Committees as may from time to time be appointed there shall be six standing committees appointed from among the Councillors, namely, a Finance Committee, a Health Committee, a Works and General Purposes Committee, a Town Planning Committee, a Community Services Committee and a Parking Committee, each of which shall consist of not less than four members; and if possible of one Councillor from each Ward of the Municipality. Such Committees shall be appointed at the first meeting of the Council held in each financial year.

2. Delete Clause 87 and substitute the following:-----

87. Finance Committee:

- (1) To examine and check all accounts and generally supervise the collection and expenditure of Municipal revenue.
- (2) To enquire into and report to the Council from time to time upon all matters which it may consider affects or be likely to affect the finances of the Municipality, or which the Council may, by resolution, direct it to enquire into and report upon.
- (3) To have control of the remuneration of all the staff of the Council and to have control of the operations of the staff of the Council except in so far as such control is hereinafter given to the Works and General Purposes Committee and Parking Committee.
- (4) To exercise all powers conferred on the Council in respect to expenditure and other matters under sections 625 to 634, both inclusive, of the Local Government Act, 1976, as amended from time to time thereafter.
- (5) To arrange civic functions, draft addresses, etc.

Health Committee:

- (1) To supervise the carrying out of the provisions of any Act of Parliament or Regulation made thereunder or Municipal by-laws affecting the public health.
- (2) To deal with petitions and complaints from persons affected by those Act, Regulations or by-laws.
- (3) To deal with all matters relating to the collection and disposal of nightsoil and refuse, the supervision of places of amusement, the sale of food and drugs, the licensing of noxious trades, hospitals, lodging houses, milk purveyors, morgues, etc., and generally control all matters affecting the health of the citizens.
- (4) To have the administration of all matters relating to markets, hawkers, dogs, goats, weights and measures and pounds.

Works and General Purposes Committee:

- (1) To have the general direction of all works ordered or sanctioned by the Council, and to be responsible for the control and maintenance of all streets, including street lighting, roads, ways, drains, bridges, and other public places under the care and management of the Council.
- (2) To have the management and general direction of sweeping and watering of all streets, roads, ways, bridges and other public places under the care and management of the Council, the resumption of land for the formation of new streets, and widening of existing streest.
- (3) To have the general administration of the Building by-laws.
- (4) To enquire into and report to the Council from time to time upon such improvements and repairs as it may think necessary, or which the Council may, by resolution, direct it to enquire into and report upon.
- (5) To have the control of all parks, reserves, and tree planting, and of the Municipal Chambers and other Municipal buildings.
- (6) To have the administration of matters relating to traffic excepting the control of vehicle parking.
- (7) (a) To have control of the operations of such of the staff of the Council as are engaged on road works, health and sanitary services, gardening and parks and reserves, and general maintenance, and parking activities other than inspectorial and clerical staff.
  - (b) To recommend appointments and dismissals of such staff as are covered in the immediately preceding clause.

Town Planning Committee:

- (1) To oversee the regulation and use of land pursuant to the provisions of the Metropolitan Region Town Planning Scheme Act, the Town Planning and Development Act, the Metropolitan Region Scheme, Council's Town Planning Schemes, and Town Planning and Zoning by-laws and any other Schemes, Orders, by-laws or Regulations made under any of such Acts.
- (2) To prepare Town Planning Schemes for submission to Council and to oversee the operation of such Schemes.
- (3) To recommend policies to the Council with respect to the day to day implementation of the Council's functions as a local planning authority, and with particular regard to matters affecting the environment.
- (4) To make recommendations to the Council with respect to the classification and zoning of land for use for various purposes.

- (5) To make recommendations to the Council as to the height, location, design, purpose, dimensions or general character of buildings or other structures where such recommendations are necessari to enable effect to be given to any Town Planning Scheme, Town Planning or Zoning by-law or policy of the Council.
- (6) To make recommendations to the Council with respect to applications for approval to commence development and other applications with respect to the use, zoning or development of land made under the provisions of any Planning Scheme and Town Planning or Zoning by-laws.
- (7) To make recommendations to the Council with respect to applications for approval to subdivide or amalgamate land.
- (8) To make recommendations to the Council with respect to the alteration or closure of streets and ways with a view to facilitat-ing the safe and efficient movement of vehicles and pedestrians.
- To make recommendations to the Parking and Works and (9) General Purposes Committees with respect to the location of parking areas and parking facilities and all matters relating thereto including the ingress and egress of vehicles and pedes-trians and the preservation of the amenities of the locality.
- (10) Subject to reference to the Health and Finance Committee to make recommendations to the Council with respect to the purchase or acquisition of land or property for any municipal purpose other than the provision of parking facilities or parking stations.
- (11) To prepare and submit to Council by-laws relating to matters for which the Committee is responsible.
- (12) From time to time review progress on plans, objectives and programmes and on the operation of individual services of which the Committee has the oversight.

Community Services Committee:

- (1) To oversee and make recommendations to Council with respect to the social welfare of the local community and with respect to policies and to the day to day implementation of all or any of the matters of which the Committee has the oversight.
- (2) To make recommendations to the Council with respect to the location, provision and maintenance of Senior Citizens' Centres, Rest and Welfare Centres, Child Health Centres, Kindergartens, Child Play and Minding Centres, Libraries and any other similar civic amenities and facilities.
- (3) To oversee the control and management of the City Hall and any other Halls or meeting places owned by the Council.
- (4) From time to time to review progress of plans, objectives and programmes on the operation of individual services of which the Committee has the oversight.

Parking Committee:

- (1) To oversee the control, management and operation of parking facilities.
- (2) To have control of the operations of parking inspectorial staff.
- (3) To recommend policies to the Council with respect to the day to day implementation of parking facilities.
- (4) To make recommendations to the Council with respect to street kerbside space for parking purposes.
- (5) To make recommendations to the Council with respect to the purchase, sale, replacement, maintenance, operation and control of plant required for the management and conduct of parking control.
- (6) To prepare and submit to the Council from time to time, by-laws and amendments to by-laws to be made for the control of parking.
- (7) From time to time to review progress of plans, objectives and programmes and on the operation of individual services of which the Committee has the oversight.

Dated this 15th day of November, 1976. The Common Seal of the City of Subiaco is hereunto affixed in the presence of—

EVELYN H. PARKER, Mayor. J. F. R. McGEOUGH, Town Clerk.

[L.S.]

Recommended----

E. C. RUSHTON, Minister for Local Government.

Approved by His Excellency the Governor in Executive Council this 25th day of May, 1977. R. D. DAVIES,

Clerk of the Council.

#### [3 June, 1977.

### LOCAL GOVERNMENT ACT, 1960-1976.

#### The Municipality of the Shire of Murray.

#### By-laws Relating to the Control of Public Reserves.

#### MY-7-23.

IN pursuance of the powers conferred upon it by the abovementioned Act and of all other powers enabling it, the Council of the abovementioned Municipality hereby records having resolved on the 28th day of October, 1976, to make and submit for confirmation by the Governor the following by-laws:—

1. In these by-laws unless the contrary intention appears, the following words shall have the meanings assigned to them hereunder:—

"Council" means the Shire of Murray.

- "Public Reserve" shall mean and include the area of all land vested in and under the control of the Council and shall include also bank of waterways within the reserves to the high water mark.
- "Building" means and includes any building, erection, stall, jetty, fence, barrier, hoarding, pavilion, dressing room, temporary privy, or other construction, and includes tent or caravan.
- "Person" means any person or body corporate, or group of persons.
- "Inspector" means the police or any officer appointed by the said Council to assist the Council in obtaining due observance of this by-law.
- "Vehicle" shall have the same meaning as in the Traffic Act, 1974, and to include unlicensed trail bikes, beach buggies and other recreational vehicles.
- 2. No person shall on any public reserve within the Shire of Murray-
  - (a) wilfully obstruct, disturb, interrupt or annoy any other person in the proper use thereof or wilfully obstruct in the execution of his duty, or insult or neglect to obey the lawful direction of the Police or any caretaker, ranger or other servant of the Council;
  - (b) damage or interfere with any waterway bank, tree shrub, fence, post building, seat, watertank, waterpipe, hose or fitting, treeguard, electrical fitting, earth or other property;
  - (c) post, stick, stamp, stencil, paint or otherwise affix any placard, poster, handbill, notice, advertisement, or any document whatever upon any tree, board, post, fence, gate, building, road path or any place whatever;
  - (d) Deposit or leave any rubbish, refuse, offal, paper, bottles, broken glass, china or litter of any kind whatsoever, except in a receptacle provided for the purpose;
  - (e) light any fire except at a fireplace built of brick, stone, or fireproof material, as provided by the Council;
  - (f) commit a nuisance, in or on any part of any pavilion, dressing room or other building erected thereon;
  - (g) carry any firearm, or shoot, snare, or destroy any bird or animal therein;
  - (h) throw stones or other missiles;
  - (i) use a speargun, or net or any other such instrument;
  - (j) use a microphone, loudspeaker, megaphone or other means of sound magnification for the purpose of advertising, nor shall he use such instrument or instruments for any other purpose so as to cause annoyance to other persons;
  - (k) indulge in or play at any game of chance or any unlawful game, and gambling or betting in any and all forms;
  - (1) bring a dog or permit a dog to remain unless the dog is on a leash held by a person;
  - (m) be in a state of intoxication;
  - (n) behave in a disorderly manner or create or take part in any disturbance, or use any foul or indecent language or commit any act of indecency;
  - (o) park a vehicle except in an area set aside for that purpose;
  - (p) launch any boat into waterways except from established public launching ramps.

3. No person shall without the consent of the Council, on any Public Reserve within the Shire of Murray—

- (a) camp, lodge or tarry overnight or frequent for the purpose of camping, lodging and tarrying overnight, and any such consent shall not exceed six (6) weeks;
- (b) organise or participate in any religious service or rally;
- (c) organise or participate in a political meeting or political rally;
- (d) consume or cause to be consumed any alcoholic beverage;
- (e) distribute or exhibit any printed or written pamphlet or handbill in any manner whatsoever;
- (f) sell or expose or offer for sale any goods, wares, refreshments, fruits, or other merchandise or things;

(g) drive or ride or bring any vehicle or permit any person to drive or ride or bring any vehicle on or over any public reserve except on or over such parts of the public reserve as are set aside as roads or driveways.

4. No person shall erect, or permit, or authorise the erection of a building on a public reserve without the consent of Council.

5. The Council may refuse to grant such consent or may grant its consent upon such terms and conditions as it may think fit.

6. Any person desirous of erecting a building on a public reserve shall make application to the Council in writing, stating the purpose of the building, and shall, if so required, provide a plan and specification of the proposed building and any other particulars required of him by the Council.

- 7. The consent of the Council to the erection of a building may specify—
  - (a) the purpose of which such building may be used;
  - (b) the nature of the building which may be erected;
  - (c) the time during which such building may be permitted to remain on the public reserve;
  - (d) the times when such building may be used;
  - (e) the position in which such building may be erected.

8. Any person who shall erect or use or permit or authorise the erection or use of any building on a public reserve without the written consent of the Council, shall be guilty of an offence.

9. The Council may, after having given to the person to whom the consent to erect a building on a public reserve had been granted, one calendar month's notice of its intention so to do, withdraw such consent.

10. The Council may by notice in writing to the owner, or to the person whom it believes to be the owner of a building on a public reserve, direct that a building erected or used on a public reserve without the consent of the Council or erected or used otherwise than in accordance with the terms of the consent of the Council, or any building in respect of which the consent to erect or use the same has been withdrawn or expired, be removed within a period of 14 days after the date of the service of the said notice; any building not removed by the end of 14 days may then be removed by Council who may recover the cost of the said removal in a Court of competent jurisdiction. Any person who fails to comply with a notice given by the Council to remove a building on any public reserve shall be guilty of an offence.

11. The Council reserves the right to refuse entry to a public reserve to any person or vehicle at any time after midnight and before 6.00 a.m. on any day.

12. The Council reserves the right to remove or cause to be removed any person who commits a breach of these by-laws and to refuse entry to the same person for an indefinite period.

13. Any person causing damage to property on any public reserve, the Council may cause the repairs and reinstatement to be done and by written notice served on him require the person to pay to the Council the expenses of doing so, together with such further costs charges, and expenses, if any, as are incurred, and may recover them in a Court of competent jurisdiction.

14. Any person who commits a breach of these by-laws shall be guilty of an offence, and shall be liable to—

(a) a maximum penalty of two hundred dollars; and

(b) a maximum daily penalty during the breach of twenty dollars per day.

Dated the 3rd day of March, 1977. The Common Seal of the Shire of Murray was affixed hereto in the presence of:—

B. F. TUCKEY, President.
B. M. BAKER, Shire Clerk.

[L.S.]

Recommended .---

E. C. RUSHTON, Minister for Local Government.

Approved by His Excellency the Governor in Executive Council this 25th day of May, 1977.

R. D. DAVIES, Clerk of the Council.

#### VETERINARY SURGEONS' ACT, 1960.

#### Department of Agriculture, South Perth, 25th May, 1977.

IT is hereby notified for public information that consequent upon the resignation of Mr. Ivan Gunning from his office as member of the Veterinary Surgeons' Board in accordance with Section 10 of the Veterinary Surgeons' Act, 1960, the office of member appointed pursuant to Section 5(1)(d)of the said Act is declared vacant.

> R. C. OLD, Minister for Agriculture.

RURAL RECONSTRUCTION SCHEME ACT, 1971.

#### Department of Agriculture, South Perth, 25th May, 1977.

#### Agric. 478/73.

HIS Excellency the Governor in Executive Council has been pleased to approve pursuant to section 9(1)(b) of the Rural Reconstruction Scheme Act, 1971, the appointment of Mr. P. J. Farrell as a member of the Rural Reconstruction Authority, vice Mr. K. N. Birks (resigned).

> E. N. FITZPATRICK, Director of Agriculture.

BANANA INDUSTRY COMPENSATION TRUST FUND ACT, 1961-1975.

> Department of Agriculture, South Perth, 25th May, 1977.

#### Agric. 766/67.

HIS Excellency the Governor in Executive Council has been pleased to approve pursuant to Section 7(2) (b) of the Banana Industry Compensation Trust Fund Act, 1961-1975, the appointment of Mr. P. J. Farrell as a member of the Banana Industry Compensation Committee for a period of three years from April 13, 1977 and cancel the appointment of Mr. K. N. Birks as a member of the Banana Industry Compensation Committee.

> E. N. FITZPATRICK, Director of Agriculture.

#### AGRICULTURE AND RELATED RESOURCES PROTECTION ACT, 1976.

Notice Directing Destruction of the Declared Plant Paterson's Curse (Echium lycopsis).

To all Occupiers and Owners of Private Land situated in the Shires/Towns shown on the Schedule below.

THE AGRICULTURE PROTECTION BOARD, pursuant to the provisions of the Section 50 of the Agriculture and Related Resources Protection Act, 1976, hereby directs that the declared plant PATERSON'S CURSE (Echium lycopsis) present on private land owned or occupied by you, situated in any of the districts of the local authorities specified in the schedule below shall be destroyed by you by the following methods:—

- (1) All plants to be treated with a recommended herbicide; or
- (2) Cultivation or grubbing.
- (3) All methods must conform to the requirements of the Restricted Spraying Operations 1973.

You are required to commence the requirements of this Notice on or before 4th July, 1977, and to complete the requirements of this notice on or before 20th July, 1977.

Dated 27th May, 1977.

E. N. FITZPATRICK, Chairman, Agriculture Protection Board.

#### Schedule.

Wanneroo, Swan, Mundaring, Kalamunda, Armadale-Kelmscott, Kwinana, Rockingham, Gosnells and Cannington.

#### WHEAT DELIVERY QUOTAS ACT, 1969-1974.

Wheat Delivery-1977-78 Season.

WHEAT growers are advised the 1977-78 season has been declared a non-quota season and there is no restriction on the quantity of wheat which may be delivered.

To enable accurate property delivery records to be maintained, wheat growers who intend delivering wheat to Co-operative Bulk Handling during the 1977-78 season are notified that an application for registration to do so MUST be made on the appropriate form, which is available at all Shire Offices and Department of Agriculture offices in wheat growing area; also at the Wheat Quota Office, 32 Delhi Street, West Perth 6005.

Wheat Delivery Registration Certificates will be issued in October, 1977, to all those growers who apply. These Certificates must be registered at Co-operative Bulk Handling receival points prior to delivery being effected. Failure to do so will cause inconvience to growers at time of delivery, as under clause 31 of the Wheat Delivery Quotas Act, 1969-74, Co-operative Bulk Handling may not accept wheat from a grower who has not registered at point of delivery.

> R. G. MARTIN, Chairman, Wheat Quota Committee of W.A.

#### MARKETING OF EGGS ACT, 1945-1975.

Department of Agriculture, South Perth, 25th May, 1977.

#### Agric. 680/72.

HIS Excellency the Governor in Executive Council has been pleased to appoint James Rex Millar a member of the Western Australian Egg Marketing Board pursuant to Sections 7(3) (b) and 13 of the Marketing of Eggs Act, 1945-1975, for a term of office expiring on April 2, 1979, vice John Eric Jeffreys (deceased).

> E. N. FITZPATRICK, Director of Agriculture.

#### EDUCATION ACT, 1928-1976.

Education Department, Perth, 3rd June, 1977.

THE Minister for Education, acting pursuant to the provisions of the Education Act, 1928-1976, has been pleased to make the regulations set out in the schedule hereto.

#### D. MOSSENSON, Director-General of Education.

## Schedule.

#### Regulations.

Principal regulations.

In these regulations the Education Act Regulations, 1960, as 1. reprinted pursuant to the Reprinting of Regulations Act, 1954, and published in the Government Gazette on the 19th March, 1971, and thereafter amended from time to time by notices so published are referred to as the principal regulations.

Reg. 116 2. Regulation \_\_\_\_\_ substituted. remade as follows:-\_\_\_\_\_ 2. Regulation 116 of the principal regulations is revoked and

116. (1) The Director-General may grant a teacher leave with pay (in this regulation referred to as "short leave")----

- (a) for absence not exceeding a total of three days in any year because of illness or disability for which a medical certificate is not produced;
- (b) for absence not exceeding a total of three days in any year to conduct urgent personal business which cannot reasonably be transacted outside hours of duty.

(2) The Director-General may grant a teacher short leave because of illness or disability only if the teacher has an appropriate cumulative sick leave credit and any leave so granted shall be deducated from that credit.

(3) The Director-General shall not grant short leave if the leave would-

- (a) immediately precede or immediately follow a school vacation or the Easter holiday period; or
- (b) immediately precede leave granted to attend examinations.

Reg. 125A added.

3. The principal regulations are amended by adding after regulation 125 the following regulation:-

125A. (1) An application for sick leave shall be supported by the certificate of a legally qualified medical practitioner stating

(a) the nature of the teacher's illness or disability; and

(b) the period during which the teacher is unfit for duty.

(2) Where it is not reasonably practicable for a teacher to consult a medical practitioner, the Director-General may accept in the place of a medical certificate the statement in writing of some other person approved by the Director-General.

#### STATE TENDER BOARD OF WESTERN AUSTRALIA

Tenders for Government Supplies

Date of Advertising	Schedule No.	Supplies Required	Date of Closing
1977			1977
Apr. 29	391A/1977	Photogrammetric Data Capture and Processing System (Stage 1)—Department	
-		of Lands & Surveys	June 9
May 13	445A/1977	Water Meters 100 mm to 300 mm (34 Only) (1 Year Period)	June 9
May 20	467A/1977	Prefabricated Garages (30 only)—M.R.D.	June 9
May 20	468A/1977	Metal Self-Locking Seals (400 000)—Agriculture Department	June 9
May 20	473A/1977	Blood Gas Analyser (Semi-Automatic) (Two only)-State Health Laboratory	b and y
1.14) =0		Services	June 9
May 20	474A/1977	X-Ray Equipment (X-Ray Generator: X-Ray Tubes: High Tension Cables:	June
1144) 20	17 12 1/ 12 / /	Light-Beam Diaphragms: High Speed Starter Device: Image Intensifier	
		with Closed Circuit Television)—R.P.H.	June 9
May 27	476A/1977	Plastic Petri Dishes 9.0 cm dia., Gamma Sterilised (approx 1 200 000) (1 year	June
141dy 27	4/0/1/1///	period)—State Health Laboratory Services	June 9
May 27	500A/1977	Plastic Descant Recorders (10 000 to 15 000 approx.): Plastic Treble Recorders	June
Way 27	500A/17/7	(1 000 approx.): Plastic Tenor Recorders (500 approx.)(Recalled)	
		Education Department	June 9
June 3	528A/1977	$100 \dots 11$ $D'_{2} D'_{2} D'_$	
	443A/1977	Minete Daniel for Deserving Westernates Truster and Diant M M D	June 9
May 13			June 16
May 27	501A/1977	Mimic Panel for Kwinana Wastewater Treatment Plant—M.W.B.	June 16
May 27	502A/1977	Electric Lamps (1, 2 or 3 year period)—Westrail	June 16

Date of Advertising Schedule No.			No. Supplies Required						
June 3		515A/1977	Control Cables (6 000 Metres) for Westfield and Beenyup Wastewater Treat- ment Plants-M.W.B.	June 16					
June 3		519A/1977	Bread within the Perth Metropolitan Area (1 Year Period)	June 16					
June 3		520A/1977	Dry Coarse Commercial Quality Salt for Albany Water Softening Plant (Approx. 1 100 Tonne) (1 Year Period)—P.W.W.S	June 16					
June 3		521A/1977	Book Cloth 38/39 in. Wide (24 600 m)—Government Printing Office	June 16					
June 3		522A/1977	Sterile Polyethylene Drapes and Surgeons Aprons (1 Year Period)-R.P.H	June 16					
June 3		523A/1977	Rubber Fender Units (46 Only) (Re-Called)-P.W.D	June 16					
June 3		527A/1977	Support Frame & Installation of Forrestfield Pumping Station Sub-Station-	June 30					
June 3	<i>.</i>	516A/1977	Fluoride Chemical (280 Tonnes approx.) (1 Year Period)-M.W.B.	July 7					
May 27		503A/1977	Computing System (Comprising Data Processing Equipment and Develop- ment of Application Areas)—Police Department	July 21					

## STATE TENDER BOARD OF WESTERN AUSTRALIA-continued

## For Sale by Tender

Date of Advertising	Schedule No.	For Sale	Date of Closing
1977			1977
May 20	460A/1977	Holden HQ Belmont Station Sedan (UQO 725) at Port Hedland	June 9
May 20	461A/1977	Bedford AL 2/72 5 Ton Tip Truck (PW 2017): Bedford J73C 6 Ton Tip Truck (PW 2200) and Holden HQ Sedan (PW 2309) at Karratha	June 9
May 20	463A/1977	Dodge AT4-353 Van (MRD 496) at Port Hedland	June 9
May 20	464A/1977	Dodge AT4-353 Van (MRD 495) at Port Hedland	June 9
May 20	465A/1977	Dedee ATA 252 M. (MDD 407) - ( D ( M H H - 1	June 9
۲¢ ۵۳	477A/1977		
May 27 May 27	478A/1977	Holden HQ Sedans (XGG 073: XFF 906) and Holden HQ Station Sedan	June 9
	···, -···	(XBK 714) at East Perth	June 9
May 27	479A/1977	1974 Falcon Panel Van (PW 2393) and Dodge Utility (PW 2445) at East Perth	June 9
May 27	480A/1977	Landrover 4 x 4 Utility (MRD 246) at East Perth	June 9
May 27	484A/1977	Landrover 4 x 4 Utility (MRD 168) at East Perth	June 9
May 27	485A/1977	Dodge AT4 Cab and Chassis (MRD 484) at East Perth	June 9
May 27	486A/1977	Landrover 4 x 4 Utility (MRD 452) at East Perth	June 9
May 27	487A/1977	Dodge AT4-329-6-2/3 Ton Truck (MRD 1751) at East Perth	June 9
May 27	488A/1977	1973 Bedford CF Van (UQN 305) at East Perth	June 9
May 27	489A/1977	1970 Falcon Panel Van (UQI 873) and 1973 Holden HQ Sedan (UQN 055)	
May 27	400 4 /1077	at East Perth Holden HQ Utility (UQP 502) at East Perth	June 9
May 27	490A/1977	Holden HQ Utility (UQP 502) at East Perth	June 9
May 27	491A/1977	1970 Dodge Utility (PW 1768) and 1971 Leyland 3 Ton Truck (PW 1894) at East Perth	<b>T</b> 0
May 27	492A/1977	BD 770D Proventia Charting Driver (BW 452) of Fact Double	June 9
· · · · · · · · · · · · · · · · · · ·	493A/1977	C D 160A DO 2 Air Commence (DW 210) at East Dauth	June 9
~ ~ ~ ~ ~ ~	494A/1977	Honda W30–3 in. Water Pump (Trailer Mounted) (PW 354) at East Perth	June 9
	495A/1977		June 9
	496A/1977	Done DD 261 Consum (DW 101) at Fost Douth	June 9
May 27	481A/1977	Ropa RP 361 Caravan (PW 101) at East Perth	June 9
May 27	401A/1977	Purchase and Removal of Sludge at Subiaco Wastewater Treatment Plant (1 year period)—M.W.B.	June 16
May 27	482A/1977	(1 year period)—M.W.B. Purchase and Removal of Sludge at Woodman Point Wastewater Treatment	build 10
		Plant (1 year period)M.W.B.	June 16
May 27	483A/1977	Purchase and Removal of Sludge at Swanbourne Wastewater Treatment Plant	
16 07	407 4 (1077	(1 year period)—M.W.B.	June 16
May 27	497A/1977	Benford FAP 10.7 Concrete Mixer (PW 251) at Port Hedland	June 16
May 27	498A/1977	1973 Holden HQ Utility (UQN 341), 1974 Toyota FJ45 Landcruiser (UQP 343) and 1973 Toyota FJ45 Landcruiser (UQN 634) at Kununurra	June 16
May 27	499A/197 <b>7</b>	Bedford J Series 3 Ton Truck (PW 1604) and Valiant VJ Station Sedan (PW	Julie 10
11111 D1	()))(())	2419) at Carnaryon	June 16
June 3	504A/1977	1973 Toyota FJ40 S.W.B. Landcruiser (UQN 413) & 1973 Holden HQ Panel	June 10
	,	Van (UQN 919) at East Perth	June 16
June 3	513A/1977	Furniture (34 Stools, 6 Table Tops, 2 Single Beds with Mattresses, 1 Double	
<b>T</b> 0	51 A A /1055	Bed with Mattress and foot rails) (ex PW 149) at East Perth	June 16
June 3	514A/1977	Arcus 19 cubic feet Deep Freezer (PW 12) at East Perth	June 16
June 3	517A/1977	Lesco Diesel Welding Plant (Trailer Mounted) (PW 258) at East Perth	June 16
June 3	518A/1977	Chamberlain R1250 Rear End Loader (MRD 015) at East Perth	June 16
June 3	524A/1977	5 Metre Wooden Sailing Boat with trailer (UQU 215) at Mt. Lawley	June 16
June 3	525A/1977	1970 Bedford 5 Ton Tip Truck (PW 1792) at East Perth	June 16

## STATE TENDER BOARD OF WESTERN AUSTRALIA-continued

For Sale by Tender—continued	
------------------------------	--

Date of Advertising 1977		Schedule No.	For Sale	Date of Closing
June 3	••••	526A/1977	1974 Dodge VJ Utility (PW 2443) at East Perth	June 16
June 3		505A/1977	Holden HQ Sedan (PW 2311) and Holden HJ Sedan (PW 3043) at Derby	June 23
June 3		506A/1977	Dodge 229 30 Cwt. Truck (UQL 976) at Geraldton	June 23
June 3		507A/1977	Transportable Cool Room (PW 6) at Port Hedland	June 23
June 3	••••	508A/1977	3 Cubic Feet Concrete Mixer (PW 284) at Port Hedland	June 23
June 3		509A/1977	Anderson Steam Cleaner (PW 4) at Port Hedland	June 23
June 3		510A/1977	Toyota FJ45P T/Top 4 x 4 Truck (UQO 709) at Wyndham	June 23
June 3	••••	511A/1977	Valiant VJ Station Sedan (PW 2416) at Carnarvon	June 23
June 3		512A/1977	Holden HQ Sedan (PW 2072) and Ford K600 5 Ton Tip Truck (PW 2196) at	0 4.10 25
			Port Hedland	June 23

Tenders addressed to the Chairman, State Tender Board, 74 Murray Street, Perth, will be received for the abovementioned schedules until 10 a.m. on the dates of closing.

Tenders must be properly endorsed on envelopes otherwise they are liable to rejection.

Tender forms and full particulars may be obtained on application at the Tender Board Office, 74 Murray Street, Perth and at points of inspection.

No Tender necessarily accepted.

W. A. JOLL, Chairman, Tender Board.

## ACCEPTANCE OF TENDERS

Schedule No.	Contractor	Particulars	Department Concerned	Rate
1034A/76	Research & Engineer- ing Supply Co.	Supply—Automated Flat Bed Testing Equipment as specified	Lands and Surveys	For the sum of \$193 348
94A/77 95A/77	Volvo Pty. Ltd Bosich Holdings Pty. Ltd.	Supply—1 only Prime Mover as specified Supply—1 only Low Loader Dolly as speci- fied	M.R.D M.R.D	For the sum of \$55 867 For the sum of \$15 700
96A/77	Bosich Holdings Pty.	Supply—Heavy Lift Low Loader as speci- fied	M.R.D	For the sum of \$29 800
168A/77	Adelphi Tailoring Pty.	Supply—Uniforms as specified	Westrail	Details on application
226A/77	Baravan Wholesale Pty. Ltd.	Supply-7 only Dental Caravans as specified	Public Health	For the sum of \$85 559.25
258A/77	Various	Supply—Bedding Blinds etc. from 1/7/77 to 30/6/78	Various	Details on application
291A/77	Roche Sirius	Supply—Haemodialyis Concentrate from 1/7/77 to 30/6/78	R.P.H. and S.C.G.H.	At \$3.43 per litre
295A/77	Sandover Pacific Group	Supply—1 only 4 wheel drive Loader as spec- ified	M.R.D	For the sum of \$38 711
335A/77 341A/77	Various Various	Supply—Coffee etc. from 1/7/77 to 30/6/78 Supply—Jams, Condiments etc. from 1/7/77 to 30/6/78	Various Various	Details on application Details on application
343A/77 385A/77	Firestone Pty. Ltd Braze-Air Pty. Ltd	Supply—15 only Fender Units as specified Aerial Charter for Aerial Baiting against Wild Dogs	P.W.D A.P.B	At \$1 365 each At \$105 per flying hour
393A/77	Palm Beach Towel Co. Pty. Ltd.	Supply—850 only Towels as specified	Govt Stores	Details on application
207A/77	Various	Purchase and removal 2 only Dredges at Fre- mantle	P.W.D	Details on application
337A/77	Midmetals Pty. Ltd.	Purchase and removal Scrap Steel at Shenton Park	M.W.B	At \$41.50 per ton
359A/77	F. Carrello	Purchase and removal Holden Panel Van (UQS 004) at East Perth	Agric	For the sum of \$1 736
361A/77	Mitchell Motors	Purchase and removal Holden Sedan (XHX 935) at East Perth	Police	For the sum of \$1 576
369A/77	Various	Purchase and removal Miscellaneous Equip- ment at Forrestfield	Agric	Details on application
371A/77	<b>K.</b> Elvish	Purchase and removal 4-Wheel Trailer (UQU 085) at Southern Cross	Agric	For the sum of \$400
379A/77	Truckland	Purchase and removal Dodge 30 cwt. Truck (UOC 921) at East Perth	P.W.D	For the sum of \$666
382A/77	W. & P. Noble	Purchase and removal Inter 30 cwt. Truck (UQL 386) at East Perth	P.W.D	For the sum of \$1 835

## GOVERNMENT PRINTING OFFICE OF W.A. TENDERS FOR GOVERNMENT PRINTING

Tenders are invited for the supply of the undermentioned stores.

Tenders close at Wembley, 13	June, 1977.
------------------------------	-------------

Tender No.		Particulars of Stores		
XS 2033		5 000 1 Part Continuous Form "Fund or Account No. 1 Expenditure C.R.F." For Police Department. Finished size 11 in. x 7½ in. single sheet. Tenderer to supply stock.		
XS 2034		25 000 2 Part Continuous "Salary Advice Slip" for Police Department. Printed in Black ink one side only on NCR. Finished size 4" x 8 <sup>1</sup> / <sub>2</sub> " single sheet. Tenderer to supply stock.		
XS 2035		25 000 3 Part Continuous "Salary Advice Slip", for Police Department. Printed in Black ink one si only, interleaved with one time carbon. Perforated in 2 positions. Finished size 4" x 8½" single for Tenderer to supply stock.		
XS 2036		100 Books in duplicate "Liquor Act—Occasional Permit" for Crown Law Department. Printed, numbered, perforated and $\frac{1}{4}$ bound. Finished size 254 x 198 mm. Tenderer to supply stock.		
XT 2316		1 000 6 Part Fanapart Sets Form MRD 57A "Extra Mass Permit" for Main Roads Department. Printed, numbered on NCR and fanapart at head. Finished size 297 x 210 (A4). Tenderer to supply stock.		
XT 2317		200 Books in Triplicate—Form MRD 384—"Requisition for Plant Parts" for Main Roads Departmen Printed, perforated, numbered, on NCR, and ↓ bound. Finished size 260 x 203 mm. Tenderer to suppose		
XS 2037	••••	70 Books in Duplicate—Form E.D. 118 "Debit Note" for Public Works Department. Printed, numbered, perforated and 1 bound. Finished size 170 x 205 mm. Tenderer to supply stock.		
XS 2038		35 000 1 Part Continuous "Certificate" of Examination Results, for Education T.E.D. Printed 2 colours, reverse printed, sprocketted and perforated in 3 positions. Finished size 8½" x 9". Tenderer to supply stock.		

Tenders are to be addressed to the Government Printer, Government Printing Office, Station Street, Wembley and are to be endorsed with the Tender No.

Tender forms, envelopes and full particulars may be obtained on application at the Government Printing Office, Station Street, Wembley.

#### ACCEPTANCE OF TENDERS

Tender No.		Particulars of Stores	Successful Tenderer	Amount
r				\$
XT 2304	••••	250 Pads of 100 leaves—Form 55/70/2180 for Westrail Stores	Swan Print	420
XS 2023	···•	100 Books in Triplicate—"Authority to Sell/Purchase Avian Fauna" for Dept. of Fisheries and Wildlife	Swan Print	320
XS 2024		1 000 Books in Duplicate—"Annual Return of Avian Fauna" for Dept. of Fisheries and Wildlife	Compact Print	491
XS 2025	<b></b>	500 Books in Triplicate—Form 3—"Permit to Set Fire to Bush" for Bush Fires Board of W.A.	New Formula Print	390
XT 2306		100 Books in Triplicate—Form 6748—"Electrical Work Order" for Met. Water Supply	New Formula Print	210
XT 2307	••••	15 000 2 Part Continuous "Salaries Cheques and Advice Form F" (2 to view) for Main Roads Department	Barclay and Sharland	848
XT 2308		15 000 Sets 2 Part Continuous (2 to view) "Salaries Cheques and Advice Form F" for Main Roads Department	Lamson Paragon	777
XS 2026		300 Books in Quadruplicate Form H.A. 85 "Requisition for Pharmaceutical Supplies" for Medical Department	Swan Print	560

WILLIAM C. BROWN, Government Printer.

#### APPOINTMENTS.

(Under section 6 of the Registration of Births, Deaths and Marriages Act, 1961-1965.)

> Registrar General's Office, Perth, 27th May, 1977.

THE following appointments have been approved:----

Mr. Roger Frederick Simm has been appointed as Assistant District Registrar of Births and Deaths for the Plantagenet Registry District to maintain an office at Mt. Barker during the absence of Mr. A. J. Laing. This appointment dates from 3rd June, 1977.

Mr. Alan George Laing has been appointed as District Registrar of Births, Deaths and Marriages for the Plantagenet Registry District to maintain an office at Albany during the absence on sick leave of Mr. C. E. Holmes. This appointment dates from 7th June, 1977.

Mr. Graeme John Ferguson has been appointed as District Registrar of Births, Deaths and Marriages for the Sussex Registry District to maintain an office at Busselton during the absence on leave of Mr. A. G. Down. This appointment dates from 13th June, 1977.

> E. C. RIEBLING, Registrar General.

#### MINING ACT, 1904.

Appointment.

Department of Mines, Perth, 25th May, 1977.

HIS Excellency the Governor has been pleased to make the following appointment:---

Michael John Baker as Acting Mining Registar, Wyndham, to date from the 5th May, 1977.

> B. M. ROGERS, Under Secretary for Mines.

#### MINING ACT, 1904.

Notice of Intention to Forfeit Leases for Non-payment of Rent.

> Department of Mines, Perth, 27th May, 1977.

IN accordance with section 97 of the Mining Act, 1904, notice is hereby given that unless the rent due on the undermentioned leases be paid on or before the 22nd June, 1977, it is the intention of the Governor, under the provisions of section 98 of the Mining Act, 1904, to forfeit such leases for breach of covenant, viz., for non-payment of rent.

> B. M. ROGERS, Under Secretary for Mines.

## ASHBURTON GOLDFIELD.

#### Mineral Leases.

108/122-Gift; Rose, William; Camp, Frederick John; Camp, Stanley George; James, Robert John: Griffiths, Frederick Arnold.

Residential Leases.

- 08/2 --Range Station; Kinetic Mining Ltd.
- 08/3 -Wyloo Marble Prospect; Kinetic Mining Ltd.

#### BROAD ARROW GOLDFIELD.

#### Gold Mining Leases.

- 2229W—Bellevue; Halford, William Henry. 2300W—Sleeping Beauty; Camilleri, Oliver John. 2339W—Paddington Consols South; Purdue, Ed-
- ward Charles.
- 2344W—New Mexico; Camilleri, Oliver John. 2345W—New Mexico South; Camilleri, Oliver
- John. 2348W--Wentworth; Hancock, Lesley John.

- 2351W—Sand Kine; Argus, Richard Patrick. 24/2366—Cave Hill Extended; Dempster, Harry. 24/2409—Barbara; Goergenyi, Gabriel Joseph. 24/2412—Ora Banda South; Dowatti, Lorenzo Bil. 24/2430—Dip; Thompson, Alexander.

## COOLGARDIE GOLDFIELD.

## Coolgardie District.

#### Gold Mining Leases.

- 5834-Harpers: Paris Gold Mines Pty. Ltd.
- 5873—Paris West; Paris Gold Mines Pty. Ltd. 5953—Listers Gold Mine; Paris Gold Mines Pty.
- Ltd.
- 5991-Paris Central; Paris Gold Mines Pty. Ltd. 5993-Paris Extended; Paris Gold Mines Pty. Ltd.
- 5994-Senator; Paris Gold Mines Pty. Ltd.
- 5999—Little Nipper; Consolidated Gold Mining Areas N.L.; Cullen, Peter Francis Matthew; Smith, Frederick Robert; Reed, Ronald William Passmore; Millington, Percival John Seddon.
- 6008-Paris North; Paris Gold Mines Pty. Ltd.
- 6009-Paris Venture; Paris Gold Mines Pty. Ltd.
- 6011-Banquet; Paris Gold Mines Pty. Ltd.
- 6012-Mount Mine North; Paris Gold Mines Pty. Ltd.
- 6013-Gerry; Paris Gold Mines Pty. Ltd.
- 6014—Residues; Paris Gold Mines Pty. Ltd. 6015—Barracks; Paris Gold Mines Pty. Ltd. 6018—Stephen Frederick; O'Donnell, Phillip
- Frederick.
- 6021—Stephen Frederick South; O'Donnell, Phillip Frederick.
- 6022—Bobs; Paris Gold Mines Pty. Ltd. 6047—Prejudice; Gianni, Charles.

6061—Two Boys; Trythall, William Thomas; Anderson, Gordon Frederick Vivian. 6066-Malcolms Lease; Paris Gold Mines Pty.

1703

- Ltđ. -New Lord Bobs; Baker Thomas Reginald. 6069-
- 6074—Rocky Ridge; Spargo's Exploration N.L. 6077—Two Boys Deeps; Trythall, William Thomas.
- 6106-Liberator; Lister, George Francis; Lister, Arthur; Lister, Jack; Lister, Anthony George; Synnot, Reginald Boswell; Allen, Norman Janis; Gibson, John
- Henry. anne Sharleen; Trythall, William 6107—Leanne Thomas.
- Thomas.
  6112—Liberator Extended; Lister, George Francis; Lister, Arthur; Lister, Jack; Lister, Anthony George; Synnot, Reginald Boswell; Allen, Norman Janis; Gibson, John Henry.
  6132—Ellen Jean; Ward, David Royal.
  6135—Pats Hope; King, Robert Maxwell; McArdell, John Patrick; Gianni, Charles; Cuprien Sandy
- Cyprian, Sandy. 6140—John Burbanks; O'Donnell, Philip Fred-
- erick.
- 6141-Warwick A. Taylor; O'Donnell, Philip Frederick.
- Frederick.

- 15/6187—Ivanhoe; Houghton, Keith.
   15/6197—Margarets Find; Nash, Kenneth David; Nash, Margaret.
   15/6259—Kalgah; Cooper, Leslie Claude; Kermond, George Ronald; Thomas, Harry Ivan;
- Sinclair, Kenneth James. 15/6267—Grosmont; Purchase, Keith Charles; Baker, Gay Thersia. 15/6271—Michaels Reward; Rose, Joseph Mathew.
- 15/6275—Golden Duchess; Henderson, James; Pomi, George Eric; Watson, Frank. 15/6278—Pool Maus Wealth; Phillips, James Wil-
- liam; Baker, Barbara Lillian. 15/6281—Emu Export; Sutherland, A Alexander
- Michael.
- Michael.
  15/6284—Marg's Find; Cooper, Leslie Claude; Ker-mond, George Ronald; Thomas, Harry Ivan; Sinclair, Kenneth James.
  15/6286—Angela; Waters, Lawrence Keith.
  15/6289—Mystery; Bergersen, Beverly Elibabeth; Bergersen, Phillip Gordon.
  15/6200 Liberator South: Hampton Areas Austra.

- 15/6290-Liberator South; Hampton Areas Austra-
- 15/6290—Indefator South, Hampton Areas Austrablia Pty. Ltd.
  15/6299—Centerary; Cahill, Graham John; Pascoe. David; Thomas, Benjamin Leonard.
  15/6303—South East Brillian Extended; Mining Corporation Exploration N.L.
  15/6304—South Brilliant Extended; Mining Corporation Exploration N.L.
  15/6304—South Brilliant Extended; Mining Corporation Exploration N.L.

- 15/6305-South West Brilliant Extended; Mining Corporation Exploration N.L.
- 15/6307-Eagle Rock Extended; Mining Corporation Exploration N.L
- 15/6309-Green's Find; Maizey, William Charles.

- 15/6310—Charlie; Maizey, William Charles. 15/6311—Charlie Hope; Maizey, William Charles. 15/6312—Duggans Reward; Duggan, Thomas Bern-
- ard. 15/6313-Londonderry Hope; Geddes, Andre Chris-

- 15/6315—Bugs Bunny; Liddelow, Denis.
  15/6315—Bugs Bunny; Liddelow, Denis.
  15/6316—Gwendoline; Cook, David Frederick; Cook, Margaret Gwendoline.
  15/6317—Big Blow East; Mining Corporation Exploration N.L.
  15/6327 Valentine: Dimer. Edward
- 15/6327—Valentine; Dimer, Edward. 15/6331—Eldorado; Anderson, Eric; Rogers, Mal-

colin.

- 6142-Torrington Blachford; O'Donnell, Philip
- 6144—Tindals South; Abbott, Rex. 6154—Monkam; Trythall, William Thomas; Powell, William Dudley James.

- 6155—O'Kelly; Powell, William Dudley James. 6158—Tindals East; Abbott, Rex. 6159—Jimbuck; Powell, William Dudley James; Trythal, William Thomas.
- 15/6169-Spargo's Pride; Spargo's Exploration N.L.

#### Mineral Leases.

88—Trump; ACI Operations Pty. Ltd. 89—Ajax; ACI Operations Pty. Ltd.
96-Iuvera; ACI Operations Pty. Ltd.
100-Blixton; ACI Operations Pty. Ltd.
108—Avarna; ACI Operations Pty. Ltd.
115—Bon Ami; ACI Operations Pty. Ltd.
116—Eagle; ACI Operations Pty. Ltd.
117—Ilestrel; ACI Operations Pty. Ltd.
118—Tern; ACI Operations Pty. Ltd.
119—Hank; ACI Operations Pty. Ltd.
176—Rainbow; Ayres, Robert Leigh.
251—Philspar; ACI Operations Pty. Ltd.
15/348—Amounis; ACI Operations Pty. Ltd.
15/474—Peter Pan; ACI Operations Pty. Ltd.

#### KUNANALLING DISTRICT.

#### Gold Mining Leases.

- 1054S—Francis Lesley; Gould, Albert Rey. 16/1069—Princess Rose; Parker, William; Parker, Allan Thomas.

- 16/1070—Princess Dalsy; Parker, Allan Thomas. 16/1071—Princess Violet; Parker, Allan Thomas. 16/1097—Lady Dori; Cutting-Parker, Maxwe Maxwell Kenneth.
- 16/1111-Gold Farmer; Lansdell, Thomas Henry; Medway, Berry Gordon. -Last Chance; Januskeiwicz, John.
- 16/1112 -
- 16/1116-Robin; Parker, William; Parker, Allan Thomas.
- 16/1120—Sircus; Henderson, Graham Arthur. 16/1121—Castor; Henderson, Graham Arthur. 16/1122—Pollux; Henderson, Graham Arthur. 16/1124—Scotch Try; Maizey, William Charles.

- 16/1125—Tanya's Hope; Maizey, William Charles.

#### DUNDAS GOLDFIELD.

#### Gold Mining Leases.

- 63/1481—Iron King; Norseman Gold Mines No Liability.
- -Red. White & Blue South; Norseman 63/1535-Gold Mines No Liability. 63/1591—Norseman Lake View; Norseman Gold
- Mines No Liability
- 63/1593-Red, White & Blue East; Norseman Gold Mines No Liability.
- 63/1717-Red King; Norseman Gold Mines No Liability.
- 63/1723-Alpha; Norseman Gold Mines No Liability.
- 63/1724—Beta; Norseman Gold Mines No Liability. 63/1725—Gamma; Norseman Gold Mines No Lia-
- bility.
- 63/1726—Delta; Norseman Gold Mines No Liability. 63/1727—Epsilon; Norseman Gold Mines No Liability.
- 63/1728—Eta; Norseman Gold Mines No Liability. 63/1729—Zeta; Norseman Gold Mines No Liability.
- 63/1839—Iron Chief; Norseman Gold Mines No Liability
- 63/1840—Iron Chief South; Norseman Gold Mines No Liability.
- 63/1842-Scorus; Norseman Gold Mines No Liability.
- 63/1843—Poplus; Norseman Gold Mines No Liability.
  63/1844—Markab; Norseman Gold Mines No Lia-
- bility
- 63/1855-Uroco; Norseman Gold Mines No Liability.
- 63/1857-Torbay; Norseman Gold Mines No Liability.

- 63/2175—Surprise; Taylor, Frank Henry. 63/2186—Whitney; Whitney, Edward William. 63/2231—Haynes; Whitney, Edward William. 63/2247—Rose Hole; Horan, Terence James. 63/2249—Break-O-Day; Kowal, Rayman Michael; Var. der Coursells Van der Sluys, Leendent Cornelis.

#### Miners Homestead Leases.

63/113 —Green Gulley; Kerr, Henry Edwin.

#### EAST COOLGARDIE GOLDFIELD.

East Coolgardie District.

#### Gold Mining Leases

- 6612E-Myra Mary; Doyle, James Augustine; Clifford, William; Bertie Lydon, Alfred Michael.
- 6632E-Evening Star: Compton, Muriel Joyce; George Spencer; Potts. Compton, Edward.

- Edward. 6636E—Golden Cross; Donatti, Lorenzo; Camilleri, Oliver John; Zani, Vicent Reginald. 6675E—Regans Hill; Smith, Frederick Robert; Roberts, Frank Cathness. 26/6691—Rainlow; Hughton, Keith. 26/6692—Golden Pennies; Regan, Francis Edward. 26/6708—At Last; Doyle, James Augustine; Lydon, Alfred Michael: Clifford Bertie Alfred Michael; Clifford, Bertie Williams.
- 26/6728—Eiffel Tower; Gardner, Richard Hassell. 26/6783—Leslie South; Jarvis, Peter; Jarvis, Patricia Ann.
- 26/6785—Waterfall East; Milling, Oliver John Taylor.
- Porphry; Shepherdson, 26/6805—Binduli Cecil Bingham.
- 26/6829—Wyner; Hempton Trust Ltd. 26/6830—Lady Mitch; Parker, Allan Thomas; Parker, William.

#### Bulong District.

#### Gold Mining Leases.

- 1311Y—Blue Quartz; Jones, Barton Cecil.
- 1342Y-Rocket; Jones, Charles Barton Cecil.
- 1344Y-Melbourne United; Spargos Exploration N.L.
- 1345Y-Queen Margaret Central; Spargos Exploration N.L.
- 1346Y—Queen Margaret South West; Spargos Exploration N.L.
- 1347Y-Queen Margaret North West; Spargos Exploration N.L. 25/1351—Queen Margaret; Hicks, Percy Albert;

- 25/1351—Queen Margaret; Hicks, Percy Albert; Marwick, Glennell Joseph.
  25/1352—John Curtin Central; Curtin Gold Min-ing Corporation Pty. Limited.
  25/1353—John Curtin South; Curtin Gold Mining Corporation Pty. Limited.
  25/1354—John Curtin North; Curtin Gold Mining Corporation Pty. Limited.
  25/1358—Mark Gold Mine; Cable, Kimberly Doug-log.
- las.
- 25/1359—Marline; Wright, Kenneth Maxwell.
- 25/1377-Princess Margaret South; Hicks, Dennis William.

- 25/1381—Maxwell; Wright, Kenneth Maxwell. 25/1382—Glenfield; Wright, Kenneth Maxwell. 25/1383—Flagship; Wright, Kenneth Maxwell. 25/1384—Curtin West Block South; Curtin Gold Mining Corporation Pty. Limited.
- 25/1385-Curtin West Block Centre; Curtin Gold Mining Corporation Limited.
- 25/1386-Curtin West Block North; Curtin Gold Mining Corporation Pty. Limited.
- 25/1387—Curtin East Block South; Curtin Gold Mining Corporation Pty. Limited.
- 25/1388—Curtin East Block Centre; Curtin Gold Mining Corporation Pty. Limited.
- 25/1389—Curtin East Block North; Curtin Gold Mining Corporation Pty. Limited.
- 25/1390—Curtin Mini South; Curtin Gold Mining Corporation Pty. Limited.
   25/1391—Curtin Mini Trans; Curtin Gold Mining Corporation Pty. Limited.

#### EAST MURCHISON GOLDFIELD.

#### Lawlers District.

#### Gold Mining Leases.

1368-Maybe Consols North; Joice, James Matthew; Joice, John Bernard; Trundle, Muriel Eileen; Cock, William Alfred.

1407-Double A; Allen, Arthur Francis.

- 1414—Golden Plum; Camp, Frederick John; Camp, Stanley George; Allen, John Robert.
- 1416-City of Paris West; Spargo's Exploration N.L.
- -City of Paris; Spargo's Exploration N.L. 1417 -1418-Normandy West; Spargo's Exploration N.L.
- 1419—Normandy; Spargo's Exploration N.L. 1420—Belle Vue West; Spargo's Exploration N.L.
- 1421—Belle Vue; Spargo's Exploration N.L. 1422—Grand United West; Spargo's Explora-
- tion N.L. 1423—Grand United; Spargo's Exploration N.L.
- 1425-Sir Samuel; Spargo's Exploration N.L.
- 1426—Francis; Spargo's Exploration N.L. 1436—Bronzewing North; Public Trustee.

# Wiluna District.

#### Gold Mining Leases.

- 684J-The Moonlight Lease; Potter, Kathleen
- Violet; Jackson, James Murray. 685J—The Better Ole; Potter, Kathleen Violet; Jackson, James Murray.

Residential Leases.

- 9J-Lodge; Wiluna Stations Pty Ltd.
- Miners Homestead Leases.
- 94J-Water; Love, John Weir McGarvey.

Mineral Leases.

6J-Wiluna Manganeze; Jones, Thomas John; Maund, Harry James.

## Black Range District.

- Gold Mining Leases.

- 1062B—Dalmation; Leslie Thomas. 1207B—Gold Fever; Spargo's Exploration N.L. 1208B—Triggers Track; Spargo's Exploration N.L.
- 1213B-Golden Hind; Spargo's Exploration N.L.

- 57/1261—Montague Boulder; Jones, Frederick William; Jones, Melville Charles; Curtis, Stanley Victor. 57/1262—Youanmi North; Roe, James Arthur; Rogers, Kenneth Arnold; Rogers,
- Rogers, Kenneth Arnold; Frank Arthur. Arthur: 57/1263—Youanmi South; Rogers.

# GASCOYNE GOLDFIELD. Mineral Leases.

09/19--Little Polard; De Landgrafft, Stanley Milton John.

# KIMBERLEY GOLDFIELD.

# Mineral Leases.

80/27-Apollo; Planet Mining Company Pty Limited.

# MOUNT MARGARET GOLDFIELD.

# Mount Margaret District.

# Gold Mining Leases.

- 2579T—Famous Blue; Cock, William Alfred.
- 2610T—Dana Kurp; Leahy, Thomas Andrew Donald.
- 2616T—Birthday Gift; Halligan, William Arthur. 2626T—Morholl; Holland, Cyril; Morrison, Cliff. 2628T—Charlie-Jim; Jennings, Jimmy; Jennings,
- Charlie.
- 2716T-Ida H North Deeps Extended; Smith, Raymond Lovi.
- 2763T—Mikado West; Spargo's Exploration N.L. 2765T—Mikado; Spargo's Exploration N.L. 2770T—Ay Be; Talbot, Bryan John; Parker,
- Andrew John.
- 2774T—Reichelt Find South; Derry Michener & Booth Pty Ltd.
- 2775H-Reichelt Find; Derry Michener & Booth Pty Ltd.

# MOUNT MORGANS DISTRICT.

#### Gold Mining Leases.

- 582F-Green Hills; Thackwell, Raymond William; Thackwell, Patricia Ann; Bates, John Campbell; Bates, Janet; Archer, Richard James; Piggott, Michael And-
- rew; Piggott, Lynnette June. 583F—Greenhills North Extended; Thackwell, Raymond William; Piggott, Michael Andrew.
- 584F-Greenhills West Extended; Piggott, Mich-
- ael Andrew. 587F—Oribi; Dechow, Ernest. 596F—Greenhills South Extended; Thackwell, Raymond William; Piggott, Michael
- Andrew. 597F—Greenhills Extended; Thackwell, Ray-mond William; Piggott, Michael Andrew.
- 608F-Transvaale; Morgans Gold Mines Limited.
- 659F—Binda North; Chan, Khine Man. 660F—Binda East; Chan, Khine Man.

- 660F—Binda East; Chan, Khine Man.
  661F—Binda South; Chan, Khine Man.
  662F—Binda West; Chan, Khine Man.
  663F—Binda Extension; Chan, Khine Man.
  664F—Binda Arm; Chan, Khine Man.
  668F—May Prince; Matheson, Dennis Richard Abercrombie.
  675F Argu: Lagage Keyin John

- 675F—Agau; Lacco, Kevin John. 683F—Shark; MacDonald, Stanley Allan. 684F—Dolphin; MacDonald, Stanley Allan.
- 685F—Datypus; MacDonald, Stanley Allan. 687F—Local Junction; Krepp, Douglas Matthew; Thompson, Kenneth Arthur.

# Mount Malcolm District.

#### Gold Mining Leases.

- 1888C-Healeys Hope; Cominelli, Andrew Peter; Smith, William Allan (Official Receiver in Bankruptcy).
- 1900C-Royal Harry; Nye, Arthur Henry; Mc-Donnell, Norman Graeme.
- 1901C—Olley; Nye, Arthur Henry; McDonnell, Norman Graeme.
- 1902C—Curley; Nye, Arthur Henry. 1948C—Jessie Alma; Taylor, Vernon Ross; Taylor, John Wayne. 2027C—Leeta; Williams, Geoffrey Thomas. 2034C—Karung South; Courcier, Kenneth Aubrey. 2036C—Victor; Hadfield, Neil Winton.

- 2036C—Victor; Haunerd, Hen Hansen,
  2037C—Daybreak; Epis, James Leslie.
  2038C—Rising Sun; Epis, James Leslie.
  2044C—Lucky Patch; Richardson, Charles Lee; Johnson, William Henry; Hughson,
- Peter James. 2045C—Gray Lode; Richardson, Charles Lee; Johnson, William Henry; Hughson. Peter James.
- 2047C-Sons of Gwalia Extended; Haoma Gold Mines N.L.
- -Lands End; Dodds, William John Nelson. 2052C-2058C—Picnic; Johnson, Neale Graeme. 2060C—Daddy; Hooper, Raymond. 2061C—Monte Christo; Williams,
- Geoffrey Thomas.

# MURCHISON GOLDFIELD.

#### Cue District.

#### Gold Mining Leases.

- 2286—Eagle Hawk; Zadow, John Claude. 2288—Connollys; Zadow, John Claude. 20/2308—Mary Bell; Goodwin, John. 20/2356—Giggee; Bozanich, John Thomas. 20/2362—Lady Forest; Australian Consolidated Minerals Ltd.
- 20/2378—Just in Time; Hooper, James Christopher. 20/2381—Bronzewing; Gadean, Michael.

- 20/2398—Anselmo; Gadean, Michael. 20/2399—Filomena; Gadean, Michael.

# Day Dawn District.

# Gold Mining Leases

- 664D—Eclipse; Gomm, Robert Henry. 667D—Eclipse Extended; Gomm, Robert Henry. 668D—Eclipse Amalgamated; Gomm, Robert Henry.
- 670D-Eclipse North; Gomm, Robert Henry.
- 689D—Jupiter; Gomm, Robert Henry.
- -Mars; Gomm, Robert Henry. 690D-

1706

- 691D—Venus; Gomm, Robert Henry. 692D—Eclipse Deeps; Gomm, Robert Henry. 693D—Comet West; Gomm, Robert Henry. 694D—Comet West Extended; Gomm, Robert Henry.
- 21/709-Sparrow Mine; Zadow, John William; Zadow, Elsie May.
- 21/716—Eclipse Amalgamated North; Gomm, Robert Henry. 21/749—Golconda West; Dodd, Keith Clarence. 21/750—Golconda East; Dodd, Keith Clarence. 21/751—Eureka West; Dodd, Keith Clarence. 21/752—Eureka East; Dodd, Keith Clarence.

#### Mount Magnet District.

#### Gold Mining Leases.

- 1588M-Three Boys; Havelock Mining Company Pty. Ltd.
- 1633M—Antonio; Havelock Mining Company Pty. Ltd.
- 1637M-Long Reef South; Havelock Mining Com-
- pany Pty. Ltd. 1652M—Long Reef South Extended; Havelock Mining Company Pty. Ltd.
- 1661M-Lucknow; Havelock Mining Company Pty. Ltd.
- 1670M—Black Cat; Majorek, Wladislaw. 1672M—Able West; Havelock Mining Company
- Pty. Ltd. 1689M—Bigita; Havelock Mining Company Pty. Ltd.
- 1696M-Edward Carson; Havelock Mining Company Pty. Ltd.
- 1697M-Jirmo; Havelock Mining Company Pty. Ltd.
- 1701M-Alison; Havelock Mining Company Pty. Ltd.
- 1702M-Veronica; Havelock Mining Company Pty. Ltd.
- 1703M-Lisa; Havelock Mining Company Pty. Ltd.
- 1704M—Julie; Havelock Mining Company Pty. Ltd.
- 1705M-Hesperus Dawn; Havelock Mining Company Pty. Ltd. 1706M—John James; Havelock Mining Company
- Pty. Ltd. 1713M—Johnny; Majorek Wladislaw. 58/1724—Paris Goldmine; Ian Shannon Pty. Lim-
- ited.

- 58/1726—Judith Ann; Brockoff, Cecil Gene. 58/1727—Monarch; Brockoff, Cecil Gene. 58/1749—Windbag East; Jones, John McCormack.
- 58/1752—Windbag; Jones, John McCormack. 58/1753—Windsor House; Hart, Lloyde William.
- 57/1764—Bungarra; Grose, Albert Franklyn.
- 58/1766—St. George; Havelock Mining Company Pty. Ltd. 58/1773—Hard Up; Grand, Kevin Maurice. 58/1776—Alice; Pearson, Kenneth John. 59/1770 Housek: Maurice, Company

- 58/1779—Havelock; Havelock Mining Company Pty. Ltd.

## Meekatharra District.

## Gold Mining Leases.

- 2012N-New Brew; Murchison Central Mines Ltd. 2021N-New Brew South; Murchison Central
- Mines N.L. 2022N-New Brew East; Murchison Central Mines Ltd.
- 51/2071—The Lucky Cut; Lorne, Norman; Thom, James; Cowie, Russell.
- 51/2088-The Nannine Mine; Lissiman, James Corfield.
- 51/2116-Black Jack; Lorne, Norman.
- 51/2117-Black Jack South; Lorne, Norman.

- 51/2151—Devils Dice; Ridley, Raymond. 51/2155—MacQuary East; Lorne; Thom, James; Cowie Russell.
- -Sangaree; Readett, Barry Gene; Gard-51/2216iner, Bryan.
- 51/2217—Hawk Hill; Lee, Richard Urban. 51/2220—Hope Find; Curley, Albert Maitland;
- Curley, James Roderick. 51/2222—Hope Find More; Mathews, Ross Thomas;
- Curley, Albert Maitland.
- 51/2227—Kelly's Gang; Curley, Albert Maitland; Kelly, Albert Edward.
- 51/2232—Back Up; Steel, Raymond Alan.

# NORTHAMPTON MINERAL FIELD.

#### Mineral Leases.

- 272—Roger Malray; Colley, Harold Albert; Ilich, Jack Peter; Gamble, George Edward.
- 277—Roger Malray North; Colley, Harold Albert; Ilich, Jack Peter; Gamble, George Edward; Heinsen, Julius Harold Johannes.
- oka; Shepheard, Leonard Wisely; Heinsen, Julius Johannes; Hernes-Wisely; 284—Nooka; niemi, Taavi Jalmari; Heinsen, Eric Hans.
- 302-Mary Springs; Samin Limited.

## NORTH COOLGARDIE GOLDFIELD.

#### Menzies District.

## Gold Mining Leases.

- 5701Z—Copperfield; Lake View and Star Limited. 5702Z—Timoni extended; Lake View and Star Limited.
- 5721Z-Timoni North and Deeps; Lake View and Star Limited.
- 5742Z-Copperfield South; Lake View and Star Limited.
- 5743Z—Unexpected; Lake View and Star Limited. 5744Z—Unexpected South; Lake View and Star Limited.
- 5750Z-Forest Belle South; Lake View and Star Limited.
- 5751Z-Forest Belle South Extended; Lake View and Star Limited.
- 5779Z-Unexpected East; Lake View and Star Limited.
- 5787Z-Timoni South Extended; Lake View and Star Limited.
- 5796Z-Timoni West; Lake View and Star Limited.
- 5797Z-Timoni Deeps Extended; Lake View and Star Limited.
- 5798Z-Big Blow; Donovan, Robert James.
- 29/5817-Gulls Blow; Pavlinovich, Kevin Michael.

- 29/5821—Sunday; Spargos Exploration N.L. 29/5822—Friday; Spargos Exploration N.L. 29/5823—Lady Flora; Spargos Exploration N.L. 29/5824—Lady Shenton North; Spargos Explora-
- tion N.L.
- 29/5825-Lady Shenton; Spargos Exploration N.L.
- 29/5827—Alpha; Spargos Exploration N.L. 29/5828—Beta; Spargos Exploration N.L.

- 29/5829—Gamma; Spargos Exploration N.L. 29/5830—Omega; Spargos Exploration N.L. 29/5831—Apriconder; Spargos Exploration N.L
- 29/5832—Lady Shenton Deep; Spargos Exploration N.L.
- 29/5833-Lady Shenton Deep North; Spargos Exploration N.L.

29/5838-Lady Harriet; Spargos Exploration N.L.

- 29/5834—Trigger; Spargos Exploration N.L. 29/5835—Etrenna; Spargos Exploration N.L. 29/5836—Etrenna North; Spargos Exploration N.L. 29/5837—Lady Harriet West; Spargos Exploration

29/5839—Snowy; Spargos Exploration N.L. 29/5840—Jean; Spargos Exploration N.L. 29/5841—Glennister; Geometals N.L. 29/5842—Alexander; Geometals N.L.

N.L.

29/5844-Eileen; Geometals N.L.

- 29/5863—Banool; Gilbert, John. 29/5864—Banool East; Gilbert, John. 29/5866—Jace; Gilbert, John. 29/5868—Maralex; Gilbert, John.

- 29/5960—Pine Tree; Donovan, Robert James. 29/5972—Balmain; Gilbert, John. 29/5973—Winchester; Gilbert, John. 29/5974—Lady Shenton East; Spargos Exploration
- N.L.
- 29/5975—Timone; Lake View and Star Limited. 29/5976—Forrest Belle; Lake View and Star Limited.
- 29/5987-Menzies Consolidated South; Gould, Gilbert Alfred.
- 29/5988-Menzies Consolidated North; Gould, Gilbert Alfred.
- 29/5989—Menzies Consolidated; Gould, Albert Roy. 29/5990—Menzies Consolidated West; Gould, Albert
- Roy.

## Mineral Lease.

29/24-Goongarrie Lease; Higgs, Joseph Willard.

#### Ularring District.

#### Gold Mining Leases.

- 30/1274-Freida; Craig, Kevin Charles.
- 30/1325—Sting; Paganini, Arthur. 30/1326—Piano Rag; Paganini, Arthur; Knorreck, Gerry; Smith, William Alan; Gordon, Francis Raymond; Mazza, James Antonio.
- 30/1327—Entertainer; Paganini, Arthur; Knorreck, Gerry; Smith, William Alan; Gordon, Francis Raymond; Mazza, James Antonio.

- 30/1328—Oakley West; Spargos Exploration N.L. 30/1329—Oakley South; Spargos Exploration N.L. 30/1330—Oakley East; Spargos Exploration N.L. 30/1331—Oakley North; Spargos Exploration N.L. 30/1332—Callion Deeps; Gould, Robert John.

#### Yerilla District.

## Gold Mining Leases.

- 1213R—Big Wonder; Porphyry (1939) Gold Mine No Liability.
- 1226R—Million Dollar South; Porhpyry (1939) Gold Mine No Liability. 1227R—Million Dollar North; Porphyry (1939) Gold Mine No Liability.
- 1324R—United; Porphyry (1939) Gold Mine No Liability.
- 1325R-Midway; Porphyry (1939) Gold Mine No Liability.
- 1326R-Midway Extended; Porphyry (1939) Gold Mine No Liability.
- 1328R-Paragon; Porphyry (1939) Gold Mine No Liability.
- 1342R-Hope; Porphyry (1939) Gold Mine No Liability.
- 1343R-Silver; Porphyry (1939) Gold Mine No Liability.
- 31/1354-Senate North; Dalla-Costa, Melville Raymond.
- 31/1355—Senate; Dalla-Costa, Melville Raymond. 31/1356—Senate South; Dalla-Costa, Melville Raymond.
- 31/1362—Elpeby; Hart, William Leslie; Madalena, Peter; Nazzari, Louis.
- Thackwell, Raymond 31/1407—Watergate; Thackwell, Raymond Wil-liam; Piggott, Terence Eric; Wilson, Neil Clement; Piggott, Michael Andrew.
- 31/1425—Chateau Tanunda East; Porphyry (1939) Gold Mine No Liability. 31/1426—Midway East; Porphyry (1939) Gold
- (1939) Gold
- Mine No Liability. 31/1427—Midway South; Porhpyry (1939) Gold Mine No Liability. 31/1428—Great Bear; Porphyry (1939) Gold Mine
- No Liability.
- 31/1429—Porphyry Deeps; Porphyry (1939) Gold Mine No Liability.
  31/1430—Porphyry East; Porphyry (1939) Gold Mine No Liability.

31/1431—Porphyry West; Porphyry (1939) Gold Mine No Liability.
31/1432—Porphyry Central; Porphyry (1939) Gold

1707

- Mine No Liability. 31/1433—Red Cross; Porphyry (1939) Gold Mine
- No Liability. 31/1434—South Porphyry Porphyry
- Extended; (1939) Gold Mine No Liability.
- 31/1435-South Porphyry Consolidated; Porphyry (1939) Gold Mine No Liability. 31/1436—Million Dollar West; Porphyry (1939)
- Gold Mine No Liability. 31/1437—Southern Star; Porphyry (1939) Gold
- Mine No Liability
- 31/1438-Sinius; Porphyry (1939) Gold Mine No Liability.
- 31/1439-Acrux; Porphyry (1939) Gold Mine No Liability. 31/1440—Yarrigal; Porphyry (1939) Gold Mine No
- Liability.
- 31/1441—Yarrigal North; Porphyry (1939) Gold Mine No Liability. 31/1442—Chateau Tanunda North; Porphyry
- (1939) Gold Mine No Liability.
- 31/1443-Senate Junction; Dalla-Costa; Melville, Raymond.
- 31/1444-Senate Extended; Dalla-Costa; Melville, Raymond.
- 31/1446-Joseph's; Porphyry (1939) Gold Mine N.L.
- 31/1448-Porphyry; Porphyry (1939) Gold Mine Ñ.L.
- 31/1449—Lucky Hope; Carter, Robert Stephen. 31/1451—Porkies Find; Craig, Kevin Charles;
- Handley, Blair Thomas; Craig, Kenneth John.
- 31/1452-Porkies; Craig, Kevin Charles; Handley, Blair Thomas; Craig, Kenneth John.

# Niagara District.

# Gold Mining Leases.

- 40/954—Rosie Glow; Brown, Wynne Valerie. 40/974—New Gregory; Allan, Brian Robert. 40/976—Diamentina East; Spargo's Exploration N.L.
- 40/978—Onyx; Spargo's Exploration N.L. 40/980—Ameythyst; Pargo's Exploration N.L.

# NORTH EAST COOLGARDIE GOLDFIELD

# Kanowna District.

#### Gold Mining Leases.

- 1588X—Pick Handle; Leonard, Daisy Elvena. 1589X—Gimpie; Leonard, Daisy Elvena. 1590X—Shovel; Leonard, Daisy Elvena.

- 1594X—Binti Binti; Craig Kevin Charles; Molloy Lawrence John.
- 27/1599—Kalpini Main Lodge; Powell, William
- Dudley James. 27/1604—Golden Feather South; Forbes, John Dudley James.
  27/1604—Golden Feather South; Forbes, John Woolcott.
  27/1610—Main Reef; Thomas, Ralph Percy.
  27/1611—Bissenberger; Thomas, Ralph Percy.
  27/1612—Olive Campbell; Thomas, Ralph Percy.
  27/1613—Golden Cement; Thomas, Ralph Percy.
  27/1614—Weir; Thomas, Ralph Percy.
  27/1616—Daydawn; Thomas, Ralph Percy.
  27/1616—Daydawn; Thomas, Ralph Percy.
  27/1619—Larkins; Thomas, Ralph Percy.
  27/1631—Doyle; Thomas, Ralph Percy.
  27/1633—Australis; Thomas, Ralph Percy.
  27/1635—George; Thomas, Ralph Percy.
  27/1636—Melissa; Thomas, Ralph Percy.
  27/1636—M

- 27/1681-Bonnie Charlie; West, Frank Sutton.

- 27/1681—Bonnie Charlie; West, Frank Sutton.
  27/1682—Lilt; West, Frank Sutton.
  27/1685—Hancock; West, Frank Sutton.
  27/1686—Martin; West, Frank Sutton.
  27/1687—Newman; West, Frank Sutton.
  27/1688—Southerland; West, Frank Sutton.
  27/1688—Southerland; West, Frank Sutton.
- 27/1688—Southerland, West, Frank Sutton. 27/1689—Mcauliffe; West, Frank Sutton. 27/1690—Harper; West, Frank Sutton. 27/1691—Barber; West, Frank Sutton. 27/1692—Kangaroo Gully; Lithgow, Donald.

- 27/1693—Teeny; West, Frank Sutton. 27/1694—South Crown; West, Frank Sutton. 27/1695—Second Chance; West, Frank Sutton.

# Mineral Leases.

- 27/24—Roger; Thomas, Ralph Percy. 27/25—Julie; Thomas, Ralph Percy. 27/26—Christine Rae; Thomas, Ralph Percy. 27/27—Compton; Thomas, Ralph Percy. 27/28—Robinson; Thomas, Ralph Percy.

# Kurnalpi District.

#### Gold Mining Leases.

- 28/469—Edelweiss; Crane, Charles Reginald Russell; Idelson Robert Francis; Tite, Gwendoline Winifred Violet.
  28/470—Welshman; Crane, Charles Reginald Russell; Idelson Robert Francis; Tite, Winking Winking Winking Statement State
- Gwendoline Winifred Violet.
- 28/471—Spion Kop; Crane, Charles Reginald Rus-sell; Idelson Robert Francis; Tite, Gwendoline Winifred Violet.

- Gwendoline Winifred Violet. 28/472—Cooks Hill; Crane, Charles Reginald Rus-sell; Idelson Robert Francis; Tite, Gwendoline Winifred Violet. 28/473—Just in Time; Crane, Charles Reginald Russell; Idelson Robert Francis; Tite, Gwendoline Winifred Violet. 28/474—Alma; Crane, Charles Reginald Russell; Idelson Robert Francis; Tite, Gwendo-line Winifred Violet. 28/482—Pinnacles; Jones Mining N.L. 28/491—Return; Gray, Albert Ernest; Gray, Ernest Reginald.

# PEAK HILL GOLDFIELD.

#### Gold Mining Leases.

52/647—Dorter; Steel, Raymond Alan.

- 52/648-Livingstones Southeast; Chandilla Explor-
- ations & Investments Pty Ltd. ingstones South East Oversight; 52/649—Livingstones Chandilla Explorations & Investments
- Pty Ltd. 52/650-Livingstones South East Extended; Chandilla Explorations & Investments Pty
- Ltd. 52/651—Golden Dingo; Glass, Leo Samuel;
- Gardiner, Bryan. 52/652—Hill Top; Glass, Leo Samuel; Gardiner, Bryan.

#### PILBARA GOLDFIELD.

## Marble Bar District.

# Gold Mining Leases

- 927—Halleys Comet; Stubbs, Stuart Henry.

- 928—Sydney; Stubbs, Stuart Henry. 934—Stirling Castle; Stubbs, Stuart Henry. 1082—Edelweis; Stubbs, Stuart Henry. 1092—Halleys Comet North; Stubbs, Stuart
- Henry. 1119—Uranus; Stubbs, Stuart Henry.
- 1192—Talga Blink; Baran, Richard. 1219—Golden Birch; Bowlake Nickel & Gold
- Pty Ltd. –Golden Oak; Bowlake Nickel & Gold Pty 1220 -
- Ltd. 1221-Golden Ash; Bowlake Nickel & Gold Pty
- Ltd. 1222-Golden Karri; Bowlake Nickel & Gold Pty
- Ltd.

- 1225-Golden Spruce; Bowlake Nickel & Gold Pty Ltd. -Golden Pine; Bowlake Nickel & Gold Pty 1226-
- Ltd. 1227 -–Golden Palm; Bowlake Nickel & Gold Pty
- Ltd.
- -Golden Gum; Bowlake Nickel & Gold Pty 1228 -Ltd.
- 1229-Golden Maple; Bowlake Nickel & Gold Pty Ltd.
- -Golden Willow; Bowlake Nickel & Gold 1230-Pty Ltd.
- 1231 Golden Banksia; Bowlake Nickel & Gold Pty. Ltd. -Golden Wattle; Bowlake Nickel & Gold
- 1232 -Pty. Ltd.
- 1254 1257 -
- -Normay; Ironclad Hotel Pty. Ltd. -Golden Forest; Watts, Griffis & McQuat (Australia) Pty. Ltd.
- 1258—Golden Tree; Watts, G (Australia) Pty. Ltd. Watts, Griffis & McQuat
- 1259—Golden Wood; Watts, Griffis & McQuat (Australia) Pty. Ltd. Watts, Griffis & McQuat
- 1260—Golden Glade; Watts, ( (Australia) Pty. Ltd. 1261-Golden Glen;
- den Glen; Watts, Griffis & McQuat (Australia) Pty. Ltd.
- 1262—Golden Valley; Watts, Griffis & McQuat (Australia) Pty. Ltd.
- den Hill; Watts, Griffis & McQuat (Australia) Pty. Ltd. 1263—Golden Hill;
- 1264 --Golden Copse; Watts, Griffis & McQuat (Australia) Pty. Ltd.
- 1265—Golden Creek; Watts, Griffis & McQuat (Australia) Pty. Ltd. 1266—Golden Stream; Watts, Griffis & McQuat

- 1266—Golden Stream; Watts, Griffis & McQuat (Australia) Pty. Ltd.
  1267—Golden River; Watts, Griffis & McQuat (Australia) Pty. Ltd.
  1268—Golden Rill; Watts, Griffis & McQuat (Australia) Pty. Ltd.
  1269—Golden Pool; Watts, Griffis & McQuat (Australia) Pty. Ltd.
  1270—Golden Lake; Watts, Griffis & McQuat (Australia) Pty. Ltd.
  1271—Golden Dell; Watts, Griffis & McQuat (Australia) Pty. Ltd.
  1271—Golden Dell; Watts, Griffis & McQuat (Australia) Pty. Ltd.
  1272—Golden Mount; Watts, Griffis & McQuat
- 1272—Golden Mount; Watts, Griffis & McQuat (Australia) Pty. Ltd.
- 1273—Golden Saddle; Watts, Griffis & McQuat (Australia) Pty. Ltd. 1274—Golden Spur; Watts, Griffis & McQuat (Australia) Pty. Ltd.
- 1275-Golden Tor; Watts, Griffis & McQuat (Australia) Pty. Ltd.
- 1276—Golden Butte; Watts, Griffis & McQuat (Australia) Pty. Ltd.
- 1277-New Copenhagen; Selective Drillers Pty. Ltd.
- Ltd. 1279—Golden Mimosa; Watts, Griffis & McQuat (Australia) Pty. Ltd. 1288—Golden Venus; Watts, Griffis & McQuat (Australia) Pty. Ltd. 1289—Golden Saturn; Watts, Griffis & McQuat (Australia) Pty. Ltd. 1290—Golden Star; Watts, Griffis & McQuat (Australia) Pty. Ltd.
- (Australia) Pty. Ltd.
  1290—Golden Star; Watts, Griffis & McQuat (Australia) Pty. Ltd.
  1291—Golden Pluto; Watts, Griffis & McQuat (Australia) Pty. Ltd.
- 1292—Golden Mars; Watts, Griffis & McQuat (Australia) Pty. Ltd. 1293—Golden Neptune; Watts, Griffis & Mc-Quat (Australia) Pty. Ltd.
- 1296-Sun; Stubbs, Stuart Henry.
- 1298-Halleys Comet North East; Stubbs, Stuart
- Henry. 1301-Golden Hind; Bowlake Gold Mines Pty. Ltd.
- 45/1312—Comet East; Stubbs, Stuart Henry. 45/1314—Fortune Goose; Robinson, William Andrew.

- 45/1319—Quasar; Stubbs, Stuart Henry. 45/1320—Solar; Stubbs, Stuart Henry. 45/1327—Lalla Rookh; Seigne, Shirley Catherine.
- 45/1328-Lalla Rookh North; Seigne, Shirley Catherine
- 45/1331-General; Griffiths, James Francis.

- 45/1333-White Angel; Griffiths, James Francis.
- 45/1334-Levers Hill; Lever, Leonard William. 45/1338—Stirling Gold Mine; Stubbs, Maurice
- Trevor.
- 45/1339-Camel Pack; Coppin, Langtree Erick Christopher.

- 45/1340—Helen Jean; Welsh, Helen Jean. 45/1341—Golden Astec; Welsh, Frank Henry. 45/1343—Catawalleun; Welsh, Frank Henry. 45/1345—Coongan Star; Robinson, William Andrew.
- 45/1450—Betty Boo; Powell, May Isabella. 45/1453—Conglomerate; Tambourah Minerals Pty. Ltd.
- 45/1458-Kangaroo; Webb, Harry; Ruberto, Grennard; Dann, Molly.
- 45/1462-Evro; Barclay, Ross Warwick.
- 45/1465-North Star Reef; Dorph-Petersen, Charles Viggo; Gilbert, Alan Henry; Smith, William Allan
- 45/1470-Dawn; McNab, Sandy.
- 45/1472-Big Schist North; Lever, Leonard William.
- 45/1473—Big Schist, Lever, Leonard William. 45/1475—Breens; Johnston, John Albert.
- 45/1475—Breens; Johnston, John Albert.
  45/1478—Repeater; McKinnon, William Michael; Carter, William; Langoulant, Donald.
  45/1479—Balance; Carter, William; Langoulant, Donald; McKinnon, William Michael.
  45/1480—Puzzler; McKinnan, William Michael; Carter, William; Laugoulant, Donald.
  45/1481—Valley; McKinnon, William Michael; Carter, William; Laugoulant, Donald.
  45/1482—Tassy Queen; McKinnon, William Michael; ael; Carter, William; Langoulant, Donald.

- Donald.
- 45/1483—Tassy South; McKinnon, William Mich-ael; Carter, William; Langoulant, Carter, Donald.
- 45/1484—Bills Hill; McKinnon, William Michael; Carter, William; Laugoulant, Donald.
  45/1485—Bills Hill South; McKinnon, William Michael; Carter, William; Laugoulant,
- Donald. 45/1486-Bills Hill East; McKinnon, William Michael: Carter, William; Langoulant, Donald.
- 45/1487—Charger; Dorph-Petersen, Charles Viggo. 45/1489—Big Bertha; Tambourah Minerals Pty. Ltd.
- 45/1495—Derschow; Stubbs, Maurice Trevor. 45/1496—Maxina; Barclay, Ross Warwick; Griffiths, James Francis.
- 45/1498-Sterling South; Stubbs, Maurice Trevor.
- 45/1499—East McKinnons; Amber Gold Ltd. 45/1500—Princess May; Meekatharra Minerals N.L.
- 45/1501-Prince Charlie; Meekatharra Minerals NT.
- 45/1502-McKinnons North; Amber Gold Ltd.

## Mineral Leases.

45/515—Desert Rose; O'Meara, Denis William; Moriarty, Murray Edward; Pender, David.

Tailings Leases.

- 2—High Jinks; Gilbert, Alan Henry. 10—Edwards Tailings; Gilbert, Alan Henry.
- - Machinery Leases.

-Valruss; Gilbert, Alan Henry.

7—Daves Tin; Gilbert, Alan Henry.

# Nullagine District.

## Gold Mining Leases.

- 231L—Blue Spec; Metramar Minerals Ltd.; Mulga Mines Pty. Ltd. 331L—Ard Patrick; Nicholson, Erbon Percy.

- 351L—Ard Patrick; Micholson, Erbon Percy.
  356L—Borehole; Carter, Frederick Ernest; Brady, Henry Baker; Robinson, Henry Alan; Kitson, Henry Maxwell.
  357L—Lirpa; Carter, Frederick Ernest; Brady, Henry Baker; Robinson, Henry Alan, Kitson, Henry Maxwell.

358L-April; Carter, Frederick Ernest; Brady, Henry Baker; Robinson, Henry Alan; Kitson, Henry Maxwell.

1709

- 362L—Alba; Collins, Trevor Robert. 363L—Alice; Tassone, Guido. 46/373—Alba Extended; Collins, Trevor Robert.
- 46/377—Annie; Loneskie, Elizabeth Wilson. 46/401—Lucky Star; Missler, Wolfgang Gustav
- Ernst. 46/402—Windalia; Blackwell, Harry Victor; New-
- ton; John Frederick George.

## PHILLIPS RIVER GOLDFIELD.

#### Gold Mining Leases.

74/281-The Groper Again; McCall, Robin Ann.

# WEST PILBARA GOLDFIELD.

## Gold Mining Leases.

- 47/362-Pilgrims Rest; O'Meara, Denis William;
- Leslie, Robert Keith. 47/363—Pilgrims Progress; O'Meara, Denis Wil-liam; Leslie, Robert Keith.
- 47/364--Doms Gold; O'Meara, Denis William.
- 27/365—Mitchells Gold; O'Meara, Denis William.

- 27/366—Woomerina East; Stansfield, Peter Bern-ard, Garrod, George Robert.
  47/367—Woomerina; Stansfield, Peter Bernard; Garrod, George Robert.

## YALGOO GOLDFIELD.

#### Gold Mining Leases.

- 1242—Carnation; Taylor, Alfred Ernest.
  1257—Carnation North; Taylor, Alfred Ernest.
  1267—The Shamrock; Seivwright, Kevin Charles.
  59/1285—Austin Martha; Grose, Albert Franklyn.
  59/1286—Northern Queen; Grose, Albert Franklyn.
  59/1316—Ark Extended; Taylor, Harold; Morgan, Rodney Phillip; Clague, John; Dale, John Edward; Wise Nominees Pty Ltd; Hobday Nominees Pty Ltd; Terj
- John Edward; Wise Nominees Pty Ltd; Hobday Nominees Pty Ltd; Reid, Ter-rence Daniel; Donjon Nominees Pty Ltd; King, Peter; Walker, Brian; Hen-nessy, Patrick. 59/1327—Cashens; Chandilla Explorations and Investments Pty Ltd. 59/1329—Christmas; Fogarty, Patrick Daniel; Fog-arty, Rosemary Ann. 59/1333—The Sands: Taylor, Alfred Fraget

- arty, Rosemary Ann. 59/1333—The Sands; Taylor, Alfred Ernest. 59/1335—Aster; Wise Nominees Pty Ltd. 59/1336—Aster North; Wise Nominees Pty Ltd. 59/1337—Threybit; Wise Nominees Pty Ltd. 59/1338—Noah; Wise Nominees Pty Ltd. 59/1339—Adeline; Wise Nominees Pty Ltd. 59/1342—Resurection; Skinner, Alfred Graham. 59/1343—Wandering Star; Black, Gavin Frame. 59/1343—Wandering Star; Black, Gavin Frame. 59/1345—Old Emerald; Nevill, John Lawrence. 59/1356—Scorpio; Pedri, Robert. 59/1357—Ark Gold Mines; Wise Nominees Pty Ltd; Hennessy, Patrick. Hennessy, Patrick. 59/1360—Big Bull; Andrews, Malcolm Keith. 59/1361—Loverabull; Andrews, Malcolm Keith. 59/1362—Wywurri; Taylor, Harold; Hennessy,
- 59/1362—Wywurri; Taylor, Ha Patrick Christopher.
- 59/1363—Heliodor; Kings, Brian Tamplin; Black, Gavin Frame.

#### YILGARN GOLDFIELD.

#### Gold Mining Leases.

Nazzari Louis.

No Liability.

3875—Victoria; Hart, William Leslie; Nazzari Louis. 4268-Victoria South; Hart, William Leslie;

4444—Try Again; White, Joseph William; White, Ronald William. 4492—South Firness; Stockholm Mining Explor-

ation No Liability. 4499—Bohemia; Stockholm Mining Exploration

1710

- 4508—Buffalo; Mackie, John Alexander. 4512—Constance Una; Mellet, Kenneth James. 4522—Brindisi; Laporte Australia Limited. 4524—Sydney; Curtinores Pty Limited. 4525—Clifton; Curtinores Pty Limited.

- 4526—Barry; Curtinores Pty Limited. 4534—Constance Una West; Mellet, Kenneth James.
- 4536—Julia; Mellet, Kenneth James. 4544PP—Sunshine South; Hill 50 Gold Mine No
- Liability. 4545PP—Sunshine; Hill 50 Gold Mine No Liability. 4546PP—May; Hill 50 Gold Mine No Liability.
- 4547PP--Cricket; Hill 50 Gold Mine No Liability.
- 4548PP-Edwards Reward; Hill 50 Gold Mine No
- Liability.
- 4549PP-Edwards Reward East; Hill 50 Gold Mine No Liability.
- 4550PP-Edwards Reward North; Hill 50 Gold Mine No Liability.
- 4551PP-Sunshine North; Hill 50 Gold Mine No Liability.
  - 4570-Banker; Cartwright, Robert Gregory.
  - 4574-White Horseshoe; Carnicelli, Eric Bernard.

  - 4586—Black Cat; Cartwright, Robert Gregory. 4590—Koomarlin; White, Ronald William. 4617—Stevens Patch; Morris, Walter John. 4621—The Dollar; Watts, Stanley George Hornsby; Watts, Frankland John Hornsby.
  - 4636-Blue Hill; Cartwright, Robert Gregory. 4641-Never Never; Kelly, James Henry; Piper,
  - Keith Howard.

  - 4648—Carolyn May; White, Ronald William. 4652—Leviathan; Kelly, James Henry. 4691—Beverley; Curtinores Pty Ltd. 4692—Barbara; Curtinores Pty Ltd. 4694—Scorpio; White, Ronald William; Tame, Horbert Alan
  - Herbert Alan. 4698—Mountain Queen; Meharry, John Scott.
  - 4703-Westonia Near North East; Read, John Edmund; Read, Brian John; Tremlett,
  - Colin Arthur; Neil, Leslie Robert. 4704—Westonia Far North East; Read, John Edmund; Read, Brian John; Trem-lett, Colin Arthur; Neil, Leslie Robert.
  - 4705—Westonia Near East; Read, John Ed-mund; Read, Brian John; Tremlett, Colin Arthur; Neil, Leslie Robert.
  - Colin Arthur; Neil, Leslie Robert. 4706—Westonia Far East; Read, John Edmund; Read, Brian John; Tremlett, Colin Arthur; Neil, Leslie Robert. 4716—Fortuna; Wright, Ronald William; Hard-ingham, Christopher Lawrence. 4717—Centepede; Burnside, William Spratt. 4719—Golden Rodd; Hoad, Edward Brian. 4726—Evanston Central: Baker Norman Boy

  - 4726-Evanston Central; Baker, Norman Roy.
  - 4735-Barrier Gold; Boyce, Ronald.
  - 4737-Maverick; Metals Exploration Limited.
  - 4738-Niggler; Metals Exploration Limited.
  - 4739-Bonanza; Metals Exploration Limited.
  - 4740-Yukon; Metals Exploration Limited.
  - 4741-Bendigo; Metals Exploration Limited.
  - 4742-Ballarat; Metals Exploration Limited.
  - 4743—Westonia Central; Read, John Edmund; Neil, Leslie Robert; Read, Brian John.

  - 4744—Pius Sheila; Read, John Edmund; Neil, Leslie Robert; Read, Brian John.
    4745—Westonia Far North West; Read, John Edmund; Neil, Leslie Robert; Read, Brian John.
  - 4746-Mars Find; Hake Terence.

  - 4750—Mars Find, Hake Ference. 4750—Battler; Lewis, Richard John. 4752—Holywell; Hake, Marilyn Joyce. 4757—Evanston; Gould, Albert Roy. 4759—Beauty; Dawes, John Albert; Dawes, Hazel Dawne.
  - 4760—Bonzer; Dawes, John Albert; Dawes, Hazel Dawne.
  - 4761—Betty; Dawes, John Albert; Dawes, Hazel Dawne.

  - 4763—Treasury; Fowler, Robert. 4768—Maud Deeps; Darling, Patrick Joseph.
  - 4769—Triple K; Smith, Ian Gerard; Smith,
  - Faye Enid.
  - 4799-Third Time; Wright, Lawrence Barton.

- 4800—Junelarellen; Carn, Gary Arthur,
- 4802—Dorothy Leslie; Dickhart, William Edward. 4808-
- Frankland, John -Blue Dog; Watts, Hornby; Watts, Hornby.
- 4811-Buffalo East; Mackie, Oliver Goldsmith.

#### Residential Leases.

- 2-Capstan; Pringle, Thomas Milne.
- Miners Homestead Leases. 130—Mazzina; Watts, Stanley George Hornby.

- 134—Charlesville; Simmonds, David Lloyd. 135—Narratella; Simmonds, Kathleen Rose. 148—Waggon Wheels; Smith, Cecely May.

#### SOUTH WEST MINERAL FIELD.

#### Coal Mining Leases.

- 6H—Charlie Brown; Thiess Bros. Pty. Limited. 7H—Snoopy; Thiess Bros. Pty. Limited. 8H—Glendowie; Thiess Bros. Pty. Limited.

- 9H—Wilga; Thiess Bros. Pty. Limited. 0H—Wendy's Reward; Thiess Bros Pty. Lim-10Hited.

- 11H—Camara; Thiess Bros. Pty. Limited. 12H—Brown Valiant; Thiess Bros. Pty. Limited. 13H—Phils Find; Thiess Bros. Pty. Limited.
- 14H—Balingup; Thiess Bros. Pty. Limited. 15H—Bob's Find; Thiess Bros. Pty. Limited.

- 16H—John's Reward; Thiess Bros. Pty. Limited. 17H—Jetta's Reward; Thiess Bros. Pty. Limited. 18H—Dave's Revenge; Thiess Bros. Pty. Lim-

ited.

- 70/94—Sweet Corn; Burns, Alan Robert. 70/95—Sweet Potato; Burns, Alan Robert. 70/1424—Fred; Cladium Mining Pty. Ltd.

# MINING ACT, 1904.

#### (Regulation 180.)

Warden's Office, Coolgardie, 31st March, 1977.

TAKE notice that it is the intention of the Warden of the Goldfield or Mineral Field mentioned hereunder, on the date mentioned, to issue out of the Warden's Court an order authorising the cancellation of registration of the undermentioned Mining Tenements in accordance with Regulation 180 of the Mining Act, 1904. An order may issue in the absence of the registered holder, but should he desire to object to such order he must, before the date mentioned, lodge at the Warden's Office an objection containing the grounds of such objec-tion order is the date mentioned the West tion, and, on the date mentioned, the Warden will proceed to hear and determine the same, in accordance with the evidence then submitted.

> A. E. CLARK, Warden,

To be heard at the Warden's Court, Coolgardie, on Wednesday, the 15th day of June, 1977.

No.; Name of Registered Holder; Address; Reason for Cancellation.

# COOLGARDIE GOLDFIELD. Coolgardie District.

Mineral Claims

Right.

Miners Right.

Miners Right.

36-Horan Terence James; P.O. Box 11, Norse-

828-Foster, Hugh Charles; 81 Robert Street,

man; non-payment of rent and no Miners

Norseman; non-payment of rent and no

Norseman; non-payment of rent and no

Denison, Joseph Lionel; 116 Robert Street,

Avery, Herbert Errol; P.O. Box 1, Norseman; non-payment of rent and no Miners Right.

- 1012—International Nickel Australia Limited; 1205 Hay Street, West Perth; non-payment of rent.
- 1015-International Nickel Australia Limited; 1205 Hay Street, West Perth; non-payment of rent.
- 1019-International Nickel Australia Limited; 1205 Hay Street, West Perth; non-payment of rent.
- 1022-International Nickel Australia Limited; 1205 Hay Street, West Perth; non-payment of rent.
- 1025-International Nickel Australia Limited; 1205 Hay Street, West Perth; non-payment of rent
- 1028—International Nickel Australia Limited; 1205 Hay Street, West Perth; non-payment of rent.
- 1031-International Nickel Australia Limited; 1205 Hay Street, West Perth; non-payment of rent.
- 1388-Synnot, Reginald Boswell; P.O. Box 34; nonpayment of rent.
- 1389—Lister, Anthony George; Widgiemooltha; non-payment of rent and no Miners Right.
- 15/4189-Tandragee Pty Ltd; 3-5 Howard Street, Perth; non-payment of rent.
- 4446 -Leeks, John William Robert; 70 Lewis Street, Kalgoorlie; non-payment of rent.
- 4447—Leeks, John William Robert; 70 Lewis Street, Kalgoorlie; non-payment of rent. 4448—Mining Corporation Exploration N.L.; 6
- Outram Street, West Perth; non-payment of rent.
- 4449—Mining Corporation Exploration N.L.; 6 Outram Street, West Perth; non-payment of rent.
- 4450-Mining Corporation Exploration N.L.; 6 Outram Street, West Perth; non-payment of rent.
- 4451—Hampton Areas Australia Pty Ltd; 93 Egan Street, Kalgoorlie; non-payment of rent.
- 4452—Hampton Areas Australia Pty Ltd; 93 Egan
- 4452—Hampton Areas Australia Foy Low, of Low Street, Kalgoorlie; non-payment of rent. 4453—Geddes, Andre Christopher Borle; 75 Kil-larney Street, Kalgoorlie; non-payment of rent.
- Corporation Exploration N.L.; 4454—Mining 6 Outram Street, West Perth; non-payment of rent.
- 4455—Mining Corporation Exploration N.L.; 6 Outram Street, West Perth; non-payment of rent.
- 4457-Mining Corporation Exploration N.L.; 6 Outram Street, West Perth; non-payment of rent.
- 4458-Mining Corporation Exploration N.L.; 6 Outram Street, West Perth; non-payment of rent.
- 4460-Mining Corporation Exploration N.L.; 6 Outram Street, West Perth; non-payment of rent.
- 4461—Mining Corporation Exploration N.L.; Outram Street, West Perth; non-payment of rent.
- 4462-Mining Corporation Exploration N.L.; 6 Outram Street, West Perth; non-payment of rent.
- 4463—Mining Corporation Exploration N.L.; 6 Outram Street, West Perth; non-payment of rent.
- 4464-Mining Corporation Exploration N.L. 6 Outram Street, West Perth; non-payment of rent.
- 4465—Mining Corporation Exploration N.L.; 6 Outram Street, West Perth; non-payment of rent.
- 4466—Mining Corporation Exploration N.L.; 6 Outram Street, West Perth; non-payment of rent.
- 4467-Mining Corporation Exploration N.L.: 6 Outram Street, West Perth; non-payment of rent.
- 4474—Smith, Frederick Robert; 177 McDonald Street, Kalgoorlie; non-payment of rent.

- 4475-Smith, Frederick Robert; 177 McDonald Street, Kalgoorlie; non-payment of rent.
- 4481--Metals Exploration Ltd; Box 21 Coolgardie; non-payment of rent.
- Hom-payment of rent.
  4482—United Petroleum Reserves N.L.; 94 Canterbury Road, Middle Park, Victoria; non-payment of rent.
  4483—United Petroleum Reserves N.L.; 94 Canterbury Road, Middle Park, Victoria; non-payment of rent.
  4404 Europetric Lide Desci Conterbury Road, State Petroleum Reserves N.L.; 94 Canterbury Road, Middle Park, Victoria; non-payment of rent.
- 4484-Metals Exploration Ltd; Box 21, Coolgardie; non-payment of rent.
- 4485-Metals Exploration Ltd; Box 21 Coolgardie; non-payment of rent.
- 4486-Metals Exploration Ltd; Box 21, Coolgardie; non-payment of rent.
- 4487-Metals Exploration Ltd; Box 21, Coolgardie; non-payment of rent.
- 4488-Metals Exploration Ltd; Box 21 Coolgardie; non-payment of rent.
- 4489—Boucher, Harold; 47 Bayley Street, Cool-gardie; non-payment of rent.
- 4490—Boucher, Harold; 47 Bayley Street, Cool-gardie; non-payment of rent.
  4491—Jones, Mining N.L.; 39 Porter Street, Kal-
- goorlie; non-payment of rent.
- 4492-Jones, Mining N.L.; 39 Porter Street, Kalgoorlie; non-payment of rent.

# Residence Areas.

- 520-Gray, James Ashley; Box 32, Kambalda; no Miners Right.
- 522-Turle, Eileen Isabel; Spargoville, W.A.; no Miners Right.
- 524—Gelmi, Victor John; 48 New Clayton Street, Kambalda; no Miners Right.
- 15/525—Cooper; 26 New Comption Street, Kam-balda; no Miners Right.

# Garden Areas.

- 93-Gray, James Ashley; Box 32, Kambalda; no
- Miners Right, non-payment of rent. 96—Urlich, Milenko; Higginsville, W.A.; nonpayment of rent and no Miners Right.
- Machinery Area. 106—Paris Gold Mines Pty Ltd; Box 7195 Cloisters Square, Perth; non-payment of rent.

#### Water Rights.

- 579—Paris Gold Mines Pty Ltd; Box 7195, Cloisters Square, Perth; non-payment of rent.
- 580—Paris Gold Mines Pty Ltd; Box 7195, Cloisters Square, Perth; non-payment of rent.
- Robert Ernest; Widgiemooltha, 581—Murray, W.A.; non-payment of rent and no Miners Right.
- 582—Paris Gold Mines Pty Ltd; Box 7195, Cloisters Square, Perth; non-payment of rent.
- 586-Roebourne Exploration and Mining Ltd; Desborough House, West Perth; non-payment of rent and no Miners Right.
- 587-Metals Exuloration Ltd, Freeport of Australia Inc; Box 21, Coolgardie; non-payment of rent.
- 588-Metals Exploration Ltd, Freeport of Australia Inc; Box 21, Coolgardie; non-payment of rent.

## Quarrying Areas.

- 15-Paul, James Denis; Bali Station, via Coolgardie; non-payment of rent.
- 17-Paul, James Denis; Bali Station, via Coolgardie; non-payment of rent.
- 22-Paul, James Denis; Bali Station, via Coolgardie; non-payment of rent.
- 27—Paul, James Denis; Bali Station, Coolgardie; non-payment of rent.
  15/33—Paul, James Denis; Bali Station, Cool-gardie; non-payment of rent.
  24 Denis Denis; Bali Station, Coolgardie;
- 34—Paul, James Denis; Bali Station, Coolgardie; non-payment of rent.

- 35-Boulder Modular Masonery Co. Pty Ltd; Box 126, Boulder; non-payment of rent and no Miners Right.
- 36-Boulder Modular Masonery Co. Pty Ltd; Box 126, Boulder; non-payment of rent and no Miners Right.

## Prospecting Areas.

- 15/8725-Harrington, Kenneth Martin; 47 Fourth
- Avenue, Safety Bay; no Miners Right. -Gianni, Edward Alfred; Bayley Street, Cool-8765
- gardie; no Miners Right.
  8752—McGee, Alan; 24 Blackbutt Street, Kambalda; no Miners Right.
  8766—Liddelow, Denis; 56 Harvey Street, Victoria
- Park; no Miners Right. 8767—Thomas, Maria; 82 Dugan Street, Kalgoorlie;
- no Miners Right. 8774—Wall, Douglas James; 7 Kanowna Road, Kal-
- 8774—waii, Dougias Jaines, J. Kallowna Road, Rai-goorlie; no Miners Right.
  8779—Marshall, Francis Henry; 13 Woodward Street, Coolgardie; no Miners Right.
  8781—Zadow, William; 25 Sylvester Street, Cool-13 Woodward
- gardie; no Miners Right.
- -Witt, Leonard James; Box 157, Kalgoorlie; no Miners Right. 8784-
- 8786-Hart, Alfred; 10E Dart Street, Boulder; no Miners Right.
- 8787-Rupe, Alexander Dale; c/- Nepan Mine; no Miners Right.
- 8788—Sproxton, Colin Frankland; 47 Hester Street, Busselton; no Miners Right.

## Kunanalling District.

#### Mineral Claims.

- 1408-Samantha Mines Pty Ltd; 973 Wellington Street, Perth; non-payment of rent.
  - Amax Iron Ore Corporation; 200 St. George's
- Terrace, Perth; non-payment of rent.
   1409—Samantha Mines Pty Ltd; 973 Wellington Street, Perth; non-payment of rent.
   Amax Iron Ore Corporation; 200 St. George's
- Terrace, Perth; non-payment of rent.
   1410—Samantha Mines Pty Ltd; 973 Wellington Street, Perth; non-payment of rent.
   Amax Iron Ore Corporation; 200 St. George's Terrace Destrict on the state of the st
- Terrace, Perth; non-payment of rent. 1411—Samantha Mines Pty Ltd; 973 Wellington Street, Perth; non-payment of rent. Amax Iron Ore Corporation; 200 St. George's
- Terrace, Perth; non-payment of rent. 1412—Samantha Mines Pty Ltd; 973 Wellington
  - Street, Perth; non-payment of rent. Amax Iron Ore Corporation; 200 St. George's
- Terrace, Perth; non-payment of rent.
   1413—Samantha Mines Pty Ltd; 973 Wellington Street, Perth; non-payment of rent.
   Amax Iron Ore Corporation; 200 St. George's
- Terrace, Perth; non-payment of rent.
   1414—Samantha Mines Pty Ltd; 973 Wellington Street, Perth; non-payment of rent.
   Amax Iron Ore Corporation; 200 St. George's
- Terrace, Perth; non-payment of rent.
- 1415—Samantha Mines Pty Ltd; 973 Wellington Street, Perth; non-payment of rent. Amax Iron Ore Corporation; 200 St. George's
- Terrace, Perth; non-payment of rent. 1416—Samantha Mines Pty Ltd; 973 Wellington
- Street, Perth; non-payment of rent. Amax Iron Ore Corporation; 200 St. George's Terrace, Perth; non-payment of rent.
- 1421—Amax Iron Ore Corporation; 200 St. George's Terrace, Perth; non-payment of rent.
   1422—Amax Iron Ore Corporation; 200 St. George's Terrace, Perth; non-payment of rent.
- 1423—Amax Iron Ore Corporation; 200 St. George's Terrace, Perth; non-payment of rent. 1424—Amax Iron Ore Corporation; 200 St. George's Terrace, Perth; non-payment of rent.
- 1425-Amax Iron Ore Corporation; 200 St. George's Terrace, Perth; non-payment of rent.
- 1426-Amax Iron Ore Corporation; 200 St. George's Terrace, Perth: non-payment of rent.

## Water Rights.

59S-Mt. Burgess Pty Ltd; Box L904, Perth; nonpayment of rent and no Miners Right.

- 60S-Mt. Burgess Pty Ltd; Box L904, Perth; non-
- payment of rent and no Miners Right. 16/84—Smith, Frederick Robert; 117 McDonald Street, Kalgoorlie; non-payment of rent.

# MINING ACT, 1904. (Regulation 180.)

# Warden's Office,

Northampton, 21st March 1977. TAKE notice that it is the intention of the Warden of the Goldfield or Mineral Field mentioned hereunder, on the date mentioned, to issue out of the Warden's Court an order authorising the cancellation of registration of the undermentioned Mining Tenements in accordance with Regulation 180 of the Mining Act, 1904. An order may issue in the absence of the registered holder, but should he desire to object to such order he must, before the date mentioned, lodge at the Warden's Office an objection containing the grounds of such objection, and on the date mentioned the Warden will proand, on the date mentioned, the Warden will proceed to hear and determine the same, in accordance with the evidence, then submitted.

> K. PHILP, Warden.

To be heard at the Warden's Court, Northampton, on Monday the 20th day of June, 1977.

No; Name of Registered Holder; Address; Reason for Cancellation.

#### NORTHAMPTON MINERAL FIELD.

## Mineral Claims.

- 40-Cossar, Alan David; c/- Robinson Cox & Co; 20 Howard Street, Perth; non-payment of rent.
- -Cossar, Alan David; c/- Robinson Cox & C; 20 Howard Street, Perth; non-payment of rent.
- 45-Australian Consolidated Minerals Ltd; 16 St. George's Terrace, Perth; non-payment of
- rent. 57—Samin Limited; 33 King William Street, Adelaide; non-payment of rent. —Samin Limited; 33 King William Street,
- 58-Adelaide; non-payment of rent. -Samin Limited; 33 King William
- Street. 59-Adelaide; non-payment of rent. -Samin Limited; 33 King Willia
- William Street, Adelaide; non-payment of rent.
- -Samin Limited; 33 King William Street, Adelaide; non-payment of rent.
- 62-Samin Limited; 33 King William Street,
- Adelaide; non-payment of rent. 63—Samin Limited; 33 King William Street,
- Adelaide; non-payment of rent. –Samin Limited; 33 King William Street,
- Adelaide; non-payment of rent. 71—Samin Limited; 33 King William Street, Adelaide; non-payment of rent. 72—Samin Limited; 33 King William Street,
- 12—Samm Limited; 33 King William Street, Adelaide; non-payment of rent.
  90—Samin Limited; 33 King William Street, Adelaide; non-payment of rent.
  91—Samin Limited; 33 King William Street, Adelaide; non-payment of rent.
  92—Samin Limited; 33 King William Street, Adelaide; non-payment of rent.
  93—Samin Limited; 33 King William Street, Adelaide; non-payment of rent.

- Adelaide; non-payment of rent. 94—Samin Limited; 33 King William Street.
- Adelaide; non-payment of rent. 95—Samin Limited; 33 King Willia William Street. Adelaide; non-payment of rent.

96-Samin Limited; 33 King William Street, Adelaide; non-payment of rent.

97—Samin Limited; 33 King William Street.

Adelaide; non-payment of rent. min Limited; 33 King William 99—Samin Limited; 33 King Street,

- Adelaide; non-payment of rent. 100—Samin Limited; 33 King William William Street, Adelaide; non-payment of rent.
- 104—Barnden, Thomas Henry; Post Office, North-ampton; non-payment of rent.

Glass, Stanley Richard; Post Office, North-

- ampton; non-payment of rent. 105—Nickel Mines Limited; 2 Railway Parade, Burwood, Victoria; non-payment of rent.
- 156-Barndon, Norman Vaughan; 55 Mark Street, Geraldton; non-payment of rent.
- Shields, Norman Stewart; 55 Mark Street, Geraldton; non-payment of rent.
- 157-Barndon, Norman Vaughan; 55 Mark, Street, Geraldton; non-payment of rent. Shields, Norman Stewart; 55 Mark Street,
  - Geraldton; non-payment of rent.
- 158—Barndon, Norman Vaughan; 55 Mark Street, Geraldton; non-payment of rent. Shields, Norman Stewart; 55 Mark Street,
- Geraldton; non-payment of rent. 159-Barndon, Norman Vaughan; 55 Mark Street,
- Geraldton; non-payment of rent. Shields, Norman Stewart; 55 Mark Street, Geraldton; non-payment of rent.
- 230-Barnden, Stanley Richard; Post Office, Northampton; non-payment of rent. Radalj; Kevin John; Post Office Northampton; non-payment of rent.
- 331-Barndon, Norman Vaughan; 55 Mark Street, Geraldton; non-payment of rent.
- 332—Barndon, Norman Vaughan; 55 Mark Street, Geraldton; non-payment of rent. Rogers, John Robert; 55 Mark Street, Gerald-ton; non-payment of rent.
- 333-Barndon, Norman Vaughan; 55 Mark Street, Geraldton; non-payment of rent. Rogers, John Robert; 55 Mark Street, Gerald
  - ton; non-payment of rent.

- 334-Barndon, Norman Vaughan; 55 Mark Street, Geraldton; non-payment of rent. Rogers, John Robert; 55 Mark Street, Geraldton; non-payment of rent.
- 335-Barndon, Norman Vaughan; 55 Mark Street, Geraldton; non-payment of rent. Rogers, John Robert; 55 Mark Street, Gerald-
- ton; non-payment of rent. 339—Barndon, Norman Vaughan; 55 Mark Street, Geraldton; non-payment of rent.
  365—Nickel Mines Limited; 38 Boundary Street, Kalgoorlie; non-payment of rent.
- 366—Nickel Mines Limited; 38 Boundary Street, Kalgoorlie; non-payment of rent.
- 367—Nickel Mines Limited; 38 Boundary Street, Kalgoorlie; non-payment of rent.
- 368—Nickel Mines Limited; 38 Boundary Street, Kalgoorlie; non-payment of rent.
- 447-Barndon, Norman Vaughan; 55 Mark Street, Geraldton; non-payment of rent.
- Gould, Quinton James; 55 Mark Street, Geraldton; non-payment of rent. 448—Barndon, Norman Vaughan; 55 Mark Street, Geraldton; non-payment of rent.
- Gould, Quinton James; 55 Mark Street, Geraldton; non-payment of rent. 454—Barndon, Norman Vaughan; 55 Mark Street,
  - Geraldton; non-payment of rent. Jupp, Alfred Joseph; Post Office, Nabawa;
  - non-payment of rent. Belotti, Enrico; 55 Mark Street, Geraldton;
- anon-payment of rent.
  455—Heinsen, Julius Johannes; 302 Marine Terrace, Geraldton; non-payment of rent.
  468—Jupp, Alfred Joseph; Post Office, Nabawa;
- 490—Melvin, David Miles; 23 Frost Street, Swan-view; non-payment of rent.
   Begovich, James; 8 Chapman Street, Swan
  - view; non-payment of rent. Luck, Graham Robert; 42 Dover Crescent;
    - Wembley Downs; non-payment of rent. Fretz, Malcolm Aubrey; 354 Spencer Road,
- Thornlie; non-payment of rent. 538-Morgan, Alfred Raymond; 69 Eastern Road,
  - Geraldton; non-payment of rent.

# MINING ACT, 1904

Department of Mines, Perth, 25th May, 1977

IN accordance with the provisions of the Mining Act, 1904, His Excellency the Governor in Executive Council has been pleased to deal with the undermentioned Leases, Authorities to Mine, Licenses to Treat Tailings and Temporary Reserves.

> B. M. ROGERS, Under Secretary for Mines.

The undermentioned applications for Gold Mining Leases were approved conditionally:

Goldfield		District	No. of Applications	
			 24/2432	
Coolgardie .		Coolgardie	 15/6323	
Dundas			63/2254 and 63/2259	
East Murchison .		Black Range	 57/1265	
Mount Margaret		Mount Morgans	 39/689	
North Coolgardie		Niagara	 40/989	

# The Surrenders of the undermentioned leases were approved:

#### GOLD MINING LEASES

Goldfield	No. of Lease		No. of Lease Lessees		Lessees
Dundas	63/2228, 63/2229 and 63/2232 to 63/2242		Leonora Gold Development Pty. Ltd.		

# MINING ACT, 1904—continued.

# MINERAL LEASES

Goldfield		No. of Lease	Lessees
Pilbara		45/405 to 45/414	Newmont Proprietary Limited

The undermentioned applications for Authority to Mine on Reserved and Exempted Lands were approved conditionally:

No.	Occupant	Authorised Holding	Goldfield
24/100 63/153		Mineral Claim 24/1688 Mineral Claim 63/3082	Broad Arrow Dundas
		Mineral Claims 37/5114	Mount Margaret Mount Margaret
58/65 and 58/66 70/853 to 70/855 70/851 and 70/852	I. M. Rule, H. Horton, O. M. Hines and	Mineral Claims 58/2034 and 58/2041	Murchison South West Mineral Field
	Mimets Exploration Pty. Limited	Mineral Claim 04/1878	West Kimberley

The undermentioned application for a License to Remove and Treat Tailings was approved:

No.	Licensee		Licensee Locality Goldfield		Period
51/40 (2610H)	Mines Administration Pty. Ltd.		Chunderloo	Murchison	Twelve (12) months from 15/6/1977

# The undermentioned Licenses to Treat Tailings were renewed:

No.	Licensee	Locality	Goldfield	Period
63/3 (2232H)	Central Norseman Gold Corporation No Liability	Princess Royal	Dundas	Twelve (12) months from 1/2/1977
39/19 (2531H)		Murrin	Mount Margaret	Twelve (12) months from $1/1/1977$
29/15 (2139H)	C. B. Shepherdson	Yunndaga	North Coolgardie	Twelve (12) months from 1/11/1976
52/1 (1902H) 2P/69 (1707H) and 52/14 (2246H)	Mines Administration Pty. Ltd	Peak Hill	Peak Hill	Twelve (12) months from 1/2/1977

# The undermentioned application for a License to Treat Tailings was refused:

No.	Licensee	Locality	Goldfield	
52/62 (2537H)	B. Saunders	Thaduna	Peak Hill	

# The rights of occupancy for the undermentioned Temporary Reserves have been granted:

No.	No. Occupant		Term	Locality
6564H		Newmont Proprietary Limited	12 months from the date of this notifi- cation	situated North of Mt. Minnie in the Ashburton Goldfield
6565H		Magnet Metals Limited	12 months from the date of this notifi- cation	

# The rights of occupancy for the undermentioned Temporary Reserves have been renewed:

No.	Occupant Term		Locality
4728H	Mt. Newman Mining Co. Pty. Limited	16/3/1978	Hill Goldfield
5728H to 5730H	Hamersley Exploration Pty. Limited	15/3/1978	Mount Brockman in the West Pilbara Goldfield
5928H	Minatome Australia Pty. Ltd	for a further period expiring 4/4/1978	on situated at Koordarrie in the Ash- burton Goldfield
6303H	Amoco Minerals Australia Com- pany	for a further period expiring 29/4/1978	on situated on the Eastern portion of Mulgul Pastoral Station in the Peak Hill Goldfield

# The Lessee of the undermentioned Mineral Leases was fined the sum set opposite the same as an alternative to forfeiture of the said leases for breach of labour conditions:

Goldfield	District	No. of Lease	Lessee	Fine
Peak Hill Peak Hill Peak Hill		52/84             52/85             52/86	Dampier Mining Company Limited Dampier Mining Company Limited Dampier Mining Company Limited	\$400.00 \$400.00 \$400.00

# COMPANIES ACT, 1961-1975. (Section 272.)

# Notice of Final Meeting of Members and Creditors. Fashion Holdings Pty Ltd (in Liquidation).

NOTICE is hereby given that, pursuant to the provisions of section 272 of the Companies Act, 1961-1975, a meeting of the members of Fashion Holdings Pty Ltd (in Liquidation) and of the creditors of that Company will be held on Thursday, the seventh day of July, 1977, at 11.15 a.m. at the offices of Hungerfords, 16th Floor, 37 St. George's Terrace, Perth, for the purpose of laying before the meeting an account showing how the windingup has been conducted and the property of the company has been disposed of and of giving any explanation of the account.

Dated at Perth this 25th day of May, 1977. R. S. NORGARD,

Liquidator.

(Hungerfords, Chartered Accountants, 16th Floor, 37 St. George's Terrace, Perth 6000.)

# COMPANIES ACT, 1961-1976.

# Notice of Resolution.

#### Gnunurra Pty. Ltd.

AT an Extraordinary General Meeting of Members of Gnunurra Pty. Ltd. duly convened and held at 39 Richardson Street, West Perth, on the 24th day of May, 1977, the Special Resolution set out below was duly passed:—

That the company be wound up voluntarily and that Robert Weir Dunn be and is hereby appointed Liquidator.

Dated the 24th day of May, 1977.

## R. W. DUNN, Liquidator.

(Lodged by McLaren & Stewart, 39 Richardson Street, West Perth, W.A.)

# COMPANIES ACT, 1961-1975. (Section 272.)

# Notice of Meeting of Creditors and Members. Analex Pty. Ltd. (in Liquidation).

NOTICE is hereby given that the Final Meeting of the Creditors and Members of Analex Pty Ltd. (in Liquidation) will be held at the offices of Messrs. C. P. Bird & Associates, 18 St. George's Terrace, Perth, on the 6th day of July, 1977, at 9.00 o'clock in the forenoon.

Business.

- (1) To lay before the meeting the Liquidator's Account showing how the winding-up has been conducted and how the property of the company has been disposed of, and giving any explanation thereof.
- (2) To approve the Liquidator's Remuneration.
- (3) To resolve that the books and records of the company be destroyed after the expiration of three months from the date of this meeting.

Dated at Perth this 27th day of May, 1977.

N. E. GUTHRIE,

Liquidator.

(Messrs. C. P. Bird & Associates, Chartered Accountants, 18 St. George's Terrace, Perth.)

# COMPANIES ACT, 1961-1975. (Section 260.)

#### Notice of Meeting of Creditors of Cooper Construction Pty. Ltd.

NOTICE is hereby given that pursuant to section 260 of the Companies Act, 1961-1975, a meeting of creditors of Cooper Construction Pty. Ltd. will be hild at the office of Messrs. Coopers & Lybrand, Fifth Floor, 220 St. George's Terrace, Perth, on Wednesday, 15th June, 1977, at 3 p.m.

Dated at Perth this 25th day of May, 1977. K. C. ABBOTT,

Secretary.

# COMPANIES ACT, 1961-1975. (Section 254 (2).)

## Notice of Resolution.

## N.W. Development & Service Pty. Ltd.

NOTICE is hereby given that at a general meeting of the members of N.W. Development & Service Pty. Ltd. duly convened and held on the 27th day of May, 1977, the special resolution set out below was duly passed:—

That the company be wound up voluntarily by the distribution of the assets in cash and that Mr. Maurice Alexander Levi, Chartered Accountant, of Coopers & Lybrand, Fifth Floor, 220 St. George's Terrace, Porth, be appointed liquidator for the purpose of such winding-up.

Dated this 30th day of May, 1977.

M. A. LEVI, Liquidator.

# COMPANIES ACT, 1961-1975. (Section 272.)

H. P. Oorschot Builders Pty. Ltd. (in Liquidation). Notice of Final Meeting of Members and Creditors.

NOTICE is hereby given that the final meeting of the Members and Creditors of H. P. Oorschot Builders Pty. Ltd. (in Liquidation) will be held at B. O. Smith & Son, 3rd Floor, 58 Ord Street, West Perth, on the 29th day of July, 1977, at 9.00 o'clock in the forenoon.

Agenda.

- (1) Liquidators Final Account of the Windingup.
- (2) Resignation of the Liquidator.
- (3) Destruction of the Company's Records.

Dated this 27th day of May, 1977.

B. H. SMITH,

Liquidator.

(B. O. Smith & Son. Chartered Accountants, 2nd Floor, 30 Kings Park Road, West Perth.)

# COMPANIES ACT, 1961-1975. (Section 272.)

Oorschot Developments Pty. Ltd. (in Liquidation).

Notice of Final Meeting of Members and Creditors. NOTICE is hereby given that the final meeting of the Members and Creditors of Oorschot Developments Pty. Ltd. (in Liquidation) will be held at

[3 June, 1977.

B. O. Smith & Son, 3rd Floor, 58 Ord Street, West Perth, on the 29th day of July, 1977, at 9.45 o'clock in the forenoon.

Agenda.

- (1) Liquidators Final Account of the Winding-up.
- (2) Resignation of the Liquidator.

(3) Destruction of the Company's Records.

Dated this 27th day of May, 1977.

B. H. SMITH, Liquidator.

(B. O. Smith & Son, Chartered Accountants, 2nd Floor, 30 Kings Park Road, West Perth 6005.)

# COMPANIES ACT, 1961-1975. (Section 272.)

Oorschot Fibreglass Pty. Ltd. (in Liquidation).

Notice of Final Meeting of Members and Creditors. NOTICE is hereby given that the Final Meeting of the Members and Creditors of Oorschot Fibreglass Pty. Ltd. (in Liquidation) will be held at B. O. Smith & Son, 3rd Floor, 58 Ord Street, West Perth, on the 29th day of July, 1977, at 10.15 o'clock in the forenoon.

Agenda,

- (1) Liquidators Final Account of the Winding-up.
- (2) Resignation of the Liquidator.
- (3) Destruction of the Company's Records.

Dated this 27th day of May, 1977.

B. H. SMITH,

Liquidator.

(B. O. Smith & Son, Chartered Accountants, 2nd Floor, 30 Kings Park Road, West Perth 6005.)

> COMPANIES ACT, 1961-1975. (Section 272.)

Oorschot Homes (1968) Pty. Ltd. (in Liquidation).

Notice of Final Meeting of Members and Creditors.

NOTICE is hereby given that the final meeting of the Members and Creditors of Oorschot Homes (1968) Pty. Ltd. (in Liquidation) will be held at B. O. Smith & Son, 3rd Floor, 58 Ord Street, West Perth, on the 29th day of July, 1977, at 9.15 o'clock in the forenoon.

Agenda.

- (1) Liquidators Final Account of the Winding-up.
- (2) Resignation of the Liquidator.
- (3) Destruction of the Company's Records.

Dated this 27th day of May, 1977.

#### B. H. SMITH, Liquidator.

(B. O. Smith & Son, Chartered Accountants, 2nd Floor, 30 Kings Park Road, West Perth 6005.)

# COMPANIES ACT, 1961-1975. (Section 272.)

Oorschot Properties Pty. Ltd. (in Liquidation).

Notice of Final Meeting of Members and Creditors. NOTICE is hereby given that the final meeting of the Members and Creditors of Oorschot Properties Pty. Ltd. (in Liquidation) will be held at B. O. Smith & Son, 3rd Floor, 58 Ord Street, West Perth, on the 29th day of July 1977, at 10.00 o'clock in the forenoon.

Agenda.

(1) Liquidators Final Account of the Windingup.

(2) Resignation of the Liquidator.

(3) Destruction of the Company's Records.

Dated this 27th day of May, 1977.

# B. H. SMITH,

Liquidator.

(B. O. Smith & Son, Chartered Accountants, 2nd Floor, 30 Kings Park Road, West Perth, 6005.)

# COMPANIES ACT, 1961-1975. (Section 272.)

Oorschot Steel Pty. Ltd. (in Liquidation).

Notice of Final Meeting of Members and Creditors. NOTICE is hereby given that the final meeting of the Members and Creditors of Oorschot Steel Pty. Ltd. (in Liquidation) will be held at B. O. Smith & Son, 3rd Floor, 58 Ord Street, West Perth, on the 29th day of July, 1977, at 9.30 o'clock in the forenoon.

Agenda.

- (1) Liquidators Final Account of the Windingup.
- (2) Resignation of the Liquidator.

(3) Destruction of the Company's Records.

Dated this 27th day of May, 1977.

B. H. SMITH, Liquidator.

(B. O. Smith & Son, Chartered Accountants, 2nd Floor, 30 Kings Park Road, West Perth 6005.)

# COMPANIES ACT, 1961-1975.

Notice of Intention to Declare a Final Dividend.

H. P. Oorschot Builders Pty. Ltd. (in Liquidation).

TAKE notice that Creditors of the abovenamed Company who have not proved their debts, I Bruce Henry Smith, the Liquidator of H. P. Oorschot Builders Pty. Limited (in Liquidation) hereby give you notice that if you do not prove your debt on or before the 30th day of June, 1977, we shall proceed to declare a final dividend without regard to your claim.

Dated this 27th day of May, 1977.

B. H. SMITH, Liquidator.

Note: In accordance with section 291 of the Companies Act, 1961, you may make application to the Court for further time to prove your debt. However, if you have not proved your debt before the expiration of the time set out in this notice or of any further time allowed by the Court, the moneys not yet distributed by me are required to be distributed without regard to your debt.

# COMPANIES ACT, 1961-1975.

Notice of Intention to Declare a Final Dividend.

Oorschot Developments Pty. Ltd. (in Liquidation). TAKE notice that Creditors of the abovenamed Company who have not proved their debts, I Bruce Henry Smith, the Liquidator of Oorschot Developments Pty. Limited (in Liquidation) hereby give you notice that if you do not prove your debt on or before the 30th day of June, 1977, we shall proceed to declare a final dividend without regard to your claim.

Dated this 27th day of May, 1977.

#### B. H. SMITH, Liquidator.

Note: In accordance with section 291 of the Companies Act, 1961, you may make application to the Court for further time to prove your debt. However, if you have not proved your debt before the expiration of the time set out in this notice or of any further time allowed by the Court, the moneys not yet distributed by me are required to be distributed without regard to your debt.

# COMPANIES ACT, 1961-1975.

Notice of Intention to Declare a Final Dividend. Oorschot Fibreglass Pty. Ltd. (in Liquidation).

TAKE notice that Creditors of the abovenamed Company who have not proved their debts, I Bruce Henry Smith, the Liquidator of Oorschot Fibreglass Pty. Limited (in Liquidation) hereby give you notice that if you do not prove your debt on or before the 30th day of June, 1977, we shall proceed to declare a final dividend without regard to your claim.

Dated this 27th day of May, 1977.

B. H. SMITH, Liquidator.

Note: In accordance with section 291 of the Companies Act, 1961, you may make application to the Court for further time to prove your debt. However, if you have not proved your debt before the expiration of the time set out in this notice or of any further time allowed by the Court, the moneys not yet distributed by me are required to be distributed without regard to your debt.

# COMPANIES ACT, 1961-1975.

Notice of Intention to Declare a Final Dividend.

Oorschot Homes (1968) Pty. Ltd. (in Liquidation). TAKE notice that Creditors of the abovenamed Company who have not proved their debts, I Bruce Henry Smith, Liquidator of Oorschot Homes (1968) Pty. Limited (in Liquidation) hereby give you notice that if you do not prove your debt on or before the 30th day of June, 1977, we shall proceed to declare a final dividend without regard to your claim.

Dated this 27th day of May, 1977.

# B. H. SMITH,

## Liquidator.

Note: In accordance with section 291 of the Companies Act, 1961, you may make application to the Court for further time to prove your debt. However, if you have not proved your debt before the expiration of the time set out in this notice or of any further time allowed by the Court, the moneys not yet distributed by me are required to be distributed without regard to your debt.

#### COMPANIES ACT, 1961-1975.

Notice of Intention to Declare a Final Dividend.

Oorschot Properties Pty. Ltd. (in Liquidation).

TAKE notice that Creditors of the abovenamed Company who have not proved their debts, I Bruce Henry Smith, the Liquidator of Oorschot Properties Pty. Limited (in Liquidation) hereby give you notice that if you do not prove your debt on or before the 30th day of June, 1977, we shall proceed to declare a final dividend without regard to your claim.

Dated this 27th day of May, 1977.

B. H. SMITH, Liquidator.

Note: In accordance with section 291 of the Companies Act, 1961, you may make application to the Court for further time to prove your debt. However, if you have not proved your debt before the expiration of the time set out in this notice or of any further time allowed by the Court, the mon<sup>2</sup>ys not yet distributed by me are required to be distributed without regard to your debt.

## COMPANIES ACT, 1961-1975.

Notice of Intention to Declare a Final Dividend. Oorschot Steel Pty. Ltd. (in Liquidation).

TAKE notice that Creditors of the abovenamed Company who have not proved their debts, I, Bruce Henry Smith, the Liquidator of Oorschot Steel Pty. Limited (in Liquidation) hereby give you notice that if you do not prove your debt on or before the 30th day of June, 1977, we shall proceed to declare a final dividend without regard to your claim.

Dated this 27th day of May, 1977.

B. H. SMITH, Liquidator.

Note: In accordance with section 291 of the Companies Act, 1961, you may make application to the Court for further time to prove your debt. However, if you have not proved your debt before the expiration of the time set out in this notice or of any further time allowed by the Court, the mon'ys not yet distributed by me are required to be distributed without regard to your debt.

## COMPANIES ACT, 1961-1975.

M. & J. Holdings Pty. Ltd. (in Liquidation).

## Notice of Final Meeting of Members.

NOTICE is hereby given that the final meeting of the members of the abovenamed company will be held in the Board Room at the office of the joint liquidators, D. N. Allan and A. E. Ledger, Chartered Accountants, 10th Floor, T & G Building, 37 St. George's Terrace (cnr. Barrack Street) Perth, on Friday, 1st July. 1977, at 12.00 noon.

Agenda:

- (1) To receive the liquidators' final report and an account of their acts and dealings and of the conduct of the winding up.
- (2) To consider and, if thought fit, to accept the liquidators' resignation.
- (3) General business.

Dated the 1st day of June, 1977.

- D. N. ALLAN,
- A. E. LEDGER,
- Joint Liquidators.

For and on behalf of M. & J. Holdings Pty. Ltd. (in Liquidation).

## COMPANIES ACT, 1961-1975.

## Wiggins Teape (W.A.) Pty. Ltd. (in Liquidation).

#### Notice of Final Meeting.

NOTICE is hereby given that pursuant to section 272 of the Companies Act, 1961-1975, a final meeting of the members of the abovenamed company will be held at the offices of Price Waterhouse & Co., 8th Floor, 447 Collins Street, Melbourne, at 12.15 p.m. on 30th June, 1977, for the purpose of the liquidator laying before the meeting an account of the winding up and the giving of any explanation thereof.

Dated this 31st day of May, 1977.

V. R. DYE,

Liquidator.

(Price Waterhouse & Co., 447 Collins Street, Melbourne 3000.)

# COMPANIES ACT, 1961-1975. (Section 272 (1).)

#### Challa Pty. Ltd. (in Liquidation).

#### Notice of Final Meeting of Shareholders.

NOTICE is hereby given that the final meeting of Shareholders of Challa Pty. Ltd., in Liquidation will be held at the office of Wilson O'Keefe & Walker, Chartered Accountants, 1304 Hay Street, West Perth, on Friday, 8th July, 1977, commencing at 12 noon.

**Business:** 

- (1) To receive the Liquidator's final report and account of his acts and dealings and of the conduct of the winding-up.
- (2) To receive the Liquidator's Statement of Receipts and Payments.
- (3) To approve the payment of the Liquidator's remuneration.

Dated this 1st day of June, 1977.

#### J. F. WALKER, Liquidator.

(Lodged by Wilson O'Keefe & Walker, Chartered Accountants, Strata House, 1304 Hay Street, West Perth. Tel. 21 4118.)

# COMPANIES ACT, 1961-1975. (Section 254 (2) (b).)

Trendwood Industries Pty. Ltd. (in Liquidation).

AT an Extraordinary General Meeting of Shareholders held at Park Towers Hotel, 517 Hay Street, Perth, on Friday, 27th May, 1977, the Company resolved the following Special Resolution:---

That the Company be wound up voluntarily and that Mr. John Francis Walker, Chartered Accountant, be appointed liquidator.

Dated this 1st day of June, 1977.

R. SKUDDER, Director.

(Lodged by Wilson O'Keefe & Walker, Chartered Accountants, Strata House, 1304 Hay Street, West Perth. Tel. 21 4118.)

## DISSOLUTION OF PARTNERSHIP.

NOTICE is hereby given that the partnership heretofore subsisting between John Leal Forbes of 20 Camden Street, Wembley Downs and John William Loughridge of 112 Empire Avenue, Wembley Downs, carrying on business as Real Estate Agents at 17 Altona Street, West Perth, under the business name of Loughridge & Forbes has been dissolved by mutual consent as from the 13th day of May, 1977.

## UNCLAIMED MONEYS ACT, 1912.

Dampier Mining Company Limited, Yampi,

Register of Unclaimed Moneys as at 31st December, 1976.

- Name of owner; Last known address of owner; Amount due to owner; Description of unclaimed money; Date of last claim.
- McGough, Norman; 17 Warren Avenue, Bayswater, W.A. 6053; \$120.43; Wages; May, 1968.
- Nicholson, Philip J.; 56 Packington Street, Kew, Victoria 3101; \$20.29; Wages; March, 1968.

I. H. CARNE, General Manager.

## TRUSTEES ACT, 1962.

## Notice to Creditors and Claimants.

THE WEST AUSTRALIAN TRUSTEE EXECUTOR AND AGENCY COMPANY LIMITED, of 135 St. George's Terrace, Perth, requires creditors and other persons having claims (to which Section 63 of the Trustees Act, 1962, relates) in respect of the estates of the undermentioned deceased persons, to send particulars of their claims to it by the date stated hereunder, after which date the Company may convey or distribute the assets, having regard only to the claims of which it then has notice.

Last Day for Claims-3/7/77.

- Devlin, Joseph Bernard, late of 67 Thelma Street, Como, Company Manager, died 3/12/76.
- Greenslade, John Roy Nelder, late of 75/77 Rockingham Road, Hamilton Hill, Produce Merchant, died 1/10/75.
- Leach, Grace Lillan, Unit 14 "Freshwater Apartments" 42 Victoria Avenue, Claremont, Widow, died 8/5/77.
- Maurer, Karl Heinz, late of 63 Hoylake Avenue, Bunbury, Foreman Machine Operator, died 28/1/77 (enquiries to 11 Stirling Street, Bunbury. Tel: 21 1336).
- Miller, Julia Margaret, late of St. George's Hospital, Pinaster Street, Mt. Lawley, Widow, died 4/2/77.
- Pallier, John Richard, late of 19 Corona Crescent, Cannington, Bob Cat Driver, died 11/2/77.
- Ruck, Christopher Joseph, late of 33 Pine Avenue, Swan Cottage Homes, Bentley, Retired Soldier, died 23/4/77.
- Smith, Sara May, late of 23 Kenny Street, Bassendean, Home Duties died 14/2/77.
- Trimble, Mostyn, late of 16 Mary Street, Waterman, Retired Farmer, died 8/2/77.
- Yates, Jennifer Ann, late of 6 Jamison Street, Mosman Park, Married Woman, died 7/3/77.

Dated at Perth this 31st day of May, 1977.

L. C. RICHARDSON, Manager.

# TRUSTEES ACT, 1962.

## Notice to Creditors and Claimants.

CREDITORS and other persons having claims (to which section 63 of the Trustees Act relates) in respect of the Estates of the undermentioned de-ceased persons are required to send particulars of their claims to me on or before the 4th day of July, 1977, after which date I may convey or dis-tribute the assets, having regard only to the claims of which I then have notice of which I then have notice,

Dated this 27th day of May, 1977.

P. W. McGINNITY, Public Trustee, 565 Hay Street, Perth.

Name; Address and Occupation; Date of Death. Bedford, James William; formerly of Hawtin Road,

- Forrestfield; late of 9 Brendon Way, Kar-rinyup; Retired Clerk; 12/5/77.
- Britland, Edward; 4 Lillingdon Way, Morley, Retired Weighbridge Operator; 6/5/77.
- Bruce, Ernest Cyril; 34 Gregory Street, Wembley, Retired Civil Servant; 2/5/77.
- Dennis, William; 9 Downing Street, Norseman, Railway Employee; 5/8/75.
- Fisher, John Henry; 24 Ogden Street, Collie, Miner; 9/4/77.
- Fuller, Norman Barry; 202 Coode Street, Como, Manufacturers Representative; 11/3/77.
- Gay, Alice Maud Mary; 115 Petra Street, East Fremantle, Widow; 3/4/77.
- Hayhurst, Wilfred; Lot 18 Sydney Street, Albany, Trained Nurse; 21/3/77.
- Jones, Ivy Maud; 40 Lisle Street, Mt. Claremont, Spinster; 6/5/77.
- McIver, Leslie Arthur; 8 Ruislip Street, West Leederville, Retired Fitters Assistant; 13/5/77.
- MacKenzie, Hamish Ian; 110 Harbourne Street, Wembley, Crusher Operator; 10/2/77.
- Marshall, Florence Mary; 22 Myrtle Street, Perth; Widow; 1/3/77.
- Marshall, Wyndham Alfred; 22 Myrtle Street, Perth, Retired Horse Trainer; 22/11/71.
- Middleditch, Olga Amelia; Fremantle Nursing Home, Holland Street, Fremantle, Widow; 25/3/77.
- Mowin, Topsy (alias Wungarri Topsy); Numbala Nunga Nursing Home, Derby; 5/12/76. Moylan, Thomas Charles; 2 Withnell Street, East
- Victoria Park, Retired Painter; 5/5/77.
- Mylam, Rachel; Kimberley Nusing Home, West Leederville, Widow; 10/5/77.
- O'Connor, Cornelius James; 23 Coolgardie Street, Subiaco, Labourer; 15/5/77.
- O'Donoghue, John Patrick Richard; Dsitrict Hospital, Coolgardie, Pensioner; 29/12/76.
- Quinn, John Frederick; 28 Riseley Street, Ardross, Retired Sheet Metal Worker; 11/5/77.
- Remmington, John Howard; 61 Kenwick Road, Kenwick, Civil Engineer; 4/4/77.
- Rettie, William; Brentwood Private Hospital, Retired Labourer; 17/3/77.
- Rute, Alexander; 37 Jupiter Street, Carlisle, Labourer; 6/4/77.
- Stace, Rose Elizabeth; 5 Locke Crescent, East Fremantle, Spinster; 2/4/77.
- Walton, Warren Clarence; 415 Walcott Street, Mt., Lawley, Retired Supervisor; 14/5/77.
- Waycott, Sidney Stephen; 59 Gibson Sstreet, Mandurah, Retired Farmer; 24/4/77.

"CURRENT RELEASE" THE PARLIAMENT OF W.A. DIGEST 1976 (No. 4) (Compiled in the Offices of the Clerk of the Legislative Assembly.)

(Synopsis of Legislation)

**Price \$0.60** 

Mailed \$1.00

# **GOVERNMENT GAZETTE**

#### NOTICE TO SUBSCRIBERS

COPY DEADLINE: All copy for publication must be in the hands of the Government Printer by 3 p.m. on the WEDNESDAY before publication.

> WILLIAM C. BROWN. Government Printer.

#### CONTENTS.

Page
Agriculture and Related Resources Act         1698           Agriculture, Department of         1698           Appointments         1698
Banana Industry Compensation Fund Act
Cemeteries Act       1635         Chief Secretary's Department       1633         Companies Act       1715-8         Country Towns Sewerage Act       1638, 1678         Crown Law Department       1634, 1635, 1648-9
Deceased Persons' Estates
Education Department—Regulations
Health Department
Juries Act
Land Acquits fors       1642-3         Land Agents Act       1642-3         Lands Department       1634-5, 1636-8, 1664-72         Liquor Act Amendment Act, 1976—Day of coming       1633         into operation of sections of Act       1633         Local Courts Act       1633, 1639-42, 1633-7         Municipal By-laws       1691-7
Local Government Department         1635, 1639-42, 1683-7           Municipal By-laws         1691-7           Marketing of Forge Act         1690-7
Marketing of Eggs Act       1698         Metropolitan Region Planning       1676         Metropolitan Water Supply, etc.       1638-9, 1683         Mines Department       1702-14         Municipalities       1635, 1639-42, 1683-7
National Parks Authority Regulations 1655-63
Orders in Council 1635-42
Partnerships         Dissolved         1718           Proclamations         1633-5           Public         Service         1643-8           Public         Trustee         1719           Public         Works         Department         1638, 1677-83
Registrar General       1702         Road Traffic Act—Regulations, etc.       1649         Rural Reconstruction Scheme Act       1698
Sale of Land       1678, 1639         Securities Industry Act       1678, 1635         State Housing Act       1635         Superannuation and Family Benefits Act Amendment       1663         Act, 1976—Day of coming into operation       1633         Superannuation Act       1633
Sworn Valuators
Tender Board
Transfer of Land Act
Treasury
Veterinary Surgeons Act 1698
Wheat Delivery Quotas Act

Page