

Government Bazette

OF

WESTERN AUSTRALIA

(Published by Authority at 3.30 p.m.)

No. 39]

PERTH: FRIDAY, 22nd JUNE

[1979

Land Valuers Licensing Act, 1978. PROCLAMATION

WESTERN AUSTRALIA,
To Wit:
WALLACE KYLE,
Governor.
[L.S.]

By His Excellency Air Chief Marshal Sir Wallace Kyle, Knight Grand Cross of the Most Honourable Order of the Bath, Knight Commander of the Royal Victorian Order, Commander of the Most Excellent Order of the British Empire, Companion of the Distinguished Service Order, Distinguished Flying Cross, Knight of Grace of the Most Venerable Order of the Hospital of St. John of Jerusalem, Governor in and over the State of Western Australia and its dependencies in the Commonwealth of Australia.

WHEREAS it is enacted by section 2 of the Land WHEREAS It is enacted by section 2 of the Land Valuers Licensing Act, 1978 that that Act shall come into operation on a date to be fixed by proclamation: Now therefore, I, the Governor, acting with the advice and consent of the Executive Council, do hereby fix the 1st July, 1979 as the date on which the Land Valuers Licensing Act, 1978 shall come into operation 1978 shall come into operation.

Given under my hand and the Public Seal of the said State, at Perth, this 13th day of June, Nineteen hundred and seventy-nine. By His Excellency's Command,

> D. H. O'NEIL, Chief Secretary.

GOD SAVE THE QUEEN !!!

Land Act, 1933-1977. PROCLAMATION

WESTERN AUSTRALIA, By His Excellency Air Chief Marshal Sir Wallace KYLE, Governor.

EL.S. J Kyle, Knight Grand Cross of the Most Honourable Order of the Bath, Knight Commander of the Royal Victorian Order, Commander of the Most Excellent Order of the British Empire, Companion of the Distinguished Service Order, Distinguished Flying Cross, Knight of Grace of the Most Venerable Order of the Hospital of St. John of Jerusalem, Governor in and over the State of Western Australia and its dependencies in the Commonwealth of Australia.

File No. 207/66, V2.

WHEREAS by section 31 of the Land Act, 1933-1977, the Governor may by Proclamation and subject to such conditions as may be expressed therein, classify as of Class A any lands of the Crown reserved to Her Majesty for any of the purposes specified in the said section; and whereas it is deemed expedient that Reserve No. 36128 for the purpose of "Conservation of Flora and Fauna" as described hereunder should be classified as of Class A: Now, therefore I, the Governor with the advice of Executive Council do by this my Proclamation classify as of Class A the reserve described hereunder.

Given under my hand and the Public Seal of Western Australia, at Perth this 13th day of June, 1979.

By His Excellency's Command,

D. J. WORDSWORTH, Minister for Lands.

GOD SAVE THE QUEEN !!!

Schedule.

Reserve No. 36128 comprising Roe Location 3035 as surveyed and shown on Original Plan 14454 and containing an area of 32 096.733 6 hectares.

(Plans 375/80, 388/80, Kerrigan, Bottle Rock and Eclipse Lake 1:50 000.)

Superannuation, Sick, Death, Insurance, Guarantee and Endowment (Local Governing Bodies' Employees) Funds Act, 1947-1975.

PROCLAMATION

WESTERN AUSTRALIA,
To Wit:
WALLACE KYLE,
Governor.
EL.S.J

Kyle, Knight Grand Cross of the Most Honourable
Order of the Bath, Knight Commander of the
Royal Victorian Order, Commander of the Most
Excellent Order of the British Empire, Companion
of the Distinguished Service Order, Distinguished
Flying Cross, Knight of Grace of the Most
Venerable Order of the Hospital of St. John of
Jerusalem, Governor in and over the State of
Western Australia and its dependencies in the
Commonwealth of Australia.

LG: 53/79.

WHEREAS by section 4A of the Superannuation, Sick, Death, Insurance, Guarantee and Endowment (Local Governing Bodies' Employees) Funds Act, 1947-1975, it provided, inter alia, that the Governor

by proclamation, may declare any persons to be corporations for the purposes of the provisions of the Act: Now, therefore, I, the Governor, acting with the advice and consent of the Executive Council do by this proclamation declare the Trustees of the Pinnaroo Valley Memorial Park Public Cemetery to be a corporation for the purposes of the Superannua-tion, Sick, Death, Insurance, Guarantee and En-dowment (Local Governing Bodies' Employees) Funds Act, 1947-1975.

Given under my hand and the Public Seal of the said State at Perth this 13th day of June, 1979.

By His Excellency's Command,

JUNE CRAIG. Minister for Local Government. GOD SAVE THE QUEEN !!!

Local Government Act Amendment Act (No. 3), 1978.

PROCLAMATION

WESTERN AUSTRALIA,
To Wit:
WALLACE KYLE,
Governor.
IL.S.]

Western Australia

WHEREAS it is enacted by subsection (2) of section 2 of the Local Government Act Amendment (No. 3), 1978 that section 12 of that Act shall come into operation on a date to be fixed by proclamation: Now therefore, I, the Governor, acting with the advice and consent of the Executive Council, do hereby fix the 1st day of July, 1979 as the date on which section 12 of the Local Government Act Amendment Act (No. 3), 1978 shall come into operation.

Given under my hand and the Public Seal of the said State, at Perth, this 13th day of June, Nineteen hundred and seventy-nine.

By His Excellency's Command,

JUNE CRAIG, Minister for Local Government. GOD SAVE THE QUEEN !!!

AT a meeting of the Executive Council held in the Executive Council Chamber, at Perth, this 13th day of June, 1979, the following Orders in Council were authorised to be issued:—

Land Act, 1933-1977. ORDER IN COUNCIL.

WHEREAS by section 33 of the Land Act, 1933-1977, it is made lawful for the Government to direct that any Reserve shall vest in and be held by any person or persons to be named in the order in trust for the like or other public purposes to be specified in such order: And whereas it is deemed expedient as follows:-

File No. 1985/23.—Reserve No. 19197 should vest in and be held by the Shire of Serpentine-Jarrah-dale in trust for the purpose of "Hall Site".

File No. 5876/27.—Reserve No. 19740 should vest in and be held by the Western Australian Wildlife Authority in trust for the purpose of "Conservation of Flora and Fauna".

File No. 10104/06.—Reserve No. 20939 should vest in and be held by the Town of Narrogin in trust for the purpose of "Water Supply and Recreation".

File No. 4239/68.—Reserve No. 30535 should vest in and be held by the City of Belmont in trust for the purpose of "Drain".

File No. 936/75.—Reserve No. 33256 should vest in and be held by the Town of Bunbury in trust for the purpose of "Childrens Playground".

File No. 1584/71.—Reserve No. 36106 should vest in and be held by the City of Melville in trust for the purpose of "Park and Recreation".

File No. 4475/65,—Reserve No. 36108 should vest in and be held by the Shire of Carnamah in trust for the purpose of "Aerial Landing Ground".

File No. 3411/95. V.2.—Reserve No. 36115 should vest in and be held by the Shire of Bridgetown-Greenbushes in trust for the purpose of "Recreation and Parkland".

File No. 893/79.—Reserve No. 36121 should vest in and be held by the Shire of Wagin in trust for the purpose of "Drain".

File No. 2974/72.—Reserve No. 36125 should vest in and be held by the Shire of Mundaring in trust for the purpose of "Gravel".

File No. 5783/52.—Reserve No. 36126 should vest in and be held by the Minister of Water Supply, Sewerage and Drainage in trust for the purpose of 'Drainage and Conservation of Flora and Fauna".

File No. 2258/78.—Reserve No. 36127 should vest in and be held by the Western Australian Wildlife Authority in trust for the purpose of "Conservation" of Flora and Fauna".

Now, therefore, His Excellency the Governor, by and with the advice and consent of the Executive Council, does hereby direct that the before-mentioned Reserves shall vest in and be held by the beforementioned bodies in trust for the purposes aforesaid, subject nevertheless to the powers reserved to him by section 37 of the said Act.

> R. D. DAVIES. Clerk of the Council.

Land Act. 1933-1977. ORDER IN COUNCIL.

File No. 1641/73.

WHEREAS by section 33 of the Land Act, 1933-1977, it is made lawful for the Governor to direct that any Reserve shall vest in and be held by any person or persons to be named in the Order, in trust for any of the purposes set forth in section 29 of the said Act, or for the like or other public purposes to be specified in such Order and with power of leasing; and whereas it is deemed expedient that Reserve No. 36091 should vest in and be held by the Town of Geraldton until 31st December, 1989, in trust for the purpose of "Museum".

Now, therefore, His Excellency the Governor, by and with the advice and consent of the Executive Council, does hereby direct that the before-mentioned Reserve shall vest in and be held by the Town of Geraldton in trust for "Museum" with power to the said Town of Geraldton subject to the approval in writing of the Minister for Lands to each and every lease or assignment of lease being first obtained, to lease the whole or any portion thereof for any term expiring no later than 31st December, 1989, subject nevertheless to the powers reserved to me by section 27 of the said Actions reserved to me by section 37 of the said Act; provided that no such lease or assignment of lease shall be valid or operative until the approval of the Minister for Lands, or an officer authorised in that behalf by the Minister, has been endorsed on the Lease Instrument or Dad of Arriva the Lease Instrument, or Deed of Assignment, as the case may be.

> R. D. DAVIES, Clerk of the Council.

Land Act, 1933-1977. ORDER IN COUNCIL.

File No. 1598/79.

WHEREAS by section 33 of the Land Act, 1933-1977, it is made lawful for the Governor to direct that any Reserve shall vest in and be held by any person or persons to be named in the Order, in trust for any of the purposes set forth in section 29 of the said Act, or for the like or other public purposes to be specified in such Order and with power of leasing; and whereas it is deemed expedient that Reserve No. 30307 should vest in and be held by the Town of Cockburn in trust for the purpose of "Kindergarten".

Now, therefore, His Excellency the Governor, by and with the advice and consent of the Executive Council, does hereby direct that the beforementioned Reserve shall vest in and be held by the town of Cockburn in trust for "Kindergarten" with power to the said Town of Cockburn subject to the approval in writing of the Minister for Lands to each and every lease or assignment of lease being first obtained, to lease the whole or any portion thereof for any term not exceeding twenty-one years from the date of the lease, subject nevertheless to the powers reserved to me by section 37 of the said Act; provided that no such lease or assignment of lease shall be valid or operative until the approval of the Minister for Lands, or an officer authorised in that behalf by the Minister, has been endorsed on the Lease Instrument, or Deed of Assignment, as the case

> R. D. DAVIES, Clerk of the Council.

Land Act, 1933-1977. ORDER IN COUNCIL.

File No. 1269/12.

File No. 1269/12.

WHEREAS by section 33 of the Land Act, 1933-1977, it is, inter alia, made lawful for the Governor by Order in Council to direct that any land reserved pursuant to the provisions of this Act shall be granted in fee simple to any person (as defined in the said section) subject to the condition that the person shall not lease or mortgage the whole or any part of the land without the consent of the Governor and subject to such other conditions and limitations as the Governor shall deem necessary to ensure that the land is used for the purpose for which the land is reserved as aforesaid; and whereas is is deemed expedient that Reserve No. 36092 (Donnybrook Lots 377 and 378) should be granted in fee simple to The Trustees of the Public Education Endowto The Trustees of the Public Education Endowment to be held in trust for the purpose of "Education Endowment".

Now, therefore, His Excellency the Governor by and with the advice and consent of the Executive Council, does hereby direct that the beforementioned reserve shall be granted in fee simple to The Trustees of the Public Education Endowment to be held in trust for the purpose aforesaid subject to the condition that the land shall not be leased or mortgaged in whole or in part without the consent of the Governor.

> R. D. DAVIES. Clerk of the Council.

Local Government Act, 1960-1978. ORDERS IN COUNCIL.

WHEREAS by section 288 of the Local Govern-WHEREAS by section 288 of the Local Government Act, 1960-1978, it shall be lawful for the Governor, or request by a Council of a Municipal District, by Order published in the Government Gazette to declare any lands reserved or acquired for use by the public or used by the public as a street, way, public place, bridge or thoroughfare, under the care, control, and management of the Council, or lands comprised in a private street, constructed and maintained to the satisfaction of constructed and maintained to the satisfaction of the Council, or lands comprised in a private street of which the public has had uninterrupted use for or which the public has had uninterrupted use for a period of not less than ten years, as a public street and if the Council thinks fit, that the Governor shall declare the width of carriageway and footpaths of the public street; and whereas the Councils mentioned in the schedule hereto have requested that certain lands named and described in the said schedule, which have been received for in the said schedule, which have been reserved for streets within the said Councils, be declared public streets: Now therefore, His Excellency the Governor, by and with the advice and consent of the Executive Council, doth hereby declare the said

lands to be public streets and such land shall, from the date of this Order, be absolutely dedicated to the public as streets within the meaning of any law now or hereafter in force.

R. D. DAVIES, Clerk of the Council.

Schedule.

City of Gosnells.

L. & S. Corres. 2314/65 (R.5943).

Road No. 16225 (Miller Street) A strip of land, varying in width commencing at the southwestern side of Road No. 15548 (Aldington Street) at the easternmost northern corner of lot 125 of Canning location 14a (Land Titles Office Diagram 53105) and extending as delineated and coloured brown and marked R.O.W. on Land Titles Office Diagrams and marked R.O.W. on Land Titles Office Diagrams 53104 and 53105 southwestward along the north-western boundaries of lots 125-130 inclusive (Diagram 53105) and location 2992 (Reserve No. 35093) thence southeastward along the southwestern boundary of that reserve to terminate at the northwestern side of location 2114 (Reserve No. 28850) (Public Plea 1644) 28850). (Public Plan F64-4.)

City of Perth.

L. & S. Corres. 2950/78 (R.5878).

Road No. 16172 (Extension of Boscombe Avenue). A strip of land, 20.12 metres wide widening at its terminus commencing at the southwestern corner of Lot 29 of Swan Location 1911 (Land Titles Office Plan 5609) and extending as delineated and coloured brown on Plan 7636 northwestward through Location 1911 to terminate at the southeastern side of a surveyed road (Challenger Parade).

Road No. 16173 (Challenger Parade). A strip of land, varying in width commencing from the southwestern side of a surveyed road (West Coast Highway) within Swan Location 1911 and extending as delineated and coloured brown on Land Titles Office Plan 7636 southwestward through that Location to terminate at a line in prolongation northwestward of the southwestern side of Road No. 16172 (Boscombe Avenue). (Public Plan Perth 2000/7.26 and 7.27.)

Shire of Albany.

L. & S. Corres. 1025/78 (R. 5947).

Road No. 16227. A strip of land, 10.06 metres Road No. 16227. A strip of land, 10.06 metres wide, commencing at the northeastern side of Road No. 6963 (Albany Highway) at the southernmost corner of lot 1 of Plantagenet location 385 (Land Titles Office Plan 231) and extending, as delineated and coloured brown on Plan 231, northward along the eastern boundary of that lot and to and along lot 53 of location 385 (Diagram 54103) and lots 20 to 32 (inclusive) of location 385 (Plan 231) to terminate at the southern side of Road No. 5075 (Rocky Crossing Road) at the northeastern corner (Rocky Crossing Road) at the northeastern corner of lot 32. (Public Plan Redmond 4 sheets 235 and

Shire of Lake Grace.

L. & S. Corres. 3203/71 (R.5865).

Road No. 16162. A strip of land 5.03 metres wide commencing from the eastern side of Franks Street at the northwestern corner of Lake Grace Lot 294 (Reserve No. 30399) and extending eastward as delineated and coloured mid brown on Lands and Surveys Diagram 75757 along the northern boundary of that lot and lot 248 (Reserve No. 30399) and along the northern boundary of Lot 308 (Reserve No. 34511) to terminate at the western side of Dunham Street at the northeastern corner of the last mentioned lot. (Public Plan Lake Grace Townsite.)

Forests Act, 1918. ORDER IN COUNCIL.

Forests File 137/76; Lands File 1591/39. WHEREAS by the Forests Act, 1918, it is provided that the Governor may by Order in Council dedi-cate any Crown lands as State Forests within the

meaning and for the purpose of that Act: Now therefore, His Excellency the Governor with the advice and consent of the Executive Council doth hereby dedicate the area described in the schedule hereto as an addition to State Forest No. 4 within the meaning and for the purposes of the said Act.

> R. D. DAVIES, Clerk of the Council.

Schedule.

All those portions of closed road shown coloured blue on Lands and Surveys Original Plan 6693 containing an area of 1.2540 hectares. (Public Plan: Collie S.E. 1:25 000.)

Country Areas Water Supply Act, 1947-1978. Alteration of Name of Allanooka Country Water Area and Extension of Geraldton Regional Country Water Area.

ORDER IN COUNCIL.

P.W.W.S. 406/79.

UNDER section 8 of the Country Areas Water Supply Act, 1947-1978, the Country Water Area constituted, defined and now subsisting as a Country Water Area under and for the purpose of that Act under the name of Allanooka Country Water Area is hereby renamed the Geraldton Regional Country Water Area; whereas it is enacted by section 8 of the Country Areas Water Supply Act, 1947–1978, that the Governor may by Order in Council alter or extend the boundaries of a Country Water Area: Now therefore His Excellency the Governor, by and with the consent of the Executive Council doth hereby extend the boundaries of the Geraldton Regional Country Water Area as presently constituted so as to include in that Water Area the portion of the State defined in the schedule herewith.

> R. D. DAVIES, Clerk of the Council.

Schedule.

Extension to Geraldton Regional Country Water Area.

All that portion of land bounded by lines starting from the southeastern corner of Lot M588 of Victoria Location 2009 as shown on Land Titles Office Diagram 2852, a present southeastern corner of Allanooka Country Water Area and extending generally southerly along the western sides of Tabletop Road to the northeastern corner of Lot 1 as shown on Land Titles Office Plan 6473; thence southerly, westerly, northerly and again westerly along boundaries of that lot and onwards to the southeastern corner of Lot M346 as shown on Land Titles Office Plans 2946 sheet 3 and 2947; thence westerly along the southern boundary of that lot to the eastern boundary of Lot M345 as shown on Land Titles Office Plan 2947; thence southerly, westerly, northerly, again westerly, again northerly and again westerly along boundaries of that lot and onwards to the eastern boundary of Location 1887; thence southerly along that boundary to the northeastern corner of Location 1843; thence southerly, westerly and again southerly along boundaries of that location to the postheastern corner of the coercomment points. northeastern corner of the easternmost north-eastern severance of Location 2832; thence southerly along the eastern boundary of that severance to its easternmost southeastern corner; thence southwesterly to the easternmost northeastern corner of the southeastern severance of the last corner of the southeastern severance of the last mentioned location; thence southerly along the eastern boundary of that severance to the northeastern corner of the northeastern severance of Location 3413; thence southerly along the eastern boundary of that severance and onwards to a northern boundary of the southeastern severance of the last mentioned location; thence easterly and southerly along boundaries of that severance

to a northeastern corner of Location 3412; thence southerly, easterly, again southerly, westerly, generally southwesterly, again westerly, and northerly along boundaries of that location to the southeastern corner of Location 2877; thence westerly along the southern boundary of that location to its southwestern corner, a point on a present eastern boundary of Geraldton Regional Country Water Area and thence northerly, northeasterly, again northerly, westerly, again northerly, and a saterly along houndaries of that Country and asstarly along houndaries of the Country and asstarly along the country and the country along the and easterly along boundaries of that Country Water Area to the starting point, as bordered green on Plan P.W.D., W.A. 50848-1-1.

> Water Boards Act, 1904-1978. Busselton Water Board. ORDER IN COUNCIL.

P.W.W.S. 250/58.

WHEREAS by the Water Boards Act, 1904-1978, where Boards Act, 1904-1978, the Governor is empowered by Order in Council to constitute a Water Board for a Water Area constituted under the Act; and whereas by an Order in Council dated January 5, 1951 the Governor did constitute the Busselton Water Board as defined in that Order in Council: Now therefore His Excellency the Governor by and with the consent of the Excellency Council dath border. consent of the Executive Council doth hereby appoint the following to be members of the Busselton Water Board under the Water Boards Act, 1904-1978, and subject to any amendment there-

Alexander Frederick Patterson and Carlo La Mancusa for a term of three years from June 1, 1979.

> R. D. DAVIES, Clerk of the Council.

Sewerage, Metropolitan Water Supply, and Drainage Act, 1909-1978.

Metropolitan Sewerage.

ORDER IN COUNCIL.

M.W.B. 667255/74.

M.W.B. 667255/74.
WHEREAS by the Metropolitan Water Supply, Sewerage, and Drainage Act, 1909-1978, it is provided that, subject to the provisions of the Act, the Metropolitan Water Supply, Sewerage and Drainage Board shall, with the approval of the Governor, have power to construct provide and extend Water Works, Sewerage Works and Metropolitan Main Drainage Works; and whereas the preliminary requirements of the said Act have been complied with and the plan in respect of the works hereinafter mentioned has been submitted to and approved by the Governor in Council: Now to and approved by the Governor in Council: Now therefore His Excellency the Governor by and with the advice and consent of the Executive Council, does herewith empower the Metropolitan Water Supply, Sewerage and Drainage Board to under-take the construction of the following works under the said Act, namely:-

Shire of Swan and Shire of Mundaring. Midvale Main Sewer.

Within the Shire of Swan and the Shire of Mundaring, Victoria Parade between Salisbury Road and Great Eastern Highway, Great Eastern Highway between Victoria Parade and Robinson Road, Robinson Road between Great Eastern Highway and Robert Street. The construction of a four hundred and fifty millimetre nominal diameter reinforced concrete plastic lined pipe sewer together with manholes and all apparatus connected therewith, approximately seven hundred and seventy metres in length, commencing at an existing manhole in Salisbury Road approximately live metres could be of its northern lives. approximately three metres west of Victoria Parade and proceeding generally southeasterly across Salisbury Road to a point in Victoria Parade; thence southerly along Victoria Parade to a point in Great Eastern Highway; thence easterly

along Great Eastern Highway to a point opposite Robinson Road; thence southerly across Great Eastern Highway to and along Robinson Road and terminating at a point approximately five metres north of the northern alignment of Robert Street. The above works and localities are shown on plan M.W.B. 13047.

This Order in Council shall take effect from the $22nd\ day\ of\ June,\ 1979.$

R. D. DAVIES, Clerk of the Council.

Local Government Act, 1960-1978. ORDER IN COUNCIL.

L.G. BR-7-2; 736/70.

PURSUANT to the powers conferred by sections 433A and 691 of the Local Government Act, 1960-1978, His Excellency the Governor acting with the advice and consent of the Executive Council hereby varies the Order in Council published in the Government Gazette on the 25th May, 1979, by deleting item (E) in line 19 of the Order and substituting item (F) in lieu thereof.

R. D. DAVIES, Clerk of the Council. Local Government Act, 1960-1978.

City of Stirling.

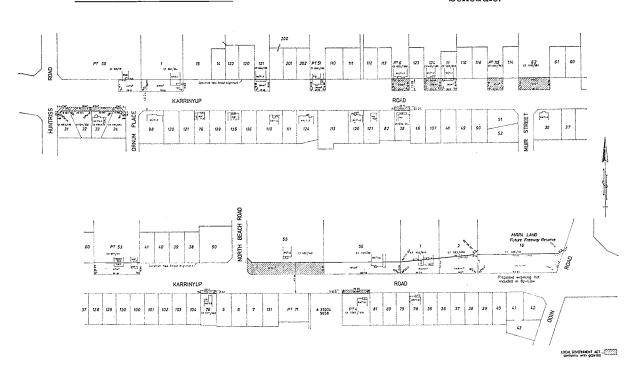
ORDER IN COUNCIL.

L.G. ST-7-5.

WHEREAS it is provided in subsection (4) of section 364 of the Local Government Act, 1960-1978, that the Governor may, by Order, specify any street or part thereof in any municipal district to which the provisions of subsection (5) of that section apply: Now therefore, His Excellency the Governor acting with the advice and consent of the Executive Council, doth hereby specify that the provisions of subsection (6) of section 364 of the Local Government Act, 1960-1978, apply to that portion of Lots in Karrinyup Road, Innaloo, shown hachured in the Schedule hereunder, and which lie between the new alignment of Karrinyup Road as prescribed by a By-law published in the Government Gazette of the 9th March, 1972, and the street alignment of Karrinyup Road as it existed immediately prior to the making of that By-law.

R. D. DAVIES, Clerk of the Council.

Schedule.



Local Government Act, 1960-1978.

Shire of Esperance.

Declaration of Area for Differential Rating.

ORDER IN COUNCIL.

L.G. ES-5-1.

HIS Excellency the Governor, acting by and with the advice and consent of the Executive Council, under the powers conferred by subsection (4) of section 548 of the Local Government Act, 1960-1978, hereby declares that portion of the district of the Shire of Esperance described in the Schedule hereto, as an area within which the Esperance Shire Council may impose, in respect of the rateable property therein, a greater rate than that which it imposes elsewhere in the district.

R. D. DAVIES, Clerk of the Council.

Schedule. Differential Rating. Shire of Esperance.

All that portion of land bounded by lines starting from the intersection of a east-west line passing along the southern boundary of Fitzgerald Location 644 with the centre line of the Lort River, a point on a present northern boundary of the Shire of Esperance and extending generally southerly downwards along that centre line to a northern side of Rollond Road; thence westerly and southwesterly along sides of that road and onwards to the prolongation northwesterly of the southwestern boundary of Oldfield Location 1069; thence southeasterly to and southeasterly along that boundary and onwards to and along the southwestern boundary of Location 1071 to its southern corner; thence southerly to the western corner of Location 1077; thence southeasterly along the southwestern boundary of that location and southeasterly along the southwestern boundary of that location and southeasterly along the southwestern boundary of Location 1078 to the

prolongation northerly of the western boundary of Location 1080; thence southerly to and southerly and southeasterly along boundaries of that locations are the contractions of the contraction of the cont and southeasterly along boundaries of that location to its southern corner; thence southeasterly to the eastern corner of Location 1121; thence southwesterly along the southeastern boundary of that location to its southern corner; thence southwesterly to the easternmost northeastern corner of Location 1120; thence southwesterly along the southeastern boundary of that location and southwesterly southeasterly and again southwesterly southwesterly and again southwesterly. southeastern boundary of that location and south-westerly, southeasterly and again southwesterly along boundaries of Location 1119 and onwards to the northernmost northeastern boundary of Location 1114; thence southeasterly, southwesterly, again generally southeasterly and again south-westerly along boundaries of that location to its southern corner; thence southwesterly to the eastern corner of Location 1113; thence southwesterly along the southeastern boundary of that location to the southernmost southwestern corner of Location 1255; thence southeasterly along the of Location 1255; thence southeasterly along the scuthernmost southwestern boundary of that locascuthernmost southwestern boundary of that location to the prolongation northeasterly of the northernmost northwestern boundary of Location 1256; thence southwesterly to and southwesterly, westerly, again generally southwesterly, southeasterly, again generally southwesterly, again southeasterly and again generally southwesterly along boundaries of that Location to the centre line of Ashdale Road; thence generally northerly, generally northwesterly and westerly along that centre line and onwards to the centre line of Beltana Road; thence generally southerly along that centre line to the prolongation easterly of the northern boundary of Location 904; thence westerly Beitana Road; thence generally southerly along that centre line to the prolongation easterly of the northern boundary of Location 904; thence westerly to and westerly and northwesterly along boundaries of that location and northwesterly and westerly along boundaries of Location 894 and onwards to the eastern boundary of Location 888; thence southerly and generally westerly along boundaries of that location and westerly along the southern boundary of Location 877 to the southeastern corner of Location 876; thence westerly northwesterly and northerly along boundaries of that location and onwards to the centre line of Mills Road; thence northwesterly and southwesterly along that centre line to the prolongation southwesterly of the centre line of Oldfield Road; thence northeasterly to and along that centre line to the prolongation southeasterly of the northwesterly to and northwesterly and southwesterly along boundaries of that location and southwesterly along boundaries of that location and southwesterly along the northwestern boundaries of Locations 1020, 1017 and 1016 to the northwestern corner of the lastmentioned location; thence northwesterly along the northwestern boundary of Location 1028 a the lastmentioned location; thence northwesterly along the northwestern boundary of Location 1015 and onwards to the southeastern boundary of Location 1146; thence generally southwesterly along boundaries of that location to its southwestern corner, a point on a present southwestern boundary of the Shire of Esperance and thence generally northwesterly, southwesterly, again northwesterly, northeasterly, again generally northwesterly, westerly, northerly and easterly along boundaries of that shire to the starting point.

(Lands and Surveys Public Plans: 390/80, 391/80, 403/80, 404/80, 421/80, 422/80.)

Premier's Department, Perth, 15th June, 1979.

IT is hereby notified for public information that the Governor has approved of the following temporary allocation of portfolio during the absence from the State of the Hon. R. C. Old, M.I.A. from 29th June, 1979 to 6th July, 1979, both dates inclusive:—

Hon. David Wordsworth, M.L.C. to be Acting Minister for Agriculture,

R. D. DAVIES, Under Secretary Premier's Department. AUDIT ACT, 1904. (Section 33.)

The Treasury, Perth, 18th June, 1979.

IT is hereby published for general information that the following persons have been appointed as Certifying Officers:—

- W. L. Smith for the Department for Community Welfare, from 28/5/79.
- G. Metcalf for the State Government Insurance Office from 11/5/79 to 29/6/79.
- D. A. Moore for the Road Traffic Authority from 21/5/79 to 1/6/79.
- W. Shea for the Department of Agriculture from 14/5/79 to 25/5/79.

L. E. McCARREY, Under Treasurer.

RURAL HOUSING (ASSISTANCE) ACT, 1976-1978.

IT is hereby notified that the maximum amount which the Treasurer may guarantee under section 12 of the Rural Housing (Assistance) Act, 1976-1978, during the period commencing the first day of July, 1979, and ending the thirtieth day of June, 1980, is the sum of five million dollars (\$5000000).

CHARLES COURT,

Premier.

Dated 15th June, 1979.

LAND AGENTS ACT, 1921.

Application for Transfer of a Licence.

To the Court of Petty Sessions at Bunbury:

I, JOHN EDWARD BARNES, of 1 Sturt Street, Bunbury hereby apply as nominee of Heagney Nominees Pty. Ltd. Trading as R. Gard Realty, for the licence currently issued to John Edward Barnes on his own behalf trading as John Edward Barnes of 12A Stirling Street, Bunbury, to be transferred to me to carry on business as a Land Agent at 2 Spencer Street, Bunbury.

Dated the 12th day of June, 1979.

J. E. BARNES, Signature of Applicant (Transferee).

I, John Edward Barnes, concur in this application.

J. E. BARNES, Signature of Transferor.

Appointment of Hearing.

I hereby appoint the 19th day of July, 1979. at 10 o'clock in the forenoon as the time for the hearing of the foregoing application at the Court of Petty Sessions at Bunbury.

Dated the 12th day of June, 1979.

O. SMITH, Clerk of Petty Sessions.

Objection to the granting of the licence may be served on the applicant and the Clerk of Petty Sessions at any time prior to seven days before the date appointed for the hearing.

LAND AGENTS ACT, 1921-1974.

THE following persons are duly licensed to 31st December, 1979, under the Land Agents Act, 1921-

Name; On behalf of; Principal Place of Business.

Abbott, Graham Walter; Himself; 18 Peirse Way, Marmion, 6020.

Abbott, Michael John; himself; 16 Ventnor Ave,

West Perth Adamini, Emilio; 247-249 Fitzgerald Street, North Perth; Northline Developments Pty. Ltd

Adams, Geoffrey Hugh Southey; Himself; 73 Fifth Ave, Mt. Lawley.

Adams, Richard Phillip; Adams & Associates; 236 Rokeby Road, Subiaco. Adkins, Claude Ian Traill; Himself; 26 Wellington

Street, Perth 6000.

Agnello, Leo; New Oxford Estate Agency; 256 Ox-

ford Street, Leederville.

Airey, David Charles; Airey, Potter & Assoc.; Hillway House, 141 Broadway, Nedlands 6009.

Airey, Elaine Gwenyth; Herself; 120 The Strand.

Bedford.

Airey, George Frederick; Fred Airey Estate Agency; 120 The Strand, Bedford. Airey, George Frederick; Lancelin Estate Agency;

120 The Strand, Bedford.

Aldridge, Clive Bruce; Aldridge Enterprises Pty Ltd;

48 Coppin Road, Mundaring.

Alessandrino, Vincenzo Mario; Alessandrino Bros
Nominees Pty Ltd; 193 Main Street, Osborne

Park. Alexander David Warren; David Alexander Associates; 317A Albany Highway, Vic. Park. Allen, Charles; Charles & D. M. Allen; 6 Kielman

Road, Willetton. Allen, Donald Charles; Himself; 32 Ord Street,

Nedlands.

Allen, Donald William; Himself; 29 Strathyre Drive, Duncraig.

Drive, Duncraig.

Allen, Leslie Charles; D.H. Realty; Lot 32 Jack Road, Wattle Grove.

Aloi, Neil John; N. J. Aloi & Associates; 43 Great Northern Highway, Midland.

Anderson, Leslie Charles; Perth Business Brokers, Suite 13, 4th Floor, "Casablanca", 196 Adelaide Terrace, Perth.

Anderson, Neil Allen, John; himself; 41 Gallen, Anderson, Neil Allen, John; himself; 41 Gallen, John; himself; 42 Gallen, John; himself; 43 Gallen, John; himself; 43 Gallen, John; himself; 43 Gallen, John; himself; 44 Gallen, John;

Anderson, Neil Allen John; himself; 41 Gallop Road, Nedlands.

Anderson, Rosalie June; Anderson & Associates; 265 The Esplanade, Mt. Pleasant. Anthony, Jiri; Himself; Lot 18 Edney Road, Maida

Antonas, Stanley; Stanley Antonas & Associates; 60 Coghlan Road, Subiaco.

Antonovich, Gavan George; Antonovich, Di Prinzio Real Estate; Suite 7C, 3 Bishop Street, Morley. Arbuckle, Adrian Winston; Montgomery Anderson & Conway; 3rd Floor, 55 William Street, Perth.

& Conway; 3rd Floor, 55 William Street, Perth.
Archer, Frederick; Associated Business Brokers;
73-75 Hay Street, Subiaco.
Ardizzone, Katherine Ann; Ardizzone & Sinagra
Estate Agents; 38 Shere Place, Kenwick, W.A.
Arkley, Ralph Lionel; Crabb & Assoc. Pty. Ltd.;
1926c Albany Highway, Maddington 6109.
Armstrong, Alfred Terence; Terry Armstrong & Co.;
Suite F, 28 Hislop Road, Attadale.
Armstrong, Barry Mitchell; B. M. Armstrong &
Associates: Suite 38 Parklane Apartments. 132

Associates; Suite 38, Parklane Apartments, 132 Mounts Bay Road, Perth.

Armstrong, Ernest John Wordsworth; E. J. Armstrong & Assoc.; 8 Sholl Street, Mandurah 6210.

Armstrong, George Ian; Himself; 22 Roseberry Avenue, South Perth.

Robert James; Armstrong Armstrong, Limited; 1275 Albany Highway, Cannington.

Armstrong, Robert; Okanagan Pty. Ltd., trading as A. S. Campbell & Co; 4 Progress Street, Morley 6062.

Arnott, Leonard Henry; Arnott & Son; 561 Stirling Highway, Cottesloe.

Arundell, John Richard Harris; Charlwood Pty. Ltd.; 345 Stirling Highway, Claremont.

Ashby, John Edward George; Himself; 46 Edison Street, Dianella.

Ashley, Robert Cyril; Himself; C/- T. M. Moylan

Asmey, Robert Cyrli; Himself; C/- T. M. Moylan and Staff; 41 Kishorn Road, Applecross.
Astone, John; West Wide Estate Agents; 396A Oxford Street, Mt. Hawthorn.
Atherden, Suzanne; Sue Atherden Real Estate; 1
Scarborough Beach Road, Scarborough.
Atkinson, Harold; H. & B. M. Atkinson; Lot 34,
Wanneroo Road, Joondanna.
Attwill, William John; Himself; 25 Cardner Street

Attwill, William John; Himself; 85 Gardner Street, Como.

Atzemis, Phillip; P. Phillips & Company; 7 Dene Street, Mt. Lawley.

Avery, John Kimberley Austin; Himself; 1095 Hay

Avery, John Kimberley Austin; Himself; 1095 Hay Street, West Perth, W.A.
Baccala, Michele; Beaconsfield Estate Agency; 56 South Terrace, Fremantle.
Backhouse, Brian William; B. W. Backhouse & Associates; 59 Central Road, Rossmoyne.
Backhouse, Denise; B. W. Backhouse & Associates; 59 Central Road, Rossmoyne.
Bafile, Camillo; Suburbla Estate Agency; 22 Collie

Street, Fremantle.

Bailey, Gordon Stewart; Himself; 50 Riverview Terrace, Mt. Pleasant. Bailey, Peter Maurice; Himself; 224 Rokeby Road,

Subiaco.

Balaam, Raymond Leslie; Himself; Whitfords Real

Estate Co.; 105 Flora Terrace, North Beach. Banovich, Davorin Milenko; Banovich & Assoc.; 15

Canning Beach Road, Applecross.
Barber, David William; D. W. Barber & Associates (1978); 108 Hay Street, Subiaco.
Barnao, David Anthony; Himself; 251 Adelaide

Terrace, Perth.

Barnes, John; Himself; 12a Stirling Street, Bunbury.

Barnett, Alan Russell; Alan Barnett & Associates;

61 Mitchell Street, Mount Pleasant.
Barnett, John Henry; John Barnett & Associates;
61 Mitchell Street, Mount Pleasant. Barone, Joseph; Joseph's Estate Agency; 40 Russell

Street, Morley.

Barr, Frederick Gratton; J. E. and F. G. Barr; 97 William Street, Perth. Barrow, James Kimberley; Barro House, York Street, Albany. Barrow & Co; Albany

Barton, Bruce Leslie; Norland Realty; 45 Hobart

Street, North Perth.

Bassett-Scarfe, Malcolm Hubert; Bassett-Scarfe
Realty; 16 Pinjarra Road, Mandurah.

Baxter, Frank George; F. G. & M. A. Baxter; 34

Stuart Street, Carnarvon.

Baxter, George Whitehaven; G. W. Baxter & Associates; 364 Charles Street, North Perth.

Beck, Cedric Richard Palmer; Joseph Charles
Learmonth Duffy Pty. Ltd.; 77 St. George's Terrace, Perth.

Bell, Gordon James Craig; Gordon Bell & Associates; 30 Edgewater Road, Manning.
Bell, Ian Edward; Bell & Dawe; c/- Koenig
Johnson & Co Accountants, 702 Murray Street, West Perth.

Bell, Peter John; John A. Bell & Co. Pty. Ltd.; 362-6 Oxford Street, Leederville. Bell, Ross Douglas; Himself; 362/366 Oxford Street,

Leederville.

Bellini, Joseph; Himself; 15 Tate Street, Bentley. Belyea, Russell Clive; Bellcom Real Estate; 113 Colin Street, West Perth. Bennett, Edwin William; Himself; 18 Karrinyup

Road, Trigg.
Bennett, John Geoffrey Marshall; Countrywide
Realty; 92 Outram Street, West Perth.
Bennie, William James; Himself; 91 1st Avenue,

Mt. Lawley.
Bentley, Clarence Joseph; Himself; 51 Broadway,

Nedlands.

Berk, Gerry; Himself; 8-12 Stafford Street, Midland. Berry, Rodney; R. Berry Assoc; 6 Canning Road, Kalamunda.

Beukellaar, Willem Gerritt; Munro George & Co.; 25 Barrack Street, Perth. Bielak, Rae Jillian; A. V. & R. J. Bielak; Shop 2, 81 Acton Avenue, Cnr. Francisco Street, Rivervale.

Bignell, Michael John Smith; Michael J. Bignell Pty Ltd; 108 Queen Street, Busselton.

Binnie, Peter Leonard; Himself; Elder House, 111 St. George's Terrace, Perth.

Birch, Clive Burris; Himself; trading as Clive Birch Real Estate; Shop 3, 108 Lissiman Street, Gosnells.

Bishop, Keith Desmond; Keith D. Bishop Pty. Ltd.; Wallace Way Shopping Centre, Dempster Street, Esperance.

Bishop, Pamela June; Keith D. Bishop Pty. Ltd.; Wallaceway Shopping Centre, Dempster Street,

Blackburne, John Robert; John Blackburne & Co. Pty. Ltd.; 1322 Hay Street, West Perth.

Blagg, Roland Francis; Himself; 1st Floor, 703

Hay Street, Perth.

Blazevich, John; Gama Estate Agency; 491 Beaufort Street, Highgate.
Blennerhassett, Leslie; L & D. M. Blennerhassett; 65 Eighth Avenue, Maylands.
Bloomer, Edward Francis; Terrama Real Estate;

Bloomer, Edward Francis; Terrama Real Estate; 105 Flora Terrace, North Beach.
Blundell, Alan Frank; Blundell's Pty. Ltd.; 775
Canning Highway, Applecross.
Boddington, Aubrey William Lawrence; A. Boddington & Co.; 8 Hillway, Nedlands.
Boddington, Eric Hubert; Boddington & Associates; 22 Emerald Terrace, West Perth.
Bogle, Ian Lockhart; Bogle Bros.; Cathedral Avenue, Geraldton

Avenue, Geraldton.

Bolto, Ian Ross; P. L. Bolto & Co; 71 Clive Street, Katanning.

Bolto, Percy Leonard Ross; P. L. Bolto & Co.; 71 Clive Street, Katanning.

Bombara, James; J. Bombara Real Estate Agent;

9 Clements Road, Booragoon. Bona, Angelo Martin; Okanagan Pty. Ltd Trading as A. S. Campbell & Co; 4 Progress Street. Morley.

A. 5. Campoell & Co; 4 Progress Street. Morley.
Bonavita, Antonio; Bonavita & Associates Pty. Ltd.,
386 South Terrace, Fremantle.
Bonavita, Carol May; Bonavita & Associates Pty
Ltd; 386 South Terrace, Fremantle.
Bonavita, Francesco Michael; Bonavita & Associates Pty Ltd; 386 South Terrace, South Fremantle. mantle.

Bongers, Franciscus Bernadus; Elders Smith Goldsbrough Mort Ltd.; 111 St. George's Terrace, Perth.

Borshoff, Dennis James; F. Borshoff & Assoc; 82 Reserve Street, Wembley.

Boshart, Alfred Hendrik; Kaleema Real Estate Pty Ltd; 11 Hutton Street, Osborne Park. Boult, Leslie Dean; Himself; 81 Petra Street, Pal-

myra.

Bourne, Albert Paul; Himself; 130 Ninth Avenue, Inglewood.

Bovell, Reginald Eustace John; A. R. Bovell & Sons; 42 Queen Street, Busselton. Bower, Derrick Walter; Bower Realty Co.; 256 Can-

ning Highway, East Fremantle. Bowman, David Victor; Himself; 170 Lockhart

Street, Como. Boyle, Colin Keith; Colin Boyle & Co.; 125 Stirling

Highway, Nedlands. Bradbury, Hazel Lilly; Bradbury Estates; 2 Sleat

Road. Applecross. Bradley, John Desmond; Leederville Estate Agency;

34 Dumfries Road, Floreat Park. Bradshaw, Alan William; Himself; 282 Newcastle Street, Perth.

Brady, Brian Peter; Himself; 71 Wood Street,

Swanbourne. Brain, Robert Austin; Brain & Hodge Pty. Ltd; 68

St. George's Terrace, Perth.

Brearley, Donald Robert; Thorogood & Co; 256

Albany Highway, Victoria Park.

Breen, David Michael; Himself; 47 Waratah

Avenue, Dalkeith.

Breeze, Clifford William; Himself; 53 Auckland Street, North Perth.

Breeze, William Norman; Himself; 53 Auckland Street, North Perth.

Bretnall, Martin Frederick; Dalgety Aust Limited; 240 St. George's Terrace, Perth. Australia

Brewer, Douglas Frank; Himself; 37 St. George's Terrace, Perth.

Brice, Elizabeth Mary; Jurien Estate Agency; Lot 385, Westlake Way, Jurien.

Bridge, Glen Richard; Himself; 1300 Hay Street, West Perth 6005.

Brinklow, Roger Raymond; Burke & Gaynor Real Estate Pty. Ltd.; 1122 Hay Street, West Perth.

Britten, Edmond Anderson; Ted Britten & Son;
12 Forrest Street, Collie.
Brockway, Jefferis St. Clair; Brockway Agnew; Old
Fire Station, Phillimore Street, Fremantle.

Brown, Alfred Edgar; himself; 90 Cambridge Street, Leederville

Brown, Brian William; Himself; "Alflat", 3 Terrace Arcade, Perth 6000. Brown, Charles Edward; Himself; 260 Piccadilly

Street, Kalgoorlie. Brown, Graham John; Brown French & Associates; 144 Hannan Street, Kalgoorlie.

Brown, Michael Francis; Brown & Brajkovich Realty Co. Pty. Ltd.; 91 Hay Street, Subiaco. Brown, Terrance; Himself; 9 Malton Court, & Brajkovich

Dianella W.A.

Brown, William Joseph; W. J. and J. Brown In-corporating Great Southern Realty; 370 Mid-dleton Road, Albany. Brown, William Marshall; W. M. Brown & Co.;

1 Preston Street, Como.
Browne, Donald Stanley; Himself; 4th Floor, 66
St. George's Terrace, Perth.

Brownfield, Peter Reginald; Himself; 343A Cambridge Street, Wembley.

Browning, Marian; Browning & Assoc.; 12 Thelma

Street, Como.

Bruce, Eugene Malcolm Estridge; Hatfield & Bruce; cnr. Soldiers Road and Brookton Highway, Roleystone. Bruce, John Malcolm; Armadale Real Estate Co.

Pty. Ltd.; 10 South West Highway, Armadale. Bruce, Mary Evelyn Grace; Armadale Real Estate Co. Pty. Ltd.; 10 South West Highway, Arma-

Bruce, Peter Alexander; (Mt. Claremont Nominees Trading as Peter Bruce & Assoc.) Suite 3, 25 Foss Street, Palmyra.

Bruce, Stephen Robert; Armadale Real Estate Co.
Pty. Ltd.; 10 South West Highway, Armadale.
Brunton, Edward William; Bevilaqua & Williams
Pty. Ltd.; 7th Floor, 105 St. George's Terrace,

Bryant, Jennifer Rosemary; Herself; 3 Adderley

Bryant, Jennifer Rosemary; Herself; 3 Adderley Street, Mt. Claremont.
Buegge-Borshoff, Florence Adeline; F. Borshoff & Associates; 61 Marlow Street, Wembley.
Buegge, Peter Louis; F. Borshoff & Assoc.; 82 Reserve Street, Wembley.
Buktenica, Frank; Express Agency; 274 William Street, Perth.
Bull. Walter George W. G. Bull & Social Reserve.

Bull, Walter George; W. G. Bull & Sons, Room 2, Pamos House, 249 Adelaide Terrace, Perth.

Burgess, William Alfred; W.A.B. Real Estate; 214 Jull Street, Armadale. Burke, Barnard; Himself; 136 Hale Road, Wembley

Downs.

Downs.

Burke, Donald Michael; D. M. Burke & Associates Pty. Ltd.; 3 Blake Street, North Perth.

Burke, Elizabeth Nancye; Raymond Burke & Associates; 234 Stirling Street, Perth W.A.

Burke, John Francis; John F. Burke & Co.; 125

Stirling Highway, Nedlands.

Burnett, Alexander; Burwood Estate Agency; 206

Coode Street Comp.

Coode Street, Como.
Burns, James John; Himself; 16 Fitzgerald Street,

North Perth.

Burridge, Peter Illingworth; Leslie Burridge & Son; 179 St. George's Terrace, Perth.

Burton, Colin Ronald; Himself; 1 Litchfield Street,

Victoria Park. Burton, Joseph;

Phoenix Estates; 60 Browne Avenue, Dalkeith.

Buschgens, Johan Louis; Himself; 87 Hector Street, Osborne Park.

Butcher, Barry Arthur; Perpetual Executors Trustees & Agency Co. (W.A.) Ltd.; 89 St George's Terrace, Perth.

Butcher, Robert Eugene; Keith Murdoch & Co.; 467 Hay Street, Perth.

Butler, Gerard George; Gerard Butler & Associates, 23 Collingwood Street, Dianella.

Byatt, Laurence Alfred; Byatt Real Estate; Shop 10. Thornlie Shopping Square, Thornlie 6108.

- Bynon, Eric John Mark; Himself; 19 Norton Street, Clarke, Ian Maxwell George; Steere & Clarke; 26
 South Perth.

 yrne, Daniel Thomas; Himself; Hawtin Road,
 Forrestfield.
 yrne, Sydney David Thomas; Rurban Estates; 11
 Brewer Street, East Perth.
 Brewer Street, East Perth.

 Brewer Street, East Perth.

 Brewer Street, East Perth.

 Clarke, Jeffrey Duncan; L. J. Hooker Doubleview; 18A Muriel Avenue, Innaloo.

 Clarke, Jeffrey Duncan; Clarke, St. Clarke, St
- Byrne, Daniel Thomas; Himself; Hawtin Road, Forrestfield.
- Byrne, Sydney David Thomas; Rurban Estates; 11 Brewer Street, East Perth.
- Byrnes, Neville Ian; Pinedale Estate Agency; 78 Churchill Avenue, Subjaco.
- Cahill, Alfred George; Himself; 140 Colin Street, West Perth.
- Caird, Gregory Alexander; Himself; Caird & Assoc.; 20 Milne Street, Bicton. Callan, Ronald Leslie; Himself; 1315 Hay Street,
- West Perth.
- Campbell, Alastair Stewart; Okanagan Pty. Ltd.; 4 Progress Street, Morley.
- Campbell, Bruce Gordon; Campbell Consolidated; Central Suite, Fifth Floor, N.C.R. House, 231 Adelaide Terrace, Perth.
- Campbell, Gordon; Campbell Consolidated Central Suite, Fifth Floor, N.C.R. House, 231 Adelaide Terrace, Perth.
- Campbell, Neville Malcolm; Campbell & Sons; 10 Dodonia Gardens, City Beach. Campbell, Patricia; Okanagan Pty. Ltd.; 4 Pro-
- gress Street, Morley.
- Capararo, Pietro; Watson & Capararo; 256 York Street, Albany.
- Carey, Norman Phillip; Norm Carey & Assoc.; 336 Albany Highway, Victoria Park. Cargeeg, Ian Garfield; Himself, trading as Cargeeg Bros.; 56 William Street, Perth.
- Cargeeg, Richard Edwin; Cecil Dent & Ray Car-
- geeg; 41 Barrack Street. Perth. Carlisle. Geoffrey; Himself; Suite 13, 88 Broadway, Nedlands.
- Carmichael, Maxwell James; M. J. Carmichael & Co.; 21 Whitworth Place, Dianella.
 Carr, Stanley William: Western Design Services; 8-10 Milligan Street, Perth.
- Carter. Russell Brian Herbert; Himself; 24 Ker-
- shaw Avenue, Lesmurdie. Carter, Sandra; Bruchard Nominees Pty. Ltd. Trading as Carter Giorgi Realty; Old Perth Road, Bassendean.
- Cary. Richard Warren; R. W. Cary Estates; 3
- Railway Terrace, Rockingham.
 Cash, Samuel George Ernest; George Cash & Co.;
- 13 Paddington Street, North Perth. s. Solomon; Himself; 25 Collingwood Street,
- Dianella.
 Caubo, Carl Frederick; Southern Realty Service;
 10 Hendra Street, Cloverdale.
 Cerini, Graham Victor; Graham Cerini Real
- Estate; 1300 Hay Street, West Perth.
- Chamberlain, Ross John; Ross Chamberlain Estate Agent; 4 Massey Way, Rossmoyne.
- Chambers, Clyde Ronald; Regal Estate Agency; 6 Peet Crescent, Scarborough.
- Chapman, Alfred Ayton; A. A. Chapman & Son; 12 Ellen Street, Subiaco.
- Chapman, Owen Stanley; A. A. Chapman & Son; 12 Ellen Street, Subiaco.
- Chapple, Henry Ernest De Vere; H. Chapple & Assoc.; 343 Stirling Highway, Claremont.
- Charles, Kevin John Frederick; Himself; 243 Hancock Street, Doubleview.
- Chartres, Michael Frederick; Himself; Lot 1 of Lot 61 Richardson Street, Parkerville.
- Chetkovich, Stephen; Himself; 807 Beaufort Street, Inglewood.
- Chillino, Silvano; Chillino Realty; 16 Hampton Road, Fremantle.
- Christian, Ian Michael; Ian M. Christian & Co; 162 Colin Street, West Perth.
- Cizeika, Victor Algis; Vic Cizeika & Assoc.; 56 Tweeddale Road, Applecross.
- Clark, Donald William; Antia Pty. Ltd.; 16 Cleveland Street, Dianella.
- Clark, Lawrence George; M. Clark Realty; 10 Pier Street, Perth.
- Clark, Leslie Alfred; Glenway Realty; 76 Jersey Street, Jolimont.
- Clarke, Anthony; P. T. Peet & Sons Pty. Ltd.; 281 Albany Highway, Victoria Park.

- Clarke, John Barrie; Barrie Clarke & Co; Shop 12, 50 Harvey Street, Mosman Park.
- Clarke, Margaret Joyce; Herself; 47 Parkdale Avenue, Bunbury.

 Cleary, Neville Francis; Letting Services & Estates;
 363 Hay Street, Perth.

 Clemons, Edsel De Vere; South Way Real Estate;
 7 Stirling Street, Bunbury.

 Clifford, Gaynor Dudley; G. D. Clifford; 149 The

- Esplanade, Mt. Pleasant. Clifford, Michael George; Himself; 41 Hampden Road, Hollywood.
- Clifton, Ian Maxwell; John Clifton & Co. Pty. Ltd.;
 444 Cambridge Street, Floreat Park.
 Clifton, John Maudsley; Himself; 5 Yalgun Road,
 City Beach.
- Clifton, Neil Maxwell; Neil Clifton Real Estate Agency; 36 Outram Street, West Perth.

 Coad, William Francis; Himself; W. F. Coad Real Estate; 12 Rokeford Way, Morley 6062.
- Coakley, Maureen; Maureen Coakley & Co; 6
 Parker Street, South Perth.
 Coakley, Richard John; Coakley & Martin; 1A
 Violet Grove, Shenton Park.
 Cocks, Graham; Graham Cocks & Associates; 187
 Main Street Osborne Park

- Main Street, Osborne Park.

 Cole, Frederick George; Himself; 7th Floor, 105 St.

 George's Terrace, Perth.

 Cole, Patrick Rex; Himself; 189 St. George's

 Terrace, Perth.
- Collen, Barry Stanley; Barry S. Collen Pty. Ltd.; 60 Coghlan Road, Subiaco. Collins, Brian Alexander; R. J. Moore & Assoc.;
- 45 Belvedere Street, Belmont. Collins, Stanley Arthur; Cecil Brown & Co. Pty.
- Ltd.; 86 Hannan Street, Kalgoorlie.
- Colson, David James; David Colson Realty; 1st Floor, 623 Wellington Street, Perth.
- Combes, Alfred David; A. D. & J. A. Combes; 37 Uduc Road, Harvey.
- Combs, John Morrison; Himself; 61 Oceanic Drive, Floreat Park.
- Congues, Denis Joseph Anthony; Himself; 55 Loch Street, Claremont 6010.
- Connell, John Edward; T. M. Burke Pty. Ltd.; 8th Floor, A.M.P. Building, 140 St. George's Terrace, Perth.
- Conrad, Raymond John; R. J. Conrad & Associates; 3rd Floor, 33 Barrack Street, Perth. Conti, Francesco; Himself; 13 Tuart Street, Apple-
- cross 6153.
- cross 6153.
 Conti, Giuseppina; Herself; 21 Lake Street, Perth.
 Conti, Paul; Conti Sheffield Estate Agency Pty Ltd.;
 21 Lake Street, Perth.
 Conway, Raymond Albert Edward; Montgomery,
 Anderson & Conway; 55 William Street, Perth.
 Cook, Eric; Eric Cook & Co.; 173 Parkin Street,
 Peakingham
- Rockingham.
- Cooke, Geoffrey Joseph; Geoff J. Cooke, Associates; 83 Wanneroo Road, Tuart Hill.
 Cookson, Brian Charles; Westralian Estates; 1174
 Hay Street, West Perth.
 Cooley, Joan Patricia; Sovereign Real Estate; 4
 King Edward Road, Osborne Park.
- Cooper, Graeme Alfred; Himself; 26 Mayfair Street, West Perth.
- West Perth.

 Cooper, Milton Curtis; 60 Smith Street, Dianella.

 Coote, Hilda May; Southern Districts Estate
 Agency, 13 Stirling Street, Bunbury.

 Coote, John Gordon; Southern District Estate
 Agency; 13 Stirling Street, Bunbury.

 Coote, Kevin John; Southern Districts Estate
 Agency; 13 Stirling Street, Bunbury.

 Coote, Tayrong William: Southern Districts Estate
- Coote, Terrence William; Southern Districts Estate Agency; 13 Stirling Street, Bunbury.
- Copeland, Anthony Hedley; E. R. Pearce & Co.;
- Queen Street, Busselton. Copley, Donald Edward; Himself; 8-12 Stafford
- Street, Midland. Cornell, Ian Bruce; Michael Johnson & Co.; 660 Beaufort Street, Mt. Lawley.

Costello, Joan Bernice: Herself: 325 Pearson Street. Osborne Park.

Cottrell, Allan Ernest; Cottrells Estate Agency; 8 Cook Street, West Perth. Counsel, Maxwell; John Fox & Associates; 3 Muriel

Avenue, Woodlands.

Cowain, Brendan Joseph Stephenson; Himself; 20 Milleara Road, Gosnells.

Cowie, Ronald George; Ron Cowies Estate Agency;

18-20 Princep Street, Bunbury.
Cox, Anthony Charles; A. C. Cox & Associates;
253 Great Eastern Highway, Midland.
Cox, Graeme Sidney; Himself; 13b Norman Street,

Wembley Downs.

Crabb, Jeffrey William; J. W. Crabb & Associates Pty. Ltd,; 1926C Albany Highway, Maddington. Crane, Leslie George; Himself; "Burra Burra"; C/-P.O. Bindi Bindi 6574.

Crawford, Robert Dinning; Himself; 140 St. George's Terrace, Perth.

Creek, Gordon Vivian; Himself; 112 Branksome Gardens, City Beach. Creese, John Edward; Himself; John Creese Real Estate; 74 Chapman Road, Geraldton. Creighton, John Joseph; J. Creighton & Assoc.;

88 Hay Street, Subiaco.
Cribb, Peter Hewitson; P. H. Cribb & Associates;
100B Wanneroo Road, Tuart Hill.

Crofts, Yvonne Dawn; Crofts Realty; Unit 1a Whyalla Street, Willetton.
Crompton, Victor Arthur; Guardian Estates; 3rd Floor, 68 St. George's Terrace, Perth.

Crosse, William Jon; Himself; 296 Canning Highway,

Como.
Curlewis, John Henry Campbell; Himself; 77 St.
George's Terrace, Perth.
Curtis, Phillip William; P. W. Curtis & Co.; 3rd

Floor, C.B.A. House, 40 St. George's Terrace, Perth 6000.

Cuss, Hubert Wallington; Himself; 3 Coventry Road, Shoalwater Bay.

Davey, Peggy; Lyon Davey Real Estate; 26 North

Beach Road, North Beach.

Davidson, Ross William; Estate Homes Davidson &

Assoc.; 44 Ord Street, West Perth. Davies, Gordon Griffiths; Eivers Dyson & Partners;

Suite 1, 88 Broadway, Nedlands Davies, Graeme John; Himself; 40 Cowper Road,

Sorrento. Davies, Graham Leslie; Himself; 200 Cambridge

Street, Wembley.
Davis, Kenneth Ivan; Davis Marsden; 18 Greenwood

Shopping Village. Daw, Clive Wickham; Great Western Realty; 109

St. George's Terrace, Perth.

Day, Graham Merton; Piranha Holdings Pty. Ltd. trading as Nedlands Estate Agency; 208 Hampden Road, Nedlands.

Day, Muriel; Reg & Muriel Day Property Services W.A.; Ground Floor, 255 Hay Street, Perth. Dean, Henry George; H. G. Dean & Associates; 9

Stirling Street, Bunbury Dean, Kathleen Irene; Herself; 96 Paramatta Road, Doubleview.

Dean, Leslie Sydney; L. & M. M. Dean & Sons;

Dean, Desire Sydney, L. & M. M. Dean & Sons; 515 Stirling Highway, Perth. Deane-Johns, Damian Mark; Damian Deane-Johns Real Estate; Shop 7, Warwick Grove, Beach Road, Warwick.

De Beaux, Godfrey James; Godfreys Estate Agency; 660 Murray Street, Perth.

De Klerk, Johan Anton; Himself; 5/188 Riverton Street, Wilson.

Della Maddalena, Gino; Spearwood Estate Agency; 1 Forrest Road, Hamilton Hill.

Del Piano, James Andrew; J. A. Del Piano Estate Agency; 224 William Street, Perth. Dempsey, Alma Winifred; Herself; 95 Scarborough Beach Road, Scarborough.

Dempsey, Malcolm; Himself; 95 Scarborough Beach Road, Scarborough.

Deshon, Chevely Dick Corbett; F. Deshon & Co.; 30 Old Perth Road, Bassendean.

Dethridge, John Boynton; Luxton & Dethridge; 596 Stirling Highway, Mosman Park.

Devenish, Hugh Baldwin; S. B. Devenish & Sons; 187 James Street, Guildford.

Devitt, Harold Thomas; Hancock, Devitt & Assoc.;
44 Ventnor Avenue, West Perth.

Dew, Frederick Robert; Fred Dew & Assoc.; 16
Liege Street, Woodlands.

Deyl, Harry; H. & M. Deyl; 178 Grand Promenade,
Bedford Park.

Dickhart Martin: Martin Dickhart & Associates

Dickhart, Martin; Martin Dickhart & Associates Pty. Ltd.; 99 Hay Street, Subiaco.

Diggins, Rae Edward; Himself; 59 Haig Road, Attadale.

Di Gregorio La Bianco, Agata Rita; Herself; trading as A. R. La Bianca & Associates; 224 William Street, Perth.

Di Nunzio, Luca Carmino; Himself; 66 Station Road, Fremantle.

Di Nunzio, Philip Liberato; Himself; 10 William Street, Fremantle.

Di'Rosso, Vincenzo Giorgio; Artisan Constructions
P/L; 15 Altona Street, West Perth.
Doherty, Brian Patrick; Himself; Shop 1A Bar-

berry Square Kalamunda.

Donaldson, Carleton Rehm; Beneficial Estate Agency

Pty Ltd; 317 Rokeby Road, Subiaco.

Denaldson, David George; Hooker Rex Pty. Ltd.;

8 Parliament Place, West Perth.

Donaldson, John Wayne; Himself; 16-18 Altona Street, West Perth.

Donelly, Alan Leonard; Alan Donelly & Co.; 16 Napoleon Street, Cottesloe. Donohue, Kenneth Clarkson; Himself; 62 Churchill

Avenue, Subiaco.

Dooley, Frederick James; Fred Dooley & Co; 14 Wynyard Street. Yokine. Doropoulos, Larry; Cosmos Realty Co.; 25A Chester

Avenue, Dianella.

Dorsett, Kenneth Charles; Ken Dorsett & Co.; 79 Williams Road, Nedlands.

Dorsett, Norman Arthur; South West Real Estate Pty. Ltd.; 12A Stirling Street, Bunbury

Douglas, Joyce Muriel; Douglas Estate Agency; 32 Cleveden, Karrinyup.

Doyle, James; Himself; 119 North Street, Swanbourne.

Draper, Robert James; Himself; 251-257 Hay Street, East Perth 6000.

Drew, Raymond Edward; Himself; Roleystone Real Estate, 2731 Albany Highway, Kelmscott. Drinkwater, John Francis; Divisional Estates; 170 Brookdale Street, Floreat Park.

Driver, Harrison William; Considine & Driver; 84
Rokeby Road, Subiaco.

Druitt, Paul Ralph; Paul Druitt Real Estate Pty.
Ltd.: 103 Flora Terrace, North Beach.

Harvey William; Himself; Street, Kalamunda.

Dudley, Cyril George; Dudley & Dwyer Limited; 200 St. George's Terrace, Perth.

Dudley, Thomas Henry; T. H. Dudley & Associates; 7 Harvest Terrace, Perth. Dumas, John Charles Oliver; Dumas Nominees

Pty. Ltd.; 3 Albany Highway, Albany.

Dunn, John Frederick James; Himself; C/- Dwyer & Thomas; 9th Floor, A.N.Z. House, 84 St. George's Terrace, Perth.

Durack, Vincent Augusta; Himself; 4 Cornwall Street, Swanbourne.

Dutry, Marius; Index Realty Pty Ltd; Main Street, Osborne Park.

Dwyer, Robert James; Himself; 98 Bateman Road, Mt. Pleasant.

Dymond, Gerald William; Williams & Dymond; Suite 3, 42 Jarrah Street, Cottesloe.

Dymond, William Henry; W. H. Dymond & Associates; 116 Marine Terrace, Geraldton.

Eadie, Andrew Robert; Himself; 48 Mount Street, Perth, W.A.

Eastough. Clyde Leonard; Eastough's Agency; 17 Queen Street, Fremantle.

Eastwood, Brian John; Eastwood Realty Pty. Ltd; 146 Scarborough Beach Road, Mt. Hawthorn.

Eather, Kenneth Edward; Erika Nominees Pty Ltd: Trade as Kenneth Eather Ass.; 41 Blackdown Way, Karriny**u**p.

Eaton, Kevin Leonard; Bridgegate Pty Ltd trading as Kevin Eaton Real Estate; 32 Rudloc Road, Morley.

Eaton, Richard Kenneth; R. K. Eaton & Co.; 161 Marine Terrace, Geraldton.

Marine Terrace, Gerandon.

Edinger, Robert John; Himself; Suite 201, 639
Murray Street, West Perth.

Edmeades, Thomas Royston; Himself; 11 Brazier
Road, Yanchep.

Edwards, Ronald; Himself; trading as Ron Edwards and Assoc.; 709 Newcastle Street, Leederville. Edwards, Stanley John; trading as Dunsbrough Estate Agency (Limited); Naturaliste Road,

Dunsborough.

Edwards, Suzette de Vere; Sue Edwards Real Estate; 27 Haynes Street, Kalamunda.

Eggert, Herbert John; John Eggert Real Estate; 4 Landra Gardens, City Beach.

Eivers, Gay; Eivers Dyson & Partners; Suite 1, Broadway Fair, 88 Broadway, Nedlands. Elliott, Clive Robert; Clive Elliott Jennings & Co.

Pty. Ltd.; 903 Canning Highway, Mt. Pleasant. Elliott, Geoffrey Robert; Elliott & Agnew; 95 St.

George's Terrace, Perth. Elliott, Robert Joseph; Himself; c/- Bogle Bros., 166 Marine Terrace, Geraldton.

Ellis, David James Henry; Ellis & Jacobs; 218B

Nicholson Road, Shenton Park. Ellis, David Nelson; Himself; Shop 55, Mirrabooka

Square, Yirrigan Drive, Turana. Ellis, Donald Anzac; William Ellis & Sons; 55

Ellis, Donald Anzac; William Ellis & Sons; 55
Queen Street, Busselton.
Emerson, Graham John; Lighthouse Realty; 110
Spencer Street, Bunbury.
Engelbrecht, Peter Anthony; Himself; Suite 10,
256 St. George's Terrace, Perth.

Ericson, Lindley Nils; Western Savannahs Real Estate Pty. Ltd.; Trading as Westate Realty; 21 Nautilus Crescent, Scarborough.

Errichetti, Rosina; Herself; 294 Salvado Road, Floreat Park.

Errington, Gordon Francis; P. G. O'Neil & Son; 147 Canning Highway, South Perth. Evans, David Glyndwr; Western Savannahs Real

Estate Pty Ltd; Trading as Westate Realty; 48 Forrest Street, Collie 6225. Evans, Gilbert Eric; Himself; 43 Matthew Way, Crest Hills, Thornlie.

Everington, Alan McGregor.

Realty; 7 Mansel Place, Duncraig.

Tohn: Himself; 8 Alan McGregor: Alan Everington

Everington, Jamie John; Himself; 872 Beaufort Street, Inglewood.

Everington, Ronald James; Everingtons Estate Agency, 872 Beaufort Street, Inglewood.
Evill, Stanley John; Himself; 291 Cape Street, Tuart Hill.

Fagents, Robin Athony; 167 York Street, Albany;

trading name R. A. Fagents and Associates. Fairhead, Fred; F. Fairhead & Associates Pty. Ltd.; 158 Adelaide Terrace, Perth.
Fanchi, Giuseppe; Fanchi Nominees Pty Ltd, trading

as Joe Fanchi & Co (1977); 163A Scarborough Beach Road, Mt. Hawthorn.

Farris, John Robert Pritchard; Western Livestock

Limited; 8-12 Stafford Street, Midland.
Farris, Ronald Sydney Pritchard; Gill-Boine Real
Estate Pty Ltd; 16 Liege Street, Woodlands.
Farris, Pamela; Herself; Western Livestock Centre 14 Stafford Street, Midland.

Farrow, Douglas Arnold; Himself; 2 Cambus Court, Riverton.

Felt, Paul Ernest; Paul Felt & Co.; 177 Grand Promenade, Bedford.

Fennessy, Holes Elizabeth; John Reviews & Co.;

Fennessy, Helen Elizabeth; John Fennessy & Co.; 101 Scarborough Beach Road, Scarborough. Fennessy, John Leonard; John Fennessy & Co.; 101 Scarborough Beach Road, Scarborough.

Ferguson, Alan Shaw; Andony & Sons Pty. Ltd.; 381 Fitzgerald Street, North Perth.

Ferguson, Donald Alan; Himself; Suite 4, 2a Progress Street, Morley.

Ferguson, Kenneth Leslie; Rod Murfitt & Co; Shop 2, 114 Barbican Street, Shelley.

Fermanis, Peter; Himself; 65 Hay Street, Subiaco 6008.

Ferrier, Hubert George, Gragru Nominees Pty. Ltd., 30 Marine Terrace, Geraldton.

Fewtrell, Eileen Ray; Herself; 51 Links Road, Ardross.

Fiorillo, Renato; Himself; 295 Cambridge Street, Wembley.

Fisher, Matthew John; Himself; 62 Churchill Avenue, Subiaco.

Fitzgerald, Raymond John; Ray Fitzgerald & Co.; 68 Coghlan Road, Subiaco.

Fletcher, John Frederick; Himself; 43 Flamingo Run, Willeton.

Fiore, Connie Loretta; Fiore Real Estate; 31 Elm-

wood Avenue, Woodlands.
Forbes, John Leal; John Forbes & Co.; 284 Cambridge Street, Wembley 6014.
Ford, John Edward; John Ford, Associates; 660 Murray Street, West Perth.
Fordham, Richard Shane Clarke; Firmus Nominees

Pty Ltd, trading as Richard Fordham & Co.; 26 Leura Street, Hollywood.

Fowler, John William; Keith Mitchell & Associates; 44B Outram Street, West Perth.

Fowler, Nancy Dorothea Milne; Herself; 4 Coral

Street. Gosnells.
Fowler, Peter Sagar; Himself; Shop 27, Centrepoint Midland.

Fox, Alan Lloyd; C. J. Brown & Associates; 33 Money Road, Melville. Fragomeni, Carlo; Northern Suburbs Estate Agency;

27 Kinsella Street, Joondanna.

Frame, Keith John; Himself; 101 Gregory Street, Wembley.

Francis, Barry Stephen; Himself; 34 Warragoon Crescent, Attadale.

Fraser, Clifford George; Harderse Fraser; 94 Queen Street, Busselton.

Fraser, Ian Colton; Ian Fraser & Co.; 11 Forrest Street, North Beach.

Fraser, John Ilsley; Compass Realty Pty. Ltd.; 524

Hay Street, Perth.

Fraset, Ronald Glen; Willis Raeburn Fraser; 160
Burswood Road, Victoria Park, 6100.

French, Vernon Carlisle; V. C. & X. A. French;

37 Mount Street, Perth.

37 Mount Street, Perth.
Friend, Graham John; G. J. Friend & Assoc.; 11
Summerhayes Drive, Karrinyup.
Frith, Roy; Himself; Unit 2, Shoalwater Centre,
171 Safety Bay Road, Safety Bay.
Fyson, Christopher Hugh; Chris Fyson & Assoc.
Pty. Ltd.; 150 Hannan Street, Kalgoorlie.
Gabriel, Dudley Irwin; Dudley I. Gabriel & Co.;
46 Parliament Place, West Perth.
Gainsford-Brackley, Albert; A. G. Brackley & Co.;
795 Canning Highway, Applecross.

795 Canning Highway, Applecross.
Gainsford-Brackley, Barbara Jocellyn; A. G.
Brackley & Co.; 795 Canning Highway, Apple-

Gallash, Ian; Himself; Shop 4, Sands Shopping Centre, Mandurah, W.A. Galloway, Ernest John; Ross & Galloway Pty. Ltd.; 524 Canning Highway, Attadale. Gardiner, Carol Gail; Herself; 899 Canning High-

way, Mt. Pleasant.
Gardiner, Cyril Gabriel; Himself; 899 Canning

Highway, Canning Bridge. Gardiner, Norman Douglas; Himself; 765B Can-

ning Highway, Ardross. Gardner, Anthony Charles; Himself, 8 The

Esplanade, Perth. Gardner, Graham Albert; Graham Gardner & Co.;

40 Gugeri Street, Claremont. Garland, Arthur John; Garland Nominees Pty. Ltd.

trading as John Garland & Co.; 52 Kings Park

Road, West Perth.

Garmony, William John; Himself; 237 Alexander Drive, Dianella.

Garth, Noel David; Waldock Development & Realty Co.; Suite 7, "Morley Court", 3 Bishop Street, Morley.

Garvey, Graeme Peter; Garvey Bros. Realty; 10 Tumut Road, City Beach. Geha, Shafic; Himself; 10 Hallin Court, Ardross. Gellard, Lionel John; Gellard's Real Estate Agencies

Pty. Ltd.; 162 St. George's Terrace, Perth. Gellard, Winston James; Winston Gellard Pty. Ltd.; 243 Thomas Street, Subjaco.

George, Douglas; Himself; 24 Hillview Terrace, St. James.

Germon, Clive Richard; Himself; 202 William Street, Beckenham.

- Gerrard, Warwick Raymond; Himself; c/o L. J. Hooker Ltd.; 41-43 St. George's Terrace, Perth.
- Gerritsen, Johan Jacob; Straw & Co.; 91 Shenton Road, Swanbourne.
- Giannecchini, Maria; Giannecc 225 Ninth Avenue, Inglewood. Giannecchini & Assoc.;
- Gianoli, Joseph; Southside Realty; Unit C, 145 Rockingham Road, Spearwood.
- Gilbert, Alan Henry; Gilbert Estate Company; 65 Milverton Avenue, Karrinyup.
- Giles, Terry Owen; Terry Giles & Company; Shop 2. Stafford Street Shopping Centre, Stafford Street, Midland.
 Gill, Gerald Charles; G. C. Gill; 28 Clive Street,
- West Perth.
- Gillett, Gerald William; Gilletts Agency Pty. Ltd.; 51A Scarborough Beach Road, North Perth.
- Gishubl, Graham Francis John; Himself; 179 St. George's Terrace, Perth.
- George's Terrace, Perth.
 Gluestein, John; Norbury Enterprises; City Beach
 Shopping Centre; Gayton Road, City Beach.
 Goddard, William Walter Strickland; Himself;
 Shop 8A, Kardinya Shopping Centre; corner
 North Lake Road and South Street, Kardinya.
 Goggins, Leo Charles; Himself; 49 Hampden Road,
- Nedlands.
- Goold, Adrian Bowman; Nairda Nominees Pty. Ltd., trading as Nairda Realty; 179b St. George's Terrace, Perth.
- Goold, Jean Cunningham; Herself; 8 Thelma Street, West Perth.
- Gordon, Ida Franziska; I. F. Gordon; Unit 4, 35 Point Walter Road, Bicton.
- Gordon, Peter Stewart; P. S. Gordon & Associates; 160 Preston Point Road, East Fremantle.
- Gorn, Dane Nigel; Beacon Real Estate; Mt. Newman House, 1st Floor, 200 St. George's Terrace, Perth.
- Gornall, Keith; Keith Gornall & Associates; 13 John Street, North Fremantle.
- Gorringe, John; Gormac Investments Pty. Ltd.; trading as John Gorringe Realty; 2a Davis Road, Attadale.
- Gosling, Alan Richard; Himself; 20 Nicholson Road, Subiaco.
- Graham, Garth Stewart; Himself; trading as Graham Bros. Real Estate; 62 Davies Road, Claremont.
- Graham, John Frederick; Graham's Estate Agency; 4 Balfour Street, Cottesloe.
- Graham, Keith Stuart; Himself; 30 Kings Park Road, West Perth.
- Grant, Kay Frances; Herself; 16 Greenacre Street, Dianella.
- Grant, Trevor William; Grant & Associates Pty. Ltd.; Shop 23a, Dianella Plaza Shopping Centre, Alexander Drive, Dianella.
- Gratwick, Dorothy Marian Jean; Herself; 5 Dempster Street, Esperance.
- Gratwick, Frederick John; Himself; 5 Dempster Street, Esperance.
- Graziani, Martha Ruth; A. & M. Graziani Realty; 34 Salmson Street, Balcatta.
- Green, Jill Frances; Kevin Green & Associates; 4 Pinjarra Road, Mandurah.
- Green, John; J. Green & Co.; 108 Rokeby Road, Subjaco.
- Green, John Gabel; Ian Palmer & Co.; 19 Preston Street, Como 6152.
- Green, Judith Alice; Vernon & Green; Miranda Nominees Pty. Ltd.; 90 Blackwood Avenue, Augusta.
- Green, Kevin Douglas; trading as Kevin Green & Associates; 4-6 Pinjarra Road, Mandurah.
- Green, Thomas Gary; Murray Estate Agency; 90 Blackwood Avenue, Augusta.
- Greenwood, Anthony Wayne; Grenock Realty, 21 Flamingo Run, Willetton.
- Greenwood, Robert David; Himself; 116 Terrace Road, Guildford,
- Gregg, Michael Stevenson; Richard Noble & Co.; 200 St. George's Terrace, Perth.

- Gregory, Peter Andre; Himself; 890 Canning High-
- way, Applecross. Greig, Trevor John; Greig Real Estate; 111 Sydenham Road, Doubleview.
- Grogan, Ronald Kevin; 29 Getting Street, Lathlain Park.
- Grove, Katherine Ann; Herself; Shop 10, 7 Station Street, Cottesloe.
- Guile, Rodney Harry; Seaview Estate Agency, 279 Wanneroo Road, Nollamara.
- Guthrie, Kevin David; Guthrie & Fenton; 36 Ard-
- ross Street, Applecross.

 Haag, Frederick Rudolf Matthew; F. R. & E. F.
 Haag; Commercial Bank Building, Prince Street, Busselton.
- Haagen, Martin Theunis; Rampart Realty; Shop 6, Woodlands Shopping Centre, Rosewood
- Avenue, Woodlands. Habermann, Rosemary Ann; Herself; 113 Albany
- Highway, Bentley. Haddad, Anthony Joseph; A. J. Haddad & Co.; 15
- Pembroke Street, Bicton. Hadjimihalakis, Stamatois; S. Mitchell & Co.; 162
- Rokeby Road, Subiaco. Hagen, Gerald David; Hagen & Co.; Shop 6, Woodlands Shopping Centre, Rosewood Avenue,
- Woodlands. Hall, May Patricia; H. G. Dean & Associates; 9 Stirling Street, Bunbury.
- Hallam, Albert Roy; International Estates; 276 Salvado Road, Floreat Park 6014.
- Hamer, Eric George; Hamer & Associates; Shop 6, Innaloo Shopping Centre, Innaloo 6018.
- Hamilton, Peter Andrew; Peter Hamilton & Co.;
- 66 St. George's Terrace, Perth. Hammond, George Neville Lewis; Himself; 15B Hill Terrace, Mosman Park.
- Hampson, Jocelyn Esma; Herself; 17 Paris Way, Karrinyup.
- Hand, Florence Patricia; 181 Lesmurdie Road, Lesmurdie 6076.
- Handcock, Brian McIntosh; Sanford & Handcock;
 7 Stirling Street, Bunbury.
- Handcock, Nina Maria; Herself; 7 Banksia Street, Bunbury.
- Hands, Mark; Himself; 293 Salvado Road, Floreat Park.
- Harders, John Gustav; Harders & Fraser; 94 Queen Street, Busselton.
- Harman, Josslyn Anthony; Harman & Simpson; Lot 37, Strickland Street, Denmark.
- Harman, Ronald Henry; Ron Harman & Associates; 2 Ednah Street, Como.
- Harper, Roger James; R. J. Harper & Associates; 2793 Albany Highway, Kelmscott.
- Harries, John Marshall; Harries; 2 Pinjarra Road, Pinjarra.
- Harries, Nancy; Harries; 2 Pinjarra Road, Pinjarra.
- Harries, Peter William; Harries; 2 Pinjarra Road, Pinjarra.
- Harris, Frank Victor; Himself; 19 Ferrier Street, Swan View 6056.
- Harris, John Allan; Himself; 66 Great Eastern Highway, Mundaring.
- Harris, William David; L. E. Lenton & Associates Pty. Ltd.; 43 York Street, Subiaco.
- Harrison, William Arthur; Himself; 45 Kurrajong Place, Greenwood.
- Hart, Peter Graham; Grove Hart Realty; 7 Station Street, Cottesloe.
- Hartfield, Pauline Mary; Herself; Suite 3, 69 Hay Street, Subiaco.
- Harvey, Malcolm John; Estates 77 Pty. Ltd.; 15 Rheola Street, West Perth.
- Harwood, Peter Frank; M & A Business Brokers; 4th Floor, 68 St. George's Terrace, Perth.
- Hasluck, Norman John; Himself; 47 Pawlett Way, Karrinyup.
- Hatch, Ronald James; Ron & A Hatch; 24 Howard Street, Perth.
- Hatch, Sydney John; Himself; 46 Marine Terrace, Geraldton.

Hatfield, Anne Elizabeth Paget; Hatfield & Bruce; cnr. Soldiers Road and Brookton Highway, Roleystone.

Hawkins, Peter John; Himself; 44 St. George's Terrace, Perth.

Hawkins, Robert Albert; Himself; 49 Hampden Road, Nedlands.

Hay, Forrest Ramsay; Himself; 5 Burke Street, Bunbury.

Hay, Richard Gordon; Himself; 3 Lewis Close,

Bullsbrook.

Hayes, John William; John Navarie Pty. Ltd.;
trading as John Hayes & Son; Shop 1, Shelley
Hub Shop. Centre, Tribute Street, Shelley.

Hayter, Paul Barrington; Smith, Coffey & Hayter Pty. Ltd.; Suite 19A, 88 Broadway, Nedlands. Heaney, Paul Michael; Paul Heaney & Assoc.; 164

Edward Street, Perth. Hearle, John Hilton; Bindoon Realty; Bindoon. Hebiton, Gloria June; W. E. Clark & Co.; Tudhoe Street, Wagin.

Hender, John Ernest; J. E. Hender; 200 St. George's Terrace, Perth.

Hepburn, Robert James; 29 Charles Street, South Perth 6151.

Hepworth, Michele Clezy; Herself; c/o Justin Seward & Co,; 77 St. George's Terrace, Perth.

Herbert, Newton James; N. J. Herbert & Co. Pty. Ltd.; 43 Richardson Street, West Perth.

Heron, Eileen Joyce; Herself; 224 St George's Terrace, Perth.

Hevron, Michael Gerrard; Panda Realty Pty Ltd; 28-32 Embleton Avenue, Bayswater.

Hewitt, Donald Howard; J. L. Hewitt Pty. Ltd.; 82 Nanson Street, Wembley.

Hewitt, Gerald Fenton; Himself; 1st Floor, Terrace Arcade, 104 St. George's Terrace, Perth.

Hewitt, Jennie Lee; J. L. Hewitt Pty. Ltd.; 82 Nanson Street, Wembley.

Hickey, Terrence Milton; Hickey & Son Pty. Ltd.; 1306 Hay Street, Perth.

Hicks, Ronald Trevor; Himself; c/o Robert Nichevich & Co.; 344 Murray Street, Perth.

Higham, Robert Ernest; Higham & Sons Pty. Ltd.;

21-23 Cantonment Street, Fremantle.

Hill, David Hamilton; W.A. Trustees Real Estate Pty. Ltd.; 135 St George's Terrace, Perth. Hill, Maurice Howard; Himself; 1304 Hay Street,

West Perth.

Hill, Ross Anthony; Hill Morrison & Assoc.; 2223 Albany Highway, Gosnells.

Hillier, Alan Pitman; Himself, trading as Hillier & Errey; 156 Bussell Highway, Margaret River. Hillin, Joseph Gerard; J. G. Hillin; 59 Latrobe

Street, Yokine. Hilton, Ronald Brian; Hilton & Ritchie; 777B

Beaufort Street, Mt. Lawley.

Hoare, Geoffrey Edward; Edward Hoare & Co.; 55-57 Strickland Street, Denmark. Hocking, Gregory Norman; Riseley Realty Corp.

Pty. Ltd.; 15 Kearus Crescent, Applecross.

Anthony; Tony Hoey & Associates; 865 Albany Highway, East Victoria Park.

Hoffman, Terrence James; B. & T. Hoffman Realty; 71 Kimberley Street, West Leederville 6007.

Hogarth, John David Charles; Himself; 4 Toxal Close, Carine 6020.

Holder, Ronald Frederick; R. F. & V. N. Holder; Shop 10, Bayside Shopping Centre, Safety Bay 6169.

Holland, Henry Richard; Himself; 49 Archdeacon Street, Nedlands.

Holland, Hilary Lawrence; Hilary Holland & Associates; 892 Albany Highway, East Victoria

Holland, Margaret Ruth; Mr. Holland & Assoc.; 131 Stoneham Road, Attadale.

Holland, Patrick Alexander Thomas; Himself; 131 Stoneham Road, Attadale.

Holland, Peter Charles; P. C. Holland Real Estate Pty. Ltd.; 17 Canning Road, Kalamunda.

Hollett, Clifford Charles; Hollett & Lawrance; 205 Fitzgerald Street, Northam.

Hollow, Peter Frederick; L. J. Hooker Applecross; 36 Gibson Street, Ardross 6153.

Hondros, James John; Himself; 16 Jukes Way, Wembley.

Hood, Barry James; Karragullen Real Estate; R.M.B. & 256D Chevin Road, Karragullen.

House, Kevin Grahame; Himself; 903 Canning Highway, Applecross.

House, Richard Montague; Himself; 4 Pinjarra Road, Mandurah

Housego, Rodney William; Himself; 91 Hay Street, Subiaco.

Howard, Gordon William; Himself; c/o L. J. Hooker Limited; 41 St. George's Terrace, Perth. Howell, Roger Sanford; Himself; 43 Richardson Street, West Perth.

Hubbard, Anthony Meborn; Hubbard & Loughnan;

25 Canning Road, Kalamunda. Hubble, Brendon Micheal; Himself; C/o Justin Seward Pty. Ltd., 77 St. George's Terrace,

Perth. Hughes, Jeremy Ryder; Himself; 30B Talbot Avenue, Como.

Hughes, Ross Allen; Ross Hughes & Co.; 896 Can-ning Highway, Applecross.

Humich, Ivan; Humich Nominees Pty Ltd; 95A South Terrace, Fremantle.

Hunt, Chrissie; Geo Falle & Co Pty Ltd; 20 Scarborough Beach Road, Scarborough.

Hunt, John Alexander; Himself; 15 Lyall Street, South Perth 6151.

Hunter, Beryl; Hunter Developments; 54 Fletcher Road, Lesmurdie 6076. Hunter, Geoffrey Charles; Jabian Pty. Ltd. T/as Hunter Bros. Realty; 3 Howard Street, Perth. Hunter, James Allen; Himself; 54 Fletcher Road,

Lesmurdie. Hutch, William Francis; W.A. Teachers Credit Society Services Pty. Ltd.; 148 Adelaide Ter-

race, Perth.

Hutcheson, Ian Strang; Hutcheson & Blinco; 10 York Street, North Perth 6006. Hutchison, Donald Mervyn; Contract Nominees Trading as Kempe Hutchison Pty. Ltd.; 87 St. George's Terrace, Perth.

Hymus, Darren Edward; Hymus Irving Partners Pty. Ltd.; 939 Wellington Street, West Perth

6005.
Ibbotson, Maxwell George Thomas; Max Ibbotson & Co.; 3 May Street, Scarborough.
Ingram, James Robert; Himself; 3 Birdwood

Avenue, Como.
Ioppolo, Frances; France Real Estate; Shop 31,

Dog Swamp Shopping Centre, Wanneroo Road, Tuart Hill.

Ioppolo, Frances; Dial-A-Home; Suite 6, 108 Rokeby Road, Subiaco. Irvin, Dene Allan; Allan Irvin Pty. Ltd.; 8 The

Esplanade, Perth. Irvin, Ronald Roy; Ron Irvin Pty. Ltd.; 3 Lichfield

Street, Victoria Park. Irving, Stuart Paul; Himself; 41 Woodsome Street,

Mt. Lawley 6050. Jacka, Charles Wilfred; C. W. Jacka & Co.; 49 St.

George's Terrace, Perth.

Jacka, John Richard; C. W. Jacka & Co.; 49 St. George's Terrace, Perth.

Jackson, Francis; Frank Jackson Homes Pty Ltd; 41 Ardross Street, Applecross.

Jackson, Thomas Frederick; Jackson & Son; 1234 Hay Street, West Perth.

Jagustin, Charles; P. & J. Estate Agency; 540A Charles St., North Perth.

Jarvie, Walter Douglas; Himself; Lot 2, Orton Road, West Byford.

Jenkins, Neville; Nevile Jenkins & Co; 33 Stirling Highway, Nedlands.

Jennings, Edward Bolton; Himself; 903 Canning Highway, Mt. Pleasant.

Jennings, Raymond Thomas; Bennett Jennings & Associates Pty. Ltd.; 11 North Beach Road, North Beach.

Jennings, Richard Oliver; Jennings Estate Agency; 224 St. George's Terrace, Perth.

Jennings, Richard Oliver; The Business Specialists;

224 St. George's Terrace, Perth. Johns, Christine Eleanor; Herself; 66 Keane Street, Wembley.

Johns, Rodney Trevenen; Himself; 30 Aldam Crescent, Shelley.

Johnson, Eleanor Carr; Rawle Johnson & Associates; 53 Canning Highway, Victoria Park.
Johnson, Elizabeth Anderson; Johnson Cable &

Lynes; 14 Cygnet Street, Dianella.

Johnson, Kevin Sydney; Himself; 1st Floor, Arcade House, 96 St. George's Terrace, Perth. Johnson, Michael Keith; Johnson Rural Agencies;

11 The Crescent, Midland.

Johnson, Ronald Peter; Himself; 16 Roscorla
Avenue, Mt. Yokine.

Johnston, Digby Theodore; Himself; Tudor Court,

Johnston, Digby Theodore; Himself; Tudor Court, 104 Colin Street, West Perth
Johnston, Frederick Spencer; DEBE Nominees Pty
Ltd Trading as F. S. Johnston & Associates; 13 Canning Road, Kalamunda.
Johnston, Kimberley Lawson; K. L. Johnston Estate Agency; 14 Haynes Street, Kalamunda.
Johnston, Maxwell Richard; M. R. Johnston & Associates; 100 St. George's Terrace, Perth.
Johnston, Owen Mark; Owen Johnston & Associates; Rockingham Park Shopping Centre, Rockingham Park.

Rockingham Park.

Rockingham Park.

Johnston, Rodney Forster; Steere & Clarke; 26
Stirling Street, Bunbury.

Johnstone, James Clifford; Osborne Land Agency;
195 Main Street, Osborne Park.

Jones, Alan Harry; Himself; c/o Justin Seward
Pty. Ltd.; 77 St. George's Terrace, Perth.

Jones, Eric Alfred; Himself; 350 Safety Bay Road,
Safety Bay

Safety Bay.

Jones, Malcolm Francis; Amalgamated Realty Pty
Ltd; 64 Kings Park Road, West Perth.

Jones, Margaret Faye; Jones Realty; 13 Andrew

Street, Esperance.

Jones, Murray John; Murray Jones & Associates; 38 Graham Road, Gooseberry Hill.

Jones, Raymond Owen; Armstrong Jones Limited; 1275 Albany Highway, Cannington.

Jones, Trevor; Himself; 1338 Albany Highway Can-

nington.

Jorgensen, Terence Howard; Himself; 24 Jarret Street, Woodlands.

Joseph, Jeffrey Richard; Himself; 179 St. George's

Terrace, Perth.

Kalazich, Warren; Warren Kalazich Nominees Pty.

Ltd.; trading as Kalazich Smith & Associates,
50 Sanford Street, Geraldton.

Kay, David Brecklon; Himself; Unit 2, 16 Comer Street, Como.

Kay, David Charles; Kay Estate Agency; 228 Riseley Street, Booragoon. Keast, Simon James; Himself; 334 Middleton

Road, Albany. Keillor, Archibald Dempster; Himself; Lot 62

Coolgardie Road, Somerville, Kalgoorlie.

Kelly, Laurence George; L. Kelly & Co. Pty. Ltd.; Shop 17, Belmont Forum, Belmont.

Kelly, Stephan Michael; Himself; 71 Partridge . Way, Langford.

Kempe, Rupert Saul; Himself; 12 Riley Road, Claremont.

Kendle, Ivan John; Kendle & Co., 76 Francis Street, Perth.

Kendle, June; Herself; 13 Hodder Way, Karrinyup. Kennedy, Brian Edward; Himself; 32 Stirling Street, Bunbury.

Kennedy, Graham Nevil; Himself; 22 Henley Road, Mt. Pleasant.

Kennedy, Gregory James; Greg Kennedy & Associates; 8 Johnston Street, Peppermint Grove.

Kennerley, David Arthur Amos; Kennerley & Co.; 217A Main Street, Osborne Park.

Kennerly, Kevin John; Swan Property Management Pty. Ltd.; c/o Messrs. Kennerly Nicholson; 44 Ventnor Avenue, West Perth.

Kent, Allan Stanley; Kent & Associates; Suite 2, 266 Hay Street, Subiaco.

Kenworthy, Gerard Anthony; Himself; 4 Slocum Street, Wyalkatchem.

Keogh, Hubert Camillus; Himself; Keogh & Associates; Shop 23, Victoria Market, Albany Highway, Victoria Park.

Ker, Kenneth Thomas; Ken Ker & Associates; 250 Railway Parade, West Leederville. Kerr, Robert Walker; P. C. Kerr & Associates; 200

St. George's Terrace, Perth.
Kevill, Sandra Wendy May; Herself; 134 Stirling
Terrace, Toodyay.

Kevill, William George Glanville; W. G. Kevill & Co.; Heal Street, Quairading.
Keys, Peter; Himself; 9 Pointer Way, Girrawheen.

Killerby, Gerard Kempston; Killerbys Pty. Ltd.; 82-86 Queen Street, Busselton.

Kilminster, Dorothy Isabel Duncan; Bader Real Estate; 10 Pier Street, Perth. King, Alexander; Himself; Flat 33, Stirling Towers;

Smith Street, Highgate.

King, Michael Boyd; Corporate Planning & Financial Services Business Brokers Pty. Ltd.; 14
Thelma Street, West Perth.
King, Robert Owen; R. A. & R. O. King; 225 North
Beach Road, Tuart Hill.
King, Rosemary Anne; R. A. & R. O. King; 225
North Beach Road, Tuart Hill.
Kingston, Robert Charles; Himself; Suite 1, 703
Murray Street, West Perth.
Kinsella, Peter Quain; Himself; 25th Floor, 77, St.

Kinsella, Peter Quain; Himself; 25th Floor, 77 St. George's Terrace, Perth.

Kitcher, Arthur Henry; Himself; 89 Whatley Crescent, Bayswater.

Knezovich, Charlie Harold; Benara Road, Caversham.

Knight, John Morfitt; Himself; Shop 2, 2186 Albany Highway, Gosnells.

Knox, Raymond Alan; Knox Statewide Real Estate

Pty. Ltd; Shop 4, Dog Swamp Shopping Centre, Wanneroo Road, Tuart Hill. Kollman, Barry Hilliard; Wembley Estate Agency

Co. Pty. Ltd.; 343A Cambridge Street, Wem-

bley. Kordic, Veljko; Kordic's Land & Estate Agency; 2

Rose Street, Manjimup. Kyros, Jack George; Tamarind Pty. Ltd.; trading as Ian MacPherson & Associates; 134 Oats Street, Carlisle.

La Cava, Angela Michelle; Miles O'Connor Real Estate; 894 Canning Highway, Applecross.

La Cava, Angela Michelle; La Cava Real Estate; 409 Oxford Street, Leederville.

Ferla, Loris Hughes; Himself; 186 William Street. Perth.

Lamb, John Charles; Aird Wells Real Estate; 290
 Fitzgerald Street, Perth.
 Lambert, Frederick; Himself; 63 Oceanic Drive,

Floreat Park. Lane, Kay Valmai; John Paioff & Associates; 657

Beaufort Street, Mt. Lawley

Lapsley, Lloyd Irwin; Himself; 57 Margaret Street, Cottesloe.

La Spina, Rosario Joseph; La Spina & Kotula; 207 William Street, Perth.

Lavender, Doris Pauline; Dorchester Realty; 220 Balcatta Road, Balcatta.

Lavery, Franklin Raten; Hunter and Lavery; Shop 34 Kwinana Hub Shopping Centre, Gilmore Avenue, Kwinana.

Lawrence, Jon Hague; Winslade & Lawrence; Shop 6, 35 Mends Street, South Perth.

Lee, Frederick John; F. John Lee & Associates; Colorado, Fieldway, Lynwood.

Lee, Oscar George Rankin; Himself; 37 St. George's Terrace, Perth.

Richard William George; Himself; 140 St. George's Terrace, Perth.

Lee-Steere, Renny Robert John; Himself; 10th Floor, 191 St. George's Terrace, Perth.

Fevre, Douglas; Melville Estate Agency; 575 Canning Highway, Alfred Cove.

Fevre, Eileen Alberta; Herself; 575 Canning Highway, Alfred Cove.

Lehne, Walter Frederick; Walter F. Lehne & Co; 4 Emerald Terrace, West Perth.

Leighton, Robert William; Robert Leighton & Co.; 144 Hannan Street, Kalgoorlie.

Lennon, Anthony Wayne; Tony Lennon, Associates; 3rd Floor, Law Chambers, Cathedral Avenue, Perth.

Lennon, Ernest Silvester; Ernest S. Lennon & Co.; 340A Cambridge Street, Wembley.

Lennon, Michael Ernest; Ernest S. Lennon & Co.; 340A Cambridge Street, Wembley.

Lennon, Peter Geoffrey; Peter Lennon & Co.; 2193 Albany Highway, Gosnells.

Lenton, Leslie Ernest; L. Kelly & Co. Pty. Ltd; Shop 18, Belmont Forum; Cloverdale. Leonard, Neil Francis; Himself; Shop 27, Centre

Point, Midland.

Leschen, John Frederick; Attwill & Leschen
Estates; 85 Gardiner Street, Como.

Lester, David; David Lester & Associates; 14 Near-

water Way, Shelley.
Lester, Richard Denis; R. D. Lester & Associates;
18th Level, 77 St. George's Terrace, Perth.
Lewer, Michael Alan; Himself; trading as Lewer
Clifford Real Estate; 41 Hampden Road, Nedlands.

Lewis, John Gregory; 10 Scarborough Beach Road, Scarborough.

Lewis, Lyndon John; Himself; 154 Mill Point Road, South Perth.

Liggins, David Stewart; Sterling Estates; 8 Par-liament Place, West Perth. Lilleyman, Leslie Murray; Lilleyman Nominees Pty

Ltd., cnr McDonald and Flinders Streets, Tuart Hill.

Limnios, Helen; Limnios & Associates; 272 William Street. Perth.

Street, Ferun.
Lindsay, Hilda Lilian; Lindsay & Chetkovich; 807
Beaufort Street, Inglewood.
Lingard, Lawrence James; L. J. Lingard & Co.;
215 Hay Street West, Subiaco.
Linton, Reginald Robert; Lintons Estate Agency;
23 Scarborough Beach Road, Scarborough.

Lister, Arthur; Lister Estate Agency; 307 Stirling Street, Perth.

Lodge, George William; Himself; 3 Camelia Court. Ferndale.

Logan, Thomas Michael; Mike Logan's Realty; 20

Scarborough Beach Road, Scarborough.
Loh, James William Stewart; Varennes Pty. Ltd.
trading as Kempton Morrill & Co.; 180 Hampden Road, Nedlands.

Lombardo, Cosimo; C. Lombardo Estate Agency; 226 Main Street, Osborne Park. Lomma, Tony Vito; Lom-Frey Real Estate; Unit 1, Burrendah House, 7 Woodpecker Avenue,

Willeton.
Loois, John; Loois Real Estate; 4 Dartmouth
Avenue, City Beach.
Lorimer, Geoffrey Malcolm; G. M. Lorimer & Co.;

331 Canning Highway, Palmyra.

Loughridge, John William; Himself; 112 Empire Road, Wembley Downs

Low, Glenn William; G. W. Low; 26B Blackburne Drive, Kelmscott.

Lucas, Warren John; Roger Lucas Estates; 25 Robert Street, Osborne Park.
Lummis, Ernest Ivan: Himself; Shop 8, Highgate

Court, 124 High Street, Fremantle.

Luxton, Walter John; Himself; 596 Stirling Highway, Mosman Park. Lynch, Peter Dennis; Himself; 220 St. George's

Terrace, Perth.

Lyon, Murray Dudley; Lyon Davey Real Estate; 26 North Beach Road, North Beach.

Lyon, Russell Geoffrey; Lyon Davey Real Estate;

26 North Beach Road, North Beach.

MacDermott, John Pearce; John P. MacDermott
& Son; 135 St. George's Terrace, Perth.

MacDermott, Michael John; John P. MacDermott & Son; 135 St. George's Terrace, Perth.

MacEwen, Graeme John; L. J. Hooker, West Perth; 15 Hay Street, Subiaco, W.A.

MacKay, Ian Bannerman; Ian B. McKay & Co.; 21 Hornsey Road, Floreat Park.

Mackin, Brian Christopher; A. Shepherd & Co. Pty. Ltd.; 189 St. George's Terrace, Perth.

Macliver, David Scott; Himself; 42 Eighth Avenue, Maylands.

Macoboy, Richard James; Himself; 21 Third Avenue, Mt. Lawley.

Mair, John Christian; Mair & Co. (W.A.) Pty. Ltd.; 3rd Floor 179 St. George's Terrace, Perth.

Maller, Sandra; Allan Maller Real Estate; Chelsea House; 143 Stirling Highway, Nedlands. Maloney, John; Himself; 85 Bateman Road, Mt.

Pleasant.

Manners, Norma Irene; R. G. Manners & Associates; 20 Clive Street, Bicton.
Manners, Robert George; R. G. Manners & Asso-

ciates; 20 Clive Street, Bicton. Manners, William Barrie; Himself; 156 St. George's

Terrace, Perth. Manning, Albert Arthur; Manning & Sons; 126

Gardiner Street, Moora.
Manning, Robert Archer; F. Deshon & Co; 30 Old Perth Road, Bassendean.

Manolas, James Anthony; Himself; 497 Abernethy Road, Kewdale.

Mapstone, Peter Charles; Himself; 43B Caesar Street, Beaconsfield. Marchese, Theodore Tindaro; Himself; 14 Frape

Avenue, Yokine.

Marinich, Boyden Anton; Canterbury Nominees Pty Ltd; 18 Wray Avenue, Fremantle. Marinko, Matthew John, Hawthorn Estate Agency;

467 Scarborough Beach Road, Osborne Park. Marinko, Yvonne Lorraine; Hawthorn Estate

Agency; 467 Scarborough Beach Road, Osborne Park.

Markham, John Robert Pervical; Carine Nomi-

nees Pty. Ltd.; 20 Nicholson Road, Subiaco. Marris, John Walter; John Marris & Co.; 8 Wilton Place Scarborough.

Marron, Errol Francis; Marron & Associates; 91 Hay Street, Subiaco. Marsden, William Lloyd; Himself; 20 Parker

Avenue, Sorrento.

Marshall, Arthur Hugh; Marshall & Yeates; 63 Great Eastern Highway, Mundaring. Marshall, Oliver Arthur; Arthur Marshall Real Estate; Suite 11, Wellington Village, Dormans Road, Morley.

Martin, Angus Gavin; Himself; 17 Clanmel Road,

Floreat Park, W.A.

Martin, Archibald Alfred—Archie Martin & Sons
Pty. Ltd.; 94 William Street, Perth.

Martin, Donald Ignatius; D. I. Martin Real Estate;

142 Colin Street, Wembley Downs.

Martin, Gordon Lindars; Martin Estates; 101 The

Esplanade, Mt. Pleasant.

Martin, John McArthur; Acton Real Estate Pty.
Ltd. trading as Acton Consolidated; 81 Waratah Avenue, Dalkeith.

Martino, Rocco; Himself; Suite 2, 73 Hay Street,

Subiaco.

Masotto, Augenio Ross; A. R. Masotto & Associates Pty. Ltd.; 44 Fitzgerald Street, Geraldton. Massam, Maureen Winifred; Thomas Massam &

Associates; 1205 Hay Street, West Perth. Maxwell, Robert Richard; R.E.A. Pty. Ltd.; Shop

19, Arcade Shopping Centre, Rockingham.

Maxwell, Robert Wagner; Shop 19, Arcade Shopping Centre, Rockingham.

Mayes, Suzanne Lucille; Herself; 60 Ford Road,

Lesmurdie.

Mazza, James Antonio; Himself; 6th Floor, 16 St. George's Terrace, Perth.

Meegan, Brian Patrick; Himself; C/- Justin Seward & Co.; 77 St. George's Terrace, Perth.

Meers, David Norman; Himself; 37 Salter Point

Parade, Salter Point.

Meers, Pamela Faye; Herself; 37 Salter Point Parade, Salter Point.

Meiers, Boyd Finlayson; Himself; Lot 13, Jarrahdale Road, Jarrahdale.

Melrose, Graham William; Melrose Nominees; 133 Claremont Crescent, bourne.

Merizzi, Guiseppe Gianfranco; Merizzi Estate Agency; 208 William Street, Perth. Messina, Salvatore; S. Messina Estate Agency Pty. Ltd.; 1034 Wellington Street, West Perth. Mews, Walter Jasper; Yanchep Land Agency; 12 Ruby Street, North Perth. Meyers, William Ernest; Meyers Realty; 15 Stewartby Crescent, Viveash. Meyer, William Vondel; Himself; 27 Mile Peg, Fremantle Road. Mandurah.

mantle Road, Mandurah.

Michael, Michael Agapitos; Kingsley Estates; 243 Fitzgerald Street, Perth. Michell, Anthony John; Himself; 5th Floor, 100 St. George's Terrace, Perth.

Michell, Anthony John; Tony Michell & Associates; 100 St. George's Terrace, Perth.

Mickle, Bryan Douglas; P. C. Kerr & Associates;

200 St. George's Terrace, Perth. Middleton, Walter Stewart; Total Business Brokers & Estate Agents; 79 Bennett Street, East Perth. Milentis, Louie; Himself; 20 Highbridge Way, Karrinyup.

Miles, Laurence Ambrose; Milestone Agencies; 64

Riseley Street, Ardross.

Miller, Lional Cecil; Homes & Land Co.; 68 Empire

Avenue, Wembley Downs.

Mills, Arthur Andrew; Gosnells Estate Agency; 2251 Albany Highway, Gosnells.

Mills, Arthur Andrew (Jnr.); Gosnells Estate Agency; 2251 Albany Highway, Gosnells 6110.

Milne, Kevin Joseph; K. J. Milne and Associates; 60 Kings Park Road, West Perth.

Milner, John Borger; Milner, & Co. Phy. Ltd.: 44

60 Kings Park Road, West Perth.

Milner, John Roger; Milner & Co. Pty. Ltd.; 44
St. George's Terrace, Perth.

Minchin, Ronald d'Esterre; Himself; Room 1, 24
Leura Street, Nedlands 6009.

Minear, Robert David; Himself; 20th Floor, 140
St. George's Terrace, Perth.

Miorada, James Peter; J. P. Miorada Estate Agency;
254 St. George's Terrace, Perth.

Mitchell, Keith Douglas; Keith Mitchell & Assoc.;
Pty. Ltd.; 446 Outram Street, West Perth.

Mogridge, Edward Alan; Glendene Realty; Shop
10, Thornlie Square, Shopping Centre, Spencer

10, Thornlie Square, Shopping Centre, Spencer

Road, Thornlie.

Molony, Peter Damian; Himself; C/o Kevin Sullivan & Associates, 200 St. George's Terrace, Perth.

Monaco, Gino; I mantle 6160. Himself; 88-92 High Street, Fre-

Moody, Elizabeth Grace; Regis Realty Pty. Ltd.; 402 Scarborough Beach Road, Osborne Park.

Moody, John Arthur; Moody's Real Estate; 778 Beaufort Street, Mount Lawley.

Moore, Allan Arthur; Himself; 64 King's Park Road, West Perth.

Moore, Robert Earle; Wanneroo Districts Realty;
28 Corrigan Way, Greenwood.

Moore, Vincent James; Himself; 891 Canning High-

way, Applecross.

Morcombe, Donald Philip; Himself; 484a Great Eastern Highway, Greenmount.

Morcombe, Jeffery Roger; P.C.U. Trading Pty. Ltd.; 250 Adelaide Terrace, Perth.

Morellini, Ron; James West Pty. Ltd.; 5th Floor, 10 William Street, Perth.

Morellini, Warren; West Star Real Estate; 5th Floor, 10 William Street, Perth 6000.

Morgan, Kenneth George; Ken Morgan; 3 Spring Park Road, Midland.

Morrill, Kenneth Frank; Himself; 180 Hampden Road, Hollywood.

Morris, Trevor Gershom; Himself; 13 Wirilder Cresscent, Greenwood 6024. Morrison, Archibald John Taylor; A. J. T. Mor-rison & Co.; Suite 11, First Floor, Terrace Arcade, Perth.

Morrow, Marcia; Herself; 902B Canning Highway, Applecross.

Morse, Horace Neville; Himself; 53 Hastie Street, Bunbury.

Moser, William; Himself; 63 Railway Parade Mt. Lawley.

Mounsey, Patricia Carole; Herself; 99 Welwyn Avenue, Manning.

Moylan, Joseph James; J. J. Moylan & Co.; 4

Bowman Street, South Perth.

Moylan, Patrick Francis; T. M. Moylan Nominees
Pty. Ltd.; 41 Kishorn Road, Applecross.

Moylan, Thomas Michael; T. M. Moylan Nominees

Pty Ltd; trading as T. M. Moylan & Staff! 41 Kishorn Road, Applecross.

Mulvay, Keith Maxwell; Mulvays Estate Agency; Dunster Road, Innaloo.

Mungiolo, Raphael; Northline Developments; 247-249 Fitzgerald Street, North Perth 6006.

Munro, William Arthur; Munro-George & Co.; 25 Barrack Street, Perth.

Munyard, Noel Frederick; Noel Munyard Pty. Ltd.;

220 St. George's Terrace, Perth.

Murfitt, John Rodney; Rod Murfitt & Company;
Shop 2, Shelley Village, 114 Barbican Street, Shelley.

Murphy, Ethel Jocelyn; Park Estate Agency Pty. Ltd.; 931 Albany Highway, East Victoria Park. Murphy, Francis Gerald; Frank Murphy & Associ-

ates; 6 Bendigo Way, City Beach.

Murphy, Thomas Keith; Park Estate Agency Pty.
Ltd.; 931 Albany Highway, East Victoria Park.

Murphy, Thomas Richard; Himself; 931 Albany
Highway, East Victoria Park.

Murray, Donovan Francis; R. W. Cary Estates; 3 Railway Terrace, Rockingham.

Muscara, Nicola; Nick Muscara Estate Agent; 95 Brisbane Street, Perth.

McAlister, Ian; Himself; 202 William Street, Beckenham.

McCamey, Geoffrey Warren; Lawley Estate Agency; 2 Cornwall Street, Dianella.

McCarthy, Ellen Christine; Herself; 279 Wharf Street, Queens Park.

McCarthy, James Joseph; V. E. & J. J. McCarthy; 262 Canning Highway, Bicton.

McCombes, John; McCombes & Edwards Pty Ltd; 37 St. George's Terrace, Perth.
McCormack, James Malcolm; J. M. McCormack & Co.; 33A Canning Highway, Victoria Park.
McDonagh, William Ian; Himself; Ian McDonagh & Assoc.; 43 Kirwan Street, Floreat Park 6014.
McDonald, Kim Richard; Himself; trading as McDonald Realty; 1st Floor, 180 Safety Bay Road, Safety Bay

McEwan, Clifford Richard; Himself; 147 Lord Street, East Perth.

McGavin, Alexander; Himself; 100 Arcadia Drive, Safety Bay.

McGillivray, Stuart Ross; Himself; 5 Reddy Avenue, Mundaring.

McGinnity, Kevin James; Himself; 11th Floor, Mt. Newman House, 200 St. George's Terrace, Perth. McGrath, Francis Patrick; Himself; 11 Hazel Avenue, Doubleview.

McKean, Trevor John; Himself; 7 Reed Road, Melville.

McLean, Bruce Gordon; H. & R. McLean; 1919A Albany Highway, Maddington.

McLean, Hector McDonald; H. & R. McLean; 1919A

Albany Highway, Maddington. McLean, Rita May; H. & R. McLean; 1919A Albany Highway, Maddington.

McLennan, Ross Alexander; McLennan Estate; 17 Ord Street, West Perth.

McManus, John Patrick; McManus Nominees Pty Ltd.; Trading as McManus Realty; 77 Hay Street, Subiaco. McNamara, William Howard; A.P.C. Realty; 77

Hay Street, Subiaco.

McQuarrie, Lennox George; Lex McQuarrie and

Co.; 50 Clive Street, Katanning.
Nankivell, Frederick Arthur; F. A. Nankivell & Co.;
49 St. George's Terrace, Perth.
Nardizzi, Joseph Michael Anthony; Choice Constructions Pty. Ltd.; Shop 8, 366 Grand Promenade, Dianella.

Naughton, Anthony Patrick; Les Friday Sales Pty Ltd.; 9 Ogilvie Road, Applecross.

Neely, Warick Duval; Neely Estates; Suite B, WNA House, 28 Hislop Road, Attadale. Nelligan, Gerald Aloysius; Himself; 43 Adrain

Street, Palmyra.

Nelson, Raymond Walter; Ray Nelson & Co.; 183 Esther Street, Belmont.

Nevill, Thomas Laurence; Australian Hotel Brokers; 4 Crawley Avenue, Crawley 6009. Newell, Harry; Harry Newell Estate Agency; Roly-

stone Shopping Centre, Jarrah Road, Rolystone. Newman, Brian John; Roy Weston & Co.; 2A

Progress Street, Morley.

Newnes, Morris Frank; Himself; 6 Waltham Way, Morley.

Newnham, Allan Richard; Rank Nominees; trading as Newnham Realty; 2 Leura Street, Hollywood.

Newnham, Stanley Gordon; Don Newnham & Son; 64 Kintail Road, Applecross.

Newton, Keith Ross Gabor; Keith Newton Realty; 42A Grantham Street, Wembley.

Nicholas, John Sydney; Himself; trading as John S. Nicholas & Associates; 28 Mayfair Street, West Perth.

Norris, John Walter; Himself; 110 Waterloo Street, Joondanna.

Norrish, Leslie Charles; P. Norrish & Co.; 196 Fitzgerald Street, Northam.

Nottage, Bruce William; Munyard & Nottage Pty. Ltd.; 2nd Floor, 220 St. George's Terrace, Perth. Nunn, Wilfred John; Himself; 59 Throssell Street, Collie.

O'Brien, Thomas Neil; Bunbury Land & Estate Agency; 133 Victoria Street, Bunbury. Ockerby, Robert John; R. J. Ockerby & Co.; 94

Hay Street, Subiaco.
O'Connor, John Tanner; Himself; John O'Connor & Assoc.; 239 Hay Street, Subiaco.
O'Connor, Michael Joseph; Himself; 46 Forrest

Street, Cottesloe. O'Dea, Elza Victoria; J. & E. O'Dea; 153A The

Esplanade, Mt. Pleasant. O'Dwyer, Desmond Leonard; O'Dwyer & Company;

56 Kings Park Road, West Perth

Oldfield, Phillip Hyde; Himself; 7 Kardinya Road, Kardinya 6163.

Olifent, Percival John; F. V. Olifent & Sons; 41 St. George's Terrace, Perth.

O'Neil, John James; John O'Neil & Son; 33 Abbey Road, Armadale.

O'Neil, Ross Charles; P. G. O'Neil & Son; 147 Canning Highway, South Perth. O'Neil, Sherrel Lynn; John O'Neil & Sons; 33

Abbey Road, Armadale.

Orifici, Rosetta; R. & G. Orifici & Co.; 347B
Cambridge Street, Wembley.

Orlando, Charles Anthony; Orlando Realty; 295 South Street, Hilton. Ormsby, Alexander Eldon; Himself; 57 Bedford

Avenue, Subiaco. Ormsby, Lionel John; Ormsby & Co.; 162 Canning

Highway, East Fremantle.

Orner, Stephen; Stephen Orner & Co. Pty. Ltd.;

Orner, Stephen; Stephen Orner & Co. Fly. Ltd., 37 Dumbarton Crescent, Mount Lawley. Ossy-Orley, Tibor Elemer; Geraldton Estate Agency (1977) Shop 6, Geraldton Shopping Centre, Geraldton W.A. O'Sullivan, Francis Donald; General Agency Co. Pty. Ltd.; Elder House, 111 St. George's Terrace,

Perth.

ullivan, Francis Donald; Himself; 111 St. George's Terrace, Perth. O'Sullivan,

Oswald, Lionel Robert; Himself; 82 Sussex Street, Maylands.

Owen, Maurice Anthony; Jones Lang Wootton; 20th Floor, 140 St. George's Terrace, Perth. Ozolins, Eric; Ozolins Real Estate Pty. Ltd.; Suite 9, 69-71 Hay Street, Subjaco. Paciente, Dario Joseph; Himself; 7 Howard Street,

Perth.

Packer, Douglas Mark; Himself; 5B Emerald Avenue, Mt. Pleasant. Paddon, Robert Gregory; Himself; 2A Progress Street, Morley.

Paine, Abner Rupert James; G. C. Curlewis & Co.;

125 Fitzgerald Street, Northam.
Palmer, Allen Charles; Palmer North Real Estate;
652 Beaufort Street, Mt. Lawley.
Palmer, Ian Murray Charles; Ian Palmer & Co.;

14 Outram Street, West Perth.

Panetta, Vincenzo; Himself; Hayward Street, Harvev.

Paramor, Phillipa Esme; Albion Estate Agency; 27 Bruce Street, Nedlands.

Parham, Kim John; Wolinski Parhan Real Estate; 42 Wellington Road, Morley.

Parham, Leslie George; Les Parham & Associates Pty Ltd; 1335/7 Albany Highway, Cannington.

Park, Derek Charles; Roy Weston & Co.; Shop 34, Warwick Grove Shopping Centre, Erindale Road, Warwick.

Parker, Cecil Bryan; John Parker & Associates; 22 Kincardine Crescent, Floreat Park.

Parker, Lynette Anne; R. G. Parker Realty; 43 Hampden Road, Nedlands.

Parker, Russell Geoffrey; R. G. Parker Realty; 43 Hampden Road, Nedlands.

Parnham, Norman Albert; N. A. Parnham & Co.; 652 Albany Highway, Victoria Park. Passmore, Mervyn John; Himself; 140 St. George's

Terrace, Perth.

Pavicic, Tony Dominic; Tony Pavicic & Co.; 146 Tyler Street, Tuart Hill. Payne, Robert Charles; Himself; 68 St. George's

Terrace, Perth.

Payne, Ronald Thomas; Himself; 11 Beldelia Way, Hamersley. Peacock, Ivan John; Himself; c/o 77 St. George's

Terrace, Perth. Pearce, Arthur Rowland; Himself; trading as E. & S. Harper & Co.; 494 Stirling Highway, Cot-

tesloe. Pearce, Ernest Richard; E. R. Pearce & Co.; Commercial Bank Building, cnr. Queen & Prince

Streets, Busselton. Pearce, Melville George Allan; Pearce & Gordon;

777 Canning Highway, Applecross.
Pearce-Shorten, Walter Charles; Himself; 10
Parker Street, South Perth.
Pearson, Sydney Vernon; Pearson & Associates; 51

Thomas Street, Nedlands.

Peel, Richard William; Himself; Peel Shields Real Estate; Shop 3, cnr. Rokeby and Barker Roads, Subjaco.

Peet, Cyril Ernest; Peet & Co. Ltd.; 68 St. George's Terrace, Perth.

Peet, Lindsay James; Himself; 68 St. George's Terrace, Perth.

Pell, Thomas Michael; T. H. & L. M. Pell; 227 Stirling Highway, Claremont 6010.
Pellegrini, Guiseppe; Corona Estate Agency; 65

Francis Street, Perth.

Pellegrini, Rina; Herself; 37 April Road, Dianella. Pember, Rodney Graham; Himself; 3 Beckington

Way, Karrinyup.

Pemberton, Roy Max; Eastern Districts Trading
Co. Pty. Ltd.; 118 Avon Terrace, York.

Penn, Gregory John; 15 Kobelke Street, Dianella

6062. Perger, Agoston Geza; Himself; Shop 3, 165 Hay

Street, Subiaco. Perman, Robert Geoffrey Lacey; Himself; 19 Mary

Street, Claremont. Perry, Harry John; H. & N. Perry; 54 Mandurah Terrace, Mandurah.

Perry, John David; H. & N. Perry; 54 Mandurah Terrace, Mandurah.

Perry, Phillip Richard; H. & N. Perry; 21 Kent Street, Rockingham.

Phillips, Charles Roderick; Himself; 42 Sandgate Street, South Perth.

Phipps, Cecil Vernon; Himself; 89 Michael Street, Mt. Yokine. Pike, Robert Gerald; Orapina Nominees Pty Ltd;

18 Dumfries Road, Floreat Park.

Pintaudi, Giuseppe; Galaxy Estate Agency; 273 William Street, Perth. Pitman, Kathleen Margaret; Herself; 8-12 Stafford Street, Midland 6056. Platt, Michael Eric; Himself; 204 Coulston Road,

Boya.

Polla, Kenneth James; Ken Polla Real Estate; 65 Hay Street, Subjaco 6008.

Ponsford, Keith Douglas; Keith Ponsford & Co; 5 Stoner Street, Rockingham.

Powell, John Kenneth; Himself; 9 Hampden Road, Nedlands.

Pratt, Kenneth William; Himself; 80a Colin Street, West Perth. Price, John Archibald Stuart; Himself; 144 For-

rest Street, Peppermint Grove. Priest, Robert Jefferis; Jeff Priest & Associates;

AMC House, 8 Victoria Avenue, Perth.
Priestley, Stephen James; Edmiston International
Real Estate & Finance Pty. Ltd; 10 Stirling

Highway, Nedlands. Prosser, Steven Raymond; Himself; c/o R. M. Prosser & Son; 11 Mummery Crescent, Bun-

bury.
Pulfer, Peter; Pulfer & Naussbaum; South West Highway, Wokalup.
Purser, Kevin Raymond; Himself; 17 Joseph

Street, West Leederville.

Pyle, Arie; Himself; Rousset & Pyle Realty; 32 Hislop Road, Attadale 6156.

Quinlan, John Keith; Joseph Charles Learmonth Duffy & Co.; 77 St. George Terrace, Perth. Quinn, Kevin Joseph; Justin Seward Pty. Ltd.; 77

St. George's Terrace, Perth.
Quinn, Stanley John; Quinn & Co.; Shop 1, 795
Beaufort Street, Mt. Lawley.
Raeburn, Christopher James Wylie; Chris Raeburn
& Associates; 160 Burswood Road, Victoria Park.

Ratto, Americo; Realty Consultant Holdings Pty. Ltd.; trading as Ratto Parker & Associates
Pty. Ltd.; 977 Albany Highway, Victoria Park.
Ravi, Antonio; Ravi & Associates Pty. Ltd; 305
Selby Street, Osborne Park.

Selby Street, Osborne Park.
Rawle, Arthur Thomas; Rawle Johnson & Associates; 53 Canning Highway, Victoria Park.
Rayner, Adrian Charles; Rayner & Rayner; Suite 2, 13th Floor, 256 Adelaide Terrace, Perth.
Reading, Eric; Bevilaqua & Williams Pty. Ltd.; 7th Floor, 105 St. George's Terrace, Perth.
Readshaw, William Barry; Estates Development Co. Pty. Ltd.; 20 Howard Street, Perth.
Reeve, Andrew John; Himself; c/o Michael Johnson & Co, 660 Beaufort Street, Mt. Lawley.
Reeves, Alexander; Roy Wellington Alex Reeves Pty. Ltd.; 197 York Street, Albany.
Regan, Beryl Mae; David Regan & Co. Pty. Ltd.; 3 Calpin Crescent, Attadale.

3 Calpin Crescent, Attadale.
Reid, Cecil James; Himself; Unit 4, The Close,
7 Charles Street, South Perth.
Reid, John Melville, Himself; 55 Queen Street,

Busselton.

Renkema, Wietze; Renkema Estates; 3rd Floor, 41 St. George's Terrace, Perth. Reynolds, Colin Walter; Colin Reynolds Pty. Ltd.; 244 Balcatta Road, Balcatta. Reynolds, David Alfred Horace; Peet & Fletcher;

777 Beaufort Street, Mt. Lawley. Reynolds, Janice Margaret; Colin Reynolds Pty. Ltd.; 244 Balcatta Road, Balcatta.

Ricciardello, Rosina; Herself; 11 Hodder Way Karrinyup.

Rice, Jeffery Ian; Himself; 56 Carr Crescent, Warwick.

Rich, Joshua Saul; J. S. Rich & Co.; 342A Walcott Street, Mt. Lawley.
Richards, Arthur George; Rescando Pty. Ltd.;

trading as Richards & Co.; 109 St. George's Terrace, Perth.

Richards, Eric Charles; 109 St. George's Terrace, Perth.

Richards, Francis Roy; Roy Richards & Co.; 29 Walter Road, Inglewood. Richards, Ronald Wheare; Himself; 25 Forrest

Street, North Perth.

Richardson, Lindsay Charles; The West Australian Trustee Executor & Agency Co Pty Ltd; 135 St. George's Terrace, Perth. Richardson, Michael Brian; trading as Richardson Bell & Co.; Suite 1, 33 Jarrad Street, Cot-

tesloe.

Ricketts, John Frederick; Jack F. Ricketts & Co.; Strickland Street, Denmark.

Ridge, Richard James; Himself; 62 Davallia Road, Duncraig. Riggall, Sally; Prestige Real Estate; Unit 9, 872 Beaufort Street, Inglewood.

Rispoli, Cosimo Pasquale Guiseppe; Himself; 159 James Street, Perth.

Ritchie, Ivan Henry; Himself; Unit 6, Sundance, 210 The Esplanade, Scarborough. Rix, Kerry Alfred; Himself; 50 King Edward Road,

Osborne Park.
Roberts, Dennis William; Dennis Roberts & Staff;
62 Walter Road, Bedford.
Roberts, Jack; Inglewood Estate Agency Co.; 892

Beaufort Street, Inglewood.

Roberts, Malcolm George; Himself; 11 Mullings Way, Myaree.

Roberts, Malcolm John; Himself; Cameron Robbertson & Assoc.; 11 Edward Street, Marmion.

Roberts, Peter James; Himself; 892 Beaufort Street, Inglewood.

Robertson, Alan Douglas; Himself; 49 Hampden Road, Hollywood.

Robertson, Alan Rae; Himself; 168 Stirling Highway, Nedlands.

Robertson, Angus Gordon; G. A. Robertson & Associates; 13 Angwin Street, East Fremantle. Robinson, Janice Marie; Herself; 26 Clive Street, West Perth.

Robinson, Robin Lister; Mandurah Estate Agency;

69 Mandurah Terrace, Mandurah.
Robson, Winsome Anne; Mansard Realty Co. Pty
Ltd; 915a Albany Highway, East Victoria Park.
Rocke, Bruce Anthony; A. Rocke & Son; 19 Point

Street, Fremantle.

Rodger, Donald Sidney; L. J. Hooker Ltd.; 41-43 St. George's Terrace, Perth.

Rodgers, Lucille Claudette; Herself; 9 Hepworth Road, Trigg.
Rodgers, Stanley Ernest; Himself; 9 Hepworth
Road, Trigg.

Himself: Backhouse Rogers

Road, Trigg.

Rogers, Harry Maxwell; Himself; Backhouse Rogers & Associates; 28 Lifford Road, Floreat Park.

Rogers-Uff, John Charles; John C. Rogers & Co.
Pty. Ltd.; 23 Swan Street, South Perth.

Roget, Robert Raymond; Westpoint Estate Agency;
23 Mount Street, Perth 6000.

Rollings, Ian Alan; Ian Rollings & Associates; 40

Havelock Street, West Perth.

Rocke Barrard James: Himself: 40 Liles Blace

Rooke, Bernard James; Himself; 4a Lilac Place.

Dianella. Roser, Doris Ada; South Perth Estate Agency; 46

Hovea Terrace, South Perth.

Ross, David Anthony; Himself; 14 Baramba Gardens, City Beach. Ross, Paul; Ross & Galloway Pty. Ltd.; 524 Can-

ning Highway, Attadale.

Ross, Peter Henry; Acton Consolidated Pty Ltd; 81

Waratah Avenue, Dalkeith.

Powert Francis: Powert-Pyle Realty: 34

Rousett. Francois: Rousset-Pyle

Hampden Street, South Perth.

Rousett, Jacques Maurice; Himself; 33 Renwick
Street, South Perth.

Rowe, Arthur Victor; Himself; 3 Kanella Road, Shelley.

Rudeforth, Bruce Francis; Himself; "Seven Springs", Wilura Road, Mundaring. Rule, Brian Norman; Brian Rule & Associates Pty.

Ltd.; 180 Stirling Highway, Nedlands 6009.
Ruse, Anthony Leighton; ALR Investments Pty.
Ltd.; 957 Wellington Street, Perth.
Russell, Geoffrey Bearne; Peet & Co. Ltd.; 68 St.

George's Terrace, Perth.
Rutherford, Herbert John; Himself; 11 Wanneroo
Road, Tuart Hill 6060.

Ryan, Gary Edward; Himself; 14th Floor, 37 St. George's Terrace, Perth. Ryan, Roger Thomas; Himself; 56 Talbot Road.

Swanview. Rymer, John Peter Lewis; Himself; Rural Enter-

prises, 86A Barrack Street, Perth.
Salmeri, Steven; S. & J. C. Salmeri; Lot 1, Cnr.
Anstry and Forrest Road, Forrestdale.
Salom, Gordon Llewellyn; G. L. Salom & Associates; 4th Floor, Eagle House, 10 William
Street, Perth.

Salter, John Squire Edward; Salter & Co.; 56-60 William Street, Perth.

Samson, Gale Ormond; W. F. Samson & Co.: 5 Queen Street, Fremantle.

Samuels, Phillip Alexander; P. A. Samuels (1966) Pty. Ltd.; 18 Angove Street, North Perth. Sanders, Barry Howard; Himself; 32 Stirling Street,

Bunbury.

Sanderson, Ian James Villiers; Himself; C/- P. C. Kerr & Assoc., 12th Floor, 200 St. George's Terrace, Perth.

Sargeant, Jennifer Dianne; Herself; Allguard Real Estate; 768 Canning Highway, Applecross 6153.

Sarich, Lubomir George; Samar Investments Pty Ltd Trading as L. G. Sarich & Co; 2 The Crescent, Midland. Sarros, Chris; Region Developments Pty Ltd; 327

Charles Street, North Perth.
Saunders, Elsie Louise; Philip Haughan & Assoc.;

18 Richardson Street, Daglish.

Saunders, John; Lighthouse Realty; 110 Spencer Street, Bunbury.

Savage, John Gerald; J. Gerald Savage & Co.; 115 Thomas Street, Subiaco.

, Anthony George; Himself; 231 Stirling Highway, Claremont 6010;

Saxon, Eric Stanley; Stan Saxon & Associates Pty.

Ltd.; 27 Townshend Road, Subiaco. Scarfone, Rosario; Rescando Pty. Ltd Trading as Richards & Co., 109 St. George's Terrace, Perth.

Schaefer, George Paul; Schaefer & Co. Pty. Ltd.;

3 Howard Street, Perth. Scholes, Ian William; Killerbys Pty Ltd; 82-86

Queen Street, Busselton. Scolaro, Alfred Michael; A. M. Scolaro Estate Agency; Suite 2, 74 Hay Street, Subiaco. Seale, Allan Dudley; Seale & Page-Wright; 23

Anstey Street, South Perth.

Sears, Darrell Ian; Strombus Nominees Pty Ltd, trading as Darell Sears Realty; Shop 18, Kardinya Park Shopping Centre, South Street, Kardinya.

Seed, Dymphna McLaren; Seed Welch & Co.; 154

Hampden Road, Nedlands. Seed, Michael Blake; Seed Welch & Co.; 154 Hampden Road, Nedlands.

Seery, William John; Himself; 993 Hay Street, Perth.

Segal, Jack Harold; Himself; 7 Meenaar Crescent, Coolbinia.

Seidl, Edmond Julius; Trading as L. J. Hooker Fremantle; 3 Quarry Street, Fremantle. Seidl, Joyce Lynette; Quartus Investments; 3

Quarry Street, Fremantle.

Seward, Justin McCarthy; Justin Seward Pty. Ltd.;

77 St. George's Terrace, Perth.

Seymour, Harold Gifford; H. G. Seymour & Co.

Pty. Ltd.; 236 St. George's Terrace, Perth. Seymour, Richard; Himself; 236 St. George's

Terrace, Perth.

Sharp, Lorna Elsie; Herself; 141 Hannan Street, Kalgoorlie.

Shellabear, Ian Langdon; Shellabear & Son; 14 Pier Street, Perth.

Shephard, David Edward; Shephard de Coutere

Realty; 1 Rheola Street, West Perth.
Shepherd, Gordon Gray; Shepherd-Pawle Real
Estate; 138 Oxford Street, Leederville.
Sherwood, Leonard Frederick; Sherwood's Estate

Agency; 286 Cambridge Street, Wembley

Shillington, John Eversley; Himself; 15 Sabina Street, Woodlands.

Sholl, Raymond Elgin; Himself; 26 Doonan Road, Nedlands

Sidoti, Giuseppe; Lesta Coy.; 8 South Terrace, Fremantle.

Silsbury, Robin Louis; Westralian Farmers Co-op Ltd; 569 Wellington Street, Perth. Simpson, Harry Chivas Alan; Himself; 78 Strick-

land Street, Denmark

Simpson, Nigal Morris, 109 St. George's Terrace, Perth 6000. Sims, Elsie Evelyn; Herself; 94 Woolwich Street,

Leederville.
Sinclair, Raymond Alan; R. A. Sinclair & Co.;
516 Great Eastern Highway, Greenmount.
Sinton, Leonard Jeffrey; Himself; 98 Rupert Street,

Subiaco.

Skender, George Charles Adrian; Allards Real Estate Agency; 4 Riley Street, Tuart Hill.

Slatyer, David Hugh; The Hills Estate Agency Pty. Ltd.; 46 Haynes Street, Kalamunda. Smalpage, Mordaunt Richmond; Ding, Davey & Ochiltree; Maple House, 14 Bates Street, Merredin.

Smalpage, Ronald Eugene; Himself; 48 Edwards Street, Osborne Park.

Smith, Alexander Everest; I. Smith Oisborn Pty. Ltd.; Shop 14, Scarborough Beach Shopping Centre, Scarborough.

Smith, Barry Kenneth; Allen Barrie & Charles; 10 Bowman Street, South Perth.

Smith, Donald James; Abbey Real Estate Pty Ltd; Suite 8, Broadway Fair, 88 Broadway, Nedlands.

Smith, Glen Raymond; Himself; 95A South Terrace, Fremantle.

race, Fremantic.
Smith, Hugh Stewart Roy; trading as Hugh Smith
Real Estate; 334 Middleton Road, Albany.
Smith, Joseph Worley; Simpson Smith & Staines;
589 Morley Drive, Morley.
Smith, Lester Francis Henry; Steere & Clarke; 26
Stirling Street, Bunbury.

Smith, Maureen Margaret; Herself; 99 Clarke Street, Bunbury, W.A.
Smith, Noel Hopetown; Kevin Veale & Assoc. Pty. Ltd; 236 Albany Highway, Victoria Park.
Smith, Paul Andrew; Smith Langley & Assoc.; Suite 4, 108 Rokeby Road, Subiaco.
Smith Pakert Keith. 14 Paker Bood, Polevetone

Smith, Robert Keith; 14 Robin Road, Roleystone 6111.

Smith, Ronald George; Entrad W.A. Sales Pty Ltd; 514 Stirling Highway, Peppermint Grove. Smith, William Stewart; Himself; 71 Minora Road,

Dalkeith.

Smyth, Leo Aloysious; Himself; 330 Bagot Road, Subiaco.

Snell, Kay Lorraine; Herself; Suite 9, 69/71 Hay Street, Subiaco 6008.Snowball, Brian; C. V. Batty & Son; 20 Warnham

Road, Cottesloe.

Snowball, Edith Naomi; Arthur Johnston Snowball. Pty. Ltd.; 110-112 Stirling Terrace, Al-

bany.
Snowball, Keith; Arthur Johnston Snowball Pty.
Ltd.; 110-112 Stirling Terrace, Albany.
Snowball, Ronald Keith; Arthur Johnston Snowball Pty. Ltd.; 110-112 Stirling Terrace, Albany.
Snowden, Clarence Hufton; Snowden & Willson Pty. Ltd.; 1123 Hay Street, Perth.
Solomon, Peter Louis; Himself; 16 Howard Street, Perth W.A.
Sonntag, Wilfred Walter; Himself; 66 Gladstone Avenue, South Perth.
Snark Judith Eleanor: Herself: 673 Beaufort Street.

Spark, Judith Eleanor; Herself; 673 Beaufort Street, Mt. Lawley.

Sparks, Douglas; Himself; 5 Belaire Terrace, Kelm-

scott.

Spiccia, Joseph; Joe Spiccia and Associates; 4B Dalmain Court, Kingsley.

Squires, Kenneth George; Himself; Great Northern

Highway, Upper Swan.
Srhoy, Bartul; Barts Land and Estates Agency;
102 Mill Point Road, South Perth.
Standley, Graham George; Barr & Standley; 19

Stirling Street, Bunbury

Starling Street, Bundury.

Stanley, Robert Geoffrey; Tricia Lee Pty Ltd; trading as T. L. Realty; 32 Elgee Road, Bellevue.

Starcevich, Kevin Thomas; The Star-Rich Corporation Pty Ltd; 2nd Floor, 96 St. George's Terrace, Perth.

Steenholdt, Lynette Kay; R. & L. Steenholdt; 16

Hislop Road, Attadale.

Steenholdt, Robert Claude; R & L Steenholdt; 16
Hislop Road, Attadale.
Steinepreis, George; Prudential Realty Organisation; 177 Coode Street, Como.
Stephenson, Glenis Ada; G. A. Stephenson &

Associates; 50 Belvidere Street, Belmont. Stephenson, Gordon; 135 Hay Street, Subiaco

Stevenson, Richard Albert Henry; Himself; 29 Col-

lier Street, Ardross.
Stewart, Cheryl Ann; Central Estate Agents; Unit 2, 12 Eric Street, Como.
Stewart, Lloyd Charles; Himself; 65 Hay Street,

Subiaco. Stiles, James Leslie; Stiles & Stiles; 77 Robert

Street, Como. Stirling, Robert Douglas; Stirling & Davis; 370

Canning Highway, Como.
Stokes, Kerry Matthew; West Australian Property Management Pty. Ltd.; 15th Floor, 109 St. George's Terrace, Perth.
Stott, David Boyce; La Villa Realty Pty Ltd; 15

Ćanham Way, Greenwood.

Stout, Lindsay Walter; Himself; 14 Willoughby Street, Bunbury.

Strano, Alfredo; Himself; 222 William Street, Perth.

Stratton, Colin Desmond; Stratton Gratwick & Associates; 21 Tuart Street, Yokine.

Stratton, John Peter; Himself; 5 Howard Street, Perth.

Stubbs, John William; Stubbs & Lucas; 50 Angove Street, North Perth.

Suann, Robert Duncan; Himself; 40 Central Road, Rossmovne.

Sullivan, Kevin John; Kevin Sullivan & Associates; 11th Floor, 200 St. George's Terrace, Perth.

Sulivan, Laurie James; Himself; 30 Amery Street,

Como.
Sultana, Christopher Joseph Charles; Himself; 9
High Peak Place, Lesmurdie.
Summerton, Cyril Walter; Himself; 43 Victoria
Street, Redcliffe.
Sweeting, Trevor Charles; Himself; 3 Bellairs Road,
Kardinya W.A.
Sweeting Fric Phillip: Himself; Gulliver Real

Synnerdahl, Eric Phillip; Himself; Gulliver Real Estate; 5 Royal Street, Kenwick 6107. Tarbox, Arthur Wakelam; Trading as Arthur Tar-box & Co.; Wanneroo Shopping Centre, Wanneroo.

Tassone, Joseph Anthony; Himself; 162 Brighton Road, Scarborough.

Taylor, Damian Norbert; Furness Malkin Taylor Pty. Ltd.; 22 Mayfair Street, West Perth 6005.

Taylor, Edwin James; Jones Lang Wootton; 20th Floor, 140 St. George's Terrace, Perth. Teede, Colin Wayne; G. H. Teede & Son Pty. Ltd.;

28 Stirling Street, Bunbury. Teede, Keith Victor; G. H. Teede & Son Pty. Ltd.; 28 Stirling Street, Bunbury.

Tholet, Lorraine Hazel Gordon; City Business Brokers (W.A.); 31-35 Hay Street, Subiaco. Thomas, Linley Kaye; Herself; 256 Canning Highway, East Fremantle.

Thompson, Martin Cameron; Martin Thompson &

Associates; 295 The Boulevard, City Beach.
Thorn, James David; David Thorn & Assoc.; 3
Draycott Street, Karrinyup.
Thorn, Joan Verna; Peter Thorn & Co Pty. Ltd.;

89 Whatley Crescent, Bayswater. Thorn, Thomas Peter; Peter Thorn & Co Pty. Ltd.; 89 Whatley Crescent, Bayswater.

Thorogood, Arthur; Himself trading as A. Thorogood & Co.; 256 Albany Highway, Victoria Park.

Tinsley, Peter John; P. J. Tinsley & Associates; Shop 7, Kearns Crescent, Applecross. Titmuss, Terence; Hugo Investments Pty. Ltd;

trading as Supreme Estate Agency; Unit 3, 379

Scarborough Beach Road, Innaloo.
Tobin, Beverley Dawn; Dan Tobin & Associates;
17 Wittenoom Street, East Perth.

Tomich, Victor Dick; Globe Estate Agency; 808
Canning Highway, Applecross.
Tomsett, Ross William; Ron Irvin Pty. Ltd.; 3
Litchfield Street, Victoria Park.

Tonkin, Harvey Thomas; Himself; 190 Ewen Street, Doubleview.

Torode, Leonard Clifford; Torode & Associates; 19 Northwood Street, West Leederville.

Townsend, Edwin Francis; Townsend Ware & Clarke Linney; 110 Walter Road, Bedford.
Trew, Daisy; Kevin Trew & Company; Suite 1, 200
Adelaide Terrace, Perth.

Trew, Gregory Richard; Greg Trew Realty; 5 The

Grove, Wembley.
Trew, Kevin Richard; Kevin Trew & Company; 273
West Coast Highway, Trigg 6020.
Trouchet, Alexander Phillip; A. P. Trouchet & Co.;
1179 Hay Street, West Perth.
Tsapazi, Constantinos; Gerarda Realty; 9 Goddard

Way, Bullcreek 6153.
Tsokos, Constantine; Tsokos & Associates; 224

Rokeby Road, Subiaco.
Tucker, Warren William Lindsay; Himself; 244

Rokeby Road, Subiaco.

Tuffin, William Henry; Gordon Walter Pty. Ltd.; 7 Smart Street, Mandurah.

Turen, Harold Allen; Himself; 15 Kersey Way, Carine W.A. 6020.

Turner, Hilary; Formby Turner & Gillett Pty Ltd; 287 York Street, Albany.

Turner, Keith Leslie; Himself; Suite 5, 1st Floor, 49 Melville Road, South Perth.

Upson, Richard Durrant; R. D. Upson Real Estate;

133 Claremont Crescent, Swanbourne.
Urquhart, Robert; Himself; Bob Urquhart & Co.;
30 Sudbury Way, City Beach.

Valli, William Thomas John; Bill Valli; 234 Main Street, Osborne Park.

Van Garderen Johan; Carlisle Real Estate; 302

Orrong Road, Carlisle. Van Gelder, Carsten Heinrich; Geller Real Estate;

49 Ogilvie Road, Mt. Pleasant W.A.

Van Praag, Eddy; Grange Estates; 24th Floor, A.M.P. Tower, 140 St. George's Terrace, Perth. Van Wilgenburg, Ernest Berend; Bradshaw Realty Pty. Ltd.; 339 Charles Street, North Perth. Venn, Kimberley Mallah; 180 Hampden Road, Ned-

lands, W.A.

Verboon, Nicolas Willem; Himself; 43 Henry Bull Drive, Bullcreek.

Vincent, Geoffrey Lewis; Vincent's Estate Agency; 13 Rangeview Way, Thornlie. Vincent, Kingsley; Vincent, Edwards & Co.; 66 St.

George's Terrace, Perth.
Vlahos, Victor; Victor Vlahos Real Estate Pty. Ltd.;
83 Havelock Street, West Perth.

Wadley, Geoffrey Bernard; Elders Real Estate (W.A.) Pty. Ltd.; Elder House, 111 St. George's Terrace, Perth.

Walkemeyer, Adolf Leon; Walkemeyer Family Co. Pty. Ltd.; 18 Kincardine Crescent, Floreat Park. Walker, Michael Gambier Hile; Mike Walker &

Associates; 3/30 North Beach Road, North Beach 6020.

Wall, Stephen Eric; Himself; Shop 27, Centrepoint Shopping Centre, Midland. Wallace, Ian; Himself; 200 St. George's Terrace,

Perth, W.A.
Wallis, Geoffrey Gordon; Wallis & Sons Pty. Ltd.;
Suite 2, 15 Parry Street, Fremantle.
Wallis, Geraldine Julia; Golf Real Estate; 15 Grey

Road, Padbury.

Walsh, John Patrick; Himself; 440 Great Eastern Highway, Redcliffe W.A. Walter, Hugh Frederick; Hugh Walter & Co.; 43B

Railway Road, Kalamunda.

Walter, Ivan Malcolm; Himself; 5 Ferguson Street, Alfred Cove.

Walter, Jean Evelyn; Forrestfield Estate Agency; 43B Railway Road, Kalamunda.

Walton, Ian Leslie; Park Grove Realty Consultants Pty. Ltd.; First Floor, 159 Adelaide Terrace, Perth.

Ward, John Clarence Lester; John Ward & Co.; Shop F, 196 Main Street, Osborne Park. Warden, Robert William; Himself; 20th Floor, 140 St. George's Terrace, Perth. Ware, Carol Anita; Townsend Ware & Clarke

Linney; 110 Walter Road, Bedford W.A. Ware, Raymond William; Townsend Ware & Clarke Linney; 110 Walter Road Bedford W.A.

Warren, Edward Donald; Himself; 84 Mills Road, Gosnells.

Wasley, Arthur Raymond; Himself; 26 Todd Avenue, Como.

Wasley, Murray Charles; G. A. Wasley & Son; 831 Beaufort Street, Inglewood.

Watkins, Thomas David; Himself; 9 Vale Road, Mount Lawley.

Watson, Colin James; Himself; Lot 37 Heidelberg

Road, Bickley. Watson, Ella Alice; E. Watson & Co.; 22 Pinjarra Road, Mandurah.

Waugh, Robert Anthony; Himself; 51 Tuckey Street, Mandurah. Wearne, Leslie John; L. J. Wearne Pty. Ltd.; 244

Rokeby Road, Subiaco. Wearne, Peter David; Himself; 244 Rokeby Road,

Subiaco. Webb, John; Webb Investments Pty Ltd; 24 Bris-

bane Street, Perth.

Webster, David William; Himself; 26 Stirling Street, Bunbury 6230.

Webster, Robert Edward; R. E. Webster & Co; 4 First Avenue, Applecross.

Weir, Colin Leo; Himself; Suite 3, 266 Hay Street,

Subjaco.

Wellington, Roy Kitchener; Roy Wellington Alex Reeves Pty. Ltd.; 197 York Street, Albany. Wells, Aird Park; Aird Wells Real Estate; 290

Fitzgerald Street, Perth.
West, Bernard John; Himself; 3rd Floor, 18 St. George's Terrace, Perth.

West, Walter Norman; Walter T. West & Son; 134 High Street, Fremantle.

Weston, Patricia Colin; Herself; 14 Stafford Street, Midland.

Weston, Roy Osmond; Roy Weston & Co.; Suite 4, Progress Street, Morley.

Wetherall, John David; Himself; 45 Northmore Street, Daglish.

Wettinger, Henry Francis John; Wettinger & Pocklepovich; 33 Falkirk Avenue, Maylands.

Whisson, Reginald Walter; Reg. W. Whisson & Associates; 61 Bruce Street, Nedlands.

Whitbread, Owen Grant; O. G. Whitbread & Co.; 15 Railway Terrace, Rockingham.

te, Alan Frederick; Dennis Hawcroft & Co.; 1304 Hay Street, West Perth.

White, James Montague; Alan Cough Realty Pty. Ltd., Suite 7, 88 Broadway, Nedlands.

Whitehead, Brian James; Himself; 2 Carinya Place, City Beach.

Whitehead, Paul Julian; Himself; 54 Labouchere Road, South Perth.

Whiteman, Ross William; Himself; 38 Canada Street, Dianella.

Whyte, Stephen John; Himself; 27 Banach Street, Maddington.

Wieck, Colin George; Himself; 3 The Bulwark, Burrendah.

Wilkins, Alen William Douglas; Himself; 10 Parmelia Grove, Manning.

Wilkins, Ian Ambrose; Himself; Arcade House, 96 St. George's Terrace, Perth.

Wilkins, John Nicol Ambrose; Hodd Wilkins Pty. Ltd.; 1st Floor, Arcade House, 96 St. George's Terrace, Perth.

Wilkins, Judith May; Herself; 10 Parmelia Grove, Manning.

Wilkins, Michaeal Louis Patrick; A. & M. Wilkins Pty. Ltd.; 3/42 Jarrad Street, Cottesloe.

Williams, Eric Francis Essington; Himself; 3/42 Jarrad Street, Cottesloe.

Williamson, Kenneth George; Himself; 200 St. George's Terrace, Perth.

Willock, Douglas; Doug Willock & Co.; 134 Stirling Terrace, Toodyay.

Willock, Murray Newman; Himself; 134 Stirling Terrace, Toodyay.

Wilson, Ailsa June; Herself; 197 The Esplanade Mt. Pleasant.

Wilson, Andrew Harry; Andrew Wilson & Sons; 15 Ogilvie Road, Mount Pleasant.

Wilson, Barry John; Himself; 197 The Esplanade, Mount Pleasant.

Wilson, Jenny Jane; Herself; 44 St. George's Terrace, Perth.

Wilson, John Leslie; Sumreal Nominees Pty. Ltd.; Shop 10, Rockingham Park Shopping Centre, Read Street, Rockingham.

Wiltshire, Ivan Harold; Himself; 34 Palmerston Street, Perth.

Wolinski, Mark Raymond; Lormar Nominees Pty. Ltd., trading as Wolinski Parham Real Estate; 8 Hepworth Way, Noranda Hills.

Wood, Ray Whitney; R. B. Merrifield & Son; 258 York Street, Albany.

Woodgate, Peter John Grant; Kevin, Green & Assoc.; 4 Pinjarra Road, Mandurah.

Woodmore, Francis Phillip; F. P. Woodmore Pty. Ltd.; 78 Angelo Street, South Perth.

Woodthorpe, Kevin; Himself; 123 Point Walter Road, Bicton.

Woodthorpe, Rickey Owen; Himself; 11 Pinewood Avenue, Kardinya.

Woolfe, Warren; Woolfe & Johns Pty Ltd; 919 Beaufort Street, Inglewood

Worner, Philip James; P. J. Worner & Co.; 12 Langsford Street, Claremont.

Wright, Jack Twigg; Barr & Standley; 19 Stirling Street, Bunbury.

Wulff, Kevin John; Independent Realty; 2 Ednah Street, Como.

Wylie, Kenneth James; Wylie & Johnson Pty. Ltd.; 1110 Albany Highway, Bentley.

Youens, Francis John; Himself; 7th Floor, 214 St. George's Terrace, Perth. Young, Graeme Charles; Graeme C. Young Realty; Shop 5, 6 Canning Road, Kalamunda. Young, Graeme Charles; Graeme C. Young Realty

Services; Shop 5, 6 Canning Road, Kalamunda. Young, Mary; Herself; 42 Swan Road, Attadale. Young, Peter Charles; Himself; 111 Hay Street,

Subiaco. Yovich, Micheal; Himself; 3 Spring Park Road, Midland.

Zadnik, John Paul; ZY Nominees Pty. Ltd., trading as J. P. Zadnik; 1st Floor, 192 Cambridge Street, Wembley.

Zucal, Brian Ernest; Brian Zucal & Associates; 3rd Floor, 251 Adelaide Terrace, Perth.

7th June, 1979.

P. R. MANNING, Acting Registrar/Secretary, Land Agents Supervisory Committee of Western Australia.

LAND AGENTS ACT, 1921.

Application for Licence in the first Instance. To the Court of Petty Sessions at Armadale: I, IAN MICHAEL SPENCE, of 62 Sutherland Dve., Thornlie, property manager, having attained the age of twenty-one years, hereby apply on my behalf for a licence to carry on the business of a land agent under the Land Agents Act, 1921. The principal place of business will be at 62 Sutherland Drive, Thornlie.

Dated the 15th day of June, 1979.

IAN SPENCE, Signature of Applicant.

Appointment of Hearing.

I hereby appoint the 31st day of July, 1979, at 10 o'clock in the forencon as the time for the hearing of the foregoing application at the Court of Petty Sessions at Armadale.

Dated the 15th day of June, 1979.

W. N. EARP, Clerk of Petty Sessions.

Objection to the granting of the application may be served on the applicant and the Clerk of Petty Sessions at any time prior to seven days before the date appointed for the hearing.

> Crown Law Department, Perth, 22nd June, 1979.

IT is hereby notified for public information that His Excellency the Governor in Executive Council

Approved of the following appointments to the Commission of the Peace for the State of Western Australia:-

William Kinnear Hebiton, of (Residential Address) "Inverbeg", Three Springs.

Henry Emanuel Morgan, of (Residential Address) 4 Williamson Street, Three Springs.

Raymond Thomas Morgan, of (Residential Address) "Mingatarra", Three Springs.

John Murray Nelson, of (Residential Address) Lot 379 Gee Street, Lancelin.

Raymond John Pugsley, of (Residential Address) 84 Carter Street, Three Springs, (Business Address) Great Northern Motors, Railway Road, Three Springs.

> R. M. CHRISTIE, Under Secretary for Law.

LAND VALUERS LICENSING ACT, 1978.

Chief Secretary's Department, Perth, 22nd June, 1979.

HIS Excellency the Governor in Executive Council acting pursuant to the provisions of the Land Valuers Licensing Act, 1978 and section 11 of the Interpretation Act, 1918 has been pleased to make the regulations set out in the Schedule hereto.

D. A. COATES, Acting Secretary Chief Secretary's Department.

Schedule.

REGULATIONS.

Citation.

1. These regulations may be cited as the Land Valuers Licensing Regulations, 1979.

Interpretation. 2. In these regulations-

"section" means section of the Act;

"the Act" means the Land Valuers Licensing Act, 1978.

Common

- 3. The Common Seal of the Board shall be kept in safe custody by the Registrar and shall not be affixed to a document unless—
 - (a) the Board has decided at a meeting that the Common Seal be affixed to the document; and
 - (b) it is affixed by the Registrar in the presence of one member of the Board.

Fees.

4. The fees set forth in the Schedule to these regulations shall be payable in respect of the matters prescribed in that Schedule.

Notice of application for licence.

- 5. (1) Notice of an application for the grant of a licence to be advertised pursuant to subsection (2) of section 17—
 - (a) shall be in an approved form; and
 - (b) shall be published by the applicant in a newspaper circulating in the State, within fourteen days after the application is made.
- (2) An applicant for a licence shall prior to the hearing of his application lodge with the Registrar the whole page of the newspaper, in which notice of his application was advertised in accordance with this regulation.

Particulars to be included in register.

- 6. In the register of licencees kept by him pursuant to section 29 the Registrar shall record in respect of each licensee the following particulars—
 - (a) the name and address of the licensee;
 - (b) where the licensee carries on business as a land valuer under a business name—that business name and the address of any places of business;
 - (c) where the licensee is a director, partner or employee of a company or firm—the name and address of the company or firm;
 - (d) where the licensee is employed in a department of the public service of the State or the Commonwealth or by a statutory authority, agency or instrumentality of the Crown in right of the State or the Commonwealth the name and address of the department, authority, agency or instrumentality;
 - (e) the licence number of the licence issued to the licensee and the date of its issue;
 - (f) particulars of any surrender, expiry, suspension o cancellation of the licence; and
 - (g) particulars provided by the licensee pursuant to regulation 7 of these regulations.

Change of particulars.

7. A licensee shall, within one month of any change of circumstance that is relative to the information kept in the register, notify the Registrar in writing of that change.

Penalty \$100.

Prescribed qualifications.

- 8. The following awards are prescribed for the purposes of paragraph (c) of subsection (1) of section 19-
 - (a) an Associate Diploma in Valuation awarded by the Western Australian Institute of Technology;
 - (b) a Degree in Valuation and Land Administration awarded by the Western Australian Institute of Technology.

Recovery of Fees, Fines and Costs.

- 9. (1) The amount of-
 - (a) any fees prescribed by these regulations;
 - (b) any fine imposed by the Board pursuant to the Act;
 - (c) any costs ordered by the Board to be paid to the Registrar

upon the determination of any proceedings, is a debt due to the Crown in right of the State and may be sued for and recovered by the Registrar in any court of competent jurisdiction.

(2) Where, upon the determination of any proceedings, the Board makes an order for costs in favour of a person other than the Registrar the amount of those costs is a debt due to that person by the person against whom the order is made and may be sued for and recovered by the first-mentioned person in any court of competent jurisdiction.

Schedule.

		\$
1.	Fee for a licence	 50
2.	Fee for renewal of licence	 50
3.	Examination fee	 20
4.	Fee to inspect register	 2
5.	Fee for certificate as to contents of register	5

HEALTH ACT, 1911-1978.

Shire of Carnarvon.

Carnavon Sewerage Scheme Area 4.

PURSUANT to the provisions of section 57(2) of the Health Act, 1911-1978, the Council of the Shire of Carnarvon hereby gives notice that it proposes to construct extensions to the sewerage scheme within the town of Carnarvon, in the area designated as Area 4, for the purpose of draining waste water and effluent from dwellings and business premises in the town site of Carnarvon within the boundary delineated red on the plan prepared by Richard Wittenoom and Associates Pty. Ltd., Job No. GJ 29-1 Sheet 7 and to treat the waste water in a sewerage treatment works located at Babbage Island Road, Carnarvon.

It is estimated that the capital cost of the Scheme is \$973 800 and it is proposed to fund the works by Loans to be raised by the Shire of Carnarvon. The construction is anticipated to take place over the years 1979/1980 to and including the year 1981/1982. The estimated annual value of the properties to be served is \$125 000.

Water supply for the sewerage scheme will come from the Carnarvon Town Water Supply Scheme.

> A. J. TAYLOR, Shire Ćlerk.

HEALTH ACT, 1911-1978.

Department of Public Health, Perth, 15th June, 1979.

P.H.D. 251/67.

THE appointment of Mr. I. Davidson as a Health Surveyor to the Shire of Chapman Valley as from 1st July, 1979, is approved.

The cancellation of the appointment of Mr. J. Bridgham as a Health Surveyor to the Shire of Chapman Valley as from 1st July, 1979, is hereby notified.

> J. C. McNULTY, Commissioner of Public Health and Medical Services.

HEALTH ACT, 1911-1978.

Department of Public Health, Perth, 15th June, 1979.

P.H.D. 137/67.

THE cancellation of the appointment of Mr. W. H. Sidebottom as a Health Surveyor to the City of Stirling is hereby notified.

> J. C. McNULTY, Commissioner of Public Health and Medical Services.

HEALTH ACT, 1911-1978.

Department of Public Health, Perth, 18th June, 1979.

P.H.D. 1684/62.

THE appointment of Mr. R. A. Child as a Health Surveyor to the Shire of Coorow as from 14th June, 1979, is approved.

> J. C. McNULTY, Commissioner of Public Health and Medical Services.

ROAD TRAFFIC ACT, 1974-1978.

Road Traffic Authority, Perth, 13th June, 1979.

HIS Excellency the Governor in Executive Council, acting pursuant to the provisions of the Road Traffic Act, 1974-1978 and section 11 of the Interpretation Act, 1918 has been pleased to make the regulations set out in the Schedule hereunder.

> R. J. COURT, Chairman Road Traffic Authority.

ROAD TRAFFIC ACT, 1974-1978—continued. Schedule.

REGULATIONS.

Principal Regulations.

1. In these regulations the Road Traffic (Drivers' Licences) Regulations, 1975, published in the Government Gazette on the 29th May, 1975 and amended from time to time thereafter by notices so published are referred to as the principal regulations.

Reg. 4 amended.

- 2. Regulation 4 of the principal regulations is amended by adding after subregulation (2) the following subregulation-
 - (3) An applicant for a licence to drive a Class K vehicle. shall have been the holder of a driver's licence for a Class L vehicle for a period of not less than twelve months, but where the applicant was immediately before the application-
 - (a) Regarded as the holder of a driver's licence applicable to a Class K vehicle pursuant to section 79 of the Act; or
 - (b) authorized to drive a Class K vehicle pursuant to section 80 of the Act,

he shall be issued with a licence to drive a Class K vehicle.

RURAL HOUSING (ASSISTANCE) ACT, 1976-1978.

Rural Housing Authority, Perth, 22nd June, 1979.

R.H.A. 780/76.

IT is hereby notified that Mr. James Mannix Clayton has been re-appointed as Member of the Rural Housing Authority for a period of one year from the 1st September, 1979.

R. MADDISON. Secretary.

Western Australia.

BUILDING SOCIETIES ACT, 1976.

NOTICE is hereby given that a Building Society called The Bickley Valley No. 14 Building Society is duly registered under the provisions of the above

Dated the 12th day of June, 1979.

B. S. BROTHERSON, Registrar of Building Societies.

WILDLIFE CONSERVATION ACT, 1950-1977. Notice.

Western Australian Wildlife Authority. Department of Fisheries and Wildlife.

Perth, 22nd June, 1979.

F. & W. 649/67.

IT is notified for general information that the Hon. Minister for Fisheries and Wildlife has appointed Dr. Darrell John Kitchener as a member of the Western Australian Wildlife Authority to replace Dr. Barry Robert Wilson for a period expiring on 31st May, 1980.

Accordingly the composition of the Western Australian Wildlife Authority for the period expiring on 31st May, 1980, will be as follows:-

Mr. Bernard Kenneth Bowen-Chairman.

Mr. Arthur James Mearns—Deputy Chairman. Mr. Alfred Richard Tomlinson.

Mr. Bruce James Beggs.

Professor Albert Russell Main.

Dr. Stephen John James Frank Davies. Dr. John William Green.

Dr. Darrell John Kitchener.

Mr. William Harley Burges Lacy. Mr. Henry George Hall. Mr. Neville Anderson Beeck.

Mr. Raymond Alexander Aitken.

B. K. BOWEN, Director.

LAND ACT, 1933-1977. Reserves.

Department of Lands and Surveys, Perth, 22nd June,1979.

HIS Excellency the Governor in Executive Council has been pleased to set apart as Reserves the land described below for the purposes therein set forth. File No. 2974/72.

AVON.—No. 36125 (Gravel), Location No. 28654 (80.659 1 hectares). (Diagram 83302 Plan 2A/40 A.2 (near Beechina Townsite).)

File No. 3411/95V2.

BRIDGETOWN.—No. 36115 (Recreation and Parkland), Lot Nos. 857 to 864 Inclusive and 867 to 869 Inclusive (1.4083 hectares). (Diagram 69850, Plan Bridgetown (Barlee Street).)

File No. 1584/71.

CANNING.—No. 36106 (Park and Recreation), Location No. 2417 (7.9829 hectares). (Original Plan 12305, Plans Perth 2000 13.13 and 13.14 (Benningfield Road).)

File No. 1269/12.

DONNYBROOK.—No. 36092 (Education Endowment), Lot Nos. 377 and 378 (3.4170 hectares). (Plan Donnybrook central (Yelverton Street).)

File No. 2258/78.

EDEL.—No. 36127 (Conservation of Flora and Fauna), Location No. 52 (about 50 350 hectares). (Reserve Diagram 301, Plan Yaringa and Ajana 1:250 000 (near Stock Route).)

File No. 1641/73.

GERALDTON.—No. 36091 (Museum), Lot No. 2784 (1.4789 hectares). (Diagram 83322, Plan Geraldton B.E. 43/14.14 (Fraser Street).)

File No. 5783/52.

MURRAY.—No. 36126 (Drainage and Conservation of Flora and Fauna), Location No. 1700 (about 31.096 7 hectares). (Reserve Plan 148, Plan 380D/40 and 383A/40 (Harvey River).)

File No. 207/66V2.

ROE.—No. 36128 (Conservation of Flora and Fauna), Location No. 3035 (32 096.733 6 hectares). (Original Plan 14454 Plan 375/80, 388/80, Kerrigan, Bottle Rock and Eclipse Lake 1:50 000 (Tonkin Road).)

File No. 4475/65.

VICTORIA.—No. 36108 (Aerial Landing Ground) Location No. 11277 (275.1407 hectares). (Original Plan 14484, Plans: Eneabba 1:50000; Beagle Island and Logue 1:50000 (Coolimba-Eneabba Road).)

File No. 3390/77.

WAGIN.—No. 36120 (Aged Persons Homes), Lot No. 347 (7121 square metres). (Diagram 83352, Plan BJ 30/20.35 (Kitchener Street).)

File No. 893/79.

WAGIN No. 36121 (Drain), Lot No. 1815 (433 square metres). (Diagram 83352, Plan BJ 30/20.35 (Gordon Street).)

F. W. BYFIELD. Under Secretary for Lands.

REVOCATION OF ORDER IN COUNCIL.

Department of Lands and Surveys, Perth, 22nd June, 1979.

IT is hereby notified for general information that His Excellency the Governor in Executive Council has been pleased to revoke as follows:—

File No. 10104/06.—The Order in Council issued under portion of Executive Council Minute No. 3215 dated 12th January, 1977 whereby Reserve No. 20939 was vested in the Town of Narrogin in trust for the purpose of "Water Supply" and to approve of the cancellation of the relevant Vesting Order accordingly.

File No. 936/75.—The Order in Council issued under portion of Executive Council Minute No. 1320 dated 21st May, 1975 whereby Reserve No. 33256 was vested in the Minister of Water Supply, Sewerage and Drainage in trust for the purpose of "Sewerage Pumping Station Site" and to approve of the cancellation of the relevant Vesting Order accordingly.

F. W. BYFIELD, Under Secretary for Lands.

AMENDMENT OF RESERVES.

Department of Lands and Surveys, Perth, 22nd June, 1979.

HIS Excellency the Governor in Executive Council has been pleased to approve, under section 37 of the Land Act, 1933-1977 of the amendment of the following Reserves:—

File No. 2180/66.—No. 28303 (Swan Location 7269) "Government Requirements" to comprise Swan Location 7269 as shown on Original Plan 14423 and of its area being increased to 194.1089 hectares, accordingly. (Plans 30/80 Ledge Point BF pts 23.37 and 24.37 Lancelin Regional Ptn 4.1 4.2 5.1 5.2 (Ledge Point Road).)

File No. 1030/71.—No. 31258 (Ledge Point lot 389 and Swan location 8616) "Lime Sands" to comprise Ledge Point lot 389 and Swan location 8616 as shown on Original Plan 14423 and of its area being increased to 476.304 9 hectares, accordingly. (Plans 30/80; Ledge Point BF 36 plans 23.37 and 24.37 Lancelin Regional Plan 4.1; 4.2; 5.1; 5.2 (Ledge Point Road).)

File No. 1770/74. No. 32428 (Roe Locations 2763, 2765, 2769 and 2772) "Government Requirements" to exclude Roe Locations 2763 and 2772 and of its area being reduced to about 3 046.456 0 hectares accordingly. (Plan 388/80 (Tonkin Road).)

File No. 2911/72.—No. 32574 (Canning Locations 2583 and 2819) "Public Recreation" to comprise Canning Location 3073 as surveyed and shown on Original Plan 14497 in lieu of Locations 2583 and 2819 and of its area being increased to 6.9673 hectares accordingly. (Plan Perth 2000 34/13.13 (Benningfield Road).)

File No. 4189/74.—No. 33728 (Cockburn Sound Location 2345) "Public Recreation" to comprise Cocburn Sound Location 2550 as surveyed and shown on Lands and Surveys Diagram 83123 in lieu of Location 2345 and of its area being increased to 9 454 square meteres, accordingly. (Plan Perth 2000 11.11 (Farrington Road).)

F. W. BYFIELD, Under Secretary for Lands.

AMENDMENT OF CLASS "A" RESERVE. Department of Lands and Surveys, Perth, 22nd June, 1979.

Corres. No. 1646/58.

HIS Excellency the Governor in Executive Council has been pleased to approve, under section 31 (4) of the Land Act, 1933-1977, of the amendment of Class "A" Reserve No. 32257 (Esperance District) "Recreation and Flora and Fauna" to comprise the area shown bordered in red on Lands and Surveys Reserve Plan 147 and of its area being established at about 709.700 0 hectares, accordingly. (Plans Esperance 1:50 000, E77-4, E92-4 and E93-4.)

F. W. BYFIELD, Under Secretary for Lands.

CANCELLATION OF RESERVES.

Department of Lands and Surveys, Perth, 22nd June, 1979.

HIS Excellency the Governor in Executive Council has been pleased to approve, under section 37 of the Land Act, 1933-1977 of the cancellation of the following Reserves:—

File No. 13051/04.—No. 9694 (Kalamunda lot 208) "Government Requirements". (Plan M226-4 (Railway Road).)

File No. 1269/12.—No. 11383 (Donnybrook Lots 30 to 35 incl., 245, 246, 249 to 259 incl.) "Education Endowment". (Plan Donnybrook Central (Curran and Marmion Streets).)

File No. 3167/59.—No. 26029 (Kalamunda lot 426) "Government Requirements". (Plan M226-4 (Railway Road).)

File No. 299/62.—No. 27635 (Roe Location 2470) "Government Requirements". (Plan Bottle Rock 1:50 000 and 375/80 (Dragon Rocks Road).)

File No. 1615/78.—No. 35350 (Albany Suburban Lots 190 and 191) "Use and Requirements of the Government Employees Housing Authority". (Plan A13-4 (Bathurst Street).)

F. W. BYFIELD, Under Secretary for Lands.

CHANGE OF PURPOSE OF RESERVES.

Department of Lands and Surveys, Perth, 22nd June, 1979.

HIS Excellency the Governor in Executive Council has been pleased to approve, under section 37 of the Land Act, 1933-1977, of the purpose of the following Reserves:—

File No. 1985/23.—No. 19197 (Peel Estate Lot 1) being changed from "School Site" to "Hall Site". (Plan Peel 1:10 000 4.4 (Hopelands Road).)

File No. 5876/27.—No. 19740 (Avon Location 25740) being changed from "Timber (Mallet)" to "Conservation of Flora and Fauna". (Plan Youraling 40 Sheet 3.)

File No. 10104/06.—No. 20939 (Narrogin lots 1133 and 1594) being changed from "Water Supply" to "Water Supply and Recreation". (Plan Narrogin 1:2 000 11.35.)

File No. 936/75.—No. 33256 (Wellington Location 5191) being changed from "Sewerage Pumping Station Site" to "Childrens Playground". (Plan B117-4.)

F. W. BYFIELD, Under Secretary for Lands.

LAND ACT, 1933-1977.

Land Release.

Department of Lands and Surveys, Perth, 22nd June, 1979.

File No. 3581/62.

HIS Excellency the Governor in Executive Council has been pleased to approve under section 45A of the Land Act, 1933-1977, of Moora Lot 304 containing an area of 971 square metres being made available for sale in fee simple to adjoining holders only at the purchase price of one thousand two hundred dollars (\$1 200.00).

A person in the employ of the State must apply through the Under Secretary for Lands for the Governor's permission to hold this land. Written approval of the Permanent Head concerned should accompany such application.

Applications, accompanied by a deposit of \$120.00 must be lodged at the Department of Lands and Surveys, Perth on or before Wednesday, 25th July, 1979.

All applications lodged on or before the closing date will be treated as having been received on that date, and if there are more applications than one for the lot the application to be granted will be decided by the Land Board.

The notice published in the Government Gazette dated 8th June, 1979 is hereby superseded.

(Plan Moora Townsite (Lefroy Street).)

F. W. BYFIELD, Under Secretary for Lands.

PUBLIC WORKS ACT, 1902.

Annulment of Resumption.

Department of Lands and Surveys, Perth, 15th June, 1979.

Corres. No. 1207/29, V.3.

IT is notified in accordance with the provisions of section 21 of the Public Works Act, 1902, that the resumption of Road Nos. 16144 and 16145 appearing on page 1505 of the *Government Gazette* dated 8th June, 1979 is hereby annulled.

F. W. BYFIELD, Under Secretary for Lands.

LOCAL GOVERNMENT ACT, 1960-1978.

Department of Lands and Surveys, Perth, 22nd June, 1979.

IT is hereby declared that, pursuant to the resolution of the Shire of Bayswater passed at a meeting of the Council held on or about 1st May 1979, the undermentiond lands have been set apart, taken, or resumed under section 17 of the Public Works Act, 1902, for the purpose of a new road, that is to say:—

Bayswater.

2912/78 (R.5944).

Road No. 16226 (Clavering Road). (i) A strip of land, 20.12 metres wide, commencing at a line in prolongation southeastward of the southwestern side of a surveyed road (Durham Road) and extending, as surveyed, southeastward along the northeastern boundary of Lot 5 of Swan Location T (Land Titles Office Diagram 41648), through Drain Reserve (Plan 7835) and along the northeastern boundary of Lot 373 (Plan 3404) to terminate at the northeastern side of Road No. 4776 (Railway Parade) at the southeastern corner of the last mentioned Lot.

(ii) (Widening of Part). That portion of Swan Location T as delineated and coloured dark brown on Lands and Surveys Diagram 83269.

36 square meters being resumed from Swan Location T.

(Public Plan Perth 2000 17,28).

IT is hereby declared that, pursuant to the resolution of the Shire of Bayswater passed at meeting of the Council held on or about 11th May, 1977, the undermentiond lands have been set apart, taken, or resumed under section 17 of the Public Works Act, 1902, for the purpose of a new road, that is to say:—

Bayswater.

1843/77 (R.5895).

Road No. 16193 (Boag Road). A strip of land varying in width leaving the northeastern side of Drake Street at the southernmost southwestern corner of lot 38 of Swan location T (Office of Titles Diagram 36515) and extending as delineated and coloured brown on Office of Titles Diagrams 36514, 36515, 19886, 50450, 50153, 18520, 50451, 50449, 36958 and 51264 northeastwards along the western and northwestern boundaries of that lot and along the northwestern boundaries of lots 37 (Diagram 36515), 501 and 500 (Office of Titles Diagram 41924) 33 and 32 (Diagram 36515) all of Location T, thence southeastward along the northern and northeastern boundaries of the last mentioned lot and along the northeastern boundaries of lots 31

and 30 (Diagram 36514), 511 (Diagram 50450), 509 (Diagram 50153), 510 (Diagram 50451), 512 (Diagram 50449) all of Location T and along the northeastern and part of the southeastern boundaries of lot 45 of Location T (Diagram 36958) to terminate at the most northwestern boundaries of lots 502 and 503 of Location T (Diagram 51264).

 $7\,003$ square metres being resumed from Swan Location T.

(Notice of Intention to resume gazetted 9th February, 1979.)

(Public Plan Perth 2000 15.30, 15.31.)

IT is hereby declared that, pursuant to the resolution of the Shire of Collie passed at a meeting of the Council held on or about 11th October, 1978, the undermentiond lands have been set apart, taken, or resumed under section 17 of the Public Works Act, 1902, for the purpose of a new road, that is to say:—

Collie.

3484/78 (R.5948).

Road No. 16228 (Steere Street). (i) A strip of land, 20.12 metres wide, widening in parts commencing at the northeastern side of a surveyed road (Deakin Street) at the westernmost corner of Collie Lot 1186 (Reserve No. 14146) and extending, as surveyed, generally northeastward along the northwestern boundaries of that Lot to terminate at a line in prolongation northwestward of the northeastern boundary of the said Lot.

(ii) (Widening of Part). That portion of Collie Lot 1186 (Reserve No. 14146) as delineated and coloured dark brown on Lands and Surveys Diagram 83222.

Reserve No. 14146 is hereby reduced by 28 square metres accordingly.

(Public Plan: Collie 32.30.)

IT is hereby declared that, pursuant to the resolulution of the Shire of Dumbleyung passed at a meeting of the Council held on or about 23rd April, 1979, the undermentioned lands have been set apart, taken, or resumed under section 17 of the Public Works Act, 1902, for the purpose of a new road, that is to say:—

Dumbleyung.

1125/78 (R.5937).

Road No. 16219 (Scaddan Street). (i) A strip of land, 20.12 metres wide, widening at its commencement, commencing at a line in prolongation southeastward of the northeastern side of Kukerin Lot 122 (Reserve No. 22874) and extending as surveyed southwestward along the southeastern boundaries of Lots 122 to 125 inclusive (Reserve No. 22874) to terminate at a line in prolongation southeastward of the southwestern boundary of Lot 125 (Reserve No. 22874).

(ii) (Widening of Parts). Those portions of Kukerin Lots 122, 123 and 124 (Reserve No. 22874) as delineated and coloured dark brown on Lands and Surveys Diagram 83139.

Reserve No. 22874 is hereby reduced by 164 square metres accordingly.

(Public Plan Kukerin Townsite.)

IT is hereby declared that, pursuant to the resolution of the Shire of Irwin passed at a meeting of the Council held on or about 30th March, 1976, the undermentiond lands have been set apart, taken, or resumed under section 17 of the Public Works Act, 1902, for the purpose of a new road, that is to say:—

Irwin.

1284/76 (R.5848).

Road No. 217 (Milo Road) (Widenings and Deviation of Parts). Those portions of Victoria Locations 9549, 2774, 1893, 1343, 1153, 1773, 1728, 1897, 2012, 793 and 565 as delineated and coloured dark brown on Original Plans 14306 and 14307.

Road No. 11338 (Warradong Spring Road) (Widening of Part). That portion of Victoria Location 1897 containing an area of 327 square metres and as delineated and coloured dark brown on Original Plan 14307.

3 278 square metres being resumed from Victoria Location 9549.

6 096 square metres being resumed from Victoria Location 2774.

2 203 square metres being resumed from Victoria Location 1893.

2.357 5 hectares being resumed from Victoria Location 1343.

223 square metres being resumed from Victoria Location 1153.

6348 square metres being resumed from Victoria Location 1773.

3 142 square metres being resumed from Victoria Location 1728.

1.2179 hectares being resumed from Victoria Location 1897.

3 349 square metres being resumed from Victoria Location 2012.

2 231 square metres being resumed from Victoria Location 793.

270 square metres being resumed from Victoria Location 565.

(Public Plan 123/80 A2.)

IT is hereby declared that, pursuant to the resolution of the Shire of Mandurah passed at a meeting of the Council held on or about 8th June, 1978, the undermentiond lands have been set apart, taken, or resumed under section 17 of the Public Works Act, 1902, for the purpose of a new road, that is to say:

Mandurah.

3344/75 (MR 5946) MRD 42/84A.

Road No. 15684 (Pinjarra Road) (Addition). That portion of Cockburn Sound Location 16 as deline-ated and coloured mid brown on Original Plan 13811.

3 327 square metres being resumed from Cockburn Sound Location 16.

(Notice of intention to Resume gazetted 23rd March, 1979.)

(Public Plan Pi 41-4.)

IT is hereby declared that, pursuant to the resolution of the Shire of Shark Bay passed at a meeting of the Council held on or about 20th April, 1979, the undermentioned lands have been set apart, taken, or resumed under section 17 of the Public Works Act, 1902, for the purpose of a new road, that is to say:-

Shark Bay.

9333/05 (R.5945).

Road No. 4505 (Knight Terrace) (Regazettal). A strip of land, varying in width commencing from the western corner of Denham Town Lot 132 and extending southeastward to the southeastern corner of Lot 124, bounded on the northeast by the corner of Lot 124, bounded on the northeast by the southwestern boundaries of Lots 255 (Reserve No. 25442), 88, 125 and to and along Lots 49, 48, 47, 46, 45, 44, 43 and to and along Lots 90, 41, 28, 27, 26, 25, 24, 23, 22, 21, 20, 19, 18, 17, 16 and to and along Lots 15, 14, 13, 12 (Reserve No. 5650), 11, 10 (Reserve No. 28059), 9, 8 (Reserve No. 6622), 7, 6, 5, 4, 3, 2, 1 and to and along portion of the southwestern boundary of North Location 58 and Lots 4 to 11 (inclusive) and onwards to and along Lots 70 and 108 to 115 inclusive, and to and along Lots 116 to 124 (inclusive) and on the southwest by the High Water Mark of Freycinet Reach. (Denham Townsite and Regional.)

(Denham Townsite and Regional.)

IT is hereby declared that, pursuant to the resolution of the Shire of Three Springs passed at a meeting of the Council held on or about 30th May, 1974 and 1st June, 1978, the undermentioned lands

have been set apart, taken, or resumed under section 17 of the Public Works Act, 1902, for the purpose of a new road, that is to say:—

Three Springs.

474/16 (R.5942).

Road No. 16224 (O'Shannessy Road). A strip of land 20 metres wide, commencing at the southwestern side of a surveyed road at the northern-most corner of Lot 2 of Victoria Location 5777 (Land Titles Office Plan 8474) and extending as delineated and coloured dark brown on Lands and Surveys Diagram 83260 southward along portion of the westernmost western boundary of that Lot to terminate at the northeastern corner of Location

1.8086 hectares being resumed from Victoria Location 5777.

(Public Plan 123/80 F4.)

IT is hereby declared that, pursuant to the resolution of the Shire of West Pilbara passed at a meeting of the Council held on or about 23rd February, 1978, the undermentioned lands have been set apart, taken, or resumed under section 17 of the Public Works Act, 1902, for the purpose of a new road, that is to say:-

West Pilbara.

3643/77 (R.5941).

Road No. 16222 (Simpson Street). A strip of land, 40 metres wide, commencing at the western side of a surveyed road (Cameron Avenue) at the southern corner of Onslow Lot 383 (Reserve No. 29117) and extending as delineated and coloured mid brown on Original Plan 14499 generally southwestward through vacant Crown land to terminate as shown on the said Plan.

Road No. 16223. A strip of land, 40 metres wide, widening at its commencement, commencing at the northwestern side of Road No. 16222 (Simpson Street) within vacant Crown land and extending as delineated and coloured mid and dark brown on Original Plans 14499, 14500 and 14498 generally northwestward and southwestward through vacant Crown land and thence generally southwestward through Reserve No. 19291 to terminate within that Reserve as shown on Plan 14498.

Reserve No. 19291 is hereby reduced by 24.7066 hectares accordingly.

(Public Plans Onslow (2000) 38.06. Onslow (10000) 8.1 and 8.2, and Onslow 1:250000.)

And whereas His Excellency the Governor has declared that the said lands have been set apart, taken, or resumed for the purposes of the said roads, and that plans of the said lands might be inspected at the Department of Lands and Surveys, Detthe it is border without that the lands described Perth, it is hereby notified that the lands described above are roads within the meaning of the Local Government Act, 1960-1978, subject to the provisions of the said Act.

Dated this 13th day of June, 1979.

By Order of His Excellency, D. J. WORDSWORTH, Minister for Lands.

Forests Department, Perth, 18th June, 1979.

HIS Excellency the Governor in Council has approved the following:

Permanent Appointment-

Edmonds, Patricia Rose, as Clerical Assistant, FC2, Forests Department, as from the 9th May, 1979.

Confirmation of Permanent Appointment-Dahlberg, Kristene Eve, as Clerical Assistant, FC2, Forests Department, as from the 20th November, 1978.

Promotion-

Armstrong, William Dudley Patrick, from Technical Assistant, LF3, to Forest Assistant, LF4, Forests Department, as from the 1st September, 1978.

Selkirk, Robert Andrew, as from Forest Ranger, LF3, to Assistant Forester, LF4, Forests Department, as from the 24th April, 1979.

Resignation-

Brown, Michelle Cathrine, as Clerical Assistant, FC2, Forests Department, as from the close of business 10th May, 1979.

B. J. BEGGS, Conservator of Forests. BUSH FIRES ACT, 1954-1977. (Section 8.)

Re-appointment of Board Members.

Bush Fires Board,
Perth, 13th June, 1979.

Corres. No. 1/55.

IT is hereby notified that His Excellency the Governor acting with the advice and consent of the Executive Council and pursuant to the powers contained in section 8, of the Bush Fires Act, 1954-1977, has re-appointed Roy Gordon Kirkwood, a person nominated by the Insurance Council of Australia, as a member of the Bush Fires Board for a period of 3 years from the 1st July, 1979, to the 30th June, 1982, inclusive.

R. P. BOWE, Acting Superintendent.

BUSH FIRES ACT, 1954-1977.

The Municipality of the Shire of Williams.

By-law Relating to Fire Control Order.

IN pursuance of the powers conferred upon it by the abovementioned Act, the Council of the Williams Municipality hereby records having resolved on the 14th day of March, 1979, to make and submit to the Governor for approval the following by-laws:—

By-laws for the provision of Firebreaks.

(1) Definitions: In these by-laws:

"townsite land" means all land within the boundary of the Williams townsite excluding land east of Flynn and Carne Sts.

"rural land" means all land within the Williams District not defined as townsite land.

"firebreak period" means the time between the 5th day of November in any year until the 12th day of April in the year following.

"firebreak" means ground from which inflammable material has been removed and on which no inflammable material is permitted during the firebreak period.

(2) All owners or occupiers of land within the Williams District shall have firebreaks during the firebreak period of the dimensions prescribed within these by-laws.

(a) Rural land:

Firebreaks 2.5 metres wide as follows:

Immediately adjacent to and surrounding all cleared land Subdividing all cleared land into areas no greater than 240 hectares.

Surrounding each building, haystack, fuel dump, or ramp. Inside and adjacent to all boundaries contiguous with the Collie Narrogin railway, Perth Albany road, Narrogin Quindanning road, York Williams road, Darkan Williams road and Narrogin Wandering road. Williams river. Within 100 metres of the low water mark.

(b) Townsite land:

Firebreaks of 2.5 metres wide as follows:

Vacant lots in excess of 2 025 sq. metres on all boundaries.

Firebreaks of 1.25 metres wide as follows:

All lots containing less than 2 025 sq. metres on boundaries and immediately surrounding all buildings.

Remove all inflammable material from Fuel dumps or liquid fuel containers to a distance of 15 metres.

(3) If it is considered impracticable or undesirable to provide firebreaks as required by these by-laws, the approval of the Council must be obtained for any variation. Approval will only be granted up to or before the 15th day of October in any year, and will not be granted unless the prior consent of the appropriate Fire Brigade officer has been obtained.

(4) Failure to comply with these by-laws shall subject the offender to the penalties prescribed in the Bush Fires Act, 1954-1977.

Dated this 15th day of March, 1979.

The Common Seal of the Shire of Williams was affixed hereto in the presence of:—

[L.S.]

E. H. SPRAGG,
President.
D. H. TINDALE,
Shire Clerk.

Recommended:-

DAVID J. WORDSWORTH, Minister for Lands.

Approved by His Excellency the Governor in Executive Council this 13th day of June, 1979.

R. D. DAVIES, Clerk of the Council.

TOWN PLANNING AND DEVELOPMENT ACT, 1928 (AS AMENDED).

Notice that a Town Planning Scheme Amendment has been Prepared and is Available for Inspection. City of Canning Town Planning Scheme No. 16-Amendment No. 166.

T.P.B. 853/2/16/18, Pt. 166.

NOTICE is hereby given that the Council of the City of Canning in pursuance of its powers under the Town Planning and Development Act, 1928 (as amended), has prepared a Town Planning Scheme amendment for the purpose of rezoning Lot 1 (No. 1093) Albany Highway, Bentley, from "Single Residential Class 2" to "Other Commercial and Highway, Access Not Controlled" and Highway Access Not Controlled"

All plans and documents setting out and explaining the amendment have been deposited at Council Offices, 1317 Albany Highway, Cannington, and will be open for inspection without charge during the hours of 9 a.m. to 4 p.m. on all days of the week except Saturdays, Sundays and public holidays until and including the 24th September, 1979.

The plans and documents have also been deposited at the office of the Town Planning Department, Perth, and will similarly be open for inspection for the same period between the hours of 10 a.m. and 4 p.m.

Any person who desires to make a submission on the amendment should make the submission in writing in the form prescribed by the regulations and lodge it with The Town Clerk, Canning City Council, 1317 Albany Highway, Cannington, W.A. 6107, on or before the 24th September, 1979.

N. I. DAWKINS Town Clerk.

TOWN PLANNING AND DEVELOPMENT ACT, 1928 (AS AMENDED).

Advertisement of Approved Town Planning Scheme Amendment.

Town of Armadale Town Planning Scheme No. 1-Amendment No. 126.

T.P.B. 853/2/22/1, Pt. 126.

IT is hereby notified for public information, in accordance with section 7 of the Town Planning and Development Act, 1928 (as amended) that the Minister for Urban Development and Town Planning approved the Town of Armadale Town Planning Scheme Amendment on the 14th June, 1979, for the purpose of rezoning Portion of Lot 151, Fifth Road, Armadale, from "Single Residential SR 2A" to "Commercial (Local Shopping)" as depicted on the amending plan adopted by Council on 20th March, 1978, and approved by the Minister for Urban Development and Town Planning.

I. K. BLACKBURN, Mayor.

A. E. RASMUSSEN Town Clerk.

TOWN PLANNING AND DEVELOPMENT ACT, 1928 (AS AMENDED).

Notice that a Town Planning Scheme Amendment has been Prepared and is Available for Inspection. Town of Armadale Town Planning Scheme No. 1-Amendment No. 148.

T.P.B. 853/2/22/1, Pt. 148.

NOTICE is hereby given that the Armadale Town Council in pursuance of its powers under the Town Planning and Development Act, 1928 (as amended), has prepared a Town Planning Scheme amendment for the purpose of rezoning Part Lot 9, Nicholson Road, Forrestdale, from "Rural" to "Restricted Business—Wholesale Butchers Shop", and including this zone sub-classification in the Scheme Text.

All plans and documents setting out and explaining the amendment have been deposited at Council Offices, Jull Street, Armadale, and will be open for inspection without charge during the hours of 9 a.m. to 4 p.m. on all days of the week except Saturdays, Sundays and public holidays until and including the 24th September, 1979.

The plans and documents have also been deposited at the office of the Town Planning Department, Perth, and will similarly be open for inspection for the same period between the hours of 10 a.m. and 4 p.m.

Any person who desires to make a submission on the amendment should make the submission in writing in the form prescribed by the regulations and lodge it with The Town Clerk, Armadale Town Council, P.O. Box 69, Armadale, W.A. 6112, on or before the 24th September, 1979.

> A. E. RASMUSSEN Town Clerk.

TOWN PLANNING AND DEVELOPMENT ACT, 1928 (AS AMENDED).

Notice that a Town Planning Scheme Amendment has been Prepared and is Available for Inspection.

Town of Narrogin Town Planning Scheme No. 1-Amendment No. 27.

T.P.B. 853/4/2/3, Pt. 27.

NOTICE is hereby given that the Narrogin Town Council in pursuance of its powers under the Town Planning and Development Act, 1928 (as amended), has prepared a Town Planning Scheme amendment for the purpose of rezoning Narrogin Town Lot 5 from "Service Station" to "Special Use—Service Station and Business Showrooms", and amending the Scheme Text by adding the above lot to the Special Use Zone,

All plans and documents setting out and explaining the amendment have been deposited at Council Offices, 89 Earl Street, Narrogin, and will be open for inspection without charge during the hours of 10 a.m. to 4 p.m. on all days of the week except Saturdays, Sundays and public holidays until and including the 20th July, 1979.

The plans and documents have also been deposited at the office of the Town Planning Department, Perth, and will similarly be open for inspection for the same period between the hours of 10 a.m. and 4 p.m.

Any person who desires to make a submission on the amendment should make the submission in writing in the form prescribed by the regulations and lodge it with The Town Clerk, Narrogin Town Council, P.O. Box 188, Narrogin, W.A. 6312, on or before the 20th July, 1979.

> J. W. FLATOW, Town Clerk.

TOWN PLANNING AND DEVELOPMENT ACT, 1928 (AS AMENDED).

Notice that a Town Planning Scheme Amendment has been prepared and is available for inspection. Shire of Albany Town Planning Scheme No. 7-Amendment No. 5.

T.P.B. 853/5/4/7, Pt. 5.

NOTICE is hereby given that the Albany Shire Council in pursuance of its powers under the Town Planning and Development Act, 1928 (as amended) has prepared a Town Planning Scheme amendment for the purpose of dividing Residential Development Area 2 into Areas 2 (a) and 2 (b) and adopting Scheme Maps Stage 1 and 2 for Area 2 (a) and adding to Appendix B of the Scheme Text special provisions relating to filling of all lots created by the Scheme in Area 2 (a).

All plans and documents setting out and explaining the amendment have been deposited at Council Offices, Chester Pass Road, Albany, and will be open for inspection without charge during the hours of 9 a.m. to 4 p.m. on all days of the week except Saturdays, Sundays and Public Holidays until and including the 24th September, 1979. The plans and documents have also been

deposited at the office of the Town Planning Department, Perth and will similarly be open for inspection for the same period between the hours

of 10 a.m. and 4 p.m.

Any person who desires to make a submission on the amendment should make the submission in writing in the form prescribed by the regulations and lodge it with The Shire Clerk, Albany Shire Council, P.O. Box 809, Albany, W.A. 6330, on or before the 24th September, 1979.

K. F. BENTLEY, Shire Clerk.

TOWN PLANNING AND DEVELOPMENT ACT, 1928 (AS AMENDED).

Notice that a Planning Scheme has been prepared and is available for inspection.

Shire of Augusta-Margaret River—Town Planning Scheme No. 13—Gnarabup.

T.P.B. 853/6/3/13.

NOTICE is hereby given that the Augusta-Margaret River Shire Council in pursuance of its powers under the Town Planning and Development Act, 1928 (as amended), has prepared a Planning Scheme with reference to an area situate wholly within the Shire of Augusta-Margaret River and enclosed within the outer edge of broken black border on the plan now produced to the Council and marked and certified by the Shire Clerk under his hand dated the 8th December 1977 as the 'Scheme Area Map'. for the purpose of—

- (a) setting aside land for public uses as reserves;
- (b) making special provisions for setting aside land for private recreation to which, under some circumstances, the public may have access:
- (c) zoning land for various purposes and controlling the subsequent use development and management of such land;
- (d) preserving the environmetal qualities and natural beauties of the area by introducing zoning, land use and development controls; and
- (e) other matters authorised by the enabling

All plans and documents setting out and explaining the Planning Scheme have been deposited at Council Offices, Town View Terrace, Margaret River, and will be open for inspection without charge during the hours of 9 a.m. to 5 p.m. on all days of the week except Saturdays, Sundays and Public Holidays, until and including the 24th September, 1979.

The maps and other documents have also been deposited at the office of the Town Planning Department, Perth, and will similarly be open for inspection for the same period between the hours of 10 a.m. and 4 p.m.

Any person who desires to make a submission on the Planning Scheme should make the submission in writing in the form prescribed by the regulations and lodge it with The Shire Clerk, Augusta-Margaret River Shire Council, P.O. Box 61, Margaret River, 6285 on or before the 24th September, 1979.

K. S. PRESTON, Shire Clerk.

TOWN PLANNING AND DEVELOPMENT ACT, 1928 (AS AMENDED).

Notice that a Town Planning Scheme Amendment has been prepared and is available for Inspection. Shire of Beverley—Town Planning Scheme No. 1— Amendment Nos. 5 and 6.

T.P.B. 853/4/5/1, Pts 5 and 6.

NOTICE is hereby given that the Beverley Shire Council in pursuance of its powers under the Town Planning and Development Act, 1928 (as amended) has prepared a Town Planning Scheme amendment for the purpose of:—

Amendment No. 5—Rezoning Beverley Lots 6 and 7 of Sub Lots 143 and 144, from Institutions to Residential.

Amendment No. 6—Rezoning Portion of Beverley Lot 10 of Avon Location 423, from Rural to Institutions and Private Clubs.

All plans and documents setting out and explaining the amendment have been deposited at Council Offices, Beverley, and will be open for inspection without charge during the hours of 9 a.m. to 4 p.m. on all days of the week except Saturdays, Sundays and Public Holidays until and including the 20th July, 1979.

The plans and documents have also been deposited at the office of the Town Planning Department, Perth and will similarly be open for inspection for the same period between the hours of 10 a.m. and 4 p.m.

Any person who desires to make a submission on the amendment should make the submission in writing in the form prescribed by the regulations and lodge it with The Shire Clerk, Beverley Shire Council, P.O. Box 20, Beverley, W.A. 6304 on or before the 20th July, 1979.

P. J. BENNETT, Shire Clerk.

TOWN PLANNING AND DEVELOPMENT ACT, 1928 (AS AMENDED)

Advertisement of Approved Town Planning Scheme Amendment.

Shire of Brookton Town Planning Scheme No. 1— Amendment No. 1.

T.P.B. 853/4/6/1, Pt. 1.

IT is hereby notified for public information, in accordance with section 7 of the Town Planning and Development Act, 1928 (as amended), that the Minister for Urban Development and Town Planning approved the Shire of Brookton Town Planning Scheme Amendment on the 14th June, 1979, for the purpose of rezoning Portion of Lots 373 to 378 inclusive, Cumming Street, Brookton, from "Public Open Space" to "Residential" as depicted on the amending plan adopted by Council on 20th July, 1978, and approved by the Minister for Urban Development and Town Planning.

W. B. EVA,
President.

J. W. HUGHES,
Shire Clerk.

TOWN PLANNING AND DEVELOPMENT ACT, 1928 (AS AMENDED).

Notice that a Town Planning Scheme Amendment has been Prepared and is Available for Inspection.

Shire of Toodyay Town Planning Scheme No. 2— Amendments Nos. 2, 3, 4, and 5.

T.P.B. 853/4/28/3, Pts. 2, 3, 4 and 5.

NOTICE is hereby given that the Toodyay Shire Council in pursuance of its powers under the Town Planning and Development Act, 1928 (as amended) has prepared a Town Planning Scheme amendment for the purpose of:—

Amendment No. 2—Amending the Scheme Text and Maps to include Policy Area No. 8 together with provisions relating to subdivisions and development of the land.

Amendment No. 3—Rezoning Location 3014, Portion of Location 28142 and Lots 1 and 2, Chittering Road, in Policy Area No. 2 from "Rural" to "Special Rural".

Amendment No. 4—Rezoning Coondle Estate
Lot 66 and Part Lots 65, 88 and 69 in
Policy Area No. 4 from "Rural" to "Special
Rural".

Amendment No. 5—Rezoning Part Lot 1, Lot 2 and Avon Location 28292 of Policy Area No. 7 from "Rural" to "Special Rural".

All plans and documents setting out and explaining the amendment have been deposited at Council Offices, Fiennes Street, Toodyay, and will be open

for inspection without charge during the hours of 9 a.m. to 4.30 p.m. on all days of the week except Saturdays, Sundays and public holidays until and including the 24th September, 1979, for Amend-ment No. 2 and 20th July, for Amendment Nos. 3, 4 and 5.

The plans and documents have also been deposited at the office of the Town Planning Department, Perth and will similarly be open for inspection for the same period between the hours of 10 a.m. and 4 p.m.

Any person who desires to make a submission on the amendment should make the submission in writing in the form prescribed by the regulations and lodge it with The Shire Clerk, Toodyay Shire Council, P.O. Box 96, Toodyay, W.A. 6566, on or before the 24th September, 1979, for Amendment No. 2 and 20th July, 1979, for Amendment Nos 3, 4 and 5.

> B. F. HARRIS Shire Clerk.

TOWN PLANNING AND DEVELOPMENT ACT, 1928 (AS AMENDED).

Advertisement of Approved Town Planning Scheme Amendment.

Shire of Wanneroo Town Planning Scheme No. 1-Amendment No. 116.

T.P.B. 853/2/30/1, Pt. 116.

IT is hereby notified for public information, in accordance with section 7 of the Town Planning and Development Act, 1928 (as amended), that the Minister for Urban Development and Town Plan-ning approved the Shire of Wanneroo Town Planning Scheme Amendment on the 14th June, 1979, for the purpose of rezoning Part Swan Locations 1942 and Part 1669 and Lot 16, Swan Location 1791, Trichet Road, Wanneroo, from "Rural" to "Special Rural" as depicted on the amending plan "Special Rural" as depicted on the amending plan adopted by Council on 22nd February, 1978, and approved by the Minister for Urban Development and Town Planning and including special provisions applicable to this zone. The full text of the Amendment is set out in the Schedule annexed hereto.

> C. J. SEARSON, President.

> N. S. BENNETTS, Shire Clerk.

Schedule.

TOWN PLANNING AND DEVELOPMENT ACT, 1928 (AS AMENDED).

Shire of Wanneroo Town Planning Scheme No. 1-Amendment No. 116.

THE WANNEROO Shire Council under and by virtue of the powers conferred upon it in that behalf by the Town Planning and Development Act, 1928 (as amended), and the Metropolitan Region Town Planning Scheme Act, 1959 (as amended), hereby amends the above Town Planning Scheme by:

- (1) Rezoning of Part Swan Location 1942 and Part 1669 and Lot 16 Swan Location 1791 Trichet Road, Wanneroo, from "Rural" to "Special Rural" as depicted on the amending plan adopted by Council on the 22nd February, 1978, and
- (2) Including the following special provisions applicable to this special rural zone in the fourth schedule of the scheme text.

Special Rural Zone No. 12.

Description of Locality.

Part Swan Location 1942 and Part 1669 and Lot 16 Swan Location 1791 Trichet Road, Wanneroo.

Special Provisions.

- The minimum lot size shall be not less than 1.0 ha and the average lot size shall be not less than 1.85 ha and subdivision shall be carried out in accordance with the Development Guide Map"
- The land the subject of this zone may be used for residential, equestrian and/or horticultural purposes only.
- The keeping of livestock (with the exception of horses) and poultry for commercial purposes is prohibited.
- The applicant is to make arrangements with the Metropolitan Water Supply, Sewerage and Drainage Board to the satisfaction of this Authority for the provision of scheme water to all lots within this subdivision.
- The land is to be managed in such a manner as to avoid the land being laid bare of vegetation resulting in loose, wind erodable conditions.

METROPOLITAN REGION TOWN PLANNING SCHEME ACT, 1959-1976.

Board of Valuers.

File 817.2.1.2; Ex. Co. No. 1692.

NOTICE is hereby given for public information that His Excellency the Governor in Executive Council has under the provisions of section 36A of the Metropolitan Region Town Planning Scheme Act, 1959-1976, been pleased to appoint the following persons for a period of two years to 22nd day of March, 1981:

- (a) Dennis Francis Jones, of 120 Brookdale Street, Floreat Park, nominated by the Metropolitan Region Planning Authority, as a member and Chairman of the Board of Valuers: and
- (b) (i) Bryan Douglas Mickle, of 29 MacLeod Road, Applecross;
 - (ii) Ian Ambrose Wilkins, of 2 Clive Street, Mount Pleasant; and
 - (iii) Geoffrey Bearne Russell, of 1 Cliff Road, Claremont,
 - all nominated by The Real Estate Institute of Western Australia, as members of the Board of Valuers.

H. R. P. DAVID, Secretary

Metropolitan Region Planning Authority.

METROPOLITAN REGION TOWN PLANNING SCHEME ACT, 1959-1976.

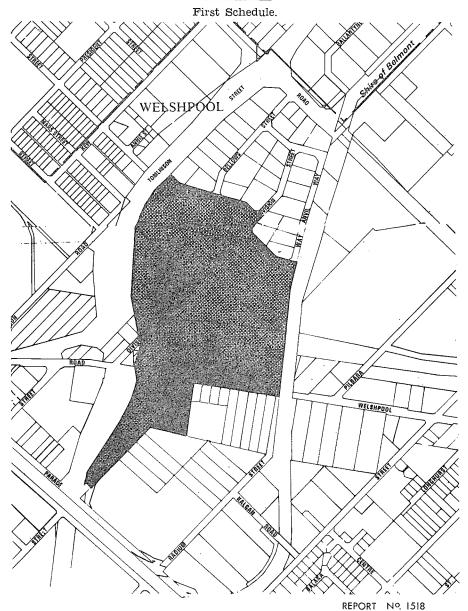
Improvement Plan No. 6.

File 819.2.16.2; Ex. Co. No. 1583.

1. Notice is hereby given for public information that on the 30th day of May, 1979, His Excellency the Governor, has been pleased to accept and approve under the provisions of subsection (2) of section 37A of the Metropolitan Region Town Planning Scheme Act, 1959 (as amended) the recommendation of The Metropolitan Region Planning Authority (which recommendation has been accepted by the Minister for Town Planning under subsection (1) of the above section) for the acquisition of the land described in the certificate signed and sealed by the Chairman of The Metropolitan Region Planning Authority on the 28th day of February 1979, and as shown in the First Schedule hereunder and to order that the land be dealt with and used in accordance with the Improvement Plan No. 6 so signed and sealed on that date which accompanied the recommendation.

2. Copies of the Improvement Plan are available for public inspection during the normal business hours from Monday to Friday inclusive of each week, except on public holidays, at the places mentioned in the Second Schedule hereunder.

H. R. P. DAVID, Secretary, Metropolitan Region Planning Authority.





IMPROVEMENT PLAN

ENLARGEMENT OF PART OF METROPOLITAN REGION SCHEME MAP 13

IMPROVEMENT PLAN Nº. 6

Second Schedule.

Public Inspection:

- Office of the Town Planning Department, 2nd Floor, Oakleigh Building,
 St. George's Terrace, Perth.
- (ii) Office of the Municipality of the City of Perth, Council House, 27 St. George's Terrace, Perth.
- (iii) Office of the Municipality of the City of Canning, 1317 Albany Highway, Cannington.
- (iv) State Reference Library, 40 James Street, Perth. (Between 9.00 a.m.-9.45 a.m. Monday to Saturday and 2.00 p.m.-5.00 p.m. on Sundays.)

METROPOLITAN REGION TOWN PLANNING SCHEME ACT, 1959-1976.

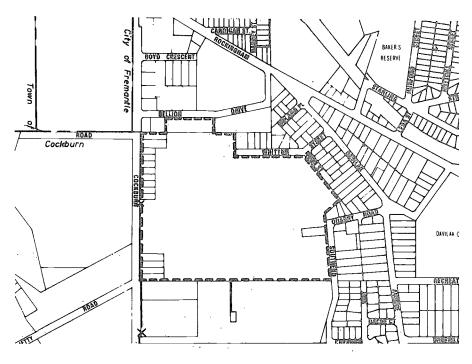
Improvement Plan No. 13.

File 807/2/23/67/V.2; Ex. Co. No. 1695.

- 1. Notice is hereby given for public information that on the 13th day of June 1979, His Excellency the Governor has been pleased to accept and approve under the provisions of subsection (2) of section 37A of the Metropolitan Region Town Planning Scheme Act, 1959 (as amended) the recommendation of The Metropolitan Region Planning Authority (which recommendation has been accepted by the Minister for Town Planning under subsection (1) of the above section) for the acquisition of the land described in the certificate signed and sealed by the Chairman of The Metropolitan Region Planning Authority on the 8th day of May 1979, and as shown in the First Schedule hereunder and to order that the land be dealt with and used in accordance with the Improvement Plan No. 13 so signed and sealed on that date which accompanied the recommendation.
- 2. Copies of the Improvement Plan are available for public inspection during the normal business hours from Monday to Friday inclusive of each week, except on public holidays, at the places mentioned in the Second Schedule hereunder.

H. R. P. DAVID, Secretary, Metropolitan Region Planning Authority.

First Schedule.



REPORT Nº.486

IMPROVEMENT PLAN

ENLARGEMENT OF PART OF METROPOLITAN REGION SCHEME MAP 16

IMPROVEMENT PLAN Nº.13

Improvement Plan No. 13.—continued Second Schedule.

Public Inspection:

- (i) Office of the Town Planning Department 2nd Floor, Oakleigh Building 22 St George's Terrace, Perth.
- (ii) Office of the Municipality of the City of Perth Council House 27 St George's Terrace, Perth.
- (iii) Office of the Municipality of the Town of Cockburn Coleville Crescent, Spearwood.
- (iv) State Reference Library
 40 James Street, Perth.
 (Between 9.00 a.m.-9.45 p.m. Monday to Saturday and 2.00 p.m.-5.00 p.m. on Sundays.)

PUBLIC WORKS DEPARTMENT

Tenders, closing at Wembley, at 10.00 a.m. on the dates mentioned hereunder, are invited for the following projects.

Tenders are to be addressed to the Minister (either for Works or for Water Supply, Sewerage and Drainage, as indicated on the tender document).

C/- Contract Office
Public Works Department,
Dumas House,
2 Havelock Street,

West Perth. Western Australia 6005

and are to be endorsed as being a tender for the relevant project.

The highest, lowest, or any tender will not necessarily be accepted.

Contract No.	Project	Closing Date	Tender Documents now available at
21719	The Queen Elizabeth II Medical Centre—Central Plant Building —Mechanical 60.13—Steam Boiler Installation	26/6/79	P.W.D., West Perth
21721	Fremantle Hospital—South Terrace Additions—Supply and Installation of Nurse Call Equipment	26/6/79	P.W.D., West Perth
21726	Cuballing Sale by Public Tender—Town Lots 58 and 97	26/6/79	P.W.D., West Perth
21729	Buckland Hill Primary School Additions 1979—Dental Therapy Centre	26/6/79	P.W.D., West Perth
21730	Fremantle Hospital, South Terrace Additions—Stainless Steel Fittings, Benches, Shelves, etc. Levels 6-10 Document 15.1.4	26/6/79	P.W.D., West Perth
21731	Fremantle Hospital, South Terrace Additions—Supply and Installation of Radio, Public Address and Master Antenna T.V.	10/7/79	P.W.D., West Perth
21732	Fremantle Hospital, South Terrace Additions—Supply and Installation of Intercom Equipment	10/7/79	P.W.D., West Perth
21733	Registration of Tenderers—The Queen Elizabeth II Medical Centre, Podium and Ward Block—Mech. Doc. 36.28—8th Floor Kitchen Equipment	3/7/79	P.W.D., West Perth
21734	Floor, Window and General Cleaning—State Government Offices, South Hedland and Dempster House, Port Hedland	10/7/79	P.W.D., West Perth P.W.D., A.D., Port Hedla
21735	Registration of Tenderers for The Queen Elizaberth II Medical Centre Podium and Ward Block Mechanical 36.36 7th Floor— Life Islands. Further Details Available From Contract, Office	3/7/79	P.W.D., West Perth

ACCEPTANCE OF TENDERS

Contract No.	Project	Contractor	Amount
			\$
21681	Safety Bay High School Stage 3 Aluminium Windows	Lidco Distributors (W.A.) Pty Ltd	42 680
21717	Safety Bay High School Stage 3 Fixed Furniture	Nollamara Cabinets Joinery	51 300
21718	Maddington High School Stage 3 Fixed Furniture	Nollamara Cabinets Joinery	51 300
21649	The Queen Elizabeth II Medical Centre Podium and Ward Block Suspended Ceilings—Ground and Part Eighth Floor Doc. 22.1.4	Bestobell Insulation	348 495
21659	North Katanning Primary School Administration and 6 Classrooms Erection 1979	A. & M. Scaffidi & Sons	345 500
21668	Collie P.W.D. Water Supply—New Offices Electrical Installation	D. G. M. Electrical Services	14 700
21680	Maddington High School Aluminium Windows	Comalco Fabricators Ltd	37 285
21715	Carine Primary School Additions 1979	Emanuele Nominees Pty Ltd	95 612

T. J. LEWIS, Under Secretary for Works.

FREMANTLE PORT AUTHORITY.

THE following notice is issued for the information of Shipmasters and others concerned.

W. E. WILLIS, Secretary.

Notice to Mariners.
No. 1 of 1979.

Australia—Western Australia.

Port of Fremantle.

Outer Harbour—Cockburn Sound. Red Can Buoy Withdrawn.

Position:

Latitude 32° 12' 28" South (approx.) Longitude 115° 45' 58" East (approx.)

Details: Red can buoy in the above position has been withdrawn and is to be expunged from chart.

Chart Affected: Aus 117.

Authority: Fremantle Port Authority.

Date 12th June, 1979.

CAPT. M. COLEMAN, Harbour Master.

P.V.O. 222/79

Metropolitan Region Town Planning Scheme Act, 1959-1976; Public Works Act, 1902-1974; Town Planning and Development Act, 1928-1976

LAND ACQUISITION

Public Purposes—Special Uses—East Perth—Metropolitan Region Planning Authority

NOTICE is hereby given, and it is hereby declared, that the several pieces or parcels of land described in the Schedule hereto being all in the Perth Town District have, in pursuance of the written consent to, under the Metropolitan Region Town Planning Scheme Act, 1959–1976 and the Town Planning and Development Act, 1928–1976 and approval of, under the Public Works Act, 1902–1974 of His Excellency the Governor, acting by and with the advice of the Executive Council, dated the 13th day of June 1979, been compulsorily taken and set apart for the purposes of the following public work, namely:—Public Purposes—Special Uses—East Perth—Metropolitan Region Planning Authority.

And further notice is hereby given that the said pieces or parcels of land so taken and set apart are shown marked off on Plan P.W.D., W.A. 51733, which may be inspected at the Office of the Minister for Works, Perth. The additional information contained in the Schedule after the land descriptions is to define locality only and in no way derogates from the Transfer of Land Act description.

And it is hereby directed that the said lands shall vest in the Metropolitan Region Planning Authority for an estate in fee simple in possession for the public work herein expressed, freed and discharged from all trusts, mortgages, charges, obligations, estates, interests, rights-of-way, or other easements whatsover.

SCHEDULE

No. on Plan P.W.D., W.A. No. 51733	Owner or Reputed Owner	Description	Area
1.	John Wilson Hosie	Portion of each of Perth Town Lots X11 and X12 being Lots 43 and 44 on Plan 1549 and being all the land in Certificate of Title Volume 1278 Folio 668 (3 share only)	586 m²
1.	Public Trustee as Executor of Estate of Harold Reginald Solomon	Portion of each of Perth Town Lots X11 and X12 being Lots 43 and 44 on Plan 1549 and being all the land in Certificate of Title Volume 1278 Folio 667 (2/3 share only)	586 m²
2.	Sydney John Richards	Portions of Perth Town Lot X12 being part of Lots 41 and 42 on Plan 1549 and being all the land in Certificate of Title Volume 370 Folio 134	205 m ²
3.	Andrew Davenport Torrance and Alan Leonard McKenna	Portion of Perth Town Lot X43 being Lot 33 on Plan 1549 and being all the land in Certificate of Title Volume 257 Folio 175	296 m²
4.	Andrew Davenport Torrance and Alan Leonard McKenna	Portion of Perth Town Lot X43 being Lot 32 on Plan 1549 and being all the land in Certificate of Title Volume 664 Folio 182	291 m²
5.	Frank Donald Parker Lee	Lot 15 of Perth Town Lot X11 on Plan 1549 and being all the land in Certificate of Title Volume 105 Folio 37	296 m²

Certified correct this 11th day of June, 1979.

JUNE CRAIG,

Minister for Town Planning and Urban Development.

WALLACE KYLE, Governor in Executive Council

L. & S. 4347/74

Public Works Act, 1902; Local Government Act, 1960

NOTICE OF INTENTION TO TAKE OR RESUME LAND

THE Minister for Works hereby gives notice, in accordance with the provisions of Section 17(2) of the Public Works Act, 1902, that it is intended to compulsorily acquire on behalf of the Town of Albany under Section 17(1) of that Act, the several pieces or parcels of land described in the schedule hereto for Road Purposes, and that the said pieces or parcels of land are marked off on Land Titles Office Diagram 41589 copies of which may be inspected at the Office of the Minister for Lands, Perth, and at the office of the Town of Albany.

SCHEDULE

No.	Owner or Reputed Owner	Occupier or Reputed Occupier	Description	Area (approx.)
	Harry Alexander and Noel Enid Smith	H. A. and N. E. Smith	Portion of Plantagenet Location 42 and being part of Lot 2 as coloured brown and marked ROW on Diagram 41589 Certificate of Title Volume 862 Folio 134	405 m²
Date	d this 18th day of June, 1979		F. W. BYFIELD, Under Secretary	for Lands.

M.R.D. 42/248-A

Main Roads Act, 1930-1977; Public Works Act, 1902-1974

NOTICE OF INTENTION TO TAKE OR RESUME LAND

THE Minister for Works hereby gives notice, in accordance with the provisions of Section 17(2) of the Public Works Act, 1902–1974, that it is intended to take or resume under Section 17(1) of that Act the pieces or parcels of land described in the Schedule hereto and being all in the Dalwallinu District, for the purpose of the following public works namely, widening of Great Northern Highway (Wubin-Paynes Find Section), and that the said pieces or parcels of land are marked off on Plan M.R.D., W.A., 7908-25, which may be inspected at the office of the Commissioner of Main Roads, Waterloo Crescent, East Perth.

SCHEDULE

No.	Owner or Reputed Owner	Occupier or Occup	Reputed ier	Description	Area (approx.)
1.	Andrew Charles Ellison	A. C. Ellison		Portion of Victoria Location 3669 (Certificate of Title Volume 520 Folio 64A)	2·76 ha
Dat	ed this 20th day of June, 1979			W. J. ALLAN, Secretary, M	ain Roads.

METROPOLITAN WATER SUPPLY, SEWERAGE AND DRAINAGE BOARD.

Metropolitan Water Supply.

Notice of Intention.

M.W.B. 825834/79.

NOTICE is hereby given, pursuant to section 20 of the Metropolitan Water Supply, Sewerage, and Drainage Act, 1909-1978, of the intention of the Board to undertake the construction of the following works, namely:—

City of Perth.

305 mm Feeder Main in Turriff Road and Peebles Road, Floreat Park.

Description and Localities of Proposed Works:

The construction of a three hundred and five millimetre diameter water main, approximately seven hundred metres in length, complete with valves and all necessary apparatus. Commencing at the junction of Pearson Street and Turriff Road and proceeding thence in a southwesterly direction along Turriff Road to the junction of Turriff Road and Peebles Road and proceeding thence in a westerly direction along Peebles Road to the intersection of Peebles Road and Brookdale Street and terminating thereat.

The above works and localities are shown on plan M.W.B. 16307.

The Purpose for Which the Proposed Works are to be Constructed:

The proposed constructed works are to augment the supply of water to the Floreat Park Area.

The Times and Place at Which the Plan may be Inspected:

At the office of the Board, Dumas House, corner of Kings Park Road and Havelock Street, West Perth, for one month on and after the 22nd day of June, 1979, between the hours of 9.30 a.m. and 3.30 p.m.

L. COONAN, Acting General Manager.

NOTE.

Sections 19, 21 and 22 of the Metropolitan Water Supply, Sewerage, and Drainage Act, 1909-1978, provide that any local authority or person interested may lodge a written objection with the Board against the construction or provision of the proposed works, within one month after the date of publication of the above notice.

After the period for receipt of objections has expired, and the objections, if any, have been met by amendment of the proposal or are, in the general public interest, not sufficient to cause the proposals to be amended, the Governor may make an order, a notice of which is published in the Government Gazette, authorising the Board to carry out the construction or provision of the proposed works.

METROPOLITAN WATER SUPPLY SEWERAGE AND DRAINAGE BOARD.

Metropolitan Main Drainage.

Notice of Intention.

M.W.B, 487391/78, Pt. 2.

NOTICE is hereby given, pursuant to section 20 of the Metropolitan Water Supply, Sewerage, and Drainage Act, 1909-1978, of the intention of the Board to undertake the construction of the following works, namely:—

City of Stirling.

Balcatta Branch Drain Section 3, Improvements 1979.

Description and Locality of Proposed Works:

Improvements comprise the reconstruction of a section of the Balcatta Branch Drain.

The work involves:

- (1) The construction of a pipe culvert to replace an existing culvert across North Beach Road, Gwelup near the corner of Porter Street; the culvert will comprise two 750 mm diameter reinforced concrete pipelines approximately 45 metres in length.
- (2) The widening, deepening and straightening of the existing open channel drain downstream of the abovementioned culvert for a length of approximately 170 metres.
- (3) Piping of the existing open channel drain downstream from Lake Gwelup in a general northerly direction for a distance of approximately 400 meters. The pipeline will comprise 1 050 mm diameter reinforced concrete pipes.

Work to be complete with all necessary structures, apparatus and things connected therewith, including acquisition of reserves as required.

The route of the above works is shown on plan M.W.B. 15974.

The Purpose for Which the Proposed Works are to be Constructed:

For the improved disposal of surplus water.

The Times and Place at Which the Plan may be Inspected:

At the office of the Board, Dumes House, corner of Kings Park Road and Havelock Street, West Perth, for one month on and after the 22nd day of June, 1979, between the hours of 9.30 a.m. and 3.30 p.m.

L. COONAN, General Manager.

NOTE.

Sections 19, 21 and 22 of the Metropolitan Water Supply, Sewerage, and Drainage Act, 1909-1978, provide that any local authority or person interested may lodge a written objection with the Board against the construction or provision of the proposed works, within one month after the date of publication of the above notice.

After the period for receipt of objections has expired, and the objections, if any, have been met by amendment of the proposal or are, in the general public interest, not sufficient to cause the proposals to be amended, the Governor may make an order, a notice of which is published in the Government Gazette, authorising the Board to carry out the construction or provision of the proposed works.

METROPOLITAN WATER SUPPLY, SEWERAGE AND DRAINAGE BOARD.

Metropolitan Water Supply.

Notice of Intention.

M.W.B. 606101/79.

NOTICE is hereby given, pursuant to section 20 of the Metropolitan Water Supply, Sewerage and Drainage Act, 1909-1978, of the intention of the Board to undertake the construction and provision of the following works, namely:—

Shire of Rockingham.

Tamworth Hill Reservoir.

Description and Locality of Proposed Works:

The construction of a concrete lined, aluminium roofed reservoir 216 000 cubic metres capacity, overflow sump of 40 000 cubic metres capacity and associated earthworks, inlet and outlet pipelines, ancillary pipework, operations building and apparatus, and other ancillary works.

The above works will be constructed within Reserve Nos. 28942 and 28838, situated on Tamworth Hill between Mandurah Road and Eighty Road, Baldivis, and bordered by Lots 320, 321 and 322.

The above works and localities are shown on Plan M.W.B. 16023.

The Purpose for Which the Proposed Works are to be Constructed and Provided:

To provide water storage for the South West Corridor scheme.

The Times When and Place at Which the Plan may be Inspected:

At the office of the Board, corner of Kings Park Road and Havelock Street, West Perth, for one month on and after the 22nd day of June, 1979, between the hours of 9.30 a.m. and 3.30 p.m.

L. COONAN, Acting General Manager.

NOTE.

Sections 19, 21 and 22 of the Metropolitan Water Supply, Sewerage, and Drainage Act, 1909-1978, provide that any local authority or person interested may lodge a written objection with the Board against the construction or provision of the proposed works, within one month after the date of publication of the above notice.

After the period for receipt of objections has expired, and the objections, if any, have been met by amendment of the proposal or are, in the general public interest, not sufficient to cause the proposals to be amended, the Governor may make an order, a notice of which is published in the Government Gazette, authorising the Board to carry out the construction or provision of the proposed works.

METROPOLITAN WATER SUPPLY, SEWERAGE AND DRAINAGE BOARD.

Metropolitan Water Supply.

Notice of Intention.

M.W.B. 820431/79.

NOTICE is hereby given, subject to section 20 of the Metropolitan Water Supply, Sewerage, and Drainage Act, 1909-1978, of the intention of the Board to undertake the construction and provision of the following works, namely:—

Shire of Wanneroo.

400 mm Water Main—Ballajura—Illawarra Crescent.

Description and Locality of Proposed Works:

The construction of a four hundred millimetre nominal diameter steel or asbestos water main below ground and approximately seven hundred metres in length complete with valve pits and all other necessary apparatus, commencing at the junction of Alexander Drive and Illawarra Crescent

and thence proceeding in a general easterly direction along Illawarra Crescent to the junction of Illawarra Crescent and Peppermint Crescent and terminating thereat. The above works and localities are shown on Plan M.W.B. 16302.

The Purpose for Which the Proposed Works are to be Constructed or Provided:

To provide a supply of water to the development in the Ballajura area.

The Times and Place at Which the Plan may be Inspected:

At the office of the Board, corner of Kings Park Road and Havelock Street, West Perth, for one month on and after the 22nd day of June, 1979, between the hours of 9.30 a.m. and 3.30 p.m.

L. COONAN, Acting General Manager.

NOTE.

Sections 19, 21 and 22 of the Metropolitan Water Supply, Sewerage, and Drainage Act, 1909-1978, provide that any local authority or person interested may lodge a written objection with the Board against the construction or provision of the proposed works, within one month after the date of publication of the above notice.

After the period for receipt of objections has expired, and the objections, if any, have been met by amendment of the proposal or are, in the general public interest, not sufficient to cause the proposals to be amended, the Governor may make an order, a notice of which is published in the Government Gazette, authorising the Board to carry out the construction or provision of the proposed works.

METROPOLITAN WATER SUPPLY, SEWERAGE AND DRAINAGE BOARD.

Metropolitan Water Supply.

Notice of Intention.

M.W.B. 606341/79.

NOTICE is hereby given, subject to section 20 of the Metropolitan Water Supply, Sewerage, and Drainage Act, 1909-1978, of the intention of the Board to undertake the construction and provision of the following works, namely:—

Town of Armadale.

Wungong Tunnel.

Description and Locality of Proposed Works:

The construction of a pressure tunnel for the purpose of conveying water from Wungong Dam to the existing trunk main system of the Perth Water supply. The tunnel is to provide a link between a proposed outlet pipeline from the Wungong Dam and a further proposed pipeline commencing on the coastal side of the Darling Scarp, south of Armadale.

The tunnel is to be approximately 3 700 metres in length, arch shaped in section with a height of 2.6 metres and a width of 2.5 metres. Generally the tunnel is to have unlined walls and roof, with a concrete fioor. From each portal, the tunnel is to be internally lined with approximately 150 metres of steel conduit 1.83 metres in diameter and to have a short length of surface pipeline away from the portal. The eastern portal to be located at a point to the eastern side of Admiral Road, within Canning Location 93, and the tunnel to proceed at varying depths of up to 150 metres—in a west, northwesterly direction under Admiral Road, and passing below Canning Locations 93,

54, 62, 239 and 538, Reserve 4561, Canning Locations 307, 59, 632 and 631 and emerging in the vicinity of the boundary of Canning Locations 631 and 632 where the western portal is to be located.

The above works and localities are shown on Plan $M.W.B.\ 16240$.

The Purpose for which the Proposed Works are to be Constructed and Provided:

To augment the supply of water to the Perth Metropolitan Area.

The Times and Place at Which the Plan may be Inspected:

At the office of the Board, corner of Kings Park Road and Havelock Street, West Perth, for one month on and after the 22nd day of June, 1979, between the hours of 9.30 a.m. and 3.30 p.m.

L. COONAN, Acting General Manager.

NOTE.

Sections 19, 21 and 22 of the Metropolitan Water Supply, Sewerage, and Drainage Act, 1909-1978, provide that any local authority or person interested may lodge a written objection with the Board against the construction or provision of the proposed works, within one month after the date of publication of the above notice.

After the period for receipt of objections has expired, and the objections, if any, have been met by amendment of the proposal or are, in the general public interest, not sufficient to cause the proposals to be amended, the Governor may make an order, a notice of which is published in the Government Gazette, authorising the Board to carry out the construction or provision of the proposed works.

METROPOLITAN WATER SUPPLY SEWERAGE AND DRAINAGE BOARD.

Metropolitan Sewerage.

Notice of Intention.

M.W.B. 666923/79.

NOTICE is hereby given, pursuant to section 20 of the Metropolitan Water Supply, Sewerage and Drainage Act, 1909-1978, of the intention of the Board to undertake the construction of the following works, namely:—

City of Stirling.

Bedford Main Sewer-third Section.

Description and Locality of Proposed Works:

Within the City of Stirling and the locality of Dianella.

The construction of a nine hundred millimetre nominal diameter reinforced concrete plastic lined pipe sewer approximately five hundred and fifty metres in length, together with manholes and all apparatus connected therewith, commencing at a point in Waverley Street approximately nine metres southwest of its northeastern alignment and approximately seven metres southeast of the southeastern alignment of Kerry Street and proceeding southeasterly along Waverley Street to a point in Surrey Street; thence southwesterly along Surrey Street approximately ten metres from its northewestern alignment to a point opposite Eldon Street; thence southeasterly along Eldon Street approximately nine metres from its northeastern alignment and terminating at a point approximately seven metres southeast of the southeastern alignment of Surrey Street.

The above works and localities are shown on plan $M.W.B.\ 16356.$

The Purpose for which the Proposed Works are to be Constructed:

For the disposal of waste water.

The Times and Place at which the Plan may be Inspected:

At the office of the Board, Dumas House, corner of Kings Park Road and Havelock Street, West Perth, for one month on or after the 22nd day of June, 1979, between the hours of 9.30 a.m. and 3.30 p.m.

L. COONAN, Acting General Manager.

NOTE.

Sections 19, 21 and 22 of the Metropolitan Water Supply, Sewerage, and Drainage Act, 1909-1978, provide that any local authority or person interested may lodge a written objection with the Board against the construction or provision of the proposed works, within one month after the date of publication of the above notice.

After the period for receipt of objections has expired, and the objections, if any, have been met by amendment of the proposal or are, in the general public interest, not sufficient to cause the proposals to be amended, the Governor may make an order, a notice of which is published in the Government Gazette, authorising the Board to carry out the construction or provision of the proposed works.

LOCAL GOVERNMENT ACT, 1960-1978.

Town of Narrogin.

Appointment of Town Clerk.

IT is hereby notified for public information that Mr. Gregory John Pearce has been appointed Town Clerk to the Town of Narrogin from 11th June, 1979, and the appointment of Mr. Jeffrey Wronker Flatow is hereby cancelled.

R. W. FARR, Mayor.

DOG ACT, 1976. Shire of Wickepin.

PURSUANT to the powers conferred by section 11 (1) of the Dog Act, 1976, the Shire of Wickepin hereby gives notice that it has established a dog pound on part of Lot 188, Dumbleyung Road, Wickepin.

W. I. WEIR, Shire Clerk.

LOCAL GOVERNMENT ACT, 1960-1978.

Shire of Wyndham-East Kimberley.

IT is hereby notified for public information that Mr. George John Wilson has been declared as an "Authorised Person" under section 665B of the above Act for the control of litter within the Shire of Wyndham-East Kimberley.

M. G. DAVEY, Shire Clerk.

DOG ACT, 1976.

Shire of Wyndham-East Kimberley.

NOTICE is hereby given that David Alastiar Urquhart has been appointed Dog Catcher/Pound-keeper under the provision of the Dog Act, 1976, for the purpose of impounding, seizing and destruction of dogs.

It is also notified that the following persons have been appointed authorised persons under the provisions of the Dog Act, 1976;

Urquhart, David Alastiar.

Featherstone, Douglas William.

Jones, Lorraine Judith.

The appointments of Mrs. G. Clarke, Mrs. M. Cutter and Miss D. Pulford as authorised persons under the provisions of the Dog Act, 1976 are cancelled herewith.

Wyndham Townsite lot 1359 and Kununurra Townsite lot 984 are each appointed as a Dog Pound.

M. G. DAVEY, Shire Clerk.

SHIRE OF CORRIGIN.

IT is hereby notified that a public pound has been established on Lot 378 Tassell Street, Corrigin.

J. L. HALE, Shire Clerk.

LOCAL GOVERNMENT ACT, 1960-1978.

Shire of Northampton.

Appointment of Litter Inspector.

IT is hereby notified for public information that Joseph Derek Beckemeyer Wright has been appointed a Litter Inspector/Ranger under the provisions of the Local Government Act, 1960-1978.

H. J. FRASER, Shire Clerk.

SHIRE OF MANDURAH.

Ranger.

IT is hereby notified for public information that the appointment of Mr. Theodore George Ward of 27 Eacott Street, Mandurah, as Ranger of the Mandurah Shire Council, has been cancelled.

K. W. DONOHOE, Shire Clerk.

SHIRE OF BAYSWATER.

IT is hereby notified that Mr. Martin Francis Wood of 3 Gayswood Way, Morley, W.A., has been appointed as:

- (i) Ranger.
- (ii) An authorised officer to exercise powers under the Dog Act, 1976.
- (iii) An authorised officer to exercise powers under section 665B of the Local Government Act, 1960-1978.

A. C. COOPER, Acting Shire Clerk.

LOCAL GOVERNMENT ACT, 1960-1978.

City of South Perth.

Notice of Intention to Borrow.

Proposed Loan (No. 137) of \$25 000.

PURSUANT to section 610 of the above Act, the City of South Perth hereby gives notice that it proposes to borrow by the sale of debentures the sum of \$25 000, repayable at the Office of the Council, by thirty equal half-yearly instalments to cover principal and interest. The purpose of the loan is to carry out extensions, alterations and furnishing to the South Perth Bowling Club House, Mends Street, South Perth.

Details of the undertaking, together with plans and specifications of the proposed work are open for inspection by ratepayers at the Office of the Council during normal office hours for thirty-five days from the date of publication hereof in the Government Gazette.

Note: The half-yearly rent at present paid by the Club will be increased by an amount equal to the instalment necessary to repay this loan and, therefore, the loan will be fully self-supporting, with no contribution from the Council.

Dated 22nd day of June, 1979.

J. G. BURNETT, O.B.E., J.P. Mayor.

P. A. BENNETTS, Town Clerk.

LOCAL GOVERNMENT ACT, 1960-1978.

Shire of Bayswater.

Notice of Intention to Borrow.

Proposed Loan (No. 124) of \$200 000.

PURSUANT to section 610 of the Local Government Act, 1960-1978, the Bayswater Shire Council hereby gives notice that it proposes to borrow money, by the sale of a debenture or debentures, on the following terms and for the following purposes: \$200 000 for a period of 5 years, repayable at the Motor Vehicle Insurance Trust, Perth in 10 equal half-yearly instalments of principal and interest. Purpose: Purchase of Plant.

Specifications and estimate of costs, as required by section 609 are open for inspection at the office of the Council during business hours, for 35 days after publication of this notice.

Dated the 18th day of June, 1979.

N. E. DAVIS,
President.
A. C. COOPER,
Acting Shire Clerk.

LOCAL GOVERNMENT ACT, 1960-1978.

Shire of Dalwallinu.

Notice of Intention to Borrow.

Proposed Loans (No. 102) of \$100 000; (No. 103) of \$200 000; (No. 104) of \$60 000.

PURSUANT to section 610 of the Local Government Act, 1960-1978, the Dalwallinu Shire Council hereby gives notice that it proposes to borrow money, by the sale of Debentures on the following terms and for the following purpose:—

Loan No. 102 of \$100 000 for a term of twenty years, repayable at the office of the Perth Building Society in forty equal half yearly instalments of principal and interest. Purpose: Part Cost of Constructing a Community Recreation Centre and Upgrading the Existing Pavilion on the Dalwallinu Sportsground.

Loan No. 103 \$200 000 for a term of twenty years, repayable at the office of the Superannuation Board in forty equal half yearly instalments of principal and interest. Purpose: Part Cost of Constructing a Community Recreation Centre and Upgrading the Existing Pavilion on the Dalwallinu Sportsground.

Loan No. 104 of \$60 000 for a term of twenty years, repayable at the Rural and Industries Bank of W.A., Perth, in forty equal half yearly instalments of principal and interest. Purpose: Part Cost of Constructing a Community Recreation Centre and Upgrading the Existing Pavilion on the Dalwallinu Sportsground.

Plans, specifications and estimates of cost as required by section 609 of the Act, are available for inspection by ratepayers in the office of the Council during office hours for thirty-five days after publication of this notice.

Dated this 18th day of June, 1979.

D. E. STANLEY,
President.
E. J. JOHANSEN,
Shire Clerk,

LOCAL GOVERNMENT ACT, 1960-1978.

Shire of Gnowangerup.

Notice of Intention to Borrow,

Proposed Loan (No. 205) of \$21 000.

PURSUANT to section 610 of the Local Government Act, 1960-1978, the Gnowangerup Shire Council hereby gives notice of its intention to borrow money by sale of debentures on the following terms: twenty one thousand dollars for a period of 20 years at the ruling rate of interest repayable at the office of the Council, Gnowangerup by 40 equal half yearly instalments of principal and interest; and for the following purpose: Balance of cost of sewerage works, Jerramungup.

Plans, specifications and estimates of costs as required by section 609 of the Act are open for inspection at the Office of the Council during office hours for thirty-five days after the publication of this notice.

Being a State Government subsidised sewerage scheme the Public Works Department undertakes to be responsible for the operating loss of the scheme or 85% of the loan principal and interest payments whichever is the less.

Dated this 18th day of June, 1979.

J. F. O'MEEHAN, President.

R. J. SIMS, Shire Clerk.

LOCAL GOVERNMENT ACT, 1960-1978.

Shire of Gnowangerup.

Notice of Intention to Borrow. Proposed Loan (No. 206) of \$115 000.

PURSUANT to section 610 of the Local Government Act, 1960-1978, the Gnowangerup Shire Council hereby gives notice of its intention to borrow money by the sale of debentures on the following terms: One hundred and fifteen thousand dollars for a period of twenty years at the ruling rate of interest repayable at the office of the Council, Gnowangerup by forty equal half yearly instalments of principal and interest; and for the following purposes: Generating plant radiators and minor capital works for both the Bremer Bay and Jerramungup electricity undertakings and civil works, line vehicle and mains extension for the Jerramungup electricity undertakings.

Plans, specifications and estimates of costs as required by section 609 of the act are open for inspection at the offices of the State Energy Commission Perth during office hours for thirty-five days after the publication of this notice.

Interest and principal of the above loan will be paid by the State Energy Commission and therefore there will be no charge on ratepayers for the repayment of the loan.

Dated this 18th day of June, 1979.

J. F. O'MEEHAN,
President.
R. J. SIMS,
Shire Clerk.

LOCAL GOVERNMENT ACT, 1960-1978.

Shire of Mullewa.

Notice of Intention to Borrow. Proposed Loans (No. 68) of \$55 000; (No. 69) of \$43 000.

PURSUANT to section 609 and 610 of the Local Government Act, 1960-1978, the Council of the Municipality of the Shire of Mullewa hereby gives notice that it proposes to borrow moneys by the sale of debentures on the following terms and for the following purposes:

Loan No. 68—\$55 000 for a period of 20 years at a rate of interest not exceeding 10.4 per cent per annum repayable at the Bank of

New South Wales, Mullewa, by 40 instalments of principal and interest. Purpose: Construction of a caravan park.

Loan No. 69-\$43 000 for a period of 20 years at a rate of interest not exceeding 10.4 per cent per annum repayable at the office of the Perth Building Society, Perth, by 40 instalments of principal and interest. Purpose: Construction of dwelling, Elder Street, Mullewa. Loan No. 69 will be fully serviced by the Mullewa District Hospital Board and will not involve any increase in rates.

Plans and specifications together with estimates of cost for the above loans are open for inspection by ratepayers at the Shire Council Office during normal office hours for a period of thirty-five (35) days after publication of this notice.

Dated this 6th day of June, 1979.

D. J. BRENKLEY, President.

T. J. HARKEN, Shire Clerk.

LOCAL GOVERNMENT ACT, 1960-1978.

Shire of Murchison.

Notice of Intention to Borrow.

Proposed Loan (No. 6) of \$60 000.

PURSUANT to section 610 of the Local Government Act, 1960-1978, the Shire of Murchison hereby gives notice of its intention to borrow money by sale of debentures on the following terms and for the following purpose: \$60 000 for a period of 7 years, repayable by 14 equal half-yearly payments for the purpose of purchasing plant.

Estimates of costs as required by section 609 of the Local Government Act, 1960-1978, are available at the Office of the Council during business hours for a period of 35 days from the publication of this notice.

Dated this 14th day of June, 1979.

H. M. J. FOULKES-TAYLOR, President. N. EVANS, Shire Clerk.

LOCAL GOVERNMENT ACT, 1960-1978.

Shire of Northampton.

Notice of Intention to Borrow.

Proposed Loan (No. 94) of \$65 000.

Pursuant to section 610 of the Local Government Act, 1960-1978 the Northampton Shire Council hereby gives notice that it proposes to borrow money by the sale of a debenture on the following terms for the following purpose: Loan No. 94 of \$65 000 for a period of ten years repayable to the Motor Vehicle Insurance Trust, Perth, by twenty (20) equal half yearly instalments of principle and interest. Purpose: Extensions to the Kalbarri Electricity Supply.

Plans, specifications, estimates and statements as required by section 609 of the Local Government Act, 1960-1978 are open for inspection at the Council Office during normal office hours for thirty-five (35) days after publication of this

Dated this 11th day of June, 1979.

R. W. ALLEN, Shire President. H. J. FRASER, Shire Clerk. LOCAL GOVERNMENT ACT, 1960-1978.

Shire of Wyndham-East Kimberley.

Notice of Intention to Borrow.

Proposed Loan (No. 61) of \$100,000.

THE Notice under the above heading published in Government Gazette (No. 28) dated 18th May, 1979, on page 1334 is amended as follows:—

Line 10—Delete the word and figure "Twenty (20)" and insert "Ten (10)".

Line 12-Delete the figure "40" and insert figure "20".

> P. B. REID, President. M. G. DAVEY, Shire Clerk.

LOCAL GOVERNMENT ACT, 1960-1978.

Shire of Yalgoo.

Notice of Intention to Borrow.

Proposed Loan (No. 29) \$41 000.

PURSUANT to section 610 of the Local Government Act, 1960-1978, the Yalgoo Shire Council hereby gives notice that it proposes to borrow money by the sale of a debenture on the following terms and for the following purpose: \$41 000 for a period of 10 years repayable to the Motor Vehicle Insurance Trust, Perth, by twenty equal halfyearly instalments of principal and interest. Purpose: Generating plant, switchboard, mains extension, and minor capital works, at Yalgoo Power Station.

Plans, specifications, and estimate of costs as required by section 609 of the Act are available for inspection at the Office of the Council during normal office hours for a period of 35 days after the publication of this notice.

Note: The State Energy Commission of W.A. will meet all repayments of principal and interest. Dated this 13th day of June, 1979.

> W. C. BROAD, President. R. G. TONKIN, Shire Clerk.

LOCAL GOVERNMENT ACT, 1960-1978.

Municipal Election.

Department of Local Government, Perth, 12th June, 1979.

IT is hereby notified, for general information, in accordance with section 129 of the Local Government Act, 1960, that the following persons have been elected Members of the undermentioned Municipalities to fill the vacancies shown in the particulars hereunder:

e of Election; Member Elected; Surname; Christian Name; Ward; Occupation; How vacancy occurred: (a) Effluction of time; (b) Resignation; (c) Death; Name of Previous Member; Remarks.

Shire of Ravensthorpe.

26/5/79; Hall, Irene Elsie May; Ravensthorpe/Elverdton; Motel Proprietor; (a); Price, I. C.; —. 4/5/79; Campbell, William Ian; East; Farmer; (a); Campbell, W. I.; Unopposed.

Shire of Sandstone.

26/5/79; Michel, Eric Garry; —; Pastoralist; (a);

26/5/79; Beaton, Desmond Alexander; -; Pastoralist; (a); —; —.

26/5/79; Allen; Terrence Michael; —; Pastoralist; (a); Heath, L. A.; —.

Shire of Katanning.

1/6/79; Guidera, Peter Charles; Central; Retail Man.; (b); Collins, B. R.; Unopposed.

Shire of Wandering.

4/5/79; Pennington, Harry Lance; South; Farmer; (a); Pennington, H. L.; Unopposed.

4/5/79; Turton, Ian Bruce; N. East; Farmer; (a); Turton, I. B.; Unopposed.

Town of Kalgoorlie.

26/5/79; Grainger, Peter James; —; P.M.G. Technician; (a); Grainger, P. J.; —.

26/5/79; Shepherson, Cecil Bingham; —; Bus. Prop.; (a) Shepherson, C. B.; —.

26/5/79; Thomson, Barrie James; —; Bus. Man.; (a); Tandy, M. B.; —.

26/5/79; Herbert, William; —; Bus. Prop. (A); Herbert, W.; —.

Shire of Dowerin.

8/6/79; Place, Stanley William; Ucarty; Farmer; (a); Hagboom, W. R.; Unopposed.

R. C. PAUST, Secretary for Local Government.

LOCAL GOVERNMENT ACT, 1960-1978.

Town of Albany.

Sale of Land by Public Tender/Auction.

Department of Local Government, Perth, 13th June, 1979.

L.G. A.4.6C.

IT is hereby notified for public information that His Excellency the Governor has consented under the provisions of section 266 of the Local Government Act, 1960-1978, to the sale by the Albany Town Council of—

- (i) portion of each of Albany Suburban Lots 68 and 69 and being lot 26 on Plan 393 together with right of carriageway over portions coloured brown on the said plan, being the land in Certificate of Title Volume 62, Folio 193A;
- (ii) portion of Albany Suburban Lot 56 and being Lot 30 on Diagram 18754 being the land in Certificate of Title Volume 1283, Folio 57;
- (iii) portions of Albany Suburban Lot 115 and being Lots 18 and 19 on Plan 285 being the land in Certificate of Title Volume 827, Folio 125;
- (iv) portion of Plantagenet Location 356 and being Lots 20 and 21 of Section 2 on Plan 197 being the land in Certificate of Title Volume 16, Folio 114A, and portion of Plantagenet Location 356 and being Lot 22 of Section 2 on Plan 197 being the land in Certificate of Title Volume 1242, Folio 457;
 - (v) portion of Plantagenet Location 43 and being Lot 5 on Plan 9465, being the land in Certificate of Title Volume 1354, Folio 717,

by public tender or public auction, and directed that the Council may sell any lots remaining unsold, by private treaty within three months of the date of the auction or close of tender.

R. C. PAUST, Secretary for Local Government.

LOCAL GOVERNMENT ACT, 1960-1978.

City of Perth.

Sale of Land.

Department of Local Government, Perth, 13th June, 1979.

L.G. P.4.6.

IT is hereby notified for public information that His Excellency the Governor has consented under the provisions of section 266 of the Local Government Act, 1960-1978, to the sale by the Perth City Council of portion of Perth Town Lot V135 and being part of Lot 4 on Diagram 6706 and being

portion of the land comprised in Certificate of Title Volume 885, Folio 160 and directed that the Council may sell the land to the Belyea Family Trust, by private treaty.

R. C. PAUST, Secretary for Local Government.

LOCAL GOVERNMENT ACT, 1960-1978.

Town of Albany.

Sale of Land.

Department of Local Government, Perth, 13th June, 1979.

L.G. A.4.6 B.

IT is hereby notified for public information that His Excellency the Governor has consented under the provisions of section 266 of the Local Government Act, 1960-1978, to the sale by the Albany Town Council of part of Lot 2 of Albany Town Lot S 128 and being the area coloured brown on Diagram 11067, being portion of the land comprised in Certificate of Title Volume 1062, Folio 57, and directed that the Council may sell the land to Campion Properties Pty. Ltd. by private treaty.

R. C. PAUST, Secretary for Local Government.

LOCAL GOVERNMENT ACT, 1960-1978.

Town of Mosman Park.

Sale of Land.

Department of Local Government, Perth, 13th June, 1979.

L.G. MP.4.6.

IT is hereby notified for public information that His Excellency the Governor has consented under the provisions of section 266 of the Local Government Act, 1960-1978, to the sale by the Mosman Park Town Council of Part Lot 212, Lots 213 and 214, Part Lot 279 and Part Lot 176 as described on Diagram 54648 and being part of the land comprised in Certificates of Title Volume 1349, Folio 987 and Volume 1506 Folio 494, by public tender.

R. C. PAUST, Secretary for Local Government.

LOCAL GOVERNMENT ACT, 1960-1978.

Shire of Esperance.

Sale of Land.

Department of Local Government, Perth, 13th June, 1979.

L.G. ES.4.6A,

IT is hereby notified for public information that His Excellency the Governor has consented under the provisions of section 266 of the Local Government Act, 1960-1978, to the sale by the Esperance Shire Council of Lot 18 of Location 104 being the land contained in Certificate of Title Volume 1491, Folio 687 and directed that the Council may sell the land to G. and L. Calnon by private treaty.

R. C. PAUST, Secretary for Local Government,

LOCAL GOVERNMENT ACT, 1960-1978.

Shire of Kalamunda.

Sale of Land.

Department of Local Government, Perth, 13th June, 1979.

L.G. KM.4.6E.

IT is hereby notified for public information that His Excellency the Governor has consented under the provisions of section 266 of the Local Government Act, 1960-1978, to the sale by the Kalamunda Shire Council of:—

(i) portion of Canning Location 491 and being Lot 114 on Diagram 54426 being the portion of the land formerly comprised in Certificates of Title Volume 1138, Folio 207 and Volume 1349, Folio 073; and

(ii) Lots 71, 72, 74 and 77 Lilian Road, Maida Vale, being portion of Swan Location 2791 being part Lot 15 on Diagram 14646 and being part of the land contained in Certificate of Title Volume 1118, Folio 16,

by public auction or tender and direct that the Council may sell any lots remaining unsold by private treaty within six months of the date of the auction or close of tender.

R. C. PAUST, Secretary for Local Government.

LOCAL GOVERNMENT ACT, 1960-1978.

Shire of Mukinbudin.

Sale of Land.

Department of Local Government, Perth, 13th June, 1979.

L.G. MB.4.6B.

IT is hereby notified for public information that His Excellency the Governor has consented under the provisions of section 266 of the Local Government Act, 1960-1978, to the sale by the Mukinbudin Shire Council of Lot 22 on Plan 8651 being the land contained in Certificate of Title Volume 1351, Folio 506, by public tender or auction.

R. C. PAUST, Secretary for Local Government.

LOCAL GOVERNMENT ACT, 1960-1978.

Shire of Dalwallinu.

Loan.

Department of Local Government, Perth, 13th June, 1979.

L.G. DL.3.8.

IT is hereby notified for public information that His Excellency the Governor has approved of the erection of a transportable house on Dalwallinu Town Lots 363 and 364:—

- being declared a work and undertaking for which money may be borrowed under the provisions of Part XXVI of the Local Government Act, 1960-1978; and
- (ii) to be sold under contract of sale to T. Ridgway pursuant to section 514 of that Act by the Dalwallinu Shire Council.

R. C. PAUST, Secretary for Local Government.

LOCAL GOVERNMENT ACT, 1960-1978.

Shire of Esperance.

Loan.

Department of Local Government, Perth, 13th June, 1979.

L.G. ES.3.8.

IT is hereby notified for public information that His Excellency the Governor has approved of the construction of Stage 1 of the Cascades Recreation Hall being declared a work and undertaking for which money may be borrowed under the provisions of Part XXVI of the Local Government Act, 1960-1978, by the Esperance Shire Council.

R. C. PAUST, Secretary for Local Government.

LOCAL GOVERNMENT ACT, 1960-1978.

Shire of Gnowangerup.

Loan.

Department of Local Government, Perth, 13th June, 1979.

L.G. GN.3.8.

IT is hereby notified for public information that His Excellency the Governor has approved of minor capital works and the provision of generating plant and radiators for the Bremer Bay Electricity Trading Undertaking and minor capital works, civil works, mains extensions, provision of generating plant, radiators and the purchase of a line vehicle for the Jerramungup Electricity Trading Undertaking on behalf of the State Energy Commission being declared a work and undertaking for which money may be borrowed under the provisions of Part XXVI of the Local Government Act, 1960-1978 by the Gnowangerup Shire Council.

R. C. PAUST, Secretary for Local Government.

LOCAL GOVERNMENT ACT, 1960-1978.

Shire of Greenough.

Loan.

Department of Local Government, Perth, 13th June, 1979.

L.G. GR.3.8.

IT is hereby notified for public information that His Excellency the Governor has approved of the establishing of a travel stop at Greenough Hamlet being declared a work and undertaking for which money may be borrowed under the provisions of Part XXVI of the Local Government Act, 1960–1978, by the Greenough Shire Council.

R. C. PAUST, Secretary for Local Government.

LOCAL GOVERNMENT ACT, 1960-1978.

Shire of Harvey.

Loan.

Department of Local Government, Perth, 13th June, 1979.

L.G. Shire of Harvey.

IT is hereby notified for public information that His Excellency the Governor has approved of financial assistance to ratepayers for sewerage connections being declared a work and undertaking for which money may be borrowed under the provisions of Part XXVI of the Local Government Act, 1960-1978 by the Harvey Shire Council.

R. C. PAUST, Secretary for Local Government.

LOCAL GOVERNMENT ACT, 1960-1978.

Shire of Leonora.

Loan.

Department of Local Government, Perth, 13th June, 1979.

L.G. L.3.8.

IT is hereby notified for public information that His Excellency the Governor has approved of minor capital works, the construction of an ablution block and fencing, the provision of a fuel system and transformers, the upgrading of the distribution system and radiators, and the purchase of motor vehicles for the Leonora Electricity Trading Undertaking on behalf of the State Energy Commission being declared a work and undertaking for which money may be borrowed under the provisions of Part XXVI of the Local Government Act, 1960-1978, by the Leonora Shire Council.

R. C. PAUST, Secretary for Local Government.

Shire of Morawa.

Loan,

Department of Local Government, Perth, 13th June, 1979.

L.G. MO.3.8.

IT is hereby notified for public information that His Excellency the Governor has approved of—

- (1) the purchase of Dental Equipment; and
- (2) alterations to the Surgery on Lot 201 Caulfield Street, Morawa,

being declared a work and undertaking for which money may be borrowed under the provisions of Part XXVI of the Local Government Act, 1960-1978, by the Morawa Shire Council.

R. C. PAUST, Secretary for Local Government.

LOCAL GOVERNMENT ACT, 1960-1978.

Shire of Northampton.

Loan.

Department of Local Government, Perth, 13th June, 1979.

L.G. NR.3.8C.

IT is hereby notified for public information that His Excellency the Governor has approved of the improvements to the electricity supply in the Kalbarri townsite for the Kalbarri Electricity Undertaking on behalf of the State Energy Commission, being declared a work and undertaking for which money may be borrowed under the provisions of Part XXVI of the Local Government Act, 1960-1978, by the Northampton Shire Council.

R. C. PAUST, Secretary for Local Government.

LOCAL GOVERNMENT ACT, 1960-1978.

City of Gosnells.

Transfer of Land.

Department of Local Government, Perth, 13th June, 1979.

L.G. GS.4.6A.

IT is hereby notified for public information that His Excellency the Governor has consented under the provisions of section 266 of the Local Government Act, 1960-1978, to the transfer by the Gosnells City Council of portion of Canning Locations 9 and 243 and being Lot 15 on Diagram 55517 and being formerly part of the land comprised in Certificates of Title Volume 12, Folio 106A, Volume 12, Folio 107A and Volume 242, Folio 34A, to the Main Roads Department.

R. C. PAUST, Secretary for Local Government.

LOCAL GOVERNMENT ACT, 1960-1978.

Shire of Busselton.

Transfer of Land.

Department of Local Government, Perth, 13th June, 1979.

L.G. BN.4.6.

IT is hereby notified for public information that His Excellency the Governor has consented under the provisions of section 266 of the Local Government Act, 1960-1978, to the transfer by the Busselton Shire Council of part of Sussex Location 5 and being Lots 41 and 42 on Plan 12594 and being the land contained in Certificates of Title Volume 1519, Folios 895 and 896, to W. M. and V. M. Lyle.

R. C. PAUST, Secretary for Local Government.

LOCAL GOVERNMENT ACT, 1960-1978.

Shire of Wanneroo.

Transfer of Land.

Department of Local Government, Perth, 13th June, 1979.

L.G. WN.4.6A.

IT is hereby notified for public information that His Excellency the Governor has consented under the provisions of section 266 of the Local Government Act, 1960-1978, to the transfer by the Wanneroo Shire Council of the land described as being portion of Swan Location 2579 and being Lot 18 on Diagram 56321 being part of the land comprised in Certificate of Title Volume 1325, Folio 462, to the Crown.

R. C. PAUST, Secretary for Local Government.

LOCAL GOVERNMENT ACT, 1960-1978.

Town of Armadale.

Sale By Private Treaty.

Department of Local Government, Perth, 13th June, 1979.

L.G. AK-4-6A.

IT is hereby notified for public information that His Excellency the Governor has consented under the provisions of section 266 of the Local Government Act, 1960-1978, to the sale by the Armadale Town Council of portion of Canning Location 32 and being lot 64 on Diagram 46554 and being the whole of the land contained in Certificate of Title Volume 1431, Folio 237, and directed that the Council may sell the land to Mr. and Mrs. W. Buckley by private treaty.

R. C. PAUST, Secretary for Local Government,

LOCAL GOVERNMENT ACT, 1960-1978.

Shire of Harvey.

Sale of Land by Private Treaty.

Department of Local Government, Perth, 13th June, 1979.

L.G. H.4.6.

IT is hereby notified for public information that His Excellency the Governor has consented under the provisions of section 266 of the Local Government Act, 1960-1978, to the sale by the Harvey Shire Council of portion of Wellington Location 50A being part of Lot 36 contained in Certificate of Title Volume 625, Folio 55A and directed that the Council may sell the land to Dr. P. J. Topham by private treaty.

R. C. PAUST, Secretary for Local Government.

LOCAL GOVERNMENT ACT, 1960-1978.

Town of Kwinana.

Lease of Reserve Land by Private Treaty.

Department of Local Government,
Perth, 13th June, 1979.

L.G. KW.4.4.

IT is hereby notified for public information that His Excellency the Governor has directed under the provisions of section 267 (3) of the Local Government Act, 1960-1978, that the Kwinana Town Council may lease Reserve 25309 to the Kwinana Golf Club Incorporated until September 30, 1989 without calling public tender.

R. C. PAUST, Secretary for Local Government.

City of Canning. Overdrafts.

Department of Local Government, Perth, 13th June, 1979.

L.G. CI.3.9.

IT is hereby notified for public information that His Excellency the Governor has approved under the provisions of section 600 of the Local Government Act, 1960-1978, of the Canning City Council obtaining additional advances from a bank by means of special overdrafts for works associated with its Town Planning Scheme No. 24 being:—

Apsley/Collins Co-ordinated Development Project—\$200 000.

Willetton Guided Development Scheme— \$450 000.

> R. C. PAUST, Secretary for Local Government.

LOCAL GOVERNMENT ACT, 1960-1978.

City of Stirling.

The Municipality of the City of Stirling.

By-laws relating to Officers and Employees—Appointment and Dismissal.

IN pursuance of the powers conferred upon it the council of the abovementioned Municipality hereby records having resolved on the 1st day of August, 1978 to make and submit for confirmation by the Governor the following By-law:—

The By-laws of the City of Stirling published in the Government Gazette of the 12th May, 1971 are hereby amended in the following manner:—

By-law 169 is revoked and the following new By-law inserted in lieu thereof—

Subject to the Act the appointment and dismissal of the following officers shall be by the Council—

- (a) The Town Clerk.
- (b) Director of Administrative Services and Assistant Town Clerk.
- (c) The Director of City Planning and City Planner.
- (d) The Director of Technical Services and City Engineer.
- (e) The Director of Finance and City Treasurer.
- (f) Director of Community Services.
- (g) The Superintendent of Parks.
- (h) The Chief Health Surveyor (subject also to the requirements of the Health Act.).
- (i) The Building Surveyor.
- (j) The Principal Librarian.
- (k) The Executive Secretary to the Mayor.
- (1) All other Officers and employees whom the Act requires be appointed and dismissed by the Council.

Dated the 20th day of December, 1978.

The Common Seal of City of Stirling was hereunto affixed by authority of a resolution of the Council in the presence of:—

[L.S.]

A. S. LUKETINA,

Mayor.

M. SARGANT, Town Clerk.

Recommended:-

JUNE, CRAIG, Minister for Local Government.

Approved by His Excellency the Governor in Executive Council the 13th day of June, 1979.

R. D. DAVIES, Clerk of the Council.

LOCAL GOVERNMENT ACT, 1960-1978.

The Municipality of The Town of Bassendean.

By-laws relating to Zoning.

IN pursuance of the powers conferred upon it by the abovementioned Act and of all other powers enabling it the Council of the abovementioned Municipality hereby records having resolved on the 25th day of September, 1978 to make and submit for confirmation by the Governor the following By-laws.

The By-laws published in the Government Gazette of the 12th November, 1954 and amended from time to time are hereby further amended as follows.

The Second Schedule is amended by adding at the end of the paragraph commencing "Troy Street" and ending "both inclusive" the following:-

"and with the exception also of lots 1050-1056 (both inclusive) on

Plan 3452 facing Broadway."

The Seventh Schedule is amended by adding the following item:—
"Lots 1050-1056 (both inclusive) on Plan 3452 facing Broadway."

Dated the 5th day of October, 1978. The Common Seal of Town of Bassendean was

hereunto affixed by authority of a resolution of the Council in the presence

[L.S.]

J. G. PATERSON,

Mayor.

C. McCREED, Town Clerk.

Recommended-

JUNE CRAIG. Minister for Local Government.

Approved by His Excellency the Governor in Executive Council the 13th day of June, 1979.

R. D. DAVIES Clerk of the Council.

DOG ACT, 1976-1977.

Town of Canning.

IN pursuance of the powers conferred upon it under section 51 of the Dog Act, 1976, and in exercise of all other powers thereto enabling it, the Council of the abovementioned Municipality hereby records having resolved on the 28th August, 1978, to make and submit for Confirmation by the Governor the following by-laws:

The By-laws of the Town of Canning published in the Government Gazette on the 10th day of February, 1956, as amended by notices published in the Government Gazette on the 16th day of December, 1971, and on the 28th day of February, 1975, be amended as follows:-

- (a) Delete the existing Schedule
- (b) Insert the following:

The Schedule.

	ф
For the release of an impounded or seized dog	15.00
For the sustenance and maintenance of a dog in a	
pound—per day	4.00
For the destruction of a dog	12.00
For the collection of a dog for destruction	10,00
For the release of an impounded dog at any time other	
than that determined by Council (additional	
attendance and opening fee)	20.00

Dated the 28th day of August, 1978. The Common Seal of Town of Canning was hereunto affixed by authority of a resolution of the Council in the presence of:

[L.S.]

E. CLARK,

Mayor.

N. I. DAWKINS

Town Clerk.

Recommended-

JUNE CRAIG, Minister for Local Government.

Approved by His Excellency the Governor in Executive Council this 13th day of June, 1979.

> R. D. DAVIES Clerk of the Council.

The Municipality of the Shire of Beverley.

By-Laws Relating to the Management, Use and Letting of Beverley Town Hall and Buildings.

IN pursuance of the powers conferred upon it by the abovementioned Act and of all other powers enabling it, the Council of the abovementioned Municipality hereby records having resolved on the 27th day of July, 1978, to make and submit for confirmation by the Governor the following by-laws:—

The by-laws of the Shire of Beverley published in the Government Gazette of the 9th February, 1970 and subsequent amendment published in the Government Gazette of the 31st October, 1975, are amended by deleting the charges shown in Schedule No. 1—Beverley Hall and inserting the following:—

SCHEDULE OF CHARGES

Schedule No. 1-Beverley Hall

			Main Hall	Lesser Hall	Kitchen	Stage	Lounge
			\$	\$	\$	\$	\$
Dances, Socials			18.00	12.00	6.00	••••	3.00
Cabarets, Balls:			45.00	12.00	6.00		3.00
Concerts:							
Day			9.00	6.00	6.00	3.00	3.00
Night	••••		18.00	6.00	6.00	3.00	3.00
Bazaars, Fetes, plays etc.:	Art	Dis-					
Day	• • • •		12.00	6.00	6.00	••••	3.00
Night	• • • •	••••	18.00	9.00	6.00		3.00
Rehearsals, Deco	orating	g etc. :					
Day	••••	••••	3.00	3.00	6.00	3.00	3.00
Night	••••		6.00	3.00	6.00	3.00	3.00
Meetings:			6.00	6.00	6.00		2 00
Day Night			12.00	9.00	6.00 6.00	••••	3.00 3.00
Religious Servic			12.00	9.00	0.00	****	3.00
Day			6.00	6.00	6.00		3.00
Night			12.00	9.00	6.00	••••	3.00
Private Parties.							
etc.:							
Day			18.00	9.00	6.00		3.00
Night			24.00	15.00	6.00		3.00
Horticultural So							
preceding nig	t to	pre-	24.00	40.00			
pare:		••••	24.00	12.00	6.00	••••	3.00
Travelling Comp	panies		15.00	10.00	6.00		2.00
Day	••••	••••	15.00 30.00	12.00 18.00	6.00 6.00		3.00 3.00
Night		• • • • •		19.00	0.00	••••	3.00
Sporting Activit		••••	6.00		••••	••••	••••
Garden Lawn a	rea:	••••		3.00	••••	••••	

Dated this 27th day of July, 1978.

The Common Seal of the Municipality of the Shire of Beverley was hereto affixed this 10th November, 1978 in the presence of:—

G.	L.	KILPATRICK,
		President.

[L.S.]

D. J. CUNNINGHAM, Shire Clerk.

Recommended:-

JUNE CRAIG, Minister for Local Government.

Approved by His Excellency the Governor in Executive Council this 13th day of June, 1979.

R. D. DAVIES, Clerk of the Council.

The Municipality of the Shire of Chittering.

By-laws relating to Depositing and Removal of Refuse, Rubbish, Litter, Old Vehicles and Disused Materials.

IN pursuance of the powers conferred upon it by the abovementioned Act and all other powers enabling it, the Council of the abovementioned Municipality hereby records having resolved on the 12th April, 1979, to make and submit for confirmation by the Governor the following by-laws:—

1. In these by-laws:—

"Council" means the Chittering Shire Council.

"District" means the District of Chittering,

"Old Vehicle" means an old or disused motor vehicle or any old machinery whether part of a motor vehicle or not.

2. If there is-

- (a) on any vacant land within the district any trees, scrub, undergrowth or rubbish, or
- (b) on any land within this district any refuse, rubbish/litter, old vehicles, disused material whether of the same kind, or a different kind from that here specified which in the opinion of the Council is likely to affect adversely the value of the adjoining property or the health, comfort or convenience of the inhabitants thereof.

The Council may cause a notice under the hand of the Shire Clerk, to be served on the owner or occupier of such land requiring him within the time specified in such notice to clear the land of such trees, scrub, undergrowth or remove such refuse, rubbish/litter, old vehicles or disused material from such land,

- 3. Every owner or occupier of land upon whom a notice is served under by-law 2 of these by-laws, shall comply with such notice within the time specified and any owner or occupier of land who fails to comply with the terms of the notice so served shall be guilty of an offence.
- 4. Where the owner or occupier does not clear the land of such trees, scrub, undergrowth or remove such refuse, rubbish, litter, old vehicles, or disused material as required by a notice given by the Council, the Council is authorised without payment of any compensation in respect thereof to remove it and dispose of it at the expense of and recover in a Court of competent jurisdiction, the amount of the expense from the owner or occupier to whom the notice was given.
- Any person who shall commit a breach of any of these by-laws shall be liable to—
 - (a) a maximum penalty of one hundred dollars (\$100); and
 - (b) a maximum daily penalty during the breach of ten dollars (\$10) per day.
- 6. The By-laws relating to Depositing and Removal of Refuse, Rubbish, Litter, Old Vehicles and Disused Materials and published in the Government Gazette of the 28th July, 1978, are hereby revoked.

Dated this 15th day of May, 1979.

The Common Seal of the Shire of Chittering was hereunto affixed in the presence of:—

[L.S.]

E. W. SCHMIDT.

President.

R. W. HERBERT,

Shire Clerk.

Recommended-

JUNE CRAIG, Minister for Local Government.

Approved by His Excellency the Governor in Executive Council this 13th day of June, 1979.

R. D. DAVIES, Clerk of the Council.

The Municipality of the Shire of Moora.

General By-laws—Park Lands, Reserves, Recreation Grounds.

IN pursuance of the powers conferred upon it by the abovementioned Act and of all other powers enabling it, the Council of the abovementioned Municipality hereby records having resolved on 9th August, 1978, to make and submit for confirmation by the Governor the following By-Laws:—

The General By-Laws of the Shire of Moora, published in the Government Gazette, 1st December, 1933, pages 1851 to 1859 (both inclusive) and subsequently amended from time to time are hereby further amended as follows:—By-law 68a is amended by—

- Including in the body of the By-Law after the words "Moora Greater Sports Ground" in line one the following—
 - ", Recreation Reserve 3775 (Roberts Street, Moora), Recreation Reserve 16261 (Watheroo), Miling Recreation Ground (being part of Lot M1643), and Bindi Bindi Recreation Ground (being part of Melb. Location 932)."
- 2. Deleting the schedule of charges contained in By-Law 68a as published in the *Government Gazette* of 10th December, 1976 substituting the following schedule in lieu thereof:—

Schedule of Charges.

	\$
Australian Rules Football—	-
A and B Grade Matches—per match	13.50
	27.00
Cricket—per day	6.00
Ladies Hockey Club (Moora)—per annum	18.00
Ladies Softball Association (Moora)—per annum	18.00
Mens Hockey Club (Moora)—per annum	18.00
Ladies Basketball Association—per annum	36.00
Central Midlands Agricultural Society—per annum	45.00
Athletics Sports Meeting (Athletics only)—per day	9.00
Sports Meeting with Equestrian Events—per day	27.00
Gymkhanas—per day	27.00
Displays of Agricultural Equipment and Implements by indi-	
vidual firms having sole use of the ground per day	27.00
Sheep Sales of Stud Sheep—per day	27.00
Circuses and Rodeos (on site selected by Council) per day	54.00
Deposit to be lodged in addition to charge for use of the oval	
by all hirers (refundable)	50.00
Recreation Reserve No. 3775 (Roberts Street, Moora) Moora	
Ladies Netball Club—per annum	18.00
Recreation Reserve No. 16261, Watheroo Lot 43—	
Australian Rules Football—A and B Grade Matches—per	
match	
Cricket per day	3.00
Miling Recreation Ground comprising part of Lot M1643—	
Australian Rules Football—A and B Grade matches—per	
match	13.50
Cricket per day	3.00
Bindi Bindi Recreation Ground comprising portion of	
Melbourne Loc. 932—	
Australian Rules Football—per match	6.00
Cricket per day	3.00
Charge for each separate use of Sports Pavilions	4.50

Dated this 16th day of January, 1979.

The Common Seal of the Municipality of the Shire of Moora was affixed hereto in the presence of—

[L.S.]

C. R. H. REID, Deputy President.

J. N. WARNE, Shire Clerk.

Recommended:-

JUNE CRAIG, Minister for Local Government.

Approved by His Excellency the Governor in Executive Council the 13th day of June, 1979.

R. D. DAVIES, Clerk of the Council. CEMETERIES ACT, 1897-1978. Chowerup Cemetery Board. Department of Local Government, Perth, 13th June, 1979.

IT is hereby notified for public information that His Excellency the Governor, acting pursuant to the provisions of the Cemeteries Act, 1897-1978, has:

(1) been pleased to appoint:

Frederick Laurence Tuckett. John David William Spencer, Ronald James Mead, Winnifred Muriel DeLandgrafft. William Mead. Christopher Llewelyn Evans,

as Trustees of the Chowerup Public Cemetery, and,

(2) cancelled all previous appointments.

R. C. PAUST, Secretary for Local Government,

STATE ENERGY COMMISSION ACT, 1945-1978.

State Energy Commission of Western Australia, Perth, 26th April, 1979.

SUBJECT to the approval of His Excellency the Governor in Executive Council the State Energy Commission of Western Australia, acting pursuant to the provisions of section 43 of the State Energy Commission Act, 1945-1978, hereby makes the by-laws set out in the Schedule hereunder, and which by-laws shall take effect and have the force of law commencing on the first day of July, 1979.

> W. C. HERON, Secretary.

Schedule.

BY-LAWS.

Principal By-laws.

1. In these By-laws the State Energy Commission (Electricity and Gas Charges) By-laws, 1978, published in the Government Gazette on the 23rd day of June, 1978 are referred to as the principal By-laws.

All Schedules substituted.

The First, Second, Third, Fourth, Fifth, Sixth and Seventh Schedules of the principal By-laws are revoked and the following Schedules substituted.

First Schedule.

CHARGES FOR ELECTRICITY SUPPLIED FROM INTERCONNECTED SYSTEM.

- 1. INDUSTRIAL, COMMERCIAL AND GENERAL TARIFFS.
 - (i) Low/Medium Voltage Tariff-

Denoted as Table E1 on the published tariff Schedule No. 1 Available for low/medium voltage supply (250/440 volts).

A fixed charge at the rate of:

\$3.10 per month or part thereof:

Plus all metered consumption at the rate of:

6.83 cents per unit for the First 1000 units per month.

6.62 cents per unit for the Next 4 000 units per month.

5.37 cents per unit for the Next 45 000 units per month.

4.63 cents per unit for the Next 450 000 units per month. 4.18 cents per unit for All Over 500 000 units per month.

(ii) High Voltage Tariff-

Denoted as Table E2 on the published tariff Schedule No. 1 Available for consumers supplied at 6.6 kV and above.

A fixed charge at the rate of:

\$3.10 per month or part thereof.

Plus all metered consumption at the rate of:

6.83 cents per unit for the First 1000 units per month.

6.62 cents per unit for the Next 4 000 units per month.

5.27 cents per unit for the Next 45 000 units per month.

4.53 cents per unit for the Next 450 000 units per month.

3.93 cents per unit for the Next 3.93 cents per unit for the Next 500 000 units per month. 3.31 cents per unit for All Over 1 000 000 units per month.

(iii) Low/Medium Voltage Time Based Demand and Energy Tariff (Optional) --

Denoted as Table TBDE1 on the published tariff Schedule No. 1 The tariff consists of a Fixed Charge and Demand and Energy Charges dependent on the time of day, subject to certain conditions.

For the purpose of this tariff, "On Peak" hours are defined as the period between 8.00 a.m. and 10.00 p.m., Monday to Friday. "Off Peak" hours applies to the remainder of the weekly period. Tariff.

Fixed Charge \$1 107 per month.

Schedule—continued

Demand Charge \$7.40 per kW per month, based on the "On Peak" Half-Hourly Maximum Demand or on 30% of the "Off Peak" Half-Hourly Maximum Demand, whichever is the greater. Energy Charge-

- (i) "On Peak" Energy Charge 2.34 cents per unit.
- (ii) "Off Peak" Energy Charge 1.56 cents per unit.

CONDITIONS.

Minimum Period of Contract.

Customer to agree to take the tariff for a minimum period of twelve months and not to discontinue without giving six months' notice in writing to the Commission.

Power factor is to be 80% or better at the time of maximum kVA demand. The Commission reserves the right to levy a charge of \$4.22 per kVAR for the kVAR necessary to improve the power factor to 80% lagging in any month during which the power factor at the time of maximum demand is less than 80%. Variation of "On Peak" Hours.

The start and finish time for the on peak period may be varied at the Commission's discretion subject to application and consideration with respect to the Commission's system operating conditions.

(iv) High Voltage Time Based Demand and Energy Tariff (Optional).

Denoted as Table TBDE2 on the published tariff Schedule No. 1 The tariff consists of a Fixed Charge and Demand and Energy Charges dependent on the time of day, subject to certain conditions.

For the purpose of this tariff, "On Peak" hours are defined as the period between 8.00 a.m. and 10.00 p.m., Monday to Friday. "Off Peak" hours applies to the remainder of the weekly period. Tariff.

Fixed Charge \$1 107 per month.

Demand Charge \$6.70 per kW per month, based on the "On Peak" Half-Hourly Maximum Demand or on 30% of the "Off Peak" Half-Hourly Maximum Demand, whichever is the greater. Energy Charge.

- (i) "On Peak" Energy Charge 2.34 cents per unit.
- (ii) "Off Peak" Energy Charge 1.56 cents per unit.

CONDITIONS.

Minimum Period of Contract.

Consumer to agree to take the tariff for a minimum period of twelve months and not to discontinue without giving six months' notice in writing to the Commission.

Ownership of High Voltage Equipment.

This tariff applies to customers who own all equipment except tariff metering equipment on the load side of the customer's high voltage terminals.

Power Factor.

Power factor is to be 80% or better at the time of maximum kVA demand. The Commission reserves the right to levy a charge of \$4.22 per kVAR for the kVAR necessary to improve the power factor to 80% lagging in any month during which the power factor at the time of maximum demand is less than 80%.

Variation of "On Peak" Hours.

The start and finish time for the on peak period may be varied at the Commission's discretion subject to application and consideration with respect to the Commission's system operating conditions.

- (v) Standby Tariff for Customers on the Low/Medium Voltage Tariff Table E1 and the Low/Medium Voltage Time Based Demand and Energy Tariff-
 - (i) In the case of Table E1 Tariff

Standby Charge-73 cents per kW per month.

Based on the difference between-

Total Half-Hourly Maximum Demand and Normal Half-Hourly Maximum Demand

Plus energy billed at the appropriate tariff.

(ii) In the case of Table TBDE1 Tariff

Standby Charge—73 cents per kW per month.

Based on the difference between—

Total Half-Hourly Maximum Demand and Normal Half-Hourly Maximum Demand

or Total Half-Hourly Maximum Demand and Registered Half-Hourly Maximum Demand whichever is the less

Plus energy billed at the appropriate tariff.

CONDITIONS

(1) The customer to pay for the cost of all additional mains and equipment necessary to provide the standby service.

Schedule-continued

- (2) The standby service agreement will be subject to a minimum period of twelve months. Thereafter the customer will be required to give six months' notice in writing to the Commission of Intention to terminate the agreement.
- (3) The "Normal Half-Hourly Maximum Demand" will be assessed by the Commission and will be based on loading normally supplied from the Commission's supply.

Notwithstanding the Commission's asssessment, in any one month the "Normal Half-Hourly Maximum Demand" shall be taken to be not less than:

kWh registered for the month

24 x (No. of days in month) x 0.4

- (4) The "Total Half-Hourly Maximum Demand" will be assessed by the Commission as the expected Half-Hourly Maximum Demand on the Commission's system without the customer's generation equipment in operation.
- (5) The difference between "Total Half-Hourly Maximum Demand" and "Normal Half-Hourly Maximum Demand" will not exceed:
 - (i) the capacity of the customer's generation equipment, or
 - (ii) the expected maximum loading of such generation equipment, as assessed by the Commission.
- (vi) Standby Tariff For Customers on the High Voltage Tariff Table E2 and the High Voltage Time Based Demand and Energy Tariff—
 - (i) In the case of Table E2 Tariff-

Standby Charge—66 cents per kW per month.

Based on the difference between-

Total Half-Hourly Maximum Demand and Normal Half-Hourly Maximum Demand.

Plus energy billed at the appropriate tariff.

(ii) In the case of Table TBDE2 Tariff-

Standby Charge—66 cents per kW per month.

Based on the difference between—

Total Half-Hourly Maximum Demand and Normal Half-Hourly Maximum Demand or

Total Half-Hourly Maximum Demand and Registered Half-Hourly Maximum Demand whichever is the less Plus energy billed at the appropriate tariff.

CONDITIONS

- (1) The customer to pay for the cost of all additional mains and equipment necessary to provide the standby service.
- (2) The standby service agreement will be subject to a minimum period of twelve months. Thereafter the customer will be required to give six months' notice in writing to the Commission of intention to terminate the agreement.
- (3) The "Normal Half-Hourly Maximum Demand" will be assessed by the Commission and will be based on loading normally supplied from the Commission's supply.

Notwithstanding the Commission's assessment, in any one month the "Normal Half-Hourly Maximum Demand" shall be taken to be not less than:

kWh registered for the month

24 x (No. of days in month) x 0.4

- (4) The "Total Half-Hourly Maximum Demand" will be assessed by the Commission as the expected Half-Hourly Maximum Demand on the Commission's system without the customer's generation equipment in operation.
- (5) The difference between "Total Half-Hourly Maximum Demand" and "Normal Half-Hourly Maximum Demand" will not exceed:
 - (i) the capacity of the customer's generation equipment
 - (ii) the expected maximum loading of such generation equipment, as assessed by the Commission.

2. DOMESTIC TARIFF.

(i) Denoted as Table D on the published tariff Schedule No. 1.

A fixed charge at the rate of:

\$2.60 per month or part thereof

Plus all metered consumption at the rate of: 4.60 cents per unit

For multiple unit domestic buildings supplied through one metered supply point the fixed charge is at the rate of:

\$2.60 per month or part thereof for the first domestic unit and \$2.10 per month or part thereof for each additional domestic unit.

${\tt Schedule--} continued$

(ii) Domestic Off Peak Water Heating Tariff-

Denoted as Table J on the published tariff Schedule No. 1.

This optional tariff is available for domestic water heating between the hours of 11.00 p.m. and 6.00 a.m. for installations approved by the Commission.

A fixed charge at the rate of:

\$1.34 per month or part thereof

Plus all metered consumption at the rate of:

2.43 cents per unit

For multiple unit domestic buildings supplied through one metered supply point the fixed charge is at the rate of:

\$1.34 per month or part thereof for each domestic unit supplied.

3. INDUSTRIAL, COMMERCIAL AND GENERAL WITH DOMESTIC TARIFF

Denoted as Table F on the published tariff Schedule No. 1. Available for premises where the circuit wiring is not separate and the electricity is used partly for industrial, commercial, business or general purposes and partly for domestic purposes.

A fixed charge at the rate of:

\$2.60 per month or part thereof

Plus all metered consumption at the rate of:

4.60 cents per unit for the First 250 units per month.

6.83 cents per unit for the Next 750 units per month.

6.62 cents per unit for the Next 4000 units per month.

5.37 cents per unit for the Next 45 000 units per month.

4.63 cents per unit for the Next 450 000 units per month.

4.18 cents per unit for All Over 500 000 units per month.

4. OBSOLESCENT TARIFFS.

(Not applicable to consumers not presently charged on the same basis.)

(i) Large Industry Demand and Energy Tariff-

Not available for new contracts.

Demand Charge-\$66.50 per kW per year.

Energy Charge-1.74 cents per unit.

Alternative sets of conditions are available for this tariff, one of which must be selected prior to the use of the tariff. Transfer from one set of conditions to the other may not be made after final selection.

CONDITIONS.

Alternative 1.

Maximum Demand to be at least 5 MW with a minimum annual demand charge of \$332 500.

Annual load factor to be at least 70%.

Power Factor to be at least 0.8.

Power to be supplied and metered at 132 kV (or 66 kV).

Customer to install a suitable $132\,\mathrm{kV}$ (or $66\,\mathrm{kV}$) sub-station on his premises at his cost.

Customer to pay the Commission the cost of the necessary $132\,kV$ (or $66\,kV$) transmission lines from the nearest bulk supply point to the sub-station on his premises.

Alternative 2.

Maximum Demand to be at least $5\,MW$ with a minimum annual demand charge of \$332 500.

Annual load factor to be at least 70%.

Power factor to be at least 0.8.

Power to be supplied and metered at the standard voltage for high voltage distribution in the area.

Customer to pay a fixed charge of \$7177 per year in addition to the demand and energy charges.

Customer to pay the following non-refundable capital charges:

- (a) For the 132 kV (or 66 kV) and high voltage distribution lines as follows:
 - (i) If the distance from point of bulk supply to the sub-station is more than the distance from the point of bulk supply to the industry, customer is to pay the cost of 132 kV (or 66 kV) line to industry plus high voltage distribution line from sub-station to industry.
 - (ii) If the distance from point of bulk supply to the sub-station is less than the distance from the point of bulk supply to the industry, customer is to pay the cost of the 132 kV (or 66 kV) line to sub-station plus high voltage distribution line from sub-station to industry.

Schedule-continued

(b) For the cost of the proportion of the sub-station used to supply the customer at the rate of:

\$43.00 per kW for the first 8 000 kW.

\$8.00 per kW thereafter

Note: The sub-station may be on the customer's premises or elsewhere.

The capital charges are payable in advance and the payment for the sub-station is to be made in increments of not less than 500 kW if the metered demand exceeds the demand previously paid for.

The customer is to provide space on his premises for the sub-station if required by the Commission. The sub-station may be used by the Commission to supply other customers.

(ii) Lighting-

Denoted as Table A on published tariff Schedule No. 1. Previously available for domestic and commercial lighting.

All metered consumption at the rate of:

12.42 cents per unit for the First 100 units per month. 10.39 cents per unit for the Next 500 units per month. 9.71 cents per unit for the Next 4400 units per month.

7.59 cents per unit for All Over 5 000 units per month.

(iii) Power-

Denoted as Table B on published tariff Schedule No. 1. Previously available for commercial use only.

All metered consumption at the rate of:

7.27 cents per unit for the First 400 units per month.

6.45 cents per unit for the Next 4600 units per month.

5.44 cents per unit for the Next 45 000 units per month.

4.63 cents per unit for All Over 50 000 units per month.

Denoted as Table C on published tariff Schedule No. 1.

Previously available for domestic use only.

All metered consumption at the rate of:

5.10 cents per unit

(v) Minimum Charge-

A minimum charge at the rate of \$1.50 per month is applicable to items 4 (ii), (iii), (iv).

Second Schedule.

CHARGES FOR ELECTRICITY SUPPLIED FROM COUNTRY SYSTEMS.

(i) INDUSTRIAL, COMMERCIAL AND GENERAL TARIFF—LOW/ VOLTAGE.

Denoted as Table A1 on published tariff Schedule No. 2.

A fixed charge at the rate of:

\$3.10 per month or part thereof

Plus all metered consumption at the rate of:

6.83 cents per unit for the First 1000 units per month.

6.62 cents per unit for the Next 4 000 units per month.

5.37 cents per unit for the Next 45 000 units per month. 4.63 cents per unit for All Over 50 000 units per month.

(ii) INDUSTRIAL, COMMERCIAL AND GENERAL TARIFF—HIGH VOLTAGE.

Denoted as Table A2 on published tariff Schedule No. 2.

A fixed charge at the rate of:

\$3.10 per month or part thereof

Plus all metered consumption at the rate of:

6.83 cents per unit for the First 1 000 units per month. 6.62 cents per unit for the Next 4 000 units per month.

5.27 cents per unit for the Next 45 000 units per month.

4.53 cents per unit for All Over 50 000 units per month.

2. DOMESTIC TARIFF

Denoted as Table B on published tariff Schedule No. 2.

A fixed charge at the rate of:

\$2.60 per month or part thereof

Plus all metered consumption at the rate of:

4.60 cents per unit.

For multiple unit domestic buildings supplied through one metered supply point the fixed charge is at the rate of:

\$2.60 per month or part thereof for the first domestic unit and

\$2.10 per month or part thereof for each additional domestic unit.

Schedule—continued

3. INDUSTRIAL, COMMERCIAL AND GENERAL WITH DOMESTIC TARIFF.

Denoted as Table C on published tariff Schedule No. 2.

Available for premises where the circuit wiring is not separate and the electricity is used partly for industrial, commercial, business or general purposes and partly for domestic purposes.

A fixed charge at the rate of:

\$2.60 per month or part thereof

Plus all metered consumption at the rate of:

- 4.60 cents per unit for the First 250 units per month.
 6.83 cents per unit for the Next 750 units per month.
 6.62 cents per unit for the Next 4 000 units per month.
 5.37 cents per unit for the Next 45 000 units per month.

- 4.63 cents per unit for All Over 50 000 units per month.

Third Schedule. STREET LIGHTING.

Tariffs for Existing Services. Wattage Groups—Fitting Types—Switching Hours.

Item		Lamp Details	Fitting and Pole Type	1.15 a.m. Switch-off	Dawn Switch-off	Midnight Switch-off (Obsoles-
	Wat- tage	Туре		Per Year \$	Per Year \$	cent) Per Year \$
1 2 3	50 80 125	Mercury Vapour Mercury Vapour Mercury Vapour	Any Any Any	20·16 31·80 39·48	23·28 37·92 48·60	18·84 29·16 35·76
4	140	Sodium	Crosswalk, Any Pole	39 · 48	48 · 60	••••
5	250	Mercury Vapour	Open Fitting, Any Pole	53 · 16	68 · 28	46.92
6	400	Mercury Vapour	Open Fitting, Any Pole	76.92	91 • 92	70.68
7	250	100% Customer Cost M.V. Type W	Luminaire, Any Pole	47 · 04	62 · 16	
8	250	50% S.E.C. Cost M.V. Type W	Luminaire, Wood Poles	55.92	70.92	••••
9	250	100% S.E.C. Cost M.V. Type W	Luminaire Wood Poles	64.80	79 • 92	••••
10	400	100% Customer Cost M.V. Type W	Luminaire, Any Pole	67 · 56	82.56	
11	400	50% S.E.C. Cost M.V. Type W	Luminaire, Wood Poles	76.92	91 · 92	••••
12	400	100% S.E.C. Cost M.V. Type W	Luminaire, Wood Poles	86.40	101.52	•••
13	per kilo- watt	Auxiliary Lighting in Public Places	Service by Negotiation	201.24	238.44	

Tariffs for Obsolescent Services. Wattage Groups—Fitting Types—Switching Hours.

Item		Lamp Detai	ls		Fitting and Pole Type	1.15 a.m. Switch-off	Dawn Switch-off	Midnight Switch-off	
	Wat- tage	Туре	· 	_		Per Year \$	Per Year \$	Per Year \$	
14 15 16 17 18	60 100 200 300 500	Incandescent Incandescent Incandescent Incandescent Incandescent			Any Any Any Open Fitting, Any Pole	12.12 20.16 31.80 39.48 53.16	14.16 23.28 37.92 48.60 68.28	11.40 18.84 29.16 35.76 46.92	
19	40	Fluorescent			Open Fitting, Any Pole	20.16		18.84	
20	80	Fluorescent			Open Fitting, Any Pole	31.80	37.92	29 .16	
21	160 Fluorescent A		Ally Tole		46.80				

Fourth Schedule.

CHARGES FOR NATURAL GAS.

1. ALL PURPOSES TARIFF.

(i) Denoted as Table GS on published Gas Tariff Schedule No. 1.

Available for general purpose, domestic, commercial and industrial

A fixed charge at the rate of:

\$0.86 per month or part thereof

Plus all metered consumption at the rate of:

2.04 cents per unit for the First 3 000 units per month.

1.37 cents per unit for the Next 67 000 units per month.

1.14 cents per unit for the Next 70 000 units per month.

0.91 cents per unit for the Next 140 000 units per month.

0.75 cents per unit for All Over 280 000 units per month.

For multiple unit domestic buildings supplied through one metered supply point the fixed charge is at the rate of:

\$0.86 per month or part thereof for the first domestic unit and \$0.43 per month or part thereof for each additional domestic unit supplied.

(ii) Demand and Energy Tariff (Optional).

Demand Charge:

First 30 000 units of maximum day demand per month or less \$756.00

All over 30 000 units of maximum day demand per month 2.2 cents per unit.

Note: The maximum demand day in any billing month is the higher of:

- (a) The highest daily demand during the month being billed.
- (b) 80% of the highest daily demand in any of the preceding 11 months.

Energy Charge:

First 1 000 000 units per month 0.28 cents per unit.

All over 1 000 000 units per month 0.27 cents per unit.

Minimum Charge:

The minimum demand charge per month is \$756.00.

The minimum energy charge per month shall be calculated as follows:

0.4 x U x D x E

where U = the number of demand units billed for the month (minimum 30 000)

D = the number of days in the billing month

E = the energy charge per unit

2. DOMESTIC TARIFF (OPTIONAL).

Denoted as Table HT on published Gas Tariff Schedule No. 1. Optional and available for domestic use only.

A fixed charge at the rate of:

\$2.90 per month or part thereof

Plus all metered consumption at the rate of:

1.37 cents per unit for the First 1 000 units per month.

0.86 cents per unit for All Over 1000 units per month.

For multiple unit domestic buildings supplied through one metered supply point the fixed charge is at the rate of:

\$2.90 per month or part thereof for the first domestic unit and

\$2.40 per month or part thereof for each additional domestic unit supplied The master account will be assessed on the basis of 1000 units per month per domestic unit supplied before the second tariff step is applied.

Fifth Schedule.

CHARGES FOR MANUFACTURED GAS.

1. ALL PURPOSES TARIFF.

Denoted as Table GS on published gas tariff Schedule No. 2. Available for general purpose, domestic, commercial and industrial use.

A fixed charge at the rate of:

\$0.86 per month or part thereof

Plus all metered consumption at the rate of:

2.04 cents per unit for the First 3 000 units per month. 1.37 cents per unit for All Over 3 000 units per month.

For multiple unit domestic buildings supplied through one metered supply point the fixed charge is at the rate of:

\$0.86 per month or part thereof for the first domestic unit and

\$0.43 per month or part thereof for each additional domestic unit supplied.

Sixth Schedule.

METER RENTALS.

1. SUBSIDIARY METERS.

(i) Subsidiary electric meters used to meter the supply to other than domestic subsidiary consumers as detailed in this Schedule shall be subject to a subsidiary meter rental of \$1.55 per subsidiary meter per month or part thereof for subsidiary meters, provided by the Commission.

Subsidiary gas meters used to meter the supply to other than domestic subsidiary consumers as detailed in this Schedule shall be subject to subsidiary meter rental in accordance with the following schedule:

Meter Size

6 m³ per hour

12 m³ per hour

20 m³ per hour

s1.14

\$2.28

20 m³ per hour

\$3.42

prepayment meter

Sub Meter Fee per Month or part thereof

\$1.14

\$2.28

\$2.28

(ii) Explanatory Notes-

Subsidiary meters are available on application for approved purposes. Electric subsidiary meters used to meter the supply to domestic subsidiary consumers will not be subject to a subsidiary meter rental if the master account is supplied according to Item 2 or Item 4 (ii) with Item 4 (iv) of the First Schedule or Item 2 of the Second Schedule.

Gas subsidiary meters used to meter the supply to domestic subsidiary consumers will not be subject to a subsidiary meter rental.

For electrical installations in existence at the 1st July, 1978, no rental will be charged for subsidiary meters in excess of the number of tenancies as assessed by the Commission.

For gas installations in existence at the 1st July, 1978, subsidiary meters will continue to attract the applicable Fixed Charge.

Seventh Schedule. OTHER FEES.

1. ACCOUNT ESTABLISHMENT FEE.

A non-refundable account establishment fee of \$15.50 is payable on the establishment of a new account or the transfer of a domestic account.

2. THREE PHASE DOMESTIC CONNECTION FEE.

A fee of \$65.00 will be applied to all new three phase domestic installations requiring a meter to be installed and in cases where a three phase meter is required to replace a single phase meter on a domestic installation. A fee of \$55.00 will be applied to each subsidiary three phase meter issued to be installed on a domestic installation.

3. RE-CONNECTION FEE.

Where a supply is terminated for non-payment of charges or rentals, or for any other reason related to the consumer's failure to comply with the lawful requirements of the Commission in respect of that supply, a non-refundable re-connection fee of \$10.35 is payable.

4. PUBLIC TELEPHONE CABINETS.

A charge of \$1.66 a month will be made for each connection made to a standard public telephone cabinet where the supply is not independently metered.

Approved by His Excellency the Governor in Executive Council this 13th day of June, 1979.

R. D. DAVIES, Clerk of the Council.

MARKETING OF POTATOES ACT, 1946-1966.

Department of Agriculture, South Perth, 22nd June, 1979.

Agric. 2038/64.

IT is hereby notified for general information that the Minister for Agriculture, Hon. R. C. Old, M.L.A. has accepted the resignation of Mr. T. S. Etherington from the Western Australian Potato Marketing Board pursuant to section 13 (iv) of the Marketing of Potatoes Act, 1946-1966, and has appointed Mr. Russell Leith to the vacant office pursuant to section 13 (ii) of the said Act for the period from 1st August, 1979 to 28th March, 1980.

E. N. FITZPATRICK, Director of Agriculture.

PLANT DISEASES ACT, 1914-1978.

Department of Agriculture, South Perth, 13th June, 1979.

Agric. 1147/77.

HIS Excellency the Governor in Executive Council has been pleased to appoint Alexander Daniel Davies as an inspector under section 7 (2) of the Plant Diseases Act, 1914-1978.

E. N. FITZPATRICK, Director of Agriculture.

PLANT DISEASES ACT, 1914-1978.

Department of Agriculture, South Perth, 22nd June, 1979.

Agric. 1105/62.

IT is hereby notified, pursuant to the regulations relating to the diseases called San Jose Scale and Citrus Red Scale, that the following insecticide is approved for use as required in paragraphs 1(a), 2 and 3 of Part I of the Third Schedule to the regulations and further that the insecticide shall be used at the concentration set out hereunder—

Methidathion-0.05 per cent.

E. N. FITZPATRICK, Director of Agriculture.

AGRICULTURE AND RELATED RESOURCES PROTECTION ACT, 1976.

Notice Directing Destruction of the Declared Plant Cape Tulip (Homeria breyniana and Homeria miniata).

To all Occupiers and Owners of Private Land situated in the Shires/Towns shown on the Schedule below.

THE Agriculture Protection Board, pursuant to the provisions of section 50 of the Agriculture and Related Resources Protection Act, 1976, hereby directs that the declared plant Cape Tulip (Homeria breyniana and Homeria miniata) present on private land owned or occupied by you, situated in any of the districts of the local authorities specified in the schedule below, shall be destroyed by you by the following methods:—

- (1) Grubbing or effective cultivation.
- (2) All plants to be treated with a recommended herbicide,
- (3) All methods must conform to the requirements of the Agriculture and Related Resources Protection (Spraying Restrictions) Regulations, 1979.

You are required to commence the requirements of this Notice on or before 1st August, 1979 and to complete the requirements of this notice on or before 15th August, 1979.

E. N. FITZPATRICK, Chairman, Agriculture Protection Board.

Schedule.

All land in the Toodyay Shire outside the boundary commencing at the Toodyay-Northam Shire boundaries, northwest along Clackline-Toodyay Road to location 1359. Southwest along the southern boundary of location 1359, northwest along the western boundary of location 1359, north-east along the northern boundary of location 1359, northwest along the western boundary of location 1359, northwest along the western boundary of location 1322, northwest along the western boundary of location 1322 to Salt Valley Road. Northeast along Salt Valley Road to Hoddy Well Road, east along Hoddy Well Road to the southeastern corner of location 1988. Northwest and north along the eastern boundary of location 1988, northeast along the southern boundary of location 1134, north along the eastern boundary of location 1134 to the Midland-Goomalling Road. North along the Midland-Goomalling Road to location 358, northwest along the western boundary of location 358, northeast along the northern boundary of location V, northeast along the northern boundary of location V to the Midland-Goomalling Road to the eastern bank of the Avon River to the Dumbarton Bridge, northeast along the northern boundary of location U1, southeast along the eastern boundary of location U1, northeast along the northern bou

LIBRARY BOARD OF WESTERN AUSTRALIA ACT, 1951-1974.

Declaration.

The Library Board of Western Australia, Perth, 22nd June, 1979.

HIS Excellency the Governor in Executive Council under the provisions of section 4 of the Library Board of Western Australia Act, 1951-1974 has been pleased to declare Dandaragan Shire Council to be:

- (a) a body approved as suitable for participation in a scheme for the promotion, organisation or supervision, pursuant to the provisions of the Act, of public libraries and public library services;
- (b) a participating body for the purposes of the Act.

ROBERT SHARMAN, State Librarian.

STATE TENDER BOARD OF WESTERN AUSTRALIA.

Tenders for Government Supplies

Date of Advertising		Schedule No.	Supplies Required					
1979				1979				
June 1	••••	330A/1979	Supply, Delivery and Commissioning of Heavy Duty Standard Gauge Tamping /Lining Machine (One only)—Westrail	June 28				
June 1		331A/1979	Front End Loader/Backhoe (One only)P W D					
June 8	••••	339A/1979	Room Air Conditioning and Evaporative Cooling Units (1 Year Period)—	June 28				
June 8		352A/1979	Various Government Departments	June 28				
June 8			Instant Coffee (1 Year Period)—Various Government Departments	June 28				
	• • • •	340A/1979	Heavy Industrial Rubber Tyred Tractors (2 only) —M.R.D.	July 5				
June 8	••••	350A/1979	Sterile Disposable Luer Injection Needles to Royal Perth Hospital and Govt.	•				
June 8		351A/1979	Sterile Winged Infusion Sets (Scalp Vein) (1 Year Period)—Royal Perth Hosp	July 5				
т о		2524 (1070	and Government Stores Department	July 5				
June 8		353A/1979	Buckets and Bins (1 Year Period)—Various Government Departments	July 5				
June 15		360A/1979	Acceptance to June 30, 1980,—P.W.D.	•				
June 15		361A/1979	Heptachior 40 per cent Emulsifiable Concentrate (From date of Accentance to	July 5				
			June 30, 1980)—Agriculture Department	July 5				

STATE TENDER BOARD OF WESTERN AUSTRALIA—continued.

Tenders for Government Supplies-continued

Date of Advertising	Schedule No.	Supplies Required	Date of Closing
1979			1979
June 15	367A/1979	Chlorpyrifos 50 per cent Emulsifiable Concentrate (1 Year Period)—Agriculture Department	July 5
June 15	368A/1979	ture Department	July 5
June 15	369A/1979	Dieldrin 25 per cent W/V (1 Year Period)—Agriculture Department	July 5
June 15	370A/1979	School Desks and Chairs (2 Year Period)—P.W.D	July 5
June 22	385A/1979	Main Switchboard and Distribution Boards for Graylands/Swanbourne	<i>ca., c</i>
	,	Hospital	July 5
June 15	371A/1979	Cable Carrier Telephone Equipment (Perth To Northam, Bunbury to Pinjarra	-
		and Brunswick to Collie)—Westrail	July 12
June 15	372A/1979	11/15 Tonne Multi-Tyred Self-Propelled Roller (1 Off To 4 Off)—M.R.D	July 12
June 15	373A/1979	Skid Mounted Ablution Blocks (5 only)—M.R.D Steel Pipes (914 mm Outside Diameter)—M.W.B	July 12
June 22	383A/1979	Steel Pipes (914 mm Outside Diameter)—M.W.B	July 12
June 15	101A/1979	Oil and Greases (Various) and Fuels (Various) (3 Year Period)—Various	-
		Government Departments	July 12
June 22	376A/1979	A.P.I. Steel Well Casing (114·3 mm Diameter) (4 500 Metres)—M.W.B	July 19
M ay 4	266A/1979	Supply, Delivery, Assembly, Installation and Commissioning of one (1) only 1 800 mm x 10 000 mm Straight Bed Heavy Duty Lathe—P.W.D	Aug. 2
		SERVICE REQUIRED	
June 1	333A/1979	Construction of the Re-Aligned No. 3 Emu Barrier Fence (174.73 kg)—Agric. Protection Board	June 28
June 8	354A/1979	Aeroplane Charter for Aerial Baiting Campaign Against Wild Dogs (1 Year	June 28
June 8	356A/1979	Period)—A.P.B	July 5
June 22	375A/1979	Conduct of Funerals of Deceased Indigent Persons in Metropolitan Area	July 3
VIIIO 22	37371/1777	(1 Year Period)	July 19

For Sale by Tender

Date of Advertising	Schedule No.	For Sale	Date of Closing
1979			1979
June 8	. 337A/1979	1976 Falcon XC Sedan (UOY 834) at Port Hedland	June 28
June 8		1976 Holden HJ Sedan (UOZ 074) at Geraldton	June 28
June 8	0.4.4.1.14.000	Typewriters (50 only) at Royal Street, East Perth	June 28
June 8	'/	Sludge at Woodmans Point Treatment Plant (1 Year Period)—M.W.B.	June 28
June 15		Mustang MK4 Victa Lawn Mower (MRD 497) at East Perth	June 28
June 15		Removal of Sludge at Swanbourne Wastewater Treatment Plant (1 Year	June 20
		Period)—M.W.B	July 5
June 15	. 359A/1979	Period)—M.W.B	oury 5
		M.W.B.	July 5
June 15	. 363A/1979	M.W.B	July 5
June 15		1977 Holden HZ Kingswood Station Sedan (XQD 470) at Port Hedland	July 5
June 15	0.67 1 140 -0	1975 Holden HJ Station Sedan (UQS 473) and 1976 Holden HX Station Sedan	July 5
	. 505/1/15/5	(UQZ 753) at Esperance	July 5
June 15	. 366A/1979	1975 HJ Station Sedan (UOR 284) at Broome	July 5
June 22		McCulloch Chainsaws (2 only): Dunlite Generators (2 only): Villiers Engine	July 5
		(1 only) and Alroh Trailer (1 only) at East Perth	July 5
June 22	. 377A/1979	Chamberlain Tractors (4 only) and Massey Ferguson Tractor (1 only) at East	July 5
vane 22	. 01111, 1919		July 5
June 22	. 378A/1979	Perth Hough H60 4WD Loader (MRD 040): Chamberlain 2000 4WD Loader	July 5
	. 0.011, 13.13	(MRD 108) and Chamberlain R1250 Loader (MRD 022) at East Perth	July 5
June 22	. 379A/1979	Coates 54 in. Drawn Vibrating Roller (MRD 522) at East Perth	July 5
June 22		Lincoln 400 AS 35A Welding Plant (Skid Mounted) at East Perth	July 5
June 22		John Deere 760A Scraper (MRD 002) at East Perth	July 5
June 22	0011/1000	Various Vehicles: Ford V8 Sedans (4 only): Suzuki LJ50 Vans (6 only),	July J
J 0.110 22	. 50 111/ 17/7	Landrover Vans (3 only): Toyota FJ45 Utility (1 only) and Caravan (1 only)	
			July 5
June 22	. 380A/1979		July 12
Juin 22	. 300A/17/7	1975 Toyota Landcruiser Van (UQR 424) at Kalgoorlie	July 12

Tenders addressed to the Chairman, State Tender Board, 74 Murray Street, Perth, will be received for the abovementioned schedules until 10 a.m. on the dates of closing.

Tenders must be properly endorsed on envelopes otherwise they are liable to rejection.

Tender forms and full particulars may be obtained on application at the Tender Board Office, 74 Murray Street, Perth and at points of inspection.

No Tender necessarily accepted.

STATE TENDER BOARD OF WESTERN AUSTRALIA—continued. ACCEPTANCE OF TENDERS.

Schedule No.	Contractor	Particulars	Department Concerned	Rate
949A/78	***************************************	Supply—Liquid Medical Oxygen from 1/7/79 to 30/6/80 as specified	Various	
	Liquid Air (W.A.) Pty.	Price		\$0.191 m³
	Ltd	Rental Charges VIV—12 (1 750 litres)		\$195 month
		VIV—25 (2 500 litres)		\$230 month
		VIV—50 (4 500 litres) VIV—100 (10 000 litres)		\$320 month \$400 month
		(and rates applicable to location and other		w too month
		vessel sizes) Delivery Charges		
		VIV—12		\$0.089 m ³
		VIV—25 VIV—50		\$0.043 m ³ \$0.027 m ³
		VIV—100		\$0.019 m ²
		(and rates applicable to location and vessel sizes)		
	The Commonwealth	Changeover or Vessel Installation		No Charge \$0.19 m ³
	The Commonwealth Industrial Gases Pty	Price		·
	Ltd	Vessel VIE 4500		\$320 month 195 month
		Vessel VIE 1500		\$250 month
		Delivery Charges		\$0.027 m³
		Vessel VIE 4500		\$0.027 m ³ \$0.089 m ³
		Vessel VIE 3000		\$0.043 m³
		Changeover or Vessel Installation		C.I.G.'s Standard of Charges
3A/79	Gordon Marr & Sons	Supply—Penstocks as specified Item 1: Two (2) only Penstocks 1 000 mm	M.W.B.	\$7 130 ea
	Pty Ltd	wide x 1 000 mm deep Item 2: Two (2) only Penstocks 1 000		\$7 130 ea
		mm wide x 1 000 mm deep Item 3: Two (2) only Penstocks 750 mm		\$5 810 ea
		wide x 1 000 mm deep Item 5: Four (4) only Penstocks 400 mm		\$3 520 ea
		wide x 900 mm deep Item 6: Four (4) only Penstocks 500 mm		\$3 760 ea
	Simon Montley Augt	wide x 800 mm deep		\$2 420 ea
	Simon Hartley Australia	Item 4: One (1) only Penstock 750 mm wide x 1 000 mm deep		₩2 120 Ca
83 A /79		Supply—Round Solid Copper Tube as specified	M.W.B.	
	Crane Enfield Metals	Item 1: 30 000 m 20 mm x 1.42 mm		\$208.16 100 m
	Pty Ltd	Item 2: 3 000 m 25 mm x 1.63 mm Item 3: 3 000 m 40 mm x 1.63 mm		\$322.19 100 m \$482.06 100 m
		Item 4: 8 000 m 50 mm x 1.63 mm		\$644.89 100 m
	Metal Manufacturers	Item 1: 30 000 m 20 mm x 1.42 mm		\$2.0430 per m \$3.1654 per m
	Limited	Item 2: 3 000 m 25 mm x 1.63 mm Item 3: 3 000 m 40 mm x 1.63 mm		\$4.8383 per m
00 4 /50	¥7. *	Item 4: 8 000 mm 50 mm x 1.63 mm	D 6.1	\$6.4701 per m
99A/79	Various	Supply—Dental Supplies as specified	Dental Health	Details on application
			Services	
26A/79	Rocla Concrete Pipes Limited	Supply—One Thousand Seven Hundred (1 700) metres of Pipe:—	P.W.D.	•••
	Limited	1 200 mm I.D. Reinforced concrete pressure pipe		For the sum of \$330 224.6
		1 200 mm I.D. Mild Steel cement lined matching pipe		\$2 470
260A/79	Jason Industrial Pro-	Supply—One Hundred and Seventy Three		For the sum of \$41 445.83
	ducts	(173) only Retroreflective Guide Sign Pane	ls	
354A /70	Caltaraia Daga	For Sale	MDD	For the sum of \$380
254A/79	Soltoggio Bros	Purchase and Removal—BHB Tipping Trailer, 3-ton model (MRD 490) at East	M.R.D.	For the sum of \$380
255 A /70	D.E. Iones	Perth	M.R.D.	Details on application
255A/79	D. E. Jones	Purchase and Removal—Three (3) only "Ropa" Caravans at Derby	M.K.D.	
257A/79	C. F. Ledger Engin- eering & Sales Pty	Purchase and Removal—Power Hacksaw (MRD 446) at East Perth	M.R.D.	For the sum of \$200
259A/79	Ltd Various	Purchase and Removal—Miscellaneous	P.W.D.	Details on application
261A/79	N. Cox	Equipment at East Perth Purchase and Removal—Howard Rotary Hoe (MRD 416) at East Perth	M.R.D.	For the sum of \$425
270A/79	Various	Hoe (MRD 416) at East Perth Purchase and Removal—Miscellaneous Vehicles at Port Hedland	P.W.D.	Details on application
271A/79	Highway Motors Kalgoorlie P/L	Purchase and Removal—Galant Station Sedan 1974 model (UQQ 228) at Kal- goorlie	P.W.D.	For the sum of \$2 068

STATE TENDER BOARD OF WESTERN AUSTRALIA-continued.

ACCEPTANCE OF TENDERS-continued

Schedule No.	Contra	actor		Particulars	Department Concerned	Rate	
272A/79	B. Kok			Purchase and Removal—Toyota Tray Top FJ45 4 x 4 model (UQS 819) at Carnar-	P.W.D	For the sum of \$2 836	
273A/79	S. Vuletich			von Purchase and Removal—Valiant Station Sedan, 1974 model (UQQ 486) at Wynd- ham	P.W.D	For the sum of \$925	
312 A /79	Various			Purchase and Removal—Miscellaneous Vehicles at Port Hedland	P.W.D	Details on application	
313 A /79	Various		••••	Purchase and Removal—Miscellaneous Vehicles at Karratha	P.W.D	Details on application	

GOVERNMENT PRINTING OFFICE OF W.A. TENDERS FOR GOVERNMENT PRINTING

Tenders are invited for the supply of the undermentioned stores.

Tenders close at Wembley, at 10.00 a.m. on 2/7/79

Tender No.		 Particulars of S	Size					
CP 6001		 30 Books in Triplicate	 			 		248 x 202 mm
CP 6002		 30 Books in Triplicate	 			 		297 x 225 mm
CP 6003		 100 Books of 50 in Duplicate				 		297 x 210 mm
CP 6004		 50 000 5 part snap out sets	 			 		348 x 203 mm
CP 6005		 50 000 5 part snap out sets		• • • • •	• • • • •	 		348 x 203 mm

SPECIAL NOTE-STOCK:

Tenderers are requested to specify-

- 1. Country of origin.
- 2. Brand or make of material.
- In this contract preference may be given to W.A. or other Australian made stocks in accordance with Government Policy.

WILLIAM C. BROWN, Government Printer.

WESTERN AUSTRALIAN GOVERNMENT RAILWAYS COMMISSION

Tenders for Supply

Date of Advertising	Contract No.	Supply Required	Date of Closing		
9th March, 1979	9690	5 Diesel Railcars and 5 Trailer Cars	28th June, 1976		

Tenders addressed the Comptroller of Stores, Westrail, Post Office Box 40 Midland 6056, will be received until noon on

Tender documents and drawings are available on written application to the Comptroller of Stores at the above postal address or may be picked up at Stores Branch, Montreal Road, Midland.

No tender necessarily accepted.

C. H. MENAGH, Comptroller of Stores.

WESTERN AUSTRALIAN GOVERNMENT RAILWAYS COMMISSION

Tenders for Supply

Date of	Contract	Supply Required	Date of
Advertising	No.		Closing
24th May 1979	9692	6 or 9 or 13 Narrow Gauge Locomotives	13th Sept. 1979

Tenders addressed the Comptroller of Stores, Westrail, Post Office Box 40 Midland 6056 will be received until noon on

the date of closing.

Tender documents and drawings are available on written application to the Comptroller of Stores at the above postal address or may be picked up at Stores Branch, Montreal Road, Midland.

No tender necessarily accepted.

APPOINTMENT.

(Under section 6 of the Registration of Births, Deaths and Marriages Act, 1961-1975.)

> Registrar General's Office, Perth, 18th June, 1979.

R.G. No. 108/72.

IT is hereby notified, for general information, that Senior Constable Ross Alexander Limpus has been appointed as Assistant District Registrar of Births and Deaths for the Gascoyne Registry District to maintain an office at Shark Bay during the absence on leave of Senior Constable M. J. Harnett. This appointment dates from 21st June, 1979.

> E. C. RIEBELING, Registrar General.

MINING ACT, 1904. (Regulation 180.)

Warden's Office, Norseman, 24th April, 1979.

TAKE notice that it is the intention of the Warden of the Goldfield or Mineral Field mentioned hereunder, on the date mentioned, to issue out of the Warden's Court an order authorising the cancellation of registration of the undermentioned Mining Tenements in accordance with Regulation 180 of the Mining Act, 1904. An order may issue in the absence of the registered holder, but should he desire to object to such order he must, before the date mentioned, lodge at the Warden's Office an objection containing the grounds of such objection objection containing the grounds of such objection, and, on the date mentioned, the Warden will proceed to hear and determine the same, in accordance with the evidence then submitted.

> R. J. GETHING, Warden.

- To be heard at the Warden's Court, Norseman, on Wednesday, the 27th day of June, 1979.
- No.; Name of Registered Holder; Address; Reason for Cancellation.

DUNDAS GOLDFIELD.

Mineral Claims.

- 8—The Colonial Sugar Refining Company Limited; 120-130 Claisebrook Road, East Perth; non-payment of rent.
- 9—The Colonial Sugar Refining Company Limited; 120-130 Claisebrook Road, East Perth; non-payment of rent.
- 94-Blake, Leonard Victor; 32 Jane Street, Esperance; non-payment of rent.
- 63/2750—Whitney, Edward William; 11 Leake Street, Esperance; non-payment of rent.
- 63/2787—Jones, Stanley Joseph Lucas; 20 Dodd Street, Norseman; non-payment of rent.
- 63/2847—Union Oil Development Corporation; 126 Varden Street, Kalgoorlie; non-payment of rent.
- 63/2848—Union Oil Development Corporation; 126 Varden Street, Kalgoorlie; non-pay-ment of rent.
- 63/2849—Union Oil Development Corporation; 126 Varden Street, Kalgoorlie; non-payment of rent.
- 63/2850—Union Oil Development Corporation; 126 Varden Street, Kalgoorlie; non-payment of rent.
- 63/2851—Union Oil Development Corporation; 126 Varden Street, Kalgoorlie; non-payment of rent.
- 63/2852—Union Oil Development Corporation; 126 Varden Street, Kalgoorlie; non-payment of rent.
- 63/2853—Union Oil Development Corporation; 126 Varden Street, Kalgoorlie; non-payment of rent.

- 63/2854—Union Oil Development Corporation; 126 Varden Street, Kalgoorlie; non-payment of rent.
- 63/2855—Union Oil Development Corporation; 126 Varden Street, Kalgoorlie; non-pay-ment of rent.
- 63-2856—Union Oil Development Corporation; 126 Varden Street, Kalgoorlie; non-payment of rent.
- 63/2857—Union Oil Development Corporation; 126 Varden Street, Kalgoorlie; non-payment of rent.
- 63/2858—Union Oil Development Corporation; 126 Varden Street, Kalgoorlie; non-payment of rent.
- 63/2859—Union Oil Development Corporation; 126 Varden Street, Kalgoorlie; non-payment of rent.
- 63/2860—Union Oil Development Corporation; 126 Varden Street, Kalgoorlie; non-payment of rent.
- 63/2861—Union Oil Development Corporation; 126 Varden Street, Kalgoorlie; non-pay-ment of rent.
- 63/2862—Union Oil Development Corporation; 126 Varden Street, Kalgoorlie; non-payment of rent.
- 63/2882-McCarthy, Maurice Desmond Snr.; 16 Esplanade, Esperance; non-payment of rent.
 - McCarthy, Maurice Desmond Jnr.; 16 Esplanade, Esperance; non-payment
 - Trimble, Kevin Marvin; Sharks Lake, Esperance; non-payment of rent.
- 63/2885—Union Oil Development Corporation; 126 Varden Street, Kalgoorlie; non-payment of rent.
- 63/2886—Union Oil Development Corporation; 126 Varden Street, Kalgoorlie; non-payment of rent.
- 63/2891—Union Oil Development Corporation; 126 Varden Street, Kalgoorlie; non-payment of rent.
- 63/2892—Union Oil Development Corporation; 126 Varden Street, Kalgoorlie; non-payment of rent.
- 63/2951—Union Oil Development Corporation; 126 Varden Street, Kalgoorlie; non-payment of rent.
- 63/2952—Union Oil Development Corporation; 126 Varden Street, Kalgoorlie; non-payment of rent.
- 63/2962—Union Oil Development Corporation; 126 Varden Street, Kalgoorlie; non-payment of rent.
- 63/2986—Crabb Drilling Pty. Ltd.; 30 Stirling Street, Bunbury; non-payment of rent.
 - Kowal, Rayman Michael; 73 Angove Street, Norseman, 6443; non-payment
 - Pascoe, David Rodney; 73 Angove Street, Norseman 6443; non-payment of rent.
- 63/3086—W.A. Salt Supply Pty. Ltd.; Cockburn Road, Hamilton Hill; non-payment of
- 63/3087—Pennzoll of Australia Limited; 12 Victoria Avenue, Perth; non-payment of
 - Picon Explorations Proprietary Limited; 12 Victoria Avenue, Perth; non-payment of rent.
- 63/3093—Pennzoil of Australia Limited; 12 Victoria Avenue, Perth; non-payment of rent.
 - Picon Explorations Proprietary Limited; 12 Victoria Avenue, Perth; non-payment of rent.
- 63/3094—Pennzoil of Australia Limited; 12 Victoria
 - Avenue, Perth; non-payment of rent.
 Picon Explorations Proprietary Limited; 12 Victoria Avenue, Perth; non-payment of rent.

- 63/3095—Pennzoil of Australia Limited; 12 Victoria Avenue, Perth; non-payment of rent.
 - Picon Explorations Proprietary Limited; 12 Victoria Avenue, Perth; non-payment of rent.
- 63/3096—Pennzoil of Australia Limited; 12 Victoria Avenue, Perth; non-payment of rent.
 - Picon Explorations Proprietary Limited; 12 Victoria Avenue, Perth; non-payment of rent.
- 63/3097—Pennzoil of Australia Limited; 12 Victoria Avenue, Perth; non-payment of rent.
 - Picon Explorations Proprietary Limited; 12 Victoria Avenue, Perth; non-payment of rent.
- 63/3098-Pennzoil of Australia Limited; 12 Victoria Avenue, Perth; non-payment of rent.
 - Picon Explorations Proprietary Limited; 12 Victoria Avenue, Perth; non-payment of rent.
- 63/3125—Barrier Exploration N.L.; 356 Collins Street, Melbourne, Victoria; non-payment of rent.
 - Jimberlana Minerals N.L.; 356 Collins Street, Melbourne, Victoria; non-pay-ment of rent.
- 63/3159—Jones Mining N.L.; Box 140 P.O., Kalgoorlie; non-payment of rent.
- 63/3160-Jones Mining N.L.; Box 140 P.O., Kalgoorlie; non-payment of rent.
- 63/3161-Jones Mining N.L.; Box 140 P.O., Kalgoorlie; non-payment of rent.
- 63/3162-Jones Mining N.L.; Box 140 P.O., Kalgoorlie; non-payment of rent.
- 63/3163—Jones Mining N.L.; Box 140 P.O., Kalgoorlie; non-payment of rent.
- 63/3164—Jones Mining N.L.; Box 140 P.O., Kalgoorlie; non-payment of rent.
- 63/3165-Jones Mining N.L.; Box 140 P.O., Kalgoorlie; non-payment of rent.
- 63/3166-Jones Mining N.L.; Box 140 P.O., Kalgoorlie; non-payment of rent.
- 63/3167—Jones Mining N.L.; Box 140 P.O., Kalgoorlie; non-payment of rent.
- 63/3168-Jones Mining N.L.; Box 140 P.O., Kalgoorlie; non-payment of rent.
- 63/3169-Jones Mining N.L.; Box 140 P.O., Kalgoorlie; non-payment of rent.
- 63/3173-Riley, Barbara Joyce; 31 Boronia Crescent, City Beach, Perth; non-payment of
 - Watsons Lands Pty. Ltd.; Box 412, Kalgoorlie; non-payment of rent.
- 63/3174—Riley, Barbara Joyce; 31 Boronia Crescent, City Beach, Perth; non-payment of rent.
 - Watsons Lands Pty. Ltd.; Box 412, Kalgoorlie; non-payment of rent.
- 63/3175—Riley, Barbara Joyce; 31 Boronia Crescent, City Beach, Perth; non-payment of rent.
 - Watsons Lands Pty. Ltd.; Box 412, Kalgoorlie; non-payment of rent.
- 63/3176—Riley, Barbara Joyce; 31 Boronia Crescent, City Beach, Perth; non-payment of
 - Watsons Lands Pty. Ltd.; Box 412, Kalgoorlie; non-payment of rent.
- 63/3177—Riley, Barbara Joyce; 31 Boronia Crescent, City Beach, Perth; non-payment of
 - Watsons Lands Pty, Ltd.; Box 412, Kalgoorlie; non-payment of rent.
- 63/3178—Riley, Barbara Joyce; 31 Boronia Crescent, City Beach, Perth; non-payment of
 - Watsons Lands Pty. Ltd.; Box 412, Kalgoorlie; non-payment of rent.

- 63/3179—Riley, Barbara Joyce; 31 Boronia Crescent, City Beach, Perth; non-payment of rent.
 - Watsons Lands Pty. Ltd.; Box 412, Kalgoorlie; non-payment of rent.
- 63/3180—Riley, Barbara Joyce; 31 Boronia Crescent, City Beach, Perth; non-payment of rent.
 - Watsons Lands Pty. Ltd.; Box 412, Kalgoorlie; non-payment of rent.
- 63/3185—Pascoe, David Rodney; 55 Roberts Street, Norseman; non-payment of rent.
- 63/3192—Pascoe, David Rodney; 73 Angove Street, Norseman; non-payment of rent.
 - Kowal, Rayman Michael; 73 Angove Street, Norseman; non-payment of rent.
 - Crabb, Philip George; 65 Hoylake Avenue,
- Bunbury; non-payment of rent. 63/3194—Church, Gordon Tracey; 18 Brockman Street, Norseman; non-payment of rent.
- 63/3196—Green, John William; 10 Simon Street, Norseman; non-payment of rent.

Quarrying Areas.

- 63/11—Pioneer Concrete (W.A.) Pty. Ltd.; 123 Burswood Road, Victoria Park; non-payment of rent.
- 63/12—Pioneer Concrete (W.A.) Pty. Ltd.; 123 Burswood Road, Victoria Park; non-payment of rent.
- 63/14—Bottrell, Kenneth Edward; Roberts Street, Norseman; non-payment of rent.

MINING ACT, 1904.

(Regulation 180.)

Warden's Office, Southern Cross, 27th April, 1979.

TAKE notice that it is the intention of the Warden of the Goldfield or Mineral Field mentioned here-under, on the date mentioned, to issue out of the Warden's Court an order authorising the cancellation of registration of the undermentioned Mining Tenements in accordance with Regulation 180 of the Mining Act, 1904. An order may issue in the absence of the registered holder, but should he desire to object to such order he must, before the date mentioned, lodge at the Warden's Office an objection containing the grounds of such objection, and, on the date mentioned, the Warden will proceed to hear and determine the same, in accordance with the evidence then submitted.

K. CHAPMAN,

- To be heard at the Warden's Court Southern Cross on Friday the 29th day of June, 1979.
- No.; Name of Registered Holder; Address; Reason for Cancellation.

YILGARN GOLDFIELD.

Mineral Claims.

- 1654—Aprelia Pty. Ltd.; P.O. Box 19, Southern Cross; non-payment of rent.
 - Armanasco, Guiseppe; P.O. Box 19, Southern Cross; non-payment of rent and no Miners Right.
 - Armanasco, Domenico; P.O. Box 19, Southern Cross; non-payment of rent and no Miners Right.
 - Kelly, James Henry; P.O. Box 19, Southern Cross; non-payment of rent and no Miners Right.
 - Piper, Keith Howard; P.O. Box 19, Southern Cross; non-payment of rent and no Miners Right.

- 1655—Aprelia Pty. Ltd.; P.O. Box 19, Southern Cross; non-payment of rent.
 - Armanasco, Guiseppe; P.O. Box 19, Southern Cross; non-payment of rent and no Miners Right.
 - Armanasco, Domenico; P.O. Box 19, Southern Cross; non-payment of rent and no Miners Right.
 - Kelly, James Henry; P.O. Box 19, Southern Cross; non-payment of rent and no Miners Right.
 - Piper, Keith Howard; P.O. Box 19, Southern Cross; non-payment of rent and no Miners Right.
- 4535—Moore, Ernest John; 59 Elsie Street, Waterman; non-payment of rent.
- 4538—Moore, Ernest John; 59 Elslie Street, Waterman; non-payment of rent.
- 4539—Moore, Ernest John; 59 Elsie Street, Waterman; non-payment of rent.
- 4541—Moore, Ernest John—59 Elsie Street, Waterman; non-payment of rent.
- 4807—Katanning Holdings Ltd.; 220 St. George's Terrace, Perth; non-payment of rent.
 - Krasenstein, Margaret Robin; 20 Melrose Crescent, Mt. Lawley; non-payment of rent.
- 4809—Krasenstein, Nathan Nhamia; 20 Melrose Crescent, Mt. Lawley; non-payment of rent.
- 4810—Krasenstein, Nathan Nhamia; 20 Melrose Crescent, Mt. Lawley; non-payment of rent.
- 6150—Carpenteria Exploration Company Pty. Ltd.; 140 Colin Street, West Perth; non-payment of rent.
- 6151—Carpentaria Exploration Company Pty. Ltd.; 140 Colin Street, West Perth; non-payment of rent.
- 6152—Carpentaria Exploration Company Pty. Ltd.; 140 Colin Street, West Perth; non-payment of rent.
- 6153—Carpentaria Exploration Company Pty. Ltd.; 140 Colin Street, West Perth; non-payment of rent.
- 6154—Carpentaria Exploration Company Pty. Ltd.; 140 Colin Street, West Perth; non-payment of rent.
- 6155—Carpentaria Exploration Company Pty. Ltd.; 140 Colin Street, West Perth; non-payment of rent.
- 6156—Carpentaria Exploration Company Pty. Ltd.; 140 Colin Street, West Perth; non-payment of rent.
- 6157—Carpentaria Exploration Company Pty. Ltd.; 140 Colin Street, West Perth; non-payment of rent.
- 6158—Carpentaria Exploration Company Pty. Ltd.; 140 Colin Street, West Perth; non-payment of rent.
- 6185—Chandler Clay Pty. Ltd.; 5 Challenger Drive, City Beach; non-payment of rent.
- 6186—Chandler Clay Pty. Ltd.; 5 Challenger Drive, City Beach; non-payment of rent.
- 6187—Chandler Clay Pty. Ltd.; 5 Challenger Drive, City Beach; non-payment of rent.
- 6196—Carpentaria Exploration Company Pty. Ltd.; 140 Colin Street, West Perth; non-payment of rent.
- 6197—Carpentaria Exploration Company Pty. Ltd.; 140 Colin Street, West Perth; non-payment of rent.
- 6198—Carpentaria Exploration Company Pty. Ltd.; 140 Colin Street, West Perth; non-payment of rent.
- 6199—Carpentaria Exploration Company Pty. Ltd.; 140 Colin Street, West Perth; non-payment of rent.
- 6204—Carpentaria Exploration Company Pty. Ltd.; 140 Colin Street, West Perth; non-payment of rent.
- 6214—Warramboo Mining Pty. Ltd.; 6th Floor, 189 St. George's Terrace, Perth; non-payment of rent.

- 6215—Warramboo Mining Pty. Ltd.; 6th Floor, 189 St. George's Terrace, Perth; non-payment of rent.
- 6216—Warramboo Mining Pty. Ltd.; 6th Floor, 189 St. George's Terrace, Perth; non-payment of rent.
- 6217—Warramboo Mining Pty. Ltd.; 6th Floor, 189 St. George's Terrace, Perth; non-payment of rent.
- 6218—Warramboo Mining Pty. Ltd.; 6th Floor, 189 St. George's Terrace, Perth; non-payment of rent.
- 6235—Carpentaria Exploration Company Pty. Ltd.; 140 Colin Street, West Perth; non-payment of rent.
- 6236—Carpentaria Exploration Company Pty. Ltd.; 140 Colin Street, West Perth; non-payment of rent.
- 6237—Carpentaria Exploration Company Pty. Ltd.; 140 Colin Street, West Perth; non-payment of rent.
- 6238—Carpentaria Exploration Company Pty. Ltd.; 140 Colin Street, West Perth; non-payment of rent.

Machinery Area.

49—Lucas, Albert Horace; Post Office, Bullfinch; non-payment of rent and no Miners Right.

Garden Areas.

- 42—Pringle, Thomas Milne; Post Office, Bullfinch; non-payment of rent and no Miners Right.
- 50—Carozzi, Giovanni Battista; Post Office, Southern Cross; non-payment of rent and no Miners Right.

MINING ACT, 1904.

(Regulation 180).

Warden's Office, Northampton, 2nd May, 1979.

TAKE notice that it is the intention of the Warden of the Goldfield or Mineral Field mentioned hereunder, on the date mentioned, to issue out of the Warden's Court an order authorising the cancellation of registration of the undermentioned Mining Tenements in accordance with Regulation 180 of the Mining Act, 1904. An order may issue in the absence of the registered holder, but should he desire to object to such order he must, before the date mentioned, lodge at the Warden's Office an objection containing the grounds of such objection, and, on the date mentioned, the Warden will proceed to hear and determine the same, in accordance with the evidence then submitted.

K. A. PHILIP, Warden.

To be heard at the Warden's Court, Northampton, on Monday the 16th day of July, 1979.

No.; Name of Registered Holder; Address; Reason for Cancellation.

NORTHAMPTON MINERAL FIELD.

Northampton District.

- 38—Heinsen, Julius Johannes; 302 Marine Terrace, Geraldton; non-payment of rent. Ilich, Jack Peter; c/- Post Office, Northampton; non-payment of rent.
 - Gamble, George Edward; c/- Post Office, Northampton; non-payment of rent.
 - Colley, Harold Albert; c/- Post Office, Northampton; non-payment of rent.
- 45—Australian Consolidated Minerals; 16 St George's Terrace, Perth; non-payment of rent.
- 447—Barndon, Norman Vaughan; 55 Mark St., Geraldton; non-payment of rent.

Gould, Quinton James; 55 Mark St., Geraldton; non-payment of rent.

448—Barndon, Norman Vaughan; 55 Mark St., Geraldton; non-payment of rent.

Gould, Quinton James; 55 Mark St., Geraldton; non-payment of rent.

MINING ACT, 1904.

Notice of Intention to Forfeit Leases. For Non-Payment of Rent.

> Department of Mines, Perth, 22nd June, 1979.

IN accordance with section 97 of the Mining Act, 1904, notice is hereby given that unless the rent due on the undermentioned leases be paid on or before the 23rd July, 1979 it is the intention of the Governor, under the provisions of section 98 of the Mining Act, 1904 to forfeit such leases for breach of covenant, viz., for non-payment of rent.

> B. M. ROGERS Under Secretary for Mines.

ASHBURTON GOLDFIELD.

Mineral Lease.

122—The Gift; Rose, William; Camp, Frederick John; Camp, Stanley George; James, Robert John; Griffiths, Frederick Arnold.

COOLGARDIE GOLDFIELD.

Coolgardie District

Gold Mining Leases.

5884-Lone Hand; Sayers, Bernard Stephen. 6018—Stephen Frederick; O'Donnell, Phillip Frederick.

6021—Stephen Frederick South; O'Donnell, Phillip Frederick.

6024—New Cock Shot; Tandragee Pty. Ltd.

6025-New Bayley's Reward; Tandragee Pty. Ltd.

6036—Kings Cross; Tandragee Pty. Ltd.

6046-Valerie May; Tandragee Pty. Ltd.

6052—Yellow Rose; Tandragee Pty. Ltd.

6074—Rocky Ridge; Spargo's Exploration N.L. 6103-New Coolgardie North; Tandragee Pty.

Ltd. 6104—New Coolgardie South; Tandragee Pty.

Ltd. 6140-John Burbanks; O'Donnell, Phillip Frederick.

6141—Warwick A. Taylor; O'Donnell, Phillip Frederick.

6142-Torrington Blatchford; O'Donnell, Phillip Frederick.

6149—Dryden; Tandragee Pty. Ltd.

6151—Melva Maie; Adams, Noel Murray; Adams, Kay Francis; May, Patricia Ann; May, Douglas.

Trythall, William Thomas; 6155—O'Kelly; Powell, William Dudley James.

6166—Bayleys; Tandragee Pty. Ltd.

6169—Spargo's Pride; Spargo's Exploration N.L.

6175—Yellow Belle; Tandragee Pty. Ltd.

15/6186—Bayleys North Extended; Sproxton, Colin Frankland.

15/6193-Marlene; Tandragee Pty. Ltd.

15/6194—Arteaze; Tandragee Pty. Ltd.

15/6195—Rose Hill; Sayers, Bernard Stephen; Dasborough, Graham Ernest.

15/6196-Dealers Reward; Tandragee Pty. Ltd.

15/6199—Fly Flat; Brown, Leah.

15/6204-Judith; Tandragee Pty. Ltd.

15/6206—Charlie; Tandragee Pty. Ltd.

(5)-85901

15/6213—Garfield; Tandragee Pty. Ltd.

15/6214-North Field; Tandragee Pty. Ltd.

15/6216—Dasher; Dasborough, Graham Ernest; Sayers, Bernard Stephen.

15/6223—Susan; Sproxton, Colin Frankland.

15/6237—Hillside Extended; Tandragee Pty. Ltd.

15/6239-Solomon; Tandragee Pty. Ltd.

15/6240-Tinytim; Tandragee Pty. Ltd.

15/6242—Paradise; Tandragee Pty. Ltd. 15/6259—Kalgah; Cooper, Leslie Claude; Kermond, George Ronald; Thomas, Harry Ivan; Sinclair, Kenneth James.

15/6269—Erin; Tandragee Pty. Ltd.

15/6273—Judy; Tandragee Pty. Ltd.

15/6274—Duncan; Tandragee Pty. Ltd.

15/6281—Emu Export; Sutherland, Alexander Michael.

15/6282—Doreen Rose; Lumsden, William Roy.

15/6284—Marges Find; Kermond, George Ronald; Sinclair, Kenneth James; Cooper, Leslie Claude; Thomas, Harry Ivan.

15/6299—Centenary; Cahill, Graham John; Pascoe, David; Thomas, Benjamin Leonard.

15/6313-Londonderry Hope; Geddes, Andre Christopher Borle.

15/6314—McPhersons Reward; Rogers, Carmel.

15/6327-Valentine; Dimer, Edward.

15/6337—Golden Hope; Davies, Eric Edgar.

15/6340—Greens Find; Ryan, Kenneth Frank.

15/6342—Olympic; Ryan, Kenneth Frank.

15/6344—Host Group; Wilson, Leslie John.

15/6348—Cable; Cable, Douglas.

15/6349—Cables Reward; Cable, Douglas.

15/6358-Worries; Brown, Leah.

15/6360—Rainbow; Websdale, Allan Augustis.

15/6362—De Profundis; Curry, Rita Grace.

15/6363—Ram; McNally, Anne.

15/6373—White Mark; Fawdon, Anthony John.

15/6374—New Prosperity; Fawdon, Anthony John.

15/6375—Unknown; Paul, James Denis.

15/6377—Duggans Reward East; Duggan, Thomas Bernard; Duncan, Keith John.

Machinery Lease.

15/8-Trump; Baker, Barbara Lilian.

Mineral Leases.

88—Trump; ACI Operations Pty. Ltd.

89-Ajax; ACI Operations Pty. Ltd.

96—Kuvera; ACI Operations Pty. Ltd.

100-Blixton; ACI Operations Pty. Ltd.

108-Avarna; ACI Operations Pty. Ltd.

115-Bon Ami; ACI Operations Pty. Ltd.

116-Eagle: A.C.I. Operations Pty. Ltd.

117-Kestrel; A.C.I. Operations Pty. Ltd.

118—Tern; A.C.I. Operations Pty. Ltd.

119-Hawk; A.C.I. Operations Pty. Ltd.

251—Philspar; A.C.I. Operations Pty. Ltd.

15/331—Redroo; Anaconda Australia Incorporated.

15/348—Amounis; A.C.I. Operations Pty. Ltd.

15/474—Peter Pan; Australian Consolidated Industries Limited.

KUNANALLING DISTRICT.

Gold Mining Leases.

1054—Frances Lesley; Gould, Albert Roy.

1059—New Haven; Shackleton, Stephen Edward.

16/1097-Lady Dori; Cutting-Parker, Maxwell Kenneth.

16/1111—Gold Farmer; Lansdell, Thomas Henry; Public Trustee.

16/1123—Health Ground; Pett, Noel.

16/1130—Beetle Mine; Johnston, Allan James.

16/1132-Ladybird; Norrish, Noel.

- 16/1133—Thend; Smith, Louis.
- 16/1136—North Kia Ora; King, Robert Maxwell; Mulcahy, Francis Joseph; Motalli, Guiseppe.
- 16/1137—Barbara; Mutzig, Edward Robert.
- 16/1138—Emu; Mutzig, Edward Robert.

Machinery Lease.

16/1-Mayor; Olden, Malcolm Roy.

BROAD ARROW GOLDFIELD.

Broad Arrow District.

Gold Mining Leases.

- 2229W—Bellevue; Halford, William Henry.
- 24/2412—Ora Banda South; Donatti, Lorenzo Bil.
- 24/2430—Dip; Horton, William Charles; Felton, Kenneth William.
- 24/2437—Douglas; Oldham, Arthur Henry.
- 24/2441—Big Leon; Bowden, Leon.
- 24/2442—Alex; Iles, Victor Alexander.
- 24/2445—Lady Kelly; Clements, Cushla Mary.
- 24/2448—North Wycheproof; King, Robert Maxwell; Mulcahy, Franis Joseph.
- 24/2449—Wycheproof; King, Robert Maxwell; Mulcahy, Francis Joseph.

Mineral Leases.

- 24/53—Capricorn—Western Mining Corporation Limited.
- 24/54—Misty Blue; Western Mining Corporation Limited.
- 24/55—Eurodollar; Western Mining Corporation Limited.
- 24/56—Barbaralla; Western Mining Corporation Limited.

EAST COOLGARDIE GOLDFIELD.

Bulong District.

Gold Mining Leases.

- 1311Y—Blue Quartz; Jones, Barton Cecil.
- 1342Y—Rocket; Jones, Charles Barton Cecil.
- 1344Y—Melbourne United; Spargos Exploration N.L.
- 1345Y—Queen Margaret Central; Spargos Exploration N.L.
- 1346Y—Queen Margaret South West; Spargos Exploration N.L.
- 1347Y—Queen Margaret North West; Spargos Exploration N.L.
- 25/1351—Queen Margaret; Spargos Exploration N.L.
- 25/1380—Bulls Eye; Jones, Robert Load Cecil.
- 25/1408—Green Lode; Sandrini, Steven Carlo.

East Coolgardie District.

Gold Mining Leases.

- 6280E—Alabama; Kalgoorlie Southern Gold Mines N.L.
- 6281E—Aladdin; Kalgoorlie Southern Gold Mines N.L.
- 6287E—Amazon; Kalgoorlie Southern Gold Mines N.L.
- 6288E—Ammon; Kalgoorlie Southern Gold Mines N.L.
- 6289E—Andromache; Kalgoorlie Southern Gold Mines N.L.
- 6290E—Andromeda; Kalgoorlie Southern Gold Mines N.L.
- 6297E—Argo; Kalgoorlie Southern Gold Mines N.L.
- 6298E—Ariadne; Kalgoorlie Southern Gold Mines N.L.
- 6299E—Ariel; Kalgoorlie Southern Gold Mines N.L.
- 6300E—Astarte; Kalgoorlie Southern Gold Mines N.L.

- $6305E\mathrm{--Atzec};$ Kalgoorlie Southern Gold Mines N.L.
- 6306E—Arctic; Kalgoorlie Southern Gold Mines N.L.
- 6307E—Antarctic; Kalgoorlie Southern Gold Mines N.L.
- 6414E—Kitchener; Kalgoorlie Southern Gold Mines N.L.
 6415E—Krygger; Kalgoorlie Southern Gold Mines
- N.L. 6416E—Lane; Kalgoorlie Southern Gold Mines
- N.L. 6430E—Melba; Kalgoorlie Southern Gold Mines
- N.L. 6431E—Melbour; Kalgoorlie Southern Gold Mines
- N.L. 6432E—Menindie; Kalgoorlie Southern Gold Mines N.L.
- 6433E—Mill; Kalgoorlie Southern Gold Mines N.L.
- 6434E—Millen; Kalgoorlie Southern Gold Mines N.L.
- 6435E—Miller; Kalgoorlie Southern Gold Mines N.L.
- 6436E—Milner; Kalgoorlie Southern Gold Mines N.L.
- 6490E—Amaryllis; Kalgoorlie Southern Gold Mines N.L.
- 6552E—Martin; Kalgoorlie Southern Gold Mines N.L.
- 26/6732—Mallard; Kalgoorlie Southern Gold Mines N.L.
- 26/6733—Stanier; Kalgoorlie Southern Gold Mines N.L.
- 26/6734—Gresley; Kalgoorlie Southern Gold Mines N.L.
- 26/6735—Gooch; Kalgoorlie Southern Gold Mines N.L.
- 26/6736—Churchward; Kalgoorlie Southern Gold Mines N.L.
- 26/6737—Brunel; Kalgoorlie Southern Gold Mines N.L.
- 26/6738—Riddles; Kalgoorlie Southern Gold Mines N.L.
- 26/6739—Bulleid; Kalgoorlie Southern Gold Mines N.L. 26/6749—Deeley: Kalgoorlie Southern Gold Mines
- 26/6740—Deeley; Kalgoorlie Southern Gold Mines N.L.
- 26/6741—Trevithick; Kalgoorlie Southern Gold Mines N.L. 26/6742—Stephenson; Kalgoorlie Southern Gold
- Mines N.L. 26/6743—North British; Kalgoorlie Southern Gold
- Mines N.L. 26/6744—Fowler; Kalgoorlie Southern Gold Mines
- N.L. 26/6764—Prospector; Kalgoorlie Southern Gold Mines N.L.
- 26/6765—Indian Pacific; Kalgoorlie Southern Gold
- Mines N.L. 26/6770—Royal Scot; Kalgoorlie Southern Gold
- Mines N.L. 26/6771—Flying Scotsman; Kalgoorlie Southern Gold Mines N.L.
- 26/6785—Waterfall East; Milling, Oliver John Taylor.
- 26/6816—Burt; Kalgoorlie Southern Gold Mines N.L.
- 26/6817—Piesse; Kalgoorlie Southern Gold Mines N.L.
- 26/6818—Moran; Kalgoorlie Southern Gold Mines N.L.
- 26/6819—Thompson; Kālgoorlie Southern Gold Mines N.L.
- 26/6820—King; Kalgoorlie Southern Gold Mines N.L.
- 26/6821—Powell; Kalgoorlie Southern Gold Mines N.L.
- 26/6822—Hamilton; Kalgoorlie Southern Gold Mines N.L.

- 26/6823—Wittenoom; Kalgoorlie Southern Gold Mines N.L.
- 26/6824—York; Kalgoorlie Southern Gold Mines N.L.
- 26/6825—Lane; Kalgoorlie Southern Gold Mines N.L.
- 26/6826—Hopkins; Kalgoorlie Southern Gold Mines N.L.
- 26/6827—Dwyer; Kalgoorlie Southern Gold Mines N.L.
- 26/6851—Maritana; Kalgoorlie Southern Gold Mines N.L.
- 26/6852—Oberthur; Kalgoorlie Southern Gold Mines N.L.
- 26/6853—McKenzie; Kalgoorlie Southern Gold Mines N.L.
- 26/6855—Mafeking; Kalgoorlie Southern Gold Mines N.L.
- 26/6865—Alfie; Brockwell, Kevin Alfred.
- 26/6866—Alfie Extended; Brockwell, Kevin Alfred. 26/6913—Pathfinder; Kalgoorlie Southern Gold Mines N.L.
- 26/6914—Britten; Kalgoorlie Southern Gold Mines N.I.
- 26/6915—Bononcini; Kalgoorlie Southern Gold Mines N.L.
- 26/6916—Bliss; Kalgoorlie Southern Gold Mines N.L.
- 26/6917—Bloch; Kalgoorlie Southern Gold Mines N.L.
- 26/6918—Laundry; Kalgoorlie Southern Gold Mines N.L.
- 26/6919—Basket; Kalgoorlie Southern Gold Mines N.L.
- 26/6920—Bizet; Kalgoorlie Southern Gold Mines N.L.
- 26/6921—Octavius; Kalgoorlie Southern Gold Mines N.L.
- 26/6922—Weber; Kalgoorlie Southern Gold Mines N.L.
- 26/6923—Kodaly; Kalgoorlie Southern Gold Mines N.L.
- 26/6924—Bruckner; Kalgoorlie Southern Gold Mines N.L.
- 26/6925—Falla; Kalgoorlie Southern Gold Mines N.L.
- 26/6926—Balfe; Kalgoorlie Southern Gold Mines N.L.
- 26/6927—Tartini; Kalgoorlie Southern Gold Mines N.L.
- 26/6928—Widor; Kalgoorlie Southern Gold Mines N.L.
- 26/6929—Bax; Kalgoorlie Southern Gold Mines N.L.
- 26/6930—Poulenc; Kalgoorlie Southern Gold Mines N.L.
- 26/6931—Busoni; Kalgoorlie Southern Gold Mines N.L. 26/6932—Scriabin; Kalgoorlie Southern Gold
- Mines N.L.
- 26/6933—Faure; Kalgoorlie Southern Gold Mines N.L.
- 26/6934—Bruch; Kalgoorlie Southern Gold Mines N.L.
- 26/6935—Glazunof; Kalgoorlie Southern Gold Mines N.L.
- 26/6936—Stansford; Kalgoorlie Southern Gold Mines N.L.
- 26/6937—Debussy; Kalgoorlie Southern Gold Mines N.L.
- 16/6938—Finzi; Kalgoorlie Southern Gold Mines N.L.
- 26/6939—Borodin; Kalgoorlie Southern Gold Mines N.L.
- 26/6940—Liszt; Kalgoorlie Southern Gold Mines N.L.
- 26/6941—Viotti; Kalgeorlie Southern Gold Mines N.L.

- 26/6942—Boccherini; Kalgoorlie Southern Gold Mines N.L.
- 26/6943—Walton; Kalgoorlie Southern Gold Mines N.L.
- 26/6944—Stamitz; Kalgoorlie Southern Gold Mines N.L.
- 26/6945—Holly; Kalgoorlie Southern Gold Mines N.L.
- 26/6946—Wileniawski; Kalgoorlie Southern Gold Mines N.L.
- 26/6947—Elgar; Kalgoorlie Southern Gold Mines N.L.
- 26/6948—Delius; Kalgoorlie Southern Gold Mines N.L.
- 26/6949—Ravel; Kalgoorlie Southern Gold Mines N.I.
- 26/6950—Paganini; Kalgoorlie Southern Gold Mines N.L.
- 26/6951—Romberg; Kalgoorlie Southern Gold Mines N.L.
- 26/6952—Vavald; Kalgoorlie Southern Gold Mines N.L.
- 26/6953—Dvorak; Kalgoorlie Southern Gold Mines N.L.
- 26/6954—Coates; Kalgoorlie Southern Gold Mines N.L.
- 26/6955—Corelli; Kalgoorlie Southern Gold Mines N.L.
- 26/6956—Bactrain; Kalgoorlie Southern Gold Mines N.L.
- 26/6957—Blunt; Kalgoorlie Southern Gold Mines N.L.
- 26/6958—Septimus; Kalgoorlie Southern Gold Mines N.L.
- 26/6959—Instrument; Kalgoorlie Southern Gold Mines N.L.
- 26/6960—Charpentier; Kalgoorlie Southern Gold Mines N.L.
- 26/6961—Carrole; Kalgoorlie Southern Gold Mines N.L.
- 26/6962—Chopin; Kalgoorlie Southern Gold Mines N.L. 26/6963—Microscopic; Kalgoorlie Southern Gold
- Mines N.L. 26/6964—Copland; Kalgoorlie Southern Gold
- Mines N.L. 26/6965—Caccini; Kalgoorlie Southern Gold Mines
- N.L. 26/6966—Graber; Kalgoorlie Southern Gold Mines
- N.L. 26/6967—Majesty; Kalgoorlie Southern Gold Mines N.L.
- 26/6968—Bantock; Kalgoorlie Southern Gold Mines N.L.
- 26/6969—Raff; Kalgoorlie Southern Gold Mines N.L.
- 26/6970—Mundane; Kalgoorlie Southern Gold Mines N.L.
- 26/6971—Bernstein; Kalgoorlie Southern Gold Mines N.L.
- 26/6972—Oswald; Kalgoorlie Southern Gold Mines N.L.
- 26/6973—Berg; Kalgoorlie Southern Gold Mines N.L. 26/6974—Glengate; Kalgoorlie Southern Gold
- Mines N.L. 26/6975—Lewington; Kalgoorlie Southern Gold
- Mines N.L.
- 23/6976—Berlioz; Kalgoorlie Southern Gold Mines N.L. 26/6977—Arne; Kalgoorlie Southern Gold Mines
- N.L. 26/6978—Glenngary; Kalgoorlie Southern Gold
- Mines N.L. 26/6979—Dell; Kalgoorlie Southern Gold Mines
- N.L. 26/6980—Auberi; Kalgoorlie Southern Gold Mines N.I.
- 26/6981—Addison; Kalgoorlie Southern Gold Mines

```
26/6982—Allegri; Kalgoorlie Southern Gold Mines
           N.L.
```

26/6983—Albeniz; Kalgoorlie Southern Gold Mines N.L.

26/6984—Andrico; Kalgoorlie Southern Gold Mines N.L.

26/6985—Arensky; Kalgoorlie Southern Gold Mines N.L.

26/7003—Mammoth Lode; Fawdon, Anthony John. 26/7011—Daisy South; Wright, Maxwell Austin John.

Residential Lease.

26/7-Brown Hill; Maley, David Kevin; Maley,

NORTH EAST COOLGARDIE GOLDFIELD.

Kanowna District.

Gold Mining Leases.

1585**X—N**ew Kanowna; Fostinelli, Valentino; Rout, Kenneth Cameron Edwa Bignotti, Giacomo; Vitali, Michele. Edward:

1588X—Pick Handle; Leonard, Daisy Elvena.

1589X—Gimple; Leonard, Daisy Elvena.

1590X—Shovel; Leonard, Daisy Elvena.

1592X—Golden Crown; Fostinelli, Valentino; Rout Kenneth Cameron Edward;

Bignotti, Giacomo; Vitali, Michele. 27/1600—Ballarat; Fostinelli, Valentino; Rout, Kenneth Cameron Edward; Bignotti, Giacomo; Vitali, Michele.

27/1601—German Charlie; Rout, John Cameron. 27/1604—Golden Feather South; Forbes, John Woolcott.

27/1610-Main Reef; Thomas, Ralph Percy.

27/1611—Bissenberger; Thomas, Ralph Percy.

27/1612—Olive Campbell; Thomas, Ralph Percy.

27/1613—Golden Cement; Thomas, Ralph Percy.

27/1614—Weir; Thomas, Ralph Percy.

27/1615-O'Connor; Thomas, Ralph Percy.

27/1616—Day Dawn; Thomas, Ralph Percy.

27/1617—Hilder; Thomas, Ralph Percy.

27/1618-Monkey; Thomas, Ralph Percy.

27/1619—Larkins; Thomas, Ralph Percy.

27/1631—Doyle; Thomas, Ralph Percy.

27/1633—Australis; Thomas, Ralph Percy.

27/1634—Fielding; Thomas, Ralph Percy.

27/1635-George; Thomas, Ralph Percy.

27/1636—Melissa; Thomas, Ralph Percy.

27/1662-Red Hill South; Jones, Frank.

27/1665—White Feather; Forbes, John Woolcott.

27/1666—Jephson; West, Frank Sutton.

27/1667—Birks; West, Frank Sutton.

27/1676—Balzano; West, Frank Sutton.

27/1677—Burgon; West, Frank Sutton.

27/1680—Vitalis Find; Vitali, Michele.

27/1681-Bonnie Charlie; West, Frank Sutton.

27/1682—Lily; West, Frank Sutton.

27/1683-Golden Crown East; Fostinelli, John.

27/1684—Sullivan; West, Frank Sutton.

27/1685—Hancock; West, Frank Sutton.

27/1686—Martin; West, Frank Sutton. 27/1687-Newman; West, Frank Sutton.

27/1688—Sutherland; West, Frank Sutton.

27/1689—McAuliffe; West, Frank Sutton.

27/1690—Harper; West, Frank Sutton. 27/1691—Barber; West, Frank Sutton.

27/1692—Kangaroo Gully; Lithgow, Donald.

27/1693—Teeny; West, Frank Sutton.

27/1694—South Crown; West, Frank Sutton.

27/1695-Second Chance; West, Frank Sutton.

27/1703—Federal; King, Robert Maxwell; Mulcahy, Francis Joseph.

27/1704—North Federal; King, Robert Maxwell; Mulcahy, Francis Joseph.

27/1705—East Federal; King, Robert Maxwell; Mulcahy, Francis Joseph.

27/1706-Moonbeam; Compton, George Spencer.

27/1707—Prince Oscar; Compton, George Spencer.

27/1708—Enterprise; Compton, George Spencer. 27/1709—Unknown; Grant, Barry John; Foley, Kevin Patrick; O'Brien, Jeffrey Thomas; O'Brien, Catherine Frances.

27/1719—Gordon; Murray, Thomas Cumba.

Mineral Leases.

27/24—Roger; Thomas, Ralph Percy.

27/26—Christine Rae; Thomas, Ralph Percy.

27/27—Compton; Thomas, Ralph Percy.

27/28-Robinson; Thomas, Ralph Percy.

Kurnalpi District.

Gold Mining Leases.

28/490—Brownies Mine; Brown, Eric Robert. 28/493—Waratah Mine; Williams, Alma Mavis.

NORTH COOLGARDIE GOLDFIELD.

Menzies District.

Gold Mining Leases.

5812Z—Kirwan's Reward; Greenbushes Tin N.L.

5813Z—Kirwan's Reward Extended; Greenbushes Tin N.L.

5815Z—Espacia; Greenbushes Tin N.L.

29/5817—Gulls Blow; Pavlinovich, Kevin Michael.

29/5821—Sunday; Spargos Exploration N.L.

29/5822—Friday; Spargos Exploration N.L.

29/5823—Lady Flora; Spargos Exploration N.L.

29/5824—Lady Shenton North; Spargos Exploration N.L.

29/5825—Lady Shenton; Spargos Exploration N.L.

29/5827—Alpha; Spargos Exploration N.L.

29/5828—Beta; Spargos Exploration N.L.

29/5829—Gamma; Spargos Exploration N.L.

29/5830—Omega; Spargos Exploration N.L.

29/5831—Appriconder; Spargos Exploration N.L.

29/5832—Lady Shenton Deep; Spargos Exploration N.L.

29/5833 Lady Shenton Deep North; Spargos Exploration N.L.

29/5834—Trigger; Spargos Exploration N.L.

29/5835—Etrenna; Spargos Exploration N.L.

29/5836—Etrenna North; Spargos Exploration N.L.

29/5837—Lady Harriet West; Spargos Exploration N.L.

29/5838—Lady Harriet; Spargos Exploration N.L.

29/5839—Snowy; Geometals N.L.

29/5840—Jean; Geometals N.L.

29/5841—Glennister; Geometals N.L.

29/5842—Alexander; Geometals N.L.

29/5844—Eileen; Geometals N.L.

29/5863—Banool; Gilbert John.

29/5864—Banool East; Gilbert John.

29/5866—Jace; Gilbert, John.

29/5868-Maralex; Gilbert John.

29/5972—Balmain; Gilbert, John.

29/5973—Winchester; Gilbert John.

29/5974—Lady Shenton East; Spargos Exploration N.L.

29/5987-Menzies Consolidated South; Gould, Albert Roy.

29/5988—Menzies Consolidated North; Gould Albert Roy.

29/5989—Menzies Consolidated; Gould, Albert Roy. 29/5990—Menzies Consolidated West; Gould, Albert

29/5993—Puzzle; Craig, Kevin Charles; Sheperdson, Cecil Bingham.

29/5994—Twin Hill; Smith, Frederick Robert.

- 29/5995—Bowmont; Lamont, Eugene Bowie, Robert Andrew Allan. Eugene Gerald:
- 29/5997—Timoni; Davies, Ronald Douglas.
- 29/5999—Copperfield; Davies, Patricia Mary.
- 29/6001-Timoni North Deeps; Davies, Patricia Mary.
- 29/6002—Tank Hill; Davies, Patricia Mary.
- 29/6003-Meteor; Davies, Patricia Mary.
- 29/6004—Boudie Rat; Davies, Patricia Mary.
- 29/6005—Forrest Belle; Davies, Patricia Mary.
- 29/6006-Forrest Belle South; Davies, Patricia Mary.
- 29/6007-Copperfield; Menzel, Bruse Walter; Mitchell, Albert Edward.
- 29/6008—Unexpected; Davies, Patricia Mary.
- 29/6009—Unexpected South; Davies, Patricia Mary.
- 29/6010—Maranoa; Craig, Kevin Charles; Keogh, James Thomas; Ladyman, Richard Peter; Allan, Brian Robert.
- 29/6011—Maranoa North; Craig, Kevin Charles; Ladyman, Richard Peter; Keogh, James Thomas.
- 29/6012—Maranoa South; Craig, Kevin Charles; Ladyman, Richard Peter; Keogh, James Thomas.

Mineral Lease.

29/24—Goongame; Higgs, Joseph Wilerd.

Ularring District.

Gold Mining Leases.

- 30/1332—Callion Deeps; Gould, Robert John.
- 30/1333—Makai; O'Brien, Alexander.
- 30/1345-Sting; Hare, Shirley Rae.
- 30/1346—Piano Rag; Hare, Shirley Rae.
- 30/1347—Entertainer; Hare, Shirley Rae.

Yerilla District.

Gold Mining Leases.

- 1213R—Big Wonder; Porphyry (1939) Gold Mine N.L.
- 1226R—Million Dollar South; Porphyry (1939) Gold Mine N.L.
- 1227R-Million Dollar North; Porphyry (1939) Gold Mine N.L.
- 1328R-Paragon; Porphyry (1939) Gold Mine N.L.
- 1342R—Hope; Porphyry (1939) Gold Mine N.L.
- 1343R—Silver; Porphyry (1939) Gold Mine N.L.
- 31/1354—Senate North; Dalla-Costa, Melville Raymond.
- 31/1355—Senate; Dalla-Costa, Melville Raymond. 31/1356—Senate South; Dalla-Costa, Melville Raymond.
- 31/1425—Chateau Tanunuda East; Porphyry (1939) Gold Mine N.L.
- 31/1426-Midway East; Porphyry (1939) Gold Mine N.L.
- 31/1427—Midway South; Porphyry (1939) Gold Mine N.L.
- 31/1428—Great Bear; Porphyry (1939) Gold Mine N.L.
- 31/1429—Porphyry Deeps; Porphyry (1939) Gold Mine N.L.
- 31/1430—Porphyry East; Porphyry (1939) Gold Mine N.L.
- 31/1431—Porphyry West; Porphyry (1939) Gold Mine N.L.
- 31/1432-Porphyry Central; Porphyry (1939) Gold
- Mine N.L. 31/1433—Red Cross; Porphyry (1939) Gold Mine
- N.L. 31/1434—South Porphyry Extended; Porphyry (1939) Gold Mine N.L.
- 31/1435—South Porphyry Consolidated; Porphyry (1939) Gold Mine N.L.
- 31/1436—Million Dollar West; Porphyry (1939) Gold Mine N.L.

- 31/1437—Southern Star; Porphyry (1939) Gold Mine N.L.
- 31/1438—Sirius; Porphyry (1939) Gold Mine N.L.
- 31/1439—Acrux; Porphyry (1939) Gold Mine N.L.
- 31/1440—Yarrigal; Porphyry (1939) Gold Mine N.L. 31/1441—Yarrigal North; Porphyry (1939) Gold Mine N.L.
- 31/1442—Chateau Tanunda North; Porphyry (1939) Gold Mine N.L.
- 31/1446—Joseph's; Porphyry (1939) Gold Mine N.L. 31/1448—Porphyry; Porphyry (1939) Gold Mine
- 31/1450—Yarri West; Porphyry (1939) Gold Mine N.L.
- 31/1454—Florence; Porphyry (1939) Gold Mine N.L.
- 31/1457—Pinjin King; Duzevich, Neville Steve.

EAST MURCHISON GOLDFIELD.

Wiluna District.

Residential Lease.

9J-Lodge; Wiluna Stations Pty. Ltd.

Black Range District.

Gold Mining Leases.

1062B-Dalmation; Parkinson, Tom.

N.L.

N.L.

- 1207B—Gold Fever; Spargos Exploration N.L.
- 1208B—Triggers Track; Spargos Exploration N.L.
- 1213B-Golden Hind; Spargos Exploration N.L.
- 57/1240—Belltop; Australian Silicates Pty. Ltd.; Clarkson, Edward Ernest; Bozanich; Vladamir Laddie.
- 57/1245A—Lady Mary; Parkinson, Leslie Thomas.
- 57/1265—Percistance; Jones, Frederick William.
- 57/1267—Jeans Hope; Clampett, Roy Habberlan.

Mineral Leases.

- 11B—Ivanhoe; Ferrovanadium Corporation N.L. 12B—Jacaranda; Ferrovanadium Corporation
- 13B-Isaac; Ferrovanadium Corporation N.L.
- 14B-Irymple; Ferrovanadium Corporation N.L.
- 15B-Jamy; Ferrovanadium Corporation N.L.
- 16B-Jellicoe; Ferrovanadium Corporation N.L.
- 17B—Jillara; Ferrovanadium Corporation N.L.
- 18B-Joffre; Ferrovanadium Corporation N.L.
- 19B—Kanimbla; Ferrovanadium Corporation N.L.
- 20B-Kalari; Ferrovanadium Corporation N.L.

Lawlers District.

Gold Mining Leases.

- 1360-Yellow Aster; Yellow Aster Mines Pty. Ltd. 36/1414—Golden Plum; Camp, Frederick John; Camp, Stanley George; Allen, John Robert.
- 36/1427—Yellow Aster Extended; Yellow Aster Mines Pty. Ltd.
- 36/1428—Nil Desperandum Extended; Yellow Aster Mines Pty. Ltd.
- 36/1429—Kathleen; Yellow Aster Mines Pty. Ltd.
- 36/1431—Kathleen South; Yellow Aster Mines Pty. Ltd.
- 36/1432—Nil Desperandum West; Yellow Aster Mines Pty. Ltd.
- 36/1433-Nil Desperandum South; Yellow Aster Mines Pty. Ltd.
- 36/1434—Kathleen North; Yellow Aster Mines Pty. Ltd.
- 36/1435—Yellow Aster North; Yellow Aster Mines Pty. Ltd.
- 36/1436—Bronze Wing North; Public Trustee.
- 36/1437—Yellow Aster Minor; Yellow Aster Mines Pty. Ltd.
- 36/1439—Vivien North; Jermyn, Peter Geoffrey.
- 36/1440—Vivien Deeps North; Jermyn, Peter Geoffrey.

36/1441—Vivien West; Jermyn, Peter Geoffrey.

36/1442—Vivien; Jermyn, Peter Geoffrey.

36/1443—Vivien South West; Jermyn, Peter Geoffrey.

36/1444—Vivien South; Jermyn, Peter Geoffrey.

36/1445—King Solomon; Jermyn, Peter Geoffrey.

36/1446—Vivien Deeps South; Jermyn, Peter Geoffrey.

36/1450—Maybe Consols North; Cottee, Donald James; Cottee, Robert Michael; Lydon, Peter.

36/1460—Ringer; Cottee, Robert Michael.

36/1461—Palmer; Cottee, Robert Michael.

36/1462—Cottee; Cottee, Robert Michael.

36/1463—Sweetness; Goodwin, Peter Charles.

MOUNT MARGARET GOLDFIELD.

Mt. Malcom District.

Gold Mining Leases.

1850C—Mighty Splash; West Coast Holdings Ltd; Gould, Albert Roy.

1888C—Healeys Hope; Cominelli, Andrew Peter; Smith, William Allan.

1900C—Royal Harry; Nye, Arthur Henry; McDonnell, Norman Graeme.

1901C—Olley; Nye, Arthur Henry; McDonnell, Norman Graeme,

1902C—Curly; Nye, Arthur Henry.

37/1948—Jessie Alma; Taylor, Vernon Ross; Taylor, John Wayne

37/1982—Pudden Lease; Parekh, Natwarlal Varajal. 37/2013—Mertons North; West Coast Holdings Ltd.

37/2014—Mertons Reward; West Coast Holdings Ltd.

37/2015—Island; Williams, Geoffrey Thomas; Williams, Norman Andrew; Williams, Thomas Geoffrey.

37/2036-Victor; Hadfield, Neil Winton.

37/2041—Narroona; Withers, Wilfred.

37/2042—Haoma's Prospect; Mirams, Richard Munro.

37/2044—Lucky Patch; Richardson, Charles Lee; Johnson, William Henry; Hughson, Peter James.

37/2045—Gray Lode; Richardson, Charles Lee; Johnson, William Henry; Hughson, Peter James.

37/2050-Jasper Mine; Bernard, Albert.

37/2058—Picnic; Johnson, Neale Graeme.

37/2061—Monte Christo; Williams, Geoffrey Thomas.

37/2063—Gwalia West; Mirams, Richard Munro.

37/2067—Central Primary; Wierobiej, Edward Henryk.

37/2038—Casino; Smith, Geoffrey James.

37/2070—Deep Secret; Epis, James Gregory.

37/2071—Midas One; Couper, Robert Stephen; Crocker, David Alexander; Cutting, Peter Leonard Ray.

37/2072—Midas Two; Couper, Robert Stephen; Crocker, David Alexander; Cutting, Peter Leonard Ray.

37/2074—Purple Elephant; Couper, Robert Stephen.

37/2076—Bannockburn; Withers, Wilfred.

37/2077—Garden; Souter, Henry Shotton.

MT. MARGARET GOLDFIELD.

Mt. Margaret District.

Gold Mining Lease.

2579T-Famous Blue; Cock, William Alfred.

38/2600—Euro; Smith, Raymond Lovi.

33/2601—Childe Harold North; Smith, Raymond Lovi.

38/2618—King of Creation; Smith, Raymond Lovi. 38/2626—Morholl; Holland, Cyril Morrison Cliff.

38/2677—Mocking Bird; Fletcher, Malcolm Henry.

38/2679—Bulldog; Fletcher, Malcolm Henry.

38/2747—Mary Mack; Mutzig, Edward Robert.

33/2754—Gladiator East; Smith, Raymond Lovi.

38/2757—Cockatoo; Fletcher, Malcolm Henry.

38/2758—Gladiator; Smith, Raymond Lovi.

38/2810—Aye-Bee West; Parker, Andrew John; Talbot, Bryan John.

38/2814—Hawks Nest; Sargent Robert Bruce.

38/2815—Hawks Nest North; Sargent Robert Bruce.

38/2817—Craiggiemore North; Mazza, James Dino.

33/2818—Craiggiemore South; Mazza, James Dino.

38/2819-Euro South; Mazza, James Dino.

Mt. Morgans District.

Gold Mining Leases.

39/659-Binda North; Chan, Khine Man.

39/660-Binda East; Chan, Khine Man.

39/661—Binda South; Chan, Khine Man.

39/662-Binda West; Chan, Khine Man.

39/663—Binda Extension; Chan, Khine Man.

39/664-Binda Arm; Chan, Khine Man.

39/608—May Prince; Matheson, Dennis Richard Abercrombie.

39/675-Agau; Lacco, Kevin John.

39/689--Lady Susan; Parker, Ronald Thomas; Parker, Susan Lorraine.

39/698—Lady Susan South; Parker, Ronald Thomas; Parker, Susan Lorraine.

39/697—Sable; Dechow, Ernest William Chetham. 39/693--Imrala; Dechow, Ernest William Chetham.

39/699—Elana; Dechow, Ernest William Chetham.

39/700—Kudu; Dechow, Ernest William Chetham.

39/707—Lynn Joan; Valenti, Aldo Alfred; King, Robert Maxwell; Mulcahy, Francis Joseph; Creeck, Arthur Leslie.

39/709—Australia United; Williams, Geoffrey;
Thomas; Williams Thomas Geoffrey;
Williams, Norman Andrew.

39/710—Lady Susan West; Parker, Ronald Thomas; Parker, Susan Lorraine.

39/711—Julian; Parker, Ronald Thomas; Parker, Susan Lorraine.

NORTH COOLGARDIE GOLDFIELD.

Niagara District.

Gold Mining Lease.

40/974—New Gregory; Allan, Brian Robert.

40/990—Little Leon; Bowden, Kevin.

40/993—Little Karen; Bowden, Kevin.

40/994—Princess Astrid; Bowden, Kevin.

40/995—Big Peter; Bowden, Kevin.

40/996—Big Wally; Bowden, Kevin.

40/997—Lofty Star; Bowden, Kevin.

40/998—Queen Iris; Bowden, Kevin.

40/999-Juliana; Bowden, Kevin.

40/1000-Judy Reward; Bowden, Kevin.

40/1001-Big Bonanza; Bowden, Kevin.

40/1002—Kanowna Star; Bowden, Kevin.

40/1003—Kookynie Star; Bowden, Kevin.

40/1004-Midas Touch; Bowden, Kevin.

40/1005—Bank; Bowden, Kevin.

40/1006—Croseus; Bowden, Kevin.

40/1007—Big Solomon; Bowden, Kevin.

40/1008—Esthers Dream; Bowden, Kevin.

40/1009—Jenifers Rainbow; Bowden, Kevin.

40/1010-Rose of Sharron; Bowden, Kevin.

40/1013—Busy Bees; Bowden, Kevin.

MURCHISON GOLDFIELD

Cue District. Gold Mining Leases.

29/2380—South Emu; Sears, Edmund Leslie.

20/2398-Anselmo; Gadean, Michael.

20/2399—Filomena; Gadean, Michael.

20/2401-Vera; Zadow, Allan John.

20/2411—Victory United; Ferravanadium Corporation N.L.

20/2413—White Hope; Brockoff, Cecil Gene.

20/2414—North White Hope; Brockoff, Cecil Gene.

Day Dawn District.

Gold Mining Leases.

709D—Sparrow Mine; Zadow, John William; Zadow, Elsie May.

21/749—Golconda West; Dodd, Keith Clarence.

21/750—Golconda East; Dodd, Keith Clarence.

21/751—Eureka West; Dodd, Keith Clarence.

21/752—Eureka East; Dodd, Keith Clarence.

Meekatharra District.

Gold Mining Leases.

2021N—New Brew South; Murchison Central Mines Limited.

2022N—New Brew East; Murchison Central Mines Limited.

51/2058—Wordarbie South; Spencer, Jack; Baumgarten, Arthur.

51/2059—Wordarbie; Spencer, Jack; Baumgarten, Arthur.

51/2116-Black Jack; Lorne, Norman.

51/2117—Black Jack South; Lorne, Norman.

51/2151—Devils Dice; Ridley; Raymond.

51/2221—Big Mobs; Hodges, Edward George; Mathews, Ross Thomas.

51/2222—Hope Find More; Mathews, Ross Thomas; Curley, Albert Maitland.

Residential Leases.

2N-Luck; Burrows, Anthony Graeme.

Mt. Magnet District.

Gold Mining Leases.

1670M-Black Cat; The Public Trustee.

1713M-Johnny; The Public Trustee.

58/1764—Bungarra; Grose; Albert Franklin.

58/1773—Hard Up; Brand, Kevin Maurice.

58/1776—Alice; Pearson, Kenneth John.

58/1785—Ruby Queen; McGrath, Alan Joseph.

58/1790—Ben; Humberston, Leslie; McGrath, Alan Joseph.

58/1792—Empress; McGrath, Alan Joseph.

58/1796—Twins; Brand, Kevin Maurice.

58/1797—Welcome; Brand, Kevin Maurice.

58/1803—Travis; McGrath, Alan Joseph; Humberston, Leslie.

58/1804—Nil Desperandum North; Smolarek, Alexander.

58/1805—Nil Desperandum; Smolarek, Alexander. 58/1806—Nil Desperandum South; Smolarek, Alexander.

58/1807—Moyagee; Blizard, Ronald Clement.

PEAK HILL GOLDFIELD.

Mineral Lease.

52/87—Jimbleburite; Nichols, Arthur Wichelo; Titmanis, Mitija Biruta; Renes, Neelje; Jonats, Rudolfs; Lordan, John Charles.

YALGOO GOLDFIELD.

Gold Mining Leases.

59/1289—Everlasting; Mitchell, Barbara Joan.

59/1324—Lucky Strike; Skinner, Alfred Graham.

59/1327—Cashens; Chandilla Exploration and Investment Pty. Ltd.

59/1329—Christmas; Fogarty; Patrick Daniel; Fogarty, Rosemary Ann.

59/1342—Resurrection; Skinner, Alfred Graham.

59/1345-Old Emerald; Nevill, John Laurence.

59/1364—Procrastinator; Reudavey, Roderick Francis.

59/1373—Bonnie Brae; Chandilla Exploration and Investment Pty. Ltd.

59/1374—Bonnie Brae North; Chandilla Exploration and Investment Pty. Ltd.

59/1377—Gullewa Gold; Sears, Edmund Leslie; Morrow, Colin John.

Mineral Lease.

64-Yalgoo Queen; Fleming, Arnold Keith.

PILBARA GOLDFIELD.

Marble Bar District.

Gold Mining Leases.

1082—Edelweis; Stubbs, Stuart Henry.

1092—Halleys Comet North; Stubbs, Stuart Henry.

1119-Uranus; Stubbs, Stuart Henry.

1121—Little Portree; Amber Gold Limited.

1192—Talga Blink; Cole, Ian James; Gilbert, Alan Henry; Baran, Richard.

1208—Birthday Gift; Powell, Mary Isabella.

1209—Ironclad; Powell, Herbert Edwin.

1296—Sun; Stubbs, Stuart Henry.

1298—Halleys Comet North East; Stubbs, Stuart Henry.

45/1312—Comet East; Stubbs, Stuart Henry.

45/1316—Franklin Mine; Stubbs, Maurice Trevor.

45/1319—Quasar Gold Mine; Stubbs, Stuart Henry.

45/1320—Solar Gold Mine; Stubbs, Stuart Henry.

45/1327—Lalla Rookh; Seigne, Shirley Catherine.

45/1328—Lalla Rookh North; Seigne, Shirley Catherine.

45/1337—Marys Reward; Powell, Mary Isabella.

45/1338—Stirling Gold Mine; Stubbs, Maurice Trevor.

45/1450—Betty Boo; McNab, Sandy.

45/1495—Derschow View; Stubbs, Maurice Trevor.

45/1498—Sterling South; Stubbs, Maurice Trevor.

45/1500—Princess May; Meekatharra Minerals N.L.

45/1501—Prince Charlie; Meekatharra Minerals N.L.

45/1503—True Find; Arnold, William Henry.

45/1532—Alexander; Amber Gold Limited.

45/1533—True Blue; Purcell, James Edward; Wright, Donald.

45/1536—Charlie; Deatta, Atlee James.

45/1537—The Extension; Fotios, George Harold; Mellet, Kenneth James.

45/1538-Mt. Ada; O'Meara, Denis William.

45/1539—Adele; Edwards, Mathew Ronald.

45/1540—Kerrie; Edwards, Mathew Ronald.

45/1541—Coongan Star; Robinson, William Andrew.

45/1542—Sylvia; Newton, John Frederick George.

45/1543—Apex; Welsh, Frank Henry; Adamson, Derrick Roy.

45/1546—Amys Lease; Wills, Vernon Alan; Wills, Raymond Thomas; Wills, Alan Henry.

Mineral Leases.

45/515—Desert Rose; O'Meara, Denis William; Moriarty, Murray Edward; Pender, David.

45/516—Wombat; Simpson, Stephen David.

45/517—Curlew; Moriarty, Murray Edward Pender, David Bruce.

Machinery Lease.

11—Limestone Springs; Galloway, Donald John.

Residential Leases.

7—Woodie Camp; Scott, Alma Lillian; Scott, Walter Noonan Purdon; Scott, Kay Florence; Scott, Thomas Charles; Fletcher, Joy Florence; Fletcher, Paul

Rodney: West Coast Holdings Limited; W. Scott Holdings Pty. Ltd.; Malcolm Scott Holdings Pty. Ltd.; Amalgamet Australia Ltd.

45/11—Amber Gold; Amber Gold Limited.

Tailings Lease.

4—Woodie Tailings; Scott, Alma Lillian; Scott, Walter Noonan Purdon; Scott, Kay Florence; Scott, Thomas Charles; Fletcher, Joy Florence; Fletcher, Paul Rodney; West Coast Holdings Ltd; W. Scott Holding Pty Ltd; Malcolm Scott Holdings Pty Ltd; Amalgamet Australia Ltd.

Nullagine District.

Gold Mining Leases.

314L—Copper Hills; Stubbs, Stuart Henry.

363L—Alice; Tassone, Guido.

46/400-Maju Hill; Baker, George.

46/401—Lucky Star; Missler, Wolfgang Gustav Ernst.

46/402—Windalia Gold Mine; Newton. Frederick George, Public Trustee.

46/403—Ternable Goldmine; Newton, John Frederick George, Public Trustee.

WEST PILBARA GOLDFIELD.

West Pilbara District.

Gold Mining Leases.

181WP—Quod Est; Dixon, John Knight; Hold, Ronald Cecil.

47/362—Pilgrims Rest; O'Meara, Denis William; Leslie, Robert Keith.

47/363—Pilgrims Progress; O'Meara, Denis William; Leslie, Robert Keith.

47/366—Woomerina East; Garrod, George Robert; Stansfield, Peter Bernard.

47/367—Woomerina; Garrod, George Robert; Stansfield, Peter Bernard.

47/368—Aladav; Armstrong, Alan Leslie; Nelley, David William.

47/381—Womerina Deep Lead; Seigne, Marcus Hilton.

Mineral Leases.

243WP-Wonmunna; Dunnet, Clarence Gordon. 252WP-Central Lease; Dunnet, Clarence Gordon.

Residential Lease.

7WP-Single Mens Accommodation Area No. 2; Hancock Prospecting Pty. Ltd.; Wright Prospecting Pty. Ltd.

Tailings Leases.

1WP—Eastern Creek Tailings Dump; Hancock Prospecting Pty. Ltd.; Wright Prospecting Pty. Ltd.

2WP-Colonial Tailings Lease; Hancock Prospecting Pty. Ltd.; Wright Prospecting Pty. Ltd.

DUNDAS GOLDFIELD.

Gold Mining Leases.

1990—Squib; Jones, Stanley Joseph Lucas.

63/2175—Surprise; Taylor, Frank Henry.

63/2186—Whitney; Whitney, Edward William.

63/2231—Haynes; Whitney, Edward William.

63/2248—Emperor; Faithfull, Frederick Wayne.

63/2286—South Ridge; Jenkins, Thomas King.

63/2287—Middle Ridge; Jenkins, Ross Leighton.

63/2317—Jones Drywater; Jones, Keven Ernest Joseph.

63/2319—Peninsula; Leeder, Stanley Frederick.

63/2331—Rosehole; Ross, Peter Ambrose.

NORTHAMPTON MINERAL FIELD.

Mineral Lease.

oka; Shepheard, Leonard Wiseley; Heinsen, Julius Johannes; Hernesni-emi, Taavi Jalmari; Heinsen, Eric 284-Nooka: Hans.

SOUTH WEST MINERAL FIELD.

Coal Mining Leases.

70/1247—Parnell; Ferrovanadium Corporation N.L. 70/1254—Phillimore; Ferrovanadium Corporation N.L.

70/1255—Phillip: Ferrovanadium Corporation N.L. 70/1260—Partridge; Ferrovanadium Corporation N.L.

70/1261—Pascoe; Ferrovanadium Corporation N.L. 70/1267—Patfield; Ferrovanadium Corporation N.L. 70/1268—Patonga; Ferrovanadium Corporation N.T.

70/1269—Patterson; Ferrovanadium Corporation N.L.

70/1271—Petula; Ferrovanadium Corporation N.L. 70/1272—Paulik; Ferrovanadium Corporation N.L.

70/1424—Fred; Cladium Mining Pty. Ltd.

70/2144—Buck Spot; Buck, Edward William.

Machinery Lease.

101H (70/3)—Calyerup Creek; Moore, Silas James; Saunders, Peter Gordon.

PHILLIPS RIVER GOLDFIELD.

Mineral Leases.

413—Last Chance; Walker, Harry Dennis.

415—Ironclad; Walker, Harry Dennis.

416-Mary Benson; Walker, Harry Dennis.

Miners Homestead Leases.

327—Stoney Ridge; Webster, Ian Stewart; Webster, Christine Ethel.

333—Hibert; Webster, Ian Stewart; Webster, Christine Ethel.

334—Foord; Webster, Ian Stewart; Webster, Christine Ethel.

Machinery Lease.

98H (74/5)—Bonanza; Wanless, Robert James; Cummins, Michael Joseph.

YILGARN GOLDFIELD.

Gold Mining Leases.

4508—Buffalo; Mackie, John Alexander.

4515-Speedie; Whitney, Edward William.

4621—Dollar; Watts, Frankland John Hornby; Milne, Harvey William.

4647-Jaccoletti; Carn; Gary Arthur.

4674—Bounty; E. B. Carnicelli Pty. Ltd.

4686-Warren Deeps; Strange, Joan Marjorie.

4716-Fortuna; Wright, Ronald William; Hardingham, Christopher Lawrence.

4725—Numeralla; Mazza, James Antonio: Strange, Horace Joseph.

4750—Battler; Lewis, Richard John.

4772—Bulldogs Demise; Esso Exploration and Production Australia Inc.

4773—Idi Amin; Esso Exploration and Production Australia Inc.

4799—Third Time; Wright, Lawrence Barton.

4811—Bufflo East; Mackie, Oliver Goldsmith.

4812—Thickener; Wright, Lawrence Barton.

4842—Bufflo North; Mackie, Oliver Goldsmith.

4843—Vernon Deeps; Kennedy, David Ross; Strange, Horace Joseph.

4845—Betty Joan; Kennedy, David Ross; Strange, Horace Joseph.

4849—Goldies; Baker, Geoffrey Samuel.

4850-Blue Peter; Baker, Geoffrey Samuel.

4851—Beginners Luck; Buck, Norman George.

4853-Victoria South; Bosenberg, Mervyn.

Miners Homestead Lease.

130-Mazzina; Watts, Stanley George Hornby.

Mineral Lease.

79—Diemals West; Strange, Joan Marjorie.

Residential Leases.

- 2—Capstan; Pringle, Thomas Milne.
- 4—Champion; Reid, John Roberts; Reid, Angelina.
- 5—State Express; Della Bosca, Raymond Ronald; Della Bosca, Eleanor Therese.

Machinery Lease.

13-Back to Bullfinch; Finn, William George.

KIMBERLEY GOLDFIELD.

Gold Mining Leases.

- 80/137—Butchers Creek Gold Lease; Hazlett, Samuel.
- 80/145—Rich Lucy; Gates, Anthony Hedley; Donald-Hill, Richard Forbes, Gates, Pauleen.

MINING ACT, 1904

Department of Mines, Perth, June 13, 1979.

IN accordance with the provisions of the Mining Act, 1904, His Excellency the Governor in Executive Council has been pleased to deal with the undermentioned Leases, License to Remove and Treat Mining Material, Licenses to Remove Mining Material, Licenses to Treat Tailings, License to Remove and Treat Tailings and Temporary Reserves.

B. M. ROGERS, Under Secretary for Mines.

The undermentioned applications for Gold Mining Leases were approved conditionally:

Goldfield			District			 No. of Applications
Coolgardie	,.	 	Coolgardie	 •	 	 15/6384
Broad Arrow East Murchison	 	 	Lawlers	 	 	 24/2455 36/1467 to 36/1471
Yilgarn	 • • • • •	 				77/4828

The undermentioned application for Gold Mining Lease was refused:

Goldfield	No. of Application
East Coolgardie	 26/7016

The undermentioned application for License to Remove and Treat Mining Material was approved:

No.	Licensee	Locality	Goldfield	Period	
15/83 (2825H)	P. Szalay	Coolgardie	Coolgardie	Six (6) months from 27/6/79 to 26/12/79	

The undermentioned Licenses to Remove Mining Material were renewed:

No.	Licensee	Locality	Mineral Field	Period
12/5 (2603H) and 12/6 (2604H)	G. R. Ellery and F. J. Taylor	South West of Cardiff	Collie River	Twelve (12) months from 14/3/79 to 13/3/80

The undermentioned License to Treat Tailings was renewed:

No.	Licensee	Locality	Goldfield	Period
29/15 (2139H)	C. B. Shepherdson	Yunndaga	 North-Coolgardie	 Twelve (12) months from 1/11/78 to 31/10/79

The undermentioned application for License to Treat Tailings was refused:

No.	Licensee		Locality		Goldfield
77/166 (2793H)	M. J. Rust	 	Marvel Loch	 ••••	 Yilgarn

The rights of occupancy for the undermentioned Temporary Reserves have been granted:

No.		Occupant	Term	Locality
7073H	••••	Western Mining Corporation Limited and Armco Resources Pty. Ltd.	Twelve (12) months from the date of this notification	Situated 20 kms North North Westerly of Mt. Minnie Home- stead in the Ashburton Gold- field
7074H	••••	Western Mining Corporation Limited and Armco Resources Pty. Ltd.	Twelve (12) months from the date of this notification	Situated 15 kms Northerly of Koordarrie Homsetead in the Ashburton Goldfield
7075H	••••	Openpit Mining and Exploration Pty Ltd and N. Lorne	Twelve (12) months from the date of this notification	Situated 10 kms North Westerly of Mt. Elephant in the Ashburton Goldfield

MINING ACT, 1904-continued.

No.	Occupant			Term	Locality
6655H to 6659H 663H 6666H 6674H 6675H 6677H 6681H and 6682H	Hamersley Limited	Exploration	Pty.	For a further period expiring on 20/4/80	Situated in the West Pilbara, Pilbara and Peak Hill Goldfields

GOVERNMENT RAILWAYS ACT, 1904-1978.

Western Australian Government Railways Commission, Perth, 8th June, 1979.

HIS Excellency the Governor in Executive Council, acting under the provisions of sections 73 and 98 of the Government Railways Act, 1904-1978, has been pleased to make the regulations set out in the Schedule hereunder.

W. I. McCULLOUGH, Commissioner of Railways.

Schedule.

REGULATIONS.

Principal regulations.

1. In these regulations the Government Railways Act Regulations published in the *Government Gazette* on the 3rd May, 1955 and amended from time to time thereafter by notices so published are referred to as the principal regulations.

Schedule amended.

- 2. The Schedule to the principal regulations is amended by-
 - (a) deleting the passage "Commercial Manager."; and
 - (b) adding immediately below the passage "Director, Management Services Bureau." the passage—

Marketing Manager.

Signal and Communications Engineer. .

GOVERNMENT RAILWAYS ACT, 1904-1978.

HIS Excellency the Governor in Executive Council, acting under the Government Railways Act, 1904-1978, has been pleased to approve of the by-laws made under that Act by The Western Australian Government Railways Commission and set out in the Schedule hereunder.

W. I. McCULLOUGH, Commissioner of Railways.

Schedule.

By-laws.

- 1. In these by-laws the by-laws made under the Government Railways Act, 1904-1907 and published in the *Government Gazette* on the 29th October, 1920, as amended from time to time thereafter by notices so published, are referred to as the principle by-laws.
- 2. The principal by-laws are amended by revoking by-law 93 and the heading thereto, and inserting in lieu thereof a by-law and heading as follows—

Drivers of Vehicles Approaching Level Crossings.

- 93. (1) Subject to paragraph (3) of section 42 of the Government Railways Act, 1904, as amended, the driver of a vehicle approaching a railway level crossing shall—
 - (a) before crossing the railway line, satisfy himself that such line is sufficiently clear of railway and other traffic to allow him to do so with safety, and shall, where practicable, give audible or visible warning of his intention to cross the line;
 - (b) stop his vehicle on the approach side of the railway line, so that the front of it is safely clear of the nearest rail of the line, where—
 - (i) he is directed or instructed to stop by a railway employee, and he shall not proceed except in accordance with the railway employee's direction;
 - (ii) an approaching train is visible or emits an audible signal and there is danger of collision between his vehicle and the train, and he shall not proceed until he has ascertained that in the circumstances it is safe to do so;

Schedule-continued

- (iii) a stop sign facing the driver is erected at or near the level crossing, and he shall proceed only if it is safe to do so:
- (iv) twin alternating red lights are flashing or a wig-wag signal is moving or a warning bell is ringing at or near the level crossing, and he shall not proceed until the lights, signal or bell have ceased to flash, move or ring unless otherwise directed or instructed by a railway employee:
- (v) by reason of traffic congestion he is not immediately able to lawfully drive his vehicle over and clear of the level crossing, and he shall not proceed until he can so drive his vehicle over and clear of the level crossing.
- (2) A person guilty of a breach of this by-law shall be liable to a penalty not exceeding forty dollars.

COMPANIES ACT, 1961-1975.

(Section 38.)

Notice of Revocation.

Switzerland Life Assurance Society Limited.

WHEREAS, by notice in the Government Gazette on the 15th day of March, 1963, His Excellency the Governor declared the Switzerland Life Assurance Society Limited to be a prescribed corporation for the purposes of section 38 of the Companies Act, 1961-1962: Now I, Richard Kenneth Warren, Commissioner for Corporate Affairs, pursuant to the powers conferred upon me by section 38(8)(b) of the Companies Act, 1961-1975 and all other powers enabling hereby revoke so much of the said declaration made by His Excellency the Governor on the 15th day of March, 1963, as relates to the Switzerland Life Assurance Society Limited to the intent that the said Switzerland Life Assurance Society Limited shall hereby cease to be a prescribed corporation within the meaning of section 38 of the said Act.

R. K. WARREN, Commissioner for Corporate Affairs.

COMPANIES ACT, 1961-1975.

(Section 260(2).)

Notice of Meeting of Creditors.

Stockwell Nominees T/AS Westskil Engineering 3 Pratt Street, Maddington, 6109.

NOTICE is hereby given that pursuant to section 260(2) of the Companies Act, 1961-1975, a meeting of the creditors of Stockwell Nominees T/as Westskil Engineering will be held at the offices of Melsom Wilson & Partners, Chartered Accountants, 11th Floor, T. & G. Building, 37 St. George's Terrace, Perth 6000 on Tuesday 3rd, July 1979, at 10.15 a.m. to consider a proposed special resolution:

That the company be wound up voluntarily and that Messrs Rodney Michael Evans and Maurice Hodgson Lyford be and are now appointed Joint and Several Liquidators of the company.

Dated at Perth this 12th day of June, 1979.

G. TERRIACA,

Director.

(Melsom Wilson & Partners, 11th Floor, T. & G. Building, 37 St. George's Terrace, Perth 6000.)

COMPANIES ACT, 1961-1975.

Notice Inviting Proof of Debt or Claim.

In the matter Port Property Pty. Limited (in Liquidation) and in the matter of the Companies Act 1961.

THE creditors of the abovenamed company are required on or before the 1st day of July, 1979 to prove their debts or claims and to establish any

title they may have to priority by delivering or sending through the post to the liquidator at the undermentioned address an affidavit verifying their respective debts of claims.

In default they will be excluded from the benefit of any distribution made before such debts or claims are proved or such priority is established and from objecting to any such distribution. Form of proof may be obtained from the liquidator at the address shown below.

Dated the 11th day of June, 1979.

MARIO N. CATTALINI, Liquidator.

(Francis A. Jones & Associates, 154 High Street, Fremantle, W.A. 6160.)

COMPANIES ACT, 1961-1975.

(Section 254(2) (b).)

Notice of Resolution.

Applecross Electrical Service Pty Limited. (in Liquidation).

NOTICE is hereby given that pursuant to section 254 (2) (b) of the Companies Act, 1961-1975, a meeting of members of Applecross Electrical Service Pty. Ltd., held on 15th June, 1979 resolved that the company be wound up voluntarily and that Terence John Collinson and Peter Michael Melsom, both Chartered Accountants, be appointed Joint and Several Liquidators.

At a meeting of creditors held on 15th June, 1979, the appointment of Mr. Collinson and Mr. Melsom as Joint and Several Liquidators was confirmed.

Dated at Perth this 18th day of June, 1979.

COLLINSON MELSOM & CO., Agents for the Liquidators.

(Collinson Melsom & Co., Chartered Accountants, "Colmel House", 241 Stirling Street, Perth, W.A. 6000.)

COMPANIES ACT, 1961-1975

Kununurra Channeling Company Pty. Limited.

NOTICE is hereby given that in pursuance of section 272 of the Companies Act, 1961-1975, the final general meeting of members of the abovenamed Company will be held at 37 Erskine Street, Sydney, at 11.00 a.m. on 28th July, 1979, for the purpose of having accounts laid before them showing the manner in which the winding up has been conducted and the property of the Company has been disposed of and of hearing any explanation that may be given by the Liquidator.

Dated this 15th day of June, 1979.

W. R. FARLEY, Liquidator.

COMPANIES ACT, 1961-1975.

Section 254 (2).)

Notice of Resolution.

Credit Data Corporation of Western Australia Pty. Ltd.

AT an Extraordinary Meeting of Shareholders of the above company held on 19th June 1979, the following Special Resolution was passed:

That the Company be wound up voluntarily and that John Graham Morris be appointed Liquidator for the purpose of such winding up.

At a Meeting of Creditors of the above company held on 19th June, 1979, at the offices of Soutar Watson & Stowe, 3 Ord Street, West Perth, the following Resolution was passed:

That John Graham Morris be appointed Liquidator of the Company.

Dated this 19th day of June, 1979.

J. G. MORRIS, Liquidator.

(Soutar Watson & Stowe, Chartered Accountants, 3 Ord Street, West Perth, 6005.)

COMPANIES ACT, 1961-1975.

L. F. Wilson & Co. (In Liquidation)

Final Meeting

TAKE notice that the affairs of the abovenamed Company are now fully wound up and that in pursuance of section 272 (1) of the Companies Act, 1961-1975, a General Meeting of members of the Company will be held at the offices of Messrs. B. O. Smith & Son, Chartered Accountants, Level 3, 58 Ord Street, West Perth on the 20th day of July, 1979 at 3.00 p.m. for the purpose of laying before it an account showing how the winding up has been conducted and the property of the Company disposed of and giving any explanation thereof.

Dated this 20th day of June, 1979.

M. J. BARRY, Liquidator.

(B. O. Smith & Son, Chartered Accountants, 58 Ord Street, West Perth, Western Australia, 6005.)

COMPANIES ACT, 1961-1975.

(Section 254.)

Regional Vineyard Distributors Pty. Ltd.

AT an Extraordinary General Meeting of Members of the abovenamed company duly convened and held at 58 Ord Street, West Perth on the 15th day of June, 1979 the following special resolution was carried:—

That it has been proved to the satisfaction of this Meeting of Members of Regional Vineyard Distributors Pty. Ltd. that the Company cannot by reason of its liabilities continue in business and it is advisable to wind up the same, and accordingly, that the Company be wound up voluntarily.

Messrs Bruce Henry Smith and Michael John Barry, Chartered Accountants, were appointed Joint Liquidators for the purpose of winding-up.

Dated the 20th day of June, 1979.

M. J. BARRY, Liquidator.

(B. O. Smith & Son, Chartered Accountants, 58 Ord Street, West Perth. W.A.)

DISSOLUTION OF PARTNERSHIP.

GLORIA ANN ROBINSON of 20 Fleet Way, Beldon in the State of Western Australia hereby gives notice that the partnership subsisting between Lindsay Russell Robinson of 204 Daglish Street, Wembley and Gloria Ann Robinson in the business of Panel Beaters carried on by us under the name style or firm of "Broadway Panel Beaters" is hereby dissolved.

Dated this 11th day of June, 1979.

GLORIA ANN ROBINSON.

TRUSTEES ACT 1962.

Notice to Creditors and to Claimants.

CREDITORS and other persons having claims (to which section 63 of the Trustees Act, 1962 relates) in respect of the Estates of the undermentioned deceased persons are required by the Executors of the respective estates of care of John H. O'Halloran & Co. of 89 St. George's Terrace Perth to send particulars of their claims to such Executors at that address by the 23rd day of July 1979 after which date the Executors may convey or distribute the assets having regard only to the claims of which they then have notice.

Hudson, Roy, formerly of 33 Napier Street Nedlands late of Mon Repos Hospital Palmerston Street Mosman Park. Died 12th November 1978.

Hurley, Charlotte Kathleen, late of 61 Walcott Street, Mount Lawley. Died 10th September 1975.

Dated the 15th day of June, 1979.

JOHN H. O'HALLORAN & CO., Solicitors for the Executors, 89 St. George's Terrace, Perth.

TRUSTEES ACT, 1962.

Notice to Creditors and Claimants.

CREDITORS and other persons having claims (to which Section 63 of the Trustees Act relates) in respect of the Estates of the undermentioned deceased persons are required to send particulars of their claims to me on or before the 23rd day of July, 1979, after which date I may convey or distribute the assets, having regard only to the claims of which I then have notice.

Dated this 15th day of June, 1979.

P. W. McGINNITY, Public Trustee, 565 Hay Street, Perth.

Name; Address and Occupation; Date of Death.

Aldrick, Willie Ernest; 176 Hillsborough Drive, Nollamara, Assembler; 23/5/79.

Anderson, Charles Robert; 145 Peninsula Road, Maylands, Retired Electrical Examiner; 2/5/79.

Andrews, Mary Alice; 16 Burwood Street Nedlands, Widow; 4/6/79.

Armstrong, Francis Warwick; 105 Fremantle Road, Gosnells, Retired State Public Servant; 25/5/79.

Brand, Winifred Catherine McDonald; formerly of 22 Tonbridge Way, Thornlie; late of Carlisle Nursing Home, Star Street, Carlisle, Widow; 13/4/79

Bush, Kathleen Mary; 26 Moray Avenue, Floreat Park, Widow; 26/5/79.

Curwood, Arthur Charles; R.S.L. War Veterans Home, Alexander Drive, Mt. Lawley, Retired Gardener; 25/2/79.

Davenport, Kathleen; 15 Tate Street, South Perth, Widow; 24/5/79.

Eatts, Jack Albert (alias Eatts, John Albert); 28 Massingham Street, Kellerberrin, Retired Public Works Department Employee; 6/4/79.

Foster, Evelyn Frances; 110 Graham Flats, 1217 Hay Street, West Perth, Widow; 12/5/79.

France, Enid Mary; 72 Reynolds Road, Mt. Pleasant, Married Woman; 7/3/79.

Lupton, Percy John; 7 Forster Avenue, Victoria Park, Retired Wall Tiler; 12/5/79.

- Marsh, Ada Bessie; Fernhill Farm via Manjimup, Widow; 4/5/79.
- Milton, Philippa Carole; 70 Tweeddale Road, Applecross, Air Hostess; 16/4/79.
- Moor, John Walter; Kulin, Retired Farm Labourer; 5/12/78.
- Mortimer, Andrew; 6 Grosvenor Road, Mt. Lawley, Retired Serviceman; 28/5/79.
- Norgard, Laura Elizabeth; Sunset Hospital, Beatrice Road, Dalkeith, Widow; 10/5/79.
- Oates, Ella Crystal; 12 Cunningham Street, Applecross, Widow; 28/5/79.
- Pinnell, Annie; 66 Holland Street, Wembley, Married Woman; 5/5/79.
- Scoby-Smith, Cyril; 170 Tyler Street, Tuart Hill, Retired Lawnmowing Contractor; 1/5/79.
- Sinclair, Catherine Gourlay; 105 Johnson Court, Adelaide Street, Fremantle, Retired Seamstress; 3/5/79.
- Tegov, Lazaros Stephanou; 51 Ruth Street, Perth, Retired Hairdresser; 30/5/79.
- Terrell, Elsie Florence; 147 South Terrace, Units "Rowethorpe", Bentley, Married Woman; 7/5/79.
- Thompson, Robert; Sunset Hospital, Beatrice Road, Dalkeith, Retired Cleaner and Gardener; 25/5/79.
- Walsh, Jean; Embleton Hospital, Broun Avenue, Embleton, Spinster; 31/5/79.
- Watts, Sidney Arthur; 19 Pennell Road, Claremont, Retired Male Nurse; 10/5/79.
- Wilson, Donald Harmston; 1281 Albany Highway, Cannington, Nurseryman; 13/5/79.

PUBLIC TRUSTEE ACT, 1941-1978.

NOTICE is hereby given that pursuant to section 14 of the Public Trustee Act, 1941-1978 the Public Trustees has elected to administer the estates of the undermentioned deceased persons.

P. W. McGINNITY, Public Trustee,

565 Hay Street, Perth.

- Name of Deceased; Occupation; Address; Date of Death; Date Election filed.
- Wilson, Brenda Mary, married woman; Bicton; 16/5/79; 13/6/79.
- Sinclair, Catherine Gourlay, spinster; Fremantle; 3/5/79; 13/6/79.
- Sullivan, James Grimley; retired boilermakers' assistant; Kalgoorlie; 17/5/79; 13/6/79.
- Stevens, Doris May, spinster; Bentley; 13/4/79; 12/6/79.
- Sheard, Maria Pomeroy, widow; Manjimup; 18/4/79; 12/6/79.
- Hampton, George Harold Sampson; retired builder; Jurien Bay; 4/5/79; 13/6/79.
- Popham, Nellie Craig; widow; Inglewood; 5/5/79; 12/6/79.
- Hartley, Ellen Victoria; married woman; Inglewood; 25/4/79; 12/6/79.
- McKenzie, Eileen Anne; married woman; Nedlands; 3/5/79; 12/6/79.
- Brandt, John Bunny; retired taxi driver; East Victoria Park; 5/5/79; 12/6/79.
- Foster, Evelyn Frances; widow; West Perth; 12/5/79; 13/6/79.
- Dellagostino, Felice; retired labourer; Beverley; 25/1/79; 13/6/79.

- Kershaw, Warren Rocky; welder; Port Hedland; 23/7/78; 12/6/79.
- Balthasar, Walter; invalid pensioner; Fremantle; 6/3/79; 13/6/79.
- Chua, Ka Nai; spinster; Kalgoorlie; 5/12/78; 13/6/79.
- Mehnert, Manfred Herman; building sub-contractor; Leederville; 25/2/79; 12/6/79.
- Harrold, Eileen May; Invalid pensioner; Guildford; 17/4/79; 13/6/79.
- Pereira, Irene Elizabeth; spinster; Bentley; 23/11/78; 12/6/79.
- O'Sullivan, Neville; retired postal employee; Bayswater; 18/4/79; 13/6/79.

METROPOLITAN WATER SUPPLY, SEWERAGE, AND DRAINAGE ACT, 1909-1978.

NOTICE is hereby given that the rate books for the year ending 30th June, 1980, of lands in the Metropolitan Water, Sewerage and Drainage Area, liable to be rated under the above mentioned Act, have been made up and are now open to inspection by ratepayers.

Notice is also given that the Metropolitan Water Supply, Sewerage and Drainage Board has ordered the undermentioned rates to be made and levied for the year ending 30th June, 1980, upon all rated lands entered in the said rate books for the said area, that is to say:—

Water Rate-

- On land used for other than residential* purposes—
 - 11.6c in the dollar on the Annual Value. Minimum rate, \$2.00
- On land used for residential* purposes—

Prescribed standard charge of \$40.00 in respect of each residence situated on the land.

On land under special Acts-

1.65c in the dollar on the Unimproved Capital Value Minimum rate, \$2.00.

Sewerage Rate-

13.0c in the dollar on the Annual Value. Minimum rate, \$2.00.

Metropolitan Main Drainage Rate— 2.2c in the dollar on the Annual Value. Minimum rate, 50c.

A memorandum of each such order has been duly made and signed,

In accordance with By-law 253 of the Metropolitan Water Supply, Sewerage and Drainage Board's By-laws, the said rates are payable in moieties in advance; the first moiety within fourteen days after due service of the account and the second moiety on the 1st day of January, 1980.

Any person liable to pay rates assessed in respect of land who is dissatisfied with a valuation of such land may in accordance with the Valuation of Land Act, 1978 serve upon the Valuer-General or the Board within 42 days after issue of the assessment a written objection to the valuation.

Also, any person who is rated in respect of land on the basis that the land is not used for residential* purposes may serve upon the Board within 42 days after the issue of the assessment a written objection to the rate assessment on the ground that such land is rateable land used for residential* purposes.

* The term "residential" applies to a private dwelling house and includes a home unit or flat.

L. P. COONAN, Acting General Manager.

(Metropolitan Water Supply, Sewerage and Drainage Board, Dumas House, 2 Havelock Street, West Perth.)

METROPOLITAN WATER SUPPLY, SEWERAGE, AND DRAINAGE ACT, 1909-1978.

Metropolitan Water Supply, Sewerage, and Drainage Board, Perth, 20th June, 1979.

THE Metropolitan Water Supply, Sewerage, and Drainage Board, a body corporate established under the Metropolitan Water Supply, Sewerage, and Drainage Act, 1909-1978, acting pursuant to section 90 and section 146 of that Act, hereby makes the by-laws set out in the Schedule hereunder, to take effect on and from the 1st July, 1979.

L. P. COONAN, Acting General Manager.

Schedule. BY-LAWS.

Principal by-laws. 1. In these by-laws the Metropolitan Water Supply, Sewerage, and Drainage Board Ey-laws published in the Government Gazette on 28th January, 1970, as amended from time to time by notices so published, are referred to as the principal by-laws.

By-law 70 amended.

- 2. Sub-bylaw (3) of by-law 70 of the principal by-laws is amended—
 - (a) as to paragraph (a)—
 - (i) by deleting the figures "7.50" where occurring in line twelve and substituting the figures "8.50"; and
 - (ii) by deleting the figures "3.50" where occurring in line twelve and substituting the figures "4.00"; and
 - (b) as to paragraph (b)-
 - (i) by deleting the figures "7.50" where occurring in line two and substituting the figures "8.50";
 - (ii) by deleting the figures "18.00" where occurring in line three and substituting the figures "20.00"; and
 - (iii) by deleting the figures "2.50" where occurring in line four and substituting the figures "3.00".

By-law 254A amended.

3. Sub-bylaw (2) of by-law 254A of the principal by-laws is amended by deleting the figures "36.00" where occurring in line one of paragraph (a) and substituting the figures "40.00".

By-law 257 amended.

4. By-law 257 of the principal by-laws is amended by deleting the word "twenty" where occurring in line five and substituting the words "twenty five".

By-law 263 amended.

- (5) By-law 263 of the principal by-laws is amended—
 - (a) as to sub-bylaw (1) by-
 - (i) deleting the figures "20.00" where occurring in line six of the passage in the right hand column relating to water services and headed "Annual Fee per Boundary Service" and substituting the figures "25.00";
 - (ii) deleting the figures "20.00" in the right hand column headed "annual Fee per Boundary Service" relating to water services to all other properties and substituting the figures "25.00";
 - (iii) deleting the figures "20.00" in the right hand column headed "Annual Fee" relating to sewerage services to all other properties and substituting the figures "25.00"; and
 - (b) as to sub-bylaw (2), by deleting the figures "36.00" where occurring in line six and substituting the figures "40.00".

By-law 264 amended.

6. Sub-bylaw (2) of by-law 264 of the principal by-laws is amended by deleting the figures "17.00" where occurring in line four and substituting the figures "19.00".

By-law 267 amended.

- 7. By-law 267 of the principal by-laws is amended-
 - (a) as to item (1), by deleting the figures "17.00" in the right hand column and substituting the figures "19.00";
 - (b) as to item (2), by deleting the figures "17.00" in the right hand column and substituting the figures "19.00";
 - (c) as to item (3), by deleting the figures "17.00" in the right hand column and substituting the figures "19.00";

Schedule (continued)

- (d) as to item (3A), by deleting the figures "17.00" in the right hand column and substituting the figures "19.00"; and
- (e) as to the Note, by deleting the figures "17.00" where occurring in line nine and again in line thirteen and substituting in each case the figures "19.00".

Passed by resolution of the Metropolitan Water Supply, Sewerage, and Drainage Board at a meeting of the Board held on the 15th day of June, 1979.

The Common Seal of the Metropolitan Water Supply, Sewerage, and Drainage Board was hereunto affixed by order of the Board in the presence of—

[L.S.]

A. McA. BATTY, Chairman.

L. P. COONAN, Acting General Manager.

REPORT OF THE EGG INDUSTRY ENQUIRY OF W. A., 1973.

(Neil D. McDonald Enquirer.)

Prices-

Counter Sales-\$3.50

Mailed Local—\$4.45

Mailed Country-\$5.20

Mailed Interstate—\$6.60

- NOTICE -

LEGAL PRACTITIONERS ACT RULES OF THE BARRISTERS' BOARD

- NOW AVAILABLE -

Prices-

Counter Sales—\$0.50 Mailed—\$0.90 (within Australia)

(Extract G.G. No. 3 of 3/3/76)

SPECIAL NOTICE.

Concerning "Government Gazette" notices for publication lodged at the Government Printer's Wembley Office—notices must be lodged with "Parliamentary Papers" Salvado Road, Wembley prior to 3.00 p.m. on the Wednesday before publication.

WILLIAM C. BROWN J.P. Government Printer.

ROYAL COMMISSION INTO REPORT OF THE

GAMBLING, 1974

(Commissioner Mr. P. R. Adams, Q.C.)

Prices-

Counter Sales—\$3.00
Mailed W.A.—\$3.70
Mailed Interstate—\$3.80

REPORT OF THE HONORARY ROYAL COMMISSION OF INQUIRY INTO THE CORRIDOR PLAN FOR PERTH

(Hon. F. R. White, M.L.C. Chairman)

Prices-

Counter Sales—\$2.00

Mailed W.A.—\$2.70

Mailed Interstate—\$2.80

REPORT, PLAN AND ATLAS FOR THE METROPOLITAN REGION, PERTH AND FREMANTLE, 1955

(Stephenson-Hepburn)

Prices-

Counter Sales—\$10.50

Mailed Local—\$11.50

Mailed Country—\$12.30

Mailed Interstate—\$14.10

REPORT ON COMMITTEE OF INQUIRY INTO RESIDENTIAL CHILD CARE, SEPTEMBER, 1976 CHAIRMAN—BERYL GRANT

Prices-

Counter Sales—\$2.50.

Mailed Local—\$3.40

Mailed Country—\$4.10

Mailed Interstate—\$5.10

REPORT OF THE ROYAL COMMISSION INTO AIRLINE SERVICES IN W.A. 1975

(Commissioner Hon. Sir Reginald R. Sholl)

Prices-

Counter Sales—\$5.00 Mailed Local—\$5.90 Mailed Country—\$6.60 Mailed Interstate—\$7.60

REPORT OF THE HONORARY ROYAL COMMISSION INTO THE BEEF AND SHEEP MEATS INDUSTRY 1976.

Chairman Hon. A. V. Crane, M.L.A.

Prices-

Counter Sales—\$3.50 Mailed Local—\$4.40 Mailed Country—\$5.10 Mailed Interstate—\$6.10

REPORT OF THE

JUDICIAL ENQUIRY INTO THE WORKERS' COMPENSATION ACT OF

WESTERN AUSTRALIA SEPTEMBER 1978-JANUARY 1979 CHAIRMAN B. J. DUNN

> Counter Sales—\$2.00 Mailed W.A.—\$2.70 Mailed Interstate—\$2.80

— NOTICE — COMMITTEE OF INQUIRY INTO

RATES AND TAXES ATTACHED TO LAND VALUATION, REPORT 1975

(Mr. Gerald Keall, Chairman)

Prices-

Counter Sales—\$2.30 Mailed Local—\$3.25 Mailed Country—\$3.90 Mailed Interstate—\$4.90

LOCAL GOVERNMENT ACT, No. 84, 1960-1976

(Third Reprint approved 21/11/77) includes Amendment Act No. 124 of 1976

- NOW AVAILABLE -

Counter Sales—\$4.50 Mailed Local—\$5.45 Mailed Country—\$6.20 Mailed Interstate—\$7.60

NOTICE LOCAL GOVERNMENT ACT INDEX TO "UNIFORM BUILDING BY-LAWS 1974"

(Reprinted and Consolidated—Published in "Government Gazette", No. 49 of 1977.)

Now Available.

Prices-

Counter Sales—\$0.30 Mailed—\$0.65

U.B.B.L. 1974 (plus Index now priced).

Prices-

Counter Sales—\$3.30 Mailed Local—\$4.10 Mailed Country—\$4.90 Mailed Interstate—\$5.90

CONTENTS.

Page
Agriculture and Related Resources Act
Building Societies Act
Chief Secretary's Department 1698-9 Companies Act 1751-2 Crown Law Department 1697
Deceased Persons' Estates
Forestry
Health Department
Land Acquisitions1711Land Agents Act1682-97Land Valuers Licensing Act1698-9Lands Department1701-3Library Board1734Local Government Department1715-26Municipal By-laws1721-6
Marketing of Potatoes Act 1733 Metropolitan Region Planning 1707-10 Metropolitan Water Supply, etc. 1712-15, 1753-5 Mines Department 1738-50 Municipalities 1715-17
Notice to Mariners
Orderş in Council
Partnerships Dissolved 1752 Plant Diseases Act 1733-4 Premier's Department 1682 Proclamations 1677-8 Public Trustee 1753 Public Works Department 1710
Railways
State Energy Commission 1726-33
Fender Board 1734-7 Tenders for Government Printing 1737 Town Planning 1705-7 Freasury 1682 Frustees Act 1752-3
Wildlife Conservation Act 1700