

Governmen Bazette

OF

WESTERN AUSTRALIA

(Published by Authority at 3.30 p.m.)

No. 65]

PERTH: FRIDAY, 12th OCTOBER

[1979]

Money Lenders Act, 1912-1974.

PROCLAMATION

WESTERN AUSTRALIA,
To Wit:
WALLACE KYLE,
Governor.
[L.S.]

By His Excellency Air Chief Marshal Sir Wallace
Kyle, Knight Grand Cross of the Most Honourable
Order of the Bath, Knight Commander of the
Royal Victorian Order, Commander of the Most
Excellent Order of the British Empire, Companion
of the Distinguished Service Order, Distinguished
Flying Cross, Knight of Grace of the Most
Venerable Order of the Hospital of St. John of
Jerusalem, Governor in and over the State of
Western Australia and its dependencies in the

PURSUANT to the provisions of paragraph (f) of section 3 of the Money Lenders Act, 1912-1974, I, the Governor acting with the advice and consent of the Executive Council, do hereby exempt A.G.C. (General Finance) Limited, a bodý corporate whose registered office in Western Australia is situated at 165 Adelaide Terrace, Perth, from registration under the Money Lenders Act, 1912-1974, for a period of two years commencing on and from the 11th November, 1979.

Given under my hand and the Public Seal of the said State, at Perth, this 4th day of October, Nineteen hundred and seventy-

By His Excellency's Command,

IAN MEDCALF, Attorney General.

GOD SAVE THE QUEEN !!!

Transfer of Land Act, 1893.

PROCLAMATION

WESTERN AUSTRALIA,
To Wit:
WALLACE KYLE,
Governor.
EL.S.]

By His Excellency Air Chief Marshal Sir Wallace
Kyle, Knight Grand Cross of the Most Honourable
Order of the Bath, Knight Commander of the
Royal Victorian Order, Commander of the Most
Excellent Order of the British Empire, Companion
of the Distinguished Service Order, Distinguished
Flying Cross, Knight of Grace of the Most
Venerable Order of the Hospital of St. John of
Jerusalem, Governor in and over the State of
Western Australia and its dependencies in the
Commonwealth of Australia.

File No. 5735/50, V.5.

WHEREAS by the Transfer of Land Act, 1893, the Governor is empowered by Proclamation in the Government Gazette to revest in Her Majesty as of Her former estate all or any lands, whereof Her Majesty may become the registered proprietor; and whereas Her Majesty is now the registered proprietor of the lands described in the Schedule hereto: Now, therefore, I, the Governor with the advice and consent of the Executive Council, do by this my Preclamatics. by this my Proclamation revest in Her Majesty, Her Heirs and Successors, the land described in the Schedule hereto as of Her former estate.

Given under my hand the Public Seal of the said State, at Perth, this 4th day of October, 1979.

By His Excellency's Command,

D. J. WORDSWORTH, Minister for Lands.

GOD SAVE THE QUEEN !!!

Schedule.

File No.; Description of Land; Certificate of Title Volume; Folio.

1227/73—Portion of Geraldton Lot 1351; 1528; 490.

2363/77—Portion of Victoria Location 1932; 1531; 836.

2863/77—Portion of Avon Location 13704 being Lot 1 on Diagram 55225; 1532; 918.

1392/97—Cossack Lot 125: 1244: 468

1113/79—Portion of Cockburn Sound Location 551 being Lot 576 on Diagram 49999; 1506;

2088/60—Portion of Swan Location 2309 being part of Lot 28 on Plan 4666; 1536; 594.

1331/65-Portion of Esperance Location 80 and being Lots 9, 11, and 13 on Plan 2546; 1440; 775.

1331/65-Portion of Esperance Location 80 and being Lots 10 and 12 on Plan 2546; 1203;

1331/65—Portion of Esperance Location 80 and being Lots 6 and 7 on Plan 2546; 1205; 817.

1331/65—Portion of Esperance Location 80 and being Lot 8 on Plan 2546; 347; 87A.

1331/65—Portion of Esperance Location 80 and being Lot 3 on Plan 2546; 304; 141A.

1331/65—Portion of Esperance Location 80 and being Lot 5 on Plan 2546; 1440; 774.

1331/65—Portion of Esperance Location 80 and being Lot 1 on Plan 2546; 1209; 27.

1331/65—Portion of Esperance Location 80 and being Lot 2 on Plan 2546; 1221; 699.

Land Act, 1933-1977. PROCLAMATION

WESTERN AUSTRALIA,
To Wit:
WALLACE KYLE,
Governor.
[L.S.]
Governor.
LL.S.]

Western Australia

File No. 1838/76.

File No. 1838/76.

WHEREAS by section 31 of the Land Act, 1933-1977, the Governor may by Proclamation and subject to such conditions as may be expressed therein, classify as of Class A any lands of the Crown reserved to Her Majesty for any of the purposes specified in the said section; and whereas it is deemed expedient that Reserve No. 36205 for the purpose of "National Park and Preservation of Historic Sites" as described hereunder, should be classified as of Class A: Now, therefore I, the Governor with the advice of Executive Council do by this my Proclamation classify as of Class A the reserve described hereunder.

Given under my hand and the Public Seal of

Given under my hand and the Public Seal of Western Australia, at Perth, this 4th day of October, 1979.

By His Excellency's Command,

D. J. WORDSWORTH, Minister for Lands.

GOD SAVE THE QUEEN !!!

Schedule.

Reserve No. 36205 comprising all that portion of land as shown bordered in red on Lands and Surveys Reserve Diagram 307 containing an area of about 3341.6667 hectares.

AT a meeting of the Executive Council held in the Executive Council Chamber at Perth this 18th day of September, 1979, the following Order in Council was authorized to be issued:

Employment Agents Act, 1976.

ORDER IN COUNCIL.

WHEREAS, pursuant to section 8 of the Employment Agents Act, 1976, the Governor may by Order in Council grant to any person an exemption from any provision of that Act on such terms and conditions as the Governor thinks fit: Now, therefore, His Excellency the Governor, acting with the advice and consent of the Executive Council, hereby grants to Kennerly Nicholson Career Management Consultants of 44 Ventnor Avenue, West Perth, an exemption from those provisions of section 42 of the Employment Agents Act, 1976 which require an employment agent who refers persons seeking employment to other persons with a view to engagement to give or forward to the prospective employee a form of "Notice of Employment Officeal" upon the condition Offered", upon the condition-

- (a) that the information as to any prospective employment which might be offered to a person seeking employment and which would, but for the exemption, have had to be given in writing to that person shall be given verbally;
- (b) that upon an engagement being made as to a prospective employment in relation to the person seeking that employment, the "Notice of Employment Offered", duly signed, shall be given or forwarded to the prospective employee as required by that section; and
- (c) that an accurate office record be maintained of all information furnished to a person seeking employment, whether verbally or by a Notice, specifying the details required under the Act.

R. D. DAVIES, Clerk of the Council.

AT a meeting of the Executive Council held in the Executive Council Chambers at Perth this 4th day of October, 1979, the following Orders in Council were authorised to be issued:

Land Act, 1933-1977.

ORDERS IN COUNCIL.

WHEREAS by section 33 of the Land Act, 1933-1977, it is made lawful for the Governor to direct that any Reserve shall vest in and be held by any person or persons to be named in the order in trust for the like or other public purposes to be specified in such order; and whereas it is deemed expedient as follows:-

File No. 8806/06, V.2.—That Reserve No. 10989 should vest in and be held by the Minister of Water Supply, Sewerage and Drainage in trust for the purpose of "Water Supply (P.W.D.)".

File No. 611/11.—That Reserve No. 13306 should vest in and be held by the Western Australian Wildlife Authority in trust for the purpose of "Conservation of Flora and Fauna"

File No. 2599/29.—That Reserve No. 22199 should vest in and be held by the Western Australian Wildlife Authority in trust for the purpose of "Conservation of Flora and Fauna".

File No. 671/29.—That Reserve No. 22792 should vest in and be held by the Western Australian Wildlife Authority in trust for the purpose of "Conservation of Flora and Fauna".

File No. 4440/52. -That Reserve No. 23665 should vest in and be held by the Western Australian Wildlife Authority in trust for the purpose of "Conservation of Flora and Fauna".

File No. 1098/47.—That Reserve No. 24789 should vest in and be held by the Western Australian Wildlife Authority in trust for the purpose of "Conservation of Flora and Fauna".

File No. 1204/60.—That Reserve No. 26052 should vest in and be held by the Shire of Wanneroo in trust for the purpose of "Public Recreation".

File No. 639/67.—That Class "A" Reserve No. 28537 should vest in and be held by the Shire of Busselton in trust for the purpose of "Parklands and Public Open Space".

File No. 2863/77.—That Reserve No. 35924 should vest in and be held by the Minister of Water Supply, Sewerage and Drainage in trust for the purpose of "Tank Site".

File No. 3102/78.—That Reserve No. 35927 should vest in and be held by the Shire of Greenough in trust for the purpose of "Drain".

File No. 3492/78.—That Reserve No. 36035 should vest in and be held by the Shire of Wanneroo in trust for the purpose of "Public Recreation".

File No. 3130/78.—That Reserve No. 36036 should vest in and be held by the Shire of Wanneroo in trust for the purpose of "Public Recreation".

File No. 3129/78.—That Reserve No. 36151 should vest in and be held by the City of Melville in trust for the purpose of "Drain".

File No. 3146/78.—That Reserve No. 36153 should vest in and be held by the City of Melville in trust for the purpose of "Public Recreation".

File No. 1838/76.—That Class "A" Reserve No. 36205 should vest in and be held by the National Parks Authority of Western Australia in trust for the purpose of "National Park and Preservation" of Historic Sites".

File No. 684/79.—That Reserve No. 36236 should vest in and be held by the Minister of Water Supply, Sewerage and Drainage in trust for the purpose of "Sewage Treatment Works Site".

File No. 3446/76.—That Reserve No. 36297 should vest in and be held by the Shire of Kalamunda in trust for the purpose of "Public Recreation".

File No. 3448/76.—That Reserve No. 36298 should vest in and be held by the Shire of Kalamunda in trust for the purpose of "Community Hall Site".

File No. 2434/78.—That Reserve No. 36308 should vest in and be held by the City of Stirling in trust for the purpose of "Public Recreation".

File No. 535/78.—That Reserve No. 36310 should vest in and be held by the Town of Armadale in trust for the purpose of "Drain".

File No. 1326/78.—That Reserve No. 36313 should vest in and be held by the Minister of Water Supply, Sewerage and Drainage in trust for the purpose of "Water Supply".

File No. 2213/77.—That Reserve No. 36315 should vest in and be held by the Shire of Waroona in trust for the purpose of "Rubbish Disposal Site".

File No. 2587/79.—That Reserve No. 36317 should vest in and be held by the Shire of Toodyay in trust for the purpose of "Bridge".

File No. 2631/79.—That Reserve No. 36319 should vest in and be held by the Town of Albany in trust for the purpose of "Public Access Way".

File No. 1227/73.—That Reserve No. 36321 should vest in and be held by the Town of Geraldton in trust for the purpose of "Drain".

File No. 2363/77.—That Reserve No. 36322 should vest in and be held by the Minister of Water Supply, Sewerage and Drainage in trust for the purpose of "Water Supply Booster Pump Station

File No. 881/11, V.2.—That Reserve No. 36324 should vest in and be held by the Western Australian Wildlife Authority in trust for the purpose of "Conservation of Flora and Fauna".

Now, therefore, His Excellency the Governor, by and with the advice and consent of the Executive Council, does hereby direct that the beforementioned Reserves shall vest in and be held by the abovementioned bodies in trust for the purposes aforesaid, subject nevertheless to the powers reserved to him by section 37 of the said Act.

R. D. DAVIES, Clerk of the Council.

Land Act. 1933-1977.

ORDERS IN COUNCIL.

WHEREAS by section 33 of the Land Act, 1933-1977, it is made lawful for the Governor to direct that any Reserve shall vest in and be held by any person or persons to be named in the Order, in trust for any of the purposes set forth in section 29 of the said Act, or for the like or other public purposes to be specified in such Order and with power of leasing; and whereas it is deemed expedient as follows:—

File No. 740/13, V.3.—That Reserve No. 14789 should vest in and be held by the Town of Albany in trust for the purpose of "Recreation".

File No. 3447/76.—That Reserve No. 36299 should vest in and be held by the Shire of Kalamunda in trust for the purpose of "Pre-School Centre Site"

File No. 2630/79.—That Reserve No. 36320 should vest in and be held by the Town of Albany in trust for the purpose of "Caravan Park and Camping".

Now, therefore, His Excellency the Governor, by and with the advice and consent of the Executive Council, does hereby direct that the beforementioned Reserves shall vest in and be held by the abovementioned bodies in trust for the purposes aforesaid with power to the said bodies subject to the approval in writing of the Minister for Lands to each and every lease or assignment of lease being first obtained, to lease the whole or any portion thereof for any term not exceeding 21 years from the date of the lease, subject nevertheless to the powers reserved to me by section 37 of the said Act; provided that no such lease or assignment of lease shall be valid or operative until the approval of the Minister for Lands, or an officer authorised in that behalf by the Minister, has been endorsed on the Lease Instrument, or Deed of Assignment, as the case may be.

> R. D. DAVIES, Clerk of the Council.

Land Act, 1933-1977. ORDER IN COUNCIL.

File No. 3430/63.

WHEREAS by section 33 of the Land Act, 1933-1977, it is made lawful for the Governor to direct that any Reserve shall vest in and be held by any person or persons to be named in the Order, in trust for any of the purposes set forth in section 29 of the said Act, or for the like or other public purposes to be specified in such Order and with power of leasing; and whereas it is deemed expedient that Reserve No. 27945 should vest in and be held by the Shire of Bayswater in trust for the purpose of "Public Utilities Services and Park".

Now, therefore, His Excellency the Governor, by and with the advice and consent of the Executive Council, does hereby direct that the beforementioned Reserve shall vest in and be held by the Shire of Bayswater in trust for "Public Utilities Services and Park" with power to the said Shire of Bayswater subject to the approval in writing of the Minister for Lands to each and every lease or assignment of Lands to each and every lease or assignment of lease being first obtained, to lease the whole or any portion thereof for any term not exceeding five (5) years from the date of the lease, subject nevertheless to the powers reserved to me by section 37 of the said Act; provided that no such lease or assignment of lease shall be valid or operative until the approval of the Minister for Lands, or an officer authorised in that behalf by the Minister, has been endorsed on the Lease Instrument, or Deed of Assignment, as the case may be.

> R. D. DAVIES, Clerk of the Council.

Forests Act, 1918.

ORDER IN COUNCIL.

Forests File 108/73; Lands File 3983/27, V.5.

WHEREAS by the Forests Act, 1918, it is provided that the Governor may by Order in Council dedicate any Crown lands as State Forests within the meaning and for the purpose of that Act: Now therefore, His Excellency the Governor with the advice and consent of the Executive Council doth hereby dedicate the area described in the schedule hereto as an addition to State Forest No. 22 within the meaning and for the purposes of the said Act.

R. D. DAVIES, Clerk of the Council.

Schedule.

All that portion of closed road bounded by lines starting from the northeastern corner of the western severance of Murray Location 755 and extending 10 degrees 8 minutes, 4.83 metres; thence 17 degrees 6 minutes, 98.27 metres; thence 346 degrees 54 minutes, 718.15 metres; thence 302 degrees 44 minutes, 140.98 metres, thence 339 degrees 37 minutes, 33.51 metres; thence 122 degrees 44 minutes, 175.94 metres; thence 126 degrees 54 minutes, 731.75 metres; thence 197 degrees 6 minutes, 102.47 metres; and thence 270 degrees, 20.44 metres to the starting point containing an area of 1.984 2 hectares. (Public Plan Peel 10 000/5.3.)

Metropolitan Water Supply, Sewerage, and Drainage Act, 1909-1978.

Metropolitan Sewerage.

ORDER IN COUNCIL.

M.W.B. 569795/79.

WHEREAS the Metropolitan Water Supply, Sewerage, and Drainage Act, 1909-1978, it is provided that, subject to the provisions of the Act, the Metropolitan Water Supply, Sewerage and Drainage Board shall, with the approval of the Governor, have power to construct, provide and extend Water Works, Sewerage Works and Metropolitan Main Drainage Works; and whereas the preliminary requirements of the said act have been complied with and the plan in respect of the works hereinafter mentioned has been submitted to and approved by the Governor in Council: Now, therefore, His Excellency the Governor by and with the advice and consent of the Executive Council, does hereby empower the Metropolitan Water Supply, Sewerage and Drainage Board to undertake the construction of the following works under the said Act, namely:—

City of Melville.

- (a) Rising Main from Cranford Avenue to Scouler Way for Victoria Park Main Pumping Station—Armagh Street.
- (b) Gravity Sewer for Reticulation area Bateman 3F.

Land adjacent to Kwinana Freeway extension in Selway Road, Noalimba Migrant Hostel, Scouler Way.

(a) A section of a single and duplicate nine hundred and fourteen millimetre outside diameter steel rising main commencing at the corner of Cranford Avenue and Selway Road and proceeding in a general southerly and westerly direction along the eastern then southern side of Selway Road to the western side of Bateman Road; thence southerly across Leach Highway to and across Part Loc. 27 being Vacant Crown Land and continuing in a general southerly direction adjacent to Kwinana Freeway Extension boundary across Part Loc. 27 being Vacant Crown Land to a point on the eastern side of Scouler Way.

(b) A section of two hundred and thirty millimetre gravity sewer commencing near the centre of Freeth Way opposite Lot 397 and proceeding in a westerly direction under the proposed Kwinana Freeway extension terminating on the eastern side of Selway Road opposite Location 1425 as shown on plan M.W.B. 16380.

This Order in Council shall take effect from the 12th day of October, 1979.

R. D. DAVIES, Clerk of the Council.

Local Government Act, 1960-1978. Shire of Lake Grace.

Declaration of Area for Differential Rating.

ORDER IN COUNCIL.

LG: LG-5-1.

WHEREAS it is provided by subsection (4) of section 548 of the Local Government Act, 1960-1978, that the Governor may at the request of a council of a municipality by order declare portion of its district to be an area within which the council may impose, in respect of the rateable property therein, a greater rate than that which it imposes elsewhere in the district; And whereas such an order was made and published in the Government Gazette of 10th December, 1976, in respect of the municipality of the Shire of Lake Grace; and whereas that municipality has requested that the portion of its district described in Schedules A and B hereto be declared an area within which the council may impose, in respect of the rateable property therein, a greater rate than that which it imposes elsewhere, in lieu of the existing declared area; and whereas it is provided by subsection (2) of section 691 of the Local Government Act, 1960-1978, that a power given to make Orders includes power from time to time to revoke those Orders. Now therefore, His Excellency the Governor, acting with the advice and consent of the Executive Council does hereby:—

- (i) cancel the Order in Council published in the Government Gazette of 10th December, 1976;
- (ii) declare that portion of the district of the municipality of the Shire of Lake Grace, described in Schedules A and B hereto, as an area within which the Lake Grace Shire Council may impose, in respect of the rateable property therein, a greater rate than that which it imposes elsewhere in the district.

R. D. DAVIES, Clerk of the Council.

Schedule A.

All that portion of land bounded by lines starting from the intersection of the centre line of Franks Street with the prolongation westerly of the northern boundary of Lake Grace Lot 184 and extending easterly to and along that boundary and the northern boundary of Lot 183 to its northeastern corner; thence northerly to and northerly and easterly along boundaries of Lot 171 and easterly along the northern boundary of Lot 172 to the northwestern corner of Lot 173; thence easterly and southerly along boundaries of that lot and onwards to the northwestern corner of Lot 179; thence easterly along the northern boundaries of that lot and Lots 178 and 177 and onwards to the centre line of Vernon Street; thence southerly along that centre line and onwards to the centre line of Bennett Street; thence easterly along that centre line to the prolongation northerly of the eastern boundary of Lot 212, thence southerly to and along that boundary to its southeastern corner; thence southerly to the northeastern corner of Lot 217; thence southerly along the eastern boundary of that lot and onwards to the centre line of Absolon Street; thence westerly along that centre line to the prolongation southerly of the

centre line of Dunham Street; thence northerly to and along that centre line to the prolongation easterly of the southern boundary of Lot 248; thence westerly to and westerly, northerly and easterly along boundaries of that lot and easterly along the northern boundary of Lot 308 and onwards to the centre line of Dunham Street; thence northerly along that centre line and onwards to the centre line of Bennett Street; thence westerly along that centre line to the centre line of Franks Street and thence northerly along that centre line to the starting point.

Schedule B.

All that portion of land comprising Lot 27 of Williams Locations 11841 and 14092 and lot 28 of Location 11841 as shown on Land Titles Office Diagram 48448.

(Lands and Surveys Public Plan Lake Grace 06.17.)

AUDIT ACT, 1904.

(Section 33.)

The Treasury, Perth, 2nd October, 1979.

IT is hereby published for general information that the following persons have been appointed as certifying officers:—

- A. F. Cockroft for the State Housing Commission from 27/8/79 until 28/9/79.
- D. W. Williams for the State Government Insurance Office from 3/9/79 until 14/9/79.
- D. Calabrese for the State Government Insurance Office from 3/9/79 until 2/12/79.
- P. M. Wilkes for the Forests Department from 31/8/79 until 31/12/79.
- R. J. Worth for the Chief Secretary's Department from 20/8/79 until 7/9/79.

and that the appointment of J. A. Lynch as a certifying officer for the State Housing Commission has been cancelled as from 24th August, 1979.

L. E. McCARREY, Under Treasurer.

LAND AGENTS ACT, 1921.

Application for Licence in the First Instance.

To the Court of Petty Sessions at Perth:

I, RODNEY MICHAEL KEOWN, of 55 Goldsworthy Road, Claremont, W.A., 6010, Manager, having attained the age of twenty-one years, hereby apply on my behalf for a licence to carry on the business of a land agent under the Land Agents Act, 1921. The principal place of business will be at 44 St. George's Terrace, Perth.

Dated the 25th day of September, 1979.

R. M. KEOWN, Signature of Applicant.

Appointment of Hearing.

I hereby appoint the 13th day of November, 1979, at 2.15 o'clock in the afternoon as the time for the hearing of the foregoing application at the Court of Petty Sessions at Perth.

Dated the 4th day of October, 1979.

K. W. SHEEDY, Clerk of Petty Sessions.

Objection to the granting of the application may be served on the applicant and the Clerk of Petty Sessions at any time prior to seven days before the date appointed for the hearing.

LAND AGENTS ACT. 1921.

Application for Licence in the First Instance.

To the Court of Petty Sessions at Perth:

I, ELIAHU ZOHAR, of 135 Howes Crescent, Dianella, Accountant, having attained the age of twenty-one years, hereby apply on my behalf for a licence to carry on the business of a land agent under the Land Agents Act, 1921. The principal place of business will be at 135 Howes Crescent, Dianella.

Dated the 25th day of September, 1979.

E. ZOHAR, Signature of Applicant.

Appointment of Hearing.

I hereby appoint the 13th day of November, 1979, at 2.15 o'clock in the afternoon as the time for the hearing of the foregoing application at the Court of Petty Sessions at Perth.

Dated the 4th day of October, 1979.

K. W. SHEEDY, Clerk of Petty Sessions.

Objection to the granting of the application may be served on the applicant and the Clerk of Petty Sessions at any time prior to seven days before the date appointed for the hearing.

LAND AGENTS ACT, 1921.

Application for Transfer of a Licence.

To the Court of Petty Sessions at Perth:

I, TREVOR WILLIAM GRANT, of 16 Greenacre Street, Dianella 6062 hereby apply on my own behalf for the licence currently issued to Trevor William Grant as nominee of Grant & Associates Pty. Ltd. to be transferred to me to carry on business as a Land Agent at Shop 34, Warwick Grove Shopping Centre, Beach Road, Warwick 6024.

Dated the 5th day of October, 1979.

T. W. GRANT, Signature of Applicant (Transferee).

I, Trevor William Grant, concur in this applica-

T. W. GRANT, Director.

K. GRANT, Director.

Grant & Associates Pty. Ltd. Signature of Transferors.

Appointment of Hearing.

I hereby appoint the 13th day of November, 1979, at 2.15 o'clock in the afternoon as the time for the hearing of the foregoing application at the Court of Petty Sessions at Perth.

Dated the 9th day of October, 1979.

K. W. SHEEDY, Clerk of Petty Sessions.

Objection to the granting of the licence may be served on the applicant and the Clerk of Petty Sessions at any time prior to seven days before the date appointed for the hearing.

LAND AGENTS ACT, 1921.

Application for Transfer of a Licence.

To the Court of Petty Sessions at Fremantle:

I, TREVOR CHARLES SWEETING, of 3 Bellairs Road, Kardinya, W.A. 6163, hereby apply on behalf of a firm Trevor Sweeting & Associates, the partners of which are: Trevor Charles Sweeting and Valerie Patricia Sweeting, for the licence currently issued to Trevor Charles Sweeting to be transferred to me to carry on business as a Land Agent at 3 Bellairs Road, Kardinya.

Dated the 9th day of October, 1979.

TREVOR SWEETING, Signature of Applicant (Transferee).

I, Trevor Charles Sweeting, concur in this application.

TREVOR SWEETING, Signature of Transferor.

Appointment of Hearing.

I hereby appoint the 27th day of November, 1979, at 9.30 o'clock in the forenoon as the time for the hearing of the foregoing application at the Court of Petty Sessions at Fremantle.

Dated the 9th day of October, 1979.

D. MANEA, Clerk of Petty Sessions.

Objection to the granting of the licence may be served on the applicant and the Clerk of Petty Sessions at any time prior to seven days before the date appointed for the hearing.

LAND AGENTS ACT, 1921.

Application for Transfer of a Licence.

To the Court of Petty Sessions at Perth:

I, DONALD WILLIAM ALLEN of 29 Strathyre Drive, Duncraig, hereby apply on behalf of a firm Don Allen Real Estate, the partners of which are: Donald William Allen and Jennifer Doreen Allen, for the licence currently issued to Donald William Allen, to be transferred to me to carry on business as a Land agent at 82 Reserve St., Wembley.

Dated the 1st day of October, 1979.

D. W. ALLEN, Signature of Applicant (Transferee).

I, Donald William Allen, concur in this application.

D. W. ALLEN, Signature of Transferor.

Appointment of Hearing.

I hereby appoint the 6th day of November, 1979, at 2.15 o'clock in the afternoon as the time for the hearing of the foregoing application at the Court of Petty Sessions at Perth.

Dated the 2nd day of October, 1979.

K. W. SHEEDY, Clerk of Petty Sessions.

Objection to the granting of the licence may be served on the applicant and the Clerk of Petty Sessions at any time prior to seven days before the date appointed for the hearing.

Western Australia.

FINANCE BROKERS CONTROL ACT, 1975.

(Sections 24 and 27.)

Application for Finance Brokers Licence by Individual.

To The Registrar, Finance Brokers Supervisory Board.

I, HERBERT KENNETH HUNTER of 3 Decima Street, North Innaloo, W.A. 6018, hereby apply for a Finance Brokers Licence under the Finance Brokers Control Act, 1975. My address for service of notices in respect of this application is 3 Decima Street, North Innaloo, W.A. 6018.

Dated this 18th day of September, 1979.

Signed H. K. HUNTER.

Appointment of Hearing.

I hereby appoint the 7th November, 1979, at 9.00 o'clock in the forenoon as the time for hearing the foregoing application at the Offices of the Finance Brokers Supervisory Board, 184 St. George's Terrace, Perth.

per C. A. FITZGERALD, Registrar, Finance Brokers Supervisory Board.

Objection to the granting of this licence shall be in the approved form and may be served on the applicant and the Registrar at any time prior to seven days before the date appointed for the hearing.

Western Australia.

FINANCE BROKERS CONTROL ACT, 1975.

(Sections 24 and 27.)

Application for Finance Brokers Licence by Individual.

To The Registrar, Finance Brokers Supervisory Board.

I, BRYAN JAMES SPURGE, of 84 Marlock Drive, Greenwood, 6024, hereby apply for a Finance Brokers Licence under the Finance Brokers Control Act, 1975. My address for service of notices in respect of this application is Suite 6, 162 Burswood Road, Victoria Park, W.A. 6100.

Dated this 10th day of September, 1979. Signed B. J. SPURGE.

Appointment of Hearing.

I hereby appoint the 7th November, 1979, at 9.00 o'clock in the forenoon as the time for hearing the foregoing application at the Offices of the Finance Brokers Supervisory Board, 184 St. George's Terrace, Perth.

per C. A. FITZGERALD, Registrar, Finance Brokers Supervisory Board.

Objection to the granting of this licence shall be in the approved form and may be served on the applicant and the Registrar at any time prior to seven days before the date appointed for the hearing.

Western Australia.

AUCTION SALES ACT, 1973-1978.

Application for a General Licence

To the Stipendiary Magistrate at Fremantle Court of Petty Sessions:

I, TREVOR CHARLES SWEETING, now residing at 3 Bellairs Road, Kardinya, and carrying on business at 3 Bellairs Road, Kardinya, and having attained the age of eighteen years, do hereby apply for the grant of a general licence to act as and carry on the business of, an auctioneer throughout the State in relation to all classes of business to which the Auction Sales Act, 1973, applies (for the benefit of Trevor Sweeting and Associates of 3 Bellairs Road, Kardinya, a firm of which I am a partner, which consents to this application).

Dated the 9th day of October, 1979.

TREVOR SWEETING, Signature of applicant. TREVOR SWEETING & ASSOCIATES, Consents to this application.
TREVOR SWEETING, Authorised person for firm or corporation.

The application will be heard before the Fremantle Court at Fremantle on the 27th day of November, 1979, at 9.30 o'clock in the forenoon.

D. MANEA,

Clerk of Petty Sessions.

A person wishing to object to this application should lodge with the clerk of the above Court and serve on the applicant or his authorised representative, at least seven days before the date appointed for the hearing, a notice stating the grounds of the objection.

PUBLIC SERVICE ARBITRATION ACT, 1966-1978

Corrigenda

DETERMINATION—NATIONAL TRUST OF AUSTRALIA (W.A.) ADMINISTRATIVE, CLERICAL AND GENERAL OFFICERS

It is hereby notified that the above determination as published in the Government Gazette No. 62 of September 28, 1979, has been amended as follows.

The information set out in the determination hereunder is substituted for the determination aforementioned.

PURSUANT to Section 12 of the Public Service Arbitration Act, 1966–78, the National Trust of Australia (W.A.) hereby gives notice that the titles, salaries or salary ranges allocated to offices and salary within each salary range allocated to officers covered by the National Trust of Australia (W.A.)—Administrative, Clerical and General Officers, Salaries Allowances and Conditions Agreement 1979, No. 12, of 1979 as at November 1, 1978 shall be in accordance with the following determination:—

ADMINISTRATIVE AND CLERICAL OFFICERS

Title of Office			Name of C	Classification 31/10/78 1/11/78		Salary (Excluding Allowances)		
								\$
Chief Executive Officer			 	Clement R. H.		 C-II-11	C-II-11	18 483
Administrative Officer			 	Armitage N. J.		 C-II-3	C-II-3	11 632
C.E.O.'s Secretary			 	Shelbourne B. A.		 C-III-2	C-III-2	9 307
Clerk Typist			 	Henderson K. L.		 C-V	C-V	8 231
Clerk Typist			 	Hill-Harrison D.		 C-V	C-V	8 231

STIPENDIARY MAGISTRATES ACT,

1957-1979.

Notice.

HIS Excellency the Governor acting with the advice and consent of the Executive Council and under the Stipendiary Magistrates Act, 1957-1979 has been pleased to appoint David Wilford Walsh to be a stipendiary magistrate for a period of four months commencing on the 1st November, 1979.

IAN MEDCALF. Attorney General.

LAW REFORM COMMISSION ACT, 1972-1978.

Crown Law Department, Perth, 9th October, 1979.

HIS Excellency the Governor, acting with the advice and consent of the Executive Council and under the Law Reform Commission Act, 1972-1978 has been pleased to appoint Henry Hall Jackson, who is a barrister and solicitor of the Supreme Court of Western Australia of not less than eight years standing, to be a full-time member of the Law Reform Commission of Western Australia for a period of three years commencing on the 3rd January, 1980.

R. M. CHRISTIE, Under Secretary for Law. METROPOLITAN WATER SUPPLY, SEWERAGE, AND DRAINAGE ACT, 1909 AND AMENDMENTS.

Notice of Sale.

WHEREAS the Metropolitan Water Supply, Sewerage and Drainage Board has certified that under the provisions of the Metropolitan Water Supply, Sewerage, and Drainage Act, 1909, and amendments, the sum of four hundred and seventy-four dollars twelve cents is now due and unpaid by Leos Pty. Ltd. as owner, under contract of sale, of that piece of land whereof Whitfords Beach Pty. Ltd. is the registered proprietor, situated Lot 209, Venus Way, Hillarys and described in certificate of title Volume 1438, Folio 64, containing 728 square metres more or less, being arrears of rates and interest due to such Board in respect of such land, and whereas such Board has required me, after the expiration of three months from the date hereof, to issue my warrant of execution against such land unless the moneys hereinafter mentioned are sooner paid; This is to give notice that in pursuance of such certificate I shall issue my warrant of execution accordingly at the expiration of three months from the date hereof unless the abovementioned sum and all rates accrued due on the land from the twenty-seventh day of September, 1979 (date of certificate), and all expenses incurred are sooner paid.

Dated at Perth this 28th day of September, 1979.

[L.S.]

C. F. ROBERTS, Clerk of the Local Court at Perth. METROPOLITAN WATER SUPPLY, SEWERAGE AND DRAINAGE ACT, 1909, AND AMENDMENTS.

Notice of Sale.

WHEREAS the Metropolitan Water Supply, Sewerage, and Drainage Board has certified that under the provisions of the Metropolitan Water Supply, Sewerage, and Drainage Act, 1909, and amendments, the sum of six hundred and thirty two dollars twenty two cents is now due and unpaid by H. H. Wheatley (Deceased) as the owner of that piece of land whereof H. H. Wheatley is the registered proprietor, situated in Lots 70 and 72 Clayton Road, Bellevue, and described in certificate of title Volume 251, Folio 100, containing 1 rood each more or less, being arrears of water rates and interest due to such Board in respect of such land, and whereas such Board has required me, after the expiration of three months from the date hereof, to issue my warrant of execution against such land unless the moneys hereinafter mentioned are sooner paid: This is to give notice that in pursuance of such certificate I shall issue my warrant of execution accordingly at the expiration of three months from the date hereof unless the abovementioned sum and all rates accrued due on the land from the 27th day of September, 1979 and all expenses incurred are sooner paid.

Dated at Midland this 1st day of October, 1979.

E. W. DWYER, Clerk of the Local Court at Midland.

METROPOLITAN WATER SUPPLY, SEWERAGE, AND DRAINAGE ACT, 1909, AND AMENDMENTS.

Notice of Sale.

WHEREAS the Metropolitan Water Supply, Sewerage, and Drainage Board has certified that under the provisions of the Metropolitan Water Supply, Sewerage, and Drainage Act, 1909, and amendments, the sum of one hundred and fifteen dollars eighty six cents is now due and unpaid by Iliza Budimar as the owner of that piece of land whereof Iliza Budimar is the registered proprietor, situated in Lot 67 Muriel Street, Midland and described in certificate of title Volume 96, Folio 187A, containing one rood and sixteen perches more or less being arrears of water rates and interest due to such Board in respect of such land, and whereas such Board has required me, after the expiration of three months from the date hereof, to issue my warrant of execution against such land unless the moneys hereinafter mentioned are sooner paid: This is to give notice that in pursuance of such certificate I shall issue my warrant of execution accordingly at the expiration of three months from the date hereof unless the abovementioned sum and all rates accrued due on the land from the 27th day of September, 1979 and all expenses incurred are sooner paid.

Dated at Midland this 1st day of October, 1979.

E. W. DWYER, Clerk of the Local Court at Midland.

HEALTH ACT, 1911-1978.

Department of Health and Medical Services,

Perth, 3rd October, 1979.

PHD. 1522/62.

THE appointment of R. L. Wells as Health Surveyor to the Town of Armadale as from 1st October, 1979, is hereby approved.

J. C. McNULTY, Commissioner of Public Health and Medical Services. HEALTH ACT, 1911-1978.

Department of Health and Medical Services, Perth, 3rd October, 1979.

PHD. 1522/62.

THE cancellation of the appointment of R. G. Bayliss as Health Surveyor to the Town of Armadale as from 15th September, 1979, is hereby notified

J. C. McNULTY, Commissioner of Public Health and Medical Services.

HEALTH ACT, 1911-1978.

Department of Health and Medical Services, Perth, 4th October, 1979.

PHD. 1643/62.

THE appointment of R. J. Thacker as Health Surveyor to the Shire of Kondinin is approved.

J. C. McNULTY, Commissioner of Public Health and Medical Services.

HEALTH ACT, 1911-1978.

Department of Health and Medical Services, Perth, 10th October, 1979.

PHD. 1594/62; Ex. Co. 2863.

HIS Excellency the Governor in Council has appointed, pursuant to section 216 of the Health Act, 1911-1978, a Food and Drug Advisory Committee consisting of:—

Dr. J. C. McNulty, Commissioner of Public Health and Medical Services,

Mr. R. C. Gorman, Government Analyst, while they are appointed to these two positions and the following persons are appointed for the period ending 31st August, 1980:—

Dr. A. Henderson, Bacteriologist. Mr. P. Plumb, Trade Representative. Mr. D. O. Chisholm, Trade Representative.

> J. C. McNULTY, Commissioner of Public Health and Medical Services.

LIST OF STOLEN PROPERTY FOR SALE AT POLICE AUCTION.

THE following unclaimed, stolen and found property is to be sold by public auction on Saturday morning, 3rd November, 1979, at the Kalgoorlie Police Station.

Folio; Description of Property.

40/77—1 brown suitcase, 2 radio speakers, 3 knives, assorted cassette tapes, 1 blue overnight bag, sundry clothing items.

118/77—1 cassette tape.

141/77—1 silver folding purse, 3 x 18 c stamps, 1 x lottery ticket.

68/78-1 x black leather jacket.

76/78-1 x red torch.

100/78—1 x Sanyo radio cassette, 1 x water bottle.

104/78—1 x black crash helmet.

106/78—1 x wheel trim.

116/78—1 x gent's white metal wrist watch.

121/78—1 blue bag containing assorted clothing.

122/78—1 x check blanket.

123/78—1 x bone handled knife.

124/78—1 x yellow metal lady's ring, 1 x yellow metal lady's ring, 1 x yellow metal ring, 1 x yellow metal ring.

- 150/78-1 x brown leather wallet.
- 151/78—1 x orange lady's purse.
- 152/78—1 x red wallet, 1 x tie.
- 153/78—11 x Export stubbies.
- 154/78-1 x brown shoulder bag.
- 155/78—1 x roo skin purse.
- 156/78—1 x blue purse.
- 157/78—1 x 10 metres plastic tape measure.
- 158/78—1 x blue photo album.
- 159/78-1 x gent's wrist watch.
 - 3/79—1 x nurse's watch, "Bifora" make.
 - 7/79—1 x surfboard, 1 x bag containing assorted clothing.
 - 8/79—1 x red blanket, 1 x pillow and case, 1 pair brown Scholls, 1 blue thong, 1 blue windcheater, 1 x multi coloured socks.
- 9/79—1 green suitcase containing assorted clothing,
- 10/79—1 x red and white Qantas bag containing sundry clothing.
- 11/79-1 x black handbag.
- 12/79—1 x cardboard box containing 1 box jewellery and quantity of household ornaments.
- 34/79—1 x hammer, 2 x jumper leads.
- 35/79-1 x brown leather money pouch.
- 36/79-1 x pigskin wallet.
- 37/79-1 x 12 volt Galaxy car radio.
- 38/79—1 x glomesh purse.
- 39/79—1 x orange metal cash box.
- 40/79—1 x metal box mounted on steel spike.
- 41/79—1 x lady's "Timex" watch.
- 42/79—1 x gent's "Citizen" watch.
- 44/79—1 x child's blue windcheater, 1 x pair pink woollen rompers.
- 45/79—1 x "Astrox" tripod in black case.
- 46/79-1 x gent's "Citizen" watch.
- 49/79—1 x white metal "Paper Mate" pen.
- 50/79—1 x pocket watch, 1 x white metal ring, 1 x key, 2 x rings, one with red stones, 2 keys on a ring, 1 x padlock, 1 x pair lady's reading glasses, 1 x brown wallet, 1 x yellow metal chain and cross, 1 x silver metal ring.
- 51/79—1 x yellow metal ring, 1 x pair sunglasses, 1 x pair glasses, 3 sets keys, 1 x fob watch and chain, 1 x bone coloured purse, 1 white metal watch, 1 earring and one cross, 1 watch and yellow leather band, 1 white metal watch, 1 yellow metal ring, 1 silver metal purse.
- 52/79—1 yellow metal earring, 1 keyholder and three keys, 1 white metal ring, 1 yellow metal earring, 1 white metal watch, blue band, 1 pair yellow metal earrings, 1 yellow metal chain, 2 yellow metal broken rings.
- 58/79—1 x white metal knife.
- 59/79—1 x bag tools, 1 x yellow jack and 2 pieces jack handle.
- 60/79—2 x yellow and brown cushions, 1 x green and black travel rug.
- 64/79—1 Ford wheel jack, 1 wheel brace, 1 wheel spanner.
- 67/79-1 x radio cassette. 1 cassette tape.
- 70/79-1 x white and orange lady's purse.
- 45/75—1 x carving knife.
- 124/76—1 x bar generator.
- 95/77—1 x child's blue frame bike.
- 117/77—1 x yellow metal "Elite" cigarette lighter.
- 121/77—1 x 26 in boy's scrambler pushbike.
- 127/77-1 x 20 in pushcycle.
- 129/77—1 x 28 in red pushcycle.
- 10/78—1 x 28 in blue "Olympic" pushcycle.
- 11/78—1 x hand hatchet.
- $20/78-1 \times 28$ in gent's pushcycle.

- 22/78—1 x orange toolbox containing sundry tools.
- 32/78—1 x child's red frame pushcycle.
- 35/78—1 x yellow metal cigarette lighter, 1 x radio.
- 46/78—1 pair blue denim jeans.
- 55/78—1 x child's red pushcycle.
- 60/78—1 x black money box, cassette tapes, 2 x watches.
- 64/78—1 x double blanket, 2 purple rugs, 1 x crash helmet.
- 88/78—1 x blue dragstar pushcycle.
- 89/78—1 x 24 in blue "Malvern Star" pushcycle.
- 90/78—1 x 20 in gold "Malvern Star" pushcycle.
- 91/78—1 x 26 in blue pushcycle.
- 92/78—1 x black chopper pushcycle.
- 94/78—2 x "Don" starting pistols, 2 broken stop watches.
- 95/78—1 x "Kanga" jackhammer box containing quantity of tools.
- 96/78—20 in "Malvern Star" dragstar pushcycle.
- 97/78—1 x 24 in green pushcycle.
- 101/78—Brown cassette case containing 23 cassette tapes.
- 102/78—1 x girl's blue pushcycle.
- 103/78-1 x "Petri" make 35 mm camera.
- 104/78—1 x 20 in green "Malvern Star" pushcycle.
- 105/78—38 assorted packets cigarettes, 10 assorted packets tobacco, 3 wiper blades, 1 claw hammer, 1 hacksaw, 1 gas handset and fittings.
- 106/78-1 red "Indi" pushcycle.
- 107/78—1 pair "Texspring" sheets.
- 2/79—1 x 20 in purple dragstar.
- 3/79—1 x yellow dragstar bike frame.
- 4/79—1 "Indi" yellow pushcycle.
- 9/79-1 x red pushcycle.
- 10/79—Quantity of kitchen plastic toys.
- 12/79—1 "Casio" electronic calculator.
- 14/79—1 blue dragstar pushcycle.
- 43/79—1 "Smiths" pocketwatch.
- 44/79—1 "Sharp" calculator, 1 x plastic container, 1 brown suitcase containing clothing, 4 woollen blankets, 1 pair "Polaroid" glasses, 1 15 in spanner, 1 "Wattmaster" cassette and 2 tapes, 1 "Wattmaster" stereo speaker.
- 54/79-1 x guitar.

FORFEITURES.

THE following leases and licences together with all rights, title and interest therein have this day been forfeited to the Crown under the Land Act, 1933-1977 for the reasons stated.

Name; Lease or Licence; District; Reason; Corres. No.; Plan.

- Ladyman, G. R.; 338/14141; Karratha Lot 1742; Non-payment of instalments; 3308/78; 29:27.
- Trickey, K. H. & C. M.; 3116/6904; Port Hedland Lot 3791; Non-payment of service premium and non compliance with conditions; 1984/78; 24:26.
 - 10th October, 1979.

B. L. O'HALLORAN, Acting Under Secretary for Lands.

LAND ACT, 1933-1977.

Reserves.

Department of Lands and Surveys, Perth, 12th October, 1979.

HIS Excellency the Governor in Executive Council has been pleased to set apart as Reserves the land described below for the purposes therein set forth.

File No. 684/79.

ALBANY.-No. 36236 (Sewage Treatment Works Site), Lot No. 1328 (10.000 7 hectares). (Diagram 83423, Plan Redmond 254-4 (Collingwood Street).)

(The notice which appeared in the Government Gazette dated 31st August, 1979, page 2620 under heading "Albany" and being Reserve No. 36237 is hereby cancelled).

File No. 2631/79

ALBANY.—No. 36319 (Public Access Way), Lot No. 1339 (1142 square metres). (Reserve Diagram 312, Plan A30-4 (Flinders Parade).)

ALBANY.—No. 36320 (Caravan Park and Camping), Lot No. 1340 (2.3444 hectares). Reserve Diagram 310, Plan A30-4 (Flinders Parade).)

File No. 2863/77.

AVON.—No. 35924 (Tank Site), Location No. 28599, formerly portion of Avon Location 13704 being Lot 1 on Diagram 55225 (1 347 square metres). (Original Plan 14244, Plan Beverley 37.08 and 37.09 (Langsford Street).)

File No. 2587/79

AVON.—No. 36317 (Bridge), Location No. 28662 (6748 square metres). (Plan Toodyay Regional 2.6 (Clackline-Toodyay Road).)

File No. 2215/79.

CADOUX.—No. 36279 (Use and Requirements of the Government Employees' Housing Authority), Lot No. 24 (989 square metres). (Diagram 54340, Plan Cadoux Townsite (James Street).)

File No. 1113/79.

COCKBURN SOUND.—No. 36318 (School Site), Location No. 2576, formerly portion of Cockburn Sound Location 551 being Lot 576 on Diagram 49999 (3.3886 hectares). (Plan Perth 2000 10.11 (Lawrence Way).)

File No. 3678/77.

DERBY.—No. 36206 (Drainage), Lot No. 868 (4650 square metres). (Diagram 82729, Plan Derby Townsite (Rowan Street).)

File No. 2490/79.

ESPERANCE.—No. 36280 (Use and Requirements of the Shire of Esperance), Lot. No. 746 (1012 square metres). (Diagram 82716, Plan E93-4 (Nugent Street).)

File No. 2490/79.

ESPERANCE.—No. 36281 (Use and Requirements of the Shire of Esperance), Lot. No. 748 (1012 square metres). (Diagram 82716, Plan E93-4 (Daphne Street).)

File No. 2490/79.

ESPERANCE.—No. 36282 (Use and Requirements of the Shire of Esperance), Lot No. 754 (1316 square metres). (Original Plan 14231, Plan E94-4 (Mitchell Street).)

File No. 1227/73.

GERALDTON.—No. 36321 (Drain), Lot No. 2757, formerly portion of Geraldton Lot 1351 (813 square metres). (Diagram 82773, Plan Geraldton 2000 14.14 (Evans Street).)

File No. 2602/78.

JANDAKOT AGRICULTURAL AREA.—No. 36311 (Use and Requirements of the Metropolitan Water Supply, Sewerage and Drainage Board), Lot No. 495 (2400 square metres). (Diagram 83319, Plan F93-4, F109-4 (Johnston Road).)

File No. 2602/78.

JANDAKOT AGRICULTURAL AREA.— No. 36312 (Use and Requirements of the Metropolitan Water Supply, Sewerage and Drainage Board), Lot No. 496 (2 401 square metres). (Diagram 83319, Plans F93-4, F109-4 (Acourt Road).)

File No. 535/78.

KELMSCOTT.—No. 36310 (Drain), Lot No. 237 (1 149 square metres). (Diagram 83510, Plan K 130-4 (Hamersley Street).) File No. 1326/78.

LEONORA.—No. 36313 (Water Supply), Lot No. 968 (278 square metres). (Diagram 83391, Plan Leonora Townsite (Tower Street).)

File No. 1838/76.

MUNDRABILLA.-No. 36205 (National Park and Preservation of Historic Sites) (about 3 341.6667 hectares). (Reserve Diagram 307, Plan Forrest 1:500 000 (Eucla to South Australia).)

File No. 984/79.

MURRAY.—No. 36314 (Trigonometric Station), Location No. 1694 (1.199 8 hectares). (Original Plan 14632 Plan 383 A/40 B.1 (Buller Road).)

File No. 2213/77.

MURRAY.—No. 36315 (Rubbish Disposal Site), Location No. 1701 (29.456 0 hectares). (Original Plan 14632, Plan 383A/40 B1 (Buller Road).)

File No. 881/11, V.2.

PERINGILLUP AND KOJONUP.— No. 36324 (Conservation of Flora and Fauna), Lot Nos. 34 to 42 inclusive, 45, 47 to 51 inclusive, 54 and 59. Location Nos. 1154, 7567, 9226 to 9229 inclusive (387.931 9 hectares). (Reserve Diagram 318, Plan Peringillup Townsite (Saggers Street).)

File No. 3446/76,

SWAN.—No. 36297 (Public Recreation), Location No. 9464, formerly portion of Swan Location 2309 being part of Lot 28 on Plan 4666 (5533 square metres). (Diagram 82009, Plan Perth 2000 22.26 (Swan Road).)

File No. 3448/76.

SWAN.—No. 36298 (Community Hall Site), Location No. 9463 (3494 square metres). (Diagram 82008, Plan Perth 2000 22.26 (Cyril Road).)

File No. 3447/76.

SWAN.—No. 36299 (Pre-School Centre Site), Location No. 9462 (2.039 square metres). (Diagram 82008, Plan Perth 2000 22.26 (Western Avenue).)

SWAN.—No. 36308 (Public Recreation), Location No. 10001 (2013 square metres). (Diagram 83482, Plans Perth 2000 12.31, 13.31 (Hayes Avenue).)

File No. 3214/78.

SUSSEX.—No. 36309 (Sand Quarry), Location No. 4674 (5.834 5 hectares). (Diagram 83456, Plan 413A/40 A.2 (Caves Road).)

File No. 2363/77.

VICTORIA.—No. 36322 (Water Supply Booster Pump Station Site), Location No. 11240, formerly portion of Victoria Location 1932 on Diagram 55081 (337 square metres). (Diagram 82815, Plan Arrino Townsite (Yandan Street).)

> B. L. O'HALLORAN, Acting Under Secretary for Lands.

REVOCATION OF ORDERS IN COUNCIL.

Department of Lands and Surveys,

Perth, 12th October, 1979.

IT is hereby notified for general information that His Excellency the Governor in Executive Council has been pleased to revoke as follows:

File No. 8806/06V2.—The Order in Council issued under portion of Executive Council Minute No. 780 dated 2nd March, 1910 whereby Reserve No. 10989 (Narrogin Lots 383, 394 to 398 incl.) was vested in the Mayor and Councillors of the Municipality of Narrogin in trust for the purpose of "Water Supply (P.W.D.)" and to approve of the cancellation of the relevant Vesting Order accordingly.

File No. 740/13V3.—The Order in Council issued under portion of Executive Council Minute dated 18th March, 1970 whereby Reserve No. 14789 (Albany Lot 1214) was vested in the Town of Albany in trust for the purpose of "Recreation and Camping" and to approve of the cancellation of the relevant Vesting Order accordingly. File No. 1205/38.—The Order in Council issued under portion of Executive Council Minute No. 1530 dated 13th July, 1938 whereby Reserve No. 21881 (Perth Lots 733 to 736 inclusive) was vested in the City of Perth in trust for the purpose of "Park and Gardens" and to approve of the cancellation of the relevant Vesting Order accordingly.

File No. 3171/68.—The Order in Council issued under portion of Executive Council Minute No. 944 dated 9th April, 1975 whereby Reserve No. 33253 was vested in the Shire or Mundaring in trust for the purpose of "Gravel" and to approve of the cancellation of the relevant Vesting Order accordingly.

File No. 1614/73.—The Order in Council issued under portion of Executive Council Minute No. 1764 dated 2nd July, 1975 whereby Reserve No. 33502 (Bulara Location 23) was vested in the Shire of Halls Creek in trust for the purpose of "Small Bore Rifle Range" and to approve of the cancellation of the relevant Vesting Order accordingly.

Corres. No. 684/79.—The Order in Council issued under portion of Executive Council Minute No. 2378 dated 22nd August, 1979 whereby Reserve No. 36237 (Albany Lot 1328) was vested in the Minister of Water Supply, Sewerage and Drainage in trust for the purpose of "Sewage Treatment Works Site" and to approve of the cancellation of the relevant Vesting Order accordingly.

B. L. O'HALLORAN, Acting Under Secretary for Lands.

AMENDMENT OF RESERVES.

Department of Lands and Surveys, Perth, 12th October, 1979.

HIS Excellency the Governor in Executive Council has been pleased to approve, under section 37 of the Land Act, 1933-1977 of the amendment of the following Reserves:—

File No. 198/88V2.—No. 1294 (at Fremantle) "Public Buildings" to exclude that portion now comprised in Fremantle Lot 1984 shown bordered red on Lands and Surveys Reserve Plan 155 and of its area being reduced by about 1680 square metres accordingly. (Plans Perth 2000 05.13, 06.13 (High Street).)

File No. 7389/97.—No. 4459 (Kanowna Lot 17) "Common" to include the area comprising former Reserve 7699 and of its area being increased to about 6529.6029 hectares accordingly. (Plan Kurnalpi 1:250 000 (Carmelia Road).)

File No. 1054/98.—No. 5917 (Southern Cross Lots 708 and 709) "Railway Purposes" to exclude the area surveyed and shown on Lands and Surveys Diagram 83493 as Southern Cross Lot 865 and of its area being reduced by 4004 square metres accordingly. (Plan Southern Cross Townsite North (Sirius Street).)

File No. 8806/06V2.—No. 10989 (Narrogin Lots 396, 397 and 398) "Water Supply (P.W.D.)" to exclude that portion surveyed and shown on Lands and Surveys Diagram 83444 as Narrogin Lot 1602 and include Narrogin Lots 407 to 411 inclusive, 413 and 1607 (formerly Lot 412) and of its area being increased to 1.6565 hectares accordingly. (Plan Narrogin 2000 11.35, 11.36 (Felspar Street).)

File No. 6158/00.—No. 11141 (Ravensthorpe Lots 675, 688 and 692) "Excepted from Sale" to exclude Ravensthorpe Lots 675 and 688 and of its area being reduced to 9 662 square metres accordingly. (Plan Ravensthorpe Townsite (Neil Street).)

File No. 740/13V3.—No. 14789 (Albany Lot 1214) "Recreation and Camping" to exclude that portion now comprised in Albany Lot 1340 as shown bordered red on Lands and Surveys Reserve Diagram 310 and of its area being reduced to 30.3360 hectares accordingly, (Plan A30-4 (Flinders Parade).)

File No. 3350/14.—No 15607 (Esperance Lots 78, 102 and 206) "Excepted from Sale" to exclude the area surveyed and shown on Lands and Surveys Diagram 83370 as Esperance Lot 793 and of its area being reduced by 512 square metres accordingly. (Plan E 125-4 (Moir Street).)

File No. 32§6/14.—No. 15798 (Melbourne District) "Water" to comprise the area shown bordered red on Lands and Surveys Reserve Diagram 316 as Melbourne Location 4051 and of its area being increased to 72.3378 hectares accordingly. (Plan Yatheroo 1:50 000 (Namming Lake).)

File No. 881/11V2.—No. 19926 (Peringillup Lot 58) "Camping and Public Utility" to comprise the area shown bordered red on Lands and Surveys Reserve Diagram 319 as Kojonup Location 9230 in lieu of Peringillup Lot 58 and of its area being reduced to 13.1183 hectares accordingly. (Plan Peringillup Townsite.)

File No. 2599/29.—No. 22199 (Murray Location 1245) "Conservation of Flora and Fauna" to comprise Murray Location 1245 as surveyed and shown on Original Plan 14632 and of its area being reduced to 300.8468 hectares accordingly. (Plan 383A/40 B.1 (Buller Road.)

File No. 2220/51.—No. 23264 (Sussex Location 1330) "Recreation" to exclude the area surveyed and shown on Lands and Surveys Diagram 83456 as Sussex Location 4674 and the area shown coloured dark brown and of its area being reduced to 4.032 8 hectares accordingly. (Plan 413A/40 A.2 (Cayes Road).)

File No. 872/18.—No. 24410 (Fremantle Lots 1591, 1740, 1844, 1845, 1855, 1872 and 1901) "Harbour Trust Purposes" to comprise the area shown bordered red on Lands and Surveys Reserve Plan 155 as Fremantle Lot 1984 in lieu of Fremantle Lots 1591, 1740, 1844, 1855, 1872, 1845 and 1901 and of its area being increased to about 9.520 0 hectares accordingly. (Plans Perth 2000 05.13, 06.13 (Phillimore Street).)

File No. 1098/47.—No. 24789 (Avon Locations 14006, 15985, 24817, 27888 and 28386) "Conservation of Flora and Fauna" to include Avon Locations 14008 and 24197 and of its area being increased to 20 751.852 9 hectares accordingly. (Plan Lake Campion 1:50 000 (Stock Road).)

File No. 2088/60.—No. 26063 (Swan Location 7271) "Recreation" to exclude the areas surveyed and shown on Lands and Surveys Diagram 82008 as Swan Locations 9462 and 9463 and of its area being reduced to 7923 square metres accordingly. (Plan Perth 2000 22.26 (Markham Road).)

File No. 2336/62.—No. 26602 (Ravensthorpe Lots 667, 668 and 729) "Stock Sale Yards" to exclude Ravensthorpe Lots 667 and 668 and include the area comprising former Reserve 10673 and of its area being increased to 4.4890 hectares accordingly. (Plan Ravensthorpe Townsite (Hopetoun Road).)

File No. 943/63.—No. 27164 (Kimberley District) "Conservation of Flora and Fauna" to include the areas comprising former Reserves 8243 and 8252 and of its area being increased to about 634 951.742 5 hectares accordingly. (Plan Camden Sound and Prince Regent 1:250 000.)

File No. 3974/66.—No. 28558 (Melbourne Location 3831, 3833, 3834, 3824 and 3942) "Conservation of Flora and Fauna" to comprise the area shown bordered red on Lands and Surveys Reserve Plan 154 as Melbourne Location 4049 in lieu of Melbourne Locations 3831, 3833, 3834 and 3942 and of its area being increased to about 5411.338 8 hectares accordingly. (Plan Yatheroo 1:50000 (Nammegarra Road).)

File No. 2322/63.—No. 28650 (Broome Lots 698, 848 and 956) "Harbour Purposes" to comprise Broome Lots 616, 698, 848 and 956 as shown bordered red on Lands and Surveys Reserve Plan 108 and of its areas being increased to about 108.311 2 hectares accordingly. (Plan Broome Regional (Port Drive).)

File No. 722/67.—No. 28826 (Leonora Lot 945) "Use and Requirements of the Shire of Leonora" to exclude that portion as surveyed and shown on Lands and Surveys Diagram 83391 as Leonora Lot 968 and of its area being reduced to 9924 square metres accordingly. (Plan Leonora Townsite (Tower Street).)

File No. 3171/68.—No. 31052 (Chidlow Lots 140, 141, 147, 148, 150 and 346) "Government Requirements" to exclude Chidlow Lot 150 and of its area being reduced to about 39.5682 hectares accordingly. (Plan Perth 10000 8.7 (Elfreda Street).)

File No. 2093/71.—No. 31053 (Chidlow Lot 151) "Recreation" to include Chidlow Lots 142, 143, 149 and 150 and of its area being increased to 50.611 0 hectares accordingly. (Plan Perth 10000 8.7 (Mathieson Road).)

File No. 1697/72.—No. 31468 (Hay Locations 476, 1049 and 2300) "Recreation and Parklands" to comprise Hay Locations 476, 1049 and 2300 as shown bordered red on Lands and Surveys Reserve Plan 153 and of its area being reduced to 99.0300 hectares accordingly (Plan 452D/40 A.4 (South Coast Highway).)

File No. 3409/66.—No. 32047 (Oldfield Location 1187) "Parklands" to included Oldfield Locations 1332 and 1342 as surveyed and shown on Original Plans 14468 and 14467 respectively and of its area being increased to about 6122.5047 hectares accordingly. (Plan 405/80 F3 (Moolyall Road).)

File No. 729/36.—No. 32874 (Ravensthorpe Lot 753) "Recreation" to include Ravensthorpe Lot 265 and the area shown on Original Plan 14622 as Ravensthorpe Lot 757 and of its area being increased to 164.889 2 hectares accordingly. (Plan Ravensthorpe Townsite (Culham Road).)

File No. 4197/50.—No. 33289 (Jandakot Agricultural Area Lot 166) "Recreation" to exclude the area surveyed and shown on Lands and Surveys Diagram 83319 as Jandakot Agricultural Area Lot 495 and of its area being reduced to 66.9378 hectares accordingly. (Plans F93-4, F109-4 (Johnston Road).)

File No. 1359/75.—No. 33290 (Jandakot Agricultural Area Lot 287) "Government Requirements" to exclude the area surveyed and shown on Lands and Surveys Diagram 83319 as Jandakot Agricultural Area Lot 496 and of its area being reduced to 12.6947 hectares accordingly. (Plans F93-4, F109-4 (Acourt Road).)

File No. 2278/75.—No. 33904 (Southern Cross Lot 851) "Water Supply" to include the area surveyed and shown on Lands and Surveys Diagram 83493 as Southern Cross Lot 865 and of its area being increased to 9100 square metres accordingly. (Plan Southern Cross Townsite North (Sirius Street).)

File No. 1840/75.—No. 34102 (Leonora Lot 963) "Power Station Site" to exclude that portion as surveyed and shown on Lands and Surveys Diagram 83391 as Leonora Lot 968 and of its area being reduced to 4797 square metres accordingly. (Plan Leonora Townsite (Tower Street).)

B. L. O'HALLORAN, Acting Under Secretary for Lands.

AMENDMENT OF CLASS "A" RESERVE

Department of Lands and Surveys, Perth, 12th October, 1979.

Corres. No. 2862/77.

HIS Excellency the Governor in Executive Council has been pleased to approve, under section 31 (4) of the Land Act, 1933-1977, of the amendment of Class "A" Reserve No. 8341 (Sussex Location 4660 and 4661) "Protection and Preservation of Caves and for Health and Pleasure Resort" to exclude the area coloured dark brown and marked Rivermouth Road and Mitchell Drive on Lands and Surveys Diagram 82732 and to comprise Sussex Location 4660 as surveyed and shown on Lands and Surveys Diagram 82732 and 4661 as surveyed and shown on Original Plan 14218 and of its area being established at about 530.730 9 hectares accordingly. (Plan 440A/40 A.2).

B. L. O'HALLORAN, Acting Under Secretary for Lands. AMENDMENT OF CLASS "A" RESERVE No. 15677.

Department of Lands and Surveys, Perth, 12th October, 1979.

File No. 8927/12.

HIS Excellency the Governor in Executive Council has been pleased to approve, under section 37 of the Land Act, 1933-1977 of the amendment of Class "A" Reserve No. 15677 (Hay Locations 1037, 1408 and 1409) "Protection of Flora" to comprise Hay Location 2336 as shown on Original Plan 14557 in lieu of Hay Locations 1037, 1408 and 1409 and of its area being established at 742.6653 hectares accordingly. (Plans 455B/40 F1, 456A/40 A1 (Nornalup Beach Road).)

(Notice which appeared at page 2493 of Government Gazette dated 17th August, 1979 is hereby superseded).

B. L. O'HALLORAN, Acting Under Secretary for Lands.

CHANGE OF PURPOSE OF RESERVES.

Department of Lands and Surveys, Perth, 12th October, 1979.

HIS Excellency the Governor in Executive Council has been pleased to approve, under section 37 of the Land Act, 1933-1977, of the change of purpose of the following Reserves:—

File No. 611/11.—No. 13306 (Ninghan Location 2366) being changed from "Protection of Native Flora" to "Conservation of Flora and Fauna". (Plan 65/80 (Bunketch-Kulja Road).)

File No. 740/13, V3.—No. 14789 (Albany Lot 1214) being changed from "Recreation and Camping" to "Recreation". (Plan A30-4 (Flinders Parade).)

File No. 2599/29.—No. 22199 (Murray Location 1245) being changed from "Timber for Settlers" to "Conservation of Flora and Fauna". (Plan 383A/40 B.1 (Buller Road).)

File No. 671/29.—No. 22792 (Avon Locations 23870 and 28456) being changed from "Conservation of Flora" to "Conservation of Flora and Fauna". (Plan Pikaring and Wogerlin 1:50 000 (Copestakes Road))

File No. 4440/52.—No. 23665 (Ninghan Location 1694) being changed from "Native Flora" to "Conservation of Flora and Fauna". (Plan 56/80 (Cadoux-Wongan Hills Road).)

File No. 1294/60.—No. 26052 (Swan Location 7265) being changed from "Recreation" to "Public Recreation". (Plan Perth 2000 09.40 (Robertson Road Wanneroo).)

File No. 3430/63.—No. 27945 (Swan Location 7969) being changed from "Drainage" to "Public Utilities Services and Park". Plan P 141-4 (Wellington Road).)

B. L. O'HALLORAN, Acting under Secretary for Lands.

CANCELLATION OF RESERVES.

Department of Lands and Surveys, Perth, 12th October, 1979.

HIS Excellency the Governor in Executive Council has been pleased to approve, under section 37 of the Land Act, 1933-1977, of the cancellation of the following Reserves:—

File No. 1319/01.—No. 7699 (Hampton District) "Rifle Range". (Plan Kurralpi 1:250 000 (Carmelia Road).)

File No. 4610/02.—No. 8243 (Kimberley District) "Excepted from Sale (Travellers and Stock)". (Plan Camden Sound and Prince Regent 1:250 000.)

File No. 4785/02.—No. 8252 (Kimberley District) "Excepted from Sale (Travellers and Stock)". (Plan Camden Sound and Prince Regent 1:250 000.)

File No. 478502,—No. 8268 (Kimberley District) "Excepted from Sale (Travellers and Stock)". (Plan Charnley 1:250 000.)

File No. 3444/93, V.4.—No. 8274 (Mundijong Lot 77) "Excepted from Sale". (Plan Mundijong Townsite (Patterson Street).)

File No. 13549/02.—No. 10673 (Ravensthorpe District) "Camping Ground". (Plan Ravensthorpe Townsite (Taylor Street).)

File No. 3148/09.—No. 12176 (Jaurdi Location 5) "Rifle Range". (Plan 71/80 (Davyhurst Road).)

File No. 13549/02.—No. 13248 (Ravensthorpe Lot 265) "Public Park". (Plan Ravensthorpe Townsite (Martin Street).)

File No. 11837/09.—No. 14421 (Kojonup District) "Schoolsite". (Plan Peringillup Townsite (near Saggers Street).)

File No. 8649/13.—No. 15070 (Peringillup Lot 49) "Public Buildings (Commonwealth)". (Plan Peringillup Townsite (Hall Street).)

File No. 6038/14.—No. 15833 (Peringillup Lot 55) "Water". (Plan Peringillup Townsite.)

File No. 1985/19.—No. 17213 (Peringillup Lot 56) "Educational Endowment". (Plan Peringillup Townsite (near Saggers Street).)

File No. 1205/38.—No. 21881 (Perth Lots 733 to 736 inclusive) "Park and Gardens". (Plan Perth 2000/13.24 (Riverside Drive).)

File No. 125/41.—No. 22336 (Roe District) "Wheat Storage". (Plan 389/80 (Lake Newton Road).)

File No. 2699/29.—No. 24507 (Avon Locations 14008 and 24197) "Conservation of Flora". (Plan Lake Campion 1:50000 (Stock Road).)

File No. 1973/62.—No. 26656 (Ravensthorpe Lots 659 to 666 inclusive) "Public Utility". (Plan Ravensthorpe Townsite (Minenew Street).)

File No. 3939/66.—No. 33252 (Chidlow Lot 149) "Government Requirements (M.R.D.)". (Plan Perth 10 000 8.7 (Elfreda Street).)

File No. 3171/68.—No. 33253 (Chidlow lots 142 and 143) "Gravel". (Plan Perth 10000 8.7 (Elfreda Street).)

File No. 2915/72.—No. 32515 (Victoria Location 11145) "Recreation". (Plan Geraldton 16.21 (Near Chapman Valley Road).)

File No. 1614/73.—No. 33502 (Bulara Location 23) "Small Bore Rifle Range". (Plan Halls Creek Regional 7.5 (Duncan Road).)

B. L. O'HALLORAN, Acting Under Secretary for Lands.

LAND ACT 1933-1977.

Notice of Intention to Grant a Special Lease under Section 116.

Department of Lands and Surveys, Perth, 21st September, 1979.

Corres. 1870/71.

IT is hereby notified for general information that it is intended to grant a Special Lease of Ninghan Location 4194 to Co-operative Bulk Handling Limited for the purpose of "Bulk Grain Storage Depot" for a term of 21 years.

(Public Plan 87/80 c4.)

F. W. BYFIELD, Under Secretary for Lands. STATE HOUSING ACT, 1946.

Cancellation of Dedication.

Department of Lands and Surveys, Perth, 12th October, 1979.

Corres. 847/44. V.4.

IT is hereby notified that His Excellency the Governor in Executive Council has been pleased to cancel under the provisions of the State Housing Act, 1946, the dedication of the lands described in the following Schedule.

B. L. O'HALLORAN, Acting Under Secretary for Lands.

Schedule.

Lot or Location No.; Corres. No.

Sussex Location 4142; 3573/56. Swan Location 5587; 4812/54. Swan Location 5747; 4598/55. Swan Location 6612; 2506/58. Swan Location 7479; 452/62. Collie Lot 1958; 5863/52.

Geraldton Lot 1353; 3019/54. Geraldton Lot 1524; 3994/12.

CANCELLATION OF DEDICATION.

Department of Lands and Surveys, Perth, 12th October, 1979.

Corres. 1227/73.

HIS Excellency the Governor in Executive Council has been pleased to cancel under the provisions of the "State Housing Act, 1946", the dedication of Geraldton Lot 1353 to the purposes of the said Act.

(Plan Geraldton 2000 14.14 (Evans Street).)

B. L. O'HALLORAN, Acting Under Secretary for Lands.

SUBURBAN LAND.

Victoria Location 11145.

Department of Lands and Surveys, Perth, 12th October, 1979.

Corres. 2915/72.

HIS Excellency the Governor has been pleased to approve, under section 10 of the Land Act, 1933-1977, of Victoria Location 11145 being set apart as Suburban Land.

(Plan Geraldton 16.21 (near Chapman Valley Road).)

B. L. O'HALLORAN, Acting Under Secretary for Lands.

AMENDMENT AND REDESCRIPTION.

Peringillup Townsite.

Department of Lands and Surveys, Perth, 12th October, 1979.

Corres. 881/11, V2.

IT is hereby notified that His Excellency the Governor in Executive Council has been pleased to approve under section 10 of the Land Act, 1933-1977, of the amendment and redescription of the boundaries of Peringillup Townsite to comprise the areas described in the Schedules hereunder.

B. L. O'HALLORAN, Acting Under Secretary for Lands.

Schedule A.

All that portion of land bounded by lines starting from the westernmost southwestern corner of Peringillup Lot 34 and extending northerly along the eastern side of Hall Street to the northwestern corner of Lot 59; thence easterly along the northern boundary of that lot to the western side of

Bario Street; thence southerly along that side to the northern side of Saggers Street; thence westerly along that side to the southernmost southwestern corner of Lot 34 and thence northwesterly along southwestern boundary of that lot to the starting point.

Schedule B.

All that portion of land comprising Peringillup Lot 57 as shown surveyed on Lands and Surveys Diagram 49079.

(Plan Peringillup Townsite.)

LAND ACT, 1933-1977.

Land Release.

Department of Lands and Surveys, Perth, 10th October, 1979.

File No. 2084/77.

HIS Excellency the Governor in Executive Council has been pleased to approve under section 45A of the Land Act, 1933-1977, of Geraldton lot 2777 containing an area of 165 square metres being made available for sale in fee simple to adjoining holders only for the purchase price of one thousand one hundred and fifty dollars (\$1 150).

A person in the employ of the State must apply through the Under Secretary for Lands for the Governor's permission to hold this land. Written approval of the Permanent Head concerned should accompany such application.

Applications, accompanied by a deposit of \$115 must be lodged at the Department of Lands and Surveys, Perth on or before Wednesday, 14th November, 1979.

All applications lodged on or before the closing date will be treated as having been received on that date, and if there are more applications than one for the lot the application to be granted will be decided by the Land Board.

(Plan Geraldton 2000 15.14 (near Hutchinson Street).)

B. L. O'HALLORAN, Acting Under Secretary for Lands.

LAND ACT, 1933-1977.

Land Release.

Department of Lands and Surveys, Perth, 12th October, 1979.

File No. 99/52.

HIS Excellency the Governor in Executive Council has been pleased to approve under section 45A of the Land Act, 1933-1977, of Kalgoorlie Lot 3395 being made available for sale in fee simple at the purchase price of one thousand five hundred dollars (\$1500) and subject to the payment for improvements at valuation, in cash, should the successful applicant be other than the former lessee.

Applications must be lodged at the Department of Lands and Surveys, Perth.

(Plan Kalgoorlie & Environs 29.36 29.37 (Carrington Street).)

B. L. O'HALLORAN, Acting Under Secretary for Lands.

LAND ACT, 1933-1977.

Land Release.

Department of Lands and Surveys, Perth, 12th October, 1979.

File No. 2915/72.

HIS Excellency the Governor in Executive Council has been pleased to approve under section 45A of the Land Act, 1933-1977, of Victoria Location 11145 being made available for sale in fee simple to adjoining holders only, at the purchase price of two hundred and fifty dollars (\$250).

Applications must be lodged at the Department of Lands and Surveys, Perth.

(Plan Geraldton 16.21 (near Chapman Valley Road).)

B. L. O'HALLORAN, Acting Under Secretary for Lands.

LAND ACT, 1933-1977.

Land Release.

Department of Lands and Surveys, Perth, 12th October, 1979.

File No. 6457/51.

HIS Excellency the Governor in Executive Council has been pleased to approve under section 45A of of the Land Act, 1933-1977, of Dudinin lot 44 containing an area of 1012^{m2} being made available for sale in fee simple for "Residential Extensions" at the purchase price of Two Hundred and Fifty dollars (\$250) and subject to the following conditions:—

(a) The purchaser shall erect on the lot purchased residential extensions to comply with Local Authority by-laws within four (4) years from the due date of the first instalment. If this condition has not been complied with in the time prescribed, the land may be absolutely forfeited together with all purchase money and fees that may have been paid. However, freehold title to the land may be applied for when residential extensions have been erected to "top plate height" stage, and are not less than 50% completed to the satisfaction of the Minister for Lands.
On payment of the first instalment of purchase money a license will be available.

On payment of the first instalment of purchase money a license will be available, upon which a mortgage can be registered. A Crown Grant (freehold) will not issue until the purchaser has complied with the building condition. A holder of a license may apply to the Minister for Lands for permission to transfer a license.

(b) A deposit of 10% of the purchase price is payable on application and the balance of purchase money shall be paid within twenty-four months of the date of approval of application by eight (8) equal quarterly instalments on the first days of January, April, July and October in each year. The first instalment of purchase money shall become due and payable on the first day of the Quarter next following the date of approval of application, the Crown Grant fee being payable with the last instalment of purchase money: Provided that amounts paid during the twelve months commencing on the first day of the quarter next following the date of approval of application shall be interest free but all moneys outstanding after that period shall be subject to interest at a rate of 10% per annum calculated at quarterly rests on the balance outstanding at the end of the previous quarter. Such interest shall be due and payable with the prescribed instalment. Nothing shall prevent the balance of purchase money and fees being paid at an earlier date should the purchaser so desire but a Crown Grant shall not issue until the conditions under which the lot was made available for sale have been fulfilled.

A person in the employ of the State must apply through the Under Secretary for Lands for the Governor's permission to hold this land. Written approval of the Permanent Head concerned should accompany such application.

Applications, accompanied by a deposit of \$25 must be lodged at the Department of Lands and Surveys, Perth on or before Wednesday, 14th November, 1979.

All applications lodged on or before the closing date will be treated as having been received on that date, and if there are more applications than one for the lot the application to be granted will be decided by the Land Board.

(Plan Dudinin Townsite (Johnston Street).)

B. L. O'HALLORAN, Acting Under Secretary for Lands.

APPLICATIONS FOR LEASING. Department of Lands and Surveys, Perth, 12th October, 1979.

Corres. 404/69, V.3.

APPLICATIONS are invited under section 117 of the Land Act, 1933-1977 for the leasing of the Karratha lots listed in the Schedule for the purpose of "Light Industry" for a term of 21 years at the respective annual rentals shown in the said Schedule.

Intending applicants shall submit with their applications an outline plan drawn to scale, showing proposed development in concept form, together with a preliminary development programme and budget.

The Minister for Lands reserves the right to refuse any application on the grounds that no development plans were submitted with such application or that the proposed development is inadequate or unsuitable.

On completion of substantial development to the satisfaction of the Minister for Lands the lessee may surrender his lease in order that the land may be made available in freehold. In this regard it is advised that the lessee should not anticipate freehold title before providing full details of contemplated development for departmental examination and approval. The price for the land shall be as shown on the Schedule and shall remain valid for a period of 3 years from this date.

The Services provided to these lots are water, electricity, drainage and roads and the service premium as shown on the Schedule is payable in four (4) equal quarterly instalments payable on January, April, July and October, first instalment due and payable on the first day of the quarter next following the date of approval of the lease.

The land is made available for leasing subject to the following conditions:—

- (1) The land shall not be used for any purpose other than "Light Industry" without the prior approval in writing of the Minister for Lands.
- (2) The land shall be occupied and used by the lessee for the purpose specified within nine (9) months of the commencement of the lease and thereafter will be continuously used to the satisfaction of the Minister for Lands.
- (3) The lessee shall, within twelve months from commencement of the lease, fence the external boundaries with a security fence to the satisfaction of the Minister for Lands.
- (4) All buildings, erections, paving, drainage and other works shall be to the approval of the Local Authority and the lessee shall perform, discharge and execute all requisitions and works unto the demised land as are or may be required by any local or public authority operating under any statute by-law or regulation.
- (5) All frontages shall be treated and maintained to give an appearance aesthetically pleasing consistent with the purpose of the lease according to a plan submitted to the Minister for Lands.
- (6) The rent shall be subject to reappraisal at the end of the seventh and fourteenth year of the term.

- (7) The lessee shall not without the previous consent in writing of the Minister for Lands assign, transfer, mortgage, sublet or part with the possession of the demised land.
- (8) The lessee shall maintain existing and future improvements to the satisfaction of the Minister for Lands.
- (9) The Minister for Lands or his representative may enter the land for inspection at any reasonable time.
- (10) The lessee shall indemnify the Minister for Lands against all claims for damage to property or persons arising from the use of the land.
- (11) Compensation will not be payable for damage by flooding of the demised land.
- (12) Compensation shall not be payable to the lessee in respect of any improvements effected by him on the demised land and remaining thereon at the expiration or earlier determination of the lease.
- (13) It shall be lawful for the lessee at any time within the three calendar months immediately following the expiration of the term or earlier determination of the lease, to take down, remove and carry away any buildings, structures, improvements and plant the property of the lessee.
- (14) On determination of the lease, the lessee shall fill in, consolidate and level off any unevenness, excavation or hole caused by him during the term of the lease or by removal of his improvements and shall leave the demised land in a clean, neat and tidy condition to the satisfaction of the Minister for Lands and shall remove any or all waste matter as required by the Minister for Lands.
- (15) The land shall be filled to levels specified by, and acceptable to the Minister or his nominee and the Shire Council.

A person in the employ of the State must apply through the Under Secretary for Lands for the Governor's permission to hold this land. Written approval of the Permanent Head concerned should accompany such application.

If you wish to apply, please complete the enclosed application form and return it to the Department of Lands and Surveys, Perth on or before Wednesday 28th November, 1979 accompanied by the deposit shown on the Schedule.

All applications lodged on or before that date will be treated as having been received on the closing date, and if there are more applications than one for any lot, the application to be granted will be decided by the Land Board.

(Plan Karratha 1:2000 31.23, 31.24, 32.23, 32.24, 32.25 and 33.24.)

B. L. O'HALLORAN, Acting Under Secretary for Lands.

Schedule.

Lot; Street; Area (Square Metres); Annual Rent; Price; Service Premium; Deposit.

2483; Pemberton Way; 14 051; \$530; \$6 710; \$28 100; \$268.50.

2485; Pemberton Way; 10 400; \$410; \$5 250; \$20 800; \$208.50.

2486; Pemberton Way; 9 000; \$370; \$4 690; \$18 000; \$188.50.

2488; Pemberton Way; 11 157; \$440; \$5 550; \$22 310; \$223.50.

2489; Pemberton Way; 13 447; \$510; \$6 470; \$26 890; \$258.50.

2490; Pemberton Way; 9 786; \$390; \$5 000; \$19 570; \$198.50.

2491; Pemberton Way; 7 227; \$310; \$3 960; \$14 450; \$158.50.

2492; Pemberton Way; 8 410; \$350; \$4 450; \$16 820; \$178.50.

```
2493; Coolawanyah Road; 9800; $390; $5010;
    $19 600; $198.50.
2494; Coolawanyah
                    Road; 9877; $400; $5040;
    $19 750; $203.50.
2495; Pemberton Way; 4 425; $220; $2 840; $8 850;
    $113.50.
2496; Pemberton Way; 4531; $220; $2880; $9060;
    $113.50.
2497; Pemberton Way; 3 246; $180; $2 360; $6 490;
    $93.50.
2498; Pemberton Way; 4114; $210; $2720; $8230;
    $108.50.
2499; Pemberton Way; 3547; $190; $2 480; $7 090;
    $98.50.
2500; Coolawanyah Road; 3600; $200; $2500;
    $7 200; $103.50.
     Coolawanyah Road; 3 600; $200; $2 500;
    $7 200; $103.50.
2502; Coolawanyah
                   Road; 3 150; $180;
    $6 300; $93.50.
2503; Fisher Way; 3676; $200; $2530; $7350;
    $103.50.
2504;
     Fisher Way; 3 247; $180; $2 360; $6 490;
   $93.50.
2524:
      Pemberton Way; 11 875; $460;
                                         $5 840:
    $23 750; $233.50.
     Coolawanyah Road; 11 825; $460; $5 820;
    $23 650; $233.50.
2526; Coolawanyah Road; 21 058; $750; $9 510;
    $42 120; $378.50.
2528; Cowle Road; 13 857; $520; $6 630; $27 710;
    $263.50.
2529; Augustus Drive; 7558; $320; $4090; $15120;
    $163.50.
2530; Augustus Drive; 6 006 $270; $3 470; $12 010;
   $138.50.
2531; Augustus Drive; 6133; $280; $3520; $12260;
    $143.50.
2532; Cowle Road; 3850; $200; $2600; $7700;
    $103.50.
2533; Cowle Road; 4500; $220; $2870; $9000;
   $113.50.
2534; Cowle Road; 16 050; $590; $7 510; $32 100;
    $298.50.
2535; Cowle Road; 9725; $390; $4980; $19450;
    $198.50.
2536;
     Cowle Road; 9045; $3.70; $4710; $18090;
    $188.50.
   ; Coolawanyah Road; 8 565; $350; $4 520; $17 130; $178.50.
2541:
2542; Coolawanyah Road; 8858;
                                   $360; $4630;
    $17 720; $183.50.
     Coolawanyah Road; 10 906; $430; $5 450;
2543:
    $21 810; $218.50.
2544:
     Coolawanyah Road; 13 220; $500; $6 380;
    $26 440; $253.50.
2545; Coolawanyah
                    Road; 9084;
                                   $370; $4 720;
    $18 170; $188.50.
2549; Coolawanyah
                    Road; 9400; $380; $4850;
    $18 800; $193.50.
2550; Cowle Road; 13 462; $510; $6 470; $26 920;
    $258.50.
2551; Cowle Road; 12 069; $470; $5 920; $24 140;
    $238.50.
2568; Augustus Drive; 3 109; $180; $2 300; $6 220;
    $93.50.
2569; Augustus Drive; 3 124; $180; $2 310; $6 250;
    $93.50.
2570; Augustus Drive; 2779; $170; $2 170; $5 560;
    $88.50.
2571; Augustus Drive; 2 466; $160; $2 050; $4 930;
    $83.50.
1103; Lambden Road; 4641; $230; $7570; $4640;
    $118.50.
1961; Pyramid Road; 2784; $170; $4960; $2780;
    $88.50.
```

APPLICATIONS FOR LEASING.

Department of Lands and Surveys,
Perth, 12th October, 1979.

Corres. 12101/05, V.2.

APPLICATIONS are invited under section 117 of the Land Act, 1933-1977 for the leasing of Narrikup Lot 65 containing an area of 6800 square metres for the purpose of "Light Industry" for a term of 21 years at a rental of \$80 per annum.

On completion of substantial development to the satisfaction of the Minister for Lands the lessee may surrender his lease in order that the land may be made available in freehold. In this regard it is advised that the lessee should not anticipate freehold title before providing full details of contemplated development for departmenal examination and approval. The price for the land shall be \$1000 and shall remain valid for a period of 3 years from this date.

The land is made available for leasing subject to the following conditions:—

- (1) The land shall not be used for any purpose other than Light Industry without the prior approval in writing of the Minister for Lands.
- (2) The rent shall be subject to reappraisal at the end of the seventh and fourteenth year of the term.
- (3) The lessee shall pay cost of survey when called upon.
- (4) The lessee shall not without the previous consent in writing of the Minister for Lands assign, transfer, mortgage, sublet or part with the possession of the demised land.
- (5) The lessee shall commence construction within nine (9) months and thereafter continue construction and complete and operate the works within two (2) years from the date of the commencement of the lease.
- (6) All buildings, erections, paving, drainage and other works shall be to the approval of the Local Authority and the lessee shall perform, discharge and execute all requisitions and works unto the demised land as are or may be required by any local or public authority operating under any statute by-law or regulation.
- (7) All frontages shall be treated and maintained to give an appearance aesthetically pleasing consistent with the purpose of the lease according to a plan submitted to the Minister for Lands.
- (8) Compensation shall not be payable to the lessee in respect of any improvements effected by him on the demised land and remaining thereon at the expiration or earlier determination of the lease.
- (9) It shall be lawful for the lessee at any time within the three calendar months immediatley following the expiration of the term or earlier determination of the lease, to take down, remove, and carry away any buildings, structures, improvements and plant the property of the lessee.
- (10) On determination of the lease, the lessee shall fill in, consolidate and level off any unevenness, excavation or hole caused by him during the term of the lease or by removal of his improvements and shall leave the demised land in a clean, neat and tidy condition to the satisfaction of the Minister for Lands and shall remove any or all waste matter as required by the

A person in the employ of the State must apply through the Under Secretary for Lands for the Governor's permission to hold this land. Written approval of the Permanent Head concerned should accompany such application.

Applications must be lodged at the Department of Lands and Surveys, Perth on or before Wednesday, 14th November, 1979, accompanied by a deposit of \$43.50.

All applications lodged on or before that date will be treated as having been received on the closing date, and if there are more applications than one for the lot, the application to be granted will be decided by the Land Board.

(Plan Narrikup Townsite (Jackson Street).)

B. L. O'HALLORAN, Acting Under Secretary for Lands.

LAND ACT 1933-1977 LAND RELEASE

Department of Lands and Surveys Perth, 12th October, 1979.

NOTICE is hereby given, and it is hereby declared that the portions of Crown Land described in the Schedule hereto, are, in pursuance of the powers conferred to me under Part V of the Land Act, 1933-1977, and amendments, open for selection under and subject to the provisions of that Part of the said Act.

AND further notice is hereby given that-

- (i) Applications must be lodged at the Department of Lands and Surveys, Perth, not later than the date specified in the
- (ii) All applications lodged on or before the said date will be treated as having been received on the closing day, and if there are more applications than one for any portion of land, the application to be granted shall be determined by the Land Board.
- (iii) Any portions of land remaining unselected will continue to be available until applied for or otherwise dealt with.
- (iv) If a Land Board sitting becomes necessary to deal with the allocation of any portion of land, the applicants for same will be duly notified of the date, time and place of meeting of the Board, and there shall be an interval of at least seven days between the closing date and the sitting of the Board.
- (v) A person in the employ of the State must apply through the Under Secretary for Lands for the Governor's permission to hold this land. Written approval of the Permanent Head concerned should accompany such application.

SCHEDULE

Applications to be lodged not later than Wednesday, November 14, 1979

	- X X		• ,	,	
Name of District and location No.	Total Area in hectares	Purchase Price	Plan	File No.	Distance and direction from (Locality)
Plantagenet 3948 (a) (g)	51.7543	\$1 900	 Tambellup Reg. 8.7 & 436A/40		Approximately 3 kilometres south east of Tambellup Townsite

(a) Subject to Mining Conditions.

(b) Subject to payment for improvements.

(c) Subject to examination of survey.

(d) Subject to survey.(e) Subject to classification.

(f) Subject to pricing.

(g) Available to adjoining holders and holders of nearby land who are capable, in the opinion of the Minister, of conveniently working their land and this land as one holding.

D. J. WORDSWORTH Minister for Lands.

LOCAL GOVERNMENT ACT, 1960-1978.

Closure of Streets.

WHEREAS The Western Australian Trustee Executor and Agency Company Limited being the owner of the land which adjoins the street hereunder described has agreed to the request of the City of Canning to close the said street.

Canning.

File No. 2152/78; C.977.

The whole of the truncation of Spring Road, at the northern corner of Lot 6 of Canning Location 21 (Office of Titles Diagram 19722). (Public Plan F62-4.)

WHEREAS Desmond Clive Piesse being the owner of the land which adjoins the street hereunder described has agreed to the request of the City of Fremantle to close the said street.

Fremantle.

File No. 1451/78; Closure No. F39.

The whole of the surveyed road commencing from the northeastern side of Johannah Street and extending northeastward along the southeastern boundaries of North Fremantle Suburban lot 223 (Reserve No. 9317) and onward through vacant Crown land to its terminus at the southwestern boundary of North Fremantle Lot 358. (Public Plan Perth 2000/7.15 and 7.16.)

WHEREAS The Metropolitan Region Planning Authority being the owner of the land which adjoins the street hereunder described has agreed to the request of the City of Perth to close the said street.

Perth.

File No. 2011/77; Closure No. P.710.

All those portions of Bermondsey, Loftus and Macewan Streets now comprised in Lots 16 and 18 of Perthshire Location Ax (Office of Titles Diagram 57184). (Public Plan Perth 2000/12.26.)

WHEREAS Edwin Alfred Wood, Morton Farms Pty. Ltd. and Harold Vernon Wansbrough being the owners of the land which adjoins the street hereunder described have agreed to the request of the Shire of Beverley to close the said street.

Beverley.

File No. 1547/75; B.997.

(a) All that portion of Road No. 4552 along part of the southeastern boundary of the southwestern severance of Avon Location 4759 and onward to and along the southeastern boundary of the northeastern severance of the said Location; from a line in prolongation westward of the northern boundary of Road No. 3392 to a line in prolongation southeastward of the northeastern boundary of the northeastern severance of Location 4759. (b) The whole of the surveyed road along part of the southeastern boundary of the southwestern severance of Avon Location 6407, the southwestern and southeastern boundaries of Location 8064, parts of the southwestern boundary of the southwestern severance of Location 6449 and part of the southwestern boundary of Location 10651; from a line in prolongation southeastward of the southwestern boundary of the southwestern boundary of the southwestern severance of Location 6407 to a northwestern boundary of Location 12520. (Public Plan Quajabin 1:50 000 C1.)

WHEREAS Western Colliers Ltd. being the owner of the land which adjoins the street hereunder described has agreed to the request of the Shire of Collie to close the said street.

Collie

File No. 1013/73; Closure No. C979.

(a) The whole of the surveyed road along part of the northern boundary of Wellington Location 1909 and along the northern boundary of Location 4357, from a point on the northern boundary of Location 1909 situate 20-12 metres east of its northeastern corner to its terminus on the eastern boundary of the Collie River South foreshore reserve.

(b) All that portion of unsurveyed road commencing from the northern boundary of Wellington Location 1531 and extending northwestward through part of State Forest No. 26 to terminate a distance of 500 metres from its commencement. (Public Plan Collie SE 1:25 000.)

WHEREAS Stanley Harold Whitford and Dorothy Joy Whitford being the owners of the land which adjoins the street hereunder described have agreed to the request of the Shire of Cuballing to close the said street.

Cuballing.

File No. 709/57; Closure No. C.978.

All that portion of surveyed road along the northern boundary of Narrogin Agricultural Area Lot 15; from the northwestern side of the Great Southern Highway (Road No. 8542) to a line in prolongation northeastward of the northernmost northwestern boundary of the said Agricultural Area Lot 15. (Public Plan Narrogin 1:50 000.)

WHEREAS Glenys Helen Tink and Maxwell Ernest Tink being the owners of the land which adjoins the street hereunder described have agreed to the request of the Shire of Esperance to close the said street.

Esperance.

File No. 1098/79; E.186.

All that portion of road starting at the northeastern corner of the southern severance of Esperance Location 249 and extending 89 degrees 55 minutes, 1.95 metres; thence 129 degrees, 23.58 metres; thence 179 degrees 55 minutes, 83.80 metres; thence 124 degrees 37 minutes, 88.80 metres; thence 89 degrees 54 minutes, 89.66 metres; thence 128 degrees 48 minutes, 32.02 metres; thence 269 degrees 54 minutes, 120.94 metres; thence 304 degrees 37 minutes; 105.63 metres; thence northward to the southeastern corner of the southern severance of Location 249 and thence northward along the eastern boundary of that severance to the starting point. (Public Plan E92.4.)

WHEREAS David John Horn and Louise Marie Gill being the owners of the land which adjoins the street hereunder described have agreed to the request of the Shire of Irwin to close the said street.

Irwin.

File No. 2919/78; I.70.

All that portion of surveyed way along the south-eastern boundary of Port Denison Lot 129; from a line in prolongation southeastward of the north-eastern boundary of Lot 129 to a line in prolongation southeastward of its southwestern boundary. (Public Plan Port Denison Townsite.)

WHEREAS Bernard Thomas Hayes, Adelaide Mary Hayes, Edith Hope Hayes and Edward Percy Cazenove Lacy being the owners of the land which adjoins the street hereunder described have agreed to the request of the Shire of Meekatharra to close the said street.

Meekatharra.

File No. 2945/77; M.997.

All that portion of Road No. 8427 as shown coloured blue on Lands and Surveys Miscellaneous Plan 908. (Public Plans Meekatharra Townsite, Meekatharra Regional and Belele 1:250 000.)

WHEREAS Simone Marjorie Hyner and Robert Powell Porter being the owners of the land which adjoins the street hereunder described have agreed to the request of the Shire of Mundaring to close the said street.

Mundaring.

File No. 1070/78; M.1006.

All that portion of unsurveyed road, plus widening, along part of the western boundary of Greenmount Suburban Area Lot 64 (portion of Reserve No. 28383); from the northern side of Marnie Road to a line in prolongation eastward of the southern boundary of Suburban Area Lot 399. (Public Plan M163-4.)

WHEREAS Colin Francis Hooper, John Dennis Ketteringham, Graeme Ross Ketteringham, Neil Bruce Ketteringham, Denis Edwin Ketteringham, Peter Neil Newman and Edith Ray Newman being the owners of the land which adjoins the street hereunder described have agreed to the request of the Shire of Narembeen to close the said street.

Narembeen.

File No. 2063/77; N.605.

All those portions of Road No. 8890 shown bordered blue on Lands and Surveys Diagram 83140. (Public Plan 345/80D1.)

WHEREAS Shire of Port Hedland being the owner of the land which adjoins the street hereunder described requests to close the said street.

Port Hedland.

File No. 1372/73; P.708.

The whole of the surveyed road, plus widenings, along the southwestern boundary of Port Hedland Lot 951 (portion of Reserve No. 30037); from the southeastern side of Anderson Street (Road No. 14856) to the northwestern side of Wilson Street. (Public Plan Port Hedland 24.34.)

WHEREAS Minister for Lands being the owner of the land which adjoins the street hereunder described has agreed to the request of the Shire of Roebourne to close the said street.

Roebourne.

File No. 2510/79; R.141.

The whole of the surveyed road, plus widenings, extending through part of Karratha Lot 1478; from the northern side of Millstream Road to the southern boundary of Lot 2592. (Public Plan Karratha 30.27.)

And whereas the Councils have requested closure of the said streets.

And whereas the Governor in Executive Council has approved these requests. It is notified that the said streets are hereby closed.

B. L. O'HALLORAN, Acting Under Secretary for Lands.

LOCAL GOVERNMENT ACT, 1960-1978.

Department of Lands and Surveys, Perth, 12th October, 1979.

IT is hereby declared that, pursuant to the resolution of the City of Canning passed at a meeting of the Council held on or about 14th November, 1977 the undermentioned lands have been set apart, taken, or resumed under Section 17 of the Public Works Act, 1902, for the purpose of a new road, that is to say:—

Canning.

820/79 (MR 1205) MRD 41/511-9.

Road No. 16270 (Angler Court). A strip of land, varying in width, commencing at the northwestern side of Road No. 5688 (Bridge Street) within Canning Location 1 and extending as delineated and coloured dark brown on Lands and Surveys Diagram 83411 generally southwestward through Location 1 to terminate at the northeastern boundary of Lot 2 of Location 1 (Land Titles Office Diagram 18961).

1 309 square metres being resumed from Canning Location 1.

(Notice of intention to Resume gazetted 1st December, 1978.) (Public Plan F29-4.)

IT is hereby declared that, pursuant to the resolution of the City of Perth passed at a meeting of the Council held on or about 24th November, 1978 the undermentioned lands have been set apart, taken, or resumed under Section 17 of the Public Works Act, 1902, for the purpose of a new road, that is to say:—

Perth.

1001/78 (R5994).

Road No. 16135 (Barrack Square). The whole of the area (formerly Reserve No. 21881) as delineated and coloured light and mid brown on Original Plan 14558 extending southward from the southwestern side of a surveyed road (Riverside Drive). (Public Plan Perth 2000/13.24.)

IT is hereby declared that, pursuant to the resolution of the City of Perth passed at a meeting of the Council held on or about 21st July, 1975 the undermentioned lands have been set apart, taken, or resumed under Section 17 of the Public Works Act, 1902, for the purpose of a new road, that is to say:—

Perth.

2006/76 (MR 1206) MRD 157/76.

Road No. 16283 (Narrows Interchange). All that portion of vacant Crown land and Perth Town Lot L72 (Reserve No. 423) as delineated and coloured mid brown on Original Plan 14332 eastward of the eastern and southeastern sides of a surveyed road (Mounts Bay Road).

Reserve No. 423 is hereby reduced by 5 069 square metres. (Public Plans Perth 2000/12.23, 12.24 and 13.24.)

IT is hereby declared that, pursuant to the resolution of the City of Perth passed at a meeting of the Council held on or about 10th January, 1978 the undermentioned lands have been set apart, taken, or resumed under Section 17 of the Public Works Act, 1902, for the purpose of a new road, that is to say:—

Perth.

2941/75 (MR 1177) MRD 263/71-6c.

Road No. 16144 (Woolwich Street). A strip of land 20.12 metres, widening at its commencement and on its northern and southern perimeters as delineated and coloured light and dark brown on Original Plan 13909 commencing from the western side of Oxford Street at the southeastern corner of Lot 9 of Perthshire Location Ad (Land Titles Office Diagram 3290) and extending as surveyed westward through that location to terminate as shown on the said Original Plan at the northeastern side of the subject of Original Plan 12504.

Road No. 16296 (i) (Alfred Street). A strip of land 20.12 metres widening at its commencement, commencing at the northern side of a surveyed road (Cambridge Street) at the most southeastern corner of Lot 8 of Perthshire Location Ax (Land Titles Office Plan 4924) and extending northeastward along the southeastern boundaries of that lot and northward along the eastern boundaries of Lots 31, 30, 29, 28, 27, 26, 25, 24 and 23 all of Location Ax (Land Titles Office Plan 545) to terminate at the northeastern corner of the last mentioned lot.

(ii) (Extension). A strip of land, varying in width, commencing at the western side of the present road at the eastern boundaries of Lots 23 and 24 of Perthshire Location Ax (Land Titles Office Plan 545) and extending as delineated and coloured dark brown on Original Plan 13909 and as surveyed northwestward through Location Ax to terminate at the eastern side of a surveyed road (Oxford Street) at the westernmost southwestern corner of Lot 2501 Location Ax (Land Titles Office Diagram 7904). The intersecting portion of Tower Street is hereby superseded.

Road No. 16145. A strip of land 20.12 metres wide widening at its commencement and terminus commencing at the northeastern side of Road No. 16296 (Alfred Street) at the southwestern corner of the northeastern severance of Lot 22 of Perthshire Location Ax (Land Titles Office Plan 545) and extending northeastward as delineated and coloured dark and light brown through Location Ax to terminate at the southern side of a surveyed road (Tower Street) as shown on the said Original Plan 13909.

The intersecting portion of Alfred Street is hereby superseded.

1777 square metres being resumed from Perthshire Location Ax.

1378 square metres being resumed from Perthshire Location Ad.

(Public Plan Perth 2000/12.26.)

IT is hereby declared that, pursuant to the resolution of the Cities of Perth and South Perth passed at meetings of the Councils held on or about April 5, 1978 and September 1, 1976 the undermentioned lands have been set apart, taken, or resumed under section 17 of the Public Works Act, 1902, for the purpose of a new road, that is to say:—

Perth and South Perth.

113/70 V2 (R6020).

Road No. 14465 (Hayman Road) (i) (Extension). A strip of land 20.12 metres wide, widening at its terminus, commencing at the northwestern terminus of the present road on a northeastern boundary of Canning Location 1884 (Reserve No. 27142) and extending as delineated and coloured mid brown on Original Plan 9190 generally northwestward, westward and southwestward through vacant Crown land to terminate within vacant Crown land as shown on the said Original Plan.

(ii) (Widenings of Parts). Those portions of vacant Crown land as delineated and coloured mid brown on Original Plan 13723.

(iii) (Deviation). A strip of land varying in width leaving the northwestern side of the present road at the most northeastern corner of Canning Location 1884 (Reserve No. 27142) and extending as delineated and coloured mid and light brown on Original Plan 13836 westward through vacant Crown land and as surveyed, thence northwestward through vacant Crown land and Canning Location 1911 to terminate as shown on the said Original Plan at the northeastern and eastern sides of Blamey Place and the southeastern side of George Street (Road No. 6691) at the most western corner of the last mentioned location.

Road No. 15757 (Kent Street) (Extension). A strip of land of irregular width commencing at the northwestern terminus of the present road at a southwestern corner of Canning Location 1884 (Reserve No. 27142) extending as delineated and

coloured mid and dark brown on Original Plan 13836 northward through vacant Crown land and onward to and along the southeastern and eastern boundary of Location 1875 (Reserve No. 26916) thence generally northeastward through Locations 1876 and 1688 (both being part of Reserve 24727) to terminate at the southwestern side of Jarrah Road. Excluding the intersecting portion of Road No. 14465.

Reserve No. 24727 is hereby reduced by 3.4399 hectares, accordingly. (Public Plans Perth 2000/14.19, 14.20, 14.21, 15.19 and 15.20.)

IT is hereby declared that, pursuant to the resolution of the Town of Albany passed at a meeting of the Council held on or about November 23, 1978 the undermentioned lands have been set apart, taken, or resumed under section 17 of the Public Works Act, 1902, for the purpose of a new road, that is to say:—

Albany.

3629/78 (R 6010).

Road No. 13719 (Prior Street) (Widening of Part). That portion of Albany Sub Lot 129 as delineated and coloured dark brown on Lands and Surveys Diagram 83406.

23 square metres being resumed from Albany Sub Lot 129. (Public Plan Albany 29-4.)

IT is hereby declared that, pursuant to the resolution of the Town of Albany passed at a meeting of the Council held on or about December 20, 1978 the undermentioned lands have been set apart, taken, or resumed under section 17 of the Public Works Act, 1902, for the purpose of a new road, that is to say:—

Albany.

3853/78 (R 6009).

Road No. 6963 (Albany Highway) (Widening of Part). That portion of Albany Sub Lot 51 as delineated and coloured mid brown on Lands and Surveys Diagram 83390.

18 square metres being resumed from Albany Sub Lot 51. (Public Plan Albany 28-4.)

IT is hereby declared that, pursuant to the resolution of the Town of Cockburn passed at a meeting of the Council held on or about July 24, 1979 the undermentioned lands have been set apart, taken, or resumed under section 17 of the Public Works Act, 1902, for the purpose of a new road, that is to say:—

Cockburn.

2329/79 (R5998).

Road No. 16271 (Morse Road). A strip of land, 20 metres wide, widening at its terminus, commencing at the southwestern corner of Lot 13 of Jandakot Agricultural Area Lot 254 (Land Titles Office Diagram 57437) at the eastern side of Road No. 15973 (Winchester Road) and extending as delineated and bordered green on Land Titles Office Diagram 54915 eastward along the southern boundary of Lot 13 to terminate at the western side of a surveyed road (Wellard Street) at the southeastern corner of that lot.

eastern corner of that lot.
4 847 square metres being resumed from Jandakot
Agricultural Area Lot 254. (Public Plan F122-4.)

IT is hereby declared that, pursuant to the resolution of the Shire of Albany passed at a meeting of the Council held on or about 19th September, 1978 the undermentioned lands have been set apart, taken or resumed under section 17 of the Public Works Act, 1902, for the purpose of a new road, that is to say:—

Albany.

2951/78 (R6005).

Road No. 6288 (i) (Extension) A strip of land, 20.12 metres wide, commencing at the western terminus of the present road at the northernmost

northwestern corner of Plantagenet Location 2872 and extending as surveyed southward along the western boundary of that Location thence westward along the southernmost northern boundary of the said Location and the northern boundary of Location 1973 to terminate at the northwestern corner of the lastmentioned Location. Road No. 4132 is hereby superseded.

(ii) (Deviation of Part). That portion of Plantagenet Location 2872 as delineated and coloured dark brown on Lands and Surveys Diagram 83377.

1 353 square metres being resumed from Plantagenet Location 2872. (Public Plan Denmark S.E. 1:25 000.)

IT is hereby declared that, pursuant to the resolution of the Shire of Boyup Brook passed at a meeting of the Council held on or about 22nd January, 1979 the undermentioned lands have been set apart, taken, or resumed under section 17 of the Public Works Act, 1902, for the purpose of a new road, that is to say:—

Boyup Brook.

8414/05 (R5999).

Road No. 4209 (Widening of Part) That portion of Nelson Location 1374 as delinated and coloured dark brown on Lands and Surveys Diagram 83454.

Road No. 16272 (Kulikup Road South) A strip of land, 20.12 metres wide, commencing at the north-western side of Road No. 2774 at a southeastern boundary of the northern severance of Nelson Location 1374 and extending as delineated and coloured dark brown on Lands and Surveys Diagram 83454 northeastward through that severance to terminate at the southwestern side of Road No. 4209 at the northeastern boundary of the said severance.

7717 square metres being resumed from Nelson Location 1374. (Public Plan 438B/40D2.)

IT is hereby declared that, pursuant to the resolution of the Shire of Brookton passed at a meeting of the Council held on or about 17th May, 1979, the undermentioned lands have been set apart, taken or resumed under section 17 of the Public Works Act, 1902, for the purpose of a new road, that is to say:—

Brookton,

1422/77 (R5962).

Road No. 6768 (Strange Road) (Regazettal of Part) A strip of land, 20.12 metres wide, commencing at the eastern terminus of the present road at the eastern boundary of Avon Location 28164 and extending as delineated and coloured dark brown on Original Plan 14153 generally eastward along the southern boundary of Location 28557 to terminate at the western boundary of Location 28165 as shown on the said plan. (Public Plan Youraling 40 Sheet 3.)

IT is hereby declared that, pursuant to the resolution of the Shire of Cranbrook passed at a meeting of the Council held on or about 1st May, 1979, the undermentioned lands have been set apart, taken or resumed under section 17 of the Public Works Act, 1902, for the purpose of a new road, that is to say:—

${\bf Cranbrook.}$

821/79 (R6004).

Road No. 16275 (Dujemerrup Road) (i) A strip of land, 40 metres wide, commencing at the southwestern corner of Kojonup Location 5738 and extending, as surveyed, northward along the western boundary of that Location thence eastward along the northern boundary of the said Location to terminate at the northeastern corner of the said Location.

(ii) (Widening of Part) That portion of Kojonup Location 5738 as delineated and coloured dark brown on Lands and Surveys Diagram 83448.

1.1254 hectares being resumed from Kojonup Location 5738. (Public Plan Warrenup 1:25 000 N.W.) IT is hereby declared that, pursuant to the resolution of the Shire of Dandaragan passed at a meeting of the Council held on or about 25th June, 1979, the undermentioned lands have been set apart, taken or resumed under section 17 of the Public Works Act, 1902, for the purpose of a new road, that is to say:—

Dandaragan.

3219/70 (R6008).

Road No. 15599 (Deviation of Part) A strip of land, 20 metres wide, leaving the northwestern side of the present road and extending as delineated and coloured mid brown on Miscellaneous Diagram 28 northeastward through vacant Crown land to rejoin the northwestern side of the present road.

(Public Plan Cervantes Regional 1.10 000.)

IT is hereby declared that, pursuant to the resolution of the Shire of Dandaragan passed at a meeting of the Council held on or about July 12, 1979 the undermentioned lands have been set apart, taken, or resumed under section 17 of the Public Works Act, 1902, for the purpose of a new road, that is to say:—

Dandaragan.

3453/67 (R 6006).

Road No. 16276 (Andrews Street). A strip of land, varying in width commencing at the southwestern side of Road No. 12334 (Murray Street) at the eastern corner of Jurien Lot 104 and extending as delineated and coloured mid and dark brown on Original Plan 11002, southwestward along the southeastern boundaries of that Lot, lots 102 and 101 thence northwestward along the southwestern boundary of Lot 101 to terminate at the southeastern side of a surveyed road (Padbury Street).

Road No. 16277. A strip of land, 30 metres wide, widening at its terminus commencing at the southeastern side of Road No. 16276 (Andrews Street) at the northern corner of Jurien Lot 109 and extending as delineated and coloured mid and dark brown on Original Plan 11002 southeastward through that lot to terminate as shown on the said Plan.

354 square metres being resumed from Jurien Lot 101.

200 square metres being resumed from Jurien Lot 102.

301 square metres being resumed from Jurien Lot 104.

144 square metres being resumed from Jurien Lot 109.

(Public Plan Jurien Townsite.)

IT is hereby declared that, pursuant to the resolution of the Shire of Donnybrook-Balingup passed at meetings of the Council held on or about September 27, 1977 and March 1, 1978 the undermentioned lands have been set apart, taken, or resumed under section 17 of the Public Works Act, 1902, for the purpose of a new road, that is to say:—

Donnybrook-Balingup.

1875/77 (R 6002).

Road No. 16274 (Meagher Road). A strip of land, 25 metres wide, commencing at the southeastern side of Road No. 15231 (Cundinup Kirup Road) at the northwestern boundary of the southern severance of Nelson Location 11335 (State Forest 21) and extending as delineated and coloured dark brown on Original Plans 14491 and 14490 generally southward through that severance and State Forest 21 to terminate within that State Forest at the northwestern corner of Location 1032.

Road No. 4373 (Maidment Road) (Extension). A strip of land, 20.12 metres wide commencing at the northern terminus of the present road at the northernmost northern boundary of Nelson Location 3836 and extending as delineated and coloured dark brown on Original Plan 14490 generally northeastward through State Forest 21 to terminate at the western side of Road No. 16274 (Meagher Road) within that State Forest.

State Forest 21 is hereby reduced by 7.4897 hectares accordingly. (Public Plans Balingup NW and NE 1:25000.)

IT is hereby declared that, pursuant to the resolution of the Shire of Goomalling passed at a meeting of the Council held on or about February 15, 1979 the undermentioned lands have been set apart, taken, or resumed under section 17 of the Public Works Act, 1902, for the purpose of a new road, that is to say:—

Goomalling.

3906/26 (R5997).

Road No. 12285 (Lawler Road) (Widening of Part). That portion of Avon Location 13811 as delineated and coloured dark brown on Lands and Surveys Diagram 83451.

 $6\,879$ square metres being resumed from Avon Location 13811. (Public Plan 27B/40 D2.)

IT is hereby declared that, pursuant to the resolution of the Shire of Harvey passed at meetings of the Council held on or about December 6, 1977 and May 26, 1978 the undermentioned lands have been set apart, taken, or resumed under section 17 of the Public Works Act, 1902, for the purpose of a new road, that is to say:—

Harvey.

3945/77 (R6001).

Road No. 102 (Pead Road) (Deviation of Parts). A strip of land, 20 metres wide, leaving the north-western side of the present road within Wellington Locations 1 and 48 and extending as delineated and coloured dark brown on Original Plan 14452 southwestward through those locations to terminate at the western side of Road No. 47 (Old Coast Road).

335 square metres being resumed from Wellington Location 1.

1.276.7 hectares being resumed from Wellington Location 48.

(Public Plan Lake Preston NE 1:250 000.)

IT is hereby declared that, pursuant to the resolution of the Shire of Kent passed at meetings of the Council held on or about 1st June, 1978 and 18th April 1979 the undermentioned lands have been set apart, taken, or resumed under section 17 of the Public Works Act, 1902, for the purpose of a new road, that is to say:—

Kent.

1391/78 (R5985).

Road No. 16256 (Thomas Road) (i) A strip of land, 20.12 metres wide, widening in part, commencing at the northern side of a surveyed road at the southwestern corner of Kent Location 802 and extending, as surveyed, northward along the western boundaries of that Location and Location 567 and portion of the western boundary of Location 801 to terminate at a line in prolongation southeastward of the southernmost northwestern boundary of the southern severance of Location 951.

(ii) (Deviations of Parts) (a) A strip of land 20.12 metres wide, leaving the western side of the present road at the eastern boundary of Kent Location 962 and extending as delineated and coloured dark brown on Original Plan 14505 generally northeastward through that Location to rejoin the southwestern side of the present road at the northwestern boundary of the said Location.

(b) A strip of land, 20.12 metres wide, leaving the northwestern side of the present road at a northeastern boundary of the southern severance of Location 951 and extending as delineated and coloured dark brown on Original Plan 14505 generally northward through that severance to terminate at the southwestern side of a surveyed road at the southernmost northwestern boundary of the said severance.

8258 square metres being resumed from Kent Location 962.

6664 square metres being resumed from Kent Location 951.

(Public Plan 418/80D1.)

IT is hereby declared that, pursuant to the resolution of the Shire of Swan passed at a meeting of the Council held on or about 25th January, 1977 the undermentioned lands have been set apart, taken or resumed under section 17 of the Public Works Act, 1902, for the purpose of a new road, that is to say:—

Swan.

751/77 V2. (R6023).

Road No. 16298 (Neaves Road) (i) A strip of land, 20 metres wide, commencing at the western side of Road No. 6378 at the southeastern corner of Lot 1 of Swan location 2859 (Land Titles Office Diagram 55386) and extending, as surveyed, westward and northwestward along the southern and southwestern boundaries of that lot thence extending as delineated and coloured dark brown on Original Plan 14210 northwestward through Location 1546 and onward to and along the southern boundary of Location 6823 excluding the intersecting portion of Road No. 4929, thence extending as delineated and coloured dark brown on Original Plans 14211 and 14212 westward and southwestward through Location 1487, 6865 and 1949 to terminate at the western boundary of the last mentioned location.

(ii) (Widenings and Deviation of Parts) Those portions of Swan Location 9442 (Reserve No. 10299) and Location 2859 as delineated and coloured dark brown on Original Plan 14210.

Reserve No. 10299 is hereby reduced by 121 square metres accordingly.

816 square metres being resumed from Swan Location 2859.

1.337.0 hectares being resumed from Swan Location 1546.

2.0275 hectares being resumed from Swan Location 1487.

135 square metres being resumed from Swan Location 6865.

1.2175 hectares being resumed from Swan Location 1949.

(Public Plan Swan 10 000 35/4.4.)

IT is hereby declared that, pursuant to the resolution of the Shire of Swan passed at a meeting of the Council held on or about 20th April, 1979 the undermentioned lands have been set apart, taken, or resumed under Section 17 of the Public Works Act, 1902, for the purpose of a new road, that is to say:—

Swan.

3190/77 (R5939).

Road No. 16220. A strip of land, 20 metres wide commencing at the eastern side of Road No. 14 (Great Northern Highway) at the northwestern corner of Swan Location 3739 (Reserve No. 1654) and extending as delineated and coloured light brown on Original Plan 6593 eastward along the northern boundary of that Reserve to terminate at the northwestern corner of Lot M1673 of Location 1352 (Land Titles Office Diagram 7470). (Public Plan Swan 10000/5.5.)

IT it hereby declared that, pursuant to the resolution of the Shire of Toodyay passed at a meeting of the Council held on or about 20th July, 1979 the undermentioned lands have been set apart, taken, or resumed under Section 17 of the Public Works Act, 1902, for the purpose of a new road, that is to say:—

Toodyay.

12836/02 (R6012).

Road No. 1541 (Addition). That portion of Crown land as delineated and coloured mid brown on Lands and Surveys Diagram 83316.

Road No. 9771 (Addition). That portion of Crown land as delineated and coloured mid brown on Lands and Surveys Diagram 83317. (Public Plan West Toodyay Regional 2.7.)

IT is hereby declared that, pursuant to the resolution of the Shire of West Pilbara passed at a meeting of the Council held on or about 24th July, 1979 the undermentioned lands have been set apart, taken, or resumed under Section 17 of the Public Works Act, 1902, for the purpose of a new road, that is to say:—

West Pilbara.

1206/78 (R6003).

Road No. 14821 (Great Northern Highway). (Widening of Part). That portion, formerly portion of Reserve No. 1536 along the southern boundary of De Grey Location 53 as delineated and coloured dark brown on Lands and Surveys Diagram 83161. (Public Plan Port Hedland 1:250 000.)

And whereas His Excellency the Governor has declared that the said lands have been set apart, taken, or resumed for the purpose of the said roads, and that plans of the said lands might be inspected at the Department of Lands and Surveys, Perth, it is hereby notified that the lands described above are roads within the meaning of the Local Government Act, 1960-1978, subject to the provisions of the said Act.

Dated this 4th day of October, 1979.

By Order of His Excellency.

D. J. WORDSWORTH,

Minister for Lands.

LICENSED SURVEYORS ACT, 1909-1976.

Land Surveyors' Licensing Board.

IT is hereby notified for general information that the undermentioned gentlemen have all been registered as Licensed Surveyors, under the provisions of the abovementioned Act, on the dates specified:—

- No. 692—Ross, Ian Campbell, Lot 503 Summit Road, Mundaring, W.A. 6073. 22nd June, 1979.
- No. 693—Eggeling, Herbert Frederick, C/- P.O. Box 369, Chatswood, N.S.W. 2067. 14th September, 1979.
- No. 694—Lodewyk, Michael Hendrik, C/- R. C. Todd and Ass., 1 Ryan Road, Mt. Isa, Queensland. 4825. 14th September, 1979.
- No. 695—Atkinson, Clive David, 10 Castlefern Way, Duncraig, W.A. 6023. 1st October, 1979.
- No. 696—Carlton, Murray Ralph James, 3 Hendon Place, Wilson, W.A. 6107. 1st October, 1979.
- No. 697—Castalanelli, Martin Anthony, C/- Associated Surveys, 140 Colin Street, West Perth, W.A. 6005. 1st October, 1979.
- No. 698—Dawson, John Richard, Lot 457, Finn Court, Singleton, W.A. 6210. 1st October, 1979.
- No. 699—Gorman, Gerard Brian, 11 Pinxton Court, Carine, W.A. 6020. 1st October, 1979.
- No. 700—Harrison, Nicholas Jeffrey, C/- M. M. Fisher and Assoc., 34 St. Quentin Avenue, Claremont, W.A. 6010. 1st October, 1979.

- No. 701—Holloway, Robert David, 26 Wallace Street, Belmont, W.A. 6104. 1st October, 1979.
- No. 702—McKellar, Gregory Ross, 31 Reen Street, Kewdale, W.A. 6105. 1st October, 1979.
- No. 703—McKinney, Roderick James, 37 Hartwell Street, Coolbinia, W.A. 6050. 1st October, 1979.
- No. 704—Schuiling, Lindsay Charles, C/- Dept. of Lands and Surveys, Cathedral Ave., Perth, W.A. 6000. 1st October, 1979.
- No. 705—Temby, Owen Frederick, 16 Ferndale Street, Floreat Park, W.A. 6014. 1st October, 1979.
- No. 706—Tozer, Robert Willcocks, 32 Raleigh Road, Sorrento, W.A. 6020. 1st October, 1979.
- No. 707—Trevaskis, Peter James, 35 Monk Street, Kensington, W.A. 6151. 1st October, 1979.

S. J. STOKES, Secretary, Land Surveyors' Licensing Board.

BUSH FIRES ACT, 1954-1977.

(Section 33.)

Shire of Kalamunda.

Notice to all Owners and/or Occupiers of Land in the Shire of Kalamunda.

PURSUANT to the powers contained in section 33 of the above Act you are hereby required on or before the 30th November, 1979 to remove from the land owned or occupied by you all inflammable material or to clear firebreaks in accordance with the following, and thereafter to maintain the land or the firebreaks clear of inflammable material up to and including the 31st day of March, 1980.

You shall on or before the 30th day of November, 1979 or within fourteen days of the date of your becoming the owner or occupier should this be after the 15th day of November, 1979:—

- (1) On Townsite Land or Land subdivided for Residential Purposes—clear of all inflammable material firebreaks at least three metres wide immediately inside all external boundaries of the land and also immediately surrounding all buildings situated on the land. Keep gardens free of unnecessary leaves and rubbish, and lop any trees that can endanger your house in the event of a fire.
- (2) Rural Land—clear of all inflammable material firebreaks at least three metres wide immediately inside all external boundaries of the land and within thirty metres of the perimeter of any haystack, building or group of buildings, so positioned as to completely surround such haystack, building or group of buildings.
- (3) Fuel Dumps and Depots—remove all inflammable material from all land where fuel drum ramps or dumps are located and where fuel drums, whether containing fuel or not, are stored, to a distance of at least five metres outside the perimeter of any drum, ramp or stack of drums.

If it is considered to be impracticable for any reason to clear firebreaks or to remove infiammable material from land required by this notice, you may apply to the Council or its duly authorised officer in writing on or before the 15th November, 1979 for permission to provide firebreaks in alternative positions or to take alternative action to abate fire hazards on the land. If permission is not granted by the Council or its duly authorised officer, you shall comply with the requirements of this notice.

The Firebreaks Inspection Officer will commence inspection of firebreaks and fire hazards early in the season.

The penalty for failing to comply with this notice is a fine of \$400, or a prescribed penalty of \$40 on service of an infringement notice, and a person in default is also liable whether prosecuted or not, to pay the cost of performing the work directed by this notice if it is not carried out by the owner or occupier by the date required by this notice.

If the requirements of this notice are carried out by burning, such burning must be in accordance with the relevant provisions of the Bush Fires Act, which include the necessity for permits to burn during the restricted burning season.

By Order of the Council,

E. H. KELLY, Shire Clerk.

BUSH FIRES ACT, 1954-1977.

Shire of Denmark.

Notice to Owners and Occupiers of Rural and Townsite Land Within the Shire of Denmark.

PURSUANT to the powers contained in section 33 of the above Act, owners or occupiers of land within the Shire are hereby required to clear firebreaks on the land owned or occupied by you on or before the 1st day of January, 1980, in accordance with the following, and thereafter to maintain the firebreaks clear of inflammable material up to and including the 22nd day of May, 1980.

You shall clear of all inflammable material firebreaks at least 2 metres wide:—

- (a) Immediately inside or outside all external boundaries of the land and also immediately surrounding all buildings and/or haystacks, or groups of buildings and/or haystacks situated on the land; and
- (b) not more than 100 m and not less than 20 m from the perimeter of all buildings and/or haystacks or groups of buildings and/or haystacks situated on the land; and
- (c) where the area of the land exceeds 120 ha, additional firebreaks so as to divide the land into areas of not more than 120 ha, which are completely surrounded with a firebreak at least 2 metres wide; and
- (d) you shall clear firebreaks at least 3 metres wide additional to those required in paragraphs (a), (b) and (c) above so as to completely surround the perimeter of land occupied by drums used for the storage of inflammable liquid whether the drums contain inflammable liquid or not, including any land on which ramps for holding the drums are constructed. All land within the perimeter of the firebreak required by this paragraph is also to be cleared of inflammable material and maintained clear of inflammable material up to and including the 22nd day of May, 1980.

If it is considered to be impracticable for any reason to clear firebreaks as required by this notice, you may apply to the Council or its duly authorised officer not later than the 15th day of December, 1979, for permission to provide firebreaks in alternative positions or to take alternative action to abate fire hazards on the land. If permission is not granted by the Council or its duly authorised officer, you shall comply with the requirements of this notice.

The penalty for failing to comply with this notice is a fine of not less than \$10 nor more than \$200, and a person in default is also liable, whether prosecuted or not, to pay the costs of performing the work directed in this order if this is not carried out by the owner or occupier by the date required by this notice.

Council will be prepared to accept well grazed kikuyu as an adequate fire break.

Dated this 26th day of July, 1979.

By order of the Council,

G. H. McCUTCHEON, Shire Clerk.

BUSH FIRES ACT. 1954-1977.

Shire of Lake Grace.

Notice to all Owners and/or Occupiers of Land in the Shire of Lake Grace.

PURSUANT to the powers contained in section 33 of the above Act, you are hereby required on or before the 1st day of November 1979, to plough, cultivate, scarify, burn or otherwise clear upon the land firebreaks clear of all inflammable materials at least three metres, according to the following directions and in the following positions on all rural and townsite land owned or occupied by you and thereafter up to including the 31st day of March, 1980, to maintain the firebreaks clear of all inflammable materials:—

- (a) Immediately inside all external boundaries of the property or as near as practicable, firebreaks of not less than 3 metres wide and;
 - (b) where buildings, haystacks, fuel ramps, fuel tanks and stored fuel drums are situated on the land, firebreaks of not less than 2.5 metres wide within 33.5 metres of the perimeter of such buildings, haystacks, fuel ramps, fuel tanks and stored fuel drums in such manner as to completely encircle the buildings, haystacks, fuel ramps, fuel tanks and stored fuel drums and;
- 2. Where land is in crop and adjoins the railway line reserve a firebreak of not less than 3 metres wide encircling the crop and:
- (a) immediately surrounding an aerial landing ground situated on the land a firebreak of not less than 6 metres wide and;
 - (b) the aerial landing ground used as the motor start up, refueling and maintenance area to be completely cleared of inflammable materials for a radius of 18 metres and;
- 4. Maintain clear of all inflammable materials all townsite blocks and;
- 5. Where the bush or land has been bull-dozed, chained or prepared in any similar manner for clearing by burning (whether intended to burn the bush or not) provide a firebreak of not less than 12 metres wide immediately inside the external boundaries of the land so prepared. If you become owner or occupier of land after the 1st day of November, 1979 the requirements of this notice are varied so as to require you to comply with the terms of this notice within 14 days of the date of your becoming owner or occupier of such land, instead of on or before the 1st day of November, 1979. The firebreaks required by this notice are to be maintained clear of inflammable materials up to and including the 31st day of March, 1980.

If it is considered to be impracticable for any reason to clear firebreaks as required by the notice you may apply to the Council or its duly authorised officer for permission to provide firebreaks in alternative positions on the land. If permission is not granted by the Council or its duly authorised officer, you shall comply with the requirements of this notice.

The penalty for failing to comply with this notice is a fine, of not exceeding four hundred dollars (\$400) and a person in default is also liable, whether prosecuted or not, to pay the cost of performing the work directed in this notice if it is not carried out by the owner or occupier by the date required by this notice.

If the requirements of this notice are carried out by burning, such burning must be in accordance with the relevant provisions of the Bush Fires Act.

By Order of the Council,

M. R. ANSTEY, Shire Clerk. TOWN PLANNING AND DEVELOPMENT ACT. 1928 (AS AMENDED).

Notice that a Town Planning Scheme Amendment has been Prepared and is Available for Inspection.

City of Canning—Town Planning Scheme No. 16

—Amendment No. 167.

T.P.B. 853/2/16/18 Pt. 167

NOTICE is hereby given that the Council of the City of Canning in pursance of its powers under the Town Planning and Development Act, 1928 (as amended) has prepared a Town Planning Scheme amendment for the purpose of amending the Scheme Text to redefine the definition of "Veterinary Clinic".

All plans and documents setting out and explaining the amendment have been deposited at Council Offices, 1317 Albany Highway, Cannington, and will be open for inspection without charge during the hours of 9.00 a.m. to 4.00 p.m. on all days of the week except Saturdays, Sundays and Public Holidays until and including the 9th November, 1979.

The plans and documents have also been deposited at the office of the Town Planning Department, Perth and will similarly be open for inspection for the same period between the hours of 10 a.m. and 4 p.m.

Any person who desires to make a submission on the amendment should make the submission in writing in the form prescribed by the regulations and lodge it with The Town Clerk, Canning City Council, 1317 Albany Highway, Cannington, W.A. 6107, on or before the 9th November, 1979.

N. I. DAWKINS, Town Clerk.

TOWN PLANNING AND DEVELOPMENT ACT, 1928 (AS AMENDED).

Notice that a Town Planning Scheme Amendment has been Prepared and is Available for Inspection.

City of Fremantle—Town Planning Scheme No. 2
—Amendment No. 89.

T.P.B. 853/2/5/4 Pt. 89.

NOTICE is hereby given that the Council of the City of Fremantle in pursuance of its powers under the Town Planning and Development Act, 1928 (as amended) has prepared a Town Planning Scheme amendment for the purpose of amending the Scheme Text to include a new clause introducing provisions relating to Screen Walls in residential areas.

All plans and documents setting out and explaining the amendment have been deposited at Council Offices, corner William and Newman Streets Fremantle and will be open for inspection without charge during the hours of 8.30 a.m. to 5.00 p.m. on all days of the week except Saturdays, Sundays and Public Holidays until and including the 14th January, 1980.

The plans and documents have also been deposited at the office of the Town Planning Department, Perth and will similarly be open for inspection for the same period between the hours of 10 a.m. and 4 p.m.

Any person who desires to make a submission on the amendment should make the submission in writing in the form prescribed by the regulations and lodge it with The Town Clerk, Fremantle City Council, P.O. Box 807, Fremantle, W.A. 6160, on or before the 14th January, 1980.

S. W. PARKS, Town Clerk. TOWN PLANNING AND DEVELOPMENT ACT, 1928 (AS AMENDED).

Notice that a Town Planning Scheme Amendment has been Prepared and is Available for Inspection.

City of Fremantle—Town Planning Scheme No. 2
—Amendment No. 90.

T.P.B. 853/2/5/4 Pt. 90.

NOTICE is hereby given that the Council of the City of Fremantle in pursuance of its powers under the Town Planning and Development Act, 1928 (as amended) has prepared a Town Planning Scheme amendment for the purpose of amending the Scheme Text definition of "Noxious Industry" to include a bag store and including the "bag store" classification as being permissible within the Warehouse Zone.

All plans and documents setting out and explaining the amendment have been deposited at Council Offices, corner of William and Newman Streets Fremantle and will be open for inspection without charge during the hours of 8.30 a.m. to 5.00 p.m. on all days of the week except Saturdays, Sundays and Public Holidays until and including the 16th November, 1979.

The plans and documents have also been deposited at the office of the Town Planning Department, Perth and will similarly be open for inspection for the same period between the hours of 10 a.m. and 4 p.m.

Any person who desires to make a submission on the amendment should make the submission in writing in the form prescribed by the regulations and lodge it with The Town Clerk, Fremantle City Council, P.O. Box 807, Fremantle, W.A. 6160, on or before the 16th November, 1979.

S. W. PARKS, Town Clerk.

TOWN PLANNING AND DEVELOPMENT ACT, 1928 (AS AMENDED).

Advertisement of Approved Town Planning Scheme Amendment.

City of Stirling—District Planning Scheme—Amendment No. 112.

T.P.B. 853/2/20 Pt. 112.

IT is hereby notified for public information, in accordance with section 7 of the Town Planning and Development Act, 1928 (as amended) that the Minister for Urban Development and Town Planning approved the City of Stirling Town Planning Scheme Amendment on the 3rd October, 1979 for the purpose of rezoning portions of various Herdsman Lake Lots from "General Residential GR4" and "Regional Open Space" to "Single Residential", as depicted on the amending plan adopted by Council on the 19th December, 1978 and approved by the Minister for Urban Development and Town Planning.

G. J. BURKETT, Mayor.

M. SARGANT, Town Clerk.

TOWN PLANNING AND DEVELOPMENT ACT, 1928 (AS AMENDED).

Advertisement of Approved Town Planning Scheme Amendment.

Shire of Beverley Town Planning Scheme No.1—Amendment Nos. 5 and 6.

T.P.B. 853/4/5/1 Pts. 5 and 6.

IT is hereby notified for public information, in accordance with section 7 of the Town Planning and Development Act, 1928 (as amended) that the

Minister for Urban Development and Town Planning approved the Shire of Beverley Town Planning Scheme Amendment on the 3rd October, 1979 for the purpose of rezoning land as follows:—

Amendment No. 5—Beverley Lots 6 and 7 of Sub Lots 143 and 144, from "Institutions and Private Clubs" to "Residential".

Amendment No. 6—Portion of Beverley Lot 10 of Avon Location 423 from "Rural" to "Institutions and Private Clubs".

G. L. KILPATRICK, President.

D. J. CUNNINGHAM, Shire Clerk.

TOWN PLANNING AND DEVELOPMENT ACT, 1928 (AS AMENDED).

Advertisement of Approved Town Planning Scheme Amendment.

Shire of Dardanup Town Planning Scheme No. 3—Amendment No. 2.

T.P.B. 853/6/9/6 Pt. 2.

IT is hereby notified for public information, in accordance with section 7 of the Town Planning and Development Act, 1928 (as amended) that the Minister for Urban Development and Town Planning approved the Shire of Dardanup Town Planning Scheme Amendment on the 4th October, 1979 for the purpose of rezoning Boyanup Agricultural Area Lot 317 Moore Road, from "General Farming Zone" to "General Industry Zone" and "Recreation Zone" as depicted on the amending plan adopted by Council on the 20th April, 1979 and approved by the Minister for Urban Development and Town Planning.

W. H. RATCLIFFE, President.

C. J. SPRAGG, Shire Clerk.

TOWN PLANNING AND DEVELOPMENT ACT, 1928 (AS AMENDED).

Notice that a Town Planning Scheme Amendment has been Prepared and is Available for Inspection.

Shire of Mundaring Town Planning Scheme No. 1—Amendment No. 71.

T.P.B. 853/2/27/1 Pt. 71.

NOTICE is hereby given that the Mundaring Shire Council in pursuance of its powers under the Town Planning and Development Act, 1928 (as amended) has prepared a Town Planning Scheme amendment for the purpose of rezoning Lots 51, 98, Part 99 and Part 100, Halifax Place, Mundaring, from "Rural" to "Light Industry".

All plans and documents setting out and explaining the amendment have been deposited at Council Offices, Mundaring and will be open for inspection without charge during the hours of 9.00 a.m. to 4.00 p.m. on all days of the week except Saturdays, Sundays and Public Holidays until and including the 14th January, 1980.

The plans and documents have also been deposited at the office of the Town Planning Department, Perth and will similarly be open for inspection for the same period between the hours of 10 a.m. and 4 p.m.

Any person who desires to make a submission on the amendment should make the submission in writing in the form prescribed by the regulations and lodge it with the Shire Clerk, Mundaring Shire Council, P.O. Box 20, Mundaring, W.A. 6073, on or before the 14th January, 1980.

M. N. WILLIAMS, Shire Clerk.

TOWN PLANNING AND DEVELOPMENT ACT, 1928 (AS AMENDED).

Advertisement of Approved Town Planning Scheme Amendment.

Shire of Rockingham—Town Planning Scheme No. 1—Amendment No. 74.

T.P.B. 853/2/28/1 Pt. 74.

IT is hereby notified for public information, in accordance with section 7 of the Town Planning and Development Act, 1928 (as amended) that the Minister for Urban Development and Town Planning approved the Shire of Rockingham Town Planning Scheme Amendment on the 3rd October, 1979 for the purpose of:—

(1) Adding a new definition, to read as follows, after the definition of "Professional Office or Room" in Clause 1.12:

"Professional Offices" means any building used for the purpose of his profession by an Accountant, Architect, Artist, Author, Barrister, Chiropodist, Consular Official, Dentist, Doctor, Engineer, Masseur, Nurse Physiotherapist, Quantity Surveyor, Solicitor, Surveyor, Teacher (other than a Dancing Teacher or Music Teacher), Town Planner, or a person having in the opinion of the Council, an occupation of a similar nature.

(2) Deleting Clause 5.20 (ii) and substituting in its place, the following:

Lot 174, Sub Lot 1, Thorpe Street, to be used for no other purpose than "Professional Office" or residence.

A. POWELL,

President.

D. J. CUTHBERTSON, Shire Clerk.

TOWN PLANNING AND DEVELOPMENT ACT, 1928 (AS AMENDED).

Notice that a Town Planning Scheme Amendment has been Prepared and is Available for Inspection.

Shire of Wanneroo—Town Planning Scheme No. 1—Amendment No. 159.

T.P.B. 853/2/30/1 Pt. 159.

NOTICE is hereby given that the Wanneroo Shire Council in pursuance of its powers under the Town Planning and Development Act, 1928 (as amended) has prepared a Town Planning Scheme amendment for the purpose of amending the Scheme Text to clarify the definitions of Motor Repair Stations and Smash Repair Stations.

All plans and documents setting out and explaining the amendment have been deposited at Council Offices, Wanneroo and will be open for inspection without charge during the hours of 8.45 a.m. to 4.45 p.m. on all days of the week except Saturdays, Sundays and Public Holidays until and including the 14th January, 1980.

The plans and documents have also been deposited at the office of the Town Planning Department, Perth and will similarly be open for inspection for the same period between the hours of 10 a.m. and 4 p.m.

Any person who desires to make a submission on the amendment should make the submission in writing in the form prescribed by the regulations and lodge it with The Shire Clerk, Wanneroo Shire Council, P.O. Box 21, Wanneroo, WA 6065, on or before the 14th January, 1980.

N. S. BENNETTS, Shire Clerk.

PUBLIC WORKS DEPARTMENT

Tenders, closing at West Perth, at 2.30 p.m. on the dates mentioned hereunder, are invited for the following projects.

Tenders are to be addressed to the Minister (either for Works or for Water Supply, Sewerage and Drainage, as indicated on the tender document).

C/- Contract Office
Public Works Department,
Dumas House,
2 Havelock Street,

West Perth. Western Australia 6005

and are to be endorsed as being a tender for the relevant project.

The highest, lowest, or any tender will not necessarily be accepted.

Contract No.	Project	Closing Date	Tender Documents now available at
21780	Bunbury Foreshore Storm Surge Barrier	16/10/79	P.W.D., West Perth P.W.D., A.D., Bunbury
21781	Morawa Hospital Repairs and Renovations Mechanical Services	23/10/79	P.W.D., West Perth Police Station Morawa
21782	Brookton District High School 2 Classrooms and Resource Centre	16/10/79	P.W.D., A.D., Geraldton P.W.D., West Perth P.W.D., A.D., Northam Police Station Brookton
21783	Dunsborough Primary School—Alterations and Additions	16/10/79	P.W.D., West Perth P.W.D. A.D., Bunbury
21784	Metropolitan Prison Complex Canning Vale Medium Security Unit Steel Security Grilles	16/10/79	P.W.D., West Perth
21785*	Metropolitan Prison Complex Canning Vale Medium Security Unit Aluminium Windows and Doors	18/10/79	P.W.D., West Perth
21786	Agricultural Department—Albany Office New Fertilizer, Feed and Equipment Shed	16/10/79	P.W.D., West Perth P.W.D., A.D., Albany
ADQ 1572	Leonora Department for Community Welfare Nabberu Hostel Supply and Installation of Sheet vinyl Floorcovering	23/10/79	P.W.D., A.D., Furniture Office, 16 Kings Park Road, West Perth P.W.D., A.D., Kalgoorlie Architectural Division Hannan Street
21787† 21788	Forests Department—Como State Headquarters Erection Fitzroy Crossing New Police Complex Alterations and Additions	30/10/79 30/10/79	P.W.D., West Perth P.W.D., West Perth P.W.D., A.D., Derby Fitzroy Crossing Police Stn

PUBLIC WORKS DEPARTMENT—continued

Contract No.	Project	Closing Date	Tender Documents now available at
21789	Mundaring Police Station New Complex	23/10/79	P.W.D. West Perth
21790	Wickepin Police Station New Complex	23/10/79	P.W.D., West Perth P.W.D., A.D., Narrogin Police Station—Wickepin
21791	Dumbleyung Police Station New Complex	23/10/79	P.W.D., West Perth P.W.D., A.D., Narrogin Police Station—Dumbleyung
21792	Mingenew Police Station New Cell Block	23/10/79	P.W.D., West Perth P.W.D., A.D., Geraldton Available at Police Station Mingenew
21793	Kulin Police Station New Complex	23/10/79	P.W.D., West Perth P.W.D., A.D., Narrogin Available at Police Station Kulin
21794	Cranbrook Primary School Alterations and Additions	23/10/79	P.W.D., West Perth P.W.D., A.D., Albany Cranbrook Police Station
21795	Shelley Primary School 6 Classrooms and Covered Assembly Erection	16/10/79	P.W.D., West Perth
21796	Broomehill Primary School Toilet Additions	23/10/79	P.W.D., West Perth P.W.D., A.D., Albany Broomehill Police Station
ADQ 1579	Koorilla Primary School—Benedick Road, Coolbellup—Supply and Installation of Carpet	16/10/79	P.W.D., A.D., Furniture Office 16 Kings Park Rd West Perth 6005
ADQ 1580	Wooroloo Hospital Floor and Wall Coverings Nominated Sub- Contract	16/10/79	P.W.D., A.D., Furniture Office 16 Kings Park Road West Perth 6005
21797	Derby Water Supply Construction of Pump Station Building	6/11/79	P.W.D., West Perth P.W.D., 2 Coolibah Drive Kununurra P.W.D., Brand Street, South Hedland
21798	Northam Senior High School Repairs and Renovations 1979 Externally	30/10/79	P.W.D., West Perth P.W.D. A.D., Northam
21799	Derby Water Supply—Design and Construction of 500 Cubic Metre Capacity Steel Elevated Tank	6/11/79	P.W.D., West Perth
21800 21801	Rockingham Hospital New Recovery Ward Fremantle Hospital Supply and Installation of a Central Fire Alarm Monitoring System	23/10/79 30/10/79	P.W.D., West Perth P.W.D., West Perth
21802‡ 21803	Leederville Audio-Visual Centre Recording Studios Mt Lockyer Primary School (Albany) Four Classrooms and Resource Centre	30/10/79 30/10/79	P.W.D., West Perth P.W.D., West Perth P.W.D., A.D., Albany
21804	Eaton Primary School (Bunbury) Additions to Administration	30/10/79	P.W.D., West Perth P.W.D., A.D., Bunbury
21805	Goomalling District High School Library Resource Centre	30/10/79	P.W.D., West Perth P.W.D., A.D., Northam
ADQ1588	Wilson Primary School Supply and Lay Carpet	16/10/79	P.W.D., A.D., Furniture Office 16 Kings Park Road, West Perth
21806	Dongara District High School. Administration and Teaching Block Additions	6/11/79	P.W.D., West Perth P.W.D., A.D., Geraldton
21807	Fremantle Hospital—South Terrace Additions Supply and Lay Carpet and Sheet Vinyl—Wall and Floor Finishes L3, 7–11 Doc. 20.1.2	30/10/79	P.W.D., West Perth
21808	Community Welfare Department Riverbank Boys Reformatory Cabin Block Air Conditioning Systems Job No. 80/23/3	6/11/79	P.W.D., West Perth
21809	P.W.D., C.W.S. Albany P.D. and I. Depot Alterations and Additions	6/11/79	P.W.D., West Perth P.W.D., A.D., Albany P.W.D., A.D., Bunbury
21810	Karratha Depot Workshop Building	13/11/79	P.W.D., West Perth P.W.D., Karratha P.W.D., Port Hedland
21811	Roebourne—Department for Community Welfare Weerianna Hostel New Transportable Hostel Unit	13/11/79	P.W.D., West Perth P.W.D., A.D., Port Hedland
21812	Transportable Pre-primary Centres 1979–80	30/10/79	P.W.D., West Perth

^{*} Closing at W.A. State Tender Board 74 Murray St. Perth at 10.00 am.

[†] Deposit on Documents \$200.

[‡] Deposit for Documents \$100.

M.R.D. 42/170-A

Main Roads Act, 1930-1977; Public Works Act, 1902-1974

NOTICE OF INTENTION TO TAKE OR RESUME LAND

THE Minister for Works hereby gives notice, in accordance with the provisions of Section 17(2) of the Public Works Act, 1902–1974, that it is intended to take or resume under Section 17(1) of that Act the pieces or parcels of land described in the Schedule hereto and being all in the Mandurah District, for the purpose of the following public works namely, widening of the Mandurah-Pinjarra Road, and that the said pieces or parcels of land are marked off on Plan M.R.D., W.A., 7902-138, which may be inspected at the office of the Commissioner of Main Roads, Waterloo Crescent, East Perth.

SCHEDULE

No.	Owner or Reputed Owner	Occupier or Reputed Occupier	Description	Area (approx.)
1.	Ray Parkin Boucaut	R. P. Boucaut	Portion of Cockburn Sound Location 16 and being part of Lot 122 on plan 2086 (Certificate of Title Volume 23 Folio 139A)	1 006 m²
2.	Henry Robert Edward Davey and Frederica Patricia Davey as joint tenants of one undivided fifth share. Jans Nominees Pty. Ltd., Ronald John Rigg, Alfred John Rigg, and John Robert Veany all as tenants in common of one undivided fifth share each	H. R. E. and F. P. Davey, Jans Nominees Pty. Ltd. R. J. and A. J. Rigg and J. R. Veany	Portion of Cockburn Sound Location 16 and being part of Lot 123 on plan 2086 (Certificate of Title Volume 1132 Folio 423)	1 006 m ²

Dated this 10th day of October 1979.

W. J. ALLAN, Secretary, Main Roads.

M.R.D. 42/3-D

Main Roads Act, 1930-1977; Public Works Act, 1902-1974

NOTICE OF INTENTION TO TAKE OR RESUME LAND

THE Minister for Works hereby gives notice, in accordance with the provisions of Section 17(2) of the Public Works Act, 1902–1974, that it is intended to take or resume under Section 17(1) of that Act the pieces or parcels of land described in the Schedule hereto and being all in the Mt. Barker District, for the purpose of the following public works namely, widening the Albany Highway, and that the said pieces or parcels of land are marked off on Plan M.R.D., W.A., 7901–43—7901–48 inclusive, which may be inspected at the office of the Commissioner of Main Roads, Waterloo Crescent, East Perth.

SCHEDULE

No.	Owner or Reputed Owner	Occupier or Reputed Occupier	Description	Area (approx.)
1.	John Brinsley Bush and Ruth Erika Bush		Portion of Plantagenet Location 4659 (Certificate of Title Volume 1222 Folio 864)	
2.	Clive Harold Milton and Regina Milton	C. H. and R. Milton	Portion of Plantagenet Location 1414 (Certificate of Title Volume 42 Folio 185A)	5 800 m ²
3.	Henry James Trundle and Maud Trundle	H. J. and M. Trundle	Portion of Plantagenet Location 1415 (Certificate of Title Volume 1110 Folio 746)	5 860 m²
4.	Bruce Maxwell Mitchell Wright	B. M. M. Wright	Portion of Plantagenet Location 3205 (Certificate of Title Volume 1486 Folio 237)	9 800 m²
5.	Bruce Maxwell Mitchell Wright	B. M. M. Wright	Portion of Plantagenet Location 1511 (Certificate of Title Volume 508 Folio 169A)	2 420 m²
6.	Bruce Maxwell Mitchell Wright	B. M. M. Wright	Portion of Plantagenet Location 1425 (Certificate of Title Volume 745 Folio 122)	1·453 0 ha
7.	Bruce Maxwell Mitchell Wright	B. M. M. Wright	Portion of Plantagenet Location 4900 (Certificate of Title Volume 1179 Folio 525)	8 900 m ²
8.		T. W. and Y. G. D. Cullen	Portion of Plantagenet Locations 1451 and 2720 (Certificate of Title Volume 42 Folio 186A)	4 135 m ²

TOWN	OF	GERALI	OTON.

STATEMENTS OF RECEIPTS AND PAYMENTS FOR YEAR ENDED 30th JUNE, 1979.

Municipal Fund.

Receipts.

								\$
								961 728
Licenses								23 624
Statutory			ιt					380 687
Tax Shari								325 707
Governmen								101 837
	om P	roper	ty					44 928
	entre							22 729
Infant He			es					6 094
Sanitation						,		224 109
Fines and								2 841
Self Supp				oayme:	ats			70 021
Commissio		Inte			• • • • •		••••	187 563
Private Wo		****			• • • • •		••••	205 350
Contributi		wo.	rks	••••			••••	75 567
	ceipts	041					••••	4 482
Transfers	from							4.000
Trust,			uun		••••	••••		4 869
Parkin	g run	a			••••			4 795
							-	\$2 646 931
Surplus B	alance	1/7	/79					157 346
burpius D	alance	1/ 1/	, 10					137 340
								\$2 804 277
								Ψ= 004 E11

Payments.

			\$
Administrative Staff			208 918
Administrative Members			16 814
Debt Service		****	350 506
Public Works:			
Road and Drainage			456 670
Street Lights			42 314
Parks and Reserves maintena			280 507
Parks and Reserves construc	tion		140 411
Building Maintenance and C	Operation		77 374
Building Construction and E	quipment		28 864
Miscelianeous Works			52 549
Bush Fire Control			5 495
Town Planning			27 188
Health and Sanitation Services			259 940
Ranger Services			11 127
Building Control			24 171
Library		****	54 627
Aquatic Centre			41 652
Public Works Overheads unalloca			43 722
Stocks over allocated			Cr. 5 695
Plant operating costs, unallocat			13 172
Dlone			80 753
Donations and Grants			46 085
777 - 3			206 395
			3 778
			12 375
1504h Colobantions			
150th Celebrations		••••	19 325
C.Y.S.S. Payments (ex grant)			25 094
Family Day Care			9 528
Transfers to Other Funds:			
Reserve Funds			138 000
Trust Stat. Road Grants			31 608
		_	
			\$2 708 317
Surplus Balance 30/6/79			95 960
		_	
			\$2 804 277

PARKING FUND.

Receipts.

Meter and Ticke	hines	 	 \$ 42 887
Fines and Penal Miscellaneous	 	 ••••	 34 168 5 461
			\$82 516

Payments.

	\$
General Operating Expenses	51 047
Maintenance	22 229
Plant and Equipment	4 445
Transfer to Municipal Fund (Debt Service)	4 795
	\$82.516

BALANCE SHEET AS AT 30th JUNE, 1979.

Assets.

\$	\$
Current Assets: Cash at bank and on hand 86 4 Advance A/cs. 60 Building Society Deposit 10 0 Council Funds in Trust 1 450 4 Debtors 206 6 Stocks 63 2	00 00 71 57
Non Current Assets: Trust Funds (See notes) 1 583 3	74 59 14
Deferred Assets:	— 2 191 5 4 7
Debtors Self Supporting Loans Fixed Assets (At cost—Less Deprecia- tion)	996 467
Buildings 15014 Office Furniture and Equipment 5719 Plant Vehicles and Equipment 47433 Aquatic Centre and Equipment 47434 Vacant Freehold Land (See 1900) Notes) 7365	92 92 40 74
Tools at Valuation 72	02
	3 103 970
Total Asse	ts \$8 214 852
Liabilities.	
	\$
Current Liabilities: Creditors	29 799
	1 583 374
Deferred Liabilities: Loans (See notes)	2 872 951
Total Liabilitie	
Municipal Accumulation Account Surply (which includes Reserves of \$298 259)	us \$3 728 728

Contingent Liability: The amount of loan interest included in loan debentures issued and payable over the life of the loan but not shown in the Balance Sheet as a liability is about \$2 215 326 which includes \$1 226 455 from self supporting loans.

Trust Funds: The amount shown of \$1 583 374 includes the amount of \$1 450 471 which are Council funds and shown in current assets under the sub heading "Council Items in Trust A/c."

Vacant Lind: Is shown at cost except for the line of th

Vacant Land: Is shown at cost except for about \$224 000 which represents an imputed value for land held by Council in fee simple with no apparent encumbrances, which has not been shown in Council's books for value prior to 1978.

Deferred Liabilities: The loan liability shown of \$2 872 951 is Council's liability, however \$996 467 is due to be paid by Sporting Bodies etc., who have been granted self supporting loans.

L. J. HARRIS,

Mayor.

\$8 214 852

J. W. FLATOW, Town Clerk.

J. E. J. PURCHASE, Treasurer.

I have examined the books of accounts, vouchers and documents of the Town of Geraldton for the twelve months ended 30th June, 1979, and, subject to my separate report, I certify that in my opinion the abovementioned statements are correct.

R. E. GRAY, A.A.S.A.

SHIRE OF CUBALLING.

STATEMENT OF RECEIPTS AND PAYMENTS FOR THE YEAR ENDING 30th JUNE, 1979.

Receipts.

				85
Rates		 		73 751.26
Licenses		 		44 554.40
Government Grants		 ****		83 800.00
Commonwealth Aid Roads	••••	 		38 108.00
Income from Property		 		8 379.76
Sanitation Charges		 		70.33
Traffic Control		 	• • • • •	4 817.00
Vermin and Weed Control		 	••••	26.80
Other Revenue	••••	 ••••		28 839.67
			_	

\$282 347.22

Payments.	Payments.
Administration:—	Administration:
Staff Section 28 656.95	Staff 56 592.0
Members Section 3 735.93 ebt Service 43 611.97	Members 11 198.0 Debt Service 139 109.1
100.010.00	Public Works and Services 357 055.8
ailding Construction and equipment 12 080.54	The day of the contract of the
uilding Maintenance 4225.14 ealth Services 489.00	Road Maintenance—Street Lights
ermin Services 1 683.79	Property Maintenance 56 542.7
	Building Maintenance 19874.1
raffic Control 628.26 ublic Works Overheads	Library Operational Costs 8132.2 Private Works 88 069.6
ant, Machinery and tools 37 263.92	Town Planning Scheme 4336.0
peration Costs	Health Services 32 544.5 Noxious Weeds Control 30.2
aterials Cr. 1 661.20 ommonwealth Aid Roads 44 212.50	Health Services 32 544.5
onations and Grants 775.00	178mc Control 151.8
ther Expenditure 2 188.62	Dog Control 97.6 Cemetery 144.5
\$286 427.02	Gingin History 1711.4
	Plant, Machinery and Tools 166 417.
SUMMARY.	Bush Fire Equipment 3946. Depot—Tools 712.
alance as at 1st July, 1978 12 223.18	Land Purchases 984.3
eccipts to 30th June, 1979 282 347.22	Payments to Main Roads Department 6 921.2 Transfer to Long Service Leave Reserve Fund 4 000.0
\$294 570.40	Other Expenditure 9303.
yments to 30th June, 1979 286 427.02	Stock Account—Drums 387.
lance as at 30th June, 1979—Surplus \$8 143.38	\$1 029 566.
	SUMMARY.
BALANCE SHEET AS AT 30th JUNE, 1979.	Credit Balance 1/7/78 \$ \$
Assets.	Credit Balance 1/7/78 271.30 Receipts as per Statement 1 029 935.76
rrent Assets 8 143.38	1 030 207.
Indry Debtors 1219.06 cock on Hand 3815.96	Payments as per Statement 1 029 566.2
xed Assets 339 512.81	Balance as at 30th June, 1979 Cr. 640.8
on Current Assets 224.96 eferred Assets 9911.56	
\$362 827.73	BALANCE SHEET AS AT 30th JUNE, 1979.
Liabilities.	Assets.
\$	Current Assets 27 180.0 Non Current Assets 294 780.6
urrent Liabilities 5221.70	Deferred Assets 426 440.2
on Current Liabilities 224.96 eferred Liabilities (Loans) 226.850.72	Fixed Assets 926 523.3
\$232 297.38	Total Assets \$1 674 924.5
\$	Liabilities.
otal Assets 362 827.73	\$ 500
otal Liabilities 232 297.38	Current Liabilities 32 786.6 Non Current Liabilities 169 207.3
Iunicipal Accumulation Surplus \$130 530.35	Deferred Liabilities 970 098.3
Contingent Liabilities: The amount of interest included	Total Liabilities \$1 172 092.
Loan Debentures payable over the life of the Loan, and ot included under the heading of Loan Liabilities is	<u> </u>
oproximately \$121 390.00 of which approximately	SUMMARY.
0 048 is related to self supporting loans.	\$ #1.674.004.6
	Total Assets \$1 674 924.: Total Liabilities \$1 172 092.:
- Constitution of the Cons	Municipal Accumulation Account (Surplus) \$502 832.
We certify that the figures and particulars above are	
Drrect. L. G. GROUT,	We hereby certify that the figures and newticulars above
President.	We hereby certify that the figures and particulars about are correct.
T. W. BRADSHAW,	B. W. ROE, President.
Shire Clerk.	
*version in the contract of	N. H. V. WALLACE, Shire Clerk.
	Dated 28th August, 1979.
I have examined the books and accounts of the Shire Cuballing for the year ended 30th June, 1979. I certify	We the state of th
nat the annual statements mentioned above correspond	I certify having examined the books and account
with the books of account, vouchers and documents ubmitted for audit and are, in my opinion, correct,	"Receipts and Payments". "Adjustment Account" an
	,,,,,,
ibmitted for audit and are, in my opinion, correct, ibject to my report.	"Balance Sheet", also supporting statements, number
object to my report. M. BREMAN,	"Balance Sheet", also supporting statements, number Forms 6 to 8A both inclusive, and found same to correct in accordance with the books accounts or
abject to my report.	of the Shire of Gingin, also compared the Statements of Receipts and Payments", "Adjustment Account" as "Balance Sheet", also supporting statements, number Forms 6 to 8A both inclusive, and found same to a correct, in accordance with the books, accounts an documents produced.

SHIRE OF GINGIN.

STATEMENT OF RECEIPTS AND PAYMENTS FOR YEAR ENDED 30th JUNE, 1979.

Receipts.

Rates					 •		186 9 34.4 8
Licenses					 		14 659.64
Governmen					 • • • •		204 327.00
Income from		Prope:	rty		 		73 526.35
Private Wo					 		159 651.11
Health Ser					 		7 020.16
Fines and	Pena	ilties			 		1 046.10
Cemetery					 		247.00
Sale of Pl				ment	 		116 101.90
Contribution	ons	to W	orks		 		158 403.66
		-Dru	ıms		 		300.00
All Other					 		87 611.13
Interest of	n In	vestm	ents		 		20 107.23
						\$.	1 029 935.76

\$ 153 302.65 228.88

\$444 947.17

SHIRE OF MINGENEW.

J. PAOLINO, Government Inspector of Municipalities.

STATEMENT OF RECEIPTS AND PAYMENTS FOR THE YEAR ENDING 30th JUNE, 1979.

Receipts.

Rates		 	 	153 302.65
Licenses		 	 	228.88
Government Grants		 	 	155 083.81
Statutory Grants		 	 	39 092.00
Income from Proper	ty	 	 	64 200.78
Sanitation Charges		 	 	15.00
Water Supply Charge	S	 	 	29.07
Cemetery Receipts		 	 	312.00
Other Fees		 	 	201.13
Other Revenue		 	 	32 481.85

Payments.		Payments.	
Administration:—	\$	Administration:	\$
Staff Section Members Section	49 809.60 3 326.20	Staff Section Members Section	73 248 6 877
Debt Service Public Works and Services	88 211.90 190 972.83		118 320
Buildings Construction and Equipment Buildings Maintenance	8 973.78 27 835.51	Road Construction 1	180 361 72 966
Health Services Sanitation	4 510.66 5 342.59	Eneabba Street Construction	3 280 3 667
Control of Declared Animals and Plants Bushfire Control	4 286.31 1 407.90	Parks and Recreation Grounds	26 974
Cemeteries	300.00 1 441.79	Buildings Maintenance	241 440 38 417
Library Service Plant and Machinery	21 603.83 658.00	Furniture and Equipment	23 742 2 843
Plant Operation Costs—Unallocated Donations and Grants	123.00	Health Scheme	6 850 13 631
Other Works and Services All Other Expenditure	15 114.22 1 108.61	Vermin Control Bushfire Control	126 3 380
Transfer to Loan Redemption Reserve Fund	713.88	Operation Costs	Cr. 53 42 468
	\$425 740.70	Material Stocks Cr	. 8 161
SUMMARY.		Donations and Grants Other Works and Services	660 860
	\$ 024.09		1 111 51 057
Debit Balance 1/7/78 Plus Payments for Year	21 034.08 425 740.70	Unemployment Relief Grant Private Works	11 867 6 784
_	446 774.76	All Other Payments	8 507
Less Receipts for Year	444 947.17	\$9	931 222
Debit Balance (Overdraft) 30/6/79	\$1 827.61	SUMMARY.	
BALANCE SHEET AS AT 30th JUNE, 197	9.		\$ 194 820
Assets.		Less: Interest Booked 1977-1978—received 1978-1979	
Current Assets:	\$	(I.B.D.)	1 006
Sundry Debtors Stocks on Hand	2 909.36 658.00		193 814 746 597
Non-current Assets	13 814.70 28 897.88		940 411
Fixed Assets	570 923.34		931 222
_	\$617 203.28	Cr.	\$9 189
Liabilities.	\$	DAY ANGE GYPET AG AM ON ATTIVE AGE	
Current Liabilities	27 606.59 3 255.83	BALANCE SHEET AS AT 30th JUNE, 1979. Assets.	
Non-current Liabilities Deferred Liabilities	370 384.15		\$
_	\$401 246.57	Current Assets: Cr. Balance at Bank	9 189
SUMMARY.		Sundry Debtors Stock	1 559 3 478
Assets	\$ 617 203.28	Non-current Assets:	247
Liabilities	401 246.57	Loan Capital Bank	6 955
Municipal Accumulation Account (Surplus)	\$215 956.71	Deposits	5 614 5
		Drums	703 6
We hereby certify that the figures and contained in these statements are correct.	particulars	Deferred Assets	10 474 46 587
R. O. HOLMES,		**************************************	925 857
L. I. LOOKE,	resident.	<u>\$1.00</u>	010 674
Acting Shi	re Clerk.	Liabilities.	
		Current Liabilities:	\$
I have examined the books of accounts ar audit checks to the financial transactions of	nd applied	Sundry Creditors	9 590 1 965
of Mingenew for the year ended 30th June.	1979.	Deferred Road Expenditure Non-current Liabilities:	10 474
The accompanying financial statements ar opinion, properly drawn up in accordance Local Government Act Accounting Directions give a true and fair view of the state of affa Shire of Mingenew at the 30th June, 1979, observations contained in my separate repo	e, in my with the	Library Deposits—Trust	18
Local Government Act Accounting Directions give a true and fair view of the state of affa	so as to airs of the	Deposits—Trust	3 2
Shire of Mingenew at the 30th June, 1979, observations contained in my separate repo	subject to	Reserve Fund L.S.L Unclaimed Moneys (Trust)	5 614 108
J. PAOI	LINO,	C.R.C. 13+ Club Deferred Liabilities:	115
Government Inspector of Munic	cipalities.		513 086
		\$	540 975
		SUMMARY.	
SHIRE OF CARNAMAH.			\$ 010 674
Municipal Fund.			540 975
STATEMENT OF RECEIPTS AND PAYMENTS: YEAR ENDED 30th JUNE, 1979.	FOR THE	Municipal Accumulation (Surplus) \$	469 699
Receipts.	¢	TRADING FUND—DRIVE-IN THEATRE.	
Rates	\$ 167 985	STATEMENT OF RECEIPTS AND PAYMENTS FOR YEAR ENDED 30th JUNE, 1979.	THE
Government Grants M.R.D	181 400	Receipts.	\$
Grants Commission Statutory Grants	63 918 53 169	Gate Takings Cash Advance	3 343 40
Income from Property Sanitation	32 876 9 308	Dr. Balance 30/6/79	30 716
Cemetery	24 23 509		\$34 099
Plant and Sundry Sales Fines and Penalties Private Works		Do yym on ta	
	45 13 625	Dr. Balance 1/7/78 Payments.	24 266
Contribution to Works (Encaphe Compley)	45 13 625	Dr. Balance 1/7/78 Wages	24 266 2 423
Contribution to Works (Eneabba Complex) Contribution to Works (Eneabba Complex) Income Tax Deductions	45 13 625 25 008 86 215 51 057	Dr. Balance 1/7/78	2 423 40 4 075
Contribution to Works (Eneabba Complex)	45 13 625 25 008 86 215	Dr. Balance 1/7/78	2 423 40
Contribution to Works Contribution to Works (Eneabba Complex) Income Tax Deductions Unemployment Relief Grant	45 13 625 25 008 86 215 51 057 13 248	Dr. Balance 1/7/78	2 423 40 4 075 3 236

BALANCE SHEET. TRADING FUND—DRIVE-IN THEATRE.

	Assets				\$
Fixed Assets: Buildings Plant and Equipment		****			4 425 3 678
					\$8 103
Li	abiliti	es.		_	
					\$
Current Liabilities: Dr. Balance at Bank Deferred Liabilities:					30 716
Interest on Loans					1 633
Capital Advance			••••		10 000
Less: Net Loss					\$42 349 34 246
				-	\$8 103

We hereby certify that the figures and particulars contained in the Annual Statements are correct.

S. H. LUCAS, Deputy President.

R. S. DUTCH, Shire Clerk.

I have examined the books of account and applied audit test checks to the financial transactions of the Shire of Carnamah for the financial year ended 30th June, 1979.

The accompanying financial statements are, in my opinion, properly drawn up in accordance with the Local Government Act Accounting Directions so as to give a true and fair view of the state of affairs of the Shire of Carnamah at the 30th June, 1979, subject to observations contained in my separate report.

J. PAOLINO, Government Inspector of Municipalities.

TOWN OF MOSMAN PARK.

IT is hereby notified that Courtney James Harwood has been appointed as Building Surveyor effective on the 1st October, 1979.

The appointment of J. W. O'Byrne is hereby cancelled.

D. A. WALKER, Town Clerk.

SHIRE OF BAYSWATER.

IT is hereby notified that Mr. Raymond Douglas McArthur has been appointed as—

- (i) Ranger.
- (ii) An Authorised Officer to exercise powers under the Dog Act, 1976.
- (iii) An Authorised Officer to exercise powers under section 665B of the Local Government Act, 1960-1978.

SHIRE OF KALAMUNDA.

Authority to Prosecute.

IT is hereby notified for general information that the Council at its meeting on 24th September, 1979 resolved that the Shire Clerk—Edward Henry Kelly, Assistant Shire Clerk—Colin Charles Ainsworth, Shire Planner—David Gray, and Senior Ranger—Neville Ronald Moyle, of the Shire of Kalamunda are authorised on behalf of the Council of the Shire of Kalamunda to initiate and either in person or by Council to prosecute all complaints of offences within the district of the Shire of Kalamunda under the following Acts and By-laws:—

- (1) Local Government Act, 1960-1978.
- (2) By-laws relating to Fencing.
- (3) By-laws to Regulate Hawkers.
- (4) By-laws relating to Street Lawns and Gardens.
- (5) By-laws relating to Signs, Hoardings and Bill Posting.
- (6) By-laws relating to the Control of Noise and Nuisance,

- (7) By-laws relating to Removal and Disposal of Obstructing Animals or Vehicles.
- (8) By-laws relating to Depositing and Removal of Refuse, Rubbish, Litter and Disused Materials.
- (9) Uniform Private Swimming Pool By-laws.
- (10) Construction of Television Masts and Antennas By-law.
- (11) By-laws relating to Parking Facilities.
- (12) By-laws relating to Animals.
- (13) By-laws relating to Stalls.
- (14) Health Act, 1911-1976 as amended.
- (15) By-laws relating to the Parking of Vehicles on Street Verges.
- (16) Dog Act, 1976-1977 as amended.
- (17) Bush Fires Act, 1954-1970 as amended.
- (18) Shire of Kalamunda Town Planning Scheme—District Scheme.

S. P. WILLMOTT, President.

SHIRE OF WEST KIMBERLEY.

Litter Inspectors.

IT is hereby notified for public information that the following persons have been appointed as Litter Inspectors to the Shire of West Kimberley under the provisions of section 665B of the Local Government Act, 1960-1978:

Peter Storey. Victor William Smith.

Dated this 1st day of October, 1979.

P. R. KNEEBONE, Deputy President.

SHIRE OF KONDININ.

THE Kondinin Shire resolved on the 20th September, 1979, to appoint Mr. Graham Morrison as ranger for the reserves vested under the care, control and management of the Municipality.

A. A. SMOKER, President.

SHIRE OF DUMBLEYUNG.

Dog Control.

IT is hereby notified that Dennis Roy Ellis has been appointed as an authorised person to exercise powers under the Dog Act, 1976-1977.

Approved by Council 20th September, 1979.

K. J. LEECE, Shire Clerk.

DOG ACT, 1976-1977.

Shire of East Pilbara.

NOTICE is hereby given that Miss Valerie Bagshaw has been appointed an Authorised officer to exercise power conferred by the Dog Act, 1976-1977.

The appointment of Wesley Gard has been cancelled.

J. M. READ, Shire Clerk.

DOG ACT, 1976-1977.

Shire of Waroona.

IT is hereby notified that Mr. Thomas Richard Clark of 18 Green Street, Waroona, has been appointed Dog Catcher-Poundkeeper, for the Shire of Waroona under the above Act, able to issue and serve Infringement Notices, seize, impound, detain and dispose of dogs on behalf of this Council.

R. T. GOLDING, Shire Clerk. LOCAL GOVERNMENT ACT, 1960-1978. HEALTH ACT, 1911-1978.

Shire of Denmark.

Memorandum of Imposing Rates.

To whom it may concern:

AT a meeting of the Denmark Shire Council held on 13th August, 1979, it was resolved that the rates and charges specified hereunder should be imposed on all rateable property within the district of the Municipality in accordance with the provisions of the Local Government Act, 1960-1978, and the Health Act, 1911-1978.

Dated this 13th day of August, 1979.

F. OSBORNE,
President.

G. H. McCUTCHEON, Shire Clerk.

Schedule of Rates and Charges Levied.

General Rate in Rural Areas: 7.75c in the dollar on Unimproved Valuations.

General Rate in Townsite: 8.65c in the dollar on Unimproved Valuations.

Rubbish Service Charge: \$31.70 per annum for the removal of one standard Rubbish Bin per week.

Minimum Rate: \$40.00 per assessment.

Penalty: Penalty of 10% chargeable on all rates remaining unpaid on the 31st January, 1980.

LOCAL GOVERNMENT ACT, 1960-1978.

City of Canning.

Notice of Intention to Borrow.

Proposed Loan (No. 164) of \$300 000.

PURSUANT to section 610 of the Local Government Act, 1960-1978 the Council of the City of Canning hereby gives notice that it proposes to borrow money by the sale of debentures, repayable at the Office of the City of Canning, 1317 Albany Highway, Cannington by half yearly instalments of principal and interest for the undermentioned purposes. \$300 000 for the term of 15 years repayable by 30 equal half-yearly instalments of principal and interest. Purpose: Road, Drainage and Reserve Construction.

Plans, specifications and estimates required by section 609 are open for inspection at the office of the Council during business hours for thirty-five days after publication of this notice.

Dated this 3rd day of October, 1979.

E. CLARK,

Mayor.

N. I. DAWKINS, Town Clerk.

LOCAL GOVERNMENT ACT, 1960-1978. City of Canning.

Notice of Intention to Borrow.

Proposed Loan (No. 170) of \$360 000.

PURSUANT to section 610 of the Local Govern-PURSUANT to section 610 of the Local Government Act, 1960-1978 the Council of the City of Canning hereby gives notice that it proposes to borrow money by the sale of debentures, repayable at the Office of the City of Canning, 1317 Albany Highway, Cannington by half yearly instalments of principal and interest for the undermentioned purposes. \$360 000 for the term of 15 years repayable by 30 equal half-yearly instalments of principal and interest. Purpose: Development of Whaleback Golf Course. Whaleback Golf Course.

Plans, specifications and estimates required by section 609 are open for inspection at the office of the Council during business hours for thirty-five days after publication of this notice.

Dated this 3rd day of October, 1979.

E. CLARK,

Mayor.

N. I. DAWKINS, Town Clerk.

LOCAL GOVERNMENT ACT, 1960-1978.

City of Stirling.

Notice of Intention to Borrow.

Proposed Loan (No. 186) of \$200 000.

PURSUANT to section 610 of the Local Government Act, 1960-1978, as amended the City of Stirling hereby gives notice that it proposes to borrow by sale of single debenture or debentures, money on the following terms and for the following purof the City of Stirling by 30 half yearly instalments of principal and interest. Purpose: Construction of Buildings on Reserves.

Schedules and an estimate of the cost thereof and statement required by section 609 of the Local Government Act, 1960-1978 are open for inspection the ratepayers of the municipality at the office of the Council, Hertha Road, Osborne Park, between the hours of 10.00 a.m. and 4.00 p.m. on weekdays except Saturdays for 35 days after publication of this notice.

Dated this 3rd day of October, 1979.

G. BURKETT,

Mayor.

H. J. GLOVER, Town Clerk.

LOCAL GOVERNMENT ACT, 1960-1978.

Town of Northam.

Notice of Intention to Borrow.

Proposed Loan (No. 146) of \$25 000.

PURSUANT to section 610 of the Local Government Act, 1960-1978, the Council of the Municipality of the Town of Northam hereby gives notice that it proposes to borrow funds of up to \$25 000 by the sale of debentures repayable at the office of the Council Northam by 20 gual helf words. of the Council, Northam by 30 equal half yearly instalments of principal and interest. Purpose: Town Planning Scheme—Doctor's Hill Area.

Plans, specifications, estimates and statements as required by section 609 of the Act are open for inspection by ratepayers for a period of 35 days after gazettal of this notice.

Dated this 5th day of October, 1979.

F. A. R. KILLICK,

Mayor.

J. BOWEN

Town Clerk.

LOCAL GOVERNMENT ACT, 1960-1978. Town of Northam.

Notice of Intention to Borrow.

Proposed Loan (No. 147) of \$10 500.

PURSUANT to section 610 of the Local Government Act, 1960-1978, the Council of the Municipality of the Town of Northam hereby gives notice that it proposes to borrow funds of up to \$10 500 by the sale of debentures repayable at the office of the Council, Northam by 20 equal half yearly instalments of principal and interest. Purpose: Part Cost Civil Emergency Headquarters. Plans, specifications, estimates and statements as required by section 609 of the Act are open for inspection by ratepayers for a period of 35 days after gazettal of this notice.

Dated this 5th day of October, 1979.

F. A. R. KILLICK, Mayor.

J. BOWEN, Town Clerk.

LOCAL GOVERNMENT ACT, 1960-1978.

Town of Northam.

Notice of Intention to Borrow.

Proposed Loan (No. 148) of \$12500.

PURSUANT to section 610 of the Local Government Act, 1960-1978, the Council of the Municipality of the Town of Northam hereby gives notice that it proposes to borrow funds of up to \$12 500 by sale of debentures repayable at the office of the Council, Northam by 20 equal half yearly instalments of principal and interest. Purpose: Jubilee Oval Improvements.

Plans, specifications, estimates and statements as required by section 609 of the Act are open for inspection by ratepayers for a period of 35 days after gazettal of this notice.

Dated this 5th day of October, 1979.

F. A. R. KILLICK, Mayor.

J. BOWEN,

Town Clerk.

LOCAL GOVERNMENT ACT, 1960-1978.

Town of Northam.

Notice of Intention to Borrow.

Proposed Loan (No. 149) of \$3 000.

PURSUANT to section 610 of the Local Government Act, 1960-1978, the Council of the Municipality of the Town of Northam hereby gives notice that it proposes to borrow funds of up to \$3 000 by the sale of debentures repayable at the office of the Council, Northam by 20 equal half yearly instalments of principal and interest. Purpose: Development Parking Area.

Plans, specifications, estimates and statements as required by section 609 of the Act are open for inspection by ratepayers for a period of 35 days after gazettal of this notice.

Dated this 5th day of October, 1979.

F. A. R. KILLICK, Mayor.

J. BOWEN, Town Clerk.

LOCAL GOVERNMENT ACT, 1960-1978. Shire of Dundas.

Notice of Intention to Borrow.

Proposed Loan (No. 38) of \$30 000.

PURSUANT to section 610 of the Local Government Act, 1960-1978 the Council of the Shire of Dundas hereby gives notice of its intention to borrow money by the sale of debentures on the following terms and for the following purpose. \$30 000 for 15 years repayable by 30 equal half yearly instalments of principal and interest. Purpose: Mains extension, transformers and minor capital works for the Norseman Electricity Undertaking on behalf of the State Energy Commission of W.A.

Plans, specifications and estimates as required by section 609 of the Act are available for inspection at the offices of the Council during normal office hours for a period of thirty five days after publication of this notice. Repayments of Principal and Interest in respect to the whole of the loan will be met by the State Energy Commission of Western Australia and will not affect Local Authority Rates.

Dated this 26th day of September, 1979.

A. I. GUEST,

President.

L. GIBLETT,

Shire Clerk.

LOCAL GOVERNMENT ACT, 1960-1978.

Shire of Exmouth.

Notice of Intention to Borrow.

Proposed Loan (No. 49) of \$100 000.

PURSUANT to section 610 of the Local Government Act, 1960-1978, the Shire of Exmouth hereby gives notice that it proposes to borrow, by the sale of debentures on the following terms for the following purpose: \$100 000 for a period of ten (10) years at ruling interest rates, repayable at the office of the Shire of Exmouth, Maidstone Crescent, Exmouth, in twenty (20) equal half yearly instalments of principal and interest. Purpose: Extensions to Distribution System, Motor Vehicles, Minor Capital Works and Generating Plant for the Exmouth Electricity Undertaking.

Specifications, estimates of costs and statements as required by section 609 of the Act are open for inspection at the office of the Shire during business hours for 15 days after publication of this notice.

Note: Loan Repayments will be met by the State Energy Commission of Western Australia.

Dated this 27th day of September, 1979.

R. C. BURKETT,
President.

K. J. GRAHAM, Shire Clerk.

LOCAL GOVERNMENT ACT, 1960-1978.

Shire of Lake Grace.

Notice of Intention to Borrow.

Proposed Loan (No. 122 (1)) of \$75 000.

PURSUANT to the provisions of section 610 of the Local Government Act, 1960-1978 the Council of the Shire of Lake Grace hereby gives Notice of Intention to borrow money on the following terms for the following purpose: \$75 000 for fifteen (15) years repayable at the office of the Shire of Lake Grace by thirty (30) equal half yearly instalments of Principal and Interest. Purpose: Staff Housing.

Estimates of costs as required by section 609 of the Local Government Act, 1960-1978 are available at the office of the Council during business hours, for thirty five (35) days from publication of this notice.

Dated this 26th day of September, 1979.

B. P. WALSH,

President.

M. R. ANSTEY, Shire Clerk.

LOCAL GOVERNMENT ACT, 1960-1978. Shire of Lake Grace.

Notice of Intention to Borrow.

Proposed Loan (No. 122 (2)) of \$40 000.

PURSUANT to section 610 of the Local Government Act, 1960-1978 the Shire of Lake Grace hereby gives Notice of Intention to borrow money on the following terms for the following purpose: \$40 000 for a period of twenty (20) years repayable at the office of the Shire of Lake Grace by forty (40) equal half yearly instalments of Principal and Interest. Purpose: Staff Housing.

Estimates of costs as required by section 609 of the Local Government Act, 1960-1978 are available at the office of the Council during business hours, for thirty five (35) days from publication of this notice.

Dated this 26th day of September, 1979.

B. P. WALSH. President.

M. R. ANSTEY, Shire Clerk.

LOCAL GOVERNMENT ACT, 1960-1978. Shire of Lake Grace.

Notice of Intention to Borrow.

Proposed Loan (No. 123) of \$160 000.

PURSUANT to section 610 of the Local Government Act, 1960-1978 the Shire of Lake Grace hereby gives Notice of intention to borrow money by the sale of debentures on the following terms for the following purpose: \$160 000 for a period of twenty (20) years repayable at the office of the Shire of Lake Grace by forty (40) equal half yearly instalments of principal and interest. Purpose: Sewerage Scheme Lake Grace pose: Sewerage Scheme, Lake Grace.

Estimates of costs as required by section 609 of the Local Government Act, 1960-1978 are available at the office of the Council during business hours, for thirty five (35) days from publication of this notice.

Being a State Government subsidised sewerage scheme the Public Works Department undertakes to be responsible for the operating loss of the scheme or 85% of the loan principal and interest payments whichever is the less.

Dated this 26th day of September, 1979.

B. P. WALSH, President.

M. R. ANSTEY, Shire Clerk.

LOCAL GOVERNMENT ACT, 1960-1978. Shire of Lake Grace.

Notice of Intention to Borrow.

Proposed Loan (No. 125 (1)) of \$85 000.

PURSUANT to the provisions of section 610 of the Local Government Act, 1960-1978 the Council of the Shire of Lake Grace hereby gives Notice of Intention to borrow money on the following terms for the following purpose. \$85 000 for a period of ten (10) years repayable at the office of the Shire of Lake Grace by twenty (20) equal half yearly instalments of Principal and Interest. Purpose: Lake Grace Generating and Main Extension for State Energy Commission.

Estimates of costs as required by section 609 of the Local Government Act, 1960-1978 are available at the office of the Council during business hours, for thirty five (35) days from publication of this notice.

The State Energy Commission of W.A. will meet all repayments of Principal and Interest.

Dated this 26th day of September, 1979.

B. P. WALSH. Shire President. M. R. ANSTEY,

Shire Clerk.

LOCAL GOVERNMENT ACT, 1960-1978.

Shire of Lake Grace.

Notice of Intention to Borrow.

Proposed Loan (No. 125 (2)) of \$30 000.

PURSUANT to the provisions of section 610 of the Local Government Act, 1960-1978, the Council of the Local Government Act, 1960-1978, the Council of the Shire of Lake Grace hereby gives Notice of intention to borrow money on the following terms for the following purpose. \$30 000 for a period of fifteen years repayable at the office of the Shire of Lake Grace by thirty (30) equal half yearly instalments of principal and interest. Purpose: Switchboard and Distribution System for State Energy Commission of WAA at Lake Grace Energy Commission of W.A. at Lake Grace.

Estimates of costs as required by section 609 of the Local Government Act, 1960-1978, are available at the office of the Council during business hours, for thirty five (35) days from publication of this notice.

Interest and Principal of the above loan will be paid by the State Energy Commission and therefore there will be no charge on ratepayers for the repayment of the loan.

Dated this 26th day of September, 1979.

B. P. WALSH, President.

M. R. ANSTEY,

Shire Clerk.

LOCAL GOVERNMENT ACT, 1960-1978.

Shire of Murray

Notice of Intention to Borrow.

Proposed Loan (No. 104) of \$50 000.

PURSUANT to section 610 of the Local Government Act, 1960-1978, the Council of the Shire of Murray hereby give notice that it proposes to borrow money by the sale of debentures on the following terror of the sale of debentures on the following terror of the sale of debentures on the following terror of the sale of debentures on the following terror of the sale of debentures on the following terror of the sale of debentures on the following terror of the sale of debentures on the following terror of the sale of the sa lowing terms and for the following purpose, \$50 000 for a period of 20 years payable in forty equal half yearly instalments of principal and interest at the office of the Council, Pinjarra. Purpose: Part cost of construction of Council Depot, Lot 238 Baker Street, Pinjarra.

Plans, specifications and estimates of costs as required by section 609 of the Act are available for inspection at the office of the Council during normal office hours for a period of 35 days after publication of this notice.

A. B. GILES,

President.

B. M. BAKER,

Shire Clerk.

LOCAL GOVERNMENT ACT, 1960-1978. Shire of Williams.

Notice of Intention to Borrow.

Proposed Loan (No. 52) of \$55,000.

PURSUANT to section 610 of the Local Government Act, 1960-1978, the Williams Shire Council hereby gives notice that it intends to borrow hereby gives notice that it intends to borrow money by the sale of a debenture on the following terms and for the following purposes: The sum of \$55 000 for a period of 20 years at current interest rates payable at the office of the Council Williams, by forty equal instalments of principal and interest. Purpose. Employee housing and connection of council buildings to sewerage.

Plans specifications and estimates as required by section 609 are open for inspection at the office of the Council during usual office hours for a period of thirty five days after the publication of this notice.

Dated this 3rd day of October, 1979.

E. H. SPRAGG,

President.

D. H. TINDALE,

Clerk.

LOCAL GOVERNMENT ACT, 1960-1978.

City of Perth.

Closure of Private Street.

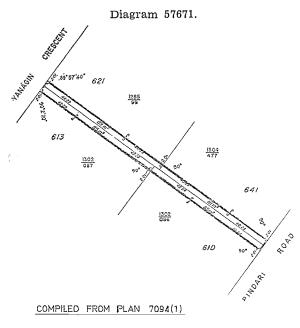
Department of Local Government, Perth, 8th August, 1979.

LG: P-4-12L.

IT is hereby notified for public information that His Excellency the Governor has approved under the provisions of section 297A of the Local Government Act, 1960-1978, the resolution passed by the Perth City Council that the private street which is described as being portion of Swan Location 1911 and being the land coloured brown and marked R.O.W. on deposited Plan 7094 and being part of the land comprised in Certificate of Title Volume 1261, Folio 265, be closed and the land contained therein be allocated to the adjoining Lots 613 and 621 Yanagin Crescent and Lots 610 and 641 Pindari Road, City Beach, as shown in the Schedule hereunder

R. C. PAUST, Secretary for Local Government.

Schedule.



LOCAL GOVERNMENT ACT, 1960-1978.

City of Perth.

Closure of Private Street.

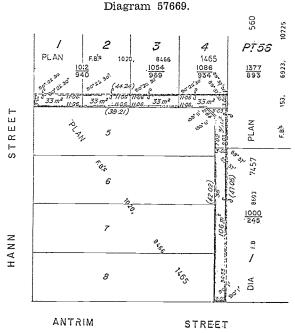
Department of Local Government, Perth, 8th August, 1979.

LG: P-4-12M.

IT is hereby notified for public information that His Excellency the Governor has approved under the provisions of section 297A of the Local Government Act, 1960-1978, the resolution passed by the Perth City Council that the private street which is described as being portion of Perthshire Location Ad No. 55 on Plan 560, and being part of the land coloured brown and marked R.O.W. on Plan 1465 and the land alone remaining in Certificate of Title Volume 59, Folio 51, be closed and the land contained therein allocated to the adjoining Lots 1, 2, 3, 4 and Pt. 56 Vincent Street, and Lot 1 Antrim Street, Leederville, as shown in the Schedule hereunder.

R. C. PAUST, Secretary for Local Government.





COMPILED FROM PLANS 560 & 1465 AND DIA 7457

LOCAL GOVERNMENT ACT, 1960-1978.

City of Perth.

Closure of Private Street.

Department of Local Government, Perth, 8th August, 1979.

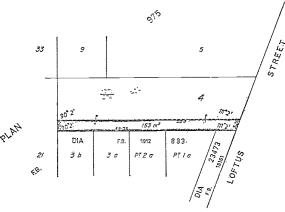
LG: P-4-12N.

IT is hereby notified for public information that His Excellency the Governor has approved under the provisions of section 297A of the Local Government Act, 1960-1978, the resolution passed by the Perth City Council that the private street which is described as being portion of Perthshire Location Ax and being the land coloured brown and marked R.O.W. on Diagram 883 and being the land alone remaining in Certificate of Title Volume 152, Folio 179, be closed and the land contained therein be allocated to the adjoining Lot 4 Loftus Street, West Perth, as shown in the Schedule hereunder.

R. C. PAUST, Secretary for Local Government.

Schedule.

Diagram 57670.



COMPILED FROM DIAGRAMS 883 & 23473

City of Canning.

Sale of Land.

Department of Local Government, Perth, 4th October, 1979.

LG: CI-4-6.

IT is hereby notified for public information that His Excellency the Governor has consented under the provisions of section 266 of the Local Government Act, 1960-1978, to the sale by the Canning City Council of portion of Canning Location 102 and being Lot 245 on Plan 11746 and being the whole of the land contained in Certificate of Title Volume 1449, Folio 238, by public tender or auction.

R. C. PAUST, Secretary for Local Government.

LOCAL GOVERNMENT ACT, 1960-1978.

Town of Bunbury.

Sale of Land.

Department of Local Government, Perth, 4th October, 1979.

LG: BY-4-6.

IT is hereby notified for public information that His Excellency the Governor has consented under the provisions of section 266 of the Local Government Act, 1960-1978, to the sale by the Bunbury Town Council of part of Bunbury Lot 454 and Part Lot 4 of Bunbury Lot 496 being Lots 17 to 22 inclusive on Diagram 57696 being part of the Land contained in Certificates of Title Volume 1317, Folio 649 and Volume 1408, Folio 440, by public auction or tender and directed that the Council may sell any lots remaining unsold at the auction or by tender by private treaty within six months of the date of the auction or the closing date of the tender.

R. C. PAUST, Secretary for Local Government.

LOCAL GOVERNMENT ACT, 1960-1978.

Shire of Carnamah.

Sale of Land.

Department of Local Government, Perth, 4th October, 1979.

LG: CA-4-6.

IT is hereby notified for public information that His Excellency the Governor has consented under the provisions of section 266 of the Local Government Act, 1960-1978, to the sale by the Carnamah Shire Council of Lot 16, Newman Street, Carnamah, being portion of Victoria Location 1936 on Plan 7876 being part of the land in Certificate of Title Volume 1276, Folio 624 and directed that the Council may sell the land to the Government Employees Housing Authority by private treaty.

R. C. PAUST, Secretary for Local Government.

LOCAL GOVERNMENT ACT, 1960-1978.

Shire of Harvey.

Sale of Land.

Department of Local Government, Perth, 4th October, 1979.

LG: H-4-6A.

IT is hereby notified for public information that His Excellency the Governor has consented under the provisions of section 266 of the Local Government Act 1960-1978, to the sale by the Harvey Shire Council of part of Wellington Location 50A and being Lot 1, portion of Lot 53, Young Street,

Harvey, and contained in Diagram of Survey 55031, being portion of the land contained in Certificate of Title Volume 1473, Folio 136 and directed that the Council may sell the land to the Public Works Department by private treaty.

R. C. PAUST, Secretary for Local Government.

LOCAL GOVERNMENT ACT, 1960-1978.

Shire of Perenjori.

Sale of Land.

Department of Local Government, Perth, 4th October, 1979.

LG: PJ-4-6.

IT is hereby notified for public information that His Excellency the Governor has consented under the provisions of section 266 of the Local Government Act, 1960-1978, to the sale by the Perenjori Shire Council of Perenjori Lot 126 being land contained in Certificate of Title Volume 1318, Folio 174 by public tender or auction.

R. C. PAUST, Secretary for Local Government.

LOCAL GOVERNMENT ACT, 1960-1978.

Shire of Swan.

Sale of Land.

Department of Local Government, Perth, 4th October, 1979.

LG: SW-4-6A.

IT is hereby notified for public information that His Excellency the Governor has consented under the provisions of section 266 of the Local Government Act, 1960-1978, to the sale by the Swan Council of portion of Swan Location 7 on Plan 5891 being part of the land contained in Certificate of Title Volume 1491, Folio 070 and directed that the Council may sell the land to Jennings Industries Limited by private treaty.

R. C. PAUST, Secretary for Local Government.

LOCAL GOVERNMENT ACT, 1960-1978.

Shire of Wongan-Ballidu.

Sale of Land.

Department of Local Government, Perth, 4th October, 1979.

LG: WB-4-6A.

IT is hereby notified for public information that His Excellency the Governor has consented under the provisions of section 266 of the Local Government Act, 1960-1978, to the sale by the Wongan-Ballidu Shire Council of:—

- (1) Lot 42 Mitchell Street, being land contained in Certificate of Title Volume 1025, Folio 578 and directed that the Council may sell the land to G. E. Panton by private treaty; and
- (2) Lot 43 Mitchell Street, being land contained in Certificate of Title Volume 1625, Folio 919 and directed that the Council may sell the land to D. C. & A. M. Panton by private treaty.

R. C. PAUST, Secretary for Local Government.

Town of Bunbury.

Lease of Land.

Department of Local Government, Perth, 4th October, 1979.

LG: BY-4-4A.

IT is hereby notified for public information that His Excellency the Governor has approved under the provisions of section 267 of the Local Government Act, 1960–1978, of the lease by the Bunbury Town Council of portion of Wellington Location 41 and being Lots 8, 302 and 303 on Plan 2138 being portion of the land contained in Certificate of Title Volume 1090, Folio 316, to the South West National Football League (Inc.) for a period of fifteen years and directed that the Council may so let the land without calling public tenders.

R. C. PAUST, Secretary for Local Government.

LOCAL GOVERNMENT ACT, 1960-1978.

Shire of Mundaring.

Lease of Land.

Department of Local Government, Perth, 4th October, 1979.

LG: MG-4-4.

IT is hereby notified for public information that His Excellency the Governor has directed under the provisions of section 267 (3) of the Local Government Act, 1960-1978, that the Mundaring Shire Council may lease Reserve 33378 to the Education Department for a period of five years without calling public tenders.

R. C. PAUST, Secretary for Local Government.

LOCAL GOVERNMENT ACT, 1960-1978.

Town of Northam.

Transfer of Land.

Department of Local Government, Perth, 4th October, 1979.

LG: N-4-6B.

IT is hereby notified for public information that His Excellency the Governor has consented under the provisions of section 266 of the Local Government Act, 1960-1978, to the transfer by the Northam Town Council of Lot 500 being the subject of Diagram of Survey 56945 A. E. V. Dean.

R. C. PAUST, Secretary for Local Government.

LOCAL GOVERNMENT ACT, 1960-1978.

Shire of Bayswater.

Loan

Department of Local Government, Perth, 4th October, 1979.

LG: BW-3-8.

IT is hereby notified for public information that His Excellency the Governor has approved of a contribution to a joint project with the Education Department and the Department for Youth, Sport and Recreation to construct a Hall/Gymnasium on Reserve 30996 being declared a work and undertaking for which money may be borrowed under the provisions of Part XXVI of the Local Government Act, 1960-1978, by the Bayswater Shire Council.

R. C. PAUST, Secretary for Local Government. LOCAL GOVERNMENT ACT, 1960-1978.

Shire of Brookton.

Loan.

Department of Local Government, Perth, 4th October, 1979.

LG: BO-3-8.

IT is hereby notified for public information that His Excellency the Governor has approved the restructuring of a Fire Brigade training track and associated equipment on Brookton Lot 75 being declared a work and undertaking for which money may be borrowed under the provisions of Part XXVI of the Local Government Act, 1960-1978, by the Brookton Shire Council.

R. C. PAUST, Secretary for Local Government.

LOCAL GOVERNMENT ACT, 1960-1978.

Shire of Busselton.

Loan.

Department of Local Government, Perth, 4th October, 1979.

LG: BN-3-8A.

IT is hereby notified for public information that His Excellency the Governor has approved of additions to the premises of the Geographe Bay Yacht Club Inc. being declared a work and undertaking for which money may be borrowed under the provisions of Part XXVI of the Local Government Act, 1960-1978, by the Busselton Shire Council.

R. C. PAUST, Secretary for Local Government.

LOCAL GOVERNMENT ACT, 1960-1978.

Shire of Gingin.

Loan.

Department of Local Government, Perth, 4th October, 1979.

L.G. GG-3-8A.

IT is hereby notified for public information that His Excellency the Governor has approved of the construction of Country Club facilities on Reserve 31684 being declared a work and undertaking for which money may be borrowed under the provisions of Part XXVI of the Local Government Act, 1960-1978, by the Gingin Shire Council.

R. C. PAUST, Secretary for Local Government.

LOCAL GOVERNMENT ACT, 1960-1978.

Shire of Gingin.

Loan.

Department of Local Government, Perth, 4th October, 1979.

L.G. GG-3-8C.

IT is hereby notified for public information that His Excellency the Governor has approved of the printing of "A History of Gingin, 1830-1960" being declared a work and undertaking for which money may be borrowed under the provisions of Part XXVI of the Local Government Act, 1960-1978, by the Gingin Shire Council.

R. C. PAUST, Secretary for Local Government.

Shire of Murray.

Loan

Departmennt of Local Government, Perth, 4th October, 1979.

L.G. MY-3-8A.

IT is hereby notified for public information that His Excellency the Governor has approved of the completion of sewerage extensions in the Pinjarra Townsite by the Public Works Department being declared a work and undertaking for which money may be borrowed under the provisions of Part XXVI of the Local Government Act, 1960-1978, by the Murray Shire Council.

R. C. PAUST, Secretary for Local Government. CEMETERIES ACT, 1897-1978.

Albany Cemetery Board.

Department of Local Government, Perth, 4th October, 1979.

L.G. 42/73.

IT is hereby notified for public information that His Excellency the Governor, acting pursuant to the provisions of the Cemeteries Act, 1897-1978, has—

- been pleased to appoint Mr Frank Kitching as a Trustee of the Albany Public Cemetery, and
- (2) cancel the appointment of Mr. H. J. Wise as a Trustee of the Albany Public Cemetery.

R. C. PAUST, Secretary for Local Government.

LOCAL GOVERNMENT ACT, 1960-1978.

City of Belmont.

Discount of Rates By-law.

IN pursuance of the powers conferred upon it by the abovementioned Act and all powers enabling it, the Council of the abovenamed Municipality hereby records having resolved on the 23rd July, 1979, to make and submit for the confirmation of the Governor, the following amendment to the Discount on Rates By-law, as published in the Government Gazette on the 31st July, 1925, by revoking the whole of the By-law.

Dated this 15th day of September, 1979.

Common Seal of the City of Belmont hereunto affixed in the presence of—

[L.S.]

F. W. RAE,

Mayor.

G. SWINTON BRAY, Town Clerk.

Recommended-

JUNE CRAIG, Minister for Local Government.

Approved by His Excellency the Governor in Executive Council this 4th day of October, 1979.

R. D. DAVIES, Clerk of the Council.

LOCAL GOVERNMENT ACT, 1960-1978.

(Section 190.)

City of Belmont.

Special By-laws re. Preparation of Special Roll and Other Matters for Taking Vote of Resident Owners in Connection with Loans.

IN pursuance of the powers conferred upon it by the abovementioned Act and all powers enabling it, the Council of the abovenamed Municipality hereby records having resolved on the 23rd July, 1979, to make and submit for the confirmation of the Governor, the following amendments to the Special By-laws re. Preparation of Special Roll and Other Matters for Taking Vote of Resident Owners in Connection with Loans, as published in the Government Gazette on the 18th June, 1915, by revoking the whole of the By-laws.

Dated this 15th day of September, 1979.

Common Seal of the City of Belmont hereunto affixed in the presence of—

[L.S.]

F. W. RAE,

Mayor.

G. SWINTON BRAY,

Town Clerk.

Recommended-

JUNE CRAIG, Minister for Local Government.

Approved by His Excellency the Governor in Executive Council this 4th day of October, 1979.

Municipality of the City of Canning.

By-laws Relating to Parking Facilities.

PURSUANT to the powers conferred upon it by the Local Government Act, 1960-1978, and in exercise of all other powers thereto enabling it, the Council of the above mentioned Municipality hereby records having resolved on the 14th May, 1979, to make and submit for Confirmation by the Governor the following By-law:—

The By-laws of the City of Canning published in the Government Gazette on the 20th October, 1978, be amended as follows:—

- (a) Delete the existing Third Schedule.
- (b) Insert the following.

Third Schedule.

Item	By-law		Nature of Offence	Modified Penalty
				\$
1	43A		Standing or parking car on land which is not a road or	20
2	39 (3) (a)		parking facility	20
			plug	20
3 4	36 (2) (a) 36 (2) (c)		Standing vehicle in a "No Standing" area Parking vehicle contrary to limitation inscribed on sign	20
			associated with that area Parking a vehicle in "No Parking" area	10
5	36 (4)		Parking a vehicle in "No Parking" area	10
6	36 (5)		Parking a vehicle on any portion of the street for purposes	20
_	26 (2) (1)		of repairs to vehicle or exposing vehicle for sale	20
7	36 (2) (d)		Standing vehicle in area marked "M/C" unless it is a motorcycle or bicycle	10
0	39 (1)		motorcycle or bicycle Standing a vehicle so that any portion of it is:	10
8	39 (1)		(a) between any other standing vehicle and the	
			centre of the cariageway	20
			(b) adjacent to a median strip	20
			(c) in front of a right of way, passage or driveway or	
			so close thereto as to deny a vehicle reasonable	
			access or egress	20
			(d) in front of a footway across a reservation	10
			(e) parked in such a manner as to obstruct traffic	20
			(g) on any footway or pedestrian crossing	10
			(h) upon a bridge or elevated structure or within a	•
			tunnel or underpass	20
			(i) between the carriageway boundary and any	20
^	26 (1)		double longitudinal line Standing a vehicle in a metered space or parking stall in a	20
9	36 (1)		street:	
			(a) where area set aside for vehicles of different class	10
			(b) where sign indicates standing of vehicles pro-	10
			hibited or restricted between certain times	10
			(c) standing car in area for longer than specified time	10
10	36 (3) (a)	(b)	Standing vehicle in a loading zone unless picking up or	
	.,.,		setting down goods or passengers	10
11			All other infringements against these By-laws	10

Dated the 14th day of May, 1979.

The Common Seal of City of Canning was hereunto affixed by authority of a resolution of the Council in the presence of—

[L.S.]

E. CLARK,

Mayor.

N. I. DAWKINS,

Town Clerk.

Recommended-

JUNE CRAIG, Minister for Local Government.

Approved by His Excellency the Governor in Executive Council this 4th day of October, 1979.

Town of Albany.

Adoption of Draft Model By-Laws Relating to Holiday Accommodation No. 18.

IN pursuance of the powers conferred on it by the abovementioned Act the Council of the Town of Albany hereby records having resolved on the 26th day of February, 1979 to revoke the By-laws Relating to Holiday Cabins and Chalets published in the Government Gazette on 1st May, 1969, as amended by notice published on 31st March, 1971, and to adopt the Local Government Model By-laws (Holiday Accommodation) No. 18 published in the Government Gazette on 22nd February, 1974, with the following addition:—

By-law 2—Insert after the word "of" in line two the words "the Town of Albany".

Dated this 11th day of September, 1979.

The Common Seal of the Town of Albany was hereto affixed in the presence of—

[L.S.]

J. R. REDSHAW, Acting Mayor.

F. R. BRAND,

Town Clerk.

Recommended-

JUNE CRAIG, Minister for Local Government.

Approved by His Excellency the Governor in Executive Council this 4th day of October, 1979.

R. D. DAVIES, Clerk of the Council.

LOCAL GOVERNMENT ACT, 1960-1978.

The Municipality of the Shire of Albany.

Adoption of Draft Model By-Laws relating to (Signs, Hoardings and Billposting) No. 13.

IN pursuance of the powers conferred upon it by the above mentioned act, the Council of the above mentioned Municipality hereby records having resolved on the 15th day of June, 1979, to adopt such of the draft Model By-laws published in the Government Gazette of the 11th day of June, 1963 and as amended by notice published in the Government Gazettes of the 10th day of December, 1964, and the 21st day of June, 1974, as are set out hereunder—

Local Government Model By-laws (Signs, Hoardings and Billposting) No. 13 with the following alteration:—

By the deletion of By-law 38.

Dated this 26th day of July, 1979.

The Common Seal of the Shire of Albany was hereunder affixed in the presence of—

[L.S.]

H. A. RIGGS, President.

K. F. BENTLEY, Shire Clerk.

Recommended-

JUNE CRAIG, Minister for Local Government.

Approved by His Excellency the Governor in Executive Council this 4th day of October 1979.

The Municipality of the Shire of Augusta-Margaret River.

By-law Relating to Prevention of Damage to Footpaths and Road Kerbing.

IN pursuance of the powers conferred upon it by the abovementioned Act and all other powers enabling it, the council of the abovementioned Municipality hereby records having resolved on the 22nd day of February, 1979, to make and submit for confirmation by the Governor the following By-law:—

1. In these By-laws, unless the context requires otherwise, the term—"Vehicles" includes any vehicle which comes within the interpretation of that expression in the Traffic Act, 1919 and includes a tractor, trailer, bulldozer or any other mobile machinery.

"Specially Constructed Crossing" means a crossing constructed to the specification fixed by resolution of the Council for the use of vehicles and animals over the footpath or unmade portion of the street or way from the paved portion of the street or way to the common boundary of a street or way and land abutting thereon.

- 2. No person shall drive any vehicle over or across a road kerb or footpath except at a specially constructed crossing place unless with the permission of Council and in accordance with these By-laws.
- 3. No person shall drive a vehicle or animal or permit a vehicle or animal to be driven over or across a road kerb or a footpath if such vehicle or animal is so heavy, or is of such nature that it causes or is likely to cause damage to the road kerb or the paving of the footpath unless with the permission of the Council and in accordance with these By-laws.
 - 4. Any person who-
 - (a) desires to cross a footpath or road kerb with a vehicle or animal at a place not a specially constructed crossing place; or
 - (b) proposes to carry out building or other operations necessitating the crossing of, or who desired to cross a footpath or a road kerb with a vehicle or animal which is likely to cause damage to the road kerbing or the paving of a footpath whether at a specially constructed crossing place or not,

shall make application to the Council for permission so to do, specifying the place at which such crossing is to be made.

- 5. Accompanying each first application shall be a crossing deposit fee to cover costs of possible damage in crossing from the roadway to the lot boundary in accordance with the following schedule:—
 - (a) For persons who require only one crossing permit in force at any one time, a deposit of \$100.00.
 - (b) For persons who require from two to five crossing permits in force at any one time, a deposit of \$200.00.
 - (c) For persons who require six or more crossing permits in force at any one time, a deposit of \$400.00.

The deposit paid is a full deposit on all activities of the applicant within this Shire and the deposit is to be retained by the Council in trust until such time as the applicant ceases operations in this Municipality.

- 6. These By-laws apply only to those applications received after the promulgation of these By-laws and all applications and deposits paid prior to the coming into operation of these By-laws shall be dealt with in accordance with the practice in operation at the time the application and deposit was made.
- 7. Temporary Crossings: A person who carries out any building or other operations or works necessitating the crossing of, or who desires to cross a footpath or road kerb with vehicles or animals which cause or are likely to cause damage to the paving of a footpath or road kerb shall comply with the following conditions:—
 - (a) If the paved portion of the footpath shall be constructed of concrete slabs he shall carefully remove them from the footpath for a width of 4.88 m at the proposed crossing and neatly stack them on the adjoining land.
 - (b) If required by Council he shall place in the position from which the slabs have been removed a temporary crossing constructed in accordance with subparagraph (d).
 - (c) If the paved portion of the footpath shall be constructed in total or in part of bitumen surfaced gravel, gravel, limestone or crushed metal he shall, if required by Council, place in position where the crossing is to be made a temporary crossing constructed in accordance with subparagraph (d).
 - (d) The temporary crossing mentioned in subparagraphs (b) and (c) of this By-law shall be constructed 4.88 m wide and of a length equal to the width of the paved portion of the footpath and constructed of hardwood planks of at least 200 mm by 38 mm in section, of which the ends shall be chamfered downwards, securely nailed together with hoop iron straps at 1.219 2 centres. The said planking shall be firmly bedded and laid true to the level of the original footpath.

- (e) When the necessity no longer exists for such temporary crossings or when called upon to do so by notice in writing from the Council, he shall remove the planking, replace the cement slabs in a proper workmanlike manner to original level and line and shall replace with new slabs of equal quality and size any slabs which have been lost, damaged or broken, or in the case of a crossing over a bitumen surfaced gravel, gravel, limestone or crushed metal footpath, remove the planking, clean off the footpath and restore the surface of the crossing to its original condition.
- (f) He shall, until it shall have been removed, keep the temporary crossing in good repair and in such a condition as not to create any danger or obstruction to pedestrians.
- (g) If the site chosen for the proposed temporary crossing fronts a constructed road kerb the Engineer shall have the road kerb removed at the place indicated in the application, or if he does not approve the place indicated, then at a place approved by him.
- (h) When the necessity no longer exists for the temporary crossing the Engineer shall have the road kerb replaced.
- The costs of removal and replacement of the kerb shall be paid by the applicant on demand by the Council.
- 8. (1) Any person who desires to trench through or under a constructed footpath or a road kerb shall apply in writing to the Council for permission so to do.
- (2) No person shall trench through or under a footpath or road kerb without first obtaining the written consent of the Council or otherwise than in accordance with the terms of the written consent of the Council.
- (3) The cost of reinstatement (if any) as a result of works carried out in accordance with By-laws 8 (1) and (2) shall be paid to Council by the applicant on demand.
- 9. Persons applying for permission to cross a kerb and/or footpath shall make good all damage caused to the road kerbing, guttering, paved road or footpath during the whole of the time the works are in progress. If any damage shall have occurred and shall not have been made good, the Council is authorised to make good such damage and either—
 - (a) deduct the cost of such reinstatement from the deposit money paid to the Council in accordance with By-law 5 (a); or
 - (b) where deposits have been made in accordance with By-law 5 (b) and (c), submit an account to the applicant for the cost of reinstatement to be paid on demand and retain the original deposit intact.
 - 10. Single Application:

If no damage has been caused or if the damage caused has been made good by the applicant, the Council shall on application repay to the applicant the deposit lodged in accordance with By-law 5 (a).

If damage has been caused and the cost of reinstatement is less than the deposit lodged in accordance with By-law 5 (a), the balance of the money owing to the applicant by Council shall on application be refunded.

If damage has been caused and the cost of reinstatement exceeds the amount of deposit lodged in accordance with By-law 5 (a), the applicant shall pay to the Council the balance outstanding, on demand.

- 11. Multiple Applications: When a person or persons having deposited sums in accordance with By-law 5 (b) and (c) and advised the Council that no further applications to build or develop are likely to be made, the deposit held in trust shall be refunded to the applicant.
- 12. Any person who shall commit a breach of any of these By-laws shall be liable, on conviction, to— $\,$
 - (a) a maximum penalty of \$200.00.
 - (b) a maximum daily penalty during the breach of \$16.00 per day.

Dated this 29th day of August, 1979.

The Common Seal of the Shire of Augusta-Margaret River was hereunto affixed in the presence of—

[L.S.]

A. P. HILLIER, President.

P. J. BLACK, Acting Shire Clerk.

Recommended-

JUNE CRAIG, Minister for Local Government.

Approved by His Excellency the Governor in Executive Council on 4th October, 1979.

The Municipality of the Shire of Augusta-Margaret River.

Adoption of Draft Model By-laws (Signs, Hoardings and Billposting), No. 13.

IN pursuance of the powers conferred upon it by the abovementioned Act, the Council of the abovementioned Municipality hereby records having resolved on 26th day of April, 1979, to adopt such of the Draft Model By-laws published in the *Gazette* of 11th June, 1963 and as amended in the *Gazette* on 10th December, 1964, and 21st June, 1974 as follows:—

Local Government Model By-laws (Signs, Hoardings & Billposting) No. 13.

The whole of the By-laws with the following amendments:-

Item 1: Delete By-law No. 38.

Item 2: Second Schedule-Alteration:

Delete the existing scale of fees and substitute:

- 1. A pylon sign or tower sign-\$4.00.
- 2. An illuminated sign-
 - (a) On a roof-5c per square foot with a minimum of \$8.00.
 - (b) Under a verandah-\$2.00.
 - (c) Any other—\$4.00.
- 3. A sign other than pylon sign or an illuminated sign-\$2.00.
- 4. A hoarding—per annum—\$10.00.

Dated this 29th day of August, 1979.

The Common Seal of the Shire of Augusta-Margaret River was hereunto affixed in the presence of—

[L.S.]

A. P. HILLIER, President.

P. J. BLACK, Acting Shire Clerk.

Recommended-

JUNE CRAIG, Minister for Local Government.

Approved by His Excellency the Governor in Executive Council this $4 \, \mathrm{th}$ day of October, 1979.

R. D. DAVIES, Clerk of the Council.

LOCAL GOVERNMENT ACT, 1960-1978.

The Municipality of the Shire of Narembeen.

IN pursuance of the powers conferred upon it by the abovementioned Act and of all other powers enabling it, the Council of the Shire of Narembeen hereby resolved on the 15th March, 1978 to submit for confirmation by the Governor the repeal of the following by-laws:—

Date Gazetted; Subject; Page Nos.

30/1/1925; General; 132-138. 1/7/1927; Parking; 1616. 26/6/1931; Dogs; 1484.

30/6/1933; Minutes in Minute Book; 999.

17/8/1934; Hawkers; 1163/64. 27/1/1939; One Way Traffic; 182.

27/1/1939; Buildings; 131-6.

30/5/1941; Narembeen Hall; 752-3.

21/11/1941; Appointment of Employees; 1708.

9/2/1945; Supply of Water; 182. 9/3/1951; Building Amendment; 540.

21/12/1951; Narembeen Hall Amendment; 3473.

18/1/1952; Long Service Leave; 127-8.

23/10/1953; Narembeen Hall Amendment; 2129-30.

26/1/1955; Building Amendment; 667.

21/1/1957; Traffic; 93-94. 23/6/59; Hawkers; 1656.

16/4/1964; Prevention of damage to streets; 1949.

14/4/1965; Caravan Park No. 2; 1038.

Dated the 24th day of July, 1979. The Common Seal of the Municipality of the Shire of Narembeen was duly affixed hereto in the presence of—

[L.S.]

R. K. CHEETHAM, President.

A. J. MIDDLETON, Shire Clerk.

Recommended-

By-Law.

JUNE CRAIG, Minister for Local Government.

Approved by His Excellency the Governor in Executive Council this 4th day of October, 1979.

> R. D. DAVIES, Clerk of the Council.

LOCAL GOVERNMENT ACT, 1960-1978.

The Municipality of the Shire of Narembeen.

Adoption of Draft Model By-Laws relating to Control of Hawkers No. 6.

IN pursuance of the powers conferred upon it by the abovementioned Act the Council of the abovementioned Municipality hereby records having resolved on the 15th day of March, 1978 to adopt such of the Draft Model By-laws published in the Government Gazette on 23rd July, 1962 with amendments appearing on the 21st June, 1974 with alterations as are here set out.

Local Government Model By-laws(Control of Hawkers) No. 6.

Alterations.

No. 2		"Council" means the Shire of Narembeen. "District" means the Shire of Narembeen. "Clerk" insert the word "Shire" before the word "Clerk".
No. 9 (1)		In line two include after the word "than" the word "five".
No. 9 (1)	••••	Under the heading "In Townsites" insert as extensions of Clauses (1) (a), (b) and (c) the figure "15." Under the heading "Outside Townsites" insert in clauses (1) (a), (b) and (c) the figure "10."
No. 11		Churchill Street from the junction of Currall Street to the junction of Ada Street.
Second Sel	hadula	Insert or extensions of elegans (a) (b) (c) and (d)

Second Schedule Insert as extensions of clauses (a), (b), (c) and (d) under the headings Annually in Townsites the figure of "\$50" and Annually Outside Townsites the figure of "\$40."

Dated the 24th day of July, 1979. The Common Seal of the Municipality of the Shire of Narembeen was duly affixed hereto in the presence of-

[L.S.]

R. K. CHEETHAM, President.

A. J. MIDDLETON. Shire Clerk.

Recommended-

JUNE CRAIG. Minister for Local Government.

Approved by His Excellency the Governor in Executive Council this 4th day of October, 1979.

The Municipality of the Shire of Narembeen.

Adoption of Draft Model By Laws relating to Signs, Hoardings and Billposting No. 13.

IN pursuance of the powers conferred upon it by the abovementioned Act the Council of the abovementioned Municipality hereby records having resolved on the 15th day of March, 1978 to adopt such of the Draft Model By-Laws published in the Government Gazette on 11th June, 1963 with amendments appearing in the Government Gazettes on 10th December, 1964 and 21st June, 1974 with such alterations as are here set out.

Local Government Model By-laws (Signs, Hoardings & Billposting) No. 13.

Draft Model By-Law-Alteration.

By-Law 38-Deleted.

Dated the 24th day of July, 1979.

The Common Seal of the Municipality of the Shire of Narembeen was duly affixed hereto in the presence of—

ILS.1

R. K. CHEETHAM, President.

A. J. MIDDLETON, Shire Clerk.

Recommended-

JUNE CRAIG, Minister for Local Government.

Approved by His Excellency the Governor in Executive Council this 4th day of October, 1979.

R. D. DAVIES, Clerk of the Council.

DOG ACT, 1976-1977.

The Municipality of the Shire of Toodyay.

By-laws Relating to the Control of Dogs.

IN pursuance of the powers conferred upon it by the abovementioned Act and of all other powers enabling it the Council of the abovementioned Municipality hereby records having resolved on the 16th October, 1978, to make and submit for confirmation by the Governor the following by-laws:—

Interpretation.

1. In these by-laws the term "Council" means the Council of the Shire of Toodyay.

Part I-Impounding of Dogs.

- 2. The council may establish and maintain a pound or pounds for the impounding of dogs seized pursuant to the provisions of the Dog Act, 1976-1977 as amended.
- 3. Where a dog has been seized or placed in a pound the keeper of the pound or other employee authorised by the Council shall if the owner or person usually in charge of the dog is known to him forthwith notify such person that the dog has been impounded.
- 4. The pound keeper shall be in attendance at the pound for the release of dogs at such times and on such days of the week as shall from time to time be determined by the Council.
- 5. If the owner or person apparently acting on behalf of the owner of a dog seized or impounded shall claim such dog then upon payment of the fees specified in the First Schedule hereto the dog shall be released to such person.
- 6. Any person applying for the release of a dog seized or impounded shall prove to the satisfaction of the pound keeper or other employee authorised by the Council the ownership of the dog and his authority to take delivery of it. The pound keeper or employee may accept such proof as he considers satisfactory and no person shall have any right of action against him or the Council in respect of the delivery of the dog if made in good faith.
- 7. If a dog shall not be claimed and the said fees paid within 72 hours of its being impounded or if a dog having a collar around its neck with a registration disc affixed thereto shall not be claimed and the said fees paid within 72 hours of the service of a notice upon the owner the pound keeper or other employee authorised by the Council may sell destroy or otherwise dispose of the dog.

- 8. Upon the sale of a dog the proceeds of sale shall be the property of the Council and may be disposed of in such manner as the Council thinks fit. The owner of a dog sold pursuant to these by-laws shall have no claim against the Council in respect of the proceeds thereof.
- 9. If within the times mentioned in by-law 7 hereof or at any time before the destruction or sale of a dog the dog has not been claimed as aforesaid and the said fees paid and if no offer has been received for its purchase the dog may be destroyed.
- 10. Notwithstanding anything herein contained but subject to the provisions of sub-section (12) of section 29 of the said Dog Act, 1976-1977 as amended, any dog seized or impounded may at any time be destroyed upon the written authority of a registered veterinary surgeon, medical practitioner, or health surveyor.
- 11. If the Council shall destroy a dog at the request of its owner whether such dog shall have been seized or impounded or not the owner shall pay to the Council the fees specified in the First Schedule hereto.
 - 12. No person shall-
 - (a) unless a pound keeper or other employee of the Council duly authorised in that regard release or attempt to release a dog from a pound;
 - (b) destroy, break into damage or in any way interfere with or render not dog-proof any pound;
 - (c) destroy, break into damage or in any way interfere with or render not dog proof any dog cart vehicle or container used for the purpose of catching holding or conveying dogs which have been seized.
- 13. No person shall obstruct or hinder an employee of the Council or member of the Police Force in the performance of anything authorised by the provisions of the Dog Act, 1976-1977 as amended or by the regulations made in pursuance of those provisions or by these by-laws.
- 14. The payment of fees in respect of the seizure, care detention or destruction of a dog shall not relieve the owner of liability to a penalty under any of the provisions of the Dog Act, 1976-1977, Dog Act regulations 1976 or these by-laws.
- 15. The occupier of premises shall not keep or permit or suffer to be kept more than two dogs on any premises unless such premises are licensed as an approved Kennel establishment pursuant to these by-laws.
- 16. Notwithstanding the provisions of By-law 15 a person wishing to keep more than two dogs but not greater than six dogs on any premises, may seek exemption for those premises under the provisions of section 26 (3) of the Dog Act, 1976-1977.

Part II-Regulations of Dog Kennels.

- 17. Where the owner or occupier of any premises wishes to keep more than two dogs on the premises at any one time and those premises have not been granted an exemption pursuant to section 26 (3) of the Dog Act, he shall apply to the Council for such premises to be licensed as an approved kennel establishment.
- 18. The Council may not approve or register a kennel until the occupier of the premises has advertised in a public newspaper his intention to establish a kennel on the premises and the Council has considered written objections to the establishment or maintenance of the kennel on the premises. Approved kennels shall be registered by the Council on receipt of the fees prescribed in the First Schedule and shall be subject to annual review before renewal.
- 19. The Council may grant or refuse a licence for an approved kennel establishment and if a licence be granted the Council may impose such conditions as it thinks fit. The licence shall specify the place where the dogs may be kept. The licence shall be in the form in the Third Schedule.
- 20. The registration of a kennel establishment shall remain valid until the 30th June next following the issue thereof, unless it shall be previously revoked, and shall be subject to annual review before renewal.
- 21. All applications for the renewal of the registration of dog kennels shall be made to the Council during the month of June in each year.
- 22. The fee payable for the registration of an approved kennel establishment is \$20 per year or part thereof.
- 23. A person who commits a breach of any of the terms or conditions of a licence to keep dogs commits an offence.
- 24. Any person being the owner or the occupier of premises which are licensed as a kennel establishment or which are proposed to be licensed shall provide a kennel or kennels which shall comply with the following conditions:—
 - (a) Each kennel shall have a yard appurtenant thereto.
 - (b) Each kennel and each yard and every part thereof shall not be at any less distance than 5 metres from the boundaries of the land in the occupation of the occupier.

- (c) Each kennel and each yard and every part thereof shall not be any less distance than 30 metres from any road or street, except corner lots which shall be at such distance as decided by Council.
- (d) Each kennel and each yard and every part thereof shall not be at any less distance than 15 m from any dwelling-house, church, schoolroom, hall, shop or factory.
- (e) The walls shall be constructed of concrete brick stone or wood framing sheeted with asbestos or galvanised iron internally and externally.
- (f) The roof shall be constructed of an approved impervious material.
- (g) All external surfaces of wood, asbestos or galvanised iron shall be painted and kept painted with good quality paint.
- (h) The lowest internal height shall be at least 2 m from the floor.
- (i) Each yard shall be securely fenced and kept securely fenced with a fence not less than 2 m in height constructed of galvanised iron, wood or galvanised link mesh.
- (j) All gates shall be provided with proper catches or means of fastening.
- (k) The upper surface of the floor of each kennel shall be set at least 100 mm above the surface of the surrounding ground and shall be constructed of granolithic cement finished to a smooth surface, it shall have a fall of not less than 1 in 100 to a drain which shall be properly laid and ventilated and trapped. The floor shall have a coved upstand at the junction of the floor and the internal wall surface and in the case of a wooden framed building the bottom plate shall rest on a coved concrete upstand 75 mm above the floor level and the internal wall sheet shall flnish a minimum of 25 mm below the bottom of the floor plate. All floor washings shall pass through this drain and shall be disposed of in accordance with the Health requirements of the Council.
- The floor of any yard which is floored shall be constructed in the same manner as the floor of any kennel and as provided in the next succeeding paragraph.
- (m) For each dog kept thereon every kennel shall have not less than 2 square metres of floor space and every yard shall have not less than 2.3 square metres of floor space.
- (n) All kennels and yards and all feeding and drinking vessels shall be maintained in a clean condition and cleansed and disinfected when so ordered by an officer of the Council.
- 25. No kennel shall be erected unless and until plans specifications and a location plan showing the proposed site for such kennel and of the yard appurtenant thereto have been approved by the Council.

Part III-Miscellaneous.

- 26. The owner of a dog shall prevent that dog from entering or being in any of the following places:—
 - (a) A public building.
 - (b) A theatre or picture garden.
 - (c) A house of worship.
 - (d) A food shop or other public business premises.
- 27. The owner of a dog shall prevent that dog from entering or being in any of the following places unless on a leash held by a person:—
 - (a) A sports ground.
 - (b) An area set aside for public recreation.
 - (c) A car park.
 - (d) A school or in the grounds of a school, pre-school centre or kinder-garten.
 - (e) A Fauna Reserve.
- 28. The occupier of any premises other than a registered kennel where a dog is kept or permitted or suffered to remain shall not allow such dog by continuous barking to be nuisance to any inhabitants in the neighbourhood.
- 29. Any person who shall commit a breach of any of these by-laws shall upon conviction be liable to a penalty not exceeding One Hundred dollars (\$100).

First Schedule

Fees.

	\$
For the seizure or impounding of a dog	10.00
For the sustenance and maintenance of a dog in a pound per day	2.00
	2,00
Kennel License Fee	20.00
Any veterinary officers fee where such is necessary.	

Second Schedule.

Shire of Toodyay.

Application for the registration or renewal of registration of a kennel establishment.
I/We (full name)
of
hereby apply for—
the registration \ \ \ \ \ \ \ \ \ \ \ \ \ \ \ \ \ \ \
at
Attached hereto is a plan of the premises showing the location of the kennels and yards and all other buildings and structures and fences.
Also attached hereto are plans and specifications of the kennels. I tender herewith the fee of \$20.00.
Dated this day of
Signature
Third Schedule.
Shire of Toodyay.
Registration of a Kennel Establishment.
Dog kennels situated on the premises at: are hereby registered with the Shire of Toodyay.
Name of Occupier:
A Licence is hereby granted to the abovementioned occupier to operate a Kennel Establishment at the said premises.
The conditions of this License are set out hereunder— Conditions: This registration and licence shall, unless previously revoked, remain in force until the 30th day of June next. Applications for renewal must be made to the Council during the month of June.
Dated thisday of19
Shire Clerk.
Dated this 18th day of December, 1978. The Common Seal of the Shire of Toodyay was hereunto affixed pursuant to resolution of the Council in the presence of—
I. V. MURRAY, [L.S.] President.
B. F. HARRIS,
Shire Clerk.
Recommended—
JUNE CRAIG, Minister for Local Government.
Approved by His Excellency the Governor, in Executive Council this 4th day of October, 1979.
R. D. DAVIES, Clerk of the Council.
LOCAL GOVERNMENT ACT, 1960-1978.

By-laws for the Management and use of the Toodyay Memorial Hall.

IN pursuance of the powers conferred upon it by the abovementioned Act and of all other powers enabling it, the Council of the abovementioned Municipality hereby records having resolved, on the 19th day of June, 1978 to make and submit for confirmation by the Governor the following by-laws:—

- 1. In these by-laws-
 - "building" means and includes any hall, room, corridor, stairway or annexe which is vested in or under the care, control or management of the Council.
 - "Clerk" means the person for the time being employed by the Council as Shire Clerk or any Acting Shire Clerk, his deputy or any officer authorised by the Council.

- "Council" means the Council of the Municipality of the Shire of Toodyay.
- 2. Application for the hire of the building or any portion thereof shall be made in the form prescribed in the First Schedule to these by-laws to the Clerk at the office of the Council not less than 24 hours before the time that such building is required, and shall state the purpose for which the building is required. No tentative bookings are permitted.
- 3. The name and place of abode of the actual and responsible person or persons hiring the building shall be given in the application for hiring.
- 4. Hiring of the building shall be at the rates prescribed in the Second Schedule to these by-laws.
- 5. The hours for which the building may be hired shall be: Day: 8 a.m.-7 p.m.; Night: 7 p.m.-2 a.m. A surcharge will be charged for any use continuing after 2 a.m. Hire of the building for use for public entertainment after 2 a.m. on Saturday nights shall be subject to the hirer obtaining written approvel from the Department of the Chief Secretary of the Western Australian Government to continue the entertainment after 2 a.m.
- 6. Any hiring for a purpose not specifically provided for in the Second Schedule to these by-laws shall be calculated on the basis of the purpose which most closely resembles that for which required.
- 7. If the building is hired for a night time function by one person, and another person wishes to hire the same hall for a day time function, the first mentioned person shall have the right to hire the hall in the day time also at a charge of \$5.
- 8. The Council may at any time demand that the hirer shall, prior to the term of engagement, deposit an amount estimated to cover any damage that might occur during the term of engagement.
- 9. The Council reserves the right by an absolute majority to refuse to let the building to any applicant for the hiring of the same without assigning any reason for such refusal.
- 10. The Council by an absolute majority may at any time cancel any agreement made for the hiring of the building, and in such case all charges paid shall be refunded.
- 11. In the event of two or more applications being made for the hire of the building for the same date and hour the Council may, without considering priority of application, determine to which applicant the hire of the building shall be granted.
- 12. Nothing in these by-laws shall be construed to prevent the long-term leasing of the building if the Council so deems expedient on whatever terms the Council decides.
- 13. The Council reserves the right on written application to fix or determine special concessional hire charges not appearing in the Second Schedule to these by-laws.
- 14. The hirer of the building shall comply with the provisions of the Health Act and any other Act in force for the time being applicable to such hirings and use of the building. If, in the opinion of the Council, all the necessary actions have not been taken to comply with the provisions of the above and all other relevant Acts, the Council may at any time prior to or during the term of engagement forbid and prevent the use of such building. The hirer must accept full responsibility in the event of any dispute arising in connection with the compliance of the provisions necessary under the by-law.
- 15. In the event of the use of the building being forbidden or prevented under the last preceding by-law, the hirer shall forfeit the full amount payable for the hire of such building as if the hire had been duly fulfilled and the Council shall not be responsible to the hirer for any loss or damage incurred by the hirer.
- 16. No spiritous liquors, wine, ale, beer, porter, cider, perry, or other alcoholic liquor shall be brought into or consumed in the building except when permitted by the Council in writing, and then only in the terms of the permit. If it is intended to sell liquor, a permit to do so must be obtained.
- 17. No kegs or barrels of spiritous liquors, wine, ale, beer, porter, cider, perry, or other alcoholic liquor shall be permitted to be placed within the building except in the foyer and on the stage.
- 18. No person shall smoke any tobacco, cigar, cigarette, or objectionable substance, nor strike or otherwise ignite any light in any hall during any ball or public entertainment, or at any gathering of persons in the said building, whether such persons have been admitted by the payment of money or otherwise, except at a banquet or private entertainments.
- 19. No furniture, crockery or equipment shall be removed from the building except with the permission of the Clerk and under the supervision of the caretaker or other person appointed by the Council.
- 20. Dogs, whether under control or otherwise, shall not be allowed to enter any part of the building.
- 21. N_0 person shall take photographs for profit without the permission of the hirer.

- 22. No person shall, in any part of the building-
 - (a) remain, enter or be allowed to enter whilst intoxicated;
 - (b) use profane or improper language;
 - (c) be guilty of any misbehaviour whatsoever;
 - (d) damage, mark, or deface any wall or other part of the building; (Any person who does, permits, or suffers any such damage shall be liable to pay the cost of all such damages in addition to any penalty imposed by these by-laws).
 - (e) stand, loiter, or cause any obstruction whatsoever in the entrancehalls, exists, or passageways of the building. (Any person doing so shall immediately desist, on being requested to do so by the Clerk or member of the Police Force of Western Australia.)
 - (f) interfere with any electrical or gas fittings, equipment or appliances.
- 23. No person shall remove the piano from the floor of the Hall to the stage, or vice versa, without the permission of the Council, and when such permission is granted a charge of \$5 shall be payable. On any occasion when the piano is removed from the stage the hirer is responsible for its replacement on the stage.
- 24. No offensive impersonations or representations of living persons, or anything calculated to produce a disturbance, riot or breach of peace, shall be permitted in the building.
- 25. The hirer of the building shall maintain and keep good order and decent behaviour in the building and shall be solely and entirely responsible for the carrying out of these by-laws, and for any damage done to the building, fixtures, fittings, furniture, or crockeryware and shall pay such damages as shall be assessed by the Council. Any article of crockeryware not accounted for or in broken or cracked condition shall be paid for at current rates or prices.
- 26. The setting up of tables, trestles and chairs, and the removing and storage of same, shall be the responsibility of the hirer.
- 27. The hirer shall be responsible for opening and securing the building. Keys may be collected from the Council office during normal office hours 24 hours prior to the function, so long as there are no other bookings, and keys must be returned on the first day the Council office is open for business following the hiring.
- 28. The driving of nails, tacks, screws or pins etc, into, and the use of adhesive tape or other adhesive material of any description on, any walls, woodwork, furniture, fixtures, fittings, or furnishings of the building is strictly forbidden.
- 29. Decorations erected for the function shall be attached to the fittings provided in such a manner that damage does not result to the building. All decorations shall be removed from the building and all rubbish or materials therein collected and carted away within 12 hours from the close of any function and the buildings and surrounds left in a clean and tidy state. Any expense incurred by the Council in this respect through neglect of the hirer to comply with the by-law shall be a direct charge against the hirer and such expense shall be paid immediately on demand.
- 30. All crockery, cutlery, etc. used at any function shall be washed up and the kitchen left in a clean state by the close of or immediately after any function. Any expense incurred in this connection shall be recoverable from the hirer on demand.
 - 31. No kerosene operated appliance shall be brought into the building.
 - 32. (1) The hirer of the building shall-
 - (a) maintain and keep good order and decent behaviour therein;
 - (b) make good any damage to the hall building and any loss or damage to the property and equipment hired therewith or situated therein caused during the term of the hiring or at the option of the Council pay to the Council the cost thereof;
 - (c) be responsible for the carrying out of the terms of and the compliance with these by-laws;
 - (d) leave the building and surroundings in a clean and tidy condition after the term of the hiring;
 - (e) remove and place all rubbish in the places so provided in the building, except decoration materials which shall be carted away;
 - at the conclusion of the function turn off all electric light and power and gas stove burners;
 - (g) at the conclusion of the hiring lock all doors, close all windows and return the keys to the Council office; and
 - (h) report any damage, defacement or loss to the Council.
 - (2) The provisions of this by-law shall be deemed to be conditions of hiring.

- 33. The Clerk or police constable shall be permitted free ingress to the building or any part thereof, and every facility shall be given them for enforcing these by-laws.
- 34. Every person who does, permits, or suffers any act, matter, or thing contrary to any of these by-laws, or commits or permits any breach or neglect thereof, shall be liable to a penalty not exceeding \$200 for every such offence.

	Fi	rst Schedule.			
App	olication To Hire Toodyay Mem	orial Hall:			
	hiring is to be recorded unless				
	eby make application on behal				
		for the us	e of the fol	lowing par	ts of the
Too	dyay Memorial Hall on			day	y of
	19	between the	hours of	and	
for	the purpose of			•	
Rec	quired:				
Hal	I	Kit	chen		
	ge ıer		ckery		
for by-	confirm that I understand the Management and Use of laws, 30, 31 and 34 thereof (a ee to be bound by those term	the Toodya	y Memorial h has been	Hall in t	particular
Dat	ed	Signatur	e		
	~	1 6 1 - 1 - 1			
		ond Schedule			
	Sched	dule of Char	ges.		
101111	nction	Da Hall	y Kitchen	Nig Hall	ht Kitchen
A.	Meetings, Dances, Socials, Films, Flower Shows, Bazaars,	Han	TYTOCHEH	IIaII	ixiociteti
	Local Concerts, Weddings, Dinners	10.00	4.00	15.00	4.00
B.	Cabarets and Balls	15.00	6.00	25.00	6.00
C.	Concerts and Travelling Shows	15.00	4.00	20.00	4.00
D.	Stage Only	2.00		3.00	
E. F.	Religious Services Use of Hall after 2 a.m. per	Free		Free	
	hour			2.00	
G.	Use of Hall for preparation decoration or rehearsal provided the building is not subject to a full booking at the time	1.00		2.00	
H.	Crockery and Cutlery for use				
	outside Hall	.40c	per 10 items	1	
I.	Trestles for use outside Hall	1.00 p	er unit com	plete	
I	Dated this 18th day of Decemb	er, 1978.			
Th	e Common Seal of the Shire was hereunto affixed puresolution of the Council in tof—	ırsuant to			
			I. V. 1	MURRAY,	onidor-t
	[L.S.]				esident.
			B. F.	HARRIS, Shir	e Clerk.
7	- Recommended—				
_	seconinenaea—	M	JUNE Iinister for I	CRAIG, Local Gove	rnment.
	- Approved by His Excellency t	he Governor	. in Executi	ive Council	this 4th

R. D. DAVIES, Clerk of the Council.

day of October, 1979.

AGRICULTURE AND RELATED RESOURCES PROTECTION ACT, 1976.

The Municipality of the Shire of Toodyay.

By-laws Relating to Pest Plants.

IN pursuance of the powers conferred upon it by the abovementioned Acts and of all other powers enabling it, the council of the abovementioned Municipality hereby records having resolved on the 19th day of February 1979, to make and submit for confirmation by the Governor the following by-laws—

- 1. These by-laws may be cited as the Shire of Toodyay Pest Plant By-laws, 1979.
 - 2. In these by-laws, unless the contrary intention appears-
 - "Council" means Council of the Municipality of the Shire of Toodyay;
 - "district" means the district of the Council;
 - "pest plant" means a plant described as a pest plant by by-law 4 of these by-laws.
 - 3. These by-laws apply in respect of the district.
- 4. Every plant described in the First Schedule to these by-laws is a pest plant.
- 5. (1) The Council may serve on the owner or occupier of private land within the district a duly completed notice in the form of the Second Schedule to these by-laws requiring him to destroy, eradicate or otherwise control any pest plant on that land.
- (2) A person served with a notice under sub-bylaw (1) of this by-law shall comply with that notice within the time and in the manner specified therein.
- 6. Where a person fails to comply with a notice under by-law 5 of these by-laws served upon him, the Council may—
 - (a) without payment of any compensation in respect thereof, destroy, eradicate or control, as the case may be any pest plant the destruction, eradication or control of which was required by the notice; and
 - (b) recover in a court of competent jurisdiction from the person to whom the notice is directed, the amount of the expense of such destruction, eradication or control.

First Schedule.

Pest Plants.

Common Name Afghan Thistle Scientific Name Solanum hystrix Solanum hoplopetalum

Second Schedule.

Agriculture and Related Resources Protection Act, 1976. Shire of Toodyay—Pest Plant By-laws, 1979. Pest Plant Notice.

No. TO (Full names) (Address) You are hereby given notice under the above by-laws that you are required to (here specify whether required to destroy, eradicate, or otherwise control) the pest plant. (Common name) (Scientific name) on (here specify the land) of which you are the (owner or occupier) This notice may be complied with by (here specify the manner of achieving destruction, eradication or control) Such measures shall be commenced not later than (Date) competent jurisdiction. Date of service of notice

...... Signature of person authorised by the

Council of the Municipality of the Shire of Toodyay.

Dated this 9th day of May, 1979. The Common Seal of the Shire of Toodyay was hereunto affixed in the presence of—

[L.S.]

I. V. MURRAY, President.

B. F. HARRIS,

Shire Clerk.

Recommended-

JUNE CRAIG, Minister for Local Government.

Approved by His Excellency the Governor in Executive Council this 4th day of October, 1979.

R. D. DAVIES, Clerk of the Council.

CEMETERIES ACT, 1897-1978.

South Caroling Public Cemetery.

IN pursuance of the powers conferred upon them by the abovementioned Act, the trustees of South Caroling Cemetery Board hereby records having resolved on the 11th September, 1979, to make and submit for the confirmation of the Governor, an amendment to the South Caroling Public Cemetery By-laws published in the *Government Gazette* of the 18th March, 1921 and amended from time to time, as follows:—

- (1) By-law 6-Delete "six feet" in line 4 and substitute "1.8 m".
- (2) By-law 6—Delete "four feet six inches" in line 3 and substitute "1.35 m".
- (3) By-law 30—Delete "4 in." in line 6 and substitute "100 mm".
- (4) By-law 34—Delete "Five pounds" in line 3 and substitute "\$10".
- (5) Schedule A—Delete the whole of Schedule A and substitute a new Schedule A as follows:—

Schedule A.

Scale of Fees and Charges payable to the Trustees.

On application for an "Order for Burial" the following fees shall be payable in advance:—

(a) In open ground—		\$
For sinking grave for any adult For sinking a grave for any child under seven years For re-opening grave of any adult For re-opening grave of any child under seven years		20.00 10.00 3.00 0.75
(b) In private ground, including the issue of a grant of "Right Burial"—	of	
Ordinary land for grave, 2.7 m x 1.5 m, where directed		3.15
Ordinary land for grave, 2.7 m x 3.0 m, where directed		6.30
Special land for grave, 2.7 m x 1.5 m, selected by applicant	in	
section where burials take place		4.20
Special land for grave, 2.7 m x 3.0 m		8.40
For sinking grave for any adult		20.00
For sinking a grave for any child under seven year		10.00
For re-opening grave of any adult		3.00
For re-opening grave of any child under seven years		0.75
(c) Miscellaneous—		
For interment without due notice For sinking an adult's grave beyond 1.8 m, for each addition	 1 e 1	1.05
300 mm		0.75

Dated this 11th September, 1979.

A. LOHOAR,

Chairman.

J. H. STONE, Secretary.

Recommended-

JUNE CRAIG, Minister for Local Government.

Approved by His Excellency the Governor, in Executive Council this 4th day of October, 1979.

PUBLIC WORKS ACT, 1902-1974.

NOTICE is hereby given that His Excellency the Governor has authorized under section 29 (7) of the Public Works Act, 1902-1974, the sale by the State Energy Commission of Western Australia by public auction or private contract of the land hereunder described, such land being no longer required for the work for which it was taken:—

Land: Portion of Bridgetown Lot 125 and being Lot 1 on Diagram 16468 and being the whole of the land contained in Certificate of Title Volume 1147, Folio 777.

Dated this 10th day of October, 1979.

W. C. HERON, Secretary.

THE WESTERN AUSTRALIAN INDUSTRIAL COMMISSION.

In the matter of the Industrial Arbitration Act, 1912 and in the matter of an application by the "Australian Foremen Stevedores Association West Australian Branch, Union of Workers", for cancellation of its registration.

HAVING read the application herein and having satisfied myself that the cancellation of the registration of the "Australian Foremen Stevedores Association West Australian Branch, Union of Workers", as a union of workers under the Industrial Arbitration Act, 1912, is desired by a majority of its members and that the requirements of the said Act and the Industrial Arbitration Act (Industrial Commission) Regulations, 1974, have been complied with, and acting in pursuance of the powers conferred under subsection (1) of section 29 of the said Act, I hereby cancel the registration

of the Australian Foremen Stevedores Association West Australian Branch, Union of Workers, as from the date hereof.

Dated at Perth this 28th day of September, 1979. K. SCAPIN, Assistant Industrial Registrar.

PLANT DISEASES ACT, 1914-1978.

Department of Agriculture, South Perth, 12th October, 1979.

Agric. 889/78.

I, the undersigned Minister for Agriculture, being the Minister charged with the administration of the Plant Diseases Act, 1914-1978, actng in the exercise of power in this behalf conferred on me by section 12C of the said Act, do hereby appoint a committee to be known as the Williams Fruit Fly Baiting Scheme Committee, to administer, subject to the said Act, a fruit fly folage baiting scheme within the townsite of Williams and adjoining Locations Pt.D and Location 13917, and to control and prevent the fruit fly pest therein for a minimum period of three years from the date of this publication in the Government Gazette.

The undermentioned persons are hereby appointed to be members of the said committee under and for the purposes of the said Act:

Robert Stuart Logie; Williams.
John Richard Hallam; Williams.
Walter Grovenor Woodruff; Williams.
Kelvin Wilfred Schaper; Williams.
(all of whom have been nominated by the Williams Shire Council) and

Keith Patrick Palmer; Williams. who shall be the Chairman of the committee.

R. C. OLD, Minister for Agriculture.

STATE TENDER BOARD OF WESTERN AUSTRALIA.

Tenders for Government Supplies

Date of Advertis		Schedule No.	Supplies Required	Date of Closing
197 9				1979
Sept. 28		636A/1979	Bandages (Gauze—Crepe—Elastic Adhesive), Sanitary Pads, Combine Dressings, Gauze Squares, Cotton Wool Balls, Cotton Wool, Cotton Tipped Applicators and Plastic Adhesive First Aid Strips (1 Year Period)—Government Stores Department	Oct. 18
Sept. 28		638A/1979	4 600 Litre Fuel Tanker Trailers (4 Only)—M.R.D.	Oct. 18
Sept. 28		639A/1979	Supply, Delivery and Erection of Radio Tower at Mount Eliza—Police Dept	Oct. 18
Oct. 5		641A/1979	Retroreflective Guide Sign Panels (176 Only x 356.5 m²)—M,R,D,	Oct. 18
Sept. 14		616A/1979	1500 Sweep Grader Mounted Hydraulic Road Brooms (5 only)—M.R.D.	
Sept. 14		603A/1979	Horizontal Spindle Computerised Numerically Controlled Machining Centre	Oct. 25
Oct. 5		642A/1979	Cold Min for Donahama Districtor (common COOT and and ACD D	Oct. 25
Oct. 5	••••	643A/1979	Love London Drives Movement (2 Only) M.R.D	Oct. 25
Oct. 5	• • • • •	644A/1979	Low Loader Prime Movers (2 Only)—M.R.D	Oct. 25
Oct. 5		648A/1979	120 kw Diesel Alternator Sets (4 Only)—M.R.D	Oct. 25
Oct. 5		040A/19/9	Delivery, Installation and Commissioning of One or Two Folding Machines—	0
Oct. 5		654A/1979	H. L. & L. S 8 Tonne Articulated Mobile Cranes (5 Only)—Westrail	Oct. 25
Oct. 5		658A/1979	o Tonne Articulated Mobile Cranes (5 Only)—Westrall	Oct. 25
Oct. 3		036A/1979	3 Tonne Panel Van (1 Only); 3 Tonne Table Top Trucks (4 Only); 3 Tonne 4 WD Trucks (2 Only); 3 Tonne 4 WD Table Top Trucks (2 Only); 10 Tonne Cab & Chassis Truck (1 Only); Heavy Diesel Prime Mover (1 Only); Tipping Semi Trailer (1 Only)—Westrail	Oct. 25
Oct. 5		659A/1979	1 500 kg. Forklift Trucks (4 Only)—Westrail	Oct. 25
Oct. 5		662A/1979	Refrigerated Water Units (1 Vear Period) DW D	Oct. 25
Oct. 12		664A/1979	Refrigerated Water Units (1 Year Period)—P.W.D. Galvanised Steel Pipe and Caps for sign supports—M.R.D.	Oct. 25
Oct. 5		660A/1979	Paper—Various Types (Approx. 1 590 Tonnes) (Jan. 1, 1980 to Dec. 31, 1980)	Oct. 25
	••••	,	—Government Printer	Nov. 1
Oct. 5		661A/1979	Colour Television Receivers (80 Only)—Education	Nov. 1
Oct. 5	••••	663A/1979	Multibase Arithmetic Blocks (approx. 4 300 sets) (1 year period)—Education	Nov. 1
Oct. 12		671A/1979	Department Various Trucks—3 Tonne Diesel T/Top (4 only), 3 Tonne Petrol (15 only), 8 Tonne Diesel Tipping (5 only), 8 Tonne Diesel Table Top (4 only), 7 Tonne Diesel Cab and Chassis (4 only), Medium Size Diesel Prime Mover (4 only) and Van Bodied Semi Trailer (5 only)—Westrail	Nov. 1
Oct. 12		665A/1979	Manual Training and Prevocational Workshop Equipment No. 1—Lathes, Drilling and Mortising Machines (1 year period)—Various Departments	Nov. 8
Oct. 12		666A/1979	Manual Training and Prevocational Workshop Equipment No. 2—Grinders, Shapers, Bandsaws and Power Hacksaws (1 year period)—Various Depart.	
Oct. 12		667A/1979	Manual Training and Provocational Workshop Equipment No. 2 Wilden	Nov. 8
		•	Manual Training and Prevocational Workshop Equipment No. 3—Welders, Kilns, Electrical Tools, Compressors (1 year period)—Various Departments	Nov. 8
Oct. 12		668A/1979	Manual Training and Prevocational Workshop Equipment No. 4—Non Electrical Items (1 year period)—Various Departments,	Nov. 8

STATE TENDER BOARD OF WESTERN AUSTRALIA—continued.

For Sale by Tender

Date o Closing		For Sale	of Schedule No. For Sale				
197 9				1979			
Oct. 18		Falcon XB Station Sedan (UQY 424) at Broome	633A/1979	Sept. 28			
Oct. 18		Bedford CFS 250 Panel Van (XQC 222) (Re-Called) at Geraldton	634A/1979	Sept. 28			
Oct. 18		1975 Holden HJ Station Sedan (UQR 284) (Re-Called) at Broome	635A/1979	Sept. 28			
Oct. 18		CD 7G Pneumatic Pick (PW 503) at East Perth	646A/1979	Oct. 5			
Oct. 18		Broomwade AC 10/13 Air Compressor (PW 3167) at East Perth	647A/1979	A . F			
	ping Plant	Autolux Pumping Plants (PW 366 & PW 365); Masterflow Pump	653A/1979	~ -			
Oct. 18		(PW 368) at East Perth	033A(1717	Oct. 5			
Oct. 18		1976 Falcon Utilities (MRD 1375 & MRD 1381) at East Perth	655A/1979	Oct. 5			
Oct. 25	****	Mercury 9.8 hp Outboard Motor (PW 23) at Wyndham	645A/1979	Oct. 5			
Oct. 25	****	Nissan Patrol G60 Utility (UQX 729) at Port Hedland	649A/1979	A			
Oct. 25		Dodge VJ Utility (UOR 362) at Geraldton	650A/1979	A			
Oct. 25		Holden HJ Station Sedans (UQS 137 & UQS 679) at Wyndham	651A/1979	A			
Oct. 25	Only) and	Rushton Hornsby Diesel Engines (2 Only); Lister Generator Set (1	652A/1979	~			
Oct. 25		Radicon Gear Reduction Box (1 Only) (Recalled) at Carnaryon	05211/17/7	Oct. 5			
Oct. 25		Dodge VJ Utility (UQX 502) at Kununurra	656A/1979	Oct. 5			
Oct. 25		Birlec Lectromelt 3 PH Arc Furnace at North Fremantle	657A/1979	O			
Nov. 1		Bay Colt (1 only) and Bay Filly (1 only) at Maylands	669A/1979	0 / 10			
Nov. 1		1976 Falcon XC Station Sedan (UQZ 545) (Re-Called) at Kununur	670A/1979	Oct. 12			

Tenders addressed to the Chairman, State Tender Board, 74 Murray Street, Perth, will be received for the abovementioned schedules until 10 a.m. on the dates of closing.

Tenders must be properly endorsed on envelopes otherwise they are liable to rejection.

Tender forms and full particulars may be obtained on application at the Tender Board Office, 74 Murray Street, Perth and at points of inspection.

No Tender necessarily accepted.

B. E. CORBOY, Chairman, Tender Board.

ACCEPTANCE OF TENDERS

Schedule No.	Contractor	Particulars	Department Concerned			
583A/79	Soltoggio Bros.	 Purchase and Removal of Secondhand Johnson Pumping Plant, 3 in. Mud Pump Type (Departmental No. PW 272) at Perth	P.W.D.		For the sum of \$168	
586A/79	Cooper Motors	 Purchase and Removal of Secondhand John Deere Crawler/Front End Loader (Dept. No. PW 364) at East Perth	P.W.D.		For the sum of \$3 279	
587A/79	J. E. Williams	 Purchase and Removal of Secondhand Holden 1 Ton Truck, 1975 HJ Model (Reg. No. UQS 749) at Broome	P.W.D.		For the sum of \$820	
589A/79	C. W. Beckitt	 Purchase and Removal of Secondhand Holden Station Sedan, 1975 HJ Model at Karratha	P.W.D.		For the sum of \$976	
590A/79	P. Plank	 Purchase and Removal of Secondhand Wacker Plate Compactor VPH 2000 Model at East Perth	P.W.D.		For the sum of \$180	
591 A /79	Cooper Motors	 Purchase and Removal of the Undermentioned Roo Guards:— (1) Six (6) Only Roo Guards at East Perth (2) Six (6) Only Roo Guards at East Perth (3) Six (6) Only Roo Guards at East Perth (4) Six (6) Only Roo Guards at East Perth	P.W.D.		For the sum of \$24 For the sum of \$21 For the sum of \$22 For the sum of \$24	
	B. Thompson	 Purchase and Removal of Roof Racks at East Perth			For the sum of \$21	

GOVERNMENT PRINTING OFFICE OF W.A. TENDERS FOR GOVERNMENT PRINTING

Tenders are invited for the supply of the undermentioned stores.

Tenders close at Wembley, at 10.00 a.m. on 22/10/79.

Tender No.		Description						Size		
CP 6489		 The production and supply	of 4 co	olour n	egative	s for at	las			
CP 6500		 50 books in duplicate			·			 	215 x 345 mm	
CP 6503		 5 000 forms (loose leaf)						 	297 x 210 mm	
CP 6504		 500 pads of 50 leaves						 	74 x 105 mm	
CP 6505		 100 books in duplicate						 	136 x 398 mm	
CP 6506		 200 books in duplicate						 	297 x 210 mm	
CP 6507		 200 books in quintuplicate			•			 	205 x 245 mm	
CP 6511	****	 50 books in triplicate						 	206 x 312 mm	
CP 6508		 30 000 5 part continuous						 	6 x 8½ in.	
CP 6510		 250 Account Sets in duplica	te					 	286 x 356 mm	
CP 6509		 6 000 cards						 	209 x 280 mm	

SPECIAL NOTE-STOCK:

Tenderers are requested to specify-

- 1. Country of origin.
- 2. Brand or make of material.
- 3. In this contract preference may be given to W.A. or other Australian made stocks in accordance with Government Policy.

ACCEPTANCE OF TENDERS

Tender No.		Particulars of S	Successful Te	Amount						
CP 6448 CP 6449 CP 6450		200 books of 50 in quadruplicate 100 000 plain kraft envelopes 200 books of 25 in duplicate 5 000 cards 200 books in triplicate 200 books of 100 leaves					Swan Print Besley & Pike Swan Print Compact Print Masters Print Compact Print			\$ 1 050 5 417 180 140 195 280

WILLIAM C. BROWN,
Government Printer.

APPOINTMENTS.

(Under section 6 of the Registration of Births, Deaths and Marriages Act, 1961-1975.) Registrar General's Office,

Perth, 3rd October, 1979.

The following appointments have been approved:

R.G. No. 28/72.—That Mr. John Antoni Klarich has been appointed as District Registrar of Births, Deaths and Marriages for the Blackwood Registry District to maintain an office at Bridgetown during the absence on leave of Mr. R. E. Trigwell. This appointment dated from 28th September, 1979.

R.G. No. 39/68.—That Mr. Bevan Maurice Battilana has been appointed as District Registrar of Births, Deaths and Marriages for the East Coolgardie Registry District to maintain an office at Kalgoorlie during the absence on leave of Mr. L. W. Parry. This appointment dated from 28th September, 1979.

R.G. No. 78/73.—That Sergeant Frederick Alex Marsh has been appointed as Assistant District Registrar of Birth and Deaths for the Northam Registry District to maintain an office at Goomalling during the absence on leave of Sergeant W. Barrett. This appointment dates from 1st October, 1979.

E. C. RIEBELING, Registrar General.

MINING ACT, 1904.

Appointments.

Department of Mines, Perth, 4th October, 1979.

HIS Excellency the Governor in Executive Council has been pleased to make the following appointments:—

John Antoni Klarich as Acting Mining Registrar, Bridgetown, to date from 1st October, 1979.

Robert John Allan as Acting Deputy Mining Registrar, Port Hedland, to date from 13th September, 1979.

> B. M. ROGERS, Under Secretary for Mines.

COAL MINERS WELFARE ACT, 1947. Appointments.

Department of Mines, Perth, 4th October, 1979.

HIS Excellency the Governor in Executive Council has been pleased to make the following appointments:—

Robert Shaw Ferguson and Frederick Carl Hans Hansen as members of the Coal Miners' Welfare Board of Western Australia for a period of one year from the 17th of July, 1979.

> B. M. ROGERS, Under Secretary for Mines,

MINING ACT, 1904.

Notice of Intention to Forfeit Leases for Non-Payment of Rent.

Department of Mines, Perth, 5th October, 1979.

IN accordance with section 97 of the Mining Act, 1904, notice is hereby given that unless the rent due on the undermentioned leases be paid on or before the 5th November, 1979 it is the intention of the Governor, under the provisions of section 98 of the Mining Act, 1904 to forfeit such leases for breach of covenant, viz., for non-payment of rent.

B. M. ROGERS, Under Secretary for Mines.

BROAD ARROW GOLDFIELD.

Broad Arrow District.

Gold Mining Lease.

24/2434—Mount Edna; McKellan, George Cairns.

DUNDAS GOLDFIELD.

Gold Mining Leases.

63/2187—Haycraft; Whitney; Edward William. 63/2230—Idomeneus; Whitney; Edward William.

YILGARN GOLDFIELD.

Gold Mining Leases.

4643—West Cent; West Australian Gold Development N.L.

4644—Westfra; West Australian Gold Development N.L.

77/4771—Cardinals Victory; Esso Exploration and Production Australia Inc.

MINING ACT, 1904

Department of Mines, Perth, October 4, 1979

IN accordance with the provisions of the Mining Act, 1904, His Excellency the Governor in Executive Council has been pleased to deal with the undermentioned Leases, Authorities to Mine, Licenses to Treat Tailings, Licenses to Remove and Treat Tailings, Licenses to Remove and Treat Mining Material, License to Remove and Treat Tailings and Mining Material and Temporary Reserves.

B. M. ROGERS, Under Secretary for Mines.

The undermentioned applications for Gold Mining Leases were approved conditionally:

Goldfield			District			No. of Applications
Gascovne	 	 		 	 	09/70
Broad Arrow	 	 		 	 	24/2493
East Coolgardie	 	 	East Coolgardie	 	 	26/7135
North Coolgardie	 	 	Yerilla	 	 	31/1468, 31/1469 and 31/1480
Mount Margaret	 	 	Mount Malcolm	 	 	37/2083 and 37/2085
			Mount Morgans	 	 	39/728 to 39/730
Pilbara	 	 	Nullagine	 	 	46/411
Murchison	 	 	Meekatharra	 	 	51/2314
Peak Hill	 	 		 	 	52/664
East Murchison	 	 	Black Range	 	 	57/1287
Yalgoo	 	 		 	 	59/1391 and 59/1392
Dundas	 	 		 	 	63/2335 to 63/2338

The Surrenders of the undermentioned Leases were approved:

GOLD MINING LEASES

Goldfield	No. of Lease	Lessees
Mount Margaret Pilbara	 37/2058 364L and 46/376	 N. G. Johnson Mulga Mines Proprietary Limited and Metramar Minerals Limited

RESIDENTIAL LEASE

Goldfield		No. of Leas	e	Lessees
Pilbara	 	1L (25H)		 Mulga Mines Proprietary Limited and Metramar Minerals Limited

The undermentioned applications for Authorities to Mine on Reserved and Exempted Lands were approved conditionally:

No.	Occupant	Authorised Holding	Goldfield
04/676, 04/678, 04/680 to 04/684	Cawarra Pty, Ltd	Mineral Claims 04/6003, 04/6005, 04/6007 to 04/6011	West Kimberley
04/739 to 04/742	Samantha Mines Pty. Ltd. and Otter Exploration N.L.	Mineral Claims 04/2992 to 04/2995	West Kimberley
15/127	G. P. Hewitt	Prospecting Area 15/8955	Coolgardie
20/187	B. M. Davis	Mineral Claim 20/2781	Murchison
24/138	W. I. Thompson	Prospecting Area 24/6126	Broad Arrow
47/345	D. E. North	Mineral Claim 47/3558	West Pilbara

MINING ACT, 1904—continued.

The undermentioned applications for Authorities to Mine on Reserved and Exempted Land	ds were refused:
---	------------------

No.	Occupant	Authorised Holding	Goldfield	
04/643, 04/644, 04/645 and 04/646	P. A. J. & M. M. Ingram	 Mineral Claims 04/5653, 04/5656, 04/5658 and 04/5660	West Kimberley	

The undermentioned applications for Licenses to Remove and Treat Mining Material were approved:

No.	Licensee	Locality	Goldfield	Period
30/52 (2858H) to 30/66 (2872H)	G. F. Johnston	Mulline	North Coolgardie	Twelve (12) months from 15/10/79 to 14/10/80

The undermentioned applications for Licenses to Remove and Treat Tailings were approved:

No.	Licensee	Locality	Goldfield	Period
38/72 (2890H)	L. K. Polmear and M. Cottam	Edinboro Castle Mine	Mount Margaret	Twelve (12) months from 15/10/79 to 14/10/80
51/51 (2792H)	P. F. Mullumby	Chesterfield	Murchison	Twelve (12) months form

The undermentioned applications for Licenses to Treat Tailings were approved:

No.	Licensee		Locality	Goldfield	 Period
26/156 (2888H)	E. M. Potts		Great Hope	 East Coolgardie	 Twelve (12) months from
74/16 (2879H)	P. Dekker	••••	Gem	 Phillips River	 15/10/79 to 14/10/80 Twelve (12) months from 15/10/79 to 14/10/80

The undermentioned Licenses to Treat Tailings were renewed:

No.	Licensee	Locality	Goldfield	Period
40/8 (2335H) and 40/9 (2336H)	J. Bright	Kookynie	North Coolgardie	Twelve (12) months from 15/6/79 to 14/6/80

The Surrender of the undermentioned License to Remove and Treat Tailings and Mining Material was approved:

No.	Licensee		Locality	 	Goldfield
77/150 (2617H)	R. J. Washer	 	 Southern Cross	 	Yilgarn

The undermentioned application for a License to Remove and Treat Tailings was refused:

No.	Licens	see	Locality	Goldfield
77/147 (2712H)	R. G.	Dixon and L. E. Carnicelli	Southern Cross Townsite	 Yilgarn

The rights of occupancy for the undermentioned Temporary Reserves have been granted:

No.	Occupant	Term	Locality		
7177H and 7178H	Esso Exploration and Production Australia Inc.	Twelve (12) months from the date of this notification	Situated at Gindalbie and southerly of Gindalbie respectively in the		
7179H to 7188H	Kennecott Explorations (Australia) Ltd	Twelve (12) months from the date of this notification	North East Coolgardie Goldfield Situated in the Scherk Range/Neale Junction/Sheriff Range area in the Mt. Margaret Goldfield		
7189H	Esso Exploration and Production Australia Inc.	Twelve (12) months from the date of this notification	Situated approximately 10 kilo- metres North West of Bulga Downs Homestead in the East		
7190H	AMV Nominees Pty. Ltd	Twelve (12) months from the date of this notification	Murchison Goldfield Situated 8-5 kilometres South of Alice Downs Homestead in the Kimberley Goldfield		

COMPANIES ACT, 1961-1975.

(Section 260 (2).)

Notice of Meeting of Creditors.

NOTICE is hereby given that pursuant to section 260 (2) of the Companies Act, 1961-1975, a meeting of creditors of Gilbernie Pty. Ltd. Trading as "Selective Floor Coverings" will be held at the offices of Soutar Watson & Stowe, 3 Ord Street, West Perth, on Wednesday, 17th October, 1979, 11.00 a.m.

Business:

To consider the adoption of the following Resolution:

That the Company be wound up voluntarily and that John Graham Morris, Chartered Accountant, be appointed Liquidator.

Dated at West Perth, this 3rd day of October, 1979.

B. SMITH, Director.

(Soutar Watson & Stowe, Chartered Accountants, 3 Ord Street, West Perth, 6005.)

COMPANIES ACT, 1961-1975.

Merit Structures Pty. Ltd. (in Liquidation).

Notice of Intention to Declare an Interim Dividend.

NOTICE is hereby given that as Liquidator of the above company I, John Graham Morris, Chartered Accountant of Soutar Watson & Stowe of 3 Ord St., West Perth, intend to declare an interim dividend in this matter.

Creditors must prove their debts by Wednesday, 31st October, 1979.

Dated this 1st day of October, 1979.

J. G. MORRIS, Liquidator.

(Soutar Watson & Stowe, Chartered Accountants, 3 Ord Street, West Perth, 6005.)

COMPANIES ACT, 1961-1975.

(Section 260 (2).)

Notice of Meeting of Creditors of C. & C. Stores Pty. Ltd.

NOTICE is hereby given that pursuant to section 260 (2) of the Companies Act, 1961-1975, a meeting of creditors of C. & C. Stores Pty. Ltd. will be held at the offices of Moiler & Lafferty, Chartered Accountants, 18 Howard Street, Perth 6000 on Tuesday, 23rd October, 1979 at 3.30 p.m. to consider the following Special Resolution:

That the Company be wound up voluntarily and that Allen Hugh Lafferty be appointed Liquidator.

Dated at Perth this 5th day of October, 1979.

B. CWEIBER, Director.

(Moiler & Lafferty, Chartered Accountants, 18 Howard Street, Perth, W.A. 6000, Telephone: 322 3163.)

IN THE SUPREME COURT OF WESTERN AUSTRALIA.

Company No. 76 of 1979.

In the matter of the Companies Act, 1961 (as amended) and in the matter of Chandler Clay Pty. Ltd.

NOTICE is hereby given that a petition for the winding up of the abovenamed Company by the Supreme Court was on the 19th day of September, 1979 presented by James Stanley Lehman and the said petition is directed to be heard before the Court sitting at the Supreme Court, Perth at the hour of 10.30 a.m. on the 19th day of November, 1979 and any creditor or contributory of the said

Company desiring to support or oppose the making of an Order of the said petition may appear at the time of the hearing by himself or his Counsel for that purpose; and a copy of the petition will be furnished to any creditor or contributory of the said Company requiring the same by the undersigned on payment of the regulated charge for the same.

The Petitioner's address is 99 Regency Drive, Thornlie.

The Petitioner's solicitors are Messrs. Robinson Cox & Co., of 20 Howard Street, Perth.

ROBINSON COX & CO.

NOTE: Any person who intends to appear on the hearing of the said petition must serve on or send by post to the abovenamed Robinson Cox & Co., notice in writing of his intention so to do. The notice must state the name and address of the person or firm or his or their solicitor (if any) and must be served or, if posted, must be sent by post in sufficient time to reach the abovenamed not later than 4.00 o'clock in the afternoon of the 18th day of November, 1979.

COMPANIES ACT, 1961-1975.

(Section 260(2).)

Notice of Meeting of Creditors.

Hintain Ptv Ltd.

Trading as Stevenic Liquor Store.

NOTICE is hereby given that pursuant to section 260(2) of the Companies Act, 1961-1975, a meeting of the creditors of Hintain Pty Ltd will be held at the offices of Melsom Wilson & Partners, 11th Floor, T & G Building, 37 St. George's Terrace, Perth 6000 on Friday 26th October 1979 at 10.30 a.m. to consider a proposed special resolution:

That the company be wound up voluntarily and that Messrs Maurice Hodgson Lyford and Rodney Michael Evans be and are now appointed Joint & Several Liquidators of the company.

Dated at Perth this 5th day of October, 1979.

B. J. NIQUET, Director.

(Melsom Wilson & Partners, 11th Floor, T & G Building, 37 St. George's Terrace, Perth 6000.)

COMPANIES ACT, 1961-1975.

(Section 260(2).)

Notice of Meeting of Creditors. Savigny Pty Ltd.

NOTICE is hereby given that pursuant to section 260(2) of the Companies Act, 1961-1975, a Meeting of creditors of Savigny Pty Ltd will be held on Friday 26th October 1979 at 9.30 a.m. at the offices of Melsom Wilson & Partners, 11th Floor, T & G Building, 37 St. George's Terrace, Perth 6000 to consider a proposed special resolution:

That the company be wound up voluntarily and that Messrs Maurice Hodgson Lyford and Rodney Michael Evans be and are now appointed Joint & Several Liquidators of the company.

Dated at Perth this 5th day of October, 1979.

J. N. STEVENS,

Director.

(Melsom Wilson & Partners, 11th Floor, T & G Building, 37 St. George's Terrace, Perth 6000.) COMPANIES ACT, 1961-1975.

(Section 254(2).)

Notice of Resolution.

Shenton Market Pty. Ltd.

In the matter of Shenton Market Pty. Ltd. and in the matter of the Companies Act, 1961-1975, as amended.

AT an Extraordinary Meeting of Members of the abovenamed Company, duly convened and held at the offices of Messrs. Weston James & Co., Chartered Accountants, of 140 St. George's Terrace, Perth, on the 26th day of September, 1979 the following resolutions, set out below, were duly passed.

- (1) Special Resolution—that the Company be wound up voluntarily.
- (2) Ordinary Resolution—that Malcolm John Kirby, Chartered Accountant, of 140 St. George's Terrace, Perth, be appointed Liquidator of the Company.

Dated this 27th day of September, 1979.

M. J. KIRBY, Liquidator.

(Weston James & Co., 140 St. George's Terrace, Perth.)

TRUSTEES ACT, 1962.

Notice to Creditors and Claimants.

CREDITORS and other persons having claims (to which section 63 of the Trustees Act, 1962 relates) in respect of the Estates of the undermentioned deceased persons, are required by Perpetual Trustees W.A. Ltd. of 89 St. George's Terrace, Perth, to send particulars of their claims to the Company, by the undermentioned date, after which date the said Company may convey or distribute the assets, having regard only to the claims of which the Company then has notice.

Claims for the following expire 16th November, 1979:—

- Cooke, Grace Iris, late of Howard Solomon Nursing Home, Hybanthus Road, Lynwood, Widow. Died 16th July, 1979.
- Groth, Amelia Isabella, late of 14 Burt Street, Cottesloe, Widow. Died 24th May, 1979.
- Harrison, Gwendoline Dora, late of Ningana Hospital, Allen Court, Bentley, but formerly of 8 Graham Crescent, Swan Cottages, Hillview Terrace, Bentley, Widow. Died 11th July, 1979.
- Laurie, Robert, late of Unit 39, Swan Homes, 106 Star Street, Carlisle, Retired Engine Driver. Died 18th July, 1979.
- Ullrich, Juliana, late of Wasa Wasa Nursing Home, 163 Healy Road, Hamilton Hill, but formerly of 6 Thomas Street, South Fremantle, Widow. Died 15th April, 1979.
- Claims for the following expire 23rd November, 1979:—
 - Tangney, John Wayne, late of Lot 14 Nairn Court, Eneabba, Plant Supervisor. Died 22nd June, 1979.
 - Dated at Perth this 9th day of October, 1979. Perpetual Trustees W.A. Ltd.

B. A. BUTCHER, General Manager.

TRUSTEES ACT, 1962.

Notice to Creditors and Claimants.

CREDITORS and other persons having claims (to which section 63 of the Trustees Act relates) in respect of the Estates of the undermentioned de-

- ceased persons are required to send particulars of their claims to me on or before the 12th day of of November, 1979, after which date I may convey or distribute the assets, having regard only to the claims of which I then have notice.
- Brown, Caroline Ann, late of 366 Barker Road, Subiaco, Married Woman, died 24/9/79.
- Camille, Jean Herman Neville, late of 1539 Albany Highway, Cannington, Telecom Employee, died 14/9/79.
- Carbine, Albert, late of Port Hedland Nursing Home, Port Hedland, Pensioner, died 19/7/79.
- Charleson, Henry George, late of 43 Riverside Drive, Furnissdale, Retired Building Supervisor, died 30/9/79.
- Cox, Gladys Amy, late of 12 Young Street, Melville, Widow, died 16/9/79.
- Coyle, Peter Robert, late of 23 Constitution Road, Wentworthville, New South Wales, Student, died 8/4/79.
- Daly, John, formerly of 49 Kitchener Avenue, Bayswater; late of St. Vincents Hospital, Guildford, Retired Nightwatchman, died 18/9/79.
- Datson, Kenneth Charles, late of 13 Harrison Street, Willagee, Car Salesman, died 27/8/79.
- Edwards, Rede William, late of Rockingham Private Hospital, Langley Street, Rockingham, Retired Fencing Contractor, died 21/9/79.
- Green, Beatrice Grace Elizabeth, late of 41 Carnarvon Street, East Victoria Park, Divorcee, died 13/6/79.
- Harmer, Olivena Alfreda, late of 57 Hope Street, White Gum Valley, Widow, died 22/9/79.
- Humphrys, Clarissa Eleanor, late of Unit 316 Joondanna Village, 5 Osborne Street, Joondanna, Widow, died 29/5/79.
- Johnson, Elsie Marion, late of St. George's Hospital, Pinaster Street, Menora, Widow, died 22/9/79.
- Leggett, Frederick George, late of 132 Waterloo Street, Tuart Hill, Retired Assessor, died 13/9/79.
- Richards, George, late of Unit 5/85 Shakespeare Avenue, Yokine, Retired Store Manager, died 28/8/79.
- Richardson, Kenneth Robert, late of 6 Solya Crescent, Dwellingup, Mill Hand, died 21/9/79.
- Robinson, William Hugh, late of Broome, Water Supply Pumper, died 24/8/75.
- Simpson, Ellen Hanna Mary, late of 10 Charlwood Way, Morley, Married Woman, died 12/9/79.
- Strother, William George Howie, late of 81 The Esplanade, Mount Pleasant, Retired Funeral Director, died 12/9/79.
- Tarbotton, Irene Ethel, late of 23 Alexander Road, Albany, Widow, died 16/9/79.
- Tope, Elsie Amelia, late of 56 Valentine Avenue, Morley, Married Woman, died 10/9/79.
- Watterson, Elinor Louise, late of Mosman Park Nursing Home, Palmerston Street, Mosman Park, Widow, died 31/8/79.
- Whelan, William Bernard, late of 3 Eastern Road, Geraldton, Railway Guard, died 28/2/78.
- Dated this 5th day of October, 1979.

P. W. McGINNITY, Public Trustee, 565 Hay Street, Perth.

NOTICE LOCAL GOVERNMENT ACT INDEX

TO "UNIFORM BUILDING BY-LAWS 1974"

(Reprinted and Consolidated—Published in "Government Gazette", No. 49 of 1977.)

Now Available.

Prices-

Counter Sales—\$0.30 Mailed—\$0.65

U.B.B.L. 1974 (plus Index now priced).

Prices-

Counter Sales—\$3.30

Mailed Local—\$4.10 Mailed Country—\$4.90

Mailed Interstate-\$5.90

REPORT OF THE HONORARY ROYAL COMMISSION OF INQUIRY INTO THE TREATMENT OF ALCOHOL AND DRUG DEPENDENTS IN WESTERN AUSTRALIA, 1973

(Hon. R. J. L. Williams, M. L. C., Chairman)
Prices—

Counter Sales—\$1.50 Mailed—\$1.95

PROPOSED INDUSTRIAL RELATIONS ACT

AS PREPARED BY
E. R. KELLY, ESQ.,
Senior Commissioner
W.A. Industrial Commission
September 21, 1978.

Counter Sales—\$1.50.

Mailed W.A.—\$2.20.

Mailed Interstate—\$2.30.

NOTICE

INCREASE DUE TO INCREASED POSTAL CHARGES APPLICABLE FROM 1st JULY, 1978

STANDING ORDER SUBSCRIPTION SERVICE

(Price quoted includes postage

Western Australian Statutes-Per Annum.

		Local (W.A.)	Interstate and Overseas (all states) \$
Loose Statutes (\$6.50)	••••	9.50	12.10
Bound Statutes (\$8.00) Loose and Bound Statutes	••••	11.00	13.60
(\$14.50)	••••	20.50	25.70

Sessional Bills-\$15.00 AUSTRALIA WIDE.

REPORT OF THE HONORARY
ROYAL COMMISSION OF
INQUIRY INTO THE
CORRIDOR PLAN FOR PERTH

(Hon. F. R. White, M.L.C. Chairman)

Prices-

Counter Sales—\$2.00 Mailed W.A.—\$2.70 Mailed Interstate—\$2.80

— NOTICE — LEGAL PRACTITIONERS ACT RULES OF THE BARRISTERS' BOARD

- NOW AVAILABLE -

Prices-

Counter Sales-\$0.50

Mailed—\$0.90 (within Australia)

(Extract G.G. No. 3 of 3/3/76)

REPORT OF THE EGG INDUSTRY ENQUIRY OF W. A., 1973.

(Neil D. McDonald Enquirer.)

Prices-

Counter Sales—\$3.50
Mailed Local—\$4.45
Mailed Country—\$5.20
Mailed Interstate—\$6.60

REPORT OF THE HONORARY ROYAL COMMISSION INTO THE BEEF AND SHEEP MEATS INDUSTRY 1976.

Chairman Hon. A. V. Crane, M.L.A.

Prices-

Counter Sales—\$3.50 Mailed Local—\$4.40 Mailed Country—\$5.10 Mailed Interstate—\$6.10

THE PARLIAMENT OF W.A. DIGEST 1976 (No. 4)

(Compiled in the Offices of the Clerk of the Legislative Assembly.)

(Synopsis of Legislation)

Price-\$0.60

Mailed-\$1.05

PRICE OF SUBSCRIPTIONS FOR—

Government Gazette-

Annual Subscription—\$50.00 Counter Sales, Single Copies—\$0.50

Hansard (Parliamentary Debates)—
Annual Subscription—\$25.00
Counter Sales, Single Copies—\$1.00

Western Australian Industrial Gazette— Annual Subscription—\$25.00 Counter Sales, Single Copies—\$1.00

REPORT OF THE

JUDICIAL ENQUIRY INTO THE WORKERS' COMPENSATION ACT OF

WESTERN AUSTRALIA

SEPTEMBER 1978-JANUARY 1979 CHAIRMAN B. J. DUNN

> Counter Sales—\$2.00 Mailed W.A.—\$2.70 Mailed Interstate—\$2.80

RELIGIOUS EDUCATION IN THE GOVERNMENT SCHOOLS OF WESTERN AUSTRALIA JULY 1977

Chairman Mr W. E. Nott, S.M.

Price-

Counter Sales—\$1.90 Mailed W.A.—\$2.60 Mailed Interstate—\$2.70

SPECIAL NOTICE.

Concerning "Government Gazette" notices for publication lodged at the Government Printer's Wembley Office—notices must be lodged with "Parliamentary Papers" Salvado Road, Wembley prior to 3.00 p.m. on the Wednesday before publication.

WILLIAM C. BROWN, J.P. Government Printer.

REPORT OF THE ROYAL COMMISSION INTO

GAMBLING, 1974

(Commissioner Mr. P. R. Adams, Q.C.)

Prices-

Counter Sales—\$3.00

Mailed W.A.—\$3.70

Mailed Interstate—\$3.80

REPORT ON COMMITTEE OF INQUIRY INTO RESIDENTIAL CHILD CARE, SEPTEMBER, 1976 CHAIRMAN—BERYL GRANT

Prices-

Counter Sales—\$2.50.

Mailed Local—\$3.40

Mailed Country—\$4.10

Mailed Interstate—\$5.10

REPORT, PLAN AND ATLAS FOR THE METROPOLITAN REGION, PERTH AND FREMANTLE, 1955

(Stephenson-Hepburn)

Prices-

Counter Sales—\$10.50

Mailed Local—\$11.50

Mailed Country—\$12.30

Mailed Interstate—\$14.10

THE NATURAL FEATURES OF ROTTNEST ISLAND

Collated By G. R. W. Meadly M.Sc.

Prices-

Counter Sales—\$1.80

Mailed Australia Wide—\$2.25

THE PILBARA STUDY— REPORT ON THE INDUSTRIAL DEVELOPMENT OF THE PILBARA— JUNE 1974

(By the Pilbara Study Group Director— E. C. R. Spooner.)

Prices-

Counter Sales—\$3.00 Mailed Local—\$4.00 Mailed Country—\$4.70 Mailed Interstate—\$6.10

NOTICE

TRADING HOURS

WEMBLEY—HEAD OFFICE GOVERNMENT PRINTER'S PUBLICATIONS SALES OFFICE (Parliamentary Papers) SALVADO ROAD, WEMBLEY

Phone 381 3111 Extension 374 and 376 8.00 a.m. to 4.30 p.m.

(Continually Mon. to Fri.)

PERTH OFFICE GOVERNMENT PUBLICATIONS CENTRE

(Parliamentary Papers)
Ground Floor Superannuation Bldg.
32 St. George's Terrace, Perth 6000
Telephone 325 0231 Ext. 375
8.15 a.m. to 4.25 p.m.
(Continually Mon. to Fri.)

NOTICE.

Subscriptions are required to commence and terminate with a quarter.

The Government Gazette is published on Friday in each week, unless interfered with by public holidays or other unforeseen circumstances.

SUBSCRIPTIONS:—The subscriptions to the Government Gazette are as follows:—Annual subscriptions, \$50; nine months \$40; six months, \$26; three months, \$14; single copies (current year), \$0.50; single copies (previous years, up to 10 years), \$0.80; over 10 years, \$1.

GOVERNMENT GAZETTE

NOTICE TO SUBSCRIBERS

COPY DEADLINE: All copy for publication must be in the hands of the Government Printer by 3 p.m. on the WEDNESDAY before publication.

WILLIAM C. BROWN, J.P. Government Printer.

THE PARLIAMENT OF WESTERN AUSTRALIA DIGEST 1974

28th PARLIAMENT, 1st SESSION, 1974 (A Synopsis of Legislation)

Price—\$0.40 Mailed—\$0.80

POST SECONDARY EDUCATION IN

WESTERN AUSTRALIA REPORT 1976

Chairman-Professor P. H. Partridge

Prices-

Counter Sales-\$3.00

Mailed-

Mailed Local (W.A.)—\$3.70 Mailed Interstate—\$3.80

CONTENTS.

Page

rage
Audit Act
Bush Fires Act
Companies Act 3216-7 Crown Law Department 3163-4
Deceased Persons' Estates 3217
Finance Brokers Control Act 3162
Health Department
Industrial Commission
Land Agents Act 3161-2 Lands Department 3157-60, 3165-79 Law Reform Commission—Appointment 3163 Licensed Surveyors Act 3178-9 Local Government Department 3160-1, 3183-9 Municipal By-laws 3195-210
Main Roads 3184 Metropolitan Water Supply, etc. 3160 Mines Department 3213-5 Money Lenders Act 3157 Municipalities 3185-91
Orders in Council 3158-61
Police Department3164-5Proclamations3157-8Public Service Arbitration Act3163Public Trustee3217Public Works Department3182-4
Registrar General
Sale of Land
Tender Board 3211-2 Tenders for Government Printing 3213 Town Planning 3180-2 Transfer of Land Act 3157-8 Treasury 3161-3 Trustees Act 3217