

Osovernment Bazette

OF

WESTERN AUSTRALIA

(Published by Authority at 3.30 p.m.)

No. 15]

PERTH: FRIDAY, 29th FEBRUARY

[1980

Transfer of Land Act, 1893. PROCLAMATION

WESTERN AUSTRALIA,
To Wit:
WALLACE KYLE,
Governor.
IL.S.J

Governor.

Governo

File No. 3688/78.

WHEREAS by the Transfer of Land Act, 1893, the Governor is empowered by Proclamation in the Government Gazette to revest in Her Majesty as of Her former estate all or any lands, whereof Her Majesty may become the registered proprietor, and whereas Her Majesty is now the registered proprietor of the lands described in the Schedule hereto: Now, therefore, I, the Governor with the advice and consent of the Executive Council, do by this my Proclamation revest in Her Majesty, Her Heirs and Successors, the land described in the Schedule hereto as of Her former estate.

Given under my hand and the Public Seal of the said State, at Perth, this 20th day of February, 1980.

> By His Excellency's Command, D. J. WORDSWORTH, Minister for Lands.

GOD SAVE THE QUEEN !!!

Schedule.

Description of Land; Certificate of Title Volume; Folio.

Portion of Perth Town Lot X13 being Lot 22 on Plan 1549; 128; 117.

Portion of Perth Town Lot X13 being Lots 39 and 40 on Plan 1549; 139; 55.

Portion of Perth Town Lot X43 being Lot 27 on Plan 1549; 145; 184.

Portion of Perth Town Lot X13 and being Lot 10 on Plan 1549; 1553; 220.

Portion of Perth Town Lots X11 and X12 being Lots 17, 18 and 19 on Plan 1549; 270; 52.

Portion of Perth Town Lot X43 being Lot 4 and Part of Lot 3 on Plan 1549; 1553; 221.

Portion of Perth Town Lot X43 and being Lot 2 and part of Lot 3 on Plan 1549; 1553; 222.

Portion of Perth Town Lot X43 and being Lots 28, 29 and 30 on Plan 1549; 630; 129A.

Portion of Perth Town Lot X43 and being Lot 31 on Plan 1549; 664; 181.

Portion of Perth Town Lot X13 and being Lot 9 on Plan 1549; 667; 3.

Portion of Perth Town Lot X13 and being Lot 8 on Plan 1549; 667; 4.

Portion of Perth Town Lot X43 and being Lot 1 on Plan 1549; 1014; 232.

Portion of Perth Town Lot X42 and being Lot 26 on Plan 1549; 1028; 287.

Portion of Perth Town Lots X11, X12, X13, X42 and X43 and being Lots 23, 24 and 25 and the land marked "Right of Way" on Plan 1549; 1028; 288.

Portion of Perth Town Lot X12 and being Lot 13 on Plan 1549; 1553, 223,

Portion of Perth Town Lot X42 and being Lot 36 on Plan 1549; 1056; 416.

Portion of Perth Town Lot X42 and being Lot 35 on Plan 1549; 1553; 224.

Portion of Perth Town Lot X13 and being Lot 38 on Plan 1549; 1102; 132.

Portion of Perth Town Lot X12 and being part of Lot 41 on Plan 1549; 1102; 133.

Portion of Perth Town Lots X11 and X12 and being Lot 14 on Plan 1549; 1109; 812.

Portion of Perth Town Lot X12 and being part of Lot 42 on Plan 1549; 1180; 423.

Portion of Perth Town Lot X42 and being Lot 37 on Plan 1545; 1183; 856.

Portion of each of Perth Town Lots X42 and X43 and being Lots 5, 6 and 7 on Plan 1549; 1218; 710.

Portion of Perth Town Lot X12 and being Lot 20 on Plan 1549; 1310; 137.

Portion of Perth Town Lot X13 and being Lot 21 on Plan 1549; 1310; 138.

Portion of Perth Town Lot X43 and being Lot 34 on Plan 1549; 1384; 508.

Portion of Perth Town Lot X12 and being Lot 11 on Plan 1549; 1488; 79.

Portion of Perth Town Lot X12 and being Lot 12 on Plan 1549; 1517; 300.

Portion of Perth Town Lot X11 and being Lot 15 on Plan 1549; 1553; 212.

Portion of Perth Town Lot X43 and being Lot 33 on Plan 1549; 1553; 213.

Portion of Perth Town Lot X12 and being part of each of Lots 41 and 42 on Plan 1549; 1553; 214.

Portion of Perth Town Lot X43 and being Lot 32 on Plan 1549; 1553; 215.

Portion of Perth Town Lots X11 and X12 and being Lots 43 and 44 on Plan 1549; 1553; 216.

Portion of each of Perth Town Lots X10 and X11 the subject of Diagram 8035; 1080; 621.

Portion of Perth Town Lot X10 and being part of the land on Diagram 1672; 1372; 670.

Transfer of Land Act, 1893.

PROCLAMATION

To Wit: WALLACE KYLE, Governor.

WESTERN AUSTRALIA, (By His Excellency Air Chief Marshal Sir Wallace By His Excellency Air Chief Murshal Sir Wallace Kyle, Knight Grand Cross of the Most Honourable Order of the Bath, Knight Commander of the Royal Victorian Order, Commander of the Most Excellent Order of the British Empire, Companion of the Distinguished Service Order, Distinguished Flying Cross, Knight of Grace of the Most Venerable Order of the Hospital of St. John of Jerusalem, Governor in and over the State of Western Australia and its dependencies in the Commonwealth of Australia.

File No. 5735/50, V.5.

WHEREAS by the Transfer of Land Act, 1893, the Governor is empowered by Proclamation in the Government Gazette to revest in Her Majesty as of Her former estate all or any lands, whereof Her Majesty may become the registered proprietor, Her Majesty may become the registered proprietor, and whereas Her Majesty is now the registered proprietor of the lands described in the Schedule hereto: Now therefore, I, the Governor with the advice and consent of the Executive Council, do by this my Proclamation revest in Her Majesty, Her Heirs and Successors, the land described in the Schedule hereto as of Her former estate.

Given under my hand the Public Seal of the said State, at Perth, this 20th day of February, 1980.

By His Excellency's Command,

D. J. WORDSWORTH. Minister for Lands.

GOD SAVE THE QUEEN !!!

Schedule,

File No.; Description of Land; Certificate of Title Volume; Folio.

400/78—Sussex Locations 297, 345, 1148, 1198 and portion of Location 202; 1220; 334.

400/78-Sussex Location 47; 1220; 333.

2193/35—Southern Cross Lot 764; 1252; 71.

528/80—Portion of Canning Location 31 being Lot 18 on Plan 9644; 90; 131A.

226/63-Portion of Cockburn Sound Location 16 being Lot 1 on Diagram 53555; 1491; 1. 3444/93, V4-Mundijong Lot 193; 65; 189A.

Transfer of Land Act, 1893. PROCLAMATION

WESTERN AUSTRALIA,
To Wit:
WALLACE KYLE,
Governor.
[L.S.]

By His Excellency Air Chief Marshal Sir Wallace
Kyle, Knight Grand Cross of the Most Honourable
Order of the Bath, Knight Commander of the
Royal Victorian Order, Commander of the Most
Excellent Order of the British Empire, Companion
of the Distinguished Service Order, Distinguished
Flying Cross, Knight of Grace of the Most
Venerable Order of the Hospital of St. John of
Jerusalem, Governor in and over the State of
Western Australia and its dependencies in the
Commonwealth of Australia.

File No. 5735/50, V.6.

WHEREAS by the Transfer of Land Act, 1893, the Governor is empowered by Proclamation in the Government Gazette to revest in Her Majesty as of Her former estate all or any lands, whereof Her Majesty may become the registered proprietor, and whereas Her Majesty is now the registered proprietor of the lands described in the Schedules hereto: Now therefore, I the Governor with the advice and consent of the Executive Council, do by this my Proclamation revest in Her Majesty, Her Heirs and Successors, the land described in the Schedules hereto as of Her former estate. WHEREAS by the Transfer of Land Act, 1893, the former estate.

Given under my hand and the Public Seal of the said State, at Perth, this 20th day of February, 1980.

By His Excellency's Command, D. J. WORDSWORTH, Minister for Lands.

GOD SAVE THE QUEEN!!!

Schedule 1.

File No.; Description; Certificate of Title Volume; Folio.

602/78—Portion of Plantagenet Location 5719 being Lot 1 on Diagram 56821; 1548; 744.

3360/79-Port Hedland Lot 3597; 1508; 338.

380/98-Esperance Town Lot 208; 1088; 911.

380/98—Esperance Lot 236; 260; 115.

380/98—Esperance Town Lot 235; 1102; 334.

380/98—Esperance Lot 234; 1143; 761.

380/98-Esperance Lot 257; 1127; 794.

380/98-Esperance Town Lot 206; 1214; 620.

380/98-Portion of Esperance Town Lot 207; 1242 871.

308/98—Portion of Esperance Town Lot 207; 1247; 574.

380/98—Esperance Town Lots 230 to 233 inclusive; 1132; 615.

380/98-Esperance Lot 229; 1117; 534.

380/98—Portion of Esperance Town Lot 228; 1203; 904.

380/98—Portion of Esperance Town Lot 228; 1116; 159.

380/98—Esperance Town Lot 239; 802; 80.

380/98—Esperance Lot 238; 1190; 004.

380/98-Esperance Lot 237; 1121; 100.

3655/78-Wittenoom Lot 191; 626; 137A.

2064/76—Portion of Swan Location 9238; 1545; 60. 270/44-Walpole Lot 28; 1549; 196.

Schedule 2.

File No.; Description of Land.

1968/79—Portion of Sussex Location 5 being Lot 46 on Plan 12893 and being part of the land comprised in Certificate of Title Volume 1540, Folio 301.

647/980-Portion of Cockburn Sound Location 356 being Lot 455 on Plan 12919 and being part of the land comprised in Certificate of Title 1542, Folio 301.

1557/79—Portion of Cockburn Sound Location 549 being Lot 102 on Plan 12741 and being part of the land comprised in Certificate of Title Volume 1529, Folio 269.

- 1557/79—Portion of Cockburn Sound Location 549 being Lot 103 on Plan 12741 and being part of the land comprised in Certificate of Title Volume 1529, Folio 269.
- 4385/69—Portion of Sussex Location 580 being Lot 98 on Diagram 56803 and being part of the land comprised in Certificate of Title Volume 1538, Folio 102.
- 1986/79-Portion of Sussex Location 65 being Lot 50 on Pian 12895 and being part of the land comprised in Certificate of Title Volume 1051 Folio 185.
- 505/980—Portion of Swan Locations M and M1 being Lot 119 on Diagram 58300 and being part of the land comprised in Certificate of Title 1521, Folio 401.
- 3256/78—Portion of Swan Locations 461, 464, 471, 859, 844 and 3184 being Lot 29 on Plan 12641 and being the balance of the land in Certificate of Title Volume 1335 Folio
- 1828/79—Portion of Boyanup Agricultural Area Lot 254 being Lot 91 on Plan 12879 and being part of the land comprised in Certificate of Title Volume 1541, Folio
- 2098/79—Portion of Boyanup Agricultural Area Lot 156 being Lot 123 on Plan 12900 and being part of land comprised in Certificate of Title Volume 1518, Folio 199.
- 1821/79—Portion of Swan Location 1623 being the land bordered blue and marked "Drain Reserve" on Diagram 57067 and being the balance of the land in Certificate of Title Volume 1466, Folio 523.
- 1509/79—Portion of Canning Location 14a being Lot 74 on Diagram 56873 and being the balance of the land comprised in Certificate of Title Volume 1430, Folio
- 1826/79—Portion of Canning Location 16 being Lot 297 on Plan 12876 and being part of the land comprised in the Certificate of Title Volume 1546, Folio 358.
- 2845/79—Portion of Victoria Location 2022 being Lot 24 on Plan 12723 and being the balance of the land comprised in Certificate of Title Volume 1542, Folio
- 3509/78—Portion of Murray Location 926 being Lot 203 on Diagram 55681 and being part of the land comprised in Certificate of Title Volume 1468, Folio 575.
- 2761/79—Portion of Cockburn Sound Location 16 being Lot 81 on Plan 13012 and being part of the land comprised in Certificate of Title Volume 1547, Folio 205.
- 2672/73-Portion of Plantagenet Location 50 being Lot 59 on Diagram 56632 and being the balance of the land comprised in Certificate of Title 1329, Folio 58.
- 2155/79—Portion of Swan Location 1477 being Lot 70 on Diagram 57350 and being part of the land comprised in Certificate of Title Volume 1417, Folio 353.
- 1822/79—Portion of Swan Location 16 being Lot 24 on Diagram 57012 and being part of the land comprised in Certificate of Title Volume 1247, Folio 842.
- 2245/79—Portion of Canning Location 314 being the land bordered blue and marked "Drain Reserve" on Diagram 57375 and being the balance of the land comprised in Certificate of Title 1542, Folio 376.
- 1224/79-Portion of Swan Location 1370 being the land bordered blue and marked "Drain Reserve" on Plan 12947 and being part of the land comprised in Certificate of Title Volume 1547, Folio 001.
- 2305/79—Portion of Swan Location E1 being Lot 332 on Plan 12931 and being part of the land comprised in Certificate of Title Volume 1540, Folio 834.

Land Act, 1933-1977.

PROCLAMATION

WESTERN AUSTRALIA, \By His Excellency Air Chief Marshal Sir Wallace
To Wit:
WALLACE KYLE,
Governor.
[L.S.]

Governor.
L.S.]

Style, Knight Grand Cross of the Most Honourable
Order of the Bath, Knight Commander of the
Royal Victorian Order, Commander of the Most
Excellent Order of the British Empire, Companion
of the Distinguished Service Order, Distinguished
Flying Cross, Knight of Grace of the Most
Venerable Order of the Hospital of St. John of
Jerusalem, Governor in and over the State of
Western Australia and its dependencies in the
Commonwealth of Australia.

File No. 194/34.

WHEREAS by section 31 of the Land Act, 1933-1977, the Governor may by Proclamation and subject to such conditions as may be expressed therein, lect to such conditions as may be expressed therein, classify as of Class A any lands of the Crown reserved to Her Majesty for any of the purpose specified in the said section; and whereas it is deemed expedient that addition to Class "A" Reserve 22673 for the purpose of "National Park" as described hereunder, should be classified as of Class A: Now, therefore, I, the Governor with the advice of Executive Council do by this my Proclamation classify as of Class A the this my Proclamation classify as of Class A the land described hereunder.

Given under my hand and the Public Seal of Western Australia, at Perth this 20th day of February, 1980.

By His Excellency's Command, D. J. WORDSWORTH.

Minister for Lands. GOD SAVE THE QUEEN !!!

Schedule.

Sussex Location 4694 (formerly Sussex Locations 47, 297, 345, 1148, 1198 and portion of Location 202) as surveyed and shown on Original Plan 14725 containing an area of 380.029 5 hectares. (Plan 440A/40 A.1.)

Land Act, 1933-1977.

PROCLAMATION

WESTERN AUSTRALIA, By His Excellency Air Chief Marshal Sir Wallace
To Wit:
WALLACE KYLE,
Governor.
IL.S.J

Green of the Bath, Knight Commander of the
Royal Victorian Order, Commander of the Most
Excellent Order of the British Empire, Companion
of the Distinguished Service Order, Distinguished
Flying Cross, Knight of Grace of the Most
Venerable Order of the Hospital of St. John of
Jerusalem, Governor in and over the State of
Western Australia and its dependencies in the
Commonwealth of Australia.

File No. 3136/54.

WHEREAS by section 31 of the Land Act, 1933-WHEREAS by section 31 of the Land Act, 1933-1977, the Governor may by Proclamation and subject to such conditions as may be expressed therein, classify as of Class A any lands of the Crown reserved to Her Majesty for any of the purposes specified in the said section; and whereas it is deemed expedient that addition to Class "A" Reserve 24047 for the purpose of "National Park" as described hereunder, should be classified as of Class A: Now, therefore, I, the Governor with the advice of Executive Council do by this my Proclamation classify as of Class A the land described hereunder. classify as of Class A the land described hereunder.

Given under my hand and the Public Seal of Western Australia, at Perth this 20th day of February, 1980.

By His Excellency's Command, D. J. WORDSWORTH, Minister for Lands.

GOD SAVE THE QUEEN !!!

Schedule.

Neridup Location 472 containing an area of about 920 hectares. (Plans 400/80 and 425/80.)

Land Act, 1933-1977.

PROCLAMATION

WESTERN AUSTRALIA, By His Excellency Air Chief Marshal Sir Wallace
To Wit:
WALLACE KYLE,
Governor.
EL.S.J

By His Excellency Air Chief Marshal Sir Wallace
Kyle, Knight Grand Cross of the Most Honourable
Order of the Bath, Knight Commander of the
Royal Victorian Order, Commander of the Most
Excellent Order of the British Empire, Companion
of the Distinguished Service Order, Distinguished
Flying Cross, Knight of Grace of the Most
Venerable Order of the Hospital of St. John of
Jerusalem, Governor in and over the State of
Western Australia and its dependencies in the
Commonwealth of Australia.

File No. 963/10, V.3.

WHEREAS by section 31 of the Land Act, 1933-1977, the Governor may by Proclamation and subject to such conditions as may be expressed therein, classify as of Class A any lands of the Crown reserved to Her Majesty for any of the purposes specified in the said section; and whereas it is deemed expedient that the addition to Class "A" Reserve No. 30281 for the purpose of "Recreation" as described hereunder, should be classified as of Class A: Now, therefore, I, the Governor with the advice of Executive Council do by this my Proclamation classify as of Class A the land described hereunder.

Given under my hand and the Public Seal of Western Australia, at Perth this 20th day of February, 1980.

By His Excellency's Command, D. J. WORDSWORTH, Minister for Lands.

GOD SAVE THE QUEEN !!!

Schedule.

Plantagenet Location 7455 as shown on Lands and Surveys Reserve Diagram 348 containing an area of 11.4574 hectares. (Plan Cranbrook Townsite (Rockwell Road).)

Land Act, 1933-1977.

PROCLAMATION

WESTERN AUSTRALIA,
To Wit:
WALLACE KYLE,
Governor.
[L.S.]

WESTERN AUSTRALIA,
To Wit:
WALLACE KYLE,
Governor.

WESTERN AUSTRALIA,
To Wit:
WALLACE KYLE,
Governor.

Western Australia and its dependencies in the Commonwealth of Australia.

File No. 72/60.

WHEREAS by section 31 of the Land Act, 1933-1977, the Governor may by Proclamation and subject to such conditions as may be expressed therein, ject to such conditions as may be expressed therein, classify as of Class A any lands of the Crown reserved to Her Majesty for any of the purposes specified in the said section; and whereas it is deemed expedient that Reserve No. 36526 for the purpose of "Conservation of Flora and Fauna" as described hereunder, should be classified as of Class A: Now, therefore, I, the Governor with the advice of Executive Council do by this my Proclamation classify as of Class A the land described hereunder.

Given under my hand and the Public Seal of Western Australia, at Perth this 20th day of February, 1980.

By His Excellency's Command,

D. J. WORDSWORTH, Minister for Lands.

GOD SAVE THE QUEEN !!!

Schedule,

All that portion of land being Leake Location 313 as shown bordered in red on Lands and Surveys Reserve Plan No. 288 containing an area of 1 015.930 1 hectares. (Plans 19/300 (at Lake Cronin).)

Main Roads Act, 1930-1979.

Declaration of Control of Access.

PROCLAMATION

WESTERN AUSTRALIA,
To Wit:
WALLACE KYLE,
Governor.
[L.S.]

Kyle, Knight Grand Cross of the Most Honourable
Order of the Bath, Knight Commander of the
Royal Victorian Order, Commander of the Most
Excellent Order of the British Empire, Companion
of the Distinguished Service Order, Distinguished
Flying Cross, Knight of Grace of the Most
Venerable Order of the Hospital of St. John of
Jerusalem, Governor in and over the State of
Western Australia and its dependencies in the
Commonwealth of Australia.

M.R.D. 90/7-1.

WHEREAS by section 28A of the Main Roads Act, 1930-1979, it is provided that the Governor may, on the recommendation of the Commissioner, by proclamation declare that any section or part of a road should have control of access and the places only at which it may be entered on or departed from; and whereas the Commissioner has recommended that the road sections delineated on M.R.D. plan 7925-3 shall be subject to control of access.

Therefore, I, the Governor, acting with the advice and consent of the Executive Council, in exercise of the powers conferred by section 28A of the Main Roads Act, 1930-1979, and pursuant to the said recommendations do hereby declare that the road sections delineated on the M.R.D. plan 7925-3 shall be subject to control of access, and the places only at which it may be entered or departed from shall be as shown on the plan.

Given under my hand and the Public Seal of the said State, at Perth, this 19th day of December, 1979.

By His Excellency's Command,

E. C. RUSHTON, Minister for Transport.

GOD SAVE THE QUEEN !!!

Western Australian Post-Secondary Education Commission Act Amendment Act, 1979.

PROCLAMATION

WESTERN AUSTRALIA,
To Wit:
WALLACE KYLE,
Governor.
[L.S.]

Kyle, Knight Grand Cross of the Most Honourable
Order of the Bath, Knight Commander of the
Excellent Order, Commander of the Bots
Excellent Order of the British Empire, Companion
of the Distinguished Service Order, Distinguished
Flying Cross, Knight of Grace of the Most
Venerable Order of the Hospital of St. John of
Jerusalem, Governor in and over the State of
Western Australia and its dependencies in the

WHEREAS it is enacted by subsection (2) of section 2 of the Western Australian Post-Secondary Education Commission Act Amendment Act, 1979 that subsection (1) of section 4 and section 5 of that Act shall come into operation on a day to be fixed by proclamation: Now, therefore, I, the Governor, acting with the advice and consent of the Executive Council, hereby fix the day on which this proclamation is published in the Government Guzette as the day on which subsection (1) of sec-Gazette as the day on which subsection (1) of section 4 and section 5 of the Western Australian Post-Secondary Education Commission Act Amendment Act, 1979 shall come into operation.

Given under my hand and the Public Seal of the said State, at Perth, this 20th day of February, 1980.

By His Excellency's Command,

P. V. JONES, Minister for Education.

GOD SAVE THE QUEEN !!!

AT a meeting of the Executive Council held in the Executive Council Chambers, at Perth, this 20th day of February, 1980, the following Orders in Council were authorised to be issued:—

Land Act, 1933-1977.

ORDER IN COUNCIL.

WHEREAS by section 33 of the Land Act, 1933-1977, it is made lawful for the Governor to direct that any Reserve shall vest in and be held by any person or persons to be named in the Order, in trust for any of the purposes set forth in section 29 of the said Act, or for the like or other public purposes to be specified in such Order and with power of leasing; and whereas it is deemed expedient as follows:—

File No. 963/10, V3.—That Reserve No. 12724 should vest in and be held by the Shire of Cranbrook in trust for the purpose of "Authorised Landing Area".

File No. 3068/68.—That Reserve No. 30652 should vest in and be held by the Shire of Exmouth in trust for the purpose of "Stables".

(The previous Order in Council dated 4th November, 1970 is hereby superseded.)

File No. 1758/70.—That Reserve No. 28285 should vest in and be held by the Shire of Wyndham-East Kimberley in trust for the purpose of "Child Care and Womens Shelter Site".

File No. 2950/62.—That Reserve No. 27094 should vest in and be held by the Minister for Works in trust for the purpose of "Use and Requirements of the Government".

(The previous Order in Council dated 11th May, 1977 is hereby superseded.)

Now, therefore, His Excellency the Governor, by and with the advice and consent of the Executive Council, does hereby direct that the beforementioned Reserve shall vest in and be held by the abovementioned bodies in trust for the purposes aforesaid, with power to the said bodies subject to the approval in writing of the Minister for Lands to each and every lease or assignment of lease being first obtained, to lease the whole or any portion thereof for any term not exceeding 21 years from the date of the lease, subject nevertheless to the powers reserved to me by section 37 of the said Act; provided that no such lease or assignment of lease shall be valid or operative until the approval of the Minister for Lands, or an officer authorised in that behalf by the Minister, has been endorsed on the Lease Instrument, or Deed of Assignment, as the case may be.

R. D. DAVIES, Clerk of the Council.

Land Act, 1933-1977. ORDER IN COUNCIL.

File No. 500/67.

WHEREAS by section 33 of the Land Act, 1933-1977, it is made lawful for the Governor to direct that any Reserve shall vest in and be held by any person or persons to be named in the Order, in trust for any of the purposes set forth in section 29 of the said Act, or for the like or other public purposes to be specified in such Order and with power of leasing; and whereas it is deemed expedient that Reserve No. 29925 should vest in and be held by the Shire of Esperance in trust for the purpose of "Caravan Park".

Now, therefore, His Excellency the Governor, by and with the advice and consent of the Executive Council, does hereby direct that the beforementioned Reserve shall vest in and be held by the Shire of Esperance in trust for "Caravan Park" with power to the said Shire of Esperance subject to the approval in writing of the Minister for Lands to each and every lease or assignment of lease being first obtained, to lease the whole or any portion thereof for any term not exceeding fifty (50) years from the date of the lease, subject nevertheless to the powers reserved to me by section 37 of the said Act; provided that no such lease or assignment of lease shall be valid or operative until

the approval of the Minister for Lands, or an officer authorised in that behalf by the Minister, has been endorsed on the Lease Instrument, or Deed of Assignment, as the case may be.

(The previous Order in Council dated 13th August, 1969 is hereby superseded.)

R. D. DAVIES, Clerk of the Council.

Land Act, 1933-1977. ORDER IN COUNCIL.

File No. 3688/78,

WHEREAS by section 33 of the Land Act, 1933-1977, it is made lawful for the Governor to direct that any land reserved pursuant to the provisions of the Act shall be leased for the purpose for which the land is reserved as aforesaid, by instrument of lease in accordance with the form in the Fourth Schedule of the Act, to any person (as defined in the said section); and whereas it is deemed expedient that Reserve No. 36537 (Perth Lot 925) should be leased for a term of twenty-five years to The Superannuation Board to be held in trust for the purpose of "Public Buildings Site".

Now, therefore, His Excellency the Governor by and with the advice and consent of the Executive Council does hereby direct that the abovementioned Reserve shall be leased for a term of twenty-five years to The Superannuation Board to be held in trust for the purpose aforesaid, subject to the condition that the land shall not be leased or mortgaged in whole or in part without the consent of the Governor.

R. D. DAVIES, Clerk of the Council.

Land Act, 1933-1977. ORDERS IN COUNCIL.

WHEREAS by section 33 of the Land Act, 1933-1977, it is made lawful for the Governor to direct that any Reserve shall vest in and be held by any person or persons to be named in the order in trust for the like or other public purposes to be specified in such order; and whereas it is deemed expedient as follows:—

File No. 799/18.—That Reserve No. 4070 should vest in and be held by the Western Australian Wildlife Authority in trust for the purpose of "Conservation of Flora and Fauna".

File No. 3202/93.—That Reserve No. 7615 should vest in and be held by the Western Australian Wildlife Authority in trust for the purpose of "Conservation of Flora and Fauna".

File No. 4345/14.—That Reserve No. 7718 should vest in and be held by the Honourable Raymond Laurence Young, M.L.A., Minister of Public Health for the time being and his successors in office in trust for the purpose of "Hospital, Community Health Centre and Health Purposes".

File No. 2262/90, V3.—That Reserve No. 8109 should vest in and be held by the Shire of Murray as Trustees of the Pinjarra Public Cemetery in trust for the purpose of "Cemetery".

File No. 1484/47.—That Reserve No. 22839 should vest in and be held by the Shire of Boyup Brook in trust for the purpose of "Depot Site".

File No. 5371/06, V5.—That portion of Class "A" Reserve No. 23251 (shown bordered green on Lands and Surveys Miscellaneous Plan 1082) should vest in and be held by the City of Perth in trust for the purpose of "Recreation".

File No. 3811/58.—That Class "A" Reserve No. 25386 should vest in and be held by the Western Australian Wildlife Authority in trust for the purpose of "Conservation of Indigenous Flora".

File No. 4154/69,—That Reserve No. 30997 should vest in and be held by the City of Cockburn in trust for the purpose of "Public Recreation".

File No. 3658/77.—That Reserve No. 35448 should vest in and be held by the City of Gosnells in trust for the purpose of "Public Recreation".

File No. 1206/61.—That Reserve No. 36203 should vest in and be held by the Western Australian Wildlife Authority in trust for the purpose of "Conservation of Flora and Fauna".

File No. 502/79.—That Reserve No. 36380 should vest in and be held by the Metropolitan Water Supply, Sewerage and Drainage Board in trust for the purpose of "Sewage Pumping Station Site".

File No. 3509/78.—That Reserve No. 36453 should vest in and be held by the Shire of Mandurah in trust for the purpose of "Public Recreation".

File No. 3360/79.—That Reserve No. 36485 should vest in and be held by the Minister for Works in trust for the purpose of "Staff Housing (Public Works Department)".

File No. 2907/78.—That Reserve No. 36487 should vest in and be held by the Commissioner of Main Roads in trust for the purpose of "Gravel".

File No. 2726/77.—That Reserve No. 36488 should vest in and be held by the Minister of Water Supply, Sewerage and Drainage in trust for the purpose of "Water Supply".

File No. 2064/76.—That Reserve No. 36497 should vest in and be held by the Shire of Wanneroo in trust for the purpose of "Public Recreation".

File No. 3179/79.—That Reserve No. 36498 should vest in and be held by the Town of Narrogin in trust for the purpose of "Parkland".

File No. 1242/78.—That Reserve No. 36499 should vest in and be held by the Minister of Water Supply Sewerage and Drainage in trust for the purpose of "Sewage Pumping Station".

File No. 2843/79.—That Reserve No. 36500 should vest in and be held by the Shire of Mt. Marshall in trust for the purpose of "Water Supply".

File No. 1857/79.—That Reserve No. 36506 should vest in and be held by The Commonwealth of Australia in trust for the purpose of "Radio and Television Station Site".

Television Station Site", File No. 1557/79,—That Reserve No. 36507 should vest in and be held by The State Energy Commission of Western Australia in trust for the purpose of "Government Requirements—(State Energy Commission)".

File No. 2814/78.—That Reserve No. 36509 should vest in and be held by The Commonwealth of Australia in trust for the purpose of "Microwave Translator Site".

File No. 2814/78.—That Reserve No. 36510 should vest in and be held by The Commonwealth of Australia in trust for the purpose of "Microwave Translator Site".

File No. 654/51.—That Reserve No. 36512 should vest in and be held by the Shire of Mundaring in trust for the purpose of "Parkland".

File No. 270/44.—That Reserve No. 36516 should vest in and be held by the Shire of Manjimup in trust for the purpose of "Hallsite".

File No. 1861/79.—That Reserve No. 36518 should vest in and be held by The State Energy Commission of Western Australia in trust for the purpose of "Transformer Site".

File No. 1528/79.—That Reserve No. 36519 should vest in and be held by the Western Australian Wildlife Authority in trust for the purpose of "Conservation of Flora and Fauna".

File No. 1493/79.—That Reserve No. 36522 should vest in and be held by the Shire of Morawa in trust for the purpose of "Recreation".
File No. 602/78.—That Reserve No. 36524 should

File No. 602/78.—That Reserve No. 36524 should vest in and be held by the Minister of Water Supply, Sewerage and Drainage in trust for the purpose of "Pumping Station and Tank Site".

File No. 980/79.—That Reserve No. 36525 should vest in and be held by the Minister of Water Supply Sewerage and Drainage in trust for the purpose of "Sewage Pumping Station Site".

File No. 72/60—That Reserve No. 36526 should vest in and be held by the Western Australian Wildlife Authority in trust for the purpose of "Conservation of Flora and Fauna".

File No. 1107/57.—That Reserve No. 36528 should vest in and be held by The Commonwealth of Australia in trust for the purpose of "Distance Measuring Equipment Site".

Now, therefore, His Excellency the Governor, by and with the advice and consent of the Executive Council, does hereby direct that the beforementioned Reserves shall vest in and be held by the beforementioned bodies in trust for the purposes aforesaid, subject nevertheless to the powers reserved to him by section 37 of the said Act.

R. D. DAVIES, Clerk of the Council.

Forests Act, 1918-1976. ORDER IN COUNCIL.

F.D. 278/77; L. & S. 3638/78.

WHEREAS by the Forests Act, 1918-1976 it is provided that a dedication under the said Act of Crown Land as a State Forest may be revoked in whole or in part in the following manner—

- (a) The Governor shall cause to be laid on the Table of each House of Parliament a proposal for such revocation;
- (b) after such proposal has been laid before Parliament the Governor, on a resolution being passed by both Houses that such proposal be carried out, shall by Order in Council revoke such dedication.

And whereas His Excellency the Governor did cause to be laid on the Table of each House of Parliament, his proposal dated the 28th day of September, 1978, for the revocation in part of the dedication of Crown Lands as State Forest; and whereas after such proposal had been laid before Parliament a resolution was passed by both Houses that such proposal should be carried out: Now, therefore, His Excellency the Governor with the advice and consent of the Executive Council doth hereby revoke in part the dedication of Crown Land as State Forest No. 27 described in the Schedule hereto

R. D. DAVIES, Clerk of the Council.

Schedule.

State Forest No. 27, Wellington Location 5285 on L. & S. Plan Donnybrook S.W. 1:25 000.

Public Works Act, 1902-1974.

Ledge Point—Navigation Aids—Lead Beacons.

ORDER IN COUNCIL.

P.W. 1538/79.

IN pursuance of the powers conferred in section 11 of the Public Works Act, 1902-1974, His Excellency the Governor, acting by and with the advice and consent of the Executive Council hereby authorises the Minister for Works to undertake, construct or provide the Public Work of Ledge Point—Navigation Aids—Lead Beacons on the land bordered green on Plan P.W.D., W.A. 52199-1-1 which may be inspected at the office of the Minister for Works, Dumas House, 2 Havelock Street, West Perth.

R. D. DAVIES, Clerk of the Council.

Country Areas Water Supply Act, 1947-1979. Extension of Brunswick Junction Regional Country Water Area.

ORDER IN COUNCIL.

P.W.W.S. 148/38.

WHEREAS it is enacted by section 8 of the Country Areas Water Supply Act, 1947-1979, that the Governor may by Order in Council alter or extend a Country Water Area: Now therefore His Excellency the Governor by and with the advice and consent of the Executive Council does hereby extend the boundaries of the Brunswick Junction

Regional Country Water Area as presently constituted so as to include in that Water Area the portion of the State defined in the Schedule herewith.

R. D. DAVIES, Clerk of the Council.

Schedule.

Extension to Brunswick Junction Regional Country Water Area.

All that portion of land bounded by lines starting from the northwestern corner of Lot 7 of Wellington Location 1 as shown on Land Titles Office Diagram 29577, a point on a present southern boundary of Brunswick Junction Regional Country Water Area and extending southerly and easterly along boundaries of that lot to a northwestern side of South Western Highway; thence southwesterly along that side to the prolongation westerly of the southern side of Reading Street; thence easterly along that prolongation to a line parallel to and 100.58 metres from the southeastern side of Heppingstone Road, a point on a present western boundary of Brunswick Junction Regional Country Water Area and thence generally northerly and southwesterly along boundaries of that water area to the starting point, delineated and bordered green on Plan P.W.D., W.A. 52174-1-1.

Metropolitan Water Supply, Sewerage, and Drainage Act, 1909-1979.

Metropolitan Water Supply.

ORDER IN COUNCIL.

M.W.B. 605322/79.

WHEREAS by the Metropolitan Water Supply, Sewerage, and Drainage Act, 1909-1979, it is provided that, subject to the provisions of the Act, the Metropolitan Water Supply, Sewerage and Drainage Board shall, with the approval of the Governor, have power to construct, provide and extend Water Works, Sewerage Works and Metropolitan Main Drainage Works; and whereas the preliminary requirements of the said Act have been complied with and the plan in respect of the works hereinafter mentioned has been submitted to and approved by the Governor in Council: Now therefore His Excellency the Governor by and with the advice and consent of the Executive Council, does hereby empower the Metropolitan Water Supply, Sewerage and Drainage Board to undertake the construction of the following works under the said Act, namely:—

City of Melville.

Melville Reservoir Roof.

The construction of a framed and sheeted, concrete and aluminium roof over the existing concrete reservoir structure, including relevant roof drainage works.

The reservoir is situated on a Metropolitan Water Board reserve, bordered by Lots 983 and 996 French Road, Gimber Road and Kitchener Road, Melville, as shown on plan M.W.B. 16786.

This Order in Council shall take effect from the 29th day of February, 1980.

R. D. DAVIES, Clerk of the Council.

Metropolitan Water Supply, Sewerage, and Drainage Act, 1909-1979.

Metropolitan Water Supply.

ORDER IN COUNCIL.

M.W.B. 819082/79.

WHEREAS by the Metropolitan Water Supply, Sewerage, and Drainage Act, 1909-1979, it is provided that, subject to the provisions of the Act, the Metropolitan Water Supply, Sewerage and Drainage Board shall, with the approval of the Governor, have power to construct, provide and extend Water Works, Sewerage Works and Metropolitan Main Drainage Works; and whereas the

preliminary requirements of the said Act have been complied with and the plan in respect of the works hereinafter mentioned has been submitted to and approved by the Governor in Council: Now therefore His Excellency the Governor by and with the advice and consent of the Executive Council, does hereby empower the Metropolitan Water Supply, Sewerage and Drainage Board to undertake the construction of the following works under the said Act, namely:—

City of Stirling.

400 mm and 500 mm Distribution Mains—Osborne. Roberts Street and Frobisher Street—Edward Street to Hector Street.

- (a) The construction of a four hundred millimetre nominal diameter water main below ground and approximately four hundred metres in length complete with valve pits and all necessary apparatus commencing at the junction of Hector Street and Frobisher Street and thence proceeding in a general southerly direction along Frobisher Street to Roberts Street and terminating thereat.
- (b) The construction of a five hundred millimetre nominal diameter water main below ground and approximately five hundred and sixty-five metres in length complete with valve pits and all necessary apparatus commencing at the terminating point in (a) above and thence proceeding in a general easterly direction along Roberts Street for a distance of one hundred and sixty-five metres and terminating thereat. Construction recommences in Roberts Street at a point three hundred and twenty metres east of the terminating point in (a) above and thence proceeding in a general easterly direction along Roberts Street to the junction of Roberts Street and Edward Street and terminating thereat, as shown on plan M.W.B. 16392.

This Order in Council shall take effect from the 29th day of February, 1980.

R. D. DAVIES, Clerk of the Council.

Metropolitan Water Supply, Sewerage, and Drainage Act, 1909-1979.

Metropolitan Water Supply.

ORDER IN COUNCIL.

M.W.B. 825838/79.

WHEREAS by the Metropolitan Water Supply, Sewerage, and Drainage Act, 1909-1979, it is provided that, subject to the provisions of the Act, the Metropolitan Water Supply, Sewerage and Drainage Board shall, with the approval of the Governor, have power to construct, provide and extend Water Works, Sewerage Works and Metropolitan Main Drainage Works; and whereas the preliminary requirements of the said Act have been complied with and the plan in respect of the works hereinafter mentioned has been submitted to and approved by the Governor in Council: Now therefore His Excellency the Governor by and with the advice and consent of the Executive Council, does hereby empower the Metropolitan Water Supply, Sewerage and Drainage Board to undertake the construction of the following works under the said Act, namely:—

Town of Armadale.

300 mm Feeder Main in Eighth Avenue, Armadale West.

The construction of a three hundred millimetre diameter water main, approximately eight hundred and thirty metres in length, complete with valves and all necessary apparatus.

Commencing at the intersection of Seventh Road and Eighth Avenue, and proceeding thence in a southwesterly direction along Eighth Avenue to the junction of Eighth Road and Eighth Avenue and terminating thereat, as shown on plan M.W.B. 16640.

This Order in Council shall take effect from the 29th day of February, 1980.

R. D. DAVIES, Clerk of the Council. Metropolitan Water Supply, Sewerage, and Drainage Act, 1909-1979.

Metropolitan Water Supply.
ORDER IN COUNCIL.

M.W.B. 815033/79.

WHEREAS by the Metropolitan Water Supply, Sewerage, and Drainage Act, 1909-1979, it is provided that, subject to the provisions of the Act, the Metropolitan Water Supply, Sewerage and Drainage Board shall, with the approval of the Governor, have power to construct, provide and extend Water Works, Sewerage Works and Metropolitan Main Drainage Works; and whereas the preliminary requirements of the said Act have been complied with and the plan in respect of the works hereinafter mentioned has been submitted to and approved by the Governor in Council: Now therefore His Excellency the Governor by and with the advice and consent of the Executive Council, does hereby empower the Metropolitan Water Supply, Sewerage and Drainage Board to undertake the construction of the following works under the said Act, namely:—

Shire of Swan.

Pressure Reducing Valve Installation—Talbot Road, Hazelmere.

The construction of a pressure reducing valve installation and ancillary mains, complete with valves and all other necessary apparatus to be located within Lot 201 and Lot 10 Talbot Road, Hazelmere, as shown on plan M.W.B. 16562.

This Order in Council shall take effect from the 29th day of February, 1980.

R. D. DAVIES, Clerk of the Council.

Local Government Act, 1960-1979.
Shire of Tammin.
Common Seal.
ORDER IN COUNCIL.

L.G.: TN-1-3.

WHEREAS it is provided in subsection (3) (b) of section 9 of the Local Government Act, 1960-1979, that from time to time the Governor may approve an alteration of the common seal of a municipality; and whereas the Council of the Shire of Tammin has requested approval of an alteration of its Common Seal: Now, therefore, His Excellency the Governor, acting by and with the advice and consent of the Executive Council, under the power conferred by the said Act, doth hereby approve of an alteration of the Common Seal of the Municipality of the Shire of Tammin to that depicted in the Schedule hereto.

R. D. DAVIES, Clerk of the Council.

Schedule.



Local Government Act, 1960-1979. ORDERS IN COUNCIL.

WHEREAS by section 288 of the Local Government Act, 1960-1979, it shall be lawful for the Governor, on request by a Council of a Municipal District, by Order published in the Government Gazette to declare any lands reserved or acquired for use by the public or used by the public as a street, way, public place, bridge or thoroughfare, under the care, control, and management of the Council, or lands comprised in a private street, constructed and maintained to the satisfaction of the Council, or lands comprised in a private street of which the public has had uninterrupted use for a period of not less than ten years, as a public street and if the Council thinks fit, that the Governor shall declare the width of carriageway and footpaths of the public street; and whereas the Councils mentioned in the schedule hereto have requested that certain lands named and described in the said schedule, which have been reserved for streets within the said Councils, be declared public streets: Now, therefore, His Excellency the Governor, by and with the advice and consent of the Executive Council, doth hereby declare the said lands to be public streets and such land shall, from the date of this Order, be absolutely dedicated to the public as streets within the meaning of any law now or hereafter in force.

R. D. DAVIES, Clerk of the Council.

Schedule.

Town of Geraldton.

L. & S. Corres. 1062/79 (R.6123).

Road No. 16367. (i) A strip of land 5.03 metres wide commencing at the northeastern side of a surveyed road (Burges Street) at the southwestern corner of Geraldton Lot 480 and extending as surveyed northeastward along the southeastern boundary of that lot and lots 481, 482, 483, 484, 485 and 1022 to terminate at the southeastern corner of the last mentioned lot.

(ii) (Extension). A strip of land 4 metres wide leaving the northeastern terminus of the present road at the northeastern corner of Lot 1023 and extending as delineated and coloured dark brown on Lands and Surveys Diagram 83168.

(Public Plan Geraldton 2000 Sheet 14.14.)

Shire of Peppermint Grove.

L. & S. Corres. 1078/61 (R. 6103).

Road No. 16362 (Hurstford Close). A strip of land varying in width, commencing at the northwestern side of a surveyed way at the easternmost southeastern corner of Lot 1 of Swan Location 84 (Land Titles Office Diagram 12537) and extending as surveyed and shown coloured brown and marked Right of Way and R.O.W. on Land Titles Office Plan 3783 and Diagrams 47405, 44123, 44124, 37724, 38574, 47796, 48657, 39913, 40185 and 39628 to terminate at a line in prolongation southward of the western boundary of Lot 35 of Location 84 (Plan 3783). (Public Plan Perth 2000, 8.19 and 8.20.)

Explosives and Dangerous Goods Act, 1961-1978.

ORDER IN COUNCIL.

WHEREAS by Order in Council made under section 14 of the Explosives and Dangerous Goods Act, 1961-1974, notice of which was published in the Government Gazette on the 14th July, 1978, and which was varied from time to time thereafter by Orders so made notices of which were so published the Governor inter alia classified and declared to be authorised explosives for the purposes of that Act the explosives specified in the schedule to that Order; Now therefore, His Ex-

cellency the Governor acting with the advice and consent of the Executive Council and under section 14 of the Explosives and Dangerous Goods Act, 1961-1978 hereby further varies the Order in Council, notice of which was published in the Government Gazette on the 14th July, 1978, as so varied, by inserting in the schedule thereto under the heading "CLASSIFICATION 1.1B." and in the appropriate alphabetical sequence the following items—

(0029) Nonel Primadets (Z)

(0029) Nonel Primadet Connectors (Z)

(0030) Du Pont Acudet Mark V Detonators (Z)

R. D. DAVIES, Clerk of the Council.

AUDIT ACT, 1904. (Section 33.)

The Treasury, Perth, 22nd February, 1980.

IT is hereby published for general information that the following persons have been appointed as Certifying Officers:—

- M. Mildern, for the Western Australian Government Railways, from 18/2/80.
- M. W. Lowry, for the State Government Insurance Office, from 4/2/80.
- J. I. Whettingsteel, for the Department of Agriculture, from 10/1/80.
- R. A. Champion, for the State Government Insurance Office, from 14/1/80 until 1/2/80, and 4/2/80 until 21/2/80.
- S. G. Carr, for the State Government Insurance Office, from 4/2/80 until 21/3/80.
- B. O'Sullivan, for the Department of Agriculture, from 4/3/80 until 31/3/80.
- M. D. McCutcheon, for the Police Department, from 29/1/80 until 1/2/80.
- G. Jacques, for the Department of Tourism, from 7/2/80 until 8/2/80.

and the appointment of the following Certifying Officer has been cancelled:—

H. C. Mellor, for the State Government Insurance Office from 4/2/80.

> L. E. McCARREY, Under Treasurer.

VALUATION OF LAND ACT, 1978.

PURSUANT to section 21 of the Valuation of Land Act, 1978, the making of the following GENERAL VALUATION is advised.

VALUATION DISTRICT—MANJIMUP SHIRE COUNCIL RURAL WARDS, BALBARRUP TOWNSITE.

DATE OF COMPLETION—2nd FEBRUARY, 1980. DATE OF COMING INTO FORCE—1st JULY, 1980.

Authorities required to adopt:-

Shire of Manjimup, Commissioner of State Taxation, as appropriate.

Valuations available for perusal at Shire Office, Manjimup and Valuer Generals Office, Perth, 7th March, 1980 to 18th April, 1980 during office hours.

Objections must be addressed to the Valuer General but for convenience may be lodged with the Valuer General or the Shire of Manjimup, by 18th April, 1980.

Objections must be IN WRITING and:-

- (a) Describe the relevant land so as to identify it.
- (b) Identify the Valuation objected to: and
- (c) Set out FULLY AND IN DETAIL the grounds of the Objection

7th March, 1980.

S. R. WHITFIELD, Valuer General.

Western Australia.

FINANCE BROKERS CONTROL ACT, 1975. (Sections 24 and 27.)

Application for Finance Brokers Licence by Individual.

To: The Registrar, Finance Brokers Supervisory Board.

I, MURRAY WILLIAM GILLETT, of 11 Bancol Crescent, Oyster Harbour, Albany 6330 hereby apply for a Finance Brokers Licence under the Finance Brokers Control Act, 1975. My address for service of notices in respect of this application is 287 York Street, Albany 6330.

Dated this 8th day of January, 1980.

Signed M. W. GILLETT,

Appointment of Hearing.

I hereby appoint the 5th March, 1980, at 9.00 o'clock in the forenoon as the time for hearing the foregoing application at the Office of the Finance Brokers Supervisory Board, 184 St. George's Terrace, Perth.

C. A. FITZGERALD, Registrar, Finance Brokers Supervisory Board.

Objection to the granting of this licence shall be in the approved form and may be served on the applicant and the Registrar at any time prior to seven days before the date appointed for the hearing.

Crown Law Department, Perth, 29th February, 1980.

IT is hereby notified for public information that His Excellency the Governor in Executive Council has:—

Approved of the following appointments to the Commission of the Peace for the State of Western Australia:

Gregory James Black, of 65 Warren Road, Nannup and 67 Warren Road, Nannup.

Shirley Florence Humble, of 28 Kearney Street, Nannup and Warren Road, Nannup.

Raymond Thomas Jennings, of 18 Sholl Avenue, North Beach and Bennett Jennings & Associates, Pty. Ltd., 11 North Beach Road, North Beach.

Edward Alexander Pyle, of South Stirling, via Mt. Barker.

Jean Ethel Schlueter of "Gurleen", Tambellup. Marie Therese Scobie, of House 58, Post Office, Koolan Island and Medical Centre, Dampier Mining, Koolan Island.

Rhonda May Weir, of "Blythswood", Golf Links Road, Ongerup.

R. M. CHRISTIE, Under Secretary for Law.

SUPREME COURT ACT, 1935.

Appointment of Commissioners for Affidavits.

Supreme Court Office, Perth, 25th February, 1980.

HIS Honour the Chief Justice has been pleased to appoint the following persons to be commissioners for affidavits:—

amdavits:—
Brown, Peter Inigo, Brisbane, Qld.
Lawrence, Robert Brian, Rossmoyne, W.A.
Dixon, Haydn Wesley, Subiaco, W.A.
Savage, Trevor Leslie, Invercargill, N.Z.
Kahler, Jean, Collie, W.A.
Griffin, Peter John, Bunbury, W.A.
Nicholls, Paul Allen, Albany, W.A.
White, Kerry, Cottesloe, W.A.
Syminton, John George, Cottesloe, W.A.

Ley, John Robert Broderick, Nedlands, W.A. Cochrane, John David, Daglish, W.A. Vincent, Philip James, Kelmscott, W.A. Kilpatrick, James, Wellington, N.Z. D'Alessandro, Joseph Paul, Dianella, W.A. Mangley John Caralla Claracatt W.A. Mengler, John Gerald, Claremont, W.A. Butler, John Wesley, Stirling, W.A. Spencer-Laitt, Graham St. John, Claremont, W.A.

Birman, Jeremy Robert, Subiaco, W.A. Ride, James David Lindsay, Perth, W.A. Jan, Martin Tshin Fong, Lynwood, W.A.

> D. H. MORRIS. Registrar.

Chief Secretary's Office, Perth, 22nd February, 1980.

THE Hon. Chief Secretary has approved the appointment of the following persons as Commissioners for Declarations under the Declarations and Attestations Act, 1913-1972.

Turley, Patrick Joseph; Collie. Keir, William James; Collie.

> D. A. COATES, Acting Secretary.

Chief Secretary's Office, Perth February 18th, 1980.

THE Hon. Chief Secretary has approved the appointment of the following persons as Commissioners for Declarations under the Declarations and Attestations Act, 1913-1972:—

Attestations Act, 1913-1972:—
Gardner, Ernest Brian; Applecross.
Stewart, Kenneth Ross; Nedlands.
Biggins, Peter Robert; Northam.
Bold, Peter William; Glen Forrest.
Gillespie, Michael; Albany.
Leong, Joseph Chiu Chiong; Narrogin.
Lloyd-Parry, Ruby Rosita Lucy, Emu Point.
MacKenzie, Robert Howden; Albany.
Meyers, William Ernest; Viveash.
Patterson, Albert Elliot; Woodanilling.
Pavlenko, Paul Joseph; Carine.
Pin, Rudi Edmondo; Joondanna.
Pawell. Richard Kenneth: Inglewood. Pawell, Richard Kenneth; Inglewood, Rahaley, Barry Thomas Joseph; Albany, Toomer, Phillip; Dianella. Wheatley, Peter; Albany.
Windsor, Marian; East Cannington.
Jones, Peter Francis; Glendalough.
Riseborough, Trevor Phillip; St. James. Swain, Gary Leon; Albany. Zechner, Helmut; Port Hedland. Drew, Raymond Edward; Kelmscott. Woodward, Robert John; Jerramungup.

D. A. COATES. Acting Secretary.

Chief Secretary's Office, Perth, 22nd February, 1980.

THE Hon. Chief Secretary has approved the appointment of the following persons as Commissioners for Declarations under the Declarations and Attestations Act, 1913-1972:-

Bianchi, Gretano Attilio; Balga. Davey, John Ivan; Parkwood.
Gianotti, Erminda Lili; Tuart Hill.
Martin, William John; Mt. Hawthorn.
Millar, Norman James; Hamilton Hill. Milar, Norman James; Hamilton Hill.
O'Keefe, Jennifer Anne; Maylands.
Phillips, John Michael: Albany.
Plummer, Angus Grant; Nedlands.
Wall, Frederick James; Thornlie.
Wise, Terry James; Langford.
Atkinson, Peter Geoffrey; Safety Bay.
Butt, Herbert Gwynne; Armadale.
Poberts, Paddy: Hillarys Roberts, Paddy; Hillarys. Woodward, Alfred Edward; Gidgegannup. Haines, Audrey May; Albany.

D. A. COATES Acting Secretary. Department of Corrections, Perth, 20th February, 1980.

D.O.C. 79/023301.

D.O.C. 79/023301.

HIS Excellency the Governor in Executive Council has approved the appointment of Mr. Ian Clarence Hill, Acting Assistant Director, Department of Corrections to be Acting Director, Department of Corrections, from 4.30 p.m. on Wednesday, 20th February, 1980 until 8.30 a.m. on Friday, 7th March, 1980, during the absence on duty of Mr. William John Kidston, in accordance with section 12 of the Prisons Act, 1903-1979.

IAN C. HILL, Acting Director.

INDECENT PUBLICATIONS AND ARTICLES ACT, 1902-1974.

I, DESMOND HENRY O'NEIL, Deputy Premier and Chief Secretary, being the Minister administering the Indecent Publications and Articles Act, 1902-1974, upon consideration of a report of the State Advisory Committee on Publications that the publications specified in the Schedule below are, for the purposes of paragraph (a) of subsection (1) of section 9 of that Act, undesirable reading for persons under the age of eighteen years and should be classified as restricted publications, and acting in exercise of the powers conferred by subsection (1) of section 10 of that Act do hereby determine that the publications specified in the schedule below shall be classified as restricted publications for the purposes of that Act.

Dated this 22nd day of February, 1980. D. H. O'NEIL,

Deputy Premier, Chief Secretary.

Schedule.

Name of Publication; Publisher.

Buds, Vol. 1, No. 3; American Art Enterprises Inc., 12011 Sherman Road, North Hollywood, C.A. 91605.

New Carnival, The, Vol. 1, No. 1; Top Sellers Ltd., Warner House, 135 Wardour Street, London, WIV 4QA,

Girl Illustrated, No. 58, Vol. 7; Plant News Ltd., 38 North Audley Street, London W.1.

Legs Boobs Lingerie, Vol. 5, No. 3; American Art Enterprises Inc., 12011 Sherman Road, North Hollywood, C.A. 91605.

Leg Show, Vol. 5, No. 2; American Art Enterprises Inc., 12011 Sherman Road, North Hollywood C.A. 91605.

Seekers, December 21, 1978; Aggo Pty. Ltd., G.P.O. Box 5196, Sydney N.S.W. 2001.

Skirt, The New Way Out; Top Sellers Ltd., 135-141 Wardour Street, London W.1.

Liaisons; K.G. Imports (Dept. D.B.), 130 Godwin Road, Forest Gate, London E.7.

Skirts Up, Vol. 3, No. 3; American Art Enterprises Inc., 12011 Sherman Road, North Hollywood, C.A. 91605.

Sweets, Vol. 1, No. 3; American Art Enterprises Inc., 12011 Sherman Road, North Hollywood, C.A.

HEALTH ACT, 1911-1978.

Department of Health and Medical Services Perth, 20th February, 1980.

P.H.D. 1042/59.

THE appointment of Leonard Charles Gordon as a Health Surveyor for the Shire of Kalamunda as from 28th January, 1980, is approved.

The cancellation of the appointment of Graham Johnson as a Health Surveyor for the Shire of Kalamunda as from 28th January, 1980 is hereby notified.

> J. C. McNULTY, Commissioner of Public Health and Medical Services.

HEALTH ACT, 1911-1979.

Department of Health and Medical Services, Perth, 22nd February, 1980.

P.H.D. 895/76/4; Ex. Co. 0585.

HIS Excellency the Governor in Council has approved, pursuant to section 119 of the Health Act, 1911-1979, of the use of Lot 2 Alexander Drive, Yirrigan, by the City of Stirling as a balefill site for the disposal of community wastes.

J. C. McNULTY, Commissioner of Public Health and Medical Services.

HEALTH ACT, 1911-1979.

Department of Health and Medical Services, Perth, 25th February, 1980.

P.H.D. 933/75/2; Ex. Co. 0580.

HIS Excellency the Governor in Council has:

(1) Appointed pursuant to section 11 of the Health Act, 1911-1979, the persons named in the Schedule hereunder as Public Health Officials:—

Schedule.

Mr. R. Amery	Mr. B. Mulvey
Sr. J. Fergusson	Sr. A. Pedlow
Sr. M. Garton	Sr. S. Scott
Mr. D. Gilchrist	Sr. J. Vincent
Sr. J. Johnson	Sr. M. Walsh
Sr. G. McColl	Sr. D. Watkin
Sr. U. McKinley	Sr. M. Watt

(2) Cancelled the appointments of the persons named in the Schedule hereunder as Public Health Officials under section 11 of the Health Act 1911-1979:—

Schedule.

Sr. M. Andrews	Asst. B. Lynch
Asst. M. Barnes	Sr. V. Morgan
Asst. I. Bidu	Sr. V. O'Brien
Asst. K. Bui	Sr. K. Palgraman
Sr. G. Byrne	Sr. A. Pennick
Sr. R. Chase	Sr. J. Pericles
Asst. M. Colburg	Sr. D. Pitson
Asst. N. Councillor	Sr. P. Potts
Sr. N. De Schot	Sr. L. Preston
Mr. A. Finlay	Sr. P. Ramsay
Sr. C. Graham	Sr. B. Robert
Sr. F. Green	Sr. M. Ross
·	
Sr. M. Hewitt	Sr. R. Telford
Asst. V. Hughes	Sr. P. Thornber
Sr. E. Jones	Asst. M. Wallam
Sr. M. Kendall	Sr. J. Watkins
Sr. C. Lockwood	Sr. A. Wilson

J. C. McNULTY, Commissioner of Public Health and Medical Services.

HEALTH ACT, 1911-1979.

Department of Health and Medical Services, Perth, 25th February, 1980.

P.H.D. 933/75/20; Ex. Co. 0579.

HIS Excellency the Governor in Council has:

(1) Appointed, pursuant to section 11 of the Health Act. 1911-1979, the persons named in the Schedule hereunder as Public Health Officials:—

Schedule.

Sr. M. Baker	Sr. J. Murray
Sr. G. Box	Sr. V. Pollock
Sr. D. Corner	Sr. S. Reid
Sr. L. Grant	Sr. A. Seddon
Sr. E. Howe	Sr. J. Swift
Sr. J. Jennings	Sr. J. Syme

(2) Cancelled the appointments of the persons named in the Schedule hereunder as Public Health Officials under section 11 of the Health Act, 1911-1979:—

Schedule.

zenegaie.	
Sr. P. A. Binks	Sr. M. Morrissey
Sr. J. Goedheer	Sr. N. Riley
Sr. W. James	Sr. R. Telford
Sr. S. E. T. Kelly	Sr. L. Travis
Sr. E. Ledger	Sr. J. Wauchope
J. C.	McNULTY,

Commissioner of Public Health and Medical Services.

DENTISTS ACT, 1939-1972.

(Dental Board of Western Australia.)

Department of Health and Medical Services, Perth, 25th February, 1980.

P.H.D. 87/71; Ex. Co. 0583.

HIS Excellency the Governor in Council has appointed, pursuant to section 5 of the Dentists Act, 1939-1972, the persons listed in the following Schedule to be members of the Dental Board of Western Australia for a term of three (3) years expiring on 31st December, 1982.

J. C. McNULTY, Commissioner of Public Health and Medical Services.

Schedule.

- (1) Mr. E. A. Adler, Mr. R. C. Owen, Mr. L. A. Trotter, Mr. L. A. Waldon—Nominated by the Dentists
- (2) Mr. J. L. Prichard, Prof. K. J. C. Sutherland— Nominated by the Governor.
- (3) Dr. L. A. Stubber—Nominated by the Australian Medical Association.
- (4) Prof. E. J. Edwards—Nominated by the Law Society of Western Australia.

OPTOMETRISTS ACT, 1940-1965.

(Optometrists Registration Board.)

Department of Health and Medical Services, Perth, 22nd February, 1980.

P.H.D. 78/71; Ex. Co. 0584.

HIS Excellency the Governor in Council has appointed, pursuant to section 5 of the Optometrists Act, 1940-1965, the persons listed in the following Schedule to be members of the Optometrists Registration Board for a term of three years expiring on 30th November, 1982.

J. C. McNULTY, Commissioner of Public Health and Medical Services.

Schedule.

- Mr. A. G. Oates (Chairman), Mr. S. R. Buckeridge, Mr. J. R. Hogan—Nominated by the Hon. Minister for Health.
- Mr. M. A. Walsh—Nominated by the Australian Medical Association (W.A. Branch).
- Mr. L. K. Owens, Mr. S. Raiter, Mr. H. S. G. Gollop—Nominated by the Optometrists,

OPTOMETRISTS ACT, 1940-1978.

IT is hereby notified for general information that the undermentioned persons were registered under the above Act as at 15th January, 1980, and were holders of Licences to practise Optometry which are current to 31st December, 1980.

Abernethy, Clive Neville, c/o Manning & Abernethy, 9 Point Street, Fremantle.

Abrahams, Harry Chaim Herschel, 25 Chapman Road, Geraldton.

Adams, Brian Roger, 2223 Albany Highway, Gosnells.

Adams, Kevin John, c/o Dannell & Gollop, 16 Plaza Arcade, Perth.

Anderson, Stephen John, c/o Dannell & Gollop, 16 Plaza Arcade, Perth.

Aspinall, Raymond Francis, 36 Peel Place, Albany. Barton, Joanna Anna, 2 Spencer Street, Bunbury. Barton, Walter Arthur Francis, 2 Spencer Street, Bunbury.

Beilin, Jacob, Unit 5, Riverview Gardens, 14 Dean Street, Claremont.

Bowes, Stephen, 9 Point Street, Fremantle.

Buckeridge, Richard Leonard, 256 Murray Street, Perth.

Buckeridge, Stanley Richard, c/o Mr. B. The Optician, 256 Murray Street, Perth.
Burke, Alan, c/o A. & K. Knapp, Wanamba Arcade,

Perth.

Carey, Gerald Thomas, c/o Dannell & Gollop, 16 Plaza Arcade, Perth.

c/o Melville Optical

Chesterfield-Evans, Nigel, c/o Melville Optical Clinic, 392 Canning Highway, Melville.
Clark, John Ernest, c/o Laubman & Pank (W.A.)
Pty. Ltd., 28A Stirling Street, Bunbury.
Cooper, Geoffrey Noel, c/o Mr. B. The Optician,
256 Murray Street, Perth.

Crerie, Gary Guy William, c/o Mr. B. The Optician, 256 Murray Street, Perth.
Curtis, Martin, Wade Court, Girrawheen.
Cutt, Alan Leonard, Shop 3, Maylands Park Shopping Centre, Cnr. Ninth Avenue and Guildford

Road, Maylands.

De Caux, Douglas Prideaux, c/o Sainken & Sainken, F 20-21 Gallery Level, Wesley Centre, 93

William Street, Perth.

De Souza, Cedric Peter, c/o Melville Optical Clinic, 392 Canning Highway, Bicton.

Du Bois, Wayne Daniel, 4 National Mutual Arcade,

96 St. George's Terrace, Perth.

Edwards, Michael Denis, c/o Laubman & Pank, 77 Barrack Street, Perth.

Elliott, John Charles, 10-12 Piccadilly Arcade, Perth.

Elliott, Laurence Owen, 12 Piccadilly Arcade, Perth. Fist, Graham William, c/o Associated Opticians Coy., 318 Murray Street, Perth.

Gollop, Herbert Samuel George, c/o Dannell & Gollop, 16 Plaza Arcade, Perth.

Hackett. Kevin Frank, 5/15 Ogilvie Road, Canning Bridge.

Hannah, Arthur David, c/o Associated Opticians Coy., 318 Murray Street, Perth.

Hogan, John Robertson, Shop G37, Zimpels Arcade,

Hay Street, Perth. Humphry, Nicholas Saunders, 8 Ventnor Avenue, West Perth.

Jolly, Richard Andrew Edmond, 79 Mandurah Terrace, Mandurah.

Jones, Stephen John Tavinor, c/o O.P.S.M. Spectacle Makers Pty. Ltd., 40 Ord Street, West Perth.

Perth.

Kalnenas, Mark Andrew, c/o Elliott & Elliott Pty.
Ltd., 10 Napoleon Street, Cottesloe.

Kane, Frederick, 156 Rokeby Road, Subiaco.

Kannis, Theodore John, c/o W.A. Opticians Associates, Law Chambers, 577 Hay Street, Perth.

Kirkwood, John Graeme, c/o Manning & Abernethy, 9 Point Street, Fremantle.

Knapp, Digby Karl, c/o A. & K. Knapp, G13

Wanamba Arcade, The Mall, Perth.

Leslie, Stephen, c/o John Hogan & Associates,
G37 Zimpels Arcade. Perth.

Lobb, Vivian John, 13 The Avenue, Midland.

Louden, Murray David, Highgate Court, 124 High
Street, Fremantle.

Lourie, Julie, Shop 29, Belmont Forum, Belmont
Avenue, Cloverdale.

Manning, Russell Wycliffe, Shop 25, Grove Plaza

Manning, Russell Wycillie, Shop 25, Grove Plaza Shopping Centre, Cottesloe.

Moore, Ronald Dudley, Opticians, Boans Shopping Centre, Collier Road, Morley.

Moyle, Rosalyn Anne, 64 McDonald Street, Como. McArdle, Peter John, 842 Albany Highway, East Victoria Park Victoria Park.

McGrane, Bernard Joseph, c/o W.A. Opticians Associates, Law Chambers, 577 Hay Street, Perth.

Nelson, Charles Milbank, 4 National Mutual Arcade, 96 St. George's Terrace, Perth. Newman, Errol, 6/41 Hurlingham Road, South

Perth.

Ng, Lew King, 9 Merino Crescent, Singapore 3, Republic of Singapore.

Ogden, Ernest Albert Frank, 38 Joseph Street, Maylands.

Owens, Lloyd Kenneth, c/o Manning & Abernethy, 9 Point Street, Fremantle.

Palassis, Theo Anthony, c/o W.A. Opticians Associates, Law Chambers, 577 Hay Street, Perth. Pedersen, Kjeld Tingleff, 38 Ardross Street, Apple-

Pidgeon, Walter Howard, Shop 21A, Floreat Forum, Howtree Place, Floreat Park. Quinn, Douglas Jeffrey, 1 Mirrabooka Square Shop-21A. Floreat

ping Centre, Yirrigan Drive, Turana.
Raiter, Solomon, c/o Sainken & Sainken,
Gallery Level, Wesley Centre, 93 V
Street, Perth. 20-21 William

Richardson, Larraine Cecilia, c/o Yeates & Associates, 5/15 Ogilvie Road, Canning Bridge.
Robb, Peter Hall, 29 Curtin Avenue, Cottesloe

South via Mosman Park. Roberts, Gregg John, 15/469 Canning Highway,

Melville.

Robertson, Ian Gerard, c/o Elliott & Elliott Pty. Ltd., 12 Piccadilly Arcade, Perth. Row, David Douglas, 2223 Albany Highway, Gos-

nells.

Ryan, Daryl Jonathan, 75 The Strand, Bayswater. Sainken, Benjamin, Andys Arcade, 800 Hay Street, Perth.

Sayers, Arthur William, 104 Birkdale Street, Floreat Park.

Shackleton, Geoffrey Gordon, 1A Taylor Street, Katanning.

Shilbury, John Ludwig, 134 Oxford Street, Leederville.

Siggs, Frank Lankester, Unit 260 Moline House,

Jeanes Road, Karrinyup.
Sim, Ian Gordon, c/o W.A. Opticians Associates,
Law Chambers, 577 Hay Street, Perth.
Smyth, Gavin Anthony Michael, 179 Jull Street,

Armadale

Solly, Leopold Henry Albert, c/o Laubman & Pank (W.A.) Pty. Ltd., 77 Barrack Street, Perth.

Somerville, Geoffrey John, c/o W.A. Opticians Associates, Law Chambers, 577 Hay Street,

Perth.
Steer, Geoffrey Colvin, 51 Aberdeen Street, Albany.
Swan, Marion Beth, 65 Mabel Street, North Perth.
Thornton, Penelope Rae, First Floor, St. Quentin
Close, Off St. Quentin Avenue, Claremont.
Tidman, Anna Elizabeth, c/o Laubman & Pank
(W.A.) Pty. Ltd., 77 Barrack Street, Perth.
Tidman, Harold Charles, c/o Laubman & Pank
(W.A.) Pty. Ltd., 77 Barrack Street, Perth.
Ure, William Henderson, c/o Sainken & Sainken,
20-21 Gallery Level, Wesley Centre, 93 William
Street. Perth.

Street, Perth.

Williams, Freda Madeline, 3 Victory Place, Lesmurdie.

Williams, Gwynfor, Shop 17B Cloisters Square, 200

St. George's Terrace, Perth.
Willis, Ronald Frederick, 175 Scarborough Beach

Road, Mt. Hawthorn.

Wilmot, Frederick Richard Hiatt, c/o Laubman & Pank (W.A.) Pty. Ltd., 77 Barrack Street, Perth.

Wilson, Cyril William, 350 Huntriss Road, Doubleview.

Woodward, Paul, c/o Dannell & Gollop, 16 Plaza Arcade, Perth. Worfold, Lloyd George, 316 Stanley Terrace,

Taringa, Brisbane. D. M. WALSH.

Registrar Optometrists Registration Board,

HOSPITALS ACT, 1927-1976.

Department of Health and Medical Services, Perth. 7th February, 1980.

DN 1.9.

HIS Excellency the Governor in Executive Council has been pleased to appoint under the provisions of the Hospitals Act, 1927-1976, Mr. A. Rees as a member of the Numbala Nunga Derby Nursing Home and Hospital Board of Management for the period ending 31st July, 1980, vice Rev. R. P. Robins, resigned.

H. H. McGRATH,
Acting/Deputy Director Hospital
and Allied Services.

ROAD TRAFFIC ACT, 1974.

I, DESMOND HENRY O'NEIL, being the Minister for the Crown for the time being administering the Road Traffic Act, 1974, acting pursuant to the powers conferred by section 83 (1) of that Act, hereby approve the Suspension of Regulations made under such Act on the carriageways mentioned hereunder, within the Town of Bunbury and nominated for the purposes of motor cycle racing by

the Bunbury Motor Cycle Club on Sunday, 2nd March, 1980, between the hours of 9.30 a.m. and 5.00 p.m.

Proffit Street. Craigie Street. Hoskins Street. Wilson Road.

Dated at Perth this 26th day of February, 1980. D. H. O'NEIL,

Minister for Police and Traffic.

ROAD TRAFFIC ACT, 1974-1979.

Notice.

HIS Excellency the Governor, acting pursuant to section 8 of the Road Traffic Act, 1974-1979 has been pleased to appoint to the Road Traffic Authority:—

- (a) Arthur George Justins of Jaloran Road, Wagin to be a member of the Authority for the unexpired part of the term of office of William Colin Kennedy Pearse, C.B.E. that is until and including the 10th May, 1981; and
- (b) Charles Wilson Tuckey of Carnarvon to be the deputy of Arthur George Justins.

B. H. LARSEN, Chief Executive Officer, Road Traffic Authority.

TAXI-CARS (CO-ORDINATION AND CONTROL) ACT, 1963-1978.

Transport Commission, Nedlands, 26th February, 1980.

ACTING pursuant to the powers conferred by the Taxi-Cars (Co-ordination and Control) Act, 1963-1978, the Taxi Control Board has made the determination set out in the schedule hereunder.

D. G. DYSON, Chairman of the Board.

ACTING pursuant to the powers conferred by the Taxi-Cars (Co-ordination and Control) Act, 1963-1978, I have approved the determination set out in the schedule hereunder.

E. C. RUSHTON, Minister for Transport.

Schedule.

DETERMINATION.

Rates and charges.

1. Subject to the other clauses in this determination, the rates and charges respectively set forth in clauses 6, 9 and 10 of this determination are the amounts to be charged for the services respectively mentioned therein and no greater or lesser charge shall be made.

Additional

2. Where it is agreed between the owner or his agent and the hirer that payment of the amount due from them in respect of a journey or special hiring shall be paid at a time later than the completion of the journey or special hiring, an additional charge of five per centum of the amount due by the hirer shall be made.

Taxi-meter units.

3. A taxi-meter fitted to a meter taxi-car shall be so adjusted as to register the flagfall and the minimum charge when the taximeter is set in operation and to register the amount charged for distance to be travelled and the detention charge, in progressive units of 5 cents.

No detention charge in certain cases.

4. A charge shall not be made for the detention of a taxi-car arising from any accident involving the taxi-car or from the mechanical failure of, or any deficiency or insufficiency, in respect of, the taxi-car or from the failure of the taxi-car operator to tender correct change.

Hirers 5. The hirer of a taxi-car shall pay any tolls and parking fees to pay incurred during a hiring, at the hirer's request. parking fees.

6. TAXI-CARS, OTHER THAN PRIVATE TAXI-CARS.

			φ
Flag fall—including first 160 metres		****	0.60
Distance Rate—for each 160 metres or part thereof thereafter	ı*		0.05
Minimum Charge			0.60
Detention Charge—for each 25 seconds (or part thereof)			0.05

Schedule-continued.

Surcharge— Between the hours of 6.00 p.m. and 6.00 a.m. Mondays to Fridays	\$
Between the hours of 1.00 p.m. Saturday and 6.00 a.m. Monday	0.30
At any time on a public holiday	0.30 0.30
No surcharge shall be payable in relation to a multiple hiring. Special Hirings:	
Weddings: Funerals: 28 dollars for the first two (2) hours or part thereof, plus 2.00 dollars per quarter hour Thereof, plus 2.00 dollars quarter hour or part the	per
or part thereof thereafter. thereafter. Plus:	
Booking Fee	lars avel l be
Luggage: For luggage carried in the boot of a taxi—20 cents.	Ç.,
No charge shall be made for 1 suitcase and a brief case carried in the tof a taxi. Baby carriage and wheelchairs are exempt from this charge.	ooot
Metropolitan Tours—applicable only to the Metropolitan Area as defined where a hirer visits a number of places of scenic interest.	
	\$ 0.00 2.50
Cleaning: Where soiled or befouled during hiring— Requiring more than 15 minutes and less than 30 minutes	
	3.00
Requiring more than 30 minutes cleaning time Flat Maxin cha	num
(1) A hiring completed in the part of the State to which the Act does not apply— Distance Rate:	\$
During hiring—for each kilometre or part thereof	0.20
Detention Charge:	0.20
Plus:	0.05
(2) A hiring continued in the part of the State to which the Act does not apply, but completed in part of the State to which the Act does apply—	2.00
Distance Rate: For whole journey—for each kilometre or part thereof Detention Charge:	0.20
	0.05
	2.00
Mundaring—East of the area bounded by Stoneville Road, Jarrah Road, Eagle Street, Railway Terrace, Great East- ern Highway to Darkan Street, South of the Highway to Mundaring Weir Road. Distance Rate:	
	0.20
or part thereof	0.20
Detention Charge: For each 25 seconds or part thereof	0.05

7. SPECIAL SURCHARGE.

In respect of each hiring commenced on Christmas Day, an additional charge of one dollar shall be payable by the hirer of a taxi-car other than a private taxi-car.

This surcharge includes the surcharge of 30c applicable at any time on a public holiday and shall not be payable in relation to a multiple hiring.

Schedule-continued.

8. MULTIPLE HIRINGS.

(1) Where a taxi-car other than a private taxi-car is hired at places and times as specified hereunder:-

Places

Times

From Taxi Stands situated at: Perth Airport East Perth Rail Terminal Murray Street, Perth (any taxi stand on the north side between William Street and Barrack

Belmont Park Race-Course Gloucester Park Trotting Ground Richmond Park Trotting Ground

Royal Agricultural Showground,

Street)

Ascot Race-Course

Claremont

At any time.
At any time.
(i) On Friday of each week between 2.00 p.m. and 6.00 p.m.

(ii) For the five shopping days immediately prior to any Christmas Day; at any time between 2.00 p.m. and 6.00 p.m. or if that day is a Saturday between 10.00 a.m. and 1.00 p.m.
On a day on which a race meeting

is held. On a day on which a trotting meet-

ing is held.
On a day on which the Royal Show is held.

the operator of a taxi-car may carry passengers at separate fares by way of multiple hiring provided:-

- (a) the original hirer has no objection to the operator of the taxi-car accepting in respect of that journey other passengers by way of separate hirings; and
- (b) the hirers are travelling to a destination that is-
 - (i) in the same locality; or
 - (ii) in the same direction; and
- (c) the total number of passengers in the taxi-car does not exceed the total number that the taxi is licensed to carry at any one time; and
- (d) the fare charged in respect of each hirer at his destination does not exceed seventy-five per centum (75%) of the amount of the fare then recorded on the taxi meter.
- (2) Nothing in this determination affects the right of a person to hire a taxi-car of the kind referred to and at the rates and charges described by clauses 6, 9 and 10 of this determination.

9. PRIVATE TAXI-CARS.

Distance Rate—for each one kilometre of For return journey by nearest practical	or part thereof 0.35 ble route (for each one kilo-
metre or part thereof)	0.35
Hourly Rate—for each quarter hour or	part thereof 3.00
Fare to be charged at distance	rate or hourly rate, whichever
is the greater.	
Minimum Charge	8.00
Special Hirings:	
Weddings:	Funerals:
40 dollars for the first two hours or part thereof, plus 3.00 dollars per quarter hour or part thereof thereafter plus 2.00 dollar Booking Fee.	20 dollars for the first hour or part thereof, plus 3.00 dollars per quarter hour or part thereof thereafter.

Where during the course of a wedding or funeral a private taxi-car is required to travel more than 16 kilometres, a charge of 35 cents per kilometre shall be paid for each additional kilometre or part thereof.

Surcharge:

(a) Where a hiring commences-

between the hours of 6.00 p.m. and 6.00 a.m. Mondays to Fridays inclusive, or

between the hours of 1.00 p.m. Saturday and 6.00 a.m. Monday inclusive, or

at any time on a public holiday, a surcharge amounting to ten per centum (10%) of the calculated fare, shall be made.

- (b) Where commission is payable to a Booking Agent an additional charge not exceeding ten per centum (10%) of the calculated fare due by the hirer, shall be made.
- (1) A hiring completed in the part of the State to which the Act does not apply:-

Distance Rate:	\$
During hiring—for each kilometre or part thereof	0.35
For return journey by nearest practicable route—for each	
kilometre or part thereof	0.35
Hourly Rate:	
For each quarter hour or part thereof	3.00
Fare to be charged at distance rate or hourly rate, whichever is the greater.	

Schedule-continued.

(2) A hiring continued in the part of the State to which the Act does not apply but completed in the part of the State to which the Act does apply:—

Distance Rate: 0.35 For whole journey—for each kilometre or part thereof

Hourly Rate:

For each quarter hour or part thereof Fare to be charged at distance rate or hourly rate, 3.00 whichever is the greater.

PRIVATE TAXI-CARS—(SPECIAL CLASS).

To apply to those vehicles licensed as LUXURY HIRE CARS:-

Hourly Rate: (Minimum Hiring of 3 hours) Daily Rate: 9.00 a.m. to 5.00 p.m. 30,00 240.00 Surcharge:

- (a) Where a hiring commences between the hours of 5.00 p.m. and 9.00 a.m. a surcharge amounting to 33% of the calculated fare shall be made.
- (b) (i) Where a hiring is completed in the part of the State to which the Act does not apply or is continued in the part of the State to which the Acts does not apply but is completed in the part of the State to which the Act does apply, a surcharge amounting to 30% of the calculated fare shall be made.
 - (ii) Where a hiring of this nature commences between the hours of 5.00 p.m. and 9.00 a.m. a surcharge amounting to 50% of the calculated fare shall apply.

STATE HOUSING ACT, 1946. Cancellation of Dedication.

Department of Lands and Surveys, Perth, 22nd February, 1980.

Corres. 847/44, V.4.

IT is hereby notified that His Excellency the Governor in Executive Council has been pleased to cancel under the provisions of the State Housing Act, 1946, the dedication of the lands described in the following Schedule:—

Schedule,

Location or Lot No.; Corres. No.

Cockburn Sound Location 1750; 3138/55.
Swan Location 5670; 5108/54.
Swan Location 6082; 3806/56.
Swan Location 6093; 3806/56.
Swan Location 6547; 1642/58.
Swan Location 7242; 2506/58 V1.

B. L. O'HALLORAN, Under Secretary for Lands.

Department of Lands and Surveys, Perth, 29th February, 1980.

IT is hereby notified for general information that the Land Board has determined that the following application for land shall be granted:-

Cowaramup Lots 1 to 5, to be leased as one unit for the purpose of "Market Gardening and Residence", to John Vanmaris of Curtis Street, Cowaramup, W.A.

B. L. O'HALLORAN, Under Secretary for Lands.

LAND ACT, 1933-1977. Land Release.

Department of Lands and Surveys, Perth, 29th February, 1980.

File No. 3887/65.

HIS Excellency the Governor in Executive Council has been pleased to approve under section 45A of the Land Act, 1933-1977, of Cervantes Lot 53 being made available for sale in fee simple at the purchase price of two thousand five hundred dollars (\$2500) and subject to the payment for improvements at valuation, in cash, should the successful applicant be other than the former lessee.

Applications must be lodged at the Department of Lands and Surveys, Perth.

(Plan Cervantes 2000 4.20 (Talavera Road).) B. L. O'HALLORAN, Under Secretary for Lands.

LAND ACT, 1933-1977.

Land Release.

Department of Lands and Surveys, Perth, 29th February, 1980.

File No. 5635/50.

HIS Excellency the Governor in Executive Council has been pleased to approve under section 45A of the Land Act, 1933-1977, of Coolgardie Lots 239 to 248 inclusive containing areas of 1 012 square metres per lot, being made available for sale in fee simple for "Residential Purposes" at the purchase price of three hundred dollars (\$300) per lot and subject to the following conditions:

(a) The purchaser shall erect on the lot purchased a residence to comply with Local Authority by-laws within four (4) years from the due date of the first instalment. If this condition has not been complied with in the time prescribed, the land may be absolutely forfeited together with all purchase money and fees that may have been paid. However, freehold title to the land may be applied for when a residence has been erected to "top plate height" stage, and is not less than 50 per cent completed to the stripfcetten of the Mints. completed to the satisfaction of the Minister for Lands.

On payment of the first instalment of purchase money a licence will be available upon which a mortgage can be registered. A Crown Grant (freehold) will not issue until the purchaser has complied with the building condition. A holder of a licence may apply to the Minister for Lands for permission to transfer a licence.

(b) A deposit of 10 per cent of the purchase price is payable on application and the balance of purchase money shall be paid within twenty-four months of the date of approval of application by eight (8) equal quarterly instalments on the first days of January, April, July and October in each year. The first instalment of purchase money shall become due and payable on the first day of the quarter next following the date of approval of application, the Crown Grant fee being payable with the last instalment of purchase money: Provided that amounts paid during the twelve months commencing on the first day of the quarter next following the date of approval of application shall be interest-free but all moneys outstanding after that period shall be subject to interest at a rate of 10 per cent per annum calculated at quarterly

rests on the balance outstanding at the end of the previous quarter. Such interest shall be due and payable with the prescribed instalment. Nothing shall prevent the balance of purchase money and fees being paid at an earlier date should the purchaser so desire but a Crown Grant shall not issue until the conditions under which the lots were made available for sale have been fulfilled.

A person in the employ of the State must apply through the Under Secretary for Lands for the Governor's permission to hold this land. Written approval of the Permanent Head concerned should accompany such application.

Applications, accompanied by a deposit of \$30 must be lodged at the Department of Lands and Surveys, Perth, on or before Wednesday, 12th March, 1980.

All applications lodged on or before the closing date will be treated as having been received on that date, and if there are more applications than one for any lot the application to be granted will be decided by the Land Board.

(Plan Coolgardie 8.12 (Sylvester Street).)

B. L. O'HALLORAN, Under Secretary for Lands.

LAND ACT, 1933-1977.

Land Release.

Department of Lands and Surveys, Perth, 29th February, 1980.

File No. 1185/37, V.2.

HIS Excellency the Governor in Executive Council has been pleased to approve under section 45A of the Land Act, 1933-1977, of Kirup Lots 79 and 95 containing an area of 7 368 square metres being made available for sale in fee simple for the purpose of "Damsite" at the total purchase price of five hundred dollars (\$500).

A person in the employ of the State must apply through the Under Secretary for Lands for the Governor's permission to hold this land. Written approval of the Permanent Head concerned should accompany such application.

Applications, accompanied by a deposit of \$50 must be lodged at the Department of Lands and Surveys, Perth, on or before Wednesday, 2nd April, 1980.

All applications lodged on or before the closing date will be treated as having been received on that date, and if there are more applications than one for the lots the application to be granted will be decided by the Land Board.

(Plan Kirup Townsite (Baxter Street).)

B. L. O'HALLORAN, Under Secretary for Lands.

LAND ACT, 1933-1977.

Land Release.

Department of Lands and Surveys, Perth, 29th February, 1980.

File No. 2158/73.

HIS Excellency the Governor in Executive Council has been pleased to approve under section 45A of the Land Act, 1933-1977, of Karratha Lot 1112 being made available for sale in fee simple at the purchase price of two thousand six hundred dollars (\$2,600) and subject to the payment for improvements at valuation, in cash, should the successful applicant be other than the former lessee.

Applications must be lodged at the Department of Lands and Surveys, Perth.

(Plan Lancelin 26,19.)

B. L. O'HALLORAN, Under Secretary for Lands. LAND ACT, 1933-1977.

Land Release.

Department of Lands and Surveys, Perth, 29th February, 1980.

File No. 171/66.

HIS Excellency the Governor in Executive Council has been pleased to approve under section 45A of the Land Act, 1933-1977 of Leeman Lot 133 being made available for sale in fee simple at the purchase price of one thousand seven hundred and fifty dollars (\$1750) and subject to the payment for improvements at valuation, in cash, should the successful applicant be other than the former lessee.

Applications must be lodged at the Department of Lands and Surveys, Perth.

(Plan Leeman Townsite (Bonham Street).) B. L. O'HALLORAN, Under Secretary for Lands.

LAND ACT, 1933-1977.

Land Release.

Department of Lands and Surveys, Perth, 29th February, 1980.

File No. 2222/77.

HIS Excellency the Governor in Executive Council has been pleased to approve under section 45A of the Land Act, 1933-1977, of Geraldton Lot 2730 being made available for sale in fee simple at the purchase price of nine thousand dollars (\$9 000) and subject to the payment for improvements at valuation, in cash, should the successful applicant be other than the former lessee.

Applications must be lodged at the Department of Lands and Surveys, Perth.

(Plan G20-4 (Corner Pass Street and Eaton Place).)

> B. L. O'HALLORAN, Under Secretary for Lands.

FORFEITURES.

THE following leases and licences together with all rights, title and interest therein have this day been forfeited to the Crown under the Land Act, 1933-1977 for the reasons stated.

Name; Lease or Licence; District; Reason;

Corres. No.; Plan.
Kelley, H.; 3116/6860; King Location 354; Noncompliance with conditions; 908/75; Pincombe Range N.W. 1:25000.

Pumphrey, I. W. and L.; 3116/5497; Williams Lot 25, 26 and 27; Non-payment of rent; 1624/73; Williams 33:27.

B. L. O'HALLORAN, Under Secretary for Lands.

LAND ACT, 1933-1977.

Department of Lands and Surveys, Perth, 29th February, 1980.

HIS Excellency the Governor in Executive Council has been pleased to set apart as Public Reserves the land described below for the purpose therein set forth.

Fie No. 1528/79.
AVON.—No. 36519 (Conservation of Flora and Fauna), Location Nos. 7019, 7612 and 26016 (58.467 1 hectares). (Reserve Diagram 341, Original Plan Brookton 1:50 000, (Davis Road).)

File No. 2843/79. BEACON.—No. 36500 (Water Supply), Lot No. 672 (11.985 1 hectares). (Reserve Diagram 349, Plan Beacon Townsite (Recreation Road).)

File No. 2098/79.
BOYANUP AGRICULTURAL AREA.—No. 36501 (Public Recreation), Lot No. 417 (2.520 8 hectares), (formerly portion of Boyanup Agricultural Area lot 156 being lot 123 on Plan 12900). (Plan Bunbury 1:10 000 1.5 (Hasties Road).)

File No. 1828/79.

BOYANUP AGRICULTURAL AREA.—No. 36502 (Public Recreation), Lot No. 416 (10.122 0 hectares) (formerly portion of Boyanup Agricultural Area lot 254 being lot 91 on Plan 12879). (Plan Bunbury 1:10000 1.5 (Brookview Avenue, Capel).)

File No. 2245/79.
CANNING.—No. 36483 (Drain), Location No. 3164 (683 square metres) (formerly portion of Canning Location 314 being the land bordered blue and marked "Drain Reserve" on Diagram 57375). (Plan Perth 2000 17.15 (Metcalfe Road).)

File No. 528/80.

CANNING.—No. 36491 (Primary School Site), Location No. 3166 (4.2087 hectares) (formerly portion of Canning Location 31 being Lots 18 on Plan 9644 and 162 on Diagram 40235.) (Plans Perth 2000 21.03; 22.03 (Acacia Drive, Armadale).)

File No. 1509/79.

File No. 1509/19.
CANNING.—No. 36493 (Public Recreation),
Location No. 3165 (589 square metres) (formerly
portion of Canning Location 14A being Lot 74
on Diagram 56873). (Plan Perth 2000 20.13 (near
Phillip Street, Maddington).)

File No. 1826/79.
CANNING.—No. 36494 (Public Recreation),
Location No. 3167 (490 square metres) (formerly
portion of Canning Location 16 being Lot 298
on Pian 12876). (Pian Perth 2000 20.11 (near Chamberlain Street, Huntingdale).)

CANNING.—No. 36504 (Drainage), Location No. 2715 (3 000 square metres). (Original Plan 13836, Plan Perth 2000/15.20 (Kent Street).)

File No. 654/51. CHIDLOW.—No. 36512 (Parkland), Lot No. 304 (1.927 3 hectares). (Plan Perth 2000 38.35 (Tear Street).)

File No. 2761/79.
COCKBURN SOUND.—No. 36481 (Public Recreation), Location No. 2610 (1.164 2 hectares) (fomerly portion of Cockburn Sound Location 16 being Lot 81 on Plan 13012). (Plan Murray 2000 08.40.)

File No. 1557/79. COCKBURN SOUND.—No. 36507 (Government Requirements—(State Energy Commission)), Location No. 2587 (18 square metres). (Diagram 83643, Plan Perth 2000/12.12 (Urbahns Crescent).)

File No. 1557/79.

File No. 1557/79.

COCKBURN SOUND.—No. 36508 (Public Recreation), Location Nos. 2605 and 2606 (2 742 square metres) (formerly portions of Cockburn Sound Location 549 and being Lots 102 and 103 on Plan 12741). (Diagram 83643, Plan Perth 2000/12.12 and 12.13 (Urbahns Crescent).)

File No. 647/980. COCKBURN COCKBURN SOUND.—No. 36511 (Public Recreation), Location No. 2609 (595 square metres) (formerly portion of Cockburn Sound Location 356 being Lot 455 on Plan 12919). (Plan Perth 2000 11.15 (Marcus Avenue).)

File No. 1861/79.

COCKBURN SOUND.—No. 36518 (Transformer Site), Location No. 2596 (22 square metres). (Diagram 83724, Plan Perth 2000/12.14 and 12.15 (Hatfield Way).)

File No. 226/63.
COCKBURN SOUND,—No. 36527 (Schoolsite),
Location No. 2612 (12.004 9 hectares) (formerly
portion of Cockburn Sound Location 16 being Loc on Diagram 53555). (Plan Mandurah 2000 7.39 (Boundary Road).)

File No. 1400/65.

DENHAM.—No. 36520 (Use and Requirements of the Shire of Shark Bay), Lot Nos. 152 and 194 (1995 square metres). (Plan Denham 2000 39.11 (Durlacher and Brockman Streets).)

File No. 1242/78. ESPERANCE.—No. 36499 (Sewage Pumping Station), Lot No. 784 (503 square metres). (Diagram 83201, Plan E 109-4 (Eyre Street).)

File No. 2949/76. FORREST.—No. Location No. 168 (Reserve Diagram FORREST.—No. 36523 (Mining Purposes), Location No. 168 (about 834.6875 hectares). (Reserve Diagram 352, Plan Port Hedland 1:250 000 (Great Northern Highway).)

File No. 1493/79.

GUTHA.—No. 36522 (Recreation), Lot Nos. 18, 19, 35, 36 and 39 (6373 square metres). (Reserve Diagram 351, Plan Gutha Townsite (Simpson Street).)

File No. 2814/78.
HAMPTON.—No. 36510 (Microwave Translator Site), Location No. 132 (1.488 5 hectares). (Diagram Particle Plan 71/80 (pear Bardoc Townsite).) 83535, Plan 71/80 (near Bardoc Townsite).)

File No. 980/79. KARRATHA.—No. 36525 (Sewage Pumping Station Site), Lot No. 2600 (200 square metres). (Original Plan 14663, Plan Karratha 2000/32.24 (McKay Way).)

File No. 72/60. LEAKE.—No. 36526 (Conservation of Flora and Fauna), Location No. 313 (1015.9301 hectares). (Diagram Reserve Diagram 288, Plan 19/300 (Forrestina Road).)

File No. 2814/78.

MALCOLM.—No. 36509 (Microwave Translator Site), Location No. 31 (1.7425 hectares). (Diagram 83532, Plan Leonora Regional (near Old Laverton Road).)

File No. 1857/79.

MARBLE BAR.—No. 36506 (Radio and Television Station Site), Lot Nos. 126, 127 and 128 (3 035 square metres). (Plan Marble Bar Townsite (Augusta Street).)

File No. 2726/77. MULLEWA.—No. 36488 (Water Supply), Lot No. 210 (2076 square metres). (Diagram 82877, Plan Mullewa 2000 30.02 (Maley Street).)

File No. 3509/78.

MURRAY.—No. 36453 (Public Recreation), Location No. 1706 (3.9969 hectares) (formerly portion of Murray Location 926 being Lot 203 on Diagram 55681). (Plans Murray 2000 01.25; 02.25 (Estuary Road).)

File No. 3179/79.

NARROGIN.—No. 36498 (Parkland), Lot No. 1612 (3 138 square metres). (Reserve Diagram 346, Plan Narrogin 10.36 (Lewis Street).)

File No. 3688/78.

PERTH.—No. 36537 (Public Buildings Site), Lot No. 925 (1.5145 hectares). (Diagram 83799, Plan Perth 2000/14.24 (Wittenoom Street).)

File No. 2907/78.

PLANTAGENET.—No. 36487 (Gravel), Location No. 7432 (46.002 8 hectares). (Original Plan 14634, Plan Owingup S.E. 1:25 000 (Kordabup Road).)

File No. 602/78.

PLANTAGENET.—No. 36524 (Pumping Station and Tank Site), Location No. 7397 (8804 square metres) (formerly portion of Plantagenet Location 5719 being Lot 1 on Diagram 56821). (Plan Mt. Barker S.E. 1:25000 (Albany Highway).)

File No. 3360/79.

PORT HEDLAND.—No. 36485 (Staff Housing (Public Works Department)), Lot No. 5268 (1024 square metres) (formerly Port Hedland Lot 3597). (Original Plan 14186, Plan Port Hedland (South) 2000 25.22 (Yanderra Crescent).)

File No. 1986/79. SUSSEX.—No. 36514 (Public Recreation), Location No. 4704 (2.4280 hectares) (formerly portion of Sussex Location 65 being Lot 50 on Plan 12895). (Plan 413A/40 (near Dunsborough Townsite).)

File No. 1968/79.

SUSSEX.—No. 36521 (Public Recreation), Location No. 4705 (18.0954 hectares) (formerly portion of Sussex Location 5 being Lot 46 on Plan 12893). (Plans 413 B/40; 413 C/40 (St. Andrews Lane).)

File No. 9916/05.

SWAN.—No. 10299 (Drain), Location No. 9442 (4 173 square metres). (Diagram 24831, Plan Yanchep 40, Sheet 4).)

File No. 1224/79. SWAN.—No. 36479 (Drain), Location No. 10050 (204 square metres) (formerly portion of Swan Location 1370 being the land bordered blue and marked "Drain Reserve" on Plan 12947). (Plan Perth 2000 07.04).)

File No. 2155/79. SWAN.—No. 36478 (Public Recreation), Location No. 10047 (936 square metres) (formerly portion of Swan Location 1477 being Lot 70 on Diagram 57350). (Plan Perth 2000 22.26 (near Murray Drive).)

File No. 2305/79.

SWAN.—No. 36480 (Public Recreation), Location No. 10049 (1.272 0 hectares) (formerly portion of Swan Location E1 being Lot 332 on Plan 12931). (Plan Perth 2000 10.40 (Gollelal Drive).)

File No. 1822/79.

SWAN.—No. 36484 (Drain), Location No. 10048 (2111 square metres) (formerly portion of Swan Location 16 being Lot 24 on Diagram 57012). (Plan Perth 2000 24.21 (Weld Road).)

File No. 1821/79. SWAN.—No. 36492 (Drain), Location No. 10051 (8786 square metres) (formerly portion of Swan Location 1623 being the land bordered blue and marked "Drain Reserve" on Diagram 57067) .(Plan Perth 2000 22.25 (Littlefield Road, Maida Vale).)

File No. 3256/78. SWAN.—No. 36495 (Public Recreation), Location No. 10055 (14.5300 hectares) (formerly portion of Swan Locations 461, 464, 471, 844, 859 and 3184 being Lot 29 on Plan 12641). (Plan 30/80 (Moore River).)

File No. 2064/76. SWAN.—No. 36497 (Public Recreation), Location No. 10054 (2.2578 hectares) (formerly portion of Swan Location 9238). (Plans Perth 2000 8.37; 8.38 (Warwick Road).)

File No. 505/980.

SWAN.—No. 36515 (Public Recreation), Location No. 10058 (3.0361 hectares) (formerly portion of each of Swan Locations M and M1 being Lot 119 on Diagram 58300). (Plan Perth 2000 15.33 (Benara

File No. 1206/61.

VICTORIA.—No. 36203 (Conservation of Flora and Fauna), Location No. 3952 (608.242 5 hectares). (Original Plan Victoria 925, Plan 124/80 F.3.)

File No. 2845/79.

VICTORIA.—No. 36489 (Public Recreation), Location No. 11383 (2.337 square metres) (formerly portion of Victoria Location 2022 being Lot 24 on Plan 12723). (Plan Three Springs Townsite (Franklin Street).)

File No. 270/44.

WALPOLE.—No. 36516 (Hallsite), Lot No. 299 (1012 square metres) (formerly Lot 28). (Plan Walpole Townsite (Swan Street).)

File No. 1107/57.

WYNDHAM.—No. 36528 (Distance Measuring Equipment Site), Lot No. 716 (928 square metres). (Plan Mount Erskine N.E. 1:25 000 (near Aero-

B. L. O'HALLORAN, Under Secretary for Lands.

REVOCATION OF ORDERS IN COUNCIL.

Department of Lands and Surveys, Perth, 29th February, 1980.

IT is hereby notified for general information that His Excellency the Governor in Executive Council

His Excellency the Governor in Executive Council has been pleased to revoke as follows:—
File No. 2157/95, V3.—The Order in Council issued under portion of Executive Council Minute No. 978 dated 8th May, 1963 whereby Class "B" Reserve No. 2976 (Swan District) was vested in the Minister for Railways in trust for "Railway Purposes" and to approve of the cancellation of the relevant Vesting Order accordingly.

File No. 963/10, V3.—The Order in Council issued under portion of Executive Council Minute No. 2034 dated 30th July, 1975 whereby Reserve No. 12724 (Plantagenet District) was vested in the Shire of Cranbrook in trust for the purpose of "Recreation" and to approve of the cancellation of the relevant Vesting Order accordingly.

File No. 502/79.—The Order in Council issued under portion of Executive Council Minute No. 3439 dated 12th December, 1979, whereby Reserve No. 36380 (Canning Location 3102) was vested in the Metropolitan Water Supply, Sewerage and Drainage Board in trust for the purpose of "Government Requirements (Metropolitan Water Supply, Sewerage and Drainage Board)" and to approve of the cancellation of the relevant Vesting Order. of the cancellation of the relevant Vesting Order accordingly.

B. L. O'HALLORAN, Under Secretary for Lands.

AMENDMENT OF RESERVES. Department of Lands and Surveys, Perth, 29th February, 1980.

HIS Excellency the Governor in Executive Council has been pleased to approve, under section 37 of the Land Act, 1933-1977, of the amendment of the following Reserves:-

File No. 2365/92.—No. 2498 (Mullewa Lot 86) "Public Utility" to comprise Mullewa Lot 86 as surveyed and shown on Lands and Surveys Diagram 82877 and of its area being increased to 1.8132 hectares, accordingly. (Plans Mullewa 2000 29.02; 30.02 (Judge Street).)

File No. 799/18.—No. 4070 (Swan Location 2302) "Camping" to agree with recalculation of area and of its area being reduced to 17.413 8 hectares accordingly. (Plan Jumperkine NW 1:25 000 (Great Northern Highway).)

File No. 5789/97.—No. 4789 (Hampton District) "Common" to exclude the area surveyed and shown on Lands and Surveys Diagram 83535 as Hampton Location 132 and of its area being reduced to 4652.3965 hectares, accordingly. (Plan 71/80 (near Bardoc Townsite),)

File No. 380/98.—No. 5185 (Esperance Lots 202 to 205 inclusive) "Hospital" to comprise Esperance Lot 785 (formerly Esperance Lots 206 to 208 inclusive, 228 to 233 inclusive, 234 to 239 inclusive and 257) as surveyed and shown on Lands and Surveys Diagram 83282 in lieu of Esperance Lots 202 to 205 inclusive, and of its area being increased to 7.0324 hectares, accordingly. (Plan E109-4 (Windich Street).)

File No. 9949/98.—No. 6729 (at Fremantle) "Rail-File No. 9449/96.—No. 0729 (at Fremantic) Ran-way Purposes" to comprise Fremantle Lots 1587 as shown on Original Plan 14712 and 1972 as shown on Original Plan 14292 and of its area being re-duced to 12.1168 hectares, accordingly. (Plans Perth 2000 BG 34/6.13; 6.14; 7.14 (Phillimore Street).)

File No. 3202/93.—No. 7615 (Melbourne District) "Government Requirements and Conservation of Flora" to include the land formerly contained in Reserve No. 850 and of its area being increased to 46.4274 hectares, accordingly. (Plan 31/80 F.1 (Great Northern Highway).)

File No. 11164/02, V3.—No. 8767 (Hampton District) "Common" to include portion of Hampton Location 86 situated south of the northern boundary of Reserve No. 8767 containing an area of 1.6268 hectares and of its area being increased to about 12 599.474 5 hectares, accordingly. (Plans Hannan 10 000 CF 37/6.7; Kurnalpi 1 : 250 000.)

File No. 568.04.—No. 9512 (Victoria Locations 1330, 1331, 1463 and 1677) "Experimental Farm" to exclude the area surveyed and shown on Original Plan 14553 as Victoria Location 11338 and of its area being reduced by 5.513 6 hectares, accordingly. (Plan 157A/40 C.1 (near Chapman River).)

File No. 8776/07.—No. 11656 (North Fremantle Lots 171, 274, 275 and 367) "Government Requirements (State Implement Works)" to include North Fremantle Lots 282 and 426 and of its area being increased to 8.379 7 hectares accordingly. (Plan Perth 2000/07.16 (McCabe Street).) File No. 963/10, V3.—No. 12724 (Plantagenet District) "Recreation" to comprise Plantagenet Location 7454 as shown bordered red on Lands and Surveys Reserve Diagram 347 and of its area being reduced to 80.619 6 hectares accordingly. (Plan Cranbrook Townsite (near Rockwell Road).)

File No. 8098/13.—No. 15992 (Avon District) "Recreation" to comprise Avon Location 26268 as surveyed and shown on Original Plan 14518 and of its area being reduced to 3.0415 hectares, accordingly (Plan 32B/40 (Northam-Pithara Road).)

File No. 2506/15, V2.—No. 29441 (Nelson Location 7409) "Quarry" to include Nelson Location 12541 and of its area being increased to 5.774 3 hectares, accordingly. (Plan Jardee 30.08 (South Western Highway).)

File No. 2780/18.—No. 17055 (Kojonup District) "Conservation of Flora and Fauna" to comprise Kojonup Location 4748 as shown on Lands and Surveys Reserve Diagram 350 and of its area being reduced to 90.8407 hectares, accordingly. (Plan Boscabel 1:25000 N.E. (Douglas Road).)

File No. 4141/18, V5.—No. 17482 (Harvey Lot 221) "Recreation" to exclude the area surveyed and shown on Lands and Surveys Diagram 83740 as Harvey Lot 18 and of its area being reduced to 11.494 1 hectares, accordingly. (Plans Harvey 2000 16.19; 17.19; Harvey Regional 4.4 (Wellman Road).)

File No. 1970/13.—No. 18003 (at Merredin) "Government Requirements" to exclude that portion now comprised in the land the subject of Original Plan 14662 and of its area being reduced by 11.829 2 hectares, accordingly. (Plans Bocanning 2000 37.36; 37.37 (Barrack Street).)

File No. 5211/53.—No. 19131 (Avon District) "Government Requirements" to comprise Avon location 28668 as shown on Lands and Surveys Diagram 83663 and of its area being reduced to 6.2077 hectares, accordingly. (Plan Brookton 1:50000 (Davis Road).)

File No. 13595/08.—No. 21650 (Marble Bar Lots 104, 117, 126 and 127) "Excepted from Sale" to exclude Marble Bar Lots 126 and 127 and of its area being reduced to 2 024 square metres, accordingly. (Plan Marble Bar Townsite (Augusta and Excelsior Streets).)

File No. 4140/46. No.—22639 (Merredin lot 798) "Saleyards and Holding Paddocks" to exclude that portion now comprised in Merredin Lot 1329 as surveyed and shown on Original Plan 14662 and of its area being reduced to 11.0843 hectares, accordingly. (Plans Bocanning 2000 37.36; 37.37 (Barrack Street).)

File No. 1231/47, V3.—No. 22698 (at Emu Point) "Recreation and Associated Business Purposes" to comprise Albany lots 676, 924, 975, 979, 985, 986, 987, 988, 991, 995, 1001, 1002, 1009, 1151, 1177, 1180, 1222, 1224, 1231, 1238, 1239, 1240, 1259, 1272 and 1343 as shown on Lands and Surveys Reserve Plan 165 and of its area being reduced to about 33.070 9 hectares, accordingly. (Plans A14-4; Redmond 254-4; Redmond 255-4 (Middleton Bay).)

File No. 4900/52.—No. 23644 (Denmark Lots 887 to 890 inclusive) "Excepted from Sale" to exclude Denmark Lot 967 as surveyed and shown on Lands and Surveys Diagram 83651 and of its area being reduced to 3 759 square metres, accordingly. (Plan Denmark 21.11 (Brazier Street).)

File No. 5698/72.—No. 23798 (Pinjarra Lots 120, 214 and 228) "Government Office Buildings Site" to agree with recalculation of area and of its area being increased to 3.0914 hectares, accordingly. (Plan Pinjarra 14.30 (Forrest Street).)

File No. 7909/00.—No. 23925 (Malcolm location 14) "Public Utility" to exclude the area surveyed and shown on Lands and Surveys Diagram 33532 as Malcolm location 31 and of its area being reduced to about 1101.0871 hectares, accordingly. (Plan Leonora Regional (near Old Laverton Road))

File No. 2950/62.—No. 27094 (King Location 247) "Use and Requirements of the Government" to include King locations 294 and 376 and of its area being increased to 8.7765 hectares accordingly. (Plan Ivanhoe SE.)

File No. 1676/61.—No. 28285 (Kununurra Lot 253) "Child Care and Womens Shelter Site" to comprise Kununurra Lot 1369 as surveyed and shown on Lands and Surveys Diagram 83608 in lieu of Lot 253 and of its area being increased to 1510 square metres accordingly. (Plan Kununurra 2000 23.16 (Konkerberry Drive).)

File No. 2806/66.—No. 28291 (Jilbadji Location 844) "Water" to comprise Jilbadji Location 844 as surveyed and shown on Original Plan 14654 and of its area being reduced to 546.6286 hectares, accordingly. (Plan 24/80 F.1.)

File No. 3622/61.—No. 28299 (Bolgart Estate Lots 28 and 29) "Water" to exclude Bolgart Estate Lot 28 and of its area being reduced to 1022 square metres, accordingly. (Plan 32/80 B.3.4.)

File No. 4385/69.—No. 32026 (Sussex Location 4595) "Recreation" to include Sussex Location 4703 (formerly portion of Sussex Location 580 being Lot 98 on Diagram 56803) and of its area being increased to 1.5705 hectares, accordingly. (Plan Dunsborough 2000 8.05 (near Gypsy Street).)

File No. 726/73.—No. 32037 (at Lancelin) "Recreation and Purposes Incidental Thereto" to comprise Lancelin Lots 620 and 621 as shown on Lands and Surveys Reserve Diagram 323 and of its area being reduced to about 31 hectares, accordingly. (Plan Lancelin Townsite 1:2000; 21.06; 21.07; 21.08; 21.09; Lancelin Regional 1:10000 (Gingin).)

File No. 270/71.—No. 32489 (Mundijong Lots 184 to 191 inclusive; 194 to 197 inclusive) "Schoolsite" to include Mundijong Lot 214 (formerly Mundijong Lot 193) and of its area being increased to 2.7309 hectares, accordingly. (Plan Mundijong Townsite (Anstey Street).)

File No. 1848/74.—No. 32639 (at Leeman) "Recreation" to exclude Leeman Lot 473 and that portion of the land coloured dark brown both as surveyed and shown on Lands and Surveys Diagram 82621 and of its area being reduced to about 12.8677 hectares, accordingly. (Plan Leeman Townsite (Thomas Street).)

File No. 2672/73.—No. 33415 (Plantagenet Locations 7329 and 7400) "Public Recreation" to include Plantagenet Location 7456 (formerly portion of Plantagenet Location 50 being Lot 59 on Diagram 56632) and of its area being increased to 4 334 square metres accordingly. (Plan Redmond 206 and 207-4)

File No. 1688/75.—No. 34443 (Kalbarri Lot 401) "Drainage" to include Kalbarri Lot 575 as surveyed and shown on Lands and Surveys Diagram 83720 and of its area being increased to 1371 square metres, accordingly. (Plan Kalbarri 26.12 (Hackney Street).)

File No. 2602/73.—No. 34551 (Merredin Lot 1280) "Depot Site—M.R.D." to exclude that portion coloured dark brown on Original Plan 14662 and of its area being reduced to 2.3534 hectares, accordingly. (Plan Bocanning 2000 37.37.)

File No. 2445/77.—No. 35228 (Esperance Lot 777) "Public Recreation" to comprise Esperance Lot 789 as surveyed and shown on Lands and Surveys Original Plan 14231 in lieu of Lot 777 and of its area being increased to 6 156 square metres, accordingly. (Plan E94-4 (Wiseman Road).)

File No. 2743/78.—No. 35638 (Gascoyne Location 346) "Government Requirements (Flood Prone Area)" to comprise Gascoyne Location 321 as surveyed and shown on Lands and Surveys Diagram 81361 in lieu of Location 346 and of its area being reduced to 7.203 4 hectares, accordingly. (Plan Carnarvon Regional 3.2 (North River Road).)

File No. 3184/78.—No. 36011 (Cockburn Sound Location 2573) "Public Recreation" to comprise Cockburn Sound Location 2573 as surveyed and shown on Lands and Surveys Diagram 83724 and of its area being reduced to 1.202 2 hectares, accordingly. (Plan Perth 2000/12.14 and 12.15 (Hatfield Way).)

B. L. O'HALLORAN, Under Secretary for Lands.

CANCELLATION OF RESERVES.

Department of Lands and Surveys, Perth, 29th February, 1980.

HIS Excellency the Governor in Executive Council has been pleased to approve, under section 37 of the Land Act, 1933-1977, of the cancellation of the following Reserves:-

File No. 3202/93.—No. 850 (Melbourne District) "Water". (Plan 31/80 E.1 (Great Northern Highway).)

File No. 1986/67.—No. 2304 (Geraldton Suburban Lot 72 "Presbyterian Cemetery". (Plan G20-4 (Victoria Street).)

File No. 1339/93. V4.—No. 2811 (Esperance Lot 49) "Use and Requirements of the Shire of Es-(Plans E125-4; E109-4 perance". (Dempster

File No. 2157/95, V3.—Class "B" Reserve No. 2976 (Swan District) "Railway Purposes". (Plan Perth 2000/07.16 (McCabe Street).)

File No. 150/98 Dup.—No. 5081 (North Fremantle Lot 282) "Railways". (Plan Perth 2000/07.16 (McCabe Street).)

File No. 3060/98.—No. 5495 (Mt. Hardey Lot 80) "Water". (Plan 2 C/40 (near Beverley-York Road).)

File No. 6350/13.—No. 7327 (Collie Lot 1113) "Use and Requirements of the Government Employees Housing Authority". (Plan Collie 31.30.)

File No. 4548/03.—No. 9194 (Coolgardie Lot 245) "Excepted from Sale". (Plan Coolgardie 8.12 (Sylvester Street).)

File No. 2731/10.—No. 13520 (Eradu Lot 8) "Roman Catholic (Sanatorium for Nuns)". (Plan Eradu Townsite.)

File No. 4570/15.—No. 16288 (Kwolyin Agricultural Area Lot 355) "Conservation of Flora". (Plan Kwolyin 1:50 000 (Kwolyin East Road).)

File No. 4393/12.—No. 17731 (Torbay Agricultural Area Lot 208) "Rifie Range". (Plan Torbay N.W. and S.W. 1:25 000 (near Torbay-Youngs Road).)

File No. 3884/22.—No. 18434 (Plantagenet Location 5383) "Quarry (Gravel)". (Plan A27-4.)

File No. 6162/27.—No. 20035 (Williams Location 1665) "Quarry (Gravel)". (Plans Congelin N.W. 1:25 000; Dattening S.W. 1:25 000 (Sewell Street).)

File No. 270/44.—No. 22832 (Walpole Lot 28) "C.W.A.". (Plan Walpole Townsite) (Swan Street).)

File No. 380/98.—No. 24382 (Esperance Lot 240) "Hospital Purposes". (Plan E109-4 (Hicks Street).) File No. 3299/57.—No. 24851 (Nelson Location 12541) "Government Requirements". (Plan 442B/40 EF.1 (near Jardee Townsite).)

File No. 2940/65.—No. 28125 (Hampton District) "Remote Receiver Station Site". (Plan Hannan 10 000 CF37/6.7.)

File No. 6221/01.—No. 36377 (West Toodyay Lot 121) "Use and Requirements of the Minister for Works". (Plan Toodyay 2000 8.31.)

B. L. O'HALLORAN, Under Secretary for Lands.

CHANGE OF PURPOSE OF RESERVES.

Department of Lands and Surveys, Perth, 29th February, 1980.

HIS Excellency the Governor in Executive Council has been pleased to approve, under section 37 of the Land Act, 1933-1977, of the change of purpose of the following Reserves:

File No. 799/18.—No. 4070 (Swan Location 2302) being changed from "Camping" to "Conservation of Flora and Fauna". (Plan Jumperkine NW 1:25 000 (Great Northern Highway).)

File No. 3202/93.—No. 7615 (Melbourne District) being changed from "Government Requirements and Conservation of Flora" to "Conservation of Flora and Fauna". (Plan 31/80 E.1 (Great Northern

File No. 4345/14.—No. 7718 (Dalwallinu Lot 106) being changed from "Hospital" to "Hospital, Community Health Centre and Health Purposes". (Plan Dalwallinu 2000 20.11 (South Street).)

File No. 963/10 V3.—No. 12724 being changed from "Recreation" to "Authorised Land Area". (Plan Cranbrook Townsite.)

File No. 1484/47.—No. 22839 (Boyup Brook Lot 267) being changed from "Road Board Purposes" to "Depot Site". (Plan Boyup Brook 2000 05.16 and 05.17 (Connolly Street).)

File No. 2193/35.—No. 26139 (Southern Cross Lot 764) being changed from "Rest Room Site (Country Women's Association)" to "Park". (Plan Southern Cross Townsite (South) (Spica Street).)

File No. 2671/72.—No. 29784 (Derby Lot 691) being changed from "Public Recreation" to "Housing (Commonwealth)". (Plan Derby 2000 03.06 (Archer Street).)

File No. 1758/70.—No. 30914 (Kununurra Lot 258) being changed from "C.W.A. Premises" to "Government Requirements". (Plan Kununurra

2000 23.16 (Konkerberry Drive).)
File No. 4154/69.—No. 30997 (Cockburn Sound Location 2201) being changed from "Recreation" to "Public Recreation". (Plan F 106-4 (near Spearwood Avenue).)

File No. 4385/69.—No. 32026 (Sussex Locations

File No. 4385/69.—No. 32026 (Sussex Locations 4595 and 4703) being changed from "Recreation" to "Public Recreation". (Plan Dunsborough 2000 8.05 (near Gypsy Street).)

File No. 502/79.—No. 36380 (Canning Location 3102) being changed from "Government Requirements (Metropolitan Water Supply, Sewerage and Drainage Board)" to "Sewage Pumping Station Site" (Plan 2000 1318 (James Avenue) Site" (Plan 2000 13.18 (Jarman Avenue).)

B. L. O'HALLORAN Under Secretary for Lands.

RESERVES (No. 1) ACT, 1979. Department of Lands and Surveys,

Perth, 29th February, 1980.

IT is hereby notified for general information that pursuant to the Reserves Act No. 46 of 1979 assented to on 7th day of November, 1979 the undermentioned reserves have been dealt with in the manner shown.

Amendment of Reserves.

- (1) Reserve No. 23251 (Swan Locations 5325 and 5326) "Recreation" to exclude an area of 21.477 1 hectares surveyed and shown as portion of Swan Location 9752 on Lands and Surveys Original Plan 14350 and of its area being reduced to 39.6810 hectares. (Lands and Surveys File 5371/06—Public Plans Perth 2000, 15.24 and 15.25.)
- (2) Reserve No. 16976 (Swan Location 2529) "Recreation and Public Utility" to exclude Swan Location 9797 surveyed and shown on Lands and Surveys Diagram 82997 and of its area being reduced to 1.7219 hectares. (Lands and Surveys File 3108/17—Public Plan Perth 2000 BG34/07.31.)
- 2000 BG34/07.31.)
 (3) Reserve No. 17375 "Recreation" to exclude Swan Location 9843 surveyed and shown on Lands and Surveys Original Plan 14396 and of its area being reduced to 25.200 6 hectares.
 (Lands and Surveys File 292/20—Public Plan Perth 2000 BG34/11.22.)
 (4) Reserve No. 25555 "Conservation of Flora and Fauna" to exclude Wickepin Agricultural Area Lot 513 surveyed and charms at New York.
- Fauna" to exclude Wickepin Agricultural Area Lot 513 surveyed and shown on Lands and Surveys Original Plan 14443 and of its area being reduced to 2 039.013 9 hectares. (Lands and Surveys File 2659/59. Public Plan: Woyerling 1:50 000.)
- woyering 1:50 000.)

 (5) Reserve No. 13805 "Recreation and Timber" to exclude Kyarra Location 60 as surveyed and shown on Lands and Surveys Diagram 83135 and of its area being reduced to 194.209 1 hectares. (Lands and Surveys File 1247/07—Public Plan Cue 1:250 000.)
- (6) Reserve No. 24258 "National Park and Recreation" to exclude an area of 44,500 0 hectares surveyed and shown as part of Plantagenet Location 5904 on Lands and Surveys Original Plan 14407 and of its area being reduced to 3813.5000 hectares or thereabouts. (Lands and Surveys File 2629/55—Public Plans A59.4 and A60.4.)

(7) Reserve 7537 "National Park and Native Game" to include former Reserves 2994 and 2995 containing a combined area of 68.653 3 hectares and of its area being increased to 1573.786 2 hectares. (Lands and Surveys File 13479/98—Public Plans Perth 2000 25.32, 25.33 and M131.4.)

Change of Purpose of Reserves.

The purpose of the undermentioned reserves has been amended as described.

- (1) Reserve No. 20171 (Sussex Location 965) from "Park Lands" to "National Park". (Lands and Surveys File 6718/19—Public Plan 413D/40).
- (2) Reserve No. 23580 (Avon Locations 27479 and 28056) from "National Park" to "Recreation and Parkland". (Lands and Surveys File 181/41—Public Plan: Merredin 1:50 000.)

Cancellation of Reserves.

The reserves described hereunder have been cancelled.

- (1) Reserve No. 12553 set apart for the purpose of "Reafforestation". (Lands and Surveys File 11751/09—Public Plan Bridgetown NW 1:25000.)
- (2) Reserve No. 2994 set apart for the purpose of "Park Lands". (Lands and Surveys Files 12880/98 and 1432/95—Public Plans Perth 2000 25.32 and 25.33.)
- (3) Reserve No. 2995 set apart for the purpose of "Public Park". (Lands and Surveys File 12880/98—Public Plans Perth 2000 25.32, 25.33 and M131-4.)

Revocation of Vesting Order.

The Vesting Order pertaining to the undermentioned reserve is revoked.

Reserve No. 23580 issued to the Merredin Road Board under Order in Council dated 7th September, 1960.

B. L. O'HALLORAN, Under Secretary for Lands.

RESERVES (No. 2) ACT, 1979. Department of Lands and Surveys, Perth, 29th February, 1980.

IT is hereby notified for general information that pursuant to the Reserves Act No. 94 of 1979 assented to on 17th day of December, 1979, the undermentioned reserves have been dealt with in the manner shown.

Amendment of Reserves.

The undermentioned reserves have been amended as described.

- (1) Reserve No. 27004 "National Park" to exclude Victoria Location 11322 surveyed and shown on Lands and Surveys Diagram 83298 and of its area being reduced to 186 076.182 8 hectares. (Lands and Surveys File 3139/54V4—Public Plan Kalbarri Regional.)
- (2) Reserve No. 27068 "Recreation and Parklands" to exclude Albany Lot 1327 surveyed and shown on Lands and Surveys Diagram 83422 and of its area being reduced to 82.1209 hectares. (Lands and Surveys File 420/94—Public Plan A.46.4.)
- (3) Reserve No. 20928 "Recreation and Camping" to exclude Plantagenet Location 7433 surveyed and shown on Lands and Surveys Diagram 83453 and of its area being reduced to 271.1862 hectares. (Lands and Surveys File 1580/32V2—Public Plan Parry Inlet N.E.)
- (4) Reserve No. 25062 "Conservation of Flora" to include Avon Location 27082 and of its area being increased to 1 149.193 5 hectares. (Lands and Surveys File 1353/30— Public Plan Babakin 1:50 000.)

Change of Purpose of Reserves.

The purpose of the undermentioned reserves has been changed as described.

- (1) Reserve No. 13594 (Avon Location 17112) from "Conservation of Flora" to "Conservation of Flora and Fauna". (Lands and Surveys File 4872/53—Public Plan Norpa 1:50 000.)
- (2) Reserve No. 22204 (Cockburn Sound Location 960) from "Parklands" to "Parklands and Recreation". (Lands and Surveys File 3563/40—Public Plan Mandurah and Environs 06.39 and 06.40.)
- (3) Reserve No. 25062 (Avon Locations 23825 and 27082) from "Conservation of Flora" to "Conservation of Flora and Fauna". (Lands and Surveys File 1353/30—Public Plan Babakin 1:50 000.)
- (4) Reserve No. 27595 (Melbourne Location 3928) from "Ecological Purposes and Preservation of Flora" to "Conservation of Flora and Fauna". (Lands and Surveys File 2215/60—Public Plan 31/80.)

Cancellation of Reserves.

The reserves described hereunder have been cancelled.

- (1) Reserve No. 20973 set apart for the purpose of "Public Garden". (Lands and Surveys File 2882/31—Public Plan Perth 2000 BG 34/16.28.)
- (2) Reserve No. 3521 (Perth Town Lots Y29 and Y291) set apart for the purpose of "Museum and Public Library". (Lands and Surveys File 2113/92—Public Plan Perth 2000 13.25.)
- (3) Reserve No. 25979 (Avon Location 27082) set apart for the purpose of "Conservation of Flora". (Lands and Surveys File 2330/45—Public Plan Babakin 1:50 000.)

Revocation of Vesting Orders.

The Vesting Orders pertaining to the reserves set out hereunder are revoked.

- (1) Reserve No. 20973 issued to the Bayswater Road Board under Order in Council dated 30th November, 1932.
- (2) Reserve No. 22204 issued to the Mandurah Road Board under Order in Council dated 12th January, 1954.

B. L. O'HALLORAN, Under Secretary for Lands.

AMENDMENT OF BOUNDARIES.

Nullagine Townsite.

Department of Lands and Surveys, Perth, 29th February, 1980.

Corres. 6958/97, V2.

IT is hereby notified that His Excellency the Governor in Executive Council has been pleased to approve under section 10 of the Land Act, 1933-1977, of the amendment of the boundaries of Nullagine Townsite to include the area described in the Schedule hereunder.

B. L. O'HALLORAN, Under Secretary for Lands.

Schedule.

All that portion of land bounded by lines starting from the intersection of the prolongation southerly of the eastern side of Doherty Street with a present southwestern boundary of Nullagine Townsite and extending 184 degrees 28 minutes, 272.65 metres; thence 94 degrees 28 minutes, 321.92 metres; thence 4 degrees 28 minutes, 51.11 metres along boundaries of Nullagine Lot 205 as shown surveyed on Lands and Surveys Diagram 83007, a point on a present southwestern boundary of Nullagine Townsite and thence northwesterly along that boundary to the starting point. (Public Plans Nullagine Townsite Pt. 13.16 and 14.16.)

AMENDMENT OF BOUNDARIES.

Wickham Townsite.

Department of Lands and Surveys, Perth, 29th February, 1980.

Corres. 1384/70.

To the last that His Excellency the Governor in Executive Council has been pleased to approve under section 10 of the Land Act, 1933-1977, of the amendment of the boundaries of Wickham Townsite, to include all that portion of land comprising Wickham Lots 177 and 178 as surveyed and shown on Lands and Surveys Diagram 83082. (Public Plans Wickham 2000 10.33; 10.34.)

B. L. O'HALLORAN, Under Secretary for Lands.

NAMING OF LOCALITIES.

Shire of Halls Creek.

Department of Lands and Surveys, Perth, 29th February, 1980.

Corres. 1578/58.

IT is hereby notified for general information that His Excellency the Governor in Executive Council has been pleased to approve under section 10 of the Land Act, 1933-1977, of the naming of the locality of McBeath, in the Shire of Halls Creek, as shown bordered red on Lands and Surveys Miscellaneous Plan No. 1080.

B. L. O'HALLORAN, Under Secretary for Lands.

NAMING OF LOCALITIES.

Shire of Wanneroo.

Department of Lands and Surveys, Perth, 29th February, 1980.

Corres. 4276/69, V2.

IT is hereby notified for general information that His Excellency the Governor in Executive Council has been pleased to approve, under section 10 of the Land Act, 1933-1977, of the naming of the localities of Alkimos, Burns, Butler, Carabooda, Clarkson, Connolly, Currambine, Eglington, Gnangara, Hester, Iluka, Jandabup, Jindalee, Joondalup, Landsdale, Mariginiup, Mindarie, Neerabup, Nowergup, Ocean Reef, Pinjar, Quinns Rocks, Two Rocks, Wangara, Wanneroo and Yanchep in the Shire of Wanneroo as shown on Miscellaneous Plan 668 and 1077.

B. L. O'HALLORAN, Under Secretary for Lands.

NAMING OF STREET.

Shire of Meekatharra.

Department of Lands and Surveys, Perth, 29th February, 1980.

Corres. 9101/00, V4.

IT is hereby notified for general information that His Excellency the Governor in Executive Council has been pleased to approve under section 10 of the Land Act, 1933-1977, of the name Spencer Street being applied to the whole of the surveyed road commencing at a line in prolongation northwestward of the northeastern boundary of Meekatharra Lot 380 and extending southwestward along the northwestern boundaries of Meekatharra Lots 380, 381, 382, 383, 384 and Lots 385 and 386 (Reserve 9761) to terminate at a line in prolongation northwestward of the southwestern boundary of Lot 386 (Reserve 9761). (Public Plan Meekatharra Townsite.)

B. L. O'HALLORAN, Under Secretary for Lands.

NAMING OF STREETS.

Shire of Northam.

Department of Lands and Surveys, Perth, 29th February, 1980.

Corres. 2935/64, V2.

IT is hereby notified for general information that His Excellency the Governor in Executive Council has been pleased to approve under section 10 of the Land Act, 1933-1977, of the naming of:—

- (a) Sermon Road being those portions of Road No. 2274 and surveyed road commencing at the southeastern side of Grass Valley North Road and extending northeastward along part of the northwestern boundary of Avon Location 20584 thence southeastward along part of the northeastern boundary of the said location thence northeastward along the northernmost northwestern boundary of Location 4027 and onward to terminate at the southwestern boundary of the southern severance of Location 2971.
- (b) Benrua Road being the whole of the surveyed road commencing at the northwestern boundary of Avon Location 10540 and extending southwestward along the southeastern boundary of Avon Location 4028 and onward to terminate at the northeastern boundary of Avon Location 4185.

(Public Plans Northam 40 Sheets 2 and 3, Bakers Hill 2000 11,10, Toodyay 40 Sheet 4.)

B. L. O'HALLORAN, Under Secretary for Lands.

CHANGE OF NAME OF STREET.

Town of Armadale.

Department of Lands and Surveys, Perth, 29th February, 1980.

Corres. 2723/61.

- (a) part of Palomino Way to Clydesdale Street being the whole of the surveyed road commencing at the southwestern side of McNeill Road (Road No. 1120) and extending southwestward along the northwestern boundaries of Lots 60, 59, 58 and 57 all of Canning Location 321 (Lands Titles Office Plan 12842) to terminate at a line in prolongation northwestward of the southwestern boundary of Lot 57 of the said Location (Plan 12842);
- (b) part of Palomino Way to Palomino Place being the whole of the surveyed road commencing at the southeastern side of McNeill Road and extending southeastward along the southwestern boundaries of Lots 52 and 53 of Jandakot A.A. Lot 84 (Lands Titles Office Plan 12839) and to and along part of the southwestern boundary of the western severance of Lot 3 of Canning Location 326 (Diagram 55454) to terminate at a northwestern boundary of Location 3124 (Reserve 36180.)

(Public Plan F144-4.)

B. L. O'HALLORAN, Under Secretary for Lands,

CHANGE OF NAME OF STREET. Shire of Gingin

Department of Lands and Surveys, Perth, 29th February, 1980.

Corres. 830/72.

IT is hereby notified for general information that His Excellency the Governor in Executive Council has been pleased to approve, under section 10 of the Land Act, 1933-1977 of the change of name of Collard Road to Mayfield Road being the whole of Road No. 7523 commencing at the northern side of Beermullah Road West (Road No. 7655) and extending northward along the easternmost eastern boundary of Swan Location 2587 thence westward along portion of the southern boundary of Location 3123 thence northwestward through Location 3123 thence again northward along portion of the eastern boundaries of Locations 2587 and 2025 to terminate at a line in prolongation westward of the northern boundary of the southern severance of Location 2134. (Public Plan Mindarra S.W. 1:25 000.)

> B. L. O'HALLORAN, Under Secretary for Lands.

SUBURBAN LAND.

Peel Estate Lots 280 and 1327. Department of Lands and Surveys, Perth, 29th February, 1980.

File No. 3630/76.

HIS Excellency the Governor in Executive Council has been pleased to approve, under section 10 of the Land Act, 1933-1977, of Peel Estate Lots 280 and 1327 being set apart as Suburban Lands (Plan F255-4 (Kargotich Road).)

B. L. O'HALLORAN, Under Secretary for Lands.

AMENDMENT OF CLASS "A" RESERVE. Department of Lands and Surveys, Perth, 29th February, 1980.

Corres. 3756/29, V6.

HIS Excellency the Governor in Executive Council has been pleased to approve, under section 31 (4) of the Land Act, 1933-1977, of the amendment of the boundaries of Class "A" Reserve No. 20253 (Houtman Abrolhos Islands) "Conservation of Flora and Fauna" to extend to the Low Water Mark of the Indian Ocean.

B. L. O'HALLORAN, Under Secretary for Lands.

LAND ACT, 1933-1977

LAND RELEASE

Department of Lands and Surveys, Perth, 29th February, 1980.

NOTICE is hereby given, and it is hereby declared that the portions of Crown Land described in the Schedule hereto, are, in pursuance of the powers conferred to me under Part V of the Land Act, 1933 and amendments, open for selection under and subject to the provisions of that Part of the said Act.

AND further notice is hereby given that-

- (i) Applications must be lodged at the Department of Lands and Surveys, Perth, not later than the date specified in the said schedule.
- (ii) All applications lodged on or before the said date will be treated as having been received on the closing day, and if there are more applications than one for any portion of land, the application to be granted shall be determined by the Land Board.
- (iii) Any portions of land remaining unselected will continue to be available until applied for or otherwise dealt with.
 (iv) If a Land Board sitting becomes necessary to deal with the allocation of any portion of land, the applicants for same will be duly notified of the date, time and place of meeting of the Board, and there shall be an interval of at least seven days between the closing date and the sitting of the Board.

(v) A person in the employ of the State must apply through the Under Secretary for Lands for the Governor's permission to hold this land. Written approval of the Permanent Head concerned should accompany such application.

SCHEDULE

Applications to be lodged not later than Wednesday April 2nd 1980.

Name of District and Location No.	Area in hectares	P	urchase price		Plan		File No.	Distance and Direction from (Locality)
Yilgarn 1393 (a) (g)	161 . 1737	\$1 705	****		53/80A4 54/80F4		1360/78	About 7 kilometres north east of Boodarockin Townsite
Oldfield 1353 (a) (d) (f)) about 1 770				420/80F3	•	744/62 V 3	About 17 kilometres north of Hopetoun Townsite
Melbourne 2730 (a) (g)	4.9877	\$150		••••	64/80 B4		4449/13	Approx. 18 kilometres south east of Miling Townsite

(a) Subject to Mining Conditions.

(b) Subject to payment for improvements.

Subject to examination of survey.

(d) Subject to survey.(e) Subject to classification.

(f) Subject to pricing.
(g) Available to adjoining holders and holders of nearby land who are capable, in the opinion of the Minister, of conveniently working their land and this land as one holding.

OPEN FOR PASTORAL LEASING.

Under Part VI of the Land Act, 1933-1977.

Kimberley Division.

Numalgun District.

Department of Lands and Surveys, Perth, 29th February, 1980.

Corres. 3208/79.

IT is notified for general information that the area of approximately 52 216 hectares situated about 210 kilometres north of Fitzroy Crossing Townsite, and as described in the Schedule below, has been made available for Pastoral Leasing as from Wednesday, 16th April, 1980, subject to:—

- A Pastoral Lease of this land may only be granted to a lessee of land in the same locality.
- (2) Payment for improvements should the successful applicant be other than the owner of the said improvements.
- (3) This area shall be amalgamated with the successful applicants present Pastoral

Lessee's are required to stock the land and as a guide to minimum development lessees are required to expend, each year, in effecting improvements an amount not less than two and one half times the annual rental.

In accordance with the provisions of the Land Act this land is made available for pastoral leasing at an interim rental of \$1 per 404.6856 hectares (1000 acres). The final rent will be fixed by the Minister on the advice of the Pastoral Appraisement Board.

Applications, accompanied by a deposit of \$68.50, must be lodged at the Department of Lands and Surveys, Perth, not later than Wednesday 16th April, 1980.

All applications lodged on or before that date will be treated as having been received on the closing date, and if there are more applications than one for the area, the application to be granted will be decided by the Land Board.

B. L. O'HALLORAN, Under Secretary for Lands.

Schedule.

All that portion of land bounded by lines starting from the southwestern corner of Pastoral Lease 3114/970 (Mt. Elizabeth) and extending west, about 12825 metres; thence north, about 40676 metres, thence east, about 12849 metres and thence south, about 40676 metres to the starting point.

Area: about 52 216 ha.

(Public Plans Charnley and Mt. Elizabeth 1:250 000.)

LOCAL GOVERNMENT ACT, 1960-1979.

Closure of Streets.

WHEREAS, Noel Dempster Grieve, Reginald Herbert Grieve and Alice Grieve, being the owners of the land which adjoins the street hereunder described have agreed to the request of the Shire of Cuballing, to close the said street.

Cuballing.

File No. 3507/77.

C.985. All those portions of Noels Road (Road No. 9916) as shown bordered blue on Lands and Surveys Original Plan 14547. (Public Plan Yilliminning 1:50 000.)

WHEREAS, Minister for Lands, being the owner of the land which adjoins the street hereunder described has agreed to the request of the Shire of Meekatharra to close the said street.

Meekatharra.

File No. 3946/76.

All that portion of Porter Street now comprised in Meekatharra Lot 816 as shown bordered pink on Lands and Surveys Diagram 81870. (Public Plan Meekatharra Townsite.)

WHEREAS, Hamersley Iron Pty. Ltd. and Minister for Lands, being the owners of the land which adjoins the street hereunder described have agreed to the request of the Shire of Roebourne to close the said street.

Roebourne.

File No. 1743/74.

Closure No. R144. All that portion of Millars Road, Karratha (Road No. 15445) extending from Broadhurst Road to Balmoral Road now included within the land the subject of Original Plans 14697 and 14698. (Public Plan Karratha Sheet 29.27.)

WHEREAS, Neil Keith Abbott, John Richard Schinzig and Gillian Schinzig, being the owners of the land which adjoins the street hereunder described have agreed to the request of the Shire of West Arthur to close the said street.

West Arthur.

File No. 931/79.

Closure No. W1129. The whole of the surveyed road along the eastern boundary of Wellington Location 2263; from the southeastern side of Boyup Brook Arthur Road (Road No. 1395) to its terminus on the northern side of the Arthur River Foreshore Reserve. (Public Plan Moodiarrup NW 1:25000.)

WHEREAS, Robert Bingham Clifton, Stephen Paul Morse and Helena Cheng Li Hua, being the owners of the land which adjoins the street hereunder described have agreed to the request of the Shire of Harvey to close the said street.

Harvey.

File No. 1848/78.

H.84. The whole of the truncations at the north-western corner of Lot 319 and southwestern corner of Lot 294, both of Wellington Location 1. (Office of Titles Plan 9396.) (Public Plan Australind Townsite.)

WHEREAS, Minister for Lands, being the owner of the land which adjoins the street hereunder described has agreed to the request of the Shire of Mundaring to close the said street.

Mundaring.

File No. 2671/79.

M.1013. The whole of Elfreda Street along the northeastern boundaries of Chidlow Lot 147 (Reserve No. 31052) and northwestern boundaries of Lots 149 and 150 (Reserve No. 31053); from the eastern side of Sime Road to the western side of Mathieson Road. (Public Plan Perth 10000 Sheet

WHEREAS, Robert Allan Randall, Alan Clifford Guthrie and Noel Francis Guthrie, being the owners of the land which adjoins the street hereunder described have agreed to the request of the Shire of Busselton to close the said street.

Busselton.

File No. 3564/62.

Closure No. B1014. (a) All that portion of Quininup Road along the southern boundary of Sussex Location 440; from a line in prolongation southward of the eastern boundary of Location 440 to the northernmost eastern boundary of Reserve No. 9747

(b) All that portion of surveyed road, plus widening, along the western boundary of Sussex Location 569; from a line in prolongation westward of the northern boundary of Location 569 to the northern boundary of Class "A" Reserve No. 8429.

(Public Plan 413D/40 A3.)

WHEREAS, R. Stevenson Pty. Ltd., Geoffrey Gordon Reinke, Edgar Lional Goodall and Doreen Helen Potts, being the owners of the land which adjoins the street hereunder described have agreed to the request of the Shire of Kojonup to close the said street.

Kojonup.

File No. 1322/78.

K.832. (a) The whole of the surveyed road along the western and southern boundaries of Kojonup Location 726 and the southern boundary of Location 1806; from the southernmost boundary of Location 478 to the western side of Potts Road (Road No. 2918).

(b) The whole of the surveyed road along the western boundaries of Kojonup Locations 3216 and 4180 and part of the western boundary of Location 5189; from the southern side of the road described in "a" above to the northern side of Cook Road at the southeastern corner of Location 3077.

(Public Plan Carlecatup 1:50 000.)

WHEREAS, Minister for Lands, being the owner of the land which adjoins the street hereunder described has agreed to the request of the Town of Narrogin to close the said street.

Narrogin.

File No. 2688/79.

N.613. All that portion of surveyed way extending along the southern boundary of Narrogin Lot 383 (portion of Reserve 21811); from the western side of Earl Street to a line in prolongation southward of the eastern boundary of the said lot. (Public Plan: Narrogin Street 11.36.)

WHEREAS, Minister for Lands, being the owner of the land which adjoins the street hereunder described has agreed to the request of the Shire of Bridgetown-Greenbushes to close the said street.

Bridgetown-Greenbushes.

File No. 5923/00.

B1026. (a) The whole of the surveyed road, partly surveyed road and surveyed ways within the boundaries of Reserve No. 8048.

(b) All that portion of Fullerton Road (Road No. 10333) from the northeastern side of the South Western Highway (Road No. 51) to the southeastern boundary of Reserve No. 8048.

(Public Plans Bridgetown S.W. 25 000 and Greenbushes Townsite.)

WHEREAS, Aboriginal Hostels Limited, being the owner of the land which adjoins the street hereunder described has agreed to the request of the Town of Kalgoorlie to close the said street.

Kalgoorlie.

File No. 1772/79.

K840. The whole of the surveyed way along the southwestern boundary of Kalgoorlie Lot 407; from a line in prolongation southwestward of the southeastern boundary of the said lot to a line in prolongation southwestward of the northwestern boundary of that lot. (Public Plan Kalgoorlie-Boulder Sheet 29.38.)

WHEREAS, City of Perth, being the owner of the land which adjoins the street hereunder described has agreed to the request of the City of Perth to close the said street.

Perth.

File No. 1902/79.

- (a) The whole of Cordal Place and Dunloe Road plus widenings abutting the western and southeastern boundaries of Lot 1, of Swan Location 1911 (Office of Titles Diagram 34414), respectively.
- (b) The whole of Saint Brendan Drive, plus widenings commencing from the southern side of Oceanic Drive and extending southwards through part of Swan Location 1911 along the eastern boundary of Lot 1 of Location 1911 (Office of Titles Diagram 34414) and onward to its terminus within that location.

(Public Plan Perth 2000 07.26.)

And whereas the Councils have requested closure of the said streets; and whereas the Governor in Executive Council has approved these requests; it is notified that the said streets are hereby closed.

B. L. O'HALLORAN, Under Secretary for Lands.

LOCAL GOVERNMENT ACT, 1960-1979.

Department of Lands and Surveys, Perth, 29th February, 1980.

IT is hereby declared that, pursuant to the resolution of the City of Gosnells passed at a meeting of the Council held on or about 13th June, 1979, the undermentioned lands have been set apart, taken, or resumed under section 17 of the Public Works Act, 1902, for the purpose of a new road, that is to say:—

Gosnells.

1933/79 (R.6104).

Road No. 16363 (Westfield Street). (i) A strip of land 20.12 metres wide commencing at a line in prolongation southwestward of the northwestern boundary of Lot 151 of Canning Location 14a (Land Titles Office Plan 11682) and extending as surveyed southeastward along the southwestern boundary of that lot thence eastward along the southern boundary of Lots 58, 57, 56 and 55 all of Location 14A (Plan 9666) to terminate at a line in prolongation southward of the eastern boundary of the lastmentioned lot.

- (ii) (Widening of Part). That portion of Canning Location 14a as delineated and coloured dark brown on Lands and Surveys Diagram 83624.
- 22 square metres being resumed from Canning Location 14a.

(Public Plan F64-4.)

IT is hereby declared that, pursuant to the resolution of the Shire of Dalwallinu passed at a meeting of the Council held on or about 30th September, 1977, and 28th November, 1979, the undermentioned lands have been set apart, taken, or resumed under section 17 of the Public Works Act, 1902, for the purpose of a new road, that is to say:—

Dalwallinu.

2519/77 (R.6112).

Road No. 9184 (Extension). (i) A strip of land 20.12 metres wide commencing at the southern terminus of the present road at a line in prolongation eastward of the southern boundary of Ninghan Location 2792 and extending as surveyed southward along part of the western boundary of Location 2165 and the westernmost western boundary of Location 2541 thence eastward along the westernmost southern boundary of that location thence again southward along the southernmost western boundary of the said location thence again eastward along part of the southernmost southern boundary of the said location to terminate at the westernmost western boundary of Location 2647.

(ii) (Deviation of Part). A strip of land varying in width leaving the southern side of the present road at the northern boundary of Location 2555 and extending as delineated and coloured dark brown on Lands and Surveys Diagram 82742 southeastward through that location to rejoin the western side of the present road at the eastern boundary of the aforementioned location.

(iii) (Widenings of Parts). Those portions of Ninghan Location 2541 as delineated and coloured dark brown on Lands and Surveys Diagram 82742.

1.744 8 hectares being resumed from Ninghan Location 2541.

 $4\,807$ square metres being resumed from Ninghan Location 2555.

(Public Plan 65/80 C/3,)

IT is hereby declared that, pursuant to the resolution of the Shire of Dardanup passed at a meeting of the Council held on or about 8th March, 1979, the undermentioned lands have been set apart, taken, or resumed under section 17 of the Public Works Act, 1902, for the purpose of a new road, that is to say:—

Dardanup.

4216/68 (R.6118),

Road No. 179 (Harris Road) (Widening of Part). That portion of Collie Agricultural Area Lot 37 as delineated and coloured dark brown on Lands and Surveys Diagram 83626.

449 square metres being resumed from Collie Agricultural Area Lot 37.

(Public Plan B103-4.)

IT is hereby declared that, pursuant to the resolution of the Shire of Dowerin passed at a meeting of the Council held on or about 20th November, 1979 the undermentioned lands have been set apart, taken, or resumed under section 17 of the Public Works Act, 1902, for the purpose of a new road, that is to say:—

Dowerin.

2215/78 (R.6073).

Road No. 16337. (i) A strip of land varying in width commencing at a line in prolongation northeastward of the southeastern boundary of Manmanning Lot 34 (Reserve No. 20450) and extending as surveyed southeastward along the southwestern boundaries of the Manmanning Station Yard to terminate at a line in prolongation southwestward of the southernmost southeastern boundary of the said station yard.

(ii) (Deviation). A strip of land leaving the southwestern side of the present road and extending as delineated and coloured mid brown on Lands and Surveys Diagram 83517 generally southeastward through vacant Crown land to rejoin the southwestern side of the said road.

(Public Plan Manmanning Townsite.)

IT is hereby declared that, pursuant to the resolution of the Shire of Esperance passed at a meeting of the Council held on or about 5th December, 1977 the undermentioned lands have been set apart, taken, or resumed under section 17 of the Public Works Act, 1902, for the purpose of a new road, that is to say:—

Esperance.

1506/78 (R.6119).

Road No. 16374 (Yates Road). (i) A strip of land 40 metres wide commencing at the southern side of a surveyed road (Speedingup Road East) at the northeastern corner of Esperance Location 1785 and extending, as surveyed, southeastward along the northeastern boundary of that Location to terminate at a line in prolongation eastward of the southern boundary of the said location.

(ii) (Widening of Part). That portion of Esperance Location 1784 (Reserve No. 26329) as delineated and coloured dark brown on Lands and Surveys Diagram 83152.

Reserve No. 26329 is hereby reduced by 2 301 square metres.

(Public Plan 423/80 and 402/80 E1 & E4.)

IT is hereby declared that, pursuant to the resolution of the Shire of Gnowangerup passed at a meeting of the Council held on or about 24th May, 1978 the undermentioned lands have been set apart, taken, or resumed under section 17 of the Public Works Act, 1902, for the purpose of a new road, that is to say:—

Gnowangerup.

2393/78 (MR 1223) MRD 42/258-A.

Road No. 10249 (Gnowangerup-Jerramungup Road). (i) (Extension). A strip of land, 20.12 metres wide, commencing at the southern terminus of the present road at the northeastern corner of Plantagenet Location 2593 and extending as surveyed, southeastward along the northeastern boundaries of that Location and Lot 1 of Location 2593 (Land Titles Office Diagram 27656) to terminate at a line in prolongation northeastward of the northwestern boundary of the said Lot 1.

(ii) (Widenings of Parts). Those portions of Plantagenet Locations 1656 and 2594 as delineated and coloured dark brown on Lands and Surveys Diagram 83687.

770 square metres being resumed from Plantagenet Location 1656.

 $840\ \mathrm{square}\ \mathrm{metres}\ \mathrm{being}\ \mathrm{resumed}\ \mathrm{from}\ \mathrm{Plantage-}$ net Location 2594.

(Notice of intention to Resume gazetted $28 \, \mathrm{th}$ September, 1979.)

(Public Plan Kebaringup NE 1:25 000.)

IT is hereby declared that, pursuant to the resolution of the Shire of Kent passed at a meeting of the Council held on or about 29th February, 1975 the undermentioned lands have been set apart, taken, or resumed under section 17 of the Public Works Act, 1902, for the purpose of a new road, that is to say:—

Kent.

733/13 (R.6117).

Road No. 14327 (Bin Road) (Extension). A strip of land, varying in width commencing at the northern side of the present road at the southernmost southwestern corner of Kojonup Location 8867 and extending as delineated and coloured mid brown on Lands and Surveys Diagram 83675 northwestward along the southwestern boundary of that Location thence westward along the southern boundary of Location 9199 (Reserve No. 35949) to terminate at a line in prolongation southwestward of the northwestern boundary of that Reserve.

(Public Plan Nyabing Townsite,)

IT is hereby declared that, pursuant to the resolution of the Shire of Meekatharra passed at a meeting of the Council held on or about 14th December, 1979 the undermentioned lands have been set apart, taken, or resumed under section 17 of the Public Works Act, 1902, for the purpose of a new road, that is to say:—

Meekatharra.

1486/78 (R.6121).

Road No. 703 (Great Northern Highway) (Widenings of Part). Those portions of vacant Crown land and Reserve No. 15815 as delineated and coloured mid and dark brown on Lands and Surveys Diagram 83647.

Reserve No. 15815 is hereby reduced by 7004 square metres, accordingly.

(Public Plan Meekatharra Townsite.)

IT is hereby declared that, pursuant to the resolution of the Shire of Ravensthorpe passed at a meeting of the Council held on or about 25th July, 1979 the undermentioned lands have been set apart, taken, or resumed under section 17 of the Public Works Act, 1902, for the purpose of a new road, that is to say:—

Ravensthorpe.

2373/79 (R.6105).

Road No. 16364 (Chapman Street). A strip of land 30 metres wide, widening at its commencement and terminus commencing at the southeastern side

of a surveyed road (Reynolds Street) at the western corner of Hopetoun Lot 284 and extending as delineated and coloured mid brown on Lands and Surveys Diagram 83664 southeastward along the southwestern boundary of that lot to terminate at the northwestern side of a surveyed road (Esplande) at the southernmost southeastern corner of Lot 284.

18 square metres being resumed from Hopetoun Lot 284.

 $1\,672$ square metres being resumed from Hopetoun Lot 285.

(Public Plan Hopetoun Townsite.)

IT is hereby declared that, pursuant to the resolution of the Shire of Toodyay passed at a meeting of the Council held on or about 3rd November, 1978 the undermentioned lands have been set apart, taken, or resumed under section 17 of the Public Works Act, 1902, for the purpose of a new road, that is to say:—

Toodyay.

3472/78 (R.6120).

Road No. 16199 (River Road) (Widening of Part). That portion of Avon Location 13 as delineated and coloured dark brown on Lands and Surveys Diagram 83678.

538 square metres being resumed from Avon Location 13.

(Public Plan Toodyay Regional 2.6.)

IT is hereby declared that, pursuant to the resolution of the Shire of Wyndham-East Kimberley passed at a meeting of the Council held on or about 14th August, 1979 the undermentioned lands have been set apart, taken, or resumed under section 17 of the Public Works Act, 1902, for the purpose of a new road, that is to say:—

Wyndham-East Kimberley.

3065/64 (R.6122).

Road No. 15066 (Duncan Highway) (Widenings of Part). Those portions of vacant Crown land as delineated and shown coloured dark brown on Lands and Surveys Miscellaneous Diagram No. 31.

(Public Plan Deception Range NE 1:25 000.)

And whereas His Excellency the Governor has declared that the said lands have been set apart, taken, or resumed for the purpose of the said roads, and that plans of the said lands might be inspected at the Department of Lands and Surveys, Perth, it is hereby notified that the lands described above are roads within the meaning of the Local Government Act, 1960, subject to the provisions of the said Act.

Dated this 20th day of February, 1980.

By Order of His Excellency.

D. J. WORDSWORTH, Minister for Lands.

Forests Department, Perth, 25th February, 1980.

HIS Excellency the Governor in Council has approved the following:—

Appointments-

Robertson, D. I.—Forest Guard LF.2, Forests Department, as from the 7th January, 1980.

Cole, A. P.—Technical Assistant LF.3, Forests Department, as from 7th January, 1980.

Polanda, M. A.—Clerical Assistant F.C2, Forests Department, as from 16th November, 1979.

Bartuccio, E. M.—Laboratory Assistant, F.L1, Forests Department, as from 3rd December, 1979.

Mairata, S.—Technical Assistant LF.3, Forests Department, as from 10th December, 1979.

Muir, C. D.—Clerk/Typist L.F1 (F), Forests Department, as from 3rd December, 1979.

Resignations-

Vickers, L.—Laboratory Assistant, FL.1, Forests Department, as from the close of business 14th December, 1979.

Liddelow, J. E.—Laboratory Assistant, FL.1, Forests Department, as from the close of business 14th December, 1979.

Promotions-

Gibellini, S. A.—Clerk/Typist LF.1 (F) to the position of Clerical Assistant F.C2, Forests Department, as from 23rd November, 1979.

Wood, T. H.—Assistant Forester LF.4 to the position of Forester LF.5/6, Forests Department as from 26th November, 1979.

Retirements-

Ashcroft, A. J.—Senior Forester LF.8 as from the close of business on 28th December, 1979.

> B. J. BEGGS, Conservator of Forests.

TOWN PLANNING AND DEVELOPMENT ACT, 1928 (AS AMENDED).

Advertisement of Approved Town Planning Scheme Amendment.

City of Canning Town Planning Scheme No. 16— Amendment No. 167.

T.P.B. 853/2/16/18, Pt. 167.

Tr. is hereby notified for public information, in accordance with section 7 of the Town Planning and Development Act, 1928 (as amended) that the Minister for Urban Development and Town Planning approved the City of Canning Town Planning Scheme Amendment on the 18th February, 1980, for the purpose of amending the Scheme Text definition of Veterinary Clinic as follows:—

Delete the existing definition of Veterinary Clinic, and insert:—

Veterinary Clinic—means a building in which a Veterinary Surgeon or Veterinarian treats the minor ailments of domestic animals and household pets as outpatients. No patients may remain on the premises overnight, unless:

- (a) for the purpose of post-operative recovery;
- (b) the Veterinary Surgeon's residence is adjacent to the Clinic, unless the Clinic is not in a Residential Zone; and
- (c) the Clinic has obtained Council's approval to keep animals overnight for the purpose of post-operative recovery.

E. CLARK.

Mayor.

N. I. DAWKINS, Town Clerk.

TOWN PLANNING AND DEVELOPMENT ACT, 1928 (AS AMENDED).

Notice that a Town Planning Scheme Amendment has been Prepared and is Available for Inspection.

City of Canning Town Planning Scheme No. 16—Amendment No. 182.

T.P.B. 853/2/16/18, Pt. 182.

NOTICE is hereby given that the Council of the City of Canning in pursuance of its powers under the Town Planning and Development Act, 1928 (as amended) has prepared a Town Planning Scheme amendment for the purpose of rezoning Lot 82, Canning Location 21, Bannister Road, Canning Vale, from "Rural" to "General Industry, Controlled Access Highway and Important Regional Road".

plans and documents setting out and All plans and documents setting out and explaining the amendment have been deposited at Council Offices, 1317 Albany Highway, Cannington and will be open for inspection without charge during the hours of 9.00 a.m. to 4.00 p.m. on all days of the week except Saturdays, Sundays and Public Holidays until and including the 29th May, 1980. The plans and documents have also been deposited at the office of the Town Planning Department, Perth and will similarly be open for inspection for the same period between the hours of 10 a.m. and 4 n.m.

of 10 a.m. and 4 p.m.

Any person who desires to make a submission on the amendment should make the submission in writing in the form prescribed by the regulations and lodge it with The Town Clerk, Canning City Council, 1317 Albany Highway, Cannington, W.A. 6107, on or before the 29th May, 1980.

N. I. DAWKINS, Town Clerk.

TOWN PLANNING AND DEVELOPMENT ACT, 1928 (AS AMENDED).

Advertisement of Approved Town Planning Scheme Amendment.

City of Canning Town Planning Scheme No. 30—Amendment No. 4.

T.P.B. 853/2/16/33, Pt. 4, Vol. 2.

IT is hereby notified for public information, in accordance with section 7 of the Town Planning and Development Act, 1928 (as amended) that the Min-Development Act, 1928 (as amended) that the Minister for Urban Development and Town Planning approved the City of Canning Town Planning Scheme Amendment on the 18th February, 1980, for the purpose of including Lots 1224 to 1228 inclusive, and Part Lots 1229 and 1230 from the Council Development (Resumption Scheme) Area and including it in the Private Development (Guided Development Scheme) Area, as depicted on the amending plan adopted by Council on 11th September, 1978, and approved by the Minister for Urban Development and Town Planning; and amending the Scheme Text to allow for equitable distribution of Scheme Costs. The full text of the Amendment is set out in the Schedule annexed Amendment is set out in the Schedule annexed

E. CLARK,

Mayor.

N. I. DAWKINS, Town Clerk.

Schedule.

TOWN PLANNING AND DEVELOPMENT ACT, 1928 (AS AMENDED).

City of Canning.

Town Planning Development Scheme No. 30-Riley Road Development Scheme-Amendment No. 4.

THE Canning City Council under and by virtue of The Calming City Country that he half by the the powers conferred upon it in that behalf by the Town Planning and Development Act, 1928 (as amended), and the Metropolitan Region Town Planning Scheme Act, 1959 (as amended), hereby amends the above Town Planning Scheme, as follows: lows:-

- Scheme Map—Alterations as shown on Plan T.P.S. 30. Drg. 78.97.
- B. Scheme Text.
 - 1. Clause 4-amend as follows:-
 - (a) Insert subclause number "(1)" after the Clause number "4".
 - (b) Insert new subclause number (2), as follows:
 - "(2) The areas shown shaded grey with a red border on the Scheme Map are herein referred to as Private Development Area No. 1, and the area shown shaded grey with a blue border on the Scheme Map is herein referred to as Private Development Area No. 2".

- 2. Clause 9-amend as follows:-
 - (a) Insert subclause number "(1)" after the Clause number "9".
 - (b) Line 1, delete the word "the".
 - (c) Line 2, insert the passage "No. 1" after the word "Area".
 - (d) Insert new subclause number (2), as follows:-
 - "(2) Owners of land in Private Development Area No. 2 shall except insofar as Scheme 24 has been modified by this Scheme comply with and observe the provisions of Scheme 24".
- 3. Clause 11—delete the words "Willeri Drive and Apsley Road" in lines 6 and 7 of paragraph (b): substitute the words "and Willeri Drive".

4. Clause 14---

- (a) Subclause (1), paragraph (a)—after the word "Scheme" in line5, insert "less the amount payable by the owners of land in Private Development Area No. 2 under Clause 15 (6) hereof".
- (b) Subclause (2)—after the word "Five" in line 5, insert the words "(other than lots situated in Private Development Area No. 2)".
- (c) Subclause (2), lines 7 and 8—delete the words ", of Willeri Drive and Apsley Road", and substitute "and of Willeri Drive".
- (d) Add new subclauses (6) and (7) as follows:-
 - "(6) Each owner of land within Private Development Area No. 2 shall pay to the Council that proportion of the cost of the construction and drainage of Vahland Avenue as if it had been of a single as if it had been of a single carriageway only as the total area of his land in Private Development Area No. 2 capable of being subdivided and used for any of the purposes specified in paragraph (a) of subclause (3) hereof bears to that portion of the contributing area as is west of Willeri ing area as is west of Willeri Drive.
 - (7) Each owner of land within Private Development Area No. 2 shall pay to the Council that proportion of the administration costs referred to in paragraph (a) of subclause (1) hereof that have been incurred up to the date of publication in the Govern-ment Gazette of Amendment No. 4 to the Scheme as the total area of his land in Private Development Area No. 2 capable of being subdivided and used for any of the purand used for any of the purposes specified in paragraph (a) of subclause (3) bears to the total area of land in the Council Development Area capable of being subdivided and used for those purposes".
- 5. Clause 21—paragraph (c), line 3 —delete "(a) (i)", substitute "(1) (a)". 6. Clause 41—delete existing Clause,
- and substitute:-
 - "41. The land shown as "Homestore" within the Council Development Area on the Scheme Map shall be retained by the Council and the Council shall credit the Scheme with

the value thereof. The said land shall be valued as land used for residential purposes as at the date of final approval by the Town Planning Board of the Plan of Survey of the lot. The Council shall submit the said land for sale at such times and in such manner as it thinks fit to a purchaser who will agree to erect a building capable of being used for a homestore of a design and within the time agreed by the Council. If after two years from the date on which the Scheme is published in the Government Gazette or if after an alternative date which the Council may from time to time nominate the said land remains vested or has been revested in the Council it may be used for residential or group housing purposes and has the Council accordingly. Any profits arising from the sale of the said land shall be expended by the Council on facilities within the community facilities Scheme Area".

7. Insert new Clause 41A after Clause 41, as follows:-

"41A. (1) The owner of the land shown as "Homestore" in Private De-velopment Area No. 2 (in this clause referred to as "the homestore") shall enter into a legal agreement with the Council in order to effect certain exchanges of land to enable the homestore to be transferred to the Council.

- (2) The Coucil may dispose of the homestore in such manner as it sees fit. In the event of the homestore being disposed of for the purpose of developing a homestore building thereon, the Council shall cause to have the homestore valued. For the purpose of this clause the value shall be on the basis of a residential zone and the date of valuation shall be the date of disposal of the homestore. In the event of the actual sum for which the homestore is to be or has been disposed of exceeding the said residential value, the Council shall expend such excess on Scheme Area". within
- 8. Insert new Clause 44A and Heading after Clause 44, as follows:-

Deviation of Apsley Road.

- 44A. (1) When portion of Apsley Road has been closed in manner provided by Scheme 24 the Council may transfer or cause to be transferred to or vested in the owners of adjoining land the whole or such portion of the closed road as it thinks fit for such consideration and upon such terms and conditions as it thinks fit.
- (2) Any money received by the Council pursuant to subclause (1) hereof shall be applied first in reimbursing the Council in respect of all (if any) expenses incurred by it in connection with the acquisition of the closed road and the balance (if any) shall be dealt with in manner provided by Scheme 24.

TOWN PLANNING AND DEVELOPMENT ACT, 1928 (AS AMENDED).

Advertisement of Approved Town Planning Scheme Amendment.

City of Cockburn District Zoning Scheme No. 1-Amendment No. 87.

T.P.B. 853/2/23/5, Pt. 87.

IT is hereby notified for public information, in accordance with section 7 of the Town Planning and Development Act, 1928 (as amended) that the Minister for Urban Development and Town

Planning approved the City of Cockburn Town Planning Scheme Amendment on the 18th February, 1980, for the purpose of amending the Scheme Text to allow alteration to the subdivisional design for Jandakot AA Part Lot 219 Tapper Road, Janda-kot, by deleting from Appendix VIII, Provision (1) in column (d) and substituting in its stead the following new provision:

(1) Subdivision shall be in accordance with the Subdivision Plan, Map No. 21.BB and Map No. 21.BB shall form part of the Scheme.

D. F. MIGUEL, Mayor.

A. J. ARMAREGO, Town Clerk.

TOWN PLANNING AND DEVELOPMENT ACT, 1928 (AS AMENDED).

Advertisement of Approved Town Planning Scheme Amendment.

City of Fremantle Town Planning Scheme No. 2-Amendment No. 69A.

T.P.B. 853/2/5/4, Pt. 69.

T.P.B. 853/2/5/4, Pt. 69.

IT is hereby notified for public information, in accordance with section 7 of the Town Planning and Development Act, 1928 (as amended) that the Minister for Urban Development and Town Planning approved the City of Fremantle Town Planning Scheme Amendment on the 18th February, 1980, for the purpose of rezoning those lots occupied by residential dwellings and private club within the area bounded by Howard Street, South Terrace, King William Street and Marine Terrace, from "Warehousing" to "GR4" as depicted on the amending plan adopted by Council on 20th November, 1978, and approved by the Minister for Urban Development and Town Planning.

W. A. McKENZIE,

W. A. McKENZIE, Mayor. S. W. PARKS, Town Clerk.

TOWN PLANNING AND DEVELOPMENT ACT, 1928 (AS AMENDED).

Notice that a Town Planning Scheme Amendment has been Prepared and is Available for Inspection.

City of Fremantle Town Planning Scheme No. 2—Amendment No. 92.

T.P.B. 853/2/5/4, Pt. 92.

NOTICE is hereby given that the Council of the City of Fremantle in pursuance of its powers under the Town Planning and Development Act, 1928 (as amended) has prepared a Town Planning Scheme amendment for the purpose of amending the Scheme Text by including provisions to control the site development of factory units.

All plans and documents setting out and explaining the amendment have been deposited at Council Offices, corner William and Newman Streets, Fremantle, and will be open for inspection without charge during the hours of 8.30 a.m. to 5.00 p.m. on all days of the week except Saturdays, Sundays and Public Holidays until and including the 9th April, 1980.

The plans and documents have also been deposited at the office of the Town Planning Department, Perth and will similarly be open for inspection for the same period between the hours of 10 a.m. and 4 p.m.

Any person who desires to make a submission on the amendment should make the submission in writing in the form prescribed by the regulations and lodge it with The Town Clerk, Fremantle City Council, P.O. Box 807, Fremantle, W.A. 6160, on or before the 9th April, 1980.

S. W. PARKS, Town Clerk. TOWN PLANNING AND DEVELOPMENT ACT, 1928 (AS AMENDED).

Advertisement of Approved Town Planning Scheme Amendment.

City of Stirling District Planning Scheme—Amendment No. 80.

T.P.B. 853/2/20, Pt. 80.

IT is hereby notified for public information, in accordance with section 7 of the Town Planning and Development Act, 1928 (as amended) that the Minister for Urban Development and Town Planning approved the City of Stirling Town Planning Scheme Amendment on the 18th February, 1980, for the purpose of rezoning portions of Herdsman Lake Lots 388, 389, 407, 415 and 419, Lots 1, 2 and 19 of Swan Location 968 and Recreation Reserve 28763, from "General Residential GR4, Regional Open Space and Industrial" to "Important Regional Road, Regional Open Space and Industrial" as depicted on the amending plan adopted by Council on 5th September, 1978, and approved by the Minister for Urban Development and Town Planning.

G. J. BURKETT,
Mayor.
M. G. SARGANT,
Town Clerk.

TOWN PLANNING AND DEVELOPMENT ACT, 1928 (AS AMENDED).

Notice that a Town Planning Scheme Amendment has been Prepared and is Available for Inspection.

City of Stirling District Town Planning Scheme—Amendment No. 141.

T.P.B. 853/2/20, Pt. 141.

NOTICE is hereby given that the Council of the City of Stirling in pursuance of its powers under the Town Planning and Development Act, 1928 (as amended) has prepared a Town Planning Scheme amendment for the purpose of rezoning Lots 7, 8, 9, 10 and 11, Swan Location 1297, Doric Street, Scarborough, from "Service Station" to "Business".

All plans and documents setting out and explaining the amendment have been deposited at Council Offices, Hertha Road, Stirling, and will be open for inspection without charge during the hours of 9.00 a.m. to 4.00 p.m. on all days of the week except Saturdays, Sundays and Public Holidays until and including the 9th April, 1980.

The plans and documents have also been deposited at the office of the Town Planning Department, Perth and will similarly be open for inspection for the same period between the hours of 10 a.m. and 4 p.m.

Any person who desires to make a submission on the amendment should make the submission in writing in the form prescribed by the regulations and lodge it with the Town Clerk, Stirling City Council, Hertha Road, Stirling, W.A. 6021, on or before the 9th April, 1980.

M. G. SARGANT, Town Clerk.

TOWN PLANNING AND DEVELOPMENT ACT, 1928 (AS AMENDED).

Advertisement of Approved Town Planning Scheme Amendment.

Town of Kwinana Town Planning Scheme No. 1—Amendment No. 21.

T.P.B. 853/2/26/1, Pt. 21.

T.P.B. 835/2/26/1, Pt. 21.

IT is hereby notified for public information, in accordance with section 7 of the Town Planning and Development Act, 1928 (as amended) that the Minister for Urban Development and Town Planning approved the Town of Kwinana Town Planning Scheme Amendment on the 18th February, 1980, for the purpose of amending the Scheme Text in

Schedule 2, by deleting from Provision (1) in Column (b) of the Provision relating to Special Rural Zone No. 2, the words "Plan of Subdivision No. 1" and substituting "Plan of Subdivision No. 1A".

F. G. J. BAKER, Mayor. L. G. BAKER, Town Clerk.

TOWN PLANNING AND DEVELOPMENT ACT, 1928 (AS AMENDED).

Notice that a Town Planning Scheme Amendment has been Prepared and is Available for Inspection.

Shire of Esperance Town Planning Scheme No. 16—Amendment No. 33.

T.P.B. 853/11/6/11, Pt. 33.

NOTICE is hereby given that the Esperance Shire Council in pursuance of its powers under the Town Planning and Development Act, 1928 (as amended) has prepared a Town Planning Scheme amendment for the purpose of amending the Scheme Text by adding to the Special Use Zones Schedule of Town Lot 24, corner Andrew Street and The Esplanade with permitted use—service station, eating house, laundry and car wash.

All plans and documents setting out and explaining the amendment have been deposited at Council Offices, Esperance, and will be open for inspection without charge during the hours of 10.00 a.m. to 4.00 p.m. on all days of the week except Saturdays, Sundays and Public Holidays until and including the 28th March, 1980.

The plans and documents have also been deposited at the office of the Town Planning Department, Perth and will similarly be open for inspection for the same period between the hours of 10 a.m. and 4 p.m.

Any person who desires to make a submission on the amendment should make the submission in writing in the form prescribed by the regulations and lodge it with the Shire Clerk, Esperance Shire Council, P.O. Box 507, Esperance, W.A. 6450, on or before the 28th March, 1980.

E. L. CHOWN, Shire Clerk.

TOWN PLANNING AND DEVELOPMENT ACT, 1928 (AS AMENDED).

Shire of Irwin.

Interim Development Order No. 3.

T.P.B. 26/3/9/1.

NOTICE is hereby given that in accordance with the provisions of subsection (2) of section 7B of the Town Planning and Development Act, 1928 (as amended), and by direction of the Minister for Urban Development and Town Planning a summary as set out hereunder of the Irwin Shire Council Interim Development Order No. 3 made pursuant to the provisions of section 7B of that Act is published for general information.

The Minister for Urban Development and Town Planning has made copies of this Order available for inspection by any person free of charge at the offices of the Town Planning Board, Oakleigh Building, 22 St. George's Terrace, Perth, and at the offices of the Irwin Shire Council during normal office hours.

${\tt SUMMARY}.$

- 1. The Shire of Irwin Interim Development Order No. 3 contains provisions inter alia:
 - (a) That the Order applies to that part of the Shire of Irwin specified in the Order.
 - (b) That, subject as therein stated, the Irwin Shire Council is the authority responsible for its administration.

- (c) That the carrying out of certain development on land within the scope of the Order without approval as stated therein is prohibited.
- (d) Relating to the application for, and grant of approval for, development other than development permitted by the Order.
- (e) Relating to development by a public authority.
- (f) Relating to certain development permitted by this Order.
- (g) Relating to the continuance of the lawful use of land and buildings.
- (h) Relating to appeals against refusal of approval for development or against conditions subject to which approval to carry out development is granted.
- 2. The Order has effect from and after the publication of this Summary in the Government Gazette.

J. PICKERING, Shire Clerk.

TOWN PLANNING AND DEVELOPMENT ACT, 1928 (AS AMENDED).

Notice That a Town Planning Scheme Amendment has been Prepared and is Available for Inspection.

Shire of Kalamunda District Town Planning Scheme—Amendment No. 96.

T.P.B. 853/2/24/13, Pt. 96.

NOTICE is hereby given that the Kalamunda Shire Council in pursuance of its powers under the Town Planning and Development Act, 1928 (as amended), has prepared a Town Planning Scheme amendment for the purpose of rezoning Lots 2, 60 and Part Lot 229, Swan Location 2894 Hale Road/Dawson Avenue, Forrestfield, from "Urban Development" to "General Residential 4".

All plans and documents setting out and explaining the amendment have been deposited at Council Offices, 2 Railway Road, Kalamunda, and will be open for inspection without charge during the hours of 9.00 a.m. to 4.30 p.m. on all days of the week except Saturdays, Sundays and public holidays until and including the 28th March, 1980.

The plans and documents have also been deposited at the office of the Town Planning Department, Perth, and will similarly be open for inspection for the same period between the hours of 10 a.m. and 4 p.m.

Any person who desires to make a submission on the amendment should make the submission in writing in the form prescribed by the regulations and lodge it with the Shire Clerk, Kalamunda Shire Council, 2 Railway Road, Kalamunda, W.A. 6076, on or before the 28th March, 1980.

E. H. KELLY, Shire Clerk.

TOWN PLANNING AND DEVELOPMENT ACT, 1928 (AS AMENDED).

Shire of Mandurah.

Interim Development Order No. 6.

T.P.B. 26/6/13/1.

NOTICE is hereby given that in accordance with the provisions of subsection (2) of section 7B of the Town Planning and Development Act, 1928 (as amended), and by direction of the Minister for Urban Development and Town Planning a summary as set out hereunder of the Mandurah Shire Council Interim Development Order No. 6 made pursuant to the provisions of section 7B of that Act is published for general information.

The Minister for Urban Development and Town Planning has made copies of this Order available for inspection by any person free of charge at the offices of the Town Planning Board, Oakleigh Building, 22 St. George's Terrace, Perth, and at the offices of the Mandurah Shire Council during normal office hours.

SUMMARY.

- 1. The Shire of Mandurah Interim Development Order No. 6 contains provisions inter alia:
 - (a) That the Order applies to that part of the Shire of Mandurah specified in the Order.
 - (b) That, subject as therein stated, the Mandurah Shire Council is the authority responsible for its administration,
 - (c) That the carrying out of certain development on land within the scope of the Order without approval as stated therein is prohibited.
 - (d) Relating to the application for, and grant of approval for, development other than development permitted by the Order.
 - (e) Relating to development by a public auth-
 - (f) Relating to certain development permitted by this Order.
 - (g) Relating to the continuance of the lawful use of land and buildings.
 - (h) Relating to appeals against refusal of approval for development or against conditions subject to which approval to carry out development is granted.
- 2. The Order has effect from and after the publication of this Summary in the Government Gazette.

K. W. DONOHOE, Shire Clerk.

TOWN PLANNING AND DEVELOPMENT ACT, 1928 (AS AMENDED).

Notice That a Town Planning Scheme Amendment has been Prepared and is available for Inspection.

Shire of Mandurah Town Planning Scheme No. 1— Amendment No. 81.

T.P.B. 853/6/13/1, Pt. 81.

NOTICE is hereby given that the Mandurah Shire Council in pursuance of its powers under the Town Planning and Development Act, 1928 (as amended), has prepared a Town Planning Scheme amendment for the purpose of rezoning portion of Part Lot 152 of Cockburn Sound Location 16, from "Residential B" to "Residential C".

All plans and documents setting out and explaining the amendment have been deposited at Council Offices, Mandurah Terrace, Mandurah, and will be open for inspection without charge during the hours of 9.00 a.m. to 4.00 p.m. on all days of the week except Saturdays, Sundays and public holidays until and including the 28th March, 1980.

The plans and documents have also been deposited at the office of the Town Planning Department, Perth, and will similarly be open for inspection for the same period between the hours of 10 a.m. and 4 p.m.

Any person who desires to make a submission on the amendment should make the submission in writing in the form prescribed by the regulations and lodge it with the Shire Clerk, Mandurah Shire Council, P.O. Box 210, Mandurah, W.A. 6210, on or before the 28th March, 1980.

> K. W. DONOHOE, Shire Clerk.

TOWN PLANNING AND DEVELOPMENT ACT, 1928 (AS AMENDED).

Notice that a Town Planning Scheme Amendment has been Prepared and is Available for Inspection. Shire of Serpentine-Jarrahdale Town Planning Scheme No. 1—Amendment No. 7.

T.P.B. 853/2/29/1, Pt. 7.

NOTICE is hereby given that the Serpentine-Jarrahdale Shire Council in pursuance of its powers under the Town Planning and Development Act, 1928 (as amended) has prepared a Town Planning Scheme amendment for the purpose of rezoning Serpentine AA Part Lot 25, Part Lot 27 and Lot 45, Cockburn Sound Location 342, Part Lot 1 and Lot 2, 399, Part 389, Part 492, Part 548 and Lot 549, Galvin Road, Mundijong, from "Rural" to "Special Rural" and including Special Provisions relating to this land in the Scheme Text.

All plans and documents setting out and explaining the amendment have been deposited at Council Offices, Paterson Street, Mundijong, and will be open for inspection without charge during the hours of 8.30 a.m. to 4.30 p.m. on all days of the week except Saturdays, Sundays and Public Holidays until and including the 14th April, 1980.

The plans and documents have also been deposited at the office of the Town Planning Department, Perth and will similarly be open for inspection for the same period between the hours of 10 a.m. and 4 p.m.

Any person who desires to make a submission on the amendment should make the submission in writing in the form prescribed by the regulations and lodge it with The Shire Clerk, Serpentine-Jarrahdale Shire Council, Paterson Street, Mundijong, W.A. 6202, on or before the 14th April, 1980.

L. E. MANN, Shire Clerk.

TOWN PLANNING AND DEVELOPMENT ACT, 1928 (AS AMENDED).

Advertisement of Approved Town Planning Scheme Amendment.

Shire of Wanneroo Town Planning Scheme No. 1—Amendment Nos. 105 and 156.

T.P.B. 853/2/30/1, Pts. 105 and 156.

IT is hereby notified for public information, in accordance with section 7 of the Town Planning and Development Act, 1928 (as amended) that the Minister for Urban Development and Town Planning approved the Shire of Wanneroo Town Planning Scheme Amendment on the 18th February, 1980, for the purpose of:—

Amendment No. 105-

- (i) Including the western part of Lot 7, Swan Location 2893 Wanneroo Road, Wanneroo, in a Special Zone for Additional Use for the sale of animal feeds, veterinary supplies and complementary lines, and annotating the Scheme Map accordingly as depicted on the amending plans dated 29th September, 1977.
- (ii) Inserting the following entry in Section 1—Special Zones (Additional Use) of Schedule I of the Scheme Text:

Street Particulars of Land Additional Use
Permitted
peroo Road/ Western part of Lot 7. The sale of anim

Wanneroo Road/ Calabrese Avenue Wanneroo

Western part of Lot 7, Swan Location 2893 The sale of animal feeds, veterinary supplies and complementary lines.

Amendment No. 156—Rezoning of Part Lot 83, Swan Location 1597, corner Gnangara Road and Mosey Street, Wanneroo, from "General Industrial" to "Tavern" as depicted on the amending plans adopted by Council on 27th June, 1979, and approved by the Minister for Urban Development and Town Planning.

C. J. SEARSON, President.

N. S. BENNETTS, Shire Clerk. TOWN PLANNING AND DEVELOPMENT ACT, 1928 (AS AMENDED).

Notice that a Modification has been made to a Town Planning Scheme and is Available for Inspection.

Town of Claremont Town Planning Scheme No. 1—Amendment No. 60.

T.P.B. 853-2-2-1 Pt. 60.

NOTICE is hereby given that the Claremont Town Council in pursuance of its powers under the Town Planning and Development Act, 1928 (as amended), has prepared a Town Planning Scheme with reference to No. 64a Victoria Avenue, Claremont—

for the purpose of rezoning Lot 1, Victoria Avenue, Claremont, from G.R.5, Group Housing to Special Zone—Restricted Use for the construction of three units,

and the following modification has been made to the said Town Planning Scheme—

variation of advertised plan.

All plans and documents setting out and explaining the Town Planning Scheme and the modification thereto have been deposited at Council Offices, 308 Stirling Highway, Claremont, and will be open for inspection without charge during the hours of 9 a.m. to 4 p.m. on all days of the week except Saturdays, Sundays and public holidays until and including the 24th March, 1980.

The plans and documents have been deposited at the office of the Town Planning Department, Perth, and will similarly be open for inspection for the same period between the hours of 10 a.m. and 4 p.m.

Any person who desires to make a submission on the modification to the Town Planning Scheme should make a submission in writing and lodge it with the Town Clerk, Claremont Town Council, 308 Stirling Highway, Claremont, on or before the 24th March, 1980.

D. E. JEFFERYS, Town Clerk.

METROPOLITAN REGION TOWN PLANNING SCHEME ACT, 1959-1976.

Metropolitan Region Scheme.

Amendment.

File 833/2/21/10; Amendment No. 291/33.

- 1. In accordance with the provisions of section 33 of the Metropolitan Region Town Planning Scheme Act, 1959-1976. The Metropolitan Region Planning Authority on the 21st November, 1979, resolved to amend the Metropolitan Region Scheme as referred to in the First Schedule hereto.
- 2. Copies of the maps that form part of the Scheme which is being amended are available for public inspection free of charge, during normal office hours from Monday to Friday inclusive of each week, except on public holidays, at the places mentioned in the Second Schedule hereto.
- 3. And please note that any person who feels aggrieved by the Amendment may appeal to the Minister for Urban Development and Town Planning against the Amendment in the prescribed form. Forms of Notice of Appeal are available at the places of exhibition and shall be lodged in duplicate with the Secretary, Metropolitan Region Planning Authority, 22 St. George's Terrace, Perth on or before Friday, 9th May, 1980.

H. R. P. DAVID, Secretary.

First Schedule.

The Metropolitan Region Scheme is amended pursuant to section 33 of the Metropolitan Region Town Planning Scheme Act, 1959-1976, by substituting Amendment Map Sheets Numbered 10/26 and 11/7 for those parts of Map Sheets Numbered 10 and 11.

The effect of the amendment is to define a revised alignment for the Northern Perimeter Highway Controlled Access Highway Reservation between the Beechboro/Gosnells CAH and the Great Northern Highway, and to establish a new alignment for the extension of Lord Street so it will pass east of Improvement Plan No. 8.

The Amendment is depicted on Metropolitan Region Planning Authority Plan Numbers 3.0254 and 4.0423, and is shown in more detail on supporting plans numbered 1.0893 to 1.0899 inclusive, and 1.0901.

Second Schedule.

Public Inspection:

- (1) Office of the Town Planning Department, 2nd Floor, Oakleigh Building, 22 St. George's Terrace, Perth.
- (2) Office of the municipality of the City of Perth, 27 St. George's Terrace, Perth.
- (3) Office of the municipality of the Shire of Swan, Great Northern Highway, Middle Swan.
- (4) The State Library, 40 James Street, Perth, between the hours of 9.00 a.m. and 9.45 p.m. Mondays to Saturdays, inclusive of each week and between 2.00 p.m. and 5.00 p.m. on Sundays.

METROPOLITAN REGION TOWN PLANNING SCHEME ACT, 1959-1976.

Mctropolitan Region Scheme.

Notice of Amendments.

File 833/2/1/3; Amendments 297/33, 298/33, 299/33, 301/33, 302/33.

- 1. In accordance with the provisions of section 33 of the Metropolitan Region Town Planning Scheme Act, 1959-1976, the Metropolitan Region Planning Authority on the 19th December, 1979, resolved to amend the Metropolitan Region Scheme as referred to in the First Schedule hereto.
- 2. Copies of the maps that form part of the Scheme which is being amended are available for public inspection free of charge, during normal office hours from Monday to Friday inclusive of each week, except on public holidays, at the places mentioned in the Second Schedule hereto.
- 3. And please note that any person who feels aggrieved by the Amendment may appeal to the Minister for Urban Development and Town Planning against the Amendment in the prescribed form. Forms of Notice of Appeal are available at the places of exhibition and shall be lodged in duplicate with the Secretary, Metropolitan Region Planning Authority, 22 St. George's Terrace, Perth, on or before Friday, 9th May, 1980.

H. R. P. DAVID, Secretary.

First Schedulc.

The purpose of the Amendments is to correct zoning and reservation anomalies between various Scheme Map Sheets as described hereunder. Amendment No. 297/33.

The subject land is shown Rural on Map Sheet No. 3, but forms part of a lot reserved for Parks and Recreation (Canning Stock Route R.O.S.) on adjoining Map Sheet No. 6.

The Amendment accordingly transfers the subject land from the Rural zone to the Reservation for Parks and Recreation as depicted on Map Sheet No. 3/6 (M.R.P.A. Plan No. 4.0452).

Amendment No. 298/33.

The subject land is zoned Rural on Map Sheet No. 6, but forms part of a lot zoned as State Forest adjoining Map Sheet No. 3 (State Forest No. 65).

The Amendment accordingly transfers the subject land from the Rural zone to the Reservation for State Forest as depicted on Map Sheet No. 6/4 (M.R.P.A. Plan No. 4.0426).

Amendment No. 299/33.

The subject land is zoned Rural on Map Shect No. 12, but forms part of a lot reserved for Parks and Recreation (Lake Leschenault R.O.S.) on adjoining Map Sheet No. 11.

The Amendment accordingly transfers the subject land from the Rural zone to the Reservation for Parks and Recreation as depicted on Map Sheet No. 12/2 (M.R.P.A. Plan No. 4.0451).

Amendment No. 301/33.

The subject land is zoned Urban Deferred on Map Sheet No. 22, but forms part of a lot zoned Rural on adjoining Map Sheet No. 25.

The Amendment accordingly transfers the subject land from the Urban Deferred to the Rural zone as depicted on Map Sheet No. 22/3 (M.R.P.A. Plan No. 4.0427).

Amendment No. 302/33.

The Amendment rationalises the reservation for Parks and Recreation boundaries for this part of the Serpentine National Park to conform to cadastral and Crown reserve boundaries, as depicted on Map Sheet Nos. 23/7, 24/2, 25/8 and 26/2 (Plan Nos. 4.0432, 4.0429, 4.0430, 4.0431 respectively).

Second Schedule.

Public Inspection:

- (1) Office of the Town Planning Department, 2nd Floor, Oakleigh Building, 22 St. George's Terrace, Perth. W.A. 6000.
- George's Terrace, Perth, W.A. 6000.

 (2) Office of the Municipality of the City of Perth, 27 St. George's Terrace, Perth, W.A. 6000.
- (3) The State Library, 40 James Street, Perth, W.A. 6000, between the hours of 9.00 a.m. and 9.45 p.m. Mondays to Saturdays, inclusive of each week and between 2.00 p.m. and 5.00 p.m. on Sundays.

PUBLIC WORKS DEPARTMENT

Tenders, closing at West Perth, at 2.30 p.m. on the dates mentioned hereunder, are invited for the following projects. Tenders are to be addressed to the Minister (either for Works or for Water Supply, Sewerage and Drainage, as indicated on the tender document).

C/- Contract Office Public Works Department, Dumas House, 2 Havelock Street, West Perth. Western Australia 6005.

and are to be endorsed as being a tender for the relevant project.

The highest, lowest, or any tender will not necessarly be accepted.

Contract No.	Project	Closing Date	Tender Documents now available at
ADQ1834	Shelley Primary School—Supply and Lay Carpet	4/3/80	P.W.D., A.D., Furniture Office, 16 King's Park Road West Perth
21914	The Rural and Industries Bank of W.A. Rockingham—Metal Strip Ceilings	4/3/80	P.W.D., West Perth
21915	Mukinbudin Hospital Repairs and Renovations	11/3/80	P.W.D., West Perth P.W.D., A.D., Merredin Police Station, Mukinbudin

PUBLIC WORKS DEPARTMENT—continued

Contract No.	Project	Closing Date	Tender Documents now Available at
21916	Harvey Agricultural High School—Farm Wing Roadways Reseal and Stormwater Upgrading	11/3/80	P.W.D., West Perth P.W.D., A.D., Bunbury
21917	Harvey Agricultural Senior High School—Farm Wing External and Internal Repairs and Renovations	11/3/80	P.W.D., West Perth P.W.D., A.D., Bunbury Clerk of Courts Harvey
21918	Carnarvon Police Station Air Conditioning	18/3/80	P.W.D., West Perth P.W.D., A.D., Geraldton P.W.D., A.D., Carnarvon
21919	La Grange Police Station and Quarters Erection	18/3/80	P.W.D., A.D., Carnatvon P.W.D., West Perth P.W.D., A.D., Derby P.W.D., A.D., Kununurra P.W.D., A.D., Pt Hedland
21920 21921	Perth Superannuation Building External Repairs and Cleaning Metropolitan Prison Complex Canning Vale—Medium Security	4/3/80 11/3/80	P.W.D., West Perth P.W.D., West Perth
21922	Unit Workshop Fire Service One Arm Point Police Station and Quarters Erection	18/3/80	P.W.D., West Perth P.W.D., A.D., Derby P.W.D., A.D., Kununurra
ADQ1852	Dept of Community Welfare "Nyandi" Gwynne Lea Cottage—3 Allen Court Bentley—Supply and Installation of Carpet	11/3/80	P.W.D., A.D., Pt Hedland P.W.D., A.D., Furniture Office 16 Kings Park Road West Perth 6005 Phone: 322 4022
ADQ1853	M.H.S. Graylands Hospital Intensive Therapy Ward Supply and Installation of Carpet Tiles	4/3/80	Phone. 322 4022 P.W.D., A.D., Furniture Office 16 Kings Park Road West Perth 6005 Phone: 322 4022
ADQ1854	Department for Community Welfare Hostel 24 Queens Crescent Mt Lawley Supply and Installation of Carpet	11/3/80	P.W.D., A.D., Furniture Office, 16 Kings Park Road, West Perth 6005 Phone: 322 4022
21923	Great Southern Towns Water Supply Main Conduit Remote Control and Telemetry System	25/3/80	P.W.D., West Perth
21924 21925	Sale in Situ Lot 274 Wittenoom Gorge Ravensthorpe Hospital Ward Additions	25/3/80 18/3/80	P.W.D., West Perth P.W.D., West Perth Ravensthorpe Police Station
21926	Broome Hospital Laboratory and X-Ray Additions Mechanical Services	25/3/80	P.W.D., A.D., Narrogin P.W.D., West Perth P.W.D., A.D., Derby P.W.D., A.D., Kununurra P.W.D., A.D., Pt Hedland Clerk of Courts, Broome
21927	Armadale-Kelmscott Hospital Alterations and Additions, Stores and Staff Change Area	11/3/80	P.W.D., West Perth
21928	Broome Hospital Laboratory and X-Ray Additions Electrical Installation—1980 Nominated Sub Contract	25/3/80	P.W.D., West Perth P.W.D., A.D., Broome P.W.D., A.D., Geraldton
21929	Donnybrook Hospital Erection 1980 Electrical Installation Nominated Sub Contract	18/3/80	P.W.D., West Perth P.W.D., A.D., Bunbury
21930	Community House 81 St. George's Terrace, Perth, Floor, Window and General Cleaning Contract	18/3/80	P.W.D., West Perth
21931	Mineral House 66 Adelaide Terrace, Perth, Floor, Window and General Cleaning Contract	18/3/80	P.W.D., West Perth
21932	One Arm Point Police Station and Quarters Mechanical Services	1/4/80	P.W.D., West Perth P.W.D., A.D., Derby P.W.D., A.D., Pt Hedland
21933	La Grange Police Station and Quarters Mechanical Services	1/4/80	P.W.D., A.D., Kununurra P.W.D., West Perth P.W.D., A.D., Derby P.W.D., A.D., Pt Hedland P.W.D., A.D., Kununurra
21934	Lesmurdie High School Erection Stage One Comprising—Admin. Building, Hall/Drama Workshop, Canteen, Year 8 Block, Home Economics and Industrial Arts Blocks and Siteworks (Deposit for Documents \$150)	18/3/80	P.W.D., West Perth
21935	Maylands Police Complex Ground and Drainage Improvements 1979	18/3/80	P.W.D., West Perth
ADQ1881	Orelia Primary School Supply and Install Carpet	18/3/80	Mr. D. Dunn P.W.D., A.D. Furniture Office 16 King Park Road West Perth 6003
ADQ1883	Collie Senior High School Supply and Lay Carpet on Flexilux Underlay	18/3/80	Public Works Dept. Architectural Division Bunbury Office 11 Stirling Stree Bunbury 6230 Mr. D. Dunn P.W.D., A.D. Furniture Office 16 King.
ADQ1892	South Perth Primary School Supply and Lay Carpet in Existing School Rooms	25/3/80	Park Road West Perth 600: P.W.D., A.D., Furniture Office 16 Kings Park Road West Perth 6005 Phone: 322 4022 Ext: 30

PUBLIC WORKS DEPARTMENT—continued ACCEPTANCE OF TENDERS

Contract Project No.		Contractor	Amount	
	· · · · · · · · · · · · · · · · · · ·		\$	
21860	Riverbank Boys Reformatory Community Welfare Department Cabin Block Air Conditioning Systems	Graham Hart (1971) Pty Ltd	89 500	
21858	Churchlands College of Advanced Education Minor Works 1979/80 Mechanical Services	Kelvin Industries	41 734	
21892	Norseman Proposed Additions to Norseman District High School 1979 Mechanical Services	Hart Geere Service	26 850	
21851	R & I Bank Rockingham Mechanical Services	Sandovers O'Connor Pty Ltd	37 370	

T. J. LEWIS, Under Secretary for Works.

PUBLIC WORKS ACT, 1902-1974.

Sale of Land.

L. and P.B. 507/79.

NOTICE is hereby given that His Excellency the Governor has authorised under section 29 (7) (a) (ii) of the Public Works Act, 1902-1974 the sale by public auction or private contract of the land hereunder described, such land being no longer required for the work for which it was acquired.

Land.

- 1. Portion of Canning Location 37 being part of Lot 10 on Diagram 57675 being part of the land in Certificate of Title Volume 661, Folio 158, as is shown more particularly delineated and coloured green on Plan P.W.D. W.A. 52097.
- 2. Portion of Canning Location 37 being part of Lot 10 on Diagram 57675 being part of the land in Certificate of Title Volume 1255, Folio 190, as is shown more particularly delineated and coloured green on Plan P.W.D. W.A. 52097.

Dated this 9th day of January, 1980.

T. J. LEWIS, Under Secretary.

PUBLIC WORKS ACT, 1902-1974. Sale of Land.

L & PB 679/78.

NOTICE is hereby given that His Excellency the Governor has authorised under section 29 (5) of the Public Works Act, 1902-1974 the sale by public auction or private contract of the land hereunder described, such land being no longer required for the work for which it was taken.

Land.

- (1) Portion of Canning Location 1 being that part of Lot 3 on Diagram 18961 as is shown coloured green on Plan PWD WA 52058 and being part of the land in Certificate of Title Volume 1213, Folio 299.
- (2) Portion of Canning Location 1 being that part of Lot 4 on Diagram 18961 as is shown coloured green on Plan PWD WA 52058 and being part of the land in Certificate of Title Volume 1217, Folio 853.

Dated this 7th day of February, 1980.

T. J. LEWIS, Under Secretary for Works.

PUBLIC WORKS ACT, 1902-1974. Sale of Land.

L & PB 478/79.

NOTICE is hereby given that His Excellency the Governor has authorised under section 29 (7) (a) (ii) of the Public Works Act, 1902-1974 the sale by public auction or private contract of the land hereunder described, such land being no longer required for the work for which it was acquired.

Portion of Swan Location 16 and being part of Lot 2 on Diagram 17458 and being part of the land in Certificate of Title Volume 1174, Folio 819, as is more particularly delineated and coloured green on Plan PWD WA 52209.

Dated this 7th day of February, 1980.

T. J. LEWIS, Under Secretary for Works.

PUBLIC WORKS ACT, 1902-1974.

Sale of Land.

L & PB 821/78.

NOTICE is hereby given that His Excellency the Governor has authorised under section 29 (5) of the Public Works Act, 1902-1974 the sale by public auction or private contract of the land hereunder described, such land being no longer required for the work for which it was taken.

Land.

Reserve No. 19938. (Avon Location 25137).

Dated this 7th day of February, 1980.

T. J. LEWIS, Under Secretary for Works.

ESPERANCE PORT AUTHORITY ACT, 1968. Application to Lease.

IN accordance with the provisions of section 26 of the Esperance Port Authority Act, 1968, it is hereby advertised that an application has been received from Seltrust Mining Corporation Pty. Limited for the lease of land, vested in the Esperance Port Authority, for the purpose of stockpiling

mineral concentrates.

Dated this 22nd day of February, 1980.

F. J. GRATWICK, Managing Secretary.

NAVIGABLE WATERS REGULATIONS.

Water Ski Areas

Harbour and Light Department, Fremantle, 19th February, 1980.

ACTING pursuant to the powers conferred by regulation 48A of the Navigable Waters Regulations the Harbour and Light Department by this notice revokes subparagraph (t) (i) of the notice published in the Government Gazette on 3rd August, 1979, relating to water skiing on Lake Poorarecup in the Shire of Cranbrook. Providing however that this revocation will apply only during those days and hours listed hereunder whilst a sailing regatta takes place.

Saturday, 23rd February, 1980—2.00 p.m. to 4.00 p.m.

Sunday, 24th February, 1980-8.00 a.m. to 2.00 p.m.

C. J. GORDON, Manager. Country Areas Water Supply Act, 1947-1977; Public Works Act, 1902-1974

L.R.O. L. & P.B.69/70

LAND RESUMPTION

Tanksite—Dalwallinu Town Water Supply

NOTICE is hereby given, and it is hereby declared, that the several pieces or parcels of land described in the Schedule hereto, being all in the Melbourne District, have, in pursuance of the written approval and consent of His Excellency the Governor, acting by and with the advice of the Executive Council, dated the 13th day of February, 1980, been set apart, taken, or resumed for the purposes of the following public work, namely: Tanksite—Dalwallinu Town Water Supply.

And further notice is hereby given that the said pieces or parcels of land so set apart, taken, or resumed are marked off and more particularly described on Plan, P.W.D., W.A., 51476, which may be inspected at the Office of the Minister for Works,

And it is hereby directed that the said lands shall vest in Her Majesty for an estate in fee simple in possession for the public work herein expressed, freed and discharged from all trusts, mortgages, charges, obligations, estates, interests, rights-of-way or other easements whatsoever.

SCHEDULE

No. on Plan
P.W.D., W.A.
No. 51476

Clarendon Farms Pty Ltd (Registered Proprietor) Minister for Works (Purchaser under Contract of Sale)

Clarendon Farms Pty Ltd (Registered Proprietor) Minister for Works (Purchaser under Contract of Sale)

Portion of Melbourne Location 1901 being that part of the land in Certificate of Title Volume 1010 Folio 332 as is contained on Diagram 58132 and as is more particularly delineated and coloured green on Plan P.W.D., W.A., 51476

Certified correct this 13th day of February, 1980.

G. C. MACKINNON, Minister for Works. WALLACE KYLE,
Governor in Executive Council.

Date this 20th day of February, 1980.

P.V.O. 714/78

Public Works Act, 1902-1974

NOTICE OF INTENTION TO RESUME LAND

Extension of Public Works Depot-Albany-Land Required in Connection with Authorised Public Works

THE Minister for Works hereby gives notice in accordance with the provisions of Section 17(2) of the Public Works Act, 1902–1974 that it is intended to take or resume under Section 17(1) of that Act, the pieces or parcels of land described in the Schedule hereto, and being all in the Plantagenet District, for the purpose of the following public work, namely Extension of Public Works Depot—Albany—Land Required in Connection with Authorised Public Works, and that the said pieces or parcels of land are marked off on Plan P.W.D., W.A. 52274, which may be inspected at the office of the Minister for Works, Perth. The additional information contained in the Schedule after the land descriptions is to define locality only and in no way derogates from the Transfer of Land Act description.

SCHEDULE

No. on Plan P.W.D., W.A. No. 52274	Owner or Reputed Owner	Occupier or Reputed Occupier	Description	Area (approx.)
	The Shire of Albany	The Shire of Albany	Portion of Plantagenet Location 353 being Lot 14 on Plan 156 the whole of the land in Certi- ficate of Title Volume 1117 Folio 611	4 047 m²

L.R.O. 86/76

Government Railways Act, 1904-1978; Public Works Act, 1902-1974

LAND RESUMPTION

Additions and Improvements to Railway Bulk Handling Facilities-Woodanilling

NOTICE is hereby given, and it is hereby declared, that the several pieces or parcels of land described in the Schedule hereto—being all in the Woodanilling Townsite, have, in pursuance of the written approval and consent of His Excellency the Governor, acting by and with the advice of the Executive Council, dated the 20th day of February 1980, been set apart, taken, or resumed for the purposes of the following public work, namely:—Additions and Improvements to Railway Bulk Handling Facilities—Woodanilling.

And further notice is hereby given that the said pieces or parcels of land so set apart, taken, or resumed are marked off and more particularly described on Plan, P.W.D., W.A. 51696, which may be inspected at the Office of the Minister for Works, Perth.

And it is hereby directed that the said lands shall vest in Her Majesty, for an estate in fee simple in possession for the public work herein expressed, freed and discharged from all trusts, mortgages, charges, obligations, estates, interests, rights-of way or other easements whatsoever.

SCHEDULE

No. on Plan P.W.D., W.A. No. 51696	Owner or Reputed Owner	Description		
	Harold Coles	Woodanilling Suburban Lot 36 as is contained in Certificate of Title Volume 888 Folio 87 being the land shown coloured green on Plan P.W.D., W.A. 51696	5 640 m²	

G. C. MacKINNON,
Minister for Works.

WALLACE KYLE, Governor in Executive Council.

Dated this 20th day of February 1980.

Local Government Act, 1960-1979, Section 282; Public Works Act, 1902-1974

NOTICE

Public Works Department, Perth, 20 February, 1980

L. & P.B. 813/77

HIS Excellency the Governor in Executive Council acting under the provisions of Section 282 of the Local Government Act, 1960–1978, and under and subject to the Public Works Act, 1902–1974, hereby declares the land described in the Schedule below and situate within the district of the Town of Armadale-Kelmscott has been set apart taken or resumed and vested in the municipality of the Town of Armadale-Kelmscott, for the purpose of carrying out a work or undertaking namely, Vehicle Parking and Associated Access Roads, which the said municipality is authorised by law to carry out.

A plan and a more particular description of the land may be inspected at the Public Works Department, Havelock Street, West Perth and at the office of the Town of Armadale-Kelmscott at any time between 8.30 a.m. and 4.30 p.m. Monday to Friday inclusive.

SCHEDULE

No. on Plar P.W.D., W.A No. 52134	A. Registered Proprietor	Description of Land	Area
1.	Pelias Investments Pty Ltd	Portion of Canning Loc. 31 and being part of Lot 90 on Plan 2797 and being the whole of the land contained in Certificates of Title Volume 1332 Folio 485 and Volume 110, Folio 144A as is more particularly delineated and coloured green on Plan P.W.D., W.A. 52134	991 m²
2.	Pelias Investments Pty Ltd	Portion of Canning Loc. 31 and being Lot 92 on Plan 2797 and being the whole of the land contained in Certificate of Title Volume 1332, Folio 486 as is more particularly delineated and coloured green on Plan P.W.D., W.A. 52134	1 012 m ²
3.	Pelias Investments Pty Ltd	Portion of Canning Location 31 and being Lot 91 on Plan 2797 and being the whole of the land contained in Certificates of Title Volume 1332, Folio 487 and Volume 110, Folio 145A as is more particularly delineated and coloured green on Plan P.W.D., W.A. 52134	1 012 m ²
4.	Pelias Investments Pty Ltd	Portion of Canning Location 31 and being part of each of Lots 88 and 89 on Plan 2797 and being the whole of the land contained in Certificate of Title Volume 376 Folio 50A as is more particularly delineated and coloured green on Plan P.W.D., W.A. 52134	1 726 m²

Dated this 20th day of February, 1980.

M.R.D. 42/121-A

Main Roads Act, 1930-1977; Public Works Act, 1902-1974

NOTICE OF INTENTION TO TAKE OR RESUME LAND

THE Minister for Works hereby gives notice, in accordance with the provisions of Section 17 (2) of the Public Works Act, 1902–1974, that it is intended to take or resume under Section 17 (1) of that Act, the pieces or parcels of land described in the Schedule hereto and being all in the Beverley District, for the purpose of the following public works, namely, widening and realignment Northam-Cranbrook Road (61·30–62·16 SLK Section) and that the said pieces or parcels of land are marked off on Plan M.R.D., W.A., 7909-114, which may be inspected at the Office of the Commissioner of Main Roads, Waterloo Crescent, Fast Perth

SCHEDULE

No.	Owner or Reputed Owner	Occupier or Reputed Occupier	Description	Area (approx.)
1.	Annandale Pty Ltd	Annandale Pty Ltd	Portion of Avondale Estate Lot 55 (Certificate of Title Volume 1137 Folio 604)	2·21 ha
2.	Annandale Pty Ltd	Annandale Pty Ltd	Portion of Avondale Estate Lot 54 (Certificate of Title Volume 1137 Folio 604)	2 220 m²
Date	ed this 21st day of Febru	ary, 1980.	D R WARNER	

M.R.D. 42/147-E

Secretary, Main Roads.

Main Roads Act, 1930-1977; Public Works Act, 1902-1974

NOTICE OF INTENTION TO TAKE OR RESUME LAND

THE Minister for Works hereby gives notice, in accordance with the provisions of Section 17(2) of the Public Works Act, 1902–1974, that it is intended to take or resume under Section 17(1) of that Act, the pieces or parcels of land described in the Schedule hereto and being all in the Northampton District, for the purpose of the following public works namely, widening North West Coastal Highway (36.0–37.0 SLkm section) subject to control of access, and that the said pieces or parcels of land are marked off on Plan M.R.D., W.A. 8025–28, which may be inspected at the office of the Commissioner of Main Roads, Waterloo Crescent, East Perth.

SCHEDULE

No.	Owner or Reputed Owner	Occupier or Reputed Occupier	Description	Area (approx.)
1.	Victor Claude Jackson (one undivided half share)	V. C. Jackson	Portion of Victoria Location 2911 (Certificate of Title Volume 107 Folio 175A)	1.8250 ha
2.	Graham John Jackson and Victor Noel Jackson (one undivided half share)	G. J. & V. N. Jackson	Portion of Victoria Location 2911 (Certificate of Title Volume 358 Folio 134A)	1.8250 ha
3.	Graham John Jackson and Victor Noel Jackson (one undivided half share)	G. J. & V. N. Jackson	Portion of Victoria Location 2930 (Certificate of Title Volume 358 Folio 132A)	3 135 m²
4.	Victor Claude Jackson (one undivided half share)	V. C. Jackson	Portion of Victoria Location 2930 (Certificate of Title Volume 1091 Folio 32)	3 135 m ²
5.	Lloyd McConkey Mercy	L. M. Mercy	Portion of Victoria Location 3087 (Certificate of Title Volume 1198 Folio 346)	2.025 ha

Dated this 27th day of February 1980.

D. R. WARNER, Secretary, Main Roads.

M.R.D. 41/273-10

Main Roads Act, 1930-1977; Public Works Act, 1902-1974

NOTICE OF INTENTION TO TAKE OR RESUME LAND

THE Minister for Works hereby gives notice, in accordance with the provisions of Section 17(2) of the Public Works Act, 1902–1974, that it is intended to take or resume under Section 17(1) of that Act, the pieces or parcels of land described in the Schedule hereto and being all in the South Perth District, for the purpose of the following public works namely, Kwinana Freeway—Control of Access, and that the said pieces or parcels of land are marked off on Plan M.R.D., W.A. 7825–80, which may be inspected at the office of the Commissioner of Main Roads, Waterloo Crescent, East Perth.

SCHEDULE

No.	Owner or Reputed Owner	Occupier or Reputed Occupier	Description	Area (approx.)
1.	City of South Perth	City of South Perth	Portion of Canning Location 37 being the right of way coloured brown and abutting lots 64-68 inclusive on Plan 3486 and being part of the land in Certificate of Title Volume 1418 Folio 856	970 m²

M.R.D. 42/36-D

Main Roads Act, 1930-1977; Public Works Act, 1902-1974

NOTICE OF INTENTION TO TAKE OR RESUME LAND

THE Minister for Works hereby gives notice, in accordance with the provisions of Section 17(2) of the Public Works Act, 1902–1974, that it is intended to take or resume under Section 17(1) of that Act, the pieces or parcels of land described in the Schedule hereto and being all in the Donnybrook-Balingup District, for the purpose of the following public works namely, widening South West Highway (59.87—60.45 SLKm section), and that the said pieces or parcels of land are marked off on Plan M.R.D., W.A. 7902–165, which may be inspected at the office of the Commissioner of Main Roads, Waterloo Crescent, East Perth.

SCHEDULE

No.	Owner or Reputed Owner	Occupier or Reputed Occupier	Description	Area (approx.)
1.	Michael Geoffrey Morton and Gladys Muriel Morton		Portion of Nelson Location 196 (Certificate of Title Volume 1129 Folio 745)	665 m²
Date	ed this 27th day of February	1980.	D. R. WARNEF Secretary, M	

METROPOLITAN WATER SUPPLY, SEWERAGE AND DRAINAGE BOARD.

Metropolitan Water Supply.

Notice of Intention.

M.W.B. 825832/80; (WO7.249).

NOTICE is hereby given, pursuant to section 20 of the Metropolitan Water Supply, Sewerage, and Drainage Act, 1909-1979, of the intention of the Board to undertake the construction of the following works, namely:—

Town of Armadale.

300 mm Feeder Main in Cammillo Road, Kelmscott West,

Description and Locality of Proposed Works:

The construction of a three hundred millimetre nominal diameter water main, below ground, approximately six hundred and sixty-six metres in length, complete with valves and all necessary apparatus. Commencing at the junction of O'Sullivan Drive and Cammillo Road and proceeding thence in a northerly, northwesterly direction to the intersection of Cammillo Road and Lake Road and terminating thereat.

The above works and localities are shown on Plan M.W.B. 16847.

The Purpose for which the Proposed Works are to be Constructed or Provided:

The proposed constructed works are to augment the supply of water to the Kelmscott area.

The Times and Place at which the Plan may be Inspected:

At the office of the Board, Dumas House, corner of King's Park Road and Havelock Street, West Perth, for one month on and after the 29th day of February, 1980, between the hours of 9.30 a.m. and 3.30 p.m.

H. J. GLOVER, Commissioner.

NOTE.

Sections 19, 21 and 22 of the Metropolitan Water Supply, Sewerage, and Drainage Act, 1909-1979, provide that any local authority or person interested may lodge a written objection with the Board against the construction or provision of the proposed works, within one month after the date of publication of the above notice.

After the period for receipt of objections has expired, and the objections, if any(have been met by amendment of the proposal or are, in the general public interest, not sufficient to cause the proposals to be amended, the Governor may make an order, a notice of which is published in the Government Gazette, authorising the Board to carry out the construction or provision of the proposed works.

SHIRE OF KOORDA.

Municipal Fund.

STATEMENT OF RECEIPTS AND PAYMENTS FOR THE YEAR ENDED 30th JUNE, 1979.

Receipts.

						\$
Rates				,		195 700.31
Licences						69 369.26
Government Grants		****				215 243.83
Income from Property	7					
Sanitation Charges Fines and Penalties						4 865.08
		••••		,	••••	- 00 00
Cemetery Receipts		••••		••••		
Vermin Receipts Other Fees—Traffic Ac	+				• • • • •	
All Other Revenue			****			96 146.71
mi ome merchae			• • • • •			50 140.11
				Mata1		ACOO 000 40
				Total		\$633 390.42
	T) o	ymen	t c			
	ra.	ymen	uo.			\$
Administration:						•
Staff Section	•					45 163.06
Membership Section	n		• • • •			5 368.42
Debt Service		• • • • •		****		
Public Works and Ser						
Street Lighting		••••	•		••••	
Parks and Reserves				****	••••	35 223.58
Buildings:						
Construction and	Rousir	men	ŧ.			27 025.19
Maintenance						54 183.25
Health Services						5 453.14
Sanitation Charges						7 258.00
Vermin Services						001.00
Bushfire Control						1 304 00
Traffic Control						0.000.00
Cemeteries			****	****		500 50
Public Works Overhea	ad					C - O OF
Plant, Machinery and	Tools					59 016.12
0						
Operation Costs:						1 500 04
Fuels—Stocks		••••			• • • • •	
Oils—Stocks		 Foot	••••	••••		Cr. 153.88
Plant Repairs—un	anoca	ieu			••••	1 648.40
Materials:						
Blue Metal						Cr. 6 075.64
Pipes						325.07
Payments to C.A.R. Fu						63 610.91
Donations and Grants						3 670.00
Transfer to Reserve F				****		E 055 00
All Other Expenditure						26 639.48
				Total	••••	\$657 023.29
	SUI	MMAI	łΥ.			d»
Constitution of the consti	., .		70			\$
Credit Balance as at 1		гу, 19				28 752.92
Receipts	····	• • • •	••••			633 390.42
						662 143.34
Payments				***		657 023.29
-						
Credit Balance ec at 9	00+h 1	rano.	1070			#E 100.05
Credit Balance as at 3	otn J	une,	19.19	••••	••••	\$5 120.05

BALANCE SHEET AS AT 30th JUNE, 1979.

Current Assets	60
Non-current Assets:	
Trust Fund 11 221 45	
Loan Fund 22 322.68 Reserve Fund L.S. Leave 11 781.58	
Reserve Fund Housing Con 4 355.00	
49 790	
Deferred Assets 306 147	
Reserve Funds 16 136 Fixed Assets:	5.58
Land and Buildings 774 718.60	
Furniture and Equipment 10 022.06	
Plant and Machinery 193 124.95	
Bushfire Plant 3 550.00 Tools 1 984.00	
Tools 1984.00 983 399	.70
	
Total \$1 374 667	.85
annument profession for professional and the second	
Liabilities.	
\$ \$	
Current Liabilities: Sundry Creditors 8848.92	
8 845	3.92
Non-current Liabilities:	
Trust Fund 11 331.45 Reserve Fund L.S. Leave 11 781.58	
Reserve Fund L.S. Leave	
27 468	
Deferred Liabilities 959 86	7.84
Total Liabilities \$996 18	4.79
	_
SUMMARY.	
Total Assets 1 374 66'	7.85
Total Liabilities 996 18	
Municipal Accumulation Account Surplus \$37848	3.06

Contingent Liability: The amount of interest included in loan debentures issued, payable over the life of the loans, and not shown under the heading of Loan Liability is approximately \$918 977.

We hereby certify that the figures and particulars above are correct.

C. H. COOKE,
President.
W. FELGATE,
Shire Clerk.

I have examined the books and accounts of the Shire of Koorda for the year ended 30th June, 1979. I certify that the Annual Statements mentioned above correspond with the books of accounts, vouchers and documents submitted for audit, and are in my opinion correct subject to my report.

P. SPAAPEN, Government Inspector of Municipalities.

SHIRE OF ALBANY.

Temporary Closure of Portion of Knapp Head Road, Youngs Siding.

COUNCIL has before it, a notice of the motion for the resolution that the section of Knapp Head Road, west of the eastern boundary of Plantagenet Location 2955 be temporarily closed, under the provisions of section 334 of the Local Government Act, 1960-1979, for a period of five years.

Any person wishing to object to the proposed closure should do so in writing addressed to the undersigned within 35 days of the date of publication of this notice.

K. F. BENTLEY, Shire Clerk, P.O. Box 809, Albany.

SHIRE OF BAYSWATER.

Appointments.

IT is hereby notified for public information that Mr. Kevin Brambley Lang has been appointed Shire Clerk effective from 13th February, 1980. All previous appointments to the position are hereby cancelled.

N. E. DAVIS, President.

SHIRE OF BRIDGETOWN-GREENBUSHES.

IT is hereby notified for general information that Mr. Robert George Day has been appointed as:—

- (1) Ranger, to exercise powers under the Local Government Act, 1960-1978.
- (2) An authorised person to exercise powers under the Dog Act, 1976-1977.
- (3) An authorised person under section 665B of the Local Government Act, 1960-1978.
- (4) A Bush Fire Control Officer to exercise powers under the Bush Fires Act, 1954-1977.
- (5) A person authorised under section 59 of the Bush Fires Act, 1954-1977 to issue Infringement Notices under section 59A of that Act.
- (6) An authorised officer to exercise powers under section 669B of the Local Government Act, 1960-1978.
- (7) An officer authorised to exercise powers under all Town Planning Schemes and all By-laws adpoted by the Shire of Bridgetown-Greenbushes, or in force within the Shire District,

The appointment of Mr. P. W. Norton is cancelled.

The appointment of Mr. B. A. Mainwaring as Fire Brigade Inspector is cancelled.

ERIC MOLYNEUX, Shire Clerk and Manager.

SHIRE OF MUNDARING.

To whom it may concern:

GARY BRUCE HILL has been appointed Patrol Officer for the Shire of Mundaring from 25th February, 1980 and is an authorised officer for the following purposes:—

- (1) Litter control in accordance with section 655B of the Local Government Act;
- (2) impounding, seizing, detaining and disposing of dogs and to institute proceedings on behalf of council in accordance with the Dog Act, 1976;
- (3) to institute proceedings on behalf of Council in accordance with the Bushfires Act.

and for the purpose of control and supervision of any of the by-laws of the Council, including:—

- (1) Local Government Model By-laws (Caravan Parks and Camping Grounds).
- (2) By-laws relating to depositing and Removal of Refuse, Rubbish, Litter and Disused Materials.
- (3) By-laws relating to Dogs.
- (4) By-laws relating to Control of Reserve No. 23165—Lake Leschenaultia, Chidlow.
- (5) By-laws relating to the Management of Mundaring Cemetery.
- (6) By-laws for the Management and Use of the Mundaring Hall.
- (7) By-laws relating to Vehicles on Reserves.
- (8) By-laws relating to Removal and Disposal of Obstructing Animals or Vehicles.
- (9) Local Government Model By-laws (Street, Lawns and Gardens).
- (10) Assistant Pound Keeper.

The appointment of Maxwell Robert Flanagan is hereby cancelled.

B. H. WITTBER, Acting Shire Clerk.

CORRIGENDUM.

LOCAL GOVERNMENT ACT, 1960-1979.

HEALTH ACT, 1911-1976.

Shire of Harvey.

Memorandum of Imposing Rates and Charges, 1978-1979.

To whom it may concern:

AT meetings of the Harvey Shire Council held on the 14th January, 1980, and 29th January, 1980 and 14th February, 1980 it was resolved that the rates and charges specified hereunder should be imposed on all rateable property within the district of the Shire of Harvey in accordance with the provisions of the Local Government Act, 1960-1979, and Health Act, 1911-1976.

T. G. STANIFORD, President.

L. A. VICARY, Shire Clerk.

Schedule of Rates Levied.

General Rate:

1 cent in the dollar on Unimproved Values. 10.05 cents in the dollar on Annual Values (for townsites of Harvey, Wokalup, Yarloop, Benger, Brunswick and Roelands).

Differential Rates (Including General Rate):

2.424 cents in the dollar on Unimproved Values on the land contained within the Myalup Townsite.

1.794 8 cents in the dollar on Unimproved Values on the land contained within the Binningup Townsite.

1.043 6 cents in the dollar on Unimproved Values on the land contained within the Australind Townsite.

1.088 cents in the dollar on Unimproved Values on the land contained within portion of the Harvey Townsite.

Minimum Rate:

\$40.00 per assessment.

Rubbish Charges:

\$19.00 per annum for one weekly service.

LOCAL GOVERNMENT ACT, 1960-1979.

Shire of Bayswater.

Lease of Land.

Department of Local Government, Perth, 20th February, 1980.

L.G. BW-4-4B.

IT is hereby notified for public information that His Excellency the Governor has directed under the provisions of section 267 (3) of the Local Government Act, 1960-1979, that the Shire of Bayswater may lease portion of Swan Location Q1 and being portion of Lot 55 on Plan 9314, to the Morley Citizens Club (Inc.) for a period of 21 years without calling public tender.

P. FELLOWES, Secretary for Local Government.

LOCAL GOVERNMENT ACT, 1960-1979.

Town of Bassendean.

Lease of Land.

Department of Local Government, Perth, 20th February, 1980.

L.G. BS-4-4.

IT is hereby notified for public information that His Excellency the Governor has directed under the provisions of section 267 (3) of the Local Government Act, 1960-1979, that the Town of Bassendean may lease portion of Reserve 7401 to the Swan Districts Football Club (Inc.) until 30th September, 1989, without calling public tender.

P. FELLOWES, Secretary for Local Government. LOCAL GOVERNMENT ACT, 1960-1979.

City of Belmont.

Notice of Intention to Borrow.

PURSUANT to section 610 of the Local Government Act, 1960-1979, the City of Belmont gave notice in the *Government Gazette* and *The West Australian* on Friday, 28th December, 1979, to borrow \$250 000 to be known as Loan No. 122, such loan to be raised in several parts.

It is now proposed to raise Part III \$20 000 (twenty thousand dollars) repayable over a period of ten (10) years by twenty (20) equal half-yearly instalments of principal and interest at the office of the Council, 215 Wright Street, Cloverdale. Purpose: Construction of roads, drainage and footpaths. The statement required by section 609 of the Local Government Act, 1960-1979, for the above loan is open for inspection at the office of the Council during usual business hours for thirty-five days after publication of this notice.

Dated this 26th day of February, 1980.

F. W. RAE,

Mayor.

G. SWINTON BRAY, Town Clerk.

LOCAL GOVERNMENT ACT, 1960-1979.

Town of Narrogin.

Notice of Intention to Borrow.

Proposed Loan (No. 97) of \$24 000.

PURSUANT to section 610 of the Local Government Act, 1960-1979, the Town of Narrogin hereby gives notice that it proposes to borrow money by the sale of debentures on the following terms and for the following purpose: Twenty-four thousand dollars (\$24 000) for 20 years repayable by 40 equal half-yearly repayments of principal and interest, at the office of the Town of Narrogin, Earl Street, Narrogin. Purpose: Contribution to the construction of a grandstand/bar at the Narrogin Greater Sportsground.

Plans, specifications and estimates as required by section 609 are open for inspection by ratepayers at the office of the Council for 35 days after the publication of this notice.

Note: The half-yearly repayments of principal and interest of this loan are to be met equally by the Narrogin Race Club (Inc.) and Narrogin and Districts Agricultural Society.

Dated this 25th day of February, 1980.

R. W. FARR, Mayor,

G. J. PEARCE, Town Clerk.

LOCAL GOVERNMENT ACT, 1960-1979.

Town of Narrogin.

Notice of Intention to Borrow.

Proposed Loan (No. 96) of \$45 000.

PURSUANT to section 610 of the Local Government Act, 1960-1979, the Town of Narrogin hereby gives notice that it proposes to borrow money by the sale of Debentures on the following terms and for the following purpose: forty-five thousand dollars (\$45 000) for 20 years, repayable by 40 equal half-yearly repayments of principal and interest, at the office of the Town of Narrogin, Earl Street, Narrogin. Purpose: Renovations to the Town Hall and Council Chambers.

Plans, specifications and estimates as required by section 609 are open for inspection by ratepayers at the office of the Council for 35 days after the publication of this Notice.

Dated the 20th day of February, 1980.

R. W. FARR,

Mayor.

G. J. PEARCE, Town Clerk. LOCAL GOVERNMENT ACT, 1960-1979.

Town of Narrogin.

Notice of Intention to Borrow.

Proposed Loan (No. 95) of \$17 000.

PURSUANT to section 610 of the Local Government Act, 1960-1979, the Town of Narrogin hereby gives notice that it proposes to borrow money by the sale of Debentures on the following terms and the sale of Depentures on the following terms and for the following purpose: seventeen thousand dollars (\$17 000) for 20 years repayable by 40 equal half-yearly repayments of principal and interest, at the office of the Town of Narrogin, Earl Street, Narrogin, Purpose: Contribution to the Construction of a Grandstand at the Greater Sports Ground.

Plans, specifications and estimates as required by section 609 are open for inspection by ratepayers at the office of the Council for 35 days after the publication of this Notice.

Dated the 20th day of February, 1980.

R. W. FARR, Mayor.

G. J. PEARCE, Town Clerk.

LOCAL GOVERNMENT ACT, 1960-1979.

Shire of Carnaryon.

Notice of Intention to Borrow.

Proposed Loan (No. 113) of \$30 000.

PURSUANT to section 610 of the Local Government Act, 1960-1979, the Shire of Canarvon hereby gives notice that it proposes to borrow money by the sale of debentures on the following terms and for the following purpose: \$30 000 for a period of five (5) years, repayable at the office of the Council, Carnarvon, by half yearly instalments of interest and principal, Purpose:—Provision of treated sewerage effluent to the Town Oval.

Plans, specifications and estimates as required by section 609 of the Act are available at the office of the Council during office hours for a period of thirty-five (35) days after publication of this notice.

Dated this 21st day of February, 1980.

F. G. BAXTER President. A. J. TAYLOR, Shire Clerk.

LOCAL GOVERNMENT ACT, 1960-1979.

Shire of Carnarvon.

Notice of Intention to Borrow.

Proposed Loan (No. 114) of \$15 000.

PURSUANT to section 610 of the Local Government Act, 1960-1979, the Shire of Carnarvon hereby gives notice that it proposes to borrow money by the sale of debentures on the following terms and for the following purpose: \$15 000 for a period of five (5) years, repayable at the office of the Council, Carnarvon, by half yearly instalments of interest and principal. Purpose:—Purchase of land for the extension to the Shire of Carnarvon's Works Depot.

Plans, specifications and estimates as required by section 609 of the Act are available at the office of the Council during office hours for a period of thirty-five (35) days after publication of this notice.

Dated this 21st day of February, 1980.

F. G. BAXTER.

President.

A. J. TAYLOR,

Shire Clerk.

LOCAL GOVERNMENT ACT, 1960-1979.

Shire of Esperance.

Notice of Intention to Borrow.

Proposed Loan (No. 169) of \$9 000.

PURSUANT to section 610 of the Local Government Act, 1960-1979, the Council of the Shire of Esperance hereby gives notice that it proposes to borrow money by the sale of a debenture or debentures on the following terms and for the following purposes. Proposed Loan No. 169 of \$9 000 for a period of nine years at ruling interest rates repayable at the Office of the Council, Windich Street, Esperance, in Eighteen equal half yearly instalments of principal and interest. Purpose: Provision of Foreshore Reticulation System. PURSUANT to section 610 of the Local Govern-

Specifications, estimates of costs and statements as required by section 609 of the Local Govern-ment Act are open for inspection at the Office of the Council for 35 days after the publication of this notice.

Dated the 20th day of February, 1980.

M. J. ANDRE President. E. L. CHOWN. Shire Clerk.

LOCAL GOVERNMENT ACT, 1960-1979.

Shire of Katanning.

Notice of Intention to Borrow.

Proposed Loan (No. 92) of \$20 000.

PURSUANT to section 610 of the Local Government Act, 1960-1979, the Katanning Shire Council hereby gives notice that it proposes to borrow money by the sale of a debenture, on the following terms and for the following purpose. \$20 000 for ten years repayable at the office of the Council, Austral Terrace, Katanning by twenty equal half-yearly instalments of principal and interest. Purpose: Staff Housing.

Plans and specifications and estimates of the cost thereof and statement required by section 609 of the Act are open for the inspection of ratepayers at the office of the Council for thirty-five (35) days after the publication of this notice during office

Dated this 22nd day of February, 1980.

R. S. ANDERSON, President.

T. S. RULAND,

Shire Clerk.

LOCAL GOVERNMENT ACT, 1960-1979.

Shire of Merredin.

Notice of Intention to Borrow.

Proposed Loan (No. 170) of \$50 000.

PURSUANT to section 610 of the Local Government Act, 1960-1979, the Merredin Shire Council hereby gives notice of its intention to borrow money by the sale of debentures on the following terms and for the following purpose. Fifty thousand dollars (\$50 000) for a period of ten (10) years repayable at the office of the Council by twenty (20) half-yearly payments of principal and interest. Purpose: Erection of sheep selling facilities.

Plans, specifications and the estimates required by section 609 of the Act are available for inspec-tion at the office of the Council during business hours for thirty-five (35) days after publication of this notice.

The repayment of principal and interest are to be met by the Western Australian Livestock Salesmen's Association,

Dated this 25th day of February, 1980.

J. P. GRIBBLE. President.

R. LITTLE,

Shire Clerk.

LOCAL GOVERNMENT ACT, 1960-1979. Shire of Merredin.

Notice of Intention to Borrow.

Proposed Loan (No. 171) of \$79 000

PURSUANT to section 610 of the Local Government Act, 1960-1979, the Merredin Shire Council hereby gives notice of its intention to borrow money by the sale of debentures on the following terms and for the following purpose. Seventy-nine thou-sand dollars (\$79 000) for a period of ten (10) years repayable at the office of the Council by twenty (20) half-yearly payments of principal and interest. Purpose: Sewerage extensions Merredin townsite.

Plans, specifications and the estimates required by section 609 of the Act are available for inspection at the office of the Council during business hours for thirty-five (35) days after publication of this notice.

The repayment of principal and interest are to be met by the Public Works Department.

Dated this 25th day of February, 1980.

J. P. GRIBBLE, President. R. LITTLE, Shire Clerk.

LOCAL GOVERNMENT ACT, 1960-1979. Shire of Moora.

Notice of Intention to Borrow.

Proposed Loan (No. 224) of \$75 000.

PURSUANT to section 610 of the Local Government Act, 1960-1979 the Moora Shire Council hereby gives notice that it proposes to borrow money by the sale of a debenture, or debentures, on the following terms and for the following purposes: \$75 000 for a period of five (5) years, repayable at the office of the Shire of Moora, 34 Padbury Street, Moora by ten (10) equal half-yearly instalments of principal and interest. Purpose: To finance the purchase of a road grader and other plant

Plans, specifications and estimates of costs as required by section 609 of the Act are open for inspection at the office of the Council during normal office hours for a period of thirty-five (35) days after publication of this notice.

Dated this 28th day of February, 1980.

R. J. SCOTT President. J. N. WARNE. Shire Clerk.

CORRIGENDUM.

LOCAL GOVERNMENT ACT, 1960-1979.

Shire of Three Springs.

Notice of Intention to Borrow.

Proposed Loan (No. 120) of \$20 000.

THE notice appearing under the above heading published in the Government Gazette dated 14th December, 1979 on page 3893 is amended as follows:

Line 7—delete the figure "11" and insert in lieu thereof the figure "12".

A. J. Mcaleer, President. H. J. WALSTER, Shire Clerk. LOCAL GOVERNMENT ACT, 1960-1979. Shire of Yalgoo.

Notice of Intention to Borrow.

Proposed Loan (No. 32) of \$20 000.

PURSUANT to section 610 of the Local Government Act, 1960-1979, the Council of the Municipality of the Shire of Yalgoo, hereby gives notice that it proposes to borrow funds of up to \$20,000 by the sale of debentures repayable at the Office of the Shire of Yalgoo by twenty equal half-yearly instalments of principal and interest. Purpose: Erection of staff housing.

Plans, specifications, estimates and statements as required by section 609 of the Act are open for inspection by ratepayers for a period of 35 days after gazettal of this notice.

Dated the 22nd day of February, 1980.

W. C. BROAD, President. G. S. WILKS. Shire Clerk.

LOCAL GOVERNMENT ACT, 1960-1979. Shire of Wongan-Ballidu.

Notice of Intention to Borrow.

Proposed Loan (No. 98) of \$15 000.

PURSUANT to section 610 of the Local Government Act, 1960-1979, the Council of the Municipality of the Shire of Wongan-Ballidu hereby gives notice that it proposes to borrow money by the sale of a debenture or debentures on the following terms and for the following purpose: Fifteen Thousand Dollars (\$15 000) from the Australia and New Zealand Banking Group, Wongan Hills for a period of ten (10) years at the current rate of inperiod of ten (10) years at the current rate of interest. Purpose: Construction of four (4) Aged Persons Home Units.

Plans, specifications, estimates and statements required by section 609 of the Local Government Act are available for inspection by Ratepayers at the office of the Council during normal office hours. for a period of thirty-five (35) days following publication of this notice.

It is proposed that all instalments of interest and principal on this loan will be met by the Wongan Hills Aged Persons Homes Association (Inc.) and will form no charge to ratepayers and residents of the Shire.

Dated this 25th day of February, 1980.

J. B. ACKLAND, Président. ALLAN SELKIRK, Shire Clerk.

CORRIGENDUM.

LOCAL GOVERNMENT ACT, 1960-1979.

Town of East Fremantle,

Proposed Loan (No. 125) of \$175 000.

THE notice under the above heading published in the Government Gazette (No. 67) of 19th October, 1979, on page 3281 should be amended to read:—

"\$75 000 for 10 years repayable at the West Australian Savings and Building Society, Perth, by 20 equal half-yearly instalments of princi-pal and interest and \$100 000 for 5 years repay-able at the Commonwealth Trading Bank of Australia, Palmyra, by nine equal half-yearly instalments of principal and interest (based on a ten year term) and one final instalment which is subject to negotiation".

I. G. HANDCOCK,

Mayor.

M. G. COWAN. Town Clerk. LOCAL GOVERNMENT ACT, 1960-1979. City of Perth.

Loan.

Department of Local Government, Perth, 20th February, 1980.

L.G. P-3-8A.

IT is hereby notified for public information that His Excellency the Governor has approved of the construction of the East Perth Aged Persons Centre being declared a work and undertaking for which money may be borrowed under the provisions of Part XXVI of the Local Government Act, 1960-1979, by the City of Perth.

P. FELLOWES, Secretary for Local Government.

LOCAL GOVERNMENT ACT, 1960-1979. Shire of Mundaring.

Loan.

Department of Local Government, Perth, 20th February, 1980.

L.G. MG-3-8C.

IT is hereby notified for public information that His Excellency the Governor has approved of a contribution towards the construction of a community centre on Reserve 22809 being declared a work and undertaking for which money may be borrowed under the provisions of Part XXVI of the Local Government Act, 1960-1979, by the Shire of Mundaring.

P. FELLOWES, Secretary for Local Government.

LOCAL GOVERNMENT ACT, 1960-1979. Shire of Wyndham-East Kimberley.

Loan.

Department of Local Government, Perth, 20th February, 1980.

L.G. WE-38H.

IT is hereby notified for public information that His Excellency the Governor has approved of the construction of the Kununurra No. 2 Pump Station and rising main on Reserve 31513 by the Public Works Department being declared a work and undertaking for which money may be borrowed under the provisions of Part XXVI of the Local Government Act, 1960-1979, by the Shire of Wyndham-East Kimberley.

P. FELLOWES, Secretary for Local Government.

LOCAL GOVERNMENT ACT, 1960-1979. Shire of Wyndham-East Kimberley.

Loan

Department of Local Government, Perth, 20th February, 1980.

L.G. WE-3-8A.

IT is hereby notified for public information that His Excellency the Governor has approved of resealing the runway taxiway apron and drainage extensions for the light aircraft taxiway at Kununurra Airport by the Public Works Department being declared a work and undertaking for which money may be borrowed under the provisions of Part XXVI of the Local Government Act, 1960-1979, by the Shire of Wyndham-East Kimberley.

P. FELLOWES, Secretary for Local Government. LOCAL GOVERNMENT ACT, 1960-1979.

City of Canning.

Subdivision and Sale of Land.

Department of Local Government, Perth, 20th February, 1980.

L.G. CI-4-6.

IT is hereby notified for public information that His Excellency the Governor has directed under the provisions of section 266 of the Local Government Act, 1960-1979, that the City of Canning may:—

- (1) subdivide Lot 38, the subject of L.T.O. Diagram 27883, being the whole of the land comprised in Certificate of Title Volume 1266, Folio 999, under the Town Planning and Development Act, 1928 for the purpose of selling portion of the land as so subdivided; and
- (2) sell portion of Lot 38 High Road, Riverton, being portion of the land comprised in Certificate of Title Volume 1266, Folio 999, to the St. John Ambulance Association by private treaty.

P. FELLOWES, Secretary for Local Government.

LOCAL GOVERNMENT ACT, 1960-1979.

Shire of Kalamunda.

Subdivision of Land.

Department of Local Government, Perth, 20th February, 1980.

L.G. KM-4-6.

IT is hereby notified for public information that His Excellency the Governor has directed under the provisions of section 266 of the Local Government Act, 1960-1979, that the Shire of Kalamunda may subdivide Lot 1 Swan Locations 2226 and 2599 on Plan 12373 and being land contained in Certificate of Title Volume 1506, Folio 635, under the Town Planning and Development Act, 1928, for the purpose of selling portions of the land as so subdivided.

P. FELLOWES, Secretary for Local Government.

LOCAL GOVERNMENT ACT, 1960-1979.

City of Gosnells.

Sale of Land.

Department of Local Government, Perth, 20th February, 1980.

L.G. GS-4-6G.

IT is hereby notified for public information that His Excellency the Governor has directed under the provisions of section 266 of the Local Government Act, 1960-1979, that the City of Gosnells may sell portion of Canning Location 16 and being Lot 613 on Diagram 57006 and being the whole of the land comprised in Certificate of Title Volume 1546, Folio 903, to J. S. Dillion by private treaty.

P. FELLOWES, Secretary for Local Government.

LOCAL GOVERNMENT ACT, 1960-1979.

Shire of Kulin.

Sale of Land.

Department of Local Government, Perth, 20th February, 1980.

L.G. KU-4-6.

IT is hereby notified for public information that His Excellency the Governor has directed under the provisions of section 266 of the Local Government Act, 1960-1979, that the Shire of Kulin may sell Lot 88, Gordon Street, Kulin, being the whole of the land contained in Certificate of Title Volume 1160, Folio 195, by private treaty.

P. FELLOWES, Secretary for Local Government. LOCAL GOVERNMENT ACT, 1960-1979.

Shire of Esperance,

Lease of Land.

Department of Local Government, Perth, 20th February, 1980.

L.G. ES-4-4.

IT is hereby notified for public information that His Excellency the Governor has directed under the provisions of section 267 (3) of the Local Government Act, 1960-1979, that the Shire of Esperance may lease portion of Reserve 28099 to the Newtown Football Club (Inc.) for a period of twenty-one years without calling public tender.

P. FELLOWES, Secretary for Local Government.

LOCAL GOVERNMENT ACT, 1960-1979.

City of Stirling.

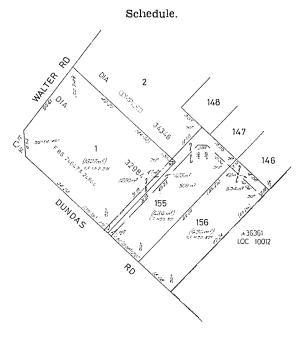
Closure of Private Street.

Department of Local Government, Perth, 10th January, 1980.

LG: ST-4-12.

IT is hereby notified for public information that the Lieutenant Governor and Deputy of the Governor has approved under the provisions of section 297A of the Local Government Act, 1960-1979, the resolution passed by the Stirling City Council that the private street which is described as being portion of Swan Location X being portion of the land coloured brown on Plan 2175 being part of the land comprised in Certificate of Title Volume 706, Folio 41, be closed and the land contained therein be allocated to the adjoining Lots 1, 155 and 156 Dundas Road, Inglewood, as shown in the Schedule hereunder.

P. FELLOWES, Secretary for Local Government.



COMPILED FROM DIAGRAM 32984 AND PLAN 2175 (1)

LOCAL GOVERNMENT ACT, 1960-1979.

Town of Claremont.

Closure of Private Street.

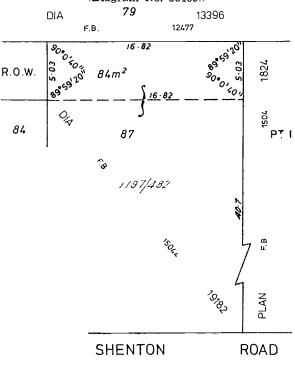
Department of Local Government, Perth, 12th December, 1979.

LG: CL-414.

IT is hereby notified for public information that His Excellency the Governor has approved under the provisions of section 297A of the Local Government Act, 1960-1979, the resolution passed by the Claremont Town Council that portion of the private street which is described as being portion of Swan Location P1062 and being part of the private street comprised in Certificate of Title Volume 287, Folio 94, and being part of the land coloured brown on Diagram 19182 be closed and the land contained therein be allocated to the adjoining Lot 87 Shenton Road, Swanbourne, as shown in the Schedule hereunder.

P. FELLOWES, Secretary for Local Government.

Schedule. (Diagram No. 58489.)



LOCAL GOVERNMENT GRANTS ACT, 1978. Notice.

Local Government Department, Perth, 20th February, 1980.

IT is hereby notified for public information that the Governor in Executive Council has under the provisions of sections 5 and 6 of the Local Government Grants Act, 1978, removed:—

- (i) from the office of member of the Western Australian Local Government Grants Commission Paul Fellowes and Peter John Farrell;
- (ii) from the office of deputy member of the Western Australian Local Government Grants Commission Johnny Rhoderic Watson and Malcolm Edward Bond;

and appointed-

(a) on the nomination of the Secretary for Local Government and with the approval of the Hon, Minister for Local Government, Johnny Rhoderic Watson, being an officer of the Local Government Department of the State, as a member of the Western Australian Local Government Grants Commission;

- on the nomination of the Under Treasurer and with the approval of the Hon. Minister for Local Government, (b) on Malcolm Edward Bond, being an officer of the Treasury Department of the State, as a member of the Western Australian Local Government Grants Commission;
- (c) on the nomination of the Secretary for Local Government and with the approval of the Hon. Minister for Local Government, Eric Charles Wood, being an officer of the Local Government Department of the State, to be deputy of Johnny Rhoderic Watson;
- (d) on the nomination of the Under Treasurer and with the approval of the Hon. Minister for Local Government, Ian Frederick Taylor, being an officer of the Treasury Department of the State, to be deputy of Malcolm Edward Bond,

for a period commencing on 22nd February, 1980, and terminating on and including 31st October,

P. FELLOWES, Secretary for Local Government. LOCAL GOVERNMENT ACT, 1960-1979. Municipal Elections.

Department of Local Government,

Perth, 29th February, 1980. IT is hereby notified, for general information, in accordance with section 129 of the Local Government Act, 1960-1979, that the following persons have been elected members of the undermentioned municipalities to fill the vacancies shown in the particulars hereunder:—

Date of Election; Member Elected; Surname; Christian Name; Ward; Occupation; How vacancy occurred: (a) Effluxion of time; (b) Resignation; (c) Death; Name of Previous Member; Remarks.

West Kimberley.

2/2/80; Bell, Geoffrey Robert; —; Engineering Assistant; (b); Peter Storey; —.

Carnarvon. Kenneth Charles; Gascoyne; 9/2/80; Baston,

Pastoralist; (b); J. Fischer; -.. East Pilbara.

4/2/80; Welsh, Frank Henry; Marble Bar; Retired; (a); B. D. Grosse; Unopposed.

P. FELLOWES, Secretary for Local Government.

LOCAL GOVERNMENT ACT, 1960-1979.

The Municipality of the City of Belmont.

By-laws Relating to Swimming Pools.

IN pursuance of the powers conferred upon it by the abovementioned Act and of all other powers enabling it, the Council of the abovementioned Municipality hereby records having resolved on the 26th day of November, 1979, to make and submit for confirmation by the Governor, the following amendments to the By-laws relating to Swimming Pools, as published in the Government Gazette on the 9th November, 1971, in the name of the Shire of Belmont and subsequently amended by notices in the Government Gazette on the 30th May, 1975, and the 1st October, 1976:

- By deleting the word "Shire" in line 8 of By-law 1 and inserting in lieu thereof the word "City". 1.
- By deleting the words "Spectator mothers" in line 5 of By-law 5 and inserting in lieu thereof the word "Spectators".
- By deleting the word "Shire" in line 5 of By-law 5 and inserting in lieu thereof the word "City".
- By deleting the word "Shire" in line 4 of By-law 15 and inserting in lieu thereof the word "Town".

Dated this 23rd day of January, 1980. Common Seal of the City of Belmont hereunto affixed in the presence of-

[L.S.]

F. W. RAE.

Mayor.

D. A. McCLEMENTS, Acting Town Clerk.

Recommended-

JUNE CRAIG, Minister for Local Government.

Approved by His Excellency the Governor in Executive Council this 20th day of February, 1980.

> R. D. DAVIES, Clerk of the Council.

LOCAL GOVERNMENT ACT, 1960-1979.

The Municipality of the City of Perth.

By-law No. 64—Town Planning Classification or Zoning By-law for the land and/or buildings in the North Perth/Mount Hawthorn/Wembley/Leeder-ville Area being part of the City of Perth Municipal District.

IN pursuance of the powers conferred upon it by the abovementioned Act and of all other powers enabling it the Council of the abovementioned Municipality hereby records having resolved on the twelfth day of November, 1979, to make and submit for confirmation by the Governor, the following amendment to By-law No. 64:

That the following portions of land shown hereunder:-

Portion of Swan Location 391 and being Lot 510 on Plan 133 and being the whole of the land comprised in Certificate of Title Volume 1008, Folio 338:

Portion of Swan Location 391 and being Lot 511 on Plan 133 and being the whole of the land comprised in Certificate of Title Volume 1158, Folio 128.

be and are hereby excised from the No. 1 Zone Classification and reclassified and included in the No. 16 Zone Classification and that the North Perth/Mount Hawthorn/Wembley/Leederville Area Plan No. 64 be and is hereby amended accordingly.

Dated this 6th day of February, 1980. The Common Seal of the City of Perth was hereunto affixed in the presence of—

[L.S.]

F. C. CHANEY,

Lord Mayor.

G. O. EDWARDS,

Town Clerk.

Recommended-

JUNE CRAIG, Minister for Local Government.

Approved by His Excellency the Governor in Executive Council this 20th day of February, 1980.

R. D. DAVIES, Clerk of the Council.

LOCAL GOVERNMENT ACT, 1960-1979. The Municipality of the City of Stirling. By-laws Relating to Street Lawns and Gardens.

IN pursuance of the powers conferred upon it by the abovementioned Act and of all other powers enabling it the Council of the abovementioned Municipality hereby records having resolved on the 18th day of December, 1979 to make and submit for confirmation by the Governor the following By-laws—

The By-laws of the City of Stirling published in the Government Gazette of the 12th May, 1971 are hereby amended in the following manner—

- By-law 488 is revoked and the following by-law inserted in its place—
 "488. A person desiring to plant and maintain a garden or pave
 or landscape as part of or instead of a street lawn or to plant
 shrubs thereon may make application to the Council for permission
 to do so."
- By-law 489 is revoked and the following by-law inserted in its place— "489. A person shall in his application—
 - (a) give full particulars of the proposed paving, landscaping, garden and shrubs and any proposed pipes or sprinklers;
 - (b) indicate proposed levels and grades in relation to the carriageway, footpath and any future footpath and any street improvements:
 - (c) comply with any levels and grades established or given by the Council;
 - (d) indemnify the Council against liability in respect of any injury or damage caused to any person or property by the paving, landscaping or planting and maintaining of the garden and shrubs;
 - (e) if the application is made by an occupier of land abutting on a street, include in his application the written consent of the owner of that land and an indemnity from the owner indemnifying the Council against liability in respect of any injury or damage caused to any person or property by the paving, landscaping or planting and maintaining of the garden and shrubs; and
 - (f) state the materials proposed to be used by the applicant."
- 3. By-law 490 is revoked and the following by-law inserted in its place— "490. The Council may in its discretion grant or refuse permission to the planting and maintenance of a garden as part of or in place of a street lawn or to the planting of shrubs or to paving or landscaping as part of or instead of a street lawn and may at any time withdraw such permission."
- 4. By-law 491 is amended by-
 - (a) deleting the words "four feet" where they appear in lines 3 and 4 of paragraph (c) thereof and inserting in their place "0.75 metres";
 - (b) deleting "forty feet" appearing in line 4 of paragraph (c) and inserting in its place "12 metres";
 - (c) adding the following paragraphs after paragraph (g)-
 - (h) plant or maintain a garden in a street that is not graded evenly from the frontage of the land abutting the street to the carriageway of the street;
 - (i) plant or maintain in a street shrubs which are of a thorny nature or which otherwise constitute a hazard;

- (j) pave or maintain an area in place of a street lawn exceeding one third of the area of the street between the frontage of the land abutting the street to the carriageway of the street but excluding the area of the driveway;
- (k) place or permit to be placed loose stones or rocks on a street:
- (1) plant a garden in a street or plant shrubs or pave or landscape as part of or instead of a street lawn so that the garden shrubs paving or landscaping encroaches upon the carriageway of a street or any footway; and
- (m) plant a garden as part of or instead of a street lawn or plant shrubs or pave or landscape as part of or instead of a street lawn so that it extends beyond the frontage in respect of which the application is made."
- 6. By-law 493 is amended by-
 - (a) deleting "twelve inches" in line 2 of paragraph (b) thereof and inserting "300 millimetres" in its place;
 - (b) deleting "six inches" appearing in line 2 of paragraph (b) thereof and inserting "150 millimetres" in its place;
 - (c) deleting "eighteen inches" in line 1 of paragraph (d) thereof and inserting "450 millimetres" in its place;
 - (d) deleting "twenty-four inches" in line 2 of paragraph (d) and inserting "600 millimetres" in its place;

 - (e) deleting "six inches" in line 2 of paragraph (b) and inserting "150 millimetres" in its place; and
 (f) deleting "twelve inches" in line 2 of paragraph (e) thereof and inserting "300 millimetres" in its place.
- 7. The following by-laws are inserted after by-law 491—

"491A. A person shall not use any materials for paving or landscaping other than blocks, bricks, pre-cast concrete slabs or other paving material approved by the Council.

491B. A person who plants a garden or paves or landscapes as part of or instead of the street lawn or plants shrubs thereon shall, where there is no footway, provide and maintain as part of that garden or lawn or paved area, a strip of land 1.5 m wide parallel and adjacent to the boundary of the street sufficiently stable and unobstructed for pedestrian traffic."

- 8. By-law 494 is revoked and the following by-law inserted in its place-"494. The Council may at any time by notice in writing to the owner or occupier of land that abuts upon that portion of the street wherein a lawn or garden is planted or which is paved or landscaped require the owner or occupier to remove any tree shrub water piping fitting paving or landscaping material and where the owner or occupier does not comply with the notice remove the tree shrub piping fitting paving or landscaping material at the expense of the owner or occupier and any expense incurred by the Council pursuant to this by-law may be recovered from the owner or occupier in a court of competent jurisdiction."
- 9. By-law 495 is revoked and the following by-law inserted in its place-"495. (1) The Council or any other authority empowered by law to dig up a street, may, without being liable to compensate any person therefor, dig up all or any part of a lawn or garden in a street or any paving or landscaping, for the purposes of carrying out any works and may also regrade or reshape the area between the pavement and the property line or footpath.
 - (2) A person employed by the Council or other authority acting pursuant to this by-law shall not disturb a lawn or garden or any paving or landscaping or damage any pipes laid under it or them to any greater extent than is reasonably necessary for the purpose of carrying out any authorised works and shall upon the completion of the works, reinstate the lawn or garden or paving or landscaping, as far as is reasonably practicable."

Dated this 10th day of January, 1980. The Common Seal of the City of Stirling was hereunto affixed by authority of a resolu-tion of the Council in the presence of—

G. J. BURKETT.

ILS.1

R. A. CONSTANTINE, Acting Town Clerk.

Mayor.

Recommended-

JUNE CRAIG, Minister for Local Government.

Approved by His Excellency the Governor in Executive Council the 20th day of February, 1980.

Clerk of the Council.

LOCAL GOVERNMENT ACT, 1960-1979.

The Municipality of the Town of Mosman Park.

By-laws Relating to the Establishment of a Dog Pound and the Control of Dogs.

PURSUANT to the powers conferred upon it by the Dog Act, 1976 the Council of the Town of Mosman Park records having resolved on the 20th day of December, 1979, to amend its By-laws relating to the establishment of a dog pound and the control of dogs by the deletion of the Schedule of Fees and the substitution of a new Schedule of Fees as under:—

The Schedule.

Fees.

	\$
For the seizure and impounding of a dog	15.00
For the sustenance and maintenance of a dog in a Pound per day	3.50
For the destruction of a dog	1.00

Dated this 21st day of December, 1979.

The Common Seal of the Town of Mosman
Park was affixed hereto in the presence
of—
[L.S.]

D. G. JONES, Mayor. D. A. WALKER Town Clerk.

Recommended-

JUNE CRAIG, Minister for Local Government.

Approved by His Excellency the Governor in Executive Council this 20th day of February, 1980.

R. D. DAVIES, Clerk of the Council.

LOCAL GOVERNMENT ACT, 1960-1979.

The Municipality of the Town of Mosman Park.

Adoption of Draft Model By-laws Relating to Signs, Hoardings and Bill Posting.

IN pursuance of the powers conferred upon it by the Local Government Act the Municipality of the Town of Mosman Park hereby records having resolved on the 22nd day of November, 1979, to adopt without amendment the Local Government Model By-laws (Signs, Hoardings and Bill Posting) No. 13 as published in the Government Gazette dated the 11th June, 1963, and as amended by notices published in the Government Gazettes dated 10th December, 1964 and 21st June, 1974.

Dated this 5th day of December, 1979.

The Common Seal of the Town of Mosman
Park was affixed hereto in the presence
of—
[L.S.]

D. G. JONES, Mayor,

D. A. WALKER, Town Clerk.

Recommended-

JUNE CRAIG, Minister for Local Government.

Approved by His Excellency the Governor in Executive Council this $20 \mathrm{th}$ day of February, 1980.

R. D. DAVIES, Clerk of the Council.

LOCAL GOVERNMENT ACT, 1960-1979.

Municipality of the Shire of Irwin.

By-laws Relating to Fences.

IN pursuance of the powers conferred upon it by the abovementioned Act and of all other powers enabling it, the Council of the Shire of Irwin hereby records having resolved on the 8th day of February, 1978, to make and submit for confirmation by the Governor the following By-laws:

- 1. (i) In these By-laws, unless the context otherwise requires, the following terms shall have the meanings set against them hereunder respectively:
 - "Council" means the Council of the Shire of Irwin.
 - "dangerous" in relation to any wall or fence means a fence that is likely to collapse or fall or part of which is likely to fall by reason of faulty design, location, construction, deterioration of materials, damage by termites, decay, changes in ground level or any other cause.
 - "dividing fence" has the meaning given to it by the Dividing Fence Act, 1961.
 - "fence" includes a wall and a retaining wall.
 - (ii) These By-laws shall apply to the townsites of Dongara and Port Denison.
- 2. No person shall commence to erect or proceed with the erection of, or construct or re-construct or alter any fence or any hood or pergola forming part of a fence exceeding 1.8 metres in height on any lot boundary or adjacent thereto, unless he has lodged, with the Council, two copies of the plan and specifications of a proposed fence and that plan and those specifications have been approved by the Council.
- 3. Except where any intersection or junction has the standard truncation of 8.5 metres or more no person shall on any allotment of land situated at the corner of two streets or the corner of a street or a right of way erect a fence on or adjacent to the boundary of the street or right of way greater than 0.75 metres in height within six metres of the corner of the street or right of way.

4. No person shall-

- (a) erect a fence constructed otherwise than of one or more of the following—brick, concrete, masonary, wrought iron, tubular steel, link mesh, timber, asbestos or other materials approved by the Council;
- (b) in the case of an allotment situated at the intersection of two streets, erect a fence situated at the lot boundary facing the less important of the two streets for a distance of at least 7.6 metres along that street of a design and of materials different from those of the fence along the frontage of the allotment. In the case of a dispute as to which is the less important of the two streets, the decision of the Council shall be final;
- (c) use iron spikes or broken glass on fence, gate or other part of premises or on anything erected on property abutting a street, way, footpath or other public place;
- (d) erect a fence of sheet iron or corrugated iron or used barbed wire on a fence or gate unless the barbed wire is not less than 2 metres above the ground level immediately thereunder without the written consent of the Council, which consent Council may in its discretion grant on such terms and conditions as it deems fit;
- (e) erect a dangerous fence on or within 3 metres of the boundary of a public place.
- 5. (i) The owner of land on which a fence is erected shall maintain the fence in good condition and in such manner as to prevent it from becoming dangerous, delapidated, unsightly or prejudicial to the property in or the inhabitants of the neighbourhood.
- (ii) Where the fence is a dividing fence each of the owners of the adjoining land is liable to maintain it as required by sub-bylaw (i) hereof.
- 6. The Council may give notice in writing to the owner or to the occupier of any land upon which there exists a fence that has not been maintained in accordance with By-law 5 requiring such owner or occupier to pull down, remove, repair, paint or maintain such fence within the time stipulated in the notice.
- 7. If an owner or occupier of land who has been given notice pursuant to By-law 6 fails to comply therewith the Council may enter upon such land and maintain the fence and recover the amount of the expenses thereof from the owner in a Court of competent jurisdiction and may prosecute the owner for committing a breach of By-law 5.
- 8. A person who fails to comply with a notice given to him pursuant to By-law 6 or who does anything which is prohibited by these By-laws or who fails to do a thing which he is required or directed to do by these By-laws commits an offence.

- 9. A fence constructed in accordance with the specifications set out in the schedule hereto, with the exception of that part of the specification concerning a fence located on the frontage of a property, is hereby prescribed to be a sufficient fence for the purposes of the Dividing Fences Act, 1961.
 - 10. A person who is guilty of an offence against these By-laws is liable to:—
 - (a) a maximum penalty of \$200;
 - (b) a maximum daily penalty during the breach of \$20 per day.

Schedule.

(a) Fences along front and side boundaries:-

Subject to By-laws 2 and 3 of these By-laws, and for a distance of 7.6 metres from the street alignment along a side boundary, the fence shall comprise either brick, concrete, masonry, wrought iron, tubular steel, link mesh or timber, sheeted with pickets, palings, boardings or asbestos, or other materials approved by the Council to a height of not more than 1.8 metres.

Thereafter along the side boundary the fence shall be as follows:—

Front corner posts shall be $125\,\mathrm{mm}\times125\,\mathrm{mm}\times1.8\,\mathrm{m}$ and rear corner posts shall be $125\,\mathrm{mm}\times125\,\mathrm{mm}\times2.1\,\mathrm{m}$ and intermediate posts shall be $125\,\mathrm{mm}\times75\,\mathrm{mm}\times2.1\,\mathrm{m}$ all spaced at not more than $2.7\,\mathrm{m}$ centres.

All posts shall have tops with 38 mm weather and shall be sunk at least 600 mm into the ground.

Corner posts shall be strutted two ways with $100\,mm\,x\,50\,mm$ soles and $75\,mm\,x\,50\,mm$ struts.

Intermediate posts shall be double yankee strutted with 150 mm x 450 mm struts.

Posts shall be checked for two rows of rails. Rails shall be $75~\text{mm} \times 50~\text{mm}$ each rail spanning two bays of fencing with joints staggered.

A fence shall be covered with not less than 75 mm x 19 mm x 1.8 m sawn pickets or palings placed not more than 75 mm apart, double nailed to each rail.

All pickets or palings shall be placed not more than 75 mm apart and shall be double nailed to each rail.

(b) Fences along rear boundary:-

Corner posts shall be not less than $125\,\mathrm{mm}\,\mathrm{x}\,125\,\mathrm{mm}\,\mathrm{x}\,2.1\,\mathrm{m}$ and intermediate posts shall be not less than $125\,\mathrm{mm}\,\mathrm{x}\,75\,\mathrm{mm}\,\mathrm{x}\,2.1\,\mathrm{m}$ spaced at not more than $2.7\,\mathrm{m}$ centres.

All posts shall have tops with weather of $38\,\mathrm{mm}$ and shall be sunk at least $600\,\mathrm{mm}$ into the ground.

All corner posts shall be strutted two ways with 100 mm x 50 mm soles and 75 mm x 50 mm struts.

Intermediate posts shall be double yankee strutted with $50 \text{ mm} \times 25 \text{ mm} \times 450 \text{ mm}$ struts.

Posts shall be checked for two rows of rails.

Rails shall be not less than $75~\text{mm} \times 50~\text{mm}$ each rail spanning two bays of fence with joints staggered.

A fence shall be covered with not less than 75 mm x 19 mm x 1.8 m sawn pickets or palings placed not more than 75 mm apart, double nailed to each rail.

All pickets and palings shall be placed not more than 75 mm apart and shall be double nailed to each rail.

(c) Where all or portion of the side boundary of one lot forms all or portion of the rear boundary of another lot the provisions relating to rear boundaries shall apply to such side boundary or portion thereof.

Dated this 18th day of December, 1979.

The Common Seal of the Shire of Irwin was hereunto affixed in the presence of—

[L.S.]

J. B. FITZHARDINGE, President.

J. PICKERING,

Shire Clerk.

Recommended-

JUNE CRAIG, Minister for Local Government.

Approved by His Excellency the Governor in Executive Council this 20th day of February, 1980.

R. D. DAVIES, Clerk of the Council.

LOCAL GOVERNMENT ACT, 1960-1979.

The Municipality of the Shire of West Kimberley.

By-laws Relating to Hawkers and Stallholders.

IN pursuance of the powers conferred upon it by the abovementioned Act and of all other powers enabling it, the Council of the abovementioned Municipality hereby records having resolved on the 22nd May, 1979, to make and submit for confirmation by the Governor the following By-laws and repeals all By-laws to regulate Hawkers at present in force within the Shire of West Kimberley.

- 1. Definitions.
 - "Act" means the Local Government Act, 1960.
 - "Clerk" means the Shire Clerk or person for the time being acting in that capacity.
 - "Council" means the Shire of West Kimberley.
 - "District" means the Shire of West Kimberley.
 - "Hawker", "Stall" and "Stallholder" have the meaning assigned to them by sections 217 and 242 of the Act.
 - "Licensee" means a person to whom a licence is granted under these By-laws.
 - "Licence" means a licence issued pursuant to these By-laws.
 - "Member of the Police Force" means a member of the Police Force of Western Australia.
- 2. A person shall not hawk any goods, wares or merchandise within the district unless he holds a current licence under these By-laws.
- 3. Subject to these By-laws, the Council may issue Licences and may at its discretion, issue Licences for less than twelve months, but not less than one month.
- 4. (1) A licence shall be in the form as set out in the First Schedule to the By-laws, and the Licence fees shall be the fees set out in the Second Schedule to the By-laws, and those fees shall be paid by the Licensee to the Council forthwith upon the issue to him of the licence.
 - (2) A licence is not transferable.
- (3) The Licence granted to a Hawker is valid for the hawking of the goods, wares or merchandise therein described only, and in the case of a licence limited to a part of the district, is valid for that part of the district only.
- 5. (1) Every person wishing to obtain a licence shall make application to the Council in writing.
 - (2) An application for a Hawkers Licence shall specify:
 - (a) The kind of goods, wares or merchandise which the applicant requires to hawk.
 - (b) The type of vehicle, conveyance or means of carriage to be employed in hawking.
 - (c) The period for which the licence is required.
 - (d) Where the licence is required to be limited to a part of the district, the part of the district to which it will apply.
 - (3) An application for a stallholders licence shall specify:
 - (a) The kind of goods, wares or merchandise which the applicant desires to sell.
 - (b) The location of the stall.
 - (c) The period for which the licence is required.
- 6. (1) The Council shall not issue a Hawkers or Stallholders licence (other than a renewal) to an applicant unless he produces to the Council a Certificate signed by two Justices of the Peace certifying that he is of good character and reputation, and is a fit person to exercise the trade of a Hawker.
- (2) The Council may refuse to issue a licence or may cancel a licence in the event that the applicant or the licensee (as the case may be):
 - (a) Is an undischarged bankrupt, or becomes bankrupt.
 - (b) Has been convicted or becomes convicted of an indictable offence.
 - (c) Has been twice convicted during the preceding five years, or is twice convicted in the space of five years of an offence against the By-laws of any Local Authority relating to Hawkers.
 - (d) Does not conform with the requirements of the By-laws made by the Council under the Health Act, 1911.
- (3) The Council may refuse to issue a licence if in its opinion the needs of the district or the portion thereof for which the licence is sought are adequately catered for by established shops or by persons to whom licences have been issued.
- 7. The Council may revoke any licence issued by it, on any of the grounds set out in By-law (6) hereof, or on the grounds:
 - (a) That the licensee has committed a breach of the terms or conditions of the licence.
 - (b) That the licensee is not conducting his business in a respectable or sober manner.
 - (c) That he has assigned his licence or does not himself carry on the business, or
 - (d) that he is not regularly carrying on the business for which the licence was granted.

- 8. Upon the cancellation of a licence the holder thereof shall forthwith return the licence to the Clerk and shall forfeit all fees paid in respect of the licence.
- 9. (1) The Council shall issue to every licensee a badge in the form set out in the Third Schedule for which the licensee shall pay the sum of one dollar.
 - (2) A licensee shall display his badge whilst hawking or conducting a stall.
- (3) A person shall not display a hawkers or stallholders badge unless he is the holder of a current licence.
- (4) Upon cancellation of a licence the holder thereof shall forthwith return his badge to the Clerk and shall forfeit the fee paid in respect thereof.
 - 10. A hawker whilst hawking or a stallholder whilst conducting a stall shall:
 - (a) Carry with him his licence and produce same upon demand to any Officer of the Council or member of the Police Force.
 - (b) Have his name legibly and conspicuously displayed upon his stall or vehicle, and
 - (c) when selling goods, wares or merchandise by weight, carry and use for that purpose, scales tested and certified in accordance with the provisions of the Weights and Measures Act, 1915.
 - 11. A hawker or stallkeeper shall not:
 - (a) Hawk or conduct a stall between the hours of sunset and sunrise the next day, or on any Sunday, Christmas Day or Good Friday without obtaining the consent of the Council.
 - (b) Loiter within a distance of two hundred metres of any shop or permanent place of business that has for sale any goods, wares or merchandise of the kind being hawked or offered for sale by the stallholder.
 - (c) Call his wares or cause or make any outcry, noise or disturbance likely to be a nuisance or cause annoyance to any person in that vicinity.
 - (d) Deposit or store any box or basket under his vehicle or upon the roadway or footpath.
 - (e) Obstruct the free passage of pedestrians or vehicle on any footpath or roadway, or
 - (f) act in an offensive manner.
- 12. The person to whom a stallholders licence is issued shall maintain the stall in good order and condition.
- 13. No person shall conduct a stall on private property unless there is adequate provision on the private property adjacent to the stall for the parking of customers' vehicles.
- 14. Notwithstanding any of the provisions of these By-laws, the Council may grant without fee, licences to conduct stalls in any street or way or on any land for any period specified in such a licence if such stalls are conducted solely for the purpose of raising money for religious, sporting or charitable purposes or any other organisation which in the opinion of Council should benefit from this provision.
- 15. The person to whom the hawkers licence is issued shall not remain stationary in any street or public place for any period longer than shall be necessary for the purpose of serving or treating with any customer or intending customer then offering to buy or treat.
- 16. Any person committing a breach of these By-laws or who is guilty of an offence against these By-laws shall be liable to:
 - (a) a maximum penalty of \$200.00 and
 - (b) a maximum daily penalty of \$20.00 per day during such breach continuing.

First Schedule.

HAWKERS OR STALLHOLDERS LICENCE.

Shire Clerk.

Second Schedule.

FEES FOR HAWKERS AND STALLHOLDERS LICENCES.

					Annually	Monthly
	Hawkers Licence		 		\$40	\$5
(b)	Stallholders Licence	****	 ••••	•	\$4 0	\$10

Third Schedule. (FORM OF BADGE)

\ ~ \	THE OF BRIDGE!
Shire of West Kimberley	
Hawker	s/Stallholders Badge
Issued to	
Valid to	
	Shire Clerk.
Dated this 29th day of June, The Common Seal of the Shire berley was hereunto affixed i of—	of West Kim-
[L.S.]	G. L. BROCKMAN, President,
	R. CHARLTON, Shire Clerk.
Recommended—	**************************************
	JUNE CRAIG, Minister for Local Government.
Approved by His Excellency day of February, 1980.	the Governor in Executive Council this 20th
	R. D. DAVIES, Clerk of the Council.
	

LOCAL GOVERNMENT ACT, 1960-1979.

Local Government Department, Perth, 20th February, 1980.

HIS Excellency the Governor in Executive Council, acting under the Local Government Act, 1960-1979, has been pleased to make the uniform general by-laws set out in the schedule hereunder.

> P. FELLOWES, Secretary for Local Government.

Schedule.

Uniform General By-laws.

Principal by-laws.

1. In these by-laws the Uniform Building By-laws, 1974 as reprinted and published in the *Government Gazette* on the 25th August, 1977 pursuant to the Reprinting of Regulations Act, 1954 and amended from time to time thereafter by notices so published are referred to as the principal by-laws.

By-law amended. 2. By-law 1.2 of the principal by-laws is amended by deleting the words "for Particular Rooms" in the reference to Part 51.

By-law amended.

- 3. Sub-bylaw (1) of by-law 1.3 of the principal by-laws is amended-
 - (a) by deleting the interpretation "automatic" and substituting an interpretation as follows-

"automatic"-

- (a) applied to a fire door, smoke door or other member required to prevent or restrict the spread of fire or smoke through an opening, means designed to close by the operation of an approved heat-actuated or smoke-actuated device; and
- vent, means (b) applied to a smoke-and-heat designed to open by the operation of an approved heat-actuated or fire-sensing device; ;
- (b) by deleting the interpretation "fire-isolated stairway" and substituting an interpretation as follows—

"fire-isolated stairway" means a stairway that is within a fire-resisting shaft, including the floor and top enclosing structure, and that meets the relevant requirements of the appropriate Table in Part 16; ;

(c) by deleting the interpretation "mezzanine" and substituting an interpretation as follows-

"mezzanine" means that space within a room which is situated between—

- (a) an intermediate floor constructed within the room but not extending across the full area of the room; and
- (b) the floor level, ceiling, or roof, as the case may be, next above the intermediate floor; ; (d) as to the interpretation "open-deck parking station", by inserting immediately before the word "area" where it first appears in line four the word "unobstructed";

(e) as to the interpretation "plot ratio" by deleting the passage commencing with the words "the ratio" in line one and continuing to the end of paragraph (a) and substituting the following passage—

the ratio of the gross total of the areas of all floors to the area of land within the site boundaries, and in calculating the gross total of the areas of all floors the areas shall be measured over any walls, and—

- (a) in the case of Class 1 and 1A buildings, include passages, lift shafts, stairs, garages, outbuildings and amenities but not—
 - (i) verandahs, or carports attached to dwellings, the sides of which are completely open over not less than a half of their total perimeter;
 - (ii) free standing carports completely open on all sides; ;
- (f) by deleting the interpretation "private garage" and the next succeeding interpretation and substituting interpretations as follows—

"private garage" means-

- (a) a garage of a Class 1 or 1A building; or
- (b) a storey or part of a storey capable of accommodating not more than three vehicles, of a building not being of Class 1 or 1A;

"public corridor" means a corridor, hallway or the like which—

- (a) serves as a means of egress from two or more sole-occupancy units to a required exit from the storey concerned; or
- (b) is required by these by-laws to be provided as a means of egress from any portion of a storey to such an exit; ;

and

(g) by deleting the interpretation "self-closing" and substituting an interpretation as follows—

"self-closing", applied to a door or window, means equipped with an approved device designed to bring the door or window to the fully closed position immediately after each manual opening; .

By-law 11.1 amended. 4. Paragraph (c) of sub-bylaw (1) of by-law 11.1 of the principal by-laws is amended by inserting after the word "distance" where first appearing in line one the words "of a wall from a boundary of the site".

By-law 11.2 amended.

- 5. By-law 11.2 of the principal by-laws is amended-
 - (a) by revoking sub-bylaw (1) and substituting the following sub-bylaw—
 - (1) Except where authorised to do so under sub-bylaw (3), a person shall not construct a building or an addition to any building, in a residential district, so that any wall of the building or addition or any part of eaves projecting towards a street alignment of the site by more than one metre beyond a wall of the building or addition is—
 - (a) between the street alignment of the site and the building line fixed by the council, by by-law, for that particular street or that part of the street; or
 - (b) where no such building line has been fixed by the council, within 7.5 m of the street alignment that it is to face or is, where the site has a frontage to more than one street, within 7.5 m or such lesser distance as the council may fix, of the other street alignment or alignments.;

and

- (b) by revoking sub-bylaw (3) and substituting the following sub-bylaw—
 - (3) The council may, where it is satisfied that special circumstances warrant it so doing, authorise the construction of a building or an addition to a building in a position that would but for that authorisation be contrary to sub-bylaw (1).

By-law 11.3 amended.

- 6. Sub-bylaw (1) of by-law 11.3 of the principal by-laws is amended by deleting paragraph (c) and substituting the following
 - (c) any Class 1, 1A or III building so that the horizontal distance from any point on a site boundary to-
 - (i) any part of the building—is less than 750 mm;
 - (ii) any part of the building at the level of the lowest storey the floor of which is more than 1830 mm above the natural ground level at that point—is less than 1800 mm; or
 - (iii) any part of the building higher than every part to which subparagraph (ii) refers—is less than 3 300 mm.

By-law amended.

- 7. By-law 11.4 of the principal by-laws is amended—
 - (a) by deleting paragraph (b) of sub-bylaw (1) and substituting the following paragraph—
 - (b) so that—
 - (i) the external walls of the building that face the rear boundary of the site have an average distance of less than 7.5 m from that boundary; or
 - the horizontal distance from any point on a boundary of the site, other than a street boundary, to a wall (including a footing wall or parapet wall) of—
 - (I) the building—is less than 900 mm;
 - (II) the lowest storey the floor of which is more than 1830 mm above the natural ground level of the ground at that point—is less than 2 400 mm; or
 - (III) the building, where the wall is higher than the storey referred to in item (II) of this subparagraph—is less than 3 300 mm,

without, however, affecting the operation of by-law 11.17; ;

- (b) as to paragraph (d) of sub-bylaw (1)—
 - (i) by deleting subparagraphs (i) and (ii) and substituting a subparagraph as follows-
 - (i) exceeds a plot ratio of 0.5;
 - (ii) by deleting the words "in any case" in each of subparagraphs (iii) and (iv); and
- (c) by revoking sub-bylaw (2) and remaking it as follows-(2) For the purposes of this by-law, the area occupied by a building includes the area occupied by outbuildings, but not unroofed terraces.

By-law 11.16

- 8. By-law 11.16 of the principal by-laws is amended by deleting paragraph (a) and substituting a paragraph as follows-
 - (a) in any area designated by the council as a single occupancy residential area, in the case of Class 1 or 1A buildings—
 - (i) the plot ratio does not exceed 0.5; and
 - (ii) the site coverage does not exceed 0.4;

By-law 16.5 amended.

9. By-law 16.5 of the principal by-laws is amended by deleting the passage "A.44," in paragraph (c) and substituting the numeral

By-law amended.

- 10. Sub-bylaw (6) of by-law 16.7 of the principal by-laws is amended by deleting paragraph (a) and substituting a paragraph as follows-
 - (a) has not been jointed by means of glue, or, if so jointed, it has been laminated or finger jointed and has been glued with resorcinol formaldehyde or resorcinol phenol formaldehyde glue;

By-law amended. 11. The heading to sub-bylaw (8) of by-law 16.9 of the principal by-laws is deleted and the following heading is substituted—

Buildings of Classes II, III and IX: Certain Parts to be Covered with Fire-protective Material.

By-law amended. 12. Sub-bylaw (10) of by-law 16.10 of the principal by-laws is amended by inserting after the passage "by-law 16.12" in line two the words "unless the structural member concerned has a fire-resistance rating of not less than half an hour"

By-law 16.11 amended.

- 13. Sub-bylaw (4) of by-law 16.11 of the principal by-laws and the heading thereto are amended—
 - (a) by deleting the word "Section" in the heading and substituting the word "Part"; and
 (b) by deleting the word "section" in line three of the sub-bylaw
 - and substituting the word "part".

By-law 16.12 and heading amended.

- 14. By-law 16.12 of the principal by-laws and the heading thereto are amended—
 - (a) by deleting the passage "of Classes II and III" in the heading; and
 - (b) by deleting the passage "and sub-bylaws (9) and (10) of by-law 16.11 for certain parts of Class II and Class III buildings of Type 3 and Type 5 construction" in lines two and three of the by-law and substituting the passage ", sub-bylaw (10) of by-law 16.10, and sub-bylaws (9) and (10) of by-law 16.11".

By-law 16.16 amended.

- 15. Sub-bylaw (2) of by-law 16.16 of the principal by-laws is amended—
 - (a) by deleting the word "shall" in line one of paragraph
 (a) and line two of paragraph (b) and substituting in each case the word "does";
 - (b) by deleting the word "shall" in line two of paragraph (c);
 - (c) by deleting the passage commencing with the comma in subparagraph (ii) of paragraph (c) and continuing to the end of that paragraph, and substituting the following passage—

"of not less than that set out in column 1 of Table 16.16(2)(c), has a fire-resistance rating of not less than that set out in column 2 of that Table opposite to the rating it is required elsewhere in this Part to have."; and

(d) by adding immediately after paragraph (c) the following Table—

Table 16.16(2)(c)

 $\begin{array}{c} \text{column 1} & \text{column 2} \\ \text{Required rating} & \text{Rating to meet conditions} \\ \text{(in hours)} & \text{in by-law 16.16(2)(c)} \\ \text{(in hours)} & \text{1} \\ 1 \\ 1 \\ 2 \\ 2 \\ 3 \\ 3 \\ \end{array}$

By-law 17.1 amended.

- 16. By-law 17.1 of the principal by-laws is amended-
 - (a) by revoking sub-bylaw (1) and the heading thereto and remaking them as follows—

Interpretation

(1) For the purposes of these by-laws, the rise in storeys of a building shall be calculated in accordance with the rules set out in this by-law.;

and

(b) by deleting the passage " "rise" " in line two of sub-bylaw (2) and in line one of sub-bylaw (6) and, in each case, substituting the word "rise".

By-law 17.2 amended. 17. Sub-bylaw (1) of by-law 17.2 of the principal by-laws is amended by deleting the passage "or VIII" in line two and substituting the passage "VIII, or IX".

Table 17.2 subs. 18. Table 17.2 of the principal by-laws is deleted and the following table is substituted— $\,$

TABLE 17.2 TYPE OF FIRE-RESISTING CONSTRUCTION REQUIRED EXCEPT IN A FIRE ZONE

RISE IN STOREYS	CLASS OF BUILDING									
	11	111	ν	VI	VII	VIIIa	VIIIb	IXa	IXb	
6 or more		· · · · · · · · · · · · · · · · · · ·				· · · · · · · · · · · · · · · · · · ·		1		
5	4	PE 1	Туре 2		TY	PE 1				
4			Туре 2		TYPE 2	TYPE 2				
3			Type 3	Type 2	Туре 3	Туре 3	Type 3			
2	Type 2	Type 3	Type 5	Type 5	Туре 5	Type 5	Type 5	Type 2	Type 3	
1	Type 5	Type 5	Type 5	Type 5	Type 5	Type 5	Type 5	Type 5	Type 5	

By-laws 18.2 and 18.3 amended. 19. By-laws 18.2 and 18.3 of the principal by-laws are amended by deleting the passage "or VIII" in line two of each by-law and substituting the passage "VIII, or IX" in each case.

18.3 subs.

Table 18.3 of the principal by-laws is deleted and the following table is substituted-

TABLE 18.3

TYPE OF FIRE-RESISTING CONSTRUCTION REQUIRED IN A SECONDARY FIRE ZONE

RISE IN STOREYS		CLASS OF BUILDING									
	11	111	v	VI	VII	VJ.IIa	ATIIP	IXa	IXb		
4 or more					TYPE 1		<u>'</u>	1			
3	:::	PE 1	Type 2	Туре 2	Type 2	Type 2	Type 2	TYF	E 1		
2	Type 2	Туре 2	Туре 3	Туре 3	Туре 3	Type 3	Туре 3	Type 2	Туре		
1	Type 3	Турс: 3	Type 3	Type 3	Туре 3	Туре 3	Type 3	Type 3	Туре		

By-law 18.5 amended. 21. By-law 18.5 of the principal by-laws is amended by deleting the passage "18.3 or by-law 18.4" in line three and substituting the passage "18.2 or by-law 18.3".

By-law amended.

- By-law 20.2 of the principal by-laws is amended by revoking sub-bylaw (1) and remaking it as follows-
 - (1) The report referred to in paragraph (b) of by-law 20.1 shall be an official report issued by one of the following testing authorities-
 - (a) Experimental Building Station, Department of Housing and Construction of the Australian Public Service;
 - (b) Fire Research Station, Building Research Establishment, Department of the Environment, Great Britain;
 - (c) Fire Insurers' Research and Testing Organisation, Great Britain;
 - (d) National Bureau of Standards, United States of America:
 - (e) Underwriters' Laboratories Incorporated, United States of America;
 - (f) National Research Council, Canada;
 - (g) Underwriters' Laboratories of Canada;
 - (h) Building Research Association of New Zealand;
 - (i) a laboratory
 - (i) registered with or approved by the National Association of Testing Authorities, Australia; or
 - (ii) approved by the Department of the Environment of Great Britain; or
 - (iii) approved by the Testing Laboratory Registration Council of New Zealand,

for the particular test concerned.

Table 20.10 amended.

- 23. Table 20.10 of the principal by-laws is amended—

 (a) by deleting the passage "measured according to by-law 20.6" in the second and third lines after the heading to the table;
 - (b) by deleting the words "Steel columns and pipe columns" where thrice appearing in column 1 and, in each case, substituting the words "Steel columns including fabricated columns":
 - (c) by inserting in column 8 the numeral "18" opposite the words "Sprayed to contour" where twice appearing in column 2 opposite the words "Steel columns and pipe columns" in column 1;
 - (d) by deleting the passage "Steel rolled or open-webbed joists, beams, girders and trusses" where twice appearing in column 1 and, in each case, substituting the passage "Steel beams including open-webbed joists, girders, trusses and the like";

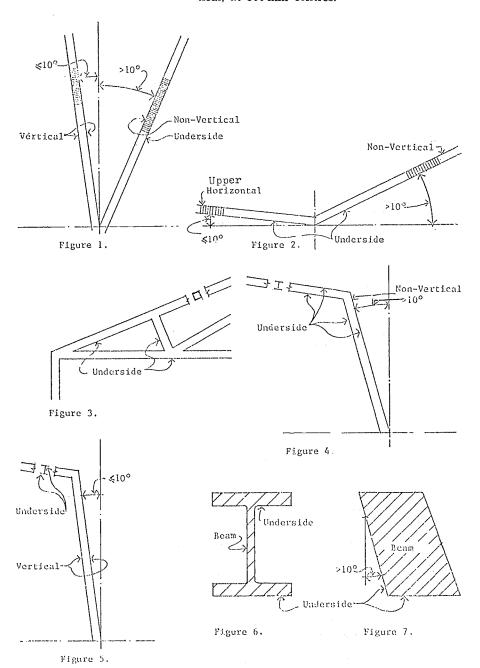
- (e) by deleting the passage "15, 17" where twice appearing in column 8 opposite the words "Sprayed to contour" in column 2 and opposite the passage "Steel rolled or openwebbed joists, beams, girders and trusses" in column 1, and, in each case, substituting the numeral "18";
- (f) as to annexure reference note 11 and the heading thereto-
 - (i) by deleting the words "and Pipe" in the heading and substituting the words "Including Fabricated"; and
 - (ii) by deleting the words "or pipe column" in lines one and two of subnote (1) and substituting the passage ", whether or not a fabricated column,";
- (g) as to annexure reference note 12 and the heading thereto-
 - (i) by inserting immediately after the word "Columns" in the heading, the words "Including Fabricated Columns"; and
 - (ii) by inserting immediately after the word "columns" in line one of the note the passage ", whether or not fabricated columns,";
- (h) as to annexure reference note 16 and the heading thereto—
 (i) by deleting the heading and substituting the heading—

Protection of Steel Open-webbed Joists, Girders, Trusses and the Like. ;

- (ii) by deleting the passage "rolled or open-webbed joist, beam, girder, or truss" in lines one and two of the note and substituting the passage "open-webbed joist, girder, truss or the like"; and
- (iii) by deleting the passage "beam, girder, or truss" in line one of paragraph (c) of the note and substituting the passage "girder, truss, or the like";
- (i) as to annexure reference note 17 and the heading thereto-
 - (i) by deleting the passage "Joists, Beams" in the heading and substituting the passage "Steel Open-webbed Joists, Girders, Trusses"; and
 - (ii) by deleting the words "beam or truss" in line two of the note and substituting the passage "girder, truss, or the like"; and
- (j) by adding after annexure reference note 17 an annexure reference note and heading and figures, as follows—
 - 18. Gypsum-perlite or Gypsum-vermiculite Plaster Sprayed to Contour.
 - (1) For the purposes of this note-
 - (a) a surface of a member is deemed to be-
 - (i) vertical at every point from which a line drawn perpendicular to the surface would be not more than ten degrees from horizontal;
 - (ii) an upper horizontal surface at every point from which a line drawn perpendicular to, and away from, that point would extend upwards at not more than ten degrees from vertical;
 - (b) the width of a surface at a point shall be the width of the surface measured across that point.
 - (2) The plaster applied to a member shall be reinforced in accordance with this note— $\,$
 - (a) in the case of a member having a crosssectional shape resembling the letter "H" or "I", at every point at which the width of a flat surface, other than an upper horizontal surface, of the member is more than—
 - (i) where the surface is vertical at that point, 450 mm;
 - (ii) where the surface is not vertical at that point, 300 mm;
 - (b) in the case of any other member, at every point on a surface other than an upper horizontal surface.
 - (3) Where reinforcement is required by this note it shall be— $\,$
 - (a) expanded metal lath complying with sub-bylaw (8) of by-law 20.8; or
 - (b) 13 mm x 13 mm x 0.710 mm galvanised steel wire mesh,

placed at a distance from the outer surface of the plaster of not less than one-third of the thickness of the plaster, and permanently fixed to the member—

- (c) where the surface of the member is vertical, at 450 mm centres; and
- (d) where the surface of the member is not vertical, at 300 mm centres.



Figures illustrating annexure reference note 18 to Table 20.10.

By-law 21.1 amended. 24. By-law 21.1 of the principal by-laws is amended by deleting the numeral "121" in line three of subparagraph (ii) of paragraph (c) and substituting the numeral "140".

By-law 22.11 and heading revoked and remade. 25. By-law 22.11 of the principal by-laws and the heading thereto are revoked and remade as follows—

Services Passing through Openings in Certain Walls or Floors.

22.11 (1) In a building of Type 1 or Type 2 construction, services associated with the functioning of the building and passing through a wall or floor shall, over the whole of their length, either be individual metal pipes, metal conduits, or the like, or be installed in shafts complying with Part 16.

- (2) Notwithstanding sub-bylaw (1), in a building of Type 1 or Type 2 construction that contains not more than three storeys and complies with Part 19, sanitary or water supply plumbing passing through a wall or floor referred to in that sub-bylaw—
 - (a) to the outside of the building; or
 - (b) into a shaft complying with Part 16 and having at the top a permanently mounted vent of which the area of the opening is not less than one-quarter of the cross-sectional area of the shaft.

may be of polyvinyl chloride. .

Table 24.25 amended. 26. Table 24.25 of the principal by-laws is amended by deleting the numerals "255" and "625" where appearing in the column headed "Rectangular" and substituting the numerals "250" and "630", respectively.

By-law 25.4 amended.

- 27. By-law 25.4 of the principal by-laws is amended—
 - (a) as to paragraph (b), by deleting the expression "149°C" in line three and substituting the expression "150°C"; and
 - (b) as to paragraph (c), by deleting the passage ", whichever is appropriate" in line four.

By-law 28.7A and heading added. 28. The principal by-laws are amended by inserting immediately after by-law 28.7 a by-law and heading as follows—

Particleboard.

Flooring.

28. 7A. Particleboard structural flooring used in a building shall comply with Australian Standard 1859 being item 56 of the First Schedule.

Table 41.2 amended. 29. Table 41.2 of the principal by-laws is amended by deleting the passage "087 or Australian Standard 086," in line two of paragraph (b) of item 15 and substituting the passage "2272 or Australian Standard 087".

By-law 47.3 amended.

- 30. Sub-bylaw (1) of by-law 47.3 of the principal by-laws is amended— $\,$
 - (a) as to paragraph (a), by deleting the passage "A13," and substituting the numeral "2049"; and
 - (b) as to paragraph (b), by deleting the passage "CA5," and substituting the numeral "2050".

By-law 49.4 amended. 31. By-law 49.4 of the principal by-laws is amended by revoking sub-bylaws (2) and (3) and the respective headings and remaking them as follows—

Office Buildings.

- (2) The minimum height of any room in a Class V building shall not be less than $2\,400\,\mathrm{mm}$.
- (3) The minimum height of any room in a Class VI building shall not be less than $2\,700~\mathrm{mm}$.

By-law 49.5 and headings revoked and remade. 32. By-law 49.5 of the principal by-laws and the headings thereto are revoked and remade as follows—

Projections and False Ceilings.

Projections.

- 49.5 (1) Notwithstanding anything contained in this Part, in Class II, III, IV, VII or VIII buildings beams, service pipes, or ducts may project below the minimum height prescribed for a room if the area in plan of those projections does not exceed 20 per cent of the floor area of the room and there is a minimum clear height of not less than—
 - (a) 2 250 mm in the case of Class II, III or IV buildings;
 - (b) 2 400 mm in the case of Class VII or VIII buildings. False Ceilings.
- (2) Notwithstanding anything contained in this Part, false ceilings may be constructed—
 - (a) in corridors, passages and recesses-
 - (i) in Class V, VI, VII or VIII buildings that are air-conditioned, at a height of not less than 2 250 mm:
 - (ii) in Class VI, VII or VIII buildings that are not air-conditioned, at a height of not less than 2 400 mm;
 - (b) in lavatory blocks in Class V, VI, VII or VIII buildings, at a height of not less than 2 250 mm.

By-law 50.4 and headings substituted

33. By-law 50.4 of the principal by-laws and the headings thereto are revoked and remade as follows—

Artificial Lighting.

Required in Certain Rooms.

- 50.4 (1) Where in any room not mentioned in sub-bylaw (1) of by-law 50.2 natural lighting by means of windows is not provided to a standard equivalent to that required by by-law 50.2 for rooms mentioned therein, a system of artificial lighting shall be provided to the rooms indicated in the following buildings—
 - (a) Class I, IA and IV buildings—sanitary compartments, bathrooms, shower rooms, airlocks and laundries;
 - (b) Class II buildings—sanitary compartments, bathrooms, shower rooms, airlocks, laundries, common stairways and other spaces designed for the common use of the occupants of the building;
 - (c) Class III, V, VI, VII, VIII, IX and X buildings—all rooms intended to be occupied by any person for any purpose and all corridors, lobbies, internal stairways and other spaces intended for internal movement or egress.

Exemption for Certain Rooms.

- (2) The Council may exempt a room from the requirements of sub-bylaw (1) if it is satisfied that by reason of—
 - (a) the nature of the use of the room; or
 - (b) the periods of occupation,

there will be no undue hazard to occupants seeking egress in case of emergency.

Standard

(3) Artificial lighting required by sub-bylaw (1) shall be in accordance with the requirements of Australian Standard 1680 being item 44 of the First Schedule.

By-law 50.7 amended.

- 34. By-law 50.7 of the principal by-laws is amended by adding at the end thereof a sub-bylaw and heading thereto as follows—

 Exemption for Certain Rooms
 - (4) The Council may exempt a room from the requirements of sub-bylaw (1) if it is satisfied that such exemption will not result in conditions that are detrimental to the health of the occupants of the room.

By-law 50.8 amended.

- 35. Sub-bylaw (1) of by-law 50.8 of the principal by-laws is revoked and remade as follows— $\,$
 - (1) Natural ventilation required by by-law 50.7 shall be provided by means of permanent openings or windows, doors or other devices which are capable of being opened and shall comply with the following requirements—
 - (a) the aggregate opening or openable size shall be not less than one-twentieth of the floor area of the room required to be ventilated;
 - (b) the opening or openable size shall be the net area available for the passage of air—
 - (i) through permanent openings; or
 - (ii) through windows, doors or other openable devices when opened to their designed maximum extent.

By-law 50.10 amended.

- 36. Sub-bylaw (3) of by-law 50.10 of the principal by-laws is amended— $\,$
 - (a) by deleting the words "section of the wall" in line two and substituting the words "leaves of the walls"; and
 - (b) by deleting the words "sections" and "section" in line three and, in each case, substituting the word "leaves".

Heading to Part 51 amended.

37. The heading to Part 51 of the principal by-laws is amended by deleting the words "FOR PARTICULAR ROOMS".

First Schedule amended. 38. The First Schedule to the principal by-laws is amended—
(a) by deleting item 4 and substituting an item as follows—
4. 2185-1978 Specification for

Fibrous Plaster Products. ;

- (b) by deleting item 24 and substituting an item as follows— 24. 2272-1979 Marine Plywood.;
- (c) by deleting the expression "A13-1963" in item 32 and substituting the expression "2049-1977";
- (d) by deleting the expression "CA5-1963" in item 33 and substituting the expression "2050-1977"; and
- (e) by adding at the end thereof an item as follows—

 56. 1859-1976 Flat Pressed
 Particleboard,

Second Schedule amended. 39. The Second Schedule to the principal by-laws is amended by deleting the passage ", except when stored in rolls" in line thirty-seven of Part E.

Third Schedule amended. 40. The Third Schedule to the principal by-laws is amended, as to Form 1, by inserting immediately below the words "Date of Certificate" the passage "Reference to Building Application "."

Fourth Schedule amended.

- 41. The Fourth Schedule to the principal by-laws is amended, as to Specification No. 3-
 - (a) by inserting immediately after the word "top" in line three of subparagraph (i) of paragraph (c) of clause 8 the words "of the"; and
 - (b) by deleting the figure designation "1" in line two of subparagraph (ii) of paragraph (c) of clause 8 and at the foot of the figure following that clause and, in each case, substituting the figure designation "8.1".

CEMETERIES ACT, 1897-1978.

Karrakatta General Cemetery (Reserve 745) By-laws.

IN pursuance of the powers conferred upon them by the abovementioned Act, the Trustees of the Karrakatta Cemetery hereby record having resolved on 13th December, 1979 to make and submit for confirmation by the Governor, the following by-laws.

The By-laws made by the Trustees of the Karrakatta Cemetery under provisions of the Cemeteries Act, 1897-1978, published in the Government Gazette on 8th July, 1970 and amended from time to time, are referred to in these By-laws as the Principal By-laws.

The Principal By-laws are amended as under:—

Schedule "A" is deleted and the following substituted.

First Schedule.

Tibo Collectio.	
1. On application for an Order for burial or cremation the following shall be payable:—	fees
(a) In public, private or lawn area graves:— For interment in grave For interment in Government free ground	\$ 150 60 30 75
Ordinary land for grave (2.4 m x 1.2 m) where directed Special land for grave (2.4 m x 1.2 m) purchased pre-need, selected by the applicant or deemed by the Trustees to be	200 270
(c) In lawn areas including maintenance:— Land for grave (2.4 m x 1.2 m) Special land for grave (2.4 m x 1.2 m) purchased pre-need, selected by the applicant or deemed by the Trustees	230 330
(d) Park section (including maintenance):— Land for grave (2.4 m x 1.2 m) Plaque and pedestal (to be erected within three months Ground level plaque 380 x 280 mm	230 135 100 150
(e) Jewish Orthodox Lawn section (including maintenance):— Land for grave (2.4 m x 1.2 m) with Stars of David markers	260 170
2. Ministers fee for each interment or cremation	10
0. 100 101 01111111111	300 150
4. Fee for permission to erect Monumental Work:—	
New monument with kerbing	55 30
Renovations and additions to any monument	20
Additional inscriptions on headstones	10
5. For enclosing with tiles (2.4 m x 1.2 m)	35
6. For maintenance of graves by keeping neat and free from weeds:—	
Grave 2.4 x 1.2 m per annum	20 30
For maintenance by watering, lawn cutting, etc. $2.4 \mathrm{m} \mathrm{x} 1.2 \mathrm{m}$	
per annum For maintenance by watering lawn cutting etc. 2.4 m x 2.4 m	50
per annum	85

from w	or long ter eeds until ve 2.4 m x	expiration	on of g	rant of	right of	f buria	il:—	t and	free	\$ 415
	ve 2.4 m x						••••		****	650
8. Fo Min	or cleaning imum fee	up neg	glected 	graves a	ccordin	g to v	vork 	require 	d:	25
9. Fi	ıneral Dire	ctors Ar	nnual L	icence F	ее					30
10. I	or copy of	G rant o	f Right	of Buria	1		••••		••••	20
	enalty fees each inter								₁₇ 15	15
For For	late arriv	al at C rture fr	emetery om Cei	gates neterv s	(By-law rates (E	31) 3v-law	32)		 	15 15
For For	interment each int gazetted p	erment	or cre	mation	on a	Saturd	lay, i	Sunday	or	55 70
12, C	remations.									
(a)	Persons se Children Old age	e, Inval	id or s	Service .	Pension	ers or	ı pro	ductior	ı of	95 55
	eith of t Governn	er Medi he fune nent in	ical or eral digent	Travel persons	concessi 	ion ca	rd at	the	time 	85 55
(b)	Stillborr Disposal	n child of ashes	(includi :	ng scatt	ering o	f ashe	s to	the wi		10
	Double	Niche, i	ncluding	g tablet g tablet	and firs	st stan	ıdard	inscrip	tion	90 120
(a)	Second Memorial	inscript	ion							35
(6)	and recess	sed vase								230 25
	Special	Ground	niche	maximu position					••••	290
(d)	Interme	g standa nt. indiv	ard tabl vidual l	et and re	servatio Memori	n for a al Ro	se G	arden	with	90
	Each II Interme	irtner i nt at f	ntermer oot of	ee furth it or ta individu	biet al shru	b in s	selecte	ed pos	ition	410 80
	incli inte Each fu	uding st rments rther in	andard terment	tablet ar or tabl	et	ation	ior th	ree Iur 	tner	525 80
(e)	Military Memoria	Jiche, n	ot incl	iding ta	blet					
	Memoria				dens, pl	us cos	t of			45 450
(f)	Memorial	al Wall Desk (P	Tablet Position	only)	dens, pl 	us cos	t of			450 135
	Single Double	al Wall Desk (P 	Tablet Position	only)	dens, pl 	us cos	et of	· · · · · · · · · · · · · · · · · · ·		450 135 230 460
	Single Double Collection Postage	al Wall Desk (P of ash of ash	Tablet Position es from	only) only) office in Austr	dens, pl alia	us cos 				450 135 230 460 20 25
	Single Double Collection Postage Scatterii Interme	al Wall Desk (P of ash of ash ng of as nt in f	Tablet Position es from es with hes to t	only) n Office in Austr he winds grave	dens, pl	us cos	et of			450 135 230 460 20 25 10 30
(g)	Single Double Collection Postage Scatterin Intermet Transfer Acceptance	al Wall Desk (P of ash of ash of ash ng of as nt in f of ash e and r	Tablet Positiones from es with hes to tramily es to neve egistrat	only) Office in Austr he winds grave v position ion of c	alia in, plus cremated	us cos	tablet	if requ	 	450 135 230 460 20 25 10 30 20
(g)	Single Double Collection Postage Scatterii Interme Transfer	al Wall Desk (P of ash of ash of ash of in f of ash of ash	Tablet Position es from the ses with the ses to new the test of t	only)	alia alia n, plus c remated	us cos	tablet	if requ	 	450 135 230 460 20 25 10 30
(g) (h) (i) The lacements described becomes	Single Double Collection Postage Scatterii Interme: Transfer Acceptanc Crematoria Non-stand By-laws set Ty Board a er, 1979.	of ashon of	Tablet Position es from es with hes to trainily es to never egistrat emorials the aboly convenience of the aboly conven	only) n Office in Austr he winds grave w position of complete the control of the	alia alia alia cremated ation adule weeting	us cos	tablet	if requ	 uired tside 	450 135 230 460 25 10 30 20 20
(g) (h) (i) The lacement of th	Single Double Collection Postage Scatterin Interme: Transfer Acceptanc Crematoria Non-stand By-laws set by Board ager, 1979.	of ashon of	Tablet Position es from es with hes to trainily es to never egistrat emorials the aboly convenience of the aboly conven	only) n Office in Austr he winds grave w position of complete the control of the	alia alia alia cremated ation adule weeting	us cos	tablet	if requ	ired tside Karra	450 135 230 460 25 10 30 20 20
(g) (h) (i) The lacement of th	Single Double Collection Postage Scatterii Interme: Transfer Acceptanc Crematoris Non-stand By-laws set ry Board a er, 1979. under the atta Cemet Trustees.	of ashon of	Tablet Position es from es with hes to trainily es to never egistrat emorials the aboly convenience of the aboly conven	only) n Office in Austr he winds grave w position of complete the control of the	alia alia alia cremated ation adule weeting	us cos	tablet ins fr	if requom out	ired tside Karra d on	450 135 230 460 20 25 10 30 20 20 20 katta 13th

Approved by His Excellency the Governor in Executive Council this 20th day of February, 1980.

JUNE CRAIG, Minister for Local Government.

> R. D. DAVIES, Clerk of the Council.

Recommended-

CEMETERIES ACT, 1897-1978. Walpole Cemetery By-laws.

651/59.

IN pursuance of the powers conferred upon it by the abovementioned Act and of all the powers enabling it, the trustees of the Walpole Cemetery hereby record having resolved on the 10th of September, 1979, to make and submit for confirmation by the Governor the following amendment to the by-laws relating to the Walpole Cemetery which were published in the Government Gazette on the 6th October, 1960:—

Schedule "A"—(b)—after line 12 in paragraph (b) add the following:—

"For interment of cremated ashes in a single niche \$15"
"For interment of cremated ashes in a double niche \$30"

Dated this 5th day of October, 1979.

E. THOMPSON, Chairman. J. M. JEFFERY, Secretary,

Recommended-

JUNE CRAIG, Minister for Local Government.

Approved by His Excellency the Governor in Executive Council this 20th day of February, 1980.

R. D. DAVIES, Clerk of the Council.

STATE ENERGY COMMISSION ACT, 1979.

The State Energy Commission of Western Australia, Perth, 20th February, 1980.

HIS Excellency the Governor in Executive Council acting pursuant to the provisions of the State Energy Commission Act, 1979, has been pleased to make the regulations set forth in the Schedule hereunder.

J. B. KIRKWOOD, Commissioner. W. C. HERON,

Secretary.

Schedule.

The State Energy Commission of Western Australia.

REGULATIONS

relating to the issue of certain Bearer Debentures and Inscribed Stock.

Citation and revocation.

- 1. (1) These regulations may be cited as the State Energy Commission (Bearer Debenture and Inscribed Stock) Regulations, 1980.
- (2) The regulations (in these regulations referred to as "the revoked regulations") relating to the issue of Debentures and Inscribed Stock made under the provisions of the repealed Acts published in the *Government Gazette* on 16th January, 1953, as amended from time to time by notices so published, are hereby revoked.

Interpretation.

- 2. (1) In these regulations, unless the context otherwise requires, the expression—
 - "debentures" means bearer debentures created and issued by the Commission;
 - "Debenture Register" means the book or records of the Commission in which debentures issued by the Commission are recorded;
 - "Registry" means a Registry established by or on behalf of the Commission in the State for the issue of debentures and the inscription of stock or in the State or elsewhere for the purposes of dealing therein;
 - "stock" means inscribed stock created and issued by the Commission;
 - "Stock Ledger" means the ledger or records of the Commission in which particulars of the stock are recorded;
 - "stockholder" means the person whose name is recorded in the stock ledger as the owner in respect of any stock;
 - "Schedule" means the schedule to these regulations;
 - "the Act" means the State Energy Commission Act, 1979;
 - "the Commission" means the State Energy Commission;
 - "the Registrar" means the Registrar of Stock for the time being appointed as such by the Commission, and may include a Deputy Registrar or agent appointed by the Commission to conduct marking facilities or otherwise to deal in stock;
 - "the repealed Acts" means the State Electricity Commission Act, 1945, as from time to time amended;

"Transfer" means an instrument of transfer and acceptance substantially complying with Form No. 2 in the Schedule.

(2) In these regulations, a reference to "the owner" shall be read as including a reference to owners in a joint account.

Registries.

- 3. The Commission may-
 - (a) establish, or arrange for the establishment of, within the State a Registry, and marking facilities or agencies for dealing in stock;
 - (b) elsewhere, arrange for the conduct of registries, marking facilities, or agencies for dealing in stock; and
 - (c) appoint such Registrars of Stock, Deputy Registrars of Stock, and agents in relation to dealing in debentures or stock,
 - as the Commission thinks necessary.

Debentures.

- 4. (1) A debenture issued under the revoked regulations shall be in a form substantially complying with Form No. 1 in the Schedule.
- (2) Debentures shall be numbered consecutively in an arithmetical progression whereof the common difference is one.
- (3) A debenture with the interest coupons annexed thereto, and every interest coupon after being detached therefrom, shall pass by delivery and without any assignment or endorsement.
- (4) The bearer of a debenture or detached interest coupon shall have the same rights as if he were expressly named as payee therein.
- (5) No interest shall be payable in respect of a debenture, except to the holder of the coupon representing the interest claimed upon delivery of that coupon.

Applications for Debentures.

- 5. (1) An application to purchase debentures shall be made in a form approved by the Commission, completed and signed by the person desiring to purchase the debentures, and lodged in the manner specified in the statement or prospectus inviting applications or, if no other manner is specified, transmitted by the applicant to the Registrar.
 - (2) A person who desires to purchase debentures shall pay-
 - (a) the full amount of the purchase price; or
 - (b) an amount by way of deposit approved by the Commission; or
 - (c) such amount and in such manner as may be required by the statement or prospectus inviting applications, at the time of making his application, but no debenture shall be issued until the full amount of the purchase price has been paid.
- (3) The Commission shall, as soon as may be convenient after the receipt of the purchase money in full, issue to the applicant the required debentures.
- (4) The balance of any money from the purchase of debentures which is payable by instalments shall be paid in accordance with the terms of the application and the statement or prospectus, and, unless otherwise provided in the statement or prospectus, where any such payment is not made the Commission may, after giving to the applicant fourteen days notice in writing of the intention to do so—
 - (a) cancel the debentures relating to the application;
 - (b) issue debentures to the applicant to the extent that the money which has been received represents debentures on which the full amount of the purchase price has been paid, and
 - (c) in either case, apply the moneys received in so far as not expended in accordance with paragraph (b) of this subregulation—
 - (i) in payment of expenses incurred in respect of the application; or
 - (ii) in satisfaction of any other moneys due to the Commission from the applicant,

and repay the balance, if any, to the applicant.

(5) A receipt for the debentures shall be given by the purchaser.

Provision for lost debentures and coupons.

6. Upon the Commission being satisfied that a debenture or any interest coupon of a number and sum specified by the claimant has been lost, or destroyed, before the debenture has been paid off, the Commission may cause a new debenture with interest coupons attached or a new coupon, as the case may require, to be issued, annotated as having been issued in lieu of the debenture or coupon so lost or destroyed and having the like currency and bearing the same date, principal sum and rate of interest as the debenture or coupon so lost or destroyed, and may deliver the same to the claimant upon the claimant giving sufficient security to the Commission to indemnify the Commission against any double payment.

Provisions for defaced debentures or coupons.

- 7. If a debenture or an interest coupon is defaced in any manner—
 - (a) the Commission may cancel the same and cause a new debenture or coupon to be issued in lieu thereof; and

(b) the new debenture or interest coupon shall have the like currency and be in all respects subject to the same provisions and refer to the same date, principal sum and rate of interest as the cancelled debenture or coupon.

Cancellation of debentures.

- 8. (1) A debenture paid off, discharged, exchanged or converted into stock shall be cancelled by the Commission.
- (2) Subject to subregulation (4) of this regulation any debenture or interest coupon cancelled by the Commission shall be destroyed in the presence of the Auditor General, or of an officer of the Auditor General authorised in that behalf in writing by the Auditor General, and of an officer of the Commission authorised in that behalf in writing by the Commission.
- (3) The Auditor General, or such officer of the Auditor General, before the debenture or interest coupon is destroyed shall note the facts for the purpose of the audit and accounts and furnish the Commission with a certificate particularising the debenture or coupon so destroyed, and the Commission shall retain that certificate in the appropriate Registry and cause the Debenture Register to be so noted.
- (4) The Commission may, instead of causing a cancelled debenture or interest coupon to be destroyed, cause the debenture or coupon to be marked or defaced, to indicate that it has been cancelled, in the presence of the Auditor General, or of an officer authorised in that behalf in writing by the Auditor General, and of an officer of the Commission authorised in that behalf in writing by the Commission, and cause the cancellation to be noted in the Debenture Register.

Inspection of the Debenture Register.

9. A certified copy or extract from the Debenture Register relating to the holding may be obtained by the holder of a debenture, or by his agent if the Registrar is satisfied as to his authorisation, upon payment on request of a fee not exceeding one dollar for each page or part of a page.

Exchange of debentures for stock or of stock for debentures.

- 10. (1) Where pursuant to the same prospectus debentures are issued on the same terms as inscribed stock and a person desires to exchange such debentures held by him for such stock, or *vice versa*, he shall transmit to the Registrar an application in a form acceptable to the Registrar and shall lodge with that application the debentures or (if required by the Registrar) any Certificate of Inscription of the stock held by him.
 - (2) The debentures lodged with such an application shall be cancelled.
- (3) For the purpose of exchange, the value of the stock and debentures shall be taken as par, and the exchange effected on that basis, and on every such exchange the appropriate entries shall be made in the Stock Ledger and Debenture Register.
- (4) Before delivering any debentures which are issued in exchange for stock, the Registrar shall cause the overdue interest coupons to be cut off and cancelled.
- (5) A person who applies to exchange stock for debentures shall, if so required by the Registrar, pay the cost of printing the debentures issued to him as a result of the application.
- (6) Where stock is exchanged for debentures, any stamp duty that may be entailed must be borne by the applicant.
- (7) The Registrar shall thereupon allot stock, or (as the case may be) allot and issue debentures, in accordance with the application.

Prospectus.

11. Where members of the public generally are to be invited to purchase debentures or to purchase stock, the Commission shall issue a prospectus inviting applications for such purchase setting out the price and the terms and conditions, including the rates of interest, to be applicable.

Applications for stock.

- 12. (1) An application to purchase stock shall be made in a form which is approved by the Commission or which accompanied the statement or prospectus inviting applications, completed and signed by the person desiring to purchase the stock, and lodged in the manner specified in that statement or prospectus, or if no other manner is specified, transmitted by the applicant to the Registrar.
- (2) The application may include a request for the transfer of the stock upon issue to a Registry of the Commission established otherwise than in the State.
- (3) In the case of a joint account, the application shall set out the names in the order in which they are to appear in the Stock Ledger.
 - (4) A person who desires to purchase stock shall pay—
 - (a) the full amount of the purchase price;
 - (b) an amount by way of deposit approved by the Commission; or
 - (c) such amount in such manner as may be required by the statement or prospectus inviting applications,
- at the time of making the application.
 - (5) On the application being received-
 - (a) the Registrar may cause to be sent to the applicant an interim receipt for any payment made; and

- (b) the Commission shall, as soon as may be convenient thereafter, proceed to allot stock.
- (6) The balance of any money for the purchase of stock which is payable by instalments shall be paid in accordance with the terms of the application and the statement or prospectus.
- (7) Unless otherwise provided in the statement or prospectus if any payment on stock issued as partly paid stock is not made on the due date, the Commission after giving to the holder thereof fourteen days notice of its intention to do so but without prejudice to its right to recover unpaid amounts, may—
 - (a) forfeit such stock;
 - (b) issue stock to the holder to the extent that the money which has been received can be utilised for the purchase of stock on which the amount of the purchase price liable to be paid at that date has been paid; and
 - (c) in either case, apply the moneys received by the Commission from the holder and any moneys received in respect of the re-issue, in so far as not expended in accordance with paragraph (b) of this subregulation—
 - (i) in payment of expenses incurred in respect of the re-issue; or
 - (ii) in satisfaction of any moneys due to the Commission from the former holder in respect to such stock or any other matter,

and repay the balance, if any, to the former holder; and

- (d) re-issue the forfeited stock or part thereof to any other person.
- (8) Unless otherwise approved by the Commission, stock shall be inscribed or remain inscribed only in amounts of \$100 or some multiple of \$100.

Manner of registration of stock.

- 13. (1) All stock issued shall be inscribed in a Stock Ledger kept in a system approved by the Commission at a Registry by entering therein the full name and address of the holder of the stock and the amount owned by him, and such other particulars as the Registrar may think necessary.
 - (2) No stock shall be inscribed in the names of more than four persons.
- (3) Firms shall not be registered as such or by reference to a trading or business name, but in the names of not more than four of the individual partners.
- (4) A person whose name is inscribed, or is proposed to be inscribed, in relation to stock shall lodge at the Registry at which the stock is inscribed a specimen of his signature, and shall verify that signature in a manner approved by the Registrar.
- (5) The Registrar may, before effecting any dealing in stock, require to be satisfied as to the authenticity of any document or purported authorisation to sign a document and may require it to be under seal.
- (6) Where the Registrar is satisfied as to any documents produced for the purposes of this regulation, and those documents, or copies of those documents, are retained by the Registrar or included in the Signature Register the Registrar shall not thereafter require such documents to be produced in respect of subsequent dealings.
- (7) If from any cause any authority given for the purposes of this regulation to an authorised person is substituted in favour of another person, or if the authority given to any specified person is cancelled or withdrawn, notification of the change shall be given to the Registrar in like manner to the giving of an authorisation.

Dealings by a body corporate.

- 14. (1) Stock may be inscribed in the name of a company or other body corporate but the Registrar may first require the body corporate to lodge at the Registry at which the stock is inscribed, or is proposed to be inscribed, as the case may be, evidence that each instrument required to be executed in respect of the stock by or on behalf of the body corporate has been executed in a manner that is effectual in law and binds the body corporate.
- (2) Where a document in connection with stock has been executed by a company or other body corporate by the affixing of its seal in the presence of and attested by persons purporting to be the persons authorised so to do by the rules or articles of the body corporate governing the mode of affixing the seal furnished to the Commission, that document shall, for the purposes of the Commission, be deemed to be duly executed by the body corporate and the Commission shall not be bound to enquire into the authority of those persons in the affixing or attesting of the seal or into the authenticity of their signatures.

Friendly Societies, Credit Unions, Industrial Unions, Industrial Organisations or Incorporated Associations.

- 15. (1) Stock may be inscribed in the name of any friendly society, or credit union, or industrial union of employers, or industrial union of workers, or other industrial organisation which the Registrar is satisfied is registered under the law of any State or of the Commonwealth, or any branch of a friendly society, industrial union or industrial organisation so registered, or in the name of any organisation or body incorporated under the provisions of any such law relating to the incorporation of associations.
- (2) The Registrar shall be furnished by any union, organisation, society or body in whose name stock is inscribed under this regulation with a certificate in a form approved by the Commission containing the names and signatures of two or more persons who are appointed to sign any document relating to stock inscribed in the name of that union, organisation, society or body.

- (3) Certificates, receipts and other documents relating to stock inscribed under this regulation shall be issued only to such person or persons as are appointed in that behalf.
- (4) No transactions in relation to stock inscribed in accordance with this regulation shall be effected unless those transactions are authorised by the persons so appointed, but the Commission shall be under no liability in respect of any such transaction which is, or purports to be, so authorised.
- (5) Whenever any person is appointed to replace a person authorised in accordance with a certificate furnished under this regulation, a fresh certificate shall be furnished by the union, organisation, society or body to the Registrar in accordance with this regulation.

Trusts not recognised.

- 16. (1) No notice of any trust express, implied or constructive shall be received by the Commission, and no entry of any trust shall be made in the Stock Ledger or any other record kept by the Commission.
- (2) Stock shall not be inscribed in the names of executors, administrators or trustees as such but in their individual names without reference to trustee-ship.
- (3) The Commission or Registrar shall not be bound to recognise any equitable or other claim to or interest in stock on the part of any person other than the person or persons whose name or names is or are inscribed in the Stock Ledger in respect of that stock.

Only persons whose names are inscribed recognised as owners.

- 17. (1) The Commission and Registrar shall, for all purposes, be entitled to regard the person or persons whose name or names are inscribed in the Stock Ledger as the true and absolute owners and holders of the stock in relation to which such name or names is or are so inscribed.
- (2) All receipts, discharges, releases and other documents whatsoever executed by such a person or persons in relation to such stock, or any interest therein or thereon, shall be deemed for all purposes and against all persons to be documents duly executed by the person or persons entitled to such stock or interest, as the case may be.

Change of registered particulars.

- 18. (1) Any change of the name, address or other registered particulars of a stockholder shall be forthwith notified in writing by him to the Registrar at the Registry at which the stock is inscribed and on the application being approved by the Registrar the change shall be recorded in the Stock Ledger.
- (2) Where an application to change the particulars registered in relation to a person in the Stock Ledger is received by a Registry less than 14 days before a payment of interest is due, the Registrar may decline to record the change specified in the application until after payment of that interest.

Receipt of registered stockholders.

- 19. (1) The receipt of the person in whose name stock stands in the Stock Ledger, or if it stands in the names of more persons than one the receipt of one of the persons named in the Stock Ledger, or the receipt of the attorney of such a person or an agent duly authorised, shall be a sufficient discharge of the Commission for any interest payable in respect of the stock or any document relating to that stock, notwithstanding any trusts to which the stock may then be subject and whether or not the Commission has had notice of the trusts, and the Commission shall not be bound to see to the application of the money paid upon such receipt.
- (2) If stock is held in joint names and one or more of the registered owners of the stock dies, becomes bankrupt, insolvent or otherwise legally incapable, the receipt of any one of the other joint owners or survivors, or of his attorney or an agent duly authorised shall be a sufficient discharge of the Commission for any interest payable in respect of the stock or any document relating to that stock, notwithstanding that a transmission has not been registered.
- (3) With regard to the payment of principal, the Registrar may require that a discharge shall be given by all stockholders in a joint account.

Verification of entries.

- 20. (1) Every entry in the Stock Ledger shall be verified or approved by the Registrar or such officer or agent of the Commission as the Commission shall from time to time appoint, and the Stock Ledger shall be audited from time to time by an officer appointed for that purpose by the Auditor General of the State.
- (2) A certified copy or extract of the entry in the Stock Ledger relating to his holding may be obtained by a stockholder, or his attorney or agent duly authorised on production of authority in writing, from the Commission upon payment on request of a fee not exceeding one dollar.

Powers of Attorney.

21. (1) A person may by power of attorney in a form approved by the Registrar appoint some person to be his attorney for any purpose in relation to his interest in any stock (including an application for conversion or to receive interest or redemption money) but if the power purports to confer authority to deal on behalf of persons holding stock jointly it must be executed by all the owners of that stock.

- (2) If the Registrar is satisfied that a power of attorney has been properly executed and attested and that the signatures thereto are genuine, and is of the opinion that it contains a power appropriate to the purpose, the Registrar may act upon the authority contained therein for that purpose in relation to stock.
- (3) The Registrar may require a power of attorney to be left at the Registry at least two clear days before it is acted upon.
- (4) Particulars of every power of attorney left at the Registry for notation shall be entered by the Registrar in a register.
- (5) A power of attorney shall be valid and effectual for all purposes therein mentioned until notice of its revocation or of the death, bankruptcy, insolvency, or unsoundness of mind of the donor of the power has been received by the Registrar.

Certificate of Inscription of Stock.

- 22. (1) At the written request of the stockholder the Registrar shall issue to that stockholder or to such other person as the stockholder may thereby request a Certificate of Inscription of Stock setting out the amount of stock inscribed in the name of that stockholder on the date specified in the request.
- (2) A Certificate of Inscription of Stock shall be delivered only to the person whose name is inscribed in the Stock Ledger as the holder of the stock for which the certificate is issued, or to his attorney, or to a member of a recognised Stock Exchange who represents such stockholder, or to a person authorised in writing by the stockholder to take delivery of the certificate.
- (3) The want of a Certificate of Inscription of Stock shall not prevent the owner of the stock from disposing of the stock.
- (4) The Registrar shall keep a record of each Certificate issued under this regulation.

Sales and Transfers Registers, and entries in the Stock Ledger.

- 23. (1) The Registrar shall maintain Sales and Transfer registers in accordance with a system approved by the Commission, in which shall be entered particulars of sales of stock to original purchasers, transmissions of stock, transfers of stock from one Registry to another, stock redeemed, stock converted, and any other transaction in respect of stock.
- (2) The registers maintained pursuant to subregulation (1) of this regulation form part of the Stock Ledger.
- (3) The Registrar shall cause the Stock Ledger to be compared with the Transfers and applications to ascertain that all the business transacted has been duly and properly entered and recorded.
- (4) Upon receipt of a request, in writing, from a stockholder so to do, the Registrar may amend the Stock Ledger if he is satisfied that any stock has been inscribed incorrectly in the Stock Ledger owing to a mistake in any document but if the Registrar so requires the stockholder shall furnish a statutory declaration of the circumstances to support the request to amend the mistake.
- (5) The Registrar shall take all necessary steps to secure specimen signatures of all stockholders, and the signatures to all forms lodged at the Registry after the application for stock has been received shall be tested by comparison with the specimen signatures, but where any person is unable to sign his name instruments required for the purposes of these regulations shall be executed by him and attested in such manner as the Registrar requires.
- (6) The Registrar may, if he deems fit, forward to the stockholder a notice of dealing in a form approved by the Commission upon any application being received by the Registrar relating to stock inscribed in the name of that owner, and the Registrar shall not register the transaction until sufficient time has elapsed for a reply to be received.
- (7) All possible precautions shall be taken by the Registrar for the security of the stock to its owner and to guard against fraud or improper transactions.
- (8) No person other than the officer or officers appointed by the Auditor General to audit transactions and the Registrar and officers or agents of the Commission immediately engaged on inscribed stock business and approved by the Registrar shall have access to any books, forms or other records except in so far as may be authorised pursuant to these regulations.
- (9) Officers or agents so appointed or approved shall not divulge any information coming to their knowledge by reason of or in the course of their duties, except as may be necessary for the conduct of their duties or as required by law.

Transmission of stock (other than by Transfer).

- 24. (1) Where stock is to be transmitted, in consequence of the death or bankruptcy or insolvency of the registered owner of the stock or for any other lawful reason, otherwise than by a Transfer, the person to whom it is to be transmitted, or his attorney or duly authorised agent, may apply in Form No. 3 in the Schedule to the Registrar at the Registry at which the stock is inscribed to be inscribed as the owner of the stock.
- (2) An application for transmission shall, if the Registrar so requires, be supported by a statutory declaration verifying the contents of the application.
- (3) The Registrar shall require the signature of a person who claims transmission of stock by virtue of his appointment as executor, administrator or trustee, to be verified to the satisfaction of the Registrar.

- (4) The probate of the will, letters of administration of the estate or an office copy of the adjudication or order of sequestration or vesting order, as the case may be, or any other document that authorises the transmission under this regulation shall be produced to the Registrar, if he so requires.
- (5) The Registrar may require any document produced pursuant to this regulation to be left at the Registry at least two clear days before the stock to which it relates is dealt with under these regulations, and shall enter or cause to be entered particulars of such documents in a register.
- (6) Where the Registrar is satisfied that stock is inscribed in the name of a person whose property is required by law to be placed in the hands of the Public Trustee, or of an officer holding a corresponding position in any other State of the Commonwealth or of any other officer charged with the duty of administering estates of deceased persons or missing persons or persons under disability (other than bankruptcy or insolvency), the Registrar may authorise the transmission of the stock to the name of the Public Trustee, the officer holding a corresponding position or other officer, but before doing so the Registrar may require a sufficient indemnity from the Public Trustee, the officer holding a corresponding position or other officer.
- (7) The Registrar shall, if he is satisfied that the provisions of these regulations have been complied with, effect any such transmission by entering a record of it in the Stock Ledger and inscribing in the Stock Ledger as the registered owner of the stock the name of the person to whom the stock has been transmitted.
- (8) The transmission of any stock effected pursuant to a statutory declaration produced and accepted in accordance with the provisions of these regulations is a valid discharge of the Commission against the claims of any other person whomsoever in relation thereto.

Transmission on death.

- 25. (1) The executor, administrator or trustee of the estate of a deceased stockholder (not being one of several joint stockholders) shall be the only person recognised by the Commission as having any title to the stock inscribed in the name of the deceased stockholder.
- (2) When one of the stock holders in a joint account relating to stock dies the survivor or survivors in the joint account shall be the only person or persons recognised by the Commission as having any title to or interest in that stock.
- (3) On completion of the proof of a death of a joint stockholder in a joint account and on receipt by the Registrar of an application for transmission in writing from the survivor or survivors in the joint account the stock shall be registered in the name of the survivor or survivors.
- (4) A person is not required to reseal in the State any probate of a will or letter of administration of an estate in order that a transmission of stock may be registered under these regulations if, in respect of the stock, probate of a will or letters of administration of an estate is or are produced to the registrar together with such further information as he may require.
- (5) Unless the Registrar otherwise requires, in the case of a transmission consequent on death where neither the probate of the will nor the letters of administration are produced to the Registrar, then—
 - (a) in the case of transmission to a survivor or the survivors of a joint owner; or
 - (b) in a case where the aggregate sum to be transmitted does not exceed three thousand dollars,
- a certificate of the death of the owner who has died, accompanied by a statutory declaration identifying the person named in the death certificate with the person who is shown as the registered owner of the stock, setting out the reasons why probate or letters of administration are not produced and declaring that the sum transmitted will be dealt with according to law, may be produced to the Registrar instead of the probate of the will or the letters of administration.
- (6) A person shall not have any claim against the Commission in respect to any transmission in pursuance of this regulation, but nothing in this regulation shall relieve the person to whom the stock is transmitted from any liability to account for or deal with the stock according to law.

Owner may transfer stock.

- 26. (1) The person whose name is inscribed in the Stock Ledger as the owner of stock may dispose of and transfer the stock in the manner provided by these regulations, and may give effectual receipts for money paid to him by way of consideration for stock.
- (2) Stock shall be transferable in the manner prescribed by these regulations and not otherwise.
- (3) Where a Certificate of Inscription was issued, on a Transfer of stock thereby affected being lodged for registration the Registrar may, if he thinks fit, require the production of the original Certificate of Inscription and may cancel and retain it.
- (4) To have effect, a Transfer effecting a change of ownership shall be executed by each of the parties to the transaction whether making or accepting the transfer, in person or by his attorney and the signatures to the instrument shall be verified in a manner approved by the Registrar.

Schedule—continued.

- (5) Except as regards the first payment of interest where under the conditions of the issue of any stock the Commission has provided that payment shall be made to the person to whom the stock was originally allotted, every Transfer shall pass the right to all interest becoming due and payable after the date of registration thereof, so that the Commission shall not be under any necessity to apportion any such interest as between the transferor and the transferee.
- (6) The owner of stock shall not transfer stock having a face value that is less than \$100 or is not an integer multiple of \$100, except with the consent of the Registrar.
 - (7) Every Transfer shall be lodged on a transfer day.
- (8) The transfer days will be Monday to Friday inclusive in each week from 10 a.m. to 3 p.m., save that a Transfer shall not be registered on any Saturday or a Sunday or where the relevant Registry is closed on a public holiday under the law of a State or of the Commonwealth.

Transfer of stock within a Registry from one person to another.

- 27. (1) Stock may be transferred within a Registry from one person to another by a Transfer executed by both parties and lodged at the Registry.
 - (2) A transfer of stock under this regulation shall be effected-
 - (a) by cancelling the inscription of the stock in the name of the transferor in the Stock Ledger; and
 - (b) by inscribing the stock in the name of the transferee in the Stock Ledger.

Transfer of stock from one Registry to another with change of ownership.

- 28. (1) The owner of stock may, by a Transfer executed by both parties and lodged at the Registry at which the stock is inscribed, transfer stock to the name of another person in the Stock Ledger at another Registry.
 - (2) A transfer of stock under this regulation shall be effected-
 - (a) by cancelling the inscription of the stock in the name of the transferor in the Stock Ledger at the Registry first-mentioned in subregulation (1); and
 - (b) by inscribing the stock in the name of the transferee in the Stock Ledger at the other Registry referred to in subregulation (1).

Transfer of stock from one Registry to another without change of ownership.

- 29. (1) Stock inscribed in a Stock Ledger at a Registry in the name of a person may be inscribed in a Stock Ledger at another Registry in the name of that person on application by the person in accordance with a form approved by the Registrar and lodged at the first-mentioned Registry.
- (2) Where stock is inscribed in the Stock Ledger at another Registry under subregulation (1), the inscription of the stock in the Stock Ledger at the Registry first-mentioned in subregulation (1) shall be cancelled.

Marking of Transfer.

- 30. (1) Subject to the provisions of subregulation (2) of this regulation, the owner of any stock, or his attorney or agent duly authorised, may, by means of a form approved by the Registrar and lodged at the Registry at which the stock is inscribed, request the Registrar to mark a Transfer which has been properly executed by the owner as transferor with the word "Stock Held Against this Transfer for \$ (insert face value) for a period of three calendar months from and including (insert date)", (or words substantially similar thereto) and where a Transfer is so marked the Registrar shall not give effect to any dealing in stock to which the Transfer relates within the period of three calendar months from and including the date of marking in respect of the amount of the inscription so marked, except in completion of the marked Transfer.
- (2) Nothing in subregulation (1) of this regulation shall prevent the owner from surrendering to the Registrar a Transfer so marked for cancellation within the period of three calendar months where that form of Transfer has not been executed by a transferee.
- (3) Notwithstanding that a Transfer marked in accordance with this regulation has been executed by a transferee the Transfer and that marking may be cancelled by the Registrar with the consent of both the transferor and the transferee and the Registrar may thereupon give effect to any other dealing in the stock to which the marked Transfer related.

Time for registration of Transfers.

- 31. (1) A Transfer may be registered at any time within three calendar months after the time the Registrar has marked it notwithstanding that the transferor after executing the Transfer has died, become bankrupt or insolvent.
- (2) After the expiry of the period of three calendar months the Registrar shall refuse to register the Transfer if he has had notice of the death, bankruptcy or insolvency of the transferor.

Transfer after notice of intention to redeem.

32. (1) Where debentures or stock have been issued for a period which may be determined, whether at any time or at one of several dates, by the Commission by notice, such a notice may (in default of other provisions in the relevant prospectus) be given by advertisement appearing at least six months before the intended date of determination in a daily newspaper published in each of the capital cities of the Commonwealth.

Schedule-continued.

(2) No transfer of the debentures or stock after the publication of such an advertisement shall affect the right of the Commission to redeem the debentures or stock at the date so notified.

Books to be closed, and ledgers balanced.

- 33. (1) A transaction relating to stock shall not, without the consent of the Registrar, be registered or dealt with within 14 days prior to the date upon which interest is due or within one month prior to the date of maturity of the stock, and the Stock Ledger shall be deemed to be closed during that period.
- (2) During the period for which the Stock Ledger is deemed to be closed the Commission shall cause the amount of the stock respectively standing to the credit of the several registered owners thereof to be ascertained and the balances to be struck and carried forward in the appropriate registers, and the persons who on the day the registers are so closed are inscribed as holders of stock shall be entitled to receive the interest next payable thereon.

Commission may sell or purchase stock.

34. The Commission may purchase stock that has been issued and may re-sell that stock.

Brokerage.

35. The Commission may pay moneys by way of brokerage for the making, procuring, negotiating, or obtaining the loan of any money borrowed by the Commission pursuant to these regulations, or in respect of any dealings relating thereto.

Interest.

- 36. (1) Except as is otherwise provided in this regulation, interest shall be paid in the manner set out in the prospectus inviting applications to purchase stock or by a cheque payable to the order of the stockholder and crossed "Not negotiable" sent by ordinary prepaid letter through the post, addressed to the stockholder, or the owner whose name in a joint account is first inscribed in the Stock Ledger, at his address last notified to the Registrar before the closing of the Stock Ledger.
- (2) At the risk of the stockholder payment of interest may be made into an account in a bank within the Commonwealth, whether that account is in the name of the stockholder or of some other person or body, under the following conditions—
 - (a) a stockholder who desires interest on stock owned by him to be paid to the credit of a bank account shall make application in a manner approved by the Registrar; and
 - (b) applications for payment into a bank account shall be lodged at the Registry at least 14 days before the interest is due and the instructions therein shall remain in force although the stock may have been added to or partly transferred.
- (3) Interest may be paid in a manner approved by the Registrar not otherwise provided for in these regulations, or to some person therein nominated by the stockholder on an application being made by the stockholder in a manner approved by the Registrar.
- (4) Interest on stock inscribed in the name of an infant or a person of unsound mind, jointly with others not under legal disability, may be paid as directed by the stockholders other than those under a disability, and without the concurrence of the infant or person of unsound mind, upon sufficient proof of legal disability being lodged with the Registrar.
- (5) Any one of the persons in whose name stock is inscribed may give a valid receipt for interest.
- (6) Where, under the conditions of the issue of any loan the Commission has provided that the first payment of interest on any stock shall be made to the person to whom the stock was originally allotted, then the original allottee shall for the purpose of the first payment of interest be deemed to be the stockholder or owner under this regulation.

Cessation of interest.

37. Interest on stock shall cease on the date of maturity of the stock.

Repayment of Principal.

- 38. (1) Stock shall be redeemable by payment in accordance with the provisions of the prospectus inviting applications to purchase stock.
- (2) Stockholders may, by agreement with the Registrar, arrange for repayment, when due, of the principal sum into a bank account.
- (3) Subject to any requirement of the Registrar made pursuant to subregulation (3) of regulation 19, any one of the persons in whose names stock is inscribed may give a valid receipt for payment in redemption of stock.

Schedule—continued.
Form No. 1.
Repayable
The State Energy Commission of Western Australia
DEBENTURE.
% No
Transferable by Delivery
\$s \$
This Debenture entitles the bearer to payment free of exchange at the Principal Office of the Commonwealth Bank of Australia at Canberra, Sydney Melbourne, Adelaide, Brisbane, Perth and Hobart or at the Head Office of the State Energy Commission of Western Australia at Perth of dollars together with interest thereon at the rate of per centum per annum in accordance with the attached coupons. Such sums are hereby charged and secured upon the revenues (within the meaning of the said Act of the State Energy Commission of Western Australia. The principal is repayable on the day of The Common Seal of the State Energy Commission of Western Australia was affixed hereto on the day of 19 in the
presence of SECRETARY COMMISSIONER
(Year of Maturity.)

There Mr. O
Form No. 2.
The State Energy Commission of Western Australia.
TRANSFER OF INSCRIBED STOCK.
Note. Before executing this transfer, read carefully the instructional notes.
I/We(Transferor's full name(s), address and occupation)
in consideration of the sum of \$ paid to me on(Actual date of sale)
in consideration of the sum of \$ paid to me on(Actual date of sale) hereby assign and transfer unto(Transferee's full name(s), address and occupation)
his/their executors, administrators, successors, or assigns, the sum of \$(Figures)
(
(Words) State France Commission of Western Australia Inscribed Stock in Loan
State Energy Commission of Western Australia Inscribed Stock in Loan No
interest accrued thereon. As witness
Signature(s) of Transferor(s)
a (Witness (es)
Notes Below (No witness required where this Document is signed under Company Seal or Power of Attorney)
Address
I/We hereby accept the stock abovementioned transferred into my/our name(s)
this day of
Transferee(s) (See below for interest instructions and specimen signature(s))
See Witness(es) (No witness required where this Document is signed under
Notes Company Seal or Power of Attorney) Below Qualification Company Seal or Power of Attorney
Address
NOTES:—(i) The Person signing this document must be personally known to the witness (unless witness is an officer of the Registry).
(ii) Where a person signs as a witness to more than one signature, such must be
(iii) The witness shall be a Justice of the Peace, Commissioner for Affidavits, Commissioner for Declarations (Commonwealth or State), Notary Public, Barrister or Solicitor, Member of a recognised Stock Exchange, a Bank Manager (who shall sign as such and add the Bank Stamp), a Stipendiary, Police or Resident Magistrate, an Officer of the Registry or such other person as the Registrar approves, but if signed in a country outside the Commonwealth and the Territories of the Commonwealth, an Australian Diplomatic Officer or Australian Consular Officer, a Judge, Magistrate, Justice of the Peace or Notary Public of that Country.
approves, but if signed in a country outside the Commonwealth and the Territories of the Commonwealth, an Australian Diplomatic Officer or Australian Consular Officer, a Judge, Magistrate, Justice of the Peace or Notary Public of that Country.

${\tt Schedule--} continued.$

Please pay ir	INSTRUCTION (TO B		
	by direct cheque. To the credit of		a # #1a
	Branch		
	book No.		
was to see the see that the see	and the state of t		
	CE USE ONLY		nature of Transferee(s) sual Signature)
Dr. Stock Re	egister	(0	
Cr. Stock Re	gister		
	t the Office of the Commission of W.A.		,
	Commission of W.A.	•••••	
	For	m No. 3.	
This is th	ne Application for Trai	nsmission referre	d to in the Declaratio
of	ma	de before me thi	sda
	19	T TD	
		J.P.	No
*	The State Energy Com	mission of Weste	
		ibed Stock.	III IIuouuiia.
			· ONY
To the Degic		OR TRANSMISSI	ON.
To the Regis	onar, Commission of Western	n Australia	
	the undermentioned tra		action officeted
From	who	nsier by transmi lately resided at	ssion effected.
	now	the	
	(Dead, Bankrupt or		
	Australia Inscribed Sto	ck as under:—	
Amount	of Amount of	T.oan	Rate Date of
(in word	Stock (in figures)	No.	Rate Date of Maturity
	rmentioned person(s) w		
and who cla	im(s) by transmission.	(Execute	or, Administrator, Trustee
Surname	e(s) Christian Name (ters) (block letters)	es Address	
(block let	ters) (block letters)	(block lette	ers) Occupation
accordance	t herewith the following with the requirements o	f the regulations	S.
Signature of			
Transmittee			
Witness			
Address			
Date	19	19.	19
Note			
	witness shall be a perso er for Affidavits, Comm		
	state), Notary Public, Ba		
Stoc	ck Exchange, a Bank Ma	nager (who shall	l sign as such and add th
	k Stamp), a Stipendiary he Registry or such othe		
the	application is signed in	a country outsid	e the Commonwealth an
the	Territories of the Comp	monwealth, the	witness shall be a perso
wno	is an Australian Diplom udge, Magistrate, Justic	atic Officer or A	ustralian Consular Office
	itry.	c of the reacc	of Notary Labric of the
	witness shall state the	e capacity in wl	nich he has attested th
sign	ature and the mandate lations.		
For o	ffice use only	Specimen Sig	nature of Transmittee
Entored		(U	sual Signature)
	egister		
Cr. Stock R	egister	***************************************	
	n behalf of the		
Western Aus	y Commission of stralia		
Examined			

FACTORIES AND SHOPS ACT, 1963-1978.

Order.

- I, RAYMOND JAMES O'CONNOR, Minister for the time being charged with the administration of the Factories and Shops Act, 1963-1978, acting pursuant to the provisions of section 7 of that Act do hereby-
 - (a) declare that the provisions of the Factories and Shops Act, 1963-1978, except the provisions thereof relating to Industrial Awards and Agreements, do not apply—
 - (i) between the hours of 10.00 a.m. and 6.00 p.m. on the 18th March, 1980;
 - (ii) between the hours of 10.00 a.m. and 9.00 p.m. on the 19th March, 1980, and
 - (iii) between the hours of 9.00 a.m. and 6.00 p.m. on the 20th March, 1980, to those parts of the 27th, 28th and 29th Floors of the City Centre, 44 St. George's Terrace, Perth, in which the Business Efficiency Fair, 1980, will be held;
 - (b) subject the exemption granted by paragraph (a) of this Order to the condition that goods that are on stalls or that are exhibits forming part of that Fair and are not goods prescribed to be exempted goods under the Shops (Exempted Goods) Regulations, 1974, shall not be sold or orders taken after 6.00 p.m. on Wednesday, 19th March, 1980.

R. J. O'CONNOR, Minister for Labour and Industry.

Approved by His Excellency the Governor in Executive Council this 20th day of February, 1980. R. D. DAVIES, Clerk of the Council.

MOTOR VEHICLE DEALERS ACT, 1973-1979. (Section 34 (5).)

Amendment of Exemption Notice.

I, RAYMOND JAMES O'CONNOR, Minister for Labour and Industry, acting under subsection (5) of section 34 of the Motor Vehicle Dealers Act, 1973-1979, do hereby amend the exemptions under the said subsection appearing in the Notice in the Government Gazette on 22nd February, 1980, at page 589 by deleting from item 3 of the Schedule to the said Notice the passage "Caravans and motor wagons as described in the First Schedule to the Road Traffic Act, 1974" and substituting the following-

"Caravans (trailer type) and motor wagons as respectively described in the First Schedule to the Road Traffic Act, 1974, other than those motor wagons, being passenger cars or passenger car derivatives, which are commonly known as station wagons'

Dated this 27th day of February, 1980.

R. J. O'CONNOR, Minister for Labour and Industry.

PLANT DISEASES ACT, 1914-1979.

Department of Agriculture, South Perth, 22nd February, 1980.

Agric. 1147/77.

HIS Excellency the Governor in Executive Council has been pleased to appoint the following persons as inspectors pursuant to section 7 (1) of the Plant Diseases Act, 1914-1979:—

John Fenwick Elliott, Glynn Anthony Ward, Dennis Davis.

> E. N. FITZPATRICK Director of Agriculture.

PLANT DISEASES ACT, 1914-1979,

Department of Agriculture, South Perth, 21st February, 1980.

Agric. 1147/77.

HIS Excellency the Governor in Executive Council has been pleased to appoint Rowland Thomas Gwynne as an inspector pursuant to section 7 (1) of the Plant Diseases Act, 1914-1979.

E. N. FITZPATRICK, Director of Agriculture.

DAIRY INDUSTRY ACT, 1973-1979.

Department of Agriculture, South Perth, 20th February, 1980.

Agric. 45/74.

HIS Excellency the Governor in Executive Council has amended the appointment of Robert Henry Lewis to the Dairy Industry Authority approved by Executive Council in Minute No. 0377 of 7th day of February, 1980, from a period of two years to a period of three years.

E. N. FITZPATRICK, Director of Agriculture.

AGRICULTURAL PRODUCTS ACT, 1929-1974.

Department of Agriculture, South Perth, 29th February, 1980.

Agric. 2028/64.

I, THE UNDERSIGNED MINISTER FOR AGRICULTURE, being the Minister charged with the administration of the Agricultural Products Act, 1929-1974, acting in exercise of the power in this behalf conferred upon me by section 2A (2) of the said Act, do hereby appoint—

Brian Darrell Burrows Campbell George Graham Lawrence Davidson Smith Harold John Davenport Philip Ewart Steven Norman

as inspectors under the said Act for a period of 12 months.

R. C. OLD, Minister for Agriculture.

COLLEGES ACT, 1978.

I, THE MINISTER FOR EDUCATION, acting pursuant to the powers conferred by section 6 of the Colleges Act, 1978 and on the advice of the Western Australian Post-Secondary Education Commission, hereby establish the colleges of the corporate names described in the Schedule hereto and I hereby fix the date on which this notice is published in the Government Gazette as the date on which this notice takes effect.

P. V. JONES, Minister for Education.

Schedule.

Karratha College. Hedland College,

COLLEGES ACT, 1978.

Office of the Minister for Education, Perth, 20th February, 1980.

IT is hereby advised for general information that this Excellency the Governor in accordance with the provisions of section 20 (1) (a) and 2 (1) of the Colleges Act, 1978 has approved of the appointment of the following members to the Interim Council of Hedland College:—

- (a) W. D. Wallwork, Mount Newman Mining Company, Newman.
- D. Miller, Goldsworthy Mining Limited, Finucane Island, South Hedland.
 R. Armstrong, 28 Yalberree Street,
- (c) R. Armstrong, Newman.

P. V. JONES. Minister for Education.

WESTERN AUSTRALIAN POST SECONDARY EDUCATION COMMISSION ACT, 1970-1979.

Office of the Minister for Education, Perth, 21st February, 1980.

IT is hereby published for general information that His Excellency the Governor in Executive Council acting within the provisions of sections 6 and 6B of the Western Australian Post Secondary Education Commission Act, 1970-1979, has approved of the appointment of the following persons as members of the Western Australian Post Secondary Education Commission:—

- (a) Ross Harrison of 4 Falmouth Avenue, City Beach for a term expiring on 28th February, 1982;
- (b) Dr. Derek Allan Purcell of Lot 825 Merrivale Road, Carilla for a term expiring on 28th February 1982:
- 28th February, 1982;
 (c) Jack Ernest L. Manners, of 18 Tranmore Way, City Beach for a term expiring on 28th February, 1981;
- (d) Leslie Edward McCarrey of 49 Alness Street, Applecross for a term expiring on 28th February, 1984;
- (e) Dr. David Mossenson of 59 Lanark Street, Mount Lawley for a term expiring on 28th February, 1983;
- (f) Frank Raymond Ware of 109 Grovedale Road, Floreat Park for a term expiring on 28th February, 1982;
- (g) Edward Charles Benness of 16 Linden Street, Dianella for a term expiring on 28th February, 1981;
- (h) Professor Albert Laurence Blakers of 19 Edward Street, Nedlands, being a member of the staff of the University of Western Australia, for a term expiring on 28th February, 1981;
- (i) Professor Alex M. Kerr of 146 Alderbury Street, Floreat Park, being a member of the staff of Murdoch University, for a term expiring on 28th February, 1983;
- (j) John Albert de Laeter of 4 The Parapet, Willeton, being a member of the staff of the Western Australian Institute of Technology, for a term expiring on 28th February, 1984.

P. V. JONES, Minister for Education.

UNIVERSITY OF WESTERN AUSTRALIA, 1911-1978.

Office of Minister for Education, Perth, 29th February, 1980.

IT is hereby notified for public information that His Excellency the Governor in Executive Council has under the provisions of sections 10 and 22 of the University of Western Australia Act, 1911-1978, approved of the re-appointment of Mr. Eric Silbert to the Senate of the University of Western Australia for a term of six years from the 14th March, 1980.

P. V. JONES, Minister for Education.

WESTERN AUSTRALIAN INSTITUTE OF TECHNOLOGY, 1966-1974.

Office of Minister for Education, West Perth, 29th February, 1980.

IT is hereby notified for general information that His Excellency the Governor acting under the provisions of section 9 of the Western Australian Institute of Technology Act, 1966-1974, has been pleased to:

- (a) re-appoint Erica Reid Underwood, of 3 Cooper Street, Nedlands, as a member of the Council of the Western Australian Institute of Technology for a term of three years ending on the 31st March, 1983;
- (b) appoint:
 - (i) Benjamin Royd Scott, of 13 Dunkeld Street, Floreat Park;
 - (ii) Wilfred Ernest Ewers, of 16/128 Forrest Street, Peppermint Grove.

as members of the Council of the Western Australian Institute of Technology for a term of three years ending on the 31st March, 1983.

P. V. JONES, Minister for Education.

STATE TENDER BOARD OF WESTERN AUSTRALIA.

Tenders for Government Supplies

Date of Schedule No.		Supplied Dogwood			
1980			1980		
Jan. 25	50A/1980	Radio Encode/Decode Console Equipment (4 only)—M.W.B	Mar. 6		
Feb. 15	89A/1980	Soaps, Soap Powders, Bleaches, Cleansers and Metal Furniture Polishes (1			
Feb. 15	91A/1980	year period)—Various Government Institutions Sluice Valves (approx. 1 515) (100 mm to 300 mm)—M.W.B	Mar. 6		
Feb. 15	92A/1980	W.A. Motor Vehicle Delen Hartifestien Blate (2000 at a 50) De 1	Mar. 6		
reu. 13	92A/1900	W.A. Motor Vehicle Dealer Identification Plates (2 000 sets of 2)—Road Traffic Authority	Mar. 6		
Feb. 15	94A/1980	Disposable Sterile Luer Syringes (1 year period)—Various Government			
Feb. 15	98A/1980	Delivery and Installation of 100 mm or 105 mm Rapid Sequence X-Ray	Mar. 6		
100.15	JUL 1/ 1/00	Camera (1 only)—Fremantle Hospital	Man 6		
Feb. 15	104A/1980	Rate Reaction Analysis System (1 only)—Royal Perth Hospital	Mar. 6		
		Kate Reaction Analysis System (1 only)—Royal Perth Hospital	Mar. 6		
Feb. 22	114A/1980	Intravenous Cannulae (1 year period)—Royal Perth Hospital and Govt. Stores	Mar. 13		
Feb. 22	115A/1980	Storage/Mess Caravans (two (2) only)—M.W.B.	Mar. 13		
Feb. 22	117A/1980	VHF Multi-Channel Transceivers (approx. 30) Police Department	Mar. 13		
Feb. 22	119A/1980	Brick Cleaning Machine (1 only) (Re called)—P.W.D	Mar. 13		
Feb. 22	121A/1980	Tinned Fruits and Fruit Juices (1 year period)—Various Departments	Mar. 13		
Feb. 22	122A/1980	Ball Point Pens for Govt. Stores Department (1 year period)	Mar. 13		
Feb. 22	128A/1980	Electromedical Equipment (Combined Physiological Monitor/Recorders) (period from date of acceptance to October 26, 1982)—Department of Health	1,141, 15		
		and Medical Services	Mar. 13		

STATE TENDER BOARD OF WESTERN AUSTRALIA—continued.

Tenders for Government Supplies-continued

Date of Advertising		Schedule No.	Supplies Required					
1980				1980				
Feb. 29 Feb. 29 Feb. 15 Feb. 22		129A/1980 145A/1980 97A/1980 120A/1980	Four Wheel Drive Loader (One only) fitted with 1.0 Cu. Metre Bucket—Westrail					
			Service Required					
Feb. 22		123A/1980	Making, Trimming and Delivery of Uniforms for Male Nursing Staff of Mental Health Services (2 year period)	Mar. 13				

For Sale by Tender

Date of Advertising	Schedule No.	For Sale	Date of Closing
1980			1980
Feb. 15	90A/1980	Finsbury 1½" Pump (PW 3507) at Karratha	Mar. 6
Feb. 15	99A/1980	Cranvel Crane (PW 92) at Karratha	Mar. 6
Feb. 15	103A/1980	Modra 3 KVA Lighting Plant (PW 32) at Karratha	Mar. 6
Feb. 15	105A/1980	1975 Dodge D5N 1 500 kg Van (UQS 778) and 1975 Dodge D5N 200 Van	1,141. 0
100.15	103/1/1700	(TIOC 3EC) -4 XV	Mar. 6
Feb. 15	106A/1980		Mar. 6
***	100A/1980 109A/1980		Mar. 6
		1975 Holden HJ Station Sedan (UQS 148) at Exmouth	
	110A/1980	5 209 metres of Pipeline between Hackets Gully and Mundaring Weir	Mar. 6
Feb. 22	111A/1980	Scrap Metal (Copper—595 kg: Brass—3 719 kg: Brass Filings—1 108 kg) at	34
T 1. 00	110 + /1000	Welshpool '	Mar. 6
Feb. 22	112A/1980	Surplus "Stacka" Chairs (750 only): "Stacka" Desk/Tables (75 only) and one	
		(1) only Gymnastic Horse at East Perth	Mar. 6
Feb. 22	124A/1980	Toro Groundmaster 72 Mower (MRD 466) at East Perth	Mar. 6
Feb. 22	113A/1980	Cee Gee $3\frac{1}{2}$ cu. ft. Concrete Mixer (PW 268) at Wyndham	Mar. 13
Feb. 22	116A/1980	Landrover SWB Utility (UQR 509) (Re-called) at Karratha	Mar. 13
Feb. 22	125A/1980	Various Typewriters, Duplicators and Copiers at Royal Street, East Perth	Mar. 13
Feb. 22	126A/1980	1975 Toyota FJ45 Landcruiser Utility (UQR 716) at Wyndham	Mar. 13
Feb. 22	127A/1980	Holden HX Station Sedan (XQA 503) at Geraldton	Mar. 13
Feb. 29	131A/1980	Petter 3 KVA Diesel Generating Set (MRD 592) and Petter/Modra 3 KVA	
	,	Generating Set (MRD 594) at East Perth	Mar. 13
Feb. 29	132A/1980	1971 Ford 2-3 Ton Maintenance Truck (MRD 165) at East Perth	Mar. 13
Feb. 29	140A/1980	1977 Holden Sedan (XXM 956) at Maylands	Mar. 13
Feb. 29	141A/1980		Mar. 13
Feb. 29	143A/1980	Landrover SWB (2 only): Nissan Patrol Van (1 only): Nissan Patrol Ute (1 only):	iviai. 15
100.29	143/1/1/00	Dodge Utes (2 only): Holden Utes (3 only): Suzuki LJ50 Vans (5 only):	
			Man 12
T-1- 20	120 4 /1000	Landrover LWB (1 only): Landcruiser FJ45 Van (1 only) at Forrestfield	Mar. 13
Feb. 29	130A/1980	Fabco Skid Mounted Ablution Unit (MRD 952) at Port Hedland	Mar. 20
Feb. 29	133A/1980	EMF TAD 17 Welder (MRD 438) (Re-Called) at Kununurra	Mar. 20
Feb. 29	134A/1980	1974 Dodge VJ Utility (UQR 054) (Re-Called) at Kalgoorlie	Mar. 20
Feb. 29	135A/1980	1976 Holden HX 1 Tonne Truck (UQZ 864) (Re-Called) at Kununurra	Mar. 20
Feb. 29	136A/1980	1977 Dodge D5N Table Top Truck (XQC 018) (Re-Called) at Geraldton	Mar. 20
Feb. 29	137A/1980	Ropa Mess Caravan (PW 60) and Dart Transportable Kitchen (PW 146) at	
		Port Hedland	Mar. 20
Feb. 29	138A/1980	1975 Holden HJ Belmont Sedan (UQS 713) at Karratha	Mar. 20
Feb. 29	139A/1980	Holden Station Sedan (UQS 139) at Newman	Mar. 20
Feb. 29	142A/1980	WOWIC 4-Room Transportable Accommodation Units (7 only) at Port	
	- :/	Hedland	Mar. 20
		**************************************	.,,,,,,,,,,,,,,,,,,,,,,,,,,,,,,,,,,,,,,

Tenders addressed to the Chairman, State Tender Board, 74 Murray Street, Perth, will be received for the abovementioned schedules until 10 a.m. on the dates of closing.

Tenders must be properly endorsed on envelopes otherwise they are liable to rejection.

Tender forms and full particulars may be obtained on application at the Tender Board Office, 74 Murray Street, Perth and at points of inspection.

STATE TENDER BOARD OF WESTERN AUSTRALIA—continued. $ACCEPTANCE\ OF\ TENDERS$

Schedule No.	Contractor	Particulars	Department Concerned	Rate
436A/79	Medical Equipment Services	Supply and Delivery of:— Item 6: Nihon Cardiofax 500 Electro- cardiograph	Hospital and Allied Services	\$1 000 each
	Diagnostic Instruments Pty Ltd	Item 12: Dopcall Ultrasonic Foetal Heart Monitors	Services	\$435 each
654 A /79	Linmac Pty Ltd	Supply and Delivery of Five (5) only Eight (8) Tonne Capacity Articulated Mobile Cranes	Westrail	\$30 500 each
698A/79	Bendix Consolidated Industries Ltd	Supply and Delivery of Office Furniture (Group 2)	Various	Details on application
	Bristile Ltd Brownbuilt Metalux Industries Ltd	(6164,92)		Details on application Details on application
	Elka Furnishing Company			Details on application
	Namco Industries Supa Furn Industries Superline Plastic Products (1979)			Details on application Details on application Details on application Details on application
706A/79	Bosich Holdings Pty	Supply and Delivery of Five (5) only Heavy Duty Mineral Sands Trailers	Westrail	\$14 900 each
716A/79		Supply and Delivery of: Item 1: One (1) only Self-Propelled Smooth Drum Vibrating Roller	M.R.D.	\$40 967 each
	Ingersoll Rand (Aust.) Ltd	Item 1: Two (2) only Self-Propelled Smooth Drum Vibrating Rollers		\$43 828 each
	Wesfarmers Tutt Bryant	Item 1: Two (2) only Self-Propelled Smooth Drum Vibrating Rollers		\$41 338 each
771 A /79	J. I. Case (Australia) Pty Ltd	Supply and Delivery of:— Item 1: Two (2) only Case Model W20B Articulated Loaders	M.R.D.	\$53 773 each
	C.J.D. Equipment Pty	Item 1: One (1) only John Deere JD544B Four Wheel Drive Articulated Loader		\$50 995 each
789A/79	J. I. Case (Australia) Pty Ltd	Supply and Delivery of:— Item 1: Two (2) only Case Model W14 Articulated Loaders Less Trade-in Allowance on:—	M.W.B	\$52 988 each
373 A/7 9	Johnson and Johnson	CP447 Massey Ferguson UQR 843 CP448 Massey Ferguson UQN 819 Supply and Delivery of:—		\$21 500 each \$21 500 each
	Pty Ltd	Item 1: Tek Tooth Brushes Adult Size—Soft		\$1.40 Dozen
		Item 2: Tek Tooth Brushes Junior Size—Soft		\$1.34 Dozen
19A/80	Steel Main Pty Ltd	Zinc Silicate Coated Pipe	P.W.D	\$228.30 Linear Metre
		Coal Tar Enamel Coated Pipe		\$239.37 Linear Metre
		For Sale		
22A/80	J. & P. Metals	Purchase and removal of Scrap Steel from Harvey	Forests	For the sum of \$353
24A/80	William Wood Motors	Purchase and removal of Secondhand Ford Transit Van (Reg. No. UQS 773) at Kal- goorlie	Hospital and Allied Services	For the sum of \$1 201
33A/80	Kununurra Earth- moving Plant	Purchase and removal of Secondhand Holden Belmont Utility (Reg. No. UQY 286, Dept. No. PW 4279) at Kununurra	P.W.D	For the sum of \$1 656
41A/80	I. R. Trust	Purchase and removal of Secondhand Holden 1 Ton Truck (Reg. No. UQZ 501, Dept. No. PW 3907) at Kununurra	P.W.D	For the sum of \$1 660
59A/80	Bob Hunter and Co	Purchase and Removal of:— Item 2: Nissan Patrol Utility (Reg. No. UQX 077) at Forrestfield	A.P.B.	For the sum of \$1 000
	J. G. Morrissey	Item 6: Toyota Landcruiser Van, 1975 (Reg. No. XQA 407) at Forrestfield		For the sum of \$3 027
53A/80	Ray Mack Motors	Purchase and Removal of:— Item 1: Secondhand Holden Station Sedan (Reg. No. UQS 147) at Derby	P.W.D.	For the sum of \$971
		Item 2: Secondhand Holden Sedan (Reg. No. UQR 169) at Derby		For the sum of \$872
55A/80	M. Domiter	Purchase and Removal of Secondhand Holden Utility (Reg. No. XQA 390, Dept. No. PW 4005)	P.W.D	For the sum of \$1 750

STATE TENDER BOARD OF WESTERN AUSTRALIA—continued ACCEPTANCE OF TENDERS—continued

Schedule No.	Contractor	Particulars	Department Concerned	Rate
86A/80	William Wood Motors	Purchase and Removal of:— Item 1: 1974 Land Rover Utility (Reg. No. UOU 668)	A.P.B.	For the sum of \$1 707
		Item 2: 1974 Land Rover Utility (Reg. No. UQP 633)		\$1 807
		Item 14: 1978 Holden Panel Van (Reg. No. XOC 885)		\$1 906
	G. M. Suzuki World	Item 3: 1974 Suzuki (Reg. No. UQX 325)		\$1 267
		Item 4: 1976 Suzuki (Reg. No. UQZ 227)		\$1 837
		Item 5: 1976 Suzuki (Reg. No. UQZ 228)		\$1 837
		Item 7: 1976 Suzuki (Reg. No. UQZ 394)		\$1 437
		Item 8: 1976 Suzuki (Reg. No. UQA 203)		\$1 937
		Item 13: 1978 Suzuki (Reg. No. XQF 202)		\$2 637
	Manjimup All Wheel Drive	Item 6: 1976 Suzuki (Reg. No. UQZ 390)		\$1 905
	Great Eastern Truck Sales	Item 9: 1978 Nissan Patrol Utility (Reg. No. XQE 437)		\$1 775
	L. J. Bradley	Item 10: 1978 Nissan Patrol Utility (Reg. No. XQE 527)		\$2 000
	Ten Seldam & Co	Item 12: 1978 Nissan Patrol Utility (Reg. No. XQE 587)		\$2 300
84 A /80	All Tenders Declined	Disposal—Item 1: Dodge D5N Table Top Truck (XQC 018)		
35 A /80	All Tenders Declined	Disposal—Item 2: 1974 Dodge VJ Utility (UOR 054)		
41 A /80	All Tenders Declined	Disposal—Item 2: Holden 1 Tonne Truck UOZ 864		
42 A /80	All Tenders Declined	Disposal—Holden HX Sedan (UQZ 928) (Re-called)		
362 A /79	All Tenders Declined	Disposal—EMF TAD 17 Welder (MRD 438)		

GOVERNMENT PRINTING OFFICE OF W.A.

TENDERS FOR GOVERNMENT PRINTING

Tenders are invited for the supply of the undermentioned stores.

Tenders close at Wembley, at 10.00 a.m. on 10/3/80.

Tender N	lo.		Description					Size
CP 7100			150 pads of 50 leaves	 		 		203 x 330 mm
CP 7102		• • • • •	5 500 four colour brochures 2 kinds	 		 		297 x 210 mm
CP 7112			3 000 single forms	 		 		297 x 420 mm
CP 7113	••••		300 pads of 50 in quadruplicate	 ,		 	••••	297 x 210 mm
CP 7117	• • • • •		200 books of 100 in duplicate	 		 		210 x 140 mm
CP 7123			45 000 forms	 		 		330 x 203 mm
CP 7124			120 000 2-part fanapart sets	 		 		203 x 300 mm
CP 7125		•	5 000 4-part continuous forms	 	••••	 		11 x 15 in.
CP 7126	•		700 gross 48 pp Exercise books	 		 		225 x 175 mm
CP 7127			100 gross 48 pp books	 		 		225 x 175 mm
CP 7128			5 000 single cards	 		 		165 x 190 mm
CP 7129			10 000 single cards	 ••••		 		165 x 190 mm
CP 7130			250 books of 100 in duplicate	 		 		148 x 210 mm

SPECIAL NOTE—STOCK:

Tenderers are requested to specify-

- 1. Country of origin.
- 2. Brand or make of material.
- 3. In this contract preference may be given to W.A. or other Australian made stocks in accordance with Government Policy.

GOVERNMENT PRINTING OFFICE OF W.A.—continued.

ACCEPTANCE OF TENDERS

Tender N	lo.	Particulars of Stores			Successful Tenderer	Amount
_						\$
CP 7019		65 000 1-part continuous (2 to view)			 Barclay & Sharland	1 485.00
CP 7020		30 000 1-part continuous			 Barclay & Sharland	470.00
CP 7021		200 sets of 3 leaves			 A.C.S. Printing	73.70
CP 7022	•	400 sets of 2 leaves			 A.C.S. Printing	69.00
CP 7023		400 sets of 3 leaves			 A.C.S. Printing	83.00
CP 7026		500 000 1-part continuous forms			 Thornquest Press	3 250.00
CP 7027		40 books of 50 in duplicate			 Masters Printing	96.00
CP 7028		200 books of 50 in duplicate			 Swan Print	175.00
CP 7029		20 pads of 50 in octuplicate			 J. Pilpel & Co	474.00
CP 7030		25 000 pocket envelopes			 Besley & Pike	1 094.50
CP 7031		200 pads of 50 leaves			 George Percival	260.00
CP 7033		200 books of 50 in triplicate			 Port Printing Works	582.00
CP 7034		1 000 books of 50 in triplicate			 Swan Print	2 114.00
CP 7036		100 gross religious study bks $\frac{1}{3}$ in. ruled			 J. Pilpel & Co	939.00
CP 7037		400 gross 64 page \frac{1}{3} in. ruled activity bks			 Vanguard Service	3 750.00
CP 7043		30 000 tabulating cards	•		 I.B.M	117.90
CP 7039		10 000 forms			 Swan Print	150.00
CP 7040		2 000 2-colour letterheads			 George Percival	40.00
CP 7041		70 000 single 2 pp forms		•	 George Percival	770.00
CP 7044		20 000 4 pp books			 Beta Printing Services	4 000.00
CP 7042		50 books of 50 in quadruplicate			 Port Printing Works	225.00
CP 7050		20 pads of 50 leaves			 Swan Print	74.00
CP 7049		12 books of 100 in duplicate plus index			 Cameo Graphics	280.00
CP 7048		300 fanapart sets in triplicate			 Cameo Graphics	295.00
CP 7047		60 000 forms			 George Percival	675.00
CP 7046		25 000 1-part continuous cards			 Moore Paragon	379.00
CP 7045		100 books of 100 in triplicate			 Swan Print	370.00

WILLIAM C. BROWN, Government Printer.

APPOINTMENTS.

(Under section 6 of the Registration of Births, Deaths and Marriages Act, 1961-1975.)

Registrar General's Office, Perth, 18th February, 1980.

THE following appointments have been approved:-

R.G. No. 58/71.—Senior Constable Brian Frederick Johnson has been appointed as Assistant District Registrar of Births and Deaths for the Blackwood Registry District to maintain an office at Boyup Brook vice Senior Constable J. A. S. Arbuckle. This appointment dates from 6th February, 1980.

R.G. No. 45/68.—Mr. Graham John Bruce has been appointed as District Registrar of Births, Deaths and Marriages for the Williams Registry District to maintain an office at Narrogin *vice* Mr. J. J. Cunningham. This appointment dated from 25th Lanuary 1980 from 25th January, 1980.

R.G. No. 38/71.—Sergeant Carl Ejner Petersen has been appointed as District Registrar of Births, Deaths and Marriages for the Kimberley Goldfields Registry District to maintain an office at Halls Creek vice Sgt. T. E. T. Sharrett. This appointment dated from 5th February, 1980.

R.G. No. 118/69.—Senior Constable Ian Bruce Duggan has been appointed as Assistant District Registrar of Births, Deaths and Marriages for the Roebourne Registry District to maintain an office at Wittenoom vice Senior Constable N. C. Johnson. This appointment dates from 20th January, 1980.

R. G. No. 50/68.—Mr. Ross William Bradley has been appointed as District Registrar of Births, Deaths and Marriages for the Port Hedland Registry District to maintain an office at Port Hedland vice Mr. G. J. Bruce. This appointment dated from 18th January, 1980.

> E. C. RIEBELING, Registrar General.

MINING ACT. 1904.

Appointments,

Department of Mines, Perth, 20th February, 1980.

HIS Excellency the Governor in Executive Council has been pleased to make the following appointments:

Ian Kim Loxton as Acting Mining Registrar, Norseman to date from 8th January 1980. hael John Baker as Acting Mining Registrar Broome to date from 23rd January, 1980. Michael

Ross William Bradley as Deputy Mining Registrar, Port Hedland, to date from 21st January, 1980.

B. M. ROGERS Under Secretary for Mines.

MINES REGULATION ACT, 1946. Appointments.

Department of Mines, Perth, 20th February, 1980.

HIS Excellency the Governor in Executive Council has been pleased to make the following appointment:-

James Penn Boucaut as Special Inspector Mines to date from 2nd January, 1980. B. M. ROGERS, Under Secretary for Mines.

MINES REGULATION ACT, 1946. Appointments.

Department of Mines,

Perth, 20th February, 1980.

IT is hereby notified for public information that the Minister for Mines, acting pursuant to the powers conferred by the Mines Regulation Act, 1946, has directed the following Special Inspector of Mines appointed under that Act to act in all Mining Districts in Western Australia and in all mines situated therein:-

James Penn Boucaut-Special Inspector of Mines.

> B. M. ROGERS Under Secretary for Mines.

No.

38/65 (2786H)

Licensee

A. E. Smith

MINING ACT, 1904

Department of Mines, Perth, February 20, 1980.

IN accordance with the provisions of the Mining Act, 1904, His Excellency the Governor in Executive Council has been pleased to deal with the undermentioned Leases, Licenses to Treat Tailings, License to Remove and Treat Tailings, License to Remove and Treat Mining Material, and Temporary Reserves.

B. M. ROGERS,

Under Secretary for Mines

Mineral Field			District				No. of	Application
Collie River				•			12/2 (2	.48H)
The undermentione	ed Gold Mining I	ease was r	enewed for a further	term of t	twenty-one (21) yea	rs from J	January 1, 1980.
Goldfield			District				No. of	Application
Pilbara			Marble Bar			••••	1192	
The surrenders of	the undermention	ned Gold M	Iining Leases were	approved:				
Goldfield			District				No. of	Application
East Coolgardie Murchison			25/1392 1361M		···· ····			Campbell Gold Mine N.L.
The undermentions	ed application for	a Gold M	ining Lease was ref	used:				
The undermention	м аррисаціон тог	Goldfield			pplication			
		Coolgardi	_	15/6390				
The undermention	ed applications fo		to Treat Tailings w	ere approv	ved:			
The undermentioned No.	ed applications fo			ere approv	ved: Goldfield			Period
No.		or Licenses	to Treat Tailings w		<u> </u>		gardie	Six (6) months from
	Licensee D. Liddelow S. Chew, K. manis and	r Licenses	to Treat Tailings w		Goldfield	st Cool	gardie 	Six (6) months from 3/3/80 to 2/9/80 Twelve (12) month from 3/3/80 to
No. 27/9 (2877H)	Licensee D. Liddelow S. Chew, K.	r Licenses	to Treat Tailings w Locality Kanowna		Goldfield North Ea	st Cool	_	Six (6) months from 3/3/80 to 2/9/80 Twelve (12) month from 3/3/80 to 2/3/81 Twelve (12) month from 3/3/80 to
No. 27/9 (2877H) 38/56 (2666H)	Licensee D. Liddelow S. Chew, K. manis and graum	K. Har- L. Mil-	to Treat Tailings w Locality Kanowna Beria Townsite		Goldfield North Ea Mt Marg	st Cool		Six (6) months from 3/3/80 to 2/9/80 Twelve (12) month from 3/3/80 to 2/3/81 Twelve (12) month
No. 27/9 (2877H) 38/56 (2666H) 38/64 (2763H) 59/31 (2909H)	Licensee D. Liddelow S. Chew, K. manis and graum J. D. Mazza C. J. Morrow Sears	K. Har- L. Mil- 	to Treat Tailings w Locality Kanowna Beria Townsite Beria Townsite		Goldfield North Ea Mt Marg Mt Marg Yalgoo	st Cool aret aret		Six (6) months from 3/3/80 to 2/9/80 Twelve (12) month from 3/3/80 to 2/3/81 Twelve (12) month from 3/3/80 to 2/3/81 Twelve (12) month from 3/3/80 to 2/3/81 to 12/3/81 Twelve (12) month from 3/3/80 to
No. 27/9 (2877H) 38/56 (2666H) 38/64 (2763H) 59/31 (2909H)	Licensee D. Liddelow S. Chew, K. manis and graum J. D. Mazza C. J. Morrow Sears	K. Har- L. Mil- 	to Treat Tailings w Locality Kanowna Beria Townsite Beria Townsite Paynes Find		Goldfield North Ea Mt Marg Mt Marg Yalgoo	st Cool aret aret		Six (6) months from 3/3/80 to 2/9/80 Twelve (12) month from 3/3/80 to 2/3/81 Twelve (12) month from 3/3/80 to 2/3/81 Twelve (12) month from 3/3/80 to 2/3/81 to 12/3/81 Twelve (12) month from 3/3/80 to
No. 27/9 (2877H) 38/56 (2666H) 38/64 (2763H) 59/31 (2909H) The undermention	Licensee D. Liddelow S. Chew, K. manis and graum J. D. Mazza C. J. Morrow Sears	K. Har- L. Mil- wand E. L.	to Treat Tailings w Locality Kanowna Beria Townsite Beria Townsite Paynes Find to Remove and Tre	 at Tailing	Goldfield North Ea Mt Marg Mt Marg Yalgoo	st Cool aret aret		Six (6) months froi 3/3/80 to 2/9/80 Twelve (12) month from 3/3/80 to 2/3/81 Twelve (12) month from 3/3/80 to 2/3/81 Twelve (12) month from 3/3/80 to 2/3/81
No. 27/9 (2877H) 38/56 (2666H) 38/64 (2763H) 59/31 (2909H) The undermentione No. 36/30 (3022H)	Licensee D. Liddelow S. Chew, K. manis and graum J. D. Mazza C. J. Morrow Sears ed application for Licensee D. J. Coffee	K. Har- L. Mil- and E. L.	to Treat Tailings w Locality Kanowna Beria Townsite Beria Townsite Paynes Find to Remove and Tree Locality Leinster Downs	at Tailing	Goldfield North Ea Mt Marg Mt Marg Yalgoo s was appro Goldfield East Mur	aret aret wed:		Six (6) months froi 3/3/80 to 2/9/80 Twelve (12) month from 3/3/80 to 2/3/81 Twelve (12) month from 3/3/80 to 2/3/81 Twelve (12) month from 3/3/80 to 2/3/81 Period Twelve (12) month from 3/3/80 to 2/3/81
No. 27/9 (2877H) 38/56 (2666H) 38/64 (2763H) 59/31 (2909H) The undermentione No. 36/30 (3022H)	Licensee D. Liddelow S. Chew, K. manis and graum J. D. Mazza C. J. Morrow Sears ed application for Licensee D. J. Coffee	K. Har- L. Mil- and E. L.	to Treat Tailings w Locality Kanowna Beria Townsite Beria Townsite Paynes Find to Remove and Tree Locality	at Tailing	Goldfield North Ea Mt Marg Mt Marg Yalgoo s was appro Goldfield East Mur	st Cool aret aret ved: chison s appro		Six (6) months froi 3/3/80 to 2/9/80 Twelve (12) month from 3/3/80 to 2/3/81 Twelve (12) month from 3/3/80 to 2/3/81 Twelve (12) month from 3/3/80 to 2/3/81 Period Twelve (12) month from 3/3/80 to 2/3/81

Locality

Beria Townsite

Goldfield

Mt Margaret

MINING ACT, 1904—continued.

The rights of occupancy for the undermentioned temporary reserves have been granted:

No.	Occupant	Term	Locality
7427H	Carpentaria Exploration Co. Pty Ltd	Twelve (12) months from the date of this notification	Situated approximately 15 kilometres south-west of Laverton Townsite in the Mount Margaret Goldfield
7429Н	Marathon Petroleum Australia Limited	Twelve (12) months from the date of this notification	Situated south-west of Croyden Homestead in the West Pilbara Goldfield
7430H and 7431H	Kalgoorlie Southern Gold Mines N.L.	Twelve (12) months from the date of this notification	Situated south of Bubbajilly Pool in the Gascoyne Goldfield
7433H to 7435H	Dampier Mining Co. Limited	Twelve (12) months from the date of this notification	Situated in the Turkey Creek area of the Kimberley Goldfield
7436H	C.R.A. Exploration Pty Ltd	Twelve (12) months from the date of this notification	Situated 30 kilometres west of Doongan Station Homestead in the West Kimberley and Kimberley Goldfields
7440H	Melvin Raymond Hegge	Twelve (12) months from the date of this notification	Situated approximately 23 kilo- metres south-easterly of Prairie Downs Homestead in the Peak Hill Goldfield
7441H	Elvet Exploration Pty Ltd	Twelve (12) months from the date of this notification	Situated north-east of Woodleigh Homestead in the Gascoyne Gold- field
7478H and 7479H	Swan Resources Limited	Twelve (12) months from the date of this notification	Situated in the Carson River area of the Kimberley Goldfield
7480H and 7481H	Pelsart Resources N.L., Metramar Minerals Limited, Target Petrol- eum N.L. Newmetal Mines Ltd and Elvet Exploration Pty Ltd	Twelve (12) months from the date of this notification	Situated at Joseph Bonaparte Gulf in the Kimberley Goldfield
7482H	Magnum Minerals Pty Ltd and Openpit Mining and Exploration Pty Ltd	Twelve (12) months from the date of this notification	Situated approximately 40 kilo- metres east-north-east of Quobba Homestead in the Gascoyne Gold- field
7483H	C.R.A. Exploration Pty Ltd	Twelve (12) months from the date of this notification	Situated 42 kilometres south-westerly of Bartlett Bluff in the Mt Mar- garet Goldfield

The rights of occupancy for the undermentioned temporary reserves have been renewed:

No.	Occupant	Term	Locality
6629H to 6631H	Australian Hanna Limited	For a further period expiring on 5/1/81	Situated at Mt Flora in the West Pilbara Goldfield
6870H to 6875H	P.N.C. Exploration (Aust.) Pty Ltd	For a further period expiring on 16/11/80	Situated near Cundeelee Mission in the Mt Margaret and North East Coolgardie Goldfields
6927H to 69 2 9H	Western Mining Corporation Ltd	For a further period expiring on 18/1/81	Situated North of Telfer in the Pilbara Goldfield

IN THE SUPREME COURT OF WESTERN AUSTRALIA.

Company No. 21 of 1980.

In the matter of the Companies Act, 1961-1975, and in the matter of Byland Nominees Pty. Ltd.

NOTICE is hereby given that a petition for the winding up of the abovenamed company by the Supreme Court was, on the 13th day of February, 1980, presented by Wynn Winegrowers Pty. Ltd. a company incorporated pursuant to the provisions of the Companies legislation of the State of Victoria and registered in the State of Western Australia as a foreign company and having its registered office at 10 Tipping Road, Kewdale and that the said petition is directed to be heard before the Court sitting at Perth at the hour of 10.30 o'clock on the 2nd day of April, 1980; and any creditor or contributory of the said company desiring to support or oppose the making of an order on the said petition may appear at the time of hearing by himself or his Counsel for that purpose; and

a copy of the petition will be furnished to any creditor or contributory of the said company requiring the same by the undersigned on payment of the regulated charge for the same.

The petitioner's address is 10 Tipping Road, Kewdale.

The petitioner's solicitors are Messrs. McCusker & Harmer of 1st Floor, 297 Murray Street, Perth.

McCUSKER & HARMER, Solicitors for the Petitioner.

Note: Any person who intends to appear on the hearing of the said petition must serve on or serve by post to the abovenamed solicitors notice in writing of his intention so to do. The notice must state the name and address of the person, or, if a firm, the name and address of the firm, and must be signed by the person or firm, or his or their solicitor (if any), and must be served, or, if posted, must be sent by post in sufficient time to reach the abovenamed, not later than 4 o'clock on the afternoon of the 28th day of March, 1980.

COMPANIES ACT. 1961-1975.

Notice of Resolution.

P.J. Constructions (W.A.) Pty. Ltd. (in Liquidation).

To the Commissioner for Corporate Affairs: AT a general meeting of members of P.J. Constructions (W.A.) Pty. Ltd. (in Liquidation) duly convened and held at Shepherd & Partners, 14 Stone Street, South Perth, W.A., on the 19th February, 1980, the resolutions set out below were duly

(1) Special Resolution:

In view of the inability of the company by reason of its liabilities to continue its business, the company be voluntarily wound up and that a liquidator be appointed for the purpose of winding up the company.

(2) Ordinary Resolution:

Brian Millwood Smith and Kevin Ernest Judge, of Shepherd & Partners be ap-pointed joint and several liquidators of the company.

Dated this 19th day of February, 1980.

J. A. MURPHY, Director.

(Shepherd & Partners, 14 Stone Street, South Perth, W.A. 6151.)

COMPANIES ACT, 1961-1975.

Notice of Meeting of Creditors.

Condor Fibreglass Pty. Ltd.

NOTICE is hereby given that a meeting of the creditors of Condor Fibreglass Pty. Ltd. will be held at the office of Messrs. Allan & Ledger, Chartered Accountants, 10th Floor, 37 St. George's Terrace, Perth (cnr. Barrack Street, and St. George's Terrace) on Friday, 7th March, 1980, at 12.00 noon.

(1) To receive a report from a Director of the Company nominated by a general meeting of shareholders to be held at the office of Messrs. Allan & Ledger, Chartered Accountants, 10th Floor, 37 St. George's Terrace, Perth, on Friday, 7th March, 1980, at 11.30 a.m. at which a Special Resolution may be passed.

That the Company be wound up voluntarily and that Dudley Norman Allan & Alan Edson Ledger, Chartered Accountants, be and are hereby appointed joint liquidators.

- (2) In the event of the shareholders in general meeting resolving that the Company be wound up voluntarily to nominate a Liquidator or to confirm the appointment of the joint liquidators appointed by shareholders.
- (3) To consider, and if thought fit, to appoint a Committee of Inspection pursuant to section 262 of the W.A. Companies Act, 1961-1975.
- (4) To fix the remuneration of the Joint Liquidators/Liquidator or to delegate such power to the Committee of Inspection if appointed.

Dated this 21st day of February, 1980.

By Order of the Board,

C. ALFARO, Director. COMPANIES ACT, 1961-1975.

Notice of Resolution.

Slayter Holdings Pty. Ltd.

NOTICE is hereby given that Slayter Holdings Pty. Ltd. at a duly convened Extraordinary Meeting of Members held on 20th February, 1980, passed the following Special Resolution—

That the company be wound up under the provisions applicable to a Members Voluntary Liquidation, that Noel Edward Guthrie be and is hereby appointed the liquidator of the company and that the liquidator is hereby authorised to distribute in specie such of the assets as he sees fit and on such conditions as he deems necessary to any one or more of the members of the company.

Notice to Creditors.

Creditors and others having claims against the company, Slayter Holdings Pty. Ltd., are advised that I have fixed the 31st March, 1980 as the day on or before which their debts or claims are to be proved. The assets of the company will be distributed shortly after that date, taking into account only those claims which have been properly submitted to me and accepted by that date.

Proofs of Debt in the requisite form should be submitted to me at c/o C. P. Bird & Associates, 18 St. George's Terrace, Perth. Dated this 21st day of February, 1980.

N. E. GUTHRIE, Liquidator.

(C. P. Bird & Associates, Chartered Accountants, 18 St. George's Terrace, Perth.)

COMPANIES ACT, 1961-1975.

Melwire (W.A.) Pty. Ltd. (in Voluntary Liquidation).

Notice convening final Meeting pursuant to section 272 of the Companies Act, 1961-1975.

PURSUANT to section 272 of the Companies Act, 1961-1975, a general meeting of members of the abovementioned company will be held at 522 Clayton Road, Clayton, Victoria on Monday, 24th March, 1980 at 9.00 a.m. for the purpose of having an account laid before them showing the manner in which the winding up has been conducted and the property disposed of and of hearing any explanation that may be given by the liquidator.

Dated this 20th day of February, 1980. W. P. HARRINGTON,

Liquidator.

COMPANIES ACT, 1961-1975.

(Section 254(2).)

Notice of Resolution.

B. Y. Lee Steere Pty. Ltd.

NOTICE is hereby given that at an extraordinary general meeting of members of the abovenamed company held on 20th February, 1980, the following special resolution was duly passed:

That the company be wound up voluntarily and that A. E. Boddington be appointed as liquidator for the purpose of such winding up, and that the liquidator be authorised to divide all or such part of the surplus assets of the company as he shall think fit amongst the members of the company in specie the company in specie.

Dated this 22nd day of February, 1980.

A. E. BODDINGTON,

Liquidator.

(Peat Marwick Mitchell & Co., 191 St. George's Terrace, Perth, W.A.)

COMPANIES ACT, 1961-1975.

(Section 254 (2).)

Notice of Resolution.

Beaver Industries Pty. Ltd.

NOTICE is hereby given that at an Extraordinary General Meeting of the Members of Beaver Industries Pty. Ltd. held at 17 Wittenoom Street, East Perth on the 21st day of February, 1980 the special resolution set out below was duly passed:

That the Company be wound up voluntarily and that Robert John Armstrong and Bevan Alfred Hughes be appointed Joint and Several Liquidators of the Company.

Dated at East Perth the 22nd day of February, 1980

R. J. ARMSTRONG, B. A. HUGHES,

(Armstrong Matcham Hughes & Ross, 17 Wittenoom Street, East Perth 6000.)

COMPANIES ACT, 1961-1975. (Section 260 (2).)

Notice of Meeting of Creditors.

NOTICE is hereby given that pursuant to section 260 (2) of the Companies Act, 1961-1979, a meeting of creditors of Great Northern Finance Pty. Ltd. will be held at the Arts Council Hall, 119 Shenton Street, Geraldton, on Thursday, 27th March, 1980, 3.00 p.m.

Business:

To consider the adoption of the following resolution:

That the Company be wound up voluntarily and that John Graham Morris, chartered accountant, be appointed liquidator.

Dated at West Perth, 22nd day of February, 1980.

> G. W. LEEVERS, Director.

(Soutar Watson & Stowe, Chartered Accountants, 3 Ord Street, West Perth, 6005.)

COMPANIES ACT, 1961-1975.

Notice of Meeting of Creditors to Consider Winding Up Resolution.

Midwest Constructions Ptv. Ltd.

NOTICE is hereby given that pursuant to subsection 4 of section 206 of the Companies Act, 1961-1975, a meeting of creditors of Midwest Construc-tions Pty. Ltd. will be held at the Exhibition Hall, corner Bagot and Rokeby Roads, Subiaco, on the 6th March, 1980, at 10.30 a.m.

The meeting is convened for the purpose of considering the position of the company's affairs, the Official Manager having convened an extra-ordinary general meeting of its members to be held on the same day for the purpose of considering and if deemed expedient passing an extraordinary resolution to wind up the company voluntarily and pursuant to section 277 (A) of the Companies Act to nominate John Graham Morris, Chartered Accountant, of 3 Ord Street, West Perth, as Liquidator for the purpose of the winding up.

Dated this 25th day of February, 1980.

By Order of the Official Manager, JOHN GRAHAM MORRIS. Official Manager.

(Soutar Watson & Stowe, Chartered Accountants, 3 Ord Street, West Perth 6005.)

COMPANIES ACT, 1961-1975.

Interpass (Aust.) Pty. Ltd. (in Liquidation).

Notice of Meeting of Members and Creditors.

NOTICE is hereby given that the final meeting of members and creditors of Interpass (Aust.) Pty. Ltd. (in Liquidation) will be held at the offices of Soutar Watson & Stowe, Chartered Accountants, 3 Ord Street, West Perth, on Tuesday, 22nd April, 1980, at 10.30 a.m.

Agenda:

- (1) To consider the Liquidator's statement showing how the winding up has been con-ducted and the property disposed of.
- (2) Approve the Liquidator's fees.
- (3) General business.

Dated this 25th day of February, 1980.

J. G. MORRIS Liquidator.

(Soutar Watson & Stowe, Chartered Accountants, 3 Ord Street, West Perth 6005.)

> COMPANIES ACT, 1961-1975. Notice of Meeting of Creditors. In Residence Pty. Ltd.

(As Trustee for Fred Nurk Constructions Unit Trust.)

NOTICE is hereby given that a meeting of creditors of In Residence Pty. Ltd. (as trustee for Fred Nurk Constructions Unit Trust) will be held at South Perth Community Hall, Sandgate Street, South Perth, W.A., on Tuesday, 18th March, 1980, at 11.00 a.m.

Agenda:

(1) To receive a report from a director of the company nominated by a general meeting of the members to be held at 14 Stone Street, South Perth, W.A. on the 18th day of March, 1980, at which a special resolution may be passed:—

That the company be wound up voluntarily and that a liquidator be appointed for the purpose of winding up in view of the inability of the company by reason of its liabilities to continue its business.

- (2) In the event of the contributories in the general meeting having resolved that the company go into voluntary liquidation to nominate a liquidator or, if the members have nominated a liquidator, to consider the confirmation of his appointment.
- (3) If thought fit, to appoint a Committee of Inspection pursuant to section 262 of the W.A. Companies Act, 1961-1975.
- To fix the remuneration of the proposed liquidator or to delegate such power to the Committee of Inspection, if appointed.
- (5) Any other business.

Dated this 26th day of February, 1980.

M. JAMES,

Director.

(Shepherd & Partners, 14 Stone Street, South Perth, W.A. 6151.)

COMPANIES ACT, 1961-1975. (Section 254.)

Notice of Meeting of Members.

NOTICE is hereby given, pursuant to section 254 of the Companies Act, that on 11th February, 1980, a meeting of the shareholders of Meclec Engineering Pty. Ltd. and Rabeng No. 3 Pty. Ltd. resolved to wind up the companies voluntarily and that William Frank Coulson and Graeme Eric Scott, both Chartered Accountants, be appointed joint and several liquidators.

Dated at Perth this 25th day of February, 1980. BINDER HAMLYN & CO.,

Chartered Accountants.

(Binder, Hamlyn & Co., Chartered Accountants, 185 St. George's Terrace, Perth, W.A. 6000.)

COMPANIES ACT, 1961-1975.

Notice of Final Meeting of Members.

Krantz Properties Pty. Ltd. (in Liquidation).

NOTICE is hereby given that the final meeting of the members of Krantz Properties Pty. Ltd. will be held at 196 Adelaide Terrace, Perth, W.A. 6000, on the 31st day of March, 1980, at 4.00 p.m. for the purposes of receiving the liquidator's final account and report on the winding up.

Dated at Perth this 27th day of February, 1980. M. J. KIRBY, Liquidator.

DISSOLUTION OF PARTNERSHIP.

G. KATEIVA & PARTNERS wish to advise that Mr. William James Haythornthwaite ceased to be a partner with this firm at the 15th of February, 1980.

Dated 26th day of February, 1980.

G. KATEIVA & PARTNERS.

UNCLAIMED MONEYS ACT, 1912. Custom Credit Corporation Limited. First Schedule.

Name of Owner; Total Amount Due to Owner; Description Unclaimed Moneys; Date of Last Claim. James Callan; \$24.38; Debenture Int.; 1973. Angelina Ayres; \$9.94; Debenture Int.; 1973. Estate late John C. Wilson; \$0.34; Debenture Int.; 1973.

Thomas H. Hodges and Kevin C. Male; \$60.00; Debenture Int.; 1973.

Estate late R. Furman; \$41.25; Debenture Int.; 1973.

Helen K. Rogers; \$3.50; Debenture Int.; 1973. Robert A. Fry; \$2.06; Debenture Int.; 1973. Ruth Hall; \$20.00; Debenture Int.; 1973. Total \$161.47.

Thomas Hodges and Kevin Male; \$80.00; Debenture

Int.; 1974.
Angelina Ayres; \$20.63; Debenture Int.; 1974.
Estate late L. H. Carson; \$25.00; Debenture Int.; 1974.

Alice Shann; \$8.11; Debenture Int.; 1974. Evander L. Franklin; \$2.24; Debenture Int.; 1974. Ruth Hall; \$22.68; Debenture Int.; 1974. Gwenneth F. Escott; \$15.00; Debenture Int.; 1974. Oswald S. Fong; \$0.78; Debenture Int.; 1974. Hellenic Community; \$11.00; Debenture Int.; 1974. Peter G. Lemmey; \$1.88; Debenture Int.; 1974. Raymond K. Lemmey; \$0.73; Debenture Int.; 1974. Gordon S. McDonald; \$23.94; Debenture Int.; 1974. Est. M. C. & H. Stevenson; \$50.41; Debenture Int.;

W. T. Hall & H. Garmony; \$30.63; Debenture Int.; 1974. Total \$293.03.

Total \$293.03.

Harry Huntington; \$75.00; Debenture Int.; 1975.

Thomas H. Hodges and Kevin C. Male; \$60.00;
Debenture Int.; 1975.

Angelina Ayres; \$12.82; Debenture Int.; 1975.

Terence J. and Lynette A. O'Meara; \$112.50;
Debenture Int.; 1975.

Vicki H. Patroni; \$2.55; Debenture Int.; 1975.

Alice Shann; \$13.21; Debenture Int.; 1975.

Siew K. Lee; \$40.32; Debenture Int.; 1975.

Gwenneth F. Escott; \$15.00; Debenture Int.; 1975.

Alice E. Thomason; \$2.06; Debenture Int.; 1975.

Ronald K. Westbrook; \$15.00; Debenture Int.; 1975. Ronald K. Westbrook; \$15.00; Debenture Int.; 1975. Total \$356.71.

George E. Harrison; \$30.00; Debenture Int.; 1976. Thomas Hodges and Kevin Male; \$100.00; Debenture Int.; 1976. Alice Shann; \$19.75; Debenture Int.; 1976. Ronald K. Westbrook; \$46.29; Debenture Int.; 1976. Shirley Fong; \$0.38; Debenture Int.; 1976. B. A. Grant; \$13.56; Debenture Int.; 1976. Angelina Ayres; \$4.25; Debenture Int.; 1976. Total \$214.23.

Angelina Ayres; \$3.75; Debenture Int.; 1977. Lindsay A. English \$1.58; Debenture Int.; 1977. Thomas H. Hodges and Kevin C. Male; \$72.11; Debenture Int.; 1977. Barbara E. Morcombe; \$12.00; Debenture Int.; 1977. Alice Shann; \$15.00; Debenture Int.; 1977. Ronald K. Westbrook; \$37.52; Debenture Int.; 1977. Isabel M. Fallowfield and Barbara D. Iggo; \$78.00; Debenture Int.; 1977. Shirley Fong; \$0.38; Debenture Int.; 1977. Tammin Agric. Society; \$12.33; Debenture Int.; 1977. Alfred H. Popplewell; \$25.29; Debenture Int.; 1977. Total \$257.96. Thomas H. Hodges and Kevin C. Male; \$40.00 Debenture Int.; 1978. William F. and Amy I. M. Pitt; \$129.38; Debenture Int.; 1978. Alice Shann; \$7.50; Debenture Int.; 1978. Frederick W. Shaw; \$3.74; Debenture Int.; 1978. Kenneth W. Smith; \$12.50; Debenture Int.; 1978. Charles E. Tayler; \$57.50; Debenture Int.; 1978. Ronald K. Westbrook; \$18.76; Debenture Int.; 1978. Maureen Williams and Barbara Katnich; \$150.00; Debenture Int.; 1978. Angelina Ayres; \$3.66; Debenture Int.; 1978. Mary E. Turner; \$22.38; Debenture Int.; 1978. Waroona Junior Farmers; \$5.50; Debenture Int.; 1978. Claire Knowles; \$7.77; Debenture Int.; 1978. Total \$458.69.

Megan J. Dunkley; \$5.10; Debenture Int.; 1979. Albert B. Gniel; \$52.50; Debenture Int.; 1979.

Thomas H. Hedges and Kevin C. Male; \$20.00; Debenture Int.; 1979.

Barbara E. Morcombe; \$12.00; Debenture Int.; 1979. Ray T. Petchell; \$37.91; Debenture Int.; 1979. Alice Shann; \$3.75; Debenture Int.; 1979. Frederick W. Shaw; \$1.90; Debenture Int.; 1979. Charles E. Tayler; \$28.75; Debenture Int.; 1979. Ronald K. Westbrook; \$9.38; Debenture Int.; 1979. Total \$171.29.

TRUSTEES ACT, 1962.

Notice to Creditors and Claimants.

WEST AUSTRALIAN TRUSTEES LIMITED of 135 St. George's Terrace, Perth, requires creditors and other persons having claims (to which section 63 of the Trustees Act, 1962 relates) in respect of the estates of the undermentioned deceased persons, to send particulars of their claims to it by the date stated hereunder, after which date the Company may convey or distribute the assets, having regard only to the claims of which it then has notice. Last Day for Claims: 31/3/80.

Arnell, Evelyn Victoria, late of 75 Federal Road, Boulder, Married Woman, died 2/11/79. Bateman, Charles Gow, late of 30 Esplanade, Peppermint Grove, Retired Company Director died 26/11/79.

Burton, Leonard Arthur, late of 162 Marmion Street, East Fremantle, Taxi Driver, died 31/12/79.

Lichtenberg, Frieda Katharina, late of 58 Bourne Street, Morley, Married Woman, died 6/11/79. Melling, Ida May, late of 9 Darling Street, Hilton,

Married Woman, died 19/1/80. Sykes, Patricia Cecily, late of 12 Hobbs Avenue, Dalkeith, Married Woman, died 20/12/79.

Williams, Ada Gertrude, late of 62 Toorak Road, Rivervale, Widow, died 20/11/79.

Dated at Perth this 27th day of February, 1980. L. C. RICHARDSON, General Manager.

TRUSTEES ACT, 1962.

Notice to Creditors and Claimants.

CREDITORS and other persons having claims (to which section 63 of the Trustees Act relates) in respect of the Estates of the undermentioned deceased persons are required to send particulars of their claims to me on or before the 31st day of March, 1980, after which date I may convey or distribute the assets, having regard only to the claims of which I then have notice.

Andrew, Jean, late of 23 Metz Way, Wembley Downs, Married Woman, died 17/2/80.

Ansell, Gertrude, late of 68 Forrest Street, South Perth, Widow, died 14/1/80.

Bodle, Gavin Edward, late of 34 Williamson Avenue, Belmont, Shearer, died 20/4/79.

Cook, Jack, late of 28 Venn Street, Collie, Retired Coal Miner, died 21/1/80.

Cowan, Henrietta Margaret, late of 105 Coghlan Road, Subiaco, Widow, died 15/2/80.

Elliott, John Wilfred, late of 1 Wisbech Street, Bayswater, Security Officer, died 23/8/76.

Fairclough, Irene Elenor, late of 2 Carnac Street, Fremantle, Widow, died 14/1/80.

Fletcher, Arthur Elsford, late of 10 Hayburn Street, Scarborough, Monumental Fixer, died 4/2/80.

Gaponoff, Eugeniva Ivanovna, late of 150 Shakespeare Street, Mt. Hawthorn, Married Woman, died 10/10/79.

Gower, John Leveson, late of 36 Joslin Street, Hilton, formerly Trades Assistant; at date of death Invalid Pensioner, died 15/1/80.

Grady, Robert Ian, late of 87 Alexandra Road, East Fremantle, Supervisor, died 9/2/80.

Griffiths, Marion Osbourne, late of 40 Whatley Crescent, Mt. Lawley, Widow, died 1/2/80.

Hayter, Philip Estcourt, late of 43 Kintail Road, Applecross, Retired Linotype Operator, died 28/1/80.

Hoddy, Victor James, late of 27 Biscayne Street, Waikiki, Fitter, died 11/2/80.

Kane, James Alexander, late of 13 Kemp Road, Mt. Pleasant, Retired Lecturer, died 15/1/80.

Keith, Paul Harrison, late of 20 Hale Road, Forrestfield, Teacher, died 22/12/79.

Kuring, Martha Ellen, late of "Elimatta" Lodge, 45 Alexander Drive, Mt. Lawley, Widow, died 27/1/80.

Mitchell, Jessie Shene Hampton, late of Flat 4, 109 Hubert Street, East Victoria Park, Widow, died 29/1/80

Reutens, Sybil Rita, late of Flat 8, 858 Canning Highway, Applecross, Widow, died 12/1/80.

Rule, Richard George, late of Braemar Presbyterian Home for the Aged, Canning Highway, East Fremantle, Retired Plumber, died 27/12/79.

Sampson, Annie Irene, formerly of 100 Canning Highway, South Perth; late of Mount Henry Hospital, Cloister Road, Como, Widow, died 31/1/80.

Short, Marion Dorothy, late of Carlisle Nursing Home, Star Street, Carlisle, Widow, died 23/12/79.

Ward, Ellen May, formerly of 9 Renown Avenue, Dalkeith; late of Sunset Hospital, Beatrice Road, Dalkeith, Widow, died 10/2/80.

Ward, Ross Allen, late of 9 Tuckey Street, Mandurah, Retired Carpenter, died 18/12/79.

Wilkinson, Allen John, late of Lemnos Hospital, Shenton Park, Labourer, died 13/2/80.

Williams, Edith May, late of Cottage 114, 31 Williams Road, Nedlands, Spinster, died 24/1/80.

P. W. McGINNITY, Public Trustee, 565 Hay Street, Perth.

SPECIAL NOTICE.

Concerning "Government Gazette" notices for publication lodged at the Government Printer's Wembley Office—notices must be lodged with "Parliamentary Papers" Salvado Road, Wembley prior to 3.00 p.m. on the Wednesday before publication.

WILLIAM C. BROWN, J.P. Government Printer.

CONTENTS.

Page
Agricultural Products Act 695 Agriculture, Department of 695
Agricultural Products Act
Chief Secretary's Department 628 Colleges Act 695 Commissioners for Declarations 628 Companies Act 702-5 Country Areas Water Supply Act 624-5 Crown Law Department 627-8
Dairy Industry Act 695 Deceased Persons' Estates 705-6 Dentists Act 629
Education Department 622, 695-6 Esperance Port Authority 654 Explosives and Dangerous Goods Act 626-7
Factories and Shops 695 Finance Brokers Control Act 627 Forestry 624, 646
Harbour and Light Department 654 Health Department 628-30 Hospitals Act 631
Indecent Publications Act 628
Justices of the Peace 627
Labour, Department of 695 Lands Department 619-22, 623-4, 634-46 Local Government Department 626, 658-84 Municipal By-laws 665-84
Main Roads 622, 657-8 Medical Department 631 Metropolitan Region Planning 651-2 Metropolitan Water Supply, etc. 625-6, 658 Mines Department 626-7, 700-2 Motor Vehicle Dealers Act 695 Municipalities 659-62
Navigable Waters Regulations
Optometrists Act 629-30 Orders in Council 623-7
Partnerships Dissolved 705 Plant Diseases Act 695 Proclamations 619-22 Public Trustee 705-6 Public Works Department 624-5, 652-8
Registrar General 700 Reserves Act 639-40 Resumptions 655-6 Road Traffic Act 631
Sale of Land 634-5, 654 State Energy Commission 684-94 State Housing Act 634 State Taxation 627 Supreme Court Act 627-8
Faxi-cars (Co-ordination and Control) Act 631-4 Fender Board 696-9 Fenders Accepted 654, 698-9 Fenders for Government Printing 699-700 Fenders Invited 652-3, 696-7 Fown Planning 646-51 Transfer of Land Act 619-21 Transport Commission 631-4 Treasury 627 Trustees Act 705-6
Unclaimed Money 705 University 696
Valuation of Land Act
Western Australian Institute of Technology Act 696