

Government Gazette

OF

WESTERN AUSTRALIA

(Published by Authority at 3.30 p.m.)

No. 90]

PERTH: FRIDAY, 4 DECEMBER

[1981

NOTICE TO SUBSCRIBERS. "GOVERNMENT GAZETTE".

CHRISTMAS AND NEW YEAR PUBLICATIONS. AS the "Government Gazette" for Thursday, 24 Dec-ember 1981, will be published at 12 noon the closing time for acceptance of notices for publication will be 12 noon on Tuesday, 22 December 1981.

Closing time for acceptance of notices to be pub-lished in the "Government Gazette" on Thursday, 31 December 1981, will be 3.00 p.m. on Tuesday, 29 December 1981.

Prisons Act 1903-1980. PROCLAMATION

WESTERN AUSTRALIA, By His Excellency Rear-Admiral Sir Richard John To Wit: Jrowbridge, Knight Commander of the Royal RICHARD Victorian Order, Knight of Grace of the Most TROWBRIDGE. Venerable Order of the Hospital of St. John of Governor. Jerusalem, Governor in and over the State of [L.S.] Western Australia and its Dependencies in the Commonwealth of Australia.

WHEREAS it is enacted, inter alia, by section 8 of the Prisons Act 1903-1980 that the Governor may by pro-Prisons Act 1903-1980 that the Governor hay by pro-clamation in the Government Gazette declare any build-ing, enclosure, or place to be a gaol: Now therefore I, the Governor, acting with the advice and consent of the Executive Council, do hereby declare the buildings and land described in the Schedule hereto to be a gaol to be known as the Canning Vale Prison.

Given under my hand and the Public Seal of the said State, at Perth, this 25th day of Novem-ber, 1981.

By His Excellency's Command,

W. R. B. HASSELL.

Chief Secretary. GOD SAVE THE QUEEN ! ! !

Schedule.

All buildings constituting the Canning Vale Prison erected on Jandakot Agricultural Area Lot 479 including the gatehouse and the guntowers together with-

- (a) the land within the enclosure formed by the perimeter security wall and the guntowers; and
- (b) the land within the enclosures formed by the perimeter security wall, the gatehouse and the fences between the perimeter security wall and the gatehouse.

Poisons Act 1964.

PROCLAMATION.

WESTERN AUSTRALIA, By His Excellency Rear-Admiral Sir Richard John To Wit: Trowbridge, Knight Commander of the Royal RICHARD Victorian Order, Knight of Grace of the Most TROWBRIDGE, Venerable Order of the Hospital of St. John of Governor. Jerusalem, Governor in and over the State of [L.S.] Western Australia and its Dependencies in the Commonwealth of Australia.

PURSUANT to section 22 of the Poisons Act 1964-1978 I, the Governor, acting with the advice and con-sent of the Executive Council and on the recommenda-tion of the Poisons Advisory Committee constituted under Part II of that Act, do hereby—

- (a) cancel the proclamation made under that section and published in the Government Gazette on 21 December 1979 and every other proclamation previously so made; and
- (b) prohibit the sale, supply or use-
 - (i) of the substances referred to in Part A of the Schedule to this proclamation, except with the consent in writing of the Commissioner of Public Health;
 - (ii) for human therapeutic use, of the substances referred to in Part B of the Schedule to this proclamation, except with the consent in writing of the Commissioner of Public Health; and
 - (iii) of the substances referred to in Part C of the Schedule to this proclamation, except with the consent in writing of the Commissioner of Public Health, which consent shall not be given other than to the sale, supply or use of such a substance, for the purpose of the conduct of medical or scientific research (including clinical trials), in such quantity as may, in a particular case, be necessary for that purpose.

Schedule.

Part A.

LYSERGIC ACID DIETHYLAMIDE and its derivatives, and preparations containing any of those substances. Part B.

BUCLOSAMIDE

OXYPHENISATIN and its acetyl derivaties for human therapeutic use

1,1,1-TRICHLOROETHANE in aerosols for therapeutic use. Part C.

ACETORPHINE

- ALLYL ISOPROPYL ACETYL UREA
- AMIDOPYRINE and derivatives therefrom for human therapeutic use
- (2,5-DIMETHOXY-4-METHYL) 2-AMINO-1 PHE-NYLPROPANE (STP, DOM)
- BITHIONOL for human therapeutic use
- BUFOTENINE
- BUNIODYL SODIUM
- CALAMUS for human therapeutic use
- CANNABIS and CANNABIS RESIN and extracts and tinctures of Cannabis
- DESOMORPHINE
- DIACETYL MORPHINE
- 2,5-DIMETHOXY-4-BROMOAMPHETAMINE
- 2,5-DIMETHOXY-4-METHYLAMPHETAMINE
- 3-(1,2-DIMETHYLHEPTYL)-1-HYDROXY-7,8,9,10-TETRAHYDRO-6,6,9-TRIMETHYL-6H-DIBENZO (B,D) PYRAN (DMPH)
- **ETORPHINE**
- HALLUCINOGENIC SUBSTANCES structurally dedrived from Methoxyphenethylamine
- 3-HEXYL-1-HYDROXY-7,8,9,10-TETRAHYDRO 6,6,9-TRIMETHYL-6H-DIBENZO (B,D) PYRAN
- (parahexyl)
- **KETOBEMIDONE**
- MESCALINE
- METHYL CINCHOPHEN
- N-ETHYL-1-PHENCYCLOHEXYLAMINE (PCE)
- NITROFEN
- N,N-DIETHYLTRYPTAMINE
- N,N-DIMETHYLTRYPTAMINE
- 1-(1-PHENYLCYCLOHEXYL) PYRROLIDINE (PHP OR PCPY)
- PSILOCIN
- PSILOCYBIN
- TETRAHYDROCANNABINOL and 3- and 4'-ALKYL HOMOLOGUES, including DMPH and parahexyl, within one of these structural designations THALIDOMIDE
- 1-(1-(2-THIENYL) CYCLOHEXYL) PIPERIDINE (TCP)

TRIPARANOL

- and their derivatives, and preparations containing any of those substances or their derivatives.
 - Given under my hand and the Public Seal of the said State, at Perth, this 25th day of November, Nineteen hundred and eighty-one.
 - By His Excellency's Command

RAY YOUNG, Minister for Health.

GOD SAVE THE OUEEN ! ! !

Public and Bank Holidays Act 1972-1976. PROCLAMATION

WESTERN AUSTRALIA, By His Excellency Rear-Admiral Sir Richard John To Wit: Jrowbridge, Knight Commander of the Royal RICHARD Victorian Order, Knight of Grace of the Most Venerable Order of the Hospital of St. John of ELS.] Western Australia and its Dependencies in the Commonwealth of Australia.

WHEREAS pursuant to section 5 of the Public and Bank Holidays Act 1972-1976 the Celebration Day for the Anniversary of the Birthday of the Reigning Sove-reign (second Monday in October) is a public holiday and a bank holiday throughout the State: Now therefore, I, the Governor, acting with the advice and consent of the Executive Council, and pursuant to section 8 of the

Public and Bank Holidays Act 1972-1976, do hereby declare that instead of the abovementioned day the day specified in the schedule to this proclamation shall be a public holiday and bank holiday throughout the State in the year 1982.

Given under my hand and the Public Seal of the said State, at Perth, this 25th day of November, 1981.

By His Excellency's Command,

R. J. O. O'CONNOR, Minister for Labour and Industry. GOD SAVE THE QUEEN ! ! !

Schedule.

Celebration Day for the Anniversary of the Birthday of the Reigning Sovereign (first Monday in October).

Bulk Handling Amendment Act 1981. PROCLAMATION

WESTERN AUSTRALIA, By His Excellency Rear-Admiral Sir Richard John To Wit: Trowbridge, Knight Commander of the Royal RICHARD Victorian Order, Knight of Grace of the Most TROWBRIDGE, Venerable Order of the Hospital of St. John of Governor. Jerusalem, Governor in and over the State of [L.S.] Western Australia and its Dependencies in the Commonwealth of Australia.

WHEREAS it is enacted by section 2 of the Bulk Handling Amendment Act 1981 that that Act shall come into operation on a day to be fixed by proclamation: Now therefore, I, the Governor, acting with the advice and consent of the Executive Council, do hereby fix the day on which this proclamation is published in the *Government Gazette* as the day on which the Bulk Handling Amendment Act 1981 shall come into operation.

Given under my hand and the Public Seal of the said State, at Perth, this 25th day of November, 1981.

By His Excellency's Command,

R. C. OLD, Minister for Agriculture.

GOD SAVE THE QUEEN ! ! !

AT a meeting of the Executive Council held in the Executive Council Chamber at Perth on the 25th day of November 1981, the following Orders in Council were authorised to be issued:

Water Supply, Sewerage and Drainage Act 1912-1950.

Country Towns Sewerage Act 1948-1978.

Karratha Sewerage.

ORDER IN COUNCIL.

P.W.W.S. 789/69.

WHEREAS by section 4 of the Water Supply, Sewerage and Drainage Act 1912-1950, it is provided, inter alia, that all sewerage works constructed by the Govern-ment and declared by the Governor to be subject to ment and declated by the Governor to be subject to any of the Acts mentioned in the schedule to that Act shall vest in the Minister for Water Resources unless and until those works are vested in a board; and whereas by Orders in Council published in the Govern-ment Gazette dated 29 May 1981 and 21 August 1981, the Minister for works was authorised to undertake *Mehl Gazerre* dated 29 May 1981 and 21 August 1981, the Minister for works was authorised to undertake, construct, or provide sewers on the land shown coloured green on Plans P.W.D., W.A. 53163-1-1 and P.W.D., W.A. 53387-1-1; and whereas the Government has caused to be constructed the sewerage works mentioned in the Schedule hereunder; and whereas it is deemed in the Schedule hereunder; and whereas it is deemed expedient that the sewerage works mentioned in the Schedule hereunder be declared to be subject to the Country Towns Sewerage Act 1948-1978: Now, therefore, His Excellency the Governor, acting pursuant to section 4 of the Water Supply, Sewerage and Drainage Act 1912-1950, and by and with the advice and consent of the Executive Council, hereby declares the sewerage works mentioned in the Schedule hereunder to be subject to the Country Towns Sewerage Act 1948-1978.

R. D. DAVIES, Clerk of the Council.

Schedule.

Karratha sewerage works on the land shown coloured green on Plans P.W.D., W.A. 53163-1-1 and P.W.D., W.A. 53387-1-1.

> Water Boards Act 1904-1978. Bunbury Water Board. Proposed Loan of \$400 000. ORDER IN COUNCIL.

P.W.W.S. 1088/68.

P.W.W.S. 1088/68. WHEREAS by the Water Boards Act 1904-1978 a Water Board may, with the approval of the Governor, borrow money; now therefore His Excellency the Governor hereby approves, under the provisions of section 113 of the Water Boards Act, 1904-1978, of the Bunbury Water Board borrowing an amount of four hundred thousand dollars (\$400 000) in two parts from the Commonwealth Savings Bank the first part from the Commonwealth Savings Bank, the first part being one hundred and eighty thousand dollars (\$180 000) secured by debenture with an interest rate of thirteen point nine per cent (13.9%) repayable in nineteen (19) equal half-yearly instalments with a final instalment of one hundred and sixteen thou-sand and thirty-seven dollars and thirty-one cents (\$116 (\$27.21), to the ord of the (10) years and the sand and thirty-seven dollars and thirty-one cents $(\$116\ 037.31)$ at the end of ten (10) years and the second part being two hundred and twenty thousand dollars $(\$220\ 000)$ secured by debenture with an interest rate of sixteen per cent (16%) repayable in nineteen (19) equal half-yearly instalments with a final instalment of one hundred and fifty thousand, six hundred and seventy dollars and forty-eight cents $(\$150\ 670.48)$ at the end of ten (10) years, for the purpose of financing the construction described as Bunbury Water Board Loan No. 53. Loan No. 53.

R. D. DAVIES, Clerk of the Council.

Metropolitan Water Supply, Sewerage, and Drainage Act 1909-1981.

Metropolitan Water Supply. ORDER IN COUNCIL.

M.W.B. 17313/81.

M.W.B. 17313/81. WHEREAS by the Metropolitan Water Supply, Sewer-age, and Drainage Act 1909-1981 it is provided that, subject to the provisions of the Act, the Metropolitan Water Supply, Sewerage and Drainage Board shall, with the approval of the Governor, have power to con-struct provide and extend Water Works, Sewerage Works and Metropolitan Main Drainage Works; and whereas the preliminary requirements of the said Act have been complied with and the plan in respect of the works hereinafter mentioned has been submitted to and ap-proved by the Governor in Council: Now therefore His Excellency the Governor by and with the advice and consent of the Executive Council, does hereby empower the Metropolitan Water Supply, Sewerage and Drainage Board to undertake the construction of the following works under the said Act, namely:— City of Stirling.

City of Stirling

Sodium Hypochlorite Receival and Storage Station—Balcatta Depot.

The construction of two fibreglass storage tanks, one of 9 000 litres capacity on a 4.1 metre high tank stand and the other of 4 500 litres capacity and associated pipework and apparatus.

All the above works are to be constructed at Metro-politan Water Board Balcatta Depot situated on Loc. 6849 and Reserve No. 35402, Loc. 8601, Delawney Street, Balcatta, as shown on plan M.W.B. 17698.

This Order in Council shall take effect from the 4th day of December 1981.

> R. D. DAVIES. Clerk of the Executive Council.

Metropolitan Water Supply, Sewerage and Drainage Act 1909-1981.

Metropolitan Water Supply.

ORDER IN COUNCIL.

M.W.B. 817331/81.

WHEREAS by the Metropolitan Water Supply, Sewerage and Drainage Act 1909-1981 it is provided that, subject to the provisions of the Act, the Metro-politan Water Supply, Sewerage and Drainage Board shall, with the approval of the Governor, have power to construct provide and extend Water Works, Sewer-age Works and Metropolitan Main Drainage Works; and wherage the application for the solid and whereas the preliminary requirements of the said Act have been complied with and the plan in respect of the works hereinafter mentioned has been submitted to and approved by the Governor in Council: Now therefore His Excellency the Governor by and with the advice and consent of the Executive Council, does hereby empower the Metropolitan Water Supply, Sewerage and Drainage Board to undertake the con-struction and provision of the following works under the said Act, namely:

Town of Armadale.

Magnetic Flow Meter and Pressure Reducing Valve Installations—Armadale Road/Twelfth Road— Forrestdale.

The construction and installation of a magnetic flow The construction and installation of a magnetic flow meter and a pressure reducing valve above ground on an existing pipeline. The complete works to be con-structed and installed are located parallel to Armadale Road within Water Supply Reserve No. \uparrow 31023 approximately eighty metres east from the Southern River and near the junction of Armadale Road and Twelfth Road—Forrestdale. The works are to be com-plete with all necessary recording and monitoring apparatus, as shown on plan M.W.B. 17562.

This Order in Council shall take effect from the 4th day of December 1981.

R. D. DAVIES, Clerk of the Executive Council.

Local Government Act 1960-1981.

ORDER IN COUNCIL.

LG: 817/60, MJ 7-9.

1. In this Order in Council the Order in Council made pursuant to section 373 of the Local Government made pursuant to section 3/3 of the Local Government Act 1960-1981 and section 11 of the Interpretation Act 1918-1981, published in the *Government Gazette* on the 27th March 1975 and varied by Orders in Council published on the 30th May, 1975, the 14th May, 1976, the 10th December, 1976, the 3rd June, 1977, the 28th July, 1978, the 25th May, 1979, the 20th July, 1979 and the 10th October, 1980, is referred to as the principal Order.

2. Pursuant to the powers conferred by section 373 of the Local Government Act 1960-1981 His Excellency the Governor acting with the advice and consent of the the Governor acting with the advice and consent of the Executive Council hereby varies the principal Order by deleting "Shire of Manjimup; whole of the district except the Townsites of Manjimup, Northcliffe, Pemberton and Walpole and the Pemberton Millsite Lease No. 662/42." from the Schedule and by substituting the following in lieu thereof—"Shire of Manjimup, whole of the district except the Townsites of Manjimup, Northcliffe, Pember-ton and Walpole, the Pemberton Millsite Lease No. 662/42 and Nelson Location 6222."

R. D. DAVIES, Clerk of the Council.

Local Government Act 1960-1981. ORDER IN COUNCIL.

LG: 736/70, PJ-7-3, MJ-7-9.

IN this Order in Council the Order in Council made pursuant to section 433A of the Local Government Act pursuant to section 433A of the Local Government Act 1960-1981 and section 11 of the Interpretation Act 1918-1981, published in the Government Gazette on the 31st January, 1975, and varied by Orders in Council published on the 30th May, 1975, 27th June, 1975, 14th May, 1976, 10th December, 1976, 3rd June, 1977, 28th July, 1978, 30th March, 1979, 25th May, 1979, 22nd June, 1979, 20th July, 1979 and 10th October, 1980, is referred to as the principal Order.

Pursuant to the powers conferred by section 433A of the Local Government Act 1960-1981, His Excellency the Governor acting with the advice and consent of the Executive Council hereby varies the principal Order as follow:

(a) by deleting section (B) of subparagraph (iii) of paragraph (b) and substituting the following----

"(B) those parts of the municipal districts of the Shires of Murray and Perenjori that are neither within a townsite nor the subject of a Town Planning Scheme.'

(b) by deleting "The Shire of Manjimup; the townsites of Manjimup, Northcliffe, Pemberton and Walpole and the Pemberton Millsite Lease No. 662/42." from the Schedule and by substituting the following—

"The Shire of Manjimup; the townsites of Manjimup, Northeliffe, Pemberton and Walpole, the Pemberton Millsite Lease No. 662/42 and Nelson Location 6222.".

R. D. DAVIES. Clerk of the Council.

PARLIAMENT OF WESTERN AUSTRALIA.

Bills Assented to.

IT is hereby notified for public information that His Excellency the Governor has Assented in the name and on behalf of Her Majesty the Queen, on the dates shown, to the undermentioned Bills passed by the Legis-lative Council and the Legislative Assembly during the Second Session of the Thirtieth Parliament.

Short Title of Bill; Date of Assent; Act No.

Collie Coal (Western Collieries & Dampier) Agree-

ment; 23 November 1981; No. 83 of 1981. Liquor Amendment; 23 November 1981; No. 84 of 1981.

1981.
Machinery Safety Amendment; 23 November 1981; No. 85 of 1981.
Workers' Compensation and Assistance; 23 November 1981; No. 86 of 1981.
Motor Vehicle Dealers Amendment; 26 November 1981; No. 87 of 1981.
Workers' Compensation and Assistance (Consequential Amendments); 26 November 1981; No. 88 of 1981 1981.

Grain Marketing Amendment (No. 2): 26 November 1981; No. 89 of 1981.

Legal Practitioners Amendment; 26 November 1981; No. 90 of 1981. Domicile; 26 November 1981; No. 91 of 1981.

27 November 1981.

J. G. C. ASHLEY, Clerk of the Parliaments.

Premier's Department, Perth, 1 December 1981.

IT is hereby notified for public information that the Governor has approved of the following temporary allocation of portfolios during the absence from the State of the Premier, Hon. Sir Charles Court from 5/12/81 to 12/12/81 (inclusive).

The Hon. R. J. O'Connor, M.L.A. to be Acting Premier, Treasurer, and Minister Co-ordinating Economic and Regional Development.

> R. D. DAVIES, Under Secretary, Premier's Department.

Premier's Department, Perth, 1 December 1981.

IT is hereby notified for public information that the Governor has approved of the following temporary allocation of portfolios during the absence from the State of the Hon. P. V. Jones, M.L.A., from 2/12/81 to 8/12/81, both dates inclusive.

The Hon. Andrew Mensaros, M.L.A. to be acting Minister for Resources Development, Mines, Fuel & Energy, Housing, Regional Admin-istration & the North West, Tourism and Industrial Development and Commerce.

R. D. DAVIES, Under Secretary, Premier's Department.

AUDIT ACT 1904.

Section 33.

The Treasury, Perth, 4 December 1981.

IT is hereby published for general information that the following officers have been appointed as Certifying Officers:

- S. Jones, for the Department for Community Welfare from 3/11/81.
- S. Praxl, for the Western Australian Museum from 9/11/81.
- P. H. Nuttall, for the Police Department from 9/11/81 to 4/12/81.

W. N. Poliwka, for the State Housing Commission from 16/11/81 to 20/11/81.

P. J. Rice, for the State Housing Commission from 16/11/81 to 25/11/81.

T. B. Knox, for the Hospital and Allied Services Department from 16/11/81 to 20/11/81.

IT is hereby published for general information that the following appointment as a Certifying Officer has been cancelled:—

R. Cooper, for the Department for Community Welfare from 30/10/81.

Western Australia.

MONEY LENDERS ACT 1912 (AS AMENDED).

Application for Registration.

I, ROBERT JOHN BRANCHI, of 7 Kinkuna Way, City Beach, for and on behalf of Capital Finance Pty. Ltd. hereby give notice that it is my intention to apply to the Court of Petty Sessions sitting at Perth, on the 5th day of January, 1982, at the hour of 2.15 in the after-noon, for registration as a money lender, pursuant to the provisions of the Money Lenders Act 1912 (as amended), in respect of the place of business set forth hereunder.

Dated at Perth this 25th day of November, 1981.

ROBERT JOHN BRANCHI, Applicant.

The Common Seal of Capital Finance Pty. Ltd. was here-unto affixed by authority of the Directors in the presence of:

R. J. BRANCHI,

Director.

V. C. WHEATLEY,

Director.

Place of business referred to above: 284 Aberdeen Street, Perth.

Received this application this 30th day of November, 1981, together with fee of \$75.00.

K. W. SHEEDY,

Clerk of Petty Sessions.

NOTE.—Any person desiring to object to this applica-tion may do so by lodging notice of intention in the prescribed form with the Clerk of Petty Sessions, Perth three clear days before the day of hearing.

COLLEGES OF ADVANCED EDUCATION

TERTIARY EDUCATION NON-ACADEMIC SALARIED (COLLEGES) AWARD, No. 3 of 1979

APPEALS

PURSUANT to Clause 7 of the Tertiary Education Non-Academic Salaried Staff (Colleges) Award, 1979 the following decisions of the Board of Reference effective from the first day of June, 1979 resulting from appeals in respect of salary, ranges of salary or a particular salary within that range, or title allocated to the respective offices listed hereunder by the various College Councils in their Determinations appearing in the *Government Gazette* of 2 November 1979 are published for general information

Dated at Perth this 6th day of November, 1981.

Officer

Photographer

6/7301

G. L. FIELDING,

				G. L. FIEL	DING, Chairman.
Item	Title of Office	Appellant	Classification	Subject Matter of Appeal	Decision
	CHUI	RCHLANDS COLI	LEGE OF ADVAN	ICED EDUCATION	
		CLE	RICAL DIVISION		
31100	Administrative Officer	Holland, K	C-II-9/10	Claim to be classified A-1-1/2 and to be titled Adminis- trative Secretary	Appeal dismissed
31123	Machinist	Foote, G	C–V	Claim to be classified C-IV and to be titled Clerk/Ac- counting Machinist	Appeal dismissed
		GEN	VERAL DIVISION	ſ	
22021	Graphic Designer	Lever, B	G–II–3/4	Claim to be classified as Mis- cellaneous Professional Div- ision Levels 10/12 and to be titled Designer	Appeal dismissed
		CLAREMON	T TEACHERS CO	OLLEGE	
			RICAL DIVISION		
1/01	Administrative Registrar			Claim to be classified C-II-9/10	part. Classific- ation to be
3/01	Bursar	MacIver, J	C-II-5/6	Claim to be classified C-II-9/10	part. Classific- ation to be
3/02	Clerk	Jump, J	C-II-1	Claim to be classified C-II-2/3 and to be titled Assistant Bursar	part. Classific- ation to be
6/01	Stores Officer	Brain, J.	G–VII–2	Claim to be classified C-IV	C-II-1/2 Appeal allowed
		GRAYLANI	OS TEACHERS CO	OLLEGE	
		CLE	ERICAL DIVISION	V	
	Administrative Registrar Bursar		C-II-5/6 C-II-5/6	Claim to be classified C–II–7/9 Claim to be classified C–II–7/9	Appeal dismissed Appeal dismissed
	MOU	NT LAWLEY CO	LLEGE OF ADVA	NCED EDUCATION	
		CLE	ERICAL DIVISION	J	
6/2601	Administrative Registrar	Pervan, W	C–II–6/7	Claim to be classified C-II-7/9	Appeal allowed in part. Classific- ation to be C-II-7/8
6/2701	Bursar	Phillips, R	C–II–6/7	Claim to be classified C-II-7/9	
6/3201 6/5001	Assistant Bursar Admissions Assistant	Bellgard, M Temov, L	C-II-3/4 C-II-3	Claim to be classified C–II–4/6 Claim to be classified C–II–3/4 and to be titled Adminis- trative Officer or Admis- sions Officer	Appeal dismissed
		GE	NERAL DIVISION	N	
6/2802	General Assistant	Sinclair, K.	G-VII-1/2	Claim to be classified G-II-1	Appeal allowed in
0/2002	Sonorai Assistant	Sinciali, K	0-11-1/2	and to be titled Technical Assistant	part. Classific ation to b G-VII-2
6/6702	Assistant Purchasing Officer	Cappriotti, V.	G-VII-1/2	Claim to be classified C-IV	

.... G-II-2/3

.... Lovell, G.

Claim to be classified G-II-5/6 Appeal dismissed

GOVERNMENT GAZETTE, W.A.

NEDLANDS COLLEGE OF ADVANCED EDUCATION

CLERICAL DIVISION

Item	Title of Office		Appellant		Classification	Subject Matter of Appeal	Decision
2.1.3. 74.9	Registrar		Wightman, N.		C-II-6/7	Claim to be classified C-II-7/9	Appeal allowed in part. Classific- ation to be
2.1.3. 74.8	Assistant Registrar		Russell, P		C-II-3/4	Claim to be classified C-II-4/6	C-II-7/8 Appeal dismissed
2.1.3. 71.1	Bursar		Blume, L		C-II-6/7	Claim to be classified C-II-7/9	part. Classific- ation to be
2.1.3. 71.4	Assistant Bursar		McCallum, R.		C-II-3/4	Claim to be classified C-II-4/6	C-II-7/8 Appeal dismissed
2.1.3. 64.2	Clerk		Burn, D		C-IV	Claim to be classified C-II-1	Appeal dismissed
			GEN	NERA	L DIVISION	[
2.1.2. 43.1	General Assistant	•	Rae, M		G-VII-1	Claim to be classified G-II-1 and to be titled Technical Assistant	Appeal allowed in part. Classific- ation to be G-VII-2

Crown Law Department, Perth, 4 December 1981.

- Approved of the following appointments to the Commission of the Peace for the State of Western Australia.
 - Vincenzo Mario Alessandrino, of 60 Riley Street, Tuart Hill and Stirling Chambers, 193 Main Street, Osborne Park.
 - Paul Stuart Andrews, of 43 Seaflower Crescent, Craigie and Survey and Drawing, 164 Lord Street, East Perth.
 - Franklyn Charles Brown, of 17 Downing Crescent, Wanneroo and Spicers Paper Industries, 78 Mallard Way, Cannington.
 - Patricia Castle Church, of "Korrinup", Kojonup.

Lindsay Terrence Crimp, of Unit 65, 31 Wellington Street, Mosman Park and Salvation Army, Tanderra Hostel, Cnr. Short and Nash Streets, East Perth.

Vernon John McIntyre, Campbell Court, Dumbleyung.

> R. M. CHRISTIE, Under Secretary for Law.

Crown Law Department, Perth, 4 December 1981.

IT is hereby notified for public information that His Excellency the Governor in Executive Council has approved of the appointment of Angelina Wilridge of La Grange Mission via Broome to the Commission of the Peace for the Broome Magisterial District.

> R. M. CHRISTIE, Under Secretary for Law.

LOCAL COURTS ACT 1904-1976.

LOCAL COURT AMENDMENT RULES 1981.

MADE by	His Excellency the Governor in Executive Council.
Citation.	1. These rules may be cited as the Local Court Amendment Rules 1981.
Commence- ment.	2. These rules shall come into operation at the expiry of one month from the date of their publication in the $Gazette$.
Principal rules.	3. In these rules the Local Court Rules 1961^* , as amended, are referred to as the principal rules.
Order 10 amended.	 4. Rule 1 of Order 10 of the principal rules is amended by deleting "summons." and substituting the following— " summons, and shall be accompanied by the appropriate fee set out in the Table of Court Fees in the Appendix. "
Order 26 amended.	 5. Rule 36 of Order 26 of the principal rules is amended by inserting after "Costs", first occurring, the following— " (other than the court fee payable for enforcement proceedings)".

Appendix amended.

6. The Appendix to the principal rules is amended by substituting for the Table of Court fees in Part II, the following Table-

" TABLE OF COURT FEES

ltem No.	Service	Fee	Notes
		\$	
1.	 For entering any plaint:	10.00	
2.	Defence, set-off or counterclaim on filing notice of defence:	10.00	
	 including— (a) filing all necessary applications and affidavits including applications in Chambers, interrogatories or discovery (including replies thereto) (b) all necessary witness summonses (c) appointment to tax costs (but not including taxing fee payable on amount of Bill filed for taxation) and where set-off or counterclaim involved, the hearing 		
3.	fee, and entry of judgment on set-off or counterclaim Trial:	00.00	
	Hearing fee In the second secon	20.00	
	 (a) filing all necessary applications and affidavits including applications in Chambers, interroga- tories or discovery (including replies thereto) and proceedings under s.47A(7) (b) trial of defended action, or assessment of damages (c) hearing of recovery of possession applications 		
	 (d) application for new trial (e) appointment to tax costs (but not including taxing fee payable on amount of Bill filed). 		
4.	 Enforcement proceedings of any kind: including— (a) filing certificates of judgments in any Local Court (b) issue of any judgment summons, any warrant of execution or possession, order of commitment, garnishee proceedings, or other enforcement action and including any necessary re-issue of such process (one fee only is payable for issue of any one or more of above processes). 	10.00	
5.	Interpleader Proceedings (fees to be prepaid by claimant)		
6.	for issue of summons and hearing fee Search	10.00 2.50	But where search made by recogniss reporting service approved by the Attorney General 0.50
7.	Taking bond of any kind	2.50	
8.	Service of summons authorised by post, inclusive of cost of postage	6.00	
9.	For issuing any duplicate warrant, summons, order or other document under Order 38, Rule 21 or 22	5.00	
10. 11.	Examination of witnesses <i>de bene esse</i> before Clerk— For the first hour or part thereof And for every subsequent hour or part thereof Copies of transcript of proceedings or notes of evidence	6.00 4.00	
	supplied to a party to the proceedings Per page Minimum charge	1.50	
	Minimum charge Photocopies of other documents— Per page For certifying that a document is a true copy—an additional fee of \$1.50 is payable.	0.50	

TABLE OF COURT FEES-continued

Item No.	Service	Fee	Notes
12.	Taxing costs, \$0.05 in each amount of \$1.00 on amount of filed bill, any less amount than \$1.00 to be dis- regarded—minimum charge \$4.00.	\$	
13.	 For an application for the production of records or documents that are required to be produced to any court or tribunal (including an umpire or arbitrator) If an officer is required to attend at any court or place out of the Court building— 	3.00	
	 (a) for each hour or part of an hour during which he is necessarily absent from his office; and, in addition, 	5.00	
14.	(b) his reasonable expenses. Fees payable in proceedings under the Metropolitan Water Supply, Sewerage, and Drainage Act 1909, Part VIII(6)(iii), in respect to— (a) each lot or parcel of land (b) warrant of execution	15.00 10.00	Includes filing of certificate of rates unpaid, advertise- ment in <i>Govern-</i> <i>ment Gazette</i> , issue of notices an service by registered post.
15.	Fees payable in connection with an appeal, motion, application or proceeding under any statute now or hereafter in force, where the matter is not otherwise specifically provided for in the Act or these Rules—		
	(a) on lodging notice of appeal, notice of motion, application or other document initiating pro- ceedings	20.00	Includes hearing fee, summons to wit- ness, and issue of order.
	(b) stating case for Supreme Court	20.00	

By His Excellency's Command,

R. D. DAVIES, Clerk of the Council.

Chief Secretary's Department, Perth, 26 November 1981.

THE Hon. Chief Secretary has approved the appointment of the following persons as Commissioners for Declarations under the Declarations and Attestations Act 1913-1972.

Beaney, Peter Edmund; Darlington.

Castledine, Peter Leslie; Langford.

Crabb, Rick Wayne; Claremont.

Cross, Susan Carol; Ballajura.

Dawes, Robert Henry; South Perth.

Ebert, Donald Cameron; Noranda.

Elfer, John; Sorrento.

Fisher, Eliot Russell; Bunbury.

Gascoigne, Margaret Beattie; Gosnells.

Lukasik, Ronald Edward; Ferndale.

McKenna, Trevor Douglas; Mount Hawthorn. Messina, Peter Julian; Balcatta.

O'Brien, Maxine Frances: Nollamara.

O'Doherty, Michael Hugh; Gingin.

Parker, Keith Edward; Edgewater.

Phegan, Sonia Gillard; Woodlands.

Pleydell, Graeme Phillip; Mount Hawthorn.

Pope, Graham Campbell; Swanbourne.

Sutherland, Timothy Winton; Lower Chittering.

Townsend, Alan John; Bedford.

Waldeck, Peter Philip; Graigie.

Wheatley, Elizabeth Dorothy; Bunbury. White, Ronald Alfred; Marmion.

K. G. SHIMMON.

Director.

Chief Secretary's Department, Perth, 1 December 1981.

THE Hon. Chief Secretary has approved the appointment of the following persons as Commissioners for Declarations under the Declarations and Attestations Act 1913-1972.

Farnham, David Geoffrey; Esperance. Iriks, Johannes; Orelia. Izard, Robert Charles; Willetton. Kelly, Patrick William; Kelmscott. Kok, Stephen; Darlington. Knappers, Cornelia Maria Johanna; Mandurah. McKay, John David; Doubleview. Mold, Maxwell Roy; Woodlands. Moses, Stanley Edward; Bassendean. Noone, Patricia Mary; Gosnells. Powell, John David; Booragoon.

K. G. SHIMMON, Director.

TOTALISATOR AGENCY BOARD BETTING ACT 1960-1973.

Notice of Appointment.

MADE by His Excellency the Governor in Executive Council.

HIS Excellency the Governor has been pleased to reappoint—

- (a) upon the nomination of the Chief Secretary-
 - (i) John Ronaldson Ewing of 91 Bradford Street, Mount Lawley, to be a member and chairman of the Totalisator Agency Board for a period of 3 years commencing on and from 20 December 1981; and

EC

,,

- (ii) Harry Herbert Jarman of 19 Kingsland Avenue, City Beach to be the deputy of John Ronaldson Ewing, the Chairman of the Totalisator Agency Board, to act in the office of chairman during the absence of the said John Ronaldson Ewing;
- (b) upon the nomination of the Western Austra-lian Turf Club-
 - (i) John Cameron Sheedy of c/o Plympton Hotel, 59 Canning Highway, East Fre-mantle, to be a member of the Totalisator Agency Board for a period of 3 years commencing on and from 7 December 1981; and
 - (ii) Eugene Ivan Harold Jarvis of Unit 22, 71 Mount Street, Perth, to be a deputy member of the Totalisator Agency Board to act in the office of member in the absence of the said John Cameron Sheedy; and
- (c) upon the nomination of the Western Australian **Trotting** Association-
 - (i) Dr. Wayne William Bradshaw, Medical Practitioner of 5 Huntsville Court, Wanneroo to be a member of the Totalisator Agency Board for a term of 3 years commencing on and from 8 December 1981; and
 - (ii) Christopher Maxwell Hodgson of Kellett Lodge Stud, Byford, to be a deputy member of the Totalisator Agency Board to act in the office of member during the absence of the said Dr. Wayne William Bradshaw.

By His Excellency's Command,

R. D. DAVIES, Clerk of the Council.

TOTALISATOR AGENCY BOARD BETTING ACT 1960.

Notice of Appointment.

MADE by His Excellency the Governor in Executive Council.

HIS Excellency the Governor has been pleased, upon the nomination of The Western Australian Turf Club, to appoint Dr. John Patrick Carroll of 33 Melville Beach Road, Applecross, to be a deputy member of the Totalisator Agency Board to act in the office of member in the absence of Robert John Peters for the remainder of the term of office of Robert John Peters.

By His Excellency's Command,

R. D. DAVIES, Clerk of the Council.

TOTALISATOR AGENCY BOARD BETTING ACT 1960-1973.

Notice.

Chief Secretary's Department, 1 December 1981.

HIS Excellency the Governor in Executive Council has under section 6 of the Totalisator Agency Board Betting Act 1960-1973 declared that the office of Geoffrey John Bull, as deputy to act in the office of member of the Totalisator Agency Board in the absence of Robert John Peters, a member thereof, is vacant.

> K. G. SHIMMON, Director.

HEALTH ACT 1911 (AS AMENDED) Public Health Department, Perth, 25 November 1981.

P.H.D. 222/61.

THE appointment of Mr G. R. Potter as Health Surveyor to the City of Subiaco for the period 23 Novem-ber 1981 to 26 February 1982 is approved.

> J. C. McNULTY, Commissioner of Public Health.

HEALTH ACT 1911 (AS AMENDED)

Public Health Department, Perth, 25 November 1981.

P.H.D. 1643/62.

THE appointment of Mr M. W. Whitehead as Health Surveyor to the Shire of Kondinin is approved.

The cancellation of the appointment of Mr Thacker as Health Surveyor to the Shire of Kondinin is hereby notified.

> J. C. McNULTY Commissioner of Public Health.

CREMATION ACT 1929-1968.

Public Health Department, Perth, 2 December 1981.

P.H.D. 805/70; Ex. Co. 3660.

HIS Excellency the Governor in Council has appointed, under the provisions of the Cremation Act 1929-1968, Dr. J. R. Boston of Mill Road Busselton as a Medical Referee for the Busselton area.

> J. C. McNULTY, Commissioner of Public Health.

HEALTH ACT 1911 (AS AMENDED).

Shire of Roebourne.

WHEREAS under the provisions of the Health Act 1911 as amended a local authority WHEREAS under the provisions of the Health Act 1911 as amended a local authority may make or adopt by-laws and may alter, amend or repeal any by-laws so made or adopted. Now, therefore, the Shire of Roebourne, being a local authority within the meaning of that Act and having adopted the Model By-Laws described as Series "A" as reprinted pursuant to the Reprinting of Regulations Act 1954 and published in the *Government Gazette* on 17 July 1963 Doth hereby resolve that the said adopted by-laws shall be amended so far as Part 1 thereof is concerned by inserting immediately following by-laws 19---immediately following by-law 19:-

Disposal of Trade Refuse from Building Sites.

- "19A (1) The term "Occupier" when used in this by-law means a person having the charge management or control of a Building Site and where two or more persons share or jointly have the charge management or control of a Building Site then there are not such of them. a Building Site then those persons and each of them.
 - "Building Site" means premises on which the construction, structural altera-tion or demolition of a building or erection is being undertaken.
 - (3) The Occupier of a Building Site shall:-
 - (a) At all times ensure the provision of containers or enclosures, approved by the local authority for the deposit of trade and other refuse whether of light or heavy bulk, on the Building Site.

- (b) Maintain the Building Site free from trade and other refuse at all times during the period it shall be a Building Site by ensuring the use of such containers and enclosures.
- Take such steps as are necessary to prevent loose materials present on the Building Site being blown or carried onto properties adjoining (c) the Building Site.
- (d) On completion of construction structural alteration or demolition of the building or erection on the premises that were constituted a Build-ing Site hereunder to clear the same of all trade and other refuse to the satisfaction of the local authority and ensure the disposal of such refuse in accordance with the requirements of the local authority.

Passed at a meeting of the Council of the Shire of Roebourne held on the 23rd day of September, 1981.

[L.S.]

R. M. CRANE, President.

F. J. GOW, Shire Clerk.

Approved by His Excellency the Governor in Executive Council this 25th day of November, 1981. R. D. DAVIES,

Clerk of the Council.

P.H.D. 753/64; Ex. Co. 3659.

MEDICAL ACT 1894-1981.

MEDICAL BOARD AMENDMENT RULES (No. 2) 1981.

MADE by the Medical Board under section 6.

Citation. 1. These rules may be cited as the Medical Board Amendment Rules (No. 2) 1981.

Commencement.

2. These rules shall take effect on and from 1 January 1982.

3. Regulation 9A of the Medical Board Rules*, as amended, is amended by deleting "\$15.00" and substituting the following----" \$20.00 ".

H. T. DEVITT, Registrar.

Approved by His Excellency the Governor in Executive Council. R. D. DAVIES, Clerk of the Council.

* Reprinted in Government Gazette 5 December 1961 at pp. 3547-57.

P.H.D. 1548/62; Ex. Co. 3658.

PHYSIOTHERAPISTS ACT 1950-1981.

PHYSIOTHERAPISTS REGISTRATION BOARD AMENDMENT RULES 1981.

MADE by the Physiotherapists Registration Board.

Citation. 1. These Rules may be cited as the Physiotherapists Registration Board Amendment Rules 1981.

Rule 24 amended.

Rule 24 of the Rules made by the Physiotherapists Registration Board*, as amended, is amended-

- (a) in paragraph (a) by deleting "12.00" and substituting the following-
 - " 17.00 "
- (b) in paragraph (b) by deleting "10.00" and substituting the following-
 - " 15.00 " : and
- (c) by deleting "1970" and substituting the following— 1982

H. T. DEVITT, Registrar.

Approved by His Excellency the Governor in Executive Council. By His Excellency's Command,

> R. D. DAVIES, Clerk of the Council.

Reg. 9A amended.

POLICE ACT 1892-1902.

THE following unclaimed stolen and found property will be sold by public auction at the Property Tracing Section, Police Complex, Clarkson Road, Maylands, on Tuesday, 15 December 1981, at 9.00 a.m.

Conditions of Sale:

- The highest bidder shall be the purchaser. 1.
- The Vendor shall have the right to bid by the Auctioneer or the Vendor's Agent for any lot 2. offered.
- The Auctioneer may, without giving any reason, therefor, refuse to accept the bid of any person or persons and may decline the offer for any lot 3. or withdraw any lot or lots from the sale.
- Should any dispute arise as to any bid, the relevant 4. lot or lots may at the option of the Auctioneer be put up again and resold.
- No allowance or refunds will be made nor will 5. any buyer be permitted to reject any lot on the ground that it is not correctly described in the Catalogue; the said lots are to be taken with all faults (if any) and will be at the Buyer's risk on the fall of the hammer.
- 6. All goods which have been paid for in full must be removed by the purchaser at the purchaser's expense by the close of the sale.
- 7. Time shall be the essence of the sale of any lot.
- Whilst every care has been taken in the compila-8. tion of this Catalogue the Auctioneers and/or Vendors accept NO RESPONSIBILITY for any misdescription and make no warranty whatsoever. Measurements and quantities shown are approxi-mate and intended only as a guide to prospective purchasers.
- Payment strictly on fall of hammer. 9

STOLEN PROPERTY. Particulars

Number

79/904-2 x Honda petrol portable motors.

- 80/689-Mercury 9.8 outboard motor.
- 80/896—Sony radio, clothing, white metal Tissot wrist watch, white metal Coronet wrist watch, 3 x CB microphones, CB meter, CB filter, CB antenna matcher, motor vehicle rear window louvre, steering wheel, 3 x items tools, Pioneer cassette player, 2 calculators, file, Pioneer cassette player.
- 80/900-2 x motor vehicle rear window louvres.
- 80/901-Tool box, Expo radio, extension lead, Fujica camera model ST605N in case-lens fitted, large assortment of mechanics tools, Sturdee socket set, Sanyo cassette-radio player, 2 sheepskin seat covers.
- 80/902-Jarvis Walker fishing rod 3 metres, reel.
- 80/903-6 Fluorescent light units and 6 tubes.
- 80/904-Yamaha cassette deck, Yamaha amplifier.
- 80/905—Wallet.
- 80/908-12 x bottles assorted wine.
- 80/909-8 x 3 ft. garden stakes, cigarette lighter, piece material, shirt, scissors, hair brush, pen, street directory, 12 x cassette tapes.
- 80/913-Seiko digital wrist watch.
- 80/916-White metal Citizen digital wrist watch and band.
- 80/916A-1 x screwdriver.
- 80/917-Jump-suit, 2 cassette tapes, fire extinguisher.
- 80/918—Stainless steel pulley with $2\frac{1}{2}$ ft. x $\frac{1}{2}$ in. rope, knife and sheath, babies rug, cash box Toyota jack
- 80/920–2 x pairs cuff links, 1 x cuff link, yellow metal pendant and chain, 2 x pairs yellow metal ear-rings, 3 x odd ear-rings, watch band, watch band parts, 3 x white metal pendants, bracelet, pendant, 2 x white metal chains, watch cover, neckloca close 4 r chains, watch cover, necklace clasp, 4 x white metal rings, jewellery box.
- 80/921-12 x stubbies beer.
- 80/922-1 x Echo chamber, jemmy bar, bag, dish, packet tobacco, matches.

Number

- 80/924-Philips radio/cassette player.
- 80/924—Philips radio/cassette playel.
 80/925—18 x Guiness knowledge cards, 18 x bottles of assorted liquor—spirits, sundry car parts and accessories, 3 m tape measure, external car mirror, pair gloves, spanner, fan belt, 1 x sheet, 2 x seat belts, assorted used clothing, blackboard sign, 2 x water colour paint sets, clothing, 2 x bags.
 80/027 Wire stringers act wheel pute cloth sign

Particulars

- 80/927-Wire strippers, set wheel nuts, cloth sign.
- 80/928-Seiko gent's wrist watch, Emica gent's wrist watch, copper bangle, white metal medallion.
- 80/932-Stethoscope, blood presure testing meter, 2 x bottles shampoo.
- 80/933-Purse, sewing kit, knife, 2 x torches, 1 x 5 litres can, petrol cap.
- 80/935-3 x books, plastic bucket, piece garden hose.
- 80/937-2 x knives, 2 x cassette tapes, magnet, 4 x bottles glitter, shoe ornament, ladies top, badge, hair clip, medallion, toy, 2 x pencil holders, bottle cosmetic, purse, bracelet.
- 80/938-28 x foreign coins, 12 x foreign notes, 20 x assorted stamps, 1 x pendant, cash box.
- 80/940-2 x knives, cosmetics, hair brush, electric hair rollers, Braun hair dryer, packet needles, packet cotton buds, clothing, 3 x pairs shoes, 1 x pair thongs.
- 80/941-Ferris car cassette player-damaged.
- 80/942-Motor vehicle rear window louvre.
- 80/944-National radio/cassette player, 2 ties.
- 80/946-Motor cycle helmet.
- 80/948-2 x blankets, assorted clothing.
- 80/949-Bosch electric drill, extension cord, assorted tools including screwdrivers, socket, wrench, extension bars—all water damaged.
- x ring spanners, Pioneer car cassette player, blanket, Toyota wheel brace. 80/950-9
- 80/956-Phillips cassette player.
- 80/960-Vinyl case and 11 items of tools.
- 80/963-2 x Phillips car speakers, 44 assorted cassette tapes.
- 80/964-White metal gents Edox wrist watch.
- 80/966-Quantity of fishing reel repair items.
- 80/971-1 sheep skin seat cover, 4 packets of matches.
- 80/974—10 packets lead sinkers, set of hand brake calipers, 10 items tools, pair karate gloves, helmet, chest protector, karate top, karate smock.
- 80/980-White metal Seiko gents wrist watch, torch.
- 80/982-Yellow metal chain, 3 rings, 4 video films.
- 80/983-5 cassettes, spectacle case, pressure pack oil, tyre lever, bottle opener, hair brush, Stanley trimmer, 7 spark plugs, wire and 2 clips, packet of fuses, set of feeler gauges, quilt.
- 80/984-2 x Oroton purses, cosmetics.
- 80/986-43 x battens dressed timber.
- 80/987-7 cassette tapes, 1 nitrous oxide gauge.
- 80/988—White metal ladies wrist watch, yellow metal ladies wrist watch, both poor condition.
- 80/991-Vinyl coat.
- 80/999-Kodak pocket camera, fiash extension, vinyl bag, knife sheath, dart scabbard and 3 darts, set of 3 dice, white metal ladies wrist watch.
- 80/1000-Champion tractor sprinkler.
- 80/1001-2 x shock absorbers, 2 x 13 in. Holden rims and radial tyres.
- 80/1002-Cassette tape.
- 80/1004-Vinyl bag, 2 pairs ear rings, cosmetics, comb.
- 80/1006-4 x hubcaps, 2 x screwdrivers, 4 x white metal chains, 6 x yellow metal chains, steel mesh container, 3 x stubbies beer, 1 x pair shoes, 1 x pair boots, keys, Phillips radio cassette player, 1 x cassette tape, jack handle, 2 x rims fitted with tyres 750 x 14 disc.

Number

80/1007-1 x chisel.

80/1008—Sunglasses, Relide ladies wrist watch, 2 x white metal bracelets, 2 foreign coins, Sanyo radio, magnum rim and tyre, Pioneer radio cassette player, air cleaner, Sanyo mini cassette recorder, 3 mini cassette tapes, National portable colour television, tool box, wire brush, wheel brace, funnel, mensal pump, 4 fluorescent tubes, 6 fluorescent fixtures, warning lantern.

Particulars

- 80/1011-Large quantity of ladies tops and blouses, men's shirts, bathers, ladies and men's under clothes, jumpers, bag, wallets, belts, trousers, jackets, jeans, hats—caps, lingerie, boys' shirts, windcheaters, tracksuits, tee shirts, dresses, skirts, slacks, children's clothing, skirt, shorts.
- 80/1012-9 items of tools, damaged car speaker, floor gear lever, tool box containing tools.
- 80/1014-2 hubcaps.
- 80/1016-Jerry can, drum and hose, car jack, 7 sheepskins, lambswool steering wheel cover.
- 81/2-2 packets cigarettes.
- 81/3-White metal Seiko wrist watch, cassette tape.
- 81/5—6 speakers, K-Mart lantern-torch, K-Mart cas-sette recorder, Clarion cassette recorder, underwater leg holster, 4 cassette cases, 98 cassette tapes, first aid kit, pouch and 6 tools, couping saw, 4 pressure packs of paint, yellow metal Seiko wrist watch, yel-low metal Doclar wrist watch low metal Dorley wrist watch.
- 81/8-Sanyo CB radio.
- 81/9—2 wooden jarrah frames 7 ft. $10\frac{1}{2}$ in. x 3 ft. 11 in. and 7 ft. $1\frac{1}{4}$ x 2 ft. $10\frac{1}{2}$ in.
- 81/10-Yellow metal digital ladies wrist watch, luggage bag, spring, matches, packet shavers, lighters, 87 packets cigarettes, 10 torch bat-teries, spotlight, hacksaw, knife in pouch, wheel brace, tyre lever, spear gun and spear, torch, socks, tee shirt, coathanger, 2 bat-teries, 3 cassette tapes.
- 81/11—Hacksaw, 20 litre container of oil, screwdriver set, small spanner set, set sockets, set open end spanners, crescent spanner, 3 chisels, Alan key set.
- 81/12-49 packets of chewing gum.
- 81/13-2 spot lamps, 4 speakers, 1 torch.
- 81/15-Pair boots, pocket knife.
- 81/16—Clothing, pair boots, 2 coathangers, jerry can, cigarette lighter, Pioneer cassette recorder.
- 81/18—Cash box, haversack, hacksaw, hammer, flag, books, life jacket, water container, pair of shoes, National cassette player, sail bag and sail, 6 Airflow exhaust fans, 7 exhaust fan covers, 2 globes, saw.
- 81/19-General Electric kettle.
- 81/20-3 flares, torch, pliers, spanner.
- 81/21-11 cassette tapes, cardigan.
- 81/22-Yellow metal pendant.
- 81/23-Money box, glove.
- 81/24-Purse, knife, Haco binoculars.
- 81/24—ruise, knile, raco omoculars.
 81/25—2 yellow metal rings, 1 yellow metal ring with 7 white stones, 1 yellow metal cameo ring, 1 yellow metal ring with 1 white stone, 1 white metal ring with green stone, 1 white metal ring, Felicia ladies wrist watch, yellow metal hair clip, white metal chain and ingot, yellow metal pendant, yellow metal bracelet, 3 pairs yellow metal ear rings. white metal medallion, yellow metal swan pendant, 117 foreign coins, 102 coins, 1 foreign note.
- 81/26-Tool box containing assortment of tools.
- 81/27-Pen, copper metal plate, drink canister.
- 81/30-3 x 45 rpm records.
- 81/32—Air cool seat cushion.

Number

Particulars

81/33-14 shirts, 7 pairs shorts, 2 trousers, 6 dresses, 1 nightie, Agfa camera, cosmetics, Auto-star camera, Agfamatic camera, Kodak camera, ornament, 8 pairs shoes, 22 pairs sunglasses, pocket instamatic 200 camera, sundry items, suitcase, films.

81/34—Blanket.

- 81/35—White metal ring with green stone, 2 yellow metal lockets, yellow metal ring with 9 blue stones, white metal ring, white metal bracelet, 5 white metal charms, white metal ring with white stone.
- 81/39-2 x white metal brooches, 2 ear rings with 2 white stones, yellow metal button.
- 81/40-4 bottles Coca Cola, 8 bottles whiskey.
- 81/41—Holden jack and handle, 12 volt lantern bat-tery, fan belt, rim and tyre 695 x 13, 4 okey straps, Hanimex 8 mm movie camera in case, Certix box camera, 2 clocks, pocket watch—damaged, cigarette case, ornamental kerosene light, hair clippers, 3 spoons, 2 knijes 2 compare container, 3 knives, 2 openers, container.
- 81/43—Fishing rod, vehicle rear window louvre, Astor radio, sunglasses, 21 cassette tapes, 2 Pioneer speakers.
- 81/46-Plant pot, spear gun and spear, 2 x 10 litre tins of paint.
- 81/50—Yellow metal pocket watch, white metal Benox wrist watch, white metal brooch with stones, 2 white metal dress rings, yellow metal gent's ring.
- 81/51-2 kerosene lights, white metal ring, white metal Citizen watch, yellow metal bracelet.
- 81/52-Coat, 3 watches, 3 pens, 8 calculators, cassette at, 3 watches, 3 pens, 8 calculators, cassette recorder, spectacles, ear phones, 6 bracelets, 7 white metal chains, 2 rings, 2 brooches, 3 pendants, yellow metal bracelet, 2 pearl pendants, yellow metal necklace, 3 foreign coins, opener, roll tape, 3 magazines, scis-sors, 2 bodkins, 3 letter openers, 2 tweezers, 1 Ronson gas refill, marking pen, keys, 2 sets marking pens, guitar case, 3 wallets, comb, pen knife, packet ink cartridges.
- 81/53-Auritone car radio, quantity bubble gum.
- 81/55-Toshiba radio cassette player, bag and sundry clothing, 2 rings, white metal chain, opener, 2 white metal bracelets, white metal bangle, jeans, tee shirt, Seiko gent's wrist watch, yellow metal ring.
- 81/60—38 x 1.5 litre bottles Bodega wine, 2 x cartons canned beer, 85 stubbies beer, 1 x bottle Shiraz wine, 1 x bottle Vodka, 34 x bottle Shiraz wine, 1 x bottle Vodka, 34 x bottles wine, 215 stubbies beer, 19 bottles beer, 3 stubbies beer, 3 cans beer, 2 bottles cider, 1 bottle spumante, 3 flagons moselle.
 81/66—Cloves langth garden base and fittings tool
- 81/66—Gloves, length garden hose and fittings, tool box and quantity tools.
- 81/68—Yellow metal Advance digital wrist watch, Dolphin torch, 4 cassette tapes.
- 81/70-Cordingly surf board.
- 81/73-Cassette case, 11 cassette tapes and 1 holder.
- 81/75-6 cassette tapes, 1 pair gloves.
- 81/76-2 pens.
- 81/78—Fire extinguisher.
- 81/79-Sunbeam hairdryer, writing pad, Asahi Pentax camera.
- 81/82-5 rolls electrical wiring, (PART) 2 packs electrical straps, 5 lengths conduit, 8 conduit elbows.
- 81/84-Torch.
- 81/89-National radio-cassette player.
- 81/90-Tool box and 16 items of tools, Pioneer speaker.
- 81/94—Pioneer cassette player.
- 81/96-4 fishing reels, 3 speakers, torch, knife sheath, roll of twine, propeller, compass, petrol spout, bicycle pump.
- 81/97-2 oxy gauges, hoses, cutting and hand piece,
- 81/99-4 garden gnomes.

Number

Number

Particulars

- 81/100—Case, 3 rims, 1 tyre and rim, 2 helmets, jerry can, back pack, bag and tools, HMV 8 track car player, 6 sets oxy hoses, gauges, track car player, 6 sets oxy hoses, gauges, cutting pieces and hand pieces, bag crow bars and tools, 2 Sanyo cassette recorders, 3 cassette tapes, 2 damaged calculators, camera case and strap, Agfa camera, National recorder, Hewlett-Packard cal-culator and case, Minolta 35 lens guard, yellow metal ring, yellow metal bracelet, 2 yellow metal necklaces, yellow metal droplet with white stones, white metal Eei wrist watch, cameo stone, 11 coins, white metal brooch, 2 yellow metal necklace, 11 white metal bangles, white metal chain and droplet, necklace, 2 part rolls two cent stamps, liquor measure, calculator cover.
- 81/103-Pioneer graphic equaliser.
- 81/105-General Electric CB radio and microphone, Alpine cassette player, cash box.
- 81/106-Clarion cassette player.
- 81/107-Sound Barrier radio-cassette player.
- 81/108—Jerry can.
- 81/109—Suzuki motor cycle frame, chain, seat, fuel tank, incomplete engine, cash box.
- 81/112-Yellow metal Seiko wrist watch, yellow metal Electric wrist watch, Citizen digital clock, calculator, yellow metal gent's wrist watch, gloves, Ronson lighter, yellow metal ring, yellow metal necklace, yellow metal brace-let, white metal necklace and pendant.
- 81/116-Oxy gauges and equipment, bolt cutters, 2 car speakers.
- 81/118-2 pocket two way radios.
- 81/119-7 items of tools, plastic bucket.
- 81/120-Garden gnome, Halex whistle, 3 key rings, pen.
- 81/121-13 bottles of wine, bag and tools, 2 baseball bats, knife, 4 items of tools.
- 81/122-47 Stubbies beer, 10 cans beer, 4 bottles wine, 2 bottles beer.
- 81/123-Sheath knife, pocket knife.
- 81/124-Savage aluminium 14 ft. runabout boats.
- 81/125-Ladies Seiko wrist watch, clothing, bag. Olympic camera, ear stud with white stone.
- 81/126-4 items of tools.
- 81/130-White metal gent's Felicia wrist watch, 1 x bangle, white metal chain with opal pendant.
- 81/131-39 cartons cigarettes.
- 81/132A-14 items of tools.
- 81/133-2 toy guns, 2 wellington boots.
- 81/134-2 rims and tyres.
- 81/137-5 screwdrivers, sunglasses, Richoh camera.
- 81/140-Wallet, Polaroid camera.
- 81/141-Car radio-make not known.
- 81/143-Cash box.
- 81/144—12 stubbies beer, 15 cans beer, flagon moselle, 2 bottles cider, 2 bottles brandavino.
 81/145—Vehicle rear window louvre, clothing, plastic pump, 4 litres oil, Air Chief radio, Airflow radio-cassette player, National radio, 2 pens, pocket knife, lighter, 2 screwdrivers.
- 81/147-2 dresses, 1 x two piece outfit.
- 81/148-19 car badges or emblems.
- 81/151-2 Bridgestone steel tyres BR60 x 13, Black and Decker whipper snipper, bicycle forks, Dymo tape printer, hammer.
- 81/154—Cassette tape, Galaxy car cassette player, 8 track cassette player, 2 car speakers, car aerial, CB aerial, driving light, petrol cap, 3 items of tools, 2 lambswool seat covers.
- 81/155-White metal bracelet, white metal locket and chain, yellow metal ring with white stone, yellow metal ring with 7 stones, white metal ring, white metal chain, Felicia ladies wrist watch, extension cord and reel, saw.
- 81/157-Mercedes Benz hubcap.
- 81/158-Pioneer equalizer, Pioneer cassette player.

Particulars

- 81/160-Tool box and tools, and fishing gear, cash register-incomplete.
- 81/162-Etron calculator, 44 piece Wiltshire cutlery set.
- 81/163-Knife, 3 sheaths, belt.
- 81/164-Sunbeam iron, Hotpoint kettle, Hecla heater, Aston heater, Speedie heater, electric jug, Pentax lens, Rambler mini dictating machine, Rambler adapter, Canon calculator.
- 81/167—Seiko watch, Chronograph watch, 5 speakers, 22 cassette tapes and 6 holders, National shaver, horn cover, Pioneer car cassette player, Weston amplifier, Clarion car cas-sette player, toolbox and tools, car radio, box of vehicle badges, Seiko watch, yellow metal chain, 6 white metal bangles, yellow metal ring, Citizen watch, Tine Centre watch, white metal ring, 2 white metal chains, sunglasses, Citizen gent's watch, Real-time ladies watch, cassette tape, yellow metal chain with black stone, cassette case.
- 81/168—Baseball bat, knife, 3 bottles of wine, dressing gown, 21 bottles of beer, 4 cans of beer.
- 80/609-Kwasaki motor cycle-stripped.
- 81/301-Mini trail bike-make not known.
- 81/336-Yamaha motor cycle-poor condition.
- 81/346-Honda mini trail bike.
- 81/351-Yamaha mini trail bike.
- 81/421-Cement mixer Norton Villiers.
- 81/514-Kawasaki 500-engine partly dismantled.
- 81/625—Motor cycle frame and wheels—no engine, wide tyres.
- 81/286-1 bicycle.
- 81/294-1 bicycle.
- 81/300-1 bicycle.
- 81/323-2 bicycles.
- 81/326-3 bicycles.
- 81/328-3 bicycles.
- 81/334-3 bicycles.
- 81/338-1 bicycle.
- 81/340-1 bicycle.
- 81/345-1 bicycle.
- 81/362-1 bicycle.
- 81/375-3 bicycles.
- 81/387-2 bicycles.
- 81/391-1 bicycle, bicycle parts, 1 jerry can.
- 81/393—1 bicycle.
- 81/396-2 bicycles.
- 81/399-1 bicycle.
- 81/406-2 bicycle frames.
- 81/409-1 bicycle.
- 81/411-1 bicycle.
- 81/418-3 bicycles.
- 81/423-1 bicycle.
- 81/434—1 bicycle.
- 81/440—8 bicycles, bicycle parts, Bosch drill, Skil angle grinder, welding mask, gloves, gas bottle, 2 packets globes, gas ring, tool box, bolt cutters.
- 81/447-2 bicycles.
- 81/451-2 bicycles. 81/452-2 bicycles.
- 81/458-1 bicycle.
- 81/461-1 bicycle.
- 81/470-3 bicycles.
- 81/477—1 bicycle. 81/481—3 bicycles.
- 81/483-1 bicycle.
- 81/494-4 bicycles, bicycle parts.
- 81/506-2 bicycles.
- 81/531-2 bicycles.
- 81/548-1 bicycle.
- 81/549-5 bicycles, bicycle parts.
- 81/552-1 bicycle.
- 81/553-1 bicycle.

Number		Particulars
81/561-1	bicycle.	
81/563-2	bicycles.	
81/5837	bicycles.	
81/609-2	bicycles.	
81/615-2	bicycles.	
81/6191	bicycle.	
81/624-2	bicycles.	
81/631-2	bicycles.	
81/637-2	bicycles.	
81/643-1	bicycle.	
81/659-2	bicycles.	
81/673-2	bicycles.	
81/675—1	bicycle.	
81/6854	bicycles.	
81/697—2	bicycles.	
81/716-1	bicycle fram	ne.
81/733—1	bicycle.	

81/813-6 bicycles, 1 bicycle frame.

FOUND PROPERTY. Particulars

Number

78/283-1 x carpet sweeper.

78/356-1 x CIG gauge.

- 80/373-18 x purses and wallets, white metal Omego wrist watch, white metal Aovi wrist watch, white metal Seiko wrist watch, yellow metal white metal Seiko wrist watch, yellow metal Polek wrist watch, Cameo brooch, white metal bracelet, white metal Luna wrist watch, 2 x handbags, cosmetics, 2 x yellow metal rings, sundry items, key-holder, purse, 17 x key cases, spectacles, purse, white metal bangle, sunglasses, jeans, windcheater, pair of shoes, sunglasses in case, Yamaha guitar, plastic bag, cosmetic and sundry items, cardigan, umbrella.
- 81/39-Yellow metal bracelet, yellow metal gent's wrist watch, 4 x purses, 1 x foreign coin.
- 81/40-23 litre OMC outboard petrol tank.
- 81/41-Spectacles.
- 81/43—Bag, wallet, shoes, clothing, toiletries, Sun-beam beater mix, pen, sunglasses, handbag, wallet, brush and comb, Kodak Electra camera, film, surf-board.
- 81/46-Purse, pen.
- 81/48-White metal Seiko wrist watch-damaged.
- 81/49—Cardigan.
- 81/50—Canvas bag, 2 x cartons cigarettes, pair trousers, towel, handkerchief, shaving gear.
- 81/51-White metal brooch, bag, clothing, effects.
- 81/52—Sports bag, pruning shears, 3 x stubbies beer, bottle shampoo, bottle hair conditioner, pen knife, pattern, 2 x pairs pants, packet cigarettes, roll wall paper, umbrella. 81/53—Yellow metal Timex wrist watch.
- 81/54-Fishing net, poor condition.
- 81/55-Carry bag, sundry clothing, letter box.
- 81/56-Golf club No. 1 wood, white metal braclet.
- 81/57-Philips 10 in. black and white televisiondamaged.
- 81/58-9 x wrist watches—various brands—Timex, Titus, Oris, Sonara.
- 81/59-3 x lunch boxes, track-suit jacket.
- 81/60-Wallet, purse, hammer.
- 81/61—Sundry items ex Myer including 3 x watches, clothing, brooch, 2 x pens, pendant.
- 81/65-Sleeping bag, pillow, rug, thongs, pair shoes.
- 81/68—Folder, skirt, white metal ring, cross and rosary beads, white metal Felicia wrist watch, cas-sette case and 18 x cassette tapes, white metal bracelet.
- 81/69-Clothing, 3 x handbags, 4 x pairs shoes, 3 x ornaments.
- 81/70-Yellow metal ladies ring.
- 81/71-Purse, pen, wallet.
- 81/72-Wallet

Number

- Particulars 81/73-Yellow metal bracelet.
- 81/75-Child's booster cushion.
- 81/76-Helmet, Hicti-Te 17 in. impact drill, extension cord, key-rings, shoulder bag, cosmetics, purse, key-holder, wallet, shoulder bag, dress, note book, spectacles, umbrella, National walkie talkie, cardigan, wallet, shoes, 2 x purses, 2 x mirrors, sundry items, pen, wetsuit, Hanimex 35 mm camera in case, windcheater, speaker box, bottle liquor.
- 81/77-White metal Seiko wrist watch, 2 x rosary beads, white metal cross, vacuum flask.
- 81/78—Wallet.
- 81/79-White metal chain.
- 81/80—Sleeping bag, tennis racquet, pair thongs, bag, toiletries, sunglasses, National radio, 3 x wallets, vinyl two man tent, back pack, clothing, ash-tray, sundry items, bag and sundry items, fob watch, dress, overnight bag, 4 x bottles beer.
- 81/81—Vinyl bag, torch, pair gloves, bolt cutters, 8 x items tools.
- 81/82-White metal Datum Datex wrist watch, clothing.
- 81/84-Handbag, yellow metal Coronet wrist watch, brush, perfume, bottle opener.
- 81/85—White metal Seiko wrist watch, Hanimex flash attachment, yellow metal Electronic wrist watch—damaged, Hanimex 150 camera and film.
- 81/86-Purse, damaged radio receiver.
- 81/87-Hanimex pocket camera, motor cycle helmet, 4 x bottles beer.
- 81/89—Calculator, 2 x sunglasses, medallion, purse, yellow metal chain, clothing.

81/91-3 x cassette tapes, pen.

- 81/92—Yellow metal ring with centre red stone and 2 x white stones on each side.
- 81/93-4 x bags cement, 4 x items toys.
- 81/94-Sanyo cassette player
- 81/95-General Electric digital watch, key-case, 2 x medallions, pocket knife, wallet.
- 81/96-Jumper.
- 81/98--Sunglasses, key-case.
- 81/99-Sundry tool items, witches hat.
- 81/100-White metal Electronic wrist watch, jacket, thongs.
- 81/101-Cane basket containing 2 thermoses.
- 81/102-Yellow metal ladies wrist watch, white metal chain, white metal Guda ladies wrist watch.
- 81/103-Spectacles in case, pen.
- 81/104—White metal Seiko wrist watch, purse, pen, Australian 1944 penny, 2 x boat oars, 1 x 10 litre marine fuel can, drum containing fuel, bar type roof rack, aluminium side gate for utility
- 81/105-Purse, white metal chain, white metal bracelet.
- 81/106-White metal Win gas lighter.
- 81/107-School green uniform, bra.
- 81/108—Key-case. 81/109—National radio.
- 81/110—Sundry items ex University including purses, wallets, clothing, pencil cases, pens, spec-tacles, sunglasses, cassette player, calcula-tors, 5 x watches, jewellery.
- 81/111-Sunglasses.
- 81/113—Purse, nail clippers, yellow metal Felicia wrist watch, white metal ladies watch, yellow metal medallion, yellow metal Citizen wrist watch.
- 81/116-Avery scales.
- 81/118-Luggage case and clothing.
- 81/119-Yellow metal cigarette lighter.
- 81/121—Riding helmet.
- 81/122-Kessel digital wrist watch.

Number

Number

Particulars

- 81/123-Philips car radio, Smiths white metal pocket watch, pen, briefcase, spectacles and case, child's watch, badge, book, key tag, pair gloves.
- 81/124—Purse, white metal ladies Dorley wrist watch.
- 81/125-Thorn Atlas television-damaged, child's pusher.
- 81/126-Yellow metal pendant and chain, 3 x pairs trousers, 2 x shirts, yellow metal bracelet, purse, 2 x cans putty, 20 litre can and oil, pencil holder, rosary beads, mirror, key-ring.
- 81/128-Clothing.
- 81/129-Wallet, sunglasses, toy, car, purse.
- 81/130-Purse.
- 81/131-Wallet.
- 81/133-Pen, rim and tyre 520 x 10.
- 81/135-2 x purses, Timex wrist watch, Kodak pocket camera, Hanimex pocket camera, bicycle lock.
- 81/136-Damaged pewter mug.
- 81/137—Halina camera, 2 x purses, hat, white metal bracelet, 2 x hearing aids, yellow metal ring, yellow metal medallion, jacket, shoes, yacht sail, pen.
- 81/203A-Yamaha Enduro 400 motor cycle.

POLICE ACT 1892-1902.

THE following unclaimed stolen and found property will be sold by public auction at the Kalgoorlie Police Station, Brookman Street, Kalgoorlie, on Saturday, 12 December 1981, commencing at 10.00 a.m. Conditions of Sale.

- The highest bidder shall be the purchaser. 1.
- The Vendor shall have the right to bid by the Auctioneer or the Vendor's Agent for any lot 2. offered.
- The Auctioneer may, without giving any reason therefore, refuse to accept the bid of any person 3. or persons and may decline the offer for any lot or withdraw any lot or lots from the sale.
- Should any dispute arise as to any bid, the relevant 4. lot or lots may at the option of the Auctioneer be put up again and resold.
- No allowance or refunds will be made nor will 5. any buyer be permitted to reject any lot on the ground that it is not correctly described in the Catalogue; the said lots are to be taken with all faults (if any) and will be at the Buyer's risk on the fall of the hammer.
- All goods which have been paid for in full must be 6. removed by the purchaser at the purchaser's expense by the close of the sale.
- 7. Time shall be the essence of the sale of any lot.
- Whilst every care has been taken in the compila-tion of this Catalogue the Auctioneers and/or Vendors accept NO RESPONSIBILITY for any misdescription and make no warranty whatsoever. Measurements and quantities shown are approximate and intended only as a guide to prospective purchasers.
- Payment strictly on fall of hammer. 9.

FOUND PROPERTY. Particulars

Number

- 104/79-1 x wooden box containing assorted tools, 1 x car air conditioner.
- 134/79-2 x bicycle pumps.
- 8/80-1 x ladies w/m watch and band.
- 9/80-1 dozen tins "Jug a Sauce".
- 12/80-1 x ladies "Timex" watch with red band.
- 18/80-1 x baseball bat.
- 32/80—1 x y/m ring with 3 stones, 1 x w/m gents "Genious" watch, 1 x y/m necklace, 1 x brown leather wallet.

Particulars

- 33/80—1 x "Princess" pocket watch, 1 x "Henry" make watch, 1 x chain, 1 x y/m cross, 2 x pairs cufflinks, 1 x tie pin, 1 x pocket knife and sheath, 1 x green suitcase containing clothes, 1 x brown suitcase containing clothes.
- 34/80-1 x brown cardboard box containing silvan pumps and sprayers.
- 36/80-1 x brown suitcase containing sundry items.
- 40/80-1 x w/m ladies "Felicia" watch.
- 44/80-1 x y/m ring.
- 54/80-1 x black handbag containing beaded purse, musical toy.
- 55/80—Oxy acetylene bottles, hoses, connections.
- 66/80-1 x replica revolver and holster, 1 x rear car louvre, 1 x grey suitcase containing clothing, 1 x brown box containing 1 x w/m earring, 1 x y/m necklace and 1 x y/m ring with opal stones.
- 71/80-9 x cassette tapes, 1 x brown vinyl bag containing papers and clothing.
- 88/80-1 x y/m ladies "Liga" watch.
- 91/80-1 x 50cc Honda mini bike.
- 104/80—1 x wallet.
- 107/80-1 x green bag containing clothing.
- 108/80-1 x tyre and rim.
- 113/80-1 x blue bag containing tools.
- 119/80-1 x pocket camera.
- 11/81-1 x brown leather wallet.
- 20/81-1 x green carry bag containing sundry items.
- 21/81-1 x y/m medallion.
- 22/81-1 x brown suitcase containing clothes.
- 24/81-1 x green knapsack containing clothes.

STOLEN PROPERTY.

- 95/79-1 x green "Indi" bicycle.
- 7/80-2 x mufflers.
- 11/80-1 x kitchen knife.
- 14/80-1 x Hanimex LC778 calculator.
- 16/80-1 x radio ear plug.
- 19/80-1 x Lambretta motor scooter.
- 21/80-1 x 6 in. spotlight.
- 26/80-1 x childs "Swan" bicycle.
- 27/80-1 x blue "Aussie" bicycle.
- 28/80-2 x bicycle wheels.
- 39/80-1 x brown kangaroo skin coat.
- 41/80-1 x ladies black and white bicycle.
- 43/80-17 x Emu Export stubbies, 1 x pkt. Escort cigarettes, 1 x pkt. Camel cigarettes.
- 44/80-Assorted jewellery.
- 45/80-1 x bag containing cigarettes.
- 47/80-1 x w/m chain with lighter, 1 x w/m chain with green stones.
- 50/80-8 x bottles Pieroth red/white wines.
- 53/80-1 x "Malvern Star" girls blue bicycle.
- 53/80-1 x "Malvern Star" girls blue bicycle.
 54/80-1 x blue "Malvern Star" bicycle, 1 x orange tool box and tools, 1 x grey tool box and tools, 1 x pencil sharpener, 2 x bottles wine, 1 x wall plaques, 4 x knitting needles, 8 x knitting patterns, 3 x boxes of tissues, 1 x "Seiko" watch, no band, 1 x "National" radio, serial No. 55262, 1 x brown writing case, 4 x road maps, 1 x empty roman box, 1 x gold ornament.
 64/80 1 x greap Dregeter bicycle
- 64/80-1 x green Dragster bicycle.
- 67/80-1 x yellow bicycle pump.
- 70/80-1 x 12 volt battery, 1 x steel cantilever jack, 2 x sheepskin seat covers.
- 71/80-1 x "Bobo" blue bicycle.
- 72/80-1 x silver bicycle.
- 73/80-7 x cassettes.
- 78/80-3 x steel roof trusses, 10 ft.
- 81/80-1 x grey bicycle.
- 87/80-1 x red and silver bicycle.

Number	Particulars
88/80-1 x boys blue 91/80-1 x Hornet ha 95/80-1 x "Indi" 500 99/80-1 x motor cycl pipe.	
101/80—1 x brown ge 102/80—1 x pair "Cre 108/80—4 x pairs sung 111/80—1 x tricycle, b 118/80—1 x green Dra	scent" binoculars. lasses, 1 x cassette tape. lue and white. uster bicycle.
119/80-1 x red "Oly 125/80-1 x blue bicy 126/80-1 x purple Dr	mpic" bicycle. cle.
120/80—1 x purple D1 127/80—1 x boys blue 120/80—1 x red "Olyn	racing bicycle. npic" bicycle.
1/81—1 x silver glome 4/81—1 x mens black 5/81—1 x Dragster bio	sh bag.
7/81—1 x GE transis	stor radio.
12/81—1 x "National" 13/81—1 x "National" 14/81—1 x "Sanyo" r	eceiver and turntable.
17/81—1 x 8 track cas 18/81—1 x Honda CB	sette. engine and gear box.
19/81—1 x red boys D 20A/81—1 x "Grand I 20B/81—1 x set Tole	Prix" gents bicycle.
21/81—2 x tyres and r $50/81$ —1 x orange boy	ims. vs bicvcle.
51/81—1 x black bic 52/81—1 x red bicycle 53/81—1 x blue Maly	
54/81—1 x purple bicy 55/81—1 x blue "Far	vcle. nilv" bike
56/81—1 x girls yello 57/81—1 x green bo 58/81—1 x multi col	w bicycle. ys bicycle.
59/81-1 x vellow cl	hecked blanket
76/81-1 x Pve casse	wn blanket. dolite, 1 x Fuji auto level. tte radio, 20 assorted cassettes.
87/81—1 x Honda 1 93/81—1 x white me	Motor Cycle

POLICE ACT 1892-1902.

THE following abandoned and unclaimed property will be sold by public auction at Kununurra Police Station on Saturday December 19th, 1981 at 10 a.m.

Conditions of Sale.

- 1. The highest bidder shall be the purchaser.
- 2. The vendor shall have the right to bid by the auctioneer or the vendor's agent for any lot offered.
- 3. The auctioneer may, without giving any reason therefore, refuse to accept the bid of any person or persons and may decline the offer for any lot or withdraw any lot or lots from the sale.
- 4. Should any dispute arise as to any bid, the relevant lot or lots may at the option of the auctioneer be put up again and resold.
- 5. No allowance or refunds will be made nor will any buyer be permitted to reject any lot on the ground that it is not correctly described; the said lots are to be taken with all faults (if any) and will be at the buyer's risk on the fall of the hammer.
- 6. All goods which have been paid for in full must be removed by the purchaser at the purchaser's expense by the close of the sale.
- 7. Time shall be the essence of the sale of any lot.
- 8. Whilst every care has been taken in the description of the property the auctioneer and/or vendor accept NO RESPONSIBILITY for any misdescription and make no warranty whatsoever. Descriptions are approximate and intend only as a guide to prospective purchasers.
- 9. Payment on fall of hammer.

One EH Holden Station Sedan, believed 1964 model, automatic transmission, pale green in colour with white roof, bearing Northern registration plates 181-108, believed in reasonable condition, can be inspected prior to sale.

WILDLIFE CONSERVATION ACT 1950.

WILDLIFE CONSERVATION (TWO PEOPLES BAY NATURE RESERVE) CLASSIFICATION NOTICE 1981.

GIVEN by The Western Australian Wildlife Authority, having, as required by section 12B of the Wildlife Conservation Act 1950, as aniended, first obtained the written approval thereto of the Minister for Fisheries and Wildlife, who is the Minister for the time being charged with the administration of the Act to which the land referred to in the notice is subject.

- Citation. 1. This notice may be cited as the Wildlife Conservation (Two Peoples Bay Reserve) Classification Notice 1981.
- Classification. 2. The land described in the Schedule to this notice being an area of land comprised in a nature reserve within the meaning of the Wildlife Conservation Act 1950, as amended, is classified as specified in that Schedule.

Cancellation. 3. The classification by, and as specified in, the notice published in the *Government Gazette* on 25 June 1971 at page 2271, of the land referred to in that notice, is cancelled.

Schedule.

Land: All that land consisting of 4 635.227 6 hectares or thereabouts situated in the Shire of Albany being Reserve No. 27956 classified as of Class A and set aside for Conservation of Fauna and known as Two Peoples Bay Reserve.

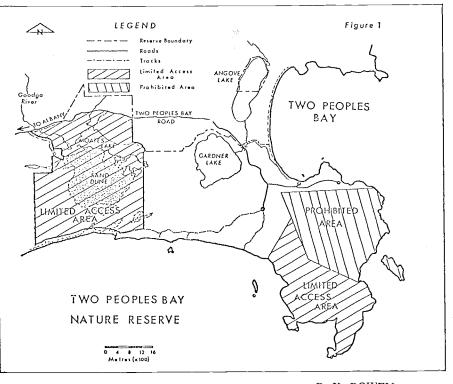
Classification: All that part of Reserve No. 27956-

(a) comprising the areas as shown on the plan hereunder—PROHIBITED AREA;

4986

Schedule-continued.

- (b) comprising the areas as shown on the plan hereunder—LIMITED ACCESS AREA;
- (c) comprising the remainder of the reserve—UNLIMITED ACCESS AREA. PLAN.



B. K. BOWEN, Chairman.

I, the Minister for Fisheries and Wildlife, pursuant to sections 12A and 12B of the Wildlife Conservation Act 1950, as amended, approve of the above classification.

GORDON MASTERS, Minister for Fisheries and Wildlife.

TRANSFER OF LAND ACT 1893.

Application C137682.

TAKE notice that Carmelo Landro of 246 Brittania Avenue, Munster, Salesman has made application to be registered under the Act as proprietor of an estate in fee simple in possession in the land situated at Attfield Street, Fremantle being Portion of Fremantle Town Lot 689 containing 177 square metres in Memorial Book 25/1578.

All persons other than the applicant claiming any estate right title or interest in the above land and desiring to object to the application are required to lodge in this office on or before 5 January 1982 a caveat forbidding the land being brought under the operation of the Act.

J. L. JAMIESON, Registrar of Titles, Office of Titles, Perth.

FORFEITURES.

THE following leases and licences together with all rights, title and interest therein have this day been forfeited to the Crown under the Land Act 1933-1977 for the reasons stated.

Name; Lease or Licence; District; Reason; Corres. No. Plan.

- Clarke, A.; 338/15104; Karratha Lot 1811; Nonpayment of instalment; 902/78; Karratha 30:27 Demetre Cres.
- Malloy, J. L.; 338/15114; Karratha Lot 2440; Nonpayment of instalment; 3636/980; Karratha 28:27 Atkinson Way.

- Robb, G. J. 347/17890 (C.L. 227/1976 Caveat C165438); Jilbadji Loc 943; Non-compliance with conditions; 2146/75; 23/80.
- Sandover, G. S. and Dezotti, P. 338/15101; Karratha Lot 1161; Non-payment of instalments; 1798/76; Karratha 30:28 Cnr. Cossack Rd and Gunsberg Crt.
- Steel Mains P/L; 3116/6577 (C.L. 230/1977); Karratha Lot 1498; Non-compliance with conditions; 708/77; Karratha 25:19; 26:19.

Yuille, A. L.; 338/15124; Karratha Lot 2107; Nonpayment of instalments; 3591/980; Karratha 28:27 Cnr. Gawthorne Dr. and Wortherspoon Rd.

2 November 1981.

B. L. O'HALLORAN, Under Secretary for Lands.

AMENDMENT OF RESERVES.

Department of Lands and Surveys, Perth, 4 December 1981.

HIS Excellency the Governor in Executive Council has been pleased to approve, under section 37 of the Land Act 1933 of the amendment of the following Reserves:—

File No. 6549/03. V4. No. 8849 (at Southern Cross) "Common" to exclude an area of about 3.371 5 hectares as described hereunder:

All that portion of land bounded by lines starting from the southern corner of Southern Cross Lot 462, a point on a present southeastern boundary of Southern Cross Townsite and extending generally southwesterly and northwesterly along boundaries of that Townsite to a southeastern side of Great

(2)-16031

Eastern Highway (Road Number 9244); thence northeasterly along that side to the southwestern boundary of Lot 768; thence southeasterly and northeasterly along boundaries of that lot and northeasterly along the southeastern boundary of Lot 769 to the southwestern boundary of Lot 448; and thence southeasterly along that boundary and the southwestern boundaries of Lots 449 to 455 inclusive and onwards to and southeasterly along the southwestern boundaries of Lots 456 to 462 inclusive to the starting point and of its area being reduced to about 4 641.618 5 hectares, accordingly.

(Plan Southern Cross Townsite (South) (Great Eastern Highway).)

File No. 8459/08, V2. No. 11655 (Plantagenet District) "Cemetery Site—Denmark" to comprise Plantagenet Location 7478 as surveyed and shown on Lands and Surveys Diagram 84741 and of its area being reduced to 6.0642 hectares, accordingly.

(Plans Denmark Regional North; Denmark 21.12 (South Coast Highway).)

File No. 4596/18. No. 31340 (Broome Lots 838 and 1328) "Recreation, Bathing and Caravan Park" to exclude that portion as comprised in Broome lot 1323 as surveyed and shown on Lands and Surveys Diagram 84846 and of its area being reduced to 2.6641 hectares, accordingly.

(Plan Broome 2000 30.13 (Dampier Terrace).)

B. L. O'HALLORAN, Under Secretary for Lands.

CANCELLATION OF RESERVE.

Department of Lands and Surveys, Perth, 4 December 1981.

File No. 650/67.

HIS Excellency the Governor in Executive Council has been pleased to approve, under section 37 of the Land Act 1933 of the cancellation of Reserve No. 28814 (Geraldton Lots 2466, 2467 and 2468) "Use and Requirements of the Government Employees Housing Authority".

(Plan Geraldton 15.15 (Quarry Street).) B. L. O'HALLORAN, Under Secretary for Lands.

SPECIAL LEASE.

Department of Lands and Surveys, Perth, 13 November 1981.

File No. 2487/79.

IT is hereby notified for general information that it is intended to lease for a term of twenty one (21) years, Avon Location 28677 for the purpose of "Television Studio and Translator Facilities" to Mid-Western Television Pty. Ltd.

B. L. O'HALLORAN, Under Secretary for Lands.

SPECIAL LEASE.

Department of Lands and Surveys, Perth, 13 November 1981.

File 1272/980.

IT is hereby notified for general information that it is intended to lease for a term of twenty one (21) years, Fitzgerald Location 1651 for the purpose of "Grain Storage and Handling Facilities" to Co-operative Bulk Handling Limited.

> B. L. O'HALLORAN, Under Secretary for Lands.

LAND ACT 1933.

Land Release.

Department of Lands and Surveys, Perth, 4 December 1981.

File No. 2776/980.

HIS Excellency the Governor in Executive Council has been pleased to approve under section 45A of the Land Act 1933, of Swan Location 10228 being made available for sale in fee simple to adjoining holders only at the purchase price of one hundred and fifty dollars (\$150.00).

Applications, accompanied by the amount of \$150, must be lodged at the Department of Lands and Surveys, Perth, on or before Wednesday, 9 December 1981.

All applications lodged on or before the closing date will be treated as having been received on that date, and if there are more applications than one for the location, the application to be granted will be decided by the Land Board.

(Plan Perth 2000 17.32 (Near Morley Drive, Morley, in the City of Stirling).)

B. L. O'HALLORAN, Under Secretary for Lands.

LAND ACT 1933.

Land Release.

Department of Lands and Surveys, Perth, 4 December 1981.

File No. 1600/71.

HIS Excellency the Governor in Executive Council has been pleased to approve under section 45A of the Land Act 1933, of Swan Location 10231 being made available for sale in fee simple to adjoining holders only at the purchase price of one hundred and fifty dollars (\$150.00).

Applications, accompanied by the amount of \$150, must be lodged at the Department of Lands and Surveys, Perth, on or before Wednesday, 9 December 1981.

All applications lodged on or before the closing date will be treated as having been received on that date, and if there are more applications than one for the location, the application to be granted will be decided by the Land Board.

(Plan Perth 2000 17.32 (Near Morley Drive, Morley).)

B. L. O'HALLORAN, Under Secretary for Lands.

WITHDRAWN FROM SALE.

Karratha Lot 3507.

Department of Lands and Surveys, Perth, 4 December 1981.

Corres. No. 3157/69, V.7.

IT is hereby notified for general information that Karratha Lot 3507 has been withdrawn from sale under Part IV of the Land Act 1933-1980.

B. L. O'HALLORAN, Under Secretary for Lands.

LAND ACT 1933.

Land Release.

Newman Town Centre.

Commercial Centre-Stage 1.

Department of Lands and Surveys,

Perth, 4 December 1981.

File No. 3152/981.

APPLICATIONS are invited under section 45A of the Land Act 1933 for the purchase in fee simple of Newman Lots 1512-1515 inclusive, and 1517, as one unit, containing a total area of about 4.8 hectares for the purpose of "Commercial Centre (Stage 1)" at a purchase price of \$30 000 plus a service premium of \$32 000 and subject to the following conditions: Advice to Applicants and Conditions of Application. 1. The concept for the Newman Town Centre Stage

- 1 release anticipates development to include:
 - 1.1 a major Super-Market facility,
 - 1.2 a range of small and medium shop sites,
 - 1.3 a Tavern-Restaurant,
 - 1.4 a Service Station,
 - 1.5 service facilities, possibly oriented to the motor trade,
 - 1.6 adequate on-site parking, oriented to the requirements of the various sections of the development.

2. Valuable guidance is contained in the Newman Town Centre Planning Report September 1981 prepared by Taylor and Burrell, which is available upon request from the Department of Lands and Surveys.

3. All land released in the Town Centre requires a contribution to the cost of works, with funds being held in Trust by the Shire of East Pilbara until the works can be effected. The Service Premium of \$32 000 represents a contribution to future Town Centre works to be co-ordinated by the Shire for the undermentioned:

- 3.1 upgrading and widening of the existing Main Drain through the Town Centre, and
- 3.2 landscaping of Public Areas, provision of pedestrian and cycle access, and a footbridge across the drain.

4. The following aspects are basic to the concept, and are to be incorporated in any proposed development plan.

- 4.1 Surface drainage (as against underground piped drainage) shall be utilised whenever possible.
- 4.2 Land in the development area shall be graded to provide a minimum fall of 1 in 120 in at least one direction to provide adequate drainage.
- 4.3 All street pavements shall be constructed to a minimum of 1.0 metre above the main drain invert level when measured 90° to the drain centreline.
- 4.4 On all commercial land, finish ground levels shall be to a minimum of 1.0 metre above main drain invert level.
- 4.5 All building finished floor levels shall be to a minimum of 1.25 metres above main drain invert levels.

5. Sewer design should take note of the requirement to accommodate a subsequent link serving the Service Station proposed for later development on Lot 1516.

6. Water supply design will need to recognise the long term intention for extension of mains northwards to service the balance of the Town Centre area.

7. The overall drainage concept plan anticipates discharge from the project area to the Main Drain traversing the Town Centre.

8. Intending applicants shall submit with their applications:

8.1 Detailed plans of the proposed development to be in compliance with the Town Planning Regulations and Building By-laws as administered by the Shire of East Pilbara with particular reference to provision of parking, use of suitable building materials and landscaping proposals. Conceptual Development strategies are illustrated in Taylor and Burrell's September 1981 Town Centre Report.

(Refer paragraph 2 above).

- 8.2 Details of timing of the proposed development programme including details of staging where proposed, as from the date of allocation of the site.
- 8.3 Details of cost estimates, related to stages of development.
- 8.4 Details of source/s of funds.
- 8.5 Details of any previous experience in the development and/or management of similar projects.

Conditions of Sale.

9. The Minister for Lands reserves the right to refuse any application on the grounds that the proposed development and/or development programme is inadequate or unsuitable or that the applicant has failed to show adequate capacity to fund his development programme.

- 9.1 A deposit of 10% of the purchase price and Service Premium is payable on application and the balance payable within 30 days of allocation of the land.
- 9.2 On payment of the purchase money a licence will be available upon which a mortgage can be registered. A Crown Grant (freehold) will become available when the purchaser has complied with the building requirements as defined.
- 9.3 Prior to the commencement of construction the Minister shall advise the purchaser of the extent of development that will be necessary to enable the issue of a Crown Grant.
- 9.4 The purchaser shall within the six months next following the date of approval of the sale of the land commence to erect or construct or cause the erection or construction to be commenced and will thereafter diligently proceed with and complete or cause to be completed within the two years next following the date of approval of the sale the erection or construction on the said land of premises designed and constructed for purpose compatible with the approved layout for the Commercial Centre. If this condition has not been complied with in the time prescribed the land may be absolutely forfeited together with all the purchase money and fees that may have been paid.
- 9.5 Subject to agreement between the purchaser and the Minister, the foregoing site development obligations and other conditions set out herein may be varied or added to from time to time.

Obligations of Developer for Provision of Services.

10. The developer will be required to instal at his expenses, within a period of 12 months from the date of land allocation, utility services as listed below:

10.1 Roadways and Bridgeworks.

All roadways and bridegworks as illustrated in brown on the print at page 4 of Lands and Surveys File No. 3152/981, are to be carried out to the specifications approved by the Shire of East Pilbara. At a time to be agreed with the Shire, the existing link between Fortescue Avenue and the Town's main entry road, shown in broken brown line at page 4, is to be removed.

10.2 Sewer and Water Supply.

The design and specifications for the provision of reticulation services for sewer and water supplies to accommodate the land released shall be to the approval of the Mt. Newman Mining Co. Pty. Limited or an alternative controlling authority. Conceptual treatment for water and sewer mains is shown in blue (water) and purple (sewer) at page 4.

10.3 Electric Power Supply and Street Lighting.

This service is required to accommodate the land released in a manner compatible with future requirements in the Town Centre. The street lighting shall extend to all roads constructed under paragraph 10.1 above. The design and specifications shall be to the approval of the Mt. Newman Mining Co. Pty. Limited or an alternative controlling Authority. In conformity with standards already established in the town, power reticulation services should be located underground. 10.4 Drainage.

Surface drainage from the project area, including the roadways which are required to be constructed shall be to the design and specifications approved by the Shire of East Pilbara.

11. In connection with the foregoing development obligations it is required as a condition of release that the developer give satisfactory undertakings regarding the handover to the nominated authorities of all road, drainage and bridgeworks effected outside the land under purchase, and all sewer, power and water reticulation lines (as against internal linkages) together with all or any required easements over alienated land, upon the completion of these works to the sastisfaction of the relevant controlling authority.

12. Upon confirmation of land allocation the successful applicant shall be granted right of entry to affected areas of road and vacant Crown land to facilitate his development of road and utility service facilities as nominated in paragraph 10.

13. Survey action has not yet been completed. However the land released is identified on a reliable precalculation plan; copies of which are available at the Department of Lands and Surveys.

A person in the employ of the State must apply through the Under Secretary for Lands for the Governor's permission to hold this land. Written approval of the Permanent Head concerned should accompany such application.

Applications must be lodged at the Department of Lands and Surveys, Perth on or before Wednesday, 20 January 1982, accompanied by a deposit of \$6 200 together with the required development details and completed Land Board Questionnaire.

All applications lodged on or before that date will be treated as having been received on the closing date, and if there are more applications than one for the land, the application to be granted will be decided by the Land Board.

(Plan Newman Townsite 15.14 and part 15.13, 15.15 and part 15.16, Newman Regional Pts. 3.3, 3.4, 4.3 and 4.4.)

B. L. O'HALLORAN, Under Secretary for Lands.

APPLICATION FOR LEASING.

Department of Lands and Surveys, Perth, 4 December 1981.

Corres 1032/79.

APPLICATIONS are invited under section 116 of the Land Act 1933, for the leasing of the Bulara Locations shown in the schedule for the purpose of "Rural Residential and/or Mixed Farming or Depot" for a term of 21 years at the annual rentals shown in the said schedule.

Intending applicants shall submit with their applications details of intended utilisation and proposed development, indicating size and type of intended structures, cost estimates, source of funds and programme for construction whether staged or not.

The Minister for Lands reserves the right to refuse any application on the grounds that the proposed utilisation, development and/or development programme is inadequate or unsuitable or that the applicant has failed to show adequate capacity to fund the development.

The survey fees shown in the schedule are payable within 30 days of acceptance of application.

Where the in-going lessee indicates that he anticipates a requirement for freehold during the currency of the lease, the Hon. Minister shall signify the extent of development (which may be additional to that required as the basis for leasing the site) that will be necessary to enable the issue of a Crown Grant. Subject to agreement between the lessee and the Minister, the foregoing development obligations and other conditions set out herein may be varied or added to from time to time.

At any time during the currency of the lease, subject to the agreed development obligations and other conditions having been met to the satisfaction of the Hon. Minister, the lessee may surrender his lease to the intent that he may apply for purchase of the said land.

In the event of the lessee surrendering his lease and becoming the successful applicant for purchase of the said land, a purchase price in accordance with the schedule shall apply for a period of 3 years from the date of approval of his lease (following which period the price shall be subject to review) and fees associated with the issue of a Crown Grant shall be payable.

The land is made available for leasing subject to the following conditions:

- 1. The land shall not be used for any purpose other than "Rural, Residential and/or Mixed Farming or Depot" without the prior approval in writing of the Minister for Lands.
- 2. The rent shall be subject to reappraisement at the end of the third year and each successive three year period thereafter.
- 3. The lessee shall not without the previous consent in writing of the Minister for Lands assign, transfer, mortgage, sublet or part with the possession of the demised land.
- 4. The land shall be occupied and used by the lessee for the purpose specified within nine (9) months of the commencement of the lease and thereafter will be continuously so used to the satisfaction of the Minister.
- 5. The lessee shall commence construction within nine (9) months and thereafter continue construction and complete and operate the works within two (2) years from the date of the commencement of the lease.
- 6. All buildings, erections, paving, drainage and other works shall be to the approval of the Local Authority and the lessee shall perform, discharge and execute all requisitions and works unto the demised land as are or may be required by any local or public authority operating under any statute, by-law or regulation.
- 7. The lessee shall, within twelve months from commencement of the lease, fence the external boundaries to the satisfaction of the Minister.
- 8. The lessee shall maintain existing and future improvements to the satisfaction of the Minister for Lands.
- 9. The lessee shall indemnify the Minister against all claims for damage to property or persons arising from the use of the land.
- 10. The Minister or his representative may enter the land for inspection at any reasonable time.
- 11. The land shall be filled to levels specified by, and acceptable to, the Minister or his nominee and the Shire Council.
- 12. Compensation will not be payable for damage by flooding of the demised land.
- 13. Compensation shall not be payable to the lessee in respect of any improvements effected by him on the demised land and remaining thereon at the expiration or earlier determination of the lease.
- 14. It shall be lawful for the lessee at any time within the three calendar months immediately following the expiration of the term or earlier determination of the lease, to take down, remove and carry away any buildings, structures, improvements and plant the property of the lessee.
- 15. On determination of the lease, the lessee shall fill in, consolidate and level off any unevenness, excavation or hole caused by him during the term of the lease or by removal of his improvements and shall leave the demised land in a clean, neat and tidy condition to the satisfaction of the Minister for Lands and shall remove any or all waste matter as required by the Minister.

- 16. Power is reserved to the Minister for Lands to direct that the number of stock depasturing on the demised land shall be reduced if the Minister is of the opinion that the denised land is overstocked to an extent sufficient or likely to cause permanent damage to the land; failure to comply with any such direction will result in the forfeiture of the lease.
- 17. Neither the Government nor the Local Authority shall be responsible for providing services to the land.

A person in the employ of the State must apply through the Under Secretary for Lands for the Gov-ernor's permission to hold this land. Written approval of the Permanent Head concerned should accompany such application.

Applications must be lodged at the Department of Lands and Surveys, Perth, on or before Wednesday, 20 January 1982, accompanied by the deposit shown in the schedule, together with the required development details and completed Land Board Questionnaire.

All applications lodged on or before that date will be treated as having been received on the closing date and if there are more applications than one for any lot, the application to be granted will be decided by the Land Board.

> B. L. O'HALLORAN, Under Secretary for Lands.

Schedule.

Location; Street; Area; Survey Fee; Purchase Price; Annual Rental; Deposit.

23; Duncan Highway; 1.6240 ha; \$140; \$2600; \$200; \$135.

- \$135.
 29; Beckett St.; 6 982 m²; \$110; \$1 400; \$110; \$90.
 30; Beckett St.; 5 000 m²; \$110; \$1 000; \$80; \$75.
 31; Beckett St.; 5 000 m² \$110; \$1 000; \$80; \$75.
 32; Beckett St.; 5 000 m²; \$110; \$1 000; \$80; \$75.
 33; Beckett St.; 5 000 m²; \$110; \$1 000; \$80; \$75.
 34; Beckett St.; 4 982 m²; \$110; \$1 000; \$80; \$75.
 35; Beckett St.; 4 982 m²; \$140; \$1 700; \$140; \$105.
 36; Beckett St.; 1.623 6 ha; \$140; \$2 600; \$210; \$140.
 38; Beckett St.; 1.622 4 ha; \$140; \$2 600; \$210; \$140.
 39; Beckett St.; 1.624 ha; \$140; \$2 600; \$210; \$140.
 40; Beckett St.; 8 136 m²; \$140; \$1 600; \$130; \$100.
 44; Dehe St.; 2.060 4 ha; —; \$3 000; \$240; \$155.
 (Plan Halls Creek Regional 7.5.)

- (Plan Halls Creek Regional 7.5.)

BUSH FIRES ACT 1954-1979. Suspension of Section 25.

Bush Fires Board, Perth, 26 November 1981.

Corres. 208.

IT is hereby notified that the Hon. Minister administering the Bush Fires Act 1954-1979, has approved, pur-suant to the powers contained in section 25 of the said suant to the powers contained in section 25 of the said Act, that relate to a fire to be lit, or which is lit for the purpose of destroying garden refuse or any like purpose during the period from 1 November 1981 to 29 March 1982 both dates inclusive, on land set aside for the Council rubbish dump site situated in the Municipal District of the Town of Northam.

Northam Rubbish Site.

Located on Northam Sub locations P32 and P41.

Specified Conditions.

- (a) All grassland bush of an inflammable nature save standing live trees on the Reserve to be removed prior to the first fire being lit.
- (b) A sign warning the public of prohibition of unauthorised lighting of fires be erected at the site and be maintained in good condition.
- (c) All dumping of rubbish to be confined to the pits that Council have provided for the pur-pose and that a sign be erected and maintained at the site to inform the public that dumping in any other area is prohibited.

- (d) At least 1 man to remain in attendance at the site while burning operations are carried out.
- A fire fighting unit to be stationed at the site during burning operations.
- (f) Fires to be lit only by the Town Council's rubbish collecting contractors or such persons as specifically authorised to do so by the Shina Clority Shire Clerk.
- (g) Fires to be lit only in the pits on the site.
- (h) Both pits on the site to be surrounded, apart from an access, by a wire netting fence being at least 3 metres in height. This fence to be kept in sound condition.
- (i) No fires to be lit on land subject to the suspension on a day of which the fire danger forecast as issued by the Bureau of Meteorology in Perth in respect of the locality is "extreme" or "very high".

J. A. W. ROBLEY, Superintendent.

BUSH FIRES ACT 1954-1979.

Suspension of Section 25.

Bush Fires Board, Perth, 26 November 1981.

Corres. 102.

IT is hereby notified that the Hon. Minister administer-ing the Bush Fires Act 1954-1979, has approved, pur-suant to the powers contained in section 25B of the said Act, of the suspension of the operation of the provisions of section 25 of the said Act, that relate to a fire lit, or which is lit, for the purpose of destroying garden refuse or rubbish or for any like purpose until 12 April 1982 on land set aside for the Shire of Boyup Brock's rubbish dienosal site situated on Reserve Num-Brook's rubbish disposal site situated on Reserve Num-ber 28912 being Location 12972 at Boyup Brook, subject to the conditions specified hereunder.

Specified Conditions.

- All bush and grass of an inflammable nature save standing live trees to be removed from 1. the entire site prior to the first fire being lit.
- All dumping of rubbish to be confined to the pit provided by Council for the purpose and a sign advising the public to this effect to be erected at the site. 2.
- A sign warning of prohibition of unauthorised lighting of fires to be erected and maintained 3. at the site.
- Fires to be lit by Council's rubbish collecting 4. authorised to do so by the Shire Clerk.
- Fires to be lit only in the centre of the site. 5.
- No fires to be lit on land subject to this sus-6. pension on a day for which the fire danger forecast issued by the Bureau of Meteorology in Perth in respect of the locality is "Very in Perth in respect of the locality is High" or "Extreme".

J. A. W. ROBLEY. Superintendent.

BUSH FIRES ACT 1954-1979.

Suspension of Section 25.

Bush Fires Board, Perth, 26 November 1981.

Corres. 184.

IT is hereby notified that the Hon. Minister administer-IT is hereby notified that the Hon. Minister administer-ing the Bush Fires Act 1954-1979, has approved, pur-suant to the powers contained in section 25B of the said Act, of the suspension of the operation of the provisions of section 25 of the said Act, that relate to a fire lit, or which is lit, for the purpose of destroying garden refuse or rubbish or for any like purpose during the period from 10 November 1981 to 15 March 1982 both dates inclusive, on land set aside for the Shire of Morawa's rubbish disposal site situated on Location 8862 (20087) subject to the following specified conditions:—

- 1. That the existing wire netting fence erected on the Western and Northern boundaries of the site be maintained in a sound condition for the duration of the suspension.
- 2. A sign advising the public where to deposit rubbish to be erected and maintained at the site.
- 3. A sign declaring prohibition of unauthorised lighting of fires be erected and maintained at the entrance to the site.
- 4. All grass and bush of an inflammable nature be removed from the site prior to the lighting of the first fire.
- The accumulated refuse to be lit regularly by the Council contractor or such other person specifically authorised to do so by the Morawa Council.
- 6. Refuse to be lit prior to 08 00 hours on the day nominated by the Council and at least once (1) every 14 days.
- 7. A fire fighting unit consisting of tank, engine and pump to be on standby at the site throughout the burning operation.
- No fire to be lit on land subject to the suspension on a day for which the fire danger forecast as issued by the Bureau of Meteorology in Perth in respect of the locality is "very high" or "extreme".

J. A. W. ROBLEY, Superintendent.

BUSH FIRES ACT 1954.

Suspension of Section 25.

Bush Fires Board, Perth, 30 November 1981.

Corres. 75.

IT is hereby notified that the Hon. Minister administering the Bush Fires Act 1954, has approved, pursuant to the powers contained in section 25B of the said Act, of the suspension of the operations of section 25 of the said Act, that relate to a fire to be lit, or which is lit, for the purpose of destroying garden refuse or rubbish or any like purpose until 5 April 1982 on land set aside for Council rubbish dump sites situated in the Municipal District of the Shire of Northam as follows:—

1. Bakers Hill Rubbish Site.

Located on Reserve No. 25785 Avon Location 28059 Bakers Hill.

Specified Conditions:

- (a) All dumping of rubbish to be confined to the pit that Council have provided for the purpose and that a sign be maintained at the site to inform the public that dumping in any other area is prohibited.
- (b) A sign warning of prohibition of unauthorised lighting of fires to be erected at the site and kept in good condition.
- (c) Fires to be lit only by the Shire Council's rubbish collecting contractors or such persons as specifically authorised to do so by the Shire Clerk.
- (d) All rubbish to be heaped in the centre of the site prior to burning operations.
- (e) All bush and grass of an inflammable nature save standing live trees on the site be removed before the first fire is lit.
- (f) No fires to be lit on land subject to the suspension on a day of which the fire danger forecast is issued by the Bureau of Meteorology in Perth in respect of the locality is "Extreme" or "Very High".

2. Inkpen Rubbish Site.

Located on Portion of Avon Location No. 14725. Specified Conditions:

- (a) All dumping of rubbish to be confined to the pit that Council have provided for the purpose and that a sign be maintained at the site to inform the public that dumping in any other area is prohibited.
- (b) The sign warning of prohibition of unauthorised lighting of fires be maintained in good condition.
- (c) Fires to be lit only by the Shire Council's rubbish collecting contractors or such persons as specifically authorised to do so by the Shire Clerk.
- (d) Fires to be lit at least once weekly.
- (e) All rubbish to be heaped in the centre of the site prior to burning operations.
- (f) All bush and grass of an inflammable nature save standing live trees on the site be removed before the first fire is lit.
- (g) No fires to be lit on land subject to the suspension on a day of which the fire danger forecast is issued by the Bureau of Meteorology in Perth in respect of the locality is "Extreme" or "Very High".

3. Wundowie Rubbish Site.

Located on Reserve No. 25796, Avon Location 28080 at Wundowie.

Specified Conditions:

- (a) All dumping of rubbish to be confined to the pit that Council have provided for the purpose and that a sign be maintained at the site to inform the public that dumping in any other area is prohibited.
- (b) The sign warning of prohibition of unauthorised lighting of fires be maintained in good condition.
- (c) Fires to be lit only by the Shire Council's rubbish collecting contractors or such persons as specifically authorised to do so by the Shire Clerk.
- (d) Fires to be lit at least once weekly.
- (e) All rubbish to be heaped in the centre of the site prior to burning operations.
- (f) All bush and grass on the site be removed before the first fire is lit.
- (g) Ail fences on the site to be kept in good condition.
- (h) No fires to be lit on land subject to the suspension on a day of which the fire danger forecast is issued by the Bureau of Meteorology in Perth in respect of the locality is "Extreme" or "Very High".

J. A. W. ROBLEY, Superintendent.

BUSH FIRES ACT 1954-1977.

Metropolitan Fire District.

Notice to all Owners and or Occupiers of Land in the following Local Authorities: Bassendean, Bayswater, Belmont, Canning, Claremont, Cottesloe, East Fremantle, Fremantle, Melville, Mosman Park, Nedlands, Peppermint Grove, Perth, South Perth, Stirling, Subiaco, Swan.

PURSUANT to the powers contained in section 33 of the above Act, you are hereby required on or before 30 November 1981, or within fourteen days of the date of your becoming owner or occupier should this be after 30 November 1981 and thereafter up to and including 14 March 1982, to have a firebreak, clear of all flammable material, at least 3 metres wide immediately inside all external boundaries of the land and also immediately surrounding all buildings situated on the land. If it is considered to be impracticable for any reason to clear firebreaks as required by this notice, you may apply to the Council or its duly authorised officer not later than 15 November 1981 for permission to provide firebreaks in alternative positions on the land. If permission is not granted by the Council or its duly authorised officer, you shall comply with the requirements of this notice.

The penalty for failing to comply with this notice is a fine of not more than \$400 and a person in default is also liable, whether prosecuted or not, to pay the cost of performing the work directed in this notice if it is not carried out by the owner or occupier by the date required by this notice.

If the requirements of this notice are carried out by burning, such burning must be in accordance with the relevant provisions of the Bush Fires Act.

By order of the Town of Bassendean,

C. McCREED,

Town Ćlerk. By order of the Shire of Bayswater,

K. B. LANG,

Shire Clerk.

By order of the City of Belmont,

E. BURTON,

Town Clerk.

By order of the City of Canning,

N. I. DAWKINS,

Town Clerk.

By order of the Town of Claremont,

D. H. TINDALE

Town Clerk.

By order of the Town of Cottesloe, R. PEDDIE

Town Clerk.

By order of the Town of East Fremantle,

M. G. COWAN Town Clerk.

By order of the City of Fremantle,

S. W. PARKS

Town Ćlerk.

By Order of the City of Melville,

R. H. FARDON Town Clerk.

By order of the Town of Mosman Park,

D. A. WALKER, Town Clerk.

By order of the City of Nedlands,

N. G. LEACH,

Town Clerk.

By order of the Shire of Peppermint Grove, G. D. PARTRIDGE,

Shire Clerk.

By order of the City of Perth,

R. F. DAWSON

Town Ćlerk.

By order of the City of South Perth,

P. A. BENNETTS,

Town Clerk. By order of the City of Stirling,

M. G. SARGANT

Town Clerk.

By order of the City of Subiaco,

J. F. R. McGEOUGH, Town Clerk.

By order of the Shire of Swan,

R. F. COFFEY, Shire Clerk.

TOWN PLANNING AND DEVELOPMENT ACT 1928 (AS AMENDED).

Advertisement of Approved Town Planning Scheme Amendment.

City of Belmont Town Planning Scheme No. 6—Amendment No. 94.

T.P.B. 853/2/15/5, Pt. 94.

1.P.B. 855/2/15/5, Pt. 94. IT is hereby notified for public information, in accord-ance with section 7 of the Town Planning and Develop-ment Act 1928 (as amended) that the Minister for Urban Development and Town Planning approved the City of Belmont Town Planning Scheme Amendment on 23 November 1981 for the purpose of rezoning Lot 336, Swan Location 31, Epsom Avenue, Redcliffe, from "Residential A" to "Highway Development".

F W RAE.

Mayor.

E. D. F. BURTON. Town Clerk.

TOWN PLANNING AND DEVELOPMENT ACT 1928 (AS AMENDED).

Advertisement of Approved Town Planning Scheme Amendment.

City of Bunbury Town Planning Scheme No. 5-Amendment Nos. 177, 178 and 181.

T.P.B. 853/6/2/6, Pts. 177, 178 and 181.

IT is hereby notified for public information, in accordance with section 7 of the Town Planning and Development Act 1928 (as amended) that the Minister for Urban Development and Town Planning approved the City of Bunbury Town Planning Scheme Amendment on 25 November 1981 for the purpose of:—

Amendment No. 177—Rezoning Lot 21, Spencer Street, Bunbury, from "Special Site—Offices, Professional Offices and Consulting Rooms" to "Special Site-Restaurant"

- Amendment No. 178—Rezoning Part Lots 114, 115, 116 and 117, Spencer Street, Bunbury, from "Hotel" to "Special Site—Service Sta-tion and Transport Depot" and Lot 167, Spencer Street, Bunbury, from "Hotel" to "Residential B".
- Amendment No. 181—Rezoning Part Lot 62, Den-ning Road, Bunbury, from "Light Industry" to "Service Station".

P. J. USHER, Mayor.

W. J. CARMODY, Town Clerk.

CORRIGENDUM.

TOWN PLANNING AND DEVELOPMENT ACT 1928 (AS AMENDED).

Notice that a Town Planning Scheme Amendment has been Prepared and is Available for Inspection. City of Canning Town Planning Scheme No. 16-

Amendment No. 256.

T.P.B. 853/2/16/18, Pt. 256.

IT is hereby notified for public information that the notice under the above Amendment No. 256 published at page 4687 of the *Government Gazette* No. 85 dated 13 November 1981, contained errors which are now corrected as follows:

For the words—"Town Planning Scheme No. 1" read—"Town Planning Scheme No. 16"

and.

For the words—"from Special Rural Zone" read—"from S.R. 2".

N. I. DAWKINS, Town Clerk.

CORRIGENDUM.

TOWN PLANNING AND DEVELOPMENT ACT 1928 (AS AMENDED).

Notice that a Town Planning Scheme Amendment has been Prepared and is Available for Inspection.

City of Canning Town Planning Scheme No. 16-Amendment No. 239.

T.P.B. 853/2/16/18, Pt. 239.

IT is hereby notified for public information that the notice under the above Amendment No. 239 published at page 4758 of the *Government Gazette* No. 86 dated 20 November 1981, container an error which is now corrected as follows:—

For the words—"G.R. 4 (Residential)" read— "to G.R. 4 (Restricted)".

> N. I. DAWKINS, Town Clerk.

TOWN PLANNING AND DEVELOPMENT ACT 1928 (AS AMENDED).

Advertisement of

Approved Town Planning Scheme Amendment.

City of Canning Town Planning Scheme No. 16— Amendment No. 228.

T.P.B. 853/2/16/18, Pt. 228.

IT is hereby notified for public information, in accordance with section 7 of the Town Planning and Development Act 1928 (as amended) that the Minister for Urban Development and Town Planning approved the City of Canning Town Planning Scheme Amendment on 25 November 1981 for the purpose of:—

- (1) rezoning portion of Lot 599, Canning Location 1 (Nos. 9-13) Campbell Street, East Cannington, from "Local Shopping" to "Office", as shown on the amending plan adopted by Council on 9 March 1981 and approved by the Minister for Urban Development and Town Planning; and
- (2) adding the said portion of Lot 599 to the Schedule of Special Zones vide Clauses 19 and 20, as under:

Serial	Lot	Location	Address	Additional Purpose for which the Premises may be used
31	599	Canning 1	9-13 Campbell Street, Cannington	A Tavern with a maxi- mum gross floor area of 180 m ²

E. CLARK,

Mayor. N. I. DAWKINS,

Town Clerk.

TOWN PLANNING AND DEVELOPMENT ACT 1928 (AS AMENDED).

Advertisement of

Approved Town Planning Scheme Amendment.

City of Cockburn District Zoning Scheme No. 1— Amendment No. 100.

T.P.B. 853/2/23/5, Pt. 100.

IT is hereby notified for public information, in accordance with section 7 of the Town Planning and Development Act 1928 (as amended) that the Minister for Urban Development and Town Planning approved the City of Cockburn Town Planning Scheme Amendment on 20 November 1981 for the purpose of excising from the Rural Zone and including in the Residential Zone the following land:—

- (i) Portion of Cockburn Sound Location 415, Certificate of Title Volume 1129 Folio 166;
- (ii) Portion of Cockburn Sound Location 543, Certificate of Title Volume 591 Folio 165;
- (iii) Cockburn Sound Location 1154;
- (iv) Reserve No. 29780 being the whole of Cockburn Sound Locations 1155 and 1156;

- (v) Reserve No. 22226 being the whole of Cockburn Sound Locations 1157 and 949.;
- (vi) Part Lot 29 Cockburn Sound Location 264, Certificate of Title Volume 1127 Folio 501;
- (vii) Lot 40 Cockburn Sound Location 264, Certificate of Title Volume 1457 Folio 782; and
- (viii) Lot 41 Cockburn Sound Location 264, Certificate of Title Volume 1457 Folio 783;

as shown on Composite Amending Plan No. 12.91 adopted by Council on 9 April 1980 and approved by the Minister for Urban Development and Town Planning.

D. F. MIGUEL,

Mayor.

A. J. ARMAREGO, Town Clerk.

TOWN PLANNING AND DEVELOPMENT ACT 1928 (AS AMENDED).

Advertisement of

Approved Town Planning Scheme Amendment.

City of Fremantle Town Planning Scheme No. 2— Amendment No. 100.

T.P.B. 853/2/5/4, Pt. 100.

IT is hereby notified for public information, in accordance with section 7 of the Town Planning and Development Act 1928 (as amended) that the Minister for Urban Development and Town Planning approved the City of Fremantle Town Planning Scheme Amendment on 23 November 1981 for the purpose of rezoning Lots 19, 20, 21, 200, 24 and 25 of Fremantle Sub Lot 84, Watkins Street, White Gum Valley, from "Single Residential" to "General Residential Zone Class 4 (G.R. 4)".

W. A. McKENZIE,

Mayor.

S. W. PARKS, Town Clerk.

TOWN PLANNING AND DEVELOPMENT ACT 1928 (AS AMENDED).

Notice that a Town Planning Scheme Amendment has been prepared and is available for inspection.

City of Stirling

District Planning Scheme-Amendment No. 172.

T.P.B. 853/2/20, Pt. 172.

NOTICE is hereby given that the Council of the City of Stirling in pursuance of its powers under the Town Planning and Development Act 1928 (as amended) has prepared a Town Planning Scheme amendment for the purpose of rezoning portion of Lot 12, Cayley Street, Glendalough, from "General Residential GR5" to "Light Industrial", as shown on the amending plan adopted by Council on 16 June 1981.

All plans and documents setting out and explaining the amendment have been deposited at Council Offices, Hertha Road, Stirling and will be open for inspection without charge during the hours of 9.00 a.m. to 4.00 p.m. on all days of the week except Saturdays, Sundays and Public Holidays until and including 8 January 1982.

The plans and documents have also been deposited at the office of the Town Planning Department, Perth and will similarly be open for inspection for the same period between the hours of 10 a.m. and 4 p.m.

Any person who desires to make a submission on the amendment should make the submission in writing in the form prescribed by the regulations and lodge it with the Town Clerk, Stirling City Council, Hertha Road, Stirling, W.A. 6021 on or before 8 January 1982.

> M. G. SARGANT, Town Clerk.

TOWN PLANNING AND DEVELOPMENT ACT 1928 (AS AMENDED).

Advertisement of Approved Town Planning Scheme Amendment.

Town of Kwinana

Town Planning Scheme No. 1-Amendment No. 23.

T.P.B. 853/2/26/1, Pt. 23.

IT is hereby notified for public information, in accord-ance with section 7 of the Town Planning and Develop-ment Act 1928 (as amended) that the Minister for ment Act 1928 (as amended) that the Minister for Urban Development and Town Planning approved the Town of Kwinana Town Planning Scheme Amendment on the 25th November, 1981 for the purpose of:—

(1) rezoning Lots 23, 57, 58 and 151, corner of Mortimer Road and Casuarina Road, Wellard, from "Rural" to "Special Rural Zone"; and
(2) incerting in the Surged Scheme Scheme Scheme

- inserting in the Second Schedule of the Scheme Text particulars relative to the area as set out in full in the Schedule annexed hereto.

F. J. BAKER,

Mayor.

L. G. BAKER, Town Clerk.

Schedule.

Specified Area of Locality.

Special Rural Zone No. 7 corner of Casuarina and Mortimer Roads, being Lot 23, 57, 58 and 151. Rural Homes.

Specific Provisions to Refer to Specific Locality.

1. Subdivision of Special Rural Zone No. 7 shall be in accordance with Plans of Subdivision No. 1, 2 and 3 endorsed by the Town Clerk.

2. (a) The following use is permitted "P" within the Special Rural Zone.

Dwelling House:

(b) The following uses are not permitted unless the Council gives its approval in writing "AA"-

Rural Uses Private Recreation Home Occupation Public Utility Duplex House Stables

(c) All other uses not mentioned under (a) and (b) and Rural uses which normally require the approval of any Authority or the issue of any licence or permit are not permitted "X".

3. The minimum lot size shall be 2 hectares.

4. (a) The minimum setbacks from the boundaries of lots shall be

Front-15 metres unless Council is of the opinion that site considerations are such that a variation of the setback distance is warranted. In any event, the front setback shall be not less than 7.5 metres.

(b) Others-10 metres.

5. Minimum dwelling size:-

- (a) Floor-no dwelling house shall be constructed within the area specified in column (a) with an overall floor area (including walls) of less than 90 m²
- (b) Roof-no roof forming effective water catch-ment area connected to the storage tank shall be less than 90 m² projected plan area.

6. No habitable dwelling's floor level shall be less than 2 metres above the highest known water level.

7. The Council may determine the minimum stand-ard of road boundary fencing after considering the approved use class and the purpose or intent for which the Special Rural Zone was created.

8. All public roads and public access ways within the Special Rural Zone shall be constructed to Council's specification and satisfaction.

The access strips to the lot generally known as a battle axe lot shall be constructed prior to sub-division to a 2.5 metre wide gravel or limestone base standard.

9. Prior to the subdivision of this Special Rural Zone it shall be drained to the satisfaction of the Council.

10. Water supply provisions:-

- (a) The subdividing owner of the land shall make arrangements satisfactory to the Council to the effect that prospective purchasers of the lots are advised that no reticulated water supply can be provided by the Metropolitan Water Board.
- (b) Where the land is subject to the provisions of the Metropolitan Water Board By-laws applicable to underground water control the subdividing owner shall inform all prospective purchasers in writing of the Metropolitan Water Board's requirements.
- (c) Purchasers of subdivided lots shall make their own arrangements to provide a potable water supply and shall prior to the occupation of any dwelling house provide a water storage tank with a minimum capacity of 92 000 litres receiving discharge from the stormwater catchment area unless the dwelling house is connected to an operating bore and then Council may permit the tank minimum capacity to be 20 000 litres. For the purpose of the down of this clause, water is to be potable water as defined in the provisions of the Town of Kwinana Town Planning Scheme No. 1.

11. The land is to be managed in such a manner as to avoid the land being laid bare to vegetation resulting in loose, wind erodable conditions. For the said vegetation that has to be removed to make way for housing, fences, firebreaks, outbuildings and access ways con-struction, the Council's approval shall be deemed as Council's written consent to remove that vegetation.

The Council may specify that groups or clumps of trees are required to retain the rural character of the locality. No person shall remove without the prior written consent of the Council any of those groups or clumps of trees.

13 The Council may require the land owner to undertake a tree planting programme on lots nominated by Council as being deficient in vegetation cover.

TOWN PLANNING AND DEVELOPMENT ACT 1928 (AS AMENDED).

Advertisement of

Approved Town Planning Scheme Amendment.

Shire of Kalamunda District Town Planning Scheme-Amendment No. 123.

T.P.B. 853/2/24/13, Pt. 123.

IT is hereby notified for public information, in accordance with section 7 of the Town Planning and Develop-ment Act 1928 (as amended) that the Minister for Urban Development and Town Planning approved the Shire of Kalamunda Town Planning Scheme Amend-ment on 25 November 1981 for the purpose of inserting in the Scheme Text a new subclause 45.1 (1) as follows: follows:

Notwithstanding anything elsewhere contained, no boundary or other fence shall be erected without the approval of the Council having first been obtained. In making its decision on applications for approval to erect a fence, Council shall take into consideration the colour and texture of the materials and the environmental and visual effects.

S. P. WILLMOTT, Président.

E. H. KELLY, Shire Clerk.

[4 December 1981.

TOWN PLANNING AND DEVELOPMENT ACT 1928 (AS AMENDED).

Notice that a Town Planning Scheme Amendment has been prepared and is available for inspection.

Shire of Mundaring

Town Planning Scheme No. 1-Amendment No. 141.

T.P.B. 853/2/27/1, Pt. 141.

NOTICE is hereby given that the Mundaring Shire Council in pursuance of its powers under the Town Planning and Development Act 1928 (as amended) has prepared a Town Planning Scheme amendment for the purpose of rezoning Glen Forrest Lot 152, Strettle Road, Glen Forrest, from Rural to Special Rural— Landscape Interest, and including relative particulars in Schedule No. 1 of the Scheme Text.

All plans and documents setting out and explaining the amendment have been deposited at Council Offices, 3 Mann Street, Mundaring and will be open for inspection without charge during the hours of 9.00 a.m. to 4.00 p.m. on all days of the week except Saturdays, Sundays and Public Holidays until and including 2 February 1982.

The plans and documents have also been deposited at the office of the Town Planning Department, Perth and will similarly be open for inspection for the same period between the hours of 10 a.m. and 4 p.m.

Any person who desires to make a submission on the amendment should make the submission in writing in the form prescribed by the regulations and lodge it with The Shire Clerk, Mundaring Shire Council, P.O. Box 20, Mundaring W.A. 6073, on or before 2 February 1982.

> M. N. WILLIAMS, Shire Clerk.

TOWN PLANNING AND DEVELOPMENT ACT 1928 (AS AMENDED).

Notice that a Town Planning Scheme Amendment has been Prepared and is Available for Inspection.

Shire of Serpentine-Jarrahdale Town Planning Scheme No. 1—Amendment No. 34.

T.P.B. 853/2/29/1, Pt. 34.

NOTICE is hereby given that the Serpentine-Jarrahdale Shire Council in pursuance of its powers under the Town Planning and Development Act 1928 (as amended) has prepared a Town Planning Scheme amendment for the purpose of amending Table No. 1 —Zoning of the Scheme Text by altering the Use Class "Dwelling House" in the Composite—Stabling for Horses and Residential Zone to P (Permitted Use).

All plans and documents setting out and explaining the amendment have been deposited at Council Offices, Paterson Street, Mundijong and will be open for inspection without charge during the hours of 8.30 a.m. to 4.30 p.m. on all days of the week except Saturdays, Sundays and Public Holidays until and including 4 March 1982.

The plans and documents have also been deposited at the office of the Town Planning Department, Perth and will similarly be open for inspection for the same period between the hours of 10 a.m. and 4 p.m.

Any person who desires to make a submission on the amendment should make the submission in writing in the form prescribed by the regulations and lodge it with The Shire Clerk, Serpentine-Jarrahdale Shire Council, Paterson Street, Mundijong W.A. 6202, on or before 4 March 1982.

L. E. MANN, Shire Clerk.

TOWN PLANNING AND DEVELOPMENT ACT 1928 (AS AMENDED).

Notice that a Town Planning Scheme Amendment has been prepared and is available for inspection.

Shire of Mundaring

Town Planning Scheme No. 1-Amendment No. 150.

T.P.B. 853/2/27/1, Pt. 150.

NOTICE is hereby given that the Mundaring Shire Council in pursuance of its powers under the Town Planning and Development Act 1928 (as amended) has prepared a Town Planning Scheme amendment for the purpose of rezoning Lot 18, McVicar Place, Mt Helena, from Civic and Cultural to Residential.

All plans and documents setting out and explaining the amendment have been deposited at Council Offices, 3 Mann Street, Mundaring and will be open for inspection without charge during the hours of 9.00 a.m. to 4.00 p.m. on all days of the week except Saturdays, Sundays and Public Holidays until and including 2 February 1982.

The plans and documents have also been deposited at the office of the Town Planning Department, Perth and will similarly be open for inspection for the same period between the hours of 10 a.m. and 4 p.m.

Any person who desires to make a submission on the amendment should make the submission in writing in the form prescribed by the regulations and lodge it with The Shire Clerk, Mundaring Shire Council, P.O. Box 20, Mundaring W.A. 6073, on or before 2 February 1982.

> M. N. WILLIAMS, Shire Clerk,

TOWN PLANNING AND DEVELOPMENT ACT 1928 (AS AMENDED).

Notice that a Town Planning Scheme Amendment has been Prepared and is Available for Inspection.

Shire of Swan Town Planning Scheme No. 1— Amendment No. 106.

T.P.B. 853/2/21/1, Pt. 106.

NOTICE is hereby given that the Swan Shire Council in pursuance of its powers under the Town Planning and Development Act 1928 (as amended) has prepared a Town Planning Scheme amendment for the purpose of rezoning Lots 125, 126 and Lot 3, corner Bellevue Road and Robert Street, Bellevue, from General Industry to Private Clubs and Institutions.

All plans and documents setting out and explaining the amendment have been deposited at Council Offices, Great Northern Highway, Middle Swan and will be open for inspection without charge during the hours of 9.00 a.m. to 4.30 p.m. on all days of the week except Saturdays, Sundays and Public Holidays until and including 5 January 1982.

The plans and documents have also been deposited at the office of the Town Planning Department, Perth and will similarly be open for inspection for the same period between the hours of 10 a.m. and 4 p.m.

Any person who desires to make a submission on the amendment should make the submission in writing in the form prescribed by the regulations and lodge it with The Shire Clerk, Swan Shire Council, P.O. Box 196, Midland, W.A. 6056, on or before 5 January 1982.

R. F. COFFEY, Shire Clerk.

TOWN PLANNING AND DEVELOPMENT ACT 1928 (AS AMENDED).

Notice that a Town Planning Scheme Amendment has been Prepared and is Available for Inspection.

Shire of Swan Town Planning Scheme No. 1-

Amendment No. 107.

T.P.B. 853/2/21/1, Pt. 107.

NOTICE is hereby given that the Swan Shire Council in pursuance of its powers under the Town Planning and Development Act 1928 (as amended) has prepared a Town Planning Scheme amendment for the purpose of rezoning Lots 4, 5 and 53, Viveash Road, Midland, from Residential GR5 to Commercial A.

All plans and documents setting out and explaining All plans and documents setting out and explaining the amendment have been deposited at Council Offices, Great Northern Highway, Middle Swan and will be open for inspection without charge during the hours of 9.00 a.m. to 4.30 p.m. on all days of the week except Saturdays, Sundays and Public Holidays until and including 15 January 1982.

The plans and documents have also been deposited at the office of the Town Planning Department, Perth and will similarly be open for inspection for the same period between the hours of 10 a.m. and 4 p.m.

Any person who desires to make a submission on the amendment should make the submission in writing in the form prescribed by the regulations and lodge it with The Shire Clerk, Swan Shire Council, P.O. Box 196, Midland, W.A. 6056, on or before 15 January 1982.

R. F. COFFEY, Shire Clerk.

TOWN PLANNING AND DEVELOPMENT ACT 1928 (AS AMENDED).

Advertisement of Approved Town Planning Scheme Amendment.

Shire of Swan Town Planning Scheme No. 1-Amendment No. 101.

T.P.B. 853/2/21/1, Pt. 101.

1.P.B. 853/2/21/1, Pt. 101. IT is hereby notified for public information, in accord-ance with section 7 of the Town Planning and Develop-ment Act 1928 (as amended) that the Minister for Urban Development and Town Planning approved the Shire of Swan Town Planning Scheme Amendment on 23 November 1981 for the purpose of rezoning portion of Lot 130, Purton Place, Bellevue, from General Industry to Private Clubs and Institutions, as shown on the amending plan adopted by Council on 27 October 1980 and approved by the Minister for Urban Development and Town Planning.

C. GREGORINI,

President.

R. F. COFFEY, Shire Clerk.

TOWN PLANNING AND DEVELOPMENT ACT 1928 (AS AMENDED).

Notice that a Town Planning Scheme Amendment has been Prepared and is Available for Inspection.

> Shire of Wanneroo Town Planning Scheme No. 1-Amendment No. 197.

T.P.B. 853/2/30/1, Pt. 197.

NOTICE is hereby given that the Wanneroo Shire Council in pursuance of its powers under the Town Planning and Development Act 1928 (as amended) has prepared a Town Planning Scheme amendment for the purpose of amending the Scheme Text to include a definition of "Gross Leasable Area", a Schedule for a list of maximum gross leasable area and a Clause bind-ing future development of shopping centres to a specified maximum gross leasable area specified maximum gross leasable area.

All plans and documents setting out and explaining the amendment have been deposited at Council Offices, Shenton Avenue, Joondalup and will be open for inspec-

tion without charge during the hours of 8.45 a.m. to 4.45 p.m. on all days of the week except Saturdays, Sundays and Public Holidays until and including 15 January 1982.

The plans and documents have also been deposited at the office of the Town Planning Department, Perth and will similarly be open for inspection for the same period between the hours of 10 a.m. and 4 p.m.

Any person who desires to make a submission on the amendment should make the submission in writing in the form prescribed by the regulations and lodge it with The Shire Clerk, Wanneroo Shire Council, P.O. Box 21, Wanneroo W.A. 6065, on or before 15 January 1982.

J. D. REIDY-CROFTS, Acting Shire Clerk.

TOWN PLANNING AND DEVELOPMENT ACT 1928 (AS AMENDED).

Advertisement of Approved Town Planning Scheme Amendment.

Shire of Wanneroo Town Planning Scheme No. 5-Amendment No. 1.

T.P.B. 853/2/30/6, Pt. 1.

IT is hereby notified for public information, in accord-ance with section 7 of the Town Planning and Develop-ment Act 1928 (as amended) that the Minister for Urban Development and Town Planning approved the Shire of Wanneroo Town Planning Scheme Amendment on 25 November 1981 for the purpose of amending the Scheme Text by:-

(1) Adding to Clause 5 General Objects:-

(h) To make provision for the reticulation of water throughout the Scheme Area.

(2) Adding to Clause 25 Scheme Costs:

- (f) All costs and expenses of and incidental to the provision of reticulated water throughout the Scheme Area.
- (g) All other costs and expenses which the Council is required to meet in order to implement and complete the Scheme. M. O'BRIEN,

President.

J. D. REIDY-CROFTS, Acting Shire Clerk.

TOWN PLANNING AND DEVELOPMENT ACT 1928 (AS AMENDED).

Advertisement of Resolution Deciding to Prepare a Town Planning Scheme.

Shire of Ravensthorpe Town Planning Scheme No. 4 Southern District Zoning Scheme.

NOTICE is hereby given that the Shire Council of Ravensthorpe on 17 September 1981, passed the following Resolution:-

Resolved that the Council, in pursuance of section 7 of the Town Planning and Development Act 1928 (as amended), prepare the above Town Planning Scheme with reference to an area situ-ate wholly within the Shire of Ravensthorpe and enclosed within the inner edge of the black border on a plan now produced to the Council and marked and certified by the Acting Shire Clerk under his hand dated 17 September 1981, as "Scheme Area Map".

Dated this 24th day of November, 1981.

K. C. WILLIAMS,

Shire Clerk.

BUSH FIRES ACT 1954-1977.

Shire of Manjimup.

PURSUANT to the powers contained in section 33 of The above Act all owners and occupiers of land in the Shire of Manjimup are hereby required on or before 1 December 1981, to clear firebreaks or remove all flammable materials from the land owned and/or occupied by them and thereafter maintain such firebreaks clear of inflammable material until 15 April 1981, with the following requirements.

- Rural Land: 1
 - (a) Firebreaks not less than two (2) metres wide must be provided inside and within 60 metres of the boundaries of all land which is cleared so as to form a continuous break around the holding except where an alternative position is granted.
 - (b) Firebreaks not less than three (3) metres wide must be provided within 60 metres of the boundaries of all land which is uncleared so as to form a continuous access road through the uncleared area.

Firebreaks not less than two (2) metres wide must also be provided in the following positions;

- (c) Inside and along the common boundaries of land which abuts a road reserve on which there is a road formation.
- (d) Within twenty (20) metres and parallel to any boundary of a railway or timber transway reserve.
- (e) Not more than one hundred (100) metres and not less than twenty (20) metres from the perimeter of all buildings and/or haystacks or groups of buildings and/or haystacks situated on the land.

(Note: Landowners wishing to remove flammable materials from road verges require prior Council approval in writing.)

Townsites Land: (Including Residential, Commercial and Industrial Land): In respect of land owned or occupied by you within any townsite or any area subdivided for other purposes, you shall:

- (a) Where the area of land is 2.024 m^2 (approximately $\frac{1}{2}$ acre) or less, remove all flammable material on the land except living standing trees, from the whole of the land, and
- (b) Where the area of land exceeds 2.024 m^2 ($\frac{1}{2}$ acre), provide firebreaks of at least 2 metres wide, immediately inside all external boun-

daries of the land and also immediately surrounding all buildings situated on the land. Where several adjoining lots are held or used by the owner/occupier the firebreaks may be provided inside and along the external boundaries of the group or lot.

Fuel and/or Gas Depots: In respect of land owned by you on which is situated any container normally used to contain liquids or gas fuel, including the land on which any ramp or support is constructed, you shall have the land clear of all flammable materials.

4. Coarse Grain Crops: Prior to the harvesting of all coarse grain crops a three (3) metre firebreak must be constructed around the perimeter and such fire-breaks must be kept free of flammable material until the crop has been harvested.

- 5. Pine Plantations:
 - (a) Firebreaks not less than ten (10) metres in width around the perimeter of land on which pines are planted.
 - (b) Firebreaks not less than six (6) metres in width in such position that no part or com-partment of a pine plantation shall exceed twenty eight (28) hectares in area.

If it is considered for any reason to be impractical to clear firebreaks or remove flammable materials as required by this notice or if natural features render or its duly authorised officer not later than 1 December 1981, for permission to provide firebreaks in alternative positions or to take alternative action to abate fire hazards on the land. If permission is not granted by the Council or its duly authorised officer, you shall comply with the requirements of this notice. If the requirements of this notice are carried out by burning, provisions of the Bush Fires Act, alternative positions must be applied for annually.

Any such application must bear the signature of the Fire Control Officer of the area signifying his agreement to the variation. If permission for variation is not granted the terms of the notice must be complied with. Roadside positions will not be permitted.

The penalty for failure to comply with this notice is a fine of not less than \$10.00 nor more than \$200 in addition to which the Council may have the works carried out and may recover the costs of such works from the owner and/or occupier.

By Order of the Council,

M. DUNN Shire Clerk.

PUBLIC WORKS DEPARTMENT.

Tenders, closing at West Perth at 2.30 p.m. on the dates mentioned hereunder, are invited for the following projects. Tenders are to be addressed to the Minister (either for Works or for Water Resources, as indicated on the tender document)

C/- Contract Office,

Public Works Department,

Dumas House,

2 Havelock Street, West Perth. Western Australia 6005

and are to be endorsed as being a tender for the relevant project.

The highest, lowest, or any tender will not necessarily be accepted.

Contract No.	Project	Closing Date	Tender Documents now available at
22789	Hedland Senior High School—Repairs and Renovations	8/12/81	P.W.D., A.D., South Hedland P.W.D., A.D., Karratha
22801	Broome Sewerage No. 1 Pumping Station Civil Works	8/12/81	P.W.D., West Perth P.W.D., W.S., Kununurra P.W.D., W.S., South Hedland
22807	North Forrestfield Primary School Erection 1982	8/12/81	P.W.D., West Perth
22808	Looma Primary School (Near Derby) New Transportable Toilet Block (Performance Specification)	8/12/81	P.W.D., West Perth P.W.D., A.D., Derby
22809	Gingin Water Supply Filter Unit	15/12/81	P.W.D., West Perth
22810	Walpole Water Supply—Supply and Installation of a fibreglass Reinforce Plastic Water Treatment Unit	15/12/81	P.W.D., West Perth
22811	Manjimup Water Supply 9 000 m ³ reinforced concrete tank	15/12/81	P.W.D., West Perth
22812*	Belmont Senior High School Year 8 and Upper School Block	15/12/81	P.W.D., West Perth

4999

PUBLIC WORKS DEPARTMENT—continued.

Contract No.	Project	Closing Date	Tender Documents now available at
22813†	Geraldton College of Technical and Further Education— Additions Primary Industries and Catering/Hotel Management	22/12/81	P.W.D., West Perth P.W.D., A.D., Geraldton
22814	Buildings Exmouth Hospital Repairs and Renovations	22/12/81	P.W.D., West Perth P.W.D., A.D., Carnaryon Police Station, Exmouth
22815 22816	Woodmans Point (Munster) Camp Mechanical Services North Forrestfield Primary School Erection 1981 Electrical Installation	8/12/81 8/12/81	P.W.D., West Perth P.W.D., West Perth
22817	Belmont Senior High School Year 8 and Upper School Block Electrical Installation	15/12/81	P.W.D., West Perth
22818*	Royal Perth Rehabilitation Hospital Shenton Park Day Hos- pital—Outpatients Building	22/12/81	P.W.D., West Perth
22819 22820	North Forrestfield Primary School Acoustic Ceilings Esperance Boat Harbour Breakwaters Schedule of Rates Con- tract	15/12/81 12/1/82	P.W.D., West Perth P.W.D., West Perth
22821 22822	Helena Valley Primary School Ground Improvements Collie Senior High School Technical and Further Education Facilities Classrooms and Workshop	15/12/81 22/12/81	P.W.D., West Perth P.W.D., West Perth P.W.D., A.D. Bunbury
22823	Geraldton—College of Technical and Further Education Ad- ditions Primary Industries and Catering/Hotel Management Building Electrical Installation Nominated Sub Contract	22/12/81	Clerk of Collie P.W.D., West Perth P.W.D., A.D., Geraldton
ADQ2928	Leeming Primary School Supply and Lay Carpet New Work	8/12/81	P.W.D., A.D., Furniture Office, 2nd Floor, Rm 223 2 Havelock Street West
ADQ2929	Gingin District High School Supply and Lay Carpet	8/12/81	Perth 6005 P.W.D., A.D., Furniture Office, 2nd Floor, Rm 223, 2 Havelock Street, West
ADQ2930	North Mandurah Primary School Supply and Lay Carpet	15/12/81	Perth 6005 P.W.D., A.D., Furniture Office, 2nd Floor, Rm 223, 2 Havelock Street, West
ADQ2931	Castletown Primary School Supply and Lay Carpet Eight Classrooms	8/12/81	Perth 6005 P.W.D., A.D., Furniture Office, 2nd Floor, Rm 223, 2 Havelock Street, West Perth 6005 P.W.D., A.D. District Supervisor, Campion
ADQ2932	Leonora Primary School Supply and Lay Carpet Four Classrooms	8/12/81	 House, 63 Serpentine Road, Albany 6330 P.W.D., A.D., Furniture Office, 2nd Floor, Rm 223 2 Havelock Street, West Perth 6005 P.W.D., A.D., District Supervisor, Campion House, 63 Serpentine Road,
ADQ2933	Safety Bay Primary School Supply and Lay Carpet	8/12/81	Albany 6330 P.W.D., A.D., Furniture Office, 2nd Floor, Rm 223, 2 Havelock Street, West
22824	Point Samson Boat Harbour Stone Cut-off Wall and Bund Wall	12/1/82	Perth 6005 P.W.D., West Perth
22825	Schedule of Rates Contract Mingenew Water Supply 225 m ³ Reinforced Concrete Circular	22/12/81	P.W.D., W.S., Karratha P.W.D., West Perth
22826	Roofed Tank Manjimup Sewerage Reticulation Area No. 4 Gravity Sewers—	12/1/82	P.W.D., W.S., Geraldton P.W.D., West Perth
22827	Schedule of Rates Contract Warwick Centre—Mental Health Services Additions and Alter-	22/12/81	P.W.D., West Perth
22828	ations Walpole Double Brick and Metal Deck Roofed Chemifeed and	12/1/82	P.W.D., West Perth
22829	Pump Station Building of approx. 227 square metres Pemberton— New Police Complex	12/1/82	P.W.D., A.D., Albany P.W.D., West Perth P.W.D., A.D., Bunbury
22830	Esperance Senior High School Technical and Further Education Facilities Workshops and Classrooms	12/1/82	Police Station, Pemberton P.W.D., West Perth P.W.D., A.D., Kalgoorlie
22831	Newman Regional Office Dept. for Community Welfare erection	12/1/82	Clerk of Courts, Esperance P.W.D., West Perth P.W.D., A.D., Karratha P.W.D. A.D., Port Hedland Police Station
22832	Meekatharra Consols Road Dept. for Community Welfare Transportable Accommodation Unit	12/1/82	Police Station, Newman P.W.D., West Perth P.W.D., A.D., Geraldton Mining Registrar,
22833	Geraldton Technical College Additions 1981-Mechanical Ser-	12/1/82	Meekatharra P.W.D., West Perth
22834	vices Esperance Senior High School Technical and Further Education Mechanical Services	22/12/81	P.W.D., A.D., Geraldton P.W.D., West Perth P.W.D., A.D., Kalgoorlie

GOVERNMENT GAZETTE, W.A.

PUBLIC WORKS DEPARTMENT-continued.

Contract No.	Project	Closing Date	Tender Documents now available at
22835	Newman Community Welfare District Office—Mechanical Ser- vices	12/1/82	P.W.D., West Perth P.W.D., A.D., Hedland
22836	Collie Senior High School Technical and Further Education Facilities—Mechanical Services	22/12/81	P.W.D., West Perth P.W.D., A.D., Bunbury
22837	Esperance High School Technical and Further Education Fac- ilities—Electrical Installation Nominated Sub Contract	12/1/82	P.W.D., West Perth P.W.D., A.D., Kalgoorlie Clerk of Courts, Esperance
22838*	Shenton Park—Royal Perth Rehabilitation Hospital Day Hos- pital Out-patients—Electrical Installation Nominated Sub Contract	12/1/82	P.W.D., West Perth
22839	Collie Senior High School Technical and Further Education Facilities—Electrical Installation Nominated Sub Contract	12/1/82	P.W.D., West Perth P.W.D., A.D., Narrogin P.W.D., A.D., Bunbury Clerk of Courts, Collie
22840	Fremantle—John Curtin Senior High School External Repairs and Renovations	22/12/81	P.W.D., West Perth

* Deposit on document \$150.

† Deposit on document \$100.

ACCEPTANCE OF TENDERS

Contract No.	Project	Contractor	Amount
			\$
22795	Yangebup Primary School (Jandakot) Acoustic Ceilings	Architectural Ceiling Systems P/L	14 523
22777	Geraldton—Tarcoola Pump Station Building P.W.D. Country Water Supply	P. S. Chester & Son	67 569
22786	Mount Magnet Water Supply 225 m ³ Reinforced Concrete Tank	Whatley Concrete Construc- tion	17 470.00
22776	Maylands Police Academy Radio Services Building—Com- munications Tower	Southern Cross Machinery Pty. Ltd.	19 193.00
22778	Canning Vale Metropolitan Prison Complex—Work Release Unit	Fletcher Organisation Pty. Ltd.	656 085.00
22753	Esperance Primary School Library Resource Centre and Up- grade Electrical Installation	Esperance Electrical Service	22 280.00
22775	Queen Elizabeth II Medical Centre Waste Processing Plant Building Mechanical Services	Kelvin Industries Pty. Ltd	55 107.00
22781	Yangebup Primary School Erection 1981—Electrical Install- ation	K. & D. Electrics	24 041.00
22791	Collie Sewerage Reticulation Area No. 21 Gravity Sewers	Bunbury Plumbing Services	165 939.40
22780	Warwick High School Stage 2-1981 Electrical Installation	C. W. Norris & Co. Pty. Ltd.	57 740.00

K. T. CADEE, Under Secretary for Works.

PUBLIC WORKS ACT 1902 (AS AMENDED).

Sale of Land.

P.W. 1330/81.

NOTICE is hereby given that His Excellency the Governor has approved under section 29B (1) (a) (i) of the Public Works Act 1902 (as amended) of the sale by public auction of the land hereinafter described, which was compulsorily taken or resumed under that Act for a public work, namely—the Metropolitan Water Supply—Reticulation—Swan View District High Level Tank at Greenmount and has been used for that public work for a period of ten years or more and being no longer required for that work.

Land.

Portion of Swan Location 16 and being part of Lot 225 the land remaining in Certificate of Title Volume 1042 Folio 125 shown more particularly delineated and coloured green on Plan PWD WA 53376.

Dated this 25th day of November, 1981.

K. T. CADEE, Under Secretary for Works.

NAVIGABLE WATERS REGULATIONS.

Swimming Areas.

Harbour and Light Department, Fremantle, 24 November 1981.

ACTING pursuant to the powers conferred by regulation 10A (a) and (b) of the Navigable Waters Regulations, the Harbour and Light Department, by this notice:—

(1) Defines and sets aside the following areas of navigable waters as areas which shall not be used for any purpose other than swimming.

- (a) Fremantle Outer Harbour: Rottnest Island:
 (i) All the waters of Thomson Bay contained between the Board Cottage Jetty and the Main Wharf and extending for a distance of 60 metres eastwards from the sea wall.
 - (ii) All the waters contained within the area known as "the Basin". No boat shall approach within 90 metres of the foreshore within this area.
 - (iii) All the waters contained within the area known as Little Parakeet Bay. No boat shall approach within 60 metres of the foreshore within this area.

- (iv) Those waters of Longreach Bay bounded by lines drawn perpendicular to the foreshore at points 140 metres and 340 metres west of the rocky promontory at the eastern end of the bay, by the fore-shore, and a line drawn parallel to and 30 metres to seaward of the foreshore.
- (v) That area of water known as Marjories Bath at the eastern end of Marjorie Bay and extending in a west-south-westerly direction for a distance of 130 metres from Abraham Point.
- (b) Swan River:
 - Matilda Bay: All that water surrounding (i) the two swimming jetties in Matilda Bay and contained within an area com-mencing at a point on the foreshore 183 metres northwest of the public launch-ing ramp; thence in an 059 degree direction for 45 metres; thence in an 020 degree direction for 146 metres; thence in a 348 degree direction for

262 metres; thence in a westerly direction for tion for 122 metres to the shoreline. The limits of the above area are marked by piles, with notices thereon to advise of the prohibition of entry to boats.

- (ii) Point Walter: All water contained within an area commencing at the Point Walter Jetty and extending for 122 metres up-stream and for a distance of 28 metres into the water.
- (iii) Perth Water: All that water contained within an area commencing at a point on the South Perth foreshore 87 metres north of the Mends Street Jetty; thence extending 22 metres in an easterly direction at right angles to the fore-shore; thence 175 metres in a north-erly direction parallel to the foreshore; thence 22 metres in a westerly direction to the foreshore.
- (iv) Belmont: All that area of water within 65 metres of the foreshore and between a point situated 100 metres upstream of the Belmont Swimming Jetties (Springs) to a point 100 metres down-stream of those jetties.
- (c) Canning River:

All water contained within an area com-mencing at the Deepwater Point Swimming Jetty and extending 188 metres downstream and for distance of 38 metres into the water.

(d) Bunbury-Back Beach:

For a distance of 300 metres along the foreshore to the north of the Bunbury Surf Life Saving Club building situated on the Back Beach, Bunbury and for a distance of 300 metres to the south of the said building and extending 200 metres to seaward from the foreshore.

Entry to this area is prohibited to all vessels with the exception of the two surfboats operated by the Bunbury Surf Life Saving Club—surf-boards and surfskis.

- (e) Shire of Busselton: Dunsborough:
 - (i) All that area of water within 60 metres of the foreshore at Dunsborough between a point on the beach opposite the northern boundary of Lot 16, Hurford Street and Green Street.
 - (ii) All that area of water within 60 metres of the foreshore at Dunsborough be-tween the northern boundaries of Finlayson Street and Beach Road.

(f) Shire of Dandaragan: Jurien Townsite:
(i) All those waters contained within an the area commencing at a point on the foreshore being the prolongation of White Street and extending for a dis-tance of 1000 metres in a southwesterly direction and within 75 metres of the shoreline.

(ii) All those waters contained within an An those waters contained within an area commencing at a point on the foreshore being 50 metres north of the prolongation of Hasting Street and extending for a distance of 400 metres in a southwesterly direction and within 75 metres of the shoreline.

Cervantes Townsite:

- (i) All those waters contained within an area commencing at a point on the foreshore being the prolongation of Talavera Street and extending 360 metres in a northerly direction and within 75 metres of the shoreline.
- (ii) All those waters contained within an area commencing at a point on the foreshore being 50 metres north of the southern end of the public car park at Corrunna Road and extending 550 metres in a southerly direction and within 75 metres of the shoreline.
- Lake Namming:

All those waters from a point on the foreshore being 20 metres south of the southern side of the launching area for a distance of 300 metres in a southerly direction and extending 60 metres into the lake from the mean water level or tree line.

(g) Shire of Dardanup-Collie River:

All that water contained in an area com-mencing at a point 114 metres upstream of the boat launching ramp at Eaton Foreshore Park, thence extending 19 metres in a north-northwesterly direction to the downstream starboard hand marker post, thence approximately 60 metres upstream to the upstream starboard hand marker post, thence 19 metres in a south-southwesterly direction to the foreshore.

(h) Shire of Donnybrook-Balingup:

Glen Mervyn Dam: All the waters of Glen Mervyn Dam contained within an area bounded on the south by the Dam Head and a line drawn between the western end of the Dam Head and the P.W.D. Bench Mark situated 120 metres porth of the eastern end of the 120 metres north of the eastern end of the Dam Head.

(i) Shire of Irwin:

Port Denison Fishing Boat Harbour: All the waters of the Port Denison Fishing Boat Harbour contained between the old historical jetty (ruins) at the western prolongation of William Street to the fishermens service jetty and extending 90 metres to seaward from the forcebore foreshore.

- (j) Shire of Mandurah:
 - (i) All the waters of the Mandurah Estuary contained within the area known as the Robert Day Memorial Pool and extending for a distance of ten metres past the end of the swimming jetties of the Pool.
 - (ii) All that area of water at the area known as Falcon Bay and contained within an area commencing at a point on the foreshore being 50 metres east of a point being the prolongation of the western end of Spinnaway Parade and proceed-ing 150 metres in an easterly direction and within 100 metres of the shore.
- (k) Shire of Northampton:
 - (i) Murchison River: All waters within 18 metres of the Kalbarri foreshore between a point on the foreshore being the pro-longation of Red Bluff Road and extending in a northerly direction along the sand spit foreshore for 300 metres.
 - (ii) All waters within an area commencing at a point on the Kalbarri Townsite foreshore being the prolongation of the boundary between Lots 21 and 22 Grey Street and extending in a northerly direction for a distance of 110 metres to the most northerly point of the rock outcrop, thence in a westerly direction to the sandspit foreshore.

- (iii) Port Gregory: All that water contained within an area commencing at a point on the foreshore 100 metres southeast of the prolongation of Port Street for a distance of 40 metres seaward in a northwesterly direction thence in a southwesterly direction for 200 metres thence in a southeasterly direction back to the foreshore.
- (iv) Horrocks Beach: All water contained within an area extending 390 metres along the foreshore being 170 metres north and 80 metres south of the swimming jetty and extending 60 metres to seaward.
- (1) Shire of Ravensthorpe:

Hopetoun: All that area of water at Mary Anne Haven 90 Metres along the shore and 90 metres offshore bounded on the west by the Hopetoun Jetty and on the east by Mary Anne Point.

(m) Shire of Rockingham-Mangles Bay:

All the waters lying within an area bounded by the prolongation of the western side of Flinders Lane for a distance of 72 metres beyond high water mark, thence in a southwesterly direction to the northern end of the jetty located at the foot of Railway Terrace and thence to the foot of the said jetty.

(n) Shire of Woodanilling-Lake Queerearup:

All that section of water extending from the point of rocks on the east side of the area known as the swimning and picnic area in a northerly direction for 70 metres, then in a westerly direction for 70 metres and then in a southerly direction for 70 metres meeting at a point on the shore.

(2) Prohibits swimming within the following areas of navigable waters:----

- (a) Swan River:
 - (i) All the waters within 50 metres of the Guildford Road Bridge.
 - (ii) All the waters within 50 metres of the Guildford Railway Bridge.
- (b) Shire of Mandurah:
 - (i) All those waters of the Peel Inlet contained within a radius of 50 metres from the navigational arch of the Mandurah Road Traffic Bridge.
 - (ii) All that area of water at the area known as Falcon Bay and contained within an area commencing at a point on the foreshore being the prolongation of the western end of Spinnaway Parade and thence for a distance of 50 metres in an easterly direction and within 100 metres of the shore.
- (c) Shire of Dardanup:

All those waters of the Collie River within 50 metres radius of the boat launching ramp at Eaton which is located approximately 250 metres upstream of the Old Coast Road Bridge.

(d) Shire of Wanneroo:

All those waters within the limits of the Ocean Reef Boat Harbour which are within an imaginary line drawn from the extremity of the western breakwater in a northeasterly direction for 70 metres to the entrance channel port hand marker thence in a south south-easterly direction for 130 metres to the extremity of the northern breakwater.

(3) Revokes all previous notices relating to swimming areas and prohibited swimming areas published in the *Government Gazette* pursuant to the powers conferred by the Navigable Waters Regulations.

C. J. GORDON, Manager.

WESTERN AUSTRALIAN MARINE ACT 1948-1980.

Restricted Speed Areas-Private Pleasure Craft.

Harbour and Light Department, Fremantle, 24 November 1981.

ACTING pursuant to the powers conferred by section 16B of the Western Australian Marine Act the Harbour and Light Department, by this notice:—

(1) Limits the speed of motor boats to that of four (4) knots within the following areas:—

(a) Canning River:

All waters of the Canning River upstream of the old Riverton Bridge.

(b) Harvey Estuary:

All waters south of the ford which extends from the easternmost point of Lot 1990 to Herron Point in the Harvey Estuary.

(2) Limits the speed of motor boats to that of five (5) knots within the following areas:—

- (a) Swan River:
 - (i) From a point 100 metres downstream of the Point Reserve Swimming Jetties to the Bassendean Road Bridge;
 - (ii) From a point 100 metres downstream of the Governor Stirling Jetties to a point 100 metres upstream of those jetties; and
 - (iii) From a point being the starboard hand marker approximately 100 metres upstream of Caversham House and for navigable waters upstream of that point.
 - (iv) Armstrong Spit—From a line drawn between spit posts numbered 33 and 34 and a line between spit posts numbered 30 and 31 as shown on Plan P.W.D. 44106.

Note: Other sections of the Swan River are subject to differing speed restrictions (see 3 (a) and 4 (a)).

(b) Fremantle Fishing Boat Harbour:

All the water contained within the Fremantle Fishing Boat Harbour and including the entrance channel thereof.

- (c) Rottnest Island:
 - (i) Thomson Bay:

All those waters of Thomson Bay bounded by lines drawn from Bathurst Point Lighthouse in a 035° direction for 330 metres to the Duck Rock Light Beacon thence in a 143° direction for 1 265 metres to the eastern beacon of inner Kingston Reef, thence in a 187° direction for 575 metres to the northern end of the Army Jetty.

- (ii) Parakeet, Geordie and Longreach Bays: All the waters of Parakeet, Geordie and Longreach Bays bounded by lines drawn from North Point in a due north direction for 130 metres thence in an easterly direction to Monday Rock Beacon thence south to Bathurst Point Lighthouse.
- (iii) Marjorie Bay, Narrow Neck and Stark Bay:

All the waters of Marjorie Bay, Narrow Neck and Stark Bay southeast of a line commencing at a point 60 metres north of Hayward Cape and thence running in an 064° direction to Crayfish Rock at the northeast end of Stark Bay.

(iv) Parker Point and Porpoise Bay:

All those waters lying to the north and west of a line drawn between Parker Point and Bickley Point. (d) Ocean Reef Boat Harbour:

All the waters contained therein, the limits of which are from the extremity of the western breakwater in a northeasterly direction for 70 metres to the entrance channel port hand marker thence in a south southeasterly direction for 130 metres to the extremity of the northern breakwater.

- (e) Shire of Mandurah:
 - (i) All the waters contained within the Ormsby Street Lagoon from its junction with the Peel Inlet.
 - (ii) All the waters of the Mary Street Lagoon from its junction with the Peel Inlet.
- (f) Shire of Murray:
 - (i) All the waters contained within the Murray River Island Branches known as Wargoorloop, Jeegarnjeejib, Meeyip, Worallgarook, Yunderup, Minjoogup, Little Yunderup and Goongoolup but excluding the main branch known as Coolenup.
 - (ii) All the waters contained within the Yunderup Canals commencing at the inner-most port and starboard markers of the marked entrance channel,
 - (iii) All the waters contained within a point 50 metres downstream of the Ravens-wood Bridge to a point 300 metres upstream of the Ravenswood Bridge.
- (g) Shire of Irwin: Port Denison Fishing Boat Harbour:

Port Denison Fishing Boat Harbour—all of the waters within the Port Denison Fishing Boat Harbour but excluding the gazetted swimming area where boating is prohibited.

(h) Shire of Shark Bay-Monkey Mia:

All that water contained in an area com-mencing 20 metres east of the jetty at Monkey Mia and extending along the foreshore for a distance of 200 metres and extending 300 metres to seaward, with the exception of the dolphin feeding area measuring 50 metres by 40 metres and situated to the west of the boat launching ramp. boat launching ramp.

Entry to the dolphin feeding area is prohibited to all boats.

(i) Town of Bunbury:

That portion of the Port of Bunbury between the seaward end of the Point McLeod Channel and Anglesea Island.

(j) Champion Bay-Geraldton Harbour:

All those waters lying within the Geraldton Inner Harbour and to the west of a line drawn from the northeast end of No. 5 Berth in a direction due north to the West Breakwater.

(k) Carnarvon:

All that area of the water within the Carnarvon Fishing Boat Harbour and including the approach channel from its junction with the main Teggs Channel.

(1) Denmark:

All the waters of the Denmark River.

(3) Limits the speed of motor boats to that of eight knots within the following areas:-

- (a) Swan River:
 - (i) Between the Fremantle Traffic Bridge and a line drawn from Roe Point in a southerly direction to the Bicton Jetty.
 - (ii) Between a line drawn from Roe Point in a 128° direction to the Bicton Swim-ming Jetties and a line drawn from Chidley Point in a 128° direction to the foreshore at Bicton.

Provided that this speed restriction will apply only on Saturdays, Sundays and Public Holidays between 1 October and the following 30 April. (iii) Within the area of water of the Swan River from the Bunbury Railway Bridge upstream to Punt Road, Rivervale, pro-vided that the following condition shall apply:-

That the speed restriction will apply only between the hours of 12.00 and 5.00 p.m. on those Sunday afternoons that the Maylands Yacht Club is conducting races.

- (iv) Between the upstream limit of the A Class Reserve at Maylands to the downstream limit of the water ski area commencing 580 metres upstream of the Garratt Road Bridge:
- (v) From a position 235 metres downstream of the Ascot Swimming Jetties to a posi-tion 100 metres downstream of the Point Reserve Jetties, but excluding the gazetted swimming area at Ascot;
- (vi) From the Bassendean Road Bridge to a point 100 metres downstream of the Governor Stirling Jetties; and
- (vii) From 100 metres upstream of the Governor Stirling Jetties to the starboard hand marker being approximately 100 metres upstream of Caversham House. Note: Other Sections of the Swan River are also subject to differing speed restrictions (see 2 (a) and 4 (a)).
- (b) Fremantle Harbour:
 - (i) Within the Fremantle Harbour. (ii) Within that part of the Fremantle Outer Harbour eastward of an imaginary line extending from the North Mole Light-house to a point where the northern boundary of the Outer Harbour meets the shore of the mainland.
 - (iii) Within 0.8 kilometres radius of the oil refinery jetties at Kwinana.
 - Within 0.8 kilometres radius of the (iv) Rockingham Jetty, situated at the foot of Railway Terrace, Rockingham.
- (c) Canning River:
 - (i) Between Canning Bridge and a line drawn between Point Heathcote and the outer end of Como Jetty.
 - (ii) That area of water between a line That area of water between a fine drawn from a point on the western foreshore 40 metres south of the pro-longation of the southern side of Can-ing Avenue, thence in an 034° direction to the Manning foreshore, and a line drawn from a point on the western fore-hore 175 metres porth of the prolongashore 175 metres north of the prolongation of the northern side of Regent Avenue thence in an 034° direction to the Manning Foreshore at Mount Henry. Provided that no craft shall approach within 50 metres of pile driving and bridge construction plant in the area.
 - (iii) Between 1.00 p.m. and 6.00 p.m. on Saturdays, sunrise to 9.00 a.m. on Sun-days and 2.00 p.m. and 5.00 p.m. on those Public Holidays whilst authorised rowing regattas are in progress—All the waters of the Canning River between Canning Bridge and Mt. Henry Bridge. Provided that this speed restriction shall not apply to vessels used by officials of the W.A. Rowing Associa-tion and used in the conduct of rowing regattas.
 - (iv) On Mondays to Fridays (not including Public Holidays)-All the waters of the Canning River north of a line drawn due east from Deepwater Point to the Manning foreshore and extending to Canning Bridge.

Provided that this speed restriction shall not apply to vessels used by officials of the W.A. Rowing Association and used in the conduct of rowing training.

- (v) Within Bull Creek from its junction with the Canning River.
- (d) Shire of Albany:
 - (i) Emu Point: Within the channel in Oyster Harbour, Albany, between King George Sound and the Emu Point Small Boat Harbour.
 - (ii) Kalgan River: All the waters of the Kalgan River between the Lower Kalgan Bridge and Upper Kalgan Bridge with the exception of the gazetted water ski area.
- (e) Shire of Augusta-Margaret River: Blackwood River:
 - (i) Within the area of Blackwood River lying between the new Alexandra Bridge and the Warner Glen Bridge.
 - (ii) All that water contained within an area commencing at a point 250 metres upstream of the Molloy Island Ferry Crossing and extending downstream for 500 metres.
- (f) Shire of Busselton:
 - (i) Meelup-Cape Naturaliste: Within all the water lying from Cape Naturaliste for 915 metres off-shore to Castle Rock in Geographe Bay.
 - (ii) Geographe Bay—All those waters of Geographe Bay between Castle Rock and Wonnerup Inlet within 100 metres of the foreshore except for the following areas which may be used as water ski take-off and set-down points:—
 - (a) East Busselton: All the waters extending 300 metres to seaward from the foreshore between a point 100 metres west of the foot of Carey Street and a point 100 metres west of the foot of Georgette Street.
 - (b) West Busselton: All the waters contained within an area commencing 100 metres west of the boat launching ramp at the foot of Dolphin Road for a distance of 450 metres west along the foreshore and extending 300 metres to seaward.
 - (c) West Busselton: All the waters contained within an area commencing 50 metres west of the boat launching ramp at Newton Beach for a distance of 450 metres west along the foreshore and extending 300 metres to seaward.
 - (d) Quindalup: All the waters contained within an area commencing at the eastern boundary of Reserve A 46 and continuing for a distance of 200 metres westwards along the foreshore and extending 300 metres seaward.
 - (e) Siesta Park: All the waters contained within an area commencing at the Siesta Park Groyne for a distance 300 metres east along the foreshore and extending 300 metres to seaward.
- (g) Shire of Denmark.
- Nornalup: All the waters of the Frankland River.
- (h) Shire of Dumbleyung:
 - (i) Dumbleyung: Within Lake Dumbleyung with the exception of Reserve 26665 which has been set aside for water skiing and swimming.
 - (ii) Coblinine River: All the waters of the Coblinine River.

- (i) Shire of Gingin:
 - Moore River: All the waters of the Moore River.
- (j) Shire of Greenough:
 - Greenough River: All the waters of the Greenough River except for the water ski area which is located between an imaginary line drawn from a point on the northern foreshore on a bearing of approximately 290 degrees from the southeast corner of Lot 4200, thence across the river to the southern foreshore in a direction of 220 degrees, to a second imaginary line from a point on the northern foreshore due west of the junction of Greenough River Road and Murray Road thence across the river to the southern foreshore in a direction of 180 degrees, as marked by signs.
- (k) Shire of Harvey: Leschenault Inlet:
 - (i) Within the dredged channel leading into the Paris Road boat launching ramp at Australind.
 - (ii) Within the marked channel leading from Leschenault Inlet to the mouth of the Collie River.
 - (iii) Within the Collie River and including the marked entrance channel from Leschenault Inlet.
- (1) Shire of Mandurah: Mandurah Estuary: Between the seaward end of the Breakwaters at Mandurah and the southern end of the Sticks Channel in Peel Inlet with the exception of an area 410 metres in length and 6 metres in width adjacent to the western foreshore of Peel Inlet and immediately upstream of a point 500 metres south of the Mandurah Traffic Bridge. This area has been set aside for authorised boat demonstration and engine testing.
- (m) Shire of Manjimup: Walpole Inlet:
 Within Walpole Inlet and the channel connecting Walpole with Nornalup Inlet.
- (n) Shire of Northampton: Murchison River: All waters of the Murchison River with the exception of the gazetted swimming and water skiing areas.
- (o) Shire of Murray:
 - (i) Murray River: All the waters of the Murray River including the marked entrance channel commencing at the outermost port and starboard markers but excluding the waters contained within the Murray River Island Branches known as Wargoorloop, Jeegarnjeejib, Meeyip, Worallgarook, Yunderup, Minjoogup, Little Yunderup and Goongoolup and excluding the waters contained within a point 50 metres downstream of the Ravenswood Bridge to a point 300 metres upstream of the Ravenswood Bridge.
 - (ii) Serpentine River: All the waters of the Serpentine River including the marked entrance channel commencing at the outermost port and starboard markers.

(4) Limits the speed of motor boats to that of twelve (12) knots within the following areas:—

(a) Swan River:

From a point 200 metres downstream of the Belmont Swimming Jetties (Springs) to the upstream limit of the A Class Reserve at Maylands but excluding the gazetted swimming area at Belmont.

Note: Other sections of the Swan River are also subject to differing speed restrictions (see 2 (a) and 3 (a)).

(5) Revokes all previous notices relating to restricted speed areas for private pleasure craft published in the *Government Gazette* pursuant to the powers conferred by section 16B of the Western Australian Marine Act 1948.

C. J. GORDON, Manager.

WESTERN AUSTRALIAN MARINE ACT 1948-1980.

Restricted Speed Areas-Specific Commercial Craft.

Harbour and Light Department, Fremantle, 24 November 1981.

ACTING pursuant to the powers conferred by section 16B of the Western Australian Marine Act, the Harbour and Light Department, by this notice:-

(1) Limits the speed of specific commercial vessels to that of eight (8) knots within the areas described and being in addition to the general speed restrictions published in the *Government Gazette* edition of 4 December 1981 pursuant to the powers conferred by section 16B of the Western Australian Marine Act:— Swan River:

- (i) All those waters of the Swan River extending for 920 metres downstream of North East Point Walter Spit; and
- (ii) All those waters of the Swan River extending for 920 metres upstream from line intersecting Pelican Point and Concrete Spit.

The restrictions contained in sub-paragraphs (1) (i) and (1) (ii) will apply at all times and are applicable to the following vessels:-

- (i) MV Rottnest Islander II
 (ii) MV Temeraire II
 (iii) MV Islander V
 (iv) MV Katameraire
 (v) MV Western Isle

(2) Revokes the notice relating to the speed of particular commercial vessels published in the Government Gazette edition of 3 August 1979 pursuant to the powers conferred by section 16B of the Western Australian Marine Act.

C. J. GORDON, Manager.

WESTERN AUSTRALIAN MARINE ACT 1948-1980

Restricted Speed Areas-Commercial Craft

Harbour and Light Department, Fremantle, 24 November 1981.

ACTING pursuant to the powers conferred by section 16B of the Western Australian Marine Act the Harbour and Light Department, by this notice:-

(1) Limits the speed of commercial craft to that of five (5) knots within the following areas:—

- (a) Swan River:
 - (i) From a point 100 metres downstream of the Point Reserve Swimming Jetties to the Bassendean Road Bridge;
 - (ii) From a point 100 metres downstream of the Governor Stirling Jetties to a point 100 metres upstream of those istrication and jetties; and
 - (iii) From a point being the starboard hand marker approximately 100 metres up-stream of Caversham House and for navigable waters upstream of that point. Note: Other sections of the Swan River are subject to differing speed restrictions (see 2 (a) and 3 (a)).
- (b) Fremantle Fishing Boat Harbour:

All the water contained within the Fremantle Fishing Boat Harbour and including the entrance channel thereof.

- (c) Rottnest Island:
 - (i) Thomson Bay: All those waters of Thomson Bay bounded by lines drawn from Bathurst Point Lighthouse in a 035° direction for 330 metres to the Duck Rock Light Beacon thence in a 143° direction for 1265 metres to the eastern beacon of inner Kingston Reef, thence in a 187° direction for 575 metres to the northern end of the Army Jetty. Jetty.
 - (ii) Parakeet, Geordie and Longreach Bays: All the waters of Parakeet, Geordie and Longreach Bays bounded by lines

drawn from North Point in a due north direction for 130 metres thence in an easterly direction to Monday Rock beacon thence south to Bathurst Point Lighthouse.

- (iii) Marjorie Bay, Narrow Neck and Stark Bay: All the waters of Marjorie Bay, Narrow Neck and Shark Bay south-east of a line commencing at a point 60 metres north of Hayward Cape and thence running in an 064° direction to Crayfish Rock at the north-east end of Stark Bay.
- (iv) Parker Point and Porpoise Bay. All those waters lying to the north and west of a line drawn between Parker Point and Bickley Point.
- (d) Carnarvon:

All that area of water within the Carnarvon Fishing Boat Harbour and including the ap-proach channel from its junction with the main Teggs Channel.

- (e) Champion Bay-Geraldton Harbour:
 - All those waters lying within the Geraldton Inner Harbour and to the west of a line drawn from the north-east end of No. 5 Berth in a direction due North to the West Breakwater.
- (f) Shire of Irwin-Port Denison Fishing Boat Harbour. All of the waters within the Port Denison Fishing Boat Harbour but excluding the gazetted swimming area where boating is pro-
- hibited. (g) Shire of Mandurah:
 - (i) All the waters contained within the Ormsby Street lagoon from its junction with the Peel Inlet.
 - (ii) All the waters of the Mary Street lagoon from its junction with the Peel Inlet.

(h) Ocean Reef Boat Harbour:

All the waters contained therein, the limits of which are from the the extremity of the western breakwater in a northeasterly direc-tion for 70 metres to the entrance channel port hand marker thence in a south southeasterly direction for 130 metres to the extremity of the northern breakwater.

(i) Shire of Shark Bay-Monkey Mia:

All that water contained in an area com-mencing 20 metres east of the jetty at Monkey Mia and extending along the foreshore for a distance of 200 metres and extending 300 metres to seaward, with the exception of the dolphin feeding area measuring 50 metres by 40 metres and extend to the west of the heat 40 metres and situated to the west of the boat launching ramp. Entry to the dolphin feeding area is prohibited to all boats.

Limits the speed of commercial craft to that (2)of eight (8) knots within the following areas:-

- (a) Swan River:
 - (i) Between the Fremantle Traffic Bridge and a line drawn from Roe Point in a southerly direction to the Bicton Jetty. Note: See separate notice for further restrictions in respect of specific commercial craft.
 - (ii) Within the area of water of the Swan River from the Bunbury Railway Bridge upstream to Punt Road, Rivervale, pro-vided that the following condition shall apply.

That the speed restrictions will apply only between the hours of 12 noon and 5 p.m. on those Sunday afternoons that the Maylands Yacht Club is conducting races;

(iii) Between the upstream limit of the "A" Class Reserve at Maylands to the downstream limit of the water ski area com-mencing 580 metres upstream of the Garratt Road Bridge.

- (iv) From a position 235 metres downstream of the Ascot Swimming Jetties to a position 100 metres downstream of the Point Reserve Jetties, but excluding the gazetted swimming area at Ascot.
- (v) From the Bassendean Road Bridge to a point 100 metres downstream of the Governor Stirling Jetties; and
- (vi) From 100 metres upstream of the Governor Stirling Jetties to the starboard hand marker being approximately 100 metres upstream of Caversham House.
- (vii) Between a line drawn from Roe Point in a 128° direction to the Bicton Swimming Jetties and a line drawn from Chidley Point in a 128° direction to the foreshore at Bicton.

Provided that this speed restriction will apply only on Saturdays, Sundays and Public Holidays between 1 October and the following 30th April.

Note: Other sections of the Swan River are also subject to differing speed res-trictions (see 1 (a) and 3 (a)).

- (b) Canning River:
 - (i) Between Canning Bridge and a line drawn between Point Heathcote and the outer end of Como Jetty.
- (c) Fremantle Harbour:
 - (i) Within the Fremantle Harbour.
 - (ii) Within that part of the Fremantle Outer Harbour eastward of an imaginary line extending from the North Mole Light-house to a point where the northern boundary of the Outer Harbour meets the shore of the mainland.
 - (iii) Within 0.8 kilometres radius of the oil refinery jetties at Kwinana.
 - (iv) Within 0.8 kilometres radius of the Rockingham Jetty situated at the foot of Railway Terrace, Rockingham.
- (d) Shire of Mandurah: Mandurah Estuary:

Between the seaward end of the Break-waters at Mandurah and the southern end of the Sticks Channel in Peel Inlet with the exthe sticks Channel in Peel Inlet with the ex-ception of an area 410 metres in length and 6 metres in width adjacent to the western foreshore of Peel Inlet and immediately up-stream of a point 500 metres south of the Mandurah Traffic Bridge. This area has been set aside for authorised boat demonstration and engine testing.

- (e) Shire of Murray:
 - (i) Murray River: All the waters of the Murray River including the marked entrance channel commencing at the outermost port and starboard markers.
 - (ii) Serpentine River: All the waters of Serentrance channel commencing at the outermost port and starboard markers.
- (f) Shire of Northampton: Murchison River: All waters of the Murchison River with the exception of the gazetted swimming and water skiiing areas.
- (g) Shire of Busselton-Geographe Bay:

All those waters of Geographe Bay between Castle Rock and Wonnerup Inlet within 100 metres of the foreshore except for the following areas which may be used as water ski take-off and set-down points.

- (i) East Busselton: All the waters extend-ing 300 metres to seaward from the foreshore between a point 100 metres west of the foot of Carey Street and a point 100 metres west of the foot of Georgette Street.
- (ii) West Busselton: All the waters contained within an area commencing 100 metres west of the boat launching ramp at the foot of Dolphin Road for a

distance of 450 metres west along the foreshore and extending 300 metres to seaward.

- (iii) West Busselton: All the waters con-tained within an area commencing 50 metres west of the boat launching ramp at Newton Beach for a distance of 450 metres west along the foreshore and extending 300 metres to seaward.
- (iv) Quindalup: All the waters contained within an area commencing at the east-ern boundary of Reserve A46 and con-tinuing for a distance of 200 metres westwards along the foreshore and extending 300 metres seaward.
- (v) Siesta Park: All that water contained within an area commencing at the Siesta Park Groyne for a distance 300 metres east along the foreshore and extending 300 metres to seaward.
- (h) Shire of Augusta-Margaret River: Blackwood River:

All that water contained within an area commencing at a point 250 metres upstream of the Molloy Island Ferry Crossing and ex-tending downstream for 500 metres.

Limits the speed of commercial craft to that of (3)twelve (12) knots within the following area-

(a) Swan River:

From a point 200 metres downstream of the Belmont Swimming Jetties (Springs) to the upstream limit of the A Class Reserve at Maylands but excluding the gazetted swimming area at Belmont.

Note: Other Sections of the Swan River are also subject to differing speed restrictions (see 1 (a) and 2 (a)).

Revokes all previous notices relating to res-(4)tricted speed areas for commercial craft published in the *Government Gazette* pursuant to the powers conferred by section 16B of the Western Australian Marine Act.

> C. J. GORDON, Manager.

NAVIGABLE WATERS REGULATIONS.

Water Ski Areas.

Harbour and Light Department, Fremantle, 24 November 1981.

ACTING pursuant to the powers conferred by Regulation 48A of the Navigable Waters Regulations, the Harbour and Light Department by this notice:----

(1) Defines and sets aside the following areas of navigable waters for the purpose of water skiing and orders that bathing shall be prohibited therein:

Ocean Areas.

(a) Esperance Bay:

All waters within a line commencing at a point 320° 215 metres from the breakwater light, thence in a 210° direction for 600 metres, thence in a 120° direction to the breakwater.

Again from the previously mentioned point $320^{\circ} 215$ metres from the breakwater light 120° for a distance of 140 metres to the breakwater extension.

This water ski area is closed during shipping operations and to all craft other than those engaged in water skiing at all times.

(b) Geographe Bay:

All the waters of Geographe Bay between Castle Rock and Wonnerup Inlet excepting the following:

That area of water from a point on the foreshore 100 metres west of the (i) boat launching ramp at the foot of Dolphin Road to a point on the foreshore 100 metres west of the foot of Carey Street and for a distance of 2 000 metres to seaward.

- (ii) All the waters within 300 metres of shore providing that the following areas may be used as take off and setdown points:
 - (a) East Busselton: All the waters extending 300 metres to seaward from the foreshore between a point 100 metres west of the foot of Carey Street and a point 100 metres west of the foot of Georgette Street.
 - (b) West Busselton: All the waters contained within an area commencing 100 metres west of the boat launching ramp at the foot of Dolphin Road for a distance of 450 metres west along the foreshore and extending 300 metres to seaward.
 - (c) West Busselton: All the waters contained within an area commencing 50 metres west of the boat launching ramp at Newton Beach for a distance of 450 metres west along the foreshore and extending 300 metres to seaward.
 - (d) Quindalup: All the waters contained within an area commencing at the eastern boundary of Reserve A 46 and continuing for a distance of 200 metres westwards along the foreshore and extending 300 metres seaward.
 (e) Siesta Park: All that water
 - (e) Siesta Park: All that water contained within an area commencing at the Siesta Park Groyne for a distance 300 metres east along the foreshore and extending 300 metres to seaward.
- (c) Mandurah:

All the waters contained within an area commencing at a point on the foreshore at the prolongation of the northern side of Adonis Street thence in a northwesterly direction for a distance of 150 metres, thence in a southwesterly direction 150 metres from and parallel to the foreshore for a distance of 750 metres, thence in a northwesterly direction for a distance of 400 metres, thence in a northeasterly direction for a distance of 950 metres, thence in a southeasterly direction for a distance of 550 metres to a point on the foreshore 200 metres northeast of the initial starting point.

- (d) Safety Bay:
 - (i) All the waters seaward of an area commencing on the foreshore at a point opposite the southern boundary of Lot 244, Safety Bay Road, and extending along the foreshore for 180 metres in a southerly direction.
 - (ii) Seaward of an area commencing on the foreshore at the access way to the beach at Hanretty Street and extending along the foreshore for 180 metres in a southerly direction.
 - (iii) Seaward of an area commencing on the foreshore at the access way to the beach at Summons Way and extending along the foreshore for 180 metres in a southerly direction.
 - (iv) Seaward of an area commencing on the foreshore at the access way to the beach at Bates Way and extending along the foreshore for 275 metres in a southerly direction.
- (e) Shoalwater Bay:

All the waters seaward between a point on the foreshore 45 metres north of Boundary Road and Cape Peron but that no boat or skier shall approach within 90 metres of the shore except between the point on the foreshore 45 metres north of Boundary Road and a point 275 metres in a northerly direction which shall be the take-off area.

- (f) Fremantle Outer Harbour:
 - (i) Rottnest Island—Thomson Bay: Commencing at a point 15 metres east of the Army Jetty, thence in an 045° direction for 610 metres thence easterly to Phillip Rock, thence in a south-southwesterly direction to Phillip Point provided that no boat or skier shall approach within 45 metres of the foreshore except at the take-off area 60 metres in width and situated immediately eastwards of the above commencement point.
 - (ii) Coogee: All the waters of Cockburn Sound contained within an area measuring 75 metres along the foreshore and extending 370 metres to seaward and situated immediately south of the Anchorage Abattoir, Coogee.
 - (iii) Jervois Bay: All the waters of Cockburn Sound contained within an area commencing at a point on the foreshore 75 metres south of the "Alacrity" wreck, thence extending 310 metres in a westerly direction, thence 370 metres in a southerly direction, thence 245 metres in an easterly direction, thence 270 metres in a northerly direction, thence Provided that no boat or skier shall approach within 60 metres of the shoreline except at the take-off area and which extends 100 metres along the foreshore from the point of commencement.
 - (iv) Kwinana: All the waters of Cockburn Sound contained within an area commencing at a point on the foreshore being the prolongation of the southern side of Weld Street, Kwinana, and extending 310 metres to seaward; thence 370 metres in a southerly direction parallel to the foreshore; thence 245 metres in an easterly direction; thence 270 metres in a northerly direction parallel to the foreshore; thence easterly to the shore. Provided that no boat or skier shall approach within 60 metres of the shoreline except at the take-off area and which extends 100 metres along the foreshore south of the aforesaid starting point.
 - (v) Palm Beach: All the waters of Cockburn Sound contained within an area commencing at a point on the foreshore 75 metres west of the Palm Beach Boat Launching Ramp (west); thence in a northerly direction for 750 metres; thence in a westerly direction for 840 metres; thence in a southeasterly direction for 950 metres to a point on the foreshore 210 metres west of the boat launching ramp.
 - (g) Shire of Wanneroo Whitfords-Mullaloo:

All that water contained within an area commencing at a point on the foreshore 300 metres north of the Pinnaroo Point Boat Launching Ramp, thence extending seawards towards Flat Rock for a distance of 400 metres, thence in a north-northwesterly direction for 1 450 metres thence in an easterly direction for 700 metres to a finishing point on the foreshore 400 metres south of the Mullaloo Surf Life Saving Clubhouse.

Provided that no boat or skier shall approach within 100 metres of the foreshore in this area except within the take-off area and which extends for 150 metres north of the abovementioned point of commencement.

Provided also that on Saturdays, Sundays and Public Holidays water skiing in this area shall not take place after 12 noon.

(h) Port Denison:

From a point at the foot of the new eastern breakwater in a direction of 280° for a distance of 70 metres thence in a northerly direction for $\frac{1}{2}$ kilometre, thence in an easterly direction towards the shore but so that no boat or skier shall approach within 60 metres of the foreshore except at the take-off area adjacent to the new eastern breakwater and then 70 metres along the foreshore in a northerly direction.

(i) Champion Bay-Geraldton Harbour:

That area of water in Geraldton Inner Harbour which has been dredged to 9.8 metres RL bounded by a line from the eastern end of No. 1 berth to the East Breakwater light thence to the NE end of No. 5 berth so how-ever that no boat or skier shall approach closer than 60 metres from any berth.

Skiers operating in this area must keep clear of cargo vessels approaching or leaving the harbour berths. With the absence of beach take-off areas skiers are advised that take-off and landings must be confined to deep water.

(i) Shire of Northampton-Port Gregory: Shire of Northampton—Port Gregory: All waters between a line commencing at a point on the foreshore .8km southeast of the Port Gregory jetty and extending in a south-erly direction to the reef and a line com-mencing at a point on the foreshore 1.5 km southeast of the Port Gregory jetty and ex-tending in a southerly direction to the reef. Provided that no boat or skier shall within 20 metres of the beach or reef except for landing or take-off purposes.

for landing or take-off purposes.

- (k) Shire of Exmouth:
 - (i) Learmonth: All that water contained within an area commencing at a point on the foreshore 260 metres south of the ramp adjacent to the old "Potshot" operations jetty (Lat. 22° 11' 30" S. Long. 114° 05' 00" E. approximately); thence due east for 305 metres; thence due north for 520 metres; thence due west for approximately 305 metres to the foreshore.
 - (ii) Exmouth: All the water contained with-Exmouth: An the water contained with-in an area commencing at a point on the foreshore of Exmouth Gulf in Latitude 21° 58' S. Longitude 114° 07.8' E. thence in a due east direction for 1.25 km, thence due south for 1.25 km, thence due west to the foreshore.
- (1) Port of Dampier:

All the waters contained between East Intercourse Island foreshore from the causeway to the point situated 1 675 metres to the northeast and seaward in a southerly direction for a distance of 380 metres to the north side of the Hamersley Iron small boat harbour inner channel excluding the confines of the small boat harbour.

(m) Port Walcott-Cossack-Butchers Inlet:

All that water contained within an area commencing 50 metres northeast of the Cos-sack boat launching ramp and extending 600 metres along the foreshore in a northeasterly direction and for a distance of 300 metres into the water.

Inland Waters.

- (n) Swan River:
 - (i) All the waters from a position 580 metres upstream of the Garratt Road Bridge and extending upstream to a position 235 metres downstream of the Ascot Swimming Jetties. This area is set aside for the training of members of Barefoot Division of the W.A. Water Ski Association only and is not to be used for public water skiing.
 - (ii) Between a line from a spit post at or about the centre of Belmont Park Race-course due east to the bank and a line between the two chimneys of the Swan between the two chimneys of the Swan Portland Cement Works on southern bank and the chimneys of the brick-works on the northern bank. This area shall not be used for water skiing bet-ween the hours of 12 noon and 5 p.m. on those Sunday afternoons that the Maylands Yacht Club is conducting races.

(iii) Between a line drawn from the south-Between a line drawn from the solut-western extremity of Heirisson Island to a point on the South Perth foreshore 600 metres west of the prolongation of Ellam Street, South Perth, and a line drawn from a point on Heirisson Island 375 metres upstream from the north end of the southern Causeway span to a point on the Victoria Park foreshore a point on the Victoria Park foreshore a point on the Victoria Park foreshore 580 metres upstream from the south end of the southern Causeway span. This area is set aside for the teaching and training of competition skiing by members of the Western Australian Water Ski Association.

Water Ski Association. WATER SKIERS ARE CONFINED TO THE FOLLOWING SWAN RIVER AREAS ON SATURDAYS, SUNDAYS AND PUBLIC HOLIDAYS. AT ALL OTHER TIMES WATER SKIING IS PERMITTED ON ALL WATERS OF THE SWAN RIVER DOWNSTREAM OF THE NARROWS BRIDGE WITH THE EXCEPTION OF GAZETTED SPEED LIMIT AREAS AND SUB-JECT TO THE PROVISIONS OF THE NAVIGABLE WATERS REGULA-TIONS. TIONS.

- (iv) Within a line extending 460 metres in a westerly direction from the pro-longation of Jutland Parade, Dalkeith; thence 800 metres in a north-north-westerly direction to the beacon on Karrakatta Bank, thence in an east-northeasterly direction to the shore but so that no boat or skier shall approach within 90 metres of the shore other than in an area extending 305 metres along the foreshore from the said pro-longation of Jutland Parade which shall be the take-off area.
- (v) From the prolongation of Osborne Parade 305 metres from shore in an easterly direction in a direct line to the southeast end of the Claremont Jetty, thence in a southerly direction for 675 metres and then 305 metres in our output direction to a southerly direction a westerly direction to meet the shore at the foot of Forrest Street.
 - This water ski area shall be a deep water take-off only.
- (vi) Between all that area of water within 305 metres of the shore for a distance of 610 metres to the northwest of Chidley Point, thence in the same direction for a further 230 metres tapering to 230 metres of the shore at the northwesterly extremity of the area, but so that no boat or skier shall approach within 60 metres of the shore except at Chidley Point.
- (vii) All the waters of the Swan River contained within an area bounded on the north by an imaginary line drawn from Bricklanding Pile to North Point Wal-ter Spit thence to the extremity of Point Walter Spit and bounded on the south by the foreshore between the extremity of Point Walter Spit and a limit of ski area sign situated on the foreshore 536 metres southeast of the Point Walter Jetty but so that no boat or skier shall approach within 60 metres of the Point Walter Jetty or within 76 metres of the

foreshore between the jetty and a fur-ther limit of ski area sign situated 285 metres southeast of the jetty.

(viii) Within a line extending 475 metres from Heathcote Point, Applecross, in a northeasterly direction, thence in a northwesterly direction for 230 metres; thence southwesterly for 1 070 metres and thence due south to the shore, but within 90 metres of the shore except within an area on the foreshore extend-ing for 150 metres in a southwesterly

direction from Heathcote Point as a take-off area, between the hours of 8 a.m. and 2 p.m. on Saturdays and Sundays.

- (ix) Within a line extending from the groyne at Mill Point, South Perth in a westerly direction for 455 metres; thence in a south-southwesterly direction for 1 525 metres to the Pelican Rocks Beacon; thence in a northeasterly direction for 1 370 metres to a point on the foreshore, being the prolongation of Judd Street, South Perth, so that no water skier shall approach within 45 metres of the foreshore except at the take-off area.
- (x) Within a radius of 340 metres from a point on the foreshore 70 metres downstream from the Queen Street Jetty, South Perth.

This site is reserved for commercial ski schools only.

- (o) Canning River:
 - (i) Every day, whether rowing regattas are taking place or not—All the waters of the Canning River between a line drawn 100 metres downstream, and parallel to, a line joining Fifth Avenue at Rossmoyne and Salters Point and a line drawn between a point on the western foreshore 175 metres north of the prolongation of the northern side of Regent Avenue thence in an 034° direction to the Manning foreshore at Mount Henry but excluding Bull Creek and so that no boat or skier shall approach within 60 metres of the southern foreshore at Rossmoyne between Bull Creek and a point on the foreshore 100 metres downstream of Fifth Avenue or within 60 metres of the foreshore of Aquinas Bay from the foot of Sulman Avenue to a sign on the foreshore on the eastern side of Mount Henry.

All water skiing within this area shall be in an anti-clockwise direction and no person shall engage in water skiing except between the hours of 9.00 a.m. and sunset.

This water ski area shall be for deep water take-off only.

(ii) On Saturdays, Sundays and Public Holidays whilst rowing regattas are not in progress and in addition to the area defined in subparagraph (i)—All the waters of the Canning River between a line drawn 100 metres upstream and parallel to Canning Bridge and a line drawn from a point on the western foreshore 40 metres south of the prolongation of the south side of Canning Avenue thence in a 034° direction to the Manning foreshore, but so that no boat or skier shall approach within 60 metres of the western foreshore between a point 100 metres upstream of Canning Bridge and Deepwater Point or between Queens Road and that point on the foreshore 40 metres south of the prolongation of the southern side of Canning Bridge and Deepwater Point or between Queens Road and that point on the foreshore 40 metres south of the prolongation of the southern side of Canning Avenue.

No water ski take-off or landing shall be permitted from the Manning foreshore between a point 100 metres upstream of Canning Bridge and Mt. Henry Bridge except from a point on the foreshore being 73 metres south of the prolongation of the southern side of Edgewater Road and extending for 100 metres in a southerly direction along the foreshore.

All water skiing within this area shall be in an anti-clockwise direction and no person shall engage in water skiing except between the hours of 9.00 a.m. and sunset.

- (iii) On Saturdays, Sundays and Public Holidays whilst authorised rowing regattas are in progress the area defined in subparagraph (ii) shall not be used by water skiers except during those hours between 9.00 a.m. and sunset which do not conflict with the holding of rowing regattas the hours of which have been duly authorised by the Harbour and Light Department.
- (iv) Mondays to Fridays (not including public holidays)—in addition to the area defined in sub paragraph (i) all the waters of the Canning River between a line drawn from Deepwater Point due east to the Manning foreshore and a line drawn from a point on the Western foreshore being a point 40 metres south of the prolongation of the southern side of Canning Avenue, thence in an 034° direction to the Manning foreshore, but so that no boat or skier shall approach within 60 metres of the western foreshore between Queens Road and that point on the foreshore 40 metres south of the prolongation of Canning Avenue, Mt. Pleasant.

No water ski take-off or landing shall be permitted from the Manning foreshore between a line drawn due east from Deepwater Point and Mt. Henry Bridge except from a point on the foreshore being 73 metres south of the prolongation of the southern side of Edgewater Road and extending for 100 metres in a southerly direction along the foreshore.

All water skiing within this area shall be in an anti-clockwise direction and no person shall engage in water skiing except between the hours of 9.00 a.m. and sunset.

The area of water immediately north of the above water ski area and to Canning Bridge is gazetted with an 8 knot speed limit.

- (p) Shire of Murray:
 - (i) Peel Inlet: All waters lying within an area commencing at a point in Latitude 32° 35′ 30″ S. Longitude 115° 44′ 30″ E. (approximately), being the pile beacon to mark the western extremity of the Yunderup Canals approach channel, thence due south for 800 metres, thence due north for 800 metres, thence due east for 400 metres to the starting point.
 - (ii) Harvey Estuary: All that water within an area commencing at a single pile situated 420 metres east of the Dawes-ville boat launching ramp; thence in an 060° direction for 1 750 metres; thence in a 184° direction for 1 750 metres; thence in a 249° direction for 700 metres; thence in a 325° direction for 1 350 metres to the starting point.
- (q) Town of Albany—Oyster Harbour: Within a radius of 1 350 metres from a point situated on the eastern limit of Albany townsite boundary and extending for a distance of 50 metres into the water from the eastern foreshore of Emu Point channel in a southerly direction to a point 110 metres north of the rock known locally as Ringbolt Rock.

(r) Shire of Albany—Kalgan River: All that portion of the Kalgan River bounded on the south by a line drawn westward from the northern boundary of Plantagenet Location 517 and extending northwards to a line drawn eastwards from the Southern boundary of Plantagenet Location 241.

This area has been set aside for use by the West Australian Water Ski Association and is under the control of the Albany Water Ski Club. (s) Shire of Augusta-Margaret River:

(i) Augusta: All the waters lying within the Hardy Inlet known as the Deadwater.

(ii) Blackwood River: All that portion of the Blackwood River for 1000 metres north and 930 metres south of the area known as Twinehams Bend and situated approximately 15 kilometres north of Augusta townsite.

- (t) Bunbury—Koombana Bay:
 - (i) Point McLeod: All that area of water from a point off the North West end of the groyne in the McLeod Point Channel 290 metres due north thence 180 metres west thence 290 metres south and thence 180 metres east.
 - (ii) Ocean Cut (Power House): All that area of water from a point on the northwest corner of the power house wall in a northwest direction for 100 metres, thence in a northeast direction for 1 400 metres, thence in a southeast direction for 200 metres to meet the shoreline.

This area is not suitable for water skiing during on-shore winds.

(u) Shire of Carnarvon:

Gascoyne River: All that portion of the northern arm of the Gascoyne River from the mouth four km approximately upstream known as "Dwyers Leap".

- (v) Shire of Cranbrook:
 - (i) Lake Poorarecup: All the waters of Lake Poorarecup with the exception of an area on the eastern shore measuring 200 metres along the shore and 183 metres into the water set aside as a swimming area and defined by markers.
 - (ii) Lake Unicup: All that area of water within lines extending from surveyed peg E50 on the northwest shore of the lake in a southeasterly direction for 134 metres, thence in a northwesterly direction for approximately 134 metres.
 - (iii) Lake Nunijup: All of the waters of Lake Nunijup with the exception of a swimming area contained within a radius of 137 metres from a marker post erected at the easternmost corner of Reserve 29175.
- (w) Shire of Dandaragan:

Lake Namming: All the waters of Lake Namming with the exception of an area on the eastern shore being that area for a distance 300 metres south of the launching area and 60 metres from the mean water level or tree line which is set aside as a swimming area and defined by markers.

- (x) Shire of Denmark: Wilsons Inlet:
 - (i) All that area of water defined and coloured red on Lands and Surveys Department registered plan Miscellaneous 351.
 - (ii) All the water in the vicinity of Rudgyard Beach and contained within an area commencing at the southernmost extremity of Black Point; thence in a southerly direction for 410 metres thence in a westerly direction for 1190 metres; thence in a northerly direction for 365 metres to the southern extremity of Rabbit Island; thence in an easterly direction for 1100 metres; thence in a northerly direction to the shoreline.
- (y) Shire of Dumbleyung:

Lake Dumbleyung: All that area of Lake Dumbleyung contained within Reserve 26665, with the exception of an area commencing 9 metres south-east of the launching ramp and extending 45 metres southeast by 33 metres north which is set aside as a swimming area and defined by markers. (z) Shire of Greenough:

- Greenough River—From an imaginary line drawn from a point on the northern foreshore on a bearing of approximately 290 degrees from the southeast corner of Lot 4200, thence across the river to the southern foreshore in a direction of 220 degrees, to a second imaginary line from a point on the northern foreshore due west of the junction of Greenough River Road and Murray Road thence across the river to the southern foreshore in a direction of 180 degrees, as marked by signs. Providing however that this area is set aside for slalom skiing only on the slalom course marked by buoys.
- (za) Shire of Harvey:
 - (i) Lake Preston: All the waters of Lake Preston within an area commencing at a point on the western foreshore being the Water Ski Club Building; thence 1.5 kilometres due north; thence 1.1 kilometres due east; thence 2 kilometres due south; thence 1.1 kilometres due west; thence 0.5 kilometres north to the starting point. Provided that no boat or skier shall approach within 60 metres of the forethe within this error error to the

Provided that no boat or skier shall approach within 60 metres of the foreshore within this area except at the take-off area and which extends for 250 metres north and south of the Ski Club Building. Logue Brook Dam: All the waters of

(ii) Logue Brook Dam: All the waters of Logue Broom Dam contained within an area extending from the Dam Head to the northern end of the saddle embankment—a distance of approximately 2590 metres. The width of the area is approximately 245 metres in the centre of the Dam, and the boating public and water skiers are advised that in view of the numerous submerged and semi-submerged tree stumps on the shoreline they should not approach the shoreline except at the recognised takeoff and landing areas. These take-off areas are situated at the northern end of the saddle embankment and on the southern foreshore approximately 965 metres upstream of the Dam Head.

No boat or water skier shall approach within 50 metres of the swimming area which is marked by a post at each end and situated at the southern end of the saddle embankment.

The rotation of all water skiing on the Dam shall be in an anti-clockwise direction.

(zb) Shire of Katanning:

Ewlyamartup Lake: All the water of Ewlyamartup Lake with the exception of an area on the western shore of the Lake measuring 90 metres along the shore and 76 metres into the water set aside as a swimming area and defined by markers.

(zc) Shire of Northampton:

Murchison River: All that portion of the Murchison River contained within an area bounded on the west by a line drawn across the river in a northerly direction from a point on the southern foreshore 90 metres east of the boat slipway situated opposite Kalbarri Lot 189 and on the east by a line drawn across the river in a northerly direction from a point on the southern foreshore 550 metres upstream of the said slipway, provided that no boat or skier shall approach within 60 metres of the southern foreshore.

(zd) Shire of Wagin:

Norring Lake: All the water of Norring Lake with the exception of the area set aside for speedboat racing and the area to the north of the reserve No. 19772 measuring 122 metres in a northerly direction from the most easterly point of the reserve and 244 metres due westerly to the foreshore set aside as a swimming area and defined by markers. 4 December 1981.]

(ze) Shire of Waroona:

Waroona Dam—All the waters of the dam lying east and south of the water tower to points marked by signs delineating the extremities of the area in which skiing is permitted.

- (zf) Shire of West Arthur:
 - (i) Lake Towerrinning: All the waters of Lake Towerinning leased to the Shire of West Arthur with the exception of an area set aside as a swimming area and defined by markers commencing at the survey peg on the shore at the junction of reserve 4016 and Wellington Location 2098 and extending along the foreshore in a southerly direction for a distance of 244 metres thence in a westerly direction out into the lake for a distance of 90 metres, thence in a northerly direction for a distance of 244 metres, thence in an easterly direction for 90 metres, finishing at the aforementioned survey peg.
 - (ii) Lake Queerarup: All the waters of Lake Queerarup leased to the Shire of Woodanilling with the exception of an area set aside as a swimming area extending from the point of rocks on the east side of the area known as the swimming and picnic area in a northerly direction for 70 metres, then in a westerly direction for 70 metres and then in a southerly direction for 70 metres meeting at a point on the shore.
- (zg) Shire of Wyndham/East Kimberley:

All those waters of Lake Kununurra situated upstream of the diversion dam on the Ord River commencing at the eastern boundary of an area known as ski beach, thence in an easterly direction for a distance of 700 metres to a marker buoy adjacent to the pump station, thence in a southerly direction for a distance of 140 metres to a position marked by a buoy, thence in a westerly direction for a distance of 1 100 metres to a position marked by a buoy, thence in a northerly direction for a distance of 140 metres to a position marked by a buoy, thence in an easterly direction for a distance of 300 metres to the western boundary of the area known as ski beach, but so that no boat or skier shall approach within 45 metres of the foreshore on the northern side or 150 metres of the foreshore on the southern side with the exception of an area measuring 100 metres in width which is set aside as a take off and landing area and marked by signs on the foreshore known as ski beach.

It shall be a condition of this area that no person shall ski outside the area bounded by buoys and that all skiing conducted shall be in a clockwise direction.

(2) Imposes as a condition of water skiing in any of the abovementioned areas of navigable waters that every person engaged therein shall conform with the rules of the West Australian Water Ski Association for the time being in force.

(3) Revokes all previous notices relating to Water Ski areas published in the *Governmennt Gazette* pursuant to the powers conferred by regulation 48A of the Navigable Waters Regulations.

> C. J. GORDON, Manager,

NAVIGABLE WATERS REGULATIONS.

Water Ski Area.

Harbour and Light Department, Fremantle, 26 November 1981.

ACTING pursuant to the powers conferred by regulation 48A of the Navigable Waters Regulations the Harbour and Light Department, by this notice, defines and sets aside the following area of navigable waters for the purpose of water skiing and orders that bathing shall be prohibited therein:—

Geraldton Inner Harbour:

That water of Geraldton Inner Harbour between the Geraldton Yacht Club Jetty and the prolongation of Phelps Street, Geraldton and extending for a distance of 100 metres to seaward of the foreshore.

Provided that this gazettal shall apply only between the hours of 1030 and 1400 on Sunday 6 December 1981 and the usage of the area is restricted to water ski racing vessels.

C. J. GORDON, Manager.

P.W. 3663/81.

Public Works Act 1902 (as amended)

LAND RESUMPTION

Port of Fremantle—Inner Harbour Extension

NOTICE is hereby given, and it is hereby declared, that the several pieces or parcels of land described in the Schedule hereto, being all in the North Fremantle District, have, in pursuance of the written approval and consent of His Excellency the Governor, acting by and with the advice of the Executive Council, dated the 25th day of November 1981, been set apart. taken, or resumed for the purposes of the following public work, namely, Port of Fremantle–Inner Harbour Extension.

And further notice is hereby given that the said pieces or parcels of land so set apart, taken, or resumed are marked off and more particularly described on Plan, P.W.D., W.A., 52064, which may be inspected at the Office of the Minister for Works, Perth.

And it is hereby directed that the said lands shall vest in Her Majesty for an estate in fee simple in possession for the public work herein expressed, freed and discharged from all trusts, mortgages, charges, obligations, estates, interests, rights-of-way or other easements whatsoever.

SCHEDULE

No. on Plan P.W.D., W.A. No. 52064	Owner or Reputed Owner	Description	Area
	Isadore Samuel Emanuel	Being those portions of North Fremantle Town Lots 32, 33, 36 and 37 as shown coloured brown as a R.O.W. on plan 1592 and being the land remaining in Certificate of Title Volume 190 Folio 111 and as is shown more particularly delineated and coloured green on plan P.W.D., W.A. 52064	729 m²

Certified correct this 5th day of November, 1981.

ANDREW MENSAROS, Minister for Works. R. TROWBRIDGE, Governor in Executive Council.

Dated this 25th day of November, 1981.

M.R.D. 41/25-72

Main Roads Act 1930-1977; Public Works Act 1902-1974

NOTICE OF INTENTION TO TAKE OR RESUME LAND

THE Minister for Works hereby gives notice, in accordance with the provisions of Section 17 (2) of the Public Works Act 1902–1974, that it is intended to take or resume under Section 17 (1) of that Act, the pieces or parcels of land described in the Schedule hereto and being all in the Canning District, for the purpose of the following public works, namely, widening Albany Highway—Nicholson Road Junction, and that the said pieces or parcels of land are marked off on Plan M.R.D., W.A., 7925–80–1, which may be inspected at the Office of the Commissioner of Main Roads, Waterloo Crescent, East Perth.

SCHEDULE

No.	Owner or Reputed Owner	Occupier or Reputed Occupier	Description	Area (approx.)
1.	Houghton Holdings Ltd	Houghton Holdings Ltd	Portion of Canning Location 5 and being Lot 71 on Deposited Plan 2188 (Certificate of Title Volume 352 Folio 14)	90 m²
2.	Houghton Holdings Ltd	Houghton Holdings Ltd	Portion of Canning Location 5 and being Lot 72 on Deposited Plan 2188 (Certificate of Title Volume 347 Folio 133)	80 m²
3.	Houghton Holdings Ltd	Houghton Holdings Ltd	Portion of Canning Location 5 and being Lot 73 on Deposited Plan 2188 (Certificate of Title Volume 376 Folio 195)	75 m²
4.	Houghton Holdings Ltd	Houghton Holdings Ltd		102 m²
5.	Houghton Holdings Ltd	Houghton Holdings Ltd		102 m²
6.	Houghton Motor House Ltd.	Houghton Motor House Ltd.		102 m²
7.	Houghton Motor House Ltd.	Houghton Motor House Ltd.		102 m²

NB: Items 6 & 7 of this notice supersede Items 11 & 12 of the notice published in the *Government Gazette* of January 23 1981, Page 421.

Dated this 2nd day of December, 1981.

D. R. WARNER, Secretary, Main Roads.

M.R.D. 42/168-B

Main Roads Act 1930–1977; Public Works Act 1902–1974

NOTICE OF INTENTION TO TAKE OR RESUME LAND

THE Minister for Works hereby gives notice, in accordance with the provisions of Section 17(2) of the Public Works Act 1902–1974, that it is intended to take or resume under Section 17(1) of that Act, the pieces or parcels of land described in the Schedule hereto and being all in the Irwin and Greenough District, for the purpose of the following public works, namely, the widening and realignment of Brand Highway, and that the said pieces or parcels of land are marked off on Department of Lands and Surveys Original Plans 14655 to 14661 inclusive and 14729 to 14731 inclusive, Diagrams 83668 to 83671 inclusive and Plan M.R.D., W.A., 7825–149, which may be inspected at the Office of the Commissioner of Main Roads, Waterloo Crescent, East Perth.

SCHEDULE

No.	Owner or Reputed Owner	Occupier or Reputed Occupier	Description	Area (approx.)
1.	Montana Pty. Ltd	Montana Pty. Ltd	Portion of Victoria Location 2791 (Certificate of Title Volume 1498 Folio 857)	4 812 m²
2.	Margaret Winifred Milner Three undivided fourth shares	M. W. Milner	Portion of Victoria Location 2397 (Certificate of Title Volume 1498 Folio 853)	3 590 m²
3.	Margaret Jane Dawson One undivided fourth share	M. J. Dawson	Portion of Victoria Location 2397 (Certificate of Title Volume 1498 Folio 853)	3 590 m²
4.	John Douglas Thomas and Loretta Helene Thomas		Portion of Victoria Location 2337 (Certificate of Title Volume 1498 Folio 852)	6 579 m²
5.	Montana Pty. Ltd		Portion of Victoria Location 2779 (Certificate of Title Volume 1498 Folio 856)	6 596 m²
6.	John Maurice Burton	J. M. Burton	Portion of Victoria Location 2398 (Certificate of Title Volume 813 Folio 100)	4 721 m²
7.			Portion of Victoria Location 1745 (Certificate of Title Volume 1134 Folio 964)	1 023 m²

SCHEDULE—continued

No.	Owner or Reputed Owner	Occupier or Reputed Occupier	Description	Area (approx.)
8.	Doray Nominees Pty. Ltd.	Doray Nominees Pty. Ltd.	Portion of Victoria Location 2461 (Certificate of	1 927 m²
9.	Mervyn Desmond Schulze & Janet Elizabeth Schulze	M. D. & J. E. Schulze	Title Volume 1544 Folio 505) Portion of Victoria Location 2246 (Certificate of Title Volume 1250 Folio 22)	975 m²
10.	Mervyn Desmond Schulze & Janet Elizabeth Schulze	M. D. & J. E. Schulze	Portion of Victoria Location 1287 and being part of Lot 1 on Diagram 54410 (Certificate of Title Volume 1516 Folio 671)	1·096 ha
11.	Mervyn Desmond Schulze & Janet Elizabeth Schulze	M. D. & J. E. Schulze	Portion of Victoria Location 281 and being part of Lot 3 on Diagram 54534 (Certificate of Title Volume 1516 Folio 673)	3 956 m²
12.	The Grange Pty. Ltd. and Meedo Pty. Ltd.	Hon Minister for Works (Purchaser vide Caveat B914740)	Portion of Victoria Location 1287 (Certificate of Title Volume 1516 Folio 674)	1∙004 7 ha
13.	The Grange Pty. Ltd. and Meedo Pty. Ltd.	Hon Minister for Works (Purchaser vide Caveat B914740)	Portion of Victoria Location 281 (Certificate of Title Volume 1516 Folio 674)	1·447 4 ha
14.	Hayden George Bygrave	Hon Minister for Works (Purchaser vide Caveat	Portion of Victoria Location 270 (Certificate of Title Volume 1048 Folio 314)	2 202 2 ha
15.	Hayden George Bygrave	(Purchaser vide Caveat	Portion of Victoria Location 442 (Certificate of Title Volume 345 Folio 145A)	3.098 2 ha
16.	William James Muhs	B975104) W. J. Muhs	Portion of Victoria Location 1143 (Certificate of Title Volume 1498 Folio 865)	761 m²
17.	Richard William Vincent Two undivided fourth shares	R. W. Vincent	Portion of Victoria Location 10915 (Certificate of Title Volume 1416 Folio 893)	3 m ²
18.	Claire Arrol Vincent One undivided fourth share	C. A. Vincent	Portion of Victoria Location 10915 (Certificate of Title Volume 1416 Folio 893)	3 m ²
19.	Ronald Valentine Arrol Oldham One undivided fourth share	R. V. A. Oldham	Portion of Victoria Location 10915 (Certificate of Title Volume 1416 Folio 893)	3 m²
20.	William James Muhs	W. J. Muhs	Portion of Victoria Location 212 (Memorial Book XXVII 800)	1 892 m²
21.	Property Acquisitions and Leasing Company Ltd.	Hon Minister for Works (Purchaser vide Caveats C50922 and C50924)	Portion of Victoria Location 1405 (Certificate of Title Volume 1498 Folio 827)	1 949 m²
22.	John Vivian Rowland Ex- ecutor of the Will of Vivian George Rowland	J. V. Rowland	Portion of Victoria Locations 316, 365, 450, 540, 683, 1243 and 1247 and the whole of the said land being Lot 1 on Plan 7284 (Certificate of Title Volume 1549 Folio 878)	1 155 m²
23.	Property Acquisitions and Leasing Company Ltd.	Hon Minister for Works (Purchaser vide Caveats C50922 and C50924)	Portion of Victoria Location 683 (Certificate of Title Volume 1498 Folio 839)	2 924 m²
24.	Property Acquisitions and Leasing Company Ltd.		Portion of Victoria Location 540 (Certificate of Title Volume 1498 Folio 838)	3 789 m²
25.	William James Muhs		Portion of Victoria Location 888 and being Lot 2 on Diagram 55781 (Certificate of Title Vol- ume 1530 Folio 937)	2 050 m ²
26.	John Lawrence Sheldon and Dorothy Merle Sheldon	Hon Minister for Works (Purchaser vide Caveat B908628)	Portion of Victoria Location 888 and being Lot 1 on Diagram 55781 (Certificate of Title Volume 1530 Folio 936)	6 887 m²
27.	William John Campbell and Helen Margaret Campbell	W. J. & H. M. Campbell	Portion of Victoria Location 1248 (Certificate of Title Volume 1498 Folio 842)	3 833 m ²
28.		~ ~ ~ ~ ~ ~ ~ ~ ~ ~ ~ ~ ~ ~ ~ ~ ~ ~ ~ ~		2 020 m ²
29.	William John Campbell and Helen Margaret Campbell	W. J. & H. M. Campbell		2 215 m²
30.	William John Campbell and Helen Margaret Campbell	W. J. & H. M. Campbell	Portion of Victoria Location 1670 (Certificate of Title Volume 1498 Folio 859)	4 814 m²
31.		Morbro Finance Services Ltd.	Portion of Victoria Location 2361 (Certificate of Title Volume 838 Folio 94)	1 564 m²
32.	Hugh Alexander McNeill and Mary Pringle Mc-	H. A. & M. P. McNeill		1·851 1 ha
33.	Neill Alexander Peter MacDon- ald Morris and Olga Anne Morris	A. P. M. & O. A. Morris	Portion of Victoria Location 1022 (Certificate of Title Volume 1498 Folio 848)	7 104 m²
34.		H. A. & M. P. McNeill	Portion of Victoria Location 1203 (Certificate of Title Volume 1498 Folio 843)	3 954 m²
35.	David James Stinton and Barbara Kaye Stinton, Leslie Bruce Quarter- maine and Beverley Jean-	D. J. & B. K. Stinton and L. B. & B. J. Quartermaine	Portion of Victoria Location 1716 (Certificate of Title Volume 1498 Folio 846)	2 140 m ²
36.	ette Quartermaine Pirau Pty. Ltd	Pirau Pty. Ltd	Portion of Victoria Location 2780 (Certificate of	7 106 m²
37.	Christopher James Norrish and Mary Lina Norrish	C. J. & M. L. Norrish	Title Volume 1498 Folio 847) Portion of Victoria Location 1869 (Certificate of Title Volume 1239 Folio 667)	1111 m²

SCHEDULE—continued

No.	Owner or Reputed Owner	Occupier or Reputed Occupier	Description	Area (approx.)
38.	Christopher James Norrish	C. J. & M. L. Norrish	Portion of Victoria Location 1496 (Certificate of	2 213 m ²
39.	and Mary Lina Norrish John Maurice Burton	J. M. Burton	Title Volume 322 Folio 47) Portion of Victoria Locations 2811, 1714 and 2327 (Certificate of Title Volume 1525 Folio 007)	8 124 m²
40.	Richard Barry Whitehair Vigers	R. B. W. Vigers	Portion of Victoria Location 2318 (Certificate of Title Volume 1498 Folio 851)	2 003 m ²
41.	Ormond Nominees Pty. Ltd. and Brian Francis O'Meara	Ormond Nominees Pty. Ltd. & B. F. O'Meara	Portion of Victoria Location 4512 (Certificate of Title Volume 1498 Folio 855)	14 m²
42.	Edith Merle Clinch	E. M. Clinch	Portion of Victoria Locations 165, 164, 163, 936, 544, 302 and 204 (Certificate of Title Volume 1463 Folio 669)	1∙0463 ha
43.	Lorna Jessie Duncan and Alexander Wickliffe Williams	L. J. Duncan & A. W. Williams	Portion of Victoria Location 172 (Certificate of Title Volume 1144 Folio 210)	1 378 m ²
44.	Colin Richard Woodard	C. R. Woodard	Portion of Victoria Location 166 (Certificate of Title Volume 1545 Folio 782)	926 m ²
45.	Colin Richard Woodard	C. R. Woodard		2 858 m ²
46.	McKechnie Nominees Pty. Ltd.	McKechnie Nominees Pty. Ltd.	Portion of Victoria Location 169 (Certificate of Title Volume 1578 Folio 721)	2 953 m²
47.	Phillip John Monaghan & Sally Monaghan		Portion of Victoria Location 170 (Certificate of Title Volume 1498 Follo 733)	2 678 m²
48.	Brown Tops Pty. Ltd	Brown Tops Pty. Ltd	Portion of Victoria Location X8 (Certificate of Title Volume 1411 Folio 801)	1 868 m²
49.	Weston Holdings Pty. Ltd.	Weston Holdings Pty. Ltd.	Portion of Victoria Location X7 (Certificate of Title Volume 559 Folio 162)	1 594 m²
50.	Greenough-On-Sea Hold- ings Pty. Ltd.	Greenough-On-Sea Hold- ings Pty. Ltd.	Portion of Victoria Location 2466 (Certificate of Title Volume 1525 Folio 239)	2 585 m²
51.	Greenough-On-Sea Hold- ings Pty. Ltd.	Greenough-On-Sea Hold- ings Pty. Ltd.	Portion of Victoria Locations 695, 956, 1458, 1924, 2317 and 2798 being part of Lot 1 on Plan 9329 (Certificate of Title Volume 592 Folio 46A)	25 m ²
52.	John Stewart Cream and Ronald Joseph Verdun	W. E. S. Cream (Purchaser vide Caveat B525286)		7 359 m²
53.	Cream Brian Gardner Motors Pty.		Portion of Victoria Location 2476 (Certificate of Title Volume 1541 Folio 463)	2 471 m²
54.	Ltd. Noel Anthony Edwards. Sandra Ann Edwards and Bradia Constance Johns	Ltd. N. A. & S. A Edwards and B. C. Johns	Portion of Victoria Location 2211 (Certificate of Title Volume 1535 Folio 781)	2 591 m ²
55.	and Marlene Lynne Mor-	A. K. & M. L. Morcombe	Portion of Victoria Locations 761 and 796 (Cert- ificate of Title Volume 1598 Folio 096)	4 706 m²
56.	combe William James Muhs	W. J. Muhs	Portion of Victoria Location 1248 (Certificate of Title Volume 1598 Folio 095)	1 367 m²

Dated this 2nd day of December 1981.

D. R. WARNER, Secretary, Main Roads.

WATER BOARDS ACT 1904-1979.

Bunbury Water Board. Proposed Loan (No. 53) of \$400 000.

NOTICE is hereby given that the Bunbury Water Board proposes to borrow the sum of four hundred thousand dollars (\$400 000) by the sale of debentures from the Commonwealth Savings Bank, Stephen Street, Bunbury.

Payment of interest and repayment of principal are to be made by 19 equal half yearly instalments with a final instalment at the end of 10 years. (The equal half yearly instalments are the same as would be required if the loan had a currency of 15 years.) The bank is prepared without commitment, to consider re-negotiation of the amount outstanding at the expiration of the initial 10 year period.

Details of the proposed works were advertised in the *Government Gazette* of 4th and 11th September 1981 and in the *South Western Times* newspaper on 3rd and 10th September 1981.

P. J. USHER,

Mayor. W. J. CARMODY, Town Clerk.

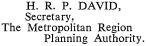
5014

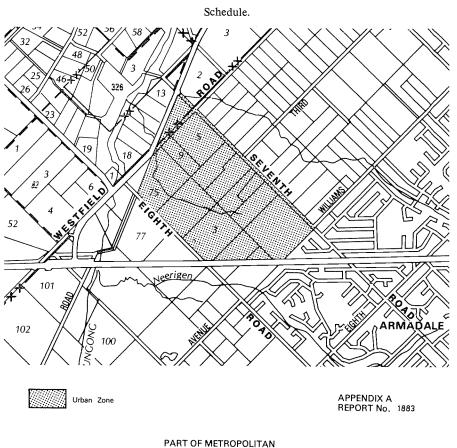
METROPOLITAN REGION SCHEME.

Clause 27 Amendment.

Amendment No. 416/27; File 812-2-22-3.

IT is hereby notified for public information that the Metropolitan Region Planning Authority at its meeting held on 28 October 1981 resolved in accordance with the provisions of Clause 27 of the Metropolitan Region Scheme to transfer land bounded by Westfield Road, Seventh Road, Armadale Road and Eighth Road, in the Town of Armadale, from the urban deferred zone to the urban zone and as more clearly identified in the Schedule hereto.





REGION SCHEME MAP No. 24

METROPOLITAN WATER SUPPLY, SEWERAGE AND DRAINAGE BOARD.

Metropolitan Main Drainage.

Notice of Intention.

M.W.B. 489993/73; D12.005.

NOTICE is hereby given, pursuant to section 20 of the Metropolitan Water Supply, Sewerage, and Drainage Act 1909-1981 of the intention of the Board to undertake the construction of the following works, namely:—

Woodlupine Brook and Winifred Road Branch Drains-Relocation 1981/82-Wattle Grove.

Shire of Kalamunda.

Description and locality of proposed works:

Works comprise the relocation and upgrading of a section of both the Woodlupine Brook and Winifred Road Branch Drains and will be carried out in the district of Wattle Grove, generally between Hale Road, Sheffield Road, St. John Road and Hardey Road. The finished drains will be of the open earth type and will be located within drain reserve 37115 as shown on plan M.W.B. 17774.

The relocated and upgraded section of Woodlupine Brook Branch Drain will nominally have, a base width of 3.5 metres, side slopes of one vertical to one and one quarter horizontal, depths varying from 1.7 to 2.5 metres and a total length of approximately 1 020 metres.

The relocated and upgraded section of Winifred Road Branch Drain will nominally have, a base width of 1.0 metre, side slopes of one vertical to one and one half horizontal, depths varying from 1.5 to 2.5 metres and a total length of approximately 340 metres.

Works will include the construction of 5 reinforced concrete drop structures, levee banks, berm drains, fencing, bank protection, the connection of existing drains and restoration and reinstatement where required, and will be complete with all apparatus and things connected therewith.

Trust Fund:

Actual construction will take place in or adjacent to, the following properties:— Reserve 37115, Lots 27 to 37 inclusive and Lot 5 Hale Road and Lots 50 to 55 inclusive and Lot 58 St. John Road.

The purpose for which the proposed works are to be constructed:

For the improved disposal of surplus water within the district of Wattle Grove.

The times and place at which the plan may be inspected:

At the office of the Board, Metropolitan Water Centre, 629 Newcastle Street, Leederville, for one month on and after 4 December 1981 between the hours of 9.30 a.m. and 3.30 p.m.

H. J. GLOVER, Commissioner.

NOTE.

Sections 19, 21 and 22 of the Metropolitan Water Supply, Sewerage, and Drainage Act 1909-1981 provide that any local authority or person interested may lodge a written objection with the Board against the construc-tion or provision of the proposed works, within one month after the date of publication of the above notice.

After the period for receipt of objections has expired, and the objections, if any, have been met by amend-ment of the proposal or are, in the general public interest, not sufficient to cause the proposals to be amended, the Governor may make an order, a notice of which is published in the *Government Gazette*, authorising the Board to carry out the construction or provision of the proposed works provision of the proposed works.

TOWN OF CLAREMONT. STATEMENT OF RECEIPTS AND PAYMENTS FOR THE YEAR ENDING 30 JUNE 1981.

Receipts. \$ 878 054 12 575 10 136 178 405 237 634 56 999 18 235 10 387 99 589 ····· ····· Fines Interest on Investments Other Revenue \$1 502 014 Total Receipts Payments. Administration: \$ 164 893 13 691 223 266 107 030 24 536 Staff Members Debt Service Road Construction Road Maintenance ••••• ••••• · • • • · • • • Maintenance: 44 975 346 673 99 807 85 178 43 933 115 958 34 535 ····· ····· ···· ···· Sanitation Town Planning Building Control Lil Pla Of Do Al

Town Planning						34 535	
Building Control						10 139	
Library						61 732	
Plant Machinery and To	ols					1 790	
Office Equipment						13 650	
Donations and Grants						32 105	
All Other Expenditure		••••				82 332	
Tot	al Pay	ments				\$1 506 223	
SUMMARY.							
	SUM	1MAR	Y.				
	SUM	1MA R	Y.			\$	
Bank Balance 1/7/1980	SUM	1MAR	Y.			\$ 2 295	
Bank Balance 1/7/1980 Add Receipts 1980/81			Y.			•	
	••••					2 295 1 502 014	
	••••					2 295	

Balance 30/6/1981 (Overdraft)

BALANCE SHEET AS AT 30 JUNE 19	81.
--------------------------------	-----

Current Assets.

						\$
					•····	210
Reserve Fund Contra						643
Disaster Relief Reserve					••••	643
Long Service Leave Re						7 462
M.W.S.S. and D.B Sev	verage	Work	S			6 599
Claremont Football Club):					
Prov. for Seating						470
Committee Room						730
Pavilion Additions				•···•		897
Sundry Debtors:						
Rates						137 362
Chargeable Works	••••					26 831
C.C.C.C. Loan	••••		•····			1 000
		••••				1 938
Claremont Bowling	Club					415
Parking Fund			••••			12 515

Non-current Assets.

					\$
Cash at Bank					46 890
Term Deposit					38 884
Oval Levy				••••	9 240
Loan Capital-Cash at Bank					13 943
Superannuation Fund Reserve					160
Superannuation Fund Reserve					1 547
Deferred	i Ass	sets.			193 335
Fixed Assets.					
D. 11.11.					727 441
Furniture Fixtures and Fit	tinge				38 708
Plant Machinery and Tools		••••			35 429
Motor Vehicles					122 747
G 11 G					106 772
Course II Do I					14 709
					7 381
Lake Claremont	••••		••••		
Claremont Oval			••••		35 758
Aquatic Centre					174 959
Parking Area—Leura Ave	nue	•••••			127 695
Devon Road R.O.W					4 057
				-	

Current Liabilities.

Total Assets

		1 914
	1	62 337
Disaster Relief Reserve Fund		643
Long Service Leave Reserve Fund		7 462
-		

Non-current Liabilities.

Trust Funds .					 	 107 530
Superannuation						 160
Superannuation	Fund	Reserve	A/c.	2	 	 1 547

			Deferred	l Liabi	lities.		
Long	Service	Leave	Accrued			 	58 997
Loan	Liabiliti	es				 	1 307 364
		-	fotal Lia	bilities		 	\$1 547 954

SUMMARY.

Total Assets	 	 	1 897 370 1 547 954
Municipal Account Surplus	 	 	\$349 416

We hereby certify that the figures and particulars included in the accompanying statements of account of the Town of Clare-mont for the twelve months ended 30 June 1981 are correct. B. H. HOUSTON, Mayor.

\$1 897 370

\$

¢

D. H. TINDALE, Town Clerk.

We report having examined the books and accounts of the Town of Claremont, also compared the Statement of "Receipts and Payments" and "Adjustment Account" for the year ended 30 June 1981, and "Balance Sheet" as at 30 June 1981, and the accompanying statements and found same to be correct and in accordance with the Books, Accounts and Documents produced.

R. B. TWOGOOD, Auditor.

1.1.1.1.1

\$1 914

P. D. EASTWOOD, Auditor.

SHIRE OF CORRIGIN. STATEMENT OF RECEIPTS AND PAYMENTS, YEAR ENDING 30 JUNE 1981.

Receipts.

	Rec	eipis.				ċ
						\$
						221 531.34
Licences						105 043.84
Government Grants						67 050.00
Central Road Trust Fund	l					109 970.00
Commonwealth Formula (Grant			••••		99 774.00
Income from Property .						50 114.41
Sanitation Charges .						1 426.20
Cemetery						16.00
Other Fees						1 049.00
All Other Revenue						72 039.95
Tota	1 Reco	eipts				\$728 014.74
	Pav	ments.				
A duato interation .	r uj					\$
Administration:						
						79 366.01
						4 729.86
						84 898.18
Public Works and Servic	es					282 904.21
Buildings:						
						10 775 06
36.1 4				•••••		10 775.96 59 604.61
Maintenance	····	n ¹¹	••••			110.08
Water Supply-Windmills			••••			
Reticulation of Reserves-	Maii	itenan	ce		••••	25.31
	• • • •	••••			••••	1 559.76
	••••	••••	••••	••••	••••	11 881.08
	••••	••••		•••••	•••••	1 106.03
	· • • •	••••	••••			1 990.72
Cemeteries	····	· • • •	••••			255.17
Plant, Machinery and To	ols				••••	89 759.83
Materials		••••			••••	3 208.61
Payment to M.R.D. Trust	Func				••••	92 194.00
Donation and Grants						1 637.36
Transfer to Reserve Fu		• • • •	••••			6 000.00
All Other Works and Ser	vices		· • • •		••••	1 432.53
All Other Expenditure			••••			5 429.51
						\$738 868.82
10ta	il Pay	ments	••••	••••		\$138 808.82
	SUM	MAR	Υ.			*
						\$
Credit Balance as at 1/7	/1981					16 156.29
Receipts as per Statemer						728 014.74
steering as per statemen	••					
						744 171.03
Payments as per Stateme	ent					738 868.82
- systems as per stateme						

BALANCE SHEET AS AT 30 JUNE 1981.

....

Balance as at 30/6/1981

			1330131				\$
Current Assets							24 984.99
Non-current Asse	ts					•····	60 574.79
Deferred Assets		•···•			• · · ·	• • • •	119 222.06
Fixed Assets	••••		•	••••			1 284 855.27
	Tot	al A	ssets			5	61 489 637.11
		L	iabilitie	s.			
							\$
Current Liabilities							36 261.38
Non-current Liabi							20 349.71
Deferred Liabilitie							520 143.48
	Tot	al Li	abilitie	s			\$576 754.57
		SU	MMAI	RY.			\$
Total Assets		••••			••••	••••	1 489 637.11 576 754.57
Total Liabilities							310 134.31
Municipal Accum	ulation	Acc	ount				\$912 882.54

We hereby certify that the figures and particulars given above are correct. T 37 TTTT

E. V. HILL, Shire President	
J. L. HALE, Shire Clerk	

\$5 302.21

I have audited the books of the Shire of Corrigin for the year ended 30 June 1981. In my opinion the Balance Sheet and the related Financial Statements are prepared on a basis consistent with the Local Government Act Accounting Directions and present a true and fair view of the state of affairs of the Shire of Corrigin as at 30 June 1981.

P. D. ANDREWS, Auditor, State Audit Department.

SHIRE OF KATANNING.

STATEMENT OF RECEIPTS AND PAYMENTS FOR THE YEAR ENDED 30 JUNE 1981.

Receipts.

		-				\$
Rates						361 004
Licences						153 496
Government Grants		•				411 242
Income from Proper	ty					275 436
Sanitation Charges .						55 653
Fines and Penalties .					••••	373
Cemetery Receipts .						1 535
Vermin Receipts		••••		••••		21
Other Fees				••••	••••	5 799
Refunds			••••			211 542
All Other Revenue						129 576
Contribution to Loar	Repay	ments				102 232
						\$1 707 909
		Paymen	ts.			
Administration:		•				\$
Stoff						132 576

Administration.							φ
Staff							132.576
Members							11 212
							251 749
Public Works and S							362 161
Parks, Gardens and		eation	Grou	nds			158 113
Building Maintenand			••••	••••			126 338
Building Construction	n .						31 378
							12 309
						••••	37 897
		••••					2 685
			••••	••••	••••	••••	4 453
		••••					11 814
			••••	••••		••••	5 613
		••••	••••	• • • •		••••	14 001 9 032
		••••	••••	••••			4,433
		()	 A 110 es				3 040
Public Works Overl			Alloca		••••		36 845
Plant, Machinery and				••••	••••	••••	17 547
Materials (Not All		1)		••••	••••		132 182
Payments to M.R.I Donations and Gra			••••	••••			4 511
		đe	••••			••••	9 700
Transfer to Reserve All Other Expendi		us		••••	••••		42 969
		••••	••••	••••	••••	••••	220 819
Refutius				••••			220 017
							\$1 643 377
						-	
		SUM	MARY	ζ.			
							\$
Debit Balance at 1/	7/80						31 856
Receipts 1980/81 .							1 707 909

Debit Balance Receipts 198		1/7/80 	 	 	 31 856 1 707 909
Payments 198	0/81		 	 	 1 676 053 1 643 377
					Cr. \$32 676

BALANCE SHEET AS AT 30 JUNE 1981. Assets.

	A	.55015.				\$			
Current Assets Non-current Assets Deferred Assets Reserve Fund Contra	·····				 	89 380 346 291 655 949 34 256			
Fixed Assets	tal Ass	sets			····	1 886 020 \$3 011 896			
	Lia	bilities				\$			
Current Liabilities Non-current Liabilities Deferred Liabilities	····· ····	 	 	 		198 805 82 521 1 358 488			
To	tal Lia	bilities	••••	••••		\$1 639 814			
SUMMARY. \$									
Total Assets Total Liabilities	 			 		3 011 896 1 639 814			
Municipal Accumulatio	n A/c					\$1 372 082			

We hereby certify that the figures and particulars included in the accompanying Statements of Account of the Shire of Katan-ning for the twelve (12) months ended 30 June 1981 are correct. R. S. ANDERSON, President.

T. S. RULAND, Shire Clerk.

We report having examined the books and accounts of the Shire of Katanning, also compared the Statement of Receipts and Payments of the Municipal Fund and Loan Capital Fund for the twelve (12) months ended 30 June 1981 and the Balance Sheet as at that date, and found same to be correct and in accordance with the Books, Accounts and Documents produced.

D. J. FROST, A.A.S.A., Auditor-Duesburys.

5017

\$

\$16 376 45

æ

\$

SHIRE OF WEST ARTHUR. STATEMENTS OF RECEIPTS AND PAYMENTS FOR THE YEAR ENDED 30 JUNE 1981.

Receipts.

							φ
Rates							226 290.20
Licences							158.10
Government Gran							258 272.00
Income from Pro							27 823.22
Sanitation Charge		••••	••••				1 630.26
Fines and Penalties					••••		280.00
		••••					82.00
Cemetery Receipt		••••		• • • •			23.00
Vermin Receipts	••••	••••	••••	••••			23.00
Other Fees		••••	••••	••••	••••	••••	26 660.71
All Other Revenu	е	••••		••••		••••	20 000.71
							DE 11 010 10
							\$541 219.49

		P	ayments	s.			•
Administration:							\$
Staff							57 206.32
Members							6 350.03
Debt Services							31 728.38
Public Works and				••••		••••	305 174.99
		cs	••••			••••	303 174.33
Building:							
Construction							34 592.99
Maintenance							19 580.50
Health Services							3 466.27
Noxious Weeds							4 457.69
Bushfire Control		••••		••••			1 756.00
Dog Control	••••		••••	••••	••••	••••	84.50
		***•		••••		••••	781.11
Traffic Control	••••		••••	****		••••	875.78
Building Control		••••				••••	
Cemeteries	1			. 1		••••	396.71
Purchase of Plant,						••••	23 611.50
Plant Operation-					Works		5 691.76
Materials-Not A		to	Works				467.49
Donations and Gi							478.00
Transfer to Reser		đs					20 000.00
All Other Expen	diture						8 311.28
							\$525 011.30
		SU	MMAR	Υ.			
							\$
Audit Balance-1	Tuly 1	080					168.26
Receipts as per S							541 219.49
Accelute as per e	natomen			••••	••••	••••	541 217.49
							541 387.75
Devenante en por	Statom	ont					525 011.30
Payments as per	Statem	em					525 011.50

BALANCE SHEET AS AT 30 JUNE 1981.

Credit Balance @ 30 June 1981 ..

			Assets.			\$
Current Assets					 	36 048.73
Non-current Assets					 	26 980.51
Deferred Assets					 	46 666.61
Fixed Assets				••••	 	937 824.07
						\$1 047 519.92
		Li	abilitie	s.	-	\$
Current Liabilities					 	326.00
Non-current Liabi					 	26 980.51
Deferred Liabilitie	s	••••			 	222 565.63
	ssets	\$249 872.14				
		SU	MMAF	RΥ.		\$
Total Assets		••••			 	1 047 519.92
Total Liabilities	••••				 	249 872.14
Municipal Accum	ulation	Acc	ount		 	\$797 647.78

We hereby certify that the figures and particulars above are correct. A. VANZETTI, President.

C. J. PERRY, Shire Clerk.

I have audited the accounts of the Shire of West Arthur for the financial year ended 30 June 1981. The accounts have been found to be in order and properly kept in accordance with the provisions of the Local Government Act. The accounts have been allowed by me as required by section 629 of the Act.

The financial statements for the year ended 30 June 1981 have been certified by me as required by section 630 of the Local Government Act.

In my opinion, the Balance Sheet and related financial state-ments for the financial year ended 30 June 1981 have been prepared on a basis consistent with the Local Government Act Accounting Directions and present a true and fair view of the affairs of the Shire.

K. ROBARTSON, Auditor.

SHIRE OF WEST KIMBERLEY.

STATEMENT OF RECEIPTS AND PAYMENTS FOR THE YEAR ENDED 30 JUNE 1981.

Receipts.

							\$
Rates							453 048.68
Licences							2 784.63
Government Gra							782 452.33
Contributions and		e Wo					88 509.99
	operty						76 750.98
Sanitation	- F J						71 685.88
Cemetery							919.00
Library							126.68
Fines and Penal	ties						1 194.57
Sundry Reserve							1 586.80
Sale of Assets							19 728.13
Other Receipts							478 630.35
Sundry Debtors							10 011.62
Refunds and Tra	ansfers						5 975.42
						\$	1 993 405.06
						-	
		Pa	ayment	s.			
							\$
Administration:							
Staff							140 186.47
Members							
							24 273 02
		••••					34 273.02
Debt Service				····		 	719 060.19
Debt Service Public Works and	d Servi	ces		 	 	···· ····	719 060.19 670 627.63
Debt Service Public Works and Health Service	d Servi	ces	···· ····	·····	 	····· ····	719 060.19 670 627.63 6 548.37
Debt Service Public Works and Health Service Building Service	d Servi	ces	····· ·····	·····	 	····· ····	719 060.19 670 627.63 6 548.37 21 415.46
Debt Service Public Works and Health Service Building Service Town Planning	d Servi	ces	·····	·····	····	·····	719 060.19 670 627.63 6 548.37 21 415.46 4 287.75
Debt Service Public Works and Health Service Building Service Town Planning Library Service	d Servi	ces	·····	·····	·····	····· ···· ····	719 060.19 670 627.63 6 548.37 21 415.46 4 287.75 18 809.31
Debt Service Public Works and Health Service Building Service Town Planning Library Service Tourism	d Servi	ces	·····	····· ····	·····	·····	719 060.19 670 627.63 6 548.37 21 415.46 4 287.75 18 809.31 9 740.68
Debt Service Public Works and Health Service Building Service Town Planning Library Service Tourism Cemetery	d Servi	ces	····· ·····	····· ·····	···· ···· ····	····· ····· ·····	719 060.19 670 627.63 6 548.37 21 415.46 4 287.75 18 809.31 9 740.68 3 194.47
Debt Service Public Works an- Health Service Building Service Town Planning Library Service Tourism Cemetery Private Works	d Servi	ces	·····	····· ····· ····	·····	····· ····· ·····	719 060.19 670 627.63 6 548.37 21 415.46 4 287.75 18 809.31 9 740.68 3 194.47 48 931.94
Debt Service Public Works an Health Service Building Service Town Planning Library Service Tourism Cemetery Private Works Family Support S	d Servi	ces	·····	····· ····· ·····	····· ····· ·····	····· ····· ·····	719 060.19 670 627.63 6 548.37 21 415.46 4 287.75 18 809.31 9 740.68 3 194.47 48 931.94 33 940.86
Debt Service Public Works and Health Service Building Service Town Planning Library Service Tourism Cemetery Private Works Family Support S Donations and C	d Servi	ces	·····	····· ····· ·····	····· ····· ·····		$\begin{array}{c} 719 \ 060.19 \\ 670 \ 627.63 \\ 6548.37 \\ 21 \ 415.46 \\ 4 \ 287.75 \\ 18 \ 809.31 \\ 9 \ 740.68 \\ 3 \ 194.47 \\ 48 \ 931.94 \\ 33 \ 940.86 \\ 3 \ 553.08 \end{array}$
Debt Service Public Works an Health Service Town Planning Library Service Tourism Cemetery Private Works Family Support S Donations and C All other Expenn	d Servi	ces	·····	····· ····· ·····	····· ····· ·····	····· ····· ·····	719 060.19 670 627.63 6 548.37 21 415.46 4 287.75 18 809.31 9 740.68 3 194.47 48 931.94 33 940.86
Debt Service Public Works and Health Service Town Planning Library Service Tourism Cemetery Private Works Family Support S Donations and C All other Expenic	d Servi	ces	·····	····· ····· ·····	····· ····· ·····		719 060.19 670 627.63 6 548.37 21 415.46 4 287.75 18 809.31 9 740.68 3 194.47 48 931.94 33 940.86 3 553.08 24 584.15
Debt Service Public Works and Health Service Town Planning Library Service Tourism Cemetery Private Works Family Support S Donations and C All other Expenditt Land and Bu	d Servi	ces	·····		····· ····· ·····		719 060.10 670 627.63 6 548.37 21 415.46 4 287.75 18 809.31 9 740.68 3 194.47 48 931.94 33 940.86 3 553.08 24 584.15 18 555.37
Debt Service Public Works and Health Service Town Planning Library Service Tourism Cemetery Private Works Family Support S Donations and C All other Expenditt Land and Bu Plant and Bt	d Servi Scheme Frants diture ire: nildings	ces					$\begin{array}{c} 719\ 0.60.19\\ 670\ 627.63\\ 6548.37\\ 21\ 415.46\\ 4\ 287.75\\ 18\ 809.31\\ 9\ 740.68\\ 3\ 194.47\\ 33\ 940.86\\ 3\ 553.08\\ 24\ 584.15\\ 18\ 555.37\\ 22\ 196.52\\ \end{array}$
Debt Service Public Works and Health Service Town Planning Library Service Tourism Cemetery Private Works Family Support S Donations and C All other Expen Capital Expenditt Land and Bu Plant and E	d Servi Scheme Grants diture ire: nildings quipme	ces					719 060.10 670 627.63 6 548.37 21 415.46 4 287.75 18 809.31 9 740.68 3 194.47 48 931.94 33 940.86 3 553.08 24 584.15 18 555.37
Debt Service Public Works and Health Service Town Planning Library Service Tourism Cemetery Private Works Family Support S Donations and C All other Expen Capital Expenditt Land and Bu Plant and E	d Servi Scheme Grants diture ire: nildings quipme	ces					$\begin{array}{c} 719\ 0.60.19\\ 670\ 627.63\\ 6548.37\\ 21\ 415.46\\ 4\ 287.75\\ 18\ 809.31\\ 9\ 740.68\\ 3\ 194.47\\ 33\ 940.86\\ 3\ 553.08\\ 24\ 584.15\\ 18\ 555.37\\ 22\ 196.52\\ \end{array}$

MUNICIPAL FUND SUMMARY.

Balance 1/7/80 Add Receipts		 	 	Dr.	193 659.36 1 993 405.06
Less Payments		 	 		1 799 745.70 1 790 112.75
Balance as at 30	/6/81	 	 	Cr.	\$9 632.95

BALANCE SHEET AS AT 30 JUNE 1981.

		Α	ssets.					
_								\$
							6	5 884.22
		••••		••••	••••			
			••••	••••				
Thed Hissels			••••				4 83	2 409.75
							\$4 30	1 324.67
		Lia	bilities					
_								\$
							7:	3 823.64
		;						
Deferred Liability	es						3 55	3 517.85
							\$3 70	5 604.92
Current Assets \$ Non Current Assets 66 884.2 Non Current Assets 928 658.1 Contra Accounts 928 658.1 Contra Accounts 107 049.1 Fixed Assets \$ Liabilities. \$ Current Liabilities 73 823.6 Non Current Liabilities 73 263.4 Deferred Liabilities 3 558 517.8 SUMMARY. \$ Total Assets 4 301 324.6 Total Liabilities 3 705 604.9								
Total Assets							4 30	1 324 67
Total Liabilities								
Municipal Accumu	lation	Acco	unt (Surplus	5)	••••	\$59	5 719.75

We hereby certify that the figures and particulars contained in this Statement are correct.

P. R. KNEEBONE, President.

J. F. BOSCHETTI, Shire Clerk.

I have examined the books of account of the Shire of West Kimberley for the year ended 30 June 1981.

The accompanying financial statements are, in my opinion, properly drawn up in accordance with the Local Government Act Accounting directions so as to give a true and fair view of the state of affairs of the Shire of West Kimberley as at the 30 June 1981.

W. Z. SENDZIMIR, Auditor, State Audit Department.

SHIRE OF DALWALLINU.

IT is hereby notified for public information that Barry John Golding will be Acting Shire Clerk of the Shire of Dalwallinu for the period 21 December 1981 to 15 January 1982, inclusive, whilst the Shire Clerk is on annual leave.

J. F. CAMERON,

Shire Ćlerk.

SHIRE OF DALWALLINU.

IT is hereby notified for public information that the following persons are authorised officers under the provisions of the Dog Act 1976 for the purpose of the control, seizing, impounding and destruction of dogs.

John Frederick Cameron. Barry John Golding. Kenneth James Lapham. Michael Stephen Archer. Maureen Joan Gamble. Robyn Anne Jordan. Anthea Cooper.

John James Weir.

All previous appointments are hereby cancelled. J. F. CAMERON,

Shire Clerk.

TOWN OF KALGOORLIE.

Draft Model By-law No. 7.

Removal and Disposal of Obstructing Animals or Vehicles.

IT is notified for public information that the appointed place to which vehicles may be removed pursuant to these By-laws is the Council Works Depot in Throssell Street, Kalgoorlie and the following have been appointed as authorised persons for the purposes of these By-laws:—

Lee Arnold.

Robert Stanley Hall.

Garry Francis Kennedy.

T. J. O'MEARA, Town Clerk.

SHIRE OF BUSSELTON.

Appointment of Senior Ranger.

IT is hereby notified for public information that Mr. Clive Thomas Howes has been appointed Senior Ranger for the Shire of Busselton effective from 16 November 1981, and is an authorised officer for the following purposes:—

- Litter Control in accordance with the provisions of the Litter Act 1979 and under section 665 (B) of the Local Government Act 1960-1981.
- (2) Dog Control in accordance with the provisions of the Dog Act 1976-1977.
- (3) To issue infringement notices under section 59 (A) of the Bush Fires Act 1954-1977.
- (4) Exercise the power under section 669 (B) of the Local Government Act 1960-1981.
- (5) Control and supervision of the following Bylaws:---
 - (a) Control of Vehicles (off-road areas) 1978.
 - (b) By-laws relating to Streets, Lawns and Gardens.
 - (c) By-laws relating to Parking Facilities.
 - (d) By-laws relating to Removal and Disposal of Obstructing Animals or Vehicles.

- (e) By-laws relating to the Depositing and Removal of Refuse, Rubbish, Litter and Disused materials.
- (f) By-laws relating to the Parking of Commercial vehicles on Street Verges.
- (g) By-laws relating to the Safety, Decency, Comfort and Convenience of persons in respect of Bathing.
- (h) By-laws relating to Horses and Vehicles on Beaches.
- (i) By-laws relating to Caravan Parks and Camping Grounds.

B. N. CAMERON, Shire Clerk.

SHIRE OF BUSSELTON.

Appointment of Building Inspector.

IT is hereby notified for public information that Mr. George William John White has been appointed Building Inspector for the Shire of Busselton effective from 16 November 1981.

> B. N. CAMERON, Shire Clerk.

SHIRE OF GNOWANGERUP.

IT is hereby notified for general information that Mr. Geoffrey Edgar Jones has been appointed Acting Shire Clerk with effect from 7 December 1981 following the resignation of the Shire Clerk.

The appointment of Mr. Rodney John Sims as Shire Clerk is hereby cancelled with effect from 15 January 1982.

R. K. BROWN, President.

TOWN OF KWINANA.

NOTICE is hereby given that Mr. William Robert Murray has been appointed, as from 25 November 1981 Ranger/Pound-keeper/Dog Control Officer and Beach Inspector and as an Authorised Officer for the purpose of policing the following Acts:—

(1) Control of Vehicles (Off Road Areas) Act 1978.

- (2) Dog Act 1976.
- (3) Draft Model By-law 7 Obstructing Animals and Vehicles.
- (4) Litter Act 1979.

M. J. FRASER, Acting Town Clerk.

SHIRE OF BUSSELTON.

Appointment of Assistant Ranger.

IT is hereby notified for public information that Mr Brice Ellis has been appointed Assistant Ranger for the Shire of Busselton, and is an authorised Officer for the following purposes:—

- Litter Control in accordance with the provisions of the Litter Act 1979 and under section 665 (B) of the Local Government Act 1960-1981.
- (2) Dog Control in accordance with the provisions of the Dog Act 1976-1977.
- (3) To issue infringement notices under section 59 (A) of the Bush Fires Act 1954-1977.
- (4) Exercise the power under section 669 (B) of the Local Government Act 1960-1981.
- (5) Control and supervision of the following By-laws:----
 - (a) Control of Vehicles (off road areas) 1978.

- (b) By-laws relating to Streets, Lawns and Gardens.
- (c) By-laws relating to Parking Facilities.
- (d) By-laws relating to Removal and Dis-posal of Obstructing Animals or Vehicles.
- (e) By-laws relating to the depositing and Removal of Refuse, Rubbish, Litter and Disused materials.
- By-laws relating to the Parking of Commercial Vehicles on Street Verges. (f)
- (g) By-laws relating to the Safety, Decency, Comfort and Convenience of persons in respect of Bathing.
- (h) By-laws relating to Horses and Vehicles on Beaches.
- (i) By-laws relating to Caravan Parks and Camping Grounds.

B. N. CAMERON, Shire Clerk.

SHIRE OF BUSSELTON.

IT is hereby notified for general information that Mr. Peter James Black has been appointed to the position of Acting Shire Clerk for the period 21 December 1981 to 18 January 1982.

J. M. SHEEDY, Shire President.

LOCAL GOVERNMENT ACT 1960-1981. Town of Albany.

Notice of Intention to Borrow.

Proposed Loan (No. 212) of \$86 000.

IN accordance with section 610 of the Act, Council IN accordance with section 610 of the Act, Council gives notice that it proposes to borrow the above amount by the sale of a single Debenture repayable over fifteen (15) years by equal half-yearly instalments of principal and interest at the office of the Council, York Street, Albany. Purpose: Roadworks \$80 000; Parks and Recreation \$6 000.

Statements required by section 609 are available for inspection at the Council offices during normal office hours, for a period of 35 days after first publication of this notice.

D. M. SIMPSON, Mayor.

I. R. HILL, Town Clerk.

LOCAL GOVERNMENT ACT 1960-1981.

Shire of Boyup Brook.

Notice of Intention to Borrow.

Proposed Loan (No. 89) of \$20 000.

PURSUANT to section 610 of the Local Government PURSUANT to section 610 of the Local Government Act 1960-1981, the Boyup Brook Shire Council hereby gives notice that it proposes to borrow the sum of \$20 000 by sale of debentures payable at the Shire office, Boyup Brook, by half yearly instalments of prin-cipal and interest for the following period and purpose: Period 15 years. Purpose: Additions and alterations to existing saleyards and associated buildings at Boyup Brook Brook.

Estimates and statements required by section 609 are available at the Council Office, Boyup Brook, during business hours for a period of thirty five days after publication of this notice.

Rating: The principal and interest repayments are guaranteed jointly by Elder Smith Goldsbrough Mort Ltd., Westralian Farmers Co-operative and Western Live-stock Ltd., and no rates will be raised for this purpose.

Dated this 20th day of October, 1981.

J. R. LLOYD, President.

A. J. R. DOUST, Shire Clerk.

LOCAL GOVERNMENT ACT 1960-1981.

Shire of Coorow.

Notice of Intention to Borrow.

Proposed Loan (No. 78) of \$31 300.

PURSUANT to section 610 of the Local Government Act 1960-1981, the Coorow Shire Council hereby gives notice that it proposes to borrow money, by the sale of Debentures, on the following terms and for the following purposes: \$31 300 for a period of five (5) years at the ruling rate of interest, repayable at the Office of the Council, Coorow, by half-yearly instalments of interest and principal Purpose: Pueb Eiro Eichting of interest and principal. Purposes: Bush Fire Fighting Equipment; Plant Depot Improvements; Hall Reno-vations and Furnishings; Horse Stabling facilities.

Plans, specifications and estimates as required by section 609 of the Act are open for inspection at the Office of the Council during normal business hours, for thirty-five (35) days after publication of this notice.

Dated this 27th day of November, 1981.

T. I. READ, President.

P. J. BENNETT, Shire Clerk.

CORRIGENDUM.

LOCAL GOVERNMENT ACT 1960-1981.

Shire of Cranbrook.

IN the notice which appeared in the *Government Gazette* dated 4 September 1981, page 3873 under the heading Proposed Loan (No. 70) of \$50 000, in lines 5 and 6 read "10 years" and "20 equal half-yearly instalments" in lieu of "20 years" and "40 equal halfyearly instalments".

25 November 1981.

R. C. WARD, President. B. R. GENONI, Shire Clerk.

LOCAL GOVERNMENT ACT 1960-1981.

Shire of Mandurah.

Notice of Intention to Borrow.

Proposed Loan (No. 125) of Forty-five Thousand Dollars (\$45 000).

PURSUANT to section 610 of the Local Government Act, the Shire of Mandurah hereby gives notice that it proposes to borrow by sale of debentures on the following terms and conditions: Term: Loan to be for a term of ten years with interest at ruling Treasury rates repayable at the office of the Council in eight equal half-yearly instalments of principal and interest for the first four years and twelve equal half-yearly instalments of principal and interest for the next six years interest being renegotiable on the principal out-standing at the expiry of four years. Purpose: Extension of Town Drainer of Town Drainage.

Specifications and estimates of costs thereof and statement as required by section 609 of the Act to be open for inspection at the Council Offices, Mandurah, during office hours for a period of thirty-five days after publication of the Notice of Intention to Borrow.

P. F. THOMAS, President. K. W. DONOHOE, Shire Clerk.

Shire of Mandurah.

Notice of Intention to Borrow.

Proposed Loan (No. 126) of Thirty-five Thousand Dollars (\$35 000).

PURSUANT to section 610 of the Local Government Act, the Shire of Mandurah hereby gives notice that it proposes to borrow by sale of debentures on the following terms and conditions: Term: Loan to be for a term of ten years with interest at ruling Treasury rates repayable at the office of the Council in eight equal half-yearly instalments of principal and interest for the first four years and twelve half-yearly instalments of reprincipal and interest for the next six instalments of principal and interest for the next six years interest being renegotiable on the principal out-standing at the expiry of four years. Purpose: Develop-ment of Recreation Reserve.

Specifications and estimates of costs thereof and statement as required by section 609 of the Act to be open for inspection at the Council Offices, Mandurah, during office hours for a period of thirty-five days after publication of the Notice of Intention to Borrow.

P. F. THOMAS, President.

K. W. DONOHOE, Shire Clerk.

LOCAL GOVERNMENT ACT 1960-1981. Shire of Serpentine Jarrahdale.

Notice of Intention to Borrow.

Proposed Loan (No. 46) of \$37 000.

PURSUANT to section 610 of the Local Government Act 1960-1981 the Shire of Serpentine Jarrahdale hereby gives notice of its intention to borrow money, by the sale of debentures, on the following terms, for the following purpose: Loan No. 46 of \$37,000 for a period of ten (10) years repayable at the offices of the Council, Paterson Street, Mundijong, by equal half-yearly instal-ments of principal and interest. The purpose of the loan is for extensions to the administration building. Plans, specifications and estimates as required by section 609 of the Act are open for inspection at the Shire office during normal office hours.

Dated this 30th day of November, 1981.

H. C. KENTISH, President.

L. E. MANN Shire Clerk.

LOCAL GOVERNMENT ACT 1960-1981. City of South Perth.

Notice of Intention to Borrow.

Proposed Loan (No. 152) of \$20 000.

PURSUANT to section 610 of the above Act, the City roksolani to section of or the above Act, the City of South Perth hereby gives notice that it proposes to borrow by the sale of debentures the sum of \$20 000, repayable at the office of the Council by twenty equal half-yearly instalments to cover principal and interest. The purpose of the loan is for construction, final sur-facing and widening roads facing and widening roads.

Details of the undertaking, together with plans and specifications of the proposed works are open for in-spection by ratepayers at the office of the Council during normal office hours for thirty-five days from the date of publication hereof in the Government Gazette.

Dated this 4th day of December, 1981.

J. G. BURNETT,

Mayor.

P. A. BENNETTS, Town Clerk.

LOCAL GOVERNMENT ACT 1960-1981.

Shire of Wanneroo.

Notice of Intention to Borrow.

Proposed Loan (No. 199) of \$331 000; (No. 200) of \$400 000; (No. 201) of \$10 000; (No. 202) of \$50 000; (No. 203) of \$100 000.

PURSUANT to section 610 of the Local Government Act 1960-1981, the Wanneroo Shire Council hereby gives notice that it proposes to borrow money by the sale of debentures on the following terms for the following purposes:

Loan 199—\$331 000 for a period of 10 years, repay-able at the office of the Shire of Wanneroo by twenty half-yearly instalments of principal and interest.

	\$	\$
Purpose: Reserve Development-	4	23 070
Specific Items:		
Percy Doyle Reserve, Landscaping	10 000	
Koondoola Community Hall, Reti-		
culation	5 000	
Warrigal Reserve, Cricket Wicket	1 400	
Playground Equipment, Various		
Reserves (pt)	6 670	
Building Construction—		176 540
Ocean Ridge Community Rec.		
Centre (pt)	100 000	
Juniper Reserve, Toilet Block	28 000	
Kingsway Reserve, Toilet Block	28 000	
Depot Workshop, Covered area	10 000	
Depot, Fence to front of depot	3 500	
Greenwood Rec. Centre, Sound-	5 200	• • •
proofing	940	
Girrawheen Rec. Centre, Modify		
facilities (suitable for disabled		
persons)	6 100	
Footpath Construction—		97 010
Various Locations	97 010	
Parking Construction—		19 380
Penistone Reserve	3 9 1 0	17 200
Guy Daniel Clubrooms	4 500	
Charonia Bosomia	10 970	
Ocean Reef Boat Harbour—	10 270	7 000
Eastaath to serverily	7 000	7 000
Miscellaneous Construction—	7 000	8 000
Guard rail/post and rail fencing		8 000
various locations	8 000	
		A A A A A A A

\$331 000

Loan 200—\$400 000 for a period of 10 years, repay-able at the office of the Shire of Wanneroo by eight half-yearly instalments of principal and interest for the first four years and eight half-yearly instalments of principal and interest for each successive four years or parts thereof with interest for each successive four years or parts thereof with interest being negotiated on the prin-cipal outstanding at the end of each four years.

				J.	3
Purpose: Drain	age Co	onstruct	ion—		96 300
Barker Drive				4 400	20.200
Wandoo Drive				4 400	
Liwara Place				40 500	
Linear Avenue				47 000	
Foreshore and D	une Pro	otection			119 200
Sorrento Beach				25 800	117 200
Quinns Beach				27 200	
Burns Beach				12 200	
Mullaloo Beach				54 000	
Road Construction	on—				184 500
Kingsway				101 300	10.200
Ross Street				75 000	
Wattle Avenue				8 200	
				5 200	

\$400 000

Loan 201-\$10 000 for a period of 5 years, repayable at the office of the Shire of Wanneroo by eight half-yearly instalments of principal and interest for the first four years and eight half-yearly instalments of prin-cipal and interest for each successive four years or parts thereof with interest being negotiated on the principal outstanding at the end of each four years.

[4 December 1981.

\$ \$ 10 000 10 000 Purpose: Plant Purchase

\$10 000

Loan 202—\$50 000 for a period of 5 years, repay-able at the office of the Shire of Wanneroo by ten half-yearly instalments of principal and interest.

\$ \$ 50 000 50 000 Purpose: Plant Purchase

\$50 000

Loan 203-\$100 000 for a period of 5 years, repay-able at the office of the Shire of Wanneroo by ten half-yearly instalments of principal and interest.

\$ \$ 100 000 100 000 Purpose: Plant Purchase

\$100 000

Plans, specifications and estimates of costs as required by section 609 of the Act, are available for inspection at the office of the Council during business hours for thirty-five (35) days from publication of this notice. Dated this 2nd day of December, 1981.

M. C. O'BRIEN,

President. J. D. REIDY-CROFTS, Acting Shire Clerk.

LOCAL GOVERNMENT ACT 1960-1981.

Shire of Wongan-Ballidu.

Notice of Intention to Change the Purpose of Loan 84 and Loan 104 (A).

PURSUANT to the provisions of section 527 of the Local Government Act 1960-1981 the Council of the Municipality of the Shire of Wongan-Ballidu has re-solved by absolute majority to change the purpose of:—

Loan 84 \$45 000 Veterinary Clinic to Development Costs Industrial Land Subdivision Lot 175 Manmanning Road, Wongan Hills.

Loan 104 (A) \$14000 Housing to Ballidu Dam and Oval Reticulation Project.

Notice is hereby given that a meeting of ratepayers will be held in the Council Chambers, Wongan Hills, at 3 p.m. on Thursday, 17 December 1981 for the purpose of ratifying the change in purposes of the abovementioned Loans.

I. P. BARRETT-LENNARD. President.

ALLAN SELKIRK Shire Clerk.

LOCAL GOVERNMENT ACT 1960-1981.

Shire of Wongan-Ballidu.

Notice of Intention to Borrow.

Proposed Loan (No. 105) of \$40 000.

PURSUANT to section 610 of the Local Government Act 1960-1981 the Council of the Municipality of the Shire of Wongan-Ballidu hereby gives notice that it proposes to borrow money by the sale of a debenture or debentures on the following terms and for the following purposes: Forty thousand dollars (\$40 000) from the A.N.Z. Banking Group, for a period of four (4) years, at the current rate of interest. Purpose: Purchase of Plant—Two 15 tonne Tip Trucks.

Plans, specifications, estimates and statements required by section 609 of the Local Government Act are available for inspection by ratepayers at the office of the council during normal office hours for a period of thirty-five (35) days following publication of this notice.

I. P. BARRETT-LENNARD, President.

ALLAN SELKIRK,

Shire Clerk.

LOCAL GOVERNMENT ACT 1960-1981.

Municipal Election.

Department of Local Government, Perth, 26 November 1981.

IT is hereby notified, for general information, in ac-cordance with section 129 of the Local Government Act 1960-1981, that the following gentleman has been elected a Member of the undermentioned Municipality to fill the vacancy shown in the particulars hereunder:-Date of Election; Member Elected; Surname, Christian

Name; Ward; Occupation; How vacancy occurred: (a) Effluxion of time; (b) Resignation; (c) Death; Name of Previous Member; Remarks.

Shire of Boulder.

13/11/81; Seinor; Quenton, Leo; —; Contractor; (c); W. J. Keneally; —.

P. FELLOWES, Secretary for Local Government.

LOCAL GOVERNMENT ACT 1960-1981.

Shire of Esperance.

Sale of Land.

Department of Local Government, Perth, 25 November 1981.

LG: ES-4-6.

IT is hereby notified for public information that His Excellency the Governor has directed under the pro-visions of section 266 of the Local Government Act 1960-1981, that the Shire of Esperance may sell Esper-ance Lot 536 of East Location 18, being the land con-tained in Certificate of Title Volume 75 Folio 151A to Mrs. R. Smith by private treaty.

P. FELLOWES,

Secretary for Local Government.

LOCAL GOVERNMENT ACT 1960-1981.

Shire of Goomalling.

Sale of Land.

Department of Local Government, Perth, 25 November 1981.

LG: GO-4-6.

IT is hereby notified for public information that His Excellency the Governor has directed under the pro-visions of section 266 of the Local Government Act 1960-1981, that the Shire of Goomalling may sell Lot 359 Goomalling, being the land contained in Certificate of Title Volume 383 Folio 159A to the Government Employees Housing Authority by private treaty.

P. FELLOWES,

Secretary for Local Government.

LOCAL GOVERNMENT ACT 1960-1981.

Shire of Kondinin.

Sale of Land.

Department of Local Government, Perth, 25 November 1981.

LG: KN-4-6.

IT is hereby notified for public information that His Excellency the Governor has directed under the provi-sions of section 266 of the Local Government Act 1960-1981, that the Shire of Kondinin may sell Lot 76 being the land contained in Certificate of Title Volume 1341 Folio 665 and Lot 222 being the land contained in Certificate of Title Volume 1591 Folio 343 to the Government Employees Housing Authority by private treaty.

> P. FELLOWES. Secretary for Local Government.

City of Stirling.

Lease of Land.

Department of Local Government, Perth, 25 November 1981.

LG: ST-4-4B.

LG: S1-4-4B. IT is hereby notified for public information that His Excellency the Governor has directed under the pro-visions of section 267 (3) of the Local Government Act 1960-1981, that the City of Stirling may lease portion of each of Swan Location 7947 and Perth Shire Location Au and being Lot 1 the subject of Diagram 47972 and being the land contained in Certi-ficate of Title Volume 1399 Folio 123 to the Minister for Education for a period of eight years without calling public tender. public tender.

> P. FELLOWES, Secretary for Local Government.

LOCAL GOVERNMENT ACT 1960-1981.

City of Stirling.

Lease of Land.

Department of Local Government, Perth, 25 November 1981.

LG: ST-4-4A.

IT is hereby notified for public information that His Excellency the Governor has directed under the pro-visions of section 267 (3) of the Local Government Act 1960-1981, that the City of Stirling may lease portion of Swan Location 3174 and being Lot 1 on plan 8333 heing part of the land contained in Certificate of 8333 being part of the land contained in Certificate of Title Volume 1476 Folio 084 to the Minister for Edu-cation for a period of eight years without calling public tender.

P. FELLOWES, Secretary for Local Government.

LOCAL GOVERNMENT ACT 1960-1981.

Shire of Wanneroo.

Lease of Land.

Department of Local Government, Perth, 25 November 1981.

LG: WN-4-4.

IT is hereby notified for public information that His Excellency the Governor has directed under the provisions of section 267 (3) of the Local Government Act 1960-1981, that the Shire of Wanneroo may lease portion of Reserve 20561 to the Whitfords Volunteer Sea Rescue Group (Inc.) for a period of twenty-one years without calling public tender.

P. FELLOWES, Secretary for Local Government.

LOCAL GOVERNMENT ACT 1960-1981. Shire of Kalamunda.

Acquisition and Resale of Land Without Subdividing.

Department of Local Government, Perth, 25 November 1981.

LG: KM-4-13.

IT is hereby notified for public information that His Excellency the Governor has approved, under the provisions of section 514A of the Local Government Act 1960-1981, of a proposal by the Shire of Kalamunda to purchase Reserve 35697, for the purpose of re-selling the whole of the land without subdivision to N. B. & B. V. Philp by private treaty.

P. FELLOWES, Secretary for Local Government.

LOCAL GOVERNMENT ACT 1960-1981.

Shire of Exmouth.

Loan.

Department of Local Government, Perth, 25 November 1981.

LG: EX-3-8A.

IT is hereby notified for public information that His Excellency the Governor has approved of the purchase and installation of Generating Equipment for the Ex-mouth Electricity Undertaking by the State Energy Commission being declared a work and undertaking for which money may be borrowed under the provisions of Part XXVI of the Local Government Act 1960-1981 by the Shire of Exmouth.

P. FELLOWES, Secretary for Local Government.

LOCAL GOVERNMENT ACT 1960-1981.

Shire of Lake Grace.

Loan.

Department of Local Government, Perth, 25 November 1981.

LG: LG-3-8.

IT is hereby notified for public information that His Excellency the Governor has approved of the pro-vision of electrical generating plant and the upgrading of the distribution system for the Lake King Electricity Undertaking by the State Energy Commission in a shared contributory scheme between the Commission, the Council, Public Works Department and the Government Employees Housing Authority being declared a work and undertaking for which money may be borrowed under the provisions of Part XXVI of the Local Government Act 1960-1981, by the Shire of Lake Grace. P. FELLOWES,

Secretary for Local Government.

LOCAL GOVERNMENT ACT 1960-1981.

Shire of Lake Grace.

Loan.

Department of Local Government, Perth, 25 November 1981.

LG: LG-3-8.

IT is hereby notified for public information that His Excellency the Governor has approved of the provision of electrical generating plant and distribution system for the Varley Electricity Undertaking by the State Energy Commission, being declared a work and under-taking for which money may be borrowed under the provisions of Part XXVI of the Local Government Act 1960-1981, by the Shire of Lake Grace.

P. FELLOWES. Secretary for Local Government.

LOCAL GOVERNMENT ACT 1960-1981.

Shire of West Kimberley.

Loan.

Department of Local Government, Perth, 25 November 1981.

LG: WK-3-8.

IT is hereby notified for public information that His Excellency the Governor has approved of the extension of sewerage reticulation works within the Derby Town-site Sewerage Scheme Area, by the Public Works De-partment being declared a work and undertaking for which money may be borrowed under the provisions of Dert XVU of the Local Covernment Act 1960-1981 Part XXVI of the Local Government Act 1960-1981, by the Shire of West Kimberley.

> P. FELLOWES, Secretary for Local Government.

SHIRE OF CARNARVON (SPECIFIED AREA) ORDER 1981.

MADE by His Excellency the Governor under section 548 (4) of the Local Government Act.

Citation.

ion. 1. This Order may be cited as the Shire of Carnarvon (Specified Area) Order 1981.

Commencement. 2. This Order shall take effect on and after 1 July 1981.

Declaration of Specified Area.

3. The portions of the district of the Shire of Carnarvon as described in the Schedules to this Order are declared to be specified areas to which section 548 (4) of the Local Government Act applies.

By His Excellency's Command,

R. D. DAVIES, Clerk of the Council.

Schedules.

Schedule A.

All that portion of land comprising Lots 81 to 92 inclusive of Carnarvon Lot 1179, as shown on Land Titles Office Plan 13389.

Schedule B.

All that portion of land comprising Lots 25 to 40 inclusive of Carnarvon Lot 1179, as shown on Land Titles Office Plan 13389.

Schedule C.

All that portion of land comprising Lots 142 and 195 of Carnarvon Lot 1179, as shown on Land Titles Office Plan 13201, Lots 143 to 151 inclusive and Lots 187 to 194 inclusive as shown on Land Titles Office Plan 13389.

Schedule D.

All that portion of land comprising Lots 123 and 124 of Carnarvon Lot 1179, as shown on Land Titles Office Plan 13124 and Lot 125, as shown on Land Titles Office Diagram 54621.

Schedule E.

All that portion of land comprising Lots 1 and 2 of Carnarvon Lot 1185, as shown on Land Titles Office Diagram 46212 and Lot 346 of Carnarvon Lot 1179, as shown on Land Titles Office Diagram 54621.

Schedule F.

All that portion of land comprising Lots 3 to 6 inclusive of Carnarvon Lot 1185, as shown on Land Titles Office Diagram 46212, Lots 333 to 335 inclusive and Lots 342 to 344 inclusive of Carnarvon Lot 1179, as shown on Land Titles Office Plan 13124.

Schedule G.

All that portion of land comprising Lots 7 to 10 inclusive of Carnarvon Lot 1185, as shown on Land Titles Office Diagram 46212, Lots 322 to 324 inclusive and Lots 330 to 332 inclusive of Carnarvon Lot 1179, as shown on Land Titles Office Plan 13124.

Schedule H.

All that portion of land comprising Lots 11 and 12 of Carnarvon Lot 1185, as shown on Land Titles Office Diagram 46212, Lots 292 to 294 inclusive of Carnarvon Lot 1179, as shown on Land Titles Office Plan 13492 and Lots 309 to 312 inclusive, as shown on Land Titles Office Plan 13124.

Schedule I.

All that portion of land comprising Lots 295 to 303 inclusive of Carnarvon Lot 1179, as shown on Land Titles Office Plan 13492.

Schedule J.

All that portion of land comprising Lots 304 to 307 inclusive and Lot 374 of Carnarvon Lot 1179, as shown on Land Titles Office Plan 13492.

Schedule K.

All that portion of land comprising Lots 315 to 321 inclusive of Carnarvon Lot 1179, as shown on Land Titles Office Plan 13492, Lot 1 of Carnarvon Lots 915 to 918 inclusive, as shown on Land Titles Office Diagram 57020, Lot 919 (Reserve 26651), Lots 1142 and 1143 (Reserve 29283), Lot 1155 (Reserve 30512), Lots 1156 and 1157 (Reserve 30513) and Lot 1144.

The Municipality of the City of Perth.

By-Law No. 63—Town Planning Classification or Zoning By-Law for Land and/or Buildings in the Victoria Park-Carlisle Area being Part of the City of Perth Municipal District.

IN pursuance of the powers conferred upon it by the abovementioned Act and of all other powers enabling it the Council of the abovementioned Municipality hereby records having resolved on 18 May 1981 to make and submit for confirmation by the Governor the following amendments to By-law No. 63:-

That the following portions of land shown hereunder:-

Being portion of Swan Location 36 and being part of Lot 35 on Plan 1741 (Sheet 2) and being the whole of the land comprised in Certificate of Title Volume 1445 Folio 267.

Being portion of Swan Location 36 and being part of Lot 36 on Plan 1741 (Sheet 2) and being the whole of the land comprised in Certificate of Title Volume 1445 Folio 266.

Being portion of Swan Location 36 and being Lot 37 on Plan 1741 (Sheet 2) and being the whole of the land comprised in Certificate of Title Volume 1445 Folio 269.

Being portion of Swan Location 36 and being Lot 38 on Plan 1741 (Sheet 2) and being the whole of the land comprised in Certificate of Title Volume 1445 Folio 270.

Being portion of Swan Location 36 and being part of Lots 39, 40 and 41 on Plan 1741 (Sheet 2) and being the whole of the land comprised in Certificate of Title Volume 1445 Folio 271.

be and are hereby excised from the No. 7 Zone classification and reclassified and included in the No. 2 Zone classification and that the Victoria Park Carlisle area Zoning Plan No. 63 be and is hereby amended accordingly.

Dated this 10th day of August, 1981. The Common Seal of the City of Perth was here-unto affixed in the presence of—

[L.S.]

F. C. CHANEY, Lord Mayor. G. O. EDWARDS, Town Clerk.

Recommended-

JUNE CRAIG, Minister for Local Government.

Approved by His Excellency the Governor in Executive Council this 25th day of November, 1981.

> R. D. DAVIES Clerk of the Council.

LOCAL GOVERNMENT ACT 1960-1981.

The Municipality of the City of Perth.

By-law No. 63—Town Planning Classification or Zoning By-law for Land and/or Building in the Victoria Park/Carlisle Area being Part of the City of Perth Municipal District.

IN pursuance of the powers conferred upon it by the abovementioned Act and of all other powers enabling it the Council of the abovementioned Municipality hereby records having resolved on the fifteenth day of June 1981 to make and submit for confirmation by the Governor the following amendments to By-law No. 63:

That the following portions of land shown hereunder:-

Being portion of Canning Location 2 and being Lot 133 on Plan 1676 and being the whole of the land comprised in Certificate of Title Volume 1324 Folio 827 (No. 12 Basinghall Street);

Being portion of Canning Location 2 and being Lots 134, 135 and 136 on Plan 1676 (Sheet 1) and being the whole of the land comprised in Certificate of Title Volume 1432 Folio 153 (No. 10 Basinghall Street);

be and are hereby excised from the No. 1 Zone classification and reclassified and included in the No. 2 Zone classification and that the Victoria Park/Carlisle area Zoning Plan No. 63 be and is hereby amended accordingly.

Dated this 21st day of August, 1981. The Common Seal of the City of Perth was here-

unto affixed in the presence of-

ILS.1

Recommended-

G. O. EDWARDS, Town Clerk. JUNE CRAIG,

Lord Mayor.

F. C. CHANEY,

Minister for Local Government.

Approved by His Excellency the Governor in Executive Council this 25th day of November, 1981.

R. D. DAVIES, Clerk of the Council.

The Municipality of the Town of Geraldton.

By-laws Relating to Parking Facilities.

IN pursuance of the powers conferred upon it by the abovementioned Act, and all other powers enabling it, the Council of the abovementioned Municipality hereby records having resolved on 23 September 1981 to make and submit for confirmation by the Governor an amendment to its By-laws relating to Parking Facilities as published in the *Government Gazette* on 14 December 1973, and amended from time to time.

The By-laws are further amended as follows:----

By deleting the Fifth Schedule and inserting a Schedule as follows:---

Fifth Schedule.

Item Number	B y- law	Nature of Offence	Modified Penalty \$
1	33 (2) (a		20.00
2	36 (8) (b		ns 20.00
3	35 (5)	Driving/Parking a vehicle on a Reserve	15.00
4	3 3 (1) (a		10.00
5	30 (4)	Standing in a Bus Stand	10.00
6	36 (1) (c	Causing an obstruction	10.00
7	33 (4)	Standing in a "No Parking" area	10.00
8	36 (1) (1)	Standing in an "Authorised Vehicles Only" area	10.00
		All other cases in these By-laws the modified penal	ty
		shall be	4.00

Dated this 22nd day of October, 1981. The Common Seal of the Municipality of the Town of Geraldton was hereunto affixed in

the presence of—

[L.S.]

L. J. HARRIS,

Mayor. J. W. FLATOW, Town Clerk.

Recommended-

JUNE CRAIG, Minister for Local Government.

Approved by His Excellency the Governor in Executive Council this 25th day of November, 1981.

R. D. DAVIES, Clerk of the Council.

LOCAL GOVERNMENT ACT 1960-1981.

The Municipality of the Town of Northam.

By-Laws Relating to Stalls.

IN pursuance of the powers conferred upon it by the abovementioned Act and of all other powers enabling it, the Council of the above Municipality hereby records having resolved on 23 September 1981, to make and submit for confirmation by the Governor the following amendment to its by-laws relating to Stalls.

1. By-law 9 (b).

Insert the word "or" after the word "thereof" in line one.

Dated this 28th day of September, 1981. The Common Seal of the Municipality of the Town of Northam was affixed hereto in the presence of—

[L.S.]

F. A. R. KILLICK,

Mayor.

J. BOWEN, Town Clerk.

Recommended-

JUNE CRAIG, Minister for Local Government.

Approved by His Excellency the Governor in Executive Council this 25th day of November, 1981.

R. D. DAVIES, Clerk of the Council.

The Municipality of the Town of Kwinana

By-Laws Relating to Standing Orders.

IN pursuance of the powers conferred upon it by the abovementioned Act, and all other powers enabling it, the Council of the abovementioned Municipality hereby records having resolved on 25 March 1981 to make and submit for confirmation by the Governor the following amendment to its by-laws relating to Standing Orders pub-lished in the Government Gazette on 1 February 1980.

The by-laws are amended as follows:-

- Delete sub-paragraphs (x), (xi), (xii), (xiii), (xiv), and (xv) from by-law 1. (90) (1) (a).
- 2. Amend the number (xvi) to become (x) in by-law (90) (1) (a).
- 3. Add the following passage after the text of paragraph (c) in by-law (90) (1). "(d) Recreation Committee, the oversight of-
 - (i) Caretaking, cleaning, maintenance and hiring where applicable, of buildings of every kind.
 - (ii) Hiring of recreation reserves.
 - (iii) Out of School Child Care other than child minding centre services and kindergartens;
 - (iv) Community recreation programmes and events;
 - (v) Purchase and maintenance of recreation equipment.
 - (vi) Dept Youth Sport and Recreation Equipment pool, and
 - (vii) Any matter which the Council or the Town Clerk may decide to refer.'

Dated the 28th day of May, 1981. The Common Seal of the Town of Kwinana was

hereunto affixed in the presence of-

[L.S.]

F. G. J. BAKER, Mayor.

L. G. BAKER, Town Clerk.

Recommended-

JUNE CRAIG, Minister for Local Government.

Approved by His Excellency the Governor in Executive Council this 25th day of November, 1981.

> R. D. DAVIES. Clerk of the Council.

LOCAL GOVERNMENT ACT 1960-1981.

The Municipality of the Shire of Kalamunda.

IN pursuance of the powers conferred upon it by the abovementioned Act, and all other powers enabling it, the Council of the Shire of Kalamunda hereby records having resolved on 11 September 1978 and 23 October 1978, and 13 November 1978, to submit for confirmation by the Governor the repeal of the following by-laws:---D

Date Gazetted	Subject	Page Nos.
$\frac{1}{5}$	Building Line No. 1	1198
14/3/75	Parking in the Commercial Area Amendment—Parking in the Com-	3 058
11/12/53	mercial Area Long Service Leave	923 2469/70
1/6/67	Deposit of Refuse and Litter	1484

Dated the 16th day of October, 1981.

The Seal of the Shire of Kalamunda was here-unto affixed by authority of the resolutions of Council in the presence of—

[L.S.]

SELWYN PETER WILLMOTT, President.

EDWARD HENRY KELLY, Shire Clerk.

Recommended-

JUNE CRAIG, Minister for Local Government.

Approved by His Excellency the Governor in Executive Council this 25th day of November, 1981, R. D. DAVIES,

Clerk of the Council.

The Municipality of the Shire of Swan.

By-law Relating to Stalls and Stallholders.

IN pursuance of the powers conferred upon it by the abovementioned Act and of all powers enabling it, the Council of the abovementioned Municipality hereby records having resolved on 23 March 1981, to make and submit for confirmation by the Governor the following:

By-law Relating to Stalls and Stallholders.

1. In this by-law unless the context otherwise requires:-

"Act" means the Local Government Act 1960-1981.

"Council" means the Council of the Municipality of the Shire of Swan.

"Charitable Organisation" means a charitable, benevolent, religious, recreational or other voluntary institution, association, society or body, whether incor-porated or not, whose members are not entitled to receive any pecuniary profit from the transactions thereof.

"Municipal District" means the municipal district of the Shire of Swan.

The terms "stall" and "stallholder" shall have the meanings assigned to them by Section 242 of the Act.

Other terms and expressions have the same meanings as they have in the Act.

2. Any person who desires to be a stallholder within the municipal district shall make application to the Council for a licence to do so in the form of the first schedule hereto.

3. The Council may grant a licence to the applicant; or the Council may refuse to grant a licence upon any of the following grounds:

- 3.1 that the applicant has committed a breach of this by-law;
- 3.2 that the applicant is not of good character or has been convicted of a criminal offence:
- 3.3 that the needs of the municipal district or the affected portion thereof are adequately catered for by established shops or by persons to whom licences have been issued;
- 3.4 that the stall is untidy, in disrepair or of insufficiently sound construction for use as a stall;
- 3.5 that the stall or the customers thereof are likely to cause an obstruction to pedestrians or vehicular traffic;
- 3.6 that the stall will adversely affect the amenity of the affected area;
- 3.7 that inadequate parking space is available for the customers of the stall;
- 3.8 that the applicant is not a bona fide resident of the municipal district exclusively selling products produced by the applicant within the municipal district.

4. A licence granted by the Council shall be in the form of the second schedule hereto and shall describe the things or services which are authorised by the licence to be displayed and sold at the stall and the place at which the stall is authorised to be set up and conducted.

A licence granted by the Council shall remain valid until the 31st day of December next after the issue of the licence or until the expiry date specified in the licence, unless previously revoked.

6. The fees set out hereunder shall be payable to the Council in respect of each licence:-

- \$40.00
- 6.1 Stallholders Licence (Annual) 6.2 Stallholders Licence (Issued in respect of a specified period of three \$15.00 months or less)

Notwithstanding any other provision of this by-law the Council may issue a Stallholders Licence to a charitable organisation without payment of a fee.

8. The Council may revoke any licence issued by it on any of the grounds set out in Clause 3 hereof, or upon any of the following grounds:----

- 8.1 that the licensee has committed a breach of the terms or conditions of the licence:
- 8.2 that the licensee is not conducting his business in a respectable or sober manner:
- that the licensee has assigned his licence or does not himself carry on the 8.3 business:
- 8.4 that the licensee is not regularly carrying on the business for which the licence was granted; or
- 8.5 that the stall does not comply with this by-law.

9. No person shall act as a stallholder or operate a stall:---

- 9.1 without being licensed by this Council;
- 9.2 in any place or part of the district other than that specified in the licence;
- 9.3 in respect of commodities or goods of a type description or place of origin not authorised by the licence;
- otherwise than in accordance with any conditions imposed by the Council 9.4 when granting the licence.

10. No stallholder shall:----

- 10.1 sell or offer for sale any commodity excepting between the hours of 7 a.m. and 6 p.m. or on any Sunday or Public Holiday;
- 10.2 deposit or store any box or basket under a vehicle or on the roadway or footpath;
- 10.3 shout his wares or make any violent outcry noises or disturbances;
- 10.4 conduct a stall in such a manner that the stall or customers obstruct the free passage of pedestrians or vehicles on any footpath or roadway; or

10.5 act in an offensive manner.

11. A person to whom a stallholders licence is issued shall maintain the stall in respect of which the licence is issued in good order and condition.

12. A stallholder shall:----

12.1 carry his licence with him and produce it upon demand to any authorised officer of the Council or to a member of the Police Force;

12.2 have his name legibly displayed on every stall operated by him.

13. The By-law Regulation Stalls and Stallholders made by the Shire of Swan-Guildford and published on Page 2302 of the *Government Gazette* of 7 August 1963 and the By-law Regulating Hawkers and Stallholders made by the Midland Junction Municipality and published on Page 254 of the *Government Gazette* of 20 January 1959, are hereby revoked.

14. Any person who shall commit a breach of any provision of this by-law or who shall be guilty of an offence against any provision of this by-law shall be liable to:—

14.1 a maximum penalty of \$200.00; and

14.2 a maximum daily penalty during breach of \$20.00 per day.

FIRST SCHEDULE.

SHIRE OF SWAN.

APPLICATION FOR A STALLKEEPER'S LICENCE.

TO DEAL IN THE FOLLOWING MERCHANDISE

DESCRIPTION OF CONSTRUCTION OF STALL—(Building Plans to be submitted if required)

Date

No.

Signature of Applicant.

SECOND SCHEDULE.

SHIRE OF SWAN.

STALLHOLDERS LICENCE.

Shire Clerk.

Dated this 23rd day of September, 1981. The Common Seal of the Shire of Swan was hereunto affixed by authority of a resolution of the Council in the presence of—

[L.S.]

Recommended-

C. M. GREGORINI, Shire President, R. F. COFFEY, Shire Clerk.

JUNE CRAIG, Minister for Local Government.

Approved by His Excellency the Governor in Executive Council this 25th day of November, 1981.

R. D. DAVIES, Clerk of the Council.

The Municipality of the Shire of Wanneroo.

By-law Relating to the Prevention of Damage to Footpaths.

IN pursuance of the powers conferred upon it by the abovementioned Act and of all other powers enabling it, the Council of the abovementioned Municipality hereby records having resolved on 26 August 1981, to make and submit for confirmation by the Governor, the following amendment to By-laws relating to the Prevention of Damage to Footpaths published in the *Government Gazette* on 10 March 1978.

Clause 5: Delete the words "One hundred dollars (\$100.00)" and substitute the following:

"... two hundred dollars (\$200.00) or a greater amount commensurate with the potential for damage as estimated by the Shire Engineer".

Clause 10: Add the following passage after the word "paid" in the ninth line of the by-laws:

"... and the Council may recover such amount by action in a Court of competent jurisdiction".

Dated this 3rd day of November, 1981. The Common Seal of the Shire of Wanneroo was hereunto affixed by authority of a resolution

of the Council in the presence of-

[L.S.]

Recommended-

Acting Shire Clerk.

J. REIDY-CROFTS

M. O'BRIEN,

JUNE CRAIG, Minister for Local Government.

Approved by His Excellency the Governor in Executive Council this 25th day of November, 1981.

R. D. DAVIES, Clerk of the Council.

President.

LOCAL GOVERNMENT ACT 1960-1981.

The Municipality of the Shire of Wanneroo.

By-laws Relating to the Use and Custody of the Common Seal of the Municipality.

IN pursuance of the powers conferred upon it by the abovementioned Act and of all other powers enabling it, the Council of the abovementioned Municipality hereby records having resolved on 26 August 1981 to submit for confirmation by the Governor the following by-laws relating to the Use and Custody of the Common Seal:—

1. The form of the Common Seal of the Municipality of the Shire of Wanneroo is:-----



2. The form of the Sealing Clause of the Municipality is:— The Common Seal of the Shire of Wanneroo was

hereunto affixed by authority of a resolution

of the Council in the presence of-

President.

Shire Clerk.

3. The Shire Clerk shall be responsible for the care and safe keeping of the Common Seal.

4. The Common Seal shall not be affixed to any document unless-

- (a) The Council has, at a meeting of the Council, resolved that the Common Seal be affixed to that document; and
- (b) it is affixed by the President or the person for the time being acting in that capacity in the presence of the Shire Clerk or the person for the time being acting in that capacity who shall both sign every instrument to which the Common Seal is affixed.

The Shire Clerk shall keep or cause to be kept a register of all documents to which 5. the Common Seal of the Municipality has been affixed.

Dated this 16th day of October, 1981. The Common Seal of the Shire of Wanneroo was hereunto affixed by authority of a resolution of the Council in the presence of-

[L.S.]

M. O'BRIEN,

President.

L REIDY-CROFTS Acting Shire Clerk.

Recommended-

JUNE CRAIG, Minister for Local Government.

Approved by His Excellency the Governor in Executive Council this 25th day of November, 1981.

R. D. DAVIES, Clerk of the Council.

LOCAL GOVERNMENT ACT 1960-1981.

Shire of Woodanilling.

By-laws for the Control and Management of the Woodanilling Sportsground Pavilion Equipment and Property on Reserve No. 5967.

IN pursuance of the powers conferred upon it by the abovementioned Act and all other powers enabling it, the abovenentioned upon it by the bovenentioned rate and an other 14 July 1981 to make and submit for confirmation by the Governor, an amendment to the By-law as published in the Government Gazette on 9 February 1970 as follows:-

(1) Delete By-law 2.

(2) Delete that Section headed Schedule of Charges.

Dated this 23rd day of October, 1981. The Common Seal of the Shire of Woodanilling was hereto affixed by authority of a resolution of the Council in the presence of-

[L.S.]

J. FORSYTH, President. P. A. ANNING, Shire Clerk.

Recommended-

JUNE CRAIG, Minister for Local Government.

Approved by his Excellency the Governor in Executive Council this 25th day of November, 1981.

R. D. DAVIES, Clerk of the Council.

PAINTERS' REGISTRATION ACT 1961-1976.

PAINTERS' REGISTRATION BOARD AMENDMENT RULES (No. 2) 1981.

MADE by the Painters' Registration Board and approved by His Excellency the Governor in Executive Council.

Citation. 1. These rules may be cited as the Painters' Registration Board Amendment Rules (No. 2) 1981.

Commence-ment. 2. These rules shall come into operation on and from 1 January 1982.

Principal 3. In these rules, the Painters' Registration Board Rules 1962*, as rules. amended, are referred to as the principal rules.

4. The Third Appendix to the principal rules is amended by deleting "60.00", "55.00" and "30.00" and substituting respectively— "75.00", "65.00" and "35.00". Third Appendix amended.

By His Excellency's Command,

R. D. DAVIES,

Clerk of the Council.

* Published in the Government Gazette on 27 December 1962 at pp. 4125-4134.

FACTORIES AND SHOPS ACT 1963.

FACTORIES AND SHOPS EXEMPTION ORDER 1981.

MADE under section 7 by the Minister for Labour and Industry.

Citation.

1. This Order may be cited as the Factories and Shops Exemption Order (No. 20), 1981.

1982 Perth International Motor Show.

2. It is hereby declared that the provisions of the Factories and Shops Act, 1963, as amended, other than those relating to Industrial Awards and Agreements, do not apply between the hours of 10.00 a.m. and 10.00 p.m. on Friday, January 29, 1982 to Monday February 1, 1982, inclusive; to that part of the Gloucester Park complex on which the 1982 Perth International Motor Show will be held.

R. J. O'CONNOR, Minister for Labour and Industry.

Approved by His Excellency the Governor in Executive Council.

R. D. DAVIES, Clerk of the Council.

PUBLIC EDUCATION ENDOWMENT ACT 1909-1970.

Office of the Minister for Education, Perth, 4 December 1981.

HIS Excellency the Governor in Executive Council, acting under the provisions of section 9A of the Public Education Endowment Act 1909-1970, has been pleased to approve the sale by the Trustees of the Public Education Endowment of land described as Ningham Location 1638 comprising Reserve No. 15118 described in Certificate of Title Volume 1596 Folio 10 vested in the Trustees of the Public Education Endowment pursuant to section 4 of the Act, and the transfer of the land to the purchasers free of all trusts.

> W. GRAYDEN, Minister for Education.

AGRICULTURE AND RELATED RESOURCES PROTECTION ACT 1976-1980.

NOTICE is hereby given, pursuant to section 68 of the Agriculture and Related Resources Protection Act 1976-1980, that it is proposed to use Sodium fluoroacetate (1080) for the poisoning of feral pigs (Sus scrofa) in the municipal districts, for the purposes of the Local Government Act 1960-1981, shown in the schedule below.

From the publication of this Notice, the taking of feral pigs for human consumption is prohibited until such time as a further Notice cancelling the prohibition is published.

A person who takes feral pigs for human consumption after the publication of this Notice, and before publication of a further Notice cancelling this prohibition, commits an offence against the Agriculture and Related Resources Protection Act 1976-1980.

Penalty: Five hundred dollars (\$500).

Warning: Any feral pigs taken are likely to endanger or be detrimental to human health or life if handled or consumed.

1 December 1981.

E. N. FITZPATRICK, Chairman, Agriculture Protection Board.

Schedules.

Shires of Murray, Boddington, Waroona, Williams, Collie, Harvey, Dardanup, Donnybrook-Balingup, Boyup Brook, Bridgetown-Greenbushes.

GRAIN MARKETING ACT 1975.

Grain Marketing (Authorized Grain) (Oats) Notice 1981.

By the Minister for Agriculture, under section 34A (1).

1. This notice may be cited as the Grain Marketing (Authorized Grain) (Oats) Notice 1981.

2. Oats is declared to be an authorized grain on and after the date on which this notice is published in the *Government Gazette*.

R. C. OLD, Minister for Agriculture.

PLANT DISEASES ACT 1914-1981.

Department of Agriculture, South Perth, 2 December 1981.

Agric. 904/63.

I, the undersigned Minister for Agriculture, being the Minister charged with the administration of the Plant Diseases Act 1914-1981, acting in the exercise of the power in this behalf conferred upon me by Regulation 5A of the Compulsory Fruit Fly Baiting Regulations, do hereby appoint Member Clarence Albert Ham as Chairman and Robert Michael Cottier as Member of the Boddington Compulsory Fruit Fly Baiting Scheme following the resignation of L. P. Price.

> R. C. OLD, Minister for Agriculture.

5033

BULK HANDLING ACT 1967-1981.

INTERPRETATION ACT 1918-1981.

BULK HANDLING AMENDMENT REGULATIONS 1981.

MADE by His Excellency the Governor in Executive Council.

1. These regulations may be cited as the Bulk Handling Amendment Regulations 1981.

In these regulations the Bulk Handling Act Regulations 1967*, as regulations. amended, are referred to as the principal regulations.

Commence-3. These regulations shall come into operation on the day on which the Bulk Handling Amendment Act 1981 comes into operation.

4. Regulation 2 of the principal regulations is amended-

- (a) by inserting, after "In these regulations", the followingand in the standards, ";
- (b) by deleting the definitions of "nominated seeds", "sheep weed", "sorghum", "spear grass" and "weevils";
- (c) by deleting the definition of-
 - (i) "bored" and substituting the following definition-
 - " "bored" means having been damaged by insects; ";
 - (ii) "foreign seeds" and substituting the following definition-" "foreign seeds", in relation to a particular type of
 - grain, means such seeds, other than the seeds of that type of grain, as are specified in the standards relating to that type of grain; ";
 - (iii) "grain sorghum" and substituting the following definition----
 - " "grain sorghum" means kernels of the cereal grass Sorghum bicolor; ";
 - (iv) "iron weed" and substituting the following definition-" "iron weed" or "sheep weed" means seeds of the plant Buglossoides arvensis; ";
 - (v) "kernel" and substituting the following definition-"kernel", in relation to-

 - (a) barley or oats, means seed of barley or oats, as the case requires, with the husk attached; or (b) sorghum or wheat, means seed of sorghum or
 - wheat, as the case requires, with the husk removed; ";
 - (vi) "melilotus" and substituting the following definition-
 - " "melilotus" means the plant Melilotus indicus or any nart thereof: " : part thereof;

(d) in the definition of-

- (i) "ball smut" by deleting "tritici" and substituting-" agropyri "; and
- (ii) "foreign material" by deleting "nominated seeds, eucalyptus, smut, sticks, stones, earth or insects" and substituting the following
 - eucalyptus, foreign seeds, objectionable foreign matter or smut "; and

(e) by inserting, in their appropriate alphabetical positions, the following definitions-

- "bitter seeds" means seeds of lupin varieties with an alkaloid content of more than 0.1 per cent;
- "blue kernels" means kernels of barley with a blue aleurone layer;
- "brome" or "spear grass" means seed of a plant of the genus Bromus;

"lupins" means seeds of the plant Lupinus albus, Lupinus angustifolius or Lupinus luteus;

- "objectionable foreign matter" means earth, insects, snails, sticks, stones and any other objectionable contaminant, other than foreign material or foreign seeds, specified in the standards relating to a particular type of grain;
- "rapeseed" means seeds of the plant Brassica campestris or Brassica napus;
- "Rutherglen Bug" means the insect Nysius vinitor;
- "standard" means standard notified in writing to, or adopted by, the Company under section 6A of the Act; ".

Reg. 3 repealed.

5. Regulation 3 of the principal regulations is repealed.

Reg. 10 amended.

Regulation 10 of the principal regulations is amended in subregula-(2) (1) by deleting "natural port terminal as gazetted" and sub-6. tion (2) (1) by deleting stituting the following-

" appropriate port terminal "

* Published in the Government Gazette on 4 January 1968 at pp. 2-24.

Reg. 2 amended.

ment.

Citation.

Principal

Reg. 11 amended.

7. Regulation 11 of the principal regulations is amended-

(a) in subregulation (2) by-

- (i) deleting "and" after the semi-colon at the end of paragraph (b);
- (ii) deleting the full stop at the end of paragraph (c) and substituting a semi-colon; and
- (iii) inserting, after paragraph (c), the following-
 - (d) if the grain is wheat, the variety or varieties of wheat shown in that statement will be that or those, as the case requires, delivered to the receival point; and
 - (e) he will ensure that the full and true particulars of the variety or varieties of wheat actually delivered by him or his representative will be set out in the written statement referred to in subregulation (4) of this regulation,

and giving the postal address of the grower of the grain.

- (b) in subregulation (4) by-
 - (i) deleting "and" after the comma at the end of paragraph (a) (v);
 - deleting the full stop at the end of paragraph (a) (vi) and

- (iii) inserting, after paragraph (a) (vi), the following subparagraph-
 - " (vii) if the grain so tendered is wheat or barley, variety or varieties thereof. ";

and

- (c) in subregulation (6) by-
 - (i) deleting "the name of the grower, and the" and substituting the following
 - the name of the grower, the "; and
 - (ii) inserting, after "interest of any other person in the grain", the following-
 - , the type of the grain and, if the grain is wheat, its variety

Reg. 13 amended.

8. Regulation 13 of the principal regulations is amended in subregulation (1) by deleting-

- (a) "primary noxious weeds as defined in the Noxious Weeds Act, 1950" in paragraph (g) and substituting the following
 - declared plants as defined in the Agriculture and Related Resources Protection Act 1976 ; and
- (b) paragraph (h).

Reg. 14 amended.

9. Regulation 14 of the principal regulations is amended in sub-regulation (1) (a) (iii) by deleting "each sample" and substituting the following-

each sub-sample "

Wheat sampling by officer after making determination.

After regulation 16 of the principal regulations, the following 10. regulation is inserted-

16A. If an officer of the Company at the receival point where any wheat is tendered to the Company proposes to take under section 43 (2a) of the Act a sample of the wheat so that the variety of the wheat may be determined, that officer shall-

(a) inform the grower concerned, or his representative, of the purpose for which that sample is to be taken;

(b) in the presence of the grower concerned or his representative-

- (i) draw a representative sample of not less than 3 litres:
- (ii) divide the sample referred to in subparagraph (i) of this paragraph into 3 equal sub-samples; and
- (iii) seal each sub-sample referred to in subparagraph (ii) of this paragraph, together with a statement showing the relevant details, in a sample bag supplied by the Company;
- (c) fasten securely to each of the sample bags referred to in paragraph (b) (iii) of this regulation an address label showing the date, that the grain is wheat, the variety nominated by the grower concerned or his representative, the name of that receival point and the letters "SV";
- (d) give one of the sub-samples referred to in paragraph (b) of this regulation to the grower concerned or his representative:
- (e) send one of the sub-samples referred to in paragraph (b) of this regulation to the Perth office of the Company;

Reg. 16A inserted.

- (f) send one of the sub-samples referred to in paragraph (b) of this regulation to the Australian Wheat Board so that the variety of the wheat may be determined; and
- (g) if a weighbridge ticket is issued, mark it or cause it to be marked with the letters "SV" in the space provided for marking varietal discount. ".

Reg. 18 amended.

- 11. Regulation 18 of the principal regulations is amended by repealing—(a) subregulation (1); and
 - (b) subregulations (4), (5), (6), (7) and (8) and substituting the following subregulations—
 - " (4) A sample of not less than one half of a litre shall be used to determine the proportions of—
 - (a) in the case of six-row barley, oats or grain sorghum, screenings;
 - (b) in the case of two-row barley, six-row barley or oats, sappy green kernels and smut;
 - (c) in the case of two-row barley or six-row barley, ryegrass; and
 - (d) admixtures of-
 - (i) in the case of any type of grain, foreign seeds and unwanted varieties specified in the standards relating to that type of grain;
 - (ii) in the case of wheat, unmillable material;
 - (iii) in the case of two-row barley, six-row barley or oats, sappy green material; and
 - (iv) in the case of two-row barley, foreign material.

(5) A sample of approximately one half of a litre, adjusted to the weight of one half of a litre of grain having a bulk density of 70 kilograms per hectolitre by adding or subtracting, as the case requires, from that sample, shall be used to determine the proportion by mass—

(a) in the case of two-row barley, of screenings;

(b) in the case of lupins, of foreign material.

(6) An inspection of each load shall be made to determine-

(a) in the case of any type of grain, the presence or absence of kernels or seeds, as the case requires—

- (i) which are sprouted, immature, damaged or affected in such manner or to such extent as is specified; and
- (ii) for which no tolerance is permitted,
- in the standards relating to that type of grain;
- (b) in the case of any type of grain other than rapeseed or linseed, the presence or absence of admixtures of objectionable foreign matter;
- (c) in the case of rapeseed or linseed, the presence or absence of admixtures of objectionable foreign matter other than Rutherglen Bugs;
- (d) in the case of any type of grain, the moisture content of that load;
- (e) in the case of two-row barley, the variety thereof; (f) in the case of any type of grain, the presence or
- absence of admixtures of foreign seeds for which no tolerance is permitted in the standards relating to that type of grain; and
- (g) in the case of wheat, the presence or absence of green immature material.

(7) The proportions of kernels or seeds, as the case requires-

- (a) which are sprouted, immature, damaged or affected in such manner or to such extent as is specified; and
- (b) for which some tolerance is permitted,

in the standards relating to the type of grain concerned shall be determined by using a sub-sample of not less than—

- (c) in the case of wheat, oats or grain sorghum, 500 kernels;
- (d) in the case of two-row barley or six-row barley and subject to subregulation (8) (a) of this regulation, 400 kernels;
- (e) in the case of lupins, 600 seeds; and
- (f) in the case of rapeseed or linseed and subject to subregulation (8) (c) of this regulation, 15 grams.
- (8) A sub-sample of not less than-
 - (a) in the case of two-row barley, 200 kernels shall

be used to determine the proportion of— (i) skinned and broken kernels; or

(ii) kernels or other varieties of barley;

- (b) in the case of oats, 2 000 kernels shall be used to
- determine the proportion of admixture of brome; (a) in the case of represent 1000 seeds shall be used
- (c) in the case of rapeseed, 1 000 seeds shall be used to determine the proportion of heat damaged seeds;
- (d) in the case of oats, 500 kernels shall be used to determine the proportion of foreign material;
- (e) in the case of six-row barley, 400 kernels shall be used to determine the proportion of foreign material; and
- (f) in the case of rapeseed or linseed, 100 grams shall be used to determine the proportion of foreign material and Rutherglen Bugs.

(9) A grower shall, before delivering any rapeseed to the Company, submit a representative sample of not less than one litre of the rapeseed to the Company for the purpose of determining the proportion of erucic acid in the oil of the rapeseed. ".

12. The First Schedule and the Second Schedule are repealed.

First and Second Schedules repealed.

By His Excellency's Command, R. D. DAVIES,

Clerk of the Council.

STOCK DISEASES (REGULATIONS) ACT 1968-1978.

ENZOOTIC DISEASES AMENDMENT REGULATIONS (No. 7) 1981.

MADE by His Excellency the Governor in Executive Council.

Regulations (No. 7) 1981.

Citation.

Principal regulations. Reg. 34A amended. 2. In these regulations the Enzootic Diseases Regulations 1970*, as amended, are referred to as the principal regulations.

1. These regulations may be cited as the Enzootic Diseases Amendment

3. Regulation 34A of the principal regulations is amended by deleting subregulation (4) and substituting the following subregulations—

(4) The provisions of Part 2 of the Table in the Fifth Schedule apply in relation to the movement of cattle for the purpose of immediate slaughter.

(5) The conditions imposed by the Fifth Schedule may be varied or substituted by the Chief Inspector, in writing. " .

Third Schedule amended.

									principal	regulations	is
delete	d and	the f	follo	wing	form is	substitute	ed-	-			

" Form No. 3.

STOCK DISEASES (REGULATIONS) ACT 1968. Regs. 13, 34A, 101.

PERMIT TO MOVE STOCK/ANIMAL PRODUCTS.

I hereby permit	(Name of C		
of	(Address of		to consign
	stock/animal pro	oducts from	
to	for th	~ ~	
and subject to the	following condition		
			•••••••••••••••••••••••••••••••••••••••
			• • • • • • • • • • • • • • • • • • • •
DESCRIPTION	BRANDS/	TAIL TAG	DATES/RESULTS OF BIOLOGICAL
DESCRIPTION	EARMARKS	NO.	TESTS/DIPPINGS
Name and Address			
Date of Movement			
Type of Transport Name of Stock Ag			
The stock are/are n			
			Order No)
Inspector		Address	
Date			

Fifth Schedule amended. The Fifth Schedule to the principal regulations is amended—

 (a) in the Table, by deleting from the last item in Column 3, "10" and "12";

(b) by adding at the end of the Table the following-

" Part 2

Column 1	Column 2	Column 3
From	То	Prohibitions and Conditions
Brucellosis Quarantine Herd Tuberculosis Quarantine Herd Tuberculosis Control Area Cattle Tick Infected Area	Any Area Any Area Any Area Cattle Tick Free Area	1 1 1, 10
		, 5

(c) by deleting item 9 of the conditions set out below the Table and substituting the following item—

" 9. Cattle—

(a) shall be-

- (i) subjected to an approved regime of dipping; or
- (ii) consigned directly from a property on which the cattle have been depastured for at least 6 months and on which cattle tick is not known or suspected to exist; and
- (b) shall be presented free of tick, and-
 - (i) shall be dipped in an approved insecticidal solution lethal to cattle tick and dipped or sprayed with an approved insecticidal solution lethal to buffalo fly, under the supervision of an Inspector;
 - (ii) shall be moved out of the infected area within 72 hours of being dipped, by road transport, sea vessel or aircraft. ";
- (d) by deleting item 10 of the conditions set out below the Table and substituting the following item—
 - 10. Cattle consigned directly for slaughter-

(a) shall be—

44

- (i) subjected to an approved regime of dipping; or
- (ii) consigned directly from a property on which the cattle have been depastured for at least 6 months and on which cattle tick is not known or suspected to exist;

(b) shall be presented free of tick, and-

- (i) shall be dipped in an approved insecticidal solution lethal to cattle tick and dipped or sprayed with an approved insecticidal solution lethal to buffalo fly, under the supervision of an inspector;
- (ii) shall be moved out of the infected area within 72 hours of being dipped;
- (iii) shall not be unloaded anywhere en route to the destination endorsed on the permit, without the permission of an inspector. ";

(e) by deleting item 12 of the conditions set out below the Table.

By His Excellency's Command,

R. D. DAVIES, Clerk of the Council.

STATE TENDER BOARD OF WESTERN AUSTRALIA

Tenders for Government Supplies

Date of Advertising	Schedule No.	Supplies Required	Date of Closing
1981			1981
Nov. 13	851A/1981	Penstocks for Munster Main Pumping Station No. 2-M.W.B.	Dec. 10
Nov. 20	868A/1981	Coldmix to selected Dumpsites (1 year period)—Bunbury Division—M.R.D.	Dec. 10
Nov. 20	871A/1981	Seventeen (17) tonne Mobile Crane with Lifting Magnet (1 only)—Westrail	Dec. 10 Dec. 10
Nov. 20	872A/1981	Eight (8) tonne capacity, Tractor mounted Mobile Crane (1 only)—Westrail	Dec. 10
Nov. 20	873A/1981	Four (4) tonne capacity, Tractor mounted Mobile Crane (1 only)—Westrail	Dec. 10 Dec. 10
Nov. 20	874A/1981	Manual Iraining and Workshop equipment No. 1. Lother Drilling and	
Nov. 20	877A/1981	Mortising machines—P.W.D Triplex Pump for Mud Rotary Drilling (1 or 2 only)—Mines Department	Dec. 10
Nov. 20	878A/1981	corders (2 only), Reproducer (1 only), V.H.F. Low Band MC Transceivers (approx. 225 only) and Portable V.H.F. Transceivers (approx. 25 only)—	Dec. 10
Nov. 20	970 4 /1001	Police Department	Dec. 10
Nov. 20 Nov. 20	879A/1981	Caravans, 3-metre (6 only)—Agriculture Department	Dec. 10
	880A/1981	Machine Tool Equipment for various Government Departments	Dec. 10
Nov. 20	882A/1981	Tags, Vinyl for Cattle (2 000 000 approx.)—Agriculture Department	Dec. 10
Nov. 20	884A/1981	(3 only)—Westrail	Dec. 10
Nov. 20	875A/1981	Computer Terminal Display Units and Terminal Printer Uselth Computing	Dec. 17
Nov. 20	881A/1981	Service (1 year period) Bread, for Agricultural Senior and District High Schools (1 year period)— Education Department	Dec. 17
Nov. 27	890A/1981	Transformers for Beenyup Wastewater Treatment Plant Aeration Augment- ation-M.W.B.	Dec. 17
Dec. 4	895A/1981	Tea, Tea Bags and Instant Tea (1 year period)-Various Govt. Departments	Dec. 17
Dec. 4	897A/1981	Double Entry Hot Air Sterilizing Oven (1 only)-P.W.D.	Dec. 17 Dec. 17
Dec. 4	901A/1981	Ultrasonic Density Meters (3 only) for Beenyup Upgrade Extension 2-M.W.B.	Dec. 17 Dec. 17
Dec. 4	905A/1981	Transportable 3-bedroom Home for Meekatharra Area—Mines Department	Dec. 17 Dec. 17
Nov. 27	885A/1981	Central Data Processing Facilities—Inhouse or Equivalent Bureau Facilities—	
Dec. 4	893A/1981	Toilet Deodorant Cakes (recalled Item 19)—Soaps, Soap Powders, Bleaches, Cleansers, Metal and Furniture Polishes Contract—Various Govt. De-	Jan. 7
Dec. 4	907A/1981	partments	Jan. 7
Dec. 4	908A/1981	Narrow Gauge Sleeper Renewer Machines (2 only)—Westrail	Jan. <u>7</u>
Dec. 4	909A/1981	Bed Type Universal Milling Machine (1 only)—Westrail	Jan. 7
	910A/1981	Word Processing System—Education Department	Jan. 7
	911A/1981	VHF Low Band Multi Channel Transceivers-(approx. 35)-Forests Dept.	Jan. 7
	,	Spectrophotometers (3 only): Flame Photometers (3 only): Tissue Embedding Centre (1 only): ph Meter Tester (1 only)—State Health Laboratory Services	Jan. 7
Dec. 4	912A/1981	16 mm Film Projectors (40 only)—Education Department	Jan. 7
Dec. 4	898A/1981	Bandages and Dressings (1 year period)—various Govt Departments	Jan. 14
Dec. 4	899A/1981	Readymixed Concrete (1 year period) P W D	Jan. 14
Dec. 4	900A/1981	M.W.B Mits (3 only) for Mitchell Road Water Pumping Station—	Jan. 14
Dec. 4	904A/1981	Alarm Dialling Equipment (2 year named) DWD	Jan. 14 Jan. 14
Dec. 4	902A/1981	Heavy Duty VHF Radio Equipment (2 year period) P W D	Jan. 14 Jan. 21
Dec. 4	903A/1981	Light Duty VHF Radio Equipment (2 year period)—P.W.D	Jan. 21 Jan. 21

For Sale by Tender

Date of Advertising	Schedule No.	For Sale						
1981			1981					
Nov. 27 Nov. 27	887A/1981 888A/1981	Scott Bonnar Five Gang, Model 29053 "A" Frame, Lawn Mower at East Perth Copper Off-Cuts, Scrap Copper Wire and Brass Filings (1 only Drum approx.	Dec. 10					
Nov. 27	889A/1981	280 kg) at East Perth Dodge D5N 698 Crew Cab Truck (1100 240) at East Perth	Dec. 10					
Nov. 27 Dec. 4	886A/1981 891A/1981	1979 Holden HZ Station Wagon (XOL 389) at Karratha	Dec. 10 Dec. 17					
Dec. 4	892A/1981	Atlas Copco KT6B Air Compressor at East Perth Coates 72 TMK6 Vibrating Roller (MRD 744) at East Perth	Dec. 17 Dec. 17					
Dec. 4	894A/1981 896A/1981	1978 Suzuki LJ80 Van (XOG 000) recalled at Forrestfield	Dec. 17 Dec. 17					
Dec. 4	906A/1981	Linotype Metal (approx. 2 tonnes) at Station Street, Wembley Purchase and Removal of used oil (1 year period)—ex various Govt. Depart-	Dec. 17					
		ments	Dec. 17					

Tenders addressed to the Chairman, State Tender Board, 74 Murray Street, Perth, will be received for the abovementioned schedules until 10 a.m. on the dates of closing.

Tenders must be properly endorsed on envelopes otherwise they are liable to rejection.

Tender forms and full particulars may be obtained on application at the Tender Board Office, 74 Murray Street, Perth and at points of inspection.

No Tender necessarily accepted.

STATE TENDER BOARD OF WESTERN AUSTRALIA—continued.

ACCEPTANCE OF TENDERS

Schedule No.	Contractor	Particulars	Department Concerned	Rate
		Supply and Delivery of		
333A/81	Gilbert Lodge & Co. Ltd.	One (1) only Wheel Mounting and De- mounting Press	Westrail	\$53 310
413A/81	Westcrane P/L		Westrail	\$74 573 each
586A/81	Various	Drafting, Photographic and Plan Printing Materials (1 year period)	Various	Details on application
528A/81	Eschmann Australia Pty. Ltd.	Eight (8) only General Operating Tables	S.C.G.H	\$15 800 each
669A/81	Skipper Truck Centre	Item 1: One (1) only Truck, Five Tonne, Diesel Table Top	Westrail	\$17 471
		Item 3: One (1) only Truck, Seven Tonne, Diesel Table Top		\$21 710
		Item 6: Two (2) only Trucks, Five Tonne, Diesel Table Top		\$17 921 each
599A/81	Western Business Machines P/L	Item 1: Stencil, White Typing, Long Run, Dual Head	Education	\$4.10 box of 50
	Widemines 172	Item 2: Stencil, Blue Graph, Dual Head Item 2: Stencil, Green Tracing, Dual Head Item 4: Stencil, White Typing, Long Run Item 5: Stencil, Green Tracing Item 6: Stencil, Blue Graph Item 7: Ink, Duplicating, Black in 455 ml Tubes for Gestetner		\$5.50 box of 50 \$5.50 box of 50 \$4.10 box of 50 \$5.50 box of 50 \$5.50 Box of 50 \$1.72 per tube
		Item 8: Ink, Duplicating, Black in Plastic Tubes for Roneo		\$2 per tube
		Item 9: Ink, Duplicating, Black for Rex Rotary, 300 ml can		\$1.85 per can
729A/81	Noel B. Hassel P/L	One hundred and fifty (150) tonnes only of Coke, Foundry Illawarra	Westrail	\$237 tonne
735A/81	Various	Bottom Welded Polyethylene (low density) Bags and Polythene Film Rolls	Various	Details on application
747A/81	Lucas Industries Aus- tralia Ltd.		Westrail	\$28 000
753A/81	Disposable Products P/L	Disposable Plastic Sterile Petri Dishes	Various	\$6.20 per 100
	1,2	Purchase and Removal of		
827A/81	G. P. Sweeny	Landrover 109 in. WB 4 cylinder Hard Top (MRD 2061) at Derby	M.R.D	\$1 511.81
34A/81	Ray Mack Motors	Holden One Tonne Tray Top, 1978 HZ (XQF 711) at Broome	P.W.D	\$1 951
350A/81	R. T. & P. A. Cole	Dodge Fuso 2.3 Ton Truck, 1976 (UQZ 104) at East Perth	M.R.D	\$1 195
668A/81		All Tenders Declined Supply and Delivery of Road Motor Ve-	Westrail	
		hicles—Semi-Trailers (4 only), 15 Tonne Semi-Table Top Trailers (4 only)		
741A/81		Purchase and Removal of Isuzu KB25 Utility (MRD 4532) at Derby	M.R.D.	
758A/81		Purchase and Removal of 1978 Gemini ATD Automatic Sedan (MRD 3432) at Derby	M.R.D.	
767A/81		Supply and Delivery of Crushed Rock Ballast (approx. 7 500 tonnes)	Westrail	

MAIN ROADS DEPARTMENT

TENDERS

Tenders are invited for the following projects.

Tender documents are available from the Clerk in Charge, Orders Section, Main Roads Department, Waterloo Crescent, East Perth.

Tender No.	Description		Closing Date 1981/82		
99/81 104/81	Fabrication and Erection overhead Sign Gantries Kw Office Cleaning Kununurra Acceptance of Tenders	vinana Freeway December 8 January 12			
Tender No.	Description	Successful Tenderer	Amount		
88/81	Manufacture and Supply of Kitchen Cupboards, Derby	Geraldton Building Co	\$ 2 515		

GOVERNMENT PRINTING OFFICE OF W.A. TENDERS FOR GOVERNMENT PRINTING

Tenders are invited for the supply of the undermentioned stores.

Tenders close at Wembley at 10.00 a.m. on 14 December, 1981.

Tender No.	 Description		 	 	 Size (mm)
CP 10810	 7 200 pads of 20 leaves	 	 	 	 90 x 160 mm
CP 10845	 300 Self Adhesive Labels	 	 	 	 179 x 60 mm
CP 10849	 2 500 single leaves	 ·	 	 	 210 x 148 mm
CP 10850	 400 books of 50 in triplicate		 	 	 148 x 105 mm
CP 10851	 200 books of 50 in triplicate	 	 	 	 99 x 210 mm

SPECIAL NOTE-STOCK:

Country of Origin.

Brand or make of material. 3.

In this contract preference may be given to W.A. or other Australian made stocks in accordance with Government Policy.

ACCEPTANCE OF TENDERS

Tender No.	Particulars of Stores				Successful Tenderer	Amount
		 	 	a - Filina ana ang talang		\$
CP 10740	500 pads of 50 leaves	 	 		Port Print	226
CP 10741	10 books of 100 in triplicate		 		Pilpel Print	98
CP 10748	10 000 forms	 	 		Baskerville & Pratt	289

WILLIAM BROWN,

Government Printer.

APPOINTMENTS.

(Under section 6 of the Registration of Births, Deaths and Marriages Act, 1961-1979.) Registrar General's Office,

Perth, 30 November 1981.

THE following appointments have been approved:— R.G. No. 82/71.—Sergeant Bruce King McCulloch has been appointed as Assistant District Registrar of Births and Deaths for the Merredin Registry District to maintain an office at Kellerberrin during the absence

to maintain an office at Kellerberrin during the absence on leave of Sergeant P. J. Archibald. This appoint-ment dates from 30 November 1981 to 10 January 1982. R.G. No. 506/81.—Mr. John Antoni Klarich has been appointed as Assistant District Registrar of Births and Deaths for the Roebourne Registry District to maintain an office at Karratha pending a permanent appointment. This appointment dates from 25 Novem-ber 1981. ber 1981.

R. A. PEERS. Acting Registrar General.

MINING ACT 1904.

Appointments.

Department of Mines,

Perth, 25 November 1981.

THE Governor in Executive Council has been pleased

James Adair as Acting Mining Registrar, Bridgetown to date from 6 October 1981.
 Robert Allen Franchina as Mining Registrar, Broome to date from 21 October 1981.

James Adair as Acting Mining Registrar, Kunu-nurra to date from 16 November 1981. 3rd Class Constable Alec F. Fagon as Bailiff of the Warden's Court Coolgardie to date from 16 November 1981.

> D. R. KELLY. Under Secretary for Mines.

COAL MINES REGULATION ACT 1946.

Appointment.

Department of Mines, Perth, 20 November 1981.

THE Hon. Minister for Mines has been pleased to re-appoint Robert Shaw Ferguson as a member and Chairman of the Board of Trustees of the Collie Coal Mines Accident Relief Fund Trust for a further period of twelve months from 24 December 1981.

inter a chara () me

D. R. KELLY

Under Secretary for Mines.

CORRIGENDUM. MINING ACT 1904.

THE notice appearing in the *Government Gazette* No. 71 dated 4 September 1981 under the heading Mining Act 1904 page 3912 under the sub-heading The undermentioned applications were approved conditionally:—

Gold Mining Leases is amended by deleting the number "08/69". D. R. KELLY

Under Secretary for Mines.

ERRATUM.

MINING ACT 1904.

THE notice appearing in the *Government Gazette* No. 86 dated 20 November 1981 under the heading Mining Act 1904 page 4787 under the sub-heading The undermentioned applications were approved conditionally:—

Gold Mining Leases is amended by deleting the number "29/5143" and substituting therefor "29/6143" and by deleting the number "51/2657" and substituting therefor "51/2675".

D. R. KELLY Under Secretary for Mines.

PETROLEUM PIPELINES ACT 1969.

Notice of Application for a Pipeline Licence.

I, PETER VERNON JONES, Minister for Mines in the State of Western Australia give notice pursuant to section 8 (4) of the Petroleum Pipelines Act 1969 that I have received an application dated 12 November 1981 for a licence to construct and operate a pipeline for the conveyance of natural gas from the Woodada gas field to the WANG Pipeline Compressor Station No. 1 some 12 km north of Eneabba.

A map showing the proposed route of the pipeline may be examined between 10.00 a.m. and 3.30 p.m., Monday to Friday inclusive until 18 December 1981 at the public counter of the Surveys and Mapping Branch of the Mines Department, Mineral House, 66 Adelaide Terrace, Perth.

PETER VERNON JONES. Minister for Mines.

Tenderers are requested to specify-

MINING ACT 1904

Department of Mines, Perth, 25 November 1981.

IN accordance with the provisions of the Mining Act, 1904 His Excellency the Governor in Executive Council has been pleased to deal with the following mining tenements and Temporary Reserves.

D. R. KELLY, Under Secretary for Mines.

The undermentioned applications for Leases were approved conditionally:

GOLD MINING LEASES

Goldfield			District			No. of Applications
Coolgardie			Coolgardie			15/6526, 15/6717, 15/6770, 15/6950
Coolgardie			Kunalling			16/1248
Murchison			Cue			20/2554, 20/2573, 20/2612, 20/2613, 20/2617 to 20/2620
Broad Arrow	••••					24/2765 to 24/2775, 24/2814, 24/2820, 24/2821, 24/3131 24/3132, 24/3146
East Coolgardie			East Coolgardie			26/7271 26/7331, 26/7333, 26/7334, 26/7336, to 26/7338 26/7340, 26/7343, 26/7344, 26/7346, 26/7347, 26/7349 26/7350, 26/7352, 26/7353, 26/7355, 26/7357 and 26/7359 to 26/7384
North East Coolg	ardie		Kanowna			27/1752, 27/1759, 27/1762
North East Coolg			Kurnalpi			28/587
North Coolgardie			Menzies			29/6095, 29/6219
North Coolgardie			Ularring			30/1398 to 30/1402
North Coolgardie			Yerilla			31/1555. 31/1597
Mt. Margaret			Mt. Malcolm			37/2331, 37/2332, 37/2465 to 37/2467, 37/2690 to 37/2693 37/2775, 37/2824, 37/2989 to 37/2990
Mt. Margaret			Mt. Morgans			39/731 to 39/738, 39/817, 39/818, 39/986A, 39/1037, 39/103
			Niagara			40/1087 to 40/1090, 40/1127 40/1155
Pilbara			Marble Bar			45/1670 to 45/1673
Pilbara						47/401 and 47/402
Murchison	••••		Meekatharra		••••	51/2452, 51/2495 to 51/2497, 51/2777
Peak Hill		••••				52/845
East Murchison		••••	Black Range			57/1372, 57/1464 to 57/1468
Murchison	••••	••••	Mt. Magnet			58/1991, 58/1992, 58/2009, 58/2029, 58/2317, 58/2318
	••••		Wit. Wagnet		••••	58/2321 to 58/2323, 58/2333 to 58/2335, 58/2340, 58/2342 58/2435,
Yalgoo		••••				59/1549 to 59/1554
Dundas	•			••••		63/2752
Yilgarn						77/4875, 77/4876, 77/5099, 77/5109, 77/5110, 77/5112
Kimberley						80/229

MINERAL LEASES

Goldfield		District	- •	 No. of Applications	
Mt. Margaret	 	Mt. Malcolm		 37/69 to 37/71	

The undermentioned Mineral Leases were renewed for a further term of twenty-one (21) years from 1/1/1982.

Goldfield	No. of Lease		
Greenbushes Mineral Field	01/647 and 01/648		

The undermentioned Gold Mining Leases were declared forfeited for Breach of Labour conditions and prior right of applications are granted under Section 107, Sub-Section (1).

Goldfield	District	No. of Lease	Lessee	Name of person(s) to whom prior right of applications are granted
Mt. Margaret	Mt. Malcolm	37/2534	Trevor John Harrison	M.G.M. Mining and Exploration Co. Pty. Ltd.
Mt. Margaret	Mr. Morgans	39/668	Dennis Richard Abercrombie Matheson	Eugene Granich

The undermentioned applications for Gold Mining Leases were refused.

Goldfield			District			No. of Applications
Ashburton Murchison Mt. Margaret North Coolgardie Murchison Kimberley	· · · · · · · · · · · · · · · · · · ·	···· ···· ····	Cue Mt. Malcolm Niagara Mt. Magnet	·····	·	08/110 20/2514 to 20/2516 37/2711 to 37/2712 40/1117 to 40/1119 and 40/1149 to 40/1157 58/2336 to 58/2339 and 58/2343 to 58/2416 80/194 to 80/196

MINING ACT 1904—continued.

The surrender of the undermentioned Leases were approved.

			COAL	MIN	ING LEASES	
Goldfield		District			No. of Leases	
West Kimberley	 				04/41 to 04/61 and 04/63 to 04/127	
			GOLD	MIN	ING LEASES	
Goldfield		District	_		No. of Leases	
Mt. Margaret Mt. Margaret	 	Mt. Malcolm Mt. Morgans		••••	37/2234 39/762	-
			MI	NERA	L LEASES	
Goldfield	 	District			No. of Leases	
Dundas	 				63/38 to 63/40	

The undermentioned applications for Authority to Mine on Reserved and Exempted Lands were approved conditionally.

Authority to Mine No.	Tenement No.	Goldfield
04/1078 and 04/1079 08/214A, 08/215 to 08/227, 08/228 to 08/230 and 08/231 to 08/236 36/217 36/221 37/77 and 37/780 37/781, 37/783 and 37/784 38/1344 to 38/1347 	Mineral Claims 04/5277 and 04/5278 Mineral Claims 08/3438, 08/3439 to 08/3451, 08/3458 to 08/3460 and 08/3465 to 08/3470 respectively Mineral Claim 36/4600 Mineral Claims 36/4650 Mineral Claims 37/7303 and 37/7306 Mineral Claims 37/7308, 37/7310 and 7311 respectively Mineral Claims 38/7977, 38/7980, 38/7985 and 38/8003	West Kimberley Ashburton East Murchison East Murchison Mt. Margaret Mt. Margaret Mt. Margaret
46/105	respectively Dredging Claim 46/208 Mineral Claims 57/4739 and 57/4740 Mineral Claims 59/7710 and 59/7711 Mineral Claim 63/3369 Mineral Claim 63/3813 Mineral Claims 63/3844 and 63/3846 Mineral Claims 63/3844 and 63/3846 Mineral Claims 77/7485 to 77/7494 Mineral Claims 80/6921 to 80/6925 and 80/6945 respectively Mineral Claims 80/7492 Mineral Claims 80/7524 to 80/7532, 80/7534 to 80/7545, 80/7548, 80/7550 to 80/7554, 80/7557 to 80/7564 and	Pilbara East Murchsion Yalgoo Dundas Dundas Dundas Yilgarn Kimberley Kimberley
to 80/758, 80/761 to 80/764 80/1104	80/7567 to 80/7570 respectively Mineral Claim 80/8177	Kimberley

The undermentioned Licenses to Treat Tailings were approved for a period of twelve (12) months from 23/11/81 to 22/11/82.

Goldfield		District		License No.	
Murchison Mt. Margaret	 	Cue Mt. Malcolm	 	20/78 (3952H) to 20/81 (3955H) 37/107 (4009H)	

The undermentioned Licenses to Remove and Treat Tailings were approved for a period of twelve (12) months from 2/11/81 to 1/11/82.

Goldfield		District		License No.	
Coolgardie Yilgarn	 	Coolgardie	 	15/13 (3740H) 77/296 (3996H) to 77/298 (3998H)	

The undermentioned Licenses to Remove and Treat Tailings were approved for a period of twelve (12) months from 23/11/81 to 23/11/82.

Goldfield			District		License No.	
Murchison Dundas				Meekatharra	 	51/145 (4524H) 63/48 (3727H)

The undermentioned Licenses to Remove and Treat Mining Material were aproved for a period of twelve (12) months from 23/11/81 to 22/11/82.

Goldfield	District		License No.	.,				
Yilgarn	 						77/341 (4371H) and 77/342 (4372H)	· · ·

MINING ACT 1904—continued.

Goldfield			District				License No.	
Murchison			Meekatha	rra			51/111 (4023H) to 51/122 (4034H)	
The undermention months from 2/11	ed app /81 to	licatior 1/11/8	for a Lice	nse to	Treat '	Tailing	and Mining Material was approved for a period of twelve (12)
Goldfield			District				License No.	
Murchison	····		Meekatha	rra			51/123 (4035H)	
The undermention	ed app	lication	s for Licens	es to T	reat T	ailings v	vere refused.	
Goldfield			District	<u> </u>			License No.	
Mt. Margaret North Coolgardie Yilgarn				····· ····	 	. 	37/88 (3972H) and 37/89 (3973H) 40/89 (4225H) 77/283 (3870H)	
The undermention	ed app	lication	s for Licens	es to F	Remove	Mining	Material were refused.	
Goldfield			District				License No.	
Mt. Margaret							37/109 (4112H) and 37/110 (4113H)	
The undermention	ed app	lication	for License	to Re	move a	nd Trea	t Mining Material was refused.	
Goldfield			District				License No.	-
East Coolgardie	•						26/211 (3523H)	
The undermention	ed Lic	enses to	o Treat Tail	ings we	ere rene	ewed fo	r a further period expiring on $20/7/1982$.	
Goldfield			District				License No.	
East Coolgardie East Murchison							26/168 (3019H) 53/29 (2989H)	
		enses f	n Treat Tail	ings w	ere ren	ewed for	r a further period expiring on 14/9/1982.	
Goldfield			District				License No.	
Coolgardie							15/49 (2576H) to 15/52 (2579H)	
The undermention	ed Lic	ense to	Treat Taili	ngs wa	s was r	enewed	for a further period expiring on 22/6/1982.	
Goldfield		_	District	-			License No.	
East Coolgardie							26/169 (3046H)	
The undermention	ed Lic	enses t	o Treat Tail	ings w	ere ren	ewed fo	r a further period expiring on $11/5/1982$.	
Goldfield			District				License No.	
North Coolgardie							29/58 (2945H) to 29/60 (2947H)	
The undermention	ed Lic	enses t	o Treat Tail	ings w	ere ren	ewed fo	r a further period expiring on 13/8/1982.	
Goldfield			District				License No.	
East Murchison							36/21 (2701H) to 36/23 (2703H)	
				· · ·				
	ed Lic	enses t		lings w	ere ren	ewed fo	r a further period expiring on 14/6/1982.	
Goldfield			District				License No.	
North Coolgardie	e						40/8 (2335H) and 40/9 (2336H)	
The undermention	ed Lic	enses t	o Treat Tai	lings w	ere ren	ewed fo	r a further period expiring on 30/5/1982.	_
Goldfield			District				License No.	
	e		,				40/27 (2717H) and 40/28 (2718H)	

MINING ACT 1904-continued.

Goldfield			District				License No.
Mt. Margaret							37/60 (3502H) and 37/61 (3503H)
The undermentio	ned Lic	ense to	Treat and	Remov	e Tailir	ıgs was	renewed for a further period expiring on $31/8/1982$.
Goldfield			District				License No.
Yilgarn							77/50 (2338H)
The undermentio	ned Lic	ense to	Remove an	d Trea	t Tailir	ngs was	renewed for a further period expiring on $27/4/1982$.
Goldfield			District				License No.
Murchison							51/53 (2827H)
The undermentio	ned Lic	enses t	o Remove a	nd Trea	at Taili	ngs wer	e renewed for a further period expiring on $3/2/1982$.
Goldfield			District				License No.
Murchison							51/54 (2847H) and 51/55 (2848H)
The undermentio	ned Lic	ense to	Treat Tail	ings an	d Mini	ing Ma	terial was renewed for a further period expiring on $14/7/1982$
Goldfield			District				License No.
East Murchison							1J/1964 (1557H)
The undermentio	ned Lic	ense to	Treat Taili	ngs an	d Mini	ng Mat	erial was renewed for a further period expiring on $5/8/1982$.
Goldfield			District				License No.
Yilgarn		· ·	• •				77/169 (2832H)

The rights of occupancy for the undermentioned Temporary Reserves have been granted for a term of twelve (12) months from the date of this notification.

No.	Occupant	Locality	Goldfield
8680H	C.R.A. Exploration Pty Limited	Buldania Townsite—31 km E.N.E.	Dundas
8681H	C.R.A. Exploration Pty Limited	Buldania Townsite-22 km N.E.	Dundas
8688H 8700H	Union Oil Development Corporation The Shell Company of Australia Limited	Albert Edward Range Barbwire Range	Kimberley West Kimberley
8702H 8703H	Chevron Exploration Corporation Australian Anglo American Pros- pecting Pty Ltd	Lake Violet/Barwidgee 8 km N.W. of Cooke Bluff Hill	East Murchison Pilbara
3705H to 8709H	Seltrust Mining Corporation Pty Limited	Various locations	Kimberley
8710H 8712H 8715H and 8716H 8723H	Uranerz Australia Pty. Ltd Maitland Mining N.L Western Collieries Limited Esso Exploration and Production Australia Inc.	10 km S.W. of Kunderong Range North of Cummins Range S.W. of Garries Lagoon 3 km S.W. of Cairn Hill Well	Peak Hill Kimberley Gascoyne Ashburton
8726H and 8727H 8732H	Conex Australia N.L C.R.A. Exploration Pty. Ltd	Lake Mends Nanambinia Homestead, 29 km S.S.W. of	Phillips River Warburton Mineral Field

The rights of occupancy for the undermentioned Reserves have been renewed:

No.	Occupant	For a further period ex- piring on	Locality	Goldfield
7123H to 7126H	PNC Exploration (Australia) Pty Ltd	19/7/1982	North and North-easterly of Queen Victoria Wildlife Sanctuary	Mt. Margaret and North East Coolgardie
7150H	Western Mining Corporation Limited and Armco Re- sources Pty Ltd	30/8/1982	North of Telfer	Pilbara
7154H to 7156H and 7167H	Western Mining Corporation Limited	13/8/1982	Throssell Range	Pilbara
7691H to 7693H	Southern Goldfields Limited	17/7/1982	Dairy Creek	Gascoyne
7744H and 7745H	Western Mining Corporation Limited	17/7/1982	13 km north of Atley Home- stead	East Murchison
7840Н	CSR Limited	11/9/1982	South-west of Roebourne Townsite	West Pilbara
7844H	Hamersley Exploration Pty Ltd	11/9/1982	Paraburdoo	West Kimberley
7849H	C.R.A. Exploration Pty Ltd	11/9/1982	South west of Mt. Palgrave	Ashburton and Gascoyne

GOVERNMENT RAILWAYS ACT 1904-1979.

_ ...

BY-LAW 54 AMENDMENT (No. 2) 1981.

MADE by the Western Australian Government Railways Commission and approved by His Excellency the Governor in Executive Council.
Citation. 1. These by-faws may be cited as By-law 54 Amendment (No. 2) 1981.
Principal 2. In these by-laws, By-law 54 of the Railway By-laws [*] , as amended, is referred to as the principal by-law.
Rule 64 amended. 3. Rule 64 in the Schedule to the principal by-law is amended in subrule (2) by inserting after "signal light." the following— "The marker plate incorporates the signal number.".
 Rule 84 in the Schedule to the principal by-law is amended by inserting after subrule (4) the following subrule— (5) The marker plate attached to the signal mast will incorporate arrows indicating route direction, and where the signal applies to more than one safeworking system, identification by letters of the safeworking system beyond the signal is shown as— ES—Electric Staff. ST—Staff and Ticket. SA—Single Line Automatic. DA—Double Line Automatic. ".
 Rule 131 in the Schedule to the principal by-law is amended— (a) in subrule (7) by deleting "A train" and substituting the following— "Subject to subrule (9) a train "; (b) by deleting subrule (9) and substituting the following subrule— "(9) A locomotive running alone, railcar or railcar set must not carry a side light. "; and (c) by deleting subrules (11), (15) and (16).
 Rule 432 amended. 6. Rule 432 in the Schedule to the principal by-law is amended— (a) in paragraph (b) by deleting paragraph (c) by deleting paragraph (c) by deleting paragraph
Dated this 31st day of August, 1981. W. I. McCULLOUGH, Commissioner, Western Australian Government Railways.
Approved by His Excellency the Governor in Executive Council this 10th day of November, 1981. J. E. A. PRITCHARD, Acting Clerk of the Council.

* Published in the Government Gazette 14 May 1940 and Schedule substituted in Government Gazette 1 October 1962.

IN THE SUPREME COURT OF WESTERN AUSTRALIA.

1981 Company No. 67.

In the matter of the Companies Act 1961 as amended and in the matter of Brunswick Nominees Pty Ltd. Notice of Winding up Order.

WINDING Up Order made 18 November 1981 by the Supreme Court of Western Australia.

Name and address of Liquidator:

Simon Andrew Lugard Fraser, C/- Messrs Price Waterhouse and Co., 200 St. George's Terrace, Perth, in the State of Western Australia. Dated the 30th day of November, 1981.

ted the sould day of restenser, 1981.

B. J. O'DONOVAN,

Crown Solicitor for the Commonwealth and Solicitor for the Petitioner.

(This notice is given by B. J. O'Donovan Crown Solicitor for the Commonwealth and Solicitor for the Petitioner whose address for service is 9th Floor Lombard House, 251 Adelaide Terrace, Perth. W.A. 6000. Telephone 325 8299.)

COMPANIES (CO-OPERATIVE) ACT 1943-1976

(Section 251.)

Notice of Final Meeting of Members and Creditors.

Bruce Rock District Farmers Co-operative Co Limited (in Liquidation).

NOTICE is hereby given that pursuant to the Companies (Co-operative) Act 1943-1976 a Final Meeting of the Members and Creditors of Bruce Rock District Farmers Co-operative Co Limited (In Liquidation) will be held at the offices of Melsom, Wilson & Partners, 11th Floor, T & G Building, 37 St. George's Terrace, Perth on Wednesday 6 January 1982 at 10.30 a.m. to consider the Liquidator's Final Report and Explanation of Realisation of Assets

Dated at Perth this 1st day of December, 1981.

R. M. EVANS, Liquidator.

(Melsom, Wilson & Partners, 11th Floor, T & G Building, 37 St. George's Terrace, Perth, 6000.)

COMPANIES ACT 1961-1979.

Notice of Meeting of Creditors.

Hunter & Lewis Pty. Ltd.

NOTICE is hereby given that a meeting of creditors of the abovenamed company will be held at the office of Thornton Pallot Murphy & Co., 18 Harvest Terrace, West Perth, on Thursday, 17 December 1981 at 10.00 a.m. Agenda:

- To receive a report from a director of the company nominated in a general meeting and at which a special resolution may be passed: "That the company be wound up voluntarily and that a liquidator be appointed for that purpose in view of the inability of the company to meet its just debts as and when they fall due".
- 2. If the members in general meeting resolve that the company go into voluntary liquidation, for the creditors to appoint a liquidator or confirm any appointment made by the members.
- 3. If desired, to appoint a Committee of Inspection.
- 4. To fix the remuneration of the liquidator.
- 5. Any other business.

Dated this 24th day of November, 1981.

M. R. HUNTER,

Director.

(Thornton Pallot Murphy & Co., Chartered Accountants, 18 Harvest Terrace, West Perth.)

COMPANIES ACT 1961-1979.

(Section 254 (2).)

Pegasus Engineering Works Pty. Ltd.

NOTICE is hereby given that at an Extraordinary General Meeting of the Members of Pegasus Engineering Works Pty. Ltd. held on 24 November 1981 the Special Resolution set out below was duly passed—

That the company be wound up under the provisions applicable to a Creditors Voluntary Liquidation and that Albert Roy Wright and Noel Edward Guthrie be appointed joint liquidators of the company.

Dated this 25th day of November, 1981.

A. R. WRIGHT,

Joint Liquidator.

(Messrs. C. P. Bird & Associates, Chartered Accountants, 18 St. George's Terrace, Perth.)

COMPANIES ACT 1961-1979.

(Section 254 (2).)

Pegasus Sales Pty. Ltd.

NOTICE is hereby given that at an Extraordinary General Meeting of the Members of Pegasus Sales Pty. Ltd. held on 24 November 1981 the Special Resolution set out below was duly passed—

That the company be wound up under the provisions applicable to a Creditors Voluntary Liquidation and that Albert Roy Wright and Noel Edward Guthrie be appointed joint liquidators of the company.

Dated this 25th day of November, 1981.

A. R. WRIGHT,

Joint Liquidator.

(Messrs. C. P. Bird & Associates, Chartered Accountants, 18 St. George's Terrace, Perth.)

COMPANIES ACT 1961-1979.

(Section 254 (2).)

Notice of Resolution.

Disk Nominees Pty Ltd.

(Trading as Spot-on Enterprises and Wanneroo Film Laboratories).

AT an Extraordinary Meeting of Members of the above company held on 18 November 1981, the following Special Resolution was passed—

That the company be wound up voluntarily and that John Graham Morris and Garry John Trevor, Chartered Accountants, be appointed Joint and Several Liquidators for the purpose of such winding up.

The resolution was confirmed at a Meeting of Creditors of the company held on the same day.

Dated at West Perth this 25th day of November 1981.

J. G. MORRIS and G. J. TREVOR,

Joint Liquidators.

(Pannell Kerr Forster, Chartered Accountants, 3 Ord Street, West Perth, W.A. 6005.)

COMPANIES ACT 1961-1979.

(Section 254 (2).)

Notice of Resolution.

Kwinana Stevedoring Company Pty Ltd.

NOTICE is hereby given that at an Extraordinary General Meeting of the members of Kwinana Stevedoring Company Pty Ltd duly convened and held on 23 November 1981, the Special Resolution set out below was duly passed—

That the company be wound up voluntarily and that Victor Charles Court be appointed Liquidator for the purpose of winding up the affairs and distributing the assets of the company.

Dated this 23rd day of November 1981.

V. COURT,

Liquidator. (Hendry Rae & Court, 1st Floor Homeric House, 442

Murray Street, Perth.)

COMPANIES ACT 1961-1979.

(Section 260 (2).)

Notice of Meeting of Creditors.

Silverleafs Pty Ltd Trading as Belvue Projects Previously of 336 Hay Street, Subiaco.

NOTICE is hereby given that pursuant to section 260 (2) of the Companies Act 1961-1979, a meeting of creditors of Silverleafs Pty Ltd trading as Belvue Projects will be held at Allendale Square (31st Floor), 77 St. George's Terrace, Perth on Tuesday 22 December 1981 at 10.30 a.m. to consider a proposed special resolution:

That the company be wound up voluntarily and that Messrs Maurice Hodgson Lyford and Rodney Michael Evans be and are now appointed Joint & Several Liquidators of the company.

Dated at Perth this 26th day of November, 1981.

D. FLEMING,

Director.

(Melsom, Wilson & Partners, 11th Floor, T & G Building, 37 St. George's Terrace, Perth, 6000.)

COMPANIES ACT 1961-1979.

(Section 272.)

Notice of Final Meeting of Members.

Mandurah Enterprises Pty Ltd (In Liquidation).

NOTICE is hereby given that the final meeting of members of Mandurah Enterprises Pty Ltd will be held at 7 Muir Place, Mandurah on 9 January 1982 at 4 p.m. to consider the Liquidators Final Report and Explanation of Realisation of Assets.

Dated this 30th day of November. 1981.

P. TASKER.

Liquidator.

(G. L. Taylor & Associates, Public Accountants, 315 Rokeby Road, Subiaco.)

COMPANIES ACT 1961-1979.

(Section 272 (1).)

Notice of Final Meeting of Creditors and Contributories.

C.J.M. Food Services Pty. Ltd. (In Liquidation).

Previously T/as The Hungry Baron.

NOTICE is hereby given that a Final Meeting of Creditors and Contributories of the above company will be held at the offices of Collinson Melsom & Co., "Colmel House", 241 Stirling Street, Perth, on Thursday 7 January 1982 at 2.30 p.m.

Agenda:

- (1) To lay before the Meeting the Liquidator's Account showing how the winding up has been conducted and how the property of the company has been disposed of, and giving any explanations thereof.
- (2) To approve the Liquidator's remuneration.
- (3) To resolve that the books and records of the company be destroyed after the expiration of three (3) months from the date of this meeting.

Dated at Perth this 1st day of December, 1981.

T. J. COLLINSON, Liquidator.

COMPANIES ACT 1961-1979.

(Section 272 (1).)

Notice of Final Meeting of Creditors and Contributories.

Carbon Amalgamated Limited (In Liquidation).

Previously T/as "Western Living, "D.G.W. Services" and others.

NOTICE is hereby given that a Final Meeting of Creditors and Contributories of the above company will be held at the offices of Collinson Melsom & Co., "Colmel House", 241 Stirling Street, Perth, on Wednesday 6 January, 1982 at 2.30 p.m.

Agenda:

- To lay before the meeting the Liquidator's Account showing how the winding up has been conducted and how the property of the company has been disposed of, and giving any explanations thereof.
- (2) To approve the Liquidator's remuneration.
- (3) To resolve that the books and records of the company be destroyed after the expiration of three (3) months from the date of this meeting.
- Dated at Perth this 1st day of December, 1981.

T. J. COLLINSON,

Liquidator.

(Collinson Melsom & Co., Chartered Accountants, "Colmel House", 241 Stirling Street, Perth, W.A. 6000.)

COMPANIES ACT 1961-1979.

Regulation 26 (2) (b).

Notice of Meeting of Creditors.

Rustic Holdings Pty Ltd Trustee for the Rustic Unit Trust Trading as Total Video

NOTICE is hereby given that a meeting of the creditors of Rustic Holdings Pty Ltd will be held at the Subiaco City Lesser Hall, 180 Hamersley Road, Subiaco, on Wednesday 20 January 1982 at 11.00 a.m. Agenda:

1. To receive a report from a Director of the Company nominated by a General Meeting of Share holders to be held at the office of Messrs Allan & Ledger, Chartered Accountants, 10th Floor, 37 St. George's Terrace, Perth on Wednesday 20 January 1982 at 9.30 a.m. at which a Special Resolution may be passed.

That the Company be wound up voluntarily and that Dudley Norman Allan and Alan Edson Ledger, Chartered Accountants be and are hereby appointed Joint Liquidators.

2. In the event of the shareholders in General Meeting resolving that the Company be wound up voluntarily to nominate a Liquidator or to confirm the appointment of the Joint Liquidators appointed by shareholders.

3. To consider, and if thought fit to appoint a Committee of Inspection pursuant to section 262 of the W.A. Companies Act 1961-1979.

4. To fix the remuneration of the Joint Liquidators/ Liquidator or to delegate such power to the Committee of Inspection if appointed.

Dated this 1st day of December, 1981.

By Order of the Board, A. B. DUFFIN,

Director.

TRUSTEES ACT 1962.

Gabrielle Marie Dunn late of 17 Glenelg Street, Applecross, Widow, deceased.

CREDITORS and other persons having claims (to which section 63 of the Trustees Act 1962 relates) in respect of the estate of the deceased who died on 9 October 1981 are required by the executor of care of Northmore Hale Davy & Leake of 29th Floor Allendale Square, 77 St. George's Terrace, Perth to send particulars of their claims to him by 1 January 1982, after which date the executor may convey or distribute the assets, having regard only to the claims of which he then has notice.

NORTHMORE HALE DAVY & LEAKE.

TRUSTEES ACT 1962.

Notice of Creditors and to Claimants.

CREDITORS and other persons having claims (to which section 63 of the Trustees Act 1962 relates) in respect of the Estate of the undermentioned deceased person are required by the Administratrix of the respective estate of care of John H. O'Halloran & Co., Solicitors of 95 St. George's Terrace, Perth to send particulars of their claims to such Administratrix at that address by 1 January 1982 after which date the Administratrix may convey or distribute the assets having regard only to the claims of which they then have notice.

Smith, William Joseph, late of 2 Bourton Hill Farm, Clapton on the Hill, Cheltenham, Gloucestershire England—Died 22 September 1980.

Dated the 27th day of November 1981.

JOHN H. O'HALLORAN & CO., 95 St. George's Terrace, Perth, Solicitors for the Administratrix.

TRUSTEES ACT 1962.

CREDITORS and other persons having claims in respect of the estate of Alfio Patane, late of 46 Picton Road, Bunbury to which section 63 of the Trustees Act 1962 as amended applies are required to send particulars of their claims to the Executors Alfo Antonio Patane of Wellington Street, Newlands; Joe Ken Patane of "Needs Hill", South West Highway, Newlands care of Young & Young incorporating Jenour & Eastmans, 5 Spencer Street, Bunbury by 11 February 1982, after which date the said Executors may convey or distribute the assets having regard only to the claims of which they have notice and the said Executors shall not be liable to any person of whose claim they have had no notice at the time of administration or distribution. Dated this 1st day of December, 1981.

> YOUNG & YOUNG, for the Executors.

TRUSTEES ACT 1962.

Notice to Creditors and Claimants.

WEST AUSTRALIAN TRUSTEES LIMITED of 135 St. George's Terrace, Perth, requires creditors and other persons having claims (to which section 63 of the Trustees Act 1962 relates) in respect of the estates of the undermentioned deceased persons, to send par-ticulars of their claims to it by the date stated here-under, after which date the Company may convey or distribute the assets, having regard only to the claims of which it then has notice.

Last Day for Claims: 4/1/82.

- Bentley, David Stephen Aitken, late of 31 Egham Road, Victoria Park, Retired Purchasing Officer, died 10/7/81.
- Jenkin, Evelyn Mary, late of 151 Shepp Victoria Park, Widow, died 16/9/81. late of 151 Shepperton Road,
- Rugg, William Robert, late of c/- 16 Patrick Street, Bunbury, Barman, died 11/6/81. (Enquiries to 11 Stirling Street, Bunbury Tel: 21 1336.)
- Hornsby, David Stanley, late of Penn Street, Boyanup, Retired Boiler Attendant, died 24/9/81. (Enquiries to 11 Stirling Street, Bunbury Tel: 21 1336.)

Van Damme, Anna Maria, late of 102 Lindsey Rise, Bentley, Widow, died 26/9/81.

Smith, Robert Andrew, late of 7 England Street, East Hamilton Hill, Retired Labourer, died 7/9/81. Dated at Perth this 2nd day of December, 1981.

L. C. RICHARDSON,

General Manager.

TRUSTEES ACT 1962.

Notice to Creditors and Claimants.

CREDITORS and other persons having claims (to which section 63 of the Trustees Act relates) in respect of the estates of the undermentioned deceased persons are required to send particulars of their claims to me on or before 5 January 1982, after which date I may convey or distribute the assets, having regard only to the claims of which I then have notice.

- Albert-Samuel, Sheila Hyacinth Olive, late of Mt. Henry Cloister Avenue, Como, Widow, died Hospital, 3/10/81.
- Buckland, John Henry, late of Flat 8/76 Alexander Drive, Yokine, Retired Postal Officer, died 2/11/81.
- Crosse, Barbara Coutts, late of 65 Fourth Avenue, Shoalwater Bay, Married Woman, died 23/11/81.
- Daly, David Edward, late of 33 Daly Street, South Fremantle, Retired Waterside Worker, died 12/11/81.
- Duncan, John Henry, late of 108 Keymer Street, Belmont, Retired Labourer, died 3/11/81.
- Gardiner, Bruce, late of 38 Mitchell Street, Ard Retired Telephone Technician, died 30/10/81. Ardross.
- Hampel, Leslie Richard, late of 15 Alexander Street, Wembley, Retired Gardener, died 4/11/81.
- Harris, Agnes Helen, late of Unit 125/55 Alexander Drive, Mt. Lawley, Divorcee, died 16/11/81.

- Harry, John Maxwell, late of 189 Fern Road, Wilson, Retired Administrator, died 20/11/81.
- Hawke, Margaret Sophia, late of Unit 5, 152 Seventh Avenue, Inglewood, Widow, died 9/11/81.
- Healey, Margaret Irene, formerly of 15 Ebsworth Street, Mt. Lawley, late of Corlei Nursing Home, Ley Street, Como, Widow, died 1/11/81.
- Hoff, Theodore James, late of 17 Sanford Street, Ger-aldton, Invalid Pensioner, died 19/10/81.
- Hough, Edward, late of Wagin District Hospital, Wagin, Retired Assembler, died 4/11/81.
- Kelly, Vernard William, late of Heathcote Hospital, 68 Duncraig Road, Applecross, Retired Labourer, died 22/11/81.
- Knops, Edmund, late of 19 Koolama Court, South Hed-land, Cleaner, died 16/5/81.
- McGregor, John Alexander, late of 11 Barker Avenue, Como, Retired Soldier, died 22/10/81.
- Mattingley, William Bruce, late of 87 Fraser Street, East Fremantle, Property Manager, died 6/10/81.
- Mullan, Benjamina Budge, late of Unit 5, Kerry Gar-dens, 15-17 Kerry Street, Dianella, Widow, died 3/11/81.
- Richards, Ian George, late of 299 Mill Point Road, South Perth, Retired Sales Representative, died 12/11/81.
- Seiler, Ronald John, late of Lathlain Nursing Home, Archer Street, Carlisle, Retired Prison Officer, died 9/10/81.
- Sloman, Eunice Evangeline, late of Craigville Nursing Home, Stock Road, Melville, Widow, died 19/11/81.
- Turner, Anna Caroline, late of Unit 7, 234 Canning Highway, East Fremantle, Widow, died 19/10/81.
- Vernon, Norman Lindsay James, late of 12 Stewart Street, Albany, Invalid Pensioner, died 1/11/81.

Dated the 30th day of November, 1981. P. W. McGINNITY

Public Trustee 565 Hay Street, Perth.

PUBLIC TRUSTEE ACT 1941-1979.

NOTICE is hereby given that pursuant to section 14 of the Public Trustee Act 1941-1979 the Public Trustee has elected to administer the estates of the undermentioned deceased persons.

Dated at Perth the 30th day of November, 1981.

P. W. McGINNITY, Public Trustee, 565 Hay Street, Perth.

- Name of Deceased; Occupation; Address; Date of Death; Date Election Filed.
- Glennon, Eugene Mary; Widow; Claremont; 31/8/81; 23/11/81.
- Mountain, Edna May Brunswick; Married Woman; Harvey; 13/10/81; 24/11/81.
- Barry, Alan Roy; Boilermaker; Koongamia; 12/10/81; 24/11/81.
- Vlier, Petronella; Married Woman; Waterman; 7/11/81; 24/11/81.
- Nicholls, John Frederick; Barman; Albany; 26/7/81; 24/11/81.
- Stephenson, Hilda; Widow; Coolbellup; 13/10/81; 24/11/81.
- Brudie, Ruth Agnes; Widow; Balga; 17/9/81; 24/11/81. Lea, William; Retired Gardener; Carlisle; 16/6/81; 24/11/81.
- Phillips, Donald Cotterell; Retired Clerk; Mount Lawley; 23/10/81; 26/11/81.
- Hough, Frank William; Handyman; Norseman; 1/7/80; 26/11/81.
- Carter, Geoffrey Willoughby; Retired Labourer; Collie; 30/7/81; 26/11/81.

BANKRUPTCY ACT 1966-1970. (Part X.)

Notice of Meeting.

Rule 77.

No. 100 of 1981.

Bankrupty District of the State of Western Australia.
Re: Lynda Dolcie Dixon, and Graham David Buckley, both of 7 Kyme Court, Gosnells, W.A. Business Proprietors, formerly having traded in partnership as furniture retailers under the following Business names: 1. "Cut Price Furniture Co" of 215 Railway Avenue, Kelmscott W.A. and 2. "Captain Cane" of Shop 6, Lot 111/112 Railway Avenue, Kelmscott W.A. Joint and Separate Estates.

TAKE notice that Lynda Dolcie Dixon and Graham David Buckley, both of 7 Kyme Court, Gosnells, W.A. Business Proprietors, formerly having traded in partnership as furniture retailers under the following Business names: 1. "Cut Price Furniture Co." of 215 Railway Avenue, Kelmscott W.A. and 2. "Captain Cane" of Shop 6, Lot 111/112 Railway Avenue, Kelmscott W.A. have on the 18th day of November, 1981, signed authorities under subsection (1) of section 188 of the Bankruptcy Act 1966, authorizing Bernard Putnin of 12 Parliament Place, West Perth, Western Australia, to call meetings of their creditors and to take over control of their property and that in pursuance of section 194 of the Bankruptcy Act 1966, meetings of creditors of the abovementioned debtors will be held at the offices of B. Putnin & Associates, Public Accountants, 12 Parliament Place, West Perth, on Wednesday 9 December 1981, at 10.30 o'clock in the forenoon.

Dated this 26th day of November, 1981

B. PUTNIN,

Controlling Trustee.

(B. Putnin & Associates, Public Accountants, 12 Parliament Place, West Perth, W.A. 6005.)

LOCAL GOVERNMENT ACT, No. 84, 1960-1976

(Third Reprint approved 21/11/77) includes Amendment Act No. 124 of 1976

- NOW AVAILABLE -

Counter Sales—\$4.50 Mailed Local—\$6.50

Mailed Country—\$6.70

Mailed Interstate—\$7.60

SPECIAL NOTICE

GOVERNMENT GAZETTE ADVERTISING CHARGES

Deceased Estate Notices, per Estate-\$6.00 Real Estate and Business Agents and Brokers

Licences, etc., Per Notice—\$12.00.

All Other Notices

per Column Centimetre—\$1.20. \$6.00—Minimum Charge.

REPORT ON LAMB MARKETING IN WESTERN AUSTRALIA by Consumer Protection Bureau,

5th July, 1974.

Prices-

Counter Sales—\$1.40 Mailed Local—\$2.70 Mailed Country—\$3.40 Mailed Interstate—\$4.50

REPORT OF THE ROYAL COMMISSION INTO GAMBLING, 1974

(Commissioner Mr. P. R. Adams, Q.C.)

Prices-

Counter Sales—\$3.00 Mailed W.A.—\$3.90 Mailed Interstate—\$4.00

GOVERNMENT GAZETTE

NOTICE TO SUBSCRIBERS

COPY DEADLINE: All copy for publication must be in the hands of the Government Printer by 3 p.m. on the WEDNESDAY before publication.

> WILLIAM C. BROWN, J.P. Government Printer.

Postal Charges Amended 14/7/81.

THE PILBARA STUDY REPORT ON THE INDUSTRIAL DEVELOPMENT OF THE PILBARA— JUNE 1974

(By the Pilbara Study Group Director— E. C. R. Spooner.)

Prices-

Counter Sales---\$3.00 Mailed Local---\$4.50 Mailed Country---\$5.30 Mailed Interstate---\$8.50

CURRENT RELEASE.

REPORT OF THE SELECT COMMITTEE OF THE LEGISLATIVE COUNCIL

ON

NATIONAL PARKS-1981

(HON. A. A. LEWIS, M.L.C.-CHAIRMAN).

Prices—Counter Sale—\$5.00

Mailed W.A. Local—\$6.15 Mailed W.A. Country—\$7.30 Mailed Interstate—\$8.50

Page

CURRENT RELEASE

NOTICE.

TREASURY APPROVED INCREASE CHARGES.

STANDING ORDER SUBSCRIPTION SERVICE (Price quoted includes postage)

Western Australian Statutes-Per Annum.

	Local (W.A.)	Interstate and Overseas (all states)
	\$	\$
Loose Statutes (\$11.00)	15.00	17.50
Bound Statutes (\$35.00)	39.00	41.50
Loose and Bound (\$46.00)	54.00	59.00
Sessional Bills-\$20.00 Austra	alia Wide.	

—\$20.00 Australi Wide.

NOTICE.

Subscriptions are required to commence and terminate with a quarter.

The Government Gazette is published on Friday in each week, unless interfered with by public holidays or other unforseen circumstances.

SUBSCRIPTIONS:-The subscriptions to the Government Gazette are as follows:--Annual subscriptions, \$77.00; nine months, \$60.00; six months, \$40.00; three months, \$30.00; single copies (current year), \$0.70; single copies (previous years, up to 10 years), \$0.80; over 10 years, \$1.00.

NOTICE TO SUBSCRIBERS.

"GOVERNMENT GAZETTE".

CHRISTMAS AND NEW YEAR PUBLICATIONS.

AS the "Government Gazette", for Thursday, 24 Dec-ember 1981, will be published at 12 noon the closing time for acceptance of notices for publication will be 12 noon on Tuesday, 22 December 1981.

Closing time for acceptance of notices to be pub-lished in the "Government Gazette" on Thursday, 31 December 1981, will be 3.00 p.m. on Tuesday, 29 December 1981.

CONTENTS.

REGULATIONS, BY-LAWS, RULES, DETERMINATIONS, ORDERS.

Page
Bulk Handling Amendment Regulations 1981 5033-6
Colleges of Advanced Education-Appeals 4975-6
Enzootic Diseases Amendment Regulations (No. 7) 1981 5036-7
Factories and Shops Exemption Order 1981 5032
Health Act-By-laws-Shire of Roebourne 4979-80
Government Railways Act-By-law 54, Amendment
(No. 2) 1981
Local Court Amendment Rules 1981 4976-8
Local Government Act-
City of Perth By-laws 5025 Town of Geraldton By-laws 5026 Town of Northam By-laws 5026 Town of Northam By-laws 5026 Town of Kwinana By-laws 5027
Shire of Carnarvon (Specified Area) Order 5024 Shire of Kalamunda By-laws 5027 Shire of Swan By-laws 5028-9 Shire of Wanneroo By-laws 5030-1 Shire of Woodanilling By-laws 5031
Medical Board Amendment Rules (No. 2) 4980
Painters' Registration Board Amendment Rules (No. 2)
1981
Physiotherapists Registration Board Amendment Rules 1981 4980
Wildlife Concentration (Two Decelse Dec Mature Decentre)

GENERAL CONTENTS.

Page
Agriculture, Department of
Bankruptcy Act
Chief Secretary's Department 4971, 4978-9 Commissioners for Declarations 4978 Companies Act 5045-7 Companies (Co-operative) Act 5045 Crown Law Department 4976-8
Deceased Persons' Estates 5047-8
Education Department 5032
Factories and Shops
Harbour and Light Department
Justices of the Peace 4976
Labour, Department of
Main Roads 5012-14, 5039 Metropolitan Region Planning 5015 Metropolitan Water Supply, etc 4973, 5015-6 Mines Department 5040-4 Municipalities 5016-22
Navigable Waters Regulations 5000-2, 5006-11 Notices of Intention to Resume Land 5011-14
Orders in Council
Parliament—Bills Assented to 4974 Police Department 4974 Premier's Department 4974 Proclamations 4971-2 Public Service Board 4975-6 Public Trustee 5047-8 Public Works Department 4972-3, 4998-5014
Railways 5045 Registrar General 5040
Sale of Unclaimed Found and Lost Property 4981-6
Tender Board 5038-9 Tenders Accepted 5039 Tenders for Government Printing 5040 Totalisator Agency Board Betting Act 4978-9 Town Planning 4993-7 Treasury 4974 Trustees Act 5047-8
Water Boards Act