

PERTH, FRIDAY, 23 MARCH 1990 No. 26

PUBLISHED BY AUTHORITY G. L. DUFFIELD, GOVERNMENT PRINTER AT 3.30 PM

Publishing Details

The Western Australian *Government Gazette* is published by the State Printing Division for the State of Western Australia on Friday of each week unless disrupted by Public Holidays or unforeseen circumstances.

Special *Government Gazettes* and Extraordinary *Government Gazettes* are published periodically, only the special gazettes are included in the subscription price.

The following guidelines should be followed to ensure publication in the *Government Gazette*.

- Material submitted to the Executive Council for gazettal will require a copy of the signed Executive Council Minute Paper.
- Advertising should be received by the Manager, Publication Sales no later than 3.00 p.m. on Wednesday.
- Lengthy or complicated notices should be forwarded several days before publication.
- Proofs will be supplied only when requested.
- No additions or amendments to material for publication will be accepted by telephone.

Send copy to:

The Manager, Publication Sales State Printing Division Station Street, Wembley, 6014 Telephone: 383 8851 Fax: 382 1079

Advertisers should note:

- All Notices should be written in 'plain English'.
- Signatures (in particular) and proper names must be legible.
- All copy should be typed and double spaced.
- If it is necessary through isolation or urgency to communicate by facsimile, any confirmation forwarded later must be endorsed to the effect that this copy is only confirmation of previously transmitted facsimile copy already received by the State Printing Division. This is to alleviate the problem of copy appearing twice.
- Documents not clearly prepared and in the exact format for gazettal will be returned to the sender unpublished.
- Late copy received at Publication Sales after 3.00 p.m. Wednesday will be placed in the following issue irrespective of any date/s mentioned in the copy (unless otherwise advised).

IMPORTANT COPYRIGHT NOTICE

© State of Western Australia

This work is copyright. Apart from any use as permitted under the *Copyright Act 1968*, no part may be reproduced by any process without written permission from the Government Printer, State Printing Division. Inquiries should be directed to the Manager, Publication Sales, P.O. Box 38, Wembley, W.A. 6014.

NOTICE TO SUBSCRIBERS EASTER PUBLICATION OF THE GOVERNMENT GAZETTE

IT is notified for public information that the publishing times of the Government Gazette for the Easter period will be as follows—

- 3.30 p.m. on Thursday, 12 April 1990. Closing time for copy, 3.00 p.m. Tuesday, 10 April 1990.
- 3.30 p.m. Friday, 20 April 1990. Closing time for copy, 3.00 p.m. Wednesday, 18 April 1990.

GARRY L. DUFFIELD, Government Printer.

Advertising Rates and Payments

Deceased Estate notices, (per estate)—\$12.20 Real Estate and Business Agents and Finance Brokers Licences, (per notice)—\$24.60

All other Notices

Per Column Centimetre—\$5.20

Minimum Charge—\$12.20

Clients will be invoiced for advertising charges

Subscriptions

All subscriptions and standing orders run from 1 January to 31 December each year.

The policy of the State Printing Division is that no refunds or credits will be given if a subscription is cancelled during the year.

Subscription rates:	\$
All Surface Mail (WA)	319.00
All Airmail within Australia	347.60
All Overseas Airmail	523.60

Prices quoted are in Australian dollars. If payment is made in foreign currency a \$5.00 bank charge applies.

AGRICULTURE

PLANT DISEASES ACT 1914

Agric 243/90.

I, the undersigned Minister for Agriculture being the Minister charged with the Administration of the Plant Diseases Act 1914 hereby appoint Anthony David Rice and Sam Douglas Tustian as temporary Inspectors in accordance with section 7 (2) of the said Act for a period of 12 months. Dated 14 March, 1990.

ERNIE BRIDGE, Minister for Agriculture.

BUSH FIRES BOARD

BUSH FIRES ACT 1954 SUSPENSION OF SECTION 25

Pursuant to the powers contained in section 25B of the Bush Fires Act, I hereby suspend the operation of the provisions of section 25 of the said Act, that relates to a fire lit, or which is lit. for the purpose of destroying garden refuse or rubbish or for the like purpose and during the declared Prohibited and Restricted Burning Times on land set aside for the purpose in the Municipal district of the Yilgarn Shire Council. This notice shall have effect until revoked and is issued subject to the following specified conditions:----

Reserves—30776—Southern Cross —20219—Bullfinch —39426—Marvel Loch

Specified Conditions

- 1. All dumping of rubbish to be confined to the area that Council have provided for the purpose and that a sign be maintained at the site to inform the public that dumping in any other area is prohibited.
- 2. A sign warning of prohibitions of unauthorised lighting of fires be maintained in good condition at the main entry to the rubbish site.
- 3. Fires to be lit only by such persons as specifically authorised to do so by the Shire Clerk.
- 4. A fence shall be erected and maintained in good condition surrounding the actual rubbish pit area.
- 5. No fires to be lit on land subject to the suspension on a day of which the fire danger forecast as issued by the Bureau of Meteorology in Perth in respect of the locality is "Very High" or "Extreme".
- 6. The area between the tip site and the boundary firebreaks shall be maintained in a low fuel condition.
- 7. A fire fighting unit consisting tank, engine and pump to be on standby at the site throughout the initial burning operation and the fire area not to be left unattended until site is declared safe by Shire Clerk or Officer so authorised.

Dated 11 March 1990.

GRAHAM EDWARDS, Minister for Police, Emergency Services, The Aged.

CONSERVATION AND LAND MANAGEMENT

CONSERVATION AND LAND MANAGEMENT ACT 1984

Management Plan for Cape Range National Park

The management plan for the Cape Range National Park, prepared in accordance with sections 53 to 61 of the Conservation and Land Management Act 1984 was approved by the Minister for Conservation and Land Managment on 1 December 1987. No modifications were made to the management plan under section 60 (2) of the Act.

Copies of the Plan can be inspected at the Department of Conservation and Land Management Woodvale Library and the offices listed below, the office and libraries of the Shires of Exmouth and Carnarvon and the Environment Centre Library. Copies the plan can be purchased for \$5 and the Summary of Public Submissions for \$3 from the Department of Conservaton and Land Management Como office, Exmouth District Office and Geraldton Regional Office.

> SYD SHEA, Executive Director, Department of Conservation and Land Management.

CONSUMER AFFAIRS

RETAIL TRADING HOURS ACT 1987

RETAIL TRADING HOURS AMENDMENT REGULATIONS 1990

Made by His Excellency the Lieutenant-Governor and Administrator in Executive Council.

Citation

1. These regulations may be cited as the Retail Trading Hours Amendment Regulations 1990.

Commencement

2. These regulations shall come into operation on the day on which they are published in the *Government Gazette*.

Principal regulations

3. In these regulations the *Retail Trading Hours Regulations 1988** are referred to as the principal regulations.

[*Published in the Government Gazette of 12 August 1988 at pp. 2756-60.]

Regulation 5 amended

. Regulation 5 of the principal regulations is amended-

- (a) in paragraph (d), by deleting "(excluding footwear, hats, gloves and handbags)"; and
- (b) by deleting paragraph (f) and substituting the following paragraph—
 - " (f) sporting equipment (excluding any vehicle subject to registration under the *Road Traffic Act 1974* other than a trailer designed for the transport of boats); ".

Regulation 7 amended

5. Regulation 7 of the principal regulations is amended-

(a) by deleting items 4, 5 and 7 in the Table and substituting the following items—

" 4. Domestic development shops (shops offering items for domestic improvements, construction and maintenance, floral arrangements and products for the establishment and maintenance of gardens)

Swimming pools; spas; patios; garages; garden sheds; home additions; household fixtures and fittings (excluding free standing furniture, carpets and electrical items); flowers; greenstocks; seeds bulbs; reticulation equipment; hoses, sprinklers and fittings; fertilizers, pesticides, herbicides and applicators; compost tumblers; landscaping and garden decorative products; plant containers and household items for the display of garden produce; construction, maintenance and garden related books and video cassettes; domestic construction and maintenance materials; paint and wallpaper products and accessories; tools; outdoor furniture and accessories; household cleaning products (excluding powered equip-ment); swimming pool chemicals and accessories; extension cords and electrical fittings (excluding decorative light fittings); barbecues; kitchenware (excluding electrical items); solid fuel space heaters outdoor lighting; water heaters; gas powered camping equipment and accessories; awnings and blinds; personal safety equipment (excluding clothing); playground equipment.

5. Marine Craft (shops engaged in the sale of marine craft)

(b) by inserting after item 6 the following items-

" 7. Duty Free Shops (shops which trade only as inwards duty free shops or outwards duty free shops as defined under the Customs Act 1901 of the Commonwealth in respect of which permission is granted under section 96A (2) or 96B (3) of that Act)

8. Motor Vehicle Spare Parts Shops (shops other than shops located on premises on which motor vehicles are sold)

9. Sports Venue Shops (shops located at special sports participation venues)

10. Newsagencies (shops accredited as Delivery Agents, Shop Newsagents, Combined Newsagents or Sub-Agents under any scheme of accreditation approved by the Minister)

By His Excellency's Command,

Marine craft and vessels associated spare parts and accessories, boating related books and video cassettes. ";

Goods offered for sale duty free under the terms of the permission granted.

Motor vehicle spare parts accessories and lubricants; tools; motor vehicle related books and video cassettes.

Sporting goods and associated equipment relevant to the sports activities at each applicant venue.

Newspapers, books and stationery requisites; magazines and periodicals; greeting cards; educational requisites; educational toys (exluding mains operated computer games and equipment); photograph al-bums; sheet music; playing cards; paper plates, cups, doilies; lottery tickets; party deco-rations; smokers requisites; small replacement items of sporting equipment (fishing hooks, table tennis balls, darts, etc.).

G. PEARCE, Clerk of the Council.

SUNDAY ENTERTAINMENTS ACT 1979 NOTICE

I, Yvonne Henderson, Minister for Consumer Affairs, acting pursuant to section 3 (2) of the Sunday Entertainments Act 1979 do hereby declare that the provisions of section 3 (1) of the Act shall not apply to a race meeting to be held by the Western Australian Trotting Association at Gloucester Park on Sunday, 8 April 1990.

YVONNE HENDERSON, Minister for Consumer Affairs.

SUNDAY ENTERTAINMENTS ACT 1979 NOTICE

I, Yvonne Henderson, Minister for Consumer Affairs acting pursuant to section 3 (2) of the Sunday Entertainments Act 1979 do hereby declare that the provisions of section 2 (1) of the Act shall not apply to or in relation to any person who uses any place between 12 noon and 12 midnight on Good Friday 13 April 1990 for the screening or viewing of any motion picture.

YVONNE HENDERSON, Minister for Consumer Affairs.

CORRECTIVE SERVICES

PRISONS ACT 1981

PROCLAMATION

WESTERN AUSTRALIA FRANCIS BURT, Lieutenant-Governor and Administrator. [L.S.]

By His Excellency the Honourable Sir Francis Theodore Page Burt. Companion of the Order of Australia, Knight Commander of the Most Distin-guished Order of Saint Michael and Saint George, Queen's Counsel, Lieutenant-Governor and Administrator of the State of Western Austra-lia.

Pursuant to section 5 (1) (b) of the Prisons Act 1981, I, the Lieutenant-Governor and Administrator, acting with the advice and consent of the Executive Council, do hereby alter the boundaries of the Wooroloo Prison Farm as declared by virtue of section 4 of the Prisons Act 1981, so that the Wooroloo Prison Farm now includes all that land comprising Reserve No. 14073 (Avon Locations 10048, 17969, 27435, 28302, 28946 and Swan Location 8176) and all buildings and enclosures thereon.

Given under my hand and the Seal of the State on 13 March 1990. By His Excellency's Command,

> J. BERINSON, Minister for Corrective Services. GOD SAVE THE QUEEN !

PRISONERS (INTERSTATE TRANSFER) ACT 1983

PRISONERS (INTERSTATE TRANSFER) AMENDMENT ORDER 1990 Made by His Excellency the Lieutenant-Governor and Administrator in Executive Council under section 4.

Citation

"

6

This order may be cited as the Prisoners (Interstate Transfer) Amendment Order 1990.

Commencement

This order shall come into operation on the day on which it is published in the Government Gazette.

Schedule repealed and a Schedule substituted

3. The Schedule to the Prisoners (Interstate Transfer) Order 1984* is repealed and the following Schedule is substituted-

Schedule

INTERSTATE LAWS

- (New South Wales). 1. Prisoners (Interstate Transfer) Act 1982 as amended by the Prisoners (Interstate Transfer) Amendment Act 1986
- Prisoners (Interstate Transfer) Act 1982 as amended (South Australia). 2. by the Prisoners (Interstate Transfer) Act Amendment Act 1989
- Prisoners (Interstate Transfer) Act 1982 as amended (Tasmania). 3. by the Prisoners (Interstate Transfer) Amendment Act 1986
- Prisoners (Interstate Transfer) Act 1983 4.

Prisoners (Interstate Transfer) Act 1983

- Prisoners (Interstate Transfer) Act 1982 as amended (Queensland). 5. by the Prisoners (Interstate Transfer) Act Amendment Act 1987
 - (Northern Territory).

(Victoria).

[*Published in the Gazette of 29 June 1984 at p. 1794. For amendments to 15 December 1989 see p. 342 of 1988 Index to Legislation of Western Australia.] Prisoners (Interstate Transfer) Order (No. 2) 1984 repealed

4. The Prisoners (Interstate Transfer) Order (No. 2) 1984* is repealed.

[*Published in the Gazette of 7 December 1984 at p. 4023.]

By His Excellency's Command,

CROWN LAW

LAW REFORM (DECRIMINALIZATION OF SODOMY) ACT 1989

PROCLAMATION

WESTERN AUSTRALIA FRANCIS BURT, Lieutenant-Governor and Administrator. [L.S.] By His Excellency the Honourable Sir Francis Theodore Page Burt, Companion of the Order of Australia, Knight Commander of the Most Distinguished Order of Saint Michael and Saint George, Queen's Counsel, Lieutenant-Governor and Administrator of the State of Western Austratio

Under section 2 of the Law Reform (Decriminalization of Sodomy) Act 1989, I, the Lieutenant-Governor and Administrator, acting with the advice and consent of the Executive Council, do hereby fix the day that this proclamation is published in the *Government Gazette* as the day on which the Law Reform (Decriminalization of Sodomy) Act 1989 shall come into operation.

Given under my hand and the Seal of the State on 13 March 1990.

By His Excellency's Command,

GOD SAVE THE QUEEN

J. BERINSON, Attorney General.

JUSTICES ACT 1902

It is hereby notified for public information that His Excellency the Lieutenant-Governor and Administrator in Executive Council has—

Approved of the following appointments to the Commission of the Peace for the State of Western Australia.

Geoffrey Robert Fricker

of South Kwelkan Road, Nungarin

Ian Stanley Mickel

of Ridgelands Road, Condingup via Esperance

Peter Arnold Rintoul

of "Auburn Vale", Clayton Road, Williams.

D. G. DOIG, Under Secretary for Law.

JUSTICES ACT 1902

It is hereby notified for public information that His Excellency the Lieutenant-Governor and Administrator in Executive Council has approved of the appointment of Rosemary Elizabeth Granger of 78 Laurie Street, Mount Magnet to the Commission of the Peace for the Murchison Magisterial District.

D. G. DOIG, Under Secretary for Law.

JUSTICES ACT 1902

It is hereby notified for public information that His Excellency the Lieutenant-Governor and Administrator in Executive Council has accepted the resignation of Alec Newton Morris of 4A Ripple Way, Bateman, from the office of Justice of the Peace for the State of Western Australia.

D. G. DOIG, Under Secretary for Law.

JUSTICES ACT 1902

It is hereby notified for public information that His Excellency the Lieutenant-Governor and Administrator in Executive Council has accepted the resignation of Christine Helen O'Farrell formerly of Lot 90, Thomas Streeet, Halls Creek, from the office of Justice of the Peace for the East Kimberley Magisterial District;

and

Approved of the appointment of Christine Helen O'Farrell of Unit 6A Bank Street, Guildford, to the Commission of the Peace for the State of Western Australia.

D. G. DOIG, Under Secretary for Law.

EDUCATION

WESTERN AUSTRALIAN COLLEGE OF ADVANCED EDUCATION ACT 1984

It is hereby notified that His Excellency the Lieutenant-Governor and Administrator in Executive Council acting under the provisions of section 19 of the Western Australian College of Advanced Education Act 1984 has approved the reappointment of Mr M. MacPherson of "Amaru", James Road, Capel; Dr E. Manea of 8 Spencer Street, Bunbury; Mrs S. Good of 14 Old Coast Road, Australind; Mr P. Huxtable of Lot 10, Hastie Road, Gelorup, and the appointment of Mrs P. Needham of Lot 105, Brooksys Drive, Burekup and Mr B. Prosser, PO Box 705, Manjimup as members of the Bunbury Institute of Advanced Education for terms expiring on 31 December 1992.

G. GALLOP, Minister for Education.

\$

DISHDRIDS

FISHERIES ACT 1905

FISHERIES AMENDMENT REGULATIONS (No. 2) 1990

Made by His Excellency the Lieutenant-Governor and Administrator in Executive Council under section 32 (3).

Citation

"

1. These regulations may be cited as the Fisheries Amendment Regulations (No. 2) 1990.

Regulation 3H amended

2. Regulation 3H of the Fisheries Regulations 1938* is amended by inserting after subregulation (14) the following subregulation-

(15) the annual fee for a licence to operate a boat in the Shark Bay Scallop Limited Entry Fishery is-

(a) in respect of a	Class A	boat	
(b) in respect of a	Class B	boat	.,

[*Reprinted in the Gazette of 7 October 1988 (with erratum in Gazette of 27 October 1989). For amendments to 21 February 1990 see Gazettes of 27 January, 17 February, 30 June, 1 September (with erratum in Gazette of 15 September), 29 September and 20 October 1989 and 19 January 1990.]

By His Excellency's Command,

G. PEARCE, Clerk of the Council.

FISHERIES ACT 1905

FISHERIES AMENDMENT REGULATIONS (No. 3) 1990

Made by His Excellency the Lieutenant-Governor and Administrator in Executive Council under section 32 (3).

Citation

1. These regulations may be cited as the Fisheries Amendment Regulations (No. 3) 1990.

Regulation 12BB amended

2. Regulation 12BB of the Fisheries Regulations 1938* is amended by inserting after subregulation (14) the following subregulation-

- (a) in subregulation (1) by inserting before the word "prawns", the following-
 - " marron, "; and
- (b) by repealing subregulation (2).

[*Reprinted in the Gazette of 7 October 1988 (with erratum in Gazette of 27 October 1989). For amendments to 1 March 1990 see Gazettes of 27 January, 17 February, 30 June, 1 September (with erratum in Gazette of 15 September), 29 September and 20 October 1989 and 19 January 1990.]

By His Excellency's Command,

FISHERIES ADJUSTMENT SCHEMES ACT 1987

FISHERIES ADJUSTMENT SCHEME (SHARK BAY PRAWN LIMITED ENTRY FISHERY) NOTICE 1990

Made by the Minister for Fisheries under section 4.

Citation

1. This notice may be cited as the Fisheries Adjustment Scheme (Shark Bay Prawn Limited Entry Fishery) Notice 1990.

Interpretation

2. In this notice-

- "committee" means the Shark Bay Prawn Limited Entry Fishery Committee of Management established under section 11 of the Act;
- "fishing unit" means a fishing boat and any other boat used in conjunction with that fishing boat for which a licence is issued, or endorsed, under section 32 of the Fisheries Act 1905 to allow operation within the Fishery;
- "the Fishery" means the Shark Bay Prawn Limited Entry Fishery established by notice* under section 32 of the Fisheries Act 1905;
- "the Scheme" means the Shark Bay Prawn Limited Entry Fishery Adjustment Scheme established by clause 3.

[*Published in the Gazette of 14 April 1989 at pp. 1104-1107. For amendments to 20 March 1990 see the Gazette of 23 February 1990 at pp. 1164-65.]

Establishment of the Scheme

3. There is established a fisheries adjustment scheme in respect of the Fishery to be known as the "Shark Bay Prawn Limited Entry Fishery Adjustment Scheme".

Objective

4. The Scheme is intended to reduce by not less than 8, and by no more than 10, the number of fishing units licensed to operate in the Fishery.

Terms

5. The terms of the Scheme are that—

- (a) compensation, in an amount agreed between the Minister and the holder of the licence issued or endorsed under section 32 of the Fisheries Act 1905, shall be paid for the surrender of a licence under the Scheme; and
- (b) a person who, under the Scheme, surrenders a licence issued or endorsed under section 32 of the *Fisheries Act 1905* shall be entitled to retain—
 - (i) any existing proprietary rights in the fishing unit to which that licence relates; and
 - (ii) all existing rights relating to areas other than the Fishery, allowed by that licence or any endorsement thereto.

Duration

6. The Scheme shall operate for 15 years beginning on the day of publication of this notice in the *Gazette*.

Scope

7. The Scheme is limited to not less than 8, and no more than 10, fishing units.

Eligibility

8. Any person who holds a licence to operate, or endorsed to allow operation, in the Fishery shall be eligible to offer that licence for surrender under the Scheme.

Manner of operation

- 9. The manner of operation of the Scheme shall be-
 - (a) invitations for offers to surrender licences shall be made in accordance with section 4 (4) of the Act;
 - (b) an offer shall be submitted to the committee assisting the Minister in the administration of the Scheme in the form approved by that committee;
 - (c) the committee shall consider an offer and negotiate with the offeror where it deems this to be appropriate;
 - (d) the committee shall advise the Minister whether to accept or reject the offer or to make a counter offer; and
 - (e) the Minister shall respond to each offer in accordance with section 4 (5) of the Act after considering the advice of the committee.

G. L. HILL, Minister for Fisheries.

FISHERIES ACT 1905 PART IIIB—PROCESSING LICENCE

FD 274/89.

The Public is hereby notified that I have issued a permit to Alan Wilson of Esperance to establish a processing establishment to process fish in pursuance of the provisions of section 35C of the Fisheries Act 1905, at Lot 459 Rogers Street, Esperance, subject to the following conditions— That the processing establishment—

- 1. Shall comply with the requirements of the Fisheries Act 1905, and all Regulations, Orders in Councils, and Notices and Ministerial Directions issued thereunder.
- 2. Shall not be used for processing rock lobsters, prawns, tuna or salmon.
- 3. Shall comply with the requirements of the Health Act 1911 (amended).
- 4. Shall comply with the requirements of any town planning scheme or interim development order gazetted under the provisions of the Town Planning and Development Act 1928 (amended), or the Metropolitan Region Town Planning Scheme Act 1959 (amended).
- 5. Shall be registered as an export establishment pursuant to the provisions of the Parliament of the Commonwealth Export Control Act 1982, and Orders made thereunder, more specifically the Prescribed Goods (General) Orders and the Fish Orders, should it be used to process yabbies for export.
- 6. Shall not be used for the processing of marron (*Cherax tenuimanus*) unless a licence is held under section 39C of the Fisheries Act 1905.

In accordance with the provisions of section 35K, any person aggrieved by this decision may, within fourteen days after publication of this Notice, appeal against the decision or order by serving on the Minister for Fisheries a statement in writing on the grounds of their appeal.

B. K. BOWEN, Executive Director of Fisheries.

HEALTH

CREMATION ACT 1929

1040/89 ExCo No. 0411

His Excellency the Lieutenant-Governor and Administrator in Executive Council has appointed, under the provisions of the Cremation Act 1929, the persons listed hereunder as medical referees.

Dr Gregory Michael Caddy

Dr Harry Joseph Clarke

- Dr David Cowan Petrie Barkhouse
- and
- Dr James William Gherardi

Dated 27 February, 1990.

BRUCE K. ARMSTRONG, Commissioner of Health.

HEALTH ACT 1911

68/86.

1. The cancellation of the appointment of Mr Peter Dobson as a Health Surveyor to the Narrogin Regional Health Scheme is hereby notified.

2. The appointment of Mr Ian Watt as a Health Surveyor to the Narrogin Regional Health Scheme is approved.

3. The appointment of Mr Keith Watt as a Health Surveyor to the Narrogin Regional Health Scheme for the period effective from 3 January 1990 to 30 June 1990 is approved.

R. S. W. LUGG, for Executive Director Public Health.

LAND ADMINISTRATION

TRANSFER OF LAND ACT 1893

PROCLAMATION

WESTERN AUSTRALIA FRANCIS BURT, Lieutenant-Governor and Administrator. [L.S.] By His Excellency the Honourable Sir Francis Theodore Page Burl. Companion of the Order of Australia, Knight Commander of the Most Distinguished Order of Saint Michael and Saint George, Queen's Counsel, Lieutenant-Governor and Administrator of the State of Western Australia.

File No. 5735/50V7.

Whereas by the Transfer of Land Act 1893, the Governor is empowered by Proclamation in the *Government Gazette* to revest in Her Majesty as of Her former estate all or any lands, whereof Her Majesty is now the registered proprietor of the lands described in the Schedules hereto:

Now therefore, I, the Lieutenant-Governor and Administrator, with the advice and consent of the Executive Council, do by this my Proclamation revest in Her Majesty, Her Heirs and Successors, the land described in the Schedules hereto as to Her former estate.

Given under my hand and the Public Seal of Western Australia, at Perth, this 13th day of March 1990.

By His Excellency's Command,

E. K. HALLAHAN, Minister for Lands.

GOD SAVE THE QUEEN !

Schedule 1

Dile Mouther		Certificate of Title	
File Number 3762/976	Description of Bulla	Volume	Folio
· · · ·	Portion of Swan Location 1370 and being Lot 727 on Plan 10518	1382	337
1606/985	Portion of Swan Location H and being Lot 535 on Diagram 68282	1700	413
3043/984	Portion of Swan Location 1370 and being Lot 2000 on Plan 16754	1824	94
3043/984	Portion of Swan Location 1370 and being Lot 2001 on Plan 16754	1824	95
1281/989	Portion of Swan Location 1370 and being Lot 179 the subject of Diagram 75164	1851	402
1742/978	Laverton Lots 75 and 76	234	71A
2875/989	Dinninup Lot 9	1850	968
3446/989	Portion of Meckering Suburban Lot 23 and being part of	1140	504
	Lot 1 on Diagram 2478		001
3446/989	Portion of Meckering Suburban Lot 23 and being part of Lot 1 on Diagram 2478	1140	469
3446/989	Portion of Meckering Suburban Lot 23 and being part of Lot 2 on Diagram 2478	1193	949
123/939	Portion of each of Nelson Locations 1201 and 1422	1748	747
2296/984	Portion of Perth Town Lots V13, V14, V15 and V16 and	1642	686
	being Lot 100 the subject of Diagram 63404	1042	000
2296/984	Portion of each of Perth Town Lots V13, V14, V15 and	1676	012
	V16 and being Lot 100 the subject of Diagram 63404	1010	012
1694/67	Portion of Canning Location 31 and being Lot 318 of Plan	1675	124
	14643		
3775/989	Portion of Swan Location K and being Lot 656 on Plan	1844	112
	16951		
805/989	Portion of Cockburn Sound Location 16 and being Lot 31 on Plan 16828	1839	843
2567/989	Portion of Swan Location 1315 and being Lot 401 on Plan 16862	1846	736
2709/989	Portion of Swan Location K and being Lot 474 on Plan 16950	1844	011

Schedule 2File NumberDescription of Land1959/974Portion of Plantagenet Location 401 being Lot 19 on Diagram 58752 and being the
balance of the land comprised in Certificate of title Volume 1567 Folio 141.

At a meeting of the Executive Council held in the Executive Council Chambers, at Perth, on 13 March 1990 the following Orders in Council were authorised to be issued—

LAND ACT 1933

ORDER IN COUNCIL

File No. 4115/956.

Whereas by section 34B (1) of the Land Act 1933, it is made lawful for the Governor to revoke an Order in Council issued pursuant to section 33 of that Act. And whereas by Order in Council dated 11 February 1959, Reserve No. 25236 was vested in the Minister for Police in trust for the designated purpose of "Police Station and Quarters".

Now therefore, His Excellency the Lieutenant-Governor and Administrator, by and with the advice and consent of the Executive Council, hereby directs that the beforementioned Order in Council be revoked and the Vesting Order cancelled accordingly.

G. PEARCE, Clerk of the Council.

LAND ACT 1933 ORDER IN COUNCIL

File No. 1694/967.

Whereas by section 34B (1) of the Land Act 1933, it is made lawful for the Governor to revoke an Order in Council issued pursuant to section 33 of that Act. And whereas by Order in Council dated 2 May 1989, Reserve No. 29532 (Canning Location 2174) was vested in the City of Armadale in trust for the designated purpose of "Public Recreation".

Now therefore, His Excellency the Lieutenant-Governor and Administrator, by and with the advice and consent of the Executive Council, hereby directs that the beforementioned Order in Council be revoked and the Vesting Order cancelled accordingly.

G. PEARCE, Clerk of the Council.

LAND ACT 1933 ORDER IN COUNCIL

File No. 1438/64.

Whereas by section 34B (1) of the Land Act 1933, it is made lawful for the Governor to revoke an Order in Council issued pursuant to section 33 of that Act. And whereas by Order in Council dated 10 May 1965, Reserve No. 27530 was vested in the Town of Geraldton in trust for the designated purpose of "Caravan Park" with power, subject to the approval in writing of the Minister for Lands being first obtained, to lease the whole or any portion thereof for any term not exceeding twenty one (21) years from the date of the lease

Now therefore, His Excellency the Lieutenant-Governor and Administrator, by and with the advice and consent of the Executive Council, hereby directs that the beforementioned Order in Council be revoked and the Vesting Order cancelled accordingly.

G. PEARCE, Clerk of the Council.

LAND ACT 1933 ORDER IN COUNCIL

File No. 276/61.

Whereas by section 34B (1) of the Land Act 1933, it is made lawful for the Governor to revoke an Order in Council issued pursuant to section 33 of that Act. And whereas by Order in Council dated 25 May 1961, Reserve No. 25945 was vested in the Silver Chain District and Bush Nursing Association in trust for the designated purpose of "Aged Peoples Home".

Now therefore, His Excellency the Lieutenant-Governor and Administrator, by and with the advice and consent of the Executive Council, hereby directs that the beforementioned Order in Council be revoked and the Vesting Order cancelled accordingly.

G. PEARCE, Clerk of the Council.

LAND ACT 1933 ORDER IN COUNCIL

File No. 4179/955.

Whereas by section 34B (1) of the Land Act 1933, it is made lawful for the Governor to revoke an Order in Council issued pursuant to section 33 of that Act. And whereas by Order in Council dated 3 October 1989, Reserve No. 24354 (Mingenew Lot 62) was vested in the Commissioner of Police in trust for the designated purpose of "Court House Site".

Now therefore, His Excellency the Lieutenant-Governor and Administrator, by and with the advice and consent of the Executive Council, hereby directs that the beforementioned Order in Council be revoked and the Vesting Order cancelled accordingly.

LAND ACT 1933

ORDER IN COUNCIL

File No. 2077/968.

Whereas by section 34B (1) of the Land Act 1933, it is made lawful for the Governor to revoke an Order in Council issued pursuant to section 33 of that Act. And whereas by Order in Council dated 20 December 1988, Reserve No. 32294 (Denham Lot 303) was vested in the Commissioner of Police in trust for the designated purpose of "Police Station Site".

Now therefore, His Excellency the Lieutenant-Governor and Administrator, by and with the advice and consent of the Executive Council, hereby directs that the beforementioned Order in Council be revoked and the Vesting Order cancelled accordingly.

G. PEARCE, Clerk of the Council.

LAND ACT 1933 ORDER IN COUNCIL

File No. 8849/997.

Whereas by section 34B (1) of the Land Act 1933, it is made lawful for the Governor to revoke an Order in Council issued pursuant to section 33 of that Act. And whereas by Order in Council dated 4 March 1943, Reserve Nos. 22379 and 15532 were vested in the Balingup Road Board in trust for the designated purpose of "Show Ground".

Now therefore, His Excellency the Lieutenant-Governor and Administrator, by and with the advice and consent of the Executive Council, hereby directs that the beforementioned Order in Council be revoked and the Vesting Order cancelled accordingly.

G. PEARCE, Clerk of the Council.

LAND ACT 1933 ORDER IN COUNCIL

File No. 967/72.

Whereas by section 34B (1) of the Land Act 1933, it is made lawful for the Governor to revoke an Order in Council issued pursuant to section 33 of that Act. And whereas by Order in Council dated 7 October 1986, Reserve No. 31623 (Walpole Lot 17) was vested in the Silver Chain Nursing Association (Incorporated) in trust for the designated purpose of "Clinic (Silver Chain Nursing Association Incorporated)".

Now therefore, His Excellency the Lieutenant-Governor and Administrator, by and with the advice and consent of the Executive Council, hereby directs that the beforementioned Order in Council be revoked and the Vesting Order cancelled accordingly.

G. PEARCE, Clerk of the Council.

LAND ACT 1933 ORDER IN COUNCIL

File No. 3422/971.

Whereas by section 34B (1) of the Land Act 1933, it is made lawful for the Governor to revoke an Order in Council issued pursuant to section 33 of that Act. And whereas by Order in Council dated 3 June 1986, Reserve No. 33214 (Boulder Lots 3392, 3397, 3604 and South Boulder Suburban Lot 1909) was vested in the Shire of Boulder in trust for the designated purpose of "Sewage Treatment Plant Site".

Now therefore, His Excellency the Lieutenant-Governor and Administrator, by and with the advice and consent of the Executive Council, hereby directs that the beforementioned Order in Council be revoked and the Vesting Order cancelled accordingly.

G. PEARCE, Clerk of the Council.

LAND ACT 1933 ORDER IN COUNCIL

File No. 6750/12.

Whereas by section 34B (1) of the Land Act 1933, it is made lawful for the Governor to revoke an Order in Council issued pursuant to section 33 of that Act. And whereas by Order in Council dated 23 July 1980, Reserve No. 14327 was vested in the Shire of Upper Gascoyne in trust for the designated purpose of "Municipal Buildings".

Now therefore, His Excellency the Lieutenant-Governor and Administrator, by and with the advice and consent of the Executive Council, hereby directs that the beforementioned Order in Council be revoked and the Vesting Order cancelled accordingly.

LAND ACT 1933

ORDER IN COUNCIL

File No. 2326/961.

Whereas by section 34B (1) of the Land Act 1933, it is made lawful for the Governor to revoke an Order in Council issued pursuant to section 33 of that Act. And whereas by Order in Council dated 9 March 1982, Reserve No. 26148 was vested in the Commissioner of Police in trust for the designated purpose of "Police Purposes".

Now therefore, His Excellency the Lieutenant-Governor and Administrator, by and with the advice and consent of the Executive Council, hereby directs that the beforementioned Order in Council be revoked and the Vesting Order cancelled accordingly.

G. PEARCE, Clerk of the Council.

LAND ACT 1933

ORDER IN COUNCIL

File No. 759/67.

Whereas by section 34B (1) of the Land Act 1933, it is made lawful for the Governor to revoke an Order in Council issued pursuant to section 33 of that Act. And whereas by Order in Council dated 30 May 1979, Reserve No. 3720 was vested in the Mount Lawley College in trust for the designated purpose of "Mount Lawley College" with power, subject to the approval in writing of the Minister for Lands being first obtained, to lease the whole or any portion thereof for any term not exceeding ten (10) years from the date of the lease.

Now therefore, His Excellency the Lieutenant-Governor and Administrator, by and with the advice and consent of the Executive Council, hereby directs that the beforementioned Order in Council be revoked and the Vesting Order cancelled accordingly.

G. PEARCE, Clerk of the Council.

LAND ACT 1933 ORDER IN COUNCIL

File No. 3028/66.

Whereas by section 34B (1) of the Land Act 1933, it is made lawful for the Governor to revoke an Order in Council issued pursuant to section 33 of that Act. And whereas by Order in Council dated 8 November 1988, Reserve No. 28336 (Gascoyne Junction Lot 17) was vested in the State Energy Commission of Western Australia in trust for the designated purpose of "Power Station".

Now therefore, His Excellency the Lieutenant-Governor and Administrator, by and with the advice and consent of the Executive Council, hereby directs that the beforementioned Order in Council be revoked and the Vesting Order cancelled accordingly.

G. PEARCE, Clerk of the Council.

LAND ACT 1933 ORDER IN COUNCIL

File No. 3695/58.

Whereas by section 34B (1) of the Land Act 1933, it is made lawful for the Governor to revoke an Order in Council issued pursuant to section 33 of that Act. And whereas by Order in Council dated 27 June 1979, Reserve No. 25865 was vested in the Shire of Albany in trust for the designated purpose of "Recreation and Public Enjoyment".

Now therefore, His Excellency the Lieutenant-Governor and Administrator, by and with the advice and consent of the Executive Council, hereby directs that the beforementioned Order in Council be revoked and the Vesting Order cancelled accordingly.

G. PEARCE, Clerk of the Council.

LAND ACT 1933 ORDER IN COUNCIL

File No. 2260/908.

Whereas by section 34B (1) of the Land Act 1933, it is made lawful for the Governor to revoke an Order in Council issued pursuant to section 33 of that Act. And whereas by Order in Council dated 29 April 1965, Reserve No. 27502 was vested in the Shire of Albany in trust for the designated purpose of "Recreation and Camping".

Now therefore, His Excellency the Lieutenant-Governor and Administrator, by and with the advice and consent of the Executive Council, hereby directs that the beforementioned Order in Council be revoked and the Vesting Order cancelled accordingly.

File No. 2260/908.

Whereas by section 33 of the Land Act 1933, it is made lawful for the Governor to direct that any Reserve shall vest in and be held by any person or persons to be named in the order in trust for any designated purpose specified in such order: And whereas it is deemed expedient that Reserve No. 27502 (Plantagenet Locations 6957 and 7652) should vest in and be held by the National Parks and Nature Conservation Authority in trust for the designated purpose of "National Park".

Now, therefore, His Excellency the Lieutenant-Governor and Administrator, by and with the advice and consent of the Executive Council, does hereby direct that the beforementioned Reserve shall vest in and be held by the National Parks and Nature Conservation Authority in trust for purpose aforesaid, subject nevertheless to the powers reserved to him by section 37 of the said Act.

G. PEARCE, Clerk of the Council.

LAND ACT 1933

ORDER IN COUNCIL

File No. 3695/58.

Whereas by section 33 of the Land Act 1933, it is made lawful for the Governor to direct that any Reserve shall vest in and be held by any person or persons to be named in the order in trust for any designated purpose specified in such order: And whereas it is deemed expedient that Reserve No. 25865 (Plantagenet Locations 4348, 4711 and 7525) should vest in and be held by National Parks and Nature Conservation Authority in trust for the designated purpose of National Park".

Now, therefore, His Excellency the Lieutenant-Governor and Administrator, by and with the advice and consent of the Executive Council, does hereby direct that the beforementioned Reserve shall vest in and be held by National Parks and Nature Conservation Authority in trust for purpose aforesaid, subject nevertheless to the powers reserved to him by section 37 of the said Act.

G. PEARCE, Clerk of the Council.

LAND ACT 1933 ORDER IN COUNCIL

File No. 3537.

Whereas by section 33 of the Land Act 1933, it is made lawful for the Governor to direct that any Reserve shall vest in and be held by any person or persons to be named in the order in trust for any designated purpose specified in such order: And whereas it is deemed expedient that Reserve No. 41252 (Plantagenet Locations 7654 and 7655) should vest in and be held by the Shire of Albany in trust for the designated purpose of "Recreation".

Now, therefore, His Excellency the Lieutenant-Governor and Administrator, by and with the advice and consent of the Executive Council, does hereby direct that the beforementioned Reserve shall vest in and be held by the Shire of Albany in trust for purpose aforesaid, subject nevertheless to the powers reserved to him by section 37 of the said Act.

G. PEARCE, Clerk of the Council.

LAND ACT 1933 ORDER IN COUNCIL

File No. 759/67.

Whereas by section 33 of the Land Act 1933, it is made lawful for the Governor to direct that any Reserve shall vest in and be held by any person or persons to be named in the order in trust for any designated purpose specified in such order: And whereas it is deemed expedient that Reserve No. 3720 (Swan Locations 3712, 8233 and 11279) should vest and be held by the Mount Lawley College in trust for the designated purpose of "Mount Lawley College".

Now, therefore, His Excellency the Lieutenant-Governor and Administrator, by and with the advice and consent of the Executive Council, does hereby direct that the beforementioned Reserve shall vest in and be held by the Mount Lawley College in trust for "Mount Lawley College" with power to the said Mount Lawley College subject to the approval in writing of the Minister for Lands to each and every lease or assignment of lease being first obtained, to lease the whole or any portion thereof for any term not exceeding ten (10) years from the date of the lease, subject nevertheless to the powers reserved to him by section 37 of the said Act; provided that no such lease or assignment of lease shall be valid or operative until the approval of the Minister for Lands or an officer authorised in that behalf by the Minister, has been endorsed on the Lease Instrument, or Deed of Assignment, as the case may be.

LAND ACT 1933

ORDER IN COUNCIL

File No. 2326/961.

Whereas by section 33 of the Land Act 1933, it is made lawful for the Governor to direct that any Reserve shall vest in and be held by any person or persons to be named in the order in trust for any designated purpose specified in such order: And whereas it is deemed expedient that Reserve No. 26148 (Yalgoo Lots 38, 39, 41, 181 and 187) should vest in and be held by the Commissioner of Police in trust for the designated purpose of "Police".

Now, therefore, His Excellency the Lieutenant-Governor and Administrator, by and with the advice and consent of the Executive Council, does hereby direct that the beforementioned Reserve shall vest in and be held by the Commissioner of Police in trust for purpose aforesaid, subject nevertheless to the powers reserved to him by section 37 of the said Act.

G. PEARCE, Clerk of the Council.

LAND ACT 1933 ORDER IN COUNCIL

File No. 5297/926.

Whereas by section 33 of the Land Act 1933, it is made lawful for the Governor to direct that any Reserve shall vest in and be held by any person or persons to be named in the order in trust for any designated purpose specified in such order: And whereas it is deemed expedient that Reserve No. 19423 (Newdegate Lot 50) should vest in and be held by the Commissioner of Police in trust for the designated purpose of "Police".

Now, therefore, His Excellency the Lieutenant-Governor and Administrator, by and with the advice and consent of the Executive Council, does hereby direct that the beforementioned Reserve shall vest in and be held by the Commissioner of Police in trust for purpose aforesaid, subject nevertheless to the powers reserved to him by section 37 of the said Act.

G. PEARCE, Clerk of the Council.

LAND ACT 1933

ORDER IN COUNCIL

File No. 12221/906.

Whereas by section 33 of the Land Act 1933, it is made lawful for the Governor to direct that any Reserve shall vest in and be held by any person or persons to be named in the order in trust for any designated purpose specified in such order: And whereas it is deemed expedient that Reserve No. 10649 (Dowerin Lots 21, 22, 23 and 272 should vest in and be held by the Commissioner of Police in trust for the designated purpose of "Police".

Now, therefore, His Excellency the Lieutenant-Governor and Administrator, by and with the advice and consent of the Executive Council, does hereby direct that the beforementioned Reserve shall vest in and be held by the Commissioner of Police in trust for purpose aforesaid, subject nevertheless to the powers reserved to him by section 37 of the said Act.

G. PEARCE, Clerk of the Council.

LAND ACT 1933 ORDER IN COUNCIL

File No. 6188/911.

Whereas by section 33 of the Land Act 1933, it is made lawful for the Governor to direct that any Reserve shall vest in and be held by any person or persons to be named in the order in trust for any designated purpose specified in such order: And whereas it is deemed expedient that Reserve No. 35820 (Dumbleyung Lot 284) should vest in and be held by the Commissioner of Police in trust for the designated purpose of "Police".

Now, therefore, His Excellency the Lieutenant-Governor and Administrator, by and with the advice and consent of the Executive Council, does hereby direct that the beforementioned Reserve shall vest in and be held by the Commissioner of Police in trust for purpose aforesaid, subject nevertheless to the powers reserved to him by section 37 of the said Act.

G. PEARCE, Clerk of the Counci.

LAND ACT 1933 ORDER IN COUNCIL

File No. 7445/911.

Whereas by section 33 of the Land Act 1933, it is made lawful for the Governor to direct that any Reserve shall vest in and be held by any person or persons to be named in the order in trust for any designated purpose specified in such order: And whereas it is deemed expedient that Reserve No. 13925 (Merredin Lots 124 and 125) should vest in and be held by the Commissioner of Police in trust for the designated purpose of "Police".

Now, therefore, His Excellency the Lieutenant-Governor and Administrator, by and with the advice and consent of the Executive Council, does hereby direct that the beforementioned Reserve shall vest in and be held by the Commissioner of Police in trust for purpose aforesaid, subject nevertheless to the powers reserved to him by section 37 of the said Act.

G. PEARCE, Clerk of the Council.

LAND ACT 1933 ORDER IN COUNCIL

File No. 2093/967.

Whereas by section 33 of the Land Act 1933, it is made lawful for the Governor to direct that any Reserve shall vest in and be held by any person or persons to be named in the order in trust for any designated purpose specified in such order: And whereas it is deemed expedient that Reserve No. 32727 (Greenmount Suburban Lots 100 to 105 inclusive and Lots 337, 562 and 568) should vest in and be held by the Shire of Mundaring in trust for the designated purpose of "Parks and Recreation".

Now, therefore, His Excellency the Lieutenant-Governor and Administrator, by and with the advice and consent of the Executive Council, does hereby direct that the beforementioned Reserve shall vest in and be held by the Shire of Mundaring in trust for purpose aforesaid, subject nevertheless to the powers reserved to him by section 37 of the said Act, and subject to the condition that no development occurs until a Management Plan has been prepared by the Shire and approved by the Minister for Lands.

G. PEARCE, Clerk of the Council.

LAND ACT 1933 ORDER IN COUNCIL

File No. 6750/12.

Whereas by section 33 of the Land Act 1933, it is made lawful for the Governor to direct that any Reserve shall vest in and be held by any person or persons to be named in the order in trust for any designated purpose specified in such order: And whereas it is deemed expedient that Reserve No. 14327 (Gascoyne Junction Lots 1 to 6 inclusive, 10, 11 and 12) should vest in and be held by the Shire of Upper Gascoyne in trust for the designated purpose of "Municipal Buildings".

Now, therefore, His Excellency the Lieutenant-Governor and Administrator, by and with the advice and consent of the Executive Council, does hereby direct that the beforementioned Reserve shall vest in and be held by Shire of Upper Gascoyne in trust for purpose aforesaid, subject nevertheless to the powers reserved to him by section 37 of the said Act.

G. PEARCE, Clerk of the Council.

LAND ACT 1933 ORDER IN COUNCIL

File No. 2559/960.

Whereas by section 33 of the Land Act 1933, it is made lawful for the Governor to direct that any Reserve shall vest in and be held by any person or persons to be named in the order in trust for any designated purpose specified in such order: And whereas it is deemed expedient that Reserve No. 28893 (Tambellup Lots 345 and 353) shall vest in and be held by the Commissioner of Police in trust for the designated purpose of "Police".

Now, therefore, His Excellency the Lieutenant-Governor and Administrator, by and with the advice and consent of the Executive Council, does hereby direct that the beforementioned Reserve shall vest in and be held by the Commissioner of Police in trust for purpose aforesaid, subject nevertheless to the powers reserved to him by section 37 of the said Act.

G. PEARCE, Clerk of the Council.

LAND ACT 1933 ORDER IN COUNCIL

File No. 14903/910.

Whereas by section 33 of the Land Act 1933, it is made lawful for the Governor to direct that any Reserve shall vest in and be held by any person or persons to be named in the order in trust for any designated purpose specified in such order: And whereas it is deemed expedient that Reserve No. 15030 (Toodyay Lots 31 and 32) shall vest in and be held by the Commissioner of Police in trust for the designated purpose of "Police".

Now, therefore, His Excellency the Lieutenant-Governor and Administrator, by and with the advice and consent of the Executive Council, does hereby direct that the beforementioned Reserve shall vest in and be held by the Commissioner of Police in trust for purpose aforesaid, subject nevertheless to the powers reserved to him by section 37 of the said Act.

File No. 17636/910.

Whereas by section 33 of the Land Act 1933, it is made lawful for the Governor to direct that any Reserve shall vest in and be held by any person or persons to be named in the order in trust for any designated purpose specified in such order: And whereas it is deemed expedient that Reserve No. 13781 (Three Springs Lot 142) should vest in and be held by the Commissioner of Police in trust for the designated purpose of "Police".

Now, therefore, His Excellency the Lieutenant-Governor and Administrator, by and with the advice and consent of the Executive Council, does hereby direct that the beforementioned Reserve shall vest in and be held by the Commissioner of Police in trust for purpose aforesaid, subject nevertheless to the powers reserved to him by section 37 of the said Act.

G. PEARCE, Clerk of the Council.

LAND ACT 1933 ORDER IN COUNCIL

File No. 5989/924.

Whereas by section 33 of the Land Act 1933, it is made lawful for the Governor to direct that any Reserve shall vest in and be held by any person or persons to be named in the order in trust for any designated purpose specified in such order: And whereas it is deemed expedient that Reserve No. 18832 (Perenjori Lot 90) should vest in and be held by the Commissioner of Police in trust for the designated purpose of "Police".

Now, therefore, His Excellency the Lieutenant-Governor and Administrator, by and with the advice and consent of the Executive Council, does hereby direct that the beforementioned Reserve shall vest in and be held by the Commissioner of Police in trust for purpose aforesaid, subject nevertheless to the powers reserved to him by section 37 of the said Act.

G. PEARCE, Clerk of the Council.

LAND ACT 1933

ORDER IN COUNCIL

File No. 2069/986.

Whereas by section 33 of the Land Act 1933, it is made lawful for the Governor to direct that any Reserve shall vest in and be held by any person or persons to be named in the order in trust for any designated purpose specified in such order and with the power of leasing; And whereas it is deemed expedient that Reserve No. 41254 (South Boulder Suburban Lot 1961) should vest in and be held by the City of Kalgoorlie-Boulder in trust for the designated purpose of "Recreation, Golf Course".

Now, therefore, His Excellency the Lieutenant-Governor and Administrator, by and with the advice and consent of the Executive Council, does hereby direct that the beforementioned Reserve shall vest in and be held by the City of Kalgoorlie-Boulder in trust for Recreation, Golf Course with the power to the said of Kalgoorlie-Boulder subject to the approval in writing of the Minister for Lands to each and every lease or assignment of lease being first obtained, to lease whole or any portion thereof for any term not exceeding twenty one (21) years form the date of the lease, subject nevertheless to the powers reserved to him by section 37 of the said Act; provided that no such lease or assignment of lease shall be valid or operative until the approval of the Minister for Lands or an officer authorised in that behalf by the Minister, has been endorsed on the Lease Instrument, or Deed of Assignment, as the case by be.

G. PEARCE, Clerk of the Council.

LAND ACT 1933 ORDER IN COUNCIL

File No. 3422/971.

Whereas by section 33 of the Land Act 1933, it is made lawful for the Governor to direct that any Reserve shall vest in and be held by any person or persons to be named in the order in trust for any designated purpose specified in such order: And whereas it is deemed expedient that Reserve No. 33214 (Boulder Lots 3392, 3397, 3604 and South Boulder Suburban Lots 1909 and 1960) should vest in and be held by the City of Kalgoorlie-Boulder in trust for the designated purpose of "Sewage Treatment Plant Site".

Now, therefore, His Excellency the Lieutenant-Governor and Administrator, by and with the advice and consent of the Executive Council, does hereby direct that the beforementioned Reserve shall vest in and be held by the City of Kalgoorlie-Boulder in trust for purpose aforesaid, subject nevertheless to the powers reserved to him by section 37 of the said Act.

File No. 967/72.

Whereas by section 33 of the Land Act 1933, it is, *inter alia*, made lawful for the Governor by Order in Council to direct that any land reserved pursuant the provisions of this Act shall be granted in fee simple to any person (as defined in the said section) subject to the condition that the person shall not lease or mortgage the whole or any part of the land without the consent of the Governor and subject to such order conditions and limitations as the Governor shall deem necessary to ensure that the land is used for the purpose for which the land is reserved as aforesaid: And whereas it is deemed expedient that Reserve No. 31623 (Walpole Lot 17) should be granted in fee simple to the Silver Chain Nursing Association (Incorporated) to be held in trust for the purpose of "Clinic (Silver Chain Nursing Association Incorporated)".

Now, therefore, His Excellency the Lieutenant-Governor and Administrator by and with the advice and consent of the Executive Council, does hereby direct that the beforementioned reserve shall be granted in fee simple to the Silver Chain Nursing (Incorporated) to be held in trust for the purpose aforesaid subject to the condition that the land shall not be leased or mortgaged in hole or in part without the consent of the Governor.

G. PEARCE, Clerk of the Council.

LAND ACT 1933 ORDER IN COUNCIL

File No. 1604/974.

Whereas by section 33 of the Land Act 1933, it is made lawful for the Governor to direct that any Reserve shall vest in and be held by any person or persons to be named in the order in trust for any designated purpose specified in such order: And whereas it is deemed expedient that Reserve No. 41324 (Bruce Rock Lots 425 and 456) should vest in and be held by the Shire of Bruce Rock in trust for the designated purpose of "Park".

Now, therefore, His Excellency the Lieutenant-Governor and Administrator, by and with the advice and consent of the Executive Council, does hereby direct that the beforementioned Reserve shall vest in and be held by the Shire of Bruce Rock in trust for purpose aforesaid, subject nevertheless to the powers reserved to him by section 37 of the said Act.

G. PEARCE, Clerk of the Council.

LAND ACT 1933 ORDER IN COUNCIL

File No. 3309/73.

Whereas by section 33 of the Land Act 1933, it is made lawful for the Governor to direct that any Reserve shall vest in and be held by any person or persons to be named in the order in trust for any designated purpose specified in such order: And whereas it is deemed expedient that Reserve No. 32413 (Wongan Hills Lots 214, 215 and 216) should vest in and be held by the Shire of Wongan-Ballidu in trust for the designated purpose of "Park".

Now, therefore, His Excellency the Lieutenant-Governor and Administrator, by and with the advice and consent of the Executive Council, does hereby direct that the beforementioned Reserve shall vest in and be held by the Shire of Wongan-Ballidu in trust for purpose aforesaid, subject nevertheless to the powers reserved to him by section 37 of the said Act.

G. PEARCE, Clerk of the Council.

LAND ACT 1933 ORDER IN COUNCIL

File No. 2068/68.

Whereas by section 33 of the Land Act 1933, it is made lawful for the Governor to direct that any Reserve shall vest in and be held by any person or persons to be named in the order in trust for any designated purpose specified in such order: And whereas it is deemed expedient that Reserve No. 32192 (Wongan Hills Lot 623) should vest in and be held by the Shire of Wongan-Ballidu in trust for the designated purpose of "Civic Centre Site".

Now, therefore, His Excellency the Lieutenant-Governor and Administrator, by and with the advice and consent of the Executive Council, does hereby direct that the beforementioned Reserve shall vest in and be held by the Shire of Wongan-Ballidu in trust for purpose aforesaid, subject nevertheless to the powers reserved to him by section 37 of the said Act.

File No. 1534/78.

Whereas by section 33 of the Land Act 1933, it is made lawful for the Governor to direct that any Reserve shall vest in and be held by any person or persons to be named in the order in trust for any designated purpose specified in such order: And whereas it is deemed expedient that Reserve No. 35737 (Canning Location 3641) shall vest in and be held by the City of Armadale in trust for the designated purpose of "Public Recreation".

Now, therefore, His Excellency the Lieutenant-Governor and Administrator, by and with the advice and consent of the Executive Council, does hereby direct that the beforementioned Reserve shall vest in and be held by the City of Armadale in trust for purpose aforesaid, subject nevertheless to the powers reserved to him by section 37 of the said Act.

G. PEARCE, Clerk of the Council.

LAND ACT 1933 ORDER IN COUNCIL

File No. 1041/984.

Whereas by section 33 of the Land Act 1933, it is made lawful for the Governor to direct that any Reserve shall vest in and be held by any person or persons to be named in the order in trust for any designated purpose specified in such order: And whereas it is deemed expedient that Reserve No. 39796 (Cockburn Sound Locations 2885 and 2973) should vest in and be held by the Town of Mandurah in trust for the designated purpose of "Public Recreation".

Now, therefore, His Excellency the Lieutenant-Governor and Administrator, by and with the advice and consent of the Executive Council, does hereby direct that the beforementioned Reserve shall vest in and be held by the Town of Mandurah in trust for purpose aforesaid, subject nevertheless to the powers reserved to him by section 37 of the said Act.

G. PEARCE, Clerk of the Council.

LAND ACT 1933

ORDER IN COUNCIL

File No. 4315/965.

Whereas by section 33 of the Land Act 1933, it is made lawful for the Governor to direct that any Reserve shall vest in and be held by any person or persons to be named in the order in trust for any designated purpose specified in such order: And whereas it is deemed expedient that Reserve No. 27954 (Jurien Lots 125 and 126) should vest in and be held by the Commissioner of Police in trust for the designated purpose of "Police".

Now, therefore, His Excellency the Lieutenant-Governor and Administrator, by and with the advice and consent of the Executive Council, does hereby direct that the beforementioned Reserve shall vest in and be held by the Commissioner of Police in trust for purpose aforesaid, subject nevertheless to the powers reserved to him by section 37 of the said Act.

G. PEARCE, Clerk of the Council.

LAND ACT 1933 ORDER IN COUNCIL

File No. 4932/929.

Whereas by section 33 of the Land Act 1933, it is made lawful for the Governor to direct that any Reserve shall vest in and be held by any person or persons to be named in the order in trust for any designated purpose specified in such order: And whereas it is deemed expedient that Reserve No. 30251 (Koorda Lot 252) should vest in and be held by the Commissioner of Police in trust for the designated purpose of "Police".

Now, therefore, His Excellency the Lieutenant-Governor and Administrator, by and with the advice and consent of the Executive Council, does hereby direct that the beforementioned Reserve shall vest in and be held by the Commissioner of Police in trust for purpose aforesaid, subject nevertheless to the powers reserved to him by section 37 of the said Act.

G. PEARCE, Clerk of the Council.

LAND ACT 1933 ORDER IN COUNCIL

File No. 4353/955.

Whereas by section 33 of the Land Act 1933, it is made lawful for the Governor to direct that any Reserve shall vest in and be held by any person or persons to be named in the order in trust for any designated purpose specified in such order: And whereas it is deemed expedient that Reserve No. 24383 (Mukinbudin Lots 51 and 52) should vest in and be held by the Commissioner of Police in trust for the designated purpose of "Police".

Now, therefore, His Excellency the Lieutenant-Governor and Administrator, by and with the advice and consent of the Executive Council, does hereby direct that the beforementioned Reserve shall vest in and be held by the Commissioner of Police in trust for purpose aforesaid, subject nevertheless to the powers reserved to him by section 37 of the said Act.

G. PEARCE, Clerk of the Council.

LAND ACT 1933 ORDER IN COUNCIL

File No. 2620/985.

Whereas by section 33 of the Land Act 1933, it is made lawful for the Governor to direct that any Reserve shall vest in and be held by any person or persons to be named in the order in trust for any designated purpose specified in such order: And whereas it is deemed expedient that Reserve No. 41289 (Murchison Location 187) should vest in and be held by the State Energy Commission of Western Australia in trust for the designated purpose of "Natural gas Pipeline Purposes".

Now, therefore, His Excellency the Lieutenant-Governor and Administrator, by and with the advice and consent of the Executive Council, does hereby direct that the beforementioned Reserve shall vest in and be held by The State Energy Commission of Western Australia in trust for purpose aforesaid, subject nevertheless to the powers reserved to him by section 37 of the said Act.

G. PEARCE, Clerk of the Council.

LAND ACT 1933 ORDER IN COUNCIL

File No. 2625/985.

Whereas by section 33 of the Land Act 1933, it is made lawful for the Governor to direct that any Reserve shall vest in and be held by any person or persons to be named in the order in trust for any designated purpose specified in such order: And whereas it is deemed expedient that Reserve No. 41290 (Murchison Location 186) should vest in and be held by The State Energy Commission of Western Australia in trust for the designated purpose of "Natural Gas Pipeline Purposes".

Now, therefore, His Excellency the Lieutenant-Governor and Administrator, by and with the advice and consent of the Executive Council, does hereby direct that the beforementioned Reserve shall vest in and be held by The State Energy Commission of Western Australia in trust for purpose aforesaid, subject nevertheless to the powers reserved to him by section 37 of the said Act.

G. PEARCE, Clerk of the Council.

LAND ACT 1933 ORDER IN COUNCIL

File No. 2077/968.

Whereas by section 33 of the Land Act 1933, it is made lawful for the Governor to direct that any Reserve shall vest in and be held by any person or persons to be named in the order in trust for any designated purpose specified in such order: And whereas it is deemed expedient that Reserve No. 32294 (Denham Lot 303) should vest in and be held by the Commissioner of Police in trust for the designated purpose of "Police".

Now, therefore, His Excellency the Lieutenant-Governor and Administrator, by and with the advice and consent of the Executive Council, does hereby direct that the beforementioned Reserve shall vest in and be held by the Commissioner of Police in trust for purpose aforesaid, subject nevertheless to the powers reserved to him by section 37 of the said Act.

G. PEARCE, Clerk of the Council.

LAND ACT 1933 ORDER IN COUNCIL

File No. 8849/997.

Whereas by section 33 of the Land Act 1933, it is made lawful for the Governor to direct that any Reserve shall vest in and be held by any person or persons to be named in the order in trust for any designated purpose specified in such order: And whereas it is deemed expedient that Reserve No. 15532 (Balingup Lots 198 and 258) should vest in and be held by the Shire of Donnybrook-Balingup in trust for the designated purpose of "Show Ground".

Now, therefore, His Excellency the Lieutenant-Governor and Administrator, by and with the advice and consent of the Executive Council, does hereby direct that the beforementioned Reserve shall vest in and be held by the Shire of Donnybrook-Balingup in trust for purpose aforesaid, subject nevertheless to the powers reserved to him by section 37 of the said Act.

File No. 2554/966.

Whereas by section 33 of the Land Act 1933, it is made lawful for the Governor to direct that any Reserve shall vest in and be held by any person or persons to be named in the order in trust for any designated purpose specified in such order: And whereas it is deemed expedient that Reserve No. 41295 (Ejanding Lot 40) should vest in and be held by the Shire of Dowerin in trust for the designated purpose of "Parkland".

Now, therefore, His Excellency the Lieutenant-Governor and Administrator, by and with the advice and consent of the Executive Council, does hereby direct that the beforementioned Reserve shall vest in and be held by the Shire of Dowerin in trust for purpose aforesaid, subject nevertheless to the powers reserved to him by section 37 of the said Act.

G. PEARCE, Clerk of the Council.

LAND ACT 1933 ORDER IN COUNCIL

File No. 4356/989.

Whereas by section 33 of the Land Act 1933, it is made lawful for the Governor to direct that any Reserve shall vest in and be held by any person or persons to be named in the order in trust for any designated purpose specified in such order: And whereas it is deemed expedient that Reserve No. 41317 (Albany Lot 1389) should vest in and be held by the Shire of Albany in trust for the designated purpose of "Recreation".

Now, therefore, His Excellency the Lieutenant-Governor and Administrator, by and with the advice and consent of the Executive Council, does hereby direct that the beforementioned Reserve shall vest in and be held by the Shire of Albany in trust for purpose aforesaid, subject nevertheless to the powers reserved to him by section 37 of the said Act.

G. PEARCE, Clerk of the Council.

LAND ACT 1933 ORDER IN COUNCIL

File No. 474/990.

Whereas by section 33 of the Land Act 1933, it is made lawful for the Governor to direct that any Reserve shall vest in and be held by any person or persons to be named in the order in trust for any designated purpose specified in such order: And whereas it is deemed expedient that Reserve No. 41302 (Korijekup Estate Lot 282) should vest in and be held by the Shire of Harvey in trust for the designated purpose of "Historical Site".

Now, therefore, His Excellency the Lieutenant-Governor and Administrator, by and with the advice and consent of the Executive Council, does hereby direct that the beforementioned Reserve shall vest in and be held by Shire of Harvey in trust for purpose aforesaid, subject nevertheless to the powers reserved to him by section 37 of the said Act.

G. PEARCE, Clerk of the Council.

LAND ACT 1933 ORDER IN COUNCIL

File No. 8113/903V3.

Whereas by section 33 of the Land Act 1933, it is made lawful for the Governor to direct that any Reserve shall vest in and be held by any person or persons to be named in the order in trust for any designated purpose specified in such order: And whereas it is deemed expedient that Reserve No. 5730 (Wagin Lots 105, 106, 107 and 108) should vest in and be held by the Commissioner of Police in trust for the designated purpose of "Police".

Now, therefore, His Excellency the Lieutenant-Governor and Administrator, by and with the advice and consent of the Executive Council, does hereby direct that the beforementioned Reserve shall vest in and be held by the Commissioner of Police in trust for purpose aforesaid, subject nevertheless to the powers reserved to him by section 37 of the said Act.

G. PEARCE, Clerk of the Council.

LAND ACT 1933 ORDER IN COUNCIL

File No. 5280/947.

Whereas by section 33 of the Land Act 1933, it is made lawful for the Governor to direct that any Reserve shall vest in and be held by any person or persons to be named in the order in trust for any designated purpose specified in such order: And whereas it is deemed expedient that Reserve No. 398 (Dongara Lot 79) should vest in and be held by the Commissioner of Police in trust for the designated purpose of "Police".

Now, therefore, His Excellency the Lieutenant-Governor and Administrator, by and with the advice and consent of the Executive Council, does hereby direct that the beforementioned Reserve shall vest in and be held by the Commissioner of Police in trust for purpose aforesaid, subject nevertheless to the powers reserved to him by section 37 of the said Act.

G. PEARCE, Clerk of the Council.

LAND ACT 1933 ORDER IN COUNCIL

File No. 9358/897.

Whereas by section 33 of the Land Act 1933, it is made lawful for the Governor to direct that any Reserve shall vest in and be held by any person or persons to be named in the order in trust for any designated purpose specified in such order: And whereas it is deemed expedient that Reserve No. 7829 (Chidlow Lots 36 and 37) should vest in and be held by the Commissioner of Police in trust for the designated purpose of "Police".

Now, therefore, His Excellency the Lieutenant-Governor and Administrator, by and with the advice and consent of the Executive Council, does hereby direct that the beforementioned Reserve shall vest in and be held by the Commissioner of Police in trust for purpose aforesaid, subject nevertheless to the powers reserved to him by section 37 of the said Act.

G. PEARCE, Clerk of the Council.

LAND ACT 1933

ORDER IN COUNCIL

File No. 4827/949.

Whereas by section 33 of the Land Act 1933, it is made lawful for the Governor to direct that any Reserve shall vest in and be held by any person or persons to be named in the order in trust for any designated purpose specified in such order: And whereas it is deemed expedient that Reserve No. 24226 (Rockingham Lots 638 and 1480) should vest in and be held by the Commissioner of Police in trust for the designated purpose of "Police".

Now, therefore, His Excellency the Lieutenant-Governor and Administrator, by and with the advice and consent of the Executive Council, does hereby direct that the beforementioned Reserve shall vest in and be held by the Commissioner of Police in trust for purpose aforesaid, subject nevertheless to the powers reserved to him by section 37 of the said Act.

G. PEARCE, Clerk of the Council.

LAND ACT 1933 ORDER IN COUNCIL

File No. 607/988.

Whereas by section 33 of the Land Act 1933, it is made lawful for the Governor to direct that any Reserve shall vest in and be held by any person or persons to be named in the order in trust for any designated purpose specified in such order: And whereas it is deemed expedient that Reserve No. 40530 (Canning Locations 3628 and 3631) should vest in and be held by the City of Armadale in trust for the designated purpose of "Public Recreation".

Now, therefore, His Excellency the Lieutenant-Governor and Administrator, by and with the advice and consent of the Executive Council, does hereby direct that the beforementioned Reserve shall vest in and be held by the City of Armadale in trust for purpose aforesaid, subject nevertheless to the powers reserved to him by section 37 of the said Act.

G. PEARCE, Clerk of the Council.

LAND ACT 1933 ORDER IN COUNCIL

File No. 1300/986.

Whereas by section 33 of the Land Act 1933, it is made lawful for the Governor to direct that any Reserve shall vest in and be held by any person or persons to be named in the order in trust for any designated purpose specified in such order: And whereas it is deemed expedient that Reserve No. 41315 (Mount Helena Lot 375) should vest in and be held by the Shire of Mundaring in trust for the designated purpose of "Recreation and Public Service Utilities".

Now, therefore, His Excellency the Lieutenant-Governor and Administrator, by and with the advice and consent of the Executive Council, does hereby direct that the beforementioned Reserve shall vest in and be held by Shire of Mundaring in trust for purpose aforesaid, subject nevertheless to the powers reserved to him by section 37 of the said Act.

File No. 4448/989.

Whereas by section 33 of the Land Act 1933, it is made lawful for the Governor to direct that any Reserve shall vest in and be held by any person or persons to be named in the order in trust for any designated purpose specified in such order: And whereas it is deemed expedient that Reserve No. 41270 (Albany Lot 1387) should vest in and be held by the Shire of Albany in trust for the designated purpose of "Public Recreation".

Now, therefore, His Excellency the Lieutenant-Governor and Administrator, by and with the advice and consent of the Executive Council, does hereby direct that the beforementioned Reserve shall vest in and be held by the Shire of Albany in trust for purpose aforesaid, subject nevertheless to the powers reserved to him by section 37 of the said Act.

G. PEARCE, Clerk of the Council.

LAND ACT 1933 ORDER IN COUNCIL

File No. 4179/955.

Whereas by section 33 of the Land Act 1933, it is made lawful for the Governor to direct that any Reserve shall vest in and be held by any person or persons to be named in the order in trust for any designated purpose specified in such order: And whereas it is deemed expedient that Reserve No. 24354 (Mingenew Lot 62) should vest in and be held by the Commissioner of Police in trust for the designated purpose of "Police".

Now, therefore, His Excellency the Lieutenant-Governor and Administrator, by and with the advice and consent of the Executive Council, does hereby direct that the beforementioned Reserve shall vest in and be held by the Commissioner of Police in trust for purpose aforesaid, subject nevertheless to the powers reserved to him by section 37 of the said Act.

G. PEARCE, Clerk of the Council.

LAND ACT 1933 ORDER IN COUNCIL

File No. 276/612.

Whereas by section 33 of the Land Act 1933, it is, *inter alia*, made lawful for the Governor by Order in Council to direct that any land reserved pursuant the provisions of this Act shall be granted in fee simple to any person (as defined in the said section) subject to the condition that the person shall not lease or mortgage the whole or any part of the land without the consent of the Governor and subject to such order conditions and limitations as the Governor shall deem necessary to ensure that the land is used for the purpose for which the land is reserved as aforesaid: And whereas it is deemed expedient that Reserve No. 25945 (Plantagenet Location 6817) should be granted in fee simple to the Silver Chain Nursing Association (Incorporated) to be held in trust for the purpose of "Aged Peoples Home".

Now, therefore, His Excellency the Lieutenant-Governor and Administrator by and with the advice and consent of the Executive Council, does hereby direct that the beforementioned reserve shall be granted in fee simple to the Silver Chain Nursing (Incorporated) to be held in trust for the purpose aforesaid subject to the condition that the land shall not be leased or mortgaged in whole or in part without the consent of the Governor.

G. PEARCE, Clerk of the Council.

LAND ACT 1933 ORDER IN COUNCIL

File No. 513/990.

Whereas by section 33 of the Land Act 1933, it is made lawful for the Governor to direct that any Reserve shall vest in and be held by any person or persons to be named in the order in trust for any designated purpose specified in such order: And whereas it is deemed expedient that Reserve No. 41307 (Swan Location 7881) should vest in and be held by the City of Stirling in trust for the designated purpose of "Recreation".

Now, therefore, His Excellency the Lieutenant-Governor and Administrator, by and with the advice and consent of the Executive Council, does hereby direct that the beforementioned Reserve shall vest in and be held by the City of Stirling in trust for purpose aforesaid, subject nevertheless to the powers reserved to him by section 37 of the said Act.

File No. 1438/64.

Whereas by section 33 of the Land Act 1933, it is made lawful for the Governor to direct that any Reserve shall vest in and be held by any person or persons to be named in the order in trust for any designated purpose specified in such order and with power of leasing; And whereas it is deemed expedient that Reserve No. 27530 (Geraldton Lots 2332 and 2894) should vest in and be held by the City of Geraldton in trust for the designated purpose of "Caravan Park".

Now, therefore, His Excellency the Lieutenant-Governor and Administrator, by and with the advice and consent of the Executive Council, does hereby direct that the beforementioned Reserve shall vest in and be held by the City of Geraldton in trust for "Caravan Park" with power to the said City of Geraldton subject to the approval in writing of the Minister for Lands to each and every lease or assignment of lease being first obtained, to lease the whole or any portion thereof for any term not exceeding twenty one (21) years from the date of the lease, subject nevertheless to the powers reserved to him by section 37 of the said Act; provided that no such lease or assignment of lease shall be valid or operative until the approval of the Minister for Lands or an officer authorised in that behalf by the Minister, has been endorsed on the Lease Instrument, or Deed of Assignment, as the case may be.

G. PEARCE, Clerk of the Council.

LAND ACT 1933 ORDER IN COUNCIL

File No. 3084/987.

Whereas by section 33 of the Land Act 1933, it is made lawful for the Governor to direct that any Reserve shall vest in and be held by any person or persons to be named in the order in trust for any designated purpose specified in such order: And whereas it is deemed expedient that Reserve No. 41329 (Canning Location 3652) should vest in and be held by the City of Armadale in trust for the designated purpose of "Public Utility".

Now, therefore, His Excellency the Lieutenant-Governor and Administrator, by and with the advice and consent of the Executive Council, does hereby direct that the beforementioned Reserve shall vest in and be held by the City of Armadale in trust for purpose aforesaid, subject nevertheless to the powers reserved to him by section 37 of the said Act.

G. PEARCE, Clerk of the Council.

LAND ACT 1933 ORDER IN COUNCIL

File No. 1694/967.

Whereas by section 33 of the Land Act 1933, it is made lawful for the Governor to direct that any Reserve shall vest in and be held by any person or persons to be named in the order in trust for any designated purpose specified in such order: And whereas it is deemed expedient that Reserve No. 29532 (Canning Locations 2174 and 3698) should vest in and be held by the City of Armadale in trust for the designated purpose of "Public Recreation".

Now, therefore, His Excellency the Lieutenant-Governor and Administrator, by and with the advice and consent of the Executive Council, does hereby direct that the beforementioned Reserve shall vest in and be held by the City of Armadale in trust for purpose aforesaid, subject nevertheless to the powers reserved to him by section 37 of the said Act.

G. PEARCE, Clerk of the Council.

LAND ACT 1933 ORDER IN COUNCIL

File No. 4083/965.

Whereas by section 33 of the Land Act 1933, it is made lawful for the Governor to direct that any Reserve shall vest in and be held by any person or persons to be named in the order in trust for any designated purpose specified in such order: And whereas it is deemed expedient that Reserve No. 28328 (Kununurra Lot 762) should vest in and be held by the Commissioner of Police in trust for the designated purpose of "Police".

Now, therefore, His Excellency the Lieutenant-Governor and Administrator, by and with the advice and consent of the Executive Council, does hereby direct that the beforementioned Reserve shall vest in and be held by the Commissioner of Police in trust for purpose aforesaid, subject nevertheless to the powers reserved to him by section 37 of the said Act.

File No. 788/979.

Whereas by section 33 of the Land Act 1933, it is made lawful for the Governor to direct that any Reserve shall vest in and be held by any person or persons to be named in the order in trust for any designated purpose specified in such order: And whereas it is deemed expedient that Reserve No. 35901 (York Lot 590) should vest in and be held by the Commissioner of Police in trust for the designated purpose of "Police".

Now, therefore, His Excellency the Lieutenant-Governor and Administrator, by and with the advice and consent of the Executive Council, does hereby direct that the beforementioned Reserve shall vest in and be held by the Commissioner of Police in trust for purpose aforesaid, subject nevertheless to the powers reserved to him by section 37 of the said Act.

G. PEARCE, Clerk of the Council.

LAND ACT 1933 ORDER IN COUNCIL

File No. 2776/983.

Whereas by section 33 of the Land Act 1933, it is made lawful for the Governor to direct that any Reserve shall vest in and be held by any person or persons to be named in the order in trust for any designated purpose specified in such order: And whereas it is deemed expedient that Reserve No. 38509 (Canning Location 3359) should vest in and be held by the Commissioner of Police in trust for the designated purpose of "Police".

Now, therefore, His Excellency the Lieutenant-Governor and Administrator, by and with the advice and consent of the Executive Council, does hereby direct that the beforementioned Reserve shall vest in and be held by the Commissioner of Police in trust for purpose aforesaid, subject nevertheless to the powers reserved to him by section 37 of the said Act.

G. PEARCE, Clerk of the Council.

LAND ACT 1933 ORDER IN COUNCIL

File No. 4115/956.

Whereas by section 33 of the Land Act 1933, it is made lawful for the Governor to direct that any Reserve shall vest in and be held by any person or persons to be named in the order in trust for any designated purpose specified in such order: And whereas it is deemed expedient that Reserve No. 25236 (Calingiri Lots 63 and 64) should vest in and be held by the Commissioner of Police in trust for the designated purpose of "Police".

Now, therefore, His Excellency the Lieutenant-Governor and Administrator, by and with the advice and consent of the Executive Council, does hereby direct that the beforementioned Reserve shall vest in and be held by the Commissioner of Police in trust for purpose aforesaid, subject nevertheless to the powers reserved to him by section 37 of the said Act.

G. PEARCE, Clerk of the Council.

LAND ACT 1933 ORDER IN COUNCIL

File No. 1927/982.

Whereas by section 33 of the Land Act 1933, it is made lawful for the Governor to direct that any Reserve shall vest in and be held by any person or persons to be named in the order in trust for any designated purpose specified in such order: And whereas it is deemed expedient that Reserve No. 26081 (Pinjarra Lot 219) should vest in and be held by the Commissioner of Police in trust for the designated purpose of "Police".

Now, therefore, His Excellency the Lieutenant-Governor and Administrator, by and with the advice and consent of the Executive Council, does hereby direct that the beforementioned Reserve shall vest in and be held by the Commissioner of Police in trust for purpose aforesaid, subject nevertheless to the powers reserved to him by section 37 of the said Act.

G. PEARCE, Clerk of the Council.

LAND ACT 1933 ORDER IN COUNCIL

File No. 2043/988.

Whereas by section 33 of the Land Act 1933, it is made lawful for the Governor to direct that any Reserve shall vest in and be held by any person or persons to be named in the order in trust for any designated purpose specified in such order: And whereas it is deemed expedient that Reserve No. 26850 (Kununurra Lot 202) should vest in and be held by the Commissioner of Police in trust for the designated purpose of "Police".

Now, therefore, His Excellency the Lieutenant-Governor and Administrator, by and with the advice and consent of the Executive Council, does hereby direct that the beforementioned Reserve shall vest in and be held by the Commissioner of Police in trust for purpose aforesaid, subject nevertheless to the powers reserved to him by section 37 of the said Act.

G. PEARCE, Clerk of the Council.

TRANSFER OF LAND ACT 1893

File No. LTO 72/989.

His Excellency the Lieutenant Governor and Administrator in Executive Council has been pleased to appoint under section 8 of the "Transfer of Land Act 1893" Donald Reid Gray as an Assistant Registrar of Title.

Dated 23 March 1990.

N. J. SMYTH, Executive Director.

HOUSING ACT 1980

CANCELLATION OF DEDICATION

Corres. 847/44V5.

It is hereby notified that His Excellency the Lieutenant-Governor in Executive Council has been pleased to cancel under the provisions of the Housing Act 1980, the dedication of the Lands described in the following Schedule.

Schedule

Location or Lot No.; Correspondence.

Avon Location 27919; 4064/989 Cockburn Sound Location 1830; 4366/989 Manjimup Lot 491; 4261/989 Swan Location 6018; 4367/989 Swan Location 6746; 4452/989 York Lot 559; 4365/989 Wubin Lot 58; 1992/989.

N. J. SMYTH, Executive Director.

CORRIGENDUM LOCAL GOVERNMENT ACT 1960

"Road Resumption and Dedication"

File No. 3068/88 (MRD 42-9-H)

Shire of West Arthur

On page 3682 of the *Government Gazette* dated September 29, 1989 after the subheading Road No. 18087 in line 2 read Plan 16435 in lieu of Diagram 16435.

N. J. SMYTH, Executive Director.

CORRIGENDUM LOCAL GOVERNMENT ACT 1960

"Road Dedication"

File No. 447/1989.

Shire of Esperance

On Page 4057 of the *Government Gazette* dated November 10, 1989 under the subheading schedule for Road No. 18097 in line 2, read Diagram 27627 in lieu of Diagram 43165.

CHANGE OF NAME OF STREETS Shire of Mundaring

File No. 1196/971.

It is hereby notified for general information that His Excellency the Lieutenant-Governor and Administrator has been pleased to approve under section 10 of the "Land Act, 1933" of the change of name of Streets in the Shire of Mundaring as set out in the Schedule hereunder.

Schedule

1. Change of name of Streets:-

- (a) Stirling Road to Stirling Close being the road shown coloured orange on the print at page 137 of Land Administration File 1196/971.
- (b) Curve Road to Sunset Hill Road being the road shown coloured green on the print at page 131 of the said file.
- (c) Portion of Ash Road to Horseshoe Lane being the road shown highlighted pink on the print at page 128 of the said file.

Public Plan: 1:2 000 Perth 25.31 & 25.32, 1:10 000 Perth 8.7

N. J. SMYTH, Executive Director.

CHANGE OF NAME OF STREET Shire of Esperance

File No. 2442/970.

It is hereby notified for general information that His Excellency the Lieutenant-Governor and Administrator has been pleased to approve under section 10 of the "Land Act 1933" of the change of name of Melinjinup Road to Melijinup Road as shown red on the print at page 233 of Land Administration File 2442/970.

Public Plan: 1:10 000 Esperance 3.5 & 4.5

N. J. SMYTH, Executive Director.

CHANGE OF NAME OF STREET Shire of Broomehill

File No. 3172/983.

It is hereby notified for general information that His Excellency the Lieutenant-Governor and Administrator has been pleased to approve under section 10 of the "Land Act 1933" of the change of name of Howards Road to Bignell Road as shown coloured yellow on the print at page 21 of Land Administration File 3172/983.

Public Plan: 1:25 000 Broomehill N.E. & S.E.

N. J. SMYTH, Executive Director.

CHANGE OF NAME OF STREET Shire of Busselton

File No. 2271/983.

It is hereby notified for general information that His Excellency the Lieutenant-Governor and Administrator has been pleased to approve under section 10 of the "Land Act 1933" of the change of name of Chapman Hill West Road to Hopkins Road as shown coloured green on the print at page 5 of Land Administration File 2271/983.

Public Plan: Whicher N.W. 1:25 000.

N. J. SMYTH, Executive Director.

CHANGE OF NAME OF STREET Shire of Murray

File No. 2822/970.

It is hereby notified for general information that His Excellency the Lieutenant-Governor and Administrator has been pleased to approve under section 10 of the Land Act 1933, of the change of name Wharf Way to Dilley Court as shown coloured green on the print at Page 82 of Land Administration File 2822/970.

Public Plan: 1:10 000 2.7 Mandurah and Environs.

CHANGE OF NAME OF STREET

City of South Perth

File No. 4867/26.

It is hereby notified for general information that His Excellency the Lieutenant-Governor and Administrator has been pleased to approve under section 10 of the Land Act 1933, of the change of name of Collier Court to McNabb Loop as shown coloured blue on the print at page 19A of Land Administration File 4867/26.

Public Plan: 1:2 000 Perth 14.19.

N. J. SMYTH, Executive Director.

NAMING AND CHANGE OF NAME OF STREETS Shire of Bridgetown-Greenbushes

File No. 991/983.

It is hereby notified for general information that His Excellency the Lieutenant-Governor and Administrator has been pleased to approve under section 10 of the Land Act 1933, of the naming and change of name of Streets in the Shire of Bridgetown-Greenbushes as set out in the Schedule hereunder.

Schedule

- 1. The change of name of—
 - (a) Palmers Road to Wilkins Road as shown coloured green on the print at page 101 of Land Administration File 991/983.
 - (b) Wilkins Road to Palmers Road as shown coloured green on the print at page 101 of the said file.
- 2. The naming of-
 - (a) Trott Road being the road shown coloured blue on the print at page 101 of Land Administration File 991/983.

(b) Rose Street being the road shown coloured green on the print at page 108 of the said file. Public Plan: 1:10 000 Bridgetown 6.1 and 6.2 1:2 000 Bridgetown 31.02 and 31.03.

N. J. SMYTH, Executive Director.

NAMING AND CHANGE OF NAME OF STREET

Shire of Dowerin

File No. 1796/983.

It is hereby notified for general information that His Excellency the Lieutenant-Governor and Administrator has been pleased to approve under section 10 of the Land Act 1933, of the naming and change of name of Streets in the Shire of Dowerin as set out in the Schedule hereunder.

Schedule

1. The change of name of—

- (a) Portion of Irvine Road to Government Road as shown coloured green on the print at page 13 of Land Administration File 2236/27.
- 2. The naming of-
 - (a) Government Road being the road shown coloured blue on the print at page 13 of the said file.

Public Plan: Dowerin Townsite.

N. J. SMYTH, Executive Director.

NAMING OF STREET Shire of Dalwallinu

File No. 3578/981.

It is hereby notified for general information that His Excellency the Lieutenant-Governor and Administrator has been pleased to approve under section 10 of the "Land Act 1933" of the name Simonsen Road being applied to the road coloured green on the print at page 37 of Land Administration File 3578/981.

Public Plan: 1:50 000 Dunedin.

[23 March 1990

NAMING OF STREET

Shire of Capel

File No. 564/983.

It is hereby notified for general information that His Excellency the Lieutenant-Governor and Administrator has been pleased to approve under section 10 of the "Land Act 1933" of the name of Hair Place being applied to the road coloured green on the print at page 54 of Land Administration File 564/983.

Public Plan: 1:25 000 Bunbury S.E.

N. J. SMYTH, Executive Director.

NAMING OF STREET Shire of Woodanilling

File No. 1495/985.

It is hereby notified for general information that His Excellency the Lieutenant-Governor and Administrator has been pleased to approve under section 10 of the Land Act 1933, of the name Sunter Road being applied to the road coloured green on the print at page 20 of Land Administration File 1495/985.

Public Plan: 1:25 000 Dumbleyung S.E.

N. J. SMYTH, Executive Director.

NAMING OF STREET Shire of Murray

File No. 2822/970.

It is hereby notified for general information that His Excellency the Lieutenant-Governor and Administrator has been pleased to approve under section 10 of the "Land Act 1933" the name Water Road being applied to the road shown coloured blue on the print at Page 76A of Land Administration File 2822/970.

Public Plan: Dwellingup Townsite.

N. J. SMYTH, Executive Director.

RESERVE

His Excellency the Lieutenant-Governor and Administrator in Executive Council has been pleased to set apart as a Public Reserve the land described below for the purpose therein set forth.

File No. 1992/989. Wubin-No. 41296 (1 012 square metres) "Use and Requirements of the Government Employees Housing Authority" Lot No. 58, Original Plan Wubin T/S (N 2609), Public Plan Wubin Townsite 1:2 000 BH 39/18.30 (Woodhouse Street).

N. J. SMYTH, Executive Director.

RESERVE

His Excellency the Lieutenant-Governor and Administrator in Executive Council has been pleased to set apart as a Public Reserve the land described below for the purpose therein set forth.

File No. 4448/989. Albany—No. 41270 (2 675 square metres) "Public Recreation" Lot No. 1387 (formerly portion of Plantagenet Location 401 and being Lot 19 on Diagram 58752), Public Plan Albany and Environs 1:2 000 BK 26/12.14 (of Milbrook Road).

N. J. SMYTH, Executive Director.

RESERVE

His Excellency the Lieutenant-Governor and Administrator in Executive Council has been pleased to set apart as a Public Reserve the land described below for the purpose therein set forth.

File No. 513/990. Swan—No. 41307 (7 785 square metres) "Recreation" Loc. No. 7881, Diagram 70623, Public Plan Perth 1:2 000 16.25 (Swan Bank Road).

N. J. SMYTH, Executive Director.

RESERVE

His Excellency the Lieutenant-Governor and Administrator in Executive Council has been pleased to set apart as a Public Reserve the land described below for the purpose therein set forth. File No. 3084/987. Canning—No. 41329 (153 square metres) "Public Utility" Loc. No. 3652, Diagram

89145, Public Plan Perth 1:2 000 22.07 (Cammillo Road).

RESERVE

His Excellency the Lieutenant-Governor and Administrator in Executive Council has been pleased to set apart as a Public Reserve the land described below for the purpose therein set forth. File No. 474/990 Korijekup Estate—No. 41302 (2 133 square metres) "Historical Site" Lot No. 282

File No. 474/990. Korijekup Estate—No. 41302 (2 133 square metres) "Historical Site" Lot No. 282, Diagram 89366, Public Plan Harvey 1:2 000 17.20 (South Western Highway).

N. J. SMYTH, Executive Director.

RESERVE

His Excellency the Lieutenant-Governor and Administrator in Executive Council has been pleased to set apart as a Public Reserve the land described below for the purpose therein set forth.
File No. 1300/986. Mount Helena—No. 41315 (1 629 square metres) "Recreation and Public Service Utilities" Lot No. 375, Reserve Diagram 830, Public Plan Perth 2 000 34.32 (Lance Street).

N. J. SMYTH, Executive Director.

RESERVE

His Excellency the Lieutenant-Governor and Administrator in Executive Council has been pleased to set apart as a Public Reserve the land described below for the purpose therein set forth.

File No. 4356/989. Albany—No. 41317 (5 321 square metres) "Recreation" Lot No. 1389 (formerly Lots 12, 13 and 14 on Plan 661), Public Plan Albany and Environs 1:2 000 BK 26/10.08 (Bondi Street).

N. J. SMYTH, Executive Director.

RESERVE

His Excellency the Lieutenant-Governor and Administrator in Executive Council has been pleased to set apart as a Public Reserve the land described below for the purpose therein set forth.

File No. 2554/966. Ejanding—No. 41295 (1.843 6 hectares) "Parkland" Lot No. 40, Reserve Diagram 844, Public Plan Ejanding Townsite (George Street).

N. J. SMYTH, Executive Director.

RESERVE

His Excellency the Lieutenant-Governor and Administrator in Executive Council has been pleased to set apart as a Public Reserve the land described below for the purpose therein set forth. File No. 2625/985. Murchison—No. 41290 (3.540 0 hectares) "Natural Gas Pipeline Purposes" Loc.

No. 186, Diagram 85710, Public Plan Yaringa 1:250 000 (on Talisker Station).

N. J. SMYTH, Executive Director.

RESERVE

His Excellency the Lieutenant-Governor and Administrator in Executive Council has been pleased to set apart as a Public Reserve the land described below for the purpose therein set forth.

File No. 2620/985. Murchison—No. 41289 (12.776 0 hectares) "Natural Gas Pipeline Purposes" Loc. No. 187, Diagram 85711, Public Plan Yaringa 1:250 000 (on Talisker Station).

N. J. SMYTH, Executive Director.

RESERVE

His Excellency the Lieutenant-Governor and Administrator in Executive Council has been pleased to set apart as a Public Reserve the land described below for the purpose therein set forth.

File No. 1604/974. Bruce Rock—No. 41324 (1 822 square metres) "Park" Lot No. 425 and 456 (formerly Lots 54 and 55 on Plan 9824), Public Plan Bruce Rock Townsite (Bean Road).

N. J. SMYTH, Executive Director.

RESERVE

His Excellency the Lieutenant-Governor and Administrator in Executive Council has been pleased to set apart as a Public Reserve the land described below for the purpose therein set forth.

File No. 2069/986. South Boulder Suburban—No. 41254 (159.148 7 hectares) "Recreation, Golf Course" Lot No. 1961, Original Plan 17501, Public Plan Kalgoorlie-Boulder 1:2 000, 30.32 and 30.33 (Chaffers Street).

RESERVE

His Excellency the Lieutenant-Governor and Administrator in Executive Council has been pleased to set apart as a Public Reserve the land described below for the purpose therein set forth.

File No. 3537/988. Plantagenet—No. 41252 (about 116.955 0 hectares) "Recreation" Loc. Nos. 7654 and 7655, Reserve Diagram 737, Public Plan Mount Marypeaks S.E. 1:25 000 (near Bald Island Road).

N. J. SMYTH, Executive Director.

AMENDMENT OF BOUNDARIES BALINGUP TOWNSITE

File No. 1084/896.

His Excellency the Lieutenant-Governor and Administrator in Executive Council has been pleased to approve, under section 10 of the Land Act 1933 of the amendment of the boundaries of Balingup Townsite to include the area described in the Schedule hereunder.

Schedule

All that portion of land bounded by lines starting from the southwestern corner of Balingup Lot 198 a point on a present western boundary of Balingup Townsite and extending southwesterly and generally northwesterly along boundaries of Lot 258, as shown on Land Administration diagram number 89325, to its northwestern corner; thence southeasterly along the southwestern boundary of that Lot and onwards to the left bank of the Balingup Townsite and thence generally easterly and northerly along boundaries of that Townsite to the starting point.

Land Administration Public Plan: Balingup Townsite 1:2 000 22.22

N. J. SMYTH, Executive Director.

AMENDMENT OF BOUNDARIES

Boulder Townsite

File No. 2406/970.

His Excellency the Lieutenant-Governor and Administrator in Executive Council has been pleased to approve, under section 10 of the Land Act 1933 of the amendment of the boundaries of Boulder Townsite to exclude the area described in the Schedule hereunder.

Schedule

South Boulder Suburban Lot 1960 as surveyed and shown bordered red on Land Administration Plan 17501.

N. J. SMYTH, Executive Director.

AMENDMENT OF RESERVE No. 29532

File No. 1694/967.

His Excellency the Lieutenant-Governor and Administrator in Executive Council has been pleased to approve, under section 37 of the Land Act 1933 of the amendment of Reserve No. 29532 (Canning Location 2174) "Public Recreation" to include Location 3698 (formerly portion of Canning Location 31 and being Lot 318 on Plan 14643) and of its area being increased to 6 575 square metres accordingly.

(Plan Perth 1:2 000 23.05 (Ellis Road).) Dated 23 March 1990.

N. J. SMYTH, Executive Director.

AMENDMENT OF RESERVE No. 28185

File No. 1434/963.

His Excellency the Lieutenant-Governor and Administrator in Executive Council has been pleased to approve, under section 37 of the Land Act 1933 of the amendment of Reserve No. 28185 (Swan Locations 7880, 7881, 9148 and 10831) "Police Purposes" to exclude Swan Location 7881 and of its area being reduced to 20.366 3 hectares accordingly.

(Plan Perth 1:2 000 16.25 (Swan Bank Road).)

Dated 23 March 1990.

AMENDMENT OF RESERVE No. 27530

File No. 1438/64.

His Excellency the Lieutenant-Governor and Administrator in Executive Council has been pleased to approve, under section 37 of the Land Act 1933 of the amendment of Reserve No. 27530 (Geraldton Lot 2332) "Caravan Park" to include Lot 2894, as surveyed and shown bordered red on Land Administration Diagram 89426, and of its area being increased to 4.009 4 hectares accordingly.

(Plan Geraldton 1:2 000 14.13 and 14.14 (Willcock Drive).) Dated 23 March 1990.

N. J. SMYTH, Executive Director.

AMENDMENT OF RESERVE No. 24002

File No. 49/941.

His Excellency the Lieutenant-Governor and Administrator in Executive Council has been pleased to approve, under section 37 of the Land Act 1933 of the amendment of Reserve No. 24002 (Korijekup Estate Lots 251, 227, 262, 263, 275 and 276) "Harvey Agricultural High School" to exclude that portion now comprising Korijukup Estate Lot 282 as surveyed and shown bordered red on Land Administration Diagram 89366 and of its area being reduced to 179.535 2 hectares accordingly.

(Plan Harvey 1:2 000 17.20 (South Western Highway).) Dated 23 March 1990.

N. J. SMYTH, Executive Director.

AMENDMENT OF RESERVE No. 15532

File No. 8849/97.

His Excellency the Lieutenant-Governor and Administrator in Executive Council has been pleased to approve, under section 37 of the Land Act 1933 of the amendment of Reserve No. 15532 (at Balingup) "Addition to Show Ground" to comprise Balingup Lots 198 and 258 as delineated on Lands and Surveys original Plan Balingup 122/3 and Land Administration Diagram 89325 respectibvely in lieu of Balingup 122/3 and Land Administration Diagram 89325 respectively in lieu of Balingup Lot 232 and of its area being increased to 3.235 6 hectares accordingly.

(Plan Balingup 1:2 000 22.22 (Lukis Street).)

Dated 23 March 1990.

N. J. SMYTH, Executive Director.

AMENDMENT OF RESERVE No. 25328

File No. 415/959.

His Excellency the Lieutenant-Governor and Administrator in Executive Council has been pleased to approve, under section 37 of the Land Act 1933 of the amendment of Reserve No. 25328 (Victoria Location 10522) "Rubbish Depot" to comprise an area of 10.969 7 hectares, as delineated on Land Administration Reserve Diagram 835, to agree with recalculation.

(Plan Northampton Regional (Port Gregory Road).) Dated 23 March 1990.

N. J. SMYTH, Executive Director.

AMENDMENT OF RESERVE No. 33214

File No. 3422/971.

His Excellency the Lieutenant-Governor and Administrator in Executive Council has been pleased to approve, under section 37 of the Land Act 1933 of the amendment of Reserve No. 33214 (Boulder Lots 3392, 3397, 3604 and South Boulder Suburban Lot 1909) "Sewage Treatment Plant Site" to include South Boulder Suburban Lot 1960 as surveyed and shown bordered red on Land Administration Plan 17501 (formerly portion of Boulder Lot 3397) and of its area being increased to 28.078 2 hectares accordingly.

(Plan Kalgoorlie Boulder 1:2 000, 30.32 and 30.33 (Lane Street).) Dated 23 March 1990.

AMENDMENT OF RESERVE No. 32727

File No. 2093/967.

His Excellency the Lieutenant-Governor and Administrator in Executive Council has been pleased to approve, under section 37 of the Land Act 1933 of the amendment of Reserve No. 32727 (Greenmount Suburban Lots 100 to 105 inclusive and Lots 337 and 562) "Parks and Recreation" to include Greenmount Suburban Lot 568 as surveyed and shown bordered red on Lands and Surveys Diagram 86108 and of its area being increased to 70.592 4 hectares accordingly. (Plan Perth 1:2 000 29.30 (Strettle Road).)

Dated 23 March 1990.

N. J. SMYTH, Executive Director.

AMENDMENT OF RESERVE No. 14327

File No. 6750/12.

His Excellency the Lieutenant-Governor and Administrator in Executive Council has been pleased to approve, under section 37 of the Land Act 1933 of the amendment of Reserve No. 14327 (Gascoyne Junction Lots 1 to 6 inclusive, 10 and 11) "Municipal Buildings" to include Lot 12 as surveyed on diagram P333 and of its area being increased to 1.206 6 hectares accordingly.

(Plan Gascoyne Junction (Smith Street).)

Dated 23 March 1990.

N. J. SMYTH, Executive Director.

AMENDMENT OF RESERVE No. 20264

File No. 4054/929.

His Excellency the Lieutenant-Governor and Administrator in Executive Council has been pleased to approve, under section 37 of the Land Act 1933 of the amendment of Reserve No. 20264 (Williams District) "Recreation" to comprise Location 15762 as shown bordered red on Original Plan 17343 (as amended) and of its area being recalculated at 18.210 9 hectares accordingly.

(Plan Burngup 1:50 000 (Lake Grace Newdegate Road).) Dated 23 March 1990.

N. J. SMYTH, Executive Director.

AMENDMENT OF RESERVE No. 27502

File No. 2260/908.

His Excellency the Lieutenant-Governor and Administrator in Executive Council has been pleased to approve, under section 37 of the Land Act 1933 of the amendment of Reserve No. 27502 (Plantagenet District) "Recreation and Camping" to comprise Plantagenet Locations 6957 and 7652 as delineated and shown bordered red on Land Administration Reserve Diagram 738 and Land Administration Reserve Plan 294 respectively and of its area being increased to about 3 178.625 0 hectares accordingly.

(Plan Mount Manypeaks N.E., N.W., S.E., and S.W. 1:25 000 (Cheyne Road).)

Dated 23 March 1990.

N. J. SMYTH, Executive Director.

AMENDMENT OF RESERVE No. 25865

File No. 3695/58.

His Excellency the Lieutenant-Governor and Administrator in Executive Council has been pleased to approve, under section 37 of the Land Act 1933 of the amendment of Reserve No. 25865 (Plantagenet District) "Recreation and Public Enjoyment" to comprise Locations 4348, 4711 and 7525, as delineated on Land Administration Reserve Diagram 472, in lieu of Locations 4348, 4711, 6687 and 6792 and of its area being increased to about 803.750 0 hectares accordingly.

(Plan Two Peoples Bay S.E. 1:25 000 (Normans Beach Road).)

Dated 23 March 1990.

AMENDMENT OF RESERVE No. 27407

File No. 1521/64.

His Excellency the Lieutenant-Governor and Administrator in Executive Council has been pleased to approve, under section 37 of the Land Act 1933 of the amendment of Reserve No. 27407 (Swan Locations 7399, 7412, 7414 and 9095) "Drainage" to exclude that portion now comprised in Location 11279, as surveyed and shown bordered red on Land Administration Diagram 89400, and of its area being reduced to 4 540 square metres accordingly.

(Plan Perth 1:2 000 14.28 and 14.29 (Central Avenue).)

Dated 23 March 1990.

N. J. SMYTH, Executive Director.

AMENDMENT OF RESERVE No. 3720

File No. 759/67.

His Excellency the Lieutenant-Governor and Administrator in Executive Council has been pleased to approve, under section 37 of the Land Act 1933 of the amendment of Reserve No. 3720 (Swan Locations 3712 and 8233) "Mount Lawley College" to include Location 11279, as surveyed and shown bordered red on Land Administration Diagram 89400, and of its area being increased to 11.353 0 hectares accordingly.

(Plan Perth 1:2 000 BG 34/13.28 and 14.29 (Central Avenue).) Dated 23 March 1990.

N. J. SMYTH, Executive Director.

CHANGE OF PURPOSE OF RESERVE No. 26850

File No. 2043/988.

His Excellency the Lieutenant-Governor and Administrator in Executive Council has been pleased to approve, under section 37 of the Land Act 1933, of the purpose of Reserve No. 26850 (Kununurra Lot 202) being changed from "Police Purposes" to "Police".

(Plan Kununurra 1:2 000 23.16 (Banksia Street).)

Dated 23 March 1990.

N. J. SMYTH, Executive Director.

CHANGE OF PURPOSE OF RESERVE No. 26081

File No. 1927/982.

His Excellency the Lieutenant-Governor and Administrator in Executive Council has been pleased to approve, under section 37 of the Land Act 1933, of the purpose of Reserve No. 26081 (Pinjarra Lot 219) being changed from "Public Buildings" to "Police".

(Plan Kununurra 1:2 000 14.30 (George Street).)

Dated 23 March 1990.

N. J. SMYTH, Executive Director.

CHANGE OF PURPOSE OF RESERVE No. 35901

File No. 788/979.

His Excellency the Lieutenant-Governor and Administrator in Executive Council has been pleased to approve, under section 37 of the Land Act 1933, of the purpose of Reserve No. 35901 (York Lot 590) being changed from "Police Station Site" to "Police".

(Plan York 1:2 000 27.33 (Avon Terrace).)

Dated 23 March 1990.

N. J. SMYTH, Executive Director.

CHANGE OF PURPOSE OF RESERVE No. 25236

File No. 4115/959.

His Excellency the Lieutenant-Governor and Administrator in Executive Council has been pleased to approve, under section 37 of the Land Act 1933, of the purpose of Reserve No. 25236 (Calingiri Lots 63 and 64) being changed from "Police Station and Quarters" to "Police".

(Plan Calingiri Townsite (Joffre Street).)

Dated 23 March 1990.

CHANGE OF PURPOSE OF RESERVE No. 40090

File No. 2243/985.

1498

His Excellency the Lieutenant-Governor and Administrator in Executive Council has been pleased to approve, under section 37 of the Land Act 1933, of the purpose of Reserve No. 40090 (Peel Estate Lot 1353) being changed from "School Site" to "Use and Requirements of the Minister for Works". (Plan Peel 1:10 000 4.8 (Anketell Road).)

Dated 23 March 1990.

N. J. SMYTH, Executive Director.

CHANGE OF PURPOSE OF RESERVE No. 38509

File No. 2776/983.

His Excellency the Lieutenant-Governor and Administrator in Executive Council has been pleased to approve, under section 37 of the Land Act 1933, of the purpose of Reserve No. 38509 (Canning Location 3359) being changed from "Police Purposes" to "Police".

(Plan Perth 1:2 000 19.20 (Murray/Welshpool Roads).)

Dated 23 March 1990.

N. J. SMYTH, Executive Director.

CHANGE OF PURPOSE OF RESERVE No. 28328

File No. 4083/965.

His Excellency the Lieutenant-Governor and Administrator in Executive Council has been pleased to approve, under section 37 of the Land Act 1933, of the purpose of Reserve No. 28328 (Kununurra Lot 762) being changed from "Housing (Police Department" to "Police".

(Plan Kununurra 1:2 000 23.16 (River Fig Avenue).)

Dated 23 March 1990.

N. J. SMYTH, Executive Director.

CHANGE OF PURPOSE OF RESERVE No. 24354

File No. 4179/955.

His Excellency the Lieutenant-Governor and Administrator in Executive Council has been pleased to approve, under section 37 of the Land Act 1933, of the purpose of Reserve No. 24354 (Mingenew Lot 62) being changed from "Court House Site" to "Police".

(Plan Mingenew Townsite (Moore Street).) Dated 23 March 1990.

N. J. SMYTH, Executive Director.

CHANGE OF PURPOSE OF RESERVE No. 24342

File No. 9194/05.

His Excellency the Lieutenant-Governor and Administrator in Executive Council has been pleased to approve, under section 37 of the Land Act 1933, of the purpose of Reserve No. 24342 (Mount Magnet Lot 366) being changed from "Ambulance Station" to "Government Requirements".

(Plan Mount Magnet Townsite (Warren Street).) Dated 23 March 1990.

N. J. SMYTH, Executive Director.

CHANGE OF PURPOSE OF RESERVE No. 24226

File No. 4827/949.

His Excellency the Lieutenant-Governor and Administrator in Executive Council has been pleased to approve, under section 37 of the Land Act 1933, of the purpose of Reserve No. 24226 (Rockingham Lots 638 and 1480) being changed from "Police Station" to "Police".

(Plan Peel 1:2 000 06.28 06.29 (Flinders Land).) Dated 23 March 1990.

CHANGE OF PURPOSE OF RESERVE No. 5730

File No. 8133/903V3.

His Excellency the Lieutenant-Governor and Administrator in Executive Council has been pleased to approve, under section 37 of the Land Act 1933, of the purpose of Reserve No. 5730 (Wagin Lots 105, 106, 107 and 108) being changed from "Police Purposes" to "Police".

(Plan Wagin 1:2 000 20.34 20.35 (Upland/Union Streets).)

Dated 23 March 1990.

N. J. SMYTH, Executive Director.

CHANGE OF PURPOSE OF RESERVE No. 32294

File No. 2077/968.

His Excellency the Lieutenant-Governor and Administrator in Executive Council has been pleased to approve, under section 37 of the Land Act 1933, of the purpose of Reserve No. 32294 (Denham Lot 303) being changed from "Police Station Site" to "Police". (Plan Denham 1:2 000 39.10 (Durlacher Street).)

Dated 23 March 1990.

N. J. SMYTH, Executive Director.

CHANGE OF PURPOSE OF RESERVE No. 24383

File No. 4353/955.

His Excellency the Lieutenant-Governor and Administrator in Executive Council has been pleased to approve, under section 37 of the Land Act 1933, of the purpose of Reserve No. 24383 (Mukinbudin Lots 51 and 52) being changed from "Police Purposes" to "Police".

(Plan Mukinbudin Townsite (Maddock Street).) Dated 23 March 1990.

N. J. SMYTH, Executive Director.

CHANGE OF PURPOSE OF RESERVE No. 30251

File No. 4932/929.

His Excellency the Lieutenant-Governor and Administrator in Executive Council has been pleased to approve, under section 37 of the Land Act 1933, of the purpose of Reserve No. 30251 (Koorda Lot 252) being changed from "Police Purposes" to "Police".

(Plan Koorda Townsite (Haig Street).) Dated 23 March 1990.

N. J. SMYTH, Executive Director.

CHANGE OF PURPOSE OF RESERVE No. 27954

File No. 4315/965.

His Excellency the Lieutenant-Governor and Administrator in Executive Council has been pleased to approve, under section 37 of the Land Act 1933, of the purpose of Reserve No. 27954 (Jurien Lots 125 and 126) being changed from "Police Station and Quarters" to "Police".

(Plan Jurien 1:2 000 03.06 (Batt/Hamersley Streets).)

Dated 23 March 1990.

N. J. SMYTH, Executive Director.

CHANGE OF PURPOSE OF RESERVE No. 15532

File No. 8849/97.

His Excellency the Lieutenant-Governor and Administrator in Executive Council has been pleased to approve, under section 37 of the Land Act 1933, of the purpose of Reserve No. 15532 (Balingup Lots 198 and 258) being changed from "Addition to Show Ground" to "Show Ground".

(Plan Balingup 1:2 000 22.22 (Lukis Street).)

Dated 23 March 1990.

N. J. SMYTH, Executive Director.

CHANGE OF PURPOSE OF RESERVE No. 32413

File No. 3309/73.

His Excellency the Lieutenant-Governor and Administrator in Executive Council has been pleased to approve, under section 37 of the Land Act 1933, of the purpose of Reserve No. 32413 (Wongan Hills Lots 214, 215 and 216) being changed from "Gravel" to "Park". (Plan Wongan Hills Townsite 1:2 000 25.22 (Manmanning Road).) Dated 23 March 1990.

N. J. SMYTH, Executive Director.

CHANGE OF PURPOSE OF RESERVE No. 18832

File No. 5989/924.

His Excellency the Lieutenant-Governor and Administrator in Executive Council has been pleased to approve, under section 37 of the Land Act 1933, of the purpose of Reserve No. 18832 (Perenjori Lot 90) being changed from "Police Purposes" to "Police".

(Plan Perenjori 1:2 000 37.23 (Russell Street/North Road).)

Dated 23 March 1990.

N. J. SMYTH, Executive Director.

CHANGE OF PURPOSE OF RESERVE No. 28893

File No. 2559/960.

His Excellency the Lieutenant-Governor and Administrator in Executive Council has been pleased to approve, under section 37 of the Land Act 1933, of the purpose of Reserve No. 28893 (Tambellup Lots 345 and 353) being changed from "Police Purposes" to "Police". (Plan Tambellup 1:2 000 37.33 and 38.33 (Owen Street).)

Dated 23 March 1990.

N. J. SMYTH, Executive Director.

CHANGE OF PURPOSE OF RESERVE No. 10649

File No. 12221/906.

His Excellency the Lieutenant-Governor and Administrator in Executive Council has been pleased to approve, under section 37 of the Land Act 1933, of the purpose of Reserve No. 10649 (Dowerin Lots 21, 22, 23 and 272) being changed from "Police Station and Court House Site" to "Police". (Plan Dowerin Townsite (Stacy Street).)

Dated 23 March 1990.

N. J. SMYTH, Executive Director.

CHANGE OF PURPOSE OF RESERVE No. 9334

File No. 64/04.

His Excellency the Lieutenant-Governor and Administrator in Executive Council has been pleased to approve, under section 37 of the Land Act 1933, of the purpose of Reserve No. 9334 (Armadale Lot 9) being changed from "Police Station Site" to "Use and Requirements of the Minister for Works".

(Plan Perth 1:2 000 BG. 34 22.03 (Jull Street).) Dated 23 March 1990.

N. J. SMYTH, Executive Director.

CHANGE OF PURPOSE OF RESERVE No. 19423

File No. 5297/926.

His Excellency the Lieutenant-Governor and Administrator in Executive Council has been pleased to approve, under section 37 of the Land Act 1933, of the purpose of Reserve No. 19423 (Newdegate Lot 50) being changed from "Police Purposes" to "Police".

(Plan Newdegate Townsite (Willcock/Francis Streets).)

Dated 23 March 1990.

N. J. SMYTH, Executive Director.

CHANGE OF PURPOSE OF RESERVE No. 26148

File No. 2326/961.

His Excellency the Lieutenant-Governor and Administrator in Executive Council has been pleased to approve, under section 37 of the Land Act 1933, of the purpose of Reserve No. 26148 (Yalgoo Lots 38, 39, 41, 181 and 187) being changed from "Police Purposes" to "Police".

(Plan Yalgoo Townsite (Selwyn/Gibbons Streets).)

Dated 23 March 1990.

N. J. SMYTH, Executive Director.

CHANGE OF PURPOSE OF RESERVE No. 25865

File No. 3695/58.

His Excellency the Lieutenant-Governor and Administrator in Executive Council has been pleased to approve, under section 37 of the Land Act 1933, of the purpose of Reserve No. 25865 (Plantagenet Locations 4348, 4711 and 7525) being changed from "Recreation and Public Enjoyment" to "National Park".

(Plan Two Peoples Bay S.E. 1:25 000 (Normans Beach Road).) Dated 23 March 1990.

N. J. SMYTH, Executive Director.

CHANGE OF PURPOSE OF RESERVE No. 27502

File No. 2260/908.

His Excellency the Lieutenant-Governor and Administrator in Executive Council has been pleased to approve, under section 37 of the Land Act 1933, of the purpose of Reserve No. 27502 (Plantagenet Locations 6957 and 7652) being changed from "Recreation and Camping" to "National Park". (Plan Mount Manypeaks N.E., N.W., S.E., and S.W. 1:25 000 (Cheyne Road).)

Dated 23 March 1990.

N. J. SMYTH, Executive Director.

CANCELLATION OF RESERVE No. 14047

File No. 11718/908.

His Excellency the Lieutenant-Governor and Administrator in Executive Council has been pleased to approve, under section 37 of the Land Act 1933 of the cancellation of Reserve No. 14047 (Victoria District) "Water".

(Plan Indarra SW 1:25 000 (Giles Soak).)

N. J. SMYTH, Executive Director.

CANCELLATION OF RESERVE No. 22379

File No. 8849/97.

His Excellency the Lieutenant-Governor and Administrator in Executive Council has been pleased to approve, under section 37 of the Land Act 1933 of the cancellation of Reserve No. 22379 (Balingup Lot 198) "Show Grounds".

(Plan Balingup 1:2 000 22.22 (Lukis Street).)

N. J. SMYTH, Executive Director.

CANCELLATION OF RESERVE No. 23288

File No. 3794/951.

His Excellency the Lieutenant-Governor and Administrator in Executive Council has been pleased to approve, under section 37 of the Land Act 1933 of the cancellation of Reserve No. 23288 (Kondinin Lot 94) "Railway Housing".

(Plan Kondinin Townsite) (Jones Street).

N. J. SMYTH, Executive Director.

CANCELLATION OF RESERVE No. 32381

File No. 1692/973.

His Excellency the Lieutenant-Governor and Administrator in Executive Council has been pleased to approve, under section 37 of the Land Act 1933 of the cancellation of Reserve No. 32381 (Greenmount Suburban Lot 568) "Government Requirements".

(Plan Perth 1:2 000 28.30 and 29.30 (Strettle Road).)

N. J. SMYTH, Executive Director.

CANCELLATION OF RESERVE No. 35467

File No. 4080/77.

His Excellency the Lieutenant-Governor and Administrator in Executive Council has been pleased to approve, under section 37 of the Land Act 1933 of the cancellation of Reserve No. 35467 (Boyanup Agricultural Area Lot 413) "Public Recreation".

(Plan Bunbury S.E. 1:25 000 (Crowd Road).)

N. J. SMYTH, Executive Director.

CANCELLATION OF RESERVE No. 25192

File No. 1927/53.

His Excellency the Lieutenant-Governor and Administrator in Executive Council has been pleased to approve, under section 37 of the Land Act 1933 of the cancellation of Reserve No. 25192 (Canning Location 1636) "Trigonometrical Station Site".

(Plan Perth 1:2 000 16.20 (Ramsden Avenue).)

N. J. SMYTH, Executive Director.

CANCELLATION OF RESERVE No. 28336

File No. 3028/66.

His Excellency the Lieutenant-Governor and Administrator in Executive Council has been pleased to approve, under section 37 of the Land Act 1933 of the cancellation of Reserve No. 28336 (Gascoyne Junction Lot 17) "Power Station".

(Plan Gascoyne Junction Townsite) (Scott Street).)

N. J. SMYTH, Executive Director.

LAND ACT 1933

NOTICE OF INTENTION TO GRANT A SPECIAL LEASE UNDER SECTION 116

Corres 2363/974.

It is hereby notified that it is intended to grant a lease of King Location 437 to D.B and C.D Marra for a term of 21 years for the purpose of "Horticulture".

N. J. SMYTH, Executive Director.

LAND ACT 1933

NOTICE OF INTENTION TO GRANT A SPECIAL LEASE UNDER SECTION 116 Corres: 1940/985

It is hereby notified that it is intended to grant a lease of Kent Location 2103 to the Cooperative Bulk Handling Limited for a term of twenty one years for the purpose of "Storage of Cereal Grain".

N. J. SMITH, Executive Director.

File No. 1513/987 Ex. Co. No. 487.

TOWN PLANNING AND DEVELOPMENT ACT 1928 PUBLIC WORKS ACT 1902

LAND ACQUISITION

City of Bayswater Town Planning Scheme No. 22-Swan Lake

Notice is hereby given, and it is hereby declared, that the several pieces or parcels of land described in the Schedule hereto being all in the Swan District have, in pursuance of the written consent under the Town Planning and Development Act 1928, and approval under section 17 (1) of the Public Works Act 1902, of His Excellency the Lieutenant-Governor and Administrator acting by and with the advice of the Executive Council, dated the 13th day of March 1990, been compulsorily taken and set apart for the purposes of the following public work namely—City of Bayswater Town Planning Scheme No. 22—Swan Lake.

And further notice is hereby given that the said pieces or parcels of land so taken and set apart are shown marked off on Plan L.A., W.A. 574 which may be inspected at the Department of Land Administration, Perth. The additional information contained in the Schedule after the land descriptions is to define locality only and in no way derogates from the Transfer of Land Act description. And it is hereby directed that the said lands shall vest in City of Bayswater for an estate in fee simple in possession for the public work herein expressed, freed and discharged from all trusts, mortgages, charges, obligations, estates, interests, rights-of-way, or other easements whatsoever.

		Schedule		
No. on Plan L.A., W.A. No. 574	Owner or Reputed Owner	Occupier or Reputed Occupier	Description	Area (Approx)
1.	Giuseppe Rechichi and Caterina Re- chichi	Giuseppe Rechichi and Caterina Re- chichi	Portion of Swan Location W and being part of Lot 61 the subject of Plan 17351 and being part of the land con- tained in Certificate of Title Volume 249 Folio 24A	6 986 m ²
2.	Giuseppe Naz- zareno Carbone	Giuseppe Naz- zareno Carbone	Portion of Swan Location W and being part of Lot 68 the subject of Plan 17351 and being part of the land con- tained in Certificate of Title Volume 1630 Folio 264	5 803 m ²
3.	Luigi Tonizzo and Domenica Tonizzo	Luigi Tonizzo and Domenica Tonizzo	Portion of Swan Location W and being part of Lot 64 the subject of Plan 17351 and being part of the land con- tained in Certificate of Title Volume 1255 Folio 771	6 153 m ²
4.	Nunziato Vinciullo	Nunziato Vinciullo	Portion of Swan Location W and being part of Lot 1 the subject of Plan 17351 and being part of the land con- tained in Certificate of Title Volume 1102 Folio 666	3 241 m ²
5.	Philip John Vin- ciullo	Philip John Vin- ciullo	Portion of Swan Location W and being part of Lot 6 the subject of Diagram 13670 and being the whole of the land contained in Certificate of Title Volume 1102 Folio 665	811 m ²
6.	Nunziato Vinciullo and Domenica Vin- ciullo	Nunziato Vinciullo and Domenica Vin- ciullo	Portion of Swan Location W and being part of Lot 10 the subject of Plan 17351 and being part of the land con- tained in Certificate of Title Volume 1122 Folio 265	1.866 9 ha
	Philip John Vin- ciullo, Andrea Rosa Vinciullo, Peter Mark Vinciullo and Steven Michael Vinciullo	Philip John Vin- ciullo, Andrea Rosa Vinciullo, Peter Mark Vinciullo and Steven Michael Vinciullo	Portion of Swan Location W and being part of Lot 1 on Plan 1150 and part of Lot 59 on Plan 2085 (now the subject of Plan 17351) and being part of the land contained in Certificate of Title Volume 1190 Folio 384	6 620 m ²
8.	Eric Mervyn Sims	Eric Mervyn Sims	Portion of Swan Location W and being part of Lot 9 the subject of Plan 17351 and being part of the land con- tained in Certificate of Title Volume 1122 Folio 267	1 665 m ²
9.	Ella May Taylor	Ella May Taylor	Portion of Swan Location W and being part of Lot 8 the subject of Plan 17351 and being part of the land con- tained in Certificate of Title Volume 1122 Folio 266	574 m ²
	Domenico Carulli and Guiseppina Carulli	Domenico Carulli and Guiseppina Carulli	Portion of Swan Location W and being part of Lot 4 on Diagram 1059 and being the whole of the land contained in Certificate of Title Volume 1313 Folio 752	4 046 m ²

GOVERNMENT GAZETTE, WA

No. on Plan L.A. W.A. No. 574		Occupier or Reputed Occupier	Description	Area (Approx)
 11.	Jan Reemeyer and Anna Reemeyer	Jan Reemeyer and Anna Reemeyer	Portion of Swan Location W and being part of Lot 2 the subject of Plan 17351 and being part of the land con- tained in Certificate of Title Volume 171 Folio 64	3 187 m ²
12.	Yulka Bushby and Owen Ross Bushby	Yulka Bushby and Owen Ross Bushby	Portion of Swan Location W and being part of Lot 3 on Diagram 1059 and being the whole of the land contained in Certificate of Title Volume 659 Folio 55	4 608 m ²
13.	Harold Heath and Roland Heath	Harold Heath and Roland Heath	Portion of Swan Location W and being part of Lot 3 on Diagram 1059 and being the whole of the land contained in Certificate of Title Volume 1656 Folio 78	1 461 m ²
14.	City of Bayswater	City of Bayswater	Portion of Swan Location W and being Lot 60 the subject of Diagram 17346 and being the whole of the land contained in Certificate of Title 1150 Folio 747	1 488 m ²
15.	Carmelo Musca	Carmelo Musca	Portion of Swan Location W and being part of Lot 5 the subject of Plan 17351 and being part of the land con- tained in Certificate of Title Volume 772 Folio 84	295 m ²
16.	Joyce Lucy Macri	Joyce Lucy Macri	Portion of Swan Location W and being part of Lot 62 the subject of Plan 17351 and being part of the land con- tained in Certificate of Title Volume 1372 Folio 523	8 938 m ²

E. K. HALLAHAN, Minister for Lands. FRANCIS BURT, Lieutenant-Governor and Administrator in Executive Council.

Dated this 13th day of March 1990.

LOCAL GOVERNMENT

DOG ACT 1976

Shire of Mundaring

It is hereby notified for public information that Council has appointed the following people as registration officers pursuant to the provisions of the Dog Act-J. M. Peacock, A. E. Rose, L. R. Castlehow, A. P. Gale, J. H. Barnes.

M. N. WILLIAMS, General Manager.

CITY OF KALGOORLIE-BOULDER

It is hereby notified for public information that Judith Mary O'Loughlin has been authorised by Council to act under the provisions of the following Acts and By-laws effective from 20 March 1990.

- (i) An "Inspector" for the purposes of administering Council's by-laws relating to Parking Facilities.
- (ii) An "Authorised Officer" under the Litter Act 1979.
- (iii) An "Authorised Person" and "Authorised Officer" as described in Part XXVIII, Division 2 of the Local Government Act.

The appointment of Diane Kay Radburn is hereby cancelled.

L. P. STRUGNELL, Town Clerk.

LOCAL GOVERNMENT ACT 1960 SCHEDULE OF FEES AND CHARGES

Aquatic Centres/Recreation Stadium/Squash Courts

It is hereby notified for public information that the Council of the City of Bunbury at its meeting held 19 February 1990 resolved to set the following fees and charges.

INDOOR HEATED POOL

INDOOR HEATED POOL	\$
Adults/Children	⁰ 1.60
Spectators	.80
Scholars	.80
Asthma	1.40
Spa/Sauna Golden Oldies	$3.50 \\ 1.80$
Golden Oldies/Spa	2.20
Aquarobics	3.00
Aquarobics/Spa	4.00
Aerobics/Spa	3.50
Solarium	$4.50 \\ 6.00$
	0.00
Concession—	14.40
10 concession tickets	$\begin{array}{c}14.40\\27.20\end{array}$
50 concession tickets	64.00
100 concession tickets	112.00
OUTDOOR AQUATIC CENTRE	
Adults	1.40
Children	1.40
Spectators	.70
Concession—	
10 concession tickets	12.60
20 concession tickets	$\begin{array}{c} 23.80\\ 56.00\end{array}$
100 concession tickets	98.00
RECREATION STADIUM	
Seniors (15 years and over)	2.40/hr
Juniors	1.80/hr
Spectators	1.20/hr
Scholars—Hourly Court Hire—	
\$14.00 Day 6-5 pm	
\$20.00 Night 5-10 pm	
MINIMUM COURT HIRE	
Mon-Fri 6.30 am-5.00 pm (Training)	14.00/hr
Mon-Fri 5.00 pm-10.00 pm Sat-Sun 10.00 am-5.00 pm (Scholars)	20.00/hr 1.10/hr
	1.10/11
*Special court hire penalties will apply for courts used out of hours. *Tournaments and Carnivals are to be negotiated with Centre Manager.	
Aerobics	3.00/hr
Aerobic facility	15.00/hr
	5.00/3 hrs
thereafter	10.00/hr
Meeting Room	10.00/hr
thereafter	0.00/3 hrs 5.00/hr
SQUASH COURTS—PUBLIC	0.00/11
	# F 0 /
Mon-Fri 6.30 am-5.00 pm	7.50/hr 00 1/2 hr
5 pm-10.00 pm	9.00/hr
	$00 \ 1/2 \ hr$
Sat-Sun 10.00 am-5.00 pm	7.50/hr
	00 1/2 hr
Bunbury Squash Club—Members Only—	
Mon-Sun 9.00 am-5.00 pm	6.00/hr
Mon-Fri 5.00 pm-10.00 pm	7.50/hr
Bunbury Squash Club—Spectators	1.20
Pennants-	
Mon-Tue (Flat court hire charge)	7.00/hr
	1.50 each
or	6.00/hr

\$

14 days	2
30 days	4
60 days	6
90 days	8
6 months	14
12 months	26
1 Visit	
Appraisal only	1

CITY OF BUNBURY

Acting Town Clerk

It is hereby notified for public information that Mr Gary Wayne Fitzgerald has been appointed Acting Town Clerk for the period of 23 April 1990 to 26 May 1990, both dates inclusive during the absence of the Town Clerk on Annual Leave.

V. S. SPALDING, City Manager/Town Clerk.

TOWN OF PORT HEDLAND

It is advised for public information that Mr Gordon Waters will be Acting Principal Building Surveyor during the absence of the Principal Building Surveyor on annual leave from 26 March 1990 to 7 May 1990.

T. P. O'CONNOR, Town Clerk.

DOG ACT 1976

Shire of Tammin

It is hereby notified for public information that the following persons have been appointed under the provisions of the Dog Act 1976, for the municipality of the Shire of Tammin:

Registration Officers-

Mrs C. Thomson Mr I. Fitzgerald Authorised Officer-

Mr T. Applegate Mr F. Chatfield Mr J. Carty

Mr N. Tuppen

Mr B. Estreich Mr H. Dalgetty

Mr I. Fitzgerald

All previous appointments are hereby cancelled.

I. B. FITZGERALD, Shire Clerk.

JUSTICES ACT 1902

City of Gosnells

It is hereby notified for public information that the undermentioned officers have been authorised to make complaints in accordance with the provisions of Part IV of the Justices Act 1902-

Phillip George Dunkley Graham Kenneth Holmes Andre Marcel Gillot

Authorisation of the undermentioned officers is revoked-

Stephen John Arrowsmith Raymond Frederick Patrick Sousa

G. WHITELEY, Town Clerk.

LOCAL GOVERNMENT ACT 1960

Shire of Harvey

NOTICE OF INTENTION TO BORROW

Proposed Loan No. 224

Pursuant to section 610 of the Local Government Act 1960, the Harvey Shire Council hereby gives notice that it proposes to borrow money by the sale of a debenture, on the following terms for the following purpose—

Loan No. 224 of \$75 000 for a period of ten (10) years at the current ruling rate of interest, repayable to the Westpac Banking Corporation, by twenty (20) half-yearly instalments of principal and interest.

Purpose: Bitumen roads—seals and/or reseals.

Plans and a statement required by section 609 are open for inspection at the Council Offices during normal office hours for 35 days from publication of this notice.

JOHN L. SABOURNE, Shire President. KEITH J. LEECE, Shire Clerk.

LOCAL GOVERNMENT ACT 1960

Town of Port Hedland

NOTICE OF INTENTION TO BORROW

Proposed Loan No. 98 of \$500 000

Pursuant to section 610 of the Local Government Act 1960, the Town of Port Hedland hereby gives notice that it proposes to borrow money by the issue of a debenture of a period of 10 years, repayable at the office of the lender, at the current ruling rate of interest, interest rate to be re-negotiated after four years, repayable by equal half-yearly instalments.

Purpose of Loan: Extensions to terminal buildings at Port Hedland Airport.

Plans, specifications, estimates of costs and statements, as required by section 609 of the Act are available for inspection by electors and ratepayers at the office of the Council during normal office hours for 35 days after publication of this notice.

Note: The repayment of this loan will be made by the Port Hedland International Airport and therefore will not be a charge against Municipal Rates.

Dated 22nd March 1990.

K. M. MERRIN, Mayor. T. P. O'CONNOR, Town Clerk.

LOCAL GOVERNMENT ACT 1960

City of Kalgoorlie-Boulder

Notice of Intention to Borrow

Proposed Loan (No. 201) of \$250 000

Pursuant to section 610 of the Local Government Act 1960 the City of Kalgoorlie-Boulder hereby gives notice of its intention to borrow money by the sale of debentures on the following terms for the following purpose: \$250 000 for a period of fifteen years with interest at ruling rates repayable at the office of the Council by thirty equal half-yearly instalments of Principal and Interest. Purpose: Kalgoorlie-Boulder Racing Club development.

Plans, specifications and estimates of the costs are available for inspection at the office of the Council, Kalgoorlie, during normal office hours for a period of 35 days after the publication of this notice.

The loan is fully repayable by the Kalgoorlie-Boulder Racing Club and therefore will not be a charge against rate-payers.

Dated 20 March 1990.

M. R. FINLAYSON, Mayor. L. P. STRUGNELL, Town Clerk.

LOCAL GOVERNMENT ACT 1960

NOTICE OF INTENTION TO BORROW

Shire of Dandaragan

Proposed Loan (No. 94) of \$20 000

Pursuant to section 610 of the Local Government Act, the Dandaragan Shire Council hereby gives notice that it proposes to borrow money for the following purpose: \$20 000 for a period of three (3) years, repayable at the Office of the Council, Dandaragan, by six (6) equal half yearly instalments of principal and interest. Purpose of Loan—Purchase of medical equipment associated with a Medical Centre.

A74491---6

There will be no charge against Ratepayers as the loan will be self supporting, with the Medical Practitioner liable for loan repayments.

Plans, specifications etc as required by section 609 of the Act, are open for inspection at the Office of the Council, for 35 days after publication of this notice.

GARY SNOOK, President. BARRY GOLDING, Shire Clerk.

MAIN ROADS

MRD 42-248-C

MAIN ROADS ACT 1930; PUBLIC WORKS ACT 1902 NOTICE OF INTENTION TO TAKE OR RESUME LAND

The Minister for Works hereby gives notice, in accordance with the provisions of section 17 (2) of the Public Works Act 1902, (as amended) that it is intended to take or resume under section 17 (1) of that Act the pieces or parcels of land described in the Schedule hereto and being all in the Dalwallinu District, for the purpose of the following public works namely, widening of Great Northern Highway (233.08-253.00 SLK section) and that the said pieces or parcels of land are marked off on Plan MRD WA 8710-152 to 8710-158 which may be inspected at the office of the Commissioner of Main Roads, Waterloo Crescent, East Perth.

Schedule

No.	Owner or Reputed Owner	Occupier or Reputed Occupier	Description	Area (Approx)
1.	Leonard Irving McNeill	Commissioner of Main Roads Purchaser vide Caveat E131257	Portion of Melbourne Location 1884 and being part of the land contained in Certificate of Title Volume 1035 Folio 868.	3.625 ha
2.	Leonard Irving McNeill	Commissioner of Main Roads Purchaser vide Caveat E131257	Portion of Melbourne Location 2509 and being part of the land contained in Certificate of Title Volume 792 Folio 139.	2.415 ha
3.	Leonard Irving McNeill	Commissioner of Main Roads Purchaser vide Caveat E131257	Portion of Melbourne Location 2321 and being part of the land contained in Certificate of Title Volume 1381 Folio 822.	2.415 ha
4.	Leonard Irving McNeill	Commissioner of Main Roads Purchaser vide Caveat E131257	Portion of Melbourne Location 1889 and being part of the land contained in Certificate of Title Volume 1029 Folio 784.	3.5 ha
5.	Hugh Ellington Wilson	Commissioner of Main Roads Purchaser vide Caveat E243665	Portion of Melbourne Location 2053 and being part of the land contained in Certificate of Title Volume 1358 Folio 189.	1.75 ha
6.	Hugh Ellington Wilson	Commissioner of Main Roads Purchaser vide Caveat E243665	Portion of Melbourne Location 1894 and being part of the land contained in Certificate of Title Volume 1047 Folio 760.	6.395 ha
7.	Alfred Haldane Roy Harris	Commissioner of Main Roads Purchaser vide Caveat E189191	Portion of Victoria Location 9889 and being part of the land contained in Certificate of Title Volume 1259 Folio 19.	2.14 ha
8.	Alfred Haldane Roy Harris	Commissioner of Main Roads Purchaser vide Caveat E189181	Portion of Victoria Location 9888 and being part of the land contained in Certificate of Title Volume 1259 Folio 19.	5.5 ha
9.	Alfred Haldane Roy Harris and Kathleen Grace Harris	Commissioner of Main Roads Purchaser vide Caveat E189182	Portion of Victoria Location 7707 and being part of the land contained in Certificate of Title Volume 1214 Folio 448.	12.65 ha
10.	Cheltenham Park Pty Ltd	Cheltenham Park Pty Ltd	Portion of Victoria Location 9776 and being part of the land contained in Perpetual Lease No. P430 (C/L 75/1950).	2.785 ha
11.	Ian George Carl- shausen and Anne Marie Carlshausen	Commissioner of Main Roads Purchaser vide Caveat E121115	Portion of Nugadong Agricul- tural Area Lot 92 being part of the land contained in Certifi- cate of Title Volume 1815 Folio 593.	15 ha

Dated this 21st day of March 1990.

J. F. ROSE, Acting Director, Administration and Finance, Main Roads Department.

MARINE AND HARBOURS

WESTERN AUSTRALIAN MARINE ACT 1982 RESTRICTED SPEED AREAS—ALL VESSELS

Acting pursuant to section 67 of the Western Australian Marine Act 1982, the Department of Marine and Harbours by this Notice imposes a maximum speed limit of 8 knots in the following waters—

Canning River-

All those waters of the Canning River from Mount Henry Road Bridge to the Canning Road Bridge.

Providing however that this restriction will only apply between the hours of 8 am Friday 30 March 1990 and 1 pm Saturday 31 March 1990.

Fremantle, 16 March 1990.

J. M. JENKIN, Executive Director.

Mines

MINES REGULATION ACT 1946 CANCELLATION

His Excellency the Lieutenant-Governor and Administrator has cancelled the appointments of James Raymond Marden, Stephen John McMerrin and Richard Robert Bell as Special Inspectors of Mines (Electricity).

D. R. KELLY, Director General of Mines.

MINES REGULATION ACT 1946 APPOINTMENT

His Excellency the Lieutenant-Governor and Administrator in Executive Council is pleased to appoint Harold James Hills as a Special Inspector of Mines (Electricity) pursuant to section 6 of the Act.

D. R. KELLY, Director General of Mines.

MINES REGULATION ACT 1946

It is hereby notified for public information that the Minister for Mines, acting pursuant to powers conferred by the Act, is pleased to direct Harold James Hills, Special Inspector of Mines (Electricity), appointed under the Act, to act in all mining districts in Western Australia and in all mines situated therein.

D. R. KELLY, Director General of Mines.

PETROLEUM ACT 1967

NOTICE OF GRANT OF EXPLORATION PERMIT

Exploration Permit No. EP 347 has been granted to Sealot Pty Ltd, C/- Pan Pacific NL, 5th Floor, 169 Miller Street, North Sydney, NSW 2060, to have effect for a period of five (5) years from 27 February 1990.

IAN FRASER, Director, Petroleum Division.

PETROLEUM ACT 1967

NOTICE OF GRANT OF EXPLORATION PERMIT

Exploration Permit No. EP 348 has been granted to Sealot Pty Ltd, C/- Pan Pacific NL, 5th Floor, 169 Miller Street, North Sydney, NSW 2060, to have effect for a period of five (5) years from 27 February 1990.

IAN FRASER, Director, Petroleum Division.

MINING ACT 1978

I hereby declare in accordance with the provisions of sections 96A (1) and 97 (1) of the "Mining Act 1978" that the undermentioned mining tenements are forfeited for breach of covenant viz; non-payment of rent.

JEFF CARR, Minister for Mines.

WEST KIMBERLEY MINERAL FIELD Exploration Licences

04/370-Zandor Mining NL 04/438-Galland, Noel 04/439—Pacific Arc Exploration NL 04/486—Ynema, Marten Hendrick 04/531-Nickel Seekers Ltd; Broken Hill Holdings Ltd

Mining Leases

04/31—Archer, Allan Edward 04/67—McCorry, Robert Edward; Brown, Anthony Phillip 04/180-De Vincentiis, Bruno Victor; Subsign Pty Ltd 04/181—De Vincentiis, Bruno Victor; Subsign Pty Ltd 04/182—De Vincentiis, Bruno Victor; Subsign Pty Ltd 04/183-De Vincentiis, Bruno Victor; Subsign Pty Ltd 04/184-De Vincentiis, Bruno Victor; Subsign Pty Ltd

ASHBURTON MINERAL FIELD

Mining Leases

08/53-Ashburton Mining Corporation NL 08/64-Pool, Michael John; Rowe, Douglas John

GASCOYNE MINERAL FIELD

Exploration Licences

09/192—Drillex Ltd 09/193—Drillex Ltd 09/201-Drillex Ltd 09/216-Gemini NL 09/223-Gemini NL 09/234-Moriarty, William Robert; Molloy, Lawrence John; Greisdorf, Herman; Fisher, Ian Charles

COOLGARDIE MINERAL FIELD

Exploration Licence

15/154-Leeds, Tony Alvin; Mason, Berric Joseph; Lee, Raymond Sydney

Mining Leases

15/187-Peterken, Noel John

15/208-Valley Gold Pty Ltd; Francis, Raymond John; Silverdust Pty Ltd; Newmont Australia Ltd; Central Kalgoorlie Gold Mines NL

15/262-Sovereign Gold NL

MURCHISON MINERAL FIELD

Cue District

Exploration Licences

20/85-Poland, Richard Thomas; Poland, Gregory David; Rose, Frederick Raymond; Kelly, Nathan Robert

20/89-Young, Ronald Mervyn; Clynch, Robert Emmett; Young, Michael Brett 20/102—MacLeod Mining and Exploration Pty Ltd 20/103—MacLeod Mining and Exploration Pty Ltd 20/109—Workstar Pty Ltd

Mining Leases

20/132—Amair Pty Ltd 20/133—Amair Pty Ltd

Day Dawn District Exploration Licence

21/18-Cape Range NL

BROAD ARROW MINERAL FIELD Exploration Licence

24/46-Spring Hill Pty Ltd

Mining Leases

24/84-Seal, Alan William 24/203-Rinaldi, Bradley Martin; Vince, Evan

EAST COOLGARDIE MINERAL FIELD **Bulong** District Mining Leases

25/50-Amair Pty Ltd

25/52-Sturch, Roy Alvin; Fawdon, Anthony John; Skett, David William; Falcona Exploration and Mining NL

> EAST COOLGARDIE DISTRICT Exploration Licence

26/31-Baracus Pty Ltd

Mining Lease

26/201-Resolute Resources Ltd

NORTH EAST COOLGARDIE MINERAL FIELD

Kanowna District **Exploration Licence**

27/51—Amair Pty Ltd

Mining Leases

28/36-Burham Pty Ltd; United Nickel Ltd NORTH COOLGARDIE MINERAL FIELD Menzies District

Exploration Licence

29/67-Eagle Gold NL

Ullaring District **Exploration Licence**

30/44-Nelia Pty Ltd

EAST MURCHISON MINERAL FIELD Lawlers District

Exploration Licence

36/84-Epis, James Leslie

MT MARGARET MINERAL FIELD

Mt Malcolm District **Exploration** Licences

37/99-West Boronia Pty Ltd

37/100-West Boronia Pty Ltd

37/130-Stacy, Allan William James

37/140-Yoorana Holdings Pty Ltd

Mt Margaret District

Exploration Licence

38/201-Fremantle Gold NL; Kookynie Exploration Ltd; Noretel Pty Ltd

Mining Leases

38/108—Drake-Brockman, Egerton Charles

38/131-Hill, Patrick John

MT MORGANS DISTRICT

Exploration Licence

39/114—Williams (Snr), Michael John; Williams, Thomas Geoffrey; Williams (Jnr), Michael John; Shannon, Ronald Arthur; Biggs, Glen Neil

Mining Lease

39/106-Sian Holdings Pty Ltd

PILBARA MINERAL FIELD

Exploration Licence

45/464—Regional Resources NL

45/522-Ixopo Pty Ltd

45/652-Intercontinental Gold and Minerals NL; Crocker Consolidated Pty Ltd

45/564-Surina Pty Ltd

45/744-Rule, Lesley; Higgins, Phillip; Sloan, Graeme John

45/769—Nosmada Gold and Minerals Pty Ltd, Carlindi Mining Corporation NL 45/783—Dilogy Holdings Pty Ltd 45/821—Newt Pty Ltd

Nullagine District

Exploration Licence

46/140-Pardu Nominees Pty Ltd

WEST PILBARA MINERAL FIELD

Exploration Licences

47/303-Ashburton Minerals Pty Ltd; O'Donahue, Arthur

47/340—Toweranna Gold Mining Pty Ltd 47/353—Greater Pacific Investments Ltd

MURCHISON MINERAL FIELD

Meekatharra District

Exploration Licences

51/171-Workstar Pty Ltd

51/188-Thomas, Kenneth Brian

PEAK HILL MINERAL FIELD

Exploration Licences

52/147-Ronchi, Raymond; Sims, Trevor John; Hampton, William Bernard; Row, Reginald John

52/188—Ismoy Pty Ltd 52/293-College Holdings Pty Ltd

YALGOO MINERAL FIELD

Exploration Licences

59/212-Tezlyn Mining NL; Griffiths, Robert Lee

59/214-Flavelle, Alan John

59/216-Griffiths, Robert Lee

59/239-Coolkalg Resources Ltd

59/241—Tezlyn Mining NL

Mining Lease

59/48-Taylor, Elaine Faye; Taylor, Alfred Ernest

DUNDAS MINERAL FIELD

Exploration Licences

63/150-Fox, Keith; Claussen, Allan Frank; Baroni, Nikola

63/161—Mineral Estates NL

63/169-Carmody, Harry; Milling, Phillip Scott; Biddle, Kim

63/239-Millington, Stephen John; Vost, Collin; Lucas, Barry John

Mining Lease

63/175-Aura Mining Pty Ltd

SOUTH WEST MINERAL FIELD

Exploration Licences

70/520-Airway Holdings Pty Ltd 70/588-Hoveca Nominees Pty Ltd

Mining Lease

70/289-Horton, Henry; Rule, Ian Max; Hines, Oliver Maymon; Rule, Pearce Ian

YILGARN MINERAL FIELD

Mining Lease

77/73—Inca Gold NL

KIMBERLEY MINERAL FIELD

Exploration Licences

80/820-Belken Corporation Pty Ltd 80/887—Tesill Pty Ltd 80/1027—Locsei, Janos; Dowling, John Francis; Wanless, Robert James

80/1028-Locsei, Janos; Dowling, John Francis; Wanless, Robert James; Scriven Exploration Pty Ltd

MINING ACT 1978

I hereby declare in accordance with the provisions of sections 96A (1) and 97 (1) of the "Mining Act 1978" that the undermentioned mining tenements are forfeited for breach of covenant viz: non-payment of rent.

JEFF CARR, Minister for Mines.

WEST KIMBERLEY MINERAL FIELD

Mining Lease

04/43-Lillyman, Stephen James; Ware, Alfred George 04/159-Surina Pty Ltd

ASHBURTON MINERAL FIELD

Mining Lease

08/5-Tassone, Mario

GASCOYNE MINERAL FIELD Exploration Licence 09/195-Advance Enterprises Pty Ltd COOLGARDIE MINERAL FIELD Mining Lease 15/197-Pan Australian Mining Ltd Kununalling District **Exploration** Licence 16/47-Point Orient Properties Pty Ltd MURCHISON MINERAL FIELD Cue District Exploration Licence 20/84-Sivaross Pty Ltd BROAD ARROW MINERAL FIELD Mining Leases 24/218-Openpit Mining Ltd 24/219-Openpit Mining Ltd EAST COOLGARDIE MINERAL FIELD **Bulong** District **Exploration Licence** 25/30-Ajax Mining Nominees Pty Ltd East Coolgardie District **Exploration Licence** 26/33-Hyperex Pty Ltd MT MARGARET MINERAL FIELD Mt Malcolm District **Exploration Licences** 37/110-Western Boronia Pty Ltd 37/111-Western Boronia Pty Ltd NORTH COOLGARDIE MINERAL FIELD Niagara District Mining Lease 40/39-Gifford, Antony Collen; Jansson, Bruce Robert Malcom PILBARA MINERAL FIELD Nullagine District Exploration Licence 46/173-Vost, Colin PEAK HILL MINERAL FIELD **Exploration Licence** 52/209-Kia Pacific Gold Ltd EAST MURCHISON MINERAL FIELD Wiluna District **Exploration Licences** 53/139-Arnhem Holdings Pty Ltd 53/140-Arnhem Holdings Pty Ltd 53/141-Arnhem Holdings Pty Ltd 53/147-Muse Pty Ltd Black Range District **Exploration Licence**

57/100—Campbell, David Ian; Bell, Duncan Richard; Cash, Samuel George Ernest; Lightfoot, Philip Ross

DUNDAS MINERAL FIELD

Exploration Licence

63/135-The Duke Group Ltd

Mining Lease

63/117-Hockley, Reginald Edward

SOUTH WEST MINERAL FIELD

Mining Lease

70/9-Concept Nominees Pty Ltd

YILGARN MINERAL FIELD Exploration Licence

77/169—Cash, Mervyn William

KIMBERLEY MINERAL FIELD Exploration Licences

80/844—Dry Creek Mining NL 80/845—Dry Creek Mining NL

MINING ACT 1978

Notice of Application for an Order for Forfeiture

In accordance with Regulation 49 (2) (c) of the Mining Act 1978, notice is hereby given that the following licences are liable to forfeiture under the provisions of section 96 (1) (a) for breach of covenant, viz. non payment of rent.

C. D. ROBERTS, Warden.

To be heard in the Warden's Court at Leonora on the 10th April, 1990.

MOUNT MARGARET MINERAL FIELD

Mount Margaret District Miscellaneous Licence

L37/31-Arboyne, NL

Prospecting Licences

P37/1728—Gwalia Minerals NL; Metana Minerals NL P37/1729—Gwalia Minerals NL; Metana Minerals NL P37/1730—Gwalia Minerals NL; Metana Minerals NL P37/1731-Gwalia Minerals NL; Metana Minerals NL P37/1732—Gwalia Minerals NL; Metana Minerals NL P37/1733—Gwalia Minerals NL; Metana Minerals NL P37/1734—Gwalia Minerals NL; Metana Minerals NL P37/1735—Gwalia Minerals NL; Metana Minerals NL P37/1736-Gwalia Minerals NL; Metana Minerals NL P37/1737-Gwalia Minerals NL; Metana Minerals NL P37/1738—Gwalia Minerals NL; Metana Minerals NL P37/1739—Gwalia Minerals NL; Metana Minerals NL P37/1749—City Resources (WA) Pty Ltd P37/2147—Dixon, Trevor John; McKnight, Russell Geoffrey P37/2195-Johnson, Chad Graeme; Johnson, Neale Graeme P37/2196-Johnson, Chad Graeme; Johnson, Neale Graeme P37/2199-Western Boronia Pty Ltd P37/2200-Western Boronia Pty Ltd P37/2229-City Resources (WA) Pty Ltd P37/2253-Western Boronia Pty Ltd P37/2254-Western Boronia Pty Ltd P37/2255-Western Boronia Pty Ltd P37/2280-Western Boronia Pty Ltd P37/2286-Western Boronia Pty Ltd P37/2287-Western Boronia Pty Ltd P37/2288-Western Boronia Pty Ltd P37/2289-Western Boronia Pty Ltd P37/2291-Western Boronia Pty Ltd P37/2301-Western Boronia Pty Ltd P37/2319-Western Boronia Pty Ltd P37/2320-Western Boronia Pty Ltd P37/2321-Western Boronia Pty Ltd P37/2322-Western Boronia Pty Ltd P37/3129—Capella Holdings Pty Ltd P37/3130-Capella Holdings Pty Ltd P37/3133-Capella Holdings Pty Ltd P37/3254—Sullivan, Donald Anthony; Sullivan, James Noel; Sullivan, Peter Ross; Sullivan, Mervyn Ross P37/3257—Boswell, David Ross; Cookson, Paul Whakarewa; Falloon, Stephen John; Walder, Geoffry Ross P37/3266-Bonney, Barron Troy; Tucker, Daniel Philip P37/3267—Bonney, Barron Troy; Tucker, Daniel Philip P37/3273—Cable, Maxine Beryl P37/3282—City Resources (WA) Pty Ltd P37/3235-Dowden, Steven Raymond

MOUNT MARGARET MINERAL FIELD

Mount Margaret District **Prospecting Licences**

P38/979-Epoch Exploration Pty Ltd

P38/1436—Noretel Pty Ltd P38/1905—McKnight, Russell Geoffrey

MOUNT MARGARET MINERAL FIELD

Mount Morgans District

Prospecting Licences

P39/907-Delta Gold NL; Sons of Gwalia NL P39/908-Holden, Fred P39/1175-Crew, Ross Frederick; Gardiner, Terence Neil; McKnight, Russell Geoffrey P39/1176—Australian Energy and Gold NL P39/1177—Australian Energy and Gold NL P39/1178—Australian Energy and Gold NL

P39/1179—Australian Energy and Gold NL

NORTH COOLGARDIE MINERAL FIELD

Niagara District

Prospecting Licences

P40/674-Baulch, John Leslie; Lloyd, Peter Smith P40/675-Baulch, John Leslie; Lloyd, Peter Smith P40/878—Williams, Thomas Geoffrey; Biggs, Glen Neil; Johnson, Chad Graeme; Johnson, Neale Graeme; McKnight, Russell Geoffrey P40/882—Dill-Macky, Marcus Oliver

MINING ACT 1978

Notice of Application for an Order for Forfeiture

In accordance with Regulation 49 (2) (c) of the Mining Act 1978, notice is hereby given that the following licences are liable to forfeiture under the provisions of section 96 (1) (a) for breach of covenant, viz. non payment of rent.

P. G. COCKRAM, Warden.

To be heard in the Warden's Court at Mt Magnet on the 23rd April, 1990. EAST MURCHISON MINERAL FIELD

L57/04-Bennett, John P57/385-King Mining Corporation Ltd P57/386—King Mining Corporation Ltd P57/387—King Mining Corporation Ltd P57/388-King Mining Corporation Ltd P57/410-Arnhem Holdings Pty Ltd MURCHISON MINERAL FIELD P58/512-Cygnet Gold Mines NL P58/513—Cygnet Gold Mines NL P58/514—Cygnet Gold Mines NL P58/515-Cygnet Gold Mines NL P58/516—Cygnet Gold Mines NL P58/253—Roberts, George Edward P58/643—Roberts, George Edward YALGOO MINERAL FIELD P59/554-V. & D. Ridolfo Pty Ltd P59/555-V. & D. Ridolfo Pty Ltd P59/556-V. & D. Ridolfo Pty Ltd P59/882—Tezlyn Mining NL P59/883—Tezlyn Mining NL P59/884-Tezlyn Mining NL P59/885—Tezlyn Mining NL P59/886—Tezlyn Mining NL P59/887—Tezlyn Mining NL P59/568—Belford, William Richard P59/888—Arnhem Holdings Pty Ltd P59/890-Boworth, Edith May; Bosworth, Lawrence; Lee, Kathleen Julia; Lee, Ronald Keith

MURCHISON MINERAL FIELD

Cue District

P20/772-Atkins, Colin Ross P20/773—Atkins, Colin Ross P20/786—Wardone Nominees P/L; White, Geoffrey Harold P20/1038-Asmutaitus, Edward Alexander; Grant, Barry John P20/1039-Asmutaitus, Edward Alexander; Grant, Barry John P20/1040—Asmutaitus, Edward Alexander; Grant, Barry John P20/1055—Explore Aust P/L; Richmond, William Robert P20/1056-Explore Aust P/L; Richmond, William Robert P20/1161—Johanna Investments P/L P20/1206—Richmond, William Robert P20/1213-Richmond, William Robert MURCHISON MINERAL FIELD Day Dawn District P21/204—Wardong Nominees P/L P21/266—Poletti, John Brett P21/280—Cygnet Gold Mines NL

P21/281-Cygnet Gold Mines NL P21/282—Cygnet Gold Mines NL P21/283—Cygnet Gold Mines NL P21/284—Cygnet Gold Mines NL P21/285—Cygnet Gold Mines NL P21/286—Cygnet Gold Mines NL P21/287—Cygnet Gold Mines NL P21/287—Cygnet Gold Mines NL P21/289—Cygnet Gold Mines NL P21/290-Cygnet Gold Mines NL P21/291—Cygnet Gold Mines NL P21/292—Cygnet Gold Mines NL P21/378—Manning, Stephen Frederick

CORRIGENDUM **MINING ACT 1978** NOTICE OF FORFEITURE—CORRECTION BROAD ARROW MINERAL FIELD

24/2187 at page 1331 of the Government Gazette dated 2 March 1990 should read 24/2182. D. R. KELLY, Director General of Mines.

PLANNING AND URBAN DEVELOPMENT

TOWN PLANNING AND DEVELOPMENT ACT 1928 APPROVED TOWN PLANNING SCHEME AMENDMENT Shire of Murray

Town Planning Scheme No. 4-Amendment No. 3

Ref: 853-6-16-7 Pt 3

It is hereby notified for public information, in accordance with Section 7 of the Town Planning and Development Act, 1928 (as amended) that the Hon Minister for Planning approved the Shire of Murray Town Planning Scheme Amendment on March 16, 1990 for the purpose of-

- 1. Rezoning Part Lot 1 Yunderup Road South, Yunderup from 'Rural' zone to 'Public Recreation/Conservation' Reserve, 'Residential' zone, 'Hotel/Motel' zone and 'Private Recreation' zone as depicted on the amending plan.
- 2. Coding land zoned residential within the Murray Lakes Golf Course Estate, R10, R12.5, R20, R30 and R40 as notated on the Amending Plan.
- 3. Amending the face of the Scheme Map accordingly.
- 4. Introducing an additional clause 6.8 into Part 6 of the Scheme Text to read-
 - 6.8 Murray Lakes Golf Course Estate
 - 6.8.1 Subdivision and development of land within the Murray Lakes Golf Course Estate shall be generally in accordance with the Development Plan dated August 1989 being notated as Plan No. 88/47/3 and signed by the President and Shire Clerk.

- 6.8.2 Notwithstanding Clause 6.8.1, the State Planning Commission may approve a minor variation to the subdivisional layout and Council may approve minor variations to the Development Plan.
- 6.8.3 In the event that construction of a golf course estate has not been *"substantially started" within 30 months of rezoning, the developer shall be called before a Full Council Meeting to give reasons why the estate should not be dezoned to Rural. In the event that the developer has not given sufficient reason for the delay or within 90 days has not proceeded with works on site, then the Shire, without any compensation to or objections from the developer, may proceed with the rezoning back to Rural zoning.

*"substantially started": means planning approval has been given by council, building licence(s) issued & site works commenced.

M. GREENUP, President. D. A. McCLEMENTS, Shire Clerk.

TOWN PLANNING AND DEVELOPMENT ACT 1928 SCHEME AMENDMENT AVAILABLE FOR INSPECTION

Shire of Carnarvon

Town Planning Scheme No. 10-Amendment No. 1

Ref: 853/10/2/12, Pt. 1.

Notice is hereby given that the Shire of Carnarvon has prepared the abovementioned scheme amendment for the purpose of—

- (1) Amending Appendix No. 4 to accommodate the Definition of "Residential Building" as recommended by the Residential Planning Review Taskforce.
- (2) Amending the scheme text and zoning table to reflect this change.

Plans and documents setting out and explaining the scheme amendment have been deposited at Council Offices, Francis Street, Carnarvon and at the Department of Planning and Urban Development, Albert Facey House, 469-489 Wellington Street, Perth, and will be available for inspection during office hours up to and including 4 May 1990.

Submissions on the scheme amendment should be made in writing on Form No. 4 and lodged with the undersigned on or before 4 May 1990.

This amendment is available for inspection in order to provide an opportunity for public comment and it should not be construed that final approval will be granted.

M. G. CHEVERTON, Shire Clerk.

TOWN PLANNING AND DEVELOPMENT ACT 1928 SCHEME AMENDMENT AVAILABLE FOR INSPECTION

City of Bunbury

Town Planning Scheme No. 6-Amendment No. 68

Ref: 853/6/2/9, Pt. 68.

Notice is hereby given that the City of Bunbury has prepared the abovementioned scheme amendment for the purpose of-

- 1. Rezoning Reserve 40834 previously known as Lot 4 Blair Street from "Special Use Residential Resort and Recreation" to "Parks, Recreation and Drainage".
- 2. Deleting from Appendix 4 First Schedule Lot 4 Blair Street.

Plans and documents setting out and explaining the scheme amendment have been deposited at Council Offices, Stephen Street, Bunbury and at the Department of Planning and Urban Development, Albert Facey House, 469-489 Wellington Street, Perth, and will be available for inspection during office hours up to and including 27 April 1990.

Submissions on the scheme amendment should be made in writing on Form No. 4 and lodged with the undersigned on or before 27 April 1990.

This amendment is available for inspection in order to provide an opportunity for public comment and it should not be construed that final approval will be granted.

V. S. SPALDING, Town Clerk.

TOWN PLANNING AND DEVELOPMENT ACT 1928 SCHEME AMENDMENT AVAILABLE FOR INSPECTION

City of Wanneroo

Town Planning Scheme No. 1-Amendment No. 489

Ref: 853/2/30/1, Pt. 489.

Notice is hereby given that the City of Wanneroo has prepared the abovementioned scheme amendment for the purpose of amending the Residential Density Code Map to recode Lot 2 Goollelal Drive, Kingsley from R20 to R30.

Plans and documents setting out and explaining the scheme amendment have been deposited at Council Offices, Boas Avenue, Joondalup and at the Department of Planning and Urban Development, Albert Facey House, 469-489 Wellington Street, Perth, and will be available for inspection during office hours up to and including 4 May 1990.

Submissions on the scheme amendment should be made in writing on Form No. 4 and lodged with the undersigned on or before 4 May 1990.

This amendment is available for inspection in order to provide an opportunity for public comment and it should not be construed that final approval will be granted.

R. F. COFFEY, Town Clerk.

TOWN PLANNING AND DEVELOPMENT ACT 1928 SCHEME AMENDMENTS AVAILABLE FOR INSPECTION

Shire of Busselton

Town Planning Scheme No. 5-Amendment Nos. 153 and 155

Ref: 853/6/6/6, Pts. 153 and 155.

Notice is hereby given that the Shire of Busselton has prepared the abovementioned scheme amendments for the purpose of—

Amendment No. 153: Rezoning Part Lot 57 corner of Gale Street and Geographe Bay Road, Busselton from "Recreation" to "Single Residential".

Amendment No. 155: Rezoning lots 153 and 154 Orchid Court, Busselton from "Single Residential" ("Residential Development Area") to "Group Residential".

Plans and documents setting out and explaining the scheme amendments have been deposited at Council Offices, Southern Drive, Busselton and at the Department of Planning and Urban Development, Albert Facey House, 469-489 Wellington Street, Perth, and will be available for inspection during office hours up to and including 27 April 1990.

Submissions on the scheme amendments should be made in writing on Form No. 4 and lodged with the undersigned on or before 27 April 1990.

These amendments are available for inspection in order to provide an opportunity for public comment and it should not be construed that final approval will be granted.

K. A. WHITE, Acting Shire Clerk.

TOWN PLANNING AND DEVELOPMENT ACT 1928 SCHEME AMENDMENT AVAILABLE FOR INSPECTION

Shire of Busselton

Town Planning Scheme No. 5-Amendment No. 157

Ref: 853/6/6/6, Pt. 157.

Notice is hereby given that the Shire of Busselton has prepared the abovementioned scheme amendment for the purpose of rezoning Lots 169 and 170 both being portion of Sussex Location 1, Orchid Court, East Busselton from "Single Residential" to Group Residential.

Plans and documents setting out and explaining the scheme amendment have been deposited at Council Offices, Southern Drive, Busselton and at the Department of Planning and Urban Development, Albert Facey House, 469-489 Wellington Street, Perth, and will be available for inspection during office hours up to and including 27 April 1990.

Submissions on the scheme amendment should be made in writing on Form No. 4 and lodged with the undersigned on or before 27 April 1990.

This amendment is available for inspection in order to provide an opportunity for public comment and it should not be construed that final approval will be granted.

B. N. CAMERON, Shire Clerk.

TOWN PLANNING AND DEVELOPMENT ACT 1928 SCHEME AMENDMENT AVAILABLE FOR INSPECTION

Shire of Busselton

Town Planning Scheme No. 5-Amendment No. 165

Ref: 853/6/6/6, Pt. 165.

Notice is hereby given that the Shire of Busselton has prepared the abovementioned scheme amendment for the purpose of rezoning Lots 3, 4 and 5 Bussell Highway and Seymour Street, Busselton from "Single Residential" to "Special Residential—Aged Persons Accommodation".

Plans and documents setting out and explaining the scheme amendment have been deposited at Council Offices, Southern Drive, Busselton and at the Department of Planning and Urban Development, Albert Facey House, 469-489 Wellington Street, Perth, and will be available for inspection during office hours up to and including 20 April 1990.

Submissions on the scheme amendment should be made in writing on Form No. 4 and lodged with the undersigned on or before 20 April 1990.

This amendment is available for inspection in order to provide an opportunity for public comment and it should not be construed that final approval will be granted.

K. A. WHITE, Acting Shire Clerk.

TOWN PLANNING AND DEVELOPMENT ACT 1928 SCHEME AMENDMENT AVAILABLE FOR INSPECTION

City of Wanneroo

Town Planning Scheme No. 1-Amendment No. 501

Ref: 853/2/30/1, Pt. 501.

Notice is hereby given that the City of Wanneroo has prepared the abovementioned scheme amendment for the purpose of rezoning Lot 298 Berriman Drive, Wangara from Light Industrial to Service Station.

Plans and documents setting out and explaining the scheme amendment have been deposited at Council Offices, Boas Avenue, Joondalup and at the Department of Planning and Urban Development, Albert Facey House, 469-489 Wellington Street, Perth, and will be available for inspection during office hours up to and including 4 May 1990.

Submissions on the scheme amendment should be made in writing on Form No. 4 and lodged with the undersigned on or before 4 May 1990.

This amendment is available for inspection in order to provide an opportunity for public comment and it should not be construed that final approval will be granted.

R. F. COFFEY, Town Clerk.

TOWN PLANNING AND DEVELOPMENT ACT 1928 APPROVED TOWN PLANNING SCHEME AMENDMENT

City of Gosnells

Town Planning Scheme No. 4-Amendment No. 2

Ref: 853/2/25/5, Pt. 2.

It is hereby notified for public information, in accordance with section 7 of the Town Planning and Development Act 1928, that the Hon Minister for Planning approved the City of Gosnells Town Planning Scheme Amendment on March 12, 1990 for the purpose of deleting the word "two" in the third paragraph of Clause 33 and substituting it with "four" and by deleting the numeral "2" in Clause 33 (10) and substituting it with the word "four".

P. MORRIS, Mayor. G. WHITELEY, Town Clerk.

TOWN PLANNING AND DEVELOPMENT ACT 1928 APPROVED TOWN PLANNING SCHEME AMENDMENT

Shire of Manjimup

Town Planning Scheme No. 2-Amendment No. 3

Ref: 853/6/14/2, Pt. 3.

It is hereby notified for public information, in accordance with section 7 of the Town Planning and Development Act 1928, that the Hon Minister for Planning approved the Shire of Manjimup Town Planning Scheme Amendment on March 12, 1990 for the purpose of rezoning Pemberton Lot 244 "Reserve—Park and Recreation Area" to "Reserve—Public Purposes, Civic and Cultural—High School".

M. E. DAUBNEY, President. M. D. RIGOLL, Shire Clerk.

TOWN PLANNING AND DEVELOPMENT ACT 1928 APPROVED TOWN PLANNING SCHEME AMENDMENT

City of Belmont

Town Planning Scheme No. 11-Amendment No. 14

Ref: 853/2/15/10, Pt. 14.

It is hereby notified for public information, in accordance with section 7 of the Town Planning and Development Act 1928, that the Hon Minister for Planning approved the City of Belmont Town Planning Scheme Amendment on March 12, 1990 for the purpose of rezoning portion of Pt. Lots 11, 21 and 22 Great Eastern Highway, Rivervale from "Private Clubs and Institution (Hospital)" to "Residential B (R80B)".

> P. P. PARKIN, Mayor. BRUCE GENONI, Town Clerk.

TOWN PLANNING AND DEVELOPMENT ACT 1928 APPROVED TOWN PLANNING SCHEME AMENDMENT

Town of Northam

Town Planning Scheme No. 2-Amendment No. 15

Ref: 853/4/3/2, Pt. 15.

It is hereby notified for public information, in accordance with section 7 of the Town Planning and Development Act 1928, that the Hon Minister for Planning approved the Town of Northam Town Planning Scheme Amendment on March 12, 1990 for the purpose of rezoning that part of Lots 202, 203 and 204—Avon Loc. P located within the Town of Northam from "Residential" (and "Rural" with regard to that land recently transferred from the Shire of Northam) to "Special Residential".

> V. S. OTTAWAY, Mayor. B. H. WITTBER, Town Clerk.

TOWN PLANNING AND DEVELOPMENT ACT 1928 APPROVED TOWN PLANNING SCHEME AMENDMENT

Town of Kwinana

Town Planning Scheme No. 1—Amendment No. 58

Ref: 853/2/26/1, Pt. 58

It is hereby notified for public information, in accordance with section 7 of the Town Planning and Development Act 1928 that the Hon. Minister for Planning approved the Town of Kwinana Town Planning Scheme Amendment on March 12, 1990 for the purpose of:

A. By amending Part V (General Provisions) Clause 5.5 to read as follows:

1. 5.5 Minimum permissible setbacks from boundaries

The minimum setback from boundaries for a building of any Occupancy Class shall be determined by Council, but shall not be less than the minimum setbacks given in Table III, except that Council at its absolute discretion may approve setbacks less than shown in Table III in the following cases:

5.5.1 Residential Zone

- 5.5.1.1 (1) The Council may, in a particular case, vary the required building setbacks providing it is satisfied that such a variation is desirable.
 - (2) Before deciding to vary the building setback requirements the Council shall take into consideration:
 - (a) the effect on any adjoining lot, if such variation is implemented, having regard to the zoning, the existing buildings and structures and the use of such lot;
 - (b) any unusual or irregular condition relating to the shape or size of the subject lot or any adjoining lot; and
 - (c) the relative ground levels of the subject lot and any adjoining lot.
- 5.5.1.2 (1) Where, in the opinion of the Council, a proposed variation of building setback requirements may significantly affect an adjoining property, the Council shall cause the owners and occupiers of such property to be advised in writing of the proposed variation, and afforded reasonable access to the plans of the proposed development for a period of not less than 14 days commencing on the date of notification.
 - (2) In such cases the Council, before determining the application, shall have regards to any submissions received in respect of the proposed variation within the period of 14 days as specified in subclause (1).

- 5.5.1.3 Without affecting the generality of Clause 5.5.1.1, when requested by the applicant, the Council shall give consideration to a variation of building setback requirements if 1 or more of the following circumstances apply:
 - (a) the zoning and/or use of adjoining land is not residential;
 - (b) the subject lot adjoins a right of way or pedestrian accessway;
 - (c) a building line or street setback has been determined by the Council for the street and existing buildings in the street do not conform to the street setback;
 - (d) where, in a particular case, the interests of visual amenity would be better served by permitting a variation; or
 - (e) a lot has boundaries to 2 or more streets.
- 5.5.1.4 Any variation of a building setback requirement under Clause 5.5.1.3 shall accord with 1 of the following:
 - (a) where the subject lot adjoins a right of way or a pedestrian accessway, the setback from that boundary may be reduced by up to half the width of the right of way or accessway;
 - (b) where a lot has boundaries to 2 or more streets, the setback from the less important street or streets may be reduced to not less than 1.5m provided that adequate provision is made for traffic sight lines.
 - (c) the setback of a building from the street or rear boundary may be reduced by up to 50%, provided that the area contained by that boundary and the building projected onto that boundary (as illustrated in Figure 1) is not less than would be the case where the setbacks set out in Table III complied with.

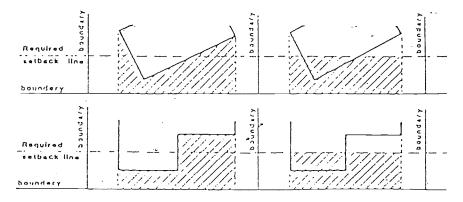


Figure 1

5.5.1.5 Outbuildings-Setbacks from Principal Frontage

- 5.5.1.5.1 Irrespective of Clause 5.5.1.4 no enclosed or partially enclosed outbuilding detached from a residence shall be constructed at a distance from the principal frontage less the minimum front setback specified in Table III, unless it is constructed of brick, stone, masonry or concrete and its external colour, texture and finish produce an appearance compatible and in harmony with materials used on the external walls of the residence, to the satisfaction of Council.
- 5.5.1.5.2 All other outbuildings may not be constructed a distance of not less than 50 per cent of that distance specified in Table III from the principal frontage. In the case of roofed outbuildings, the area of the structure shall be included in the calculated area of the residence for the purpose of complying with the formula specified in Clause 5.5.1.4. (c) (Figure 1). Unroofed unenclosed outbuildings which are attached to the dwelling shall not be required to satisfy Clause 5.5.1.4 (c) (Figure 1).
- 5.5.1.5.3 Outbuildings may be approved at a zero setback from side and rear lot boundaries, provided that the method of construction and materials used comply with the fire resistant level requirements of the Building Code of Australia and such outbuilding shall not be included in the calculation of rear average setback prescribed under Clause 5.5.1.4.(c), however no outbuilding with a reduced side setback will be permitted in front of the setback line specified in table III.

Within the Industrial Zone Council may, at its absolute discretion, vary minimum side and rear boundary setbacks to less than those distances required in Table III provided the following requirements are met:

- 5.5.2.1 The reduced setback applies to not more than one lot boundary per free standing building and not more than two boundaries per lot.
- 5.5.2.2 The development on the lot does not exceed the maximum permissible site coverage specified in Clause 5.4 (Diagram 2) and maximum permissible plot ratio specified in Table II (Diagram 1).
- 5.5.2.3 The method of construction and materials used comply with fire resistance level requirements of the Building Code of Australia.
- 5.5.2.4 The wall facing the boundary to which a reduced setback is granted does not exceed six (6) metres in height.
- 5.5.3 Commercial Zone

Within the Commercial Zone Council may, at its absolute discretion, vary setbacks to boundaries to less than that shown in Table III provided that it is satisfied that:

- 5.5.3.1 No obstruction is caused to the footpath, services on road carriageway.
- 5.5.3.2 The setback is in keeping with setback distances of development on adjoining lots.
- 5.5.3.3 The amenity of the locality is not impaired.
- 5.5.3.4 All vehicle parking can be accommodated within the lot boundaries or arrangements can be made by the landowner to the satisfaction of Council to accommodate vehicle parking elsewhere in the vicinity.
- 5.5.4 General

When considering requests for approval to setback variations described in Clauses 5.5.1 to 5.5.4 Council shall have due regard for the following:

- (1) The effect on the privacy of adjoining lots.
- (2) The effect on the amenity of adjoining land through overshadowing.
- (3) The extent of noise transmission.
- (4) The effect on the streetscape.
- (5) Possible obstruction or hindrance to movement, use or activity on adjacent land.
- (6) Undercutting or overbearing of development on adjoining land.
- (7) The discharge of stormwater runoff onto adjoining land.
- (8) Obstruction of the safe movement of traffic.

By amending Table III (Minimum Setback from Boundary) to delete the words "*Within the Residential Zones Area set out in Schedule 3, the minimum front setback required is 9 metres" and, deleting Schedule 3 from the Scheme Text.

D. J. NELSON, Mayor. R. K. SMILLIE, Town Clerk.

TOWN PLANNING AND DEVELOPMENT ACT 1928 APPROVED TOWN PLANNING SCHEME AMENDMENT

City of Stirling

DISTRICT PLANNING SCHEME No. 2-AMENDMENT No. 108

Ref: 853/2/20/34. Pt. 108.

It is hereby notified for public information, in accordance with section 7 of the Town Planning and Development Act, 1928 that the Hon. Minister for Planning approved the City of Stirling Town Planning Scheme Amendment on March 12, 1990 for the purpose of:

- Rezoning of Lot 7, H.N. 246 West Coast Highway, Pt. Lot 268, H.N. 33 and Lot 300, H.Nos. 29-31 Hastings Street, Scarborough from "Medium Density Residential R20/40" to "Special Use Zone—Holiday Units".
- 2. Altering Schedule II of the Scheme by the addition thereto of the following:

West Coast Highway	Portion of Swan Location 1136	Holiday Units
Scarborough	being Pt. Lot 7 on Plan D18440	-
Hastings Street	Portion of Swan Location 1136	
Scarborough	being Lot 300 on Plan D35962 and	
	Pt. Lot 268 on Plan P0515	

TOWN PLANNING AND DEVELOPMENT ACT 1928 APPROVED TOWN PLANNING SCHEME AMENDMENT

Shire of Broome

TOWN PLANNING SCHEME No. 2-AMENDMENT No. 71

Ref: 853/7/2/3. Pt. 71.

It is hereby notified for public information, in accordance with section 7 of the Town Planning and Development Act 1928 that the Hon. Minister for Planning approved the Shire of Broome Town Planning Scheme Amendment on March 15, 1990 for the purpose of:

- 1. Rezoning Lot 991 Millington Road and Lot 996 Lullfitz Drive from "Special Site—Caravan Park and Ancillary Uses" to "Special Site—Tourist Development".
- 2. Rezoning Lots 2245 and 987 Millington Road and Lots 995, 1 and 2 (previously Lot 988) Lullfitz Drive from "Special Rural" to "Special Site—Tourist Development".
- 3. Deleting reference to Lot 991 Millington Road and Lot 996 Lullfitz Drive for Caravan Park purposes in Schedule B—Special Sites.
- 4. Adding to Schedule B-Special Sites, the following:-

Special Sites

Site	Permitted Use	Development Conditions				
Lots 991, 2245 and 987 Millington Road, Lots 996, 995, 1 and 2 Lullfitz Drive	Tourist Development	As determined by Council				
		I JOHNSTON Acting Presiden				

R. J. JOHNSTON, Acting President. D. L. HAYNES, Shire Clerk.

TOWN PLANNING AND DEVELOPMENT ACT 1928 APPROVED TOWN PLANNING SCHEME AMENDMENT

City of Gosnells

Town Planning Scheme No. 1-Amendment No. 283

Ref: 853/2/25/1. Pt. 283

It is hereby notified for public information, in accordance with section 7 of the Town Planning and Development Act 1928 that the Hon. Minister for Planning approved the City of Gosnells Town Planning Scheme Amendment on March 12, 1990 for the purpose of:—

incorporating the following textual changes.

- 1. Including the following definition in Clause 5.
 - "restricted premises"

"Restricted Premises" means any premises, part or parts thereof, used or designed to be used primarily for the sale by retail or wholesale, or the offer for hire, loan or exchange, or the exhibition, display or delivery of:

- (a) publications that are classified as restricted publications pursuant to the Indecent Publications and Articles Act 1902; or
- (b) materials, compounds, preparations or articles which are used or intended to be used primarily in or in connection with any form of sexual behaviour or activity.

		A	в	с	D	Е	F	G	н	I	J	к	L	м	N	0	Р	Q	R	s
	USE CLASS	Residential "A"	Residential "B"	Shops & Local Business	Service Station	Light Industry	General Industry	Rural	Other Zones	Rural Kennel Area	Shopping Centre	Special Light Industry	Composit "A"	Rural 2 Rural 4	Rural Landscape Interest	Special Rural	Urban Deferred	Commercial Non-Retail	Centre Development Zone	Service Industry
69	Restricted Premises	x	x	AA	x	x	x	x	x	x	AA	x	x	x	x	x	x	x	x	x

3. By adding after Clause 25I the following new Clause

Clause 25J-Restricted Premises

An application for the establishment of "Restricted Premises" will not be supported if either of the following apply:

(A) The proposed development is in close proximity to any:

-Pre-primary, Primary or High Schools;

-Public Buildings and Places of Assembly;

—Outdoor Recreation; or

-any other use that particularly attracts school children or family groups.

(B) An existing Restricted Premises Establishment is within the same Shops and Local Business or Shopping Centre development as the proposed development.

P. MORRIS, Mayor.

G. WHITELEY, Town Clerk.

TOWN PLANNING AND DEVELOPMENT ACT 1928 NOTICE OF REVOCATION OF A TOWN PLANNING SCHEME City of Canning

Town Planning Scheme No. 1-(Mitchell Place, Bentley)

Notice is hereby given that the Council of the City of Canning in pursuance of its powers under the Town Planning and Development Act 1928, and the Metropolitan Region Scheme Act 1959, resolved at the Ordinary Meeting of Council held on the 28th day of August, 1989 to revoke Town Planning Scheme No. 1 and the seal of the Municipality was pursuant to that resolution hereunto affixed in the presence of—

> S. W. CLARKE, Mayor. I. F. KINNER, Town Clerk.

Recommended/Submitted for Approval-

S. P. WILLMOTT, for Chairman, State Planning Commission.

Dated 27 February 1990. Approval granted—

E. K. HALLAHAN, Hon Minister for Planning.

TOWN PLANNING AND DEVELOPMENT ACT 1928 NOTICE OF REVOCATION OF A TOWN PLANNING SCHEME

City of Canning

Town Planning Scheme No. 2-(Grant Place, Bentley)

Notice is hereby given that the Council of the City of Canning in pursuance of its powers under the Town Planning and Development Act 1928, and the Metropolitan Region Scheme Act 1959, resolved at the Ordinary Meeting of Council held on the 28th day of August, 1989 to revoke Town Planning Scheme No. 2 and the seal of the Municipality was pursuant to that resolution hereunto affixed in the presence of—

Recommended/Submitted for Approval-

I. F. KINNER, Town Clerk.

S. W. CLARKE, Mayor.

Dated 27 February 1990. Approval granted—

E. K. HALLAHAN, Hon Minister for Planning.

S. P. WILLMOTT, for Chairman, State Planning Commission.

Dated 15 March 1990.

TOWN PLANNING AND DEVELOPMENT ACT 1928 NOTICE OF REVOCATION OF A TOWN PLANNING SCHEME *City of Canning*

Town Planning Scheme No. 3—(Riverton [Mums Point] Reclamation) Notice is hereby given that the Council of the City of Canning in pursuance of its powers under the Town Planning and Development Act 1928, and the Metropolitan Region Scheme Act 1959, 23 March 1990]

resolved at the Ordinary Meeting of Council held on the 28th day of August, 1989 to revoke Town Planning Scheme No. 3 and the seal of the Municipality was pursuant to that resolution hereunto affixed in the presence of—

> S. W. CLARKE, Mayor. I. F. KINNER, Town Clerk.

Recommended/Submitted for Approval-

S. P. WILLMOTT, for Chairman, State Planning Commission.

Dated 27 February 1990. Approval granted—

Dated 15 March 1990.

E. K. HALLAHAN, Hon Minister for Planning.

TOWN PLANNING AND DEVELOPMENT ACT 1928 NOTICE OF REVOCATION OF A TOWN PLANNING SCHEME

City of Canning

Town Planning Scheme No. 4-(Rossmoyne Drive)

Ref: 853/2/16/7

Notice is hereby given that the Council of the City of Canning in pursuance of its powers under the Town Planning and Development Act 1928, and the Metropolitan Region Scheme Act 1959, resolved at the Ordinary Meeting of Council held on the 28th day of August, 1989 to revoke Town Planning Scheme No. 4 and the seal of the Municipality was pursuant to that resolution hereunto affixed in the presence of—

> S. W. CLARKE, Mayor. I. F. KINNER, Town Clerk.

Recommended/Submitted for Approval-

S. P. WILLMOTT, for Chairman, State Planning Commission.

Dated 27 February 1990. Approval granted—

Dated 15 March 1990.

E. K. HALLAHAN, Hon Minister for Planning.

TOWN PLANNING AND DEVELOPMENT ACT 1928 NOTICE OF REVOCATION OF A TOWN PLANNING SCHEME

City of Canning

Town Planning Scheme No. 5-(Beatrice Place Plan)

Ref: 853/2/16/5

Notice is hereby given that the Council of the City of Canning in pursuance of its powers under the Town Planning and Development Act 1928, and the Metropolitan Region Scheme Act 1959, resolved at the Ordinary Meeting of Council held on the 28th day of August, 1989 to revoke Town Planning Scheme No. 5 and the seal of the Municipality was pursuant to that resolution hereunto affixed in the presence of—

> S. W. CLARKE, Mayor. I. F. KINNER, Town Clerk.

Recommended/Submitted for Approval-

Dated 27 February 1990. S. P. WILLMOTT, for Chairman, State Planning Commission.

Approval granted—

Dated 15 March 1990.

E. K. HALLAHAN, Hon Minister for Planning.

TOWN PLANNING AND DEVELOPMENT ACT 1928 NOTICE OF REVOCATION OF A TOWN PLANNING SCHEME

City of Canning

Town Planning Scheme No. 6-(Acanthus Road Development Scheme)

Ref: 853/2/16/4

Notice is hereby given that the Council of the City of Canning in pursuance of its powers under the Town Planning and Development Act 1928, and the Metropolitan Region Scheme Act 1959, GOVERNMENT GAZETTE, WA

resolved at the Ordinary Meeting of Council held on the 28th day of August, 1989 to revoke Town Planning Scheme No. 6 and the seal of the Municipality was pursuant to that resolution hereunto affixed in the presence of—

> S. W. CLARKE, Mayor. I. F. KINNER, Town Clerk.

Recommended/Submitted for Approval-

Dated 27 February 1990. Approval granted—

Dated 15 March 1990.

E. K. HALLAHAN, Hon Minister for Planning.

TOWN PLANNING AND DEVELOPMENT ACT 1928 NOTICE OF REVOCATION OF A TOWN PLANNING SCHEME

City of Canning

Town Planning Scheme No. 6A-(Acanthus Road [Industrial] Area)

Notice is hereby given that the Council of the City of Canning in pursuance of its powers under the Town Planning and Development Act 1928, and the Metropolitan Region Scheme Act 1959, resolved at the Ordinary Meeting of Council held on the 28th day of August, 1989 to revoke Town Planning Scheme No. 6A and the seal of the Municipality was pursuant to that resolution hereunto affixed in the presence of—

> S. W. CLARKE, Mayor. I. F. KINNER, Town Clerk.

Recommended/Submitted for Approval-

S. P. WILLMOTT, for Chairman, State Planning Commission. Dated 27 February 1990.

Approval granted—

Dated 15 March 1990.

E. K. HALLAHAN, Hon Minister for Planning.

TOWN PLANNING AND DEVELOPMENT ACT 1928 NOTICE OF REVOCATION OF A TOWN PLANNING SCHEME

City of Canning

Town Planning Scheme No. 7—(Zenith Street Reclamation and Redevelopment Scheme) Ref: 853/2/16/3

Notice is hereby given that the Council of the City of Canning in pursuance of its powers under the Town Planning and Development Act 1928, and the Metropolitan Region Scheme Act 1959, resolved at the Ordinary Meeting of Council held on the 28th day of August, 1989 to revoke Town Planning Scheme No. 7 and the seal of the Municipality was pursuant to that resolution hereunto affixed in the presence of—

> S. W. CLARKE, Mayor. I. F. KINNER, Town Clerk.

Recommended/Submitted for Approval-

S. P. WILLMOTT, for Chairman, State Planning Commission. Dated 27 February 1990.

Approval granted—

Dated 15 March 1990.

E. K. HALLAHAN, Hon Minister for Planning.

TOWN PLANNING AND DEVELOPMENT ACT 1928

NOTICE OF REVOCATION OF A TOWN PLANNING SCHEME

City of Canning

Town Planning Scheme No. 8-(Moness Street Scheme)

Ref: 853/2/16/10

Notice is hereby given that the Council of the City of Canning in pursuance of its powers under the Town Planning and Development Act 1928, and the Metropolitan Region Scheme Act 1959, resolved at the Ordinary Meeting of Council held on the 28th day of August, 1989 to revoke Town 23 March 1990]

1527

Planning Scheme No. 8 and the seal of the Municipality was pursuant to that resolution hereunto affixed in the presence of-

S. W. CLARKE, Mayor. I. F. KINNER, Town Clerk.

Recommended/Submitted for Approval-

S. P. WILLMOTT, for Chairman, State Planning Commission. Dated 27 February 1990.

Approval granted—

Dated 15 March 1990.

E. K. HALLAHAN, Hon Minister for Planning.

TOWN PLANNING AND DEVELOPMENT ACT 1928 NOTICE OF REVOCATION OF A TOWN PLANNING SCHEME

City of Canning

Town Planning Scheme No. 9-(Vahland Avenue Scheme)

Ref: 853/2/16/9

Notice is hereby given that the Council of the City of Canning in pursuance of its powers under the Town Planning and Development Act 1928, and the Metropolitan Region Scheme Act 1959, resolved at the Ordinary Meeting of Council held on the 28th day of August, 1989 to revoke Town Planning Scheme No. 9 and the seal of the Municipality was pursuant to that resolution hereunto affixed in the presence of—

> S. W. CLARKE, Mayor. I. F. KINNER, Town Clerk.

Recommended/Submitted for Approval-

S. P. WILLMOTT, for Chairman, State Planning Commission.

Approval granted—

Dated 15 March 1990.

E. K. HALLAHAN, Hon Minister for Planning.

TOWN PLANNING AND DEVELOPMENT ACT 1928 NOTICE OF REVOCATION OF A TOWN PLANNING SCHEME

City of Canning

Town Planning Scheme No. 11-(Armstrong Road)

Ref: 853/2/16/13

Notice is hereby given that the Council of the City of Canning in pursuance of its powers under the Town Planning and Development Act 1928, and the Metropolitan Region Scheme Act 1959, resolved at the Ordinary Meeting of Council held on the 28th day of August, 1989 to revoke Town Planning Scheme No. 11 and the seal of the Municipality was pursuant to that resolution hereunto affixed in the presence of—

> S. W. CLARKE, Mayor. I. F. KINNER, Town Clerk.

Recommended/Submitted for Approval-

S. P. WILLMOTT, for Chairman, State Planning Commission.

Dated 27 February 1990. Approval granted—

Dated 15 March 1990.

E. K. HALLAHAN, Hon Minister for Planning.

TOWN PLANNING AND DEVELOPMENT ACT 1928 NOTICE OF REVOCATION OF A TOWN PLANNING SCHEME City of Canning Town Planning Scheme No. 12

(Riverton Street, Wilson)

Ref: 853/2/16/14

Notice is hereby given that the Council of the City of Canning in pursuance of its powers under the Town Planning and Development Act 1928, and the Metropolitan Region Scheme Act 1959, GOVERNMENT GAZETTE, WA

resolved at the Ordinary Meeting of Council held on the 28th day of August, 1989 to revoke Town Planning Scheme No. 12 and the seal of the Municipality was pursuant to that resolution hereunto affixed in the presence of—

S. W. CLARKE, Mayor. I. F. KINNER, Town Clerk.

Recommended/Submitted for Approval— S. P. WILLMOTT, for Chairman, State Planning Commission. Dated 27 February 1990.

Approval granted—

E. K. HALLAHAN, Hon Minister for Planning.

Dated 15 March 1990.

TOWN PLANNING AND DEVELOPMENT ACT 1928 NOTICE OF REVOCATION OF A TOWN PLANNING SCHEME *City of Canning*

Town Planning Scheme No. 13

(Ionic Street Redevelopment Scheme)

Ref: 853/2/16/15

Notice is hereby given that the Council of the City of Canning in pursuance of its powers under the Town Planning and Development Act 1928, and the Metropolitan Region Scheme Act 1959, resolved at the Ordinary Meeting of Council held on the 28th day of August, 1989 to revoke Town Planning Scheme No. 13 and the seal of the Municipality was pursuant to that resolution hereunto affixed in the presence of—

> S. W. CLARKE, Mayor. I. F. KINNER, Town Clerk.

Recommended/Submitted for Approval-

Dated 27 February 1990. S. P. WILLMOTT, for Chairman, State Planning Commission.

Approval granted—

Dated 15 March 1990.

E. K. HALLAHAN, Hon Minister for Planning.

TOWN PLANNING AND DEVELOPMENT ACT 1928 NOTICE OF REVOCATION OF A TOWN PLANNING SCHEME *City of Canning*

Town Planning Scheme No. 14-(Desford Close, Riverton)

Ref: 853/2/16/12

Notice is hereby given that the Council of the City of Canning in pursuance of its powers under the Town Planning and Development Act 1928, and the Metropolitan Region Scheme Act 1959, resolved at the Ordinary Meeting of Council held on the 28th day of August, 1989 to revoke Town Planning Scheme No. 14 and the seal of the Municipality was pursuant to that resolution hereunto affixed in the presence of—

> S. W. CLARKE, Mayor. I. F. KINNER, Town Clerk.

Recommended/Submitted for Approval-

Dated 27 February 1990. Approval granted—

Dated 15 March 1990.

E. K. HALLAHAN, Hon Minister for Planning.

TOWN PLANNING AND DEVELOPMENT ACT 1928

NOTICE OF REVOCATION OF A TOWN PLANNING SCHEME

City of Canning

Town Planning Scheme No. 15-(Creekview Close, Rossmoyne)

Ref: 853/2/16/16

Notice is hereby given that the Council of the City of Canning in pursuance of its powers under the Town Planning and Development Act 1928, and the Metropolitan Region Scheme Act 1959, resolved at the Ordinary Meeting of Council held on the 28th day of August, 1989 to revoke Town Planning Scheme No. 15 and the seal of the Municipality was pursuant to that resolution hereunto affixed in the presence of—

> S. W. CLARKE, Mayor. I. F. KINNER, Town Clerk.

Recommended/Submitted for Approval-

S. P. WILLMOTT, for Chairman, State Planning Commission.

Dated 27 February 1990. Approval granted—

Dated 15 March 1990.

E. K. HALLAHAN, Hon Minister for Planning.

TOWN PLANNING AND DEVELOPMENT ACT 1928 NOTICE OF REVOCATION OF A TOWN PLANNING SCHEME

City of Canning

Town Planning Scheme No. 22-(Welshpool Industrial Area)

Ref: 853/2/16/22

Notice is hereby given that the Council of the City of Canning in pursuance of its powers under the Town Planning and Development Act 1928, and the Metropolitan Region Scheme Act 1959, resolved at the Ordinary Meeting of Council held on the 28th day of August, 1989 to revoke Town Planning Scheme No. 22 and the seal of the Municipality was pursuant to that resolution hereunto affixed in the presence of—

> S. W. CLARKE, Mayor. I. F. KINNER, Town Clerk.

Recommended/Submitted for Approval-

S. P. WILLMOTT, for Chairman, State Planning Commission. Dated 27 February 1990.

Approval granted—

Dated 15 March 1990.

E. K. HALLAHAN, Hon Minister for Planning.

TOWN PLANNING AND DEVELOPMENT ACT 3928 NOTICE OF REVOCATION OF A TOWN PLANNING SCHEME

City of Canning

Town Planning Scheme No. 26-(Tribute Street Development Scheme)

Ref: 853/2/16/26

Notice is hereby given that the Council of the City of Canning in pursuance of its powers under the Town Planning and Development Act 1928, and the Metropolitan Region Scheme Act 1959, resolved at the Ordinary Meeting of Council held on the 28th day of August, 1989 to revoke Town Planning Scheme No. 26 and the seal of the Municipality was pursuant to that resolution hereunto affixed in the presence of—

> S. W. CLARKE, Mayor. I. F. KINNER, Town Clerk.

Recommended/Submitted for Approval-

Dated 15 March 1990.

S. P. WILLMOTT, for Chairman, State Planning Commission. Dated 27 February 1990. Approval granted—

E. K. HALLAHAN, Hon Minister for Planning.

TOWN PLANNING AND DEVELOPMENT ACT 1928 NOTICE OF REVOCATION OF A TOWN PLANNING SCHEME City of Canning Town Planning Scheme No. 28

(Willcock Street Development Scheme)

Ref: 853/2/16/27

Notice is hereby given that the Council of the City of Canning in pursuance of its powers under the Town Planning and Development Act 1928, and the Metropolitan Region Scheme Act 1959, resolved at the Ordinary Meeting of Council held on the 28th day of August, 1989 to revoke Town Planning Scheme No. 28 and the seal of the Municipality was pursuant to that resolution hereunto affixed in the presence of—

> S. W. CLARKE, Mayor. I. F. KINNER, Town Clerk.

Recommended/Submitted for Approval-

Dated 27 February 1990.

Approval granted—

Dated 15 March 1990.

E. K. HALLAHAN, Hon Minister for Planning.

ERRATUM

METROPOLITAN REGION TOWN PLANNING SCHEME ACT 1959 METROPOLITAN REGION SCHEME—S.33A AMENDMENT APPROVED AMENDMENT

Butler East-Lots 32 and 33, Wanneroo

File: 833-2-30-66.

Whereas an error occurred in the notice appearing under the above heading on page 1255 of Government Gazette No. 20 dated 23 February it is corrected as follows-

Delete "No. 757/33A. File: 833-2-30-66." and insert "No. 752/33A. File: 833-2-30-69."

TOWN PLANNING AND DEVELOPMENT ACT 1928 APPROVED TOWN PLANNING SCHEME

City of Gosnells

Town Planning Scheme No. 17-Huntingdale

Ref: 853/2/25/18.

No. 757/33A.

It is hereby notified for public information, in accordance with section 7 of the Town Planning and Development Act 1928 that the Hon Minister for Planning approved the City of Gosnells, Town Planning Scheme No. 17—Huntingdale on February 16, 1990—the Scheme Text of which is published as a Schedule annexed hereto.

> P. MORRIS, Mayor. G. WHITELEY, Town Clerk.

TOWN PLANNING AND DEVELOPMENT ACT 1928

City of Gosnells

Town Planning Scheme No. 17 Text

Huntingdale

The City of Gosnells under and by virtue of the powers conferred upon it in that behalf by the Town Planning and Development Act 1928 (as amended) hereby makes the following Town Planning Scheme.

INDEX TO SCHEME NO. 17 TEXT

1.0 CITATION

2.0 RESPONSIBLE AUTHORITY

3.0 MAPS

4.0 SCHEME AREA

5.0 GENERAL OBJECTS

6.0 METHOD OF CARRYING OUT OBJECTIVES

7.0 SUBDIVISION

8.0 ROADS 9.0 FILLING, LEVELLING AND FENCING OF LAND **10.0 NATIVE TREES** 11.0 PUBLIC OPEN SPACE 12.0 SCHOOL SITES 13.0 SCHEME COSTS 14.0 PAYMENT OF SCHEME COSTS 15.0 ESTIMATE OF SCHEME COSTS **16.0 VALUATION 17.0 ARBITRATION 18.0 MONEY RECEIVED BY COUNCIL 19.0 FINANCE** 20.0 POWERS OF THE COUNCIL 21.0 ADMINISTRATION OF WORKS AND ACQUISITION OF LAND 22.0 COMPENSATION 23.0 LAND OWNED OR ACQUIRED BY COUNCIL

City of Gosnells Town Planning Scheme No. 17 Huntingdale

1.0 CITATION

This Town Planning Scheme may be cited as the City of Gosnells Town Planning Scheme No. 17 Huntingdale (hereinafter called "the Scheme") and shall come into operation on the publication of notice of the Hon Minister for Town Planning's final approval thereof in the *Government Gazette*.

2.0 RESPONSIBLE AUTHORITY

The Authority responsible for enforcing the observance of the Scheme shall be the Council of the City of Gosnells (hereinafter referred to as "the Council").

3.0 MAPS

The following maps are attached to this text and form part of the Scheme.

- (i) Land Use Map
- (ii) Scheme Map
- (iii) Service Map

4.0 SCHEME AREA

The Scheme area shall apply to the land contained within the inner edge of the hatched black line as shown on the Scheme Map. The said land is hereinafter referred to as "the Scheme Area".

5.0 GENERAL OBJECTS

The general objects of the Scheme are:

- (a) To facilitate and co-ordinate progressive subdivision and development of the land within the Scheme Area.
- (b) To provide adequate vehicular accessibility to and from the Scheme area and to plan suitable roads and pedestrian accessways within the Scheme Area.
- (c) To plan within the Scheme Area and make provision for Public Open Space in accordance with Council's Public Open Space Guidelines.
- (d) To ensure the proper drainage of the roads and of those parts of the Scheme Area which require drainage or other such works.
- (e) To make provision for the creation of drainage reserves and easements.
- (f) To ensure the provision of services such as reticulated water and sewer throughout the Scheme Area.

6.0 METHOD OF CARRYING OUT OBJECTIVES AND LAND REQUIREMENTS

6.1 The Scheme Map forms a basis for subdivision and development of the Scheme Area but the Council may, with the consent of the State Planning Commission, provided that the applicant provides evidence that all adjoining owners have been given 21 days written notice by Certified Mail of the application prior to its submission, permit alterations or variations to the Scheme Map where in its opinion circumstances justify such action, provided that no such alteration or variation shall be permitted if in the opinion of the Council it would impede the subdivision and development of the Scheme as a whole.

6.2 As and when owners of land within the Scheme Area subdivide or develop their land such subdivision or development shall not only be according to a plan which is capable of forming part of an overall plan of subdivision for the Scheme Area but shall also comply with the conditions of development for the Scheme Area as contained within the Scheme.

6.3 All land that is necessary for the provision of Roads, Road Widening, Drain Reserves, Footways/Cycleways and Public Open Space shall be provided by the owners under the terms of this Scheme and in accordance with the Scheme Map.

6.4 Where an owner of land within the Scheme Area wishes to subdivide his land he shall transfer to the Crown free of charge all land required for Roads and Footways within his subdivision and 10% of the total area of his land for Public Open Space, or such other area of his land as is designated on the Scheme Map for Public Open Space. With the approval of the State Planning Commission the land may be transferred to the Council in fee simple.

6.5 The Council may, at its discretion, acquire any land required for Scheme purposes ahead of subdivision development either by negotiation or resumption or partly by one method and partly by the other.

7.0 SUBDIVISION

7.1 An owner of land within the Scheme Area who desires to subdivide his land either alone or in conjunction with other owners shall submit a plan of proposed subdivision to the State Planning Commission as required by the Town Planning and Development Act 1928 (as amended).

8.0 ROADS

8.1 Where a proposed subdivision as shown on the Scheme Map creates lots fronting a constructed road or an unconstructed road, then the construction and drainage to Council's specifications of that road shall be at the expense of the owners of the land abutting that road unless the road is a Scheme Road as specified in clause 13.1 in which case the provisions relative to Scheme Costs shall apply.

8.2 Subject to the following clauses all new roads within the Scheme Area shall be constructed and drained at the expense of the owner of the land therein and each owner shall when subdividing his land make the land available for the roads and pay the cost of the construction and drainage of the roads within the land owned by him.

8.3 The Council may construct and drain any subdivisional roads within the Scheme Area and acquire the land necessary for that purpose. If the Council shall do so prior to the subdivision of the lands adjoining such roads the costs of the construction and drainage of the said road and all compensation and other costs consequent upon the acquisition of the land shall be paid to the Council by the respective owners of land in accordance with the foregoing provisions as and when they subdivide their land.

8.4 If an owner shall subdivide his land and if he or his predecessors in title shall have claimed or shall have been paid compensation by reason of the resumption by the Council of the land for a new road within the Scheme Area he shall before the approval of his plan of subdivision release the Council from the payment of compensation or if payment has been made by the Council then the owner shall refund to Council the amount of compensation plus interest calculated at the rate specified within sub-clause 13.3(a) herein paid by it to him or his predecessors in title as the case may be.

8.5 In cases where the situation of a new road within the Scheme Area is such that it would be fair and equitable that the owners of adjoining land should each contribute to the cost of the construction or drainage of that road and apportion the value of the land made available for roads and such owners are unable to agree upon the amount (if any) payable by each of them the amount (if any) payable by each owner shall be determined by arbitration in the manner hereinafter provided.

9.0 FILLING, LEVELLING AND FENCING OF LAND

9.1 All filling and levelling of land and other earth works necessary for subdivision shall be carried out by or at the expense of the owner whose land is being subdivided.

9.2 All lots with side or rear boundaries abutting Warton Road, Southern River Road, Huntingdale Road and Garden Street will be provided, at the subdivider's cost, with uniform fencing (to a minimum standard of capped asbestos sheeting attached to brick piers at a 6m spacing) along the common boundary with the abovementioned roads.

10.0 NATIVE TREES

10.1 So far as is practicable and consistent with the economic subdivisional development of land, existing trees and shrubs are to be retained. The Council may mark specific trees or groups of trees and these trees are to be retained unless approval is given by Council, in writing, for their removal.

11.0 PUBLIC OPEN SPACE

11.1 The land shown on the Scheme Map as "REGION OPEN SPACE" does not form part of the Scheme responsibility and may be acquired by separate negotiation by the State Planning Commission.

11.2 The land designated Public Open Space on the Scheme Map is to be reserved for Public Recreation.

11.3 The Council may as and when it deems fit acquire the said lands designated Public Open Space or any parts thereof whether by purchase or resumption or partly by one method and partly by the other.

11.4 Each owner of land within the Scheme Area, when subdividing his land and subject as hereinafter provided, shall vest in the Crown or, with approval of the State Planning Commission, transfer to the Council all the land shown as Public Open Space within the parcel(s) of land being subdivided by him, or such other areas as the Commission requires.

11.5 If the owner or a previous owner of a parcel or parcels of land the subject of subdivision has as a condition of a previous subdivision transferred to Council land for public open space, then the area of land required to be transferred to the Council under Clause 11.4 shall be reduced to the extent that the contribution does not exceed 10% of the original gross area.

11.6 If, within a parcel of land the subject of subdivision, the Scheme requires either no Public Open Space, or requires a lesser amount than the normal 10% provision, the Council and the owner shall agree on a land transfer or a cash equivalent, or a combination of land and cash, so that the owners contribution equals one tenth of the value of the land the subject of the subdivision.

11.7 If the Council purchases or has purchased, compulsorily or otherwise, land within the Scheme Area for the purposes of public open space it shall be reimbursed, at a market value at the time of reimbursement, and all costs paid by it from monies received in lieu of public open space contributions, provided that the total area of land provided for public open space is not less than ten percent of the gross subdivisible scheme area.

11.8 If within a parcel of land the subject of subdivision and development more than one-tenth is required by the Scheme for Public Open Space the Council shall pay to the Owner by way of compensation the value of the land exceeding the said one-tenth. If the Council and the owner so agree the Council may transfer to the said owner other land in or near the Scheme area either owned by the Council or acquired by it for that purpose to compensate him for the land in excess of the said one-tenth required by the Scheme in which case the amount payable by the Council to the Owner shall be reduced accordingly.

11.9 If the Council shall have compulsorily purchased land for Public Open Space or roads drainage purposes it shall be reimbursed all compensation and costs paid by it from money received by it from the sale of land or under preceding clauses hereof and upon the owner from whom the land was compulsorily purchased subdividing his land the value of one-tenth of his land to be made available for Public Open Space or other scheme purposes hereunder shall be assessed on the basis that such land had not been compulsorily purchased.

12.0 SCHOOL SITES

12.1 The parcels of land shown on the Scheme Map as 'Primary School' and 'School Site(s)' are reserved for that purpose by the Scheme and the Ministry of Education will be responsible for their acquisition if required.

13.0 SCHEME COSTS

13.1 The costs or estimated costs of the following items are hereinafter referred to as "Scheme Costs."

- (i) Any costs or expenses incurred by Council in the preparation, adoption, administration, conduct, management and development of the Scheme including consultants' fees.
- (ii) All compensation payable and all the costs and expenses of determining and settling compensation in respect of matters under the Scheme.
- (iii) The cost of the acquisition of any land within the Scheme Area for Scheme purposes in the event of such land being acquired other than by resumption.
- (iv) "Drainage Headworks" as described in Clause 13.4
- (v) (a) The costs of the upgrading, construction and drainage to the satisfaction of Council, for those roads or portions thereof as shown as Scheme Roads on the Services Map.
 - (b) The cost of constructing a pedestrian accessway/cycleway in the verge on one side of the roads within the Scheme Area as shown on the Services Map.
 - (c) The cost of road treatment and closures as shown on the services map.
 - (d) The cost of developing and landscaping drainage compensating basins.
- (vi) The relocation of any existing services caused by Scheme Works.
- (vii) Any interest charges on monies raised by Council for the purpose of the Scheme.

13.2 (i) In the event of a landowner providing funds or constructing works after the date of the resolution to prepare the Scheme in respect of any Scheme works including the extension of any main drain, to serve and expedite development in the Scheme Area PROVIDED THAT the cost of such works would otherwise be a Scheme Cost, and that the landowner complies with the Scheme and pays Scheme Costs as outlined within the preceding clause in full, the Council may reimburse the original subdivider from Scheme funds as and when funds are available plus interest at the rate specified within provision 13.3(a) to the extent that it considers to be fair and equitable and include such sum in Scheme Costs PROVIDED THAT such reimbursement shall not exceed an amount which represents the proportion of such works which would not be the landowner's costs under the Scheme.

(ii) With reference to sub-clause 13.2. (i) above, in the event that the subject landowner receives subdivisional approval or completes subdivision prior to gazettal of the final approval of the Scheme and has not made full payment for Scheme Costs as outlined within Clause 13 then any reimbursement will be calculated only on the expenditure on Scheme Works which exceeds the total Scheme Cost payable if subdivision had occurred after gazettal of final approval of the Scheme.

13.3 The amount for Scheme Costs shall be calculated at the time of total payment or revised at the time of pro-rata payments and shall be the lesser of:

- (a) the actual costs of the works compounded annually at 10% as an inflationary factor.
- (b) the estimated costs of the works at the time of full or part payment determined by an independent expert and in default of agreement, by arbitration.

13.4 DRAINAGE HEADWORKS

The cost of construction and laying of the drain lines, compensating basins and outfalls as shown on the Services Map.

13.5 The cost of establishing drainage basins.

14.0 PAYMENT OF SCHEME COSTS

14.1 Subject to the provisions of this Scheme each owner shall, prior to the final approval by the State Planning Commission to the subdivision of his land, pay to the Council an amount which bears the same proportion to the total Scheme Costs as the area of the owner's land being subdivided bears to the whole of the land that is privately owned within the Scheme Area and this may be expressed on a lot basis.

14.2 A contribution of Scheme Costs is not required from the Ministry of Education for School sites, nor the owner of Lots 1591 and/or 1592 if these lots are used for school purposes.

The Ministry of Education and/or the owner of any property used for school purposes will pay the following contribution to abutting subdividers:

- (i) half cost of all new perimeter roads around the school site;
- (ii) half cost of new water mains adjoining the school site;
- (iii) half the cost of any new mains for sewerage, drainage and stormwater disposal continuous to the boundary of the school site and the full cost of any contiguous extension mains.

14.3 If an owner disagrees with Council's determination of his proportion of Scheme Costs the matter may be determined by arbitration, in the manner specified in Clause 17, providing that the owner notifies Council that he wishes to take the matter to arbitration within 30 days of receiving notice of his costs.

14.4 If Scheme Costs have not been paid in accordance with Clause 14.1 hereof and Council has expended a sum of money for any items of Scheme Costs, it shall be entitled to charge interest on the sum of money expended at the rate negotiated by Council to fund the Scheme.

15.0 ESTIMATE OF SCHEME COSTS

15.1 If any of the items of Scheme costs have not been paid or ascertained prior to the State Planning Commission's final approval of a Plan or Diagram of Survey for a parcel of land they may be estimated by the Council. Such estimate may be revised from time to time and the owners advised accordingly. The owners will be responsible for the payment of any additional monies as and when required by Council prior to the State Planning Commission final approval of a Plan or Diagram of Survey.

16.0 VALUATION

16.1 Where it is necessary to ascertain the value of any land for the purpose of the Scheme, the value shall be assessed by the Chief Valuer of the Valuer General's Office, one of his officers or such other valuer being a member of the Australian Institute of Valuers (Inc) as Council determines. 16.2 If an owner objects to the value so determined, he may give notice of such objection to the Council within twenty-eight (28) days after having been informed of the said value. If the valuer does not agree to change the value to a figure acceptable to the owner, the value shall be determined by arbitration.

16.3 When it becomes necessary to make a valuation by reason of an application for consent to a subdivision or development, the costs of the valuation shall be paid by the person making the application.

16.4 If a valuation made by the valuer shall be changed as the result of an objection the valuer may reconsider the values placed on the other land and make such revaluations as he considers just and equitable. The owners affected by such revaluation shall forthwith be notified of any change in value.

17.0 ARBITRATION

Any dispute or difference between the owners or an owner or owners and Council (except where there is a right of appeal to the Hon Minister for Town Planning) as to their respective rights under the Scheme and any matter which by the terms of this Scheme may be determined by arbitration may be referred to the arbitration of a single arbitrator in the manner provided by the Arbitration Act 1895, or any statutory modification thereof for the time being in force and if the parties fail to agree upon any one single arbitrator he will be nominated by the President of the Australian Institute of Valuers (Inc) WA Division. The Arbitrator shall allocate costs in the dispute.

18.0 MONEY RECEIVED BY COUNCIL

The Council shall establish a Scheme Fund separate to its general revenue for the sole purpose of receiving all contributions to Scheme Costs required to be paid to the Scheme and for paying for the various services and Improvements strictly in accordance with this Text.

19.0 FINANCE

19.1 The Council may if it so desires, raise loans or provide funds from other sources for the purpose of providing the finance necessary for the implementation of the Scheme.

19.2 In the event of money received by Council pursuant to the provisions of the Scheme being greater than the amount necessary to repay any loans and interest thereof or other money to carry out the general objects of the Scheme, the balance thereof shall be applied by the Council in further improvements and facilities within or near the Scheme Area.

20.0 POWERS OF THE COUNCIL

20.1 In carrying out the provisions of the Scheme the Council shall have the following powers and authorities subject to the arbitration provisions of Section 18:

- (a) To enter and inspect any land within the Scheme Area and to carry out works either by itself, its agents, employees or nominees that are pertinent to the Scheme.
- (b) To make arrangements with the owners or occupiers of the land within the Scheme Area in respect of any matters affecting the Scheme.
- (c) To make arrangements with the Water Authority of Western Australia or any other Government instrumentality concerning any matters relating to the Scheme.
- (d) To enter into agreements with purchasers or prospective purchasers or prospective occupiers of land within the Scheme Area.
- (e) To purchase, develop and sell land within the Scheme Area.
- (f) If any owner of land within the Scheme Area does not proceed with the subdivision and development of his land in accordance with the terms of the Scheme, and his failure to do so in the opinion of the Council, will unduly delay or impede the completion of the Scheme or the subdivision and development of the Scheme Area, or any part thereof, the Council shall notify the owner of its opinion, and may resume or purchase the land of such owner or any part thereof, and proceed with the subdivision and development of such land in accordance with the provisions of the Scheme.
- (g) In the event of the Council exercising its powers under paragraph (f) hereof, it shall have all the powers of the owner in the subdivision development and disposal of the Land acquired by it. If the land shall have been resumed, and the owner had not been paid compensation for the resumption of his land the Council shall, before selling the land so subdivided and developed, offer the new lots to the owner from whom the land was resumed upon his paying to the Council all costs and expenses consequent upon the operation of the Scheme, the resumption, subdivision and development of the said land, and upon his releasing Council from all claims for compensation in respect of such resumption.

The said offer shall be made in writing, and if not accepted within one calendar month of the service thereof, the Council may proceed with the sale of the subdivided lots. All money received by it from such sale shall be applied by the Council firstly in payment of all costs consequent upon such subdivision and the operation of the Scheme, and secondly in payment of all compensation in respect of the said land. The balance (if any) of such money will be retained by the Council and the Council will make good any deficit. An offer may be served by registered post, sent to the owner at his address in the rate book of the Council, and shall be deemed to have been served forty-eight (48) hours after posting.

- (h) If the offer mentioned in paragraph (g) hereof be not accepted, the Council may retain all or any part of the said land, but if it does so, it shall be responsible to pay all costs of the subdivision of the said land including Scheme costs and compensation for its resumption not paid from the proceeds of the sale.
- (i) The Council may resume any land within the Scheme area for Scheme purposes, or in order to make it available for a particular use shown in the Scheme Map in cases where the owner thereof will not agree to make the land available for that purpose in accordance with the provisions of the Scheme.
- (j) To dispose of any lot or lots to which it becomes entitled, whether under paragraphs (f) or (i) hereof or otherwise upon such terms and conditions as it may think fit and without limiting the generality of the foregoing provisions of this paragraph the Council may sell the lots singularly or in groups and subject to or with the benefit of easements.
- (k) Extend the time within which payments are to be made to the Council and agree to the securing of such payments.
- (1) To raise loans and/or to establish separate funds for any matters appertaining to the Scheme.
- (m) Make payments on accounts of any of the matters referred to in Clause 13 hereof.

21.0 ADMINISTRATION OF WORKS AND ACQUISITION OF LAND

21.1 Twenty-eight (28) days written notice is hereby prescribed as the notice to be given pursuant to Section 10 of the Town Planning and Development Act 1928. Any expenses incurred by the Council under the said Section may be recovered from the person in default as a simple contract debt in such Court of Jurisdiction as is competent to deal with the amount of the claim.

21.2 The Council may at any time exercise the powers conferred by Section 13 of the said Act.

21.3 In this Scheme the word 'lot' has the meaning given to it by the Town Planning and Development Act 1928, but does not include a lot on a Strata Plan.

22.0 COMPENSATION

22.1 Claims for compensation by reason of the coming into operation of the Scheme shall be made within six months of the date of the Scheme's final gazettal.

22.2 If an owner shall claim compensation for the resumption from him of land to be used as a road or for drainage purposes there shall be set off against the amount of compensation payable to him, the amount by which the value of the remainder of his land has been or will be increased by the construction of the roads or drainage within the Scheme Area and by the operation of the Scheme.

22.3 If an owner shall subdivide his land and if he or his predecessors in title shall have claimed or shall have been paid compensation by reason of the resumption by the Council of the land for a new road within the Scheme Area he shall, before the approval of his plan of subdivision, release the Council from the payment of compensation or if payment has been made by the Council then the owner shall refund to the Council the amount of compensation paid to it by him or his predecessor in title as the case may be.

23.0 LAND OWNED OR ACQUIRED BY THE COUNCIL

All or any of the land now owned by or subsequently acquired by the Council within or near the Scheme Area may be used by the Council for any purposes appropriate to the Scheme. If such purpose is one for which an owner is required to make land available, or for which land may be acquired by the Council pursuant to this Scheme the Council shall be compensated for the value of the land so used by the Council. If the Council shall subdivide or develop any land owned by it, the provisions of this Scheme shall apply to the Council.

Adopted by resolution of the Council the City of Gosnells at the ordinary Meeting of the Council held on 20 December 1988.

P. MORRIS, Mayor. G. WHITELEY, Town Clerk.

Adopted for final approval by resolution of the City of Gosnells at the Ordinary Meeting of the Council held on 25 July 1989.

The Common Seal of the City of Gosnells was hereunto affixed by authority of a resolution of the Council in the presence of:

P. MORRIS, Mayor. G. WHITELEY, Town Clerk.

Recommended/Submitted for final approval-

JOHN F. FORBES, For Chairman, State Planning Commission. Dated 5 February 1990.

Final approval granted—

Dated 16 February 1990.

PAM BEGGS, Hon Minister for Planning.

Police

POLICE ACT 1892 POLICE AUCTION

Under the provisions of the Police Act 1892-1983, unclaimed, stolen and found property will be sold by public auction at the Property Tracing Section, Police Complex, Clarkson Road, Maylands, on Tuesday April 24, 1990 at 9.00 am.

Auction to be conducted by Mr K. Treloar, Government Auctioneer.

B. BULL, Commissioner of Police.

POLICE ACT 1892 POLICE AUCTION

Under the provisions of the Police Act 1892-1983, unclaimed, stolen bicycles will be sold by public auction at the Automotive Services Branch, Summers Street, East Perth, on Tuesday April 10, 1990 at 9.00 am.

Auction to be conducted by Mr K. Treloar, Government Auctioneer.

B. BULL, Commissioner of Police.

RACING AND GAMING

SUMMARY OF LIQUOR LICENSING APPLICATIONS

The following is a summary of applications received under the Liquor Licensing Act 1988 and required to be advertised. Any person wishing to obtain more details about any application, or about the objection process, should contact the Liquor Licensing Division, 1st Floor, Hyatt Centre, 87 Adelaide Terrace, Perth (telephone: 425 1888), or consult a solicitor or relevant industry organisation.

App. No.	Applicant	Nature of Applicant	Last Day for Objections
Transfer	of Licence		
232	Donna Marie Nala- praya	Transfer of T'Adelphia Taverna, Francis Street Perth, Restaurant Licence from Vasilios Christo-	24 March 90
233	Glenkay Pty Ltd	poulos. Transfer of Special Facility Licence of Karonie Gold Joint Venture from Freeport-McMoron	30 March 90
234	Leinster Recreation Association Pty Ltd	Transfer of Liquor Store Licence of Woolworths Supermarket-Leinster from Seltrust Mining Corporation and Mt Isa Mining	23 March 90
235	Goodeve Pty Ltd	Transfer of Hotel Licence known as Federal Hotel-Kalgoorlie from Rochefort Holdings Pty Ltd	2 April 90
236	Zano Holdings Pty Ltd	Transfer of Tavern Licence known as The Hare and Hound, 99 Cambridge St, Leederville from GMD Investments Pty Ltd	29 March 90
237	Harold Hilton Christensen	Transfer of Tavern Licence known as the Sea- bird Tavern, Seabird from Mickapawen Pty Ltd	30 March 90
238	Inkblue Pty Ltd	Transfer of Hotel Licence known as Yarloop Hotel from Peter Wayne Glass	27 March 90
239	Atlis Holdings Pty Ltd	Transfer of Hotel Restricted Licence known as the Bay Chateau, 166 Mounts Bay Road, Perth from Makori Pty Ltd	29 March 90
240	Tapiris Pty Ltd	Transfer of Liquor Store Licence known as North Fremantle Cellars from Anthony Francis	30 March 90
241	Baseoak Pty Ltd	Buhagiar Transfer of Hotel Licence known as Bridgetown	31 March 90
242	Peter James Burchett	Hotel from Craig John Stanley Transfer of Tavern Licence known as Fairway Tavern Wembley from James Owen Howlett	24 March 90
New Lice	ence		
72A	Kente Pty Ltd	Special Facility Licence Cadjebut Canteen, Cad- jebut	10 April 90
92B	Morley Amateur Cricket Club	Club Restricted Licence R A Cook Reserve, Bedford	10 April 90
93B	Fictile Pty Ltd	Restaurant-Simons Restaurant, 73 Francis Street, Northbridge	10 April 90
Alteration	ns to Conditions		
328/89	Spotless Catering Services Ltd	Variation of conditions relating to the Goldworthy Canteen, Goldsworthy to grant an Indefinite Extended trading permit to the bar at Port Hedland Airport	N/A
329/89	Spotless Catering Services Ltd	Variation of conditions relating to the Hillview Lodge, Tom Price to grant an Indefinite Ex- tended Trading Permit to include the cocktail	N/A
331/89	Royal Australian Air Force Associa- tion	bar area, lodgers room and pool area Variation of conditions relating to the Royal Australian Air Force Association, Bullcreek to include on their Extended Trading permit No. 348 Voluntary Organisation Lions Club of Boor- agoon (Inc) for meetings every second and fourth Tuesday of each month between 6.00 pm and	N/A
332/89	York Bowling Club Inc	10.00 pm Variation of conditions relating to the York Bowling Club, York to change trading hours to Tuesday-Thursday 11.00 am - 11.00 pm, Friday and Saturday 12.00 md - 12.00 mn and Sunday 10.00 am - 10.00 pm	N/A

App. No.	Applicant	Nature of Applicant	Last Day for Objections
334/89	Collie Italian Club Inc	Variation of conditions relating to the Collie Italian Club, Collie to change trading hours for Sunday to 10.00 am - 10.00 pm	N/A
335/89	Mustard Catering	Variation of conditions relating to the Cottesloe Civic Centre, Cottesloe to grant an Indefinite Extended Trading Permit to include the sunken lawn.	N/A
336/89	Halka Pty Ltd	Variation of conditions relating to M V Perth, Perth to include amendment f the last two lines of the trading conditions by adding "and restau- rant licence" immediately following the words "packet licence"	N/A
337/90	Kente Pty Ltd	Variation of conditions relating to Tuckers Country Restaurant, Karratha to grant an In- definite Extended Trading Permit to include Cadjebut Canteen	N/A
338/89	Muresk Social	Variation of conditions relating to the Muresk Social Club, Northam to change their trading hours for Sunday to 4.00 pm-9.00 pm	N/A
330/89	Mt Lawley District Cricket Club Inc	Application for alterations of a Club Restricted Licence in respect of the Mt Lawley District Cricket Club, Dianella to include the enlarge- ment of kitchen and bar areas and to enlarge current glass area	N/A
333/89	Matilda Bay Brew- ing	Application for the redefinition of a Hotel Licence in respect of the Brass Monkey, North- brige to exclude an area on the first floor of approximately 88m ² . Referred to as bar 5 on the plans	N/A
339/89	Mandurah Offshore Fishing Club Inc	Application for the redefinition of a Club Licence in respect of Mandurah Offshore Fishing Club Inc, Mandurah to include the extension of din- ing, kitchen, office, lounge and fishermans bar to undercroft, construct a pergola and alter the main entrance	N/A
340/89	Landkey Pty Ltd	Application for the alteration of a Special Facil- ity Licence in respect of the Hyatt Regency Perth, to include the upgrading and refurbish- ment of the atrium bar, lobby lounge and Lan- gley Restaurant	N/A
341/89	Mines and Norse- man Workers Club Inc	Application for the redefinition of a Club Licence in respect of the Mines and Norseman Workers Club Inc, Norseman to include the alteration and redefinition of bar/coolroom, kitchen, stores and additions of toilets and entry	N/A

This notice is published under section 67(5) of the Liquor Licensing Act 1988.

G. B. AVES, A/Director of Liquor Licensing.

Registrar General

BIRTHS, DEATHS AND MARRIAGES ACT 1961 APPOINTMENT

Under Section 6 of the Registration of Births, Deaths and Marriages Act 1961

It is hereby notified, for general information Mr Warren James Southwell has been appointed as District Registrar of Births, Deaths and Marriages for the Port Hedland Registry District to maintain an office at Port Hedland during the absence on leave of Mr R. W. Stevenson. This appointment dated from 9th April 1990. Dated 14 March 1990.

P. R. MANNING, Acting Registrar General.

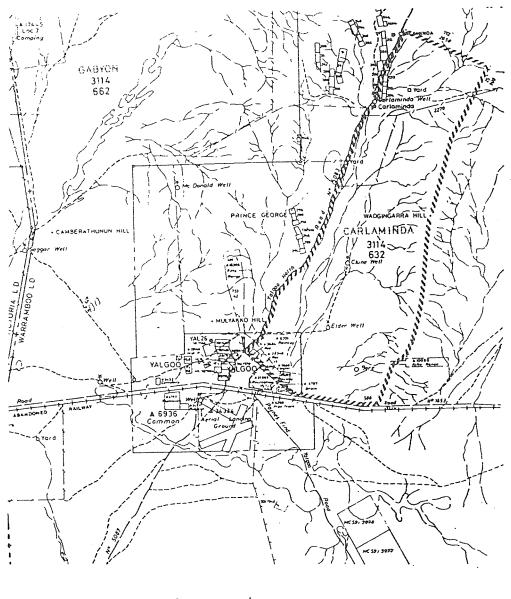
WATER AUTHORITY

COUNTRY AREAS WATER SUPPLY ACT 1947 Yalgoo Water Reserve ORDER IN COUNCIL

File A23046.

Whereas it is enacted by section 9 (1) (a) of the Country Areas Water Supply Act 1947, that the Governor may, by Order in Council, constitute and define the boundaries of any water reserve and give to the water reserve such name or designation as may be directed by the Order in Council, now, therefore the Governor, acting by and with the advice and consent of the Executive Council does hereby constitute the water reserve as delineated and shown with symbolised boundary *IIIIIIIIII* on Water Authority of Western Australia Plan BW53 depicted below and assign the name Yalgoo Water Reserve thereto.

G. PEARCE, Clerk of the Council.



nao CLERK OF THE EXECUTIVE COUNCIL

1 3 MAR 1990



GOVERNMENT GAZETTE, WA

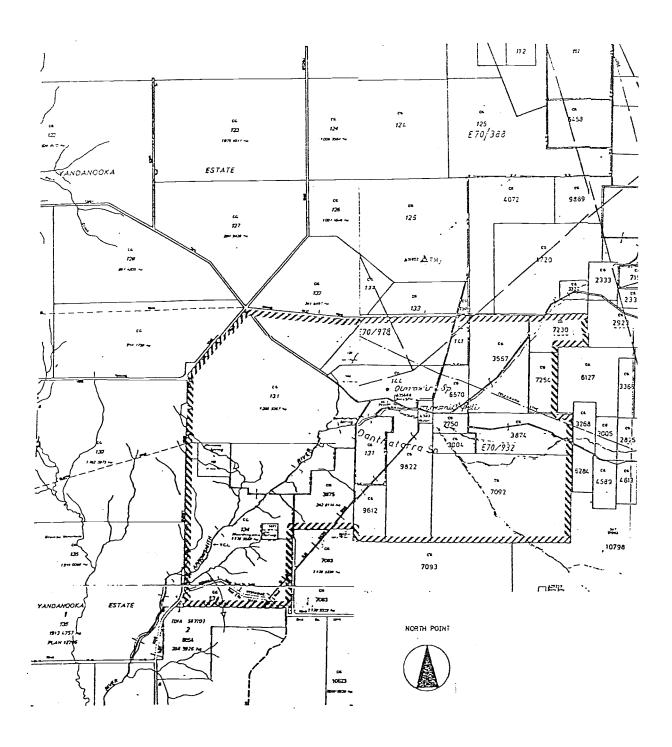
COUNTRY AREAS WATER SUPPLY ACT 1947

Arrowsmith Water Reserve ORDER IN COUNCIL

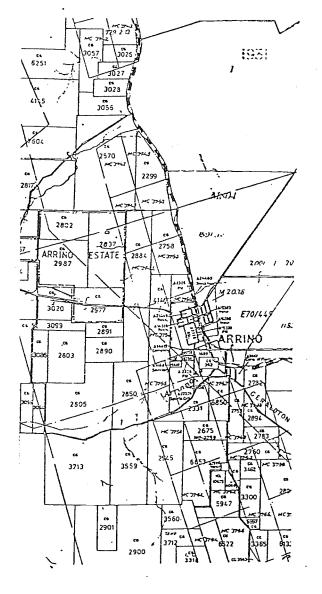
File A23037.

Whereas it is enacted by section 9 (1) (a) of the Country Areas Water Supply Act 1947, that the Governor may, by Order in Council, constitute and define the boundaries of any water reserve and give to the water reserve such name or designation as may be directed by the Order in Council, now, therefore the Governor, acting by and with the advice and consent of the Executive Council does hereby constitute the water reserve as delineated and shown with symbolised boundary

G. PEARCE, Clerk of the Council.



.



. •

1 0 1 2 3 4 5 kilonetros

*////////////// BOLHOARY OF APPOWSWITH WATER RESERVE

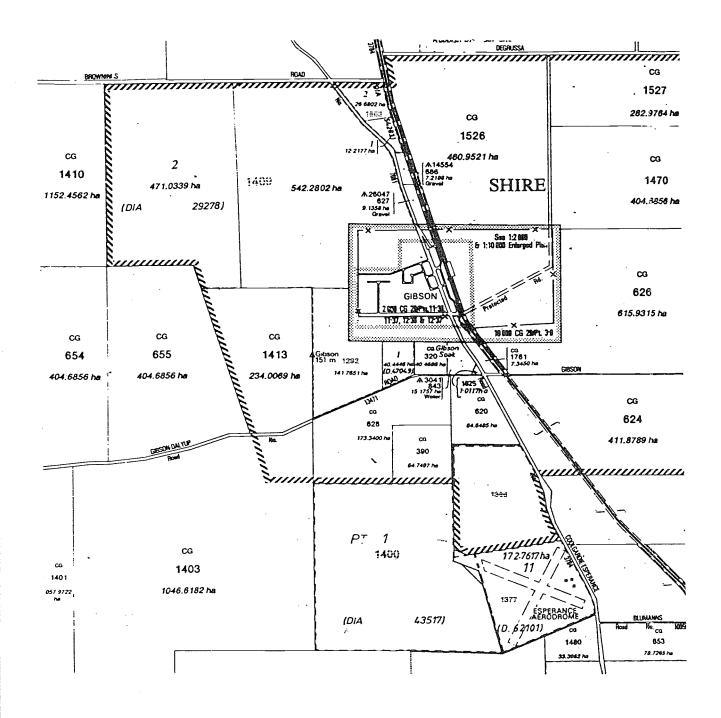
. CLERK OF THE EXECUTIVE COUNCIL 1 3 MAR 1990

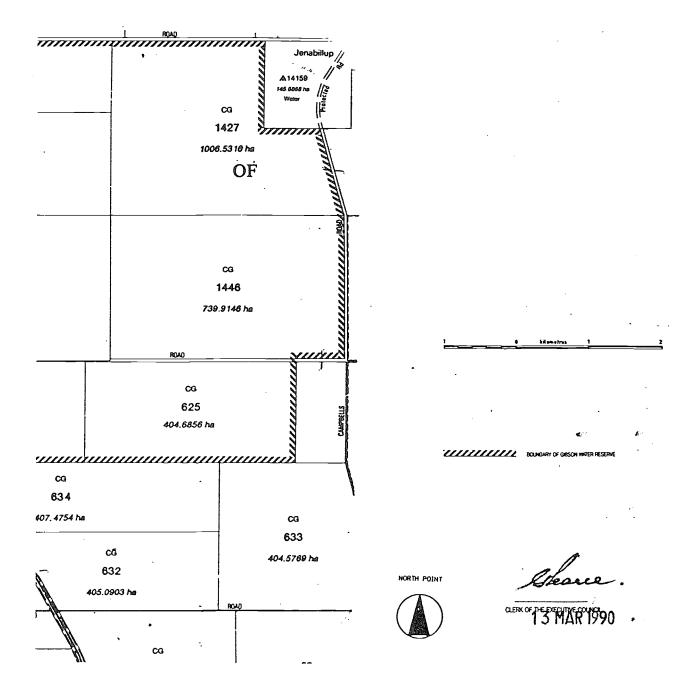
Gibson Water Reserve ORDER IN COUNCIL

File A23092.

Whereas it is enacted by section 9 (1) (a) of the Country Areas Water Supply Act 1947, that the Governor may, by Order in Council, constitute and define the boundaries of any water reserve and give to the water reserve such name or designation as may be directed by the Order in Council, now, therefore the Governor, acting by and with the advice and consent of the Executive Council does hereby constitute the water reserve as delineated and shown with symbolised boundary **COUNTING ON WATER** Authority of Western Australia Plan BW78 depicted below and assign the name Gibson Water Reserve thereto.

G. PEARCE, Clerk of the Council.



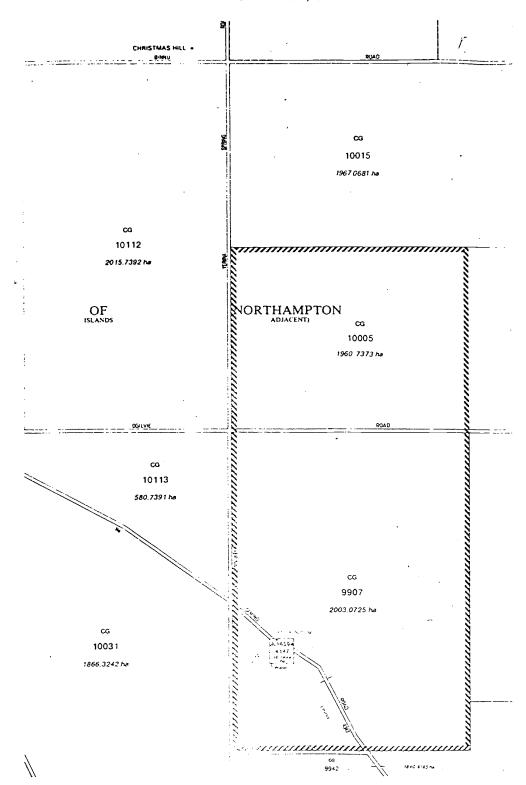


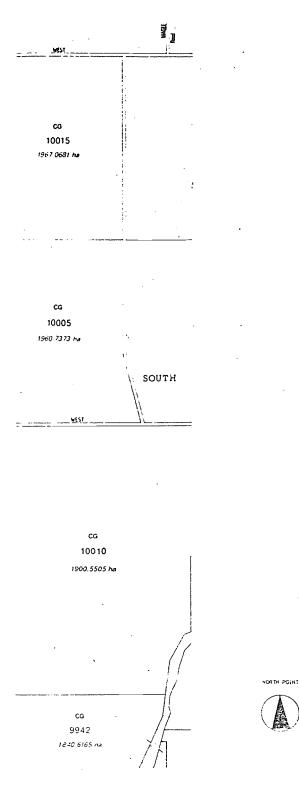
Yerina Spring Water Reserve ORDER IN COUNCIL

File A23036.

Whereas it is enacted by section 9 (1) (a) of the Country Areas Water Supply Act 1947, that the Governor may, by Order in Council, constitute and define the boundaries of any water reserve and give to the water reserve such name or designation as may be directed by the Order in Council, now, therefore the Governor, acting by and with the advice and consent of the Executive Council does hereby constitute the water reserve as delineated and shown with symbolised boundary **LILIPITER** on Water Authority of Western Australia Plan BW60 depicted below and assign the name Yerina Spring Water Reserve thereto.

G. PEARCE, Clerk of the Council.





CLEAK OF THE EXECUTIVE COUNCIL . 13 MAR 1990

WIIIIII wax

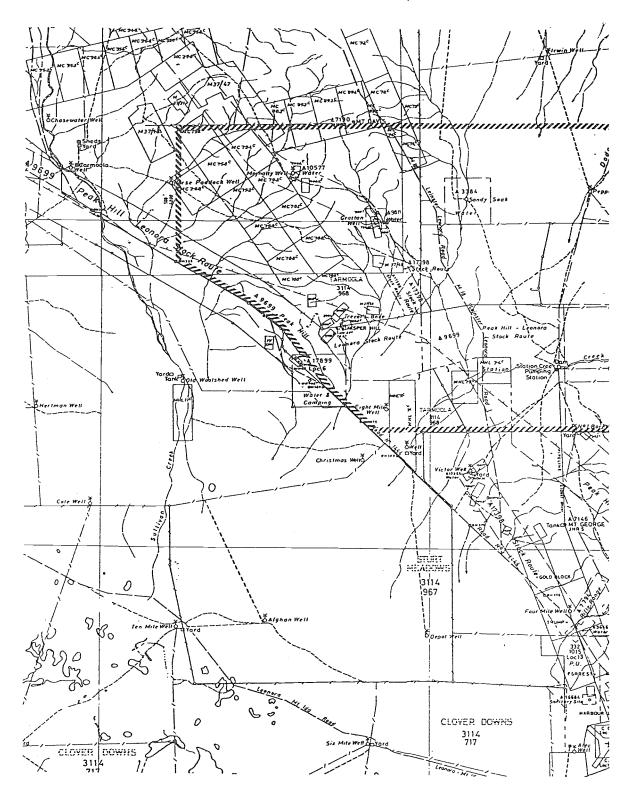
WAY OF 15

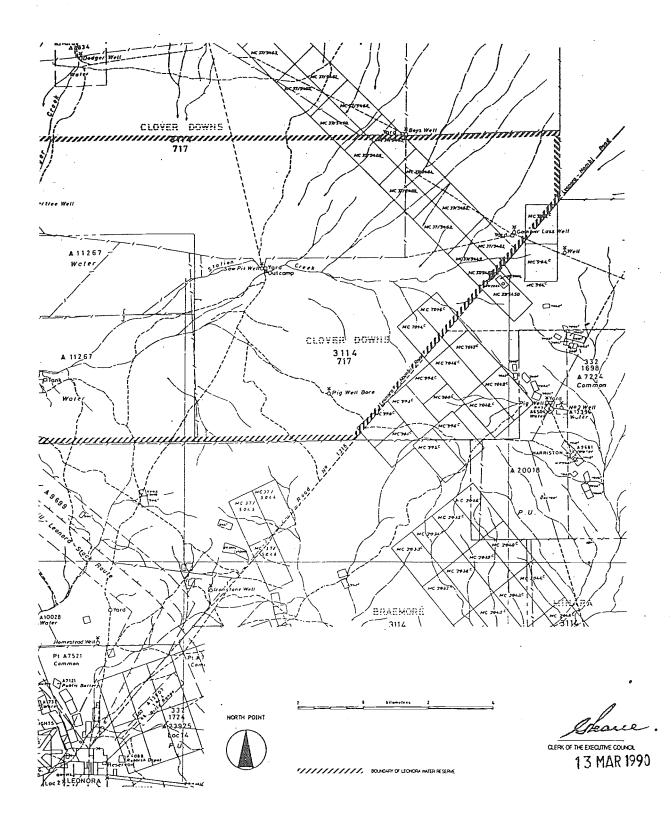
Leonora Water Reserve ORDER IN COUNCIL

File A23091.

Whereas it is enacted by section 9 (1) (a) of the Country Areas Water Supply Act 1947, that the Governor may, by Order in Council, constitute and define the boundaries of any water reserve and give to the water reserve such name or designation as may be directed by the Order in Council, now, therefore the Governor, acting by and with the advice and consent of the Executive Council does hereby constitute the water reserve as delineated and shown with symbolised boundary **MARTIMENT ON** Water Authority of Western Australia Plan BW79 depicted below and assign the name Leonora Water Reserve thereto.

G. PEARCE, Clerk of the Council.





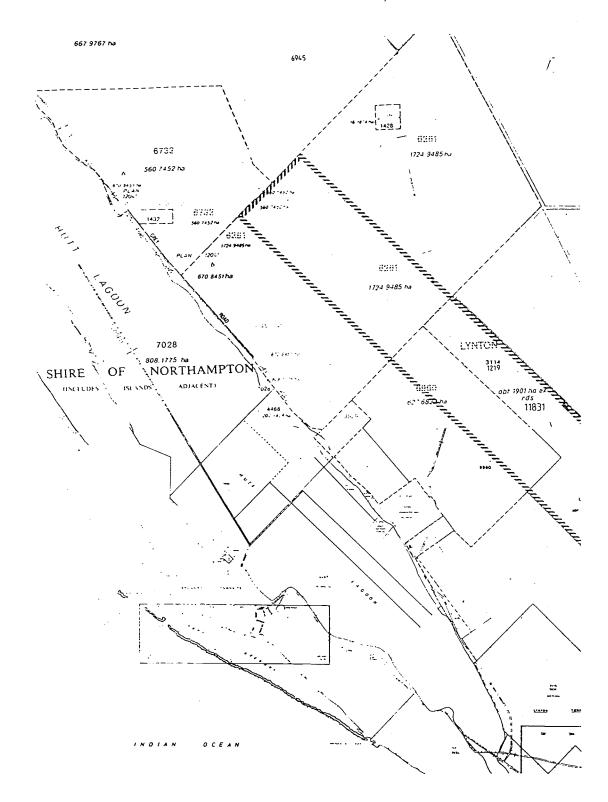
Port Gregory Water Reserve

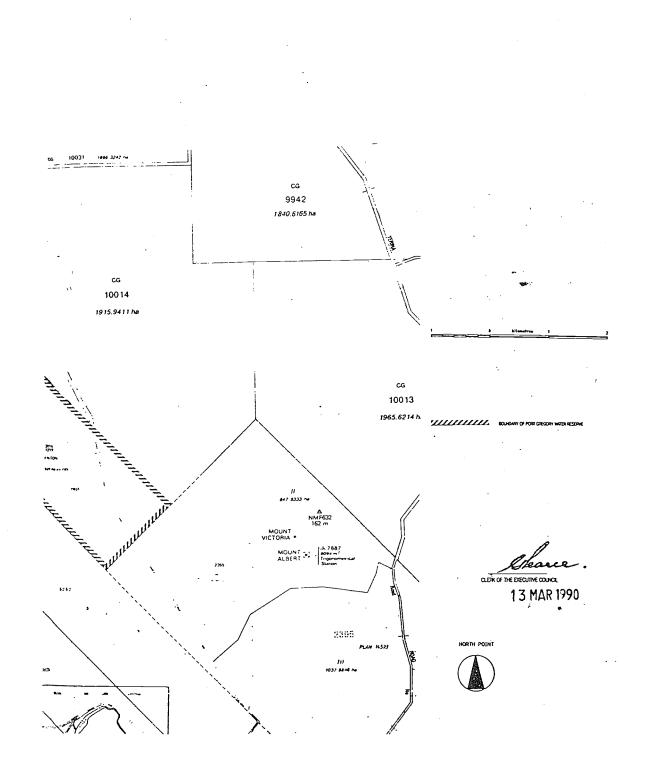
ORDER IN COUNCIL

File A23035.

Whereas it is enacted by section 9 (1) (a) of the Country Areas Water Supply Act 1947, that the Governor may, by Order in Council, constitute and define the boundaries of any water reserve and give to the water reserve such name or designation as may be directed by the Order in Council, now, therefore the Governor, acting by and with the advice and consent of the Executive Council does hereby constitute the water reserve as delineated and shown with symbolised boundary **EXECUTEDENTIFICATION** Water Authority of Western Australia Plan BW71 depicted below and assign the name Port Gregory Water Reserve thereto.

G. PEARCE, Clerk of the Council.

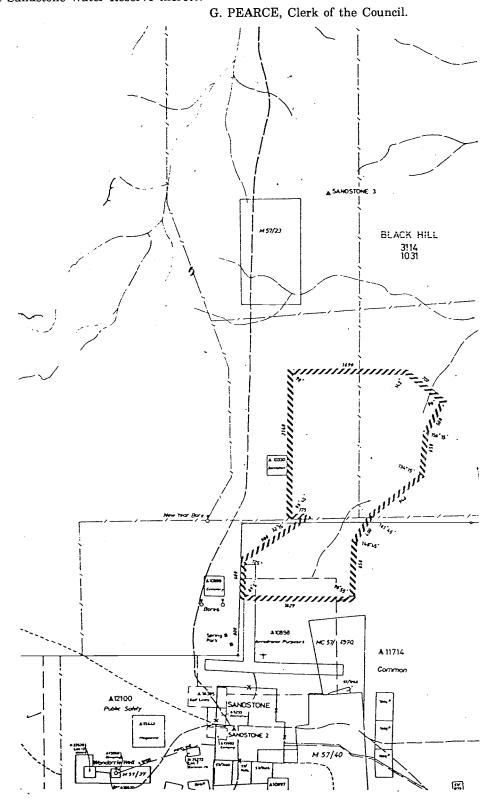


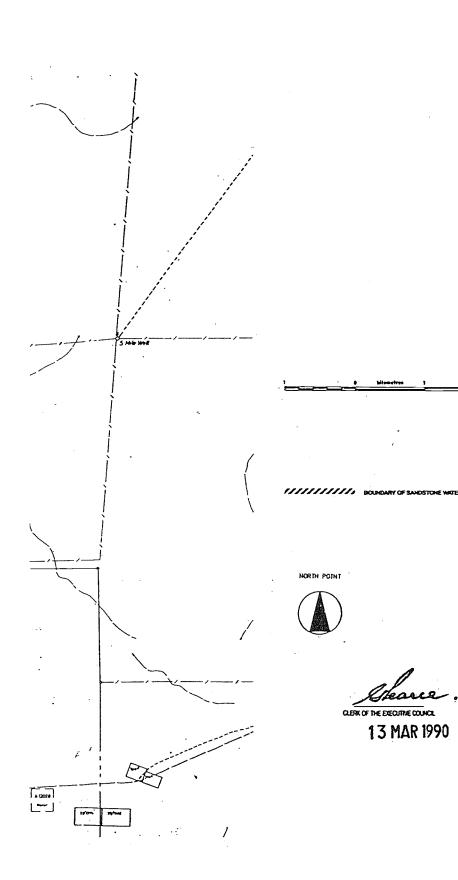


Sandstone Water Reserve ORDER IN COUNCIL

File A23093.

Whereas it is enacted by section 9 (1) (a) of the Country Areas Water Supply Act 1947, that the Governor may, by Order in Council, constitute and define the boundaries of any water reserve and give to the water reserve such name or designation as may be directed by the Order in Council, now, therefore the Governor, acting by and with the advice and consent of the Executive Council does hereby constitute the water reserve as delineated and shown with symbolised boundary **COUNTINE OF MALL PLANE** on Water Authority of Western Australia Plan BW54 depicted below and assign the name Sandstone Water Reserve thereto.



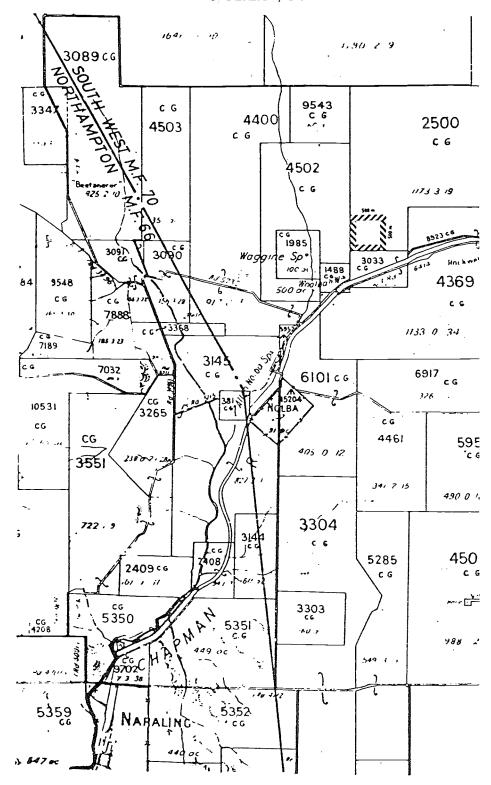


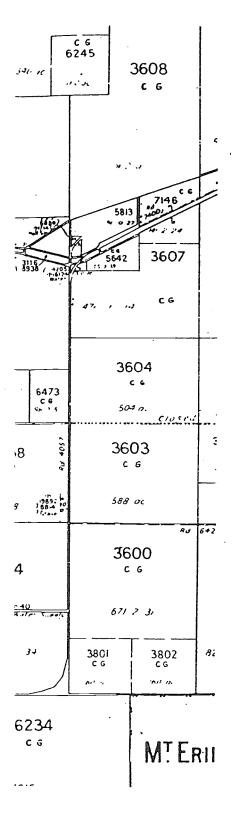
Yuna Water Reserve ORDER IN COUNCIL

File A23047.

Whereas it is enacted by section 9 (1) (a) of the Country Areas Water Supply Act 1947, that the Governor may, by Order in Council, constitute and define the boundaries of any water reserve and give to the water reserve such name or designation as may be directed by the Order in Council, now, therefore the Governor, acting by and with the advice and consent of the Executive Council does hereby constitute the water reserve as delineated and shown with symbolised boundary **COUNTIALS** on Water Authority of Western Australia Plan BW55 depicted below and assign the name Yuna Water Reserve thereto.

G. PEARCE, Clerk of the Council.







NORTH POINT

1 3 MAR 1990

TENDERS

BUILDING MANAGEMENT AUTHORITY

Tenders, closing at West Perth, at 2.30 pm on the dates mentioned hereunder, are invited for the following projects.

Tenders are to be addressed to:— The Minister for Works, c/o Contract Office, Dumas House, 2 Havelock Street. West Perth, Western Australia 6005

and are to be endorsed as being a tender for the relevant project. The highest, lowest, or any tender will not necessarily be accepted.

Tender No.	Project	Closing Date	Tender Documents now available from:
24859	Royal Perth Hospital—South Campus—Builders Work for Plant Rooms Level 6 and 12	28/3/90 BMA West Pe	
24860	Joondalup New Police Complex—Air Conditioning Service	28/3/90	BMA West Perth
24862	Kalamunda Hospital—Essential Power Supply—Electrical Services	4/4/90	BMA West Perth
24858	Charthouse (Waikiki) Primary School—Erection. Builders Categorisation Category B. Selected Tenderers Only. Deposit on Documents: \$300	11/4/90	BMA West Perth
24861	North Ocean Reef Primary School—Construction. Builders Categorisation Category B. Selected Tenderers Only. Deposit on Documents: \$300	11/4/90	BMA West Perth
24865	Denham (Shark Bay) Police Station and Quarters—Erection 1990. Builders Categorisa- tion Category D	18/4/90	BMA West Perth BMA Geraldton BMA Carnarvon

C. BURTON, Executive Director, Building Management Authority.

Acceptance of Tenders

Tender No.	Project	Contractor	Amount	
			\$	
24851	Royal Perth Hospital—South Campus— Redevelopment Stage 1—Electrical Services	Elcos Pty Ltd	275 000.00	
24847	Authority for Intellectually Handicapped— Gosnells—Early Intervention Centre— Construction	Trecoda Constructions	255 864.00	
24845	Lancelin Fisheries Facility—Office, Boatshed and Processing Depots	Southdown Construction Co Pty Ltd	630 000.00	
24864	WA College of Advanced Education, Churchlands—Air-Conditioning Conver- sion—Maths and Science Buildings	Haden Engineering Pty Ltd	281 930.00	

1555

STATE TENDER BOARD OF WESTERN AUSTRALIA

Tenders Invited

Date of Advertising	Schedule No.	Description	Date of Closing
1990			1990
March 2	373A1990	Delivery, Installation and Commissioning of Radiographic and Associated Equipment for the Proposed Cardiac Catheterization Laboratories, Department of Cardiology—Royal Perth Hospital—Group Class No. 6515	March 29
March 2	374A1990	Delivery, Installation and Commissioning of an Angioplasty and Gastroenterology Laser Systems for the Sir Charles Gairdner Hospital—Group Class No. 6515	March 29
March 9	18A1990	Supply and Delivery of Food Containers and Packaging Materials (1-2 Year Period)—Various Government Departments—Group Class No. 7300—This contract is an amalgamation of the following contracts: 1A1989 Paper Bags, 59A1989 Plastic Bags and Plastic Sheeting, 73A1989 Disposable Paper and Plastic Containers and 119A1989 Food Packaging	M. 1 90
March 9	120A1990	Supplies Circulating Fans (Desk and Ceiling) for various Government Departments—Group Class No.	March 29
March 9	375A1990	4140 One (1) only 8-10 Tonne Tip Truck for the Ministry of Education—Group Class No. 2320	March 29 March 29
March 9	383A1990	One (1) to two (2) Crawler Loaders for the Main	
March 9	384A1990	Roads Department—Group Class No. 3805 Two (2) only Diesel Powered, Low Profile, Four Wheel Drive Agricultural Tractors to be equipped with dual rear wheels for the Department of Conservation and Land	March 29
March 9	385A1990	Management—Group Class No. 2420 Approximately fifteen (15) Motorcycles 400-500cc (approx.) for the Police Department—Group	March 29
March 16	387A1990	Class No. 2340 One (1) to seven (7) only Skid Steer 4WD Loaders for the Main Roads Department—Group Class	March 29
March 16	396A1990	No. 3805 One (1) to two (2) only 4.5 m ³ Crew Cab Tip Trucks in accordance with Specification P480 for the Main Roads Department—Group Class No. 2320	April 5 April 5
March 16	391A1990	One (1), Two (2), Three (3) or Four (4) New, Single Engined, High Wing, Two Seat, Light Aircraft for the Department of Conservation and Land	-
March 23	400A1990	Management—Group Class No. 1510 Supply, Delivery, Installation and Commissioning of Physiological Recording Equipment for the Cardiac Catheter Laboratory at the Fremantle Hospital—Group Class No. 6515	April 5 April 12
March 16	393A1990	One (1) only 6 to 7 metre Aluminium Patrol Vessel for the Department of Marine and	April 2
March 16	35A1990	Harbours—Group Class No. 1940 Supply and delivery of Paints (various Government Departments) Group Class No. 8010	April 12
		For Service	
February 16	191A1990	State Government Courier Service—(1 year period)—Group Class No. 9999	April 12
March 16	163A1990	Contract Cleaning Duncraig Senior High School Ministry of Education—One Year Period—Group Class No. 9999	April 12
March 16	164A1990	Contract Cleaning Kalamunda Senior High School Ministry of Education—One Year Period—Group Class No. 9999	April 12

${\tt STATE \ TENDER \ BOARD \ OF \ WESTERN \ AUSTRALIA-continued}$

Tenders Invited—continued

Date of Advertising	Schedule No.	Description	Date of Closing
1990			1990
March 16	166A1990	Contract Cleaning Gosnells Senior High School Ministry of Education—One Year Period—Group Class No. 9999	April 12
March 16	204A1990	Contract Cleaning Como Senior High School Ministry of Education—One Year Period—Group Class No. 9999	April 12
March 16	205A1990	Contract Cleaning John Curtin Senior High School Ministry of Education—One Year Period—Group Class No. 9999	April 12
March 16	206A1990	Contract Cleaning Ocean Reef Senior High School Ministry of Education—One Year Period—Group Class No. 9999	April 12
March 16	207A1990	Contract Cleaning Wanneroo Senior High School Ministry of Education—One Year Period—Group Class No. 9999	April 12
March 16	208A1990	Contract Cleaning Thornlie College of TAFE Ministry of Education—One Year Period—Group Class No. 9999	April 12
March 23	209A1990	Contract Cleaning—Hedland Senior High School Ministry for Education—Group Class No. 9999	April 26

For Sale by Tender

Date of Advertising	Schedule No.	For Sale	Date of Closing
1990			1990
March 9	376A1990	1987 Mitsubishi Pajero 4x4 Station Wagon (6QJ 851), 1985 Toyota Landcruiser 4x4 Tray Back (6QH 746), 1985 Toyota Hilux Crew Cab 4x4 (6QG 044), 1986 Mitsubishi Express 4x4 Van (6QG 464), 1985 Nissan Bluebird Sedan (6QI 095) and 1987 Nissan Navara 4x2 King Cab Utility (6QK 953) for the Department of Conservation and Land Management— Mundaring	M 1 90
March 9	377A1990	1984 Mazda Commuter Bus T3000 (MRD 7334) for the Main Roads Department—Welshpool	March 29 March 29
March 9	378A1990	1989 Ford Falcon Panel Van (MRD A337) for the Main Roads Department—Carnarvon	March 29
March 9	379A1990	One (1) only Secondhand Ropa Shower Caravans (MRD 0683) Re-call for Main Roads	
March 9	380A1990	Department—Bunbury 1988 Mitsubishi Magna GLX Sedan (MRD 2797) for the Main Boods Department - Wild have	March 29
March 9	381A1990	for the Main Roads Department—Welshpool One (1) only Secondhand Gemco Post Hole Borer Model HP4 (MRD 3326) for the Main Roads	March 29
March 9	382A1990	Department—Welshpool 1985 Toyota 4x4 Personnel Carrier (6QF 610) for the Department of Conservation and Land	March 29
March 16	388A1990	Management—Mundaring 1977 Ford 500 Tractor Loader (XQC 141) for the Department of Conservation and Land	March 29
March 16	389A1990	Management—Esperance 1985 Nissan Patrol 4x4 Station Wagon (6QF 091), 1984 Nissan Patrol 4x4 Tray Back (XQY 557), 1986 Holden Jackaroo 4x4 Station Wagon (6QF 683), 1987 Nissan 4x2 King Cab Utility (6QK 952) and 1988 VL Commodore Station Wagon (6QL 322) for the Department of Conservation and Land Management—Mundaring	April 5 April 5

e

Date of Advertising	Schedule No.	For Sale	Date of Closing
1990			1990
March 16	390A1990	1978 Massey Ferguson 185 Tractor (XQE 810) for the Department of Conservation and Land Management—Manjimup	April 5
March 16	392A1990	1989 VN Holden Commodore Station Wagon (MRD A165) for the Main Roads Department	April 5
March 16	394A1990	1988 Holden Commodore Sedan (6QS 061) for the Geraldton Midwest Development Authority	April 5
March 23	397A1990	1985 Nissan Patrol Long Wheel Base 4WD Station Wagon (unlicensed) for the Department of Employment and Training—Geraldton	April 12
March 23	398A1990	Secondhand IBM 3274 C61 Control Unit Serial No. TBA and Remington NBI 400 Word Processor Ricoh Daisy Wheel printer, Software and Manuals for the Western Australian Tourism	
		Commission—Perth	April 12
March 23	399A1990	1986 Ford Trader Fitted with Van Body (MRD 8842) Recall for the Main Roads	Annil 19
		Department—Welshpool	April 12
March 23	401A1990	Five (5) only Secondhand Domestic Caravans (MRD 0032), (MRD 0038), (MRD 0044), (MRD 0047) and (MRD 0052) for Main Roads	
		Department—Bunbury	April 12

STATE TENDER BOARD OF WESTERN AUSTRALIA—continued

For Sale by Tender—continued

Tenders, addressed to the Chairman, State Tender Board, 815 Hay Street, Perth 6000 will be received for the abovementioned tenders until 10.00 am on the date of closing.

Tenders must be properly endorsed on envelopes otherwise they are liable to rejection.

Tender forms and full particulars may be obtained on application at the Tender Board Office, 815 Hay Street, Perth and at points of inspection.

No tender necessarily accepted.

L. W. GRAHAM, Chairman, State Tender Board.

Schedule No.	Particulars	Contractor	Rate
	Supply and Deli	very	
680A1989	One (1) Four Wheel Drive Loader for the Main Roads Department	Blackwood Hodge (Aust) P/L	\$88 220.00
64A1990	Herbicides and Pesticides (1 Year Period) Group Class 6840—Various Government Departments	Various	Details on Request
	Purchase and Rea	noval	
353A1990	1979 Toyota Dyna Dual Cab 4x2 Diesel (XQK 824)—Harvey	Olympic Motor Co	\$4 661
354A1990	One (1) Secondhand 75 KVA Petbow Generator Set with Perkins Engine	Mick Corry	Item 1 \$1 276
	One (1) Secondhand 137.5 KVA McPharlane Generator Set with Rolls Royce Engine—Welshpool	Mick Corry	Item 2 \$1 575
355A1990	1987 Mitsubishi Express Van 4x4 (MRD 9887)	T. P. Wright	Item 1 \$11 100
	1988 Ford Falcon Panel Van (MRD 2385)	Spencer Motors P/L	Item 2 \$9 627
	1987 Ford Falcon Panel Van (MRD 2390)	Spencer Motors P/L	Item 3 \$8 871
	1987 Ford Falcon Sedan (MRD 9579)—Welshpool	Tony & Sons Autos	Item 4 \$8 288

Accepted Tenders

STATE TENDER BOARD OF WESTERN AUSTRALIA—continued

Accepted Tenders—continued

Schedule No.	Particulars	Contractor	Rate
357A1990	One (1) Secondhan Chamberlain F1000 Front End Loader (MRD 0995)—Welshpool	Avenue Plumbing	\$6 555
359A1990	1987 Ford Falcon Sedan (6QC 416)	A. J. Auto Wholesalers	\$9 287
361A1990	One (1) Secondhand Viscount Domestic Caravan (MRD 0053)—Welshpool	Trailezy	\$2 761
362A1990	One (1) Secondhand Chamberlain MK4 Rubber Tyred Tractor (MRD 3633)—Welshpool	Tractor Wreckers of Kulin	\$5 100
	Decline of Tend	lers	
321A1990	Two (2) New, Single Engined, High Wing, Two Seater, Light Aircraft Group Class No. 1510 for the Department of Conservation and Land Management	All Tenders Declined	

WATER AUTHORITY OF WESTERN AUSTRALIA Accepted Tenders

Contract	Particulars	Contractor	Price
AM 901006	Supply of Non-metallic Sludge Collector Chain for Woodman Pt, Kwinana and Pt Peron Wastewater Treatment Plants	Gibson Battle & Company	\$58 845
AV 903302	Supply of one Forklift in accordance with Specification 89P/23	Liftrite Toyota	\$43 844
AM 901002	Supply of 375 mm Nom. Dia Non-pressure Sewerage Pipe for the Joondalup Collection Sewer	Hardie Iplex Pipeline Systems	\$84 700
TM 901003	200 mm N.S. White UPVC Pipe Class 12 RRJ in 6 metre lengths to AS1477	Vinidex Tubemakers Pty Ltd	\$87 865
OM 900601	Construction of Broome Sewerage Reticulation Area Broome 3C Civil Works	Tricon Engineering	\$267 285
MM 91045	Supply of HDPE Pipe for the Womarden Extension East of Three Springs	Hardie Iplex Pipeline Systems	\$88 550
AV 93333	Supply of 19 400 amp Diesel Driven Welding Machines	Lincoln Electric Co. (Aus) Pty Ltd	\$317 079
OM 901004	Supply of 300 mm N.S. Rubber Ring Joint Class 12 Pipe for duplication of the Sewer Rising Main from Number 2 Sewerage Pump Station to the Wastewater Treatment Works, Broome	Vinidex Tubemakers Pty Ltd	\$143 796
AS 92043	Supply of Butterfly Valves up to and including 300 mm for a twelve month period	Keystone Pacific Pty Ltd	Schedule of Prices
KM 901007	Supply of UPVC and Polyethylene Pipe for the Extension from Mt Roe Dam to Mt Walker School	Hardie Iplex Pipeline Systems	\$188 654
AP 92054	Supply of Fasteners for a 12 month period	H. J. McQuillan J. Blackwood & Son F. J. Sweetman & Co J. S. Sadique Pty Ltd F.D.W. Fasteners Pty Ltd Ramset Fasteners (Aust) Pty Ltd Hilti (Aust) Pty Ltd	Schedule of Prices
AP 92052	Supply of Batteries, Tubes, Torches and Domestic Lighting for a twelve month period	Hilti (Aust) Pty Ltd GEC Electrical Wholesale Pty Ltd Philips Lighting Pty Ltd Eveready Australia Pty Ltd Duracell Australia Pty Ltd	Schedule of Prices

W. COX, Managing Director.

PUBLIC NOTICES

TRUSTEES ACT 1962

NOTICE TO CREDITORS AND CLAIMANTS

Creditors and other persons having claims (to which section 63 of the Trustees Act relates) in respect of the Estates of the undermentioned deceased persons are required to send particulars of their claims to me on or before the 23rd day of April 1990, after which date I may convey or distribute the assets, having regard only to the claims of which I then have notice.

Busch, Doris Irene, late of Unit 7/2 Wardonga Road, Nedlands, died 28/2/90.

Campbell, Vera, late of 101 Angove Street, North Perth, died 2/3/90. Cole, Raymond James, late of 76 Webster Street, Nedlands, died 3/3/90. Keegan, Ralph Melville, late of 1/70 Point Walter Road, Bicton, died 4/3/90.

Lock, Walter Arthur, late of 82 Murray Road, Bicton, died 22/2/90. McLean, Margaret Kathleen, late of 9 Ellard Avenue, Belmont, died 2/2/90.

Monaghan, Jimmy, late of Port Hedland Regional Hospital, Port Hedland, died 3/12/89.

Murray, Anna Isabella Lizetta, late of 17 Seymour Street, Albany, died 24/2/90. Ogden, Gladys Patricia, late of 60 Normanby Road, Inglewood, died 11/2/90.

Plowman, Kenneth George, late of 5/397 Hector Street, Yokine, died 21/12/89.

Stephens, Robert Harvey, late of 39 Peachey Avenue, Kewdale, died 23/2/90. Von Kralik, Anton Carl, late of Como Nursing Home, 36 Talbot Avenue, Como, died 11/3/90.

Dated this 19th day of March 1990.

K. E. BRADLEY, Public Trustee, Public Trust Office.

TRUSTEES ACT 1962

NOTICE TO CREDITORS AND CLAIMANTS

Creditors and other persons having claims (to which section 63 of the Trustees Act 1962 relates) in respect of the Estates of the undermentioned deceased persons, are required by Perpetual Trustees W.A. Ltd. of 89 St. George's Terrace, Perth, to send particulars of their claims to the Company, by the undermentioned date, after which date the said Company may convey or distribute the assets, having regard only to the claims of which the Company then has notice.

Claims for the following expire one month after the date of publication hereof.

Bohan, Eleanor Lucy, late of 13 Chrysostom Street, North Beach, Retired Nurse, died 9/2/90. Brophy, Dennis Gerald, late of 11 Urana Road, Duncraig School Teacher, died 21/2/90.

Cox, Philip, late of 21 Hordern Street, Victoria Park, Groundsman, died 6/3/90.

Flynn, George Robert, late of Kalgoorlie Nursing home, Dugan Street, Kalgoorlie, Retired Blacksmith, died 2/3/90.

Freeman, Joan Ellen, late of 8 Joiner Street, Melville, Married Woman, died 11/11/85.

Helsemans, Margaretha, formerly of 31 McKimmey Road, Palmyra, late of Unit 4/4 Harris Road,

Palmyra, Widow, died 12/2/90. Saunders, Edwin Arthur, late of Unit 9/9 Manley Street, Cannington, Retired Postman, died 4/2/90. Vaulters, Fritz, late of 42 Manchester Street, Victoria Park, Retired Carpenter, died 1/2/90.

Warburton, Edris Joyce Doreen, late of Braille Lodge, 61 Kitchener Avenue, Victoria Park, Widow, died 7/2/90.

Dated this 19th day of March, 1990.

Perpetual Trustees WA Ltd.

J. KMIECIK, Manager Trusts and Estates, Administration.

TRUSTEES ACT 1962

NOTICE TO CREDITORS AND CLAIMANTS

Creditors and other persons having claims in respect of the estate of Peter George Wilkinson late of 10 Admiralty Place, Australind in the State of Western Australia to which section 63 of the Trustees Act 1962 as amended applies are required to send particulars of their claims to the Administratrix Glennis Rose Wilkinson of 10 Admiralty Place, Australind WA care of Young & Young, 5 Spencer Street, Bunbury by the 27th day of April 1990 after which date the said Executors may convey or distribute the assets having regard only to the claims of which they have notice and the said Executors shall not be liable to any person of whose claim they have had no notice at any time of administration or distribution.

Dated this 20th day of March 1990.

YOUNG & YOUNG, Solicitors for the Executors.

TRUSTEES ACT 1962

NOTICE TO CREDITORS AND CLAIMANTS

Creditors and other persons having claims in respect of the estate of Ronald Verdun Cull late of Spencer Lodge, Hardie Road, Albany in the State of Western Australia to which section 63 of the Trustees Act 1962 as amended applies are required to send particulars of their claims to the Executor Ivon Edward Green of 21 Murray Way, Karrinyup WA care of Young & Young, 5 Spencer Street, Bunbury by the 27th day of April 1990 after which date the said Executors may convey or distribute the assets having regard only to the claims of which they have notice and the said Executors shall not be liable to any person of whose claim they have had no notice at any time of administration or distribution.

Dated this 20th day of March 1990.

YOUNG & YOUNG, Solicitors for the Executors.

TRUSTEES ACT 1962

NOTICE TO CREDITORS AND CLAIMANTS

Creditors and other persons having claims (to which section 63 of the Trustees Act 1962 relates) in respect of the undermentioned deceased person are required to send particulars of their claims to the Executor(s) care of Mayberry, Hammond & Co., 85 Fitzgerald Street, Northam within one (1) calendar month from the date of publication of this notice at the expiration of which time the Trustees may convey or distribute the assets having regard only to claims of which notice has been given.

Surname, Given Names; Address; Occupation; Date of Death.

Gentle, Bertie Job; Permanent Care Unit, Regional Hospital, Northam; Retired Farmer; 16 November 1989.

Dated 20 March 1990.

MESSRS, MAYBERRY, HAMMOND & CO., Solicitors for the Executor, 85 Fitzgerald Street, Northam.

TRUSTEES ACT 1962

Creditors and other persons having claims (to which section 63 of the Trustees Act 1962, and amendments thereto relate) in respect of the Estates of the undermentioned deceased persons are required by the personal representatives of care of Messrs. Corser & Corser, 1st Floor, 256 Adelaide Terrace, Perth to send particulars of their claims to them within one month from the date of publication of this notice at the expiration of which time the personal representatives may convey or distribute the assets having regard only to the claims of which they have then had notice-

Bond, Daphne Rouse, late Craigwood Nursing Home, 29 Gardner Street, Como, Widow, died on 13/9/89.

McEwan, Elizabeth Stalker, late of 3/8 Elm Court, Dianella, Widow, died on 14/9/89.

Nelson, Ernest William, late of 210 Cambridge Street, Wembley, Retired Engineer, died on 25/10/89. Marchetti, Giancarlo, late of Canning Vale Prison, formerly of 456 Hannan Street, Kalgoorlie Taxi Proprietor, died on 30/10/89. Powell, Donald Dausey, late of 40 Etwell Street, Victoria Park, Retired Storeman, died on 24/7/89.

Dated this 19th day of March 1990.

CORSER & CORSER.

UNCLAIMED MONEYS ACT 1912

REGISTER OF UNCLAIMED MONEYS HELD BY COCKBURN CEMENT LIMITED

Name and last known address of owner of books; total amount due to owner; description of unclaimed moneys; date of last claim.

T. K. Venes, unknown; \$154.39; wages December 1980.

Baily, J. F. & M. P., unknown; \$52.11, dividend on shares 8/6/1982 and 19/11/1982. Holland, Jock Seaforth, 24 North Road, Brighton, Vic 3786; \$33.29, dividend on shares 8/6/1982 and 3/6/1983.

Est. Humphreys, Allan G., 70 Somerlayton Court, Fawkner, Vic 3060; \$30.00, dividend on shares 8/6/1982 and 3/6/1983.

Lawrence, Robert Clarence, C/- Weston James Ltd, 140 St Georges Terrace, Perth WA; \$33.29, dividend on shares 8/6/1982 and 3/6/1983.

Martin, Helen Frances, 19 Montgomery Street, Wendouree, Vic 3355; \$33.29, dividend on shares 8/6/1982 and 3/6/1983.

Curry, Albert James, 44 Davy Street, Alfred Cove, WA 6154; \$170; dividend on shares 8/6/1982 to 3/6/1983.

- Nichols, F. M., unknown; \$24.89, dividend on shares 8/6/1982 and 3/6/1983. Pierce, Mary Margaret, C/- Frank Bower, 89 St Georges Terrace, Perth, WA; \$61.11, dividend on shares 8/6/1982 and 3/6/1983.

Scaletti, R. V., unknown; \$30.00, dividend on shares 8/6/1982 and 3/6/1983.

Gairns, Alexander Bruce, 21 Nitherlee Street, Glen Iris, Vic 3146; \$14.98, dividend on shares 19/11/1982.

Holmes, Margaret Cooper, 64 Fellows Street, Kew, Vic 3101; \$11.22, dividend on shares 19/11/1982. Booth, Maby, 161 Coode Street, Como, WA 6152; \$11.22, dividend on shares 19/11/1982.

Van der Valde, unknown, \$15.93, dividend on shares 19/11/1982.

Burns, John, C/- Koolan İsland Club, Koolan Island WA 6733, \$19.00, dividend on shares 3/6/1983. Deamarias, S. F., unknown, \$10.05, dividend on shares 3/6/1983.

Hill, Ethel Frances, C/- Hungerfords, 37 St Georges Terrace, Perth, WA; \$35.00, dividend on shares 3/6/1983

Nash, Jack J., 3 Dilali Road, City Beach, WA 6015; \$17.81, dividend on shares 3/6/1983.

Petrett, Janice, C/- Regional Hospital, Port Hedland, WA 6721; \$35.00, dividend on shares 3/6/1982 and 2/12/1983.

Punch, Barbara Florence, 96 Shenton Road, Swanbourne, WA 6010; \$11.82, dividend on shares 3/6/1983.

Summers, Vera Ada, Unit 55 Fraser House, 73 Mill Pt Road, South Perth, WA 6151; \$105.00, dividend on shares 3/6/1983 and 2/12/1983.

Anderson, Yvonne Joan, 43A View Street, Peppermint Grove, WA 6011; \$22.47, dividend on shares 2/12/1983.

Farmer, Joy Mary A., 178 Burniston Street, Scarborough, WA 6019; \$11.22, dividend on shares 2/12/1983.

Mann, Ida Caroline, 56 Hobbs Avenue, Nedlands, WA 6009; \$56.22, dividend on shares 2/12/1983.

UNCLAIMED MONIES ACT 1912 CALTEX OIL (AUSTRALIA) PTY LIMITED

Name; Amount; Unpresented Cheque; Amount; Date

Parkinson; \$15.00; Unpresented Cheque; 26/7/1983. Ramrock Pty Ltd; \$31.75; Unpresented Cheque; 26/7/1983. City of Fremantle; \$198.37; Unpresented Cheque; 23/8/1983. Ditchfield, K. G.; \$31.67; Unpresented Cheque; 5/3/1984. Unknown; \$114.18; Unpresented Cheque; 29/10/1984. Total: \$390.97.

UNCLAIMED MONIES ACT 1912 CALTEX AUSTRALIA LIMITED

Name; Amount; Unpresented Cheque; Date.

K. N. Robinson; \$39.37; Unpresented Cheque; 14/4/1982.

T. Strauss; \$17.60; Unpresented Cheque; 14/4/1982.

R. L. Gates; \$30.00; Unpresented Cheque; 3/5/1983.

B. R. Treadncy; \$51.00; Unpresented Cheque; 3/5/1983.
R. L. Gates; \$30.00; Unpresented Cheque; 27/4/1984.

P. C. Green/J. P. Green; \$45.00; Unpresented Cheque; 27/4/1984.

J. Martinus/L. A. Loumans; \$15.00; Unpresented Cheque; 27/4/1984. K. L. McPhee; \$15.00; Unpresented Cheque; 27/4/1984. K. Nokamura; \$15.00; Unpresented Cheque; 27/4/1984.

Dierdre Westblade; \$15.00; Unpresented Cheque; 27/4/1984.

Total: \$272.97.

INQUIRY AGENTS LICENSING ACT 1954

APPLICATION FOR LICENCE IN THE FIRST INSTANCE

To the Court of Petty Sessions at Perth.

I, David McKinlay of 12 Artane Court, Waterford, WA, Chartered Accountant having attained the age of twenty-one years, hereby apply on my own behalf for a licence under the abovementioned Act. The principal place of business will be at 6/66 Mill Point Road, South Perth. Dated 19 March 1990.

D. McKINLAY.

Appointment of Hearing

I hereby appoint the 24th day of April 1990 at 2.15 o'clock in the afternoon as the time for the hearing of the foregoing application at the Court of Petty Sessions at Perth. Dated 20 March 1990.

A. LAING, Clerk of Petty Sessions.

Objection to the granting of the application may be served on the applicant and the Clerk of Petty Sessions at any time prior to seven days before the date appointed for the hearing.

COMPANIES (WESTERN AUSTRALIAN) CODE

(Section 411)

NOTICE OF FINAL MEETING OF MEMBERS

Aubrey Motors Pty Ltd (In Liquidation)

Notice is hereby given that the final meeting of Members of the abovenamed Company will be held at 48 Johnston Street, Peppermint Grove on Monday 30 April 1990 at 9.00 am.

Agenda

1. To receive the Liquidator's account showing how the winding up has been conducted and the giving of any explanation thereof.

2. To determine the manner in which the books, accounts and documents of the Company and of the Liquidator shall be disposed of.

Dated this 12th day of March 1990.

J. A. NELSON, Liquidator.

GOVERNMENT GAZETTE NOTICE

Commencing in January 1990 the *Government Gazette* appears in its new format.

The changes begin with a new cover design and are followed by notices listed under the responsible department. These departments appear in alphabetical order of their proper name i.e. disregard Department, Office, Authority etc.

The wording of some notices has also been changed to simple English enabling a clearer understanding.

Under each of the headings, notices will appear in order of:

- Proclamations
 - Orders in Council
 - Rules, Regulations, Orders, By-laws etc.
 - General Items.

The contents will remain on the last page and is more comprehensive with cross-referencing in some instances.



DEPARTMENT OF SERVICES







DEPARTMENT OF SERVICES Bringing Government and their suppliers together.

Supplynet is an electronic information and communications system designed specifically to improve the way purchasing information is exchanged, both within government departments and between government departments and their suppliers.

TELEPHONE MANAGER, MAL STEVENSON, FOR A DEMONSTRATION

DEPARTMENT OF SERVICES INFORMATION CENTRE

SUPPLY HOUSE, 815 HAY STREET, PERTH (ground floor) Telephone 327 0727—327 0716

DEPARTMENT OF SERVICES


INFORMATION CENTRE

- 1. A new Perth central Information Centre established to supply information to client departments and the general public on a wide range of services offered by the Department of Services.
- 2. Over the counter sales of State Government publications including Bills, Acts, Regulations, Government and Industrial Gazettes, Industrial Awards, Hansard, Transfer of Land Forms, Budget Papers and the new Residential Tenancy Agreement Act.
- 3. Demonstrating the new Supplynet electronic and communications system.

PHONE OR CALL ANY TIME FOR OBLIGATION FREE SERVICE

MAL STEVENSON MANAGER DIANA HEERIS PUBLICATION SALES OFFICER

SUPPLY HOUSE, 815 HAY STREET, PERTH (ground floor) Telephone 327 0727—327 0716



CONTENTS

REGULATIONS, BY-LAWS, RULES, DETERMINATIONS, ORDERS

Fisheries Amendment Scheme (Shark Bay Prawn Limited Entry Fishery) Notice 1990. Fisheries Amendment Regulations (No. 2) 1990 Fisheries Amendment Regulations (No. 3) 1990	Page 1471 1470 1470
Prisoners (Interstate Transfer) Amendment Order	1468
Retail Trading Hours	1466-7

GENERAL CONTENTS

	Page
Agriculture	1465
Bush Fires	1465
Conservation and Land Management	1465
Consumer Affairs	1466-7
Corrective Services—	
Proclamation	1468
Crown Law—	
Proclamation	1469
General Information	1469
Fisheries	1470
Health	1472
Inquiry Agents Licensing Act	1562
Land Administration-	
Proclamation	1473
Orders in Council	1474-89
General Information	
Marine and Harbours.	1509
Mines	1509-16
Planning and Urban Development	1516-36
Police	1536
Proclamations	2000
Public Notices—	1400, 03, 75
Companies	1562
Deceased Persons Estates	1559-61
Inquiry Agents	1555-01
Unclaimed Moneys	1561
	1537-8
Racing and Gaming	
Registrar General	1538
Tenders-	1
BMA.	1554
State Tender Board	1555-8
Water Authority	1558
Water Authority of Western Australia	1539-1553