

# WESTERN AUSTRALIAN GOVERNMENT AUSTRALIAN COVERNMENT AUSTRALIAN COV



## PERTH, FRIDAY, 21 SEPTEMBER 1990 No. 106

PUBLISHED BY AUTHORITY G. L. DUFFIELD, GOVERNMENT PRINTER AT 3.30 PM

#### Publishing Details

The Western Australian *Government Gazette* is published by the State Print for the State of Western Australia on Friday of each week unless disrupted by Public Holidays or unforeseen circumstances.

Special Government Gazettes and Extraordinary Government Gazettes are published periodically, only the special gazettes are included in the subscription price.

The following guidelines should be followed to ensure publication in the *Government Gazette*.

- Material submitted to the Executive Council for gazettal will require a copy of the signed Executive Council Minute Paper.
- Advertising should be received by the Manager, Publication Sales no later than 3.00 p.m. on Wednesday.
- Lengthy or complicated notices should be forwarded several days before publication.
- Proofs will be supplied only when requested.
- No additions or amendments to material for publication will be accepted by telephone.

#### Send copy to:

The Manager,
Publication Sales
State Print
Station Street, Wembley, 6014
Telephone: 383 8851 Fax: 382 1079

#### Advertisers should note:

- All Notices should be written in 'plain English'.
- Signatures (in particular) and proper names must be legible.
- All copy should be typed and double spaced.
- If it is necessary through isolation or urgency to communicate by facsimile, any confirmation forwarded later must be endorsed to the effect that this copy is only confirmation of previously transmitted facsimile copy already received by the State Print. This is to alleviate the problem of copy appearing twice.
- Documents not clearly prepared and in the exact format for gazettal will be returned to the sender unpublished.
- Late copy received at Publication Sales after 3.00 p.m. Wednesday will be placed in the following issue irrespective of any date/s mentioned in the copy (unless otherwise advised).

#### IMPORTANT COPYRIGHT NOTICE

© State of Western Australia

This work is copyright. Apart from any use as permitted under the *Copyright Act 1968*, no part may be reproduced by any process without written permission from the Government Printer, State Print. Inquiries should be directed to the Manager, Publication Sales, P.O. Box 38, Wembley, W.A. 6014.

#### Advertising Rates and Payments

RATE CHANGE

Changes are effective from 1 October 1990

Deceased Estate notices, (per estate)—\$13.00
Real Estate and Business Agents and Finance Brokers Licences, (per notice)—\$30.00
All other Notices
Per Column Centimetre—\$6.00
Bulk Notices—\$110 per page
Clients will be invoiced for advertising charges

## IMPORTANT NOTICE GOVERNMENT DEPARTMENTS AND STATUTORY AUTHORITIES

As of 1 July 1990 all notices published in the *Government Gazette* will attract payment as indicated in the circular forwarded to all Chief Executive Officers in March 1990.

The Departmental Officer responsible for forwarding copy to State Print must ensure that it is accompanied by a completed "Authorization to Publish" form showing the authorizing officer and a telephone contact number to enable speedy resolution of any matters that may arise. These forms are available from State Print.

Copy not accompanied by an official order will not be published until the order is received.

Advertisers are asked to become aware of the requirements listed on the front page of all general *Government Gazettes* as failure to comply may result in copy being returned to the originating Department unpublished.

G. L. DUFFIELD, Director.

#### PROCLAMATIONS

AA101

#### TRANSFER OF LAND ACT 1893

#### PROCLAMATION

WESTERN AUSTRALIA FRANCIS BURT, Governor [LS] By His Excellency the Honourable Sir Francis Theodore Page Burt, Companion of the Order of Australia, Knight Commander of the Most Distinguished Order of Saint Michael and Saint George, Queen's Counsel, Governor of the State of Western Australia.

File No. 3876/966

Whereas by the "Transfer of Land Act 1893", the Governor is empowered by Proclamation in the Government Gazette to revest in Her Majesty as of her former estate all or any lands, whereof Her Majesty may become the registered proprietor, and whereas Her Majesty is now the registered proprietor of the lands described in the Schedule hereto:

Now therefore, I, the Governor, with the advice and consent of the Executive Council, do by this my Proclamation revest in Her Majesty, her Heirs and Successors, the land described in the Schedule hereto as of her former estate.

Given under my hand and the Public Seal of Western Australia, at Perth, this 11th day of September 1990.

By His Excellency's Command,

KAY HALLAHAN, Minister for Lands.

#### GOD SAVE THE QUEEN!

#### Schedule

| File No. | Description of Land | Certificate of Title |       |
|----------|---------------------|----------------------|-------|
|          | <u>.</u>            | Volume               | Folio |
| 3876/966 | Swan Location 10391 | 1672                 | 902   |

**AA102** 

#### LAND ACT 1933 CLASSIFICATION OF RESERVED LANDS PROCLAMATION

WESTERN AUSTRALIA FRANCIS BURT. Governor (L S ) By His Excellency the Honourable Sir Francis Theodore Page Burt, Companion of the Order of Australia, Knight Commander of the Most Distinguished Order of Saint Michael and Saint George, Queen's Counsel, Governor of the State of Western Australia

#### DOLA File 2580/990

Under section 31 (1) (a) of the Land Act 1933, I, the Governor acting with the advice and consent of the Executive Council, hereby classify as of Class "A" reserve No. 41466 comprising Nelson Locations 13303, 7594, 13344 and part 8730 and 12270 on Plan: Deep River S.W., Saddle Is. N.W. and Pt Chatham N.E. 1:25 000 with an area of 486.1193 hectares for the designated purpose of "National Park and Water".

Given under my hand and the Seal of the State on 11th September 1990.

By His Excellency's Command,

KAY HALLAHAN, Minister for Lands.

GOD SAVE THE QUEEN!

#### **AA103**

#### TRANSFER OF LAND ACT 1893

#### **PROCLAMATION**

WESTERN AUSTRALIA FRANCIS BURT, Governor. [L.S.] By His Excellency the Honourable Sir Francis
Theodore Page Burt. Companion of the Order of
Australia, Knight Commander of the Most Distinguished Order of Saint Michael and Saint
George, Queen's Counsel, Governor of the State
of Western Australia.

#### File No. 1562/960

Whereas by the "Transfer of Land Act 1893", the Governor is empowered by Proclamation in the Government Gazette to revest in her Majesty as of Her former estate all or any lands, whereof Her Majesty may become the registered proprietor, and whereas Her Majesty is now the registered proprietor of the lands described in the Schedule hereto:

Now therefore, I, the Governor, with the advice and consent of the Executive Council, do by this my Proclamation revest in Her Majesty, Her Heirs and Successors, the land described in the Schedule hereto as of Her former estate.

Given under my hand and the Public Seal of Western Australia, at Perth, this 11th day of September 1990.

By His Excellency's Command,

KAY HALLAHAN, Minister for Lands.

#### GOD SAVE THE QUEEN!

#### Schedule

| File No. | Description of Land | Certificate of Title                           |       |
|----------|---------------------|--|-------|
|          |                     | Volume<br>———————————————————————————————————— | Folio |
| 562/960  | Leonora Lot 507     | 1238   | 942   |
|          |                     |  |       |

#### AA104

## TRANSFER OF LAND ACT 1893 TRANSFER OF LAND (REVESTMENT) PROCLAMATION

WESTERN AUSTRALIA }

FRANCIS BURT, Governor [L.S.] By His Excellency the Honourable Sir Francis Theodore Page Burt. Companion of the Order of Australia. Knight Commander of the Most Distinguished Order of Saint Michael and Saint George. Queen's Counsel, Governor of the State of Western Australia.

#### DOLA File 608/943

Under section 243 of the Transfer of Land Act 1893, I, the Governor acting with the advice and consent of the Executive Council, do hereby revest in Her Majesty as of her former estate, the land described in the Schedule to this Proclamation.

Given under my hand and the Seal of the State on 11th day of September 1990. By His Excellency's Command,

KAY HALLAHAN, Minister for Lands.

#### GOD SAVE THE QUEEN !

#### Schedule

| File No. | Description of Land               | Certificate of Title |       |
|----------|-----------------------------------|----------------------|-------|
|          |                                   | Volume<br>———————    | Folio |
| 608/943  | Portion of Canning Location 2390. | 1848                 | 939   |

AA105

#### LAND ACT 1933

## Classification of Reserved Lands Proclamation PROCLAMATION

WESTERN AUSTRALIA FRANCIS BURT, Governor, IL.S.1 By His Excellency the Honourable Sir Francis
Theodore Page Burt, Companion of the Order of
Australia. Knight Commander of the Most Distinguished Order of Saint Michael and Saint
George, Queen's Counsel. Governor of the State
of Western Australia.

#### DOLA file 8074/96 V11.

Under section 31 (1) (a) of the Land Act 1933, I, the Governor acting with the advice and consent of the Executive Council, hereby classify as of Class "A" Reserve No. 745 comprising Swan Location 1668 on Plan: Perth 1:2 000 9.22, 9.23, 10.22 and 10.23 with an area of 97.1410 hectares for the designated purpose of "Cemeteries".

Given under my hand and the Seal of the State on 11th September 1990.

By His Excellency's Command,

KAY HALLAHAN, Minister for Lands.

GOD SAVE THE QUEEN!

**AA106** 

#### TRANSFER OF LAND ACT 1893

#### **PROCLAMATION**

WESTERN AUSTRALIA FRANCIS BURT, Governor, [LS.] By His Excellency the Honourable Sir Francis Theodore Page Burt. Companion of the Order of Australia. Knight Commander of the Most Distinguished Order of Saint Michael and Saint George. Queen's Counsel. Governor of the State of Western Australia.

File No. 1306/989.

Whereas by the "Transfer of Land Act 1893", the Governor is empowered by Proclamation in the Government Gazette to revest in Her Majesty as of Her former estate all or any lands, whereof Her Majesty may become the registered proprietor, and whereas Her Majesty is now the registered proprietor of the lands described in the Schedule hereto.

Now therefore, I, the Governor, with the advice and consent of the Executive Council, do by this my Proclamation revest in Her Majesty, Her Heirs and Successors, the land described in the Schedule hereto as if Her former estate.

Given under my hand and the Public Seal of Western Australia, at Perth, this 11th day of September 1990.

By His Excellency's Command,

KAY HALLAHAN, Minister for Lands.

GOD SAVE THE QUEEN!

Schedule

File Number 1306/989 Description of Land Culbin Lot 15 Certificate of Title Volume Folio 826 122

**AA107** 

#### LAND ACT 1933 PROCLAMATION

WESTERN AUSTRALIA FRANCIS BURT, Governor, [L.S.] By His Excellency the Honourable Sir Francis Theodore Page Burt, Companion of the Order of Australia, Knight Commander of the Most Distinguished Order of Saint Michael and Saint George, Queen's Counsel, Governor of the State of Western Australia

File No. 1306/989

Whereas by Section 31 (1) (a) of the Land Act 1933, the Governor may by Proclamation and subject to such conditions as may be expressed therein classify as of Class "A" any such lands of the Crown reserved to Her Majesty for any purpose and whereas it is deemed expedient that Reserve No. 41004 for the purpose of "Conservation of Flora and Fauna" as described, should be classified as of Class "A": Now, therefore I, the Governor, with the advice and consent of Executive Council do by this my Proclamation classify as of Class "A" the reserve described hereunder.

#### Schedule

Reserve 41004 comprising Williams Locations 15771, 15772, 15773 and 15774 containing an area of 45.3354 hectares accordingly.

Plan: Culbin Townsite.

Given under my hand and the Public Seal of Western Australia, at Perth, this 11th day of September 1990.

By His Excellency's Command,

KAY HALLAHAN, Minister for Lands.

GOD SAVE THE QUEEN!

#### ABORIGINAL AFFAIRS

#### **AB301**

#### ABORIGINAL COMMUNITIES ACT 1979 COMMUNITY BY-LAWS UPURL UPURLILA NGURRATJA INCORPORATED

#### PART 1—PRELIMINARY

#### Citation

1. These by-laws may be cited as the Upurl Upurlila Ngurratja Incorporated By-laws.

#### Commencement

2. These by-laws shall come into effect when approved by the Governor and published in the *Government Gazette*.

#### **Definitions**

3. In these by-laws unless the context requires otherwise "by-law" means one of these by-laws—  $\,$ 

"Community Land" means that land declared by the Governor under S6 of the Act to be the community lands of the community.

"the Act" means the Aboriginal Communities Act 1979.

"The Community" means (as the context requires) Upurl Upurlila Ngurratja Incorporated and that collective group comprising the membership of Upurl Upurlila Ngurratja Incorporated, their spouses and dependents (where not members in their own right) and "member of the community" has a correlative meaning.

"Liquor" means liquor as defined in the Liquor Licensing Act 1988.

"Deleterious Substance" means glue or any volatile liquid containing hydrocarbons.

"Vehicle" means any motor vehicle, designed and manufactured to be capable of self propulsion and includes any trailer or caravan while attached to a vehicle.

"The Council" means the Council of Upurl Upurlila Ngurratja Incorporated. These by-laws shall apply—

- (a) on all community land, and
- (b) to all persons on community land, whether members of the community or not.

#### PART 2—COMMUNITY LANDS

#### Permission Required to Enter Community Land

- 4. Save as otherwise provided by any law of the State or Commonwealth.
  - (a) No person who is not recognised by the Council to be Aboriginal, may enter or remain on Community land without prior permission of the Council.
  - (b) Such permission may be given either orally or in writing and may be subject to such terms or conditions as the Council sees fit.
  - (c) The Council may revoke such permission at any time and without the necessity of stating any reason for the action.
  - (d) The Council may order any person whatsoever (other than a member of the Community) to leave community land and to remain off community land for such a time as the Council may direct.
  - (e) Employees of Government Departments of the State or Commonwealth entering or being on community lands in connection with their duties shall be deemed to have permission under By-law 4 (a).

(f) The Council may act through any of its members to make or to revoke any of the permission or directions referred to in this by-law.

#### Remain on Community Lands

- (a) A person who requires permission under these by-laws shall not enter or remain on community land without permission.
  - (b) A person who has permission under these by-laws to enter or remain on community land shall not contravene any term or condition of that permission to be or remain on community land.
  - (c) Any person ordered by the Council to leave community land shall do so as is reasonably possible.

#### Restriction of Entry into Areas

- 6. Subject to the provisions of any Act or regulation to the contrary—
  - (a) The Council may place signs on community land for the purpose of prohibiting entry to the part of land on which the sign is placed or to such part of the community land as indicated by the inscription of the sign.
  - (b) Any person who fails to obey directions of the inscription on such a sign commits a breach of these by-laws.

#### Homes

7. Any person who is told (by the principal occupant or by the person then in charge thereof) to leave the house of another and who refuses to leave as directed commits a breach of these by-laws.

#### PART 3-LIQUOR AND DELETERIOUS SUBSTANCES

#### Restriction of Liquor

- 8. The Council may, in its discretion and subject to such terms, conditions and restrictions as it sees fit,
  - (a) Permit any person to bring, possess, use of supply liquor on community lands.
  - (b) No person shall, without the permission of the Council, bring, possess, use or supply liquor on community lands.
  - (c) No person shall enter onto or remain on community land whilst under the influence of liquor to the extent that his behaviour causes alarm, annoyance or upset to members of the community.

#### **Pharmaceutical**

9. Pharmaceutical preparations and substances properly used in the ordinary course of medical practice shall exempt from the operation of this by-law whilst in the possession or control of a medical professional or where properly prescribed and issued to a patient by a medical professional.

#### **Deleterious Substance or Petrol**

- 10. (a) A person shall not be in possession of a deleterious substance or petrol on community land for the purpose of inhalation.
  - (b) A person shall not sell or supply a deleterious substance or petrol to another person on community land if there are reasonable grounds for suspecting that the other person—
    - (i) intends to use the deleterious substance for the purpose of inhalation; or
    - (ii) intends to sell or supply the deleterious substance for the purpose of inhalation.

#### PART 4—TRAFFIC

#### Traffic Signs

- 11. (a) The Council may place signs ('traffic signs') on community land for the purpose of regulating vehicle traffic.
  - (b) Any person who fails to obey the directions of the inscription on a traffic sign commits a breach of these by-laws.

#### Careless and Dangerous Driving

- 12. (a) No person shall drive a vehicle on community land without due care and attention.
  - (b) No person shall drive a vehicle on community land in a manner which, having regard to all of the circumstances, is dangerous to any person.
  - (c) No person shall drive a vehicle owned by the Community or leased or hired to the Community—
    - (i) Without first having the permission of the Council or of a person placed by the Council in charge or control of the vehicle for the time being.
    - (ii) When under the influence of a prohibited substance.
    - (iii) Without being the holder of a current valid motor driver's licence of a class appropriate to the vehicle to be driven.

#### PART 5—THE REGULATION OF OTHER MATTERS

#### Offensive Behaviour

13. No person shall cause a disturbance or annoyance to other persons by using abusive language, fighting or otherwise behaving in an offensive or disorderly manner.

#### Wilful Damage.

14. No person shall damage any tree, bush, lawn, building, structure, vehicle or other thing, whether the property of the Community or of any individual person.

#### Disruption of Meetings

15. No person shall interrupt any meeting of the Council or of the Community, or any customary meeting, by noise or any offensive or disorderly behaviour.

#### PART 6-ENFORCEMENT AND PROCEEDINGS

#### **Powers of Police**

16. A member of the Police Force may:

- (a) Take proceedings against any person for a breach of these by-laws.
- (b) Where any person has committed or is found committing an offence against these by-laws and it appears to the Police Officer on reasonable grounds to be likely that injury to persons or damage to property will be caused by that person if left at large; apprehend and remove that person from community land.
- (c) Request the name and address of any person who he believes on reasonable grounds:
  - (i) to be on community land, committed a breach of by-law, or
  - (ii) to have, while on community land, committed a breach of by-law.
- (d) If he has reasonable cause to suspect that a prohibited substance is in any vehicle in contravention of these by-laws: stop, detain and search such vehicle and seize any deleterious substance and any receptacle containing a deleterious substance which he may find in or on the vehicle and may retain in his custody or control any property so seized until dealt with according to these by-laws.
- (e) If a prohibited substance is found in a vehicle through the exercise of the power conferred by By-law 17, seize the vehicle, search and detain it for up to maximum period of fourteen days if such is considered necessary by the Police Officer, on reasonable grounds to prevent a repetition of the prescribed conduct.

#### Procedure

17. Subject to the Child Welfare Act 1947, proceedings for an offence against by-law shall be commenced by the way of complaint and summons under and in accordance with the Justices Act 1902, and shall be commenced within six months after the offence was committed.

#### PART 7—PENALTIES AND ORDERS OF THE COURT

#### Penalties

- 18. (a) Any person who breaches of fails to comply with any of these by-laws is guilty of an offence and is liable to a fine or a term of imprisonment or both, but no fines so imposed shall exceed \$100 and no term of imprisonment so imposed shall exceed three months.
  - (b) In addition to the penalties provided under paragraph (a) of this by-law, the Court may order any person convicted of an offence under these by-laws to pay compensation not greater than \$250 to the community or to any person, where, in the course of committing the offence, the person convicted has caused damage to property of the community or of that other person.
  - (c) In any prosecution for an offence under these by-laws having as an element the possession or use of a prohibited substance a Court upon proceeding to conviction of the person charged may make such orders as it sees fit concerning the destruction, disposal or forfeiture of property seized pursuant to an exercise of the power contained in by-law 16 (d).

#### Defence of Acting under Custom

19. It is a defence to a complaint of an offence against these by-laws to show that the defendant was acting under and excused by a custom of the community.

#### **Council Members**

- 20. (a) Council member who is charged with an offence against By-law 8 shall be deemed to have ceased to be effective Councillor.
  - (b) In the event that such charge against the Council member is withdrawn or is dismissed after trial then, by that occurrence he shall be restored to his former position.

Dated the 14th day of August 1990.

The Common Seal of the Upurl Upurlila Ngurratja Incorporated was hereto affixed pursuant to a resolution of and by the authority of an absolute majority of the Council of the Association in the presence of—

ALBERT NUDDING, Chairperson.
BETTY KENNEDY.
CARLENE WEST.
IRENE THOMAS.

Approved by His Excellency the Governor in Executive Council.

G. PEARCE, Clerk of the Council.

#### AGRICULTURE

#### AG301

#### PLANT DISEASES ACT 1914

PLANT DISEASES AMENDMENT REGULATIONS (No. 5) 1990

Made by His Excellency the Governor in Executive Council.

#### Citation

1. These regulations may be cited as the Plant Diseases Amendment Regulations (No. 5) 1990.

#### Schedule 1 amended

- 2. Schedule 1 Part A to the *Plant Diseases Regulations 1989\** is amended in Column 3—
  - (a) in the item "Elms" by deleting "8" and substituting the following—

    " 38 "; and
  - (b) in the item "Palms" by deleting "8" and substituting the following—
    " 39 "

[\*Published in the Gazette of 30 June 1989 at pp. 1980-1993. For amendments to 28 August 1990 see Gazettes of 26 January, 4 and 25 May and 17 August 1990.]

By His Excellency's Command,

G. PEARCE, Clerk of the Council.

#### AG302

#### FERTILIZERS ACT 1977

FERTILIZERS AMENDMENT REGULATIONS (No. 2) 1990

Made by His Excellency the Governor in Executive Council.

#### Citation

1. These regulations may be cited as the Fertilizers Amendment Regulations (No. 2) 1990.

#### First Schedule amended

- 2. The First Schedule to the *Fertilizers Regulations 1978\** is amended by deleting "76.00" in both places where it occurs and substituting in each place the following—
  - " 82.00 ".

[\*Published in the Gazette of 15 September 1978 at pp. 3436-42. For amendments to 30 August 1990 see page 228 of 1989 Index to Legislation of Western Australia and Gazette of 3 August 1990.]

By His Excellency's Command,

G. PEARCE, Clerk of the Council.

AG303

#### SOIL AND LAND CONSERVATION ACT 1945

### SOIL AND LAND CONSERVATION (COLLIE LAND CONSERVATION DISTRICT) ORDER 1990

Made by His Excellency the Governor in Executive Council under sections 22 and 23 of the Soil and Land Conservation Act 1945 and on the recommendation of the Minister for Agriculture.

#### Citation

1. This order may be cited as the Soil and Land Conservation (Collie Land Conservation District) Order 1990.

#### Interpretation

- 2. In this order-
  - "appointed member" means a person appointed under clause 5 (1) (b), (c), (d), (e) or (f) to be a member of the committee;
  - "committee" means the Land Conservation District Committee for the Collie Land Conservation District;
  - "member" means a member of the committee;
  - "the district" means the Collie Land Conservation District constituted by clause 3;
  - "the producer organizations" means the bodies known respectively as the Western Australian Farmers Federation (Inc.) and the pastoralists and Graziers Association of Western Australia.

#### Collie Land Conservation District

3. The land described in the Schedule to this order is hereby constituted the Collie Land Conservation District.

#### Establishment of the committee

4. Pursuant to section 23 (2) of the *Soil and Land Conservation Act 1945* there is hereby established for the district a land conservation district committee to be known as the Land Conservation District Committee for the Collie Land Conservation District.

#### Constitution of the committee

- 5. (1) It is hereby determined, on the recommendation of the Minister, after consultation with the Shires of Collie and Dardanup and the producer organizations, that the committee shall comprise 14 members of whom—
  - (a) one shall be the Commissioner for Soil Conservation or his nominee;
  - (b) one shall be appointed by the Minister on the nomination of the Shire of Collie;
  - (c) one shall be appointed by the Minister on the nomination of the Shire of Dardanup;
  - (d) one shall be appointed in accordance with subclause (2);
  - (e) 2 shall be appointed in accordance with subclause (3); and
  - (f) 8 shall be appointed by the Minister, of whom-
    - (i) 6 shall be persons actively engaged in, or affected by or associated with, land use in the district;
    - (ii) one shall be a representative of the Department of Conservation and Land Management; and
    - (iii) one shall be a representative of the Water Authority of Western Australia.
- (2) The Western Australian Farmers Federation (Inc.) shall submit to the Minister a panel containing the names of persons willing to be appointed as members of the committee and, where such a panel is submitted in accordance with this order, one person whose name appears on the panel shall be appointed by the Minister.
- (3) The Pastoralists and Graziers Association of Western Australia shall submit to the Minister a panel containing the names of persons willing to be appointed as members of the committee and, where such a panel is submitted in accordance with this order, 2 persons whose names appear on the panel shall be appointed by the Minister.
- (4) Subject to this clause, each appointed member shall hold office for such period not exceeding 3 years as is specified in the instrument of his appointment and is eligible for reappointment.
- (5) The Minister may grant leave of absence to an appointed member on such terms and conditions as the Minister determines.
- (6) The Minister may terminate the appointment of an appointed member for inability, inefficiency or misbehavior.

- (7) If an appointed member-
  - (a) is or becomes an undischarged bankrupt or person whose property is subject to an order or arrangement under the laws relating to bankruptcy;
  - (b) has his appointment terminated by the Minister, pursuant to subclause(6);
  - (c) is absent, except on leave duly granted by the Minister, from 3 consecutive meetings of the committee of which he has had notice; or
  - (d) resigns his office by written notice addressed to the Minister,

the office of that appointed member becomes vacant.

#### Proceedings of the committee

- 6. (1) The committee shall hold its meetings at such place on such days and at such intervals as the committee shall from time to time determine.
  - (2) At any meeting of the committee-
    - (a) a majority of the members constitute a quorum;
    - (b) the Chairman shall preside and where he is absent from the meeting the members may appoint one of their number to preside at that meeting;
    - (c) each member present is entitled to a deliberative vote; and
    - (d) where the votes cast on any question are equally divided the Chairman, or the presiding member in terms of paragraph (b), shall have a casting vote.
- (3) The committee shall cause accurate minutes to be kept of the proceedings at its meetings.
- (4) To the extent that it is not prescribed, the committee may determine its own procedure.

#### **SCHEDULE**

(Clause 3)

#### COLLIE LAND CONSERVATION DISTRICT

All that portion of land comprising the whole of the Shire of Collie as promulgated in *Government Gazettes* dated 5th December, 1919 page 2083, 16th January, 1931 page 8l, 17th January, 1947 pages 96 and 97, 2nd March, 1951 pages 468 and 469, 19th May, 1961 page 1252, 23rd June, 1961 page 1996, 10th September, 1965 page 3034 and 27th November, 1970 page 3645.

All that portion of the Wellington Dam Catchment Area as promulgated in *Government Gazette* dated 7th December, 1979 pages 3776 to 3777, lying within the Shire of Dardanup.

By His Excellency's Command,

G. PEARCE, Clerk of the Council.

#### AG304

#### SOIL AND LAND CONSERVATION ACT 1945

## SOIL AND LAND CONSERVATION (VASSE-WONNERUP LAND CONSERVATION DISTRICT) ORDER 1990

Made by His Excellency the Governor in Executive Council under sections 22 and 23 of the *Soil and Land Conservation Act 1945* and on the recommendation of the Minister for Agriculture.

#### Citation

1. This order may be cited as the Soil and Land Conservation (Vasse-Wonnerup Land Conservation District) Order 1990.

#### Interpretation

- 2. In this order—
  - "appointed member" means a person appointed under clause 5 (1) (b), (c), (d) or (e) to be a member of the committee;
  - "committee" means the Land Conservation District Committee for the Vasse-Wonnerup Land Conservation District;
  - "member" means a member of the committee;
  - "the district" means the Vasse-Wonnerup Land Conservation District constituted by clause 3;
  - "the producer organizations" means the bodies known respectively as the Western Australian Farmers Federation (Inc.) and the Pastoralists and Graziers Association of Western Australia.

#### Vasse-Wonnerup Land Conservation District

3. The land described in the Schedule to this order is hereby constituted the Vasse-Wonnerup Land Conservation District.

#### Establishment of the committee

4. Pursuant to section 23 (2) of the *Soil and Land Conservation Act 1945* there is hereby established for the district a land conservation district committee to be known as the Land Conservation District Committee for the Vasse-Wonnerup Land Conservation District.

#### Constitution of the committee

- 5. (1) It is hereby determined, on the recommendation of the Minister, after consultation with the Shire of Busselton and the producer organizations, that the committee shall comprise 10 members of whom—
  - (a) one shall be the Commissioner of Soil Conservation or his nominee;
  - (b) one shall be appointed by the Minister on the nomination of the Shire of Busselton;
  - (c) 2 shall be appointed in accordance with subclause (2);
  - (d) one shall be appointed in accordance with subclause (3); and
  - (e) 5 shall be appointed by the Minister, of whom-
    - (i) 4 shall be persons actively engaged in, or affected by or associated with, land use in the district; and
    - (ii) one shall be a representative of the Department of Conservation and Land Management.
- (2) The Western Australian Farmers Federation (Inc.) shall submit to the Minister a panel containing the names of persons willing to be appointed as members of the committee and, where such a panel is submitted in accordance with this order, 2 persons whose names appear on the panel shall be appointed by the Minister.
- (3) The Pastoralists and Graziers Association of Western Australia shall submit to the Minister a panel containing the names of persons willing to be appointed as members of the committee and, where such a panel is submitted in accordance with this order, one person whose name appears on the panel shall be appointed by the Minister.
- (4) Subject to this clause, each appointed member shall hold office for such period not exceeding 3 years as is specified in the instrument of his appointment and is eligible for reappointment.
- (5) The Minister may grant leave of absence to an appointed member on such terms and conditions as the Minister determines.
- (6) The Minister may terminate the appointment of an appointed member for inability, inefficiency or misbehaviour.
  - (7) If an appointed member-
    - (a) is or becomes an undischarged bankrupt or person whose property is subject to an order or arrangement under the laws relating to bankruptcy;
    - (b) has his appointment terminated by the Minister, pursuant to subclause
    - (c) is absent, except on leave duly granted by the Minister, from 3 consecutive meetings of the committee of which he has had notice; or
    - (d) resigns his office by written notice addressed to the Minister,

the office of that appointed member becomes vacant.

#### Proceedings of the committee

- 6. (1) The committee shall hold its meetings at such place on such days and at such intervals as the committee shall from time to time determine.
  - (2) At any meeting of the committee—
    - (a) a majority of the members constitute a quorum;
    - (b) the Chairman shall preside and where he is absent from the meeting the members may appoint one of their number to preside at that meeting;
    - (c) each member present is entitled to a deliberative vote; and
    - (d) where the votes cast on any question are equally divided the Chairman, or the presiding member in terms of paragraph (b), shall have a casting vote
- (3) The committee shall cause accurate minutes to be kept of the proceedings at its meetings.
- (4) To the extent that it is not prescribed, the committee may determine its own procedure.

#### **SCHEDULE**

(Clause 3)

#### VASSE-WONNERUP LAND CONSERVATION DISTRICT

All that portion of land bounded by lines starting from the intersection of the High Water Mark of the Indian Ocean with the south-western boundary of the south-western severance of Sussex Location 53 and extending south-easterly along that boundary and onwards to and along the south-western boundary of the south-eastern severance of that location to the south-western corner of Lot 2 as shown on Office of Titles Diagram 64861; thence south-easterly and north-easterly along boundaries of that lot to the westernmost corner of Stirling Estate Lot 146, a point on a present north-western boundary of Stirling Estate; thence northeasterly along that boundary to the left bank of Capel River; thence generally south-easterly upwards along that bank to the centre-line of Capel Road North West; thence southerly along that centre-line to the prolongation easterly of the centre-line of Ludlow Road North; thence westerly to and westerly, generally south-westerly, again westerly, again generally southwesterly and generally south-easterly along that centre-line to the prolongation southwesterly of the centre-line of McCharlies Road; thence north-westerly to and along that centre-line to the centre-line of Road Number 4038; thence easterly along that centre-line and onwards to the centre-line of Road Number 15691; thence southwesterly along that centre-line to the prolongation westerly of the northern boundary of Sussex Location 57; thence easterly to and along that boundary to a western boundary of Wellington 2844; thence northerly and easterly along boundaries of that location and onwards to the centre-line of Bunbury-Busselton Railway Line; thence southwesterly along that centre-line to the prolongation north-westerly of the centre-line of Portion of State Forest No. 12, formerly Road Number 3888 as surveyed and shown on Department of Land Administration Original Plan Wellington 126; thence southeasterly to and generally southeasterly along that centre-line to the centre-line of Plantation Road (Road No. 3888); thence easterly, northerly, again easterly, generally northeasterly and generally easterly along that centre-line and onwards to the centre-line of Capel Donnybrook Road; thence generally southeasterly along that centre-line to the prolongation north-easterly of the centre-line of Road Number 4630; thence southwesterly to and generally southwesterly along that centre-line to the prolongation westerly of the northern boundary of the north-eastern severance of Wellington Location 2716; thence easterly and southerly along boundaries of that severance to the southern most corner of the said severance, a point on a south-western boundary of State Forest No. 28; thence generally south-easterly along boundaries of that State Forest to the north-western corner of the eastern severance of Location 2721; thence easterly along the northern boundary of that severance to the northern most north western corner of the eastern severance of Location 2717; thence easterly, southerly and westerly along boundaries of that severance and onwards along the southern boundary of the western severance of that location to the right bank of Ludlow River; thence generally south-easterly upwards along that bank to the western boundary of Sussex Location 4344; thence northerly, easterly, southerly, westerly and again northerly along boundaries of that location to a north-eastern corner of State Forest No. 33; thence generally north-westerly, westerly, northerly, again generally north-westerly, again westerly, again northerly, generally westerly, southerly, southwesterly, again southerly, again westerly, again southerly, again westerly and again southerly along boundaries of that State Forest to the centre-line of unsurveyed, undedicated road named Haley Road; thence generally southerly along that centre-line to the centre-line of unsurveyed, undedicated road named Quilergup Road; thence generally north-westerly along that centre-line to the prolongation northerly of the eastern boundary of Location 4520, a point on the western boundary of Forest Reserve 68/25; thence southerly and westerly along boundaries of that Reserve to the north-eastern side of Scott Road; thence generally south-easterly along sides of that road to the westernmost corner of the north-eastern severance of Location 4409 (Reserve 1460); thence easterly and southerly along boundaries of that severance and onwards to the centre-line of Vasse Highway (Road No. 114); thence south-easterly along that centreline: to the prolongation northwesterly of the eastern most north-eastern boundary of Location 4087; thence south-easterly to and along that boundary and generally south-easterly along boundaries of Locations 739 and 973 to the easternmost north-eastern corner of the said Location 973, a point on a western boundary of State Forest No. 33; thence southerly, westerly and northerly along boundaries of that State Forest and onwards to the centre-line of Vasse Highway; thence generally southwesterly along that centre-line to the prolongation southerly of the western boundary of the south-western severance of Location 4409 (Reserve 1460); thence northerly to and along that boundary to the northern corner of that severance, a point on a north-eastern boundary of State Forest No. 33; thence generally north-westerly along boundaries of State Forest- to the centre-line of Vasse Highway (Road No. 14081) to the prolongation northerly of the eastern

boundary of Location 2039; thence southerly to and southerly, generally southwesterly and westerly along boundaries of that location and westerly along the southern boundary of Location 2042 to its south-western corner, a point on a western boundary of State Forest No. 33, thence southerly, westerly, southwesterly, generally north-westerly, again westerly, again southerly, again westerly, generally southerly, again westerly, north westerly, again southwesterly, again southerly, again westerly, again south westerly, generally southeasterly, again westerly, again southerly, again westerly, again southerly, easterly, again southerly, again westerly, again southerly and again westerly along boundaries of that State Forest to a north-eastern corner of State Forest No.32 thence westerly, southerly, southwesterly, south-easterly, again westerly, northerly, again westerly, again southerly, easterly, again southerly, again easterly, again south-easterly, again westerly, again northerly, again westerly, again south westerly, again southerly, again westerly, again southerly, again westerly, again northerly, again westerly and generally northerly along boundaries of that State Forest and onwards to the centre-line of Price Road; thence easterly along that centre-line to the prolongation southerly of the centre-line of Jamisons Road; thence northerly to and generally northerly along that centre-line to the prolongation westerly of the southern boundary of Location 2058; thence easterly to and along that boundary and the southern boundaries of Locations 2059 and 2060 to the south-western corner of Location 2061; thence easterly and northerly along boundaries of that location and onwards to the centre-line of Payne Road; thence westerly along that centre-line to the prolongation southerly of the eastern boundary of Location 2056; thence northerly to and along that boundary and the eastern boundary of Location 2052 and onwards to the centre-line of Doyle Road; thence westerly along that centre-line to the prolongation southerly of the eastern boundary of Location 2310; thence northerly to and along that boundary to the southeastern boundary of Lot 6 as shown on Office of Titles Diagram 73167; thence southwesterly and northerly along boundaries of that lot and onwards to the centre-line of Ambergate Road (Road No. 17710); thence generally northeasterly along that centre-line and onwards to the centre-line of Queen Elizabeth Avenue; thence northerly along that centre-line to the prolongation southwesterly of the centre-line of Ambergate Road (Road No. 7628); thence north-easterly to and generally north-easterly along that centre-line and onwards to the centre-line of Gale Road; thence northerly, generally northeasterly and generally north-westerly along that centre-line to the centre-line of Vasse River Diversion Drain; thence generally north-westerly and generally northerly along that centre-line to the southern boundary of the southern severance of Location 866 (Reserve 16061); thence westerly and northerly along boundaries of that severance and onwards to the south-western corner of the northern severance of Location 866; thence northerly along the western boundary of that severance to the High Water Mark of the Indian Ocean and thence generally north-easterly along that Mark to the starting point.

By His Excellency's Command,

G. PEARCE, Clerk of the Council.

AG401

#### STOCK (BRANDS AND MOVEMENTS) ACT 1970

Department of Agriculture, South Perth, 11 September 1990.

Agric 423/90

His Excellency the Governor in Executive Council has been pleased to appoint pursuant to section 20 (1) of the Stock (Brands and Movement) Act 1970 Michael Peter Bond as Registrar of Brands and John Reginald Edwards and Ashley Robert Mercy as Deputy Registrars of Brands and revoke the appointments of John Morrison Armstrong as Registrar of Brands and Peter Bruce Lewis as Deputy Registrar of Brands.

M. D. CARROLL, Director General of Agriculture.

AG402

#### CARNARVON BANANA INDUSTRY (COMPENSATION TRUST FUND) ACT 1961

Department of Agriculture, South Perth, 11 September 1990.

Agric 1100/87

His Excellency the Governor in Executive Council has been pleased to approve the appointment of Gregory Paust as Deputy Chairman of the Carnarvon Banana Industry Compensation Committee for a term of office expiring on 12th April, 1992.

M. D. CARROLL, Director General of Agriculture.

#### BUSH FIRES BOARD

BU301

#### **BUSH FIRES ACT 1954**

The Municipality of the City of Wanneroo

By-laws Relating to the Establishment, Maintenance and Equipment of Bush Fire Brigades

In pursuance of the powers conferred upon it by the abovementioned Act and of all other powers enabling it, the Council of the abovementioned Municipality hereby records having resolved on the thirtieth day of April 1990, to make and submit for confirmation by the Governor the following By-laws—

 The City of Wanneroo By-laws Relating to the Establishment, Maintenance and Equipment of Bush Fire Brigades published in the Government Gazette on 6 July 1956 including subsequent amendments, are hereby repealed.

#### Establishment of Brigade

- 2. (a) By resolution, the Council may establish, maintain and equip a Bush Fire Brigade under the provisions of the Bush Fires Act, 1954 and regulations thereunder, the Brigade shall be formed in accordance with these By-laws; and a name shall be given to the Brigade. Details of the Brigade and its officers shall be entered in the register of Bush Fire Brigades held by the Council.
  - (b) A Bush Fire Brigade may be established for the whole of the City or for any specified area thereof.

#### Appointment of Officers

- 3. The Council shall appoint a captain and such lieutenants as it shall deem necessary to act as officers of the Brigade.
- 4. Members of the Brigade shall elect a person to act as Secretary to the Brigade and shall inform the Council accordingly.
- 5. The Chief Bush Fire Control Officer shall be responsible for the custody and maintenance in good order and condition of all equipment and appliances acquired by the Council for the purposes of the Brigade.
- 6. The Council may in accordance with Section 38 of the Bush Fires Act 1954 appoint Bush Fire Control Officers in accordance with the requirements of the City and may prescribe the area over which each officer shall have jurisdiction.

#### Powers and Duties of Officers

7. The powers and duties of all officers appointed under these By-laws shall be as laid down in the provisions of the Bush Fires Act, 1954 and each officer so appointed may be supplied with a copy of the Act and regulations.

#### Membership of Brigade

- 8. (1) The membership of a Bush Fire Brigade shall consist of the following—
  - (a) fire fighting members.
  - (b) honorary life members.
  - (2) Fire fighting members shall be those persons, being able bodied persons over 16 years who are willing to render service at any bush fire when called upon; and who sign an undertaking in the forms contained in the First Schedule to these By-laws.
  - (3) The enrolment of persons as Bush Fire Brigade members shall in every case be subject to the approval of Council, upon the recommendation of the Chief Bush Fire Control Officer.
  - (4) Honorary life membership shall only be awarded to persons who have rendered outstanding service to the Bush Fire Organisation and may only be awarded on resolution of Council.

#### Finance

9. The expenditure incurred by the Council in the purchase of equipment, payment for services and generally for the purposes of the Bush Fires Act 1954, shall be a charge on the ordinary revenue of the Council and records of such expenditure shall be maintained in accordance with municipal audit requirements.

#### Meetings of Brigades

10. Meetings of the Brigade shall be held at least quarterly and one of these shall be the Annual General Meeting.

## First Schedule City of Wanneroo Form of Enrolment—Fire Fighting Member VOLUNTARY

| VOLUN   | rary  |  |  |  |
|---|---|--|--|--|
| I, the undersigned, hereby make applica   |   |  |  |  |
| member of the   |   |  |  |  |
| My private address is   | (H)(W) ort to the scene of the any outbreak.                                |  |  |  |
| I hereby declare that I am over 16 years of age and in good health.   |   |  |  |  |
| Upon being accepted by Council as a rundertake—   | registered Brigade member, I hereby   |  |  |  |
| (1) To promote the objects of the bri   | igade as far as shall be in my power.                                       |  |  |  |
| (2) To be governed by the provisions and regulations as may from tim  | s of the constitution and such by-laws ne to time be made thereunder.       |  |  |  |
| (3) To use my best endeavours to give assistance in fire fighting measures<br>when called upon on such occasions and to obey all orders and<br>instructions issued by duly authorised officers of the brigade.        |   |  |  |  |
|   |   |  |  |  |
| Applicant's Signature   | Signature of Parent or Guardian (if applicant is under the age of 18 years) |  |  |  |
| Name in Full  Date: / /   | Name in Full  Date: / /   |  |  |  |
| Dated this second day of August 1990.  The Common Seal of the City of Wanneroo was hereunto affixed by authority of a resolution of the Council in the presence of—  W. W. BRADSHAW, Mayor. R. F. COFFEY, Town Clerk. |   |  |  |  |
| Recommended  G. EDWAR   | —<br>DS, Minister for Emergency Services.                                   |  |  |  |

Approved by his Excellency the Governor in Executive Council this 11th day of September 1990.

**BU401** 

#### BUSH FIRES ACT 1954 RESTRICTED BURNING PERIOD (SECTION 18)

Variation of Restricted Burning Period

Bush Fires Board, Perth, 21 September 1990.

#### Correspondence 21

It is hereby notified under section 18 of the Bush Fires Act 1954 that the Bush Fires Board has varied the declaration of a Restricted Burning Period as published in the *Government Gazette* (No. 75) of 16 September, 1982 by deleting the details applying to the municipality of the Shire of Gingin as set out under Schedule 2 column (5) and inserting the following:

Schedule No. 2 (Column 5)

Municipality of Shire of Gingin—Restricted Burning Period in each year (all dates inclusive) 12th October to 26th April.

L. B. GREEN, Acting Director.

#### CONSUMER AFFAIRS

#### CN301

#### RETAIL TRADING HOURS ACT 1987

RETAIL TRADING HOURS (CITY OF BUNBURY)
AMENDMENT ORDER (No. 2) 1990

Made by the Acting Minister for Consumer Affairs under section 13 of the Act. Citation

1. This Order may be cited as the Retail Trading Hours (City of Bunbury) Amendment Order (No. 2) 1990.

#### Amendment

2. The Retail Trading Hours (City of Bunbury) Order 1988 [Published in the Gazette of 2 September 1988 at p. 3462] is amended by deleting—

"other than the Saturdays falling on 25 November, 1, 8, 15, 22, 29 December 1990; 5, 12, 19, 26 January 1991 and 30 March 1991".

and inserting the following-

" other than the Saturdays falling on 24 November, 1, 8, 15, 22, 29, December 1990; 5, 12, 19, 26 January 1991 and 30 March 1991 ".

YVONNE HENDERSON, Minister for Consumer Affairs.

#### CN302

#### **BUILDERS' REGISTRATION ACT 1939**

BUILDERS' REGISTRATION AMENDMENT REGULATIONS (No. 2) 1990 Made by the Builders' Registration Board of Western Australia on 25th July 1990.

#### Citation

1. These regulations may be cited as the Builders' Registration Amendment Regulations (No. 2) 1990.

#### Commencement

2. These regulations come into operation one month after the date of their publication in the Government Gazette.

#### Regulation 18 inserted

3. After regulation 17 of the Builders' Registration Regulations\*, the following regulation is inserted—

## Threshold price for construction of building by unregistered person

" 18. (1) For the purposes of sections 4 (1) (A) (i) and 4A (1) (a) of the Act, the total fee or charge payable in respect of the construction of a building is prescribed as \$10 000.

(2) For the purposes of section 4 (3) (i) of the Act, the aggregate moneys payable in respect of the performance of the contracts or engagements in respect of the construction of a building are prescribed as \$10 000. ".

[\*Published in the Gazette on 26 April 1940 at pp. 622-627. For amendments to 9 July 1990 see p. 191 of 1989 Index to Legislation of Western Australia.]

The Common Seal of the Builders' Registration Board of Western Australia was affixed hereto in the presence of—

R. A. HARRISON, Chairman. N. LILLEY, Registrar.

Approved by His Excellency the Governor in Executive Council.

G. PEARCE, Clerk of the Council.

CN401

#### SUNDAY ENTERTAINMENTS ACT 1979

Notice

I, Geoff Gallop, Acting Minister for Consumer Affairs, acting pursuant to Section 3 (2) of the Sunday Entertainments Act 1979 do hereby declare that the provisions of Section 3 (1) of the Act shall not apply to or in relation to a race meeting to be held by the Western Australian Turf Club at Ascot Racecourse on Sunday 16 December 1990.

GEOFF GALLOP, Acting Minister for Consumer Affairs.

#### CROWN LAW

CW401

## CHILDREN'S COURT OF WESTERN AUSTRALIA ACT (No. 2) 1988 (SECTION 10)

## STIPENDIARY MAGISTRATES ACT 1957 (Section 5A)

DECLARATION

Made by His Excellency the Governor in Executive Council.

Whereas Susan Barham Paton by writing under her hand addressed to His Excellency the Governor resigned her office of magistrate of the Children's Court of Western Australia and His Excellency the Governor has accepted that resignation with effect from the close of business on 11 September 1990; that office is hereby declared vacant.

By His Excellency's Command,

G. PEARCE, Clerk of the Council.

CW402

## CHILDREN'S COURT OF WESTERN AUSTRALIA ACT (No. 2) 1988 (SECTION 10)

## STIPENDIARY MAGISTRATES ACT 1957 (Section 5A)

**DECLARATION** 

Made by His Excellency the Governor in Executive Council.

Whereas Edward John Myers by writing under his hand addressed to His Excellency the Governor resigned his office of magistrate of the Children's Court of Western Australia and His Excellency the Governor has accepted that resignation with effect from the close of business on 11 September 1990; that office is hereby declared vacant.

By His Excellency's Command,

#### CW403

## CHILDREN'S COURT OF WESTERN AUSTRALIA ACT (No. 2) 1988 (SECTION 10)

## STIPENDIARY MAGISTRATES ACT 1957 (Section 5A)

#### **DECLARATION**

Made by His Excellency the Governor in Executive Council.

Whereas Alison Ruth Robins by writing under her hand addressed to His Excellency the Governor resigned her office of magistrate of the Children's Court of Western Australia and His Excellency the Governor has accepted that resignation with effect from the close of business on 11 September 1990; that office is hereby declared vacant.

By His Excellency's Command,

G. PEARCE, Clerk of the Council.

#### CW404

### CHILDREN'S COURT OF WESTERN AUSTRALIA ACT (No. 2) 1988 (SECTION 10)

## STIPENDIARY MAGISTRATES ACT 1957 (Section 5A)

#### DECLARATION

Made by His Excellency the Governor in Executive Council.

Whereas Philippa Suzan Thomson by writing under her hand addressed to His Excellency the Governor resigned her office of magistrate of the Children's Court of Western Australia and His Excellency the Governor has accepted that resignation with effect from the close of business on 11 September 1990; that office is hereby declared vacant.

By His Excellency's Command,

G. PEARCE, Clerk of the Council.

#### CW405

## CHILDREN'S COURT OF WESTERN AUSTRALIA ACT 1988 APPOINTMENT OF MAGISTRATES

His Excellency the Governor in Council has approved the following appointments, as from 12 September, 1990.

As a part-time Magistrate, for a term of five years.

Edward John Myers Alison Ruth Robins

As a casual Magistrate, for a term of three years.

Philippa Suzan Thomson Susan Barham Paton

C. G. EDWARDES, Executive Officer, Children's Court of Western Australia.

#### CW406

#### **JUSTICES ACT 1902**

It is hereby notified for public information that His Excellency the Governor in Executive Council has—

Approved of the following appointments to the Commission of the Peace for the Roebourne Magisterial District.

Louis Mervyn Cliff of 691 Dolphin Way, Karratha and Coolawanyah Road, Karratha Graham Maxwell Green of 603 Melak Street, Karratha and Hamersley Iron Pty Ltd, Dampier. D. G. DOIG, Under Secretary for Law.

#### CW407

#### EX OFFICIO JUSTICE OF THE PEACE

It is hereby notified for public information the Peter John Kerin of Warren Road, Katanning, has been appointed under section 9 of the Justices Act 1902 to be a Justice of the Peace for the Magisterial District of Stirling during his term of office as President of the Shire of Katanning.

D. G. DOIG, Under Secretary for Law.

CW408

#### COMMISSIONER FOR DECLARATIONS

#### Notice

It is hereby notified for public information that Domenica Katie Zappia of Hilton whose appointment as a Commissioner for Declarations was notified in the *Government Gazette* of 29 May 1987 on Page 2215 is to be known as Domenica Katie Ialacci.

D. G. DOIG, Under Secretary for Law.

CW409

#### DECLARATIONS AND ATTESTATIONS ACT 1913

It is hereby notified for public information that the Hon. Attorney General has approved the appointment of the following persons as Commissioners for Declarations under the Declarations and Attestations Act 1913—

Gerald Louis Blinkho of Port Hedland Dean Ashley Carnaby of Merredin Sing Chin of Langford Joanne Day of Dianella Lesley Joy Hasson of Ballidu Warren Gerard Hyde of Shelley Valerie Howells of Willetton Russell Lloyd Lewis of Yetna via Geraldton Kim Richardson Maddrell of Rolling Green Garry Roy Sladden of Floreat Park Peter Nevill Smith of Como

D. G. DOIG, Under Secretary for Law.

#### **ELECTORAL COMMISSION**

EL401

#### **DRIED FRUITS ACT 1947**

Election of Four Elective Members of the Dried Fruits Board

Notice is hereby given that it is intended to hold an election for the election of four elective members of the Dried Fruits Board, and the following dates and time have been fixed:

Date and time for close of nominations-Wednesday 17 October, 1990 noon.

Date and time for close of poll (in the event of an election being necessary)—Wednesday 14 November, 1990 at noon.

Nominations of candidates shall be lodged with the Returning Officer on the prescribed form not later that noon on Wednesday 17 October, 1990. Nomination forms are obtainable from the Returning Officer.

A nomination shall be signed by the candidate himself and be a proposer and seconder, both of whom shall be enrolled on the electoral roll to be used at the election.

The address of the Returning Officer is-

Western Australian Electoral Commission 4th Floor Fire Brigade Building 480 Hay Street Perth WA 6000.

P. R. McDONAGH, Returning Officer.

**EL402** 

#### TAXI-CAR CONTROL ACT 1985

TAXI CONTROL BOARD (ELECTIONS) REGULATIONS 1964: ELECTION OF ONE MEMBER TO THE TAXI CONTROL BOARD

I, John Edward Tonkin, being the Returning Officer duly appointed for the purpose of the Regulations made under the Taxi-Car Control Act 1985 do hereby certify that in accordance with the said Regulations I have held an election which closed on the 10th day of September, 1990 for the election of One Member to Taxi Control Board.

Pursuant to the said Regulations, the election resulted in the undermentioned candidate being elected as a Member of the Taxi Control Board.

Van Onselen, Peter Lambert-(full time driver not owner).

Dated at Perth this 11th day of September, 1990.

J. E. TONKIN, Returning Officer.

Western Australian Electoral Commission, 4th Floor, Fire Brigade Building, 480 Hay Street, Perth WA 6000.

#### **FISHERIES**

#### FI401

#### FISHERIES ACT 1905

#### Part IIIB-Processing Licence

FD 478/90

The Public is hereby notified that I have issued a permit to True Blue Yabbies, to establish a processing establishment to process fish in pursuance of the provisions of Section 35C of the Fisheries Act 1905 at "Hadleigh" Farm, Kalgarin, subject to the following conditions.

That the processing establishment-

- 1. Shall comply with the requirements of the Fisheries Act 1905, and all Regulations, Orders in Council, and Notices and Ministerial Directions issued thereunder.
- 2. Shall not be used for the processing of any species of fish other than koonacs (Cherax plebejus and C. glaber) and yabbies (Cherax destructor—alibus) in accordance with these conditions.
- 3. Shall comply with the requirements of the Health Act 1911.
- 4. Shall comply with the requirements of any Town Planning Scheme or Interim Development Order gazetted under the provisions of the Town Planning and Development Act 1928 or the Metropolitan Region Town Planning Scheme Act 1959.
- 5. Shall be registered as an export establishment pursuant to the provisions of the Parliament of the Commonwealth Export Control Act 1982, and Orders made thereunder, more specifically the Prescribed Goods (General) Orders and the Fish Orders, should it be used to process fish for export.
- 6. Shall not be used for the processing of marron (*Cherax tenuimanus*) unless a licence is held under Section 39C of the Fisheries Act 1905.
- 7. Live koonacs and/or yabbies shall not be purchased from any person other than a person authorised under Part V of the Fisheries Act.
- 8. Shall not be used to process koonacs and/or yabbies other than by cleansing and packing whole.
- 9. Shall not consign packaged koonacs or yabbies unless each container is marked with the species it contains, the place of packaging and the destination of the consignment.
- 10. Shall not pack koonacs and yabbies in the same container.
- 11. Yabbies and/or koonacs shall not be sold unless a consignment note is completed in triplicate by the licenced processor on the form provided by the Fisheries Department.
- 12. The completed consignment note shall be securely attached to the consignment of yabbies and/or koonacs sold. A second copy shall be lodged with the Fisheries Department within seven days of the sale. A third copy shall be retained by the licensee for a period of two years commencing from the day of consignment.

In accordance with the provisions of Section 35K, any person aggrieved by this decision may, within fourteen days after publication of this notice, appeal against the decision or order by serving on the Minister for Fisheries a statement in writing on the grounds of their appeal.

B. K. BOWEN, Executive Director of Fisheries.

FI402

## FISHERIES ACT 1905 PART IIB—PROCESSING LICENCES

FD 309/89.

The public is hereby notified that I have approved an application to transfer the Processing Licence at 3/45 Dellamarta Road, Wangara from Elterwater Pty Ltd to Leeuwin Star Pty Ltd.

B. K. BOWEN, Executive Director of Fisheries.

FI403

## FISHERIES ACT 1905 PART IIIB—PROCESSING LICENCE

FD 489/90.

The Public is hereby notified that I have issued a permit to Kalem Holdings Pty Ltd, to establish a processing establishment to process fish in pursuance of the provisions of section 35C of the Fisheries Act 1905 at Lot 1 Redgate Road, Witchcliffe, subject to the following conditions.

That the processing establishment—

1. Shall comply with the requirements of the Fisheries Act 1905, and all Regulations, Orders in Council, and Notices and Ministerial Directions issued thereunder.

- 2. Shall not be used for processing rock lobster, abalone, prawns or tuna.
- 3. Shall comply with the requirements of the Health Act 1911 (amended).
- 4. Shall comply with the requirements of any Town Planning Scheme or Interim Development Order gazetted under the provisions of the Town Planning and Development Act 1928 (amended), or the Metropolitan Region Town Planning Scheme Act 1959 (amended).
- 5. Shall be registered as an export establishment pursuant to the provisions of the Parliament of the Commonwealth Export Control Act 1982, and Orders made thereunder, more specifically the Prescribed Goods (General) Orders and the Fish Orders, should it be used to process fish for export.
- 6. Shall not be used for the processing of marron (Cherax tenuimanus) unless a licence is held under section 39C of the Fisheries Act 1905.
- 7. Shall be used for the processing of salmon by smoking only.

In accordance with the provisions of section 35K, any person aggrieved by this decision may, within fourteen days after publication of this notice, appeal against the decision or order by serving on the Minister for Fisheries a statement in writing on the grounds of their appeal.

B. K. BOWEN, Executive Director of Fisheries.

FI404

## FISHERIES ACT 1905 PART IIIB—PROCESSING LICENCES

FD 485/90.

The Public is hereby notified that I have issued a permit to Mr A. Munro of Port Hedland, to establish a processing establishment to process fish in pursuance of the provisions of section 35C of the Fisheries Act 1905 onboard licensed fishing boat "Eidran III" registered number LFB PH6, subject to the following conditions—

That the processing establishment—

- 1. Shall comply with the requirements of the Fisheries Act 1905, and all Regulations, Orders in Council, and Notices and Ministerial Directions issued thereunder.
- 2. Shall not be used for the processing of rock lobster, abalone, tuna or salmon.
- 3. Shall comply with the requirements of the Health Act 1911 (amended).
- 4. Shall be registered as an export establishment pursuant to the provisions of the Parliament of the Commonwealth Export Control Act 1982, and Orders made thereunder, more specifically the Prescribed Goods (General) Orders and the Fish Orders, should it be used to process fish for export.
- 5. Shall not be used for the processing of marron (*Cherax tenuimanus*) unless a licence is held under section 39C of the Fisheries Act 1905.
- 6. Shall not be used for the processing of fish or crustacea caught by any other vessel.

In accordance with the provisions of section 35K, any person aggrieved by this decision may, within fourteen days after publication of this notice, appeal against the decision or order by serving on the Minister for Fisheries a statement in writing on the grounds of their appeal.

B. K. BOWEN, Executive Director of Fisheries.

FI405

## FISHERIES ACT 1905 PART IIIB—PROCESSING LICENCES

FD 736/85.

The Public is hereby notified that I have issued a permit to Mr D. J. Jackson of Northampton, to establish a processing establishment to process fish in pursuance of the provisions of section 35C of the Fisheries Act 1905 onboard licensed fishing boat "Tonnarella" registered number LFB G372, subject to the following conditions—

That the processing establishment—

- 1. Shall comply with the requirements of the Fisheries Act 1905, and all Regulations, Orders in Council, and Notices and Ministerial Directions issued thereunder.
- 2. Shall not be used for the processing of rock lobster, abalone, tuna or salmon.
- 3. Shall comply with the requirements of the Health Act 1911 (amended).
- 4. Shall be registered as an export establishment pursuant to the provisions of the Parliament of the Commonwealth Export Control Act 1982, and Orders made thereunder, more specifically the Prescribed Goods (General) Orders and the Fish Orders, should it be used to process fish for export.

- 5. Shall not be used for the processing of marron (*Cherax tenuimanus*) unless a licence is held under section 39C of the Fisheries Act 1905.
- 6. Shall not be used for the processing of fish or crustacea caught by any other vessel.

In accordance with the provisions of section 35K, any person aggrieved by this decision may, within fourteen days after publication of this notice, appeal against the decision or order by serving on the Minister for Fisheries a statement in writing on the grounds of their appeal.

B. K. BOWEN, Executive Director of Fisheries.

FI406

## FISHERIES ACT 1905 PART IIIB—PROCESSING LICENCE

FD 692/89.

The Public is hereby notified that I have issued a permit to Seafood Processing and Supplies, Broome, to establish a processing establishment to process fish in pursuance of the provisions of section 35C of the Fisheries Act 1905, at Lot 2094 Clementson Street, Broome, subject to the following conditions—

That the processing establishment—

- 1. Shall comply with the requirements of the Fisheries Act 1905, and all Regulations, Orders in Council, and Notices and Ministerial Directions issued thereunder.
- 2. Shall not be used for the processing of western rock lobster, abalone, Australian salmon or southern bluefin tuna.
- 3. Shall comply with the requirements of the Health Act 1911 (amended).
- 4. Shall comply with the requirements of any Town Planning Scheme or Interim Development Order gazetted under the provisions of the Town Planning and Development Act 1928 (amended), or the Metropolitan Region Town Planning Scheme Act 1959 (amended).
- 5. Shall be registered as an export establishment pursuant to the provisions of the Parliament of the Commonwealth Export Control Act 1982, and Orders made thereunder, more specifically the Prescribed Goods (General) Orders and the Fish Orders, should it be used to process fish for export.
- 6. Shall not be used for the processing of marron (*Cherax tenuimanus*) unless a licence is held under section 39C of the Fisheries Act 1905.

In accordance with the provisions of section 35K, any person aggrieved by this decision may, within fourteen days after publication of this notice, appeal against the decision or order by serving on the Minister for Fisheries a statement in writing on the grounds of their appeal.

B. K. BOWEN, Executive Director of Fisheries.

F1407

## FISHERIES ACT 1905 PART IIIB—PROCESSING LICENCE

FD 392/90.

The Public is hereby notified that I have issued a permit to J. L. Oliver of Albany, to establish a processing establishment to process fish in pursuance of the provisions of section 35C of the Fisheries Act 1905, at RMB 9612 Napier, via Albany, subject to the following conditions—

That the processing establishment—

- Shall comply with the requirements of the Fisheries Act 1905, and all Regulations, Orders in Council, and Notices and Ministerial Directions issued thereunder.
- 2. Shall not be used for the processing of any species of fish other than koonacs (Cherax plebejus and C. glaber) and yabbies (Cherax destructor—alibus) in accordance with these conditions.
- 3. Shall comply with the requirements of the Health Act 1911 (amended).
- 4. Shall comply with the requirements of any Town Planning Scheme or Interim Development Order gazetted under the provisions of the Town Planning and Development Act 1928 (amended), or the Metropolitan Region Town Planning Scheme Act 1959 (amended).
- 5. Shall be registered as an export establishment pursuant to the provisions of the Parliament of the Commonwealth Export Control Act 1982, and Orders made thereunder, more specifically the Prescribed Goods (General) Orders and the Fish Orders, should it be used to process fish for export.
- 6. Shall not be used for the processing of marron (Cherax tenuimanus) unless a licence is held under section 39C of the Fisheries Act 1905.
- 7. Live koonacs and/or yabbies shall not be purchased from any person other than a person authorised under Part V of the Fisheries Act.

- 8. Shall not be used to process koonacs and/or yabbies other than by cleansing and packing whole.
- 9. Shall not consign packaged koonacs or yabbies unless each container is marked with the species it contains, the place of packaging and the destination of the consignment.
- 10. Shall not pack koonacs and yabbies in the same container.
- 11. Yabbies and/or koonacs shall not be sold unless a consignment note is completed in triplicate by the licensed processor on the form provided by the Fisheries Department.
- 12. The completed consignment note shall be securely attached to the consignment of yabbies and/or koonacs sold. A second copy shall be lodged with the Fisheries Department within seven days of the sale. A third copy shall be retained by the licensee for a period of two years commencing from the day of consignment.

In accordance with the provisions of section 35K, any person aggrieved by this decision may, within fourteen days after publication of this notice, appeal against the decision or order by serving on the Minister for Fisheries a statement in writing on the grounds of their appeal.

B. K. BOWEN, Executive Director of Fisheries.

FI408

## FISHERIES ACT 1905 PART IIIB—PROCESSING LICENCE

FD 396/90.

The Public is hereby notified that I have issued a permit to J. E. Prince to establish a processing establishment to process fish in pursuance of the provisions of section 35C of the Fisheries Act 1905, at 100 Greenwood Way, Barragup, subject to the following conditions—

That the processing establishment-

- 1. Shall comply with the requirements of the Fisheries Act 1905, and all Regulations, Orders in Council, and Notices and Ministerial Directions issued thereunder.
- 2. Shall not be used for the processing of any species of fish other than koonacs (Cherax plebejus and C. glaber) and yabbies (Cherax destructor—alibus) in accordance with these conditions.
- 3. Shall comply with the requirements of the Health Act 1911 (amended).
- 4. Shall comply with the requirements of any Town Planning Scheme or Interim Development Order gazetted under the provisions of the Town Planning and Development Act 1928 (amended), or the Metropolitan Region Town Planning Scheme Act 1959 (amended).
- 5. Shall be registered as an export establishment pursuant to the provisions of the Parliament of the Commonwealth Export Control Act 1982, and Orders made thereunder, more specifically the Prescribed Goods (General) Orders and the Fish Orders, should it be used to process fish for export.
- 6. Shall not be used for the processing of marron (*Cherax tenuimanus*) unless a licence is held under section 39C of the Fisheries Act 1905.
- 7. Live koonacs and/or yabbies shall not be purchased from any person other than a person authorised under Part V of the Fisheries Act.
- 8. Shall not be used to process koonacs and/or yabbies other than by cleansing and packing whole.
- 9. Shall not consign packaged koonacs or yabbies unless each container is marked with the species it contains, the place of packaging and the destination of the consignment.
- 10. Shall not pack koonacs and yabbies in the same container.
- 11. Yabbies and/or koonacs shall not be sold unless a consignment note is completed in triplicate by the licensed processor on the form provided by the Fisheries Department.
- 12. The completed consignment note shall be securely attached to the consignment of yabbies and/or koonacs sold. A second copy shall be lodged with the Fisheries Department within seven days of the sale. A third copy shall be retained by the licensee for a period of two years commencing from the day of consignment.

In accordance with the provisions of section 35K, any person aggrieved by this decision may, within fourteen days after publication of this notice, appeal against the decision or order by serving on the Minister for Fisheries a statement in writing on the grounds of their appeal.

B. K. BOWEN, Executive Director of Fisheries.

#### THIDAILINE

HE401

#### HEALTH ACT 1911

Health Department, Perth, 17 September, 1990.

8208/90.

The appointment of Mr William Sidebottom as a Health Surveyor to the Shire of Augusta-Margaret River effective from 8 to 12 October 1990 is approved.

WAYNE JOLLEY, for Executive Director Public Health.

#### INDUSTRIAL RELATIONS

**IR401** 

#### **INDUSTRIAL RELATIONS ACT 1979**

NOTICE

(Section 80X)

I, Gavan Troy, Minister for Productivity and Labour Relations, acting pursuant to subsection (5) of Section 80X of the Industrial Relations Act 1979, hereby declare that Division 4 of Part IIA of the Industrial Relations Act 1979 Promotion Appeal Boards shall not apply to or in relation to vacancies arising from a restructure of the State Government Insurance Commission under the Government Officers (State Government Insurance Commission) Award, 1987 No. PSA A21 of 1986 for the following positions:

Level 2

This exemption is granted until 31 October 1990.

GAVAN TROY, Minister for Productivity and Labour Relations.

#### LAND ADMINISTRATION

#### LA201

At a meeting of the Executive Council Chamber, at Perth, on 14 August 1990, the following Order in Council was authorised to be issued.

#### LAND ACT 1933 ORDER IN COUNCIL

File No. 2116/988.

Whereas by section 33 of the Land Act, 1933, it is made lawful for the Governor to direct that any Reserve shall vest in and be held by any person or persons to be named in the order in trust for the like or other public purposes to be specified in such order: And whereas it is deemed expedient that Reserve No. 41377 (Canning Location 3704) should vest in and be held jointly by the Water Authority of Western Australia and the City of Armadale in trust for the purpose of "Public Utilities Services"

Now, therefore, His Excellency the Governor, by and with the advice and consent of the Executive Council, does hereby direct that the beforementioned Reserve shall vest in and be held jointly by the Water Authority of Western Australia and the City of Armadale in trust for the purpose aforesaid, subject nevertheless to the powers reserved to him by section 37 of the said Act.

G. PEARCE, Clerk of the Council.

LA202

## LAND ACT 1933 ORDER IN COUNCIL (Revocation of Vesting)

By the direction of His Excellency the Governor under section 34B (1), the following Order in Council and associated Vesting Order is revoked.

DOLA File: 1087/910.

Order in Council gazetted on 2 February, 1990 vesting Reserve No. 12702 (Nelson Location 13303) in the Water Authority of Western Australia for the designated purpose of "Water Supply".

G. PEARCE, Clerk of the Council.

#### LA203

At a meeting of the Executive Council held in the Executive Council Chambers, at Perth on 11 September 1990, the following Order in Council was authorised to be issued.

#### LAND ACT 1933 ORDER IN COUNCIL

File No. 1032/67.

Whereas by Section 34B (1) of the Land Act 1933, it is made lawful for the Governor to revoke an Order in Council issued pursuant to section 33 of that Act. And Whereas by Order in Council dated 15 May, 1968 Reserve 22375 was vested in the Albany Historical Society (Inc.) (Albany Lot 874) in trust for the purpose of "Historic Buildings".

Now, therefore, His Excellency the Governor, by and with the advice and consent of the Executive Council, hereby directs that the beforementioned Order in Council be revoked and the Vesting Order cancelled accordingly.

G. PEARCE, Clerk of the Council.

LA204

#### LAND ACT 1933 ORDERS IN COUNCIL

Vesting of Reserves

By the direction of His Excellency the Governor under section 33 (2), the following reserves have been vested.

DOLA File: 2580/990.

Reserve No. 41466 (Nelson Locations 13303, 7594, 13344 and part 8730 and 12270) vested in the National Parks and Nature Conservation Authority for the designated purpose of "National Park and Water".

DOLA File: 2508/990.

Reserve No. 41464 (Leeman Lot 308) vested in the Shire of Coorow for the designated purpose of "Emergency Services Centre" with power, subject to the approval in writing of the Minister for Lands to each and every lease or assignment of lease being first obtained, to lease the whole or any portion thereof for any term not exceeding Twenty One (21) years from the date of the lease.

DOLA File: 3681/989.

Reserve No. 1821 (Jandakot Agricultural Area Lot 506) vested in the National Parks and Nature Conservation Authority for the designated purpose of "Conservation of Flora and Fauna".

G. PEARCE, Clerk of the Council.

#### LA205

At a Meeting of the Executive Council held in the Executive Council Chamber, at Perth, this 11th day of September 1990, the following Orders in Council were authorised to be issued:—

#### LAND ACT 1933 ORDERS IN COUNCIL

File No. 3363/988.

Whereas by section 33 of the Land Act 1933, it is made lawful for the Governor to direct that any reserve shall vest in and be held by any person or persons to be named in the order in trust for the like or other public purposes to be specified in such order:

And whereas it is deemed expedient that:

Reserve No. 41306 (Cockburn Sound Location 3032) should vest in and be held by the City of Cockburn in trust for the purpose of "Public Recreation".

File No. 1032/67.

Reserve No. 22375 (Albany Lot 874) should vest in and be held by the Town of Albany in trust for the purpose of "Historic Buildings".

File No. 2853/987.

Reserve No. 41428 (Gascoyne Location 398) should vest in and be held by The State Energy Commission of Western Australia in trust for the purpose of "Radio Communications Site".

File No. 2133/990.

Reserve No. 41459 (Broome Lot 2641) should vest in and be held by The State Energy Commission of Western Australia in trust for the purpose of "Padmount Site".

File No. 3738/71.

Reserve No. 33195 (Esperance Lot 700) should vest in and be held by the Shire of Esperance in trust for the purpose of "Public Recreation".

File No. 3580/964.

Reserve No. 27383 (Neridup Location 217) should vest in and be held by the Shire of Esperance in trust for the purpose of "Gravel".

File No. 2069/990.

Reserve No. 25137 (Waroona Lot 378) should vest in and be held by the Commissioner of Police in trust for the purpose of "Police".

File No. 803/935.

Reserve No. 21420 (Waroona Lots 82 and 83) should vest in and be held by the Commissioner of Police in trust for the purpose of "Police Station".

File No. 2432/985.

Reserve No. 41449 (Erivilla Location 16) should vest in and be held by the Australian Telecommunications Commission in trust for the purpose of "Repeater Station Site".

File No. 1043/987.

Reserve No. 41456 (Denmark Lots 1017 and 1019) should vest in and be held by the Shire of Denmark in trust for the purpose of "Recreation and Parkland".

File No. 1562/960.

Reserve No. 25802 (Leonora Lot 1132) should vest in and be held by the Gwalia Hisorical Association (Incorporated) in trust for the purpose of "Preservation of Historic Buildings".

File No. 4085/989.

Reserve No. 22738 (Kulin Lot 210) should vest in and be held by the Shire of Kulin in trust for the purpose of "Drain".

File No. 3994/974.

Reserve No. 32934 (Trayning Lot 76) should vest in and be held by the Shire of Trayning in trust for the purpose of "Housing".

File No. 4007/989.

Reserve No. 41220 (Canning Location 3686) should vest in and be held by the City of Armadale in trust for the purpose of "Public Recreation".

Now, therefore, His Excellency the Governor, by and with the advice and consent of the Executive Council, does hereby direct that the beforementioned Reserves shall vest in and be held by the abovementioned municipalities in trust for the purposes aforesaid, subject nevertheless to the powers reserved to him by section 37 of the said Act.

G. PEARCE, Clerk of the Council.

LA401

#### LOCAL GOVERNMENT ACT 1960 REVOCATION OF ORDER

Department of Land Administration, Perth, 21 September 1990.

File No. 1676/986.

It is hereby notified for public information that the Hon. Minister for Lands has revoked the Order dated July 20, 1990 dedicating Road Nos. 18183 and 18184 as public streets under section 288 of the Local Government Act.

The Notice published in the Government Gazette dated July 27, 1990 is hereby superseded.

A. A. SKINNER, Acting Executive Director.

LA402

#### CORRIGENDUM

Department of Land Administration, Perth, 21 September 1990.

File 3363/988.

The Notice appearing in the Government Gazette dated June 1, 1990 on page 2476 with reference to Schedule 2, Description of Land, "Diagram 7531" is amended by inserting "Diagram 75631".

Executive Director.

LA403

#### LAND ACT 1933 LAND (CROWN GRANT IN TRUST) ORDER

DOLA File: 3876/966.

Made by His Excellency the Governor under section 33 (4). It is directed that Reserve No. 38548 (Swan Location 11354) shall be granted to Churches of Christ Homes Incorporated to be held in trust for the designated purpose of "Aged Persons Homes and Recreation Centre" subject to the condition that the land shall not be subleased or mortgaged in whole or in part without the consent of the Governor.

G. PEARCE, Clerk of the Council.

LA404

#### CHANGE OF NAMES OF STREETS

Department of Land Administration, Perth, 21 September, 1990.

It is hereby notified for general information that His Excellency the Governor has been pleased to approve under section 10 of the Land Act 1933 of the Change of Names of the following:—

City of Bunbury

File No. 2452/970.

Portion of Inkpen Road to Picton Road as coloured orange on the print at page 142A of Land Administration File 2452/970.

(Public Plans: Bunbury 1:2 000 02.30 and 02.31.)

Shire of Manjimup

File No. 2694/958 V2.

Margerson Street to Margerison Street as highlighted green on the print at page 325A of the Land Administration File 2694/958 V2.

(Public Plan: Manjimup and Environs 1:2 000 31.09.)

Shire of Port Hedland

File No. 3306/981.

Mieklejohn Street to Meiklejohn Street as shown coloured red on the print at page 24 of Land Administration File 3306/981.

(Public Plan: Port Hedland 1:2 000 25.34.)

#### Shire of Carnamah

File No. 2236/84.

Garabaldi Willis Road to Garibaldi Willis Road as shown highlighted green on the print at page 23 of Land Administration File 2236/84.

(Public Plan: Opossum Swamp 1:50 000.)

A. A. SKINNER, Acting Executive Director.

LA405

#### NAMING OF STREETS

Department of Land Administration, Perth, 21st September, 1990.

It is hereby notified for general information that His Excellency the Governor has been pleased to approve under section 10 of the Land Act, of the Naming of the following:—

City of Armadale

File No. 3612/970 V2.

Willows Road being applied to the Road highlighted pink on the print at page 273A of Land Administration File 3612/970 V2.

(Public Plan: Perth 1:10 000 4.1.)

#### Shire of Northam

File No. 2525/983.

Grange Rise being applied to the Road highlighted pink on the print at page 86 of Land Administration File 2525/983.

(Public Plan: Bakers Hill Townsite 1:2 000 11.11.)

A. A. SKINNER, Acting Executive Director.

**LA406** 

### NAMING OF STREETS

Shire of Tembellup

Department of Land Administration, Perth, 21 September 1990.

File No. 1964/983.

It is hereby notified for general information that His Excellency the Governor has been pleased to approve under section 10 of the Land Act 1933, of the naming of Streets, in the Shire of Tambellup as set out in the Schedule hereunder.

#### Schedule

- (a) Dawson Road being the road shown coloured orange on the print at page 35 of Land Administration File 1964/983.
- (b) Sorrento Road being the road shown coloured orange on the print at page 36 of the said file.

Public Plans: Carlecatup S.E. 1:25 000, Warrenup N.E. 1:25 000.

A. A. SKINNER, Acting Executive Director.

LA407

#### NAMING AND CHANGE OF NAME OF STREETS

Department of Land Administration, Perth, 21 September 1990.

File No. 1711/55.

It is hereby notified for general information that His Excellency the Governor has been pleased to approve under section 10 of the Land Act 1933, of the naming and change of name of Streets in the Shire of Swan as set out in the Schedule hereunder.

#### Schedule

- 1. Change of name of-
  - (a) Guildford Street to Eddie Barron Drive as shown coloured yellow on the print at page 305 of Land Administration File 1711/55.
  - (b) Railway Road to Almeria Parade as shown highlighted pink on the print at page 313 of the said file.

(c) Repton Street to Partridge Street as shown highlighted pink on the print at page 321 of the said file.

#### 2. The Naming of-

(a) Almeria Parade being the road shown highlighted blue on the print at page 313 of Land Administration File 1711/55.

Public Plans: Perth 1:2 000 19.39, 19.38, 19.40, 20.38, 22.33 and 23.33; Swan 1:10 000 4.5, 5.2, 5.5, 5.4.

File No. 1567/983.

The naming and change of name of streets in the Shire of Greenough as set out in the Schedule hereunder.

#### Schedule

#### 1. Change of name of-

- (a) Portion of Alexander Street to Moloney Street being the road shown red on the print at page 59 of Land Administration File 1567/983.
- (b) Portion of Alexander Place to Alexander Street being the road shown green on the print at page 59 of the said file.
- (c) Mallee Way to Glengarry Court being the road shown yellow on the print at page 56 of the said file.
- (d) Boaz Crescent to Zimmri Street being the road shown green on the print at page 56 of the said file.
- (e) Sunny Banks Drive to Sunnybanks Drive as shown shaded green on the print at page 66 of the said file.
- (f) Portion of Geraldton-Mt Magnet Road to Clarence Eakins Drive being the road shown shaded blue on the print at page 74 of the said file.

#### 2. The name of-

(a) Geraldton-Mt Magnet Road being applied to the road shown shaded blue on the print at page 70 of Land Administration File 1567/983.

Public Plans: Geraldton 1:2000 16.12, 16.13, 17.12, 17.13, 17.14 and 17.15; Nanson SW 1:25000; Chapman 1:2000 16.18, 17.18, 17.17.

A. A. SKINNER, Acting Executive Director.

#### LA408

#### CHANGE OF NAME OF STREETS

Department of Land Administration Perth, 21 September 1990.

It is hereby notified for general information that His Excellency the Governor has been pleased to approve under section 10 of the Land Act, 1933 of the change of name of Streets in the Shire of Esperance as set out in the Schedule hereunder.

#### Schedule

File No. 2442/970.

- (a) Munglinup Farmers Road to Farmers Road as shown coloured red on the print at page 256 of Land Administration File 2442/970.
- (b) Portion of Phillips Street to Bostock Close as shown coloured red on the print at page 251 of the said file.

(Public Plans: Munglinup 1:50 000; Esperance 1:2 000 16.12).

The change of name of streets in the City of Wanneroo as set out in the Schedule hereunder.

Schedule

File No. 1036/71.

- (a) Portion of Quinns Road to Palermo Court as shown highlighted orange on the print at page 316 of Land Administration File 1036/71.
- (b) Burdett Drive to Cornfield Place as shown coloured red on the print at page 321 of the said file.
- (c) Kent Road to Higham Road as shown highlighted orange on the print at page 324 of the said file.

(Public Plans: Perth 1:2 000 6.40, 11.38; Swan 1:2 000 4.15, 4.16)

The change of name of streets in the Shire of Plantagenet as set out in the Schedule hereunder.

Schedule

File No. 1432/83.

- (a) Ophir Street to Booth Street as shown highlighted pink in the print at page 41 of Land Administration File 1432/83.
- (b) Wells Street to Margaret Street as shown highlighted pink on the print at page 42 of the said file.
- (c) Orson Street to Jackson Street as shown highlighted pink on the print at page 43 of the said file.

(Public Plans: Mount Barker 1:2 000 38.08, 39.08 & 39.09)

The change of name of streets in the Shire of Cuballing as set out in the Schedule hereunder.

Schedule

File No. 1797/84.

- (a) Portion of Cuballing Road South West to Whitford Road as shown highlighted green on the print at page 21 of Land Administration File 1797/84.
- (b) Portion of Cuballing Road South West to Springhill Road as Shown highlighted blue on the print at page 21 of the said file.
- (c) Portion of Cuballing Road South west to Nebrikinning Road as show highlighted orange on the print at page 21 of the said file.
- (d) Portion of Cuballing Road South West to Wandering Narrogin Road as shown coloured yellow on the print at page 21 of the said file.
- (e) Whitfords Road to Whitford Road as shown highlighted pink on the print at page 21 of the said file.

(Public Plans: Narrogin 1:25 000 SW, SE, NE, NW)

The change of name of streets in the Shire of Dandaragan as set out in the Schedule hereunder.

#### Schedule

File No. 3308/981.

- (a) Fraser Street to Memorial Drive as shown green on the prints at pages 40a and 40b of Land Administration File 3308/81.
- (b) Portion of Bashford Street to Osprey Close as shown shaded brown on the print at page 46 of the said file.
- (c) Portion of Bashford Street to Lesueur Drive as shown red on the print at page 43A of the said file.

(Public Plans: Jurien Regional 1:10 000 Sheets 1.1 & 1.2; Jurien Townsite 1:2 000 2.05 & 2.06; Boullanger and Hill River 1:50 000)

A. A. SKINNER, Acting Executive Director.

LA701

#### RESERVE No. 12346

Department of Land Administration, Perth, 21 September 1990.

File No. 2497/09.

It is hereby notified for general information that Reserve No. 12346 "Government Requirements" shall comprise all that portion of land contained in Peawah Location 57.

Public Plans: Whim Creek N.W.

A. A. SKINNER, Acting Executive Director.

LA702

#### RESERVES

Department of Land Administration, Perth, 21 September 1990.

His Excellency the Governor in Executive Council has been pleased to set apart as Public Reserves the land described below for the purposes therein set forth.

File No. 2116/988. Canning—No. 41377 (106 square metres) "Public Utilities Services" Loc. No. 3704 (formerly portion of Canning Location 31 being the land marked Pedestrian Access Way on Diagram 63431) Public Plan: Perth 1:2 000 BG.34/22.02. (Bowden Avenue).

File No. 2030/988. Cockburn Sound—No. 41391 (1 012 square metres) "Public Recreation" Loc. No. 3047 (formerly portion of Cockburn Sound Location 16 and being Lot 309 on Plan 16279) Public Plan: Mandurah 1:10 000 1.8 (Waterside Drive).

File No. 2203/989. Toodyay—No. 41409 (728 square metres) "Public Recreation" Lot No. 271 (formerly portion of Avon Location V and being Lot 151 on Diagram 75906) Public Plan: Toodyay 1:2 000 9.29 (Avon River).

File No. 2023/988. Cockburn Sound—No. 41396 (505 square metres) "Public Recreation" Loc. No. 3044, 3045 and 3046 (formerly portions of Cockburn Sound Location 16 and being Lots 409, 411 and 325 on Plan 16286) Public Plan Mandurah 1:2 000 5.39 and 1:10 000 1.8 (Fortescue Court).

File No. 4293/989. Kwinana—No. 41394 (8 454 square metres) "Public Recreation" Lot No. 294, 295 and 296 (formerly portions of Kwinana Lot 256 and being Lot 1001 on Plan 16960 and Lots 501 and 77 on Plan 16961 respectively) Public Plan: Peel 1:2 000 BG 33/10.31 (Sloan Drive and Riley Place).

File No. 2979/989. Canning—No. 41393 (6 647 square metres) "Public Recreation" Loc. No. 3705 (formerly portion of Canning Location 31 and being Lot 232 on Plan 17211) Public Plan: Perth 1:2 000 BG.34/21.01 (Cockatoo Place).

A. A. SKINNER, Acting Executive Director.

LA703

#### RESERVES

Department of Land Administration, Perth, 21 September 1990.

His Excellency the Governor in Executive Council has been pleased to set apart as Public Reserves the land described below for the purposes therein set forth.

File No. 1043/987. Denmark—No. 41456 (7.137 7 hectares) "Recreation and Parkland" Lot Nos. 1017 and 1019 Plan 17607 Public Plan: Denmark 1:2 000 21.12 (Scotsdale Road).

File No. 1043/987. Denmark—No. 41457 (3.496 4 hectares) "Use and Requirements of the Shire of Denmark" Lot No. 1018 Plan 17607 Public Plan: Denmark 1:2 000 21.12 (Scotsdale Road).

File No. 2432/985. Erivilla—No. 41449 (9 993 square metres) "Repeater Station Site" Loc. No. 16 Diagram 88272 Public Plan: Peak Hill 1:250 000 (Mt. Padbury Station).

File No. 1772/985. Moora—No. 41440 (1.647 6 "Use and Requirements of the Shire of Moora" Lot Nos. 395 and 396 Original Plan Moora 83 Public Plan: Moora 1:2 000 21.11 (Keane Street).

File No. 1306/989. Williams—No. 41004 (45.335 4 hectares) "Conservation of Flora and Fauna" Loc. Nos. 15771, 15772, 15773, 15774 Original Plan 17375 Public Plan: Culbin Townsite (Williams-Darkan Road).

Reserve 41004 is automatically vested in the National Parks and Nature Conservation Authority pursuant to the "Conservation and Land Management Act 1984".

File No. 2853/987. Gascoyne—No. 41428 (2.250 0 hectares) "Radio Communications Site" Loc. No. 398 Diagram 88744 Public Plan: Kennedy Range 1:250 000 (on Brick House Station).

File No. 2133/990. Broome—No. 41459 (21 square metres) "Padmount Site" Lot No. 2641 Original Plan 17611 Public Plan: Broome 1:2 000 29.15 (Glenister Loop).

A. A. SKINNER, Acting Executive Director.

LA704

#### LAND ACT 1933 RESERVATION NOTICES

Made by His Excellency the Governor under section 29.

The Crown Land described below has been set apart as public reserves.

DOLA File: 2580/990.

Reserve No. 41466 comprising Nelson Locations 13303, 7594, 13344 and part 8730 and 12270 with an area of 486.1193 hectares on Reserve Diagram 871 for the designated purpose of "National Park and Water".

Public Plan: Deep River S.W., Saddle Island N.W. and Pt. Chatham N.E. 1:25 000.

DOLA File: 2508/990.

Reserve No. 41464 comprising Leeman Lot 308 with an area of 8094 square metres on Land Administration Diagram 74994 for the designated purpose of "Emergency Services Centre".

Public Plan: Leeman 1:10 000 Regional and 1:2 000 39.06 Nairn Street.

A. A. SKINNER, Acting Executive Director.

LA801

#### AMENDMENT OF RESERVE No. 15018

Department of Land Administration. Perth, 21 September, 1990.

File No. 3187/11V4.

His Excellency the Governor in Executive Council has been pleased to approve, under section 37 of the Land Act 1933 of the amendment of Reserve No. 15018 (Victoria District) "Horse Breeding" to exclude Victoria Location 11760 as designated and shown bordered red on Reserve Diagram 655 and of its area being reduced by about 4 980 hectares accordingly.

(Plan Lesueur & Pt. Greenhead 1:50 000 Greenhead 1:2 000 Pt. 38.33).

N. J. SMYTH, Executive Director.

LA802

#### LAND ACT 1933 AMENDMENT OF RESERVE

Made by His Excellency the Governor under section 37.

The following Reserve has been amended.

DOLA File: 3325/915.

Reserve No. 17696 (Port Denison Lots 172, 173 and 543) "Lime Deposit" to exclude those portions of Lots 172, 173 and the whole of 543 situate westward of Hampton Street (Road No. 16243) and of its area being reduced to 50.195 0 hectares.

(Public Plan: Port Denison 1:2 000 34.39, 34.40 (Hampton Street).)

A. A. SKINNER, Acting Executive Director.

LA803

#### LAND ACT 1933 AMENDMENT OF RESERVE

Made by His Excellency the Governor under section 31 (4).

The following Reserve has been amended.

DOLA File: 1465/990.

Class "A" Reserve No. 41338 "National Park and Water" to comprise Nelson Locations 5079, 8175, 8187, 8193, 11330, 12435, 13325, 13326 and portions of 5075, 5076, 5080 and 5191 on Reserve Plan 308 and of its area remaining unaltered.

(Public Plan: Charnwood S.E. and Meerup N.E. 1:25 000.)

A. A. SKINNER, Acting Executive Director.

LA804

#### LAND ACT 1933 AMENDMENT OF RESERVE

Made by His Excellency the Governor under section 37.

The following Reserve has been amended.

DOLA File: 3051/61.

Reserve No. 26503 (at Bunbury) "Hospital for Incurables, Homes for the Aged and Homes for the Frail Aged" to comprise Lot 433 as delineated on Office of Titles Diagram 66993 and of its area being increased to 2.636 6 hectares accordingly.

(Public Plan: Bunbury 1:2 000 40.29 and 40.30 (Ocean Drive).)

A. A. SKINNER, Acting Executive Director.

#### LA805

#### AMENDMENT OF RESERVES

Department of Land Administration, Perth, 21 September 1990.

His Excellency the Governor in Executive Council has been pleased to approve, under section 37 of the Land Act 1933 of the amendment of:

File No. 353/915.

Reserve No. 19551 (Dwellingup Lots 111, 112, 113, 114, 161, 185 and 186) "Government Requirements—Forests Department" to exclude Lot 185 and of its area being reduced to 6 803 square metres accordingly.

(Plan: Dwellingup Townsite).

File No. 2660/26.

Reserve No. 19276 (Dwellingup Lots 176, 178, 179, 180, 181 and 182) "Government Requirements (Forestry Purposes)" to exclude Lot 182 and of its area being reduced to 5 185 square metres accordingly.

(Plan: Dwellingup Townsite).

File No. 3876/966.

Reserve No. 38548 (Swan District) to comprise Location 11354 in lieu of Location 10391 and of its area remaining unaltered.

(Plan Perth 1:2 000 13.29 (Plantation Street).)

File No. 1562/960.

Reserve No. 25802 (at Leonora) "Club Site" to comprise Leonora Lot 1132 as surveyed and shown bordered red on Land Administration Diagram 88940 in lieu of Leonora Lot 507 and of its area being increased to 7 932 square metres accordingly.

(Plan: Leonora Townsite Sheet 5 (Kane Street).)

A. A. SKINNER, Acting Executive Director.

#### LA901

#### LAND ACT 1933

#### CHANGE OF PURPOSE OF RESERVE

Made by His Excellency the Governor under section 37.

The purpose of the following reserve has been changed.

DOLA File: 3681/989.

Reserve No. 1821 (Jandakot Agricultural Area Lot 506) being changed from "Public Purposes" to "Conservation of Flora and Fauna".

(Public Plan: Perth 1:2 000 18.07 (Ranford Road).)

A. A. SKINNER, Acting Executive Director.

#### LA902

#### CHANGE OF PURPOSE OF RESERVES

Department of Land Administration, Perth, 21 September, 1990.

His Excellency the Governor in Executive Council has been pleased to approve, under section 37 of the Land Act 1933, of the purposes of:

File No. 3994/974.

Reserve No. 32934 (Trayning Lot 76) being changed from "Housing—Railways Department" to "Housing".

(Plan: Trayning Townsite (Adams Street).)

File No. 1562/960.

Reserve No. 25802 (Leonora Lot 1132) being changed from "Club Site" to "Preservation of Historic Buildings".

(Plan: Leonora Townsite Sheet 5 (Kane Street).)

File No. 2069/990.

Reserve No. 25137 (Waroona Lot 378) being changed from "Police Station and Quarters" to "Police". (Plan: Waroona 1:2 000 17.05 (Recreation Street).)

File No. 3580/964.

Reserve No. 27383 (Neridup Location 217) being changed from "Water and Camping" to "Gravel". (Plan: Burdett 1:50 000 (Wittenoom Road).)

A. A. SKINNER, Acting Executive Director.

#### **LA903**

#### CHANGE OF PURPOSE OF RESERVE

Department of Land Administration, Perth, 21 September 1990.

File No. 3876/966.

His Excellency the Governor in Executive Council has been pleased to approve, under section 37 of the Land Act, 1933, of the purpose of Reserve No. 38548 (Swan Location 11354) being changed from "Recreation Centre" to "Aged Persons Homes and Recreation Centre".

Public Plan: Perth 1:2 000 13.29.

(Alexander Drive).

A. A. SKINNER, Acting Executive Director.

#### LB101

#### NAMING OF BRICKWOOD RESERVE

Reserve No. 17490

Department of Land Administration, Perth, 21 September, 1990.

File No. 7208/19V2.

It is hereby notified for general information that the name of "Brickwood Reserve" has been applied to and the land contained in Reserve No. 17490 and being set apart for the purpose of "Recreation" and located within the Shire of Serpentine-Jarrahdale.

Public Plans: Peel (02) 21.34 and 22.34.

A. A. SKINNER, Acting Executive Director.

#### LB102

#### NAMING OF TIMBER AND NATURE RESERVES AND STATE FORESTS

File No. 2354/72V5.

It is hereby notified for general information that the following portions of land have been named as follows:—

| us ronos.                                  |                                  |                                     |
|--|----------------------------------|-------------------------------------|
| G T I.N. O                                 | Name                             | Public Plan<br>Kalgoorlie 1:250 000 |
| State Forest No. 8                         | Karramindie Forest               |                                     |
| Reserve 8480                               | Victoria Rock Nature<br>Reserve  | Boorabbin 1:250 000                 |
| Reserve 19211 and Forest<br>Reserve 198/25 | Kangaroo Hills Timber<br>Reserve | Kalgoorlie 1:250 000                |
| Reserve 19212                              | Yallari Timber Reserve           | Boorabbin 1:250 000                 |
| Reserve 19621                              | Scahill Timber Reserve           | Boorabbin 1:250 000                 |
| Forest Reserve 199/25                      | Kambalda Timber Reserve          | Widgiemooltha 1:250 000             |
| Reserve 32552                              | Binaronca Nature Reserve         | Widgiemooltha 1:250 000             |
| Reserve 33350                              | Kambalda Nature Reserve          | Widgiemooltha 1:250 000             |
| Reserve 35453                              | Kurrawang Nature Reserve         | 56/80                               |
|  |                                  |                                     |

#### LB201

#### LAND ACT 1933 CANCELLATION Culbin Townsite

Department of Land Administration Perth, 21st September 1990.

File No. 8810/906.

His Excellency the Governor in Executive Council has been pleased to approve, under section 10 of the Land Act 1933 of the cancellation of Culbin Townsite.

(Public Plan: Culbin Townsite)

#### LB202

#### LAND ACT 1933

#### CANCELLATION OF RESERVES

Made by His Excellency the Governor under section 37.

The following reserves have been cancelled.

DOLA File 1741/58.

Reserve No. 25579 (Wyening Lots 10, 11 and 12) "Conservation of Flora".

(Public Plan: Wyening Townsite (Landon Street).)

DOLA File 818/15.

Reserve No. 17667 (Wyening Lots 7 and 8) "Public Buildings (Commonwealth)".

(Public Plan: Wyening 1:2 000 10.30 (Landon Street).)

DOLA File 924/990.

Reserve No. 41086 (Bunbury Lot 715) "Use and Requirements of the Minister for Works".

(Public Plan: Bunbury 1:2 000 04.29 and 04.30 (Picton Road).)

DOLA File 64/04.

Reserve No. 9334 (Armadale Lot 9) "Use and Requirements of the Minister for Works".

(Public Plan: Perth 1:2 000 22.03 (Jull Street).)

DOLA File 1087/10.

Reserve No. 12702 (Nelson Location 13303) "Water Supply".

(Public Plan Deep River S.W. 1:25 000 Road No. 3792).

DOLA File 836/20.

Reserve No. 24080 (Nelson Location 7594) "Water".

(Public Plan: Deep River S.W. 1:25 000).

A. A. SKINNER, A/Executive Director.

#### **LB203**

#### CANCELLATION OF RESERVES

Department of Land Administration, Perth, 21 September 1990.

His Excellency the Governor in Executive Council has been pleased to approve, under section 37 of the Land Act 1933 of the cancellation of:

File No. 1163/989.

Reserve No. 41381 (Cockburn Sound Location 3040) "Public Recreation".

(Plan Perth 1:2 000 BG 34/8.06 (Hamilton Road).)

File No. 630/03

Reserve No. 9149 (Leonora Lot 491) "Police".

(Plan Leonora Sheet 5 (Manning Street).)

File No. 12687/09.

Reserve No. 18023 (Leonora Lot 509) "Church Site (Anglican)".

(Plan Leonora Sheet 5 (Tower Street).)

File No. 8810/06.

Reserve No. 11089 (Culbin Lots 4 and 29) "Excepted from Sale".

(Plan Culbin Townsite (Grieg Street).)

File No. 9832/07.

Reserve No. 11088 (Culbin Lots 12 and 13) "Public Buildings (State)".

(Plan Culbin Townsite (Grieg Street).)

File No. 9831/07.

Reserve No. 11086 (Culbin Lot 32) "Recreation".

(Plan Culbin Townsite (Hillier Street).)

File No. 3181/21.

Reserve No. 17797 (Culbin Lot 38) "School Site".

(Plan Culbin Townsite (Darkan Road).)

A. A. SKINNER, A/Executive Director

## LB701

## **ERRATUM**

File No. 551/1987; Ex. Co. No. 1747.

## LOCAL GOVERNMENT ACT 1960; PUBLIC WORKS ACT 1902 LAND RESUMPTION

Road Widening-Road No. 3504-Ridge Hill Rd-Shire of Kalamunda

Whereas an error occurred in the notice published under the above heading on page 4405 of Government Gazette No. 97 dated 31 August 1990 it is corrected as follows.

In the Description column of the Schedule delete "Folio 576" and insert " Folio 103 ".

## LOCAL GOVERNMENT

#### LG401

## LOCAL GOVERNMENT ACT 1960

Town of Northam

Fees and Charges—Council Facilities

Notice is hereby given that the following fees and charges were adopted by Council at its meeting on 29 August 1990.

Recreation Centre-Sporting Facilities

| , 0  | Up to 6 p.m.<br>Per Hour | 6 p.m11 p.m.<br>Per Hour |
|--|--------------------------|--------------------------|
|  | Afternoon<br>\$          | Evening<br>\$            |
| Basketball—Small Court   |                          | $13.00 \\ 25.00$         |
| Volleyball—Per Court —Total Area   |                          | 13.00<br>25.00           |
| Badminton—One Court  —Two Courts  —Three Courts                          | 10.00                    | 9.00<br>18.00<br>24.00   |
| Indoor Hockey—Per Court —Total Area                                      |                          | 13.00<br>25.00           |
| Table Tennis—Per Table Area  | 4.00                     | 8.00                     |
| Tennis—Per Court  —Total Area  |                          | 13.00<br>25.00           |
| Meeting Room   | 5.00                     | 5.00                     |
| Bar Facilities   | 8.00                     | 8.00                     |
| Kitchen Facilities   | 8.00                     | 8.00                     |
| Halls and Recreation Centre—Functions                                    |                          |                          |
| Town Rec.<br>Hall Centr  |                          |                          |
| Category 1   |                          |                          |
| Visiting Companies/Local Profit Organisations Plus Electricity 200 300   | 120 120                  | 80                       |
| Category 2   |                          |                          |
| Cabarets/Balls/Dances/Socials/ Weddings/Private Functions/School Socials | 90 90                    | 60                       |

| TO T   | IDITI OF     | 121111111111111111111111111111111111111 | VV AL                                 | Lar ocpucii      | 1001 1000           |
|--|--------------|---|---------------------------------------|------------------|---------------------|
|  | Town<br>Hall | Rec.<br>Centre                          | Lesser<br>Hall                        | Memorial<br>Hall | Jubilee<br>Pavilion |
| Local Organisations—non profit including Fetes/Bingo/Childrens' Shows/Church Groups/Political Meetings/Auctions/Rehearsals | 70           | 100                                     | 40                                    | 40               | 35                  |
| per hour or part thereof   | 20           | 25                                      | 10                                    | 10               | 10                  |
| (I) Liquor Permits \$6.00.   |              |   |                                       |                  |                     |
| (II) Electricity consumption included in h   | ire charge   | s except for                            | Category                              | 1-additiona      | l charge.           |
| (III) Kitchen and bar facilities included in   | hire char    | ge.                                     |                                       |                  |                     |
| (IV) Consecutive bookings—bookings for two first date and 25% discount on normal   |              |   |                                       |                  | mal fee on          |
| (V) The cost of breakages will be charged  | d at replac  | ement cost                              | of the iter                           | ns.              |                     |
| (VI) The bond for all categories of hire is  | set at \$25  | 50.00                                   |                                       |                  |                     |
| Swimming Pool Admission  |              |   |                                       |                  | \$                  |
| For every Adult and child over the age of  | 3 years (in  | ncluding spe                            | ctators)                              |                  | 1.30                |
| Season ticket for each adult   | -            | _                                       |                                       |                  | 38.00               |
| Season ticket for each child, including scho   | ool student  | ts up to the                            | age of 17                             | years            | 31.00               |
| Season ticket for a family, which shall be li  |              |   |                                       |                  |                     |
| under the age of 17 years  |              |   |                                       |                  | 105.00              |
| Half season family ticket  |              |   |                                       |                  | 60.00               |
| Books of 10 Concession tickets   |              |   |                                       |                  | 11.00               |
| Scholars of state and other registered prima<br>of season tickets who attend the pool according                            |              |   |                                       |                  |                     |
| hours  | _            |   |                                       |                  | 0.50                |
| Spectator entrance to vacation swimming of   |              |   |                                       |                  |                     |
| Books of 10 Concession tickets   |              |   | · · · · · · · · · · · · · · · · · · · |                  | 5.00                |

B. H. WITTBER, Town Clerk.

## LG402

## Shire of Collie

## Ranger

It is hereby notified for public information that Leicester Adkin Bowley has been appointed as from 10th September 1990 as an authorised officer pursuant to the following—

- (i) Local Government Act 1960-
  - Ranger/Pound Keeper (Section 449)
  - Parking By-laws including Disabled Parking By-laws (Sections 669A and 669B)
  - Litter/Refuse (Section 665B)

Free entrance provided for children under 3 years

- (ii) Dog Act 1976 for the purpose of-
  - Registering
  - Seizing, impounding, detaining and destroying of dogs
- (iii) Litter Act 1979—and effecting general Ranger duties within the district.

I. H. MIFFLING, Shire Clerk.

## LG403

## LOCAL GOVERNMENT ACT 1960

## Municipal Elections

Department of Local Government, Perth, 21 September 1990.

It is hereby notified, for general information in accordance with section 138 of the Local Government Act 1960, that the following persons have been elected members of the undermentioned Municipalities to fill the vacancies shown in the particulars hereunder—

Date of Election; Member Elected, Surname, First Names; Office; Ward; How Vacancy Occurred; (a) Effluxion of time; (b) Resignation; (c) Death; (d) Disqualified; (e) Other; Name of Previous Member; Remarks.

## City of Melville

8 September, 1990; Robartson, Clive Walter; Councillor; South East; (b); Burns, R. W.; Extraordinary.

C. WILLIAMS, Acting Secretary for Local Government.

LG404

## LOCAL GOVERNMENT ACT 1960

Shire of Toodyay
CLOSURE OF PRIVATE STREET

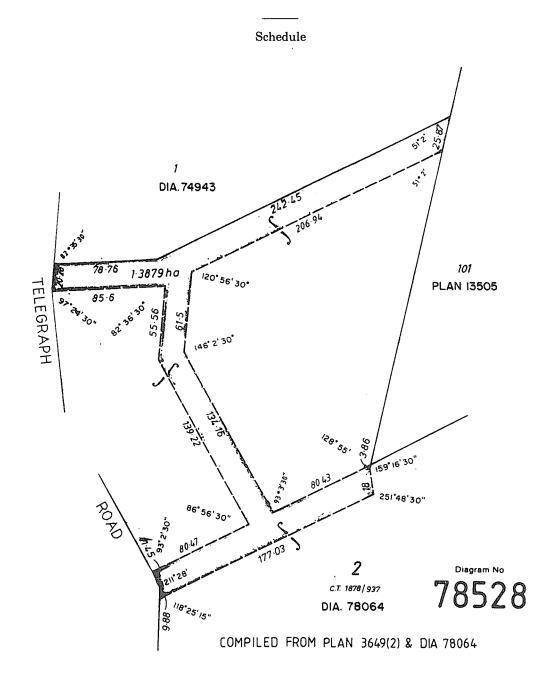
Department of Local Government, Perth, 17 September 1990.

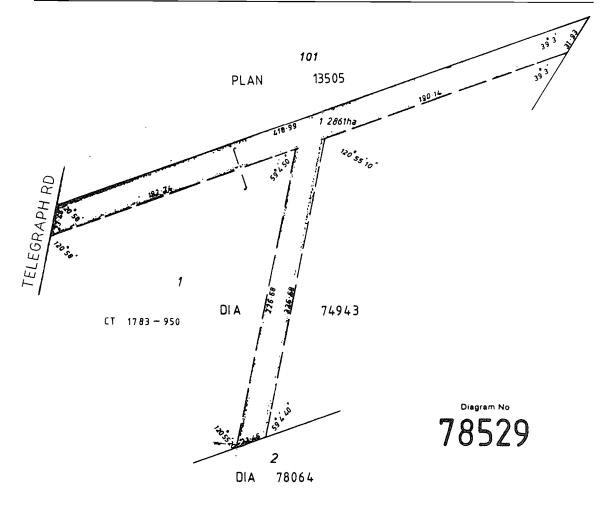
LG: T4-13 A;B.

It is hereby notified for public information that His Excellency the Governor has approved under the provisions of section 297A of the Local Government Act 1960, the resolution passed by the Shire of Toodyay that the private streets which are described as being—

- portion of Avon Location U3, being portion of the land coloured brown on Plan 3649 (2) and being part of the land contained in Certificate of Title Volume 36, Folio 260 be closed, and the land contained therein be amalgamated with adjoining Lot 94 Gibney Street, Toodyay;
- 2. portion of Avon Location U3, being portion of the land coloured brown on Diagram 78064, and being portion of the land contained in Certificate of Title Volume 526, Folio 156 and Certificate of Title Volume 36, Folio 260 be closed and the land contained therein be amalgamated with adjoining Lot 2 Telegraph Road, Toodyay, as shown in the attached schedule hereunder.

C. WILLIAMS, Acting Secretary of Local Government.





COMPILED FROM LTO PLANS 3649(2) & 13505 & DIA 74943

LG405

## LOCAL GOVERNMENT ACT 1960 HEALTH ACT 1911

Bunbury—Harvey Regional Council
Waste Disposal Authority

To whom it may concern.

At a meeting of Council held on 9th July, 1990 it was resolved that the charges specified hereunder be imposed with the exception of the holders of tip pass cards with a vehicle listed in the light category section.

## FEES

| Light Vehicles  |                  |
|---|------------------|
| Per car or station wagon  | \$3.00<br>\$5.00 |
| Per trailer (up to $2.1 \text{ m} \times 1.2 \text{ m}$ ) and utility |                  |
| (1.8 m x 1.2 m) or trailers with sides exceeding 600 mm               | \$10.00          |
| Heavy Vehicles-Weighbridge  |                  |
| Any load exceeding 1 tonne but not exceeding 3 tonne                  | \$20.00          |
| Loads in excess of 3 tonne  | \$6.00           |
|   | per tonne        |
| Tyres—all tyres accepted  | \$1.50 ea        |
| Car Bodies  | \$10.00 ea       |
| Dated this 17th day of September, 1990.                               |                  |

A. G. BRICKNELL, Chairperson. I. STEELE, Secretary/Manager.

LG501

## LOCAL GOVERNMENT ACT 1960; HEALTH ACT 1911

Shire of Northampton

Memorandum of Imposing Rates

At an Ordinary Meeting of the Shire of Northampton held on 17th August, 1990 it was resolved that the following rates and charges specified hereunder shall be imposed on all rateable property within the Shire of Northampton for the year ending 30 June 1991 in accordance with the provisions of the Local Government Act 1960 and the Health Act 1911.

Dated this 10th day of September 1990.

R. W. ALLEN, Shire President. C. J. PERRY, Shire Clerk.

Land Zone

Rate in Dollar

Kalbarri-Scheme 4

Zone Group 1-

Residential, Miscellaneous and Specified Area—Roadworks

5.8758 GRV

Residential R12, 15, 17, 20, 25, 30, 40, 50, 60

Pubic Assembly Special Site

Special Rural Zone Group 2—

Residential and Specified Area (Roadworks)

5.6240 GRV

Residential R2, 5, 10 Residential Development

Zone Group 3-

Commercial and Specified Area (Roadworks)

5.8758 GRV

Commercial

Holiday Accommodation Tourist Accommodation

Zone Group 4-

Industry and Specified Area (Roadworks)

5.8758 GRV

Service Industry General Industry

Composite Light Industry

Zone Group 5-

Industry and Specified Area (Industrial Roadworks)

11.9784 GRV

as specified in:

Shire of Northampton (Specified Area)

Order No. 1 1990

Other Scheme 1

Zone Group 6-

Other Townsites

5.3823 GRV

Northampton Port Gregory Horrocks

Zone Group 7-

Other Townsites

1.4723 UV

Isseka Binnu Ajana

Zone Group 8-

Rural 1.4723 UV

Rural

Zone Group 9-

Urban Farmland 5.3822 GRV

Northampton

Zone Group 10-

Urban Farmland 1.4722 UV

Isseka

Zone Group 11-

Mining Tenements 1.4723 UV

Mining

## Minimum Rates-

A minimum rate for each separate location, lot or other piece of rateable land with the exception of land rated as Urban Farmland, will apply as follows:

GRV \$150.20 UV \$146.10

#### Discount-

Six per cent on all current rates paid in full at the Council Office within 35 days of the date of issue of the notice of valuation and rate.

### Penalty

Ten per cent on all rates outstanding at 31 January 1991 except as otherwise provided for in the Local Government Act.

## Sanitation Charges-

Domestic

Northampton, Port Gregory, Horrocks-\$75 per annum for one weekly

service.

Kalbarri \$93 per annum for one weekly service.

Commercial

\$245 per annum for twice weekly service.

Holiday

\$124 per annum for each 5 units or part thereof.

Accommodation Caravan Park

\$464 per annum for twice weekly service.

Industrial

\$140 per annum for twice weekly service.

#### LG502

## CORRIGENDUM LOCAL GOVERNMENT ACT 1960 HEALTH ACT 1911

Shire of Coolgardie

Memorandum of Imposing Rates

An error occurred in a notice which appeared under the above heading on page 4807 of Government Gazette (No. 104) on 14th September 1990.

Under the category of General Rates the rate in the dollar was shown as 8.617 cents in the dollar for Gross Rental Value—the correct figure should have been 8.728 cents in the dollar.

Also it was shown as 10.057 cents in the dollar for Unimproved Value—the correct figure should have been 10.536 cents in the dollar.

## LG503

## LOCAL GOVERNMENT ACT 1960 HEALTH ACT 1911

Shire of Upper Gascoyne
Memorandum of Imposing Rates

To whom it may concern.

At a Meeting of Council held on 30th August 1990, it was resolved that the Rates and Charges specified hereunder should be imposed on all rateable property within the Shire for the year ending 30th June 1991, in accordance with the Local Government Act 1960, and Health Act 1911. Dated 30th August 1990.

R. M. COLLINS, President. A. E. G. FISHER, Shire Clerk.

## Schedule of Rates and Charges

## General Rate:

0.0732¢ in the dollar on all G.R.V.

0.0732¢ in the dollar on all Unimproved Values

Minimum Rate: \$80 on any Lot, Location or Assessment.

Discount: A Discount of 10% will be allowed on all current rates paid on or before 30th September 1990.

Penalty: A Penalty of 10% will apply to all rates outstanding after 31st January 1991.

LG504

## LOCAL GOVERNMENT ACT 1960 HEALTH ACT 1911

Memorandum of Imposing Rates

To whom it may concern.

At a Meeting of the Meekatharra Shire Council held on 18th August 1990, it was resolved that the rates specified hereunder be imposed on all rateable property within the Municipality in accordance with the provisions of the Local Government Act 1960, and the Health Act 1911.

Dated 17th September 1990.

T. R. HUTCHINSON, President. M. T. HOWIESON, Shire Clerk.

## Schedule of Rates and Charges Levied

General Rate: 6.125 cents in the dollar on Gross Rental Value

11.42 cents in the dollar on Unimproved Value (Pastoral)

11.42 cents in the dollar on Unimproved Value (Mining)

Minimum Rate-

\$75.00 per assessment

Rubbish Removal Charges-

| General             | Residential   | \$130.00 per annum<br>\$225.00 per annum<br>\$400.00 per annum<br>\$770.00 per annum<br>\$40.00 per annum |
|---------------------|---|---|
| Dominion Mining Res | sidential Subdivision                                 |   |
|                     | —Houses and Duplex Buildings —Single Persons Quarters | \$130.00 per annum<br>\$70.00 per annum   |
| Bluebird Gold Mine  |   |   |
|                     | 6 Days Per Week                                       | \$1 540.00  |

LG601

## **BUSH FIRES ACT 1954**

Shire of Victoria Plains

Notice to all Owners and Occupiers of Land within the Shire of Victoria Plains REQUIREMENT TO CLEAR FIREBREAKS

Pursuant to the powers contained in section 33 (1) of the Bush Fires Act 1954 you are hereby required to plough, cultivate, scarify, burn or otherwise clear firebreaks on all land owned or occupied by you by the fifteenth day of October 1990 and thereafter to keep these firebreaks clear of inflammable matter until the twentyninth day of March 1991. Firebreaks are required in the locations and to the specifications detailed below.

### RURAL LAND.

- (a) Firebreaks not less than 2.5 m wide shall be provided inside and along and within 20 metres of the whole of the external boundaries of each property, and immediately surrounding all buildings and haystacks, or in such other alternative positions for which permission has been granted under paragraph 4 (d).
- (b) Firebreaks not less than 20 m wide shall be provided immediately surrounding all bush which has been bulldozed, chained or prepared in any similar manner for clearing (whether it is intended to burn the bush or not).
- (c) Firebreaks not less than  $2.5\,m$  wide to be provided in such order positions as are necessary to divide land into areas each not exceeding  $400\,$  hectares.
- 2. TOWNSITES: Owners and Occupiers of land within the townsites of Bolgart, Calingiri, Yerecoin, Piawaning and Mogumber shall clear the land of all inflammable matter, or shall clear a firebreak not less than 1 m wide around and immediately within the boundaries of each individual lot where the area of the lot does not exceed 5000 m², or not less than 2.5 m wide where the area of the lot exceeds 5000 m². Where adjoining land is in common ownership or occupancy, firebreaks may be constructed so as to encompass such lots collectively. Firebreaks not less than 2.5 m wide shall be constructed around all buildings and haystacks situated on the land.

- 3. FUEL DUMPS/TANKS/DEPOTS: Where there are flammable liquid or gas containers on the land, whether such containers are full or empty, owners and occupiers shall comply with the requirements of the Explosives and Dangerous Goods Act 1961 and the Flammable Liquids Regulations 1967, and shall-
  - (a) Townsite Land—Clear the whole of the land of inflammable matter.
  - (b) Rural Land-Locate such dumps/tanks/ramps not less than 15 metres from any public thoroughfare or improvement upon the land, and construct firebreaks not less than 6 metres in width around and immediately adjacent to all such installations.

#### 4. GENERAL.

- (a) The term "inflammable matter" for the purposes of this notice includes bush (as defined in the Bush Fires Act 1954), timber, boxes, cartons, paper and the like inflammable materials, rubbish and any combustible matter, but not include buildings, or growing bushes, green standing trees or plants in gardens or lawns.
- (b) The penalty for failing to comply with this notice is a fine of not more than one thousand dollars (\$1 000) and a person in default is also liable, whether prosecuted or not, to pay the cost of performing the work directed in this notice.
- (c) If the requirements of this notice are carried out by burning, such burning must be in accordance with the relevant provisions of the Bush Fires Act.
- (d) It it is considered impractical for any reason to clear firebreaks as required by this notice, you may apply to the council or its duly authorised officer not later than the 5th day of October 1990, for permission to provide firebreaks in alternative positions on the land. If permission is not granted by the council or its duly authorised officer, you shall comply with the requirements of this notice. By Order of the Council.

Dated 20 August 1990.

F. B. COOPER, Shire Clerk.

Notations: The above order allows for modification of firebreak requirements subject to approval of council. Request for approval may be made to your nearest Bush Fire Control Officer or to the Shire Clerk. Firebreaks must not be constructed on road verges except with written approval of council, and council has instructed that it will grant such approval only in exceptional circumstances.

LG602

## **BUSH FIRES ACT 1955**

Shire of Dandaragan Notice to all owners and/or occupiers of land within in the Shire of Dandaragan

### **Firebreaks**

Pursuant to the powers contained in section 33 of the above Act, you are hereby required on or before the 1st day of November, 1990 to clear all inflammable materials, firebreaks in accordance with the following, and thereafter to maintain the firebreaks clear of all inflammable material up to and including the 29th day of March, 1991.

- 1. Clear of all inflammable material, firebreaks at least three (3) metres wide inside and within fifty (50) metres of all external boundaries of all improved and unimproved land owned or occupied by you. For the purpose of this section, all road reserves are to be taken as boundaries.
- 2. Where the bush on the land owned or occupied by you has been bulldozed, chained or prepared in any similar manner for clearing by burning (whether you intend to burn the bush or not), clear of all inflammable materials, firebreaks not less than twenty (20) metres wide immediately inside the external boundaries of the land on which bulldozed, chained or otherwise prepared bush is situated.
- 3. Where there is standing timber on land owned or occupied by you and it is intended to burn such timber, to clear of all inflammable material, firebreaks not less than twenty (20) metres wide immediately inside the external boundaries of the land on which the timber is standing.
- 4. Landowners and/or occupiers adjoining Vacant Crown Land are, in addition to the above, encourages to maintain external firebreaks where their property adjoins the Vacant Crown Land.

Urban land (all land within the townsites of Dandaragan, Badgingarra, Cervantes and Jurien) you shall clear lots of all debris, dry grass, dry bush, etc., of an inflammable nature.

That within townsites, on all undeveloped lots, that a 2 metre wide firebreak be slashed around boundaries of each lot and that all dry material be removed from the break.

#### General

In situations where construction of firebreaks in accordance with the Order may aggravate soil erosion problems or where the owner or occupier of land considers a more effective system of fire protection can be obtained or for any other reason, Council may approve an application for alternative siting of firebreaks. If for any reason it is considered impractical to clear firebreaks as required by this notice, you may apply to the Council or its authorised officer not later than the 15th day of October for permission to provide firebreaks in alternative positions. If permission is not granted by the Council or its authorised Officer, you shall comply with the requirements of this

The penalty for failing to comply with this notice is a fine of \$400 and a person in default is also liable, whether prosecuted or not, to pay the cost of performing the work directed in this notice, if it is not carried out by the owner or occupier by the date required by this notice.

If the requirements of this notice are carried out by burning, such burning must be in accordance with the relevant provisions of the Bush Fires Act.

By Order of the Council,

B. J. GOLDING, Shire Clerk.

LG603

## **BUSH FIRES ACT 1954**

Shire of Harvey PUBLIC NOTICE

## CAMPING AND COOKING FIRES

With reference to the provisions of section 25 (1a) of the Bush Fires Act, notice is hereby given that the lighting of cooking and camping fires is prohibited throughout the whole of the Shire of Harvey during the prohibited burning time (15th December to 14th March of any year), except with the written authority of Council, or in properly constructed fire places situated in authorised areas.

No cooking or camping fires to be lit on days where "Very High" or "Extreme" fire danger day has been forecast.

Authorised Places:

- Clifton Road Swimming Hole—Yarloop
   Willowdale Picnic Site—Willowdale
   Windmill Picnic Site—Logue Brook Dam
- 4. Saddleback Dam-Logue Brook Dam
- 5. Clarke Picnic Area—Logue Brook Dam 6. Logue Dam Wall Picnic Area-Logue Brook Dam
- 7. The Pine Picnic Area-Logue Brook Dam
- 8. Logue Brook Caravan Park and Camping Area
- 9. The Rock—Logue Brook Dam
- 10. Hoffman's Mill Campsite
- 11. Maverick Road—Picnic Site
- 12. Trout Ladder-Stirling Dam
- 13. Ricketty Bridge Picnic Site—Quindanning Road
- 14. Rocky Crossing Picnic Site—Stirling Dam
- 15. Stirling Dam Entrance Picnic Site16. Stirling Dam—Upper Wall
- 17. Stirling Dam—Lower Wall
- 18. Lancaster Road-Picnic Site 19. Gervasse State Forest Picnic Site
- 20. Coalfields Highway Turn-off Picnic Site-Roelands
- 21. The Elbow Picnic Site-Collie River, Australind
- 22. SCM Chemicals Barbecue Area—Leschenault Foreshore
- 23. Christina Street Barbecue Area—Leschenault Foreshore
- 24. The Cut-Leschenault Penisular
- 25. Ridley Place Boat Ramp-Leschenault Foreshore
- 26. Elinor Bell Road Barbacue Area—Leschenault Foreshore
- 27. Balmoral Boulevarde Barbecue Area—Leschenault Foreshore
- 28. The Paper Barks-Leschenault Foreshore
- 29. Binningup Beach Barbecue Area
- 30. Myalup Beach Barbecue Area
- 31. Apex Park—Old Coast Road, Myalup 32. Old Wittakers Mill—Old Coast Road, Preston
- 33. Stirling Park Barbecue Area-Harvey
- 34. Blackboy Picnic Site-Honeymoon Road 35. Thompson's Pool-Harvey Weir
- 36. Harvey Weir-Picnic Site
- 37. Brunswick River Swimming Area
- 38. The Jungle Barbecue Area—Harvey.

Note: This prohibition does not include home barbecues lit at private premises or at facilities provided within registered caravan parks.

By Order of Council.

LG604

## **BUSH FIRES ACT 1954**

City of Wanneroo

At a Meeting of Council on 22 August 1990, the undermentioned persons were authorised to be Bush Fire Control Officers under the provisions of the Bush Fires Act 1954. The authorisation applies to the Municipality of the City of Wanneroo during the 1990-1991 bush fire season.

Chief Fire Control Officer-

Mr K. W. Smith

Deputy Chief Bush Fire Control Officers-

M. Hayes, I. H. Roy, J. A. Bettini

Fire Weather Officer-

Mr K. W. Smith

Deputy Fire Weather Officer-

Mr T. M. Trewin

Bush Fire Control Officers-

T. Trewin, A. Hudson, M. Sciaresa, P. Hrovatin, P. McDonald, A. Morrison, W. R. Allen, R. Wigmore, T. Olden

A. ROBSON, Acting Town Clerk.

LG605

#### **BUSH FIRES ACT 1954**

Shire of Capel

Notice to all owners and/or occupiers of land in the Shire of Capel

With reference to Section 33 of the Bush Fires Act, you are required to carry out fire prevention work on land owned or occupied by you in accordance with the provisions of this order.

This work must be carried out by 30th November, 1990 and kept maintained throughout the summer months until the close of the Restricted Burning Period on the 26th April, 1991.

An inspection of firebreaks and hazard removal will be carried out in all areas of the Shire by an Authorised Officer after 30th November, 1990.

Persons who fail to comply with the requirements of this order may be issued with an infringement notice or prosecuted with an increased penalty, and additionally, Council may carry out the required work at cost to the owner or occupier.

Definitions:

For the purpose of this Order the following definitions apply:

"FIREBREAK" means ground from which all inflammable material has been removed and on which no inflammable material is permitted to accumulate during the Prohibited and Restricted Burning Times.

"GREENBELT AREA" means all rural and urban land located west of-

- Minninup Road: from the northern boundary of the Shire of Capel to the junction of Minninup Road and Fishermens Road.
- (ii) The un-named Road: from the junction of Minninup Road and Fishermens Road to its junction with Mangles Road.
- (iii) Mangles Road: from its junction with the un-named road in (ii) south to its junction with Capel North West Road.
- (iv) Capel North West Road: from its junction with Mangles Road South to its junction with Ludlow North Road.
- (v) Ludlow North Road: from its junction with Capel North West Road south to the southern boundary of the Shire of Capel.

"HAYSTACK" means any collection of hay including fodder rolls placed or stacked together. "PINE PLANTATION"

- (i) A Plantation is any area of planted pines or eucalyptus species exceeding 3 ha. in area.
- (ii) A Windbreak is a planted area a maximum of 15m wide by with no defined length.
- A. RURAL AND SPECIAL RURAL LAND: (All land other than a pine plantation and that listed as URBAN):
  - 1. Firebreaks at least 2 metres in width and not more than 100 metres from the perimeter of all buildings and haystacks situated on the land so as to completely surround the buildings and haystacks.

- Firebreaks at least 2 metres in width immediately inside and along all external boundaries so as to form a continuous break all around the holding except where an exemption has been granted. (Roadside firebreaks do not constitute a legal firebreak under the Bush Fires Act).
- 3. Lessees of Railway Reserves shall have a firebreak at least 3 metres in width along the common boundary between the land leased from Westrail and other land owned or occupied.
- B. URBAN LAND (Residential, Commercial and Industrial land within a townsite or within any area subdivided for residential purposes, including Gelorup):
  - Where the area of land is 2024 square metres (approximately 1/2 acre) or less, remove all flammable material on the land except living standing trees from the whole of the land, and
  - 2. Where the area of land exceeds 2024 square metres (approximately ½ acre) clear of all flammable materials firebreaks of at least 2 metres wide, immediately inside all external boundaries of the land and also immediately surrounding all buildings situated on the land.

NOTE: GREENBELT AREA: A standard size firebreak is required on boundaries adjoining the west side of:

- (i) Minninup Road: from the northern boundary of the Shire of Capel to the junction of Minninup Road and Fishermens Road.
- (ii) The un-named Road: from the junction of Minninup Road and Fishermens Road to its junction with Mangles Road.
- (iii) Mangles Road: from its junction with the un-named road in (ii) south to its junction with Capel North West Road.
- (iv) Capel North West Road: from its junction with Mangles Road south to the Mallokup Bridge. PINE PLANTATIONS:

## Boundary Firebreaks:

On the horizontal plane a firebreak shall be provided 15 metres wide and immediately adjoining all external boundaries of the planted area. The outer 10 metres will be cleared of all flammable material while the inner 5 metres, ie that portion closest to the trees, may be kept in a reduced fuel state, ie by slashing or grazing grass provided that the height of the grass does not exceed 8 cm.

On the vertical plane a clear space 10 metres high will be maintained above outer 10 metres of the firebreak.

### Internal Firebreaks:

Plantations shall be subdivided into areas not exceeding 30 hectares by firebreaks 6 metres wide which shall be cleared of all flammable material.

In the vertical plane a clearance of a minimum height of 4 metres from the ground level will be maintained above the firebreak.

### Special Risks:

(i) Public Roads and Railway Reserves:

Firebreaks 15 metres wide shall be maintained where the planted area adjoins public roads and railway reserves. The specification will be as for "Boundary Firebreaks" on planted areas.

(ii) Powerlines:

Firebreaks shall be provided along powerlines where they pass through or lie adjacent to planted areas. The specification of the width and the height of clearing shall be in accordance with State Energy Commission specifications.

## FUEL AND/OR GAS DEPOTS:

In respect of land owned or occupied by you on which is situated any container normally used to contain liquids or gas fuel, including the land on which any ramp or supports are constructed, you shall have land clear of all flammable materials.

R. G. BONE, Shire Clerk.

LG606

## **BUSH FIRES ACT 1954**

Shire of Manjimup

Notice to all Occupiers/Owners of Land

Pursuant to the powers contained in section 33 of the above Act owners and/or occupiers of land situated within the Shire of Manjimup shall have firebreaks or remove inflammable material from the land owned or occupied by you in accordance with the dates specified hereunder and in such places and to such dimensions as required by this notice unless otherwise specified.

### Specified Dates

Zone 6 (Northcliffe/Walpole) January 1, 1991 to April 15, 1991.

Zone 8 (Manjimup/Pemberton) December 22, 1990 to April 15, 1991.

#### 1. Rural Land

- a. Trafficable firebreak clear of all inflammable material and not less than three metres wide shall be constructed inside and within 15 metres of the boundaries of all land, where trees, bush or scrub adjoin the boundary of that land and the trees, bush or scrub predominantly cover an area of land exceeding one hectare.
- b. Firebreaks, clear of all inflammable material and not less than three metres wide shall be constructed as close as reasonably practicable around the immediate surrounds of all buildings.
- c. Where rural land whether cleared or uncleared abuts the gazetted townsite boundary of the towns of Manjimup, Pemberton, Northcliffe and Walpole, three metre wide firebreaks shall be constructed immediately along the common boundary.
- d. Firebreaks not less than three metres wide shall be constructed around the perimeters of all coarse grain crops and such firebreaks shall be kept clear of inflammable material until the crop has been harvested.
- 2. Townsites Land (including Residential, Commercial, Industrial, Deferred Urban and Special Rural whether such land is occupied or not).
  - a. Where the land is 2 024 square metres (approx 0.5 acre) or less, removal of all inflammable material from the whole of the land. (For the purpose of this notice, inflammable material does not include live standing trees, cultivated plants or shrubs in gardens).
  - b. Where the land exceeds 2 024 square metres (approx 0.5 acre) you shall have firebreaks not less than three metres wide and clear of all inflammable material immediately inside and along all external boundaries of the land and immediately surrounding all buildings, haystacks and improvements on the land.
- 3. Fuel and Gas Storage Containers/Installations: In respect of any land owned or occupied by you upon which there is situated any container/installation used for the storage of inflammable liquid or gas fuels you shall
  - a. Townsite Land: Clear the whole of the land of inflammable material.
  - b. Rural Land: Locate such containers/installations not less than 3m from every public thoroughfare or improvement upon the land. Containers of low pressure gas not exceeding 46 kilogram capacity and for domestic usage only are exempt from this clause.
    - Construct firebreaks not less than 6 metres in width around and immediately adjacent to all such containers/installations.
- 4. Plantations: For the purpose of this notice a "Plantation" shall be defined as land upon which any Pine or Eucalyptus species of tree being planted of an area exceeding 8 hectares and "boundary" shall mean parcels of plantation land under separate ownership, title, lease or any form of contractual or financial arrangement whatsoever.

You shall on Plantations-

- a. Construct firebreaks not less than 10 metres in width around and immediately inside all external boundaries of such land.
- b. Construct firebreaks not less than 6 metres in width within the plantation so as to subdivide the plantation into areas or compartments each not exceeding 28 hectares.
- c. Trees within 2 metres of the edge of any firebreak to be pruned so that access along the firebreaks is not impeded by branches.
- d. A map of each plantation showing roads, firebreaks, access points and water points shall be lodged with the Council on or before December 15, 1990.

Power Lines:—Where power lines pass through or are immediately adjacent to plantations SEC regulations must be strictly adhered to.

All firebreaks as required by section 4 of this notice shall be constructed to a standard trafficable by tractor/trailer fire units and four wheel drive vehicles.

- 5. Penalty: The penalty for not complying with this notice is a fine not exceeding \$1 000 and a person in default is also liable, whether prosecuted or not, to pay the cost of performing the work required by this notice.
- 6. If it is considered impracticable for any reason to clear firebreaks or remove inflammable material as required by this notice you may apply to Council or its duly authorised officer not later than December 15, 1990 for permission to provide firebreaks in alternative positions or to take alternative measures to abate fire hazards on the land. Any such application must bear the signature of the Fire Control Officer for the area signifying his agreement to the variation. If permission is not granted, you shall comply with the requirements of this notice.

The Council forwards a copy of an abridged firebreak order each year to all landholders. The Firebreak Order is also published in the Warren Blackwood Times and additional copies are available from the Shire Office. The requirements of this order are considered to be the minimum standard of fire prevention work required to protect not only individual properties but the district generally. In addition to this order Council may issue separate special orders to owners or occupiers if hazard removal is considered necessary in some specific area.

By Order of the Council.

LG901

## LOCAL GOVERNMENT ACT 1960

Shire of Nungarin

## NOTICE OF INTENTION TO BORROW

Proposed Load (No. 53) of \$40 000

Pursuant to section 610 of the Local Government Act 1960 the Shire of Nungarin hereby gives notice of its intention to borrow money by the sale of debentures on the following terms and for the following purposes: \$40 000 for a period of 4 years repayable at the Rural and Industries Bank, Nungarin, by 8 half yearly instalments of principal and interest. Purpose: Plant Purchases.

Plant, specifications, estimates of cost and the statement required under section 609 of the Local Government Act 1960, are open for inspection at the office of the Council during normal office hours, for a period of 35 days following the publication of this notice.

Dated this 11th day of September 1990.

B. N. CORNISH, President.P. J. VARRIS, Shire Clerk.

LG902

## LOCAL GOVERNMENT ACT 1960

Shire of Wandering

Notice of Intention to Renegotiate Terms of Borrowing

Existing Loan No. 37

Pursuant to section 610 of the Local Government Act 1960, the Shire of Wandering hereby gives notice that it proposes to renegotiate the terms of repayments of the loan originally published in the *Government Gazette* of 10 January 1986 and amended by corrigendum on 31 January 1986 after expiry of the initial four year period, by sale of debenture or debentures as follows—

Balance of loan for a period of six (6) years repayable at the office of the Shire of Wandering by equal half-yearly instalments of principal and interest.

The loan is to be renegotiated after the six year interval at the interest rate then applicable. The purpose of the loan remains unaltered.

Statements as required by section 609 of the Local Government Act 1960 are available for inspection at the Office of the Council during normal office hours for a period of 35 days after the date of publication of this notice.

Dated this 16th day of August 1990.

K. J. PRICE, President.G. N. EVANS, Shire Clerk.

LG903

### LOCAL GOVERNMENT ACT 1960

Notice of Intention to Borrow Proposed Loan No. 48 of \$75 000

Pursuant to section 610 of the Local Government Act 1960, the Shire of Capel hereby gives notice that it proposes to borrow money, by the sale of a debenture, repayable at the Office of the Council, by equal half yearly instalments of principal and interest for the following term and purpose—

Loan No. 48-\$75 000-5 Year Term-Purchase of Plant-Truck and Dog Trailer.

Plans and specifications and estimates as required by section 609 are available for inspection at the office of the Council during business hours for thirty-five (35) days after publication of this Notice.

Dated this 31st day of August 1990.

W. C. SCOTT, President. I. P. ASHDOWN, Acting Shire Clerk.

## MAIN ROADS

**MA501** 

MRD 42-21-I V3

## MAIN ROADS ACT 1930; PUBLIC WORKS ACT 1902 NOTICE OF INTENTION TO TAKE OR RESUME LAND

The Minister for Works hereby gives notice, in accordance with the provisions of section 17 (2) of the Public Works Act 1902, that it is intended to take or resume under section 17 (1) of that Act the pieces or parcels of land described in the Schedule hereto and being all in the Northam District, for the purpose of the following public works namely, widening and realignment of Great Eastern Highway (100.1-120.32 SLK Section) with subsidiary roads and subject to control of access and that the said pieces or parcels of land are marked off on Plan MRD WA 8110.4, 8110-5, 8110-6 to 8110-14-1, 8110-15-2 and 8125-234 which may be inspected at the office of the Commissioner of Main Roads, Waterloo Crescent, East Perth.

Schedule

| No | Owner or Reputed<br>Owner   | Occupier or Reputed<br>Occupier                                     | Description  | Area<br>(Approx)     |
|----|---|---|--|----------------------|
| 1. | Harold Peter Dempster<br>(three undivided fourth<br>shares) and Muriel<br>West Dempster (one<br>undivided fourth share) | Honourable Minister<br>for Works (Purchaser<br>vide Caveat D596277  | Portion of Avon Location N1 and being part of Lot 5 and part of Lot 3 on Plan 927 and part of the land on Plan 1272; portion of Avon Location 2054 and being part of Throssell Estate Lot 50 all being part of the land comprised in Certificate of Title Volume 1361 Folio 614. | 34.5 ha              |
| 2  | Harold Peter Dempster<br>(three undivided fourth<br>shares) and Muriel<br>West Dempster (one<br>undivided fourth share) | Honourable Minister<br>for Works (Purchaser<br>vide Caveat D596277) | Portion of Grass Valley Lots 94<br>and 97 and being part of the<br>land comprised in Certificate of<br>Title Volume 1262 Folio 450.  | 5 685 m <sup>2</sup> |
| 3. | Whitegates Holdings Pty Ltd   | Honourable Minister for Works                                       | Portion of Avon Location 10200<br>and being part of the land com-<br>prised in Certificate of Title<br>Volume 1361 Folio 616.  | 872 m <sup>2</sup>   |
| 4. | Whitegates Holdings<br>Pty Ltd  | Honourable Minister<br>for Works                                    | Portion of Avon Location 8706<br>and being part of the land com-<br>prised in Certificate of Title<br>Volume 1638 Folio 775.   | 61 m <sup>2</sup>    |

Dated this 19th day of September 1990.

J. F. ROSE, Acting Director, Administration and Finance.

MA502

MRD 42-53-E.

## MAIN ROADS ACT 1930 (AS AMENDED); PUBLIC WORKS ACT 1902 (AS AMENDED) NOTICE OF INTENTION TO TAKE OR RESUME LAND

The Minister for Works hereby gives notice, in accordance with the provisions of Section 17 (2) of the Public Works Act 1902 (as amended) that it is intended to take or resume under section 17 (1) of that Act the pieces or parcels of land described in the Schedule hereto and being all in the Capel District, for the purpose of the following public works namely, widening of the Bunbury-Augusta Road (12.19-12.96 and 15.60-17.82 SLK Section) and that the said pieces or parcels of land are marked off on Plan MRD WA 9002-055, -056, -057, -058, -059, 8902-160-1, 8902-146-1, 8902-151 and 9002-0049 which may be inspected at the office of the Commissioner of Main Roads, Waterloo Crescent, East Perth.

## Schedule

| No. | Owner or Reputed<br>Owner  | Occupier or Reputed<br>Occupier                          | Description  | Area<br>(Approx)     |
|-----|--|--|--|----------------------|
| 1.  | Warner Paulette & Judith Ann Paulette (one undivided half share) and Lachlan Colin Cameron and Carol Wyn Prow (one undivided half share) | W. & J. A. Paulette<br>and L. C. Cameron &<br>C. W. Prow | Portion of Wellington Locations 679 and 677 and being Lot 47 on Diagram 31958 and being part of the land comprised in Certificate of Title Volume 45 Folio 31A.      | 150 m²               |
| 2.  | Maxwell Dennis Tilley<br>and Carol Anne Tilley   | M. D. & C. A. Tilley                                     | Portion of Wellington Location 677 and being Lot 48 on Diagram 31958 and being part of the land comprised in Certificate of Title Volume 452 Folio 178A.             | 605 m²               |
| 3.  | Sydney Fulton Hag-<br>garty and Kathleen<br>Margaret Haggarty  | S. F. & K. M. Haggarty                                   | Portion of Wellington Location 677 and being Lot 49 on Diagram 31958 and being part of the land comprised in Certificate of Title Volume 229 Folio 198A.             | 530 m²               |
| 4.  | Kurt Schinzig and<br>Florence Elizabeth<br>Schinzig  | K. & F. E. Schinzig                                      | Portion of Wellington Location 677 and being Lot 50 on Diagram 31958 and being part of the land comprised in Certificate of Title Volume 563 Folio 26A.              | 810 m <sup>2</sup>   |
| 5.  | James Archibald and<br>Mary Smith Archibald  | J. & M. S. Archibald                                     | Portion of Wellington Locations 676 and 677 and being Lot 51 on Diagram 31958 and being part of the land comprised in Certificate of Title Volume 14 Folio 194A.     | 1 140 m²             |
| 6.  | Trevor William Cooper<br>and Sandra Lee Cooper   | T. W. & S. L. Cooper                                     | Portion of Wellington Location 676 and being Lot 52 on Diagram 31958 and being part of the land comprised in Certificate of Title Volume 1763 Folio 479.             | 1 160 m <sup>2</sup> |
| 7.  | Barbara Dawson   | B. Dawson  | Portion of Wellington Location 676 and being Lot 53 on Diagram 31958 and being part of the land comprised in Certificate of Title Volume 13 Folio 367A.              | 1 025 m <sup>2</sup> |
| 8.  | David Ian Bourne and<br>Raymond Walter<br>Bourne   | D. I. & R. W. Bourne                                     | Portion of Wellington Location 47 and being part of Lot 3 on Plan 4432 (Sheet 2) and being part of the land comprised in Certificate of Title Volume 1414 Folio 535. | 3.929 0 ha           |
|     | David Ian Bourne and<br>Raymond Walter<br>Bourne   | D. I. & R. W. Bourne                                     | Portion of Wellington Location 47 and being Lot 5 and part of Lot 4 on Plan 4432 and being part of the land comprised in Certificate of Title Volume 1040 Folio 592. | 2.140 0 ha           |

## MARINE AND HARBOURS

## MH401

## WESTERN AUSTRALIAN MARINE ACT 1982

Restricted Speed Areas—All Vessels

Department of Marine and Harbours, Fremantle. 21 September 1990.

Acting pursuant to the powers conferred by section 67 of the Western Australian Marine Act 1982 the Department of Marine and Harbours by this notice revokes sub-paragraph 2 (f) of the notice published in the *Government Gazette* on 30 October 1987 relating to the speed limit at the Town of Bunbury. Provided however that such revocation will only apply upstream of the Stirling Street Boat Ramp and is only applicable to bona fide competitors from the Stirling Go Boat Club between noon and 5.00 p.m. on Saturday, 29 September and Sunday, 30 September 1990.

J. M. JENKIN, Executive Director.

### MINDS

#### MN301

# EXPLOSIVES AND DANGEROUS GOODS (AUTHORIZED EXPLOSIVES) AMENDMENT ORDER (No. 7) 1990

Made by His Excellency the Governor in Executive Council under section 14.

1. This Order may be cited as the Explosives and Dangerous Goods (Authorized Explosives) Amendment Order (No. 7) 1990.

#### Commencement

2. This Order shall take effect on and from the day on which notice of this Order is published in the *Government Gazette*.

### Principal Order varied

- 3. The Schedule to the Explosives and Dangerous Goods (Authorized Explosives) Order 1988\* is varied—
  - (a) under the heading "Classification 1.1D" by inserting in its appropriate alphabetical position the following—
    - " (0241) Riogel TTX (ERT).....(zz) ";
  - (b) under the heading "Classification 1.5D" by inserting in their appropriate alphabetical position the following—  $\,$

[\*Published in the Gazette of 13 May 1988 at pp. 1634-1640. For amendments to 22 August 1990 see page 227 of 1989 Index to Legislation of Western Australia and the Gazettes of 6 July, 27 July and 10 August 1990.]

By His Excellency's Command,

G. PEARCE, Clerk of the Council.

### MN401

## MINING ACT 1978

The Minister for Mines pursuant to the powers conferred on him by section 19 of the Mining Act 1978, hereby gives notice that all areas of Crown Land described hereunder (not being Crown Land that is the subject of a mining tenement or an application therefor) are exempt from Divisions 1-5 of part IV of the Mining Act 1978.

West Pilbara Mineral Field.

All areas covered by late Exploration Licences 47/39, 47/40, 47/57, 47/58, 47/59 and 47/60. Dated this 19th day of September 1990.

JEFF CARR, Minister for Mines.

## PLANNING AND URBAN DEVELOPMENT

#### PD401

## TOWN PLANNING and DEVELOPMENT ACT 1928 TOWN PLANNING SCHEME AVAILABLE FOR INSPECTION

Shire of Cue

Town Planning Scheme No. 1-District Scheme

Ref: 853/9/3/1

Notice is hereby given that the Shire of Cue has prepared the abovementioned town planning scheme for the purpose of: to direct and control development in the Scheme Area in such a way as shall promote and safeguard health, safety, convenience and economic and general welfare of its inhabitants and the amenities of the area.

Plans and documents setting out and explaining the town planning scheme have been deposited at Council Offices, Austing Street, Cue and at the Department of Planning and Urban Development, Albert Facey House, 469-489 Wellington Street, Perth, and will be available for inspection during office hours up to and including December 21, 1990.

Submissions on the town planning scheme should be made in writing on Form No. 4 and lodged with the undersigned on or before December 21, 1990.

G. R. CARTER, Shire Clerk.

PD402

## TOWN PLANNING and DEVELOPMENT ACT 1928 SCHEME AMENDMENT AVAILABLE FOR INSPECTION

Shire of Denmark

Town Planning Scheme No. 2-Amendment No. 37

Ref: 853/5/7/2 Pt 37

Notice is hereby given that the Shire of Demark has prepared the abovementioned scheme amendment for the purpose of amending First Schedule Part 1-Special Zones and inserting in this schedule a new Zone as follows:

First Schedule Part 1-Special Zones

Ward

Particulars of Land

Special Use

Nornalup

Lot 34 Rames Head Road, more particularly described as being Lot 34 portion Hay Location 1425 on Certificate of Title Volume 1827, Folio Residential Local Shopping Service Station

402, Diagram 47495.

Plans and documents setting out and explaining the town planning scheme have been deposited at Council Offices, Strickland Street, Denmark and at the Department of Planning and Urban Development, Albert Facey House, 469-489 Wellington Street, Perth, and will be available for inspection during office hours up to and including November 2, 1990.

Submissions on the scheme amendment should be made in writing on Form No. 4 and lodged with the undersigned on or before November 2, 1990.

This amendment is availabe for inspection in order to provide an opportunity for public comment and it should not be construed that final approval will be granted.

P. DURTANOVICH, Shire Clerk.

PD403

## TOWN PLANNING AND DEVELOPMENT ACT 1928 SCHEME AMENDMENT AVAILABLE FOR INSPECTION

Shire of Donnybrook-Balingup

Town Planning Scheme No. 3-Amendment No. 14

Ref: 853/6/4/3 Pt. 14

Notice is hereby given that the Shire of Donnybrook-Balingup has prepared the abovementioned scheme amendment for the purpose of rezoning portion of Lot 1 of Wellington Location 12244 from "Special Rural" to "Special Use—Extractive Industry".

Plans and documents setting out and explaining the scheme amendment have been deposited at Council Offices, Bentley Street, Donnybrook and at the Department of Planning and Urban Development, Albert Facey House, 469-489 Wellington Street, Perth, and will be available for inspection during office hours up to and including November 2, 1990.

Submissions on the scheme amendment should be made in writing on Form No. 4 and lodged with the undersigned on or before November 2, 1990.

This amendment is available for inspection in order to provide an opportunity for public comment and it should not be construed that final approval will be granted.

J. ATTWOOD, Shire Clerk.

PD404

## TOWN PLANNING AND DEVELOPMENT ACT 1928 SCHEME AMENDMENT AVAILABLE FOR INSPECTION

Shire of Murray

Town Planning Scheme No. 4-Amendment No. 17

Ref: 853/6/16/7, Pt. 17.

Notice is hereby given that the Shire of Murray has prepared the abovementioned scheme amendment for the purpose of—

- 1. Rezoning Murray Location 1608 Greensland Road, Pinjarra from "Rural" to "Special Use Zone—Processing of Agricultural Chemicals and Products;" and
- 2. Amending Schedule 5 of the Scheme Text "Special Use Zones".

Plans and documents setting out and explaining the scheme amendment have been deposited at Council Offices, Pinjarra Road, Pinjarra and at the Department of Planning and Urban Development, Albert Facey House, 469-489 Wellington Street, Perth, and will be available for inspection during office hours up to and including 2 November 1990.

Submissions on the scheme amendment should be made in writing on Form No. 4 and lodged with the undersigned on or before 2 November 1990.

This amendment is available for inspection in order to provide an opportunity for public comment and it should not be construed that final approval will be granted.

D. A. McCLEMENTS, Shire Clerk.

PD405

## TOWN PLANNING AND DEVELOPMENT ACT 1928

SCHEME AMENDMENT AVAILABLE FOR INSPECTION

City of Kalgoorlie

Joint Town Planning Scheme-Amendment No. 74

Ref: 853/11/3/2, Pt. 74.

Notice is hereby given that the City of Kalgoorlie-Boulder has prepared the abovementioned scheme amendment for the purpose of rezoning Boulder Townsite Lot 1648 Lane Street, Boulder from the Residential A Zone to the Showroom Office Warehouse Zone.

Plans and documents setting out and explaining the scheme amendment have been deposited at Council Offices, Davidson Street, Kalgoorlie and at the Department of Planning and Urban Development, Albert Facey House, 469-489 Wellington Street, Perth, and will be available for inspection during office hours up to and including 2 November 1990.

Submissions on the scheme amendment should be made in writing on Form No. 4 and lodged with the undersigned on or before 2 November 1990.

This amendment is available for inspection in order to provide an opportunity for public comment and it should not be construed that final approval will be granted.

L. P. STRUGNELL, Town Clerk.

PD406

## TOWN PLANNING AND DEVELOPMENT ACT 1928 SCHEME AMENDMENT AVAILABLE FOR INSPECTION

City of Subiaco

Town Planning Scheme No. 3-Amendment No. 12

Ref: 853/2/12/3, Pt. 12.

Notice is hereby given that the City of Subiaco has prepared the abovementioned scheme amendment for the purpose of—

- A. Amending the Scheme Map to designate Lot 3 Keightley Road, Shenton Park with the notation "Additional Use Permit".
- B. Amending the Scheme Text to include Lot 3 in Appendix 2—Additional and Restricted Use Permits, with the additional use as Ancillary Church Use as approved by the Council subject to such use being confined to the existing building and not to any redevelopment which may subsequently be permitted.

Plans and documents setting out and explaining the scheme amendment have been deposited at Council Offices, 241 Rokeby Road, Subiaco and at the Department of Planning and Urban Development, Albert Facey House, 469-489 Wellington Street, Perth, and will be available for inspection during office hours up to and including 2 November 1990.

Submissions on the scheme amendment should be made in writing on Form No. 4 and lodged with the undersigned on or before 2 November 1990.

This amendment is available for inspection in order to provide an opportunity for public comment and it should not be construed that final approval will be granted.

P. D. CHAPMAN, Acting Town Clerk.

PD407

## TOWN PLANNING AND DEVELOPMENT ACT 1928 SCHEME AMENDMENT AVAILABLE FOR INSPECTION

City of Wanneroo

Town Planning Scheme No. 1-Amendment No. 531

Ref: 853/2/30/1, Pt. 531.

Notice is hereby given that the City of Wanneroo has prepared the abovementioned scheme amendment for the purpose of deleting Clause 5.40(c) of the Scheme Text.

Plans and documents setting out and explaining the scheme amendment have been deposited at Council Offices, Boas Avenue, Joondalup and at the Department of Planning and Urban Development, Albert Facey House, 469-489 Wellington Street, Perth, and will be available for inspection during office hours up to and including 2 November 1990.

Submissions on the scheme amendment should be made in writing on Form No. 4 and lodged with the undersigned on or before 2 November 1990.

This amendment is available for inspection in order to provide an opportunity for public comment and it should not be construed that final approval will be granted.

B. COFFEY, Town Clerk.

PD501

## TOWN PLANNING AND DEVELOPMENT ACT 1928 APPROVED TOWN PLANNING SCHEME AMENDMENT

City of Armadale

Town Planning Scheme No. 2-Amendment No. 58

Ref: 853/2/22/4, Pt. 58.

It is hereby notified for public information, in accordance with section 7 of the Town Planning and Development Act 1928 that the Hon Minister for Planning approved the City of Armadale Town Planning Scheme Amendment on 7 September 1990 for the purpose of—

- 1. Rezoning Lot 26, corner Lot 26, Wygonda Road and Dreyer Road, Roleystone from "Residential R5" to "Special Use (Office)".
- 2. Amending the Scheme Text accordingly by inserting a new entry in the Special Use Development Table in sequential order of established presentation.
- 3. Amending the Special Use Development Table by adding-

| Prescribed<br>Special Use | Requirements   | Particulars<br>of Land |
|---------------------------|--|------------------------|
| Office                    | Maximum Plot Ratio for develop-<br>ment of the site shall be 0.3 to reflect<br>scale of surrounding residential de-<br>velopment |                        |

I. K. BLACKBURN, Mayor. J. W. FLATOW, Town Clerk.

PD502

## TOWN PLANNING AND DEVELOPMENT ACT 1928 APPROVED TOWN PLANNING SCHEME AMENDMENT

City of Cockburn

Town Planning Scheme No. 1-Amendment No. 248

Ref: 853/2/23/5, Pt. 248.

It is hereby notified for public information, in accordance with section 7 of the Town Planning and Development Act 1928 that the Hon Minister for Planning approved the City of Cockburn Town Planning Scheme Amendment on 7 September 1990 for the purpose of—

- (a) Rezoning portion of Jandakot Agricultural Area Lot 155 Prinsep Road, portion of Lot 544 Semple Road, Jandakot, from "Rural" to "Other Commercial" and "Showroom/Warehouse" and
- (b) rezoning parts of Semple and Jandakot Roads from "Local Road" to "Showroom/Warehouse".

D. F. MIGUEL, Mayor. A. J. ARMAREGO, Town Clerk.

PD503

## TOWN PLANNING AND DEVELOPMENT ACT 1928 APPROVED TOWN PLANNING SCHEME AMENDMENT

City of Gosnells

Town Planning Scheme No. 1-Amendment No. 333

Ref: 853/2/25/1, Pt. 333.

It is hereby notified for public information, in accordance with Section 7 of the Town Planning and Development Act 1928 that the Hon Minister for Planning approved the City of Gosnells Town Planning Scheme Amendment on September 10, 1990 for the purpose of rezoning Part Canning Location 3382 from Residential A to Residential B.

P. M. MORRIS, Mayor. G. N. WHITELEY, Town Clerk.

PD504

## TOWN PLANNING AND DEVELOPMENT ACT 1928 APPROVED TOWN PLANNING SCHEME AMENDMENT

City of Nedlands

Town Planning Scheme No. 2-Amendment No. 32

Ref: 853/2/8/4/32

It is hereby notified for public information, in accordance with Section 7 of the Town Planning and Development Act 1928 that the Hon Minister for Planning approved the City of Nedlands Town Planning Scheme Amendment on September 10, 1990 for the purpose of adding the following Additional Use to—

## Schedule 1—Additional Uses

| Lot No. | Street                            | Zone        | Additional Use Permitted  |
|---------|-----------------------------------|-------------|---|
| 92      | Strickland Street<br>Mt Claremont | Residential | Medical Consulting Rooms in accordance with plans submitted and approved by the Council on 1/2/1990 |

D. C. CRUICKSHANK, Mayor.
N. G. LEACH, Town Clerk.

#### PD505

## TOWN PLANNING AND DEVELOPMENT ACT 1928 APPROVED TOWN PLANNING SCHEME AMENDMENTS

Shire of Chittering

Town Planning Scheme No. 5—Amendment Nos. 7 and 10

Ref: 853/3/4/5, Pts. 7 and 10.

It is hereby notified for public information, in accordance with section 7 of the Town Planning and Development Act 1928 that the Hon Minister for Planning approved the Shire of Chittering Town Planning Scheme Amendments on 10 September 1990 for the purpose of—

#### Amendment No. 7

1. Inserting "Home Occupation" as a permitted use in Tables 1, 2 and 3 of the Scheme.

#### Amendment No. 10

- 1. Adding a new Clause 4.6 to read as follows-
  - 4.6 Power to Make Policies
  - 4.6.1 In order to achieve the objectives of the scheme, the Council may make town planning scheme policies relating to parts or all of the scheme area and relating to one or more of the aspects of the control of the development and land use.
  - 4.6.2 A town planning scheme policy shall become operative only after the following procedures have been completed—
    - (a) The Council having resolved to adopt a draft town planning scheme policy shall advertise a summary of the draft policy once a week for two consecutive weeks in a newspaper circulating in the area giving details of where the draft policy may be inspected and where, in what form and during what period (being not less than 21 days) representations may be made to the Council.
    - (b) The Council shall review its draft town planning scheme policy in the light of any representations made and shall then decide to finally adopt the draft policy with or without amendment, or not proceed with the draft policy.
    - (c) Following final adoption of a town planning scheme policy, details thereof shall be advertised publicly and a copy kept with the scheme documents for inspection during normal office hours.
  - 4.6.3 A town planning scheme policy may only be altered or rescinded by-
    - (a) Preparation and final adoption of new policy pursuant to this clause, specifically worded to supersede an existing policy.
    - (b) Publication of a formal notice of rescission by the Council twice in a newspaper circulating in the area.
  - 4.6.4 A town planning scheme policy shall not bind the Council in respect of any application for planning consent but the Council shall take into account the provisions of the policy and objectives which the policy was designed to achieve before making its decision.
- 2. Adding a new Clause 6.6 to read as follows-
  - 6.6 Appearance of Buildings

In granting Planning Consent to a building in the Commercial or Industrial Zones, Council may impose a condition of consent requiring that the building or any part thereof be of design or materials conforming to standards under a Planning Policy adopted by Council.

- 3. Adding a new Clause 6.7 to read as follows—
  - 6.7 Buildings in Industrial Zones.
  - 6.7.1 The development of factory tenement buildings, for the purpose of providing multiple factory units on one lot, shall not be permitted unless the following requirements are complied with—
    - (a) No factory unit shall have a floor area of less than 100 square metres.
    - (b) Each factory unit shall have a service yard appurtenant to it which shall be a minimum of 50% of the unit floor area.
    - (c) Access to the office attached to the factory unit and the major access to the unit itself shall not be through the service yard.
    - (d) Off-street parking may be provided as an overall area on site and shall provide for all employees on site with a minimum staff parking requirement of four bays per unit. Customer parking shall be provided as an addition figure of one bay per unit.
    - (e) All facades to be of masonry construction or other material approved by Council.
    - (f) Other requirements for access to the area of units for loading and unloading, and for traffic circulation, servicing, and building clearance shall be at the discretion of Council, taking into account the provisions of the Scheme.

- 6.7.2 When considering any application for planning approval, the Council shall have regard to and may require the provision of loading docks and/or rear access. In particular, the Council may impose conditions concerning—
  - · the size of loading docks
  - the means of providing rear access of adequate width and design so as to ensure that transport vehicles shall be able to proceed in a forward direction.
- 4. Adding a new Clause 6.8 to read as follows-
  - 6.8 Land Liable to Flooding

A building, except with the consent of Council, shall not be constructed upon any land within an area shown on the Scheme Map as being liable to flooding or inundation.

- 5. Adding a new Clause 6.9 to read as follows-
  - 6.9 Residential Building

Development of a Residential Building shall be subject to the provisions of the R50 Residential Planning Code.

- 6. Deleting from Tables 4 and 5 the use "Shared Dwelling".
- 7. Deleting from Schedule 1 the following interpretations-
  - · Boarding House
  - · Community Home
  - Hostel
  - · Institutional Building
  - · Shared Dwelling
  - Uniform Building By-laws
- 8. Including in Scheme 1 new definitions as follows-
  - ""dwelling" means a building or portion of a building containing at least one living room and includes rooms, outbuildings and other structures attached to or separate from such building but ancillary thereto; such building or portion thereof being used or intended, adapted or designed to be used for the purpose of human habitation on a permanent basis by—
    - a single person
    - a family, or
    - no more than six (6) persons who do not comprise a single family."
  - " "residential building" means a building or portion of a building, together with rooms and outbuildings separate from such building but ancillary thereto; such building being used or intended, adapted or designed to be used for the purpose of human habitation—
    - temporarily by two or more persons, or
    - · permanently by seven or more person,

who do not comprise a single family; but does not include a hospital or sanatorium, a prison, a hotel, a motel or a residential school."

9. Adding to Clause 3.8.8 the following—

Notwithstanding the provisions of this clause, Council may permit reduction of a building setback if it is shown to the satisfaction of Council that for reasons to topography or lot configuration, the prescribed setback cannot be adhered to or would be unnecessarily disadvantageous.

J. TAYLOR, President.

R. W. HERBERT, Shire Clerk.

## PD506

## TOWN PLANNING AND DEVELOPMENT ACT 1928 APPROVED TOWN PLANNING SCHEME AMENDMENT

Shire of Dardanup

Town Planning Scheme No. 3-Amendment No. 31

Ref: 853/6/9/6, Pt. 31.

It is hereby notified for public information, in accordance with section 7 of the Town Planning and Development Act 1928 that the Hon Minister for Planning approved the Shire of Dardanup Town Planning Scheme Amendment on 7 September 1990 for the purpose of—

- 1. Rezoning portion of Lot 2 of Pt Loc 854 Crooked Brook Road, Dardanup from General Farming Zone to Additional Use Zone and amending the Scheme Maps accordingly.
- 2. Inserting in Appendix IV, Additional Use Zones the following-

| Street             | Particulars of Land                 | Additional Use Permitted   |
|--------------------|-------------------------------------|--|
| Crooked Brook Road | Portion of Lot 2 of Pt Location 854 | Abattoir: Packing of salted skins<br>and hides; Processing of by prod-<br>ucts |

PD507

## TOWN PLANNING AND DEVELOPMENT ACT 1928 APPROVED TOWN PLANNING SCHEME AMENDMENT

Shire of Manjimup

Town Planning Scheme No. 2-Amendment No. 15

Ref: 853/6/14/20 Pt. 15.

It is hereby notified for public information, in accordance with section 7 of the Town Planning and Development Act 1928 that the Hon Minister for Planning approved the Shire of Manjimup Town Planning Scheme Amendment on September 7, 1990 for the purpose of rezoning Northcliffe Lots 70 and 71 from "Public Purposes—Civic and Cultural" to "Commercial".

G. WALTER, Acting President. M. RIGOLL, Acting Shire Clerk.

PD508

## TOWN PLANNING AND DEVELOPMENT ACT 1928 APPROVED TOWN PLANNING SCHEME AMENDMENT

Shire of Mundaring

Town Planning Scheme No. 1-Amendment No. 329

Ref: 853/2/27/1, Pt. 329.

It is hereby notified for public information, in accordance with section 7 of the Town Planning and Development Act 1928 that the Hon Minister for Planning approved the Shire of Mundaring Town Planning Scheme Amendment on 7 September 1990 for the purpose of—

- 1. Amending the scheme maps to rezone Lot 15 Great Eastern Highway, Mundaring from "Special Purpose—Caravan Park/Tourist Accommodation" to "Special Purpose—Restaurant/Function Centre and Heritage Display."
- 2. Amending the "Schedule—Special Purposes Zone" annexed to the Scheme Text, to provide a replacement statement of uses, as follows—
  - (a) The site layout and development, particularly nominated uses, sizes, disposition of buildings, landscaping and their configurations, shall be generally in accordance with the drawing numbered P88-1155/2 dated 17 November 1988, amended as necessary to the satisfaction of the Shire Planner.
  - (b) The only uses which are permitted (P) shall be: a combined restaurant and function centre; a dwelling for the manager of the restaurant and function centre; a dwelling for the owner of the land; and an exhibition building for the purpose of a heritage display.
    - "Heritage Display" means land and building used for the display of live animals, primarily of Australian Native animals (but not to the scale of a Zoological Garden), and/or display fostering appreciation of the Australian Life and Heritage generally, and includes incidental sales of refreshments and/or souvenirs from a kiosk and/or shop, but not the scale of "display" items.
    - "Buildings" shall include an exhibition building incorporating lecture room/theatrette, shop retailing refreshments and goods related to the display, and amenities for the public.
  - (c) Usage of portion of the "Restaurant/Function Centre" building for retailing of goods intended for tourist consumption is not permitted unless approval is granted by the Council (AA) and the type of goods retailed shall be solely at the discretion of Council.
  - (d) Uses which are not permitted unless such uses are incidental to the pre-dominant use as decided by Council ("IP") shall be—
    - outdoor functions associated with the indoor function centre;
    - open-air heritage display and incidental buildings oriented towards tourists, eg animal enclosures and stables.
    - domestic and recreational uses incidental to the dwellings for the manager, and owner (referred to in sub-paragraph (b) above).
  - (e) All other uses not mentioned in the above sub-paragraphs (b)-(d) inclusive are not permitted.
  - (f) All buildings and structures on the land, including fencing and walls, shall utilise only complementary building materials and finishes acceptable to Council, to achieve a uniform architectural theme.
  - (g) Landscaping shall be provided in the areas nominated on the drawing submitted, dated 17 November, 1988 and numbered P88-1155/2, amended as necessary to the satisfaction of the Shire Planner, and in accordance with a detailed schedule of planting approved by the Council.
  - (h) Should Water Authority sewerage mains become available, the development shall be connected to such mains at the owner's expense, to the satisfaction of that Authority.

R. WAUGH, President.

M. WILLIAMS, Shire Clerk.

## POLICE

#### PE301

### **ROAD TRAFFIC ACT 1974**

ROAD TRAFFIC (LICENSING) AMENDMENT REGULATIONS (No. 2) 1990 Made by His Excellency the Governor in Executive Council.

#### Citation

1. These regulations may be cited as the Road Traffic (Licensing) Amendment Regulations (No. 2) 1990.

#### Commencement

2. These regulations shall come into operation on 1 October 1990.

## Principal regulations

3. In these regulations the Road Traffic (Licensing) Regulations  $1975^*$  are referred to as the principal regulations.

[\*Reprinted in the Gazette of 28 August 1984 at pp. 2263-2282. For amendments to 10 August 1990 see pp. 336-38 of 1989 Index to Legislation of Western Australia.]

### Regulation 3 amended

- 4. Regulation 3 of the principal regulations is amended in subregulation (1) by inserting after the definition of "licensee" the following definition—
  - "manufacturer's gross vehicle mass" means the value recorded by the Board as the maximum laden mass recommended by the manufacturer, by specification or otherwise, at which that vehicle, or a vehicle of the same make and class or series, or a similar class or series, should be operated; ".

## Regulation 3B amended

- 5. Regulation 3B of the principal regulations is amended-
  - (a) in subregulation (1) by deleting paragraphs (a), (b), (c), (d) and (e) and substituting the following—
    - (a) Motor wagon, prime mover with a manufacturer's gross vehicle mass of or exceeding 4.5 tonnes, and any other vehicle of or exceeding 4.5 tonnes ...... \$42.00
      - (b) Caravan and trailer without brakes, motor cycle, motor carrier, engine change, earthmoving or

## and

- (b) in subregulation (2a) by deleting "to which subregulation (1) (b), (c), (d) or (e) applies," and substituting the following—
  - ", other than an earthmoving or agricultural implement, to which subregulation (1) applies, ".

### Regulation 8B amended

- 6. Regulation 8B of the principal regulations is amended by deleting "\$11.00." and substituting the following—
  - " \$12.00. ".

## Regulation 11 amended

- 7. Regulation 11 of the principal regulations is amended in subregulation (6) (a) (i) by deleting "\$3.50" and substituting the following—
  - '\$5.00 ".

### Regulation 14 amended

- 8. Regulation 14 of the principal regulations is amended by deleting "\$4.00" and substituting the following—
  - " \$5.00 ".

## Regulation 22 amended

- 9. Regulation 22 of the principal regulations is amended—
  - (a) in subregulation (2)-
    - (i) in paragraph (a) by deleting "\$9.00" and substituting the following—
      - " \$10.00 ";
    - (ii) in paragraph (b) by deleting "\$70.00" and substituting the following—
      - " \$75.00 "; and

```
(iii) in paragraph (c) by deleting "$23.00" and substituting the follow-
ing—
```

" \$25.00 ";

- (b) in subregulation (2aa) by deleting "\$535.00" and substituting the following—
  - " \$572.00 ";
- (c) in subregulation (2b)—
  - (i) in paragraph (a) by deleting "5 350.00" and substituting the following—
    - " 5 725.00 ";
  - (ii) in paragraph (b) by deleting "1 070.00" and substituting the following—
    - " 1 145.00 ";
  - (iii) in paragraph (c) by deleting "535.00" and substituting the following—
    - " 572.00 ";
  - (iv) in paragraph (b) by deleting "107.00" and substituting the following—
    - " 114.00 "; and
  - (v) in paragraph (e) by deleting "1 070.00" and substituting the following—  $\,$ 
    - " 1 145.00 ";
- (d) in subregulation (2ba) by deleting "\$267.00" and substituting the following—
  - " \$286.00 ";
- (e) in subregulation (2c) by deleting "\$11.00" and substituting the following—  $\,$ 
  - " \$12.00 ";
- (f) in subregulation (2e) by deleting "\$107.00" and substituting the following—
  - " \$114.00 "; and
- (g) in subregulation (6) by deleting "\$11.00" and substituting the following—  $\,$ 
  - " \$12.00 ".

## Regulation 25B amended

- - " \$12.00 "

## Regulation 26 amended

- 11. Regulation 26 of the principal regulations is amended in subregulation (3)-
  - (a) by deleting "\$13.00" and substituting the following-
    - " \$16.00 ";
  - (b) by deleting "\$23.00" and substituting the following—
    - " \$25.00 ".

## Regulation 26A amended

- 12. Regulation 26A of the principal regulations is amended in subregulation (1) by deleting "\$64.00" and substituting the following—
  - " **\$**68.00 ".

### Regulation 30 amended

- 13. Regulation 30 of the principal regulations is amended in subregulation (3) by deleting "two dollars" and substituting the following—
  - " \$3.00 ".

By His Excellency's Command,

G. PEARCE, Clerk of the Council.

## PE401

## POLICE AUCTION

Under the provisions of the Police Act 1892-1983 unclaimed stolen and found property will be sold by public auction at the Property Tracing Section, Police Complex, Clarkson Road, Maylands, on Tuesday, October 16, 1990 at 9.00 am.

Auction to be conducted by Mr K. Treloar, Government Auctioneer.

B. BULL, Commissioner of Police.

#### ROAD TRAFFIC ACT 1974

I Graham John Edwards, being the Minister for the Crown for the time being administering the Road Traffic Act 1974, acting pursuant to the powers conferred by section 83 (1) of that Act and the consent of the Local Authority/Authorities having been obtained and nominated for the purpose of Cycle Time Trials by Members/Entrants of the Australian Time Trials Association (Inc.) on 2 September 1990 between the hours of 0800-1000 do hereby approve the temporary suspension of regulations made under such Act on the carriageways mentioned hereunder.

Racing to be confined to the extreme left hand side of the carriageway only on Thomas Road to Abercrombie Road and return to start.

Dated at Perth this 22nd day of August 1990.

GRAHAM EDWARDS, Minister for Police.

#### PE403

## ROAD TRAFFIC ACT

I Graham John Edwards, being the Minister for the Crown for the time being administering the Road Traffic Act 1974, acting pursuant to the powers conferred by section 83 (1) of that Act, and the consent of the Local Authority/Authorities having been obtained and nominated for the purpose of the Australian Time Trials by Members/Entrants of the Australian Time Trials Association (Inc.) on 21 October 1990 between the hours of 0800-1000 do hereby approve the temporary suspension of regulations made under such Act on the carriageways mentioned hereunder—

- (1) Racing to be confined to the extreme left hand side of the carriageway only on Baille Road, Bannister Road—Canning Vale.
- (2) All participants to wear approved head protection at all times.

Dated at Perth this 13th day of September 1990.

GRAHAM EDWARDS, Minister for Police.

## PE404

## ROAD TRAFFIC ACT 1974

I, Graham John Edwards, being the Minister for the Crown for the time being administering the Road Traffic Act 1974, acting pursuant to the powers conferred by section 83 (1) of the Act and the consent of the Local Authority/Authorities having been obtained and nominated for the purpose of the York to Toodyay Relay Race by members/entrants of the Athletic Association of Western Australia on September 9, 1990, between the hours of 8.00a.m.-11.30a.m. do hereby approve the temporary suspension of regulations made under such Act of the carriageways mentioned hereunder.

Racing to be confined to the extreme right hand side of the carriageway only on Avon Terrace-York, Spencers Brook Road, Clackline to Toodyay Road-Toodyay.

Dated at Perth this 6th day of September 1990.

GRAHAM EDWARDS, Minister for Police.

## PE405

## ROAD TRAFFIC ACT 1974

I, Graham John Edwards, being the Minister for the Crown for the time being administering the Road Traffic Act 1974, acting pursuant to the powers conferred by section 83 (1) of the Act. and the consent of the Local Authority/Authorities having been obtained and nominated for the purpose of a Car Rally by members/entrants of the Nissan Car Club of W.A. on October 13, 1990, between the hours of 5.00p.m.-12.00 midnight, do hereby approve the temporary suspension of regulations made under such Act of the carriageways mentioned hereunder.

Racing to be confined to—Link Road, Lindy Lane, Heartbreak Road, South Road, Avon Downs West Boundary Track, Avon Downs East Boundary Track—Wearne Forestry Block, Ashcroft Road and all unnamed roads used by the Nissan Car Club of W.A. within the Marradong Forestry Block.

Dated at Perth this 13th day of September 1990.

#### ROAD TRAFFIC ACT 1974

I, Graham John Edwards, being the Minister for the Crown for the time being administering the Road Traffic Act 1974 acting pursuant to the powers conferred by section 83 (1) of that Act and the consent of the local authority/authorities having been obtained and nominated for the purpose of Foot Races by members/entrants of the Northam Running Club on 20 September 1990, between the hours of 5.15 p.m.-6.00 p.m., do hereby approve the temporary suspension of regulations made under such Act on the carriageways mentioned hereunder.

Racing to be confined to the extreme left hand side of the carriageway only on Avon Scenic Drive—Northam.

Dated at Perth this 29th day of August 1990.

GRAHAM EDWARDS, Minister for Police.

#### PE407

### **ROAD TRAFFIC ACT 1974**

- I, Graham John Edwards, being the Minister for the Crown for the time being administering the Road Traffic Act 1974 acting pursuant to the powers conferred by section 83 (1) of that Act and the consent of the local authority/authorities having been obtained and nominated for the purpose of a Foot Race by members/entrants of the Kambalda Cross Country Running Club on 16 September 1990, between the hours of 9.00 a.m.-10.00 a.m., do hereby approve the temporary suspension of regulations made under such Act on the carriageways mentioned hereunder.
  - (1) Racing to be confined to the extreme left hand side of the carriageway only on Irish Mulga Drive, Dodonea Drive, Quandong Road, Atriplex Road, Emu Rocks Road, Gordon Adams Road, Serpentine Road—Kambalda West.
  - (2) Race not commence before 9.00 a.m.
  - (3) Unimpeded access and egress to be given to participants of the tee ball event.

Dated at Perth this 12th day of September 1990.

GRAHAM EDWARDS, Minister for Police.

## PE409

## **ROAD TRAFFIC ACT 1974**

I, Graham John Edwards, being the Minister for the Crown for the time being administering the Road Traffic Act 1974, acting pursuant to the powers conferred by section 83 (1) of the Act and the consent of the Local Authority/Authorities having been obtained and nominated for the purpose of the Port to Court Relay by members/entrants of the Town & Country and Athletic Association of W.A. on October 14, 1990, between the hours of 0900-1230, do hereby approve the temporary suspension of regulations made under such Act of the carriageways mentioned hereunder.

Racing to be confined to the dual use footways only Beach Road, Riverside Road, Jerrat Drive, Angove Lane, Blackwall Reach Parade, Point Walter Reserve, Attadale Reserve, Burke Drive, Tompkins Park, Melville Beach Road, Jeff Joseph Reserve, Pt Heathcote, Canning Beach Road, Canning Bridge, Milyu Nature Reserve—Como, Mill Pt, The Narrows Bridge Footway, Riverside Drive, Victoria Avenue.

Dated at Perth this 13th day of September 1990.

GRAHAM EDWARDS, Minister for Police.

### PE410

## **ROAD TRAFFIC ACT 1974**

I, Graham John Edwards, being the Minister for the Crown for the time being administering the Road Traffic Act 1974 acting pursuant to the powers conferred by section 83 (1) of that Act and the consent of the local authority/authorities having been obtained and nominated for the purpose of the Perth-Bunbury Relay by members/entrants of the Centurion Runners Association and Bunbury Runners Club on October 6, and 7, 1990, between the hours of 10.00 a.m. on October 6, and 4.00 p.m. on October 7, 1990, do hereby approve the temporary suspension of regulations made under such Act on the carriageways mentioned hereunder.

Racing to be confined to the extreme left hand side of the carriageway only on-

- (1) Bolton Avenue, Great Eastern Highway, Shepperton Road—Victoria Park—East Victoria Park, Albany Highway—St James, Armadale, Southwest Highway—Armadale—Bunbury, Robertson Drive, Koombana Drive, Ocean Drive—Bunbury.
- (2) Support crew/vehicles to accompany each runner from commencement of event. Dated at Perth this 13th day of September 1990.

#### ROAD TRAFFIC ACT 1974

I, Graham John Edwards, being the Minister for the Crown for the time being administering the Road Traffic Act 1974 acting pursuant to the powers conferred by section 83 (1) of that Act and the consent of the local authority/authorities having been obtained and nominated for the purpose of a Biathlon by members/entrants of the Western Australian Triathlon Association (Inc) on 23 September 1990 between the hours of 9.00 a.m.-10.45 a.m., do hereby approve the temporary suspension of regulations made under such Act on the carriageways mentioned hereunder.

Racing to be confined to the extreme left hand side of the carriageway only on-

- (1) Racing to be confined to the extreme left hand side of the carriageway only on Stephenson Avenue, Montgomery Avenue, Mooro Drive—Mt Claremont.
- (2) All participants to wear approved head protection at all times.

Dated at Perth this 29th day of August 1990.

GRAHAM EDWARDS, Minister for Police.

#### PE412

## **ROAD TRAFFIC ACT 1974**

I, Graham John Edwards, being the Minister for the Crown for the time being administering the Road Traffic Act 1974 acting pursuant to the powers conferred by section 83 (1) of that Act and the consent of the local authority/authorities having been obtained and nominated for the purpose of a Biathlon by members/entrants of the Northam Running Club on 21 October 1990, between the hours of 9.00 a.m.-1100 a.m., do hereby approve the temporary suspension of regulations made under such Act on the carriageways mentioned hereunder.

Racing to be confined to the extreme left hand side of the carriageway only on Avon Scenic Drive, Katrine Road—Northam.

Dated at Perth this 13th day of September 1990.

GRAHAM EDWARDS, Minister for Police.

## PE413

## ROAD TRAFFIC ACT 1974

- I, Graham John Edwards, being the Minister for the Crown for the time being administering the Road Traffic Act 1974 acting pursuant to the powers conferred by section 83 (1) of that Act and the consent of the local authority/authorities having been obtained and nominated for the purpose of a Biathlon by members/entrants of the Pinjarra Venturer Unit on 9 September 1990 between the hours of 9.00 a.m.-1.30 p.m., do hereby approve the temporary suspension of regulations made under such Act on the carriageways mentioned hereunder.
  - (1) Racing to be confined to the extreme left hand side of the carriageway only on Hampton Road, Forrest Street, Henry Street, South West Highway, Patterson Road, Pinjarra Road, Murray Bend, Pinjarra Road, Hampton Road, Greensland Road, Gravel Track to Beachham Road, Curtis Road—Pinjarra.
  - (2) All participants to wear approved head protection at all times.

Dated at Perth this 3rd day of September 1990.

GRAHAM EDWARDS, Minister for Police.

## PE414

## ROAD TRAFFIC ACT 1974

- I, Graham Edwards, being the Minister for the Crown for the time being administering the Road Traffic Act 1974 acting pursuant to the powers conferred by section 83 (1) of the Act and the consent of the Local Authority/Authorities having been obtained an nominated for the purpose of a Biathlon by members/entrants of the Western Australian Triathlon Association (Inc) on September 23, 1990 between the hours of 9.00a.m.-10.45a.m., do hereby approve the temporary suspension of regulations made under such Act on the carriageways mentioned hereunder.
  - (1) Racing to be confined to the extreme left hand side of the carriageway only on the Stephenson Avenue, Montgomery Avenue, Mooro Drive—Mt Claremont.
  - (2) All participants to wear approved head protection at all times.

Dated at Perth this 29th day of August 1990.

### **ROAD TRAFFIC ACT 1974**

I Graham John Edwards, being the Minister for the Crown for the time being administering the Road Traffic Act 1974, acting pursuant to the powers conferred by section 83 (1) of that Act and the consent of the local authority/authorities having been obtained and nominated for the purpose of a triathlon by members/entrants of the Harold E Holt—Naval Communications Base on 28 October 1990, between the hours of 0900-1200, do hereby approve the temporary suspension of regulations made under such Act on the carriageways mentioned hereunder.

Racing to be confined to the extreme left hand side of the carriageway only on 1) Payne Street, Maidstone Crescent, Murat Road, north for 5 kms and return to start point for the cycle event. 2) Payne Street, Maidstone Crescent, Murat Road, Truscott Crescent, Warne Street, Murat Road, Maidstone Crescent, Payne Street—Exmouth for the run event. 3) All participants to wear approved head protection at all times.

Dated at Perth this 13th day of September 1990.

GRAHAM EDWARDS, Minister for Police.

## PE416

#### **ROAD TRAFFIC ACT 1974**

I, Graham John Edwards, being the Minister for the Crown for the time being administering the Road Traffic Act 1974, acting pursuant to the powers conferred by section 83 (1) of the Act and the consent of the Local Authority/Authorities having been obtained and nominated for the purpose of a Tetrathlon-Relay by members/entrants of the Guild of Undergraduates—U.W.A.—Sports and Recreation on October 7, 1990, between the hours of 8.00a.m.-11.30a.m., do hereby approve the temporary suspension of regulations made under such Act of the carriageways mentioned hereunder.

Racing to be confined to the extreme left hand side of the carriageway only on-

- (1) Hackett Drive, The Avenue, Birdwood Parade, Jutland Parade, Victoria Avenue, Queenslea Drive, and return to Bruce Street and return to start point for the cycle event.
- (2) Dual use of footways adjacent to Hackett Drive and river foreshore for the run event.
- (3) All participants to wear approved head protection at all times for the cycle event. Dated at Perth this 13th day of September 1990.

GRAHAM EDWARDS, Minister for Police.

## PE417

## ROAD TRAFFIC ACT 1974

I, Graham John Edwards, being the Minister for the Crown for the time being administering the Road Traffic Act 1974, acting pursuant to the powers conferred by section 83 (1) of that Act and the consent of the Local Authority/Authorities having been obtained and nominated for the purpose of a Triathlon by members/entrants of the City of Frementle and the W.A. Triathlon Association (Inc) on September 9, 1990, between the hours of 7.00a.m.-11.00a.m. do hereby approve the temporary suspension of regulations made under such Act of the carriageways mentioned hereunder.

Racing to be confined to the extreme left hand side of the carriageway only on Marine Terrace, Cliff Street, Phillimore Street, Elder Place, Beach Street, Riverside Road—Fremantle to prior the roundabout at Preston Point Road and return to start.

All participants to wear approved head protection at all times.

Dated at Perth this 29th day of September 1990.

GRAHAM EDWARDS, Minister for Police.

### PE418

## ROAD TRAFFIC ACT 1974

I Graham John Edwards, being the Minister for the Crown for the time being administering the Road Traffic Act 1974, acting pursuant to the powers conferred by section 83 (1) of that Act and the consent of the local authority/authorities having been obtained and nominated for the purpose of the Annual Whim Creek Desert Race by members/entrants of the Port Hedland Enduro Club on 9 September 1990 between the hours of 0800-1330 hours do hereby approve the temporary suspension of regulations made under such Act on the carriageways mentioned hereunder.

Racing to be confined to crossing Finucane Island Road, Wedgefield (Light Industrial Area) Port Hedland.

Dated at Perth this 22nd day of August 1990.

## ROAD TRAFFIC ACT 1974

I Graham John Edwards, being the Minister for the Crown for the time being administering the Road Traffic Act 1974, acting pursuant to the powers conferred by section 83 (1) of that Act and the consent of the local authority/authorities having been obtained and nominated for the purpose of foot races by members/entrants of the Northam Running Club on 18 October 1990, between the hours of 5.15 pm-6.00 pm do hereby approve the temporary suspension of regulations made under such Act on the carriageways mentioned hereunder.

Racing to be confined to the extreme left hand side of the carriageway only on Aerodrome Road, Goomalling Road, Posselt Drive—Northam and return to start.

Dated at Perth this 13th day of September 1990.

GRAHAM EDWARDS, Minister for Police.

#### PE420

#### ROAD TRAFFIC ACT 1974

I Graham John Edwards, being the Minister for the Crown for the time being administering the Road Traffic Act 1974, acting pursuant to the powers conferred by section 83 (1) of that Act and the consent of the local authority/authorities having been obtained and nominated for the purpose of cycle races by members/entrants of the Southern Districts Cycling Club on 25 August 1990, between the hours of 12.30 pm-4.30 pm, do hereby approve the temporary suspension of regulations made under such Act on the carriageways mentioned hereunder.

- (1) Racing to be confined to the extreme left hand side of the carriageway only on Nettleton Road, Byford, South West Highway, Jarrahdale Road, Nettleton Road, Kingsbury Drive, Nettleton Road.
- (2) All participants to wear approved head protection at all times.

Dated at Perth this 22nd day of August 1990.

GRAHAM EDWARDS, Minister for Police.

## PE421

## **ROAD TRAFFIC ACT 1974**

I Graham John Edwards, being the Minister for the Crown for the time being administering the Road Traffic Act 1974, acting pursuant to the powers conferred by section 83 (1) of that Act and the consent of the local authority/authorities having been obtained and nominated for the purpose of a cycle race by members/entrants of the Guild of Undergraduates Sports and Recreation on 5 September 1990, between the hours of 1.00 pm-2.30 pm, do hereby approve the temporary suspension of regulations made under such Act on the carriageways mentioned hereunder.

- (1) Racing to be confined to the extreme left hand side of the carriageway only on Hackett Drive, Princess Road, The Avenue, Birdwood Parade, Jutland Parade, Victoria Avenue, Queenslea Drive Roundabout return to Bruce Street to start point.
- (2) All participants to wear approved head protection at all times.

Dated at Perth this 22nd day of August 1990.

GRAHAM EDWARDS, Minister for Police.

## PE422

## **ROAD TRAFFIC ACT 1974**

I Graham John Edwards, being the Minister for the Crown for the time being administering the Road Traffic Act 1974, acting pursuant to the powers conferred by section 83 (1) of that Act and the consent of the local authority/authorities having been obtained and nominated for the purpose of a cycle race. Entrants of the race organised by Mr Kevin Piefke on 8 September 1990 between the hours of 1200-1700, do hereby approve the temporary suspension of regulations made under such Act on the carriageways mentioned hereunder.

Racing to be confined to the extreme left hand side of the carriageway only on North West Coastal Highway to Roebourne, Sampson Road to Wickham, Wickham Drive.

Dated at Perth this 29nd day of August 1990.

#### **ROAD TRAFFIC ACT 1974**

I Graham John Edwards being the Minister for the Crown for the time being administering the Road Traffic Act 1974. Acting pursuant to the powers conferred by section 83 (1) of that Act and the consent of the Local Authority/Authorities having been obtained and nominated for the purpose of Cycle Races by Members/Entrants of the Western Australian Cycling Federation (Inc.) on 2, 15, 16 September 1990 between the hours of 8.30 am-4 pm, 9 am-3.30 pm, 10 am-2.30 pm. (respectively), do hereby approve the temporary suspension of regulation made under such Act on the carriageways mentioned hereunder.

Racing to be confined to the extreme left hand side of the carriageway only on Heath Road, Chevin Road, Coventry Road, Urch Road, Peet Road, Raeburn Road—Roleystone.

All participants to wear approved head protection at all times.

Dated at Perth this 29th day of August 1990.

GRAHAM EDWARDS, Minister for Police.

#### PE424

### **ROAD TRAFFIC ACT 1974**

I Graham John Edwards, being the Minister for the Crown for the time being administering the Road Traffic Act 1974. Acting pursuant to the powers conferred by section 83 (1) of that Act and the consent of the Local Authority/Authorities having been obtained and nominated for the purpose of the Beverley-Perth Cycle Races by Members/Entrants of the Midland Cycle Club on 30 September 1990, between the hours of 9.30 am and 3.00 pm, do hereby approve the temporary suspension of regulations made under such Act on the carriageways mentioned hereunder.

Racing to be confined to the extreme left hand side of the carriageway only on-

- (1) Vincent Street, Beverley, Hunt Road, Great Southern Highway, Avon Terrace, right into Great Southern Highway, Balladong Street past Shire Office, left into Panmure Road, York—Northam Road, Yolgarn Avenue, Fitzgerald Street—Northam, Newcastle Street, Great Eastern Highway, Old Northam Road to Wooroloo, Northcote Road—Chidlow, Lilydale Road, Toodyay Road, Campersic Road, Hadrill Road, Great Northern Highway, West Swan Road, Benara Road, Lord Street, Morley Drive—Lockridge.
- (2) All participants to wear approved head protection at all times.

Dated at Perth this 29th day of August 1990.

GRAHAM EDWARDS, Minister for Police.

## PE425

## **ROAD TRAFFIC ACT 1974**

I, Graham Edwards, being the Minister for the Crown for the time being administering the Road Traffic Act 1974 acting pursuant to the powers conferred by section 83 (1) of the Act and the consent of the Local Authority/Authorities having been obtained an nominated for the purpose of Cycle Race by members/entrants of the Northern Districts Cycle Races on September 8, 1990 between the hours of 12.30p.m.-4.30p.m., do hereby approve the temporary suspension of regulations made under such Act on the carriageways mentioned hereunder.

Racing to be confined to the extreme left hand side of the carriageway only on-

- (1) Town Council Car Park, North of Northam—Pithara Road (Route 115), Yarramony Road, Tyndall Road, Toodyay-Goomalling Road, Toodyay Road, Toodyay Road, Toodyay—Clackline Road, Spencers Brook Road, Great Eastern Highway, Hawkes Venue, Werribee Road Government Road, Old Northam Road, Northcote Road—Chidlow, Lilydale Road, Breeze Road—Mt Helena, Keane Street West for the seniors event from Northam.
- (2) Telegraph Road—Toodyay, Stirling Terrace, Toodyay Road, Toodyay—Clackline Road, Spencers Brook Road—Clackline, Great Eastern Highway, Hawes Avenue, Weeribee Road, Lillydale Road, Breeze Road, Toodyay Road, Stoneville Road, Anketell Road, Alice Road—Mt Helena, Keane Street West for the veterans event from Toodyay.
- (3) Werribee Road, Government Road, Old Northam Road, Northcote Road, Lillydale Road, Breeze Road, Toodyay Road, Stoneville Road, Anketell Road, Alice Road, Keane Street for the juvenile (1) event from Wooroloo.
- (4) Lillydale Street and Northcote Road, Lillydale Road, Breeze Road, Toodyay Road, Stoneville Road, Anketell Road, Alice Road—Mt Helena, Keane Street West for the juvenile (2) event from Chidlow.

All participants to wear approved head protection at all times.

Dated at Perth this 29th day of August 1990.

### **ROAD TRAFFIC ACT 1974**

I Graham John Edwards, being the Minister for the Crown for the time being administering the Road Traffic Act 1974, acting pursuant to the powers conferred by section 83 (1) of that Act and the consent of the local authority/authorities having been obtained and nominated for the purpose of cycle races by members/entrants of the Western Australian Cycling Federation (Inc) on 17 and 19 September 1990 between the hours of 1300-1600 and 0800-1600 (respectively), do hereby approve the temporary suspension of regulations made under such Act on the carriageways mentioned hereunder.

- (1) Racing to be confined to the extreme left hand side of the carriageway only on Ennis Avenue, Mandurah Road—Rockingham.
- (2) All participants to wear approved head protection at all times.

Dated at Perth this 13th day of September 1990.

GRAHAM EDWARDS, Minister for Police.

#### PE427

#### ROAD TRAFFIC ACT 1974

I Graham John Edwards, being the Minister for the Crown for the time being administering the Road Traffic Act 1974, acting pursuant to the powers conferred by section 83 (1) of that Act and the consent of the local authority/authorities having been obtained and nominated for the purpose of cycle races by members/entrants of the Northern Districts Cycle Club on 14, 21, 28 October and 4, 11, 18, 25 November 1990, between the hours of 9.00 am-11.00 am do hereby approve the temporary suspension of regulations made under such Act on the carriageways mentioned hereunder.

- (1) Racing to be confined to the extreme left hand side of the carriageway only on Hunt Street, Montgomery Way, Irvine Drive, Hunt Street—Malaga.
- (2) All participants to wear approved head protection at all times.

Dated at Perth this 13th day of September 1990.

GRAHAM EDWARDS, Minister for Police.

## PE428

### ROAD TRAFFIC ACT 1974

I Graham John Edwards, being the Minister for the Crown for the time being administering the Road Traffic Act 1974, acting pursuant to the powers conferred by section 83 (1) of that Act and the consent of the local authority/authorities having been obtained and nominated for the purpose of cycle races by members/entrants of the Albany Cycling Club on 6, 13 and 20 October 1990, between the hours of 2.00 pm-4.00 pm, do hereby approve the temporary suspension of regulations made under such Act on the carriageways mentioned hereunder.

Racing to be confined to the extreme left hand side of the carriageway only on-

- (1) John Street, Chester Pass Road, Henry Street, Richard Street—Warrenup on 6 October 1990.
- (2) Ulster Road, Lower King Road, Nanarup Road—Nanarup and return.
- (3) All participants to wear approved head protection at all times.

Dated at Perth this 13th day of September 1990.

GRAHAM EDWARDS, Minister for Police.

## PE429

## ROAD TRAFFIC ACT 1974

I Graham John Edwards, being the Minister for the Crown for the time being administering the Road Traffic Act 1974, acting pursuant to the powers conferred by section 83 (1) of that Act and the consent of the local authority/authorities having been obtained and nominated for the purpose of cycle races by members/entrants of the Southern Districts Cycling Club on 7, 14, 21 and 28 October 1990, between the hours of 9.00 am-11.00 am, do hereby approve the temporary suspension of regulations made under such Act on the carriageways mentioned hereunder.

Racing to be confined to the extreme left hand side of the carriageway only on Pickering Brook Road, Bracken Road, Forrest Road, Repatriation Road, Pickering Brook.

Dated at Perth this 13th day of September 1990.

## PORT AUTHORITIES

#### PH401

## ALBANY PORT AUTHORITY ACT

Office of the Minister for Transport, Perth.

It is hereby notified for general information that His Excellency the Governor, in Executive Council, has approved the appointment of Mr Philip John McAuliffe as a member of the Albany Port Authority for a period expiring on 31 October 1991, in accordance with the provisions of sections 4 and 6 of the Act.

TANIA HEPPONSTALL, Private Secretary.

## RACING AND GAMING

#### **RA401**

## SUMMARY OF LIQUOR LICENSING APPLICATIONS

The following is a summary of applications received under the Liquor Licensing Act 1988 and required to be advertised. Any person wishing to obtain more details about any application, or about the objection process, should contact the Liquor Licensing Division, 1st Floor, Hyatt Centre, 87 Adelaide Terrace, Perth (telephone: 425 1888), or consult a solicitor or relevant industry organisation.

| App. No. | Applicant                                       | Nature of Application  | Last Day For<br>Objections |
|----------|---|--|----------------------------|
| NEW LICE | NCE   |  |                            |
| 20B/90   | Bramley Estate Pty Ltd                          | Application for a Producers Licence<br>in respect of Bramley Estate Pty Ltd;<br>Lot 2, Bussell Highway, Margaret<br>River  | 3/10/90                    |
| 21B/90   | Vito Cecchini Michael<br>Grieco Sefarino Galipo | Application for a Producers Licence<br>in respect of Restaurant Bar<br>Valentino, 27 Lake Street, Perth  | 29/9/90                    |
| 22B/90   | R. L. & L. A. Atkinson                          | Application for a Producers Licence<br>in respect of Strings Bark Cottage<br>Winery; Lot 2, Chittering Road,<br>Lower Chittering   | 2/10/90                    |
| 23B/90   | B. J. & B. A. Collett                           | Application for a Producers Licence<br>in respect of Tathara Wines, Balin-<br>gup Road, Nannup   | 3/10/90                    |
| 24B/90   | Luciano Rocco & Isabella                        | Application for a Restaurant Licence<br>in respect of L'Alba Cafe; 100 Lake<br>Street, North Perth   | 4/10/90                    |
| 25B/90   | Whitfords & Districts<br>Senior Cricket Club    | Application for a club restricted li-<br>cence in respect of Whitfords & Dis-<br>tricts Senior Cricket, McDonald Re-<br>serve, Padbury (Marmion Ave)                         | 3/10/90                    |
| 15A/90   | Ingle Pty Ltd                                   | Application for a liquor store licence in respect of Lakeside Resort, Mimi Mart, Lot 2263, Casuarina Way, Lakeside Kununurra   | 24/9/90                    |
| 16A/90   | George, Loula Joanne &<br>James Papas           | Application for a liquor store licence in respect of the Rose Roadhouse, Lot 4, Casuarina Street, Boxwood Hill   | 4/10/90                    |
| REMOVAL  | OF LICENCE                                      |  |                            |
| 14A-R/90 | Coles Myer Ltd                                  | Application for the removal of a liq-<br>uor store licence in respect of Morley<br>Liquorland from: Wellington Road,<br>Morley to: Mirrabooka Shopping<br>Centre, Mirrabooka | 20/9/90                    |
| TRANSFER | R OF LICENCE                                    | •  |                            |
| 51       | Tiniki Holdings Pty Ltd                         | Application to transfer a tavern li-<br>cence for premises known as Madi-<br>son's, situated at West Perth, from<br>Parisi Holdings Pty Ltd                                  | 19/9/90                    |

| App. No. | Applicant                                       | Nature of Application   | Last Day For<br>Objections |
|----------|---|---|----------------------------|
| 52       | Lacarne P/L                                     | Application to transfer a special facility licence for premises known as Pioneer World, situated in Armadale, from Lacarne P/L (S87)                                      | 18/9/90                    |
| 53       | Simon Peter Tempra                              | Application to transfer a hotel li-<br>cence for premises known as Cleopa-<br>tra Hotel, situated in Fremantle,<br>from Redyale P/L                                       | 13/9/90                    |
| 54       | Wendy Allison & George<br>E. Robb               | Application to transfer a tavern licence for premises known as Badgingarra Tavern, situated in Badgingarra, from Badgingarra Socialogical Programme P/L                   | 19/9/90                    |
| 55       | Hinder Holdings P/L                             | Application to transfer a tavern li-<br>cence for premises known as<br>Langford Tavern, from Rangiora Pty<br>Ltd  | 15/9/90                    |
| 56       | Auswest Finance P/L                             | Application to transfer a hotel li-<br>cence for premises known as Sham-<br>rock Hotel, situated in Northam,  | 19/9/90                    |
| 57       | Judith Anne Gardner &<br>Douglas George Tierney | from Avon Valley Hotels Pty Ltd<br>Application to transfer a hotel li-<br>cence for premises known as Golden<br>Eagle Hotel, situated in Boulder,<br>from Raelene Rintoul | 20/9/90                    |
| 58       | Regal City Pty Ltd                              | Application to transfer a hotel licence for premises known as Albion Hotel, situated in Cottesloe from Matilda Bay Brewing Co Ltd   | 19/9/90                    |
| 59       | University of WA                                | Application to transfer licence for premises known as Maddington Bistro, situated in Maddington, from Austone Pty Ltd   | 24/9/90                    |

This notice is published under section 67 (5) of the Liquor Licensing Act 1988.

G. B. AVES, Director of Liquor Licensing.

## **RA402**

## SUMMARY OF LIQUOR LICENSING APPLICATIONS

The following is a summary of applications received under the Liquor Licensing Act 1988 and required to be advertised. Any person wishing to obtain more details about any application, or about the objection process, should contact the Liquor Licensing Division, 1st Floor, Hyatt Centre, 87 Adelaide Terrace, Perth (telephone 425 1888), or consult a solicitor or relevant industry organisation.

| App No. | Applicant                 | Nature of Application  | Last Day for<br>Objections |
|---------|---------------------------|--|----------------------------|
| 60      | Serenity Holdings P/L     | Application for transfer of a liquor store licence for premises known as Foodland—Fremantle from Bacchus Holdings P/L            | 24/9/90                    |
| 61      | Roger & R. M.<br>Andrews  | Application for transfer of hotel licence for premises known as Railway Hotel—Norseman from Factory Holdings P/L                 | 27/9/90                    |
| 62      | Hallsell P/L              | Application for transfer of tavern licence<br>for premises known as Jarrahdale Tavern<br>from Roger Andrews                      | 27/9/90                    |
| 63      | West Coast Wines P/L      | Application for transfer of wholesale li-<br>cence for premises known as West Coast<br>Wines from Austral Pacific Nominees P/L   | 15/10/90                   |
| 64      | Kee Vee Properties<br>P/L | Application for transfer of a tavern licence for premises known as Newmarket Inne—Fremantle from Lelan P/L                       | 15/10/90                   |
| 65      | Lyonda P/L                | Application for transfer of hotel licence for premises known as Castle Hotel situated in York, from D. J. Coates (R. & M.) (S87) | 15/9/90                    |

This notice is published under section 67 (5) of the Liquor Licensing Act 1988.

## TREASURY

**TY401** 

## FRIENDLY SOCIETIES ACT 1894

Form No. 10 (Reg. 10)

## ADVERTISEMENT OF CANCELLING

Notice is hereby given that the Registrar of Friendly Societies has, pursuant the "The Friendly Societies Act 1894" Sec. 10, by writing under his hand, dated the tenth day of September 1990, cancelled the registry of the branch known as United Ancient Order of Druids Geraldton Lodge, register No. 166, held at Perth, at the society's request.

The branch (subject to the right of appeal given by the said Act) ceases to enjoy the privileges of a registered branch, but without prejudice to any liability incurred by the branch, which may be enforced against it as if such cancelling had not taken place.

Friendly Societies Office.

Dated this tenth day of September, 1990.

Registrar of Friendly Societies.

**TY402** 

#### HOUSING LOAN GUARANTEE ACT 1957

Declaration Under and Pursuant to Section Seven F of the Housing Loan Guarantee Act 1957

I, the Honourable Carmen Lawrence, MLA, the Treasurer, have been requested under the provisions of Section Seven F of the Housing Loan Guarantee Act 1957 (in this notice called "the Act") to, by this notice, declare the following matters, that is—

- (a) the maximum amount which the Treasurer may guarantee under the Act during the period commencing 19 May 1958, and ending 30 June 1991, is the sum of one hundred and seventy million dollars (\$170 000 000);
- (b) the maximum amount in respect of which agreements for the indemnity may be entered into by the Treasurer during the period commencing 1 January 1962 and ending 30 June 1991 is the sum of two hundred and twenty five million dollars (\$225 000 000);
- (c) the maximum rate of interest which an approved institution may charge on a loan to a borrower or on the purchase money to a purchaser in respect of any period whilst an agreement for indemnity is in force in respect of the loan or purchase money, is seventeen and one quarter per centum (17.25 per annum); and
- (d) for the purposes of Section Seven B of the Act the maximum amount which an approved institution shall advance to a borrower on the giving of a first mortgage of a new house or the maximum amount of the purchase moneys which an approved institution shall permit to remain payable under a contract for sale and purchase of a new house before an indemnity is given by the Treasurer under the Act, is seventy per centum (70%) of the value of a new house as defined in the Act.

CARMEN LAWRENCE, Treasurer.

## WATER AUTHORITY

WA301

# WATER AUTHORITY ACT 1984 METROPOLITAN WATER SUPPLY, SEWERAGE AND DRAINAGE AMENDMENT BY-LAWS 1990

Made by the Water Authority of Western Australian with the approval of the Minister for Water Resources.

### Citation

1. These by-laws may be cited as the Metropolitan Water Supply, Sewerage and Drainage Amendment By-laws 1990.

## Principal by-laws

2. In these by-laws the Metropolitan Water Supply, Sewerage and Drainage By-laws  $1981^*$  are referred to as the principal by-laws.

[\*Reprinted in the Gazette of 11 December 1986 at pp. 4557-4800. For amendments to 3 September 1990 see p. 377 of 1989 Index to Legislation of Western Australia.]

### By-law 1.1 amended

- 3. By-law 1.1 of the principal by-laws is amended by inserting in the appropriate alphabetical position the following definition—
  - ""Licensed Plumber" means a person who holds a Water Supply and Sanitary Plumber's Licence or a Water Supply Plumber's Licence granted in accordance with by-law 30.4.".

### By-laws 27.8.1 and 27.8.4 repealed

4. By-laws 27.8.1 and 27.8.4 of the principal by-laws are repealed.

## By-law 30.9.1 amended

5. By-law 30.9.1 of the principal by-laws is amended by deleting the definition of "licensed plumber".

#### By-law 30.9.2 amended

- 6. By-law 30.9.2 of the principal by-laws is amended in by-law 30.9.2.1 by deleting "have" and substituting the following—
  - " cause to be ".

## By-laws 30.9.5 and 30.9.6 repealed and by-laws substituted

7. By-laws 30.9.5 and 30.9.6 of the principal by-laws are repealed and the following by-laws are substituted—

## 30.9.5 Authority may require certain tests

- " 30.9.5.1 The Authority may, by notice in writing given, as far as is practicable to every licensed plumber, require work carried out by, or under the direction and supervision of, a licensed plumber to be tested by the application of the water test in accordance with by-law 27.8.2, the smoke test in accordance with by-law 27.8.3, or any other test that the Authority considers necessary and specifies in the notice.
  - 30.9.5.2 The equipment, material, power and labour necessary for a test required under by-law 30.9.5.1 shall be furnished by the licensed plumber responsible for the work to be tested.

## 30.9.6 Testing and inspection of work

30.9.6.1 Water pipes, property sewers, or apparatus in connection with water supply or property sewers, shall not be used until the work has been tested by the licensed plumber responsible for the work, or by a person under the direction and supervision of that licensed plumber, to ensure compliance with these by-laws.

30.9.6.2 An inspector may inspect or test work carried out by, or under the direction and supervision of, a licensed plumber, and for this purpose a licensed plumber shall—

- (a) immediately report to the Authority work that is ready for inspection or testing; and
- (b) ensure that every facility is made available to an inspector for conducting an inspection or test of the work. ".

By resolution of the Board.

The Seal of the Water Authority of Western Australia was affixed hereto in the presence of—

K. C. WEBSTER, Chairman. W. J. COX, Managing Director.

Approved by the Minister for Water Resources-

ERNIE BRIDGE.

## WA302

## WATER AUTHORITY ACT 1984

COUNTRY AREAS WATER SUPPLY AMENDMENT BY-LAWS (No. 2) 1990 Made by the Water Authority of Western Australia with the approval of the Minister for Water Resources.

### Citation

1. These by-laws may be cited as the Country Areas Water Supply Amendment By-laws (No. 2) 1990.

#### Principal by-laws

2. In these by-laws the Country Areas Water Supply By-laws 1957\* are referred to as the principal By-laws.

[\*Reprinted in the Gazette of 1 May 1968 at pp. 1219-1242. For amendments to 3 September 1990 see pp. 371-73 of 1989 Index to Legislation of Western Australia and Gazette of 27 July 1990.]

#### By-law 5A amended

3. By-law 5A of the principal by-laws is amended in sub-bylaw (1) by inserting after "by-law" the following—

" 5 ".

#### By-law 87A amended

- 4. By-law 87A of the principal by-laws is amended in sub-bylaw (1) by deleting "have" and substituting the following—
  - " cause to be ".

#### By-law 87J inserted

5. After by-law 87I of the principal by-laws the following by-law is inserted—

#### Authority may require certain tests

- " 87J. (1) The Authority may, by notice in writing given, as far as is practicable to every licensed water supply plumber, require work carried out by, or under the direction and supervision of, a licensed water supply plumber to be tested by the application of any test that the Authority considers necessary and specifies in the notice.
  - (2) The equipment, material, power and labour necessary for a test required under sub-bylaw (1) shall be furnished by the licensed water supply plumber responsible for the work to be tested. ".

#### By-law 88 repealed and a by-law substituted

6. By-law 88 of the principal by-laws is repealed and the following by-law is substituted—

#### Testing and inspection of work

- "88. (1) Water pipes or apparatus in connection with water supply shall not be used until the work has been tested by the licensed water supply plumber responsible for the work, or by a person under the direction and supervision of that licensed water supply plumber, to ensure compliance with these by-laws.
  - (2) An inspector may inspect or test work carried out by, or under the direction and supervision of, a licensed water supply plumber, and for this purpose a licensed water supply plumber shall—
    - (a) immediately report to the Authority work that is ready for inspection or testing; and
    - (b) ensure that every facility is made available to an inspector for conducting an inspection or test of the work. ".

By resolution of the Board.

The Seal of the Water Authority of Western Australia was affixed hereto in the presence of—

K. C. WEBSTER, Chairman.W. J. COX, Managing Director.

Approved by the Minister for Water Resources.

ERNIE BRIDGE.

#### WA303

#### WATER AUTHORITY ACT 1984

COUNTRY TOWNS SEWERAGE AMENDMENT BY-LAWS 1990

Made by the Water Authority of Western Australia with the approval of the Minister for Water Resources.

#### Citation

1. These by-laws may be cited as the Country Towns Sewerage Amendment By-laws 1990.

#### Principal by-laws

- 2. In these by-laws the  $Country\ Towns\ Sewerage\ Act\ By-laws^*$  are referred to as the principal by-laws
- [\*Reprinted in the Gazette of 9 April 1968 at pp. 931-78. For amendments to 3 September 1990 see pp. 373-75 of 1989 Index to Legislation of Western Australia.]

#### By-law 18A amended

- 3. By-law 18A of the principal by-laws is amended in sub-bylaw (1) by deleting "have" and substituting the following—
  - " cause to be ".

#### By-law 19 repealed and a by-law substituted

4. By-law 19 of the principal by-laws is repealed and the following by-law is substituted—

#### Testing and inspection of work

- " 19. (1) Property sewers or apparatus in connection with sewerage or drainage shall not be used until the work has been tested by the licensed plumber responsible for the work, or by a person under the direction and supervision of that licensed plumber, to ensure compliance with these by-laws.
  - (2) An inspector may inspect or test work carried out by, or under the direction and supervision of, a licensed plumber, and for this purpose a licensed plumber shall—
    - (a) immediately report to the Authority work that is ready for inspection or testing; and
    - (b) ensure that every facility is made available to an inspector for conducting an inspection or test of the work. ".

#### By-law 41 repealed

5. By-law 41 of the principal by-laws is repealed.

#### By-law 42 repealed and a by-law substituted

6. By-law 42 of the principal by-laws is repealed and the following by-law is substituted—

#### Authority may require certain tests

" 42. The Authority may, by notice in writing given, as far as is practicable to every licensed plumber, require work carried out by, or under the direction and supervision of, a licensed plumber to be tested by the application of the water test in accordance with by-law 43, the smoke test in accordance with by-law 44, or any other test that the Authority considers necessary and specifies in the notice. ".

#### By-law 45 amended

- 7. By-law 45 of the principal by-laws is amended—
  - (a) by deleting "the inspection and tests" and substituting the following-
    - " a test required under by-law 42"; and
  - (b) by inserting after "licensed plumber" the following-
    - " responsible for the work to be tested ".

By resolution of the Board.

The Seal of the Water Authority of Western Australia was affixed hereto in the presence of—

K. C. WEBSTER, Chairman.W. J. COX, Managing Director.

Approved by the Minister for Water Resources-

ERNIE BRIDGE.

WA401

#### METROPOLITAN WATER AUTHORITY ACT 1982

NOTICE OF DECLARATION OF MAIN DRAIN

Helm Street Main Drain—1990 Extension

Maddington and Orange Grove

File: A22888.

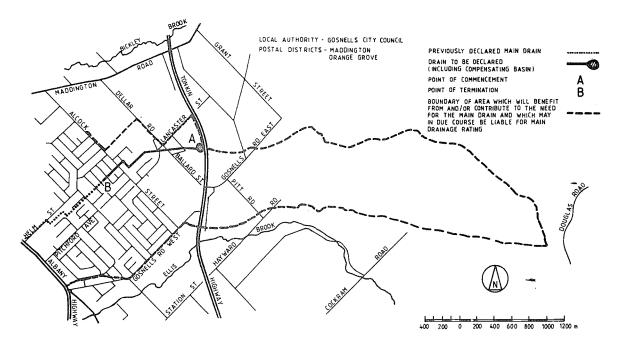
Made by the Water Authority of Western Australia pursuant to section 100(6).

1. Notice is hereby given that as from 21 November 1990 the existing drain of which the route, point of commencement A, and point of termination B, is shown on the plan in the schedule hereto, shall be a main drain known as the Helm Street Main Drain.

- 2. The porposed main drain comprises underground pipelines varying in diameter from 900 mm to 1 200 mm, an open channel, a landscaped compensating basin having a surface area at the design top water level of approximately 1.14 ha, structures, manholes and all other works and apparatus connected therewith.
- 3. A person who is aggrieved by this proposal or who alleges that any land is not land which will-
  - (a) benefit from; or
  - (b) contribute to the need for,

the proposed main drain as delineated on Plan BX52 may, pursuant to section 100 (9) of the Metropolitan Water Authority Act 1982, by notice in writing to the Minister within one month of the publication of this notice, object to the proposal contained herein.

#### Schedule



W. COX, Managing Director.

Note: Plan BX52 (reproduced as the Schedule in this Notice) may be inspected at the Water Authority's Perth South Region Regional Office, Queensgate Centre, corner William and Newman Streets, Fremantle between the hours of 8.00 am and 5.00 pm on any working day.

WA402

#### WATER BOARDS ACT 1904 BUSSELTON WATER BOARD

Water Supply Improvements—Busselton Authorisation

In accordance with the provisions of the Water Boards Act 1904, the Busselton Water Board is authorised to construct—

- a deep bore at lot 9 Queen Elizabeth Avenue
- a 375 mm diameter water main along and within the road reserve—Queen Elizabeth Avenue from lot 9 to the existing No. 2 Plant at lot 4.

When completed, these works will improve the water supply facility in Busselton.

This authorisation shall take effect from September 18, 1990 and construction will commence after this date.

E. F. BRIDGE, Minister for Water Resources.

#### Workers Compensation and Rehabilitation

#### WC401

#### WORKERS' COMPENSATION AND ASSISTANCE ACT 1981

Made by the Minister under section 10.

I, Gavan John Troy, Minister for Productivity and Labour Relations, hereby declare that in the Workers' Compensation and Assistance Act 1981 "Worker" includes a person who is recognised as an accredited clergyman of the St John's Lutheran Church in Perth, Western Australia and that for the purposes of the Workers' Compensation and Assistance Act 1981 the church which pays the salary of the clergyman, being the church specified in the schedule hereto is deemed to be the employer of such clergyman.

#### Schedule

Church Council St. John's Lutheran Church 16 Aberdeen Street Perth WA 6007

> GAVAN TROY, Minister for Productivity and Labour Relations.

#### TENDERS

#### ZT201

#### MAIN ROADS DEPARTMENT

#### Tenders

Tenders are invited for the following projects.

Tender documents are available from the Contracts Clerk, Ground Floor, Main Roads Department, Waterloo Crescent, East Perth.

| Tender No | . Description  | Closing Date                    |
|-----------|--|---------------------------------|
| 72/90     | Supply and delivery of sandfill, Bunbury Division  | 1990<br>Tuesday,<br>October 9 % |
| 100/90    | Fabrication and delivery of Protective Barriers for 7 Road Bridges over the Electrified Railway Line | Wednesday,<br>October 3         |
| 67/90     | Supply and delivery of Crushed Aggregate, Albany Division  | Thursday,<br>October 4          |
| 68/90     | Cold planing and Asphalt Surfacing   | Thursday,<br>October 4          |
| 101/90    | Supply and delivery of one (1) 2.7 m <sup>3</sup> tip truck  | Thursday,<br>October 4          |

#### **ZT202**

#### Acceptance of Tenders

| Contract<br>No. | Description                                   | Successful Tenderer | Amount    |
|-----------------|---|---------------------|-----------|
| 39/90           | Supply and delivery of rubber granules        | No tenders accepted | \$        |
| 48/90           | Supply and delivery of one (1) Flat Top Truck | Mazda (WA)          | 25 756.16 |

#### ZT301

#### STATE TENDER BOARD OF WESTERN AUSTRALIA

#### Tenders Invited

Tender forms and full particulars of the Schedule hereunder may be obtained on application at the State Tender Board, 815 Hay Street, Perth, 6000.

TELEPHONE No. 327 0741

FACSIMILE No. 321 7918

| Date of<br>Advertising |                  | Description   | Date of<br>Closing      |
|------------------------|------------------|---|-------------------------|
| Sept 14                | 137A1990         | Cable, Power, Electrical (one year period with an option to extend a further year) for various Govt   | Out                     |
| Sept 14                | 566A1990         | Departments—Group Class No. 6145<br>Supply of Trucks for Westrail—Group Class No.   | October 4               |
| Sept 14                | 565A1990         | 2320<br>One (1) Bus to Westrail—Group Class No. 2310  | October 4<br>October 18 |
| Sept 21                | 219A1990         | Supply of Haemodialysis Solution for Royal Perth<br>and Sir Charles Gairdner Hospitals for one year<br>period with an option of a further one<br>year—Group Class No: 6505  | October 11              |
| Sept 21                | 220A1990         | Supply, delivery, installation and support of<br>Computerised School, Library Systems for the<br>Ministry of Education for a five (5) year  |                         |
| Sept 21                | 578A1990         | period—Group Class No: 7000<br>One (1) only Moulder, Woodworking (4 sided)<br>Machine for Leederville College of TAFE—Group   | October 11              |
|                        |                  | Class No: 3220  | October 11              |
| _                      |                  | Expressions of Interest   |                         |
| Sept 21                | ITRI<br>No. 4-90 | Expressions of Interest are sought from the Body<br>Building Industry on behalf of the Health<br>Department of W.A.'s Disease Control Branch  | September 27            |
|                        |                  | For Service   |                         |
| Sept 7                 | 199A1990         | Purchase and Removal of Used Old and Discarded X-Ray Films (Two year period)—Ex Health Department of WA SECWA Code: ADAM  | September 27            |
| Sept 14                | 575A1990         | For the provision of preparing, booking and charging of Classified and Display Categories for specified newspapers on behalf of the Western Australian Government—SECWA Code: ADAN.   | October 11              |
| Sept 14                | 576A1990         | For the provision of preparing, and/or preparing, booking and charging of Composite Employment Advertisements for newspapers on behalf of the Western Australian Government—SECWA Code: ADAN  | October 11              |
|                        |                  | For Sale  |                         |
| Sept 7                 | 567A1990         | 1980 Chamberlain Rubber Tyred Tractor (MRD 4625) for the Main Roads Department—Welshpool  | September 27            |
| August 17              | 489A1990         | One (1) only complete and unused T-Type Purse<br>Seine Net for Small Sardine for the Fisheries<br>Department at Fremantle   | September 27            |
| August 17              | 515A1990         | For the purchase and removal of the Ministry of Education Vessel—"Evening Star II" (Replica of  | -                       |
| Sept 7                 | 568A1990         | a nineteenth century brigantine) at Fremantle  1989 Ford Courier 4x4 Super Cab Utility (6QU 971), 1985 Toyota Landcruiser 4x4 Tray Back (6QG 454), 1987 Nissan Navara 4x4 Dual Cab Utility (6QN 195), 1988 Holden Jackaroo 4x4 Station Wagon (6QR 656), 1979 Massey Ferguson 188 Multi Power Tractor (XQH 874) & 1988 Holden Commodore Station Wagon (6QL 389) for Dept of Conservation & Land Management—Mundaring | September 27            |
| Sept 7                 | 569A1990         | 1987 Nissan Pintara Sedan (6QO 993) for the<br>Dept of Conservation and Land Management   | September 27            |
|                        |                  | Mundaring   | September 27            |

#### STATE TENDER BOARD OF WESTERN AUSTRALIA—continued

 $For \ Sale--continued$ 

| Date of<br>Advertising |            | For Sale  | Date of Closing |
|------------------------|------------|---|-----------------|
| Sept 14                | 570A1990   | 1982 FM215J Mitsubishi Tip Truck (XQQ 201) for<br>the Dept of Conservation and Land<br>Management—Busselton                         | October 4       |
| Sept 14                | 571A1990   | 1989 Holden Commodore VN Sedan (7IO 191) for<br>the Geraldton Mid-west Development Authority.                                       | October 4       |
| Sept 14                | 572A1990   | 1989 Ford Falcon Panel Van (MRD A537) for the Main Roads Department—Welshpool   | October 4       |
| Sept 14                | 573A1990   | 1988 Nissan Navara Crew Cab Tray Top Utility (MRD A309) for the Main Roads Department—Welshpool                                     | October 4       |
| Sept 14                | 574A1990   | 1980 Chamberlain Rubber Tyred Tractor MK4 (MRD 4626) for the Main Roads Department—Welshpool  | October 4       |
| Sept 14                | 577A1990   | Disposal of Surplus Equipment at Derby for the Department of Agriculture—Derby  | Cancelled       |
| Sept 21                | 580A1990   | 1981 Hino KL300 Tipping Truck (MRD 5706)<br>Re-Call for the Main Roads  |                 |
| Sept 21                | 581A1990   | Department—Welshpool  | October 11      |
| 0. 4.01                | F00 A 1000 | Department—Welshpool  | October 11      |
| Sept 21                | 582A1990   | 1982 Leyland Flat Top Truck (MRD 6531) Re-Call for the Main Roads Department—Welshpool  | October 11      |
| Sept 21                | 583A1990   | Secondhand Sleeper/Kitchen Caravan (MRD 0023)<br>and Secondhand Office/Sleeper Caravan (MRD<br>1612) for the Main Roads Department— |                 |
|                        |            | Welshpool   | October 11      |

Tenders, addressed to the Chairman, State Tender Board, 815 Hay Street, Perth 6000 will be received for the abovementioned tenders until 10.00 am on the date of closing.

Tenders must be properly endorsed on envelopes otherwise they are liable to rejection. No tender necessarily accepted.

L. W. GRAHAM, Chairman, State Tender Board.

#### Accepted Tenders

| Schedule<br>No. | Particulars   | Contractor                 | Rate                    |
|-----------------|---|----------------------------|-------------------------|
|                 | Supply an   | d Delivery                 |                         |
| 407A1990        | Supply, Delivery, Installation<br>Commissioning of a Diagno<br>Ultrasound Scanner for the Radio<br>Department Fremantle Hosp<br>Group No. 6515  | ostic<br>logy              | \$268 555.00<br>Total   |
| 408A1990        | Supply, Delivery, Installation<br>Commissioning of a Mobile Surg<br>"C" Arm for the Radiology Departn<br>Fremantle Hospital Group C<br>No. 6515 | gical Ltd<br>nent          | y \$143 203.00<br>Total |
| 513A1990        | Supply and Manufacture of 150 000<br>Plates for the Police Departn<br>Group Class No. 9905  |                            | \$0.29                  |
|                 | Purchase ar   | nd Removal                 |                         |
| 542A1990        | 20 Tonnes (Approx.) of Sometal—Manjimup   | crap KRP Scrap Metals      | \$20.00 per<br>Tonne    |
| 547A1990        | 1989 Mitsubishi Triton Utility (M<br>A745)—Welshpool  | IRD Rhodes Motors          | \$7 719.00              |
| 548A1990        | 1971 Office/Sleeper Caravan (M<br>0768)—Albany  | IRD P. Fairborn            | \$700.00                |
| 549A1990        | 1989 Holden Berlina Se<br>(Unlicensed)—Port Hedland   | edan A.J. Auto Wholesalers | \$15 800.00             |

#### STATE TENDER BOARD OF WESTERN AUSTRALIA—continued

#### Accepted Tenders—continued

| Schedule<br>No. | Particulars   | Contractor            | Rate                 |
|-----------------|---|-----------------------|----------------------|
| 550A1990        | One (1) Only Secondhand BHB 5 Tonne<br>Mobile Crane (MRD 1149)<br>Re-Call—Welshpool | Mr Greg Robbins       | \$14.300.00          |
| 551A1990        | 1989 Holden Commodore Station Wagon<br>(6QU 893)—Manjimup                           | A.J. Auto Wholesalers | Item 1<br>\$3 458.00 |
| 552A1990        | 1987 Nissan Pintara Sedan (MRD 2347)—Welshpool                                      | Parkside Mitsubishi   | \$10 800.00          |
| 553A1990        | 1989 Nissan Navara King Cab Utility<br>(MRD A503)—Welshpool                         | Mr Greg Robbins       | \$7 200.00           |
|                 | Decline of All Te   | nders                 |                      |
| 511A1990        | 1982 Leyland Flat Top Truck (MRD 6531)—Welshpool                                    |                       |                      |
| 512A1990        | 1988 Nissan Navara King Cab Utility (MRD A212)                                      | Item 2                |                      |
| 517A1990        | 1981 Hino KL300 Tipping Truck (MRD 5706)—Welshpool                                  |                       |                      |
| 546A1990        | One (1) Only Secondhand Case 4x4<br>Loader (MRD 6008)—Re-call—<br>Welshpool         |                       |                      |

#### ZT402

#### WATER AUTHORITY OF WESTERN AUSTRALIA

#### **Tenders**

Tenders are invited for the projects listed below and will be accepted up to 2.30 pm on the closing date

specified.
Tender documents are available from the Supply Services Branch, Level 2, Entry 4, John Tonkin Water Centre, 629 Newcastle Street, Leederville, WA 6007.

Tender documents must be completed in full, sealed in the envelope provided and placed in the Tender Box located at the above Leederville address.

The lowest or any tender may not necessarily be accepted.

| Contract No. | Description  | Closing Date |
|--------------|--|--------------|
|              |  | 1990         |
| MM 900621    | Supply and Commissioning of a Reverse Osmosis Plant for the Denham Town Water Supply | 30 October   |

#### ZT402

#### Accepted Tenders

| Contract  | Particulars  | Contractor                    | Price       |
|-----------|--|-------------------------------|-------------|
| UM 901039 | Supply of 300 mm UPVC Class 12 RRJ<br>White Pressure Pipe Plus Fittings                      | Vinidex Tubemakers Pty<br>Ltd | \$55 461.90 |
| AV 903310 | Supply of two (2) 12 500 kg GVM 4x4 Cab<br>Chassis in Accordance with Specification<br>90V/1 | Major Motors Pty Ltd          | \$94 416    |

#### Public Notices

#### **ZZ201**

#### TRUSTEES ACT 1962

In the matter of the Estate of Mary Anne Everett late of 9A Egremont Place, East Sussex, England, Deceased.

Creditors and other persons who have claims (to which section 63 of the Trustees Act 1962 relates) in respect of the estate of the abovenamed deceased who died on 11 September 1989 domiciled in England and Wales are required by the Executor of her estate, Midland Bank Trust Company Limited of Brighton Centre, 165 Dyke Road, Hove, East Sussex to send particulars of their claims to them at their address hereunder by 22 October 1990 after which date the Executor may convey or distribute the assets, having regard only to the claims of which they have notice.

Dated this 17th day of September 1990.

BOSTOCK & RYAN, Solicitors and Agents in Western Australia, For the Executor, 4th Floor, 178 St George's Terrace, Perth 6000.

**ZZ202** 

# TRUSTEES ACT 1962 NOTICE TO CREDITORS AND CLAIMANTS

Creditors and other persons having claims (to which section 63 of the Trustees Act 1962 relates) in respect of the Estates of the undermentioned deceased persons, are required by Perpetual Trustees W.A. Ltd. of 89 St. George's Terrace, Perth, to send particulars of their claims to the Company, by the undermentioned date, after which date the said Company may convey or distribute the assets, having regard only to the claims of which the Company then has notice.

Claims for the following expire one month after the date of publication hereof.

Harrison, Elizabeth Jane, late of 57 Duke Street, Northam, Pensioner, died 5/9/1990.

Haynes, Trevor Jonas, late of RMB 260 Poorarecup, Frankland, WA, Farmer, died 8/8/1990.

Leece, Lillian Theresa, late of "Home of Peace", Inglewood, Married Woman, died 23/2/1990.

Lyne, Ada, late of "Salvation Army Village Hospital", 31 Williams Road, Nedlands, Widow, died 3/8/1990.

Margieson, Thomas, late of 56 Adelaide Street, Busselton, Retired Butcher, died 5/9/1990.

Milligan, Alan George, late of 312 The Strand, Dianella, Retired Carpenter, died 31/7/1990.

Patten, Phillip John, late of 60 Gallipoli Street, Lathlain, Pensioner, died 26/8/1990.

Skeggs, Jean Stuart, late of Hardey Lodge, Mount Lawley, Widow, died 12/8/1990.

Dated this 18th day of September 1990.

J. KMIECIK, Manager, Trusts and Estates Administration.

**ZZ203** 

# TRUSTEES ACT 1962 NOTICE TO CREDITORS AND CLAIMANTS

Creditor and other persons having claims (to which section 63 of the Trustees Act relates) in respect of the Estates of the undermentioned deceased persons are required to send particulars of their claims to me on or before the 19th day of October 1990, after which date I may convey or distribute the assets, having regard only to the claims of which I then have notice.

Akers, Rosetta, late of 246 Beacham Street, Coodanyup, died 15/8/90.

Anthony, Leonard William, late of RSL War Veterans' Home, 51 Alexander Drive, Mount Lawley, died 30/8/90.

Billinalli, Wimpey Lilly, late of Numbala Nunga Derby Nursing Home, Sutherland Street, Derby, died 18/3/90.

Birrell, David, late of 32 Queens Parade, Wannanup, died 12/8/90.

Buchanan, Maud, late of 2 Collier Avenue, Balcatta, died 21/8/90.

Clough, Nance Patricia, late of 63 Star Street, Carlisle, died 4/9/90.

Daymond, Evelyn May, late of Air Force Memorial Estate, Bullcreek Drive, Bullcreek, died 13/8/90.

Early, Anthony John, late of Unit 6/77 Ley Street, Manning, died 7/7/90. Flood, Thomas Leslie, late of 28 Hinemda Street, Kalgoorlie, died 24/8/90.

Gillies, Mary Chappel, late of Anglican Homes, Moline House, 70 Deanmore Road, Karrinyup, died 23/8/90.

Graham, Jack, late of Nazareth House, Bluff Point, Geraldton, died 12/7/90.

Harding, Stuart Reginald, late of 9 Hennessy Way, Rockingham, died 18/3/90.

Hay, James William George, formerly of Devenish Lodge, 54 Devenish Street, East Victoria Park, late of Mount Henry Hospital, Cloister Avenue, Como, died 17/5/90.

James, Edna Mabel James, (also known as Basile, Edna Mabel James) late of 13 Railway Parade, East Perth, died 19/8/90.

King, Freda Esther, late of Homes of Peace, Thomas Street, Subiaco, died 15/8/90.

Mayfield, Amy Florence, late of Home of Peace, Inglewood, died 8/2/86.

McGinty, Rhoda Eva, late of 16 Bamlett Street, Kelmscott, died 1/9/90.

McIntosh, Alan Richards, late of 23 Mary Street, Bunbury, died 1/8/90. O'Brien, Marie Catherine, late of 21/19 Sorrento Street, North Beach, died 26/8/90.

Smith, Dulcie Mary, late of Norseman District Hospital, died 28/7/90.

Stokes, Myrtle Caroline, late of Freeman Nursing Home, Bullcreek Road, Rossmoyne, died 24/8/90. Stroud, Raymond, late of Hamilton Hill Nursing Home, 27 Ivermey Road, Hamilton Hill, died 4/7/90.

Dated this 17th day of September 1990.

K. E. BRADLEY, Public Trustee, Public Trust Office, 565 Hay Street, Perth 6000.

**ZZ204** 

#### TRUSTEES ACT 1962

In the matter of the Estate of Honorah Veronica Barnsby late of "Homefield Farm" Pemberton in the State of Western Australia, Widow, deceased.

Creditors and other persons having claims to which section 63 of the Trustees Act 1962 relate in respect of the Estate of the deceased, who died on 8 March 1990 are required by the Trustees, Dennis William Barnsby and Terence James Maher to send the particulars of their claim to Messrs. Taylor Smart of 6th Floor, 533 Hay Street, Perth by 28 October 1990 after which date the said Trustees may convey or distribute the assets, having regard only to the claims of which they then have had notice.

Dated the 19th day of September 1990.

TAYLOR SMART.

ZZ401

Notice of Dissolution Partnership subsisting between Newsbeat Pty Ltd and Opaline Pty Ltd

Take notice that the partnership currently subsisting between the above companies and in relation to a business trading under the name Medi-Temp of 10 Hardy Street, South Perth, shall be dissolved as from 5.00 pm on the 14th September 1990.

Dated this 12th day of September 1990.

PULLINGER, SANDERSON AND WORKMAN, Solicitors for Opaline Pty Ltd.

**ZZ402** 

#### PUBLIC TRUSTEE ACT 1941 (SECTION 40: SUBSECTION 4)

Common Fund Interest Rates

Public Trust Office, Perth, 1 September 1990

Notice is hereby given that the rate of Interest payable to the respective estates and trusts, the moneys of which are held in the Common Fund have, as from 1 September 1990, been fixed as follows—

Court Trusts, Minor Trusts, Workers Compensation, Agency Trusts, Deceased and Uncared-for-Property (in the state of trusteeship or where considered necessary by the Public Trustee) and not otherwise prescribed, Incapable Patients' and Infirm Persons' Estates and Restrained Property: at the rate of 13% per annum.

Deceased and Uncared-for Property (in course of administration or whilst under investigation); at the rate of 9% per annum.

K. E. BRADLEY, Public Trustee.

Approved-

D. L. SMITH, Minister for Justice.

**ZZ40**3

# DALMENY PTY LTD (IN VOLUNTARY LIQUIDATION)

Notice is hereby given that at an extraordinary General Meeting of the Company held at 30 Kalamunda Road, Kalamunda on the 13 September 1990 it was resolved that the Company be voluntarily wound-up in accordance with the provisions of the Companies Code and that John Maynard Nixon of 30 Kalamunda Road, Kalamunda, Western Australia be appointed Liquidator. Any claim against the Company may be forwarded to Mr J. M. Nixon.

J. NIXON, Liquidator.

7.7.404

# PARTNERSHIP ACT 1985 NOTICE OF DISSOLUTION OF PARTNERSHIP

Waldek Stonemason

Anna Gontaszewski of 38 Allinga Crescent, Craigie in the State of Western Australia hereby gives notice that the partnership subsisting between her and Waldemar Gontaszewski carrying on the business of Stonemason under the firm name of Waldek Stonemason is and was dissolved as from the 13th day of September 1990. The firm will be carried on from that date under the same name from 192 Caridean Street, Heathridge in the said State by Waldemar Gontaszewski.

# STATE PRINT (PUBLICATION SALES) SPECIAL NOTICE SUBSCRIPTION CHARGES 1991

All subscriptions and standing orders run from 1 January to 31 December 1991.

The policy of the State Print is that no refunds or credits will be given if a subscription is cancelled during the year.

#### **GOVERNMENT GAZETTE**

The Government Gazette is published on Friday of each week, unless disrupted by public holidays or unforeseen circumstances.

Special Government Gazettes and Extraordinary Government Gazettes are published periodically. Only the special gazettes are included in the subscription price.

| Subscription rates:          | \$     |
|------------------------------|--------|
| All Surface Mail (WA)        | 351.00 |
| All Airmail within Australia | 383.00 |
| All Overseas Airmail         | 576.00 |

#### HANSARD

Hansard is printed and posted weekly during a parliamentary session.

|              | -                |        |
|--------------|------------------|--------|
| Subscription | rates:           | \$     |
| All Surface  | Mail (WA)        | 234.00 |
| All Airmail  | within Australia | 272.00 |
| All Oversea  | s Airmail        | 539.00 |

#### INDUSTRIAL GAZETTE

Industrial Gazette is published monthly.

| Subscription rates:          | \$     |
|------------------------------|--------|
| All Surface Mail (WA)        | 169.00 |
| All Airmail within Australia | 189.00 |
| All Overseas Airmail         | 333.00 |

# STANDING ORDER SUBSCRIPTION SERVICE

Postage is included in quoted price of all W.A. statutes.

| \$     |
|--------|
| 167.00 |
|        |
| 181.00 |
| 500.00 |
|        |
| 77.00  |
|        |
| 80.00  |
| 73.00  |
|        |

# NOW AVAILABLE!

# Order your Bound Volumes of Government Gazette 1991

An attractively presented set of 4 Bound Volumes of Government Gazette

For Government Departments and private firms who presently arrange binding for their copies of Government Gazettes, the State Print is now offering a subscription covering 4 Quarterly Volumes at a cost of \$760.00.

The Gazettes will be bound in black cloth with gold foil lettering on the spine and personalised by the addition of the client's name in gold lettering on the front cover.

#### PLEASE NOTE

On the rare occasion where extra gazettes are published in one quarter, a fifth volume may be required. In this instance an invoice will be issued to recoup the binding costs only of \$105.00 over and above the subscription.

For further information please contact:

Publication Sales, State Print Telephone: 383 8851

## **CUSTOMERS**

Customers please note the publication sales outlet at Alexander Library will be closing down at 5pm FRIDAY 21st SEPTEMBER 1990.

In order to better service your needs a more comprehensive range of publications and other Government information will be offered by the

INFORMATION CENTRE

Ground Floor, Supply House,

815 Hay Street (cnr King St), Perth 8am to 5pm Telephone: 327 0716 or 327 0727

In addition copies of Government publications can also be purchased from

The STATE PRINT PUBLICATIONS SALES outlet

22 Station Street, Wembley


8am to 5pm Telephone: 383 8854 or 383 8855

G. L. DUFFIELD

# Loose Statutes for 1990

Acts passed by State Parliament in the Second Session of the Thirty-third Parliament

| Act<br>No. | Title   |
|------------|---|
| 1          | Parks and Reserves Amendment Act                            |
| 2          | Coal Mines Regulation Amendment Act                         |
| 3          | Supply Act  |
| 4          | Treasurer's Advance Authorisation Act                       |
| 5          | Offenders Probation and Parole Amendment Act                |
| 6          | Acts Amendment (Perth Market Authority) Act                 |
| 7          | State Planning Commission (Amendment and Validation) Act    |
| 8          | Justices Amendment Act                                      |
| 9          | Collie Coal (Western Collieries) Agreement Amendment        |
| 10         | Acts Amendment (Gold Banking Corporation) Act               |
| 11         | Land Tax Assessment Amendment Act                           |
| 12         | Acts Amendment (Petroleum) Act                              |
| 13         | Petroleum (Submerged Lands) Registration Fees Amendment Act |
| 14         | Petroleum (Registration Fees) Amendment Act                 |
| 15         | Casino (Burswood Island) Agreement Amendment Act            |
| 16         | Lotteries Commission Act                                    |
| 17         | Marketing of Potatoes Amendment Act                         |
| 18         | Seniors (Water Service Charges Rebates) Act                 |
| 19         | Acts Amendment (Chemistry Centre (W.A.)) Act                |
| 20         | Stamp Amendment Act   |
| 21         | Reserves and Land Revestment Act                            |
| 22         | Mining Amendment Act  |
| 23         | Registration of Births, Deaths and Marriages Amendment Act  |
| 24         | Guardianship and Administration Act                         |



# LET US TAKE THE BUDGET PRESSURE OFF YOUR PRINTING COSTS

State Print Now Offers
You The Complete Solution to Your
Publishing Needs!!

- Photocopy Paper
- Computer Listing Paper
- Plain and Ruled Pads
- Government Stationery and Forms
- Statutory Publications—Acts, Bills, Regulations
- Graphic Design Service
- Colour Computer Graphics
- Professional Typesetting

- Disk Conversion Bureau
- Document Scanning
- ☐ Desktop Publishing
- Instant Printing—The Rapid Copy Centre
- Electronic Publishing—Personalised On-demand Printing
- General Single or Multi-Colour Printing and Publishing
- ☐ Binding and Finishing Service
- Plain Paper Orders—383 8864
  Photocopy Paper Orders—383 8879
  The Rapid Copy Centre—383 8882

Ask our Marketing Branch how we can save you dollars on your printing costs today!

**CONTACT OUR MARKETING BRANCH ON 383 8811** 



STATE PRINT
DEPARTMENT OF STATE SERVICES

# Reprinted Statutes

Individual Acts are from time to time reprinted under the Reprints Act 1984 incorporating all amendments up to a particular date. This program is managed by the Crown Law Department.

A standing order may be placed with State Print for all Reprints that become available. Where this is done, a charge will be made for each Reprint at the time of supply.

If a customer wishes to be placed on the mailing list, send written notification to: State Print Manager, Publication Sales 22 Station Street Wembley 6014

## Statutes Reprinted in 1989

Amendment of Deeds of Grant Act 1884 — \$1.50 Anglican Church of Australia (Diocesan Trustees) Act 1888 — \$1.50 Art Gallery Act 1959 — \$2.00 Bail Act 1982 - \$3.00 Casino Control Act 1984 — \$3.00 City of Perth Act 1925 — \$1.50 City of Perth Act 1914, City of Perth Act Amendment Act 1917 - \$1.50 City of Perth Superannuation Fund Act 1934 — \$2.50 Constitution Acts Amendment Act 1899 — \$3.00 Electoral Act 1907 — \$7.00 Fremantle Port Authority Act 1902 - \$3.50 Gas Standards Act 1972 — \$2.00 Grain Marketing Act 1975 - \$3.00 Judges Retirement Act 1937 - \$1.50 Municipality of Fremantle Act 1925 — \$2.50 Occupational Health, Safety and Welfare Act 1984 - \$3.00 Parliamentary Commissioner Act 1971 — \$2.50 Pay-Roll Tax Act 1971 — \$2.50 Queen Elizabeth II Medical Centre Act 1966 - \$2.50 Salaries and Allowances Act 1975 — \$2.00 Stamp Act 1921 - \$6.00 Standard Survey Marks Act 1924 - \$1.50 Superannuation and Family Benefits Act 1938 — \$5.00 Technology and Industry Development Authority Act 1983 — \$2.00 The Newspaper Libel and Registration Act 1884 — \$1.50 The Newspaper Libel and Registration Act 1884 Amendment Act 1888 — \$1.50 Town Planning and Development Act 1928 — \$3.50 Western Australian Aged Sailors, Soldiers and Airmen's Relief Fund Act 1932 — \$1.50

### Statutes Reprinted in 1990

Anglican Church of Australia School Lands Act 1896-\$1.50 Artificial Breeding of Stock Act 1965-\$2.50 Child Welfare Act 1947-\$6.00 Royal Agricultural Society Act 1926, Royal Agricultural Society Act Amendment Act 1929-\$1.50 Veterinary Surgeons Act 1960-\$3.00

# STATE MICROFILM

The Microfilm Bureau provides a central micrographics support centre for all government departments and agencies.

# Our range of services includes:

- Consulting to help clients choose the right type of microfilm for their specific needs.
- Film production

\* filming \* processing

duplicating

Microfilm formatting

Quality assurance

Microfilm storage

A range of other services including a pick-up and delivery courier facility.

Call us to discuss your microfilm needs:

State Microfilm 7th Floor 12 Victoria Avenue PERTH WA 6000

TELEPHONE: (09) 221 3288

FAX: (09) 221 1382

#### CONTENTS

| CONTENTS   |   |
|--|---|
| REGULATIONS, BY-LAWS, RULES, DETERMINATIONS, ORDERS  |   |
| ,  | Page  |
| Aboriginal Communities Act—Community By-laws—Upurl Upurlila Ngurratja Incorporated   | 4886-9  |
| Builders Registration Act—Builders' Registration Amendment Regulations (No. 2) 1990  | 4897-8<br>4895-6  |
| and Equipment of Bush Fire Brigades  Explosives and Dangerous Goods Act—Explosives and Dangerous Goods (Authorized Explosives)   | 4690-0  |
| A J O-do- (No. 7) 1000   | 4932  |
| The state of the s | 4889  |
| Discuss Act Plant Discusses Amendment Regulations (No. 5) 1990   | 4889  |
| Retail Trading Hours Act—Retail Trading Hours (City of Bunbury) Amendment Order (10. 2) 1000.  Road Traffic Act—Road Traffic (Licensing) Amendment Regulations (No. 2) 1990  | 4897<br>4940-1  |
| C. 1 - J I and Concernation Act  | 4890-1  |
| Soil and Land Conservation (Collie Land Conservation District) Order 1990  | 4891-4  |
| Water Authority Act— Country Areas Water Supply Amendment By-laws (No. 2) 1990   | 4952-3  |
| G I The Common Amondment By-laws 1991  | 4953-4<br>4951-2  |
| Metropolitan Water Supply, Sewerage and Drainage Amendment By-laws 1990  | 4901-2  |
| GENERAL CONTENTS   |   |
|  | Page  |
| Aboriginal Affairs   | 4886-9  |
| A main and because   | 4889-94   |
| D1 Fine Doord  | 4895-7<br>4897-8  |
| G A CF airs  |   |
| Crown Law  | 4900  |
| Electoral Commission Fisheries   | 4901-4  |
| Fisheries  | 4905  |
| Health   | 4905  |
| I and Administration—  |   |
| Concret Information  | 4908-17   |
| Onders In Council  | 4905-7  |
| I 1 Covernment   | 4917-29<br>4930-1   |
| Main Donda   | 4930-1  |
| Marine and Harbours  | 4932  |
|  | 4933-9  |
| X:   | 4940-8  |
| Mines  | 4949  |
| Mines  |   |
| Mines  |   |
| Mines  | 4883-6  |
| Mines  | 4883-6<br>4962  |
| Mines  | 4883-6<br>4962<br>4960-1  |
| Mines Planning and Urban Development Police Port Authorities Proclamations Public Notices— Companies Deceased Persons Estates Partnerships   | 4883-6<br>4962<br>4960-1<br>4961-2  |
| Mines Planning and Urban Development Police Port Authorities Proclamations Public Notices— Companies Deceased Persons Estates Partnerships Public Trustee  | 4883-6<br>4962<br>4960-1<br>4961-2<br>4961  |
| Mines Planning and Urban Development Police Port Authorities Proclamations Public Notices— Companies Deceased Persons Estates Partnerships Public Trustee Racing and Gaming  | 4883-6<br>4962<br>4960-1<br>4961-2<br>4961  |
| Mines Planning and Urban Development Police Port Authorities Proclamations Public Notices— Companies Deceased Persons Estates Partnerships Public Trustee Racing and Gaming  | 4883-6<br>4962<br>4960-1<br>4961-2<br>4961<br>4949-50                                       |
| Mines Planning and Urban Development Police Port Authorities Proclamations Public Notices— Companies Deceased Persons Estates Partnerships Public Trustee Racing and Gaming Tenders— Main Roads Department Thadas Board  | 4883-6<br>4962<br>4960-1<br>4961-2<br>4961<br>4949-50<br>4956<br>4957-9                     |
| Mines Planning and Urban Development Police Port Authorities Proclamations Public Notices— Companies Deceased Persons Estates Partnerships Public Trustee Racing and Gaming Tenders— Main Roads Department Tender Board Webon Authority  | 4883-6<br>4962<br>4960-1<br>4961-2<br>4961<br>4949-50<br>4956<br>4957-9<br>4959             |
| Mines Planning and Urban Development Police Port Authorities Proclamations Proclamations Public Notices— Companies Deceased Persons Estates Partnerships Public Trustee Racing and Gaming Tenders— Main Roads Department Tender Board Water Authority  | 4883-6<br>4962-1<br>4960-1<br>4961-2<br>4961-2<br>4961<br>4949-50<br>4957-9<br>4959<br>4951 |
| Mines Planning and Urban Development Police Port Authorities Proclamations Public Notices— Companies Deceased Persons Estates Partnerships Public Trustee Racing and Gaming Tenders— Main Roads Department Thades Board  | 4883-6<br>4962<br>4960-1<br>4961-2  |