

# WESTERN AUSTRALIAN GOVERNMENT ALICE



# PERTH, FRIDAY, 23 NOVEMBER 1990 No. 142

PUBLISHED BY AUTHORITY G. L. DUFFIELD, GOVERNMENT PRINTER AT 3.30 PM

#### Publishing Details

The Western Australian *Government Gazette* is published by the State Print for the State of Western Australia on Friday of each week unless disrupted by Public Holidays or unforeseen circumstances.

Special *Government Gazettes* and Extraordinary *Government Gazettes* are published periodically, only the special gazettes are included in the subscription price.

The following guidelines should be followed to ensure publication in the *Government Gazette*.

- Material submitted to the Executive Council for gazettal will require a copy of the signed Executive Council Minute Paper.
- Advertising should be received by the Manager, Publication Sales no later than 3.00 p.m. on Wednesday.
- Lengthy or complicated notices should be forwarded several days before advertised closing date for copy. This is to ensure inclusion in current edition. Failure to observe this request could result in the notice being held over until the following week.
- Proofs will be supplied only when requested.
- No additions or amendments to material for publication will be accepted by telephone.

#### Send copy to:

The Manager, Publication Sales State Print Station Street, Wembley, 6014 Telephone: 383 8851 Fax: 382 1079

#### Advertisers should note:

- All Notices should be written in 'plain English'.
- Signatures (in particular) and proper names must be legible.
- All copy should be typed and double spaced.
- If it is necessary through isolation or urgency to communicate by facsimile, any confirmation forwarded later must be endorsed to the effect that this copy is only confirmation of previously transmitted facsimile copy already received by the State Print. This is to alleviate the problem of copy appearing twice.
- Documents not clearly prepared and in the exact format for gazettal will be returned to the sender unpublished.
- Late copy received at Publication Sales after 3.00 p.m. Wednesday will be placed in the following issue irrespective of any date/s mentioned in the copy (unless otherwise advised).

#### IMPORTANT COPYRIGHT NOTICE

© State of Western Australia

This work is copyright. Apart from any use as permitted under the *Copyright Act 1968*, no part may be reproduced by any process without written permission from the Government Printer, State Print. Inquiries should be directed to the Manager, Publication Sales, P.O. Box 38, Wembley, W.A. 6014

#### Advertising Rates and Payments

RATE CHANGE

Changes are effective from 1 October 1990

Deceased Estate notices, (per estate)—\$13.00
Real Estate and Business Agents and Finance Brokers Licences, (per notice)—\$30.00
All other Notices
Per Column Centimetre—\$6.00

Bulk Notices—\$110 per page Clients will be invoiced for advertising charges

# IMPORTANT NOTICE GOVERNMENT DEPARTMENTS AND STATUTORY AUTHORITIES

As of 1 July 1990 all notices published in the *Government Gazette* will attract payment as indicated in the circular forwarded to all Chief Executive Officers in March 1990.

The Departmental Officer responsible for forwarding copy to State Print must ensure that it is accompanied by a completed "Authorization to Publish" form showing the authorizing officer and a telephone contact number to enable speedy resolution of any matters that may arise. These forms are available from State Print.

Copy not accompanied by an official order will not be published until the order is received.

Advertisers are asked to become aware of the requirements listed on the front page of all general *Government Gazettes* as failure to comply may result in copy being returned to the originating Department unpublished.

G. L. DUFFIELD, Director.

#### **PROCLAMATIONS**

#### **AA101**

# EXPLOSIVES AND DANGEROUS GOODS AMENDMENT ACT 1990 PROCLAMATION

WESTERN AUSTRALIA FRANCIS BURT, Governor. (L.S.) By His Excellency the Honourable Sir Francis Theodore Page Burt, Companion of the Order of Australia, Knight Commander of the Most Distinguished Order of Saint Michael and Saint George, Queen's Counsel, Governor of the State of Western Australia.

Under section 2 of the Explosives and Dangerous Goods Amendment Act 1990, I, the Governor, acting with the advice and consent of the Executive Council, do hereby fix 23 November 1990 as the day on which the Explosives and Dangerous Goods Amendment Act 1990 shall come into operation.

Given under my hand and the Seal of the State on 20 November 1990. By His Excellency's Command,

JEFF CARR, Minister for Mines.

GOD SAVE THE QUEEN!

**AA102** 

#### PETROLEUM ACT 1967 PROCLAMATION

WESTERN AUSTRALIA FRANCIS BURT, Governor. [L.S.] By His Excellency the Honourable Sir Francis
Theodore Page Burt, Companion of the Order of
Australia, Knight Commander of the Most Distinguished Order of Saint Michael and Saint
George, Queen's Counsel, Governor of the State
of Western Australia.

Whereas it is enacted by subsection (2) of section 15 and subsection (2) and (3) of section 152 of the Petroleum Act 1967 that notwithstanding the Land Act 1933 or any other Act the Governor, by proclamation, may declare that any land of the Crown or part thereof reserved for or dedicated to any public purpose under any Act and howsoever classified that—

- (a) is not Crown Land within the meaning of that expression in section 5 of the Act; and
- (b) is specified in the proclamation, is Crown Land for the purposes of the Petroleum Act 1967 and is land to which that Act applies, so long as the proclamation remains in force.

Now, therefore, I the Governor acting with the advice and consent of the Executive Council and in the exercise of the powers under subsection (2) of section 15 of the Petroleum Act 1967, do hereby declare that the land of the Crown comprising Reserve No. 2873 classified as Class "C" and set apart for the purpose of Travellers and Stock pursuant to the provisions of the Land Act 1933 is Crown Land for the purpose of the Petroleum Act 1967 and is land to which the Petroleum Act 1967 applies so long as this proclamation remains in force.

Given under my hand and the Seal of the State on 20 November 1990. By His Excellency's Command,

JEFF CARR, Minister for Mines.

#### RIGHTS IN WATER AND IRRIGATION ACT 1914

#### **PROCLAMATION**

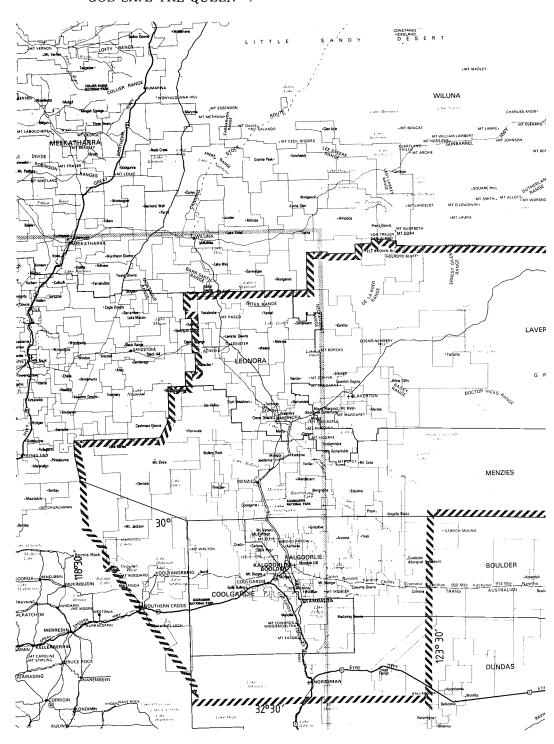
WESTERN AUSTRALIA FRANCIS BURT, Governor. [L.S.] By His Excellency the Honourable Sir Francis
Theodore Page Burt. Companion of the Order of
Australia, Knight Commander of the Most Distinguished Order of Saint Michael and Saint
George. Queen's Counsel. Governor of the State
of Western Australia.

Under section 26B (1) of the Rights in Water and Irrigation Act 1914, I, the Governor, acting with the advice and consent of the Executive Council, do hereby cancel the proclamation of the Eastern Goldfields Groundwater Area as published in the *Government Gazette* on 21 December 1979 as varied by the proclamation published in the *Government Gazette* on 17 October 1986.

Given under my hand and the Seal of the State on 20 November 1990.

By His Excellency's Command,

ERNIE BRIDGE, Minister for Water Resources. GOD SAVE THE QUEEN  $\ !$ 



#### RIGHTS IN WATER AND IRRIGATION ACT 1914

#### PROCLAMATION

WESTERN AUSTRALIA FRANCIS BURT, Governor [L.S.] By His Excellency the Honourable Sir Francis
Theodore Page Burt, Companion of the Order of
Australia, Knight Commander of the Most Distinguished Order of Saint Michael and Saint
George, Queen's Counsel, Governor of the State
of Western Australia.

Under section 26B (1) of the Rights in Water and Irrigation Act 1914, I, the Governor, acting with the advice and consent of the Executive Council, do hereby declare that part of the State defined in the Schedule to be a proclaimed area for the purposes of section 26B of the Act under the name Goldfields Groundwater Area.

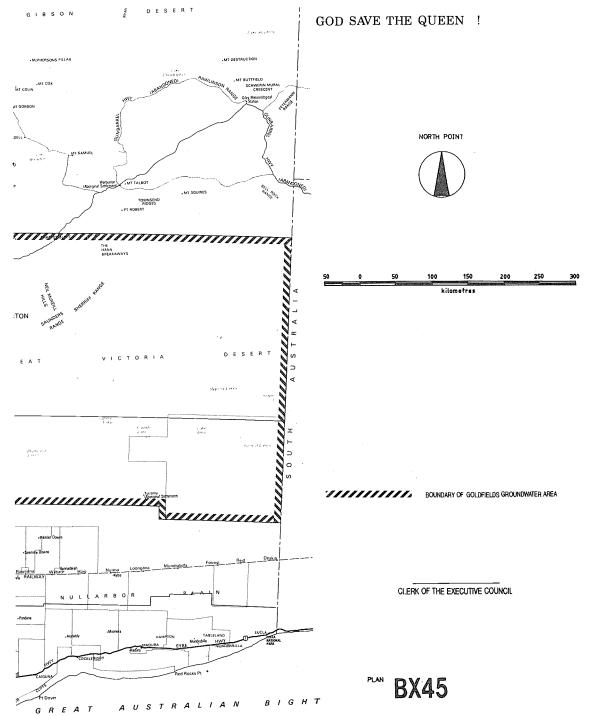
#### Schedule

All that area of land delineated and shown with symbolised boundary on Water Authority of Western Australia Plan BX45, the original of which is held by the Water Authority of Western Australia.

Given under my hand and the Seal of the State on 20 November 1990.

By His Excellency's Command,

ERNIE BRIDGE, Minister for Water Resources.

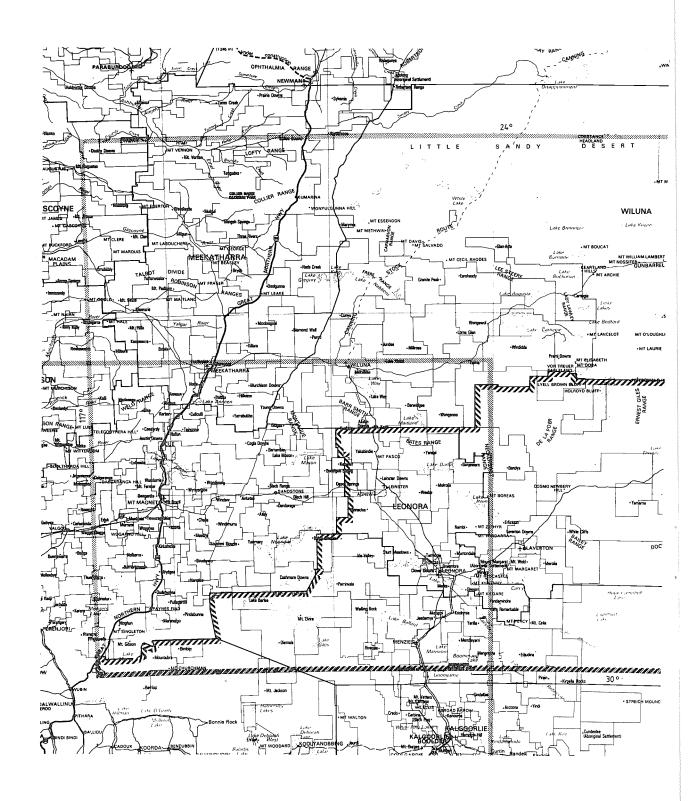


#### RIGHTS IN WATER AND IRRIGATION ACT 1914

#### PROCLAMATION

WESTERN AUSTRALIA FRANCIS BURT, Governor. [L.S.] By His Excellency the Honourable Sir Francis
Theodore Page Burt, Companion of the Order of
Australia, Knight Commander of the Most Distinguished Order of Saint Michael and Saint
George, Queen's Counsel, Governor of the State
of Western Australia.

Under section 26B (1) of the Rights in Water and Irrigation Act 1914, I, the Governor, acting with the advice and consent of the Executive Council, do hereby vary the proclamation of the East Murchison Groundwater Area as Published in the *Government Gazette* on 3 March 1972 as varied by proclamation published in the *Government Gazette* on 15 June 1973 by the excision of all that

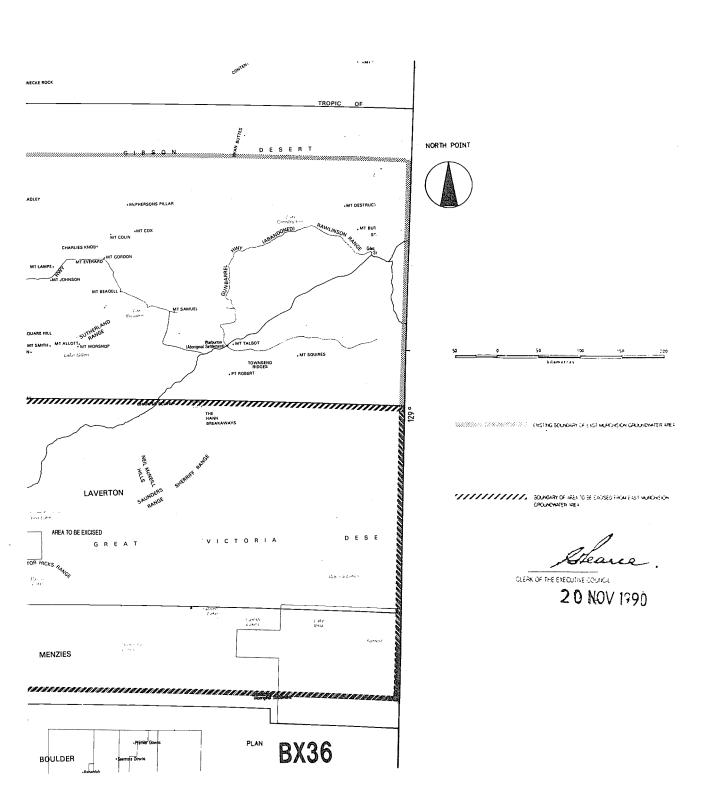


portion of land delineated and shown with symbolized boundary \_\_\_\_\_\_\_ on Water Authority of Western Australia Plan BX36, the original of which is held by the Water Authority of Western Australia.

Given under my hand and the Seal of the State on 20 November 1990.

By His Excellency's Command,

ERNIE BRIDGE, Minister for Water Resources. GOD SAVE THE QUEEN  $\ !$ 



#### TRANSFER OF LAND ACT 1893

#### TRANSFER OF LAND (REVESTMENT) PROCLAMATION

WESTERN AUSTRALIA FRANCIS BURT, Governor. [L.S.] By His Excellency the Honourable Sir Francis
Theodore Page Burt, Companion of the Order of
Australia, Knight Commander of the Most Distinguished Order of Saint Michael and Saint
George, Queen's Counsel, Governor of the State
of Western Australia

#### DOLA File 2616/990

Under section 243 of the Transfer of Land Act 1893, I, the Governor acting with the advice and consent of the Executive Council, do hereby revest in Her Majesty as of her former estate, the land described in the Schedules to this Proclamation.

#### Schedule 1

File No.	Description of Land	Certificate of Title	
2616/990	Portion of North Fremantle Lot P98 and being Lot 1 on Diagram 7355.	Volume Folio 1263 199	
	<del></del>		
	Schedule 2		
2616/990	Portion of North Fremantle Lot P98 and being Lot balance of the land held in Certificate of Title Volu		
2616/990	balance of the land held in Certificate of Title Volume 1171 Folio 923. Portion of North Fremantle Lot P98 and being the right of way and road truncation on Diagram 7355 being the balance of the land held in Certificate of Title Volume 959 Folio 191.		

Given under my hand and the Seal of the State on 20 November 1990. By His Excellency's Command,

 $$\rm K.~HALLAHAN,~Minister~for~Lands.~GOD~SAVE~THE~QUEEN~!~}$ 

**AA202** 

#### TRANSFER OF LAND ACT 1893

#### TRANSFER OF LAND (REVESTMENT) PROCLAMATION

WESTERN AUSTRALIA FRANCIS BURT, Governor, [L S.] By His Excellency the Honourable Sir Francis
Theodore Page Burt, Companion of the Order of
Australia, Knight Commander of the Most Distinguished Order of Saint Michael and Saint
George, Queen's Counsel, Governor of the State
of Western Australia.

#### DOLA File 5735/50 V8

Under Section 243 of the Transfer of Land Act 1893, I, the Governor acting with the advice and consent of the Executive Council, do hereby revest in Her Majesty as of her former estate, the land described in the Schedules to this Proclamation.

#### Schedule 1

File No.	Description of Land	Certificate Volume	e of Title Folio
3504/1980	Portion of East Location 21 and being Lot 620 on Diagram 60359.	1731	820
3535/988	Portion of Jandakot Agricultural Area Lot 157 and being Lot 332 on Diagram 77579.	1869	454
3109/989	Portion of Swan Location 1370 and being Lot 202 on Diagram 76481.	1864	768
2197/989	Portion of each of Swan Locations 1320 and 1475 and being Lot 117 on Plan 16894.	1847	443
841/989	Portion of Swan Location 1180 and being Lot 628 on Plan 16670.	1831	575
1338/973	Portion of Canning Location 31 and being Lot 212 on Plan 17409.	1870	902
3046/988	Portion of Swan Location 1370 and being Lot 372 on Plan 16532.	1816	300
914/73	Portion of Swan Location 1370 and being Lot 2 on Diagram 44912.	1706	676
1343/988	Portion of Swan Location 1621 and being Lot 1 on Diagram 73035.	1868	656
949/988	Portion of Canning Location 32 and being Lot 137 on Plan 17070.	1849	554
1913/990	Portion of Swan Location 1370 and being Lot 390 on Plan 16532.	1816	318
2732/990	Portion of Victoria Location 10105 and being part of the land on Diagram 47907.	1411	362

File No.	Description of Land	Certificate Volume	e of Title Folio
3628/989	Portion of Peel Estate Lot 102 and being Lot 318 on Diagram 76953.	1864	758
3892/989	Portion of Canning Location 9 and being Lot 137 on Plan 17137.	1856	220
1497/990	Portion of Canning Location 16 and being Lot 119 on Plan 17184.	1875	56
1496/990	Portion of Canning Location 13 and being Lot 341 on Plan 17040.	1851	353
2391/987	Portion of North Location 58 and being Lot 148 on Plan 15617.	1740	795
4031/989	Nanson Lot 18	1355	180
3527/988	Portion of Serpentine Agricultural Area Lot 8 and being Lot 45 on Diagram 75857.	1844	434
3527/988	Portion of Serpentine Agricultural Area Lot 8 and being Lot 41 on Plan 16674.	1823	179
3527/988	Portion of Serpentine Agricultural Area Lot 8 and being Lot 43 on Plan 16845.	1835	61
3527/988	Portion of Serpentine Agricultural Area Lot 8 and being Lot 42 on Plan 16845.	1835	60
3526/989	Portion of Cockburn Sound Location 16 and being Lot 229 on Diagram 76829.	1860	155
3857/30	Portion of Avon Location 4696.	1839	23
3857/30	Portion of Avon Location 10287.	1839	21
3857/30	Portion of Avon Location 8699.	1841	374
3857/30	Portion of Avon Location 8698.	1841	515

#### Schedule 2

File No.	Description of Land
4673/65	Portion of Cockburn Sound Location 16 being Lot 256 on Plan 13507 and being
	part of the land comprised in Certificate of Title Volume 1605 Folio 507.
4673/65	Portion of Cockburn Sound Location 16 and being Lot 165 on Plan 9705 and being
	part of the land comprised in Certificate of Title Volume 439 Folio 89A.

Given under my hand and the Seal of the State on 20 November 1990.

By His Excellency's Command

K. HALLAHAN, Minister for Lands.

GOD SAVE THE QUEEN!

#### AGRICULTURE

#### AG301

#### SOIL AND LAND CONSERVATION ACT 1945

SOIL AND LAND CONSERVATION (MT. MARSHALL SOIL CONSERVATION DISTRICT) AMENDMENT ORDER 1990

Made by His Excellency the Governor in Executive Council under section 23 (2d) of the *Soil and Land Conservation Act 1945* and on the recommendation of the Minister for Agriculture.

#### Citation

1. This order may be cited as the Soil and Land Conservation (Mt. Marshall Soil Conservation District) Amendment Order 1990.

#### Principal order

2. In this order the Soil and Land Conservation (Mt. Marshall Soil Conservation District) Order 1984\* is referred to as the principal Order.

[\*Published in the Gazette of 16 March 1984 at p. 720 and amended in the Gazette of 20 February 1987 at p. 477.]

#### Clause 1 amended

- 3. Clause 1 of the principal order is amended by deleting "Soil Conservation District" and substituting the following—
  - " Land Conservation District ".

#### Clause 3 amended

- 4. Clause 3 of the principal order is amended—
  - (a) in the definition of "committee"-
    - (i) by deleting "District Advisory" and substituting the following-
      - " Land Conservation District "; and
    - (ii) by deleting "Soil" and substituting the following-
      - " Land ";
  - (b) in the definition of "the district" by deleting "Soil" and substituting the following—
    - " Land ": and
  - (c) by inserting after the definition of "the district" the following definition-
    - "the producer organizations" means the bodies known respectively as the Western Australian Farmers Federation (Inc.) and the Pastoralists and Graziers Association of Western Australia.

#### Clause 4 amended

- 5. Clause 4 of the principal order is amended by deleting "Soil" and substituting the following—
  - " Land ".

#### Clause 5 repealed and a clause substituted

6. Clause 5 of the principal order is repealed and the following clause is substituted—

#### Establishment of the committee

5. Pursuant to section 23 (2) of the Soil and Land Conservation Act 1945 there is hereby established for the district a land conservation district committee to be known as the Land Conservation District Committee for the Mt. Marshall Land Conservation District. ".

#### Clause 6 amended

- 7. Clause 6 of the principal order is amended—
  - (a) in subclause (1)—
    - (i) by deleting "8" and substituting the following—
      - " 13 ";
    - (ii) in paragraph (b) by deleting "Governor" and substituting the following—
      - " Minister "; and
    - (iii) by deleting paragraphs (c) and (d) and substituting the following paragraphs—
      - (c) 3 shall be appointed in accordance with subclause (2);
        - (d) 8 shall be appointed by the Minister and shall be persons actively engaged in, or affected by or associated with, land use in the district. ";
  - (b) by repealing subclause (2) and substituting the following subclause—
    - " (2) The Western Australian Farmers Federation (Inc.) shall submit to the Minister a panel containing the names of persons willing to be appointed as members of the committee and, where such a panel is submitted in accordance with this order, 3 persons whose names appear on the panel shall be appointed by the Minister. ";
  - (c) in subclause (5) by deleting "Governor" and substituting the following—

    "Minister"; and
  - (d) in subclause 6 (b) by deleting "Governor" and substituting the following—
    - " Minister ".
    - By His Excellency's Command,

#### AG302

#### SOIL AND LAND CONSERVATION ACT 1945

SOIL AND LAND CONSERVATION (PORT KENNEDY LAND CONSERVATION DISTRICT) ORDER 1990

Made by the Governor in Executive Council under sections 22 and 23 of the Soil and Land Conservation Act 1945 and on the recommendation of the Minister for Agriculture.

#### Citation

1. This order may be cited as the Soil and Land Conservation (Port Kennedy Land Conservation District) Order 1990.

#### Interpretation

- 2. In this order-
  - "appointed member" means a person appointed under clause 5 (1) (b) or (c) to be a member of the committee;
  - "committee" means the Land Conservation District Committee for the Port Kennedy Land Conservation District;
  - "member" means a member of the committee;
  - "the district" means the Port Kennedy Land Conservation District constituted by clause 3;
  - "the producer organizations" means the bodies known respectively as the Western Australian Farmers Federation (Inc.) and the Pastoralists and Graziers Association of Western Australia.

#### Port Kennedy Land Conservation District

3. The land described in the Schedule to this order is hereby constituted the Port Kennedy Land Conservation District.

#### Establishment of the committee

4 Pursuant to section 23 (2) of the *Soil and Land Conservation Act 1945* there is hereby established for the district a land conservation district committee to be known as the Land Conservation District Committee for the Port Kennedy Land Conservation District.

#### Constitution of the committee

- 5. (1) It is hereby determined, on the recommendation of the Minister, after consultation with the City of Rockingham, that the committee shall comprise 11 members of whom—
  - (a) one shall be the Commissioner of Soil Conservation or his nominee;
  - (b) one shall be appointed by the Minister on the nomination of the City of Rockingham; and
  - (c) 9 shall be appointed by the Minister of whom-
    - (i) (7) shall be persons actively engaged in, or affected by or associated with, land use in the district;
    - (ii) one shall be a representative of the Department of Conservation and Land Management; and
    - (iii) one shall be a representative of the Department of Land Administration.
- (2) Subject to this clause, each appointed member shall hold office for such period not exceeding 3 years as is specified in the instrument of his appointment and is eligible for reappointment.
- (3) The Minister may grant leave of absence to an appointed member on such terms and conditions as the Minister determines.
- (4) The Minister may terminate the appointment of an appointed member for inability, inefficiency or misbehaviour.
  - (5) If an appointed member-
    - (a) is or becomes an undischarged bankrupt or person whose property is subject to an order or arrangement under the laws relating to bankruptcy;
    - (b) has his appointment terminated by the Minister, pursuant to subclause (4);
    - (c) is absent, except on leave duly granted by the Minister, from 3 consecutive meetings of the committee of which he has had notice; or
    - (d) resigns his office by written notice addressed to the Minister, the office of that appointed member becomes vacant.

#### Proceedings of the committee

- 6. (1) The committee shall hold its meetings at such place on such days and at such intervals as the committee shall from time to time determine.
  - (2) At any meeting of the committee-
    - (a) a majority of the members constitute a quorum;
    - (b) the Chairman shall preside and where he is absent from the meeting the members may appoint one of their number to preside at that meeting:
    - (c) each member present is entitled to a deliberative vote; and
    - (d) where the votes cast on any question are equally divided the Chairman, or the presiding member in terms of paragraph (b), shall have a casting vote.
- (3) The committee shall cause accurate minutes to be kept of the proceedings at its meetings.
- (4) To the extent that it is not prescribed, the committee may determine its own procedure.

#### Schedule

(Clause 3)

#### PORT KENNEDY LAND CONSERVATION DISTRICT

All that portion of land bounded by lines starting from the intersection of the Low Water Mark of the Indian Ocean with the northern boundary of Lot 803 as surveyed and shown on Office of Titles Plan 3892 (Sheet 1) and extending easterly along that boundary and onwards to the centreline of Warnbro Sound Avenue; then southeasterly along that centreline to the prolongation westerly of the northern boundary of the western severance of Peel Estate Lot 661; then easterly to and along that boundary and onwards to the centreline of Road Number 17864; thence generally southeasterly along that centreline and the centreline of Road Number 16373 and onwards to the centreline of Mandurah Road; thence generally southwesterly and generally southeasterly along that centreline to the prolongation easterly of the southern side of Anstey Road; thence westerly to and along that side and onwards to the Low Water Mark of the Indian Ocean and thence generally northwesterly and generally northeasterly along that Low Water Mark to the starting point.

By His Excellency's Command,

G. PEARCE, Clerk of the Council.

#### AG303

#### HORTICULTURAL PRODUCE COMMISSION ACT 1988 GROWERS COMMITTEES (POLLING) REGULATIONS 1990

Made by His Excellency the Governor in Executive Council.

#### Citation

1. These regulations may be cited as the Growers Committees (Polling) Regulations 1990.

#### Commencement

2. These regulations shall come into operation on the day on which they are published in the Government Gazette.

#### Interpretation

- 3. In these regulations, unless the context otherwise requires—
  - "eligible grower" means a grower whose name is listed on the list of growers compiled by the Commission in relation to the relevant growers committee;
  - "list of growers" means the list of eligible growers compiled by the Commission under section 16 of the Act in relation to the relevant growers committee;
  - "meeting" means a meeting held pursuant to a direction given by the Commission under regulation 6 (1) (a);
  - "relevant area" means the area in relation to which the relevant growers committee is established or is proposed to be established;
  - "returning officer" means the person holding or acting in the office of returning officer under regulation 7.

#### Determination of grower

- 4. Subject to these regulations the Commission may determine that a person is a grower in relation to a relevant growers committee—
  - (a) on the basis of information supplied by the grower to the Commission under section 13 of the Act; or
  - (b) on the basis of such other information as the Commission considers is relevant.

#### Prescribed statistical information

- 5. (1) The following information is prescribed statistical information for the purposes of section 13 of the Act in relation to the relevant growers committee or the relevant growers committee that is proposed to be established—
  - (a) the quantity of specified horticultural produce produced for sale by a person;
  - (b) the area of land cultivated by a person for the purposes of the cultivation of the specified horticultural produce.
- (2) In subregulation (1) "specified" means specified by the Commission by notice in writing addressed to the person who grows the kind of horticultural produce in question.

#### Commission may direct method of taking a poll

- 6. (1) Subject to these regulations the Commission may direct that any poll taken in relation to a relevant growers committee or a relevant growers committee that is proposed to be established for the purposes of the Act shall be taken—
  - (a) at a meeting or meetings convened for that purpose;

or

- (b) by a postal ballot held for that purpose.
- (2) Notwithstanding that a poll has been conducted under subregulation (1) (a) if it considers that the meeting held under that provision is not representative of the views of eligible growers, the Commission may direct that a poll be taken by postal ballot and the direction shall have effect accordingly.
- (3) Where under subregulation (1) (a) the Commission directs that a poll be taken at a meeting the Commission shall provide postal ballot facilities for the purposes of regulation 12.

#### Appointment of returning officer

7. The Commission shall appoint a person to be returning officer for the purposes of conducting a poll.

#### Notice of conduct of poll

- 8. (1) The commission shall give notice of the conduct of a poll in the relevant area.
  - (2) A notice under subregulation (1)-
    - (a) shall be published in the manner approved by the Commission;
    - (b) shall be published not less than 21 days or such period of not less than 21 days as the commission approves in the particular case before the conduct of the poll;
    - (c) shall specify in simple terms the objects sought to be attained by the proposal;
    - (d) shall specify the kind of horticultural produce the subject of the proposal and the relevant area;
    - (e) shall specify the date or dates on which the poll is to be conducted;
    - (f) shall specify whether the poll is to be conducted by convening a meeting or meetings for the purpose or by holding a postal ballot for that purpose; and
    - (g) shall specify the name and address of the returning officer, and, if the poll is to be conducted at a meeting or meetings called for that purpose, the time and place or places at which the meeting or meetings will be held.

#### Commission to furnish list of growers

9. The Commission shall furnish to the returning officer a list of growers who are eligible to vote at a poll in relation to a relevant growers committee.

#### List of growers

10. (1) Where 2 or more persons carry on business as growers together in a single enterprise they shall by notice in writing addressed to the Commission nominate one of their number to be the person whose name is to be listed as the eligible grower on the list of growers in relation to that enterprise.

- (2) Where a grower is a body corporate the body corporate shall by notice in writing addressed to the Commission nominate a person whose name shall be listed as the eligible grower on the list of growers in relation to that body corporate.
- (3) A person is not eligible to be listed as an eligible grower on a list in relation to more than one enterprise or body corporate.
- (4) A person is not eligible to have his or her name listed more than once on the same list of growers.

#### List of eligible growers

- 11. A list of growers provided by the Commission to the returning officer-
  - (a) shall specify the relevant growers committee in relation to which the list applies;
  - (b) shall contain the full names and addresses of eligible growers who on the day 14 days before the date fixed for the poll were determined by the Commission to be eligible growers for the purposes of the poll;
  - (c) shall be listed in alphabetical order of the names under which business is carried on by the eligible growers; and
  - (d) shall have the names on the list numbered consecutively.

#### Absent voting

- 12. (1) Where pursuant to a direction of the Commission a poll is to be conducted at a meeting the returning officer shall allow an eligible grower who is entitled to do so under subregulation (2) to lodge an absent vote by post.
- (2) An eligible grower who applies to the returning officer not less than 7 days before the date fixed for the meeting at which a poll is to be taken and satisfies the returning officer—
  - (a) that he or she resides more than 30 km from the place at which the meeting is to be convened; or
  - (b) that because-
    - (i) of his or her ill health;
    - (ii) of his or her absence from the State on the day of the meeting; or
    - (iii) he or she will be travelling at the time of the meeting,

he or she will not be able to attend the meeting,

is entitled to lodge an absent vote by post.

(3) Regulations 17 to 23 with such modifications as are necessary for that purpose apply to and in relation to absent voting by post as though the votes were taken by postal ballot.

#### Returning officer to provide facilities for receipt of absent votes and postal votes

13. For the purposes of any poll conducted under these regulations the returning officer shall use a private box at a post office or such other address as he or she thinks fit for the purposes of the receipt of absent votes or postal ballot papers.

#### Meeting of eligible persons

- 14. (1) Subject to these regulations, where a poll is to be conducted at a meeting only eligible growers, members of the Commission and persons permitted to do so by the returning officer are entitled to be present at the meeting.
  - (2) The returning officer shall be present at a meeting.

#### Chairman to be appointed by Commission

- 15. (1) A meeting shall be presided over by a chairperson appointed by the Commission.
- (2) The Commission shall not appoint a person who is entitled to vote at a meeting to be chairperson of the meeting.
  - (3) The chairperson at a meeting shall appoint 2 persons to be tellers.

#### Proceedings of the meeting

- 16. (1) The chairperson shall open the meeting and explain in simple terms the purposes of the meeting.
- (2) The chairperson or a person appointed by the chairperson shall read to the meeting the notice calling the meeting.
- (3) The establishment of a growers committee or the extension of the functions of a growers committee as the case requires shall be moved by motion of an eligible grower at the meeting.

- (4) A motion under subregulation (3) shall include in its terms the purposes for which the growers committee is established or the additional functions to be conferred on a growers committee, as the case requires.
- (5) Subject to these regulations the debate on a motion moved under subregulation (3) shall be in accordance with the usual rules of debate and where there is any doubt as to a particular matter the rules of debate in the Standing Orders of the Legislative Assembly apply.
- (6) The count on a vote on a motion referred to in subregulation (4) shall be taken in the manner directed by the Commission.
  - (7) The chairperson shall declare the meeting closed—
    - (a) when the vote on the motion the subject of the proposal has been taken;
    - (b) if after 30 minutes of the time fixed for the meeting to commence the chairman is satisfied that the requirements of section 10 (8) of the Act will not be complied with, before the vote is taken.

#### Procedure where a postal ballot is held

- 17. (1) Where the Commission does not convene a meeting for the purposes of conducting a poll the Commission shall conduct a postal ballot.
- (2) The question or questions to be submitted to the persons voting in the ballot shall be approved by the Commission.
- (3) The Commission shall give not less than 21 days' notice or notice of such period of not less than 21 days as the Commission approves in the particular case of the postal ballot by notice published in a newspaper circulating in the area in which the growers committee is to be established or in which the growers committee is operating at the date of the poll.
  - (4) If not later than 18 days before the day that a postal ballot is to be held—
    - (a) an argument in favour of the question to be submitted to the growers is submitted to the Commission; or
    - (b) an argument against the question to be submitted to the growers is submitted to the Commission,

the Commission shall cause the argument to be printed for circulation under regulation 18 but only one such argument for and one such argument against the question shall be printed by the Commission.

#### Postal ballot papers

- 18. (1) The returning officer shall by prepaid post forward to an eligible grower whose name is listed on the list of growers not less than 14 days before the day fixed for the holding of a ballot the following items—
  - (a) a copy of the arguments printed under regulation 17 (4);
  - (b) a ballot paper bearing the initials of the returning officer or a facsimile of that signature;
  - (c) an envelope marked "Ballot Paper" and a counterfoil envelope-
    - (i) on which is printed the name of the growers committee or proposed growers committee and the number printed in the list of eligible growers against the name of the grower or the nominated person to whom the ballot paper is posted; and
    - (ii) which makes provision on the reverse thereof for the full name of the grower and signature, as the case requires;

and

- (d) an envelope addressed to the returning officer.
- (2) Every ballot paper issued for the purpose of a postal vote shall be of the same colour and size.

#### Spoilt ballot papers

- 19. If on written application made before the day of the poll the returning officer is satisfied by a person entitled to a postal ballot paper that—
  - (a) a ballot paper has not been received by that person; or
  - (b) a ballot paper has been received by that person but the ballot paper has been spoilt, lost, damaged or destroyed, the returning officer shall forward to the applicant a fresh ballot paper together with the items referred to in regulation 18.

#### Voting by postal ballot

20. Where voting in a poll under these regulations is by postal ballot each eligible grower shall mark his or her vote on the ballot paper in the manner directed on the ballot paper that gives effect to his or her intention.

#### Appointment of scrutineers

- 21. (1) The returning officer shall appoint a scrutineer to represent the persons who have submitted the arguments in a postal ballot poll.
- (2) The returning officer shall give to every person appointed scrutineer reasonable notice of the place and time at which the count of votes shall be undertaken.

#### Scrutiny and count of votes

- 22. (1) The result of a poll by postal ballot shall be ascertained by scrutiny and count of the votes cast.
- (2) As soon as possible after the poll has closed and not before, in the presence of such scrutineers as may attend-
  - (a) each outside envelope addressed to the returning officer shall be opened:
  - (b) each counterfoil envelope shall be checked against the list of eligible growers:
  - (c) each counterfoil envelope shall be checked to ensure it contains the full name and signature of the eligible grower;
  - (d) the name of each eligible grower who has forwarded an envelope addressed to the returning officer as indicated by the counterfoil envelope shall be marked on the list of eligible growers;
  - (e) if the counterfoil envelope addressed to the returning officer is in order, the ballot paper envelope enclosed therein shall be placed unopened into a sealed ballot box;
  - (f) if the counterfoil envelope addressed to the returning officer has been found not to be in order the envelope still containing the ballot paper envelope and ballot paper shall remain unopened and be marked "Not in Order"; and
  - (g) the ballot box containing the unopened ballot paper envelopes shall be opened and the ballot papers removed from the envelopes.
- (3) For the purposes of the count each ballot paper shall be sorted according to the answer given on the ballot paper but where a ballot paper-
  - (a) does not bear the initials of the returning officer or a facsimile thereof;
  - (b) has a mark or anything else by means of which the voter can be identified; or
  - (c) is not marked in accordance with the directions given on the ballot

the ballot paper shall be rejected.

#### Recount

23. The returning officer may, at any time before the declaration of the poll, if he or she thinks fit, on his or her own motion, or, on the written request of any eligible grower or a scrutineer, order a recount of the votes cast in any poll conducted under these regulations.

#### Declaration of poll

24. The returning officer shall declare the result of a poll as soon as is practicable and publish the result in a newspaper circulating in the relevant

Approved by His Excellency the Governor in Executive Council.

G. PEARCE, Clerk of the Council.

#### AG401

#### **ERRATUM**

#### SOIL AND LAND CONSERVATION ACT 1945

SOIL AND LAND CONSERVATION (BEVERLEY LAND CONSERVATION DISTRICT) **ORDER 1990** 

Whereas errors occurred in the notice published under the above heading on page 1696 of Government Gazette No. 30 dated 6 April 1990 they are corrected as follows.

Page 1696: In section 5 (1) (c) delete "two" and insert "2".

#### Page 1697:

In section 5 (1) (e) delete "six" and insert "6".

In section 5 (2) delete "two persons" and insert "2 persons". In section 5 (4) delete "three years" and insert "3 years".

In section 5 (7) (c) delete "three consecutive" and insert "3 consecutive".

AG402

#### SOIL AND LAND CONSERVATION ACT 1945

NOTICE OF APPOINTMENT

Under section 23 (2b) (d) of the Soil and Land Conservation Act 1945, Graeme John O'Grady of Eneabba is appointed a member of the District Committee for the Carnamah Land Conservation District, being a person "actively engaged in, or affected by, or associated with land use in the District", which Committee was established by an Order in Council, published in the Government Gazette of February 1, 1985 and amended in the Gazettes of November 15, 1985, October 28, 1988, May 18, 1990 and November 9, 1990, the appointment being for a term ceasing on December 1, 1991.

ERNIE BRIDGE, Minister for Agriculture.

AG403

#### CORRIGENDUM

#### SOIL AND LAND CONSERVATION ACT 1945

MULLEWA LAND CONSERVATION DISTRICT

(APPOINTMENT OF MEMBERS OF DISTRICT COMMITTEE) INSTRUMENT 1990

Department of Agriculture, South Perth W.A. 6151, November 21, 1990.

Agric. 1756/88.

An error has been noted in the notice published in the Government Gazette of November 9, 1990 page 5523 and is corrected as follows:

Paragraph 3 (1) "Antonio John Messina of Mullewa and Hugh Rowe of Mullewa" should read "Antonino John Messina of Mullewa and John Hugh Rowe of Mullewa".

M. D. CARROLL, Director General of Agriculture.

AG404

#### AGRICULTURE AND RELATED RESOURCES PROTECTION ACT 1976

Agriculture Protection Board, South Perth W.A. 6151. November 21, 1990.

APB 98/76.

His Excellency the Governor in Executive Council has been pleased to cancel the appointment of John Alfred Ritchie and appoint Roger Lawrence O'Dwyer Deputy Chief Agriculture Protection Officer, under the provisions of section 9 (1) of the Agriculture and Related Resources Protection Act 1976.

M. D. CARROLL, Chairman, Agriculture Protection Board.

#### BUSH FIRES BOARD

BU301

#### **BUSH FIRES ACT 1954**

BUSH FIRES (INFRINGEMENTS) AMENDMENT REGULATIONS 1990 Made by His Excellency the Governor in Executive Council.

#### Citation

1. These regulations may be cited as the  $Bush\ Fires\ (Infringements)\ Amendment\ Regulations\ 1990.$ 

#### Commencement

2. These regulations shall come into operation on the twenty-eighth day after the day on which they are published in the Government Gazette.

#### First Schedule repealed and a schedule substituted

3. The First Schedule to the  $Bush\ Fires\ (Infringements)\ Regulations*$  is repealed and the following schedule is substituted—

#### First Schedule

Item	Regulation or Section		Nature of offence	Penalty
		Bu	sh Fires Act 1954	\$
1	Section 17 (12)		Setting fire to bush during prohibited burning times	100
2 3	Section 18 Section 22 (3) (a)	( I	Offences relating to burning of bush Failure to notify and obtain approval of ocal authority before setting fire to oush on land adjoining exempt land	100 100
4	Section 22 (3) (b)	I	Failure to prepare a fire break in accor- lance with section 22 (3) (b) before set- ing fire to bush on land adjoining	100
5	S e c t i o n 24B (3) (a)		exempt land Failure to produce permit to burn	40
6	S e c t i o n 24B (3) (b)		Failure or refusal to identify person who issued permit to burn	40
7	Section 25	(	Offences relating to lighting of fires in the open air	100
8	Section 25A (4)	]	Failure to observe and carry out the conditions of an exemption from section 25	
9	Section 25A (7)	i	Lighting a fire contrary to a notice ssued under section 25A (5) by a local authority	100
10	Section 25B (2)	(	Lighting a fire to destroy garden refuse or the like contrary to the specified conditions	
11	Section 26	(	Failure to carry out burning of pro- claimed plants or refuse thereof in ac- cordance with the regulations	
12	Section 26A	]	Failure to carry out burning of declared plants or refuse thereof in accordance with the regulations	
13	Section 27 (1)	(	Offences relating to the operation of ractors, or self-propelled harvesters, engines, machinery and vehicles during the prohibited and restricted burning times	
14	Section 27 (5)	]	Operation of a tractor or self-propelled narvester without a fire extinguisher contrary to a notice issued by a local authority	
15	Section 27B (1)		Giving a false alarm of fire	100
16 17	Section 27C (1)		Vandalism Offense related to the carriage of incor-	100
17	Section 27D (2)		Offence related to the carriage of incendiary material in a motor vehicle	
18	Section 27D (3)	j	Offence relating to the depositing of neendiary material	
19 20	Section 28 (1) Section 30	;	Failure of occupier of land to extinguish a bush fire burning on that land	
21	Section 33 (3)	1	Offences relating to the disposal of ciga- rettes, cigars and matches Failure of owner or occupier of land to	
<u></u>	Section 55 (6)	1	comply with a notice requiring him to cake action to plough or clear firebreaks or take other action to prevent the butbreak or spread of bush fires	
22	Section 46 (2)	:	Lighting fire contrary to section 46 or failing to carry out directions of bush fire control officer, local authority or forrest officer	
23	Section 47		Lighting a firebreak without direction while bush fire burning	100

Item	Regulation or Section	Nature of offence	Penalty
		Bush Fires Act 1954	\$
24	Section 56 (3)		φ 4
25	Section 57	stating false name and abode Obstruction	10
	Bu	sh Fires Regulations 1954	
26	Regulation 15 (2)	Applying to another bush fire control officer for permit where permit already refused or granted subject to special	10
27	Regulation 15B (1)	conditions Failure to comply with conditions in regulation 15B in relation to the burn-	10
28	Regulation 19A(1)	ing of the bush Failure to deliver prescribed notice of intention to burn clover	10
29	Regulation 19A(2)	Burning clover in an area or at a time other than that specified in a permit	10
30	Regulation 19A(3)	Failure to have three men in attendance during the burning of clover	10
31	Regulation 21	Th	10
32	Regulation 21B (2)	Burning clover contrary to a direction given by a bush fire control officer	10
33	Regulation 22	Failure to notify or report the escape of a fire lit under permit	6
34	Regulation 22B (1)	Offence relating to burning under section 24A of the Act in certain parts of the State	10
35	Regulation 22B (2)	Failure to comply with a requisition of a bush fire control officer relating to	10
36	Regulation 23 (1) and (3)	burning under section 24A of the Act Offences relating to charcoal burning	10
37	Regulation 37A	Offences relating to operation of bull-dozer or road-grader	6
38	Regulation 38	Operating harvesting machine or header during prohibited burning times or restricted burning times without fire extinguisher	6
39	Regulation 38A (3)	Operating or using engines, vehicles, plant or machinery contrary to notice or direction	6
40	Regulation 38A (4)	Failure to provide plough or other ma- chine or equipment when required by	6
41	Regulation 38B (2)	local authority Failure to fit spark arrester to power saw, bag loader or other plant or equip-	6
42	Regulation 38B(3)	ment Operating power saw, bag loader or other plant or equipment contrary to provisions of, or contrary to any pro- hibition or direction given under, regu- lation 38B	6
43	Regulation 38C(1)	Operating harvesting machine or header when prohibited	6
44	Regulation 39	Offences relating to operation of chaff cutting plants	6
45	Regulation 39A	Offences relating to operation of motor vehicles	6
46	Regulation 39B	Offences relating to operation of aeroplanes	6
47	Regulation 39C	Offences relating to operation of welding and cutting apparatus	6
48	Regulation 39D (1)	Offences relating to use of explosives	6
49	Regulation 39D (2)	Failure to comply with directions of bush fire control officers as to use of explosives	

Item	Regulation or Section	Nature of offence	Penalty
	Bu	sh Fires Regulations 1954	\$
50	Regulation 43 (1)	Failure to give prescribed notification to local authority regarding the occurrence of a bush fire	40
51	Regulation 44 (a)	Failure by owner or occupier of land to give prescribed notice of intention to exercise powers conferred by section 34 of the Act	
			22

[\*Published in the Gazette of 10 March, 1978 at pp. 702-4. For amendments to 2 November, 1990 see p. 194 of 1989 Index to Legislation of Western Australia.] By His Excellency's Command,

G. PEARCE, Clerk of the Council.

#### CONSUMER AFFAIRS

#### CN301

#### RETAIL TRADING HOURS ACT 1987

#### RETAIL TRADING HOURS (TOWN OF ALBANY)

Amendment Order (No. 3) 1990

Made by the Minister for Consumer Affairs under section 13.

#### Citation

1. This Order may be cited as the Retail Trading Hours (Town of Albany) Amendment Order No. 3 1990.

#### Amendment

2. The Retail Trading Hours (Town of Albany) Order 1988 (published in the Gazette of 2 September 1988 at pp. 3461 is amended by deleting—

"other than Saturday 14 April"

and inserting in its place the following-

"other than Saturdays 8, 15, 22, 29 December 1990, and 5, 12, 19, 26 January 1991".

YVONNE HENDERSON, Minister for Consumer Affairs.

#### CN302

#### RETAIL TRADING HOURS ACT 1987

RETAIL TRADING HOURS EXEMPTION ORDER (No. 10) 1990

Made by the Minister for Consumer Affairs under section 5.

#### Citation

1. This Order may be cited as the Retail Trading Hours Exemption Order (No. 10) 1990.

**Extended Trading Hours for Staff Shopping** 

2. Section 12 of the Retail Trading Hours Act 1987 does not apply to the general retail shops specified in column 1 of the schedule on the day and during the hours specified opposite and corresponding to those general retail shops in column 2 of the schedule subject to only the staff of Target Stores and their immediate families being admitted to the general retail shops in column 1 on the day and during the hours specified in column 2.

#### Schedule

COLUMN 1	COLUMN 2		
General Retail Shops	Days and Hours of Exemption		
Target Morley Target Carousel	Wednesday 28 November 1990 between the hours of 6.00 p.m. and 9.00 p.m.		

#### CN303

#### RETAIL TRADING HOURS ACT 1987

RETAIL TRADING HOURS EXEMPTION ORDER (No. 11) 1990

Made by the Minister for Consumer Affairs under section 5.

#### Citation

 This Order may be cited as the Retail Trading Hours Exemption Order (No. 11) 1990.

**Extended Trading Hours for Staff Shopping** 

2. Section 12 of the Retail Trading Hours Act 1987 does not apply to the general retail shops specified in column 1 of the schedule on the day and during the hours specified opposite and corresponding to those general retail shops in column 2 of the schedule subject to only the staff and families of Coles New World and K-Mart Stores being admitted to the general retail shops in column 1 on the day and during the hours specified in column 2.

#### Schedule

#### COLUMN 1 General Retail Shops

#### COLUMN 2 Days and Hours of Exemption

Coles New World and K-Mart Stores in: Mandurah, Kalgoorlie, Maddington, Warwick, Armadale, Midland, Morley, Belmont, Rockingham, Booragoon, Kwinana, Mirrabooka, Kar-

n, ora-

tween the hours of 6.15 p.m. and 9.00 p.m.

Wednesday 19 December 1990 be-

YVONNE HENDERSON, Minister for Consumer Affairs.

#### CN304

ratha.

#### RETAIL TRADING HOURS ACT 1987

RETAIL TRADING HOURS (TOWN OF ALBANY) AMENDMENT ORDER (No. 3) 1990

Made by the Minister for Consumer Affairs under section 13.

#### Citation

1. This Order may be cited as the Retail Trading Hours (Town of Albany) Amendment Order No. 3 1990.

#### Amendment

2. The Retail Trading Hours (Town of Albany) Order 1988 (published in the Gazette of 2 September 1988 at pp. 3461 is amendment by deleting—

"other than Saturday 14 April"

and inserting in its place the following-

" other than Saturdays 8, 15, 22, 29 December 1990, and 5, 12, 19, 26 January 1991 ".

YVONNE HENDERSON, Minister for Consumer Affairs.

#### CN305

#### RETAIL TRADING HOURS ACT 1987

RETAIL TRADING HOURS EXEMPTION ORDER (No. 11) 1990

Made by the Minister for Consumer Affairs under section 5.

#### Citation

1. This Order may be cited as the Retail Trading Hours Exemption Order (No. 11) 1990.

**Extend Trading Hours for Staff Shopping** 

2. Section 12 of the Retail Trading Hours Act 1987 does not apply to the general retail shops specified in column 1 of the schedule on the day and during the hours specified opposite and corresponding to those general retail shops in column 2 of the schedule subject to only the staff and families of Coles New World and K-Mart Stores being admitted to the general retail shops in column 1 on the day and during the hours specified in column 2.

#### Schedule

# Column 1 General Retail Shops Coles New World and K-Mart Stores in: Mandurah, Kalgoorlie, Maddington, Warwick, Armadale, Midland, Morley, Belmont, Rockingham, Booragoon, Kwinana, Mirrabooka, Karratha. Column 2 Days and Hours of Exemption Wednesday 19 December 1990 between the hours of 6.15 pm and 9.00 pm.

YVONNE HENDERSON, Minister for Consumer Affairs.

CN306

#### RETAIL TRADING HOURS ACT 1987

RETAIL TRADING HOURS EXEMPTION ORDER (No. 10) 1990

Made by the Minister for Consumer Affairs under section 5.

#### Citation

1. This Order may be cited as the Retail Trading Hours Exemption Order (No. 10) 1990.

**Extend Trading Hours for Staff Shopping** 

2. Section 12 of the Retail Trading Hours Act 1987 does not apply to the general retail shops specified in column 1 of the schedule on the day and during the hours specified opposite and corresponding to those general retail shops in column 2 of the schedule subject to only the staff of Target Stores and their immediate families being admitted to the general retail shops in column 1 on the day and during the hours specified in column 2.

#### Schedule

Column 1 General Retail Shops	Column 2 Days and Hours of Exemption		
Target Morley Target Carousel	Wednesday 28 December 1990 between the hours of 6.00 pm and 9.00 pm.		

YVONNE HENDERSON, Minister for Consumer Affairs.

CN401

#### SETTLEMENT AGENTS ACT 1981

#### Notice

Given by the Settlement Agents Supervisory Board with the approval of the Minister for Consumer Affairs under section 44.

#### Citation

1. This notice may be cited as the Settlement Agents (Remuneration) Notice 1990.

#### Remuneration of real estate settlement agents

2. The fees prescribed in Schedule 1 are the maximum amounts of remuneration which may be received by a real estate settlement agent for rendering the services specified in that Schedule.

#### Remuneration of business settlement agents

3. The fees prescribed in Schedule 2 are the maximum amounts of remuneration which may be received by a business settlement agent for rendering the services specified in that schedule.

#### Repeal

4. The Settlement Agents (Remuneration) Notice 1988 published in the Government Gazette on 28 October 1988 is repealed.

#### Schedule 1—Real Estate Settlement Agent

Scale of Fees for a Full Real Estate Settlement

1.	Maximum	amount o	of remuneration	n for o	conduct of a	settlement of	n behalf of

Value of Settlement	(a) Vendor	(b) Purchaser
Not exceeding \$25 000	t exceeding \$25 000 \$140	
\$25 001—\$150 000	\$140 and in addition 0.16% of any amount in excess of \$25 000	\$210 and in addition 0.24% of any amount in excess of \$25 000
\$150 001—\$500 000	\$340 and in addition 0.13% of any amount in excess of \$150 000	\$510 and in addition 0.2% of any amount in excess of \$150 000
\$500 001—\$1 000 000	\$795 and in addition 0.1% of any amount in excess of \$500 000	\$1 210 and in addition 0.15% of any amount in excess of \$500 000
Over \$1m	\$1 295 and in addition 0.07% of any amount in excess of \$1m	\$1 960 and in addition 0.1% of any amount in excess of \$1m
taxes, including If change of or (b) Attending settle searching and (c) Office of Title searches only (d) Check searche (e) Stamping of D (f) Registration of (g) (a) Application copies of arranging Titles only	statements showing adjusting advice of change of owner wnership is not requiredtlement including stamping arranging settlement onlys at Office of Titles only	### ship only
Office of T	itles only	88.00
Deed only  (i) Application for (j) Preparation of Title including (k) Preparation of declaration on		43.00 of Title
(I) Preparation of	Transfer of Land only	

together with such statutory or other charges incurred by the settlement agent.

Schedule 2—Business Settlement Agent

Maximum amount of remuneration for conduct of a settlement on behalf of

Value of Settlement	(a) Vendor	(b) Purchaser
Not exceeding \$25 000	\$112	\$168
\$25 001—\$150 000	\$112 and in addition 0.13% of any amount in excess of \$25 000	\$168 and in addition 0.19% of any amount in excess of \$25 000
\$150 001—\$500 000	\$274 and in addition 0.10% of any amount in excess of \$150 000	\$405 and in addition 0.16% of any amount in excess of \$150 000

Value of Settlement	(a) Ven <b>d</b> or	(b) Purchaser
Exceeding \$500 000	\$624 and in addition 0.08% of any amount in excess of \$500 000 but the total amount shall not exceed \$1 000	\$965 and in addition 0.12% of any amount in excess of \$500 000 but the total amount shall not exceed \$1 500

The Common Seal of the Settlement Agents Supervisory Board was hereunto affixed by authority of the Board in the presence of—

M. L. KIELY, Chairperson. R. P. ROSSI, Acting Registrar.

Approved by the Minister 25 October 1990.

YVONNE HENDERSON, Minister for Consumer Affairs.

#### CROWN LAW

#### CW401

#### **JUSTICES ACT 1902**

It is hereby notified for public information that His Excellency the Governor in Executive Council has—

Approved of the following appointment to the Commission of the Peace for the State of Western Australia.

John Barry Lane of 21 Federation Street, Mount Hawthorn and 29 Culloton Crescent, Balga.

D. G. DOIG, Under Secretary for Law.

#### CW402

#### LOCAL COURTS ACT 1904

The Attorney General as the responsible Minister of the Crown charged with the Administration of the Local Courts Act 1904, and in exercise of the powers contained by section 10 of that Act, hereby appoint with effect on and from 1 January 1991, and in lieu of the times previously appointed—

#### Coolgardie-

First Thursday in January.

First Wednesday following first Friday in February, April and May.

Third Monday in June.

Third Wednesday in July.

Second Tuesday in August.

Fourth Monday in September.

Third Tuesday following first Friday in October and November.

Second Friday in December.

#### Esperance-

Second Wednesday following first Friday for months of January, February, March, April and May.

First Wednesday following first Monday for months of August, October, November and December.

Second Wednesday for months of June, July and First Wednesday for month of September.

#### Leonora-

Third Tuesday following the first Monday in January, February, March, May, June, August and December.

Fourth Monday in April.

Fourth Tuesday in July, September and November.

Fifth Tuesday in October.

Kalgoorlie-

Second and fourth Monday for April and July and first and third Monday every other month.

Norseman-

Second Tuesday following first Friday for months of January, February, March, April and May.

First Tuesday following first Monday for months of August, October, November and December.

Second Tuesday for months of June, July and first Tuesday for month of September.

Dated 14 November 1990.

D. G. DOIG, Under Secretary for Law.

#### DISHBRIDS

FI401

#### FISHERIES ACT 1905 FISH TRAP RESTRICTIONS NOTICE 1990

Notice No. 462

FD 401/77.

Made by the Minister under sections 9, 10 and 11.

Citation

1. This notice may be cited as the Fish Trap Restrictions Notice 1990.

Prohibition on use of fish traps

- 2. All persons are prohibited from taking any fish whatsoever by means of fish traps, other than licensed rock lobster pots conforming with the requirements imposed under the Act, in the waters described in the First Schedule, excepting that—
  - (a) a person holding a professional fisherman's licence may take crabs by means of crab pots in the waters described in the Second and Third Schedules;
  - (b) a person other than a professional fisherman may take crabs by means of crab pots in the waters described in the Second Schedule;
  - (c) a person holding a professional fisherman's licence carrying an endorsement authorising him so to do may take Deep Water Crabs (*Hypothalassia armata*) by means of crab pots; and
  - (d) a licensed professional fisherman may use a boat provided the licence for that boat has been endorsed permitting it to be used to take octopus by means of octopus traps.

#### Determination of position by reference to the Australian Geodetic Datum.

- 3. (1) Where, for the purpose of this Notice it is necessary to determine a position of the surface of the Earth by geographical co-ordinates that position shall be determined on the Australian Geodetic Datum which is defined by an ellipsoid having a semi-major axis (equatorial radius) of 6 378 160 metres and a flattening of 1/298.25 and fixed by the position of the origin being the Johnston Geodetic Station in the Northern Territory of Australia.
  - (2) The Johnston Geodetic Station referred to in subclause (1) shall be taken to be situated at 25°56′54.5515″ south latitude and at 133°12′30.0771″ east longitude and to have a ground level elevation of 571.2 metres above the ellipsoid referred to in that subclause.

#### Revocation

4. Notice No. 386 published in the Gazette of 3 February 1989 is cancelled.

#### First Schedule

The whole of the waters of the Indian Ocean lying between 26°30' south latitude and 34°24' south latitude.

#### Second Schedule

All that portion of waters lying east of a line starting at the western extremity of Becher Point in Warnbro Sound and extending in a northerly direction to the western extremity of Mersey Point.

#### Third Schedule

The waters of Cockburn Sound lying between the causeway joining Garden Island and the mainland and a line extending from Woodman Point on the mainland to Second Head on Garden Island. Dated this 13th day of November 1990.

GORDON HILL, Minister for Fisheries.

FI402

#### FISHERIES ACT 1905

#### PART IIIB—PROCESSING ESTABLISHMENTS

FD 99/87.

The public is hereby notified that I have approved an application to transfer the Processing Licence for the establishment at Nelson Location 3888, Pemberton WA. The Processing Licence has been transferred from Marine Industries Ltd to W G Martinick Holdings.

In accordance with the provisions of section 35K any person aggrieved by this decision may, within fourteen days after publication of this notice, appeal against the decision or order by serving on the Minister for Fisheries a statement in writing on the grounds of their appeal.

EXECUTIVE DIRECTOR OF FISHERIES.

#### HEATTH

HE301

#### HEALTH ACT 1911

Shire of Kellerberrin

Pursuant to the provisions of the Health Act 1911 the Shire of Kellerberrin, being a local authority within the meaning of the Health Act 1911, having adopted the Model By-laws described as Series "A" made under the Health Act 1911 and as reprinted pursuant to the Reprinting of Regulations Act 1954 in the Government Gazette on 17 July 1963 and as amended from time to time, has resolved and determined that the adopted by-laws shall be amended as

1. The following by-laws are revoked—

Part I-By-law 69

Part II—By-law 17

Part IV—By-law 25

Part V—By-law 23 Part VI—By-law 21

Part VII—By-law 73

Part IX-By-law 19

2. After Part IX add a new Part X to read as follows-

#### PART X-OFFENCES

#### Offences and penalties

- 1. (1) A person who is required by a provision of Part IV and Part VII to do anything or refrain from doing anything and who fails to comply with that provision commits an offence and is liable to-
  - (a) a fine that is not more than \$2 500 and not less than—
    - (i) in the case of a first offence \$250;
    - (ii) in the case of a second offence, \$500;
    - (iii) in the case of a third or subsequent offence, \$1 250;
  - (b) if that offence is a continuing offence, a daily penalty which is not more than \$250 and not less than \$125.
- (2) A person who is required by any provision of these by-laws, other than a provision of Part IV or Part VII, to do anything or refrain from doing anything and who fails to comply with that provision commits an offence and is liable
  - (a) a fine that is not more than \$1 000 and not less than-
    - (i) in the case of a first offence, \$100;
    - (ii) in the case of a second offence, \$200; and
    - (iii) in the case of a third and subsequent offence, \$500;
  - (b) if the offence is a continuing offence, a daily penalty which is not more than \$100 and not less than \$50.
- 2. Any expense incurred by the Local Authority in consequence of a breach or non observance of these by-laws or in the execution of work directed to be executed by a person and not executed by him shall be paid by the person committing the breach or non observance or failing to execute the work.

Passed by resolution at a meeting of the Kellerberrin Shire Council held on the 21st day of August 1990.

Dated this 21st day of August 1990.

V. W. WRIGHT, President. T. R. BUNNEY, Shire Clerk.

Confirmed-

R. S. W. LUGG, for Executive Director, Public Health.

Approved by His Excellency the Governor in Executive Council on the 20th day of November 1990.

G. PEARCE, Clerk of the Council.

**HE302** 

#### HEALTH ACT 1911

Shire of Gingin BY-LAWS

The Shire of Gingin being a local authority under the provisions of the abovementioned Act and having adopted the Model By-laws Series "A" made under the Act in pursuance of the powers conferred upon it by the Act and all other powers enabling it hereby makes and publishes the following by-laws.

- 1. In these by-laws the Model By-laws Series "A" as amended from time to time adopted by the Shire of Gingin by resolution published in the *Government Gazette* of 17 July 1963 and amended from time to time are referred to as "the principal by-laws".
- 2. The principal by-laws are amended by deleting by-law 19 (2) of Part I and substituting the following—  $\,$
- 19. (2) In this by-law "site" means a site vested in or under the care, control or management of the local authority and set aside or used for the disposal of refuse and rubbish.
  - (3) A person, other than an authorised officer or employee of the local authority, shall not enter or remain on a site except for the purpose of depositing refuse or rubbish.
  - (4) A person shall not in or upon a site-
    - (a) deposit any refuse or rubbish other than at a position designated by an officer or employee of the local authority or as indicated by signs erected thereon;
    - (b) interfere with or remove any material or thing unless he has been authorised to do so by the local authority, or fail or neglect to observe any condition under which that authorisation was given;
    - (c) light a fire or cause to be burnt any refuse or rubbish;
    - (d) deposit a disused motor vehicle, motor vehicle body, old machinery or other material not easily compressed except at a place set aside for the purpose by the local authority and in the manner directed by an officer or employee of the local authority;
    - (e) deposit any liquid waste or toxic or hazardous material unless he is authorised to do so by Council;
    - (f) deposit a rubber tyre unless it is in a shredded condition;
    - (g) deposits or disposes of any rubbish at a place other than a place set aside by the local authority for the purpose;

commits an offence.

Dated the 20th day of September 1990.

The Common Seal of Shire of Gingin was hereunto affixed by authority of a resolution of the council in the presence of—

M. E. MOLLER, Deputy President. N. H. V. WALLACE, Shire Clerk.

Confirmed—

P. PSAILA-SAVONA, for Executive Director, Public Health.

Approved by His Excellency the Governor in Executive Council the 20th day of November 1990.

G. PEARCE, Clerk of the Council.

**HE303** 

#### HEALTH ACT 1911

HEALTH (PESTICIDES) AMENDMENT REGULATIONS (No. 3) 1990 Made by His Excellency the Governor in Executive Council on the advice of the Pesticides Advisory Committee.

#### Citation

1. These regulations may be cited as the Health (Pesticides) Amendment Regulations (No. 3) 1990.

Principal regulations

2. In these regulations the *Health (Pesticides) Regulations 1956\** are referred to as the principal regulations.

[\*Reprinted in the Gazette of 7 April 1989 at pp. 891-944 with corrigendum in Gazette of 28 April 1989. For amendments to 14 November 1990 see p. 264 of 1989 Index to Legislation of Western Australia and Gazette of 22 June 1990.]

Regulation 19AA repealed and a regulation substituted

3. Regulation 19AA of the principal regulations is repealed and the following regulation is substituted—

#### Transportation of diluted pesticides

- " 19AA. (1) A person shall not transport—
  - (a) any pesticides; or
  - (b) a herbicide which is included in the Seventh Schedule of Appendix A to the *Poisons Act 1964*,

in a container of a capacity of 15L or more in a public place in a diluted form or to which any other substance has been added unless the name and concentration of the pesticide or herbicide is clearly marked on the container in letters with a minimum height of 25 mm.

- (2) A person who transports a herbicide which is not included in the Seventh Schedule of Appendix A to the *Poisons Act 1964* in a container of a capacity of more than 15L in a public place in a diluted form or to which any other substance has been added shall ensure that—
  - (a) the herbicide is transported in accordance with subregulation (1);or
  - (b) the words "DILUTED HERBICIDE" are clearly marked on the container in letters with a minimum height of 25 mm; and
  - (c) the name and concentration of the herbicide are prominently displayed within the cab of the vehicle in which the herbicide is transported.
  - (3) In this regulation-
- "herbicide" means any pesticide intended for preventing, destroying or controlling any unwanted plant, including any algae or aquatic weed. ".

#### Regulation 82 amended

- 4. Regulation 82 of the principal regulations is amended in subregulation (1) by deleting "19AA," and substituting the following—
  - " 19AA (1) and (2), ".

By His Excellency's Command,

G. PEARCE, Clerk of the Council.

#### HE304

#### POISONS ACT 1964

POISONS AMENDMENT REGULATIONS (No. 4) 1990

Made by His Excellency the Governor in Executive Council.

#### Citation

1. These regulations may be cited as the Poisons Amendment Regulations (No. 4) 1990.

#### Commencement

2. These regulations shall come into operation on 1 January 1991.

#### Principal regulations

3. In these regulations the *Poisons Regulations 1965\** are referred to as the principal regulations.

[\*Reprinted in the Gazette of 5 August, 1984 at pp. 2987-3078. For amendments to 14 November, 1990 see pp. 322-23 of 1989 Index to Legislation of Western Australia and the Gazettes of 8 and 22 June and 17 August, 1990.]

#### Regulation 2 amended

- 4. Regulation 2 of the principal regulations is amended by inserting after the definition of "Sale" the following definition—
  - "SUSDP" means the "Standard for the Uniform Schedule of Drugs and Poisons No. 4" published by the Australian Government Publishing Service, Canberra, being a consolidation of the recommendations of the National Health and Medical Research Council up to its 107th Session, June 1989 plus Amendments Nos. 1 and 2 adopted by the Public Health Committee acting on delegation given by the Council; ".

### Regulation 19 repealed and regulations 19 and 19AA substituted

5. Regulation 19 of the principal regulations is repealed and the following regulations are substituted—

#### Adoption of SUSDP for containers and labels

- 19. (1) Except as provided by these regulations a person shall not store, supply or transport a poison or hazardous substance unless the immediate container in which the poison or hazardous substance is stored, supplied or transported complies with Part 2 of the SUSDP.
  - (2) Except as provided by these regulations a person shall not store, supply or transport a poison or hazardous substance unless the container referred to in subregulation (1) bears or has securely affixed to it a label which complies with Part 2 of the SUSDP.
  - (3) For the purposes of this regulation a reference in the SUSDP to an expression specified in column 1 of the Table to this regulation shall have the same meaning as the corresponding expression in column 2 of that Table has under the Act.

	Table	
Column 1		Column 2

SUSDP	Poisons Act 1964	
Schedule 1	First Schedule	
Schedule 2	Second Schedule	
Schedule 3	Third Schedule	
Schedule 4	Fourth Schedule	
Schedule 5	Fifth Schedule	
Schedule 6	Sixth Schedule	
Schedule 7	Seventh Schedule	
Schedule 8	Eighth Schedule	
Schedule 5 poison	hazardous substance	

#### Certain containers prohibited

- 19AA. (1) An immediate container on which the name of any poison or hazardous substance is embossed or otherwise permanently marked shall not be used except to contain that poison or hazardous substance.
- (2) A paper or plastic bag or envelope, or a cardboard box shall not be used as a container for a Second, Third, Fourth or Eighth Schedule poison whether dispensed or not, unless the poison is also presented to the purchaser in foil or in individually sealed, measured amounts, commonly described as strip packaging, or unless the container is approved by the chief executive officer.
- (3) A paper bag shall not be used as the sole container of any poison or hazardous substance unless it has been approved by the chief executive officer. ".

### Regulation 21 repealed and a regulation substituted

6. Regulation  $\widehat{21}$  of the principal regulations is repealed and the following regulation is substituted—

#### Labels on medicines or preparations

- 21. Notwithstanding regulation 19 a medicine or preparation containing any poison or hazardous substance dispensed or supplied—
  - (a) by a pharmaceutical chemist for human internal use shall comply with that regulation if it is labelled according to the instructions given on the prescription together with the identifying number of

- the prescription and the name and address of the pharmacy at which it is supplied;
- (b) by a pharmaceutical chemist for human external therapeutic use shall comply with that regulation if it is labelled with the words "not to be taken" together with the directions, prescription identification number and the name and address of the pharmacy at which it is supplied; and
- (c) for use in or on any animal shall comply with that regulation if it is labelled—  $\,$ 
  - (i) with the owner's surname and species of animal;
  - (ii) with instructions for use;
  - (iii) with the date of dispensing or the identifying number for that prescription or supply;
  - (iv) with the name and address of the pharmacy or veterinary practice at which it is supplied; and
  - (v) with the words "For veterinary use only" or "For animal treatment only". ".

#### Various regulations repealed

7. The principal regulations are amended by repealing the regulations referred to in the Table to this regulation.

#### Table

Regulation 20

Regulation 22

Regulation 23

Regulation 24

Regulation 27

Regulation 28

By His Excellency's Command,

G. PEARCE, Clerk of the Council.

HE401

# ERRATUM HEALTH ACT 1911

Shire of Perenjori

Whereas an error occurred in the notice published under the above heading on page 5537 of Government Gazette No. 135 dated 9 November 1990 it is corrected as follows.

Delete "A. LUGG," and insert "R. LUGG,".

**HE402** 

# ERRATUM HEALTH ACT 1911

City of Wanneroo

Whereas an error occurred in the notice published under the above heading on page 5539 of *Government Gazette* No. 135 dated 9 November 1990 it is corrected as follows.

On page 5540 delete "A. LUGG," and insert "R. LUGG,".

HE403

#### ERRATUM HEALTH ACT 1911

#### HEALTH (PET MEAT) REGULATIONS 1990

Whereas errors occurred in the notice published under the above heading on page 5645 of *Government Gazette* No. 139 dated 16 November 1990 they are corrected as follows.

On page 9, regulation 33 insert "(2)" before "An application" in the second paragraph and insert "(3)" before "Where the local" in the third paragraph.

#### **HE404**

#### HEALTH ACT: 1911

Health Department of WA, Perth, 12 December 1990.

68/86.

The appointment of Mr Basil Phillip Stanton as a Health Surveyor (Meat) to the Town of Narrogin effective from 29 October 1990 to 2 November 1990 is approved.

BRIAN DEVINE, delegate of Acting Executive Director, Public Health.

#### LAND ADMINISTRATION

147.7

LA201

#### LAND ACT 1933 ORDERS IN COUNCIL

(Revocation of Vestings)

By the direction of His Excellency the Governor under section 34B (1), the following Orders in Council and associated Vesting Orders are revoked.

DOLA File 4031/989.

Order in Council gazetted on 22 May 1987 vesting Reserve No. 19418 (Nanson Lot 11) in the Shire of Chapman Valley for the designated purpose of "Pound Site"

DOLA File 1338/973.

Order in Council gazetted on 6 July 1979 vesting Reserve No. 33373 in the Town of Armadale for the designated purpose of "Public Recreation".

DOLA File 3535/988.

Order in Council gazetted on 13 October, 1989 vesting Reserve No. 41039 (Jandakot Agricultural Area Lot 605) in the City of Cockburn for the designated purpose of "Public Recreation".

G. PEARCE, Clerk of the Council.

LA202

#### LAND ACT 1933 ORDERS IN COUNCIL

(Vesting of Reserves)

By the direction of His Excellency the Governor under section 33 (2), the following reserves have been vested.

DOLA File 914/73.

Reserve No. 33282 (Swan Location 9246) vested in the City of Wanneroo for the designated purpose of "Public Recreation".

DOLA File 1338/973.

Reserve No. 33373 (Canning Locations 2672 and 3722) vested in the City of Armadale for the designated purpose of "Public Recreation".

DOLA File 3892/989.

Reserve No. 41486 (Canning Location 3715) vested in the City of Gosnells for the designated purpose of "Public Recreation".

DOLA File 1496/990.

Reserve No. 41488 (Canning Location 3174) vested in the City of Gosnells for the designated purpose of "Public Recreation".

DOLA File 1497/990.

Reserve No. 41487 (Canning Location 3712) vested in the City of Gosnells for the designated purpose of "Public Recreation".

DOLA File 3526/989.

Reserve No. 41490 (Cockburn Sound Location 3051) vested in the City of Rockingham for the designated purpose of "Public Recreation".

DOLA File 3109/989.

Reserve No. 41479 (Swan Location 11353) vested in the City of Wanneroo for the designated purpose of "Drainage".

DOLA File 3535/988.

Reserve No. 41039 (Jandakot Agricultural Area Lots 605 and 611) vested in the City of Cockburn for the designated purpose of "Public Recreation".

DOLA File 3504/980.

Reserve No. 37467 (Esperance Lots 838 and 892) vested in the Shire of Esperance for the designated purpose of "Public Recreation".

DOLA File 841/989.

Reserve No. 41481 (Swan Location 11351) vested in the Shire of Swan for the designated purpose of "Public Recreation".

G. PEARCE, Clerk of the Council.

LA203

#### LAND ACT 1933 ORDERS IN COUNCIL

(Revocation of Vesting)

By the direction of His Excellency the Governor under section 34B (1), the following Orders in Council and associated Vesting Orders are revoked.

DOLA File: 4673/965.

Order in Council gazetted on 22 December, 1989 vesting Reserve No. 31019 (Cockburn Sound Location 2974) in the Town of Mandurah for the designated purpose of "Public Recreation".

DOLA File: 1248/71.

Order in Council gazetted on 11 November, 1988 vesting Reserve No. 31851 (Swan Location 8824) in the City of Belmont for the designated purpose of "Public Recreation".

DOLA File: 1025/971.

Order in Council gazetted on 27 May, 1983 vesting Reserve No. 31860 (Canning Location 3004) in the Metropolitan Region Planning Authority for the designated purpose of "Park and Recreation".

G. PEARCE, Clerk of the Council.

LA204

#### LAND ACT 1933 ORDERS IN COUNCIL

(Vesting of Reserves)

By the direction of His Excellency the Governor under section 33 (2), the following reserves have been vested.

DOLA File 4673/65

Reserve No. 31019 (Cockburn Sound Locations 2974, 3052 and 3054) vested in the Town of Mandurah for the designated purpose of "Public Recreation".

#### DOLA File 548/983V2

Reserve No. 41510 (Leonora Lot 995) vested in the Aboriginal Lands Trust for the designated purpose of "Use and Benefit of Aboriginal Inhabitants" with power, to lease the whole or any portion thereof for any term.

#### DOLA File 1095/16

Reserve No. 22589 (Harrismith Lot 41) vested in the Shire of Wickepin for the designated purpose of "Recreation and Showgrounds".

#### DOLA File 1700/990

Reserve No. 41472 (Swan Location 11322) vested in the Water Authority of Western Australia for the designated purpose of "Water Supply".

#### DOLA File 508/78

Reserve No. 35527 (Donnybrook Lot 491) vested in the Shire of Donnybrook-Balingup for the designated purpose of "Public Recreation".

#### DOLA File 1248/71

Reserve No. 31851 (Swan Location 11365) vested in the City of Belmont for the designated purpose of "Public Recreation".

#### DOLA File 901/72

Reserve No. 32659 (Nelson Location 13122) vested in the Shire of Donnybrook-Balingup for the designated purpose of "Drain".

G. PEARCE, Clerk of the Council.

#### LA401

# Leonora Townsite AMENDMENT OF BOUNDARIES

Department of Land Administration, Perth.

DOLA File: 4653/897V6.

His Excellency the Governor in Executive Council has been pleased to approve, under section 10 of the Land Act 1933 of the amendment of the boundaries of Leonora Townsite to include the area described in the schedule hereunder.

#### Schedule

All that portion of land bounded by lines starting from the intersection of the prolongation easterly of the northern boundary of Leonora Lot 997 with an eastern side of Kalgoorlie-Meekatharra Road, a point on a present northern boundary of Leonora Townsite and extending northerly and northwesterly along sides of that road to a southeastern side of Leonora-Nambi Road as surveyed and shown on Department of Land Administration Original Plan 16265; thence generally north-easterly along sides of that road to the easternmost eastern boundary of Lot 995; thence south along that boundary to the prolongation easterly of the northern boundary of Lot 997, a point on a present northern boundary of Leonora Townsite and thence westerly along that boundary to the starting point.

Public Plans: Leonora Regional 1:25 000 Leonora Townsite 1:2 000 Sheet 1.

A. A. SKINNER, Acting Executive Director.

#### LA402

#### LOCAL GOVERNMENT ACT 1960

#### CLOSURE OF STREETS

Whereas the City of Kalgoorlie-Boulder has requested the closure of the street hereunder described, viz:

Case No. 255, Document No. E379456, Closure No. K1008.

#### Kalgoorlie-Boulder

All those surveyed ways shown coloured blue at page 7 of Road Closure and Disposal Document E379456.

(Public Plan: Windanya Townsite.)

A78451—3

Whereas the City of Kalgoorlie-Boulder has requested the closure of the street hereunder described, viz:

File No. 3158/990, Document No. E475429, Closure No. K1010.

#### Kalgoorlie-Boulder

The whole of the surveyed way along the northeastern boundary of Hannans Suburban Area Lot F20; from the northwestern side of Killarney Street to the southeastern side of a surveyed way. (Public Plan: Kalgoorlie-Boulder 1:2 000 28.40.)

Whereas the City of Mandurah has requested the closure of the street hereunder described, viz: Case No. 098, Document No. E072825, Closure No. M1298.

#### Mandurah

All those portions of Boundary Road (Road No. 8078) shown bordered blue on Department of Land Administration Survey Plan 17592.

(Public Plan: Mandurah 1:2 000 07.39.)

Whereas the City of Perth has requested the closure of the street hereunder described, viz: File No. 3255/911, Closure No. P. 791.

#### Perth

All that portion of Connaught Street shown bordered blue on Department of Land Administration Survey Diagram 89750.

(Public Plan: Perth 1:2 000 12.26.)

Whereas the City of Wanneroo has requested the closure of the street hereunder described, viz: Case No. 213, Document No. E339252, Closure No. W1311.

#### Wanneroo

All that portion of Burns Beach Road shown bordered blue on Department of Land Administration Survey Plan 17699.

(Public Plan: Swan 1:10 000 2.2.)

Whereas the Shire of Coolgardie has requested the closure of the street hereunder described, viz: File No. 3222/990, Document No. E475427, Closure No. C1214.

#### Coolgardie

All that portion of Londonderry Road shown coloured blue on page seven of Road Closure and Disposal document E475427.

(Public Plan: Coolgardie 1:2 500 09.12.)

Whereas the Shire of Coolgardie has requested the closure of the street hereunder described, viz: File No. 2329/990, Document No. E475425, Closure No. C1215.

#### Coolgardie

All that portion of Road No. 920, plus widening, shown coloured blue on page seven of Road Closure and Disposal document E475425.

(Public Plan: Coolgardie Regional 1:10 000.)

Whereas the Shire of Dumbleyung has requested the closure of the street hereunder described, viz: File No. 4432/913, Closure No. D745.

#### Dumbleyung

- (a) All those portions of Collier and Bath Streets now comprised in Kukerin Lot 177 (Reserve 15526) shown bordered pink on Department of Land Administration Survey Plan 17291.
- (b) The whole of the partly surveyed road along the northeastern boundary of Kukerin Lot 113 (Reserve 15948); from a line in prolongation northeastward of the northwestern boundary of the said Lot to a line in prolongation northeastward of the southeastern boundary of the said lot.

(Public Plan: Kukerin Townsite.)

Whereas the Shire of Greenough has requested the closure of the street hereunder described, viz: File No. 1772/988, Closure No. G767.

#### Greenough

All that portion of Geraldton Walkaway Road (Road No. 5170) now comprised in Victoria Location 11840 shown bordered red on Department of Land Administration Survey Plan 17523.

(Public Plan: Geraldton 1:2 000 19.11.)

Whereas the Shire of Greenough has requested the closure of the street hereunder described, viz: File No. 3109/990, Document No. E475424, Closure No. G768.

#### Greenough

All those portions of Evans Road now comprised in Victoria Locations 11822 and 11823 shown bordered pink on Department of Land Administration Survey Diagram 89660.

(Public Plan: Walkaway 1:2 000 27.37.)

Whereas the Shire of Kalamunda has requested the closure of the street hereunder described, viz: File No. 3104/990, Document No. E290580, Closure No. K1011.

#### Kalamunda

All that portion of Macao Road (Road No. 5258) shown bordered blue on Department of Land Administration Survey Diagram 89791.

(Public Plan: Perth 1:2 000 21.26.)

And whereas the Minister has approved these requests, it is hereby declared that the said streets are closed.

A. A. SKINNER, Acting Executive Director.

#### LA701

#### LAND ACT 1933 RESERVATION NOTICES

Made by His Excellency the Governor under section 29.

The Crown Lands described below have been set apart as public reserves.

DOLA File: 3046/988.

Reserve No. 41483 comprising Swan Location 11346 (formerly portion of Location 1370 and being Lot 372 on Plan 16532) with an area of 4.009 2 hectares for the designated purpose of "Public Recreation".

(Public Plan: Swan 1:2 000 04.16 (Addison Gardens).)

DOLA File: 1913/990.

Reserve No. 41482 comprising Swan Location 11338 (formerly portion of Swan Location 1370 and being Lot 390 on Plan 16532) with an area of 3 858 square metres for the designated purpose of "Drainage".

(Public Plan: Swan 1:2 000 04.16 (Lurgan Place).)

DOLA File: 2732/990.

Reserve No. 41484 comprising Victoria Location 11796 with an area of 4.972 3 hectares on Land Administration Diagram 89640 for the designated purpose of "Railway Purposes".

(Public Plan: 128/80 and Gutha Townsite (Stevens Street).)

DOLA File: 3892/989.

Reserve No. 41486 comprising Canning Location 3715 (formerly portion of Canning Location 9 and being Lot 137 on Plan 17137) with an area of 7 238 square metres for the designated purpose of "Public Recreation".

(Public Plan: Perth 1:2000 19.16 and 20.16 (Rochester Avenue).)

DOLA File: 3628/989.

Reserve No. 41485 comprising Peel Estate Lot 1363 (formerly portion of Peel Estate Lot 102 and being Lot 318 on Diagram 76953) with an area of 2 483 square metres for the designated purpose of "Public Recreation".

(Public Plan Peel 1:10 000 4.8 (Nicholson Road).)

DOLA File: 1343/988.

Reserve No. 41478 comprising Swan Location 11352 (formerly portion of Location 1621 and being Lot 1 on Diagram 73035) with an area of 1.649 2 hectares for the designated purpose of "Public Recreation".

(Public Plan: Perth 1:2 000 10.05 and 10.06 (Elliot Road).)

DOLA File: 1496/990.

Reserve No. 41488 comprising Canning Location 3714 (formerly portion of Canning Location 13 being Lot 341 on Plan 17040) with an area of 3 282 square metres for the designated purpose of "Public Recreation".

(Public Plan: Perth 1:2 000 22.14 and 22.15 (Dellar Street).)

DOLA File: 1497/990.

Reserve No. 41487 comprising Canning Location 3712 (formerly portion of Canning Location 16 and being Lot 119 on Plan 17184) with an area of 1.295 3 hectares for the designated purpose of "Public Recreation".

(Public Plans: Perth 1:2 000 20.09 and 21.09 (Chandilla Street).)

DOLA File: 3527/988.

Reserve No. 41489 comprising Serpentine Agricultural Area Lots 160, 161 and 163 (formerly portion of Lot 8 and being Lot 41 on Plan 16674, Lot 45 on Diagram 75857 and Lots 42 and 43 on Plan 16845) with an area of 5.546 2 hectares for the designated purpose of "Public Recreation".

(Public Plan: Perth 1:2 000 21.35 and 21.36 (Malarkey and Briggs Roads).)

DOLA File: 3526/988.

Reserve No. 41490 comprising Cockburn Sound Location 3051 (formerly portion of Location 16 being Lot 229 on Diagram 76829) with an area of 2 058 square metres for the designated purpose of "Public Recreation".

(Public Plan: Peel 1:2 000 08.27 (Elanora Drive).)

DOLA File: 3109/989.

Reserve No. 41479 comprising Swan Location 11353 (formerly portion of Swan Location 1370 and being Lot 202 on Diagram 76481) with an area of 1 433 square metres for the designated purpose of "Drainage".

(Public Plan: Yanchep 1:2 000 40.29 (Welwyn Avenue).)

DOLA File: 2197/989.

Reserve No. 41480 comprising Swan Location 11347 (formerly portion of each of Locations 1320 and 1475 and being Lot 117 on Plan 16894) with an area of 1.698 8 hectares for the designated purpose of "Public Recreation".

(Public Plan: Perth 1:2 000 22.26 (David Street).)

DOLA File: 841/989.

Reserve No. 41481 comprising Swan Location 11351 (formerly portion of Location 1180 and being Lot 628 on Plan 16670) with an area of 1.1028 hectares for the designated purpose of "Public Recreation".

(Public Plan: Perth 1:2 000 18.32 (Aussat Drive).)

A. A. SKINNER, Acting Executive Director.

LA702

#### LAND ACT 1933 RESERVATION NOTICE

Made by His Excellency the Governor under Section 29.

The Crown Land described below has been set apart as public reserves.

DOLA File: 2616/990.

Reserve No. 41526 comprising North Fremantle Lot 452 with an area of 6.6544 hectares on Land Administration Plan 17705 for the designated purpose of "Use and Requirements of the Minister for Works".

Public Plan: Perth 1:2 000 7.15 & 7.16 Irene Street.

DOLA File: 548/983V2.

Reserve No. 41510 comprising Leonora Lot 995 with an area of 11.8544 hectares on Lands and Surveys Plan 16265 for the designated purpose of "Use and Benefit of Aboriginal Inhabitants".

Public Plan: Leonora Townsite Sheet 1 Leonora-Nambi Road.

DOLA File: 1700/990.

Reserve No. 41472 comprising Swan Location 11322 with an area of 7511 square metres on Diagram 89621 for the designated purpose of "Water Supply".

Public Plan: Swan 1:10 000 5.4 Chittering Road.

A. A. SKINNER, Acting Executive Director.

LA801

# LAND ACT 1933 AMENDMENT OF RESERVES

Made by His Excellency the Governor under section 37.

The following Reserves have been amended.

DOLA File: 762/923 V2.

Reserve No. 18321 (Victoria Location 7952) "Water" to exclude that portion now comprised in Victoria Location 11796 as surveyed and bordered pink on Land Administration Diagram 89640 and of its area being reduced to 111.7093 Hectares accordingly.

(Public Plans: 128/80 and Gutha Townsite (Stevens Street).)

DOLA File: 1338/973.

Reserve No. 33373 (Canning Location 2672) "Public Recreation" to include Location 3722 (formerly portion of Canning Location 31 being Lot 212 on Plan 17409) and of its area being increased to 6451 square metres accordingly.

(Public Plan: Perth 1:2 000 22.04 (Elanora Road).)

DOLA File: 2391/987.

Reserve No. 40381 (Denham Lot 300) "Public Recreation" to include Lot 308 (formerly portion of North Location 58 and being Lot 148 on Plan 15617) and of its area being increased to 1.4599 Hectares accordingly.

(Public Plan: Denham 1:2 000 39.11 (Spaven Way).)

DOLA File: 3504/980.

Reserve No. 37467 (Esperance Lot 838) "Public Recreation" to include Lot 892 (formerly portion of East Location 21 and being Lot 620 on Diagram 60359) and of its area being increased to 469 square metres accordingly.

(Public Plan: Esperance 1:2 000 17.17 (Fisheries Road).)

DOLA File: 3535/988.

Reserve No. 41039 (Jandakot Agricultural Area Lot 605) "Public Recreation" to include Lot 611 (formerly portion of Jandakot Agricultural Area Lot 157 and being Lot 332 on Diagram 77579) and of its area being increased to 4.1300 Hectares.

(Public Plan: Perth 1:2 000 13.08, 13.09, 14.08 and 14.09 (Bloodwood Circle).)

A. A. SKINNER, Acting Executive Director.

#### LA802

# LAND ACT 1933 AMENDMENT OF RESERVE

Made by His Excellency the Governor under Section 37.

The following Reserves have been amended.

DOLA File: 1248/71.

Reserve No. 31851 (Swan District) "Public Recreation" to comprise Location 11365 as surveyed and shown bordered red on Land Administration Diagram 89627 in lieu of Location 8824 and of its area being increased to 6997 square metres accordingly.

Public Plan: Perth 1:2 000 17.25 and 17.26 Elmsfield Street.

DOLA File: 2283/45.

Reserve No. 31067 (Swan Location 8655) "Gravel" to exclude that portion now comprised in Swan Location 11322 as surveyed and bordered red on Land Administration Diagram 89621 and of its area being reduced to 6.8140 Hectares accordingly.

Public Plan: Swan 1:10 000 5.4 Chittering Road.

DOLA File: 6022/921.

Reserve No. 17922 (Nelson District) "Timber" to comprise Location 13342 as surveyed and bordered red on Land Administration Plan 17610 in Lieu of Location 5838 and of its area being increased to 12.7452 hectares accordingly.

Public Plan: Manjimup Regional 1:10 000 6.3 Ipsen Street.

DOLA File: 949/988.

Reserve No. 37636 (Canning Locations 3290 and 3291) "Public Recreation" to include Locations 2186, 3646 (both formally Reserve 29551), 3721 and 3728 (formerly portion of Location 32 and being Lot 137 on Plan 17070) and of its area being increased to 1.1498 Hectares.

Public Plan: Perth 1:2 000 25.06 and 25.07 Michael Road.

DOLA File: 4673/65.

Reserve No. 31019 (Cockburn Sound Location 2974) "Public Recreation" to include Locations 3052 and 3054 (formerly portion of Location 16 and being Lot 165 on Plan 9705 and Lot 256 on Plan 13507, respectively) and of its area being increased to 5.2228 Hectares accordingly.

Public Plan: Peel 1:2 000 06.02 Mandurah Terrace.

DOLA File: 11763/904.

Reserve No. 9699 (Malcolm, Erivilla, Kyarra, Thaduna, Nabberu and Kuluwiri Districts) "Peak Hill—Leonora Stock Route" to exclude that portion now comprised in Leonora Lot 995 and part of the area coloured dark brown on Lands and Surveys Plan 16265 and its area being reduced by 9.4386 hectares accordingly.

Public Plan: Leonora Townsite Sheet 1 Leonora-Nambi Road.

DOLA File: 1424/989.

Reserve No. 23925 (Malcolm Location 14) "Public Utility" to exclude that portion now comprised in Leonora Lot 995 and part of the area coloured dark brown on Lands and Surveys Plan 16265 and of its area being reduced to 859.3522 hectares accordingly.

Public Plan: Leonora Townsite Sheet 1, Leonora-Nambi Road.

DOLA File: 62/67.

Reserve No. 34767 (North Fremantle Lot 404) "Railway Purposes" to exclude that portion now comprised in North Fremantle Lot 452 as surveyed on Land Administration Plan 17705 and of its area being reduced to 1.2581 hectares accordingly.

Public Plan: Perth 1:2 000 7.15 and 7.16 Irene Street.

DOLA File: 6048/96.

Reserve No. 35189 (North Fremantle Lot 410) "Railway Purposes" to exclude that portion now comprised in North Fremantle Lot 452 as surveyed on Land Administration Plan 17705 and of its area being reduced to 1.1344 hectares accordingly.

Public Plan: Perth 1:2 000 7.15 and 7.16 Irene Street.

## LA901

# LAND ACT 1933

# CHANGE OF PURPOSE OF RESERVE

Made by His Excellency the Governor under section 37.

The purpose of the following reserves have been changed.

DOLA File: 1943/915.

Reserve No. 16009 (Kondinin Lot 5) being changed from "Railways" to "Use and Requirements of

the Commissioner of Railways".

Public Plan: Kondinin townsite Jones Street.

DOLA File: 2915/932.

Reserve No. 36787 (Mosman Park Lot 592) being changed from "Government Requirements" to "Use

and Requirements of the Minister for Works".

Public Plan Perth 1:2 000 07.19 Solomon Street.

DOLA File: 1025/971.

Reserve No. 31860 (Canning Location 3004) being changed from "Park and Recreation" to "Use and

Requirements of the Minister for Works".

Public Plan: Perth 1:2 000 17.18 and 17.19 Mills Street.

A. A. SKINNER, Acting Executive Director.

## LB201

## LAND ACT 1933

# CANCELLATION OF RESERVE

Made by His Excellency the Governor under Section 37.

The following reserve has been cancelled.

DOLA File: 4031/989.

Reserve No. 19418 (Nanson Lot 11) "Pound Site". (Public Plan: Nanson Townsite (Lauder Street).)

A. A. SKINNER, Acting Executive Director.

# LB202

# LAND ACT 1933

# CANCELLATION OF RESERVE

Made by His Excellency the Governor under section 37.

The following reserves have been cancelled.

DOLA File: 4331/969.

Reserve No. 36997 (Swan Location 11247) "Use and Requirements of the West Australian

Development Corporation".

Public Plan: Perth 1:2 000 09.28 Mantua Crescent.

DOLA File: 1474/989.

Reserve No. 2308 (Boyanup Agricultural Area Lot 259) "Public Utility".

Public Plan: Bunbury 1:10 000 8.4.

DOLA File: 2762/913.

Reserve No. 41422 (Canning Location 3710) "Use and Requirements of the Minister for Works".

Public Plan: Perth 1:2 000 21.13 Attfield Street.

DOLA File: 2403/975.

Reserve No. 41337 (Cockburn Sound Locations 3033 and 3034) "Use and Requirements of the State

Planning Commission".

Public Plan: Peel 1:10 000 5.7 Nettleton and Admiral Roads.

DOLA File: 3593/67.

Reserve No. 29551 (Canning Locations 2186 and 3646) "Public Recreation".

Public Plan: Perth 1:2 000 25.07 Hall Road.

A. A. SKINNER, Acting Executive Director.

LB301

## PUBLIC WORKS ACT 1902

SALE OF LAND

Notice is hereby given that His Excellency the Governor has authorised under section 29 (7) (a) (ii) of the Public Works Act, 1902 the sale by public auction or private contract the land hereunder described, such land being no longer required for the work for which it was acquired.

Land

File No. 1025/971.

Canning Location 3004 held as Reserve 31860 as is shown more particularly delineated and coloured green on plan L.A.W.A. 676.

Land

File No. 2915/932.

Mosman Park Lot 592 held as Reserve 36787 as is shown more particularly delineated and coloured green on plan L.A.W.A. 675.

Land

File No. 62/967.

Portion of North Fremantle Lot 452 formerly being part of Reserves 35189 and 34767 as is shown more particularly delineated and coloured green on plan L.A.W.A. 677.

Notice is hereby given that His Excellency the Governor has approved under section 29B (1) (a) (i) of the Public Works Act 1902 of the sale by public auction or private contract of the land hereinafter described, which was compulsorily taken or resumed under that Act for a public work, namely "Eastern Railway" (1896). "Fremantle-Guildford Railway—Additions and Improvements (Deviation at Fremantle with road diversion" (1960) and has been used for that public work for a period of ten years or more and being no longer required for that work.

Land

File No. 62/967.

Portion of North Fremantle Lot 452 formerly being part of Reserves 35189 and 34767 as is shown more particularly delineated and coloured red on plan L.A.W.A. 677.

Dated this 20th day of November, 1990.

A. A. SKINNER,

Acting Executive Director, Department of Land Administration.

LB401

# LOCAL GOVERNMENT ACT 1960 ORDERS OF THE MINISTER FOR LANDS

L.A. Corres 782/973.

Whereas by Section 288 of the Local Government Act 1960, it shall be lawful for the Minister for Lands, on request by a Council of a Municipal District, by Order published in the Government Gazette to declare any lands reserved or acquired for use by the public or used by the public as a street, way, public place, bridge or thoroughfare, under the care, control, and management of the Council, or lands comprised in a private street, constructed and maintained to the satisfaction of the Council, or lands comprised in a private street of which the public has had uninterrupted use for a period of not less than ten years, as a public street and if the Council thinks fit, that the Minister for Lands shall declare the width of the carriageway and footpaths of the public street.

And whereas the Shire of Ashburton has requested that certain lands named and described in the schedule hereunder, which have been reserved for a street within its municipal district be declared a public street.

Now, therefore, the Minister for Lands by and with the advice does hereby declare the said lands to be a public street, and such land shall, from the date of this order, be absolutely dedicated to the public as a street within the meaning of any law now or hereafter in force.

## Schedule

Road No. 18157 (Doradeen Road) that portion of vacant Crown Land as delineated and coloured mid brown on Land Administration Diagram 89521.

(Public Plan: (Tom Price Townsite 11.11, 1:2 000).

A. A. SKINNER, Acting Executive Director.

# LOCAL GOVERNMENT

#### LG301

#### LOCAL GOVERNMENT ACT 1960

CITY OF BUNBURY (EXTENSION OF BY-LAW MAKING POWER) ORDER 1990

Made by the Governor in Executive Council under section 190 (8).

## Citation

1. This order may be cited as the City of Bunbury (Extension of By-law Making Power) Order 1990.

## Extension of by-law making power

- 2. For the purpose of the exercise of the by-law making powers conferred under sections 193 and 214 of the Act—
  - (a) the area which adjoins the western district boundary of the City of Bunbury and extends for a distance of 200 metres seawards from the low water mark at ordinary spring tides is to be regarded as being within the district; and
  - (b) the council of the City of Bunbury may exercise the powers in respect of that area as if in fact it were within the district.

By Command of the Governor,

G. PEARCE, Clerk of the Council.

# LG302

# LOCAL GOVERNMENT ACT 1960

Municipality of the City of Fremantle By-law Relating to Parking Facilities

In pursuance of the powers conferred upon it by the abovementioned Act and of all other powers enabling it, the Council of the abovementioned Municipality hereby records having resolved on 21 May 1990, to make and submit for confirmation by the Governor the following amendment to the abovementioned By-law as published in the *Government Gazette* on 17 August 1990 as amended. Third Schedule—Parking Stations is amended by deletion of that section which reads—

"Fremantle Centre Park (No. 9)" and substitute—

" Queensgate Parking Station (No. 9) ".

Dated this 23rd day of October 1990.

The Common Seal of the City of Fremantle was hereunto affixed in the presence of—

JOHN A. CATTALINI, Mayor. M. J. CAROSELLA, Town Clerk.

Recommended-

GORDON HILL, Minister for Local Government.

Approved by His Excellency the Governor in Executive Council this 20th day of November 1990.

G. PEARCE, Clerk of the Council.

LG303

## LOCAL GOVERNMENT ACT 1960

The Municipality of the City of Geraldton By-Law Relating to Parking Facilities

In pursuance of the powers conferred upon it by the abovementioned Act and all other powers enabling it, the Council of the abovementioned Municipality hereby records having resolved on the 22nd day of August, 1990, to make and submit for confirmation by the Governor, the following amendments to the abovementioned By-Law as published in the *Government Gazette* on 14th December, 1973 and amended from time to time:—

- Clause 23 is amended by including, after the word "issue" in line seven and line fourteen, the words "or expiry";
- ii. The Fifth Schedule is deleted and substituted with the following:—
  Fifth Schedule

Item Number	By-Law	Nature of Offence	Modified Penalty
			\$
1	33 (2) (a)	Standing in a "No Standing" or restricted area.	30.00
2	36 (8) (b)	Standing or Parking on street verge contrary to signs.	30.00
3	35 (5)	Driving/Parking a vehicle on a Reserve.	20.00
4	33 (1) (a)	Standing a vehicle of a different class.	15.00
4 5	30 (4)	Standing in a Bus Stand.	15.00
6	36 (1) (c)	Causing an obstruction.	15.00
7	33 (4)	Standing in a "No Parking" area.	15.00
	• • •	All other cases in these By-Laws the modified penalty shall be	10.00

Dated this 23rd day of August, 1990.

The Common Seal of the Municipality of the City of Geraldton was hereunto affixed in the presence of:—

FAYE A. SIMPSON, Mayor. D. M. GREEN, Acting Town Clerk.

Recommended-

GORDON HILL, Minister for Local Government.

Approved by His Excellency the Governor in Executive Council this 20th day of November, 1990.

G. PEARCE, Clerk of the Council.

LG304

# LOCAL GOVERNMENT ACT 1960

Municipality of the City of Nedlands By-laws Relating to Parking Facilities

In pursuance of the powers conferred upon it by the abovementioned Act and of all other powers enabling it, the Council of the abovementioned Municipality hereby records having resolved on 3 May 1990 to make and submit for confirmation by the Governor the following amendment to its By-laws Relating to Parking Facilities which was published in the *Government Gazette* on 12 September 1986, and amended from time to time.

By-law 2 of the abovementioned By-laws is amended by deleting the interpretation of "Footway" and substituting the following—

"Footway" includes every footpath, lane, or other place intended for use by pedestrians/cyclists or habitually used by pedestrians/cyclists and not by vehicles and includes that part of a vehicle crossover where it intersects a footpath." "

Dated this 26th day of July 1990.

The Common Seal of the City of Nedlands was hereunto affixed by Authority of a resolution of Council in the presence of—

D. C. CRUICKSHANK, Mayor.
N. G. LEACH, Town Clerk.

Recommended-

GORDON HILL, Minister for Local Government.

Approved by His Excellency the Governor in Executive Council this 20th day of November 1990.

G. PEARCE, Clerk of the Council.

LG305

## LOCAL GOVERNMENT ACT 1960

The Municipality of the Town of Bassendean

By-laws Relating to the Prevention of Damage and Obstruction to Streets, Public Places and Property Vested in or Under the Control of the Council.

IN pursuance of the powers conferred upon it by the abovementioned Act and all of the powers enabling it, the Council of the abovementioned municipality hereby records having resolved on the 26 March 1990 to make and submit for confirmation by the Governor the following by-laws.

- (1) The by-laws relating to Removal and Disposal of Obstructing Animals or Vehicles published in the *Government Gazette* of 18 July 1963 are hereby repealed.
- (2) In these by-laws the By-laws Relating to Prevention of Damage and Obstruction to Streets, Public Places and Property Vested in or Under the Control of the Council published in the *Government Gazette* on the 16 April 1982 are referred to as "the Principal By-laws".
- 2. By-law 16 of the Principal By-laws is deleted and substituted with-
  - 16. Any person claiming to be the owner of a vehicle or thing seized or impounded by Council under these by-laws may claim the same within one month from the day upon which it is seized or impounded, by paying to the Council—
    - (a) the cost incurred in removing the vehicle or thing; and
    - (b) a fee of \$25.00 for the seizure and impounding of the vehicle or thing; and
    - (c) the sum of \$5.00 for each day or part thereof during which the said vehicle or thing has remained in the Council Depot or a place appointed by Council; and
    - (d) in the case of a vehicle a search fee of \$7.00.

The Town Clerk shall, if satisfied that the person claiming to be the owner of the vehicle or thing is in fact so, deliver possession thereof and permit the same to be removed. "

- 3. By-law 17 of the Principal By-laws is deleted and substituted with—
  - "
    17. Where a vehicle or thing seized and/or removed by the Council to the Depot or appointed place in accordance with these by-laws has not been recovered or claimed by the owner or a person entitled hereto within one month from the day upon which it was seized or impounded, the Council may cause the vehicle or thing to be offered for sale by public auction or by public tender. The Council may accept the best tender or none of the tenders at its discretion and may recall tenders or dispose of the vehicle or thing in such other manner as it shall deem fit and any proceeds from such disposal shall be applied in accordance with By-law 18 of these by-laws. Where no offer is made for purchase the Council shall

likewise dispose of the vehicle or thing in such manner as it shall deem fit and any proceeds shall be applied in accordance with By-law 18 of these by-laws. "

- 4. By-law 18 of the Principal By-laws is deleted and substituted with-
  - 18. Proceeds from the sale or disposal of a vehicle or thing under the preceding by-law shall be applied as follows—
    - (a) in meeting the costs of the sale; and
    - (b) in meeting the seizure or impounding fee; and
    - (c) in meeting the costs of removal of the vehicle or thing to the Council Depot or appointed place and a sum of \$5.00 for each day or part thereof the vehicle or thing has remained at the Depot or appointed place; and
    - (d) in payment of any other expense reasonably incurred by the Council in connection with such a seizure or removal.

The balance, if any, shall be paid to any person or persons claiming to be the owner or owners thereof upon satisfactory proof being given to that effect, or where the identity or whereabouts of the owner is unknown, placed in a trust fund and dealt with according to the provisions of section five hundred and twenty six of the Local Government Act 1960 as amended. "

- 5. By-law 19 shall be deleted and substituted with-
  - " 19. No person shall without the authority of the Town Clerk, remove from the Council Depot or a place appointed any vehicle or thing seized or impounded under the provision of these by-laws."

Dated the 21st day of September 1990.

The Common Seal of the Town of Bassendean was hereunto affixed by Authority of a resolution of the Council in the presence of—

JOHN B. COX, Mayor. S. K. GOODE, Town Clerk.

Recommended-

GORDON HILL, Minister for Local Government.

Approved by His Excellency the Governor in Executive Council this 20th day of November 1990.

G. PEARCE, Clerk of the Council.

LG306

# **DOG ACT 1976**

Municipality of the Shire of Ashburton By-laws Relating to Dogs

In pursuance of the powers conferred upon it by the abovementioned Act and of all other powers enabling it, the Council of the abovementioned Municipality hereby records having resolved on the 18th day of September, 1990, to make and submit for confirmation by the Governor the following by-law amendment.

The By-laws of the Shire of Ashburton (formerly Shire of West Pilbara) relating to dogs published in the *Government Gazette* on 25 February, 1983, and amended by notice in the *Government Gazette* on 16 March, 1990 are hereby amended in the following manner.

- 1. Delete By-law 18 and substitute the following:
  - "18. A person may exercise a dog in a dog exercise area pursuant to Section 31 of the Dog Act, at any of the areas specified in the Fourth Schedule to these By-laws."

# 2. Insert the following immediately after the Third Schedule— Fourth Schedule

#### Tom Price

Area A

All that portion of Tom Price Lot 277 (Reserve 39907) as shown on Office of Titles Plan number 15091.

Area B

All that portion of Tom Price Lot 288 (Reserve 40059) as shown on Office of Titles Plan number 15565.

Area C

All that portion of Tom Price Lots 873 and 875 as shown on Office of Titles Plan number 15263.

Area I

All that portion of Tom Price Lot 291 (Reserve 40195) as shown on Office of Titles Plan number 14829.

Area E

All that portion of Tom Price Lot 302 (Reserve 40358) as shown on Office of Titles Plan number 14720.

Area F

All that portion of Tom Price Lot 263 (Part Reserve 39857) as shown on Office of Titles Plan number 15097.

Area G

All that portion of land bounded by lines starting from the southernmost southwestern corner of Tom Price Lot 201, a point on a northwestern side of Cogelup Way and extending generally southerly and easterly along sides of that way to the northwestern corner of Lot 228; thence southerly and easterly along boundaries of that lot and easterly along the southern boundaries of Lots 229, 230 and 231 to the southwestern corner of Lot 232; thence easterly and northeasterly along boundaries of that Lot and northeasterly along the southeastern boundaries of Lots 233 and 234 to a western side of Killawarra Drive; thence southerly and generally southwesterly along sides of that drive to a northeastern side of Kanberra Drive; thence generally northwesterly, westerly, and generally southwesterly along sides of that drive to the southeastern corner of Lot 290 (Reserve 40798); thence generally northwesterly and generally southwesterly along boundaries of that Lot to a northeastern side of Kanberra Drive; thence generally northwesterly along sides of that drive to the southwestern corner of Lot 309 (Reserve 40799); thence generally northeasterly along boundaries of that lot to the northeastern corner of Lot 58, a point on a southeastern side of Marrinup Way; thence northeasterly, northerly and northwesterly along sides of that way to the southeastern corner of Lot 81; thence northerly and northwesterly along boundaries of that Lot and northwesterly along the northeastern boundary of Lot 80 and again northwesterly along the northeastern side of Killawarra Drive as shown on Department of Land Administration Original Plan number 16902 to its northern most corner and thence northeasterly to the starting point.

# Paraburdoo

Area A

All that portion of land comprising Lot 649 of Windell Location 61 as shown on Office of Titles Plan number 14725(2).

Area B

All that portion of land comprising Paraburdoo Lots 66 and 67 (Reserve 40064), as shown on Office of Titles Plan number 15080.

Area C

All that portion of land comprising Lot 645 Windell Location 61, as shown on Office of Titles Plan number 14859.

Area D

Ail that portion of land bounded by lines starting from the southwestern corner of Lot 442 of Windell Location 61 and extending northeasterly along boundaries of that Lot and northeasterly along the southeastern boundaries of Lots 442 443 and 445 to the southwestern corner of Lot 661; thence northeasterly and northerly along boundaries of that Lot to a southern side of Meeka Avenue; thence easterly, southeasterly and again easterly along sides of that avenue to a northwestern side of Tom Price Road; thence southwesterly to the prolongation southerly of the western boundary of Lot 442 and thence northerly along that prolongation to the starting point.

Area E

All that portion of land comprising Lot 639 of Windell Location 61, as shown on Office of Titles Plan number 14946.

#### Onslow

1. All that portion of land bounded by lines starting from the intersection of the prolongation northeasterly of the northwestern side of First Avenue and the High Water Mark of Beadon Bay a point on a present boundary of Onslow Townsite and extending generally northwesterly and generally southwesterly along boundaries of that townsite to the prolongation northwesterly of the westernmost northeastern side of Back Beach Road; thence northwesterly along that prolongation to the Low Water Mark of Beadon Bay a point on a present boundary of the Shire of Ashburton; thence generally northeasterly and generally southeasterly along boundaries of that Shire to the prolongation northeasterly of the northwestern side of First Avenue and thence southwesterly along that prolongation to the starting point."

Dated this 18th day of September 1990.

The Common Seal of the Shire of Ashburton was hereto affixed in the presence of—

E. G. ROBBINS, President.

L. A. VICARY, Shire Clerk.

Recommended-

GORDON HILL, Minister for Local Government.

Approved by His Excellency the Governor in Executive Council this 20th day of November 1990.

G. PEARCE, Clerk of the Council.

#### LG307

# LOCAL GOVERNMENT ACT 1960

The Municipality of the Shire of Denmark

By-laws relating to Depositing and Removal of Refuse, Rubbish and Disused Materials

In pursuance of the powers conferred upon it by the abovementioned Act and all other powers enabling it, the Council of the abovementioned Municipality hereby records having resolved on 27 February, 1990, to make and submit for confirmation by the Governor the following by-laws.

- 1. In these by-laws-
  - "Council" means the Council of the Municipality of the Shire of Denmark.
  - "District" means the area within the boundaries of the Municipality of the Shire of Denmark.
- 2. If there is—
  - (a) on any vacant land within the district any trees, scrub, undergrowth or rubbish; or
  - (b) on any land within the district any refuse, rubbish or disused material, whether of the same kind as, or a different kind from that here specified, which in the opinion of the Council is likely to affect adversely the value of adjoining property of the health, comfort or convenience of the inhabitants thereof;

the Council may cause a notice under the hand of the Shire Clerk to be served on the owner or occupier of such land requiring him, within the time specified in such notice to clear land of such trees, scrub, undergrowth, or remove such refuse, rubbish or disused material from such land.

- 3. Every owner or occupier of land upon whom a notice is served under By-law 2 of these by-laws shall comply with such notice within the time therein specified or in that time give satisfactory reason why the materials should be retained or be given extra time in which to comply.
- 4. If any owner or occupier does not within the required time, remove the refuse, rubbish or disused material specified in the notice served by the Council, the Council may, without payment of any compensation to the owner or occupier, in consequence of such action, cause it to be removed and disposed of. The costs thereof shall be at the expense of the owner or occupier upon whom notice was given any may be recovered by the Council in a Court of Competent Jurisdiction.

- 5. Any person committing an offence against these by-laws shall on conviction be liable to—  $\,$ 
  - (a) a maximum penalty of \$200; and
  - (b) a maximum daily penalty during the breach of \$20 per day.

The Common Seal of the Shire of Denmark was hereunto affixed in the presence of—

D. J. MORRELL, Shire President.P. DURTANOVICH, Shire Clerk.

Recommended-

GORDON HILL, Minister for Local Government.

Approved by His Excellency the Governor in Executive Council this 20th day of November, 1990.

G. PEARCE, Clerk of the Council.

#### LG308

## **CEMETERIES ACT 1986**

The Municipality of the Shire of Kojonup

By-laws Relating to the Kojonup Public Cemetery and Muradup Public Cemetery—Reserve 18715

In pursuance of the powers conferred upon it by the abovementioned Act and of all the other powers enabling it, the Council of the abovementioned Municipality hereby records having resolved on 24th September, 1990, to make and submit for confirmation by the Governor the following by-laws.

The by-laws made by the Shire of Kojonup relating to Kojonup Public Cemetery and Muradup Public Cemetery—Reserve 18715 published in the *Government Gazette* on 9 March 1972, 24 January 1975 and 8 May 1987 are hereby amended in the following manner—

- 1. Insert in the heading after 'Kojonup Public Cemetery', ",Boscabel Public Cemetery".
- 2. Delete "Cemeteries Act 1897" and "Cemeteries Act 1897-1957" wherever they occur in these by-laws and insert "Cemeteries Act 1986".
- 3. Delete "Trustee" and "Trustees" wherever they occur in these By-laws and substitute "Board".
- 4. Repeal the whole of by-law 2.
- 5. Delete the numeral "3" at the commencement of, and the word "Secretary" in by-law 3 and insert in lieu thereof "2" and "Secretary" respectively.
- 6. Delete the numeral "4" at the commencement of by-law 4 and insert in lieu thereof "3".
- 7. Delete the number "5" at the commencement of by-law 5 and insert in lieu thereof "4".
- 8. Insert the following by-law after by-law 4-
  - "5. The personal representative of a deceased person whose body has been cremated may make application to the Trustees in the form of Schedule "E" for permission for the ashes to be disposed of in the Cemetery and upon payment of a fee, the Trustees may grant permission for the ashes to be disposed of by any of the following methods—
    - (a) placement in the niche wall; or
    - (b) placement in a grave; or
    - (c) scattering to the winds."
- 9. Delete the word "twenty-four" where it occurs in by-law 6 and insert in lieu thereof "forty eight".
- 10. Delete the passage "of \$5.00" where it occurs in by-law 14.
- 11. Delete by-law 15 and insert in lieu thereof the following by-law—
  "Every funeral shall enter by the principal entrance and no vehicle except
  the hearse, mourning coaches and physically impaired people using wheel
  chairs (whether motorised or not) shall be permitted to enter the Cemeteries or stand opposite the entrance gate."

- 12. Delete by-law 19 and insert in lieu thereof the follow by-law—
  "No person shall permit a dog be in any of the Cemeteries. This by-law does not include bona fide guide or hearing dogs when accompanied by a trainer or a blind/deaf or partically blind/deaf person."
- Delete the passage "as prescribed in Schedule A" where it occurs in by-law 32.
- 14. Add the following sentence to by-law 35—
  "A person shall not carry out monumental works except in accordance with plans and specifications approved by the Trustees."
- 15. Delete the figure "\$10.00" where it occurs in by-law 37 and insert in lieu thereof "\$20".
- 16. Delete the passage "an annual fee as prescribed in Schedule "A" and insert in lieu thereof "a fee set by the Board", delete the passage "first day of July next following" and insert in lieu thereof "permit expires where they occur in by-law 44.
- 17. Delete the passage "laid down in Schedule "A"" where it occurs in by-law 47 and insert in lieu thereof "as set by the Board, or the Board may direct that the applicant arrange for a competent monumental mason to carry out such work".
- 18. Delete the word "soldiers" where it occurs in by-law 48 and insert in lieu thereof "members of the armed forces".
- 19. Insert the following by-law after by-law 48-
  - "49. The Board reserve the right to issue a special permit on payment of a fee, to a person (not being a licensed undertaker), to conduct a single interment in special circumstances approved by the Board.".
- 20. Delete the numeral "49." at the commencement of by-law 49 and insert in lieu thereof "50.", delete the word "soldier" and insert in lieu thereof "member of the armed forces".
- 21. Delete the numeral "50." at the commencement of by-law 50 and insert in lieu thereof "51.", delete the words "Ten Dollars" and "Two Dollars" where they occur and insert in lieu thereof "\$500" and "\$20" respectively.
- 22. Delete the numeral "51." at the commencement of by-law 51 and insert in lieu thereof "52.", delete the words "Ten Dollars" and insert in lieu thereof "\$500".
- 23. Delete the whole of "Schedule "A" ".
- 24. In Schedule B and C delete "50" wherever it occurs and substitute "25".
- 25. Insert after the word "ground" wherever it occurs in Schedule "B" and "C" the passage "/niche wall\*".
- 26. Insert at the base of Schedule "B" "C" "D" and "E" the passage—

  "\* Delete whichever is not applicable."
- 27. Insert in Schedule "D" after the word "Grave" and "land" wherever they occur the phrase "/niche wall\*", delete the word "denominational" and insert in lieu thereof the phrase "religious affiliation", after the word "coffin" add the passage "/casket\*" and after the word "ground", add the passage "/compartment\*".
- 28. Delete the words "What denomination" "Number of grave" "Name of Minister" "Size of grave" and "Depth of grave" where they occur in Schedule "E" and insert in lieu thereof "What religious affiliation" "Number of grave/niche compartment\*", "Name of Minister or person officiating", "Size of grave/niche wall compartment\*" and "Depth of grave (if applicable)." respectively.

Dated 24 September 1990.

The Common Seal of the Shire of Kojonup was hereunto affixed by authority of a resolution of Council in the presence of—

A. BILNEY, President. N. P. HARTLEY, Shire Clerk.

Recommended:

GORDON HILL, Minister for Local Government.

Approved by His Excellency the Governor in Executive Council this 20th day of November 1990.

G. PEARCE, Clerk of the Council.

## LG401

# Shire of Harvey

## RANGER

It is hereby notified for public information that Euan James Allott has been appointed as Ranger for the Shire of Harvey from 19 November 1990, for the purpose of control and supervision of the by-laws of the Council including:

- (a) "Ranger" and "Pound Keeper" under the Dog Act;
- (b) An authorised person under section 665 (b) of the Local Government Act (Litter Inspector);
- (c) A "Pound Keeper" and "Ranger" under section 450 of the Local Government Act;
- (d) To control and supervise various properties and reserves and other matters in which Council has an interest and which are covered by by-laws or other legislation;
- (e) Fire Control Officer under section 38 (1) of the Bush Fires Act.

KEITH J. LEECE, Shire Clerk.

#### LG402

## **DOG ACT 1976**

Shire of Woodanilling

It is hereby notified for public information that the following persons have been appointed under the provisions of the Dog Act 1976 for the Municipality of the Shire of Woodanilling:

Registration Officers

Authorised Officers

Mr N. Price

Mr G. Ninyette

Mrs G. Elphick

Mr N. Price

Mrs C. Richards

All previous appointments are hereby cancelled.

N. D. PRICE, Shire Clerk.

# LG403

# Town of Albany

It is hereby notified for public information that the appointment of Colin James Wheadon as an authorised officer under—

Council By-law (No. 20) Relating to Clearing of Land and Removal of Refuse, Rubbish and Disused Material;

is revoked, effective from 6 September 1990.

M. A. JORGENSEN, General Manager/Town Clerk.

# LG404

# Shire of Irwin

It is hereby notified for public information that Mr Raymond James Nokes has been appointed as Building Surveyor for the Shire of Irwin and is authorised for the following—

Local Government Act 1960 Shire By-laws & Regulations Dog Act 1976 Litter Act 1976

J. PICKERING, Shire Clerk.

## LG405

# SHIRE OF SERPENTINE-JARRAHDALE

# Acting Shire Clerk

It is hereby notified for public information that Robert Allan Gibb has been appointed Acting Shire Clerk from 31st December 1990 to 4th February 1991 inclusive during the absence of the Shire Clerk on annual leave.

NED FIMMANO, Shire Clerk.

LG406

# HEALTH ACT 1911

Shire of Esperance Loan

> Department of Local Government, Perth, 20 November 1990.

LG: ES 3-8.

It is hereby notified for public information that His Excellency the Governor has approved under the provisions of section 44 of the Health Act 1911, of the Shire of Esperance borrowing the sum of \$40 000 for the purpose of making a loan to the Esperance Community Nursing Home (Inc) to facilitate the construction of aged persons accommodation.

S. COLE, Director, Local Government Services.

LG407

# City of Bunbury

# Schedule of Amended Fees and Charges

# Aquatic Centres/Recreation Stadium/Squash Courts

Notice is hereby given that the following fees and charges were adopted by Council at its Meeting on 29th October 1990 and will come into effect as at 14th December 1990.

Aerobics		Gymnas	
	\$	14 days	
Aerobics	3.50	30 days	
Aerobics/Swim	4.50	60 days	68.00
Aerobics/Swim/Spa	5.00	90 days	
Concession		6 months	
10 concession tickets	39.00	12 months	
20 concession tickets		1 visit	
50 concession tickets		Appraisal only	16.50
		School Groups	1.20 each
Aquarol			
Aquarobics		Indoor Heat	ted Pool
Aquarobics/Spa	5.00	Adults	1.80
Concession		Children	1.80
10 concession tickets	30.00	Spectators	0.90
20 concession tickets	60.00	Scholars	
50 concession tickets	140.00	Asthma	
		Spa/Sauna	3.50
Babysit	ting	Aquarians	
1 child	1.00	Aquarians/Spa	
2 child	1.20	Solarium	
3 child	1.60	Solarium/Spa	
4 child	2.00	Concession	
Committee	Room	10 Tickets	16.20
	12.00 per hour	20 Tickets	30.60
	30.00 per 3 hours	50 Tickets	72.00
Thereafter		100 Tickets	135.00
Carpet E	-	Regional Equip	oment Pool
Per hour		Bar-B-Que	20.00 per day
	-	· ·	75.00 per week
Equipmen	t Hire		30.00 per weekend
Ball	1.20 (sell)	Back Packs	8.00 per day
Shoe/Racquet	1.50		15.00 per weekend
Chairs		Life Games	
Dais	12.00 per day		40.00 per weekend
Marquee		Canoes six	
1	50.00 per weekend	six	70.00 per weekend
Staging		1-5	18.00 per day
	100.00 complete	1-5	30.00 per weekend
Tressles		*	
Tables		Stadiu	
Table Tennis			\$ Levy
	25.00 per day	Seniors (15 years and	
	100.00 per week	over)	
	40.00 per weekend	Juniors	
Seating Modules		Spectators	1.20 0.50

City Manager/Town Clerk.

Stadium	\$ Levy
\$ Levy	Members
	9.00 a.m5.00 p.m 6.00 per hour
Scholars—	Members
hourly court hire—	5.00 p.m10.00 p.m. 7.50 per hour
6.00 a.m5.00 p.m 15.00 per hour Scholars—	Small Hall
hourly court hire—	
5.00 p.m9.00 p.m 22.00 per hour	18.00 per hour 35.00 per 3 hours
Badminton 6.00 per hour	Thereafter 10.00 per hour
Indoor Tennis 15.00 per hour	Thereaster 10.00 per mour
•	Swimming Lessons
Minimum Court Hire \$ Mon-Fri	Booking fee 10.00 per person
6.30 a.m5.00 p.m. 15.00 per hour	Mother and Baby (6 per
Mon-Fri	class) 3.00 per person
5.00 p.m10.00 p.m. 22.00 per hour	Strokers (3 per class) 5.00 per person
Sat-Sun	Private (1 per class) 8.00 per person
10.00 a.m5.00 p.m. 15.00 per hour	Outdoor Aquatic Centre
10 1 C	Adults 1.60
* Special court hire penalties will apply for	Children 1.60
courts used out of the normal operating hours.	Spectators 0.80
* Tournaments and Carnivals are to be negoti-	Scholars 1.00
ated with the Centre Manager.	Concession
	10 concession tickets 14.40
	20 concession tickets 27.20
Squash Courts	50 concession tickets 64.00
Mon-Fri	100 concession tickets . 120.00
9.00 a.m5.00 p.m 8.00 per hour	
Mon-Fri	Corporate Memberships
9.00 a.m5.00 p.m 4.50 per 30 mins.	4.50 each
Mon-Fri	free pool facilities
5.00 p.m10.00 p.m 10.00 per hour Mon-Fri	everything half price
5.00 p.m10.00 p.m 6.00 per 30 mins.	The Council reserves the right to alter or amend
Spectators 1.20	any of the above charges for any of its facilities,
•	depending upon individual circumstances, as it
Squash Club Flat court hire charge . 7.00 per hour	sees fit.
Juniors 1.50 each	V. S. SPALDING,
COO hour	City Manager/Town Clerk

LG501

# **BUSH FIRES ACT 1954**

or 6.00 per hour

Town of Port Hedland
FIREBREAK NOTICE—(SECTION 33)

Notice to all Owners and/or Occupiers of Land in the Town of Port Hedland

Pursuant to the powers contained in section 33 of the above Act, you are hereby required on or before 31 December 1990 and thereafter up to and including 31 August 1991 to have firebreaks clear of all inflammable material in accordance with the following—

- (a) Rural Lands—Being all land outside townsite and not being land held under pastoral lease. Fire breaks are required to be—
  - 1. No less than four (4) metres wide inside, along and within ten (10) metres of the external boundaries.
  - 2. Not less than two (2) metres wide within three (3) metres of the perimeter of all buildings and/or haystacks or groups of buildings.
- (b) Pastoral Lands—Being all land outside townsite held under pastoral lease. Firebreaks are required to be—

No less than two (2) metres wide and within three (3) metres of the perimeter of all buildings and/or haystacks or groups of buildings.

- (c) Townsite Land:
  - 1. Where the area of the land is two thousand (2 000) sqm or less, all inflammable material from the whole of the land is required to be removed.
  - 2. Where the area of land is greater than two thousand (2 000) sqm, a fire break of not less than two (2) metres in width, immediately surrounding any buildings or not less than two (2) metres wide inside along and within two (2) metres of the external boundaries of the land is required.
  - 3. Keep gardens free of unnecessary leaves and rubbish, and lop any trees that can endanger your house in the event of a fire.

- (d) Fuel Dumps and Depots-
  - Remove all inflammable material from all land where fuel drum ramps or dumps are located and where fuel drums whether containing fuel or not are stored to a distance of at least five (5) metres outside the perimeter of any drum, ramp or stack of drums.
- (e) The acts referred to in paragraphs a.—d. hereof must be performed to the satisfaction of any duly authorised officer of the Town of Port Hedland.
- (f) If it is considered impracticable for any reason to clear firebreaks or to remove inflammable material from the land as required by this Notice, you may apply to this Council or any duly authorised officer for permission to provide firebreak alternative positions or to take alternative action to abate fire hazards on the land.

The Fire Control Officers will commence inspection of firebreaks and fire hazards early in the season.

The penalty for failing to comply with this notice is a fine of four hundred (\$400) dollars, or a prescribed penalty of forty (\$40) dollars on service of an infringement notice and a person in default is also liable whether prosecuted or not to pay the cost of performing the work.

Dated 22 November 1990.

T. P. O'CONNOR, Town Clerk.

LG502

## **BUSH FIRES ACT 1954**

Shire of Pingelly

The following appointments are hereby notified for public information—

Chief Fire Control Officer-C. C. Page.

Deputy Chief Fire Control Officer-M. L. Poultney.

Fire Control Officers—R. H. Parsons, D. L. Blechynden, J. S. Watts, D. G. Corke, G. H. Giles, R. J. Marshall, N. Mitchell, P. S. Jas, K. H. Allen, D. D. Smith, P. L. Watts, R. L. Shaddick.

Fire Weather Officers-

Chief—M. L. Poultney. Deputy—R. H. Parsons.

Issue of Clover Burning Permits-G. H. Giles, J. S. Watts, R. H. Parsons, M. L. Poultney.

Dual Fire Control Officers-

Shire of Corrigin-R. Pridham, G. Cyprian.

Shire of Wickepin-A. Coxon.

Shire of Cuballing-I. L. Watts, B. Weatherhead.

All previous appointments are hereby cancelled.

N. MITCHELL, Shire Clerk.

LG901

## LOCAL GOVERNMENT ACT 1960

Shire of Busselton

NOTICE OF INTENTION TO BORROW

Proposed Loan (No. 168) of \$32 000

Pursuant to section 610 of the Local Government Act 1960, as amended, the Shire of Busselton hereby gives notice that it proposes to borrow \$32 000 by the sale of a debenture on the following terms and for the following purpose:

Term: \$32 000 repayable over a period of 10 years at the office of the Shire of Busselton by half-yearly instalments of principal and interest.

Purpose: Building extension to facilities occupied by the Busselton Netball Association.

Note: The loan will be self-supporting in that the Netball Association will meet the cost of Council's debt servicing.

The schedule required by section 609 of the Local Government Act 1960, as amended, for the above loan is available for inspection at the office of the Council during normal business hours for a period of thirty-five (35) days from the publication of this notice.

J. R. COOPER, Shire President.

I. W. STUBBS, Shire Clerk.

# MAIN ROADS

#### MA501

MRD 42-43-D

# MAIN ROADS ACT 1930; PUBLIC WORKS ACT 1902 NOTICE OF INTENTION TO TAKE OR RESUME LAND

The Minister for Works hereby gives notice, in accordance with the provisions of section 17 (2) of the Public Works Act 1902, that it is intended to take or resume under section 17 (1) of that Act the pieces or parcels of land described in the Schedule hereto and being all in the Denmark District, for the purpose of the following public works namely, widening of South Western Highway (270.11—273.10 SLK Section) and that the said pieces or parcels of land are marked off on Plan MRD WA 8901-10 which may be inspected at the office of the Commissioner of Main Roads, Waterloo Crescent, East Perth.

Sc	hed	lul	e

No	Owner or Reputed Owner	Occupier or Reputed Occupier	Description	Area (Approx)
1.	Annsborough Pty Ltd and Meedo Pty Ltd	Annsborough Pty Ltd and Meedo Pty Ltd	Portion of Hay Location 1592 and being part of the land com- prised in Certificate of Title Volume 1789 Folio 093.	1.220 ha
2.	Annsborough Pty Ltd	Annsborough Pty Ltd	Portion of Hay Location 1587 and being part of the land com- prised in Certificate of Title Volume 1335 Folio 244.	1.382 5 ha
3.	James Kimberley Barrow and Jeanette Heather Barrow	J. K. and J. H. Barrow	Portion of Hay Location 689 and being part of the land comprised in Certificate of Title Volume 1642 Folio 989.	2 920 m <sup>2</sup>
4.	James Kimberley Barrow and Jeanette Heather Barrow	J. K. and J. H. Barrow	Portion of Hay Location 690 and being part of the land comprised in Certificate of Title Volume 1643 Folio 301.	1.494 0 ha

Dated 21 November 1990.

J. F. ROSE, Acting Director Administration and Finance, Main Roads Department.

# MINES

# MN301

# EXPLOSIVES AND DANGEROUS GOODS ACT 1961

EXPLOSIVES AND DANGEROUS GOODS (AUTHORIZED EXPLOSIVES) AMENDMENT ORDER (No. 6) 1990

Made by His Excellency the Governor in Executive Council under section 14. Citation

1. This Order may be cited as the Explosives and Dangerous Goods (Authorized Explosives) Amendment Order (No. 6) 1990.

## Commencement

2. This Order shall take effect on and from the day on which notice of this Order is published in the *Government Gazette*.

# Principal Order varied

- 3. The Schedule to the Explosives and Dangerous Goods (Authorized Explosives) Order 1988\* is varied under the heading "Classification 1.1D" by—
  - (a) deleting the item commencing "(0041) Blastrite" and substituting the item following—
    - " (0241) Blastrite (TES) ... ... (ZZ) ";

and

- (b) inserting in its appropriate alphabetical position the following—
  - " (0241) Riogel 916 (ERT) ... ... (ZZ) ".

[\*Published in the Gazette of 13 May 1988 at pp. 1634-1640. For amendments to 15 August 1990 see page 227 of 1989 Index to Legislation of Western Australia and the Gazettes of 6 July, 27 July and 10 August 1990.]

By His Excellency's Command,

G. PEARCE, Clerk of the Council.

MN302

## **EXPLOSIVES AND DANGEROUS GOODS ACT 1961**

EXPLOSIVES AND DANGEROUS GOODS (AUTHORIZED EXPLOSIVES)

AMENDMENT ORDER (No. 8) 1990

Made by His Excellency the Governor in Executive Council under section 14.

1. This Order may be cited as the Explosives and Dangerous Goods (Authorized Explosives) Amendment Order (No. 8) 1990.

#### Commencement

2. This Order shall take effect on and from the day on which notice of this Order is published in the *Government Gazette*.

## Principal Order varied

- 3. The Schedule to the Explosives and Dangerous Goods (Authorized Explosives) Order 1988\* is varied under the heading "Classification 1.1D" by inserting in the appropriate alphabetical position in the Schedule the following—
  - " (0241) Riogel F (ERT) ... ... ... (ZZ) ".

[\*Published in the Gazette of 13 May 1988 at pp. 1634-1640. For amendments to 12 November 1990 see page 227 of 1989 Index to Legislation of Western Australia and the Gazettes of 6 July, 27 July, 10 August, 21 September, 5 October and 19 October 1990.]

By His Excellency's Command,

G. PEARCE, Clerk of the Council.

MN401

# PETROLEUM ACT 1967 SURRENDER OF EXPLORATION PERMIT EP 102

Department of Mines, Perth, 23 November 1990.

Made under the Petroleum Act 1967 of the State of Western Australia.

Notice is hereby given that I have this day registered the surrender of Kufpec Australia Pty Ltd, Australian Petroleum Development Pty Ltd, Yom Oil Limited, Ampol Exploration Limited, Whitestone Petroleum Australia Limited and AGL Petroleum Operations Pty Limited of Exploration Permit EP 102 to take effect, pursuant to section 89 (2) of the said Act on the date this notice appears in the Government Gazette.

IAN FRASER, Director Petroleum Division.

MN402

## PETROL ACT 1967

Section 30 (1)

# NOTICE OF INVITATION FOR APPLICATIONS FOR EXPLORATION PERMITS

Applications will be received until 4.00 p.m. on Friday, 25 January 1991 for grant of Exploration Permits in respect of the following areas and as shown on the plan published with this notice.

Area L90-8

Hamersley Range Map Sheet Block No. 6021 Assessed to contain 1 block

Area L90-9

Hamersley Range Map Sheet Block No. 5879 Assessed to contain 1 block

## Applications

Applications for the award of a permit over any of the above areas are required to be made in the approved manner, submitted in duplicate and should be accompanied by—

- (a) Details of-
  - (i) the applicant's assessment of the petroleum potential of the area, including a geological and geophysical review and technical assessment of the area, and the concepts underlying the proposed exploration programme;
  - (ii) the minimum work programme proposed for each of the five years, specifying the number of wells to be drilled, the line kilometres of seismic survey to be carried out and the estimated expenditure;
  - (iii) wells referred to in the work programme should not include development wells (the AAPG well classification scheme will be the basis of identification)

- (b) Particulars of-
  - (i) the technical qualifications of the applicant and of its employees;
  - (ii) the technical advice available to the applicant;
  - (iii) the financial resources available to the applicant, including evidence of the applicant's ability to fund the work programme proposed, and a copy of the latest annual report for each applicant company;
  - (iv) where relevant, the viability of the consortium lodging the application, including evidence that a satisfactory settlement has been, or can be, reached on a Joint Operating Agreement (a copy of Heads of Agreement dealing will generally suffice);
  - (v) the percentage participating interest of each party to the application; and
  - (vi) a single address for service of notices in respect of the application.
- (c) A fee of \$3 000 (non-refundable) made payable to the Department of Mines through an Australian bank or by bank cheque.
- (d) Such other information as the applicant wishes to be taken into account in consideration of the application.

Award of the permit will be based upon the adequacy of the work programme for the first two years of the permit term. The successful applicant will be required to fulfill the minimum commitment for each of those years without variation. This is known as the firm commitment phase, however, the balance of the programme can be negotiated according to the result of prior exploration.

Where applications are made for Area L90-8 in conjunction with Area T90-1 (see notice under the Petroleum (Submerged Lands) Act 1982 in this *Gazette*) by the same parties, consideration will be given to accommodating a single exploration programme over both areas.

Similarly where applications are made for Area L90-9 in conjunction with Area T90-2 (see notice under the Petroleum (Submerged Lands) Act 1982 in this Gazette) by the same parties, consideration will be given to accommodating a single exploration programme over both areas.

Applications made on the approved form are to be addressed to-

The Director Petroleum Division Department of Mines Mineral House, 100 Plain Street East Perth, Western Australia 6004 Telephone (09) 222 3273 Facsimile (09) 222 3515

Enquiries concerning the availability of the relevant basic exploration data should be addressed as follows—

(a) For microfilm data information to-

The Librarian
Geological Survey Division
Department of Mines
Mineral House, 100 Plain Street
East Perth, Western Australia 6004
Telephone (09) 222 3165
Facsimile (09) 222 3633

(b) For full scale data to-

Petroleum Information Energy Services 180 Stirling Highway Claremont, Western Australia 6010 Telephone (09) 389 8499 Facsimile (09) 389 8243

# PETROL (SUBMERGED LANDS) ACT 1982

Section 20 (1)

# NOTICE OF INVITATION FOR APPLICATIONS FOR EXPLORATION PERMITS

Applications will be received until 4.00 p.m. on Friday, 25 January 1991 for grant of Exploration Permits in respect of the following areas and as shown on the plan published with this notice.

Area T90-l

Hamersley Range Map Sheet

Block No. 5949T Block No. 6020T Block No. 6021T

Assessed to contain 3 blocks

Area T90-2 Hamersley Range Map Sheet

Block No. 5807T Block No. 5878T Block No. 5879T

Assessed to contain 3 blocks

## Applications

Applications for the award of a permit over any of the above areas are required to be made in the approved manner, submitted in duplicate and should be accompanied by—

#### (a) Details of-

- (i) the applicant's assessment of the petroleum potential of the area, including a geological and geophysical review and technical assessment of the area, and the concepts underlying the proposed exploration programme;
- (ii) the minimum work programmed proposed for each of five years, specifying the number of wells to be drilled, the line kilometres of seismic survey to be carried out and the estimated expenditure;
- (iii) wells referred to in the work programme should not include development wells (the AAPG well classification scheme will be the basis of identification).

#### (b) Particulars of-

- (i) the technical qualifications of the applicant and of its employees;
- (ii) the technical advice available to the applicant;
- (iii) the financial resources available to the applicant, including evidence of the applicant's ability to fund the work programme proposed, and a copy of the latest annual report for each applicant company;
- (iv) where relevant, the viability of the consortium lodging the application, including evidence that a satisfactory settlement has been, or can be, reached on a Joint Operating Agreement (a copy of a Heads of Agreement dealing will generally suffice);
- (v) the percentage participating interest of each party to the application; and
- (vi) a single address for service of notices in respect of the application.
- (c) A fee of \$3 000 (non-refundable) made payable to the Department of Mines through an Australian bank or by bank cheque.
- (d) Such other information as the applicant wishes to be taken into account in consideration of the application.

Award of the permit will be based upon the adequacy of the work programme for the first two years of the permit term. The successful applicant will be required to fulfill the minimum commitment for each of those years without variation. This is known as the firm commitment phase, however, the balance of the programme can be negotiated according to the result of prior exploration.

Where applications are made for Area T90-1 in conjunction with Area L90-8 (see notice under the Petroleum Act 1967 in this *Gazette*) by the same parties, consideration will be given to accommodating a single exploration program over both areas.

Similarly where applications are made for Area T90-2 in conjunction with Area L90-9 (see Notice under the Petroleum Act 1967 in this *Gazette*) by the same parties, consideration will be given to accommodating a single exploration program over both areas.

Applications made on the approved form are to be addressed to-

The Director
Petroleum Division
Department of Mines
Mineral House, 100 Plain Street
East Perth, Western Australia 6004
Telephone (09) 222 3273
Facsimile (09) 222 3515

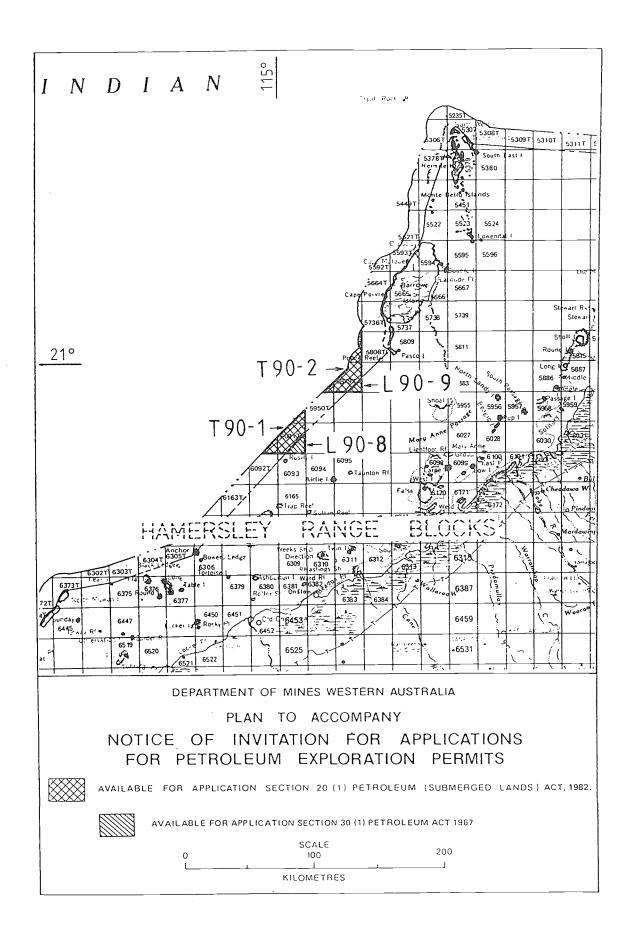
Enquiries concerning the availability of the relevant basic exploration data should be addressed as follows—

(a) For microfilm data information to-

The Librarian Geological Survey Division Department of Mines Mineral House, 100 Plain Street East Perth, Western Australia 6004 Telephone (09) 222 3165 Facsimile (09) 222 3633

(b) For full scale data to-

Petroleum Information Energy Services 180 Stirling Highway Claremont, Western Australia 6010 Telephone (09) 389 8499 Facsimile (09) 389 8243



MN403

# COMMONWEALTH OF AUSTRALIA PETROLEUM (SUBMERGED LANDS) ACT 1967

# NOTICE OF INVITATION FOR APPLICATIONS FOR EXPLORATION PERMITS

I, Jeffrey Phillip Carr, the Designated Authority for and on behalf of the Commonwealth-Western Australia Offshore Petroleum Joint Authority acting pursuant to section 20 (1) of the Petroleum (Submerged Lands) Act 1967, of the Commonwealth of Australia, hereby invite applications for the grant of exploration permits in respect of the following blocks within the areas as described in the following schedule and as shown on the plan published in this notice.

## Schedule

(The references hereunder are to the names of map sheets of the 1:1,000,000 series and to the number of the graticular sections shown thereon)

**BLOCK DESCRIPTIONS** 

AREA W90-8

Map Sheet SI-50 (Albany)

Block No.	Block No.	Block No.	Block No
586	587	588	589
590	591	592	593
594	595	657	658
659	660	661	662
663	664	665	666
667	729	730	731
732	733	734	735
736	737	738	739
740	801	802	803
804	805	806	807
808	809	810	811
812	873	874	875
876	877	878	879
880	881	882	883
884	946	947	948
949	950	951	952
953	954	955	956
1019	1020	1021	1022
1023	1024	1025	1026
1027	1028	1092	1093
1094	1095	1096	1097
1098	1099	1100	1165
1166	1167	1168	1169
1170	1171	1237	1238
1239	1240	1241	1242
1243	1309	1310	1311
1312	1313	1314	1382
1383	1384		

Assessed to contain 110 blocks

AREA W90-9

Map Sheet SH-50 (Perth)

Block No.	Block No.	Block No.	Block No.
1951	1952	1953	1954
1955	1956	2023	2024
2025	2026	2027	2028
2095	2096	2097	2098
2099	2100	2168	2169
2170	2171	2172	2240
2241	2242	2243	2244
2245	2313	2314	2315
2316	2317	2318	2385
2386	2387	2388	2389
2390	2457	2458	2459
2460	2461	2462	2463
2529	2530	2531	2532
2533	2534	2535	2536
2602	2603	2604	2605
2606	2607	2608	2674
2675	2676	2677	2678
2679	2680	2747	2748
2749	2750	2751	2752
2753			

Assessed to contain 77 blocks

## AREA W90-10

Map Sheet SH-50 (Perth)

Block No.	Block No.	Block No.	Block No.
1298	1299	1300	1301
1370	1371	1372	1373
1374	1375	1376	1377
1378	1379	1380	1443
1444	1445	1446	1447
1448	1449	1450	1451
1515	1516	1517	1518
1519	1520	1521	1522
1523	1588	1589	1590
1591	1592	1593	1594
1595	1596	1661	1662
1663	1664	1665	1666
1667	1668	1733	1734
1735	1736	1737	1738
1739	1806	1807	1808
1809	1810	1811	1879
1880	1881	1882	1883
1884			

Assess to contain 69 blocks

## AREA W90-11

Map Sheet SH-49 (Abrolhos)

Block No.	Block No.	Block No.	Block No.
935 1079	936 1080	$1007 \\ 1152$	$1008 \\ 1224$
Map Sheet SH-50 (Per	th)		
Block No.	Block No.	Block No.	Block No.
865	866	867	868
869	870	871	872
873	874	937	938
939	940	941	942
943	944	945	946
1009	1010	1011	1012
1013	1014	1015	1016
1017	1018	1019	1081
1082	1083	1084	1085
1086	1087	1088	1089
1090	1091	1153	1154
1155	1156	1157	1158
1159	1160	1161	1162
1163	1225	1226	1227
1228	1229	1230	1231
1232	1233	1234	1235
1236	1302	1303	1304
1305	1306	1307	1308

Assessed to contain 80 blocks

# AREA W90-12

I hereby direct that subsection (3) of section 21 of the Act under which this instrument is made does not apply to or in relation to applications made in response to the invitation in respect to Area W90-12.

Map Sheet SH-49 (Abrolhos)

Block No.	Block No.	Block No.	Block No.
279	280	281	282
283	284	285	286
287	288	352	353
354	355	357	358
359	360	424	425
426	427	428	431
432	497	498	499
500	503	504	570
571	572	573	576
643	644	645	648
716	717	788	789
790	861	862	863
934			

Map Sheet SH-50 (Perth)			
Block No.	Block No.	Block No.	Block No.
217	218	219	220
289	290	291	292
293	$\begin{array}{c} 361 \\ 365 \end{array}$	$\begin{array}{c} 362 \\ 366 \end{array}$	$\frac{363}{433}$
$\begin{array}{c} 364 \\ 434 \end{array}$	365 435	436	437
438	439	505	506
507	508	509	510 570
511 580	577 581	578 582	579 583
649	650	651	652
653	654	655	721
$722 \\ 726$	$\begin{array}{c} 723 \\ 727 \end{array}$	$724 \\ 728$	$725 \\ 793$
794	795	796	797
798	799	800	801
Assessed to contain 109 block	ks		
AREA W90-13			
Map Sheet SG-49 (Carna		D1 1 37	D1 1 17
Block No.	Block No.	Block No.	Block No.
$3230 \\ 3234$	$\frac{3231}{3235}$	3232 3236	$\frac{3233}{3237}$
3234 3238	3239	3240	3302
3303	3304	3305	3306
3307	$\frac{3308}{3312}$	$\frac{3309}{3374}$	3310 3375
3311 3376	3377	3378	3379
3380	3381	3382	3383
3384	3447	3448	$3449 \\ 3453$
3450 3454	$\frac{3451}{3455}$	$\frac{3452}{3456}$	3403
Map Sheet SG-50 (Meek			
Block No.	Block No.	Block No.	Block No.
3169	3170	3241	3313
3385	3386		
Map Sheet SH-49 (Abro			<b></b>
Block No.	Block No.	Block No.	Block No.
64 68	65 69	66 70	67 71
72	136	137	138
139	140	141	142
143	144	$\frac{209}{213}$	$\begin{array}{c} 210 \\ 214 \end{array}$
$   \begin{array}{c}     211 \\     215   \end{array} $	$\begin{array}{c} 212 \\ 216 \end{array}$	210	214
Map Sheet SH-50 (Perth			
Block No.	Block No.	Block No.	Block No.
1	2	73	74
145	146	147	
Assessed to contain 82 block	S		
AREA W90-14			
Map Sheet SG-49 (Carn		DI LAY	DladaNa
Block No.	Block No.	Block No.	Block No.
$2721 \\ 2725$	$2722 \\ 2726$	$2723 \\ 2727$	$2724 \\ 2728$
2729	2730	2731	3732
2733	2734	2735	2793
2794	$2795 \\ 2799$	$2796 \\ 2800$	$2797 \\ 2801$
$2798 \\ 2802$	2803	2804	2805
2806	2807	2865	2866
2867 2871	$2868 \\ 2872$	$2869 \\ 2873$	$2870 \\ 2874$
$2871 \\ 2875$	2876	2877	2878
2879	2880	2938	2939
2940	2941	2942	2943

				<u> </u>
	Block No.	Block No.	Block No.	Block No.
	2944	2945	2946	2947
	2948	2949	2950	2951
	2952	3011	3012	3013
	3014	3015	3016	3017
	3018	3019	3020	3021
	$\frac{3022}{3085}$	3023 3086	3024 3087	3084 3088
	3089	3090	3091	3092
	3093	3094	3095	3096
	3157	3158	3159	3160
	3161	3162	3163	3164
Man Cha	3165	3166	3167	3168
map one	et SG-50 (Meel Block No.	Block No.	Dlook No	Dia I M.
			Block No.	Block No.
Assessed to a	2953 ontain 104 blo	3025	3097	3098
Assessed to t	ontain 104 bio	CKS		
AREA W90-1	-	,		
Map She	et SG-49 (Carr		D	
	Block No.	Block No.	Block No.	Block No.
	3365	3366	3367	3368
	3369	3370	3371	3372
	3373	3438	3439	3440
	$\frac{3441}{3445}$	3442 3446	3443	3444
Map She	et SH-49 (Abro	olhos)		
	Block No.	Block No.	Block No.	Block No.
	54	55	56	57
	58	59	60	61
	62	63	127	128
	129	130	131	132
	$\begin{array}{c} 133 \\ 200 \end{array}$	134 201	$\begin{array}{c} 135 \\ 202 \end{array}$	199
	204	205	202	$\begin{array}{c} 203 \\ 207 \end{array}$
	208	271	$\frac{270}{272}$	273
	274	275	276	$\overline{277}$
	278	343	344	345
	346	347	348	349
	$\begin{array}{c} 350 \\ 418 \end{array}$	351 419	416	417
	$\begin{array}{c} 418 \\ 422 \end{array}$	423	$\begin{array}{c} 420 \\ 489 \end{array}$	421 490
	491	492	493	494
	495	496	562	563
	564	565	566	567
	568	569	636	637
	638	639	640	641
	$642\\714$	711 715	712	713
	786	787	784 857	785 858
	859	860	929	930
	931	932	933	1001
	701			
	1002	1003	1004	1005
	$\frac{1002}{1006}$	$\frac{1003}{1074}$	1075	1005 1076
	1002 1006 1077	1003 1074 1078	1075 1146	$\begin{array}{c} 1076 \\ 1147 \end{array}$
	1002 1006 1077 1148	1003 1074 1078 1149	1075 1146 1150	1076 1147 1151
	1002 1006 1077 1148 1219	1003 1074 1078 1149 1220	1075 1146 1150 1221	1076 1147 1151 1222
	1002 1006 1077 1148 1219 1223	1003 1074 1078 1149 1220 1292	1075 1146 1150 1221 1293	1076 1147 1151 1222 1294
	1002 1006 1077 1148 1219 1223 1295	1003 1074 1078 1149 1220 1292 1296	1075 1146 1150 1221 1293 1364	1076 1147 1151 1222 1294 1365
	1002 1006 1077 1148 1219 1223	1003 1074 1078 1149 1220 1292	1075 1146 1150 1221 1293	1076 1147 1151 1222 1294 1365 1437
	1002 1006 1077 1148 1219 1223 1295 1366	1003 1074 1078 1149 1220 1292 1296 1367	1075 1146 1150 1221 1293 1364 1368	1076 1147 1151 1222 1294 1365
Map Shee	1002 1006 1077 1148 1219 1223 1295 1366 1438 1512 et SH-50 (Pertl	1003 1074 1078 1149 1220 1292 1296 1367 1439 1584	1075 1146 1150 1221 1293 1364 1368 1440	1076 1147 1151 1222 1294 1365 1437 1511
Map Shee	1002 1006 1077 1148 1219 1223 1295 1366 1438 1512 et SH-50 (Perth	1003 1074 1078 1149 1220 1292 1296 1367 1439 1584	1075 1146 1150 1221 1293 1364 1368 1440	1076 1147 1151 1222 1294 1365 1437 1511
Map Shee	1002 1006 1077 1148 1219 1223 1295 1366 1438 1512 et SH-50 (Perti	1003 1074 1078 1149 1220 1292 1296 1367 1439 1584	1075 1146 1150 1221 1293 1364 1368 1440 Block No.	1076 1147 1151 1222 1294 1365 1437 1511 Block No.
Map Shee	1002 1006 1077 1148 1219 1223 1295 1366 1438 1512 et SH-50 (Perth	1003 1074 1078 1149 1220 1292 1296 1367 1439 1584	1075 1146 1150 1221 1293 1364 1368 1440	1076 1147 1151 1222 1294 1365 1437 1511

Assessed to contain 165 blocks

AREA W90-16

Map Sheet SG-49 (Carnarvon)

5G-49 (Cari		D11 M.	Dlask No
Block No.	Block No.	Block No.	Block No.
2055	2056	2057	2058
2059	2060	2061	2062
2063	2064	2065	2066
2067	2068	2069	2127
2128	2129	2130	2131
2132	2133	2134	2135
2136	2137	2138	2139
2140	2141	2200	2201
2202	2203	2204	2205
2206	2207	2208	2209
2210	2211	2212	2213
2214	2272	2273	2274
2275	2276	2277	2278
2279	2280	2281	2282
2283	2284	2285	2286
2345	2346	2347	2348
2349	2350	2351	2352
2353	2354	2355	2356
2357	2358	2418	2419
2420	2421	2422	2423
2424	2425	2426	2427
2428	2429	2430	2431
2491	2492	2493	2494
2495	2496	2497	2498
2499	2500	2501	2502
2503	2564	2565	2566
2567	2568	2569	2570
2571	2572	2573	2574
2575	2637	2638	2639
2640	2641	2642	2643
3644	2645	2646	2647
2710	2711	2712	2713
2714	2715	2716	2717
2718	2719	2720	2783
2784	2785	2786	2787
2788	2789	2790	2791
2792	2855	2856	2857
2858	2859	2860	2861
2862	2863	2864	2928
2929	2930	2931	2932
2933	2934	2935	2936
2937	3001	3002	3003
3004	3005	3006	3007
3008	3009	3010	3074
3075	3076	3077	3078
3079	3080	3081	3082
3083	3147	3148	3149
3150	3151	3152	3153
3154	3155	3156	3220
3221	3222	3223	3224
3225	3226	3227	3228
3229	3292	3293	3294
3295	3296	3297	3298
3299	3300	3301	

Assessed to contain 215 blocks

AREA W90-17

Map Sheet SF-49 (Cardabia)

abia		
Block No.	Block No.	Block No.
3154	3155	3156
3158	3159	3160
3162	3263	3164
3226	3227	3228
3230	3231	3232
3234	3235	3297
3299	3300	3301
3303	3304	3305
3369	3370	3371
	Block No. 3154 3158 3162 3226 3230 3234 3299 3303	Block No.       Block No.         3154       3155         3158       3159         3162       3263         3226       3227         3230       3231         3234       3235         3299       3300         3303       3304

Block No.	Block No.	Block No.	Block No.
3372	3373	3374	3375
3376	3377	3378	3441
3442	3443	3444	3445
3446	3447	3448	3449
Map Sheet SG-49 (Carn	arvon)		
Block No.	Block No.	Block No.	Block No.
57	58	59	60
61	62	63	64
65			

Assessed to contain 61 blocks

# AREA W90-18

Map Sheet SD-51 (Brunswick Bay)

Block No.	Block No.	Block No.	Block No.
279	280	350	351
352	422	423	424
493	494	495	496
564	565	566	567
568	636	637	638
639	640	707	708
709	710	711	712
778	779	780	781
782	783	784	850
851	852	853	854
855	856	921	922
923	924	925	926
927	928	992	993
994	995	996	997
998	999	1000	1063
1064	1065	1066	1067
1068	1069	1070	1071
1072	1131	1132	1133
1134	1135	1136	1137
1138	1139	1140	1203
1204	1205	1206	1207
1208	1209	1210	1211
1212	1275	1276	1277
1278	1279	1280	1281
1282	1347	1348	1349
1350	1351	1352	1353
1354	1419	1420	1421
1422	1423	1424	1491
1492	1493	1494	1563
1564			

Assessed to contain 117 blocks

# AREA W90-19

Map Sheet SD-51 (Brunswick Bay)

	<i>y</i> .		
Block No.	Block No.	Block No.	Block No.
281	282	283	284
353	354	355	356
357	425	426	427
428	429	430	497
498	499	500	501
502	569	570	571
572	573	574	641
642	643	644	645
646	713	714	715
716	717	718	785
786	787	788	789
790	857	858	859
860	861	862	929
930	931	932	933
934	1001	1002	1003
1004	1005	1006	1073
1074	1075	1076	1077
1078			

Assessed to contain 69 blocks

#### AREA W90-20

Map	Sheet	SD-51	(Brunswick	Bay)
-----	-------	-------	------------	------

Block No.	Block No.	Block No.	Block No.
431 575	432 576	503 647	504 648
719	720	791	792
863	864	935	936
1007	1008	1079	1080

Map Sheet SD-52 (Darwin)

t SD-02 (Dar)	W 111)		
Block No.	Block No.	Block No.	Block No.
361	362	363	364
365	366	433	434
435	436	437	438
505	506	507	508
509	510	577	578
579	580	581	582
649	650	651	652
653	654	721	722
723	724	725	726
793	794	795	796
797	798	865	866
867	868	869	870
937	938	939	940
941	942	1009	1010
1011	1012	1013	1014

Assessed to contain 80 blocks

## APPLICATIONS FOR AREAS W90-8 TO W90-20

Applications for the award of a permit over the above areas W90-8 to W90-20 are required to be made in the approved manner, submitted in duplicate and should be accompanied by—

## (a) Details of-

- (i) the applicant's assessment of the petroleum potential of the area, including a geological and geophysical review and technical assessment of the area, and the concepts underlying the proposed exploration program.
- (ii) the applicant's minimum guaranteed proposal (in terms of operational activity and indicative minimum expenditure) for data evaluation, seismic surveying activities and exploration wells to be drilled, on the basis that none of the wells drilled encounters significant hydrocarbons, for each year of the first three years of the permit term. This proposal, to be known as the minimum guaranteed "dry hole" work program, should only include work expected to involve a substantial exploration component—appraisal work should not be included;
- (iii) the applicant's proposal (in terms of operational activity and indicative minimum expenditure) for data evaluation, seismic surveying activities and exploration wells to be drilled, for each of the remaining three years of the permit term. This proposal, to be known as the 'secondary' work program, should only include work expected to involve a substantial exploration component—appraisal work should not be included.

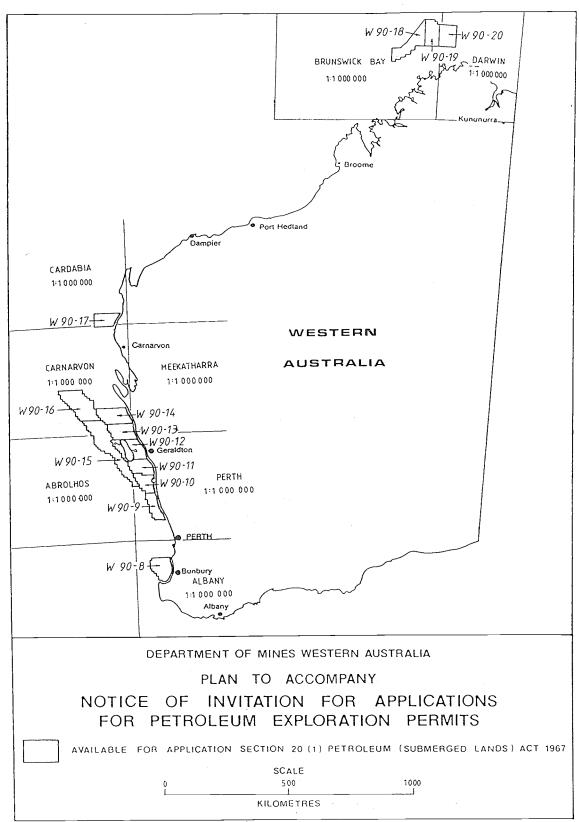
# (b) Particulars of—

- (i) the technical qualifications of the applicant and of its employees;
- (ii) the technical advice available to the applicant;
- (iii) the financial resources available to the applicant, including evidence of the applicant's ability to fund the work program proposed, a statement of other exploration plans and commitments over the next six years, and a copy of the latest annual report for each applicant company;
- (iv) where relevant, the viability of the consortium lodging the application, including evidence that a satisfactory settlement has been, or can be, reached on a Joint Operating Agreement (a copy of a Heads of Agreement dealing will generally suffice);
- (v) the percentage participating interest of each party to the application; and
- (vi) the business address for service of notices in respect of each applicant.
- (c) Such other information as the applicant wishes to be taken into account in consideration of the application including, for example, past performance in offshore exploration either in Australia or overseas; past performance and future intentions as to the sourcing of goods and services to be used in operations; evidence of recent willingness to apply for "frontier" exploration areas, such as previously unavailable areas, deeper water prospects, hostile environments; proposals to improve technical capabilities through research to be undertaken in Australia or overseas, and, in the case of foreign companies, proposals to transfer technology and skills to Australians.

(d) A fee of \$3 000, (non refundable) payable to the Commonwealth of Australia through an Australian bank or by bank cheque, is required for each area (see section 21 (1) (f) of the Petroleum (Submerged Lands) Act 1967).

Further details of the modified work program bidding system outlined above, including the criteria for assessment of applications and the conditions to apply following the award of a permit, are available from the Director, Petroleum Division, Department of Mines in Perth and from the Petroleum Division, Department of Primary Industries and Energy in Canberra.

It should be noted that any income derived in the future from the recovery of petroleum from these areas will be subject to the Commonwealth Government's Resources Rent Tax.



Applications together with relevant data should be submitted in the following manner to-

Director Petroleum Division Department of Mines Mineral House, 100 Plain Street Perth Western Australia 6004 Telephone (09) 222 3273 Facsimile (09) 222 3515

before 4.00 pm Friday, 12 April 1991-

- in an envelope or package clearly marked "Application for Area ... Commercial-in-Confidence" enclose two copies of the application, supporting material and the application fee for each area;
- the application should be sealed and marked as described above, then enclosed in a plain covering envelope or package and delivered by hand or posted to the above address.

Enquiries concerning the availability of the relevant basic exploration data should be addressed as follows-

(a) For microfilm data and information to—

The Librarian Geological Survey Division Department of Mines Mineral House, 100 Plain Street Perth Western Australia 6004 Telephone (09) 222 3265 Facsimile (09) 222 3633

(b) For full scale data to-

Petroleum Information Energy Services 180 Stirling Highway Claremont Western Australia 6010 Telephone (09) 389 8499 Facsimile (09) 389 8243

Made under the Petroleum (Submerged Lands) Act 1967 of the Commonwealth of Australia.

JEFFREY PHILLIP CARR.

Designated Authority for and on behalf of the Commonwealth-Western Australian Offshore Petroleum Joint Authority.

MN404

# MINING ACT 1978

## INSTRUMENT OF EXEMPTION OF CROWN LAND

The Minister for Mines pursuant to the powers conferred on him by section 19 of the Mining Act 1978, hereby gives notice that all areas of Crown Land described hereunder (not being Crown Land that is the subject of a mining tenement or an application therefor) are exempt from Divisions 1-5 of Part IV of the Mining Act 1978.

## Schedule

## West Pilbara Mineral Field

The starting point is situated 1.25 km on a bearing of 296°30' from control point DM15 and being the most northern point of this area.

Thence 3 km at a bearing of 120°19'14"

Thence 2.5 km at a bearing of 210°19′14″.

Thence 3 km at a bearing of 300°19′14″ along northern boundary of ML 4<sup>SA</sup> section 3. Thence 2.5 km at bearing of 30°19′14″ back to the starting point.

Approx. Area = 7.5 km<sup>2</sup>. Public Plan: Mt Lionel 1:100 000.

Dated this 14th day of November 1990.

MN405

#### MINING ACT 1978

Department of Mines, Perth WA 6000.

I hereby declare in accordance with the provisions of sections 96A (1) and 97 (1) of the Mining Act 1978 that the undermentioned mining tenements are forfeited for breach of covenant viz.; non-payment of rent.

JEFF CARR, Minister for Mines.

# Number; Holder; Mineral Field. EXPLORATION LICENCES

24/47—Dalla-Costa, Melville Raymond; Broad Arrow.

28/280—Lee, Raymond Sydney; Mulcahy, Francis Joseph; Tucker, Robert; N.E. Coolgardie. 39/205—Charter Union Gold NL; Mt Margaret.

39/233-Biggs, Glen Neil; McKnight, Russell Geoffrey; Sullivan, James Noel; Williams, Thomas Geoffrey; Mt Margaret.

45/745—Bamboo Gold Mines NL; Haoma North West NL; Kitchener Mining NL; Pilbara.

45/776—Dowling, John Francis; Locsei, Janos; Wanless, Robert James; Pilbara.

52/358—Peregrine Resources Pty Ltd; Peak Hill. 52/359—Peregrine Resources Pty Ltd; Peak Hill.

53/174—Lion Exploration NL; East Murchison.

58/89—Kirke Prospecting Pty Ltd; Murchison.

70/562-Domican Nominees Pty Ltd; Elsbury, Charles Michael; English, Ramon Lawrence; Vost, Collin; South West.

80/1115-MacDonald, Stanley Allan; Windale Nominees Pty Ltd; Kimberley.

## MINING LEASES

15/69—Ellery, Murray Wayne; Coolgardie.

15/373-Lubbock Nominees Pty Ltd; Coolgardie.

15/374—Lubbock Nominees Pty Ltd; Coolgardie.

20/57—Nil Desperandum Prospecting NL; Murchison. 21/22—Johnson, Graham Ross; Murchison.

24/139—Antico Mines NL; Broad Arrow.

27/119—City Resources (WA) Pty Ltd; N.E. Coolgardie. 27/120—City Resources (WA) Pty Ltd; N.E. Coolgardie.

27/121—City Resources (WA) Pty Ltd; N.E. Coolgardie.

28/65—Freeport of Australia Inc.; N.E. Coolgardie.

38/105—Gindalbie Mining NL; Mt Margaret.

45/251—Racomea Pty Ltd; Pilbara.

45/252—Great Victoria Gold Ltd; Pilbara.

45/332—Drexler, Bruno Edward; Pilbara. 45/437—Gallon, Michael John; James, Terence; Knubel, Heinz; Pilbara.

45/439—Blunt, Kevin James; Pilbara.

47/118—Golden Eagle Mines NL; West Pilbara. 57/148—Black Horse Mining NL; Gardner, Robert Charles; East Murchison.

59/149—Markham, Kenneth Anthony; Mullins, Anthony; Mullins, Brian Charles; Yalgoo.

## GENERAL PURPOSE LEASE

45/26—Blunt, Kevin James; Pilbara.

## **MN406**

## MINING ACT 1978

## NOTICE OF APPLICATION FOR AN ORDER FOR FORFEITURE

Department of Mines, Leonora, 23 November 1990.

In accordance with Regulation 49 (2) (c) of the Mining Act 1978, notice is hereby given that the following licences are liable to forfeiture under the provisions of section 96 (1) (a) for breach of covenant, viz. non-payment of rent.

C. D. ROBERTS, Warden.

To be heard in the Warden's Court at Leonora on 18 December 1990.

EAST MURCHISON MINERAL FIELD

Lawlers District Miscellaneous Licence

L 36/36—Muhs, William James.

#### EAST MURCHISON MINERAL FIELD

Lawlers District

Prospecting Licences

P 36/532—Cottee, Donald James; Cottee, Raymond Michael.

P 36/533—Cottee, Donald James; Cottee, Raymond Michael.

#### MOUNT MARGARET MINERAL FIELD

Mount Malcolm District

Prospecting Licences

P 37/3472—Johnson, Chad Graeme, Johnson, Neale Graeme.

## MOUNT MARGARET MINERAL FIELD

Mount Margaret District

Prospecting Licences

P 38/811—Bond, Roland Leslie Norman.

P 38/873—Smith, Raymond Lovi.

P 38/902—Crosse, Raymond Charles; Crosse, Raymond Stanley; Holmes, Harry Percival; Roberts, Brian Thomas.

P 38/2014—McKnight, Russell Geoffrey.

P 38/2016—Booth, Gregory James.

P 38/2027—Australasian Gold Mines NL.

P 38/2028—Australasian Gold Mines NL.

# MOUNT MARGARET MINERAL FIELD

Mount Morgans District

# Prospecting Licences

P 39/1074—Glomer Mining Pty Ltd.

P 39/1075—Glomer Mining Pty Ltd.

P 39/1076—Glomer Mining Pty Ltd. P 39/1081—Glomer Mining Pty Ltd. P 39/1082—Glomer Mining Pty Ltd.

P 39/1083—Glomer Mining Pty Ltd. P 39/1606—Tyson Resources Ltd.

P 39/2260—Dixon, Trevor John; McKnight, Russell Geoffrey.

# OCCUPATIONAL HEALTH SAFETY AND WELFARE

## OA301

# OCCUPATIONAL HEALTH, SAFETY AND WELFARE ACT 1984 OCCUPATIONAL HEALTH, SAFETY AND WELFARE AMENDMENT REGULATIONS (No. 4) 1990

Made by His Excellency the Governor in Executive Council.

## Citation

1. These regulations may be cited as the Occupational Health, Safety and Welfare Amendment Regulations (No. 4) 1990.

# Principal regulations

2. In these regulations the Occupational Health, Safety and Welfare Regulations 1988\* are referred to as the principal regulations.

[\*Published in the Gazette of 16 September 1988 at pp. 3767-3910. For amendments to 25 October 1990 see p. 313 of 1989 Index to Legislation of Western Australia and Gazettes of 6 July 1990 at pp. 3301-3 and 12 October 1990 at p. 5213.]

# Regulation 103 amended

- 3. Regulation 103 of the principal regulations is amended in subregulation (1)—
  - (a) by deleting the definition of "classified plant" and substituting the following definition-
    - " "classified plant" means designated plant specified in Part A of Schedule 4 other than plant included in any of the exceptions in regulation 612A; '
  - (b) in the definition of "crane"-
    - (i) by inserting before "equipped" the following
      - of a designed lifting capacity exceeding one tonne that is ";

- (ii) by inserting before paragraph (a) the following paragraph—
  - " (aa) an earth-moving machine or other structure that is equipped with a boom, jib or hook, even though it may not be principally designed for lifting a freely suspended load; and
- (iii) by deleting paragraph (e);
- (c) in the definition of "designated plant", by deleting paragraph (a); and
- (d) by deleting the definition of "lift".

# Regulation 505 amended

- 4. Regulation 505 of the principal regulations is amended in subregulation (1) by deleting "shall" and substituting the following—
  - " commits an offence if he does not ".

# Regulation 506 amended

- 5. Regulation 506 of the principal regulations is amended by inserting after subregulation (1) the following subregulation—
  - " (1a) The requirement specified in subregulation (1) (b) does not apply in the case of a knuckle boom crane that has a load chart displaying fixed capacity regardless of boom elevation angle. ".

# Regulation 526 amended

- 6. Regulation 526 of the principal regulations is amended in subregulation (1), by deleting "612 (3) (b)" and substituting the following—  $\,$ 
  - " 603A (1) (b) ".

# Regulation 603 amended

- 7. Regulation 603 of the principal regulations is amended by repealing subregulation (4) and substituting the following subregulation—
  - " (4) The acceptance by the Commissioner of a design may be subject to such testing, or the making of such modifications, as the Commissioner sees fit to require in the acceptance. ".

# Regulations 603A and 603B inserted

8. After regulation 603 of the principal regulations the following regulations are inserted—

## Initial inspection

- " 603A. (1) A person who manufactures, imports or supplies any designated plant for use at a workplace shall ensure that, before the plant is used—
  - (a) it has been inspected as required by the Commissioner, and found to be suitable for the use for which it is designed;
  - (b) an identification number assigned by the Commissioner to that plant, or plant of that design, is—
    - (i) in the case of a boiler or pressure vessel, legibly stamped on it: and
    - (ii) in any other case, legibly marked on it in accordance with AS 1319; and
  - (c) such other markings, if any, as the Commissioner may require to be marked on the plant are marked on the plant accordingly.
  - (2) A person who, without approval, disfigures, destroys, conceals or attempts to disfigure, destroy or conceal—
    - (a) the identification number stamped or otherwise marked on plant in accordance with subregulation (1) (b); or
    - (b) any other marking that is marked on plant in accordance with subregulation (1) (c),

commits an offence.

## Acceptance of design as modified

603B. Where the Commissioner accepts a design subject to the making of modifications, a reference to the design accepted shall, unless the contrary intention appears, be taken to be a reference to the design as modified. ".

# Regulation 607 amended

- 9. Regulation 607 of the principal regulations is amended in subregulation (1) by inserting before "Schedule 4" the following—
  - " Part A of ".

## Regulation 608 amended

10. Regulation 608 of the principal regulations is amended by repealing subregulation (2).

# Regulation 610 amended

- 11. Regulation 610 of the principal regulations is amended—
  - (a) by repealing subregulation (1) and substituting the following subregulation—
    - " (1) Upon the completion of an inspection under regulation 609, the Commissioner shall give a certificate of inspection in the form determined by him. ";

and

(b) by repealing subregulation (2).

# Regulation 611 amended

- 12. Regulation 611 of the principal regulations is amended in subregulation(4) by inserting before "Schedule 4" the following—
  - " Part A of ".

# Regulation 612 amended

13. Regulation 612 of the principal regulations is amended by repealing subregulations (3) and (4).

# Heading and regulations inserted

14. Before regulation 613 of the principal regulations the following heading and regulations are inserted—

# Division 3—Records and reporting

## Application

612A. This Division applies to designated plant that is specified in Schedule 4 except—  $\,$ 

- (a) a pressure vessel used as a receiver for compressed air or gas, the maximum working pressure of which does not exceed 210 kilopascals, or which has a capacity not exceeding 0.15 cubic metres;
- (b) a pressure vessel designed, constructed and tested in accordance with the requirements of any Part of AS 2030;
- (c) a cafe boiler for hot drink dispensers of the Haros, Espresso or similar type where the maximum working pressure of the boiler does not exceed 240 kilopascals;
- (d) a gas vessel fitted as a fuel container in a motor vehicle;
- (e) any manually operated crane;
- (f) the following types of pressure vessels where the internal surfaces are inaccessible for visual inspection—
  - (i) a vulcaniser;
  - (ii) a platen heater;
  - (iii) a bed heated ironer;
  - (iv) a heating roll;
  - (v) a dimple plate heat exchanger that is not part of other plant to which this Division applies.

# Records of information to be kept

- $612B.\ (1)$  An owner of designated plant to which this Division applies who—
  - (a) fails to keep in an approved manner a record containing such information relating to the plant as the Commissioner specifies; or
  - (b) upon being requested by-
    - (i) an inspector;
    - (ii) a health and safety representative;
    - (iii) a member of a health and safety committee; or
    - (iv) any other person who is an employee at the workplace at which the plant is used or to be used,
    - at any reasonable time to make the record referred to in paragraph
- (a) available for examination, fails to comply with that request, commits an offence.

(2) An owner of designated plant to which this Division applies commits an offence if, upon transferring ownership of the plant to a new owner, he fails to provide to the new owner, at the time when ownership is transferred, the record required by subregulation (1) (a) to be kept in relation to the plant. ".

## Regulation 613 amended

- 15. Regulation 613 of the principal regulations is amended in subregulation
- (1) by deleting "classified plant" and substituting the following-
  - " designated plant to which this Division applies "

## Regulation 955 amended

- 16. Regulation 955 of the principal regulations is amended—
  - (a) by inserting "and" after paragraph (a);
  - (b) by deleting "; and" at the end of paragraph (b) and substituting a full stop; and
  - (c) by deleting paragraph (c).

## Regulation 1003 amended

- 17. Regulation 1003 of the principal regulations is amended by inserting after subregulation (4) the following subregulation—
  - " (4a) Notwithstanding subregulations (1), (2) and (4), a person may operate or drive any plant in the course of its manufacture, maintenance, or repair if—
    - (a) the plant is not driven outside the bounds of the workplace at which it is being manufactured, maintained, or repaired, as the case requires; and
    - (b) the plant is not operated under load conditions. ".

## Schedule 4 substituted

18. Schedule 4 to the principal regulations is deleted and the following Schedule is substituted—

Schedule 4 (Reg. 103, 607, 612A)

Part A—Maximum Periods for Inspection
of Classified Plant

	• • •	
Column 1	Column 2	Column 3
Item No.	Description of plant	Period
	Boilers and pressure vessels	
1.	Fire tube boiler	1 year
2.	Water tube boiler (not exceeding 6 MW)	1 year
3.	Water tube boiler (exceeding 6 MW but	2
4	not exceeding 20 MW)Autoclave (other than medical)	2 years 2 years
4. 5.	Digester	1 year
о. 6.	Jacketed cooker (industrial)	1 year
7.	Unfired pressure vessel that is a de-	1 5 0 1 2
• •	aerator attached to a boiler specified in	
	this Part	same as boiler
8.	Unfired pressure vessel used to trans-	
	port anhydrous ammonia in portable	
	tanks or nurse tanks	2 years
9.	Unfired pressure vessel used to trans-	
	port anhydrous ammonia in conven-	1 year
	tional road tanks	1 year
	Cranes	
10.	Truck self-loading crane of designed	
	lifting capacity exceeding 10 metre-	
	tonnes	2 years
11.	Mobile crane of designed lifting capacity	1
	exceeding 10 tonnes	1 year prior to use after each
12.	Tower crane	jump or 1 year, which-
		ever is less
	Other	
13.	Man hoist, men and material hoist,	
10.	building maintenance unit	2 years
14.	Amusement device	1 year

## PART B—OTHER DESIGNATED PLANT FOR WHICH RECORDS TO BE KEPT

Column 1	Column 2
Item No.	Description of plant
	Boilers and pressure vessels
15.	Water tube boiler (exceeding 20 MW)
16.	Electrode boiler
17.	Electric boiler
18.	Autoclave (medical)
19.	Sterilizer
20.	Unfired pressure vessel that is a de-aerator attached to a boiler specified in this Part.
21.	Unfired pressure vessel—static for refrigeration or air conditioning system
22.	Unfired pressure vessel—vacuum insulated (static)
23.	Unfired pressure vessel—vacuum insulated (transportable)
24.	Unfired pressure vessel made of carbon steel used to carry a gas
	other than anhydrous ammonia
25.	Unfired pressure vessel made of quenched and tempered steel
	used to carry a gas other than anhydrous ammonia
26.	Unfired pressure vessel other than of a class specified in Part A or in any of items 20 to 25 of this Part
27.	Static vessel used to store, under pressure, any liquid or gas
	Cranes
28.	Overhead electric travelling crane
29.	Gantry crane
30.	Truck self-loading crane of designed lifting capacity not exceeding
	10 metre-tonnes
31.	Mobile crane of designed lifting capacity not exceeding 10 tonne
	Other
32.	Lift or escalator
32. 33.	Hoist not specified in Part A.
00.	Holos not openica in 1 att A.

By His Excellency's Command,

G. PEARCE, Clerk of the Council.

# PLANNING AND URBAN DEVELOPMENT

## PD401

# METROPOLITAN REGION TOWN PLANNING SCHEME ACT 1959

## METROPOLITAN REGION SCHEME

Notice of Modification of Amendment

Brigadoon-Parks and Recreation Reservation

File: 833-2-21-48.

Amendment No. 628/33A.

The Hon Minister for Planning having considered appeals on Amendment 628/33A as published in the *Government Gazette* on 27 March 1986 has in accordance with subsection (5) of section 33A of Metropolitan Region Town Planning Scheme Act 1959, ordered that the Amendment be modified, such modification having force and effect from the date of the Hon Minister's order being 15 November 1990.

The modified amendment is indicated on Plan No. 2.0535/1 which can be inspected at the-

- Office of the Department of Planning and Urban Development 469 Wellington Street Perth WA 6000.
- Office of the Municipality of the Shire of Swan Great Northern Highway Middle Swan WA 6056.
- J. S. Battye Library Alexander Library Building Francis Street Northbridge WA 6000.

## TOWN PLANNING AND DEVELOPMENT ACT 1928 SCHEME AMENDMENT AVAILABLE FOR INSPECTION

Shire of Ashburton

Town Planning Scheme No. 3-Amendment No. 6

Ref: 853/10/3/3, Pt. 6.

Notice is hereby given that the Shire of Ashburton has prepared the abovementioned scheme amendment for the purpose of—

- (a) rezoning Lot 318, being part of Lot 26, Killawarra Drive from Parks and Recreation Reserve to Special Site (Church)
- (b) by adding to Appendix 2-Special Site Schedule-

Lot No. 318 Road

Purpose Church

.8 Killawarra Drive

Plans and documents setting out and explaining the scheme amendment have been deposited at Council Offices, Poinciana Street, Tom Price and at the Department of Planning and Urban Development, Albert Facey House, 469-489 Wellington Street, Perth, and will be available for inspection during office hours up to and including 4 January 1991.

Submissions on the scheme amendment should be made in writing on Form No. 4 and lodged with the undersigned on or before 4 January 1991.

This amendment is available for inspection in order to provide an opportunity for public comment and it should not be construed that final approval will be granted.

L. A. VICARY, Shire Clerk.

PD403

## TOWN PLANNING AND DEVELOPMENT ACT 1928 SCHEME AMENDMENT AVAILABLE FOR INSPECTION

Shire of Bridgetown-Greenbushes

Town Planning Scheme No. 3-Amendment No. 13

Ref: 853/6/5/3, Pt. 13.

Notice is hereby given that the Shire of Bridgetown-Greenbushes has prepared the abovementioned scheme amendment for the purpose of introducing minimum side and rear setbacks for the Rural Zone.

Plans and documents setting out and explaining the scheme amendment have been deposited at Council Offices, Cnr Hampton and Steere Streets, Bridgetown and at the Department of Planning and Urban Development, Albert Facey House, 469-489 Wellington Street, Perth, and will be available for inspection during office hours up to and including 28 December 1990.

Submissions on the scheme amendment should be made in writing on Form No. 4 and lodged with the undersigned on or before 28 December 1990.

This amendment is available for inspection in order to provide an opportunity for public comment and it should not be construed that final approval will be granted.

K. L. HILL, Shire Clerk.

PD404

## TOWN PLANNING AND DEVELOPMENT ACT 1928 SCHEME AMENDMENT AVAILABLE FOR INSPECTION

Shire of Busselton

Town Planning Scheme No. 5-Amendment No. 179

Ref: 853/6/6/6, Pt. 179.

Notice is hereby given that the Shire of Busselton has prepared the abovementioned scheme amendment for the purpose of—

1. Rezoning Lot 447 Wren Court and Lot 457 Blackswan Drive, Busselton from "Single Residential" to "Restricted Use"; and

2. Amending the Scheme Text by adding to "Appendix V—Restricted Use Zones" Lot 447 Wren Court and Lot 457 Blackswan Drive, Busselton and imposing the R30 development standards of the Residential Planning Codes.

Plans and documents setting out and explaining the scheme amendment have been deposited at Council Offices, Southern Drive, Busselton and at the Department of Planning and Urban Development, Albert Facey House, 469-489 Wellington Street, Perth, and will be available for inspection during office hours up to and including 28 December 1990.

Submissions on the scheme amendment should be made in writing on Form No. 4 and lodged with the undersigned on or before 28 December 1990.

This amendment is available for inspection in order to provide an opportunity for public comment and it should not be construed that final approval will be granted.

K. A. WHITE, Acting Town Clerk.

PD405

## TOWN PLANNING AND DEVELOPMENT ACT 1928 SCHEME AMENDMENT AVAILABLE FOR INSPECTION

Shire of Kalamunda

Town Planning Scheme No. 2-Amendment No. 65

Ref: 853/2/24/16, Pt. 65.

Notice is hereby given that the Shire of Kalamunda has prepared the abovementioned scheme amendment for the purpose of—

- 1. Rezoning land within the Town Centre to various zones in accordance with the Policy areas 2A, 2B, 3A, 3B, 7 and 10 as outlined in the Town Centre Study recommendations adopted by Council at its Ordinary Meeting held on 14 December 1987.
- 2. Introducing the relevant provisions into the Scheme Text to effect the intents and purposes of the rezoning outlined in (1) above.

Plans and documents setting out and explaining the scheme amendment have been deposited at Council Offices, 2 Railway Road, Kalamunda and at the Department of Planning and Urban Development, Albert Facey House, 469-489 Wellington Street, Perth, and will be available for inspection during office hours up to and including 4 January 1991.

Submissions on the scheme amendment should be made in writing on Form No. 4 and lodged with the undersigned on or before 4 January 1991.

This amendment is available for inspection in order to provide an opportunity for public comment and it should not be construed that final approval will be granted.

E. H. KELLY, Shire Clerk.

PD406

## TOWN PLANNING AND DEVELOPMENT ACT 1928 SCHEME AMENDMENT AVAILABLE FOR INSPECTION

Shire of Northampton

Town Planning Scheme No. 4-Amendment No. 10

Ref: 853/3/14/6, Pt. 10.

Notice is hereby given that the Shire of Northampton has prepared the abovementioned scheme amendment for the purpose of introducing into the Scheme Text provisions for the control of the amenity and appearance of Kalbarri.

Plans and documents setting out and explaining the scheme amendment have been deposited at Council Offices, Hampton Road, Northampton and at the Department of Planning and Urban Development, Albert Facey House, 469-489 Wellington Street, Perth, and will be available for inspection during office hours up to and including 4 January 1991.

Submissions on the scheme amendment should be made in writing on Form No. 4 and lodged with the undersigned on or before 4 January 1991.

This amendment is available for inspection in order to provide an opportunity for public comment and it should not be construed that final approval will be granted.

C. J. PERRY, Shire Clerk.

## TOWN PLANNING AND DEVELOPMENT ACT 1928 SCHEME AMENDMENT AVAILABLE FOR INSPECTION

Shire of Swan

Town Planning Scheme No. 9-Amendment No. 136

Ref: 853/2/21/10, Pt. 136.

Notice is hereby given that the Shire of Swan has prepared the abovementioned scheme amendment for the purpose of amending the Scheme Maps by changing the residential density and rezoning "Regional Reserve" and "Residential Development" various lots in Guildford.

Plans and documents setting out and explaining the scheme amendment have been deposited at Council Offices, Great Northern Highway, Middle Swan and at the Department of Planning and Urban Development, Albert Facey House, 469-489 Wellington Street, Perth, and will be available for inspection during office hours up to and including 4 January 1991.

Submissions on the scheme amendment should be made in writing on Form No. 4 and lodged with the undersigned on or before 4 January 1991.

This amendment is available for inspection in order to provide an opportunity for public comment and it should not be construed that final approval will be granted.

E. W. LUMSDEN, Shire Clerk.

PD408

#### TOWN PLANNING AND DEVELOPMENT ACT 1928 SCHEME AMENDMENT AVAILABLE FOR INSPECTION

City of Bunbury

Town Planning Scheme No. 6-Amendment No. 122

Ref: 853/6/2/9, Pt. 122.

Notice is hereby given that the City of Bunbury has prepared the abovementioned scheme amendment for the purpose of amending Appendix No. 5; Interpretations: by inserting the definition of—

"Port Industry" means land and buildings used for and incidental to the purpose of loading, unloading, building and maintaining ships, but does not include extractive or noxious industries, or other activities that may be accommodated elsewhere and do not demand direct access for ship maintenance or loading facilities.

Plans and documents setting out and explaining the scheme amendment have been deposited at Council Offices, Stephen Street, Bunbury and at the Department of Planning and Urban Development, Albert Facey House, 469-489 Wellington Street, Perth, and will be available for inspection during office hours up to and including 4 January 1991.

Submissions on the scheme amendment should be made in writing on Form No. 4 and lodged with the undersigned on or before 4 January 1991.

This amendment is available for inspection in order to provide an opportunity for public comment and it should not be construed that final approval will be granted.

V. S. SPALDING, Town Clerk.

PD409

## TOWN PLANNING AND DEVELOPMENT ACT 1928 SCHEME AMENDMENT AVAILABLE FOR INSPECTION

City of Bunbury

Town Planning Scheme No. 6-Amendment No. 118

Ref: 853/6/2/9, Pt. 118.

Notice is hereby given that the City of Bunbury has prepared the abovementioned scheme amendment for the purpose of rezoning Lot 23, Corner Wilson Road and Proffit Street from "Special Use—Building Trades Centre" to "Public Purposes—Commonwealth Government" and "General Industry".

Plans and documents setting out and explaining the scheme amendment have been deposited at Council Offices, Stephen Street, Bunbury and at the Department of Planning and Urban Development, Albert Facey House, 469-489 Wellington Street, Perth, and will be available for inspection during office hours up to and including 21 December 1990.

Submissions on the scheme amendment should be made in writing on Form No. 4 and lodged with the undersigned on or before 21 December 1990.

This amendment is available for inspection in order to provide an opportunity for public comment and it should not be construed that final approval will be granted.

V. S. SPALDING, Town Clerk.

## TOWN PLANNING AND DEVELOPMENT ACT 1928 SCHEME AMENDMENT AVAILABLE FOR INSPECTION

City of Kalgoorlie-Boulder
Joint Town Planning Scheme
Amendment No. 76

Ref: 853/11/3/2, Pt. 76.

Notice is hereby given that the City of Kalgoorlie-Boulder has prepared the abovementioned scheme amendment for the purpose of—

- (1) Rezoning pt Hampton Location 2 from Recreation Reserve (Racecourse) to Stables Zone.
- (2) Adding a new paragraph to Clause 3.12.6 of the Scheme.

Plans and documents setting out and explaining the scheme amendment have been deposited at Council Offices, Davidson Street, Kalgoorlie and at the Department of Planning and Urban Development, Albert Facey House, 469-489 Wellington Street, Perth, and will be available for inspection during office hours up to and including 4 January 1991.

Submissions on the scheme amendment should be made in writing on Form No. 4 and lodged with the undersigned on or before 4 January 1991.

This amendment is available for inspection in order to provide an opportunity for public comment and it should not be construed that final approval will be granted.

L. P. STRUGNELL, Town Clerk.

PD411

## TOWN PLANNING AND DEVELOPMENT ACT 1928 SCHEME AMENDMENT AVAILABLE FOR INSPECTION

City of Mandurah

Town Planning Scheme No. 1A-Amendment No. 160

Ref: 853/6/13/9, Pt. 160.

Notice is hereby given that the City of Mandurah has prepared the abovementioned scheme amendment for the purpose of rezoning part of Lot 1 corner of Tims Thicket Road and Old Coast Road, Dawesville from "Rural (Landscape Protection Area)" to "Special Rural (Landscape Protection Area)".

Plans and documents setting out and explaining the scheme amendment have been deposited at Council Offices, Mandurah Terrace, Mandurah and at the Department of Planning and Urban Development, Albert Facey House, 469-489 Wellington Street, Perth, and will be available for inspection during office hours up to and including 4 January 1991.

Submissions on the scheme amendment should be made in writing on Form No. 4 and lodged with the undersigned on or before 4 January 1991.

This amendment is available for inspection in order to provide an opportunity for public comment and it should not be construed that final approval will be granted.

K. W. DONOHOE, Town Clerk.

PD412

## TOWN PLANNING AND DEVELOPMENT ACT 1928 SCHEME AMENDMENT AVAILABLE FOR INSPECTION

City of Mandurah

Town Planning Scheme No. 1A-Amendment No. 155

Ref: 853/6/13/9, Pt. 155.

Notice is hereby given that the City of Mandurah has prepared the abovementioned scheme amendment for the purpose of—

Including the following modification to the Special Zone Table.

Special Zone Table

Code No.	Particulars of Land	Base Zone	Special Use	Conditions
16.	Lot 12 of Murray Location 107 Old Coast Road	Special Rural	Residential Chalets	None

Plans and documents setting out and explaining the scheme amendment have been deposited at Council Offices, Mandurah Terrace, Mandurah and at the Department of Planning and Urban Development, Albert Facey House, 469-489 Wellington Street, Perth, and will be available for inspection during office hours up to and including 21 December 1990.

Submissions on the scheme amendment should be made in writing on Form No. 4 and lodged with the undersigned on or before 21 December 1990.

This amendment is available for inspection in order to provide an opportunity for public comment and it should not be construed that final approval will be granted.

E. W. HATTON, Acting Town Clerk.

PD413

#### TOWN PLANNING AND DEVELOPMENT ACT 1928 SCHEME AMENDMENT AVAILABLE FOR INSPECTION

City of Mandurah

Town Planning Scheme No. 1A-Amendment No. 148

Ref: 853/6/13/9, Pt. 148.

Notice is hereby given that the City of Mandurah has prepared the abovementioned scheme amendment for the purpose of—

- 1. Rezoning Part Lot 5 of Cockburn Sound Location 16 on Plan 17334 from "Residential 1" (Single Residential) to "Residential 3" (Group Residential).
- 2. Rezoning Pt Lot 143 of Cockburn Sound Location 16 on Plan 2086 from "Residential 1" (Single Residential) to "Residential 3" (Group Residential).
- 3. Rezoning Pt Lot 501 of Cockburn Sound Location 16 on Diagram 64446 from "Residential 1" (Single Residential) to "Residential 3" (Group Residential).

Plans and documents setting out and explaining the scheme amendment have been deposited at Council Offices, Mandurah Terrace, Mandurah and at the Department of Planning and Urban Development, Albert Facey House, 469-489 Wellington Street, Perth, and will be available for inspection during office hours up to and including 4 January 1991.

Submissions on the scheme amendment should be made in writing on Form No. 4 and lodged with the undersigned on or before 4 January 1991.

This amendment is available for inspection in order to provide an opportunity for public comment and it should not be construed that final approval will be granted.

K.W. DONOHOE, Town Clerk.

PD414

## TOWN PLANNING AND DEVELOPMENT ACT 1928 SCHEME AMENDMENT AVAILABLE FOR INSPECTION

City of Wanneroo

Town Planning Scheme No. 1-Amendment No. 540

Ref: 853/2/30/1, Pt. 540.

Notice is hereby given that the City of Wanneroo has prepared the abovementioned scheme amendment for the purpose of rezoning Lot 11 Hocking Parade and Lot 17 West Coast Drive, Sorrento from "Residential Special Zone (Additional Use) Caravan Park" to "Residential" and to recode Lot 11 and Lot 17 from R20 to R40.

Plans and documents setting out and explaining the scheme amendment have been deposited at Council Offices, Boas Avenue, Joondalup and at the Department of Planning and Urban Development, Albert Facey House, 469-489 Wellington Street, Perth, and will be available for inspection during office hours up to and including 21 December 1990.

Submissions on the scheme amendment should be made in writing on Form No. 4 and lodged with the undersigned on or before 21 December 1990.

This amendment is available for inspection in order to provide an opportunity for public comment and it should not be construed that final approval will be granted.

#### TOWN PLANNING AND DEVELOPMENT ACT 1928 SCHEME AMENDMENT AVAILABLE FOR INSPECTION

City of Wanneroo

Town Planning Scheme No. 1-Amendment No. 543

Ref: 853/2/30/1, Pt. 543.

Notice is hereby given that the City of Wanneroo has prepared the abovementioned scheme amendment for the purpose of rezoning the Joondalup Neighbourhood Centre area to "Commercial, Civic and Special Zone (Restricted Use) Medical Centre."

Plans and documents setting out and explaining the scheme amendment have been deposited at Council Offices, Boas Avenue, Joondalup and at the Department of Planning and Urban Development, Albert Facey House, 469-489 Wellington Street, Perth, and will be available for inspection during office hours up to and including 21 December 1990.

Submissions on the scheme amendment should be made in writing on Form No. 4 and lodged with the undersigned on or before 21 December 1990.

This amendment is available for inspection in order to provide an opportunity for public comment and it should not be construed that final approval will be granted.

A. ROBSON, Acting Town Clerk.

PD501

## TOWN PLANNING AND DEVELOPMENT ACT 1928 APPROVED TOWN PLANNING SCHEME AMENDMENT

City of Armadale

Town Planning Scheme No. 2-Amendment No. 63

Ref: 853/2/22/4, Pt. 63.

It is hereby notified for public information, in accordance with section 7 of the Town Planning and Development Act 1928 that the Hon Minister for Planning approved the City of Armadale Town Planning Scheme Amendment on 12 November 1990 for the purpose of—

Inserting a new use category "Private Recreation" in the General Rural Zone Development Table, as follows—

Development Standards							
Use			num Bou Setbacks		Minimum Car Parking	Minimum Land-	Other Require-
Class	Code	Front	Rear	Sides	Spaces	scaping	ments
Private Recreation	AA	25 m	25 m	25 m	as required by Council	as required by Council	nil

I. K. BLACKBURN, Mayor. J. W. FLATOW, Town Clerk.

**PD502** 

## TOWN PLANNING AND DEVELOPMENT ACT 1928 APPROVED TOWN PLANNING SCHEME AMENDMENT

City of Belmont

Town Planning Scheme No. 11-Amendment No. 15

Ref: 853/2/15/10, Pt. 15.

to the following controls-

It is hereby notified for public information, in accordance with section 7 of the Town Planning and Development Act 1928 that the Hon Minister for Planning approved the City of Belmont Town Planning Scheme Amendment on 9 November 1990 for the purpose of—

- 1. Adding a new sub-clause 5.4.1.6 to the Residential A Zone provisions to read as follows— "5.4.1.6 The development of outbuilding within the Residential A Zone shall be subject
  - (a) No more than two (2) outbuildings aggregating 80 m<sup>2</sup> shall be permitted to be erected on any lot used for single residential purposes except that Council may in extenuating circumstances approve the erection of two (2) outbuildings aggregating no more than 120 m<sup>2</sup>.

- (b) No outbuilding shall be constructed with a wall higher than 3.6 metres, including the height of the parapet, from natural ground level.
- (c) No outbuilding shall be constructed closer to a side boundary than 1.2 metres unless constructed of brick.
- (d) No outbuildings will be permitted on land developed with grouped dwellings except that Council shall require all grouped dwellings to be provided with 4  $\rm m^2$  of storage space in accordance with the Residential Planning Codes 1985.
- (e) No outbuilding shall be erected forward of the setback determined for any lot unless-
  - (i) The outbuilding is constructed of materials which complement the residential component of a development in terms of style and roof pitch.
  - (ii) The outbuilding can be adequately screened from public view if considered necessary by Council.
  - (iii) The outbuilding is constructed of materials to match the existing residence and such upgrading of an existing residence as may be required is carried out to the satisfaction of Council."
- 2. Adding a new sub-clause 5.4.1.7 to the Residential A Zone provisions to read as follows—
  "5.4.1.7 No building shall be constructed upon any land defined by Council as being land liable to flooding or inundation within the floodway limit boundary prescribed on the maps contained within Schedule VII unless the WAWA is prepared to modify the floodway limit boundary to allow a building licence to be issued by Council".

P. P. PARKIN, Mayor. B. R. GENONI, Town Clerk.

PD503

## TOWN PLANNING AND DEVELOPMENT ACT 1928 APPROVED TOWN PLANNING SCHEME AMENDMENT

City of Canning

Town Planning Scheme No. 16-Amendment No. 501.

Ref: 853/2/16/18, Pt. 501.

It is hereby notified for public information, in accordance with section 7 of the Town Planning and Development Act 1928 that the Hon Minister for Planning approved the City of Canning Town Planning Scheme Amendment on 22 October 1990 for the purpose of—

- A. Rezoning 1385-87 Albany Highway (Lot 17 and 18), Cannington, from "G.R. 4 (Restricted)" to "Showroom/Warehouse" as depicted on the amending plan adopted by the Council on the 27th day of February 1989; and
- B. Adding the following Serial 79 to Appendix 2 (Schedule of Special Zones)-

Serial	Lot No.	Location	Address	Additional Purposes for which the Premises may be used
79	17 and 18	Canning 95	1385-7 Albany Highway, Cannington.	Office.

L. J. ELLIOTT, Acting Mayor. I. F. KINNER, Town Clerk.

PD505

## TOWN PLANNING AND DEVELOPMENT ACT 1928 APPROVED TOWN PLANNING SCHEME AMENDMENT

City of Gosnells

Town Planning Scheme No. 1-Amendment No. 336

Ref: 853/2/25/1, Pt. 336.

It is hereby notified for public information, in accordance with section 7 of the Town Planning and Development Act 1928 that the Hon Minister for Planning approved the City of Gosnells Town Planning Scheme Amendment on 9 November 1990 for the purpose of rezoning Lot 155 corner Olga Road and Attfield Street, Maddington from "Civic and Cultural" to "Shopping Centre".

P. M. MORRIS, Mayor. G. N. WHITELEY, Town Clerk.

## TOWN PLANNING AND DEVELOPMENT ACT 1928 APPROVED TOWN PLANNING SCHEME AMENDMENT

City of Gosnells

Town Planning Scheme No. 1-Amendment No. 338

Ref: 853/2/25/1, Pt. 338.

It is hereby notified for public information, in accordance with section 7 of the Town Planning and Development Act 1928 that the Hon Minister for Planning approved the City of Gosnells Town Planning Scheme Amendment on 12 November 1990 for the purpose of—

Pursuant to Clause 53, adding the following Additional Use-

FIFTH SCHEDULE—Additional Uses Zones—

Street	Particulars of Land	Additional Use Permitted
Kelvin Road, Maddington	Part of Lot 5	Service Station and Restaurant

P. M. MORRIS, Mayor. G. N. WHITELEY, Town Clerk.

**PD506** 

## TOWN PLANNING AND DEVELOPMENT ACT 1928 APPROVED TOWN PLANNING SCHEME AMENDMENT

City of Kalgoorlie-Boulder

Joint Town Planning Scheme-Amendment No. 71

Ref: 853/11/3/2, Pt. 71.

It is hereby notified for public information, in accordance with section 7 of the Town Planning and Development Act 1928, that the Hon Minister for Planning approved the City of Kalgoorlie-Boulder Town Planning Scheme Amendment on 9 November 1990, for the purpose of rezoning Kalgoorlie Townsite Lots 247, 248, 249 and 250 from the Industrial Zone to the Showroom, Office, Warehouse Zone.

M. R. FINLAYSON, Mayor. L. P. STRUGNELL, Town Clerk.

**PD507** 

## TOWN PLANNING AND DEVELOPMENT ACT 1928 APPROVED TOWN PLANNING SCHEME AMENDMENT

City of Mandurah

Town Planning Scheme No. 1A-Amendment No. 140

Ref: 853/6/13/9, Pt. 140.

It is hereby notified for public information, in accordance with section 7 of the Town Planning and Development Act 1928, that the Hon Minister for Planning approved the City of Mandurah Town Planning Scheme Amendment on 9 November 1990 for the purpose of—

- (a) Rezoning a portion of Part Lot 10 Cockburn Location 16, Oakmont Avenue, Meadow Springs Mandurah, from Residential 2 Zone to Residential 3 Zone (Group Residential) in accordance with the Scheme Amendment Map.
- (b) Modifying the Residential Planning Codes Scheme Map by coding a portion of Part Lot 10 Cockburn Location 16, being the land subject of this amendment R40, in accordance with the Residential Planning Codes Scheme Amendment Map.

B. P. CRESSWELL, Mayor. K. W. DONOHOE, Town Clerk.

## TOWN PLANNING AND DEVELOPMENT ACT 1928 APPROVED TOWN PLANNING SCHEME AMENDMENT

City of Mandurah

Town Planning Scheme No. 1A-Amendment No. 134

Ref: 853/6/13/9, Pt. 134.

It is hereby notified for public information, in accordance with section 7 of the Town Planning and Development Act 1928 that the Hon Minister for Planning approved the City of Mandurah Town Planning Scheme Amendment on 12 November 1990 for the purpose of—

Rezoning portion of Cockburn Sound Location 16 and being Lot 118 on Diagram 15651 from-

"Residential 1 (Single Residential)", "Commercial" and "Community Purpose" Zones and "District Recreation" and "Local Recreation" Reserves, to;

"Residential 1 (Single Residential)". "Residential 3 (Group Residential)", "Commercial", "Office" and "Community Purpose" Zones and "Local Recreation Reserve";

as depicted on the Scheme Amendment Map.

B. P. CRESSWELL, Mayor. K. W. DONOHOE, Town Clerk.

PD509

## TOWN PLANNING AND DEVELOPMENT ACT 1928 APPROVED TOWN PLANNING SCHEME AMENDMENT

City of Melville

Town Planning Scheme No. 3-Amendment No. 76

Ref: 853/2/17/10, Pt. 76.

It is hereby notified for public information, in accordance with section 7 of the Town Planning and Development Act 1928 that the Hon Minister for Planning approved the City of Melville Town Planning Scheme Amendment on 9 November 1990 for the purpose of—

1. Amend Clause 5.7.2, sub-clause 8 be deleting-

"The maximum plot ratio of 1.0 shall apply"

and substituting in lieu thereof-

- "The maximum plot ratio of 0.8 shall apply however the Council may approve an additional plot ratio to a maximum of 1.3 subject to the development meeting guidelines as set by the Council in providing open areas and plazas, pedestrian facitilities and design features giving benefit to the community and locality generally."
- 2. Amend Clause 5.7.2, sub-clause 4 by inserting-
  - " Landscaping shall be provided to an area equivalent to 25% of the site area."

M. J. BARTON, Mayor. G. G. HUNT, Town Clerk.

PD510

## TOWN PLANNING AND DEVELOPMENT ACT 1928 APPROVED TOWN PLANNING SCHEME AMENDMENT

City of Melville

Town Planning Scheme No. 3-Amendment No. 67

Ref: 853/2/17/10, Pt. 67.

It is hereby notified for public information, in accordance with section 7 of the Town Planning and Development Act 1928 that the Hon Minister for Planning approved the City of Melville Town Planning Scheme Amendment on 12 November 1990 for the purpose of—

- 1. Deleting "1.9.113 Residential Building" and substituting in lieu thereof a new clause 1.9.113 Residential Building as follows—
  - "1.9.113 "Residential Building" means a building or portion of a building, together with rooms and outbuilding separate from such building but ancillary thereto; such a building being used or intended, adapted or designed to be used for the purpose of human habitation—
    - temporarily by two or more persons, or
    - permanently by seven or more persons."

- 2. Introducing the interpretation of "dwelling" in the definitions between clause 1.9.40 "Dry Cleaning Premises" and clause 1.9.41 "Educational Establishment as follows—
  - "1.9.40.1 "Dwelling" means a building or portion of a building containing at least one living room and includes rooms, outbuildings and other structures attached to or separate from such building but ancillary thereto; such building or portion thereof being used or intended, adapted or designed to be used for the purpose of human habitation on a permanent basis by—
    - a single person
    - a family, or
    - no more than six (6) persons who do not comprise a single family."
- 3. Amend class 5.2 use class table by deleting opposite the use class Residential Building the symbol "X" in the Residential A, B, C, Hotel, Private Clubs and Institutions Zones, and substituting in lieu thereof the symbol "AA".
- 4. Deleting from Clause 5.2 use class tables the use classes
  - a. Institutional Home
  - b. Boarding House
  - c. Hostel
- 5. Deleting from clause 1.9 interpretation the following subclauses—
  - 1.9.10 Boarding House
  - 1.9.65 Hostel
  - 1.9.70 Institutional Home
- 6. Deleting from subclause 1.9.69 Institutional Building subsection (b)
- 7. Adding a new clause 5.7.5. after clause 5.7.4 on page 49 as follows-
  - "5.7.5 Residential Building

The development or use of land for a Residential Building shall only be approved under the provisions of clause 5.2.2 of the Scheme and shall comply to the following requirements—

- (a) Front setbacks 6 metres
- (b) Rear setbacks 8 metres
- (c) Side setback shall be in accordance with table 2 and figure 3 for grouped or multiple dwellings in the residential planning codes.
- (d) Site cover 0.33
- (e) plot ratio 0.33
- (f) Carparking—one carparking bay for every two persons accommodated plus one parking bay per resident supervisor plus one visitor bay per four persons accommodated.

M. J. BARTON, Mayor. G. G. HUNT, Town Clerk.

PD511

## TOWN PLANNING AND DEVELOPMENT ACT 1928 APPROVED TOWN PLANNING SCHEME AMENDMENT

City of Perth

City Planning Scheme-Amendment No. 32

Ref: 853/2/10/9, Pt. 32.

It is hereby notified for public information, in accordance with section 7 of the Town Planning and Development Act 1928 that the Hon Minister for Planning approved the City of Perth Town Planning Scheme Amendment on 7 November 1990 for the purpose of—

The current definition of "plot ratio" and "Uniform Building By-laws" contained within the City Planning Scheme be deleted and replaced with the following amended definition of plot ratio—

"plot ratio" means the ratio of the gross floor area to the area of land within the site boundaries, and for that purpose—

(a) the gross floor area of any lodging house or the residential portion of a hotel, a motel, serviced apartments, a private hotel, and educational establishment, an institutional building or a hospital which accommodates members of the staff of the hospital, in the Residential Zone, shall include the area of passages, lobbies, amenities and accessways but shall exclude the area of lift shafts, stairs, plant rooms, non-habitable floor space in basements, private car parks and any portion of an open balcony which portion is of not more than 2 400 millimetres in depth provided that the longest open side of the balcony has no enclosure other than a balustrade of not more 1 050 millimetres in height and to which there is no access other than by way of the tenancy of which it forms an exclusive part; and

(b) the gross floor area of any buildings in a Zone other than the Residential Zone, and of any non-residential building in the Residential Zone, shall include the area of car parking spaces in public fee paying car parks but shall exclude the area of private car parks, the area of lift shafts, stairs, toilets, amenities, plant rooms, and the thickness of any external walls.

C. F. HOPKINS, Mayor. R. F. DAWSON, Town Clerk.

PD512

## TOWN PLANNING AND DEVELOPMENT ACT 1928 APPROVED TOWN PLANNING SCHEME AMENDMENT

City of Stirling

District Planning Scheme No. 2-Amendment No. 140

Ref: 853/2/20/34, Pt. 140.

It is hereby notified for public information, in accordance with section 7 of the Town Planning and Development Act 1928 that the Hon Minister for Planning approved the City of Stirling Town Planning Scheme Amendment on 9 November 1990 for the purpose of rezoning portion of Lot Pt 1627 Ungaroo Road, Balga on Plan 7124 from "Low Density Residential R20" to "Residential R35".

J. H. SATCHELL, Mayor. R. H. FARDON, Town Clerk.

PD513

## TOWN PLANNING AND DEVELOPMENT ACT 1928 APPROVED TOWN PLANNING SCHEME AMENDMENT

Shire of Augusta-Margaret River
Town Planning Scheme No. 16—Amendment No. 3

Ref: 853/6/3/16, Pt. 3

It is hereby notified for public information, in accordance with section 7 of the Town Planning and Development Act 1928 that the Hon Minister for Planning approved the Shire of Augusta-Margaret River Town Planning Scheme Amendment on 13 November 1990, for the purpose of—

- 1. Rezoning Lots 1-4 Ptn Augusta Lot 151, located on the northwest corner of Blackwood Avenue and Manning Street, from "Residential R20" to "Residential R50" and "Motel", as shown on the Scheme Amendment Map.
- 2. Rezoning the rear of portion of Augusta Lot 153, located on the western side of Blackwood Avenue north of Augusta Sub Lot 152, from "Residential" to "Local Shopping", as shown on the Scheme Amendment Map.
- 3. Rezoning Lot 59 Ptn Augusta Sub Lot H, located east of Blackwood Avenue and south of Ellis Street, from "Residential" to "Hotel", as shown on the Scheme Amendment Map.
- 4. Rezoning of Pt Lot 10 Ptn Augusta Sub Lot E, located east of Blackwood Avenue and south of Ellis Street, from "Motel" at the western end, and "Residential" at the eastern end, to "Hotel" as shown on the Scheme Amendment Map.
- 5. Rezoning of Lots 9 and 3 Ptn Augusta Sub Lot 130, located east of Blackwood Avenue and south of Ellis Street, from "Residential" to "Hotel", as shown on the Scheme Amendment Map.
- 6. Rezoning of Lots 6 and 7 Ptn Augusta Sub Lot 130, located east of Blackwood Avenue and south of Ellis Street, from "Residential R20" to "Hotel", as shown on the Scheme Amendment Map.
- 7. Rezoning of the eastern portion of Ptn Augusta Sub Lot E, located east of Blackwood Avenue and south of Ellis Street, from "Residential" to "Hotel" as shown on the Scheme Amendment Map.
- 8. Rezoning of Ptn Augusta Sub Lot 130, located east of Blackwood Avenue and south of Ellis Street, from "Residential" to "Hotel", as shown on the Scheme Amendment Map.
- 9. Rezoning of lot 20 of Ptn Augusta Sub Lot E from unzoned, to "Parks and Recreation", as shown on the Scheme Amendment Map.
- 10. Amending the Scheme Map accordingly.

K. P. THOMSON, President. L. J. CALNEGGIA, Shire Clerk.

## TOWN PLANNING AND DEVELOPMENT ACT 1928 APPROVED TOWN PLANNING SCHEME AMENDMENT

Shire of Broome

Town Planning Scheme No. 2-Amendment No. 85

Ref: 853/7/2/3, Pt. 85.

It is hereby notified for public information, in accordance with section 7 of the Town Planning and Development Act 1928, that the Hon Minister for Planning approved the Shire of Broome Town Planning Scheme Amendment on 9 November 1990, for the purpose of—

- 1. Rezoning Broome Lot 841, 856, 857 and 858 from "Residential (R10/20)" to "Special Sites" zone.
- 2. Include in Schedule B-Special Sites, the following

Site Lots 841, 856, 857 and 858 Saville Street Permitted Uses
Aged Persons Accommodation
and Day Care Centre

Development Conditions As determined by Council.

R. J. JOHNSTON, President. D. L. HAYNES, Shire Clerk.

PD515

## TOWN PLANNING AND DEVELOPMENT ACT 1928 APPROVED TOWN PLANNING SCHEME AMENDMENT

Shire of Carnarvon

Town Planning Scheme No. 10-Amendment No. 2

Ref: 853/10/2/12, Pt. 2.

It is hereby notified for public information, in accordance with section 7 of the Town Planning and Development Act 1928 that the Hon Minister for Planning approved the Shire of Carnarvon Town Planning Scheme Amendment on 12 November 1990 for the purpose of—

Changing the zoning of Lot 14 of Lot 176 and 177 Robinson Street, Carnarvon from "Public Purpose (Telecom)" to the zoning of "Commercial" in accordance with the Scheme Amendment maps which form part of this amendment.

T. A. DAX, President. P. J. BLACK, Shire Clerk.

PD517

## TOWN PLANNING AND DEVELOPMENT ACT 1928 APPROVED TOWN PLANNING SCHEME AMENDMENT

Shire of Donnybrook-Balingup

Town Planning Scheme No. 3-Amendment No. 13

Ref: 853/6/4/3, Pt. 13.

It is hereby notified for public information, in accordance with section 7 of the Town Planning and Development Act 1928, that the Hon Minister for Planning approved the Shire of Donnybrook-Balingup Town Planning Scheme Amendment on 12 November 1990, for the purpose of—

Modifying the Appendix 1—Rural-Special Rural Zones—Provisions Relating to Specified Areas as they apply to Area 2—Brockman Street Locality—Balingup by—

- 1. Deleting provision 1 and replacing it with-
  - "1. The minimum lot size shall be not less than 2 hectares with an average lot size of 2.5 hectares approximately".
- 2. Deleting provision 2 and replacing it with-
  - "2. The Plan of Subdivision specified in Clause 5.5.3.1 shall be generally in accordance with the Subdivision Guide Plan as endorsed by the Shire Clerk."
- 3. Adding to the list of Special Provisions the following:
  - "6. The Subdivision Guide Plan defines areas as building envelopes, and no dwelling house, outbuilding or structure shall be constructed within the Scheme Area unless it is within an area defined as a Building Envelope on the Subdivisional Guide Plan.
  - 7. No vehicular access shall be permitted from Lots onto the South Western Highway.

- 8. No clearing shall be permitted outside the building envelope as designated on the Subdivision Guide Plan of this schedule except for the following—
  - (a) The removal of trees which are dead, diseased or dangerous.
  - (b) Council may vary the position of a firebreak in the interests of conserving the quality of the area.
  - (c) For the purpose of providing any access driveway for a residential dwelling as approved by Council.
- 9. On receipt of a written request from the landowner to amend the building envelope, the Council may—
  - (a) agree to relocate the building envelope;
  - (b) agree to extend the building envelope;
  - (c) refuse to amend the boundaries of the envelope.

Notwithstanding Clause 6, the building envelope shall not be located nearer to a boundary of a lot than 10 metres.

10. Prior to the subdivision of the land described as Area 2 in this Appendix, the subdivider shall—

within the Tree Planting Area defined on the Subdivision Guide Plan, plant trees within 10 metres of the road frontages, and arrange for all trees planted to be maintained to the satisfaction of Council until such time as the lot is transferred to the purchaser.

- 11. The trees planted within the Tree Planting Area designated on the Subdivision Guide Plan shall be maintained by the purchaser of the lot.
- 12. (a) All applications for planning approval made pursuant to Clause 5.5.3.2 (3) for development within this Special Rural Zone shall indicate the entire lot, the areas of natural vegetation, the site contours, the extent of any earthworks, the siting, setbacks, design and external appearance of all new buildings nominating the reason for choice of materials and the manner in which these will assist the integration of the buildings into the natural landscape.
  - (b) All applications for planning approval shall embody the basic premise that development and the provision of associated services are secondary to the natural features of the site and therefore shall show the extent of any earthworks and/or clearing.
  - (c) The siting and erection of any building, outbuilding, or fence shall not be approved by Council unless or until it is satisfied that the design, construction, materials and position will be in harmony with the rural character of the land within the zone and the area generally.
- 13. (a) No person shall use or permit to be used any lot or a lot for any purpose which would—

detract from the rural/residential amenity of adjoining lots; detract from the rural character of the area generally; adversely affect the land by exceeding usual stocking rates with the resultant prospect of soil erosion; adversely affect the established vegetation on the land.

(b) In granting planning approval, the Council may require each lot owner to undertake a programme of tree planting related to the degree to which the land or buildings are exposed to view and such a programme may be in addition to that carried out as a part of the subdivision of the land.

W. B. HEARMAN, President. J. R. ATTWOOD, Shire Clerk.

PD518

## TOWN PLANNING AND DEVELOPMENT ACT 1928 APPROVED TOWN PLANNING SCHEME AMENDMENT

Shire of Leonora

Town Planning Scheme No. 1-Amendment No. 2

Ref: 853/11/9/1, Pt. 2.

It is hereby notified for public information, in accordance with section 7 of the Town Planning and Development Act 1928 that the Hon Minister for Planning approved the Shire of Leonora Town Planning Scheme Amendment on 12 November 1990 for the purpose of—

1. Rezoning area of Vacant Crown Land south of Old Laverton Road from "Rural" to "Residential", "Residential" to "Parkland", "Parkland" to "Residential", "Residential" to "Rural" and recoding the resulting residential area R12.5.

2. Rezoning 1.006 9 ha of Vacant Crown Land at the corner of Tower and Liverman Streets from "Rural" to "Special Site" and including the site in Schedule 2 of the Scheme Text as follows—

Schedule 2—Special Sites

Location

Permitted Use

Conditions of Use

South-east corner of Tower and Liverman Streets.

Motel

As determined by Council.

- 3. Amending the Scheme Map accordingly.
- 4. Introducing a new section to the Scheme Text in Part VII—"Administration" under the heading of Power to Make Policies as follows—
  - " 7.7

Power to Make Policies

- 7.7.1 In order to achieve the objectives of the Scheme, Council may make town planning scheme policies relating to parts or all of the Scheme area and relating to one or more of the aspects of the control of development and land use.
- 7.7.2 A town planning scheme policy shall become operative only after the following procedures have been completed—
  - (a) The Council, having resolved to adopt a draft town planning scheme policy, shall advertise a summary of the draft policy once a week for two consecutive weeks in a newspaper circulating in the area giving details of where the draft policy may be inspected and where, in what form, and during what period (being not less than 21 days) representations may be made to the Council.
  - (b) The Council shall review its draft town planning scheme policy in the light of any representations made and shall then decide to finally adopt the draft policy with or without amendment, or not proceed with the draft policy.
  - (c) Following final adoption of a town planning scheme policy, details thereof shall be advertised publicly and a copy kept with the scheme documents for inspection during normal office hours.
- 7.7.3 A town planning scheme policy may only be altered or rescinded by-
  - (a) Preparation and final adoption of a new policy pursuant to this clause, specifically worded to supersede an existing policy.
  - (b) Publication of a formal notice of the alteration or recission by the Council twice in a newspaper circulating in the area.
- 7.7.4 A town planning scheme policy shall not bind the Council in respect of any application for planning consent but the Council shall take into account the provisions of the policy and objectives which the policy was designed to achieve before making its decision.
- 7.7.5 In determining an application for Planning Consent, Council shall have regard to any Planning Policy adopted under the powers of this Scheme, and may impose conditions of consent in conformity with the requirements of that Policy".

W. D. BIGGS, President. W. JACOBS, Shire Clerk.

PD519

## TOWN PLANNING AND DEVELOPMENT ACT 1928 APPROVED TOWN PLANNING SCHEME AMENDMENT

Shire of York

Town Planning Scheme No. 1-Amendment No. 10

Ref: 853/4/34/1, Pt. 10.

It is hereby notified for public information, in accordance with section 7 of the Town Planning and Development Act 1928 that the Hon Minister for Planning approved the Shire of York Town Planning Scheme Amendment on 12 November 1990 for the purposes of rezoning Lots 149 and 150 Newcastle Street, from "Recreation" to "Residential" and amending the Scheme Maps accordingly

S. ADAMINI, President.

R. J. STEWART, Shire Clerk.

#### TOWN PLANNING AND DEVELOPMENT ACT 1928 APPROVED TOWN PLANNING SCHEME AMENDMENT

Town of Cottesloe

Town Planning Scheme No. 2-Amendment No. 9

Ref: 853/2/3/5, Pt. 9.

It is hereby notified for public information, in accordance with section 7 of the Town Planning and Development Act 1928 that the Hon Minister for Planning approved the Town of Cottesloe Town Planning Scheme Amendment on 12 November 1990 for the purpose of-

(a) Deleting the word "permitted" from within paragraph (ii) of paragraph (c) of Clause 3.4.2

of the Scheme Text and replacing it with the phrase "which Council may approve".

(b) Amending Table 2—Vehicle Parking Requirements—at Clause 5.5.2 of the Scheme Text by

adding the following—
" 11 Other Purpose To be determined by Council having regard to the nature of the use to be made of the site, the known or likely volume of goods or materials, or the numbers of people moving to or from the site and the likelihood or otherwise of congestion or traffic on any road or in other public places in the vicinity.

> C. D. MURPHY, Mayor. R. PEDDIE, Town Clerk.

PD601

#### METROPOLITAN REGION TOWN PLANNING SCHEME ACT 1959 METROPOLITAN REGION SCHEME—SECTION 33A AMENDMENT

Approved Amendment

Lots 1-6 Clarkson Road, Maylands

No.: 813/33A

File: 833-2-20-37

The Hon Minister for Planning has approved, without modification, the abovementioned amendment to the Metropolitan Region Scheme.

The amendment as shown on State Planning Commission Plan No. 4.1117, shall have effect as from the date of publication of this notice in the Gazette.

The Plan as approved can be viewed at-

- 1. Offices of the Department of Planning and Urban Development 469 Wellington Street Perth WA 6000
- 2. J S Battye Library Alexander Library Building Francis Street Northbridge WA 6000
- 3. Offices of the Municipality of the City of Stirling Civic Place Stirling WA 6021

GORDON G. SMITH, Secretary.

#### PD602

#### METROPOLITAN REGION TOWN PLANNING SCHEME ACT 1959

METROPOLITAN REGION SCHEME—S.33A AMENDMENT

Proposed Amendment for Exhibition and Comment Brockman Avenue, Bullcreek

No.: 831/33A

File: 833-2-17-18

Proposal

The purpose of the amendment is to transfer to the Urban Zone land in the Public Purposes Reservation designated for TAFE purposes which is now surplus to requirements.

Description

The effect of the amendment is to transfer Canning Loc 2434 Brockman Avenue, Bullcreek from the Public Purposes Reservation to the Urban Zone as shown on Plan No. 4.1151.

The State Planning Commission has certified that, in its opinion, the proposed amendment does not constitute a substantial alteration to the Metropolitan Region Scheme.

#### Exhibition

The proposed amendment will be exhibited for public comment during normal office hours at-

1. Office of the Department of Planning and Urban Development

Albert Facey House 469-489 Wellington Street

Perth WA 6000

2. J S Battye Library Alexander Library Building Cultural Centre

Francis Street

Northbridge WA 6000

3. Office of the Municipality of the City of Melville Almondbury Road Ardross WA 6156.

#### Submissions

Submissions on the proposal are invited and may be made (in duplicate) on submission forms available at the offices listed above and lodged at-

The Town Planning Appeal Committee

Hyatt Centre

87 Adelaide Terrace

Perth WA 6000.

Submissions must be lodged by 4.00 pm Friday, 25 January 1991.

GORDON G. SMITH, Secretary.

#### POLICE

#### PE301

#### **ROAD TRAFFIC ACT 1974**

ROAD TRAFFIC (FEES FOR VEHICLE LICENCES) REGULATIONS (No. 2) 1990

Made by His Excellency the Governor in Executive Council.

#### Citation

1. These regulations may be cited as the Road Traffic (Fees for Vehicle Licences) Regulations (No. 2) 1990.

#### Interpretation

2. In these regulations-

"Second Schedule" means the Second Schedule to the Act as amended by regulations published in the Gazette on 29 May 1987, 11 August 1989, 22 September 1989, 17 November 1989 and 29 August 1990.

#### Specified day

3. For the purposes of section 28A of the Act, the specified day in relation to the amendments effected by these regulations shall be 1 January 1991.

#### Second Schedule amended

4. Part III of the Second Schedule is amended by deleting Section AA and substituting the following Section-

#### Part III-Section AA

#### Licence Fees for Family Vehicles

Instead of a fee for a period of 12 months that is specified in Section A, there is payable for a family vehicle a reduced licence fee calculated as follows, subject to a rebate of-

- (a) except where paragraph (b) or (c) applies, an amount of \$20;
- (b) if the vehicle attracts a concession under either subsection (14d) or (16a) of section 19, but not both of those subsections, an amount that is twice the amount specified in paragraph (a); or
- (c) if the vehicle attracts concessions under both subsections (14d) or (16a) of section 19, an amount that is 4 times the amount specified in paragraph (a),

except that the licence fee calculated under this section, after deduction of the rebate, shall not in any event be less than \$1.

- (1) For a motor car with an engine other than rotary type—\$1.39 per power unit plus \$2.67 per 100 kg unit or part thereof of tare weight.
  - (2) For a motor car with a rotary type engine—\$5.05 per 100 kg unit or part thereof of tare weight.
- (1) For a motor wagon—
  - (a) with tare weight not exceeding 1 600 kg—\$1.66 per power unit plus \$3.23 per 100 kg unit or part thereof of tare weight;
  - (b) with tare weight exceeding 1 600 kg but not exceeding 2 600 kg—\$2.18 per power unit plus—
    - (i) \$72.01 for the first 1 700 kg or part thereof of tare weight; and
    - (ii) \$4.24 for each additional 100 kg unit or part thereof of tare weight;
  - (c) with tare weight exceeding 2 600 kg but not exceeding 3 100 kg—\$2.67 per power unit plus—
    - (i) \$140.50 for the first 2 700 kg or part thereof of tare weight; and
    - (ii) \$5.20 for each additional 100 kg unit or part thereof of tare weight. ".

By His Excellency's Command,

G. PEARCE, Clerk of the Council.

#### PE302

#### **ROAD TRAFFIC ACT 1974**

ROAD TRAFFIC (DRIVERS' LICENCES) AMENDMENT REGULATIONS (No. 4) 1990

Made by His Excellency the Governor in Executive Council.

#### Citation

1. These regulations may be cited as the Road Traffic (Drivers' Licences) Amendment Regulations (No. 4) 1990.

#### Commencement

2. These regulations shall come into operation on 1 January 1991.

#### Principal regulations

3. In these regulations the *Road Traffic (Drivers' Licences) Regulations 1975\** are referred to as the principal regulations.

[\*Reprinted in the Gazette of 2 July 1986 at pp. 2263-75. For amendments to 13 November 1990 see p. 336 of 1989 Index to Legislation of Western Australia and Gazettes of 30 March, 3 August and 7 September 1990.]

#### Regulation 14A amended

- 4. Regulation 14A of the principal regulations is amended—
  - (a) in item 3 by deleting "21.00" and substituting the following—
    - " 22.50 "; and
  - (b) in item 4 by deleting "70.00" and substituting the following—

    " 76.00 ".

#### Regulation 15A amended

- 5. Regulation 15A of the principal regulations is amended—
  - (a) by inserting after "prescribed" the following-
    - " amount or "; and
  - (b) by deleting paragraph (a) and substituting the following—
    - " (a) in the case of the fee payable under item 3 in regulation 14A, the amount of \$14.90; ".

By His Excellency's Command,

G. PEARCE, Clerk of the Council.

PE401

#### POLICE ACT 1892 POLICE AUCTION

Under the provisions of the Police Act 1892, unclaimed stolen and found property will be sold by public auction at the Property Tracing Section, Police Complex, Clarkson Road, Maylands, on Tuesday, 18 December 1990 at 9.00 a.m.

Auction to be conducted by Mr. K. Treloar, Government Auctioneer.

B. BULL, Commissioner of Police.

PE402

#### POLICE AUCTION

Under the provisions of the Police Act 1892, unclaimed stolen and found property will be sold by public auction at the premises of Karratha Auction Centre, 988 Croydon Road, Karratha, on Saturday, 8 December 1990 commencing at 10.00 a.m.

Auction to be conducted by Karratha Auction Centre, 988 Croydon Road, Karratha.

B. BULL, Commissioner of Police.

PE403

#### ROAD TRAFFIC ACT 1974

I Graham John Edwards, being the Minister for the Crown for the time being administering the Road Traffic Act 1974, acting pursuant to the powers conferred by section 83 (1) of that Act, and the consent of the local Authority/Authorities having been obtained and nominated for the purpose of a triathalon by members/entrants of the Youth for Christ on 24 November 1990 between the hours of 0800—1000 do hereby approve the temporary suspension of regulations made under such Act on the carriageways mentioned hereunder.

Racing to be confined to the extreme left hand side of the carriageway only on Rockingham Road, Kwinana Beach Road, South Kwinana Beach Road, Harrison Street, Val Street, The Esplanade, Hymus Street, Safety Bay Road, Oleander Avenue, Lease Road, Point Peron Road.

All participants in the cycling event are to wear approved head gear.

Dated 19 November 1990.

GRAHAM EDWARDS, Minister for Police.

PE404

#### ROAD TRAFFIC ACT 1974

I Graham John Edwards, being the Minister for the Crown for the time being administering the Road Traffic Act 1974, acting pursuant to the powers conferred by section 83 (1) of that Act, and the consent of the local authority/authorities having been obtained and nominated for the purpose of the 1990 Whitfords Fun Run by members/entrants of the Rotary Club of Whitfords on Sunday, 18 November 1990, between the hours of 8.30 am-11.15 am do hereby approve the temporary suspension of regulations made under such Act on the carriageways mentioned hereunder.

Racing to be confined to the extreme left hand side of the carriageway only on Flinders Avenue, Waterford Drive, Waraker Place, Hepburn Avenue, West Coast Highway, Marmion Avenue, Flinders Avenue.

Dated 17 November 1990.

GRAHAM EDWARDS, Minister for Police.

PE405

#### **ROAD TRAFFIC ACT 1974**

I Graham John Edwards, being the Minister for the Crown for the time being administering the Road Traffic Act 1974, acting pursuant to the powers conferred by section 83 (1) of that Act, and the consent of the local authority/authorities having been obtained and nominated for the purpose of a triathlon by members/entrants of the Sacred Heart College on Friday, 23 November 1990, between the hours of 2 pm-3.30 pm do hereby approve the temporary suspension of regulations made under such Act on the carriageways mentioned hereunder.

Racing to be confined to the extreme left hand side off the carriageway only on St Helier Drive, West Coast Drive, Whitfords Avenue, Northshore Drive, Oceanside Prom for the cycle event.

All participants to use dual use cycle ways where provided for the run event.

Dated 19 November 1990.

#### PE406

#### ROAD TRAFFIC ACT 1974

I Graham John Edwards, being the Minister for the Crown for the time being administering the Road Traffic Act 1974, acting pursuant to the powers conferred by section 83 (1) of that Act and the consent of the local authority/authorities having been obtained and nominated for the purpose of a criterium cycle race by members/entrants of the Goldfields Cycle Club (Inc) on December 5, 12, 19, 26 between the hours of 5.15 pm-6.15 pm, do hereby approve the temporary suspension of regulations made under such Act on the carriageways mentioned hereunder.

- 1. Racing to be confined to the extreme left hand side of the carriageway only on Kunanalling Avenue, Goongarri Way, Kalgoorlie/Boulder.
- 2. All participants to wear approved head protection at all times.

Dated 19 November 1990.

GRAHAM EDWARDS, Minister for Police.

#### **PE407**

#### **ROAD TRAFFIC ACT 1974**

I Graham John Edwards, being the Minister for the Crown for the time being administering the Road Traffic Act 1974, acting pursuant to the powers conferred by section 83 (1) of that Act and the consent of the local authority/authorities having been obtained and nominated for the purpose of cycle time trials by members/entrants of the Australian Time Trials Association (Inc) on November 20, 27 and December 4, 11, 18 between the hours of 1700-1900, do hereby approve the temporary suspension of regulations made under such Act on the carriageways mentioned hereunder.

- 1. Racing to be confined to the extreme left hand side of the carriageway only on Progress Drive, Bibra Drive, Hope Road—Bibra Lake.
- 2. All participants to wear approved head protection at all times.

Dated 19 November 1990.

GRAHAM EDWARDS, Minister for Police.

#### PE408

#### **ROAD TRAFFIC ACT 1974**

I Graham John Edwards, being the Minister for the Crown for the time being administering the Road Traffic Act 1974, acting pursuant to the powers conferred by section 83 (1) of that Act and the consent of the local authority/authorities having been obtained and nominated for the purpose of cycle time trials by members/entrants of the Australian Time Trials Association on 2 December 1990 between the hours of 0800-1000, do hereby approve the temporary suspension of regulations made under such Act on the carriageways mentioned hereunder.

1. Racing to be confined to the extreme left hand side of the carriageway only on Baile Road, Bannister Road—Canning Vale.

Dated 19 November 1990.

GRAHAM EDWARDS, Minister for Police.

#### PE409

#### ROAD TRAFFIC ACT 1974

I Graham John Edwards, being the Minister for the Crown for the time being administering the Road Traffic Act 1974, acting pursuant to the powers conferred by section 83 (1) of that Act and the consent of the local authority/authorities having been obtained and nominated for the purpose of cycle time trials by members/entrants of the Australian Time Trials Association (Inc) on 9 December 1990 between the hours of 0800-1000, do hereby approve the temporary suspension of regulations made under such Act on the carriageways mentioned hereunder.

1. Racing to be confined to the extreme left hand side of the carriageway only on Thomas Road to Abercrombie Road. Return to start.

Dated 19 November 1990.

PE410

#### **ROAD TRAFFIC ACT 1974**

I Graham John Edwards, being the Minister for the Crown for the time being administering the Road Traffic Act 1974, acting pursuant to the powers conferred by section 83 (1) of that Act, and the consent of the local authority/authorities having been obtained and nominated for the purpose of cycle races by members/entrants of Peel District Cycle Club on 25 November and 16 December 1990, between the hours of 0830-1200, do hereby approve the temporary suspension of regulations made under such Act on the carriageways mentioned hereunder.

Racing to be confined to the extreme left hand side of the carriageway only on Marungi Way, Yanagin Road, Riverside Gardens-Mandurah.

All participants to wear approved head protection at all times.

Dated at Perth this 19th day of November 1990.

GRAHAM EDWARDS, Minister for Police.

#### PORT AUTHORITIES

PH401

#### **ESPERANCE PORT AUTHORITY ACT 1968**

Application for Lease

In accordance with the provisions of section 26 of the Esperance Port Authority Act 1968. The Esperance Port Authority advertises that application has been made by B. McCormack and P. Wardle to lease a portion of land vested in the Esperance Port Authority for a term exceeding the three years for the purpose of establishing a recreational facility.

Dated 19 November 1990.

C. A. STEWART, General Manager.

#### PREMIER AND CABINET

PR401

#### ADMINISTRATION OF ACTS

Department of the Premier, Perth, 20 November 1990.

It is hereby notified for public information that His Excellency the Governor in Executive Council has been pleased to commit the administration of the Goldfields-Esperance Development Authority Act to the Minister for Goldfields.

G. C. PEARCE, Chief Executive.

#### RACING AND GAMING

**RA401** 

#### SUMMARY OF LIQUOR LICENSING APPLICATIONS

The following is a summary of applications received under the Liquor Licensing Act 1988 and required to be advertised. Any person wishing to obtain more details about any application, or about the objection process, should contact the Liquor Licensing Division, 1st Floor, Hyatt Centre, 87 Adelaide Terrace, Perth (telephone: 425 1888), or consult a solicitor or relevant industry organisation.

App. No.	Applicant	Nature of Application	Last Day for Objections
Transfer o	of Licence		
109	Gary St John Stevenson	Application for transfer of a liquor store licence for premises known as Cowaramup Liquor Store from Ranga Tiki Investments P/L.	24/11/90
110	Manyways P/L	Application for a Liquor Store licence for premises known as Liquor Locker situated North Beach from Coda P/L.	23/11/90

App. No.	Applicant	Nature of Application	Last Day for Objections
New Licer	nce		
25A/90	T. C. Scott	Application for a liquor store licence in respect of Bridgetown Liquor Store 97 Hampton Street, Bridgetown.	3/12/90
48B/90	Collins Food (Restaurants) P/L	Application for a restaurant licence in respect of Sizzlers Steak Seafood Salad, Belridge Shopping Centre Ocean Reef Rd., Beldon.	10/12/90
49B/90	Koombana Bay Sailing Club Inc.	Application for a club licence in respect of Koombana Bay Sailing Club Inc, Koombana Dve, Bunbury.	12/12/90
54B/90	Collins Food (Restaurants) P/L	Application for a restaurant licence in respect of Sizzlers Steak Seafood Salad, Cnr Scarborough Beach Rd., & Liege St., Innaloo.	7/12/90
55B/90	Doubleview Cricket Club Inc.	Application for a club restricted licence in respect of the Doubleview Cricket Club Inc., Calais Rd., Scarborough.	12/12/90
56B/90	Playlovers Inc.	Application for a club restricted licence in respect of Playlovers Inc., Draper St., Floreat Park.	12/12/90
57B/90	West Stirling Baseball Club Inc.	Application for a club restricted licence in respect of West Stirling Baseball Club Inc., Millington Reserve, Elliott Rd., Karrinyup.	4/12/90
58B/90	J. H. & S. J. Jackson	Application for a producers licence in respect of Geographe Estate Winery Restaurant, Lot 4, Meelup, via Dunsborough.	6/12/90

This notice is published under section 67 (5) of the Liquor Licensing Act 1988.

G. B. AVES, Director of Liquor Licensing.

#### **RA402**

#### SUMMARY OF LIQUOR LICENSING APPLICATIONS

The following is a summary of applications received under the Liquor Licensing Act 1988 and required to be advertised. Any person wishing to obtain more details about any application, or about the objection process, should contact the Liquor Licensing Division, 1st Floor, Hyatt Centre, 87 Adelaide Terrace, Perth (telephone: 425 1888), or consult a solicitor or relevant industry organisation.

App. No.	Applicant	Nature of Application	Last Day For Objections.
REMOVAL	OF LICENCE		
61B/90	Cats Football and Sporting Club Inc	Application for a club licence in respect of Cats Football and Sporting Club Inc.	22/12/90
62B/90	Letton P/L T/F the Yellowdine Trust T/A the Yellowdine Road- house	Application for a restaurant licence in respect of the Yellowdine Roadhouse Lot 22 Gt Eastern Highway, Yellowdine.	12/12/90
63B/90	Greenbushes Golf Club Inc	Application for a club licence in respect of Greenbushes Golf Club Inc., Boyup Brook Road, Greenbushes.	12/12/90
29A/90	Boat Torque Cruises P/L	Application for a special facility licence in respect of <i>Captains Lady</i> , Pier 4 Barrack Street Jetty.	14/11/90

App. No.	Applicant	Nature of Application	Last Day For Objections.
30A/90	Michele Gino	Application for a special facility licence in respect of Karoke Japanese Singa- long Lounge Bar, Unit G3 Orchard Village, corner Milligan and Wellington Streets, Perth.	12/12/90
31A/90	J. Lawson, D. Popham, D. Kaufman, J. Ot- tomar Fehlauer	Application for a cabaret licence in respect of the Northam Tavern, 75 Fitzgerald Street, Northam.	12/12/90
TRANSFEF	R OF LICENCE		
111	Janiec Nominees P/L	Application for transfer of a restaurant licence for premises known as Skippers Restaurant situated in Mandurah from Brian Rhodes (anors).	29/11/90
112	Peter Joseph Hickey	Application for transfer of a tavern licence for premises known as Goodtime Charlies Bar & Grill situated in Perth from Greater Union Screen Entertainment.	28/11/90
113	Toni Elizabeth Powell	Application for transfer of a tavern licence for premises known as Borden Tavern from Derek Powell.	29/11/90
114	Westgate Management P/L	Application for transfer of a hotel li- cence for premises known as Wedgetail Inn situated in Cocklebiddy from Obibend P/L.	4/12/90
115	Coalville P/L	Application for transfer of a liquor store licence for premises known as Waratah Wine Bin situated in Nedlands from Gleddon Nominees P/L.	24/11/90
116	Dilcal Nominees P/L	Application for transfer of a liquor store licence for premises known as Triffid Cellars situated Victoria Park from Arathorn P/L.	30/11/90
117	Daniel Patrick O'Dea and Patri- cia O'Dea	Application for transfer of a hotel licence for premises known as Hordern Hotel situated in Narrogin from Stephen John and Margarite Rawle.	29/11/90
118	Westgate Management Ltd	Application for transfer of a hotel licence for premises known as Balladonia Hotel situated in Norseman from Obibend P/L.	4/12/90

This notice is published under section 67 (5) of the Liquor Licensing Act 1988.

G. B. AVES, Acting Director of Liquor Licensing.

#### STATE ENERGY COMMISSION

SJ301

#### STATE ENERGY COMMISSION ACT 1979

STATE ENERGY COMMISSION (ELECTRICITY AND GAS CHARGES) AMENDMENT BY-LAWS (No. 3) 1990

Made by the State Energy Commission of Western Australia with the approval of His Excellency the Governor in Executive Council.

Citation

1. These by-laws may be cited as the State Energy Commission (Electricity and Gas Charges) Amendment By-laws (No. 3) 1990.

#### By-law 14 amended

- 2. By-law 14 of the State Energy Commission (Electricity and Gas Charges) By-laws  $1978^*$  is amended in sub-bylaw (1) (e) by deleting "means the maximum endorsed industry price of automotive distillate for Perth" and substituting the following—
  - "means the sum of the arithmetic average of the Maximum Endorsed Company Prices for automotive distillate and the State Government Franchise fees and supplements for automotive distillate in Perth, using the figures".

[\*Published in the Gazette of 23 June 1978 at pp. 2055-2064. For amendments to 26 September 1990 see pp. 351-353 of 1989 Index to Legislation of Western Australia and Gazette of 29 June 1990.]

M. DULANEY, Secretary, the State Energy Commission of Western Australia

Approved by His Excellency the Governor in Executive Council.

G. PEARCE, Clerk of the Council.

#### STATE TAXATION

SX401

#### PAY-ROLL TAX ASSESSMENT ACT 1971

Notice of Exemption of Charitable Body

Notice is hereby given under the provisions of section 10 (3) of the Pay-roll Tax assessment Act, that Leedal Pty Ltd as trustee for Fitzroy Crossing Trust is declared to be exempt for the purposes of section 10 (1) (k) of the Act, in relation to its charitable objects.

Dated 11 November 1990.

KEITH WILSON, Acting Minister for Finance and Economic Development.

#### TRANSPORT

**TR401** 

#### METROPOLITAN (PERTH) PASSENGER TRANSPORT TRUST ACT 1957

Membership of Trust

I, Pam Beggs being the Minister administering the Metropolitan (Perth) Passenger Trust Act 1957, appoint in accordance with the provisions of section 7 (2) of that Act, David Norman Gilham as a Member of the Metropolitan (Perth) Passenger Transport Trust for a period of two years commencing 28 November 1990.

PAM BEGGS, Minister for Transport.

**TR402** 

#### ALBANY PORT AUTHORITY ACT

Office of the Minister for Transport, Perth.

It is hereby notified for general information that His Excellency the Governor, in Executive Council, has approved the re-appointment of Mr William John Plewright as Member and Chairman of the Albany Port Authority for a period expiring on 31 October 1993, in accordance with the provisions of sections 4 and 6 of the Act.

PAM BEGGS, Minister for Transport.

**TR403** 

#### FREMANTLE PORT AUTHORITY ACT 1902

Office of the Minister for Transport,
Perth.

It is hereby notified for your general information that His Excellency the Governor, in Executive Council, has approved the appointment of Mr William Ian McCullough as Member and Chairman of the Fremantle Port Authority for a period expiring on 31 October 1993.

This appointment is in accordance with sections 3, 4 and 6 of the Fremantle Port Authority Act 1902, as amended.

PAM BEGGS, Minister for Transport.

#### WATER AUTHORITY

#### WA201

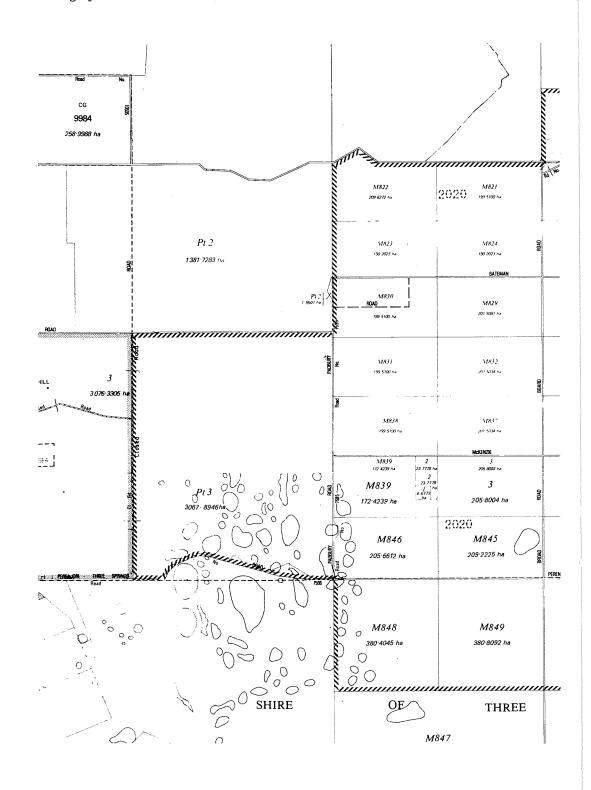
At a meeting of the Executive Council held in the Executive Council Chambers, Perth, this 20th day of November 1990 the following Order in Council was ordered to be issued.

#### COUNTRY AREAS WATER SUPPLY ACT 1947

Variation (Addition) to Three Springs Country Water Area ORDER IN COUNCIL

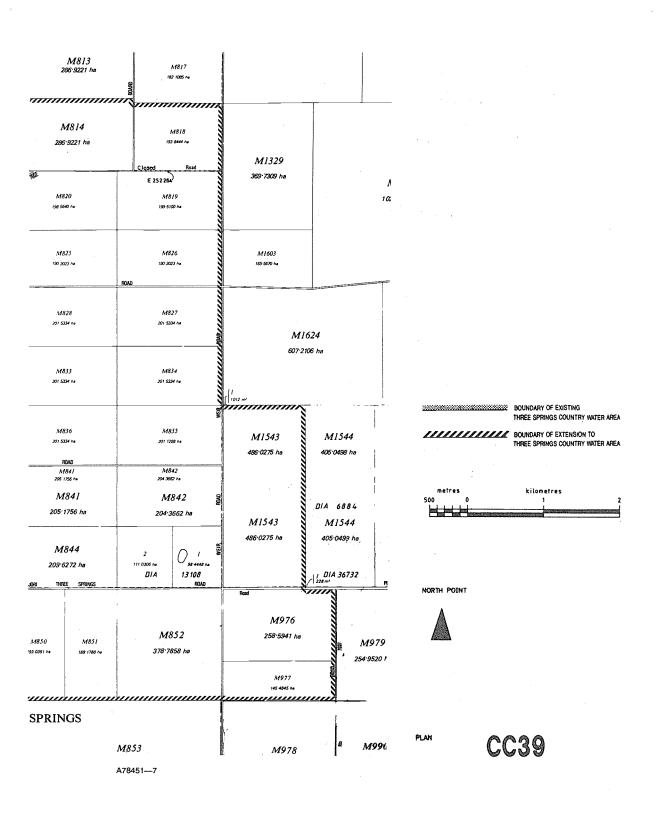
File: A12303.

Whereas it is enacted by section 8 (1) (b) of the Country Areas Water Supply Act 1947, that the Governor may, by Order in Council, alter or extend the boundaries of any country water area, now, therefore the Governor acting by and with the advice and consent of the Executive Council does



hereby alter the Three Springs Country Water Area by the addition of that portion of land delineated and shown with symbolised boundary \*\*Exercise\*\* on Water Authority of Western Australia Plan CC39 depicted below.

G. PEARCE, Clerk of the Council.



#### WA202

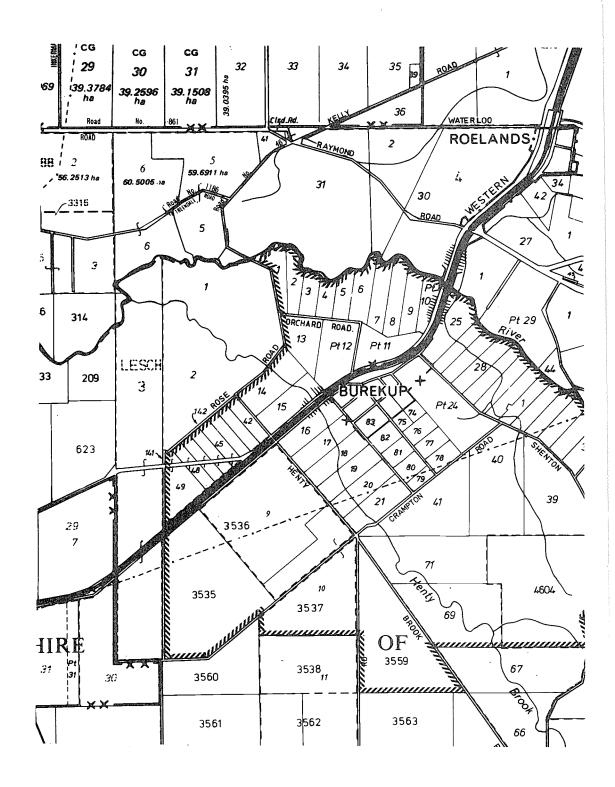
At a meeting of the Executive Council held in the Executive Council Chambers, Perth, this 20th day of November 1990 the following Order in Council was ordered to be issued.

#### **COUNTRY TOWNS SEWERAGE ACT 1948**

Burekup Sewerage Area ORDER IN COUNCIL

File: A13984.

Whereas it is enacted by section 4 (a) of the Country Towns Sewerage Act 1948, that the Governor may, by Order in Council, constitute any part or parts of the State outside the boundaries of the Metropolitan Water, Sewerage and Drainage Area as constituted and defined by Act No. 43 of 1909

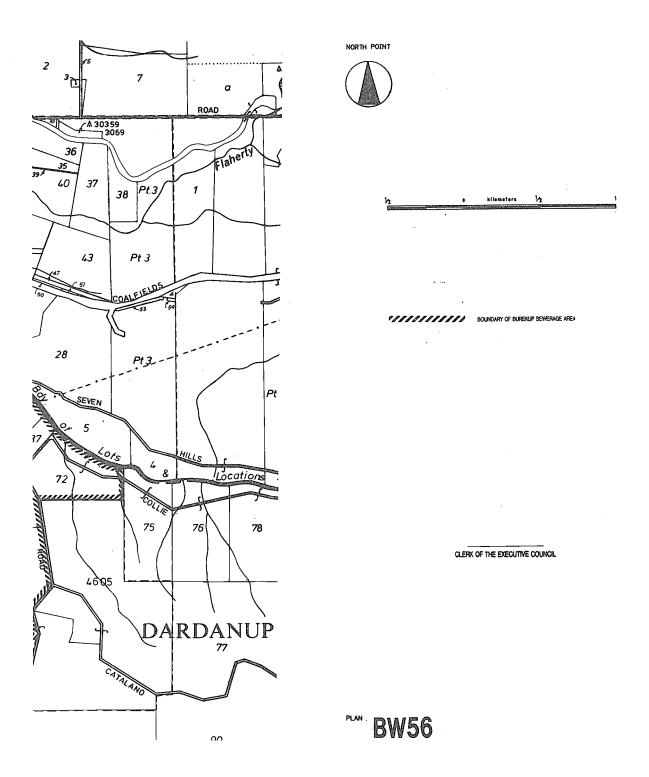


(as amended from time to time), as a sewerage area or sewerage areas under such name or names as may be directed by the Order in Council, now, therefore, I, the Governor, acting by and with the advice and consent of the Executive Council, do hereby constitute the sewerage area as defined in the schedule hereunder and assign the name Burekup Sewerage Area thereto.

G. PEARCE, Clerk of the Council.

#### Schedule

All that area of land delineated and shown with symbolised boundary and should water Authority of Western Australia Plan BW56 hereunder, as kept in the Water Authority of Western Australia.



#### WA401

#### RIGHTS IN WATER AND IRRIGATION ACT 1914

#### WATER AUTHORITY OF WESTERN AUSTRALIA

Notice under Section 13 of the Act (Regulation 14 (1))

The application in the following schedule has been received for a licence to divert, take and use water from the Warren-Donnelly Rivers System.

Any owner or occupier of land within 4.8 kilometres of the applicants land and contiguous to the watercourse may object to that application.

Objections should be sent to reach me at the Water Authority, PO Box 305 Bunbury, prior to 10 December 1990 by certified mail.

C. ELLIOTT, Regional Manager, South West Region, Water Authority of W.A.

#### Schedule

Occupier	Postal Address	Description of Land
Della Vedova, D. P.	PO Box 89 Pemberton	Nelson loc. 5034 Eastbrook

#### TENDERS

#### ZT101

#### BUILDING MANAGEMENT AUTHORITY

#### Acceptance of Tenders

Tender No.	Project	Contractor	Amount
<del></del>			\$
24903	Joondalup College of TAFE—Passenger Lift	Otis Elevator Co. Pty Ltd	98 791
24907	Queens Park Child Health Centre—Fire Restoration Stage 2	Robert Hughes Builder	87 690
24905	Derby Hospital—Maternity, Kitchen and Dining—Power Supply Upgrade	Wardle & Yates Electrical Co. Pty Ltd	36 778

C. BURTON, Executive Director, Building Management Authority.

#### ZT201

#### MAIN ROADS DEPARTMENT

#### Tenders

Tenders are invited for the following projects.

Tender documents are available from the Contracts Clerk, Ground Floor, Main Roads Department, Waterloo Crescent, East Perth.

Tender No	Description	Closing Date
		1990
144/90	Supply and Delivery of One (1) only Single Berth Caravan Sleeper Kitchen and Ablution	5 December
128/90	Supply and Delivery of 14 mm and 10 mm crushed aggregate, various roadside dumpsites, Northam Division	29 November
92/90	Construction of second carriageway—Bunbury Highway (Glen Iris Section)	18 December
108/90	Cold planing and asphalt surfacing, Narrows Bridge—Night Work	29 November

#### **ZT202**

#### Acceptance of Tenders

Contract No.	Description Successful Tenderer		Amount	
			_	\$
76/90	Supply and Delivery of Marking Paint, Thinners an	White Road d Cosolvents	Dulux Australia	1 227 000.00
67/90	Supply and Delivery of Aggregate—Albany Division	of Crushed	The Readymix Group Pioneer Concrete (WA) Pty Ltd	220 403.54 181 588.61
44/90	Bituminous Sealing and Kalgoorlie	Resealing,	Boral Asphalt	422 334.11

J. F. ROSE, Acting Director, Administration and Finance.

#### ZT501

## MARINE AND HARBOURS ACT 1981 Dredging at Kalbarri of the Murchison River—Ocean Entrance

Contract No.	Project	Closing Date	Tender Document from
E100	Dredging at Kalbarri of the Murchison River—Ocean Entrance	4/12/90 2.30pm	Administration Assistant Engineering Division

Dredging at Kalbarri of the Murchison River—Ocean Entrance.

Tender Documents available from Monday 19 November on payment of a non-refundable deposit of \$15.00.

M. J. PAUL, Director Engineering

#### ZT301

#### STATE TENDER BOARD OF WESTERN AUSTRALIA

Tenders Invited

Tender forms and full particulars of the Schedule hereunder may be obtained on application at the State Tender Board, 815 Hay Street, Perth, 6000.

TELEPHONE No. 222 8491 or 222 8241

FACSIMILE No. 321 7918

Date of Advertising	_	Description	Date of Closing
Nov 9	50A1990	Furniture Group 4—Hostel and Residential including Beddings, Mattresses and Blinds for various Government Departments—One (1) year period with the option of extending for a further one (1) year period—Group Class No. 7105	November 29
Nov 9	606A1990	Forty Thousand (40,000) Bath Towels for the Hospital Laundry & Linen Service—Group Class No. 7210	November 29
Nov 16	615A1990	Supply, Delivery and Installation of X-Ray Equipment for the Health Dept—Group Class No. 6525	December 6
		For Service	
Nov 2	222A1990	Provision of Motor Vehicles to Homeswest on a two year fully maintained non-residual operating lease basis—SECWA Code: AAAV	December 6
Nov 23	224A1990	Contract Cleaning Belridge Senior High School—Ministry of Education—One year period—Group Class No: ABAA	December 13
Nov 23	225A1990	Contract Cleaning Cockburn District Office—Ministry of Education—One year period—Group Class No: ABAA	December 13

#### STATE TENDER BOARD OF WESTERN AUSTRALIA—continued

Tenders Invited—continued

Date of Advertising		Description	Date of Closing
		For Sale	
Nov 9	607A1990	1980 Chamberlain Rubber Tyred Tractor (MRD 4627) for the Main Roads Department—Welshpool	November 29
Nov 9	608A1990	One (1) only Secondhand Wash Up Caravan (MRD 0669) for the Main Roads Department—	November 29
Nov 9	609A1990	Welshpool	November 29
Nov 9	610A1990	One (1) only Secondhand 1981 Stalker 3" Submersible Water Pump & Accessories (MRD 5264) for the Main Roads Department— Welshpool	November 29
Nov 16	612A1990	One (1) only Secondhand Mercedes Benz Prime Mover (MRD 4174)—Recall—for the Main Roads Dept—Welshpool	December 6
Nov 16	613A1990	Surplus Unisys Mainframe Equipment for the Department of Land Administration	December 6
Nov 16	614A1990	One (1) only Secondhand Napier Land Conditioner LC260 Mower (MRD 6711) for the Main Roads Dept—Carnarvon	December 6
Nov 23	616A1990	1989 Holden Commodore VN Station Wagon (MRD A592)—Recall for the Main Roads	December 13
Nov 23	617A1990	Department—Welshpool	
Nov 23	618A1990	the Main Roads Dept—Welshpool One (1) only Secondhand 1985 Ford Trader Flat Top Truck (MRD 8532) for the Main Roads	December 13
Nov 23	619A1990	Dept—Welshpool	December 13  December 13

Tenders, addressed to the Chairman, State Tender Board, 815 Hay Street, Perth 6000 will be received for the abovementioned tenders until 10.00 am on the date of closing.

Tenders must be properly endorsed on envelopes otherwise they are liable to rejection. No tender necessarily accepted.

L. W. GRAHAM, Chairman, State Tender Board.

#### **ZT302**

#### Accepted Tenders

	<b>1</b>		
Schedule No.	Particulars	Contractor	Rate
	Supply and Del	ivery	
458A1990	Supply and Delivery of a Coronary Care and Ward Physiological Monitoring System for the Royal Perth Hospital Group Class No: 6515	Hewlett-Packard	\$504,536.00 Total Price
566A1990	Supply and Delivery of Trucks for Westrail	Various	Details on Request
578A1990	Supply and Delivery of One (1) Only Moulder, Woodworking (4 Sided) Machine for The Leederville College of TAFE Group Class No: 3220	Ron Mack Machinery	\$126,750.00 Total Cost

#### STATE TENDER BOARD OF WESTERN AUSTRALIA—continued

Accepted Tenders—continued

Schedule No.	Particulars	Contractor	Rate
	Purchase and Re	moval	
600A1990	1988 Nissan Navara King Cab Van (MRD 2714)—Re-Call—Welshpool	William Wood Motors	\$6,075.00
601A1990	1988 Holden Jackaroo 4x4 Station Wagon (6QR 641)	A.J. Auto Wholesalers	Item : \$15,287.00
	1987 Nissan Pintara Station Wagon (6QO 385)	Olympic Motor Co.	Item 2 \$10,020.00
	1989 Mitsubishi Pajero 4x4 Station Wagon (6QW 131)	Garth Berg	Item 5 \$16,500.00
	1988 Mitsubishi L300 4x4 Van (6QM 891)	Robert Campbell	Item 4 \$12,572.00
	1989 Ford Spectron 4x2 Mini Bus (6QS 650)—Mundaring	Travel-Trend	Item \$ \$10,500.00
602A1990	1988 Nissan Navara 4x4 King Cab Utility (6QR 246)	Olympic Motor Co.	Item : \$9,761.00
	1988 Nissan Navara 4x4 King Cab (6QR 931)—Mundaring	Olympic Motor Co.	Item : \$11,061.00
603A1990	1985 Nissan 4x2 Utility (6QF 259)	R. & B. Butcher	Item : \$5,250.00
	1989 Ford Falcon Station Wagon (6QU 892)	Olympic Motor Co.	Item 5 \$13,800.00
	1988 Holden Commodore VL Sedan (6QH 968)—Mundaring	Daren Lynn	Item 3 \$11,500.00
	Decline of All Te	nders	
555A1990	1988 Mitsubishi Express Van 4WD (MRD A069)—Welshpool	Item 1	
592A1990	1988 Holden Commodore VL Sedan (MRD 2799)	Item 1	
	1988 Toyota Hiace Combi (MRD 2835)—Welshpool	Item 2	
593A1990	1989 Holden Commodore VN Station Wagon (MRD A592)—Welshpool	Item 2	

#### ZT401

#### WATER AUTHORITY OF WESTERN AUSTRALIA

#### Tenders

Tenders are invited for the projects listed below and will be accepted up to 2.30 pm on the closing date

Tender documents are available from the Supply Services Branch, Level 2, Entry 4, John Tonkin Water Centre, 629 Newcastle Street, Leederville, WA 6007.

Tender documents must be completed in full, sealed in the envelope provided and placed in the Tender Box located at the above Leederville address.

The lowest or any tender may not necessarily be accepted.

Contract No.	Description	Closing Date
		1990
AP 902053	Supply of Stainless Steel Repair Clamps for a Twelve (12) Month Period	11 December
AP 903015	Hire of Manned Plant to Major Projects Branch to 31 December 1991.	27 November
AV 903324	Supply of One (1) 15 000 kg G.V.M. Tray Top Truck in accordance with specification 90V/9	11 December
AV 903325	Supply of One (1) 15 000 kg G.V.M. Tray Top Truck in accordance with specification 90V/10	11 December

#### ZT402

#### Accepted Tenders

Contract	Particulars	Contractor	Price
NM 900213	Construction of a 225 m <sup>3</sup> Reinforced Concrete Circular Roofed Tank or alternative at Tjirrkarli	Tank Systems Australia Pty Ltd	\$37 304
MM 900214	Supply and Commissioning of a 30 kW Wind Turbine for the Denham Town Water Supply, Monkey Mia Road, Denham	Westwind Turbines— GB&GFHillPtyLtd	\$62 250

W. COX, Managing Director.

#### Public Notices

#### **ZZ201**

#### TRUSTEES ACT 1962

Creditors and other persons having claims to which section 63 of the Trustees Act 1962 relates in respect of the estate of Jack Ernest Bentley, late of 62 Steere Street, Bridgetown in the State of Western Australia, who died on the 3rd April 1990 are required by the personal representative to send particulars of their claims addressed to the Executrix of the Will of Jack Ernest Bentley deceased, care of Basil Israel, 20a Giblett Street, Manjimup by the 24th day of December 1990, after which date the personal representative may convey or distribute the assets having regard only to the claims of which the personal representative then has notice.

BASIL ISRAEL, Solicitor for the Executrix.

#### **ZZ202**

#### TRUSTEES ACT 1962

#### NOTICE TO CREDITORS AND CLAIMANTS

Creditors and other persons having claims (to which section 63 of the Trustees Act relates) in respect of the Estates of the undermentioned deceased persons are required to send particulars of their claims to me on or before the 21st day of December 1990, after which date I may convey or distribute the assets, having regard only to the claims of which I then have notice.

Andrews, Maurice Jeffrey, late of Unit 22/12 Elvire Street, Midland, died 30/9/90.

Brooks, Reginald Phillip, formerly of Stuart Downs Station, Esperance, late of 93 Hillman Street, Albany, died 6/10/90.

Bruce, Kathleen Louisa, late of 434 Canning Highway, Attadale, died 4/11/90.

Chapman, Mary, late of Homes of Peace, Inglewood, died 8/10/90.

Cocking, Stephen Thomas, late of Bassendean Nursing Home, 27 Hamilton Street, Bassendean, died 25/10/90.

Cox, George McEwan, late of Leighton Nursing Home, 40 Florence Street, West Perth, died 31/10/90.

Kaminskas, Jonas, late of Unit 11, 35 Sherwood Street, Maylands, died 26/10/90.

Lambert, Marjorie, late of St Florence Nursing Home, 32 Whatley Crescent, Mount Lawley, died 11/10/90.

Louden, Joy Helena, late of 77 Rosedale Street, Floreat Park, died 22/10/90.

McCartney, Henry Neil, late of Unit 27/122 Terrace Road, Perth, died 30/10/90. Mildern, Florence Dorothy, late of 17 Woolowra Road, Greenmount, died 14/9/90.

Munt, Charles Jack, late of 103 Coode Street, South Perth, died 21/10/90. Neil, Violet, late of 10B Priestly Street, Embleton, died 26/10/90.

Parnell, Dorothy Susan, late of St Davids Nursing Home, 19 Lawley Crescent, Mount Lawley, died 18/10/90.

Rapu, Nicolaos Yoann, also known as Rapu Nicolaos, late of 11 Priske Way, Rivervale, died 12/10/90. Rintoul, Rose, late of 3 Turner Street, Kalgoorlie, died 6/10/90.

Sampson, Alfred James, late of 9B Tribute Street, West Shelley, died 29/10/90.

Shelley, Edith May, late of Fremantle Nursing Home, 162 Holland Street, Palmyra, died 29/10/90. Terwey, Margaret Rose, late of Mount Henry Hospital, Cloister Avenue, Como, died 11/10/90.

Venville, Etheldreda, also known as Venville Dreda, late of Como Lodge, 36 Talbot Avenue, Como, died 21/10/90.

William, Sid, late of 15 Purkiss Street, Cannington, died 26/10/90.

Willsea, Henry Clifton, late of 58/98 Ellersdale Road, Warwick, died 12/9/90.

Wright, Margaret, late of Casson House, 2-10 Woodville Street, North Perth, died 5/11/90.

Dated this 19th day of November 1990.

K. E. BRADLEY, Public Trustee, Public Trust Office, 565 Hay Street, Perth 6000. 7.7.203

## TRUSTEES ACT 1962 NOTICE TO CREDITORS AND CLAIMANTS

Creditors and other persons having claims (to which section 63 of the Trustees Act 1962 relates) in respect of the estates of the undermentioned deceased persons, are required to send particulars of their claims to R&I Trustees Limited of 5th Floor, 54-58 Barrack Street, Perth on or before the expiration of one month from the date of publication of this notice after which date the Company may convey or distribute the assets, having regard only to the claims of which it then has notice—William Denis Sims, late of 1/355 Canning Highway, Como, Electrical Fitter, died 30/8/90.

Pieter Louis Botha Van Wyk, late of 53/2 Theakston Green, Leeming, Retired Sales Administrator, died 21/10/90.

Dated 19 November 1990.

A. J. HALL, Business Development Officer.

**ZZ204** 

#### TRUSTEES ACT 1962

#### Notice to Creditors and Claimants

Creditors and other persons having claims (to which section 63 of the Trustees Act relates) in respect of the estates of the under-mentioned deceased persons are required to send particulars of their claims to Mallesons Stephen Jaques, 225 St George's Terrace Perth (Box B75 GPO Perth 6001) by the 24th day of December 1990 after which date the executor or administrator, as the case may be, may convey or distribute the assets having regard only to the claims of which he then has notice.

Broad, Gladys Margery, late of North Midland District Hospital, Three Springs, Widow who died 30th July 1990 at Three Springs.

Elcox, Myles Dennis, late of 45 Hampshire Street, East Victoria Park, Gardener who died 1st October 1990 at Shenton Park.

Robinson, Kathleen Marion, late of Apartment 22, 52-54 Liege Street, Woodlands, widow who died 13th September 1990 at Nedlands.

Sims, Katherine formerly of 291 Oceanic Drive, City Beach late of Como Nursing Home, Talbot Avenue, Como, Widow who died on 14th October 1990 at Como.

Skinner, Mona Myrtle, late of 1 Ashby Terrace Viveash, Widow who died on the 26th August 1990 at Greenmount.

Warren, Thornton Arrowsmith, late of Lot 12 Robinson Road, Mahogany Creek, Retired Actuary who died 8th October 1990 at Perth.

York, David Henry, late of "Anameka Farms" Tammin, Farmer who died on 18th May 1990 at Kellerberrin.

Dated 23 November 1990.

ZZ401

#### COMPANIES (WESTERN AUSTRALIA) CODE

Section 411

#### NOTICE OF FINAL MEETING OF MEMBERS AND CREDITORS

Dune Petroleum Pty Ltd (In Liquidation)

Notice is hereby given that pursuant to the Companies (Western Australia) Code the final meeting of the members and creditors of Dune Petroleum Pty Ltd (in liquidation) will be held at the offices of Hibben & Associates Pty Ltd, 4 Emerald Terrace West Perth on Thursday 27 December 1990 at 10.30 a.m.

#### Agenda

- 1. To consider the Liquidator's final report and explanation of realization of assets.
- 2. To finalise the Liquidation.
- 3. To fix the Liquidator's remuneration.
- 4. To approve the destruction of the records of the company pursuant to section 425.
- 5. General Business.

Dated 14 November 1990.

#### **ZZ402**

#### DISSOLUTION OF PARTNERSHIP

The partnership between Purfict Pty Ltd and Elvera Margaret Nirella, trading as Jeanne Cooper Beauty Therapy School, commenced 16 January 1990 and was dissolved 29 October 1990.

Elvera Margaret Nirella has no further involvement with this business, or the use of the business name.

JEANNE COOPER, Jeanne Cooper Beauty Therapy School and Purfict Pty Ltd.

**ZZ403** 

#### COMPANIES (WESTERN AUSTRALIA) CODE

Section 459 (6) and (7)

Notice is hereby given pursuant to the provisions of section 459 (7) of the Code that the registration of Alan Cough Realty Pty. Ltd. C0740077X was reinstated in accordance with the terms of an order of the Supreme Court of Western Australia made on 24 October 1990 an office copy of which order was lodged with the Commission as required by section 459 (6) of the Code on 8 November 1990.

I. STODART, A person authorised by the Commissioner for Corporate Affairs as Delegate of the National Companies and Securities Commission.

**ZZ501** 

#### **CHARITABLE TRUSTS ACT 1962**

Notice is hereby given that a Scheme has been proposed pursuant to Part III of the Charitable Trusts Act 1962 by the City of Perth whereby the land held on trust by the City of Perth known as the East Victoria Park Infant Health Centre shall be sold and the proceeds applied for the purpose of the promotion of infant and preschool health care, education and recreation within the area of Victoria Park.

An application pursuant to section 10 of the Charitable Trusts Act 1962 for approval of the Scheme will be heard by the Supreme Court on 15 January 1991 at 10.30 o'clock in the forenoon at the Supreme Court, Perth. Any person desiring to oppose the above Scheme must give written notice of his intention to do so to the City of Perth, the Principal Registrar of the Supreme Court and the Hon Attorney General not less than seven days before the date of the proposed hearing.

NORTHMORE HALE DAVY & LEAKE, Solicitors for the City of Perth.



## THE ABORIGINAL LAND INQUIRY REPORT BY PAUL SEAMAN, Q.C. SEPTEMBER, 1984

Price -

Counter Sales - \$11.30

Mailed plus postage on 600 grams

### Loose Statutes for 1990

### Acts passed by State Parliament in the Second Session of the Thirty-third Parliament

٨	ct	N	Δ
A	C. E.	1.04	( P

#### Title

- 1 Parks and Reserves Amendment Act
- 2 Coal Mines Regulation Amendment Act
- 3 Supply Act
- 4 Treasurer's Advance Authorisation Act
- 5 Offenders Probation and Parole Amendment Act
- 6 Acts Amendment (Perth Market Authority) Act
- 7 State Planning Commission (Amendment and Validation) Act
- 8 Justices Amendment Act
- 9 Collie Coal (Western Collieries) Agreement Amendment
- 10 Acts Amendment (Gold Banking Corporation) Act
- 11 Land Tax Assessment Amendment Act
- 12 Acts Amendment (Petroleum) Act
- 13 Petroleum (Submerged Lands) Registration Fees Amendment Act
- 14 Petroleum (Registration Fees) Amendment Act
- 15 Casino (Burswood Island) Agreement Amendment Act
- 16 Lotteries Commission Act
- 17 Marketing of Potatoes Amendment Act
- 18 Seniors (Water Service Charges Rebates) Act
- 19 Acts Amendment (Chemistry Centre (W.A.)) Act
- 20 Stamp Amendment Act
- 21 Reserves and Land Revestment Act
- 22 Mining Amendment Act
- 23 Registration of Births, Deaths and Marriages Amendment Act
- 24 Guardianship and Administration Act
- 25 Supreme Court Amendment Act
- 26 Racecourse Development Amendment Act
- 27 Mining Development Act Repeal Act
- 28 Explosives and Dangerous Goods Amendment Act
- 29 Boxing Control Amendment Act
- 30 Government Agreements Amendment Act
- 31 Unclaimed Money Act
- 32 Iron Ore (Hamersley Range) Agreement Amendment Act
- 33 Criminal Code Amendment (Racist Harassment and Incitement to Racial Hatred) Act
- 34 Transport Co-ordination Amendment Act
- 35 W.A. Marine Amendment Act
- 36 Education Amendment Act
- 37 Financial Institutions Duty Amendment Act
- 38 Acts Amendment (Parliamentary Secretaries) Act
- 39 Goldfields-Esperance Development Authority Act
- 40 State Employment and Skills Development Authority Act
- 41 Fisheries Adjustment Schemes Amendment Act
- 42 Legal Practitioners Amendment Act
- 43 Fisheries Amendment Act
- 44 Geraldton Foreshore and Marina Development Act
- 45 Door to Door Trading Amendment Act

## Now we offer you a Total Mail Service

The Total Mail concept is designed to relieve you of your daily mail handling obligations and will allow you to utilise your records staff more effectively.

#### Other Mail West services include

#### PREMIUM POST

This service guarantees next day delivery of your standard mail and returns you a minimum 10 per cent saving.

#### NON-STD MAIL

Large letters, packets and parcels. All your mailing needs can now be processed by Mail West and return you a minimum 10 per cent saving.

#### • INTERNATIONAL AIR MAIL

A super fast Air Mail Express service to all overseas destinations with a guaranteed 20 per cent discount to you.

#### Free Mail West services

#### BAG PACK

Our fleet of Mail West vehicles picks up and delivers your Inter-Departmental and country centre mail three times daily in the city area.

#### COUNTRY TRANSIT SERVICE

Overnight delivery to 100 country centres throughout Western Australia

#### NORTH WEST EXPRESS

Air Mail service to 11 North West centres. Guaranteed early morning delivery of your mail to and from these centres

#### REGISTERED VALUE MAIL

For those urgent items which need receipt of delivery.

#### AUSDOC

Yes, we are a member of AUSDOC. So are most financial institutions and legal firms which you deal with.

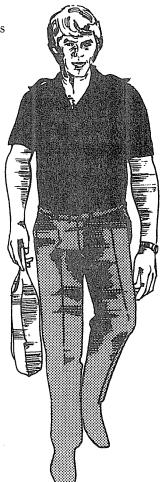
We welcome your inquiries regarding these, or any other mail services you may require. Why not call us on 325 5703 or pay us a visit at our new premises at 311 Hay Street East (opposite the Perth Mint).



Do you require a wrapping, folding or enveloping service for your bulk mailings?

Contact Mail West for access to this cost effective service.

DEPARTMENT OF STATE SERVICES



## PERTH OBSERVATORY




THE W.A. SPECIALISTS IN
ASTRONOMICAL
Research & Educational Astronomy
PUBLIC TOURS (DAY & NIGHT)
FIELD NIGHTS, LECTURES
Astronomical Information

Astronomical Handbook
Sun rise & set; Moon rise & set
Legal advice
Chronometer calibration
Astronomical souvenirs
SERVING WESTERN AUSTRALIA SINCE 1896

WALNUT ROAD, BICKLEY 6076 TELEPHONE 293 8255 FAX 293 8138

ASTRONOMY IS LOOKING UP





\_IMITED EDITION

The return of the

PUBLIC SERVICE LIST

of

**WESTERN AUSTRALIA** 

1990 EDITION

\$25.00 EACH



AVAILABLE FROM:

**PUBLICATION SALES, STATE PRINT** 

22 STATION STREET WEMBLEY

**TELEPHONE 383 8811** 

STATE SERVICES INFORMATION CENTRE

815 HAY STREET PERTH

TELEPHONE 222 8216 & 222 8227



#### STATE PRINT

Department of State Services

22 STATION STREET WEMBLEY 6014 WESTERN AUSTRALIA TELEPHONE 383 8811 FAX 382 1079

NOW AVAILABLE

Report of M. J. McCusker Q.C.

on a

Special Investigation into

## ROTHWELLS LTD

PART 1

Copies of this Report are available at \$20.00 each (plus postage on 2 kg.) from State Print or Counter Sales from

PUBLICATION SALES BRANCH 22 STATION ST, WEMBLEY 6014 PHONE 383 8854 or 383 8855 DEPARTMENT OF STATE SERVICES INFORMATION CENTRE GROUND FLOOR SUPPLY HOUSE 815 HAY ST, PERTH 6000 PHONE 327 0716 or 327 0727

## NOW AVAILABLE !

# Order your Bound Volumes of Government Gazette 1991

An attractively presented set of 4 Bound Volumes of Government Gazette

For Government Departments and private firms who presently arrange binding for their copies of Government Gazettes, the State Print is now offering a subscription covering 4 Quarterly Volumes at a cost of \$760.00.

The Gazettes will be bound in black cloth with gold foil lettering on the spine and personalised by the addition of the client's name in gold lettering on the front cover.

#### PLEASE NOTE

On the rare occasion where extra gazettes are published in one quarter, a fifth volume may be required. In this instance an invoice will be issued to recoup the binding costs only of \$105.00 over and above the subscription.

For further information please contact:

Publication Sales, State Print Telephone: 383 8851

#### CONTENTS

CONTENTS	
REGULATIONS, BY-LAWS, RULES, DETERMINATIONS, ORDERS	Page
Bush Fires (Infringements) Amendment Regulations 1990	5779-82
Cemeteries Act—Shire of Kojonup—By-laws Relating to the Kojonup Public Cemetery	<b>7000 10</b>
and Muradup Public Cemetery—Reserve 18715	5809-10 5806-8
Dog Act—Shire of Ashburton—By-laws Relating to Dogs	0000-0
1990	5815
Explosives and Dangerous Goods (Authorised Explosives) Amendment Order (No. 8)	F010
1990	5816 5787
Fisheries Act—Fish Trap Restrictions Notice 1990—Notice No. 462	9701
Health Act—By-laws— Shire of Gingin	5789
Shire of Kellerherrin	5788-9
Health (Pesticides) Amendment Regulations (No. 3) 1990	5790 5774-8
Horticultural Produce Commission—Growers Committees (Polling) Regulations 1990	5774-0
Local Government Act—By-laws— City of Fremantle—By-law Relating to Parking Facilities	5803
City of Geraldton—Ry-law Relating to Parking Facilities	5804
City of Nedlands—Ry-law Relating to Parking Facilities	5804-5
Shire of Denmark—By-laws Relating to Depositing and Removal of Refuse, Rubbish and Disused Materials	5808-9
Town of Bassendean—By-laws Relating to the Prevention of Damage and Obstruc-	00000
tion to Streets, Public Places and Property Vested in or Under the Control of	_
the Council	5805-6
Local Government Act—Order—City of Bunbury (Extensions of By-law Making Power)	5803
Order 1990	
Poisons Amendment Regulations (No. 4) 1990	5790-2
Retail Trading Hours Exemption Order (No. 10) 1990	5782, 5784
Retail Trading Hours Exemption Order (No. 11) 1990	5783-4
Retail Trading Hours (Town of Albany)—Amendment Order (No. 3) 1990	5851
Road Traffic (Fees for Vehicle Licences) Regulations (No. 2) 1990 1990	5850-1
Sottlement Agents Act. Notice 1990	5784-8
Soil and Land Conservation (Mt. Marshall Soil Conservation District) Amendment Order	5771-2
1990	
State Energy Commission (Electricity and Gas Charges) Amendment By-laws (No. 3)	
State Energy Commission (Electricity and Gas Charges) Amendment By-laws (No. 3) 1990	
State Energy Commission (Electricity and Gas Charges) Amendment By-laws (No. 3)	5856-7
State Energy Commission (Electricity and Gas Charges) Amendment By-laws (No. 3)  1990	5856-7 Page
State Energy Commission (Electricity and Gas Charges) Amendment By-laws (No. 3)  1990	5856-7 Page 5771-9
State Energy Commission (Electricity and Gas Charges) Amendment By-laws (No. 3)  1990	5856-7 Page 5771-9 5779-82
State Energy Commission (Electricity and Gas Charges) Amendment By-laws (No. 3) 1990	5856-7 Page 5771-9 5779-82 5782-6 5786-7
State Energy Commission (Electricity and Gas Charges) Amendment By-laws (No. 3) 1990	5856-7 Page 5771-9 5779-82 5782-6 5786-7 5787-8
State Energy Commission (Electricity and Gas Charges) Amendment By-laws (No. 3) 1990	5856-7 Page 5771-9 5779-82 5782-6 5786-7 5787-8
State Energy Commission (Electricity and Gas Charges) Amendment By-laws (No. 3) 1990	Page 5771-9 5779-82 5782-6 5786-7 5787-8 5788-93
State Energy Commission (Electricity and Gas Charges) Amendment By-laws (No. 3) 1990  GENERAL CONTENTS  Agriculture  Bush Fires Board  Consumer Affairs  Crown Law  Fisheries  Health  Land Administration—  General Information  Orders in Council	Fage 5771-9 5779-82 5782-6 5786-7 5787-8 5788-93 5795-5803 5793-5
State Energy Commission (Electricity and Gas Charges) Amendment By-laws (No. 3) 1990  GENERAL CONTENTS  Agriculture  Bush Fires Board  Consumer Affairs  Crown Law  Fisheries  Health  Land Administration—  General Information  Orders in Council  Local Government	Fage 5771-9 5779-82 5782-6 5786-7 5787-8 5788-93 5795-5803 5793-5 5803-14
State Energy Commission (Electricity and Gas Charges) Amendment By-laws (No. 3) 1990  GENERAL CONTENTS  Agriculture Bush Fires Board Consumer Affairs Crown Law Fisheries Health Land Administration— General Information Orders in Council Local Government Main Roads	Page 5771-9 5779-82 5782-6 5786-7 5787-8 5788-93 5795-5803 5793-5 5803-14 5815
State Energy Commission (Electricity and Gas Charges) Amendment By-laws (No. 3)  1990  GENERAL CONTENTS  Agriculture  Bush Fires Board  Consumer Affairs  Crown Law  Fisheries  Health  Land Administration—  General Information  Orders in Council  Local Government  Main Roads  Mines	Fage 5771-9 5779-82 5782-6 5786-7 5787-8 5788-93 5795-5803 5793-5 5803-14 5815 5815-30
State Energy Commission (Electricity and Gas Charges) Amendment By-laws (No. 3)  1990  GENERAL CONTENTS  Agriculture  Bush Fires Board  Consumer Affairs  Crown Law  Fisheries  Health  Land Administration—  General Information  Orders in Council  Local Government  Main Roads  Mines  Occupational Health, Safety and Welfare	5856-7 Page 5771-9 5779-82 5782-6 5786-7 5787-8 5788-93 5795-5803 5793-5 5803-14 5815 5815-30 5830-4
State Energy Commission (Electricity and Gas Charges) Amendment By-laws (No. 3)  1990  GENERAL CONTENTS  Agriculture  Bush Fires Board  Consumer Affairs  Crown Law  Fisheries  Health  Land Administration—  General Information  Orders in Council  Local Government  Main Roads  Mines  Occupational Health, Safety and Welfare  Planning and Urban Development  Police	5856-7 Page 5771-9 5779-82 5782-6 5786-7 5787-8 5788-93 5795-5803 5793-5 5803-14 5815-30 5830-4 5834-50 5850-4
State Energy Commission (Electricity and Gas Charges) Amendment By-laws (No. 3)  1990  GENERAL CONTENTS  Agriculture  Bush Fires Board  Consumer Affairs  Crown Law  Fisheries  Health  Land Administration—  General Information  Orders in Council  Local Government  Main Roads  Mines  Occupational Health, Safety and Welfare  Planning and Urban Development  Police  Port Authorities	Fage 5771-9 5779-82 5782-6 5786-7 5787-8 5788-93 5795-5803 5793-5 5803-14 5815-30 5830-4 5834-50 5850-4 5854
State Energy Commission (Electricity and Gas Charges) Amendment By-laws (No. 3) 1990  GENERAL CONTENTS  Agriculture Bush Fires Board Consumer Affairs Crown Law Fisheries Health Land Administration— General Information Orders in Council Local Government Main Roads Mines Occupational Health, Safety and Welfare Planning and Urban Development Police Port Authorities Premier and Cabinet	Fage 5771-9 5779-82 5782-6 5786-7 5787-8 5788-93 5795-5803 5795-5803 5793-5 5803-14 5815-30 5815-30 5830-4 5834-50 5850-4 5854 5854
State Energy Commission (Electricity and Gas Charges) Amendment By-laws (No. 3)  1990  GENERAL CONTENTS  Agriculture  Bush Fires Board  Consumer Affairs  Crown Law  Fisheries  Health  Land Administration—  General Information  Orders in Council  Local Government  Main Roads  Mines  Occupational Health, Safety and Welfare  Planning and Urban Development  Police  Port Authorities  Premier and Cabinet  Proclamations  Public Notices—	Fage 5771-9 5779-82 5782-6 5786-7 5787-8 5788-93 5795-5803 5793-5 5803-14 5815-30 5830-4 5830-4 5830-4 5830-4 5850-4 5854 5854 5765-71
State Energy Commission (Electricity and Gas Charges) Amendment By-laws (No. 3)  1990  GENERAL CONTENTS  Agriculture Bush Fires Board Consumer Affairs Crown Law Fisheries Health Land Administration— General Information Orders in Council Local Government Main Roads Mines Occupational Health, Safety and Welfare Planning and Urban Development Police Port Authorities Premier and Cabinet Proclamations Public Notices— Companies	5856-7 Page 5771-9 5779-82 5782-6 5786-7 5787-8 5788-93 5795-5803 5793-5 5803-14 5815-30 5830-4 5830-4 5830-4 5850-4 5854 5765-71
State Energy Commission (Electricity and Gas Charges) Amendment By-laws (No. 3) 1990  GENERAL CONTENTS  Agriculture  Bush Fires Board  Consumer Affairs  Crown Law  Fisheries  Health  Land Administration—  General Information  Orders in Council  Local Government  Main Roads  Mines  Occupational Health, Safety and Welfare  Planning and Urban Development  Police  Port Authorities  Premier and Cabinet  Proclamations  Public Notices—  Companies  Deceased Persons Estates	Fage 5771-9 5779-82 5782-6 5786-7 5787-8 5788-93 5795-5803 5793-5 5803-14 5815-30 5830-4 5830-4 5830-4 5850-4 5854 5765-71 5867-8 5866-7
State Energy Commission (Electricity and Gas Charges) Amendment By-laws (No. 3) 1990  GENERAL CONTENTS  Agriculture Bush Fires Board Consumer Affairs Crown Law Fisheries Health Land Administration— General Information Orders in Council Local Government Main Roads Mines Occupational Health, Safety and Welfare Planning and Urban Development Police Port Authorities Premier and Cabinet Proclamations Public Notices— Companies Deceased Persons Estates Partnerships	5856-7 Page 5771-9 5779-82 5782-6 5786-7 5787-8 5788-93 5795-5803 5793-5 5803-14 5815-30 5830-4 5834-50 5850-4 5854 5765-71 5867-8 5866-7 5868
State Energy Commission (Electricity and Gas Charges) Amendment By-laws (No. 3) 1990  GENERAL CONTENTS  Agriculture Bush Fires Board Consumer Affairs Crown Law Fisheries Health Land Administration— General Information Orders in Council Local Government Main Roads Mines Occupational Health, Safety and Welfare Planning and Urban Development Police Port Authorities Premier and Cabinet Proclamations Public Notices— Companies Deceased Persons Estates Partnerships Racing and Gaming	5856-7 Page 5771-9 5779-82 5782-6 5786-7 5787-8 5788-93 5795-5803 5793-5 5803-14 5815-30 5830-4 5830-4 5830-4 5850-4 5854 5765-71 5867-8 5866-7 5868
State Energy Commission (Electricity and Gas Charges) Amendment By-laws (No. 3) 1990  GENERAL CONTENTS  Agriculture Bush Fires Board Consumer Affairs Crown Law Fisheries Health Land Administration— General Information Orders in Council Local Government Main Roads Mines Occupational Health, Safety and Welfare Planning and Urban Development Police Port Authorities Premier and Cabinet Proclamations Public Notices— Companies Deceased Persons Estates Partnerships	5856-7 Page 5771-9 5779-82 5782-6 5786-7 5787-8 5788-93 5795-5803 5793-5 5803-14 5815-30 5830-4 5834-50 5850-4 5854 5765-71 5867-8 5866-7 5868 5854-6
State Energy Commission (Electricity and Gas Charges) Amendment By-laws (No. 3) 1990  GENERAL CONTENTS  Agriculture Bush Fires Board Consumer Affairs Crown Law Fisheries Health Land Administration— General Information Orders in Council Local Government Main Roads Mines Occupational Health, Safety and Welfare Planning and Urban Development Police Port Authorities Premier and Cabinet Proclamations Public Notices— Companies Deceased Persons Estates Partnerships Racing and Gaming State Energy Commission State Taxation Tenders—	5856-7 Page 5771-9 5779-82 5782-6 5786-7 5787-8 5788-93 5795-5803 5793-5 5803-14 5815 5815-30 5830-4 5830-4 5850-4 5854 5765-71 5867-8 5866-7 5868 5854-6 5856-7
State Energy Commission (Electricity and Gas Charges) Amendment By-laws (No. 3) 1990	5856-7 Page 5771-9 5779-82 5782-6 5786-7 5787-8 5788-93 5795-5803 5793-5 5803-14 5815-30 5830-4 5834-50 5854-4 5854 5765-71 5867-8 5866-7 5868 5854-6 5856-7 5868
State Energy Commission (Electricity and Gas Charges) Amendment By-laws (No. 3)  1990  GENERAL CONTENTS  Agriculture Bush Fires Board Consumer Affairs Crown Law Fisheries Health Land Administration— General Information Orders in Council Local Government Main Roads Mines Occupational Health, Safety and Welfare Planning and Urban Development Police Port Authorities Premier and Cabinet Proclamations Public Notices— Companies Deceased Persons Estates Partnerships Racing and Gaming State Energy Commission State Taxation Tenders— Building Management Authority Main Roads Department	Fage 5771-9 5779-82 5782-6 5786-7 5787-8 5788-93 5795-5803 5793-5 5803-14 5815-30 5830-4 5830-4 5850-4 5854 5765-71 5867-8 5866-7 5868 5854-6 5856-7 5868
State Energy Commission (Electricity and Gas Charges) Amendment By-laws (No. 3)  1990  GENERAL CONTENTS  Agriculture Bush Fires Board  Consumer Affairs  Crown Law  Fisheries  Health  Land Administration—  General Information  Orders in Council  Local Government  Main Roads  Mines  Occupational Health, Safety and Welfare Planning and Urban Development  Police  Port Authorities  Premier and Cabinet  Proclamations  Public Notices—  Companies  Deceased Persons Estates  Partnerships  Racing and Gaming  State Energy Commission  State Taxation  Tenders—  Building Management Authority  Main Roads Department  Marine and Harbours	5856-7 Page 5771-9 5779-82 5782-6 5786-7 5787-8 5788-93 5795-5803 5793-5 5803-14 5815-30 5830-4 5834-50 5850-4 5854 5765-71 5867-8 5866-7 5868 5854-6 5856-7 5868
State Energy Commission (Electricity and Gas Charges) Amendment By-laws (No. 3)  1990  GENERAL CONTENTS  Agriculture Bush Fires Board Consumer Affairs Crown Law Fisheries  Health Land Administration— General Information Orders in Council Local Government Main Roads Mines Occupational Health, Safety and Welfare Planning and Urban Development Police Port Authorities Premier and Cabinet Proclamations Public Notices— Companies Deceased Persons Estates Partnerships Racing and Gaming State Energy Commission State Taxation Tenders— Building Management Authority Main Roads Department Marine and Harbours Tender Board Water Authority	5856-7 Page 5771-9 5779-82 5782-6 5786-7 5787-8 5788-93  5793-5 5803-14 5815-30 5830-4 5834-50 5850-4 5854 5765-71 5867-8 5866-7 5866-7 5866-7 5857 5862-3 5863-5 5863-5
State Energy Commission (Electricity and Gas Charges) Amendment By-laws (No. 3)  1990  GENERAL CONTENTS  Agriculture Bush Fires Board Consumer Affairs  Crown Law Fisheries Health Land Administration— General Information Orders in Council  Local Government Main Roads Mines  Occupational Health, Safety and Welfare Planning and Urban Development Police Port Authorities Premier and Cabinet Proclamations Premier and Cabinet Proclamations Public Notices— Companies Deceased Persons Estates Partnerships Racing and Gaming State Energy Commission State Taxation Tenders— Building Management Authority Main Roads Department Marine and Harbours Tender Board Water Authority Transport	5856-7 Page 5771-9 5779-82 5782-6 5786-7 5787-8 5788-93  5795-5803 5793-5 5803-14 5815-30 5830-4 5834-50 5850-4 5854 5765-71 5867-8 5866-7 5868 5854-6 5856-7 5862 5862-3 5863 5863-5 5865-6 5857
State Energy Commission (Electricity and Gas Charges) Amendment By-laws (No. 3)  1990  GENERAL CONTENTS  Agriculture Bush Fires Board Consumer Affairs Crown Law Fisheries  Health Land Administration— General Information Orders in Council Local Government Main Roads Mines Occupational Health, Safety and Welfare Planning and Urban Development Police Port Authorities Premier and Cabinet Proclamations Public Notices— Companies Deceased Persons Estates Partnerships Racing and Gaming State Energy Commission State Taxation Tenders— Building Management Authority Main Roads Department Marine and Harbours Tender Board Water Authority	5856-7 Page 5771-9 5779-82 5782-6 5786-7 5787-8 5788-93  5795-5803 5793-5 5803-14 5815-30 5830-4 5834-50 5850-4 5854 5765-71 5867-8 5866-7 5868 5854-6 5856-7 5862 5862-3 5863 5863-5 5865-6 5857