

PERTH, FRIDAY, 28 DECEMBER 1990 No. 165

PUBLISHED BY AUTHORITY G. L. DUFFIELD, GOVERNMENT PRINTER AT 3.30 PM

Publishing Details

The Western Australian *Government Gazette* is published by the State Print for the State of Western Australia on Friday of each week unless disrupted by Public Holidays or unforeseen circumstances.

Special *Government Gazettes* and Extraordinary *Government Gazettes* are published periodically, only the special gazettes are included in the subscription price.

The following guidelines should be followed to ensure publication in the *Government Gazette*.

- Material submitted to the Executive Council for gazettal will require a copy of the signed Executive Council Minute Paper.
- Advertising should be received by the Manager, Publication Sales no later than 3.00 p.m. on Wednesday.
- Lengthy or complicated notices should be forwarded several days before advertised closing date for copy. This is to ensure inclusion in current edition. Failure to observe this request could result in the notice being held over until the following week.
- Proofs will be supplied only when requested.
- No additions or amendments to material for publication will be accepted by telephone.

Send copy to:

The Manager, Publication Sales State Print Station Street, Wembley, 6014 Telephone: 383 8851 Fax: 382 1079

Advertisers should note:

- All Notices should be written in 'plain English'.
- Signatures (in particular) and proper names must be legible.
- All copy should be typed and double spaced.
- If it is necessary through isolation or urgency to communicate by facsimile, any confirmation forwarded later must be endorsed to the effect that this copy is only confirmation of previously transmitted facsimile copy already received by the State Print. This is to alleviate the problem of copy appearing twice.
- Documents not clearly prepared and in the exact format for gazettal will be returned to the sender unpublished.
- Late copy received at Publication Sales after 3.00 p.m. Wednesday will be placed in the following issue irrespective of any date/s mentioned in the copy (unless otherwise advised).

IMPORTANT COPYRIGHT NOTICE

© State of Western Australia

This work is copyright. Apart from any use as permitted under the *Copyright Act 1968*, no part may be reproduced by any process without written permission from the Government Printer, State Print. Inquiries should be directed to the Manager, Publication Sales, P.O. Box 38, Wembley, W.A. 6014.

PUBLISHING DETAILS FOR CHRISTMAS AND NEW YEAR HOLIDAY PERIOD

For Government Gazette published 3.30 pm Friday 4 January 1991, closing time for copy is 3.00 pm Wednesday 2 January 1991.

IMPORTANT NOTICE GOVERNMENT DEPARTMENTS AND STATUTORY AUTHORITIES

As of 1 July 1990 all notices published in the *Government Gazette* will attract payment as indicated in the circular forwarded to all Chief Executive Officers in March 1990.

The Departmental Officer responsible for forwarding copy to State Print must ensure that it is accompanied by a completed "Authorization to Publish" form showing the authorizing officer and a telephone contact number to enable speedy resolution of any matters that may arise. These forms are available from State Print.

Copy not accompanied by an official order will not be published until the order is received.

Advertisers are asked to become aware of the requirements listed on the front page of all general *Government Gazettes* as failure to comply may result in copy being returned to the originating Department unpublished. G. L. DUFFIELD, Director.

6369

PROCLAMATIONS

AA101

LOTTERIES COMMISSION ACT 1990

PROCLAMATION

WESTERN AUSTRALIA FRANCIS BURT, Governor. [L.S.] By His Excellency the Honourable Sir Francis Theodore Page Burt, Companion of the Order of Australia, Knight Commander of the Most Distinguished Order of Saint Michael and Saint George, Queen's Counsel, Governor of the State of Western Australia.

Under section 2 of the Lotteries Commission Act 1990, I, the Governor, acting with the advice and consent of the Executive Council, fix 1 January 1991 as the day on which the Lotteries Commission Act 1990 shall come into operation.

Given under my hand and the Seal of the State on 18 December 1990. By His Excellency's Command,

> PAM BEGGS, Minister for Racing and Gaming. GOD SAVE THE QUEEN !

AA102

R & I BANK ACT 1990 PROCLAMATION

WESTERN AUSTRALIA FRANCIS BURT, Governor. [L.S.] By His Excellency the Honourable Sir Francis Theodore Page Burt, Companion of the Order of Australia, Knight Commander of the Most Distinguished Order of Saint Michael and Saint George, Queen's Counsel, Governor of the State of Western Australia.

Under section 2 of the R & I Bank Act 1990, I, the Governor, acting with the advice and consent of the Executive Council, do hereby fix 1 January 1991 as the day on which the provisions of that Act, other than sections 1, 2, 3 and 4, shall come into operation.

Given under my hand and the Public Seal of the State on 20 December 1990.

By His Excellency's Command,

CARMEN LAWRENCE, Treasurer.

GOD SAVE THE QUEEN !

Community Services

CG301

REGISTRATION OF BIRTHS, DEATHS AND MARRIAGES ACT 1961 REGISTRATION OF BIRTHS, DEATHS AND MARRIAGES AMENDMENT REGULATIONS 1990

Made by His Excellency the Governor in Executive Council.

Citation

1. These regulations may be cited as the Registration of Births, Deaths and Marriages Amendment Regulations 1990.

Regulation 10 repealed and a regulation substituted

2. Regulation 10 of the Registration of Births, Deaths and Marriages Regulations 1963^* is repealed and the following regulation is substituted—

Prescribed period of gestation and weight (section 3)

" 10. (1) For the purposes of the definition of "birth" or "birth of a child" in section 3 of the Act—

- (a) the prescribed period of gestation is not less than 20 weeks, measured as commencing on the first day of the mother's last menstrual period and continuing for the intrauterine life of the live foetus; and
- (b) the prescribed weight is not less than 400 grams.
- (2) For the purposes of this regulation, the Registrar General may-
 - (a) obtain an estimate from the medical practitioner, or midwife, attending the mother as to the gestation period;
 - (b) act on an estimation under paragraph (a) when determining whether a birth should be registered.

(3) Where an estimation of the gestation period under this regulation cannot be made, or is inconclusive in relation to the prescribed gestation period under subregulation (1) (a), the prescribed weight shall be the sole criterion used for determining whether a "birth" or "birth of a child" (other than a live birth) has taken place for the purposes of the Act. ".

[*Reprinted in the Gazette of 20 April 1977 pp. 1069-84. For amendments to 20 November 1990 see p. 333 of 1989 Index to Legislation of Western Australia.] By His Excellency's Command,

D. G. BLIGHT, Clerk of the Council.

Conservation and Land Management

CM301

ALTERATION OF STATUTORY DESIGNATIONS ACT 1974

ALTERATION OF STATUTORY DESIGNATIONS ORDER (No. 2) 1990

Made by His Excellency the Governor in Executive Council. Citation

1. This order may be cited as the Alteration of Statutory Designations Order (No. 2) 1990.

Minister for the Environment

2. It is hereby directed that any reference in-

(a) any law; or

(b) any instrument, contract or legal proceedings made or commenced before the coming into operation of this order,

to the Minister for Conservation and Land Management shall be read and construed as a reference to the Minister for the Environment.

Validation

3. Where at any time before the coming into operation of this order anything that was authorised or required by or under the law referred to in clause 2 to be done by or in relation to the Minister for Conservation and Land Management that thing shall be as valid and effectual as it would have been if done by or in relation to the Minister for the Environment.

By His Excellency's Command,

D. G. BLIGHT, Clerk of the Council.

CROWN LAW

CW401

и

CORRIGENDUM JETTIES ACT REGULATIONS 1940 Reprinted as at 29 November 1990

40

Replace page 42 as amended below.

	42			
Regulation	Gazettal		Commencement	Miscellane- ous
Jetties Act Amendment Regulations (No. 2) 1984	7 September p. 2859	1984	7 September 1984	
Jetties Act Amendment Regulations 1985	30 August pp. 3077-79	1985	2 September 1985 (see regu- lation 3)	
Jetties Amendment Regula- tions 1986	8 August pp. 2828-30	1986	8 August 1986	
Jetties Amendment Regula- tions 1987	16 October pp. 3893-95		16 October 1987	
Jetties Amendment Regula- tions 1988	14 October pp. 4164-66	1988	14 October 1988	
Jetties Amendment Regula- tions 1989	19 May pp. 1493-96	1989	19 May 1989	
Jetties Amendment Regula- tions (No. 2) 1989	30 June pp. 1917-20	1989	1 July 1989	
Jetties Amendment Regula- tions 1990	1 August pp. 3633-40	1990	1 August 1990 (see regulation 2)	

 2 Headings forming part of these regulations were repealed by the Jetties Act Amendment Regulations 1989. Regulations 3 and 10 of those regulations read as follows—

Headings deleted

- " 3. The principal regulations are amended by deleting the headings that—
 - (a) precede regulations and groups of regulations; and
 - (b) form part of the regulations. ".

Saving

" 10. The object of these regulations is to facilitate the reprinting of the principal regulations under the *Reprints Act 1984* and the principal regulations as in force immediately before the commencement of these regulations shall continue to have effect until the day as at which the principal regulations are first reprinted under that Act after that commencement. ".

^{3.} Jetties Act 1926 now administered by the Minister for Transport (see Gazette 12 October 1990 p. 5230) and title changed pursuant to section 7 (3) (h) of the Reprints act 1984.

⁴ Repealed by Act No. 38 of 1961. ".

ELECTORAL COMMISSION

EL401

FIRE BRIGADES ACT 1942 WESTERN AUSTRALIAN FIRE BRIGADES BOARD

In accordance with the provisions of the Fire Brigades Act 1942, and the regulations thereunder, I wish to advise that Perth City Council has appointed David Vincent Nairn to represent them for a period of three years as from 1st day of January, 1991.

Dated 18 December 1990.

P. S. RICHARDS, Returning Officer. Western Australian Electoral Commission, 4th Floor, 480 Hay Street Perth WA 6000.

EL402

FIRE BRIGADES ACT 1942 WESTERN AUSTRALIAN FIRE BRIGADES BOARD

In accordance with the provisions of the Fire Brigades Act 1942, and the Regulations thereunder, I hereby declare the following candidate duly elected as a member of the Western Australian Fire Brigades Board for a period of three years as from 1 January, 1991.

To represent the Local Authorities designated in Part III of the Second Schedule to the Act-

Willoughby, Brian George. Dated 18 December 1990.

> P. S. RICHARDS, Returning Officer. Western Australian Electoral Commission, 4th Floor, 480 Hay Street Perth WA 6000.

EL403

FIRE BRIGADES ACT 1942 WESTERN AUSTRALIAN FIRE BRIGADES BOARD

In accordance with the provisions of the Fire Brigades Act 1942, and the Regulations thereunder, I hereby declare the following candidate duly elected as a member of the Western Australian Fire Brigades Board for a period of three years as from 1 January, 1991.

To represent the Insurance Companies carrying business within the State-

Pearse, Peter F.

Dated 18 December 1990.

P. S. RICHARDS, Returning Officer. Western Australian Electoral Commission, 4th Floor, 480 Hay Street Perth WA 6000.

PISHDRIDS

FI401

PEARLING ACT 1990

PEARLING (DECLARATION OF PEARL OYSTERS) NOTICE 1991

Made by the Mnister for Fisheries under section 6.

Citation

1. This notice may be cited as the Pearling (Declaration of Pearl Oysters) Notice 1991.

Commencement

2. This notice shall come into operation on the day, or the first of the days, as the case requires, fixed under section 2 of the Act.

Declaration of pearl oysters

3. The species of pearl oyster Pinctada maxima is declared to be a pearl oyster to which the Act applies.

G. HILL, Minister for Fisheries.

FI402

PEARLING ACT 1990

PEARLING (DECLARATION OF ZONES) NOTICE 1991

Made by the Minister for Fisheries under section 5.

Citation

1. This notice may be cited as the Pearling (Declaration of Zones) Notice 1991.

Commencement

2. This notice shall come into operation on the day, or the first of the days, as the case requires, fixed under section 2 of the Act.

Declaration of zones

3. Those areas of waters respectively described and given zone designations by Parts 1, 2, 3 and 4 of the Schedule are declared to be zones for the purposes of the Act.

Schedule

(Clause 3)

Part 1 All those waters lying east of longitude 114°10' East, west of longitude 119° East and north of latitude 22°30'33" South, including all of the waters of Exmouth Gulf, are designated as Zone 1.

Part 2

All those waters lying east of longitude 118°10' East, south of latitude 18°14' South and north of latitude 20°23' South are designated as Zone 2.

Part 3

All those waters lying north of latitude 18°14' South and west of longitude 125°20' East, including any waters lying south of that part of the northern coastline of the State intersected by that longitude and west of longitude 125°30' East, are designated as Zone 3.

Part 4

All those waters lying east of longitude 125°20' East and north of latitude 16° South, excluding any waters lying south of that part of the northern coastline of the State intersected by longitude 125°20' East and west of longitude 125°30' East, are designated as the Kimberley Development Zone.

G.HILL, Minister for Fisheries.

FI403

PEARLING ACT 1990

PEARLING (MINIMUM PEARL OYSTER SHELL SIZE) NOTICE 1991

Made by the Minister for Fisheries under section 21.

Citation

1. This notice may be cited as the Pearling (Minimum Pearl Oyster Shell Size) Notice 1991.

Commencement

2. This notice shall come into operation on the day, or the first of the days, as the case requires, fixed under section 2 of the Act.

Minimum pearl oyster shell size

3. For the purposes of section 21 (1) of the Act, the minimum size in respect of the species of pearl oyster *Pinctada maxima* is a width of shell of 120 mm when measured in a straight line from, and at right angles to, a straight line joining the extremities of the butt to the opposite edge of the lip.

GORDON HILL, Minister for Fisheries.

FI404

PEARLING ACT 1990

PEARLING (ANNUAL FEES) NOTICE 1991

Made by the Minister for Fisheries under section 27 (1) (a).

Citation

1. This notice may be cited as the Pearling (Annual Fees) Notice 1991.

Commencement

2. This notice shall come into operation on the day, or the first of the days, as the case requires, fixed under section 2 of the Act.

Annual fees for farm leases, pearling licences, hatchery licences and permits

3. For the purposes of section 27 (1) (a) of the Act, the annual fee in respect of-

- (a) a farm lease is declared for the year 1991 to be \$125.00 per square nautical mile of the area of the relevant pearl oyster farm and, in the case of an initial farm lease, the costs of preparing diagrams for the purposes of that farm lease;
- (b) a pearling licence is declared for the year 1991 to be \$1.00 per pearl oyster of the quota of pearl oysters that may be taken under the pearling licence;
- (c) a hatchery licence is declared for the year 1991 to be \$100.00;
- (d) a pearling permit is declared for the year 1991 to be \$20.00; or
- (e) a hatchery permit is declared for the year 1991 to be \$20.00.

GORDON HILL, Minister for Fisheries.

LAND ADMINISTRATION

LA201

LAND ACT 1933 ORDERS IN COUNCIL (Vesting of Reserves)

By the direction of His Excellency the Governor under section 33 (2), the following reserves have been vested.

DOLA File 2098/956.

Reserve No. 27271 (Denham Lot 163) vested in the Shire of Shark Bay for the designated purpose of "Administration Centre".

DOLA File 1805/954.

Reserve No. 24130 (Canning Locations 1285, 3034 and 3729) vested in the Shire of Kalamunda for the designated purpose of "Public Recreation".

DOLA File 1678/987.

Reserve No. 41535 (King Location 688) vested in the Commissioner of Main Roads for the designated purpose of "Gravel".

DOLA File 699/913.

Reserve No. 14772 (Gnowangerup Lots 118 and 119) vested in the Shire of Gnowangerup for the designated purpose of "State Emergency Services Centre".

DOLA File 4669/924.

Reserve No. 18734 (Avon Location 23695) vested in the Shire of Kondinin for the designated purpose of "Preservation of Natural Vegetation".

DOLA File 4344/919V2.

Reserve No. 20948 (Plantagenet Location 7676) vested in the National Parks and Nature Conservation Authority for the designated purpose of "Conservation of Flora and Fauna and Water".

DOLA File 1916/979.

Reserve No. 36188 (Wellington Location 5292) vested in the Shire of Harvey for the designated purpose of "Public Recreation".

DOLA File 6269/923.

Reserve No. 33966 (Swan Locations 8885, 8886 and 9437) vested in the City of Stirling for the designated purpose of "Parkland and Recreation" with power, subject to the approval in writing of the Minister for Lands to each and every lease or assignment of lease being first obtained, to lease the whole or any portion thereof for any term not exceeding twenty one (21) years from the date of the lease.

DOLA File 3475/988. Reserve No. 40864 (Newman Lot 2308) vested in Mt Newman Mining Co Pty Limited for the designated purpose of "Sub Station Site".

DOLA File 3915/929. Reserve No. 2060 (Williams Locations 10677 and 15696) vested in the Shire of Wandering for the designated purpose of "Camping and Recreation".

DOLA File 15121/899V3. Reserve No. 7274 (Kyarra Locations 83 and 176) vested in the Shire of Cue for the designated purpose of "Common".

D. G. BLIGHT, Clerk of the Council.

LA202

LAND ACT 1933 ORDERS IN COUNCIL

(Vesting of Reserves)

By the direction of His Excellency the Governor under section 33 (2), the following reserves have been vested.

DOLA File 1690/969.

Reserve No. 32665 (Harvey Lot 11) vested in the Shire of Harvey for the designated purpose of "Drain".

DOLA File 2713/975.

Reserve No. 35043 (Korijekup Estate Lot 274) vested in the Shire of Harvey for the designated purpose of "Drain".

DOLA File 2577/986.

Reserve No. 39935 (Wellington Location 5517) vested in the Shire of Harvey for the designated purpose of "Drainage".

6374

DOLA File 581/977.

Reserve No. 34490 (Canning Locations 2809 and 2842) vested in the City of Gosnells for the designated purpose of "Drain".

DOLA File 3106/977.

Reserve No. 35204 (Canning Locations 3010 to 3013 inclusive and 3092) vested in the City of Gosnells for the designated purpose of "Drain".

DOLA File 6481/910.

Class "A" Reserve No. 12951 (Sussex Locations 4153 and 4168) vested in the Shire of Augusta-Margaret River for the designated purpose of "Water, Camping and Recreation".

DOLA File 3279/957.

Reserve No. 25660 (Wellington Location 4876) vested in the Shire of Waroona for the designated purpose of "Recreation and Drainage".

DOLA File 1946/968.

Reserve No. 29308 (Wyndham Lot 1303) vested in the Shire of Wyndham-East Kimberley for the designated purpose of "Drainage".

DOLA File 945/924.

Reserve No. 31467 (Scaddan Lot 44) vested in the Shire of Esperance for the designated purpose of "Recreation".

DOLA File 1151/976.

Reserve No. 33992 (Wyndham Lot 1392) vested in the Shire of Wyndham-East Kimberley for the designated purpose of "Recreation".

DOLA File 2362/975.

Reserve No. 34221 (Wyndham Lot 1417) vested in the Shire of Wyndham-East Kimberley for the designated purpose of "Drain".

DOLA File 2459/988.

Reserve No. 34427 (Wyndham Lot 1318) vested in the Shire of Wyndham-East Kimberley for the designated purpose of "Drain".

DOLA File 5593/926.

Reserve No. 20297 (Avon Location 28965) vested in the Shire of Trayning for the designated purpose of "Sanitation, Gravel and Access".

DOLA File 240/917.

Reserve No. 16679 (Kyarra Location 112) vested in the Water Authority of Western Australia for the designated purpose of "Water Supply".

DOLA File 1135/925.

Reserve No. 41519 (Swan Location 11321) vested in the Town of East Fremantle for the designated purpose of "Recreation and Park" with power, subject to the approval in writing of the Minister for Lands to each and every lease or assignment of lease being first obtained, to lease the whole or any portion thereof for any term not exceeding twenty one (21) years from the date of the lease.

DOLA File 10692/901V2.

Reserve No. 8388 (Ngalbain Locations 80 and 81) vested in the West Australian Rifle Association (Inc) for the designated purpose of "Rifle Range" with power, subject to the approval in writing of the Minister for Lands to each and every lease or assignment of lease being first obtained, to lease the whole or any portion thereof for any term not exceeding twenty one (21) years from the date of the lease.

DOLA File 1206/972.

Reserve No. 31954 (Swan Locations 8849, 9624 and 10190) vested in the Shire of Kalamunda for the designated purpose of "Public Recreation".

DOLA File 481/946.

Reserve No. 12621 (Avon Location 15722) vested in the Shire of Wyalkatchem for the designated purpose of "Historical Site".

DOLA File 2715/963.

Reserve No. 28374 (Geraldton Lot 1946) vested in the City of Geraldton for the designated purpose of "Tourist Look-Out".

DOLA File 2176/987.

Reserve No. 40275 (Swan Location 11034) vested in the Shire of Kalamunda for the designated purpose of "Public Recreation".

DOLA File 190/968.

Reserve No. 30835 (Wellington Location 5086) vested in the Shire of Harvey for the designated purpose of "Public Recreation".

A78781-2

DOLA File 652/933.

Reserve No. 21073 (Sussex Location 3065) vested in the Shire of Augusta-Margaret River for the designated purpose of "Recreation".

DOLA File 3721/977.

Reserve No. 35119 (Port Denison Lots 458 and 472) vested in the Shire of Irwin for the designated purpose of "Park".

DOLA File 2454/990.

Reserve No. 41536 (Swan Location 11323) vested in the Water Authority of Western Australia for the designated purpose of "Sewerage and Drainage".

DOLA File 2276/932.

Reserve No. 20982 (Kyarra Location 115) vested in the Shire of Meekatharra for the designated purpose of "Water Supply".

DOLA File 1688/930.

Reserve No. 23932 (Murray Location 1454) vested in the Shire of Waroona for the designated purpose of "Drainage".

DOLA File 5616/950.

Reserve No. 23195 (Kyarra Location 39) vested in the Shire of Meekatharra for the designated purpose of "Recreation (Golf Links)" with power, subject to the approval in writing of the Minister for Lands to each and every lease or assignment of lease being first obtained, to lease the whole or any portion thereof for any term not exceeding twenty one (21) years from the date of the lease.

DOLA File 9093/908.

Reserve No. 11486 (Gnowangerup Lot 410) vested in the Shire of Gnowangerup for the designated purpose of "Community Purposes".

DOLA File 1623/938.

Reserve No. 38377 (Gascoyne Location 443) vested in the Chief Executive Officer of the Department of Agriculture for the designated purpose of "Regeneration Purposes".

DOLA File 4841/965.

Reserve No. 31604 (Canning Location 2333) vested in the City of Armadale for the designated purpose of "Recreation and Kindergarten" with power, subject to the approval in writing of the Minister for Lands to each and every lease or assignment of lease being first obtained, to lease the whole or any portion thereof for any term not exceeding twenty one (21) years from the date of the lease.

DOLA File 1004/968.

Reserve No. 25958 (Esperance Location 1806) vested in the National Parks and Nature Conservation Authority for the designated purpose of "Conservation of Flora and Fauna".

DOLA File 1227/984.

Reserve No. 40767 (Leeman Lots 578 and 579) vested in the Shire of Coorow for the designated purpose of "Depot Site".

DOLA File 2107/976.

Reserve No. 34679 (Swan Locations 9625, 11289, 11387 and 11388) vested in the Shire of Swan for the designated purpose of "Public Recreation".

DOLA File 2343/982.

Reserve No. 38630 (Canning Locations 3418 and 3731) vested in the City of Gosnells for the designated purpose of "Public Recreation".

DOLA File 1975/933V2.

Class "A" Reserve No. 21231 (Murray Location 1397) vested in the City of Mandurah for the designated purpose of "Recreation".

DOLA File 2832/988.

Reserve No. 40788 (Murray Location 1797) vested in the City of Mandurah for the designated purpose of "Recreation".

DOLA File 2336/988.

Reserve No. 41506 (Fitzroy Location 217) vested in the Commissioner of Main Roads for the designated purpose of "Gravel".

D. G. BLIGHT, Clerk of the Council.

LA203

LAND ACT 1933 ORDERS IN COUNCIL

(Vesting of Reserves)

By the direction of His Excellency the Governor under section 33 (2), the following reserves have been vested.

DOLA File 1198/965.

Reserve No. 27539 (Kyarra Location 111) vested in the Shire of Meekatharra for the designated purpose of "Arboretum".

DOLA File 2232/971.

Reserve No. 32236 (Canning Location 2526) vested in the City of Armadale for the designated purpose of "Public Recreation".

DOLA File 4024/989.

Reserve No. 41514 (Cockburn Sound Location 3053) vested in the City of Rockingham for the designated purpose of "Public Recreation".

DOLA File 2753/977.

Reserve No. 41515 (Victoria Location 11252) vested in the Water Authority of Western Australia for the designated purpose of "Water Supply".

DOLA File 710/988.

Reserve No. 41523 (Canning Location 3730) vested in the City of Armadale for the designated purpose of "Public Recreation".

DOLA File 1837/984.

Reserve No. 41537 (Nookawarra Location 5) vested in the Australian Telecommunications Commission for the designated purpose of "Repeater Station Site".

DOLA File 8257/905.

Reserve No. 22045 (Kyarra Location 113) vested in the Shire of Meekatharra for the designated purpose of "Sanitary Site".

DOLA File 2896/987.

Reserve No. 41529 (Coolgardie Lot 2226) vested in the Water Authority of Western Australia for the designated purpose of "Public Utility Services".

DOLA File 3495/988.

Reserve No. 40857 (Wilga Lots 34 and 55) vested in the Uniting Church in Australia Property Trust (W.A.) for the designated purpose of "Rehabilitation Centre".

DOLA File 4260/989.

Reserve No. 41532 (Kent Location 2116) vested in the Shire of Jerramungup for the designated purpose of "Aerial Landing Ground".

DOLA File 6972/921.

Reserve No. 17909 (Trayning Lot 122) vested in the Shire of Trayning for the designated purpose of "Water Supply".

DOLA File 2935/965.

Reserve No. 27952 (Quairading Lot 295) vested in the Shire of Quairading for the designated purpose of "Public Recreation".

DOLA File 4138/968.

Reserve No. 31136 (Quairading Lot 318) vested in the Shire of Quairading for the designated purpose of "Public Recreation".

DOLA File 975/968.

Reserve No. 29572 (Quairading Lot 305) vested in the Shire of Quairading for the designated purpose of "Drainage".

DOLA File 4241/965.

Reserve No. 29591 (Quairading Lots 306 and 319) vested in the Shire of Quairading for the designated purpose of "Public Recreation".

DOLA File 2918/972.

Reserve No. 33126 (Canning Location 2637) vested in the City of Armadale for the designated purpose of "Public Recreation".

DOLA File 718/973.

Reserve No. 33653 (Canning Locations 2734 and 2811) vested in the City of Armadale for the designated purpose of "Drain".

DOLA File 653/976.

Reserve No. 34049 (Canning Locations 2795 to 2798 inclusive 3370 and 3630) vested in the City of Armadale for the designated purpose of "Public Recreation".

DOLA File 3816/907.

Reserve No. 10991 (Avon Location 29012) vested jointly in the National Parks and Nature Conservation Authority and the Shire of Wyalkatchem for the designated purpose of "Conservation of Flora and Fauna".

DOLA File 3887/22.

Reserve No. 19976 (Roe Location 3113) vested in the Shire of Lake Grace for the designated purpose of "Recreation".

DOLA File 982/987.

Reserve No. 41533 (Forrest Location 194) vested in the Honourable Graham John Edwards M.L.C., Minister for Police and Emergency Services for the time being and his successors in Office for the designated purpose of "Transmitter Site".

DOLA File 3906/969.

Reserve No. 30735 (Jarrahdale Lot 107) vested in the Shire of Serpentine-Jarrahdale for the designated purpose of "Public Recreation".

DOLA File 2138/987.

Reserve No. 40438 (Swan Locations 11039, 11040 and 11272) vested in the City of Bayswater for the designated purpose of "Public Recreation".

DOLA File 3625/978.

Reserve No. 36077 (Swan Location 10378) vested in the Minister for Education for the designated purpose of "School Site" with power, to lease the whole or any portion thereof for any term. DOLA File 5032/965.

Reserve No. 28351 (Wellington Location 4996) vested in the Shire of Harvey for the designated purpose of "Public Recreation".

DOLA File 907/971.

Reserve No. 32213 (Wellington Location 5147) vested in the Shire of Harvey for the designated purpose of "Public Recreation".

DOLA File 906/971.

Reserve No. 32214 (Wellington Location 5146) vested in the Shire of Harvey for the designated purpose of "Public Recreation".

DOLA File 3801/960.

Reserve No. 25823 (Wagerup Lots 85 to 93 inclusive) vested in the Shire of Harvey for the designated purpose of "Recreation".

DOLA File 2474/965.

Reserve No. 29554 (Wellington Locations 5050 and 5051) vested in the Shire of Harvey for the designated purpose of "Drainage".

D. G. BLIGHT, Clerk of the Council.

LA204

LAND ACT 1933 ORDERS IN COUNCIL

ORDERS IN COUNCIL

(Revocation of Vestings)

By the direction of His Excellency the Governor under section 34B (1), the following Orders in Council and associated Vesting Orders are revoked.

DOLA File 1198/965.

Order in Council gazetted on 14 May 1965 vesting Reserve No. 27539 (Kyarra Location 48) in the Shire of Meekatharra for the designated purpose of "Arboretum".

DOLA File 2409/990.

Order in Council gazetted on 2 March 1990 vesting Reserve No. 2339 (Marble Bar Lot 276) in the Commissioner of Police for the designated purpose of "Police".

DOLA File 8257/905.

Order in Council gazetted on 15 September 1939 vesting Reserve No. 22045 (Kyarra District) in the Meekatharra Road Board for the designated purpose of "Sanitary Site".

DOLA File 3495/988.

Order in Council gazetted on 3 February 1989 vesting Reserve No. 40857 (Wilga Lot 55) in the Uniting Church in Australia Property Trust (W.A.) for the designated purpose of "Rehabilitation Centre".

DOLA File 6972/921.

Order in Council gazetted on 22 July 1966 vesting Reserve No. 17909 (Trayning Lot 122) in the Minister for Water Supply, Sewerage and Drainage for the designated purpose of "Water".

DOLA File 3816/907.

Order in Council gazetted on 17 October 1986 vesting Reserve No. 10991 (Avon Location 11533) jointly in the National Parks and Nature Conservation Authority and the Shire of Wyalkatchem for the designated purpose of "Conservation of Flora and Fauna".

DOLA File 2138/987.

Order in Council gazetted on 26 February 1988 vesting Reserve No. 40438 (Swan Locations 11039 and 11040) in the City of Bayswater for the designated purpose of "Public Recreation".

DOLA File 581/977.

Order in Council gazetted on 4 August 1989 vesting Reserve No. 34490 (Canning Location 2842) in the City of Gosnells for the designated purpose of "Drain".

DOLA File 3106/977.

Order in Council gazetted on 12 May 1989 vesting Reserve No. 35204 (Canning Locations 3012, 3013 and 3092) in the City of Gosnells for the designated purpose of "Drain".

DOLA File 240/917.

Order in Council gazetted on 2 May 1917 vesting Reserve No. 16679 in the Honourable the Minister for Water Supply, Sewerage and Drainage for the designated purpose of "Water".

DOLA File 3739/955.

Order in Council gazetted on 3 May 1957 vesting Reserve No. 24687 (Swan Location 6225) in the Minister for Works for the designated purpose of "Recreation and Government Requirements".

DOLA File 10692/901V2.

Order in Council gazetted on 12 July 1985 vesting Reserve No. 8388 (Ngalbain Locations 80 and 81) in the Shire of Coolgardie for the designated purpose of "Rifle Range".

DOLA File 951/984.

Order in Council gazetted on 6 December 1985 vesting Reserve No. 39308 (Bunbury Lot 663) in the Water Authority of Western Australia for the designated purpose of "Sewage Pumping Station".

DOLA File 3108/961.

Order in Council gazetted on 10 June 1966 vesting Reserve No. 28138 (Swan Locations 7835 and 7836) in the Shire of Perth for the designated purpose of "Footway".

DOLA File 2276/932.

Order in Council gazetted on 26 August 1983 vesting Reserve No. 20982 (Kyarra District) in the Shire of Meekatharra for the designated purpose of "Water Supply".

DOLA File 5616/950.

Order in Council gazetted on 9 February 1951 vesting Reserve No. 23195 (Kyarra Location 39) in the Meekatharra Road Board for the designated purpose of "Recreation (Golf Links)".

DOLA File 1623/938.

Order in Council gazetted on 1 June 1990 vesting Reserve No. 38377 (Gascoyne Location 443) in the Executive Director of the Department of Conservation and Land Management for the designated purpose of "Regeneration Purposes".

DOLA File 4841/965.

Order in Council gazetted on 1 September 1972 vesting Reserve No. 31604 (Canning Location 2333) in the Shire of Armadale-Kelmscott for the designated purpose of "Recreation".

DOLA File 1227/984.

Order in Council gazetted on 18 November 1988 vesting Reserve No. 40767 (Leeman Lot 579) in the Shire of Coorow for the designated purpose of "Depot Site".

DOLA File 2107/976.

Order in Council gazetted on 23 February 1990 vesting Reserve No. 34679 (Swan Locations 9625 and 11289) in the Shire of Swan for the designated purpose of "Public Recreation".

DOLA File 1975/933 V2.

Order in Council gazetted on 20 February 1970 vesting Class "A" Reserve No. 21231 (Murray Locations 1396 and 1397) in the Shire of Mandurah for the designated purpose of "Recreation".

DOLA File 2098/956.

Order in Council gazetted on 19 November 1965 vesting Reserve No. 27271 (Denham Lot 163) in the Shire of Shark Bay for the designated purpose of "Recreation (Tennis Courts)".

DOLA File 1805/954.

Order in Council gazetted on 20 October 1978 vesting Reserve No. 24130 (Canning Locations 1285 and 3034) in the Shire of Kalamunda for the designated purpose of "Public Recreation".

By the direction of His Excellency the Governor under section 34B (1), the following portion of Order in Council and associated Vesting Order is revoked. DOLA File 699/913.

Order in Council gazetted on 30 June 1972 vesting Reserve No. 14772 (Gnowangerup Lots 118 and 119) in the Minister for Community Welfare for the designated purpose of "Community Welfare Purposes".

DOLA File 4344/919V2.

Order in Council gazetted on 19 January 1990 vesting Reserve No. 20948 (Plantagenet Locations 570, 571, 2297 and 6743) in the National Parks and Nature Conservation Authority for the designated purpose of "Conservation of Flora and Fauna and Water".

DOLA File 6269/923.

Order in Council gazetted on 5 February 1988 vesting Reserve No. 33966 (Swan Locations 8886 and 9437) in the City of Stirling for the designated purpose of "Parkland and Recreation".

DOLA File 1522/74.

Order in Council gazetted on 23 December 1988 vesting Reserve No. 33967 (Swan Location 8885) in the City of Stirling for the designated purpose of "Recreation".

DOLA File 3475/988.

Order in Council gazetted on 17 March 1989 vesting Reserve No. 40864 (Newman Lot 2308) in the State Energy Commission of Western Australia for the designated purpose of "Sub Station Site".

DOLA File 15121/899V3.

Order in Council gazetted on 30 January 1987 vesting Reserve No. 7274 (Kyarra District) in the Shire of Cue for the designated purpose of "Common".

D. G. BLIGHT, Clerk of the Council.

LA401

FORFEITURES

Department of Land Administration

The following leases and licenses together with all rights, title and interest therein have this day been forfeited to the Crown under the Land Act 1933 for the reasons stated.

Name; Lease or Licence; District; Reason; Corres No.; Plan

Michael Nicholas and Susan Claudia Stavretis; 3116/10251; Coolgardie Lots 1313 and 1317; Non-Payment Rent; 3238/988; Coolgardie 9.10 and 9.11.

Rodney Allan Cork; 345B/749; Many Peaks Lot 39; Non-Compliance with conditions; 3782/980; Many Peaks Townsite.

Phillip James Fitzpatick; 345B/859 (CL 1862/1989); Redmond Lot 42; Non-Payment Instalments; 2464/988; T/S CNR Scadden and McKenzie Street.

Brian Edward Laycock, Robin Trevor Stone, Bruce Meadows and John Rodney Cotton; 3116/8249 (CL 1041/1989); Ravensthorpe Lot 211; Non-compliance with conditions; 2022/1983; Ravensthorpe 29.01.

Robin James and Edward John Lea; 3117/3339; Norseman Lot 1111; Non-Payment Rent; 2357/939; Townsite.

Allan Theodore and Janet Mary Schwarz; 345B/5837; Eucla Lot 191; Non-Payment Instalments; 2052/987; Eucla Regional.

Ernest Williams and Leowa Nance Douglas; 345B/919; Merredin Lots 140, 148, 151, 279 and 607; Non-Payment Instalments; 2274/69; Merredin 36.36.

Peter Ross and Tina Ann Parkinson; 388/19460; Kambalda Lot 1428; Non-Payment Instalments; 1255/989; Kambalda West 38.28, 39.27, 39.28

John Arthur Belingheri; 338/19266; Coolgardie Lot 1985; Non-Payment Instalments; 1431/989; T/Site Lady Loch Road.

Pedro Domingo; 4711/153; Kalgoorlie Lot 722; Non-Payment Rent; 4385/900; SHT 1

A. A. SKINNER, Acting Executive Director.

LA402

Day Dawn Townsite Amendment of Boundaries

DOLA File 3179/893.

His Excellency the Governor in Executive Council has been pleased to approve, under section 10 of the Land Act 1933 of the amendment of the boundaries of Day Dawn Townsite as shown on Land Administration Reserve Plan 319.

A. A. SKINNER, Acting Executive Director.

LA403

Toodyay Townsite Amendment of Boundaries

DOLA File 2210/977.

His Excellency the Governor in Executive Council has been pleased to approve, under section 10 of the Land Act 1933 of the amendment of the boundaries of Toodyay Townsite to include all that portion of land comprising part of Avon Location U3 the subject of Office of Titles Plan 17541. Public Plan: Toodyay Townsite 08.31.

A. A. SKINNER, Acting Executive Director.

LA404

Dardanup Townsite

Amendment of Boundaries

DOLA File 2442/923.

His Excellency the Governor in Executive Council has been pleased to approve, under section 10 of the Land Act 1933 of the amendment of the boundaries of Dardanup Townsite to include the area described in the Schedule hereunder.

Schedule

All that portion of land bounded by lines starting at the southernmost southwestern corner of Lot 2 of Wellington Location 4118, as shown on Office of Titles Plan 17554, a point on a present northern boundary of Dardanup Townsite and extending northwesterly along the southwestern boundary of that lot to the southern corner of Dardanup Estate Lot 25; thence generally northwesterly and easterly along boundaries of that Estate Lot to the northernmost northwestern

corner of Lot 3 of Wellington Location 4118, as shown on Office of Title Plan 17554; thence easterly and southerly along boundaries of that lot to the northwestern corner of Dardanup Estate Lot 55; thence easterly and southerly along boundaries of that lot to the northern side of Ferguson Road, a point on a present northern boundary of Dardanup Townsite and thence generally westerly along that boundary to the starting point.

Public Plan: Bunbury Regional 2.5.

Dardanup 1:2 000 Pt. 08.24 and 09.24.

A. A. SKINNER, Acting Executive Director.

LA405

Muntadgin Townsite Amendment of Boundaries

DOLA File 495/927.

His Excellency the Governor in Executive Council has been pleased to approve, under section 10 of the Land Act 1933 of the amendment of the boundaries of Muntadgin Townsite to exclude the area the subject of Land Administration Diagram 89695.

A. A. SKINNER, Acting Executive Director.

LA406

Busselton Townsite Amendment of Boundaries

DOLA File 7563/12.

His Excellency the Governor in Executive Council has been pleased to approve, under section 10 of the Land Act 1933 of the amendment of the boundaries of Busselton Townsite to include the area the subject of Land Administration Diagram 89387.

A. A. SKINNER, Acting Executive Director.

LA407

LOCAL GOVERNMENT ACT 1960

DECLARATION OF CLOSURE OF STREETS

Made by the Minister for Lands

under section 288A

At the request of the local government nominated, the streets described in the Schedule are now declared to be closed.

Schedule

1. City of South Perth (DOLA File 2576/990, Document No. E511942, Closure No. S418). All that portion of Swan Street shown coloured blue at page 7 of Road Closure and Disposal Document E511942.

(Public Plan: Perth 1:2 000 13.22, 14.22)

- Shire of Serpentine-Jarrahdale (DOLA File 4542/989, Closure No. S417). The whole of Road No. 10504 now comprised in Lot 107 shown bordered green on DOLA Office of Titles Diagram 78982. (Public Plan: Peel 1:10 000 5.5)
- Shire of Esperance (DOLA File 3405/990, Closure No. E251). All that portion of Irene Street (Road No. 13214) shown bordered blue on DOLA Survey Diagram 89674. (Public Plan: Esperance 1:2 000 17.15)

A. A. SKINNER, Acting Executive Director, Department of Land Administration.

LA701

LAND ACT 1933

RESERVATION NOTICES

Made by His Excellency the Governor under section 29.

The Crown Land described below has been set apart as public reserves.

DOLA File 4024/989.

Reserve No. 41514 comprising Cockburn Sound Location 3053 (formerly portion of Cockburn Sound Location 16 and being Lot 1001 on Plan 17142) with an area of 6 625 square metres for the designated purpose of "Public Recreation".

(Public Plan Peel 1:2 000 8.27 (Woodbridge Drive).)

DOLA File 2753/977.

Reserve No. 41515 comprising Victoria Location 11252 with an area of 4 676 square metres on Lands and Surveys Diagram 82774 for the designated purpose of "Water Supply". (Public Plan 122/80 (Road No. 5240).)

DOLA File 710/988.

Reserve No. 41523 comprising Canning Location 3730 (formerly portion of Canning Location 31 and being Lot 674 on Plan 16080) with an area of 9 248 square metres for the designated purpose of "Public Recreation".

(Public Plan Perth 10 000 4.1 (Poad Street).)

DOLA File 1837/984.

Reserve No. 41537 comprising Nookawarra Location 5 with an area of 2.5575 hectares on Land Administration Diagram 88279 for the designated purpose of "Repeater Station Site". (Public Plan Belele 1:250 000 (Koonmarra Site).)

DOLA File 2896/987.

Reserve No. 41529 comprising Coolgardie Lot 2226 with an area of 584 square metres on Land Administration Diagram 89663 for the designated purpose of "Public Utility Services". (Public Plan Coolgardie 1:2 500 09.12 (Renou Street).)

DOLA File 4260/989.

Reserve No. 41532 comprising Kent Location 2116 with an area of 25.7883 hectares on Land Administration Plan 17510 for the designated purpose of "Aerial Landing Ground". (Public Plan Jerramungup 1:50 000 (Jerramungup Road North).)

DOLA File 982/987.

Reserve No. 41533 comprising Forrest Location 194 with an area of 2.0000 hectares on Land Administration Diagram 88608 for the designated purpose of "Transmitter Site". (Public Plan Port Hedland 1:100 000 (on Pippingarra Station).)

DOLA File 1801/990.

Reserve No. 41530 comprising Canning Location 3709 (formerly portion of Canning Location 13 and being Lot 7 on Diagram 71936) with an area of 1 748 square metres for the designated purpose of "Public Recreation".

(Public Plan Perth 1:2 000 BG 34/21.15 (Kelvin Road).)

DOLA File 2454/990.

Reserve No. 41536 comprising Swan Location 11323 with an area of 212 square metres on Land Administration Diagram 89691 for the designated purpose of "Sewerage and Drainage". (Public Plan Perth 1:2 000 17.26 (Keymer Street).)

DOLA File 4514/989.

Reserve No. 41513 comprising Murray Location 1870 (formerly portion of Murray Location 5 and being Lot 1797 on Plan 17207) with an area of 7 759 square metres for the designated purpose of "Public Recreation".

(Public Plan Mandurah 1:2 000 4.38 (Casuarina Drive).)

DOLA File 1476/990.

Reserve No. 41522 comprising Swan Location 11385 (formerly portion of Swan Location H and being Lot 234 on Plan 17352) with an area of 2.712 3 hectares for the designated purpose of "Public Recreation".

(Public Plan Perth 1:2 000 14.37 and 15.37 (Paradise Quays).)

DOLA File 3135/989.

Reserve No. 41528 comprising Bruce Rock Lot 341 with an area of 1 012 square metres on Land Administration diagram 63664 for the designated purpose of "Use and Requirements of the Shire of Bruce Rock".

(Public Plan Bruce Rock Townsite (Dampier Street).)

DOLA File 3049/990.

Reserve No. 41531 comprising Wiluna Lots 31 and 32 with an area of 2 024 square metres on Wiluna 149/1 for the designated purpose of "Use and Requirements of the Government Employees Housing Authority".

(Public Plan Wiluna Townsite (Wotton Street).)

DOLA File 1725/990.

Reserve No. 41429 comprising Ongerup Lot 247 with an area of 1.0841 hectares on Land Administration Diagram 89571 for the designated purpose of "Park". (Public Plan Ongerup Townsite (Walker Street).)

DOLA File 2832/988.

Reserve No. 40788 comprising Murray Location 1797 with an area of 2.495 2 hectares on Lands and Surveys Plan 16539 for the designated purpose of "Recreation". (Public Plan Mandurah 1:2 000 5.01 (Mary Street).)

DOLA File 2336/988.

Reserve No. 41506 comprising Fitzroy Location 217 with an area of 531.404 0 hectares on Land Administration Plan 17160 for the designated purpose of "Gravel". (Public Plan Derby 1:25 000 (Gibb River Road).)

DOLA File 1678/987.

Reserve No. 41535 comprising King Location 688 with an area of 43.7819 hectares on Land Administration Plan 17176 for the designated purpose of "Gravel". (Public Plan Burt Range N.W. 1:25 000 (on Ivanhoe Station).)

A. A. SKINNER, Acting Executive Director.

LA702

LAND ACT 1933 RESERVATION NOTICE

Made by His Excellency the Governor under section 29.

The Crown Land described below has been set as a public reserve.

DOLA File 1135/925-Reserve No. 41519 comprising Swan Location 11321 (portions formerly of-

- (a) Swan Location 63 and being Lot 9 on Plan 2490.
- (b) Swan Location 64 and being Lots 3, 4, 5, 6, 7, 8, 9, and 10 on Plan 1284.
- (c) Swan Location 65 and being Lots 1 and 2 on Diagram 8722, Lot 3 on Diagram 1221, Lot 20 on Diagram 68160, the area the subject of Diagram 4699 and part of the land on Plan 701).

with an area of 1.721 2 hectares on Land Administration Plan 17583 for the designated purpose of "Recreation and Park".

Public Plan Perth 1:2 000 7.15. (Riverside Road).

A. A. SKINNER, Acting Executive Director.

LA801

AMENDMENT OF RESERVE No. 36328

Department of Land Administration, Perth, 28 December 1990.

File No. 723/979.

His Excellency the Governor in Executive Council has been please to approve, under section 37 of the Land Act 1933 of the amendment of Reserve No. 36328 (Canning Locations 3141 and 3280) "Public Recreation" to include Canning Location 3708 (formerly portion of Canning Location 13 and being Lot 48 on Diagram 66950) and of its area being increased to 2.545 6 hectares accordingly. (Plan Perth 1:2 000 BG 34/22.15) (Bickley Brook).

A. A. SKINNER, Acting Executive Director.

LA802

LAND ACT 1933 AMEMDMENT OF RESERVES

Made by His Excellency the Governor under Section 37.

The following Reserves have been amended.

DOLA File 1198/965.

Reserve No. 27539 (Kyarra District) "Arboretum" to comprise Kyarra Location 111 as delineated and shown bordered red on Land Administration Reserve Diagram 818 in lieu of Kyarra Location 48 and of its area being increased to 2.5091 hectares.

Public Plan: Meekatharra 1:25 000.

DOLA File 8257/905.

Reserve No. 22045 (Kyarra District) "Sanitary Site" to comprise Kyarra Location 113 as delineated and shown bordered red on Land Administration Reserve Diagram 820 and of its area being established at 2.0234 hectares accordingly.

Public Plan: Meekatharra Regional 1:25 000.

DOLA File 3495/988.

Reserve No. 40857 (Wilga Lot 55) "Rehabilitation Centre" to include Wilga Lot 34 as surveyed on Original Plan 10107 and of its area being increased to 1.6777 hectares accordingly.

Public Plan: Wilga Townsite Walker Road.

DOLA File 2901/954.

Reserve 24090 (Swan District) "Parklands and Recreation" to comprise Swan Locations 5567 and 8518 as delineated and shown bordered red on Land Administration Reserve Diagram 876 and of its area being increased to 4.6090 hectares accordingly.

Public Plan: Perth 1:2 000 15.29 Salisbury Street.

DOLA File 682/929.

Reserve No. 20229 (Wilga Lots 20 and 34) "Recreation" to exclude Wilga Lot 34 and of its area being reduced to 5.6424 hectares accordingly.

Public Plan: Wilga Townsite Walker Road.

DOLA File 9552/908.

Reserve No. 12582 (at Dumberning) "Gravel" to comprise Dumberning Agricultural Area Lot 228 as surveyed on Lands and Surveys Plan 13570 and of its area remaining unaltered at 6391 square metres accordingly.

Public Plan: Narrogin 1:25 000 SW Dumberning Road.

DOLA File 598/911.

Reserve No. 13245 (Kyarra District) "Water" to comprise Kyarra Location 114 as delineated and shown bordered red on Land Administration Reserve Diagram 817 and of its area remaining unaltered.

Public Plan: Meekatharra 1:25 000 off Meekatharra-Sandstone Road.

DOLA File 3816/907.

Reserve No. 10991 (Avon District) "Conservation of Flora and Fauna" to comprise Avon Location 29012 in lieu of Avon Location 11533 and of its area remaining unaltered.

Public Plan: Bulagin 1:50 000 NE Carribin Rock.

DOLA File 3887/22.

Reserve No. 19976 (Roe District) "Recreation" to comprise Roe Location 3113 as delineated and shown bordered red on Land Administration Reserve Diagram 873 and of its area being increased to 4.1229 hectares accordingly.

Public Plan: Newdegate 1:50 000 Old Ravensthorpe Road.

DOLA File 2138/987.

Reserve No. 40438 (Swan Locations 11039 and 11040) "Public Recreation" to include Swan Location 11272 (formerly portion of Swan Location 1180 and being Lot 350 on Plan 16580) and of its area being increased to 8219 square metres accordingly.

Public Plan: Perth 1:2 000 17.32 Jenvey Street.

DOLA File 581/977.

Reserve No. 34490 (Canning Location 2842) "Drain" to include Canning Location 2809 as surveyed and shown bordered red on Land Administration diagram 89689 and of its area being increased to 1.0824 hectares accordingly.

Public Plan: Perth BG 34 1: 2 000 20.14 and 20.15 Malcolm Road.

DOLA File 3077/972.

Reserve No. 33981 (Canning Locations 2783 and 2809) "Drain" to exclude Location 2809 and of its area being reduced to 2.5803 hectares accordingly.

Pubic Plan: Perth BG 34 1:2 000 20.14 and 20.15 Malcolm Road.

DOLA File 3106/977.

Reserve No. 35204 (Canning Locations 3012, 3013 and 3092) "Drain" to include Canning Locations 3010 and 3011 on Lands Titles Office Plan and Diagram 12174 and 53256 respectively and of its area being increased to 3856 square metres accordingly.

Public Plan: Perth 1:2 000 18.14 Roe Freeway.

DOLA File 5593/926.

Reserve No. 20297 (Avon District) "Quarry (Gravel) and access thereto" to comprise Avon Location 28965 as Surveyed and shown bordered red on Land Administration Plan 17452 in lieu of Avon Location 25075 and of its area being increased to 23.4010 hectares accordingly.

Public Plan: Trayning 1:50 000 Bencubbin-Kellerberrin Road.

DOLA File 240/917.

Reserve No. 16679 (at Kyarra) "Water" to comprise Kyarra Location 112 as delineated and shown bordered red on Land Administration Reserve Diagram 819 and of its area remaining unaltered. Public Plan: Meekatharra 1:25 000 (Three Mile Well).

DOLA File 2178/973.

Reserve No. 32338 (Oldfield District) "Recreation" to comprise Oldfield Location 1258 as delineated and shown bordered red on Land Administration Reserve Diagram 794 and of its area remaining unaltered.

Public Plan: Nangarup 1:50 000 Oldfield River.

DOLA File 4239/968.

Reserve No. 30535 (Swan Locations 8535, 8744, 9161 and 9270) "Drain" to exclude that portion of Location 9161 now comprised in Swan Location 11323 as surveyed and shown bordered red on Land Administration Diagram 89691 and of its area being reduced to 7290 square metres accordingly.

Public Plan: Perth 1:2 000 17.26 Keymer Street.

DOLA File 2276/932.

Reserve No. 20982 (Kyarra District) "Water Supply" to comprise Kyarra Location 115 as delineated and shown bordered red on Land Administration Reserve Diagram 821 and of its area being reduced to 298.0965 hectares accordingly.

Public Plan: Meekatharra Regional 1:25 000.

DOLA File 5616/950.

Reserve No. 23195 (Kyarra District) "Recreation (Golf Links)" to comprise Kyarra Location 39 as delineated and shown bordered red on Land Administration Reserve Diagram 816 and of its area being increased to 161.9103 hectares accordingly.

Public Plan: Meekatharra 1:25 000.

DOLA File 2267/973

Reserve No. 33507 (Canning Location 2686) "Public Recreation" to exclude those portions of land delineated and shown bordered green on Land Admnistration Diagrams 89675 and 89676 and of its area being reduced to 2.1870 hectares accordingly.

Public Plan: Perth 1:7 000 18.14 and 18.15 Jeddo Court and Southgate Road.

DOLA File 9093/908.

Reserve No. 11486 (at Gnowangerup) "Show Ground and Recreation" to comprise Gnowangerup Lot 410 (formerly portion of Gnowangerup Lot 263) and of its area being increased to 19.3239 hectares accordingly.

Public Plan: Gnowangerup 1:2 000 Bk29/19.04 Richardson Street.

DOLA File 4654/906.

Reserve No. 10358 (Kyarra District) "Rifle Range" to comprise Kyarra Location 17 as delineated and shown bordered red on Land Administration Reserve Diagram 815 and of its area remaining unaltered at 93.2800 hectares accordingly.

Public Plan: Meekatharra 1:25 000

DOLA File 1227/984.

Reserve No. 40767 (Leeman Lot 579) "Depot Site" to include Leeman Lot 578 as surveyed on Lands and Surveys Plan 16201 and of its area being increased to 7450 square metres accordingly.

Public Plan: Leeman 1:2 000 39.05 and 39.06 Snapper Street.

DOLA File 3029/962.

Reserve No. 27062 (Sussex Location 4379) "Recreation" to exclude that portion surveyed and shown bordered green on Land Administration Diagram 89641 and of its area being reduced to 2.7868 hectares accordingly.

Public Plan: Yallingup 1:2 000 06.36 Wardanup Crescent.

DOLA File 2107/976.

Reserve No. 34679 (Swan Locations 9625 and 11289) "Public Recreation" to include Swan Locations 11387 and 11388 (formerly portions of Swan Locations 3345 and being Lots 108 and 109 respectively on Diagram 75408) and of its area being increased to 4.1072 hectares accordingly.

Public Plan: Perth 1:2 000 24.33 Reynolds Drive.

DOLA File 2343/982.

Reserve No. 38630 (Canning Location 3418) "Public Recreation" to include Canning Location 3731 (formerly portion of Canning Location 18 and being Lot 155 on Plan 17524) and of its area being increased to 8572 square metres accordingly.

Public Plan: Perth 1:2 000 18.13 Wilby Place.

DOLA File 3030/08.

Reserve No. 12474 (Fitzroy District) "Stock Route" to exclude that portion now comprised in Fitzroy Location 217 as delineated and bordered red on Land Administration Plan 17160 and of its area being reduced by 169.4199 Hectares accordingly.

Public Plan: Derby 1:250 000 Gibb River Road.

DOLA File 1881/894.

Reserve No. 2593 (at Denham) "School Site" to comprise Denham Lot 121 as surveyed and shown bordered red on Land Administration Diagram 89698 and of its area being increased to 1.1751 hectares accordingly.

Public Plan: Denham 1:2 000 39.10 Hughes Street.

DOLA File 2098/956.

Reserve No. 27271 (at Denham) "Recreation (Tennis Courts)" to comprise Denham Lot 163 as surveyed and shown bordered red on Land Administration Diagram 89698 and of its area being increased to 2326 square metres accordingly.

Public Plan: Denham 1:2 000 39.10 Hughes Street.

DOLA File 1805/954.

Reserve No. 24130 (Canning Locations 1285 and 3034) "Public Recreation" to include Canning Location 3729 (formerly portion of Canning Location 711 and being Lot 64 on Plan 10592) and of its area being increased to 1.1215 hectares accordingly.

Public Plan: Perth 1:2 000 BG34/25.23 Crocus Road.

DOLA File 4344/919V2.

Reserve No. 20948 (Plantagenet District) "Conservation of Flora and Fauna and Water" to comprise Plantagenet Location 7676 as delineated and shown bordered red on Land Administration Plan 17695 in lieu of Plantagenet Locations 570, 571, 2297 and 6743 and of its area being increased to 717.7272 hectares accordingly.

Public Plan: Redmond SE 1:25 000 and Oyster Harbour SW 1:25 000 Sandberg Road. DOLA File 15121/899V3.

Reserve No. 7274 (Kyarra District) "Common" to comprise Kyarra locations 83 and 176 as delineated and shown bordered red on Land Administration Reserve Plan 319 and of its area being increased to 3526.4319 hectares accordingly.

Public Plan: Cue Regional and Day 1:2 000 13.03, 14.02 and 14.03 Daydawn Townsite.

A. A. SKINNER, Acting Executive Director.

LA901

LAND ACT 1933

CHANGE OF PURPOSE OF RESERVES

Made by His Excellency the Governor under section 37.

The purpose of the following reserves have been changed.

DOLA File 2232/971.

Reserve No. 32236 (Canning Location 2526) being changed from "Recreation" to "Public Recreation". (Public Plan Perth 1:2 000 21.06 (Third Avenue).)

DOLA File 2409/990.

Reserve No. 2339 (Marble Bar Lot 276) being changed from "Police" to "Public Buildings". (Public Plan Marble Bar Townsite (General Street).)

DOLA File 6972/921.

Reserve No. 17909 (Trayning Lot 122) being changed from "Water" to "Water Supply". (Public Plan Trayning Townsite (Sutherland Street).)

DOLA File 2935/965.

Reserve No. 27952 (Quairading Lot 295) being changed from "Recreation" to "Public Recreation". (Public Plan Quairading Townsite (Newell Street).)

DOLA File 4138/968.

Reserve No. 31136 (Quairading Lot 318) being changed from "Recreation" to "Public Recreation". (Public Plan Quairading Townsite (Stone Street).)

DOLA File 598/911.

Reserve No. 13245 (Kyarra Location 114) being changed from "Water" to "Water Supply". (Public Plan Meektharra 1:25 000 (off Meekatharra Sandstone Road).)

DOLA File 3906/969. Reserve No. 30735 (Jarrahdale Lot 107) being changed from "Recreation" to "Public Recreation". (Public Plan Jarrahdale 1:2 000 25.22 (Brady Road).)

DOLA File 3625/978. Reserve No. 36077 (Swan Location 10378) being changed from "School Site (Scarborough Primary)" to "School Site". (Public Plan Perth 1:2 000 8.31 (Deanmore Road).)

DOLA File 5032/965. Reserve No. 28351 (Wellington Location 4996) being changed from "Recreation" to "Public Recreation". (Public Plan Bunbury 1:2 000 06.37 (Parmelia Drive).)

DOLA File 907/971. Reserve No. 32213 (Wellington Location 5147) being changed from "Recreation" to "Public Recreation". (Public Plan Bunbury 1:10 000 2.8 (Brunswick River).)

DOLA File 906/971.

Reserve No. 32214 (Wellington Location 5146) being changed from "Recreation" to "Public Recreation".

(Public Plan Bunbury 1:2 000 06.37 and pt 05.37 (Brunswick River).)

DOLA File 5593/926. Reserve No. 20297 (Avon Location 28965) being changed from "Quarry (Gravel) and Access thereto" to "Sanitation, Gravel and Access". (Public Plan Trayning 1:50 000 (Bencubbin-Kellerberrin Road).)

DOLA File 240/917.

Reserve No. 16679 (Kyarra Location 112) being changed from "Water" to "Water Supply". (Public Plan Meektharra 1:25 000 (Three Mile Well).)

DOLA File 481/946.

Reserve No. 12621 (Avon Location 15722) being changed from "Church Site (Roman Catholic)" to "Historical Site".

(Public Plan Bulagin 1:25 000 (Elashgin Road).)

DOLA File 190/968. Reserve No. 30835 (Wellington Location 5086) being changed from "Recreation" to "Public Recreation". (Public Plan Australind Townsite BG 30 1:2 000 06.36 (Anna Road).)

DOLA File 3721/977. Reserve No. 35119 (Port Denison Lots 458 and 472) being changed from "Parkland" to "Park". (Public Plan Port Denison Townsite (Duval Street).)

DOLA File 9093/908.

Reserve No. 11486 (Gnowangerup Lot 410) being changed from "Show Ground and Recreation" to "Community Purposes".

(Public Plan Gnowangerup 1:2 000 BK29/19.04 (Richardson Street).)

DOLA File 4841/965. Reserve No. 31604 (Canning Location 2333) being changed from "Recreation" to "Recreation and Kindergarten". (Public Plan Perth 1:2 000 23.06 (River Road).)

DOLA File 1004/968. Reserve No. 25958 (Esperance Location 1806) being changed from "Government Requirements" to "Conservation of Flora and Fauna". (Public Plan Jenabilling 1:50 000 (Speddingup Road East).)

DOLA File 3029/962. Reserve No. 27062 (Sussex Location 4379) being changed from "Recreation" to "Public Recreation". (Public Plan Yallingup 1:2 000 06.36 (Wardanup Crescent).)

DOLA File 2098/956. Reserve No. 27271 (Denham Lot 163) being changed from "Recreation (Tennis Courts)" to "Administration Centre". (Public Plan Denham 1:2 000 39.10 (Hughes Street).)

DOLA File 699/913.

Reserve No. 14772 (Gnowangerup Lots 118 and 119) being changed from "Community Welfare Purposes" to "State Emergency Services Centre". (Public Plan Gnowangerup 1:2 000 BK39/18.05 (Bell Street).)

DOLA File 4669/924.

Reserve No. 18734 (Avon Location 23695) being changed from "Hall Site and Recreation" to "Preservation of Natural Vegetation".

(Public Plan Jilakin 1:50 000 (Reservoir Road East).)

A. A. SKINNER, Acting Executive Director.

LB201

LAND ACT 1933 CANCELLATION OF RESERVES

Made by His Excellency the Governor under section 37. The following reserves have been cancelled. DOLA File 940/36D. Reserve No. 22133 (Marmion Lot 24) "Use and Requirements of the Western Australian Development Corporation" (Public Plan Perth 1:2 000 07.37 (Ozone Road).)

DOLA File 3107/977. Reserve No. 35203 (Canning Locations 3010 and 3011) "Public Recreation". (Public Plan Perth 1:2 000 18.14 (Roe Highway).)

DOLA File 3739/955. Reserve No. 24687 (Swan Location 6225) "Recreation and Government Requirements". (Public Plan Perth 1:2 000 7.15 (Riverside Road).)

DOLA File 951/984. Reserve No. 39308 (Bunbury Lot 663) "Sewage Pumping Station". (Public Plan Bunbury 1:2 000 01.30 (Tuart Street).)

DOLA File 3108/961. Reserve No. 28138 (Swan Locations 7835 and 7836) "Footway". (Public Plan Perth 1:2 000 13.30 and 13.31 (Cresswell Road).)

A. A. SKINNER, Acting Executive Director.

LB701

LOCAL GOVERNMENT ACT 1960 PUBLIC WORKS ACT 1902

File No. 1503/990 Ex. Co. No. 2595

Land Resumption Ex Road Widening—Chapman Road—Road No. 1977—City of Geraldton

Notice is hereby given, and it is hereby declared, that pursuant to a resolution of the City of Geraldton passed at a meeting of the Council held on or about 23 August 1989 the several pieces or parcels of land described in the Schedule hereto, being all in the Victoria District have, in pursuance of the written approval and consent of His Excellency the Governor, acting by and with the advice of the Executive Council, dated the 18th day of December 1990, been set apart, taken or resumed for the purpose of the following public work, namely—Road Widening—Chapman Road—Road No. 1977—City of Geraldton.

And further notice is hereby given that the said pieces or parcels of land so set apart, taken, or resumed are marked off and more particularly described on Department of Land Administration Diagram 89744 which may be inspected at the Department of Land Administration, Perth. The additional information contained in the Schedule after the land descriptions is to define locality only and in no way derogates from the Transfer of Land Act description. And it is hereby directed that the said lands shall vest in Her Majesty for an estate in fee simple in possession for the public work herein expressed, freed and discharged from all trusts, mortgages, charges, obligations, estates, interests, rights-of-way or other easements whatsoever.

Schedule

Owner or Reputed Owner	Occupier or Reputed Occupier	Description	Area
Peter Gordon Teakle, Christine Gladys Teakle, Gary Robert Bovell, Jeanette Helen Bovell and Bethaney Alice Ertzen	Peter Gordon Teakle, Christine Gladys Teakle, Gary Robert Bovell, Jean- ette Helen Bovell and Be- thaney Alice Ertzen	Portion of Geraldton Town Lot 768 delineated and coloured dark brown on Department of Land Adminstration Diagram 89744 being part of the land contained in Certificate of Title Volume 1765 Folio 039	152 m ²

Certified correct this 7th day of December 1990.

Dated this 18th day of December 1990.

KAY HALLAHAN, Minister for Lands.

FRANCIS BURT, Governor in Executive Council.

GOVERNMENT GAZETTE, WA

LOCAL GOVERNMENT ACT 1960 PUBLIC WORKS ACT 1902

File No. 846/990 Ex. Co. No. 2436

Land Resumption

Road Widening—Road No. 18150—Horwood Road—Shire of Mundaring

Notice is hereby given, and it is hereby declared, that pursuant to a resolution of the Shire of Mundaring passed at a meeting of the Council held on or about 19 December 1989 the several pieces or parcels of land described in the Schedule hereto, being all in the Swan District have, in pursuance of the written approval and consent of His Excellency the Governor, acting by and with the advice of the Executive Council, dated the 4th day of December 1990, been set apart, taken or resumed for the purpose of the following public work, namely—Road Widening—Road No. 18150—Horwood Road—Shire of Mundaring.

And further notice is hereby given that the said pieces or parcels of land so set apart, taken, or resumed are marked off and more particularly described on Department of Land Administration Diagram 89768 which may be inspected at the Department of Land Administration, Perth. The additional information contained in the Schedule after the land descriptions is to define locality only and in no way derogates from the Transfer of Land Act description. And it is hereby directed that the said lands shall vest in Her Majesty for an estate in fee simple in possession for the public work herein expressed, freed and discharged from all trusts, mortgages, charges, obligations, estates, interests, rights-of-way or other easements whatsoever.

Schedule

Owner or Reputed Owner	Occupier or Reputed Occupier	Description	Area
Kenneth Vivian Wylie and Winsome Margot Wylie	Kenneth Vivian Wylie and Winsome Margot Wylie	That portion of Swan Location 16 and being Lot 96 and part of Lot 95 as delineated and coloured dark brown on De- partment of Land Adminis- tration Diagram 89768 being part of the land contained in Certificate of Title Volume 1212 Folio 772	202 m ²

Certified correct this 23rd day of November 1990.

Dated this 4th day of December 1990.

KAY HALLAHAN, Minister for Lands.

FRANCIS BURT, Governor in Executive Council.

LOCAL GOVERNMENT ACT 1960 PUBLIC WORKS ACT 1902

File No. 2230/989 Ex. Co. No. 2435

Land Resumption

Road Widening-Road No. 14670-Norfolk Place-Town of Albany

Notice is hereby given, and it is hereby declared, that pursuant to a resolution of the Town of Albany passed at a meeting of the Council held on or about 29 March 1989 the several pieces or parcels of land described in the Schedule hereto, being all in the Plantagenet District have, in pursuance of the written approval and consent of His Excellency the Governor, acting by and with the advice of the Executive Council, dated the 4th day of December 1990, been set apart, taken or resumed for the purpose of the following public work, namely—Road Widenings—Road No. 14670—Norfolk Place—Town of Albany.

And further notice is hereby given that the said pieces or parcels of land so set apart, taken, or resumed are marked off and more particularly described on Department of Land Administration Diagram 89662 which may be inspected at the Department of Land Administration, Perth. The additional information contained in the Schedule after the land description is to define locality only and in no way derogates from the Transfer of Land Act description. And it is hereby directed that the said lands shall vest in Her Majesty for an estate in fee simple in possession for the public work herein expressed, freed and discharged from all trusts, mortgages, charges, obligations, estates, interests, rights-of-way or other easements whatsoever. Schedule

Owner or Reputed Owner	Occupier or Reputed Occupier	Description	Area
Robert Stanley Winlow and Lucy Winlow	Robert Stanley Winlow and Lucy Winlow	That portion of Albany subur- ban Lot 41 and being part of Lot 2 on Diagram 3292 as is delineated and coloured dark brown on Department of Land Administration Diagram 89662 being part of the land con- tained in Certificate of Title Volume 1361 Folio 305	12 m ⁵
The Hospital Benefit Fund of Western Aus- tralia Incorporated	The Hospital Benefit Fund of Western Australia Incor- porated	That portion of Albany subur- ban Lot 41 and being Lot 48 on Diagram 22331 as is delineated and colourd dark brown on De- partment of Land Adminstra- tion Diagram 89662 being part of the land contained in Certifi- cate of Title Volume 1499 Folio 626	13 m ²

Dated this 4th day of December 1990.

KAY HALLAHAN, Minister for Lands.

FRANCIS BURT, Governor in Executive Council.

Road Dedication

It is hereby notified that the Minister for Lands has approved, pursuant to section 288 of the Local Government Act, the dedication as public street the roads in the various Municipalities as described in the abovementioned resumption notices.

By Order of the Minister for Lands.

Dated this 21st day of December 1990.

A. A. SKINNER, Acting Executive Director.

LOCAL GOVERNMENT

LG401

Shire of Dowerin Acting Shire Clerk

It is advised for public information that Mr Rex John Adams will be Acting Shire Clerk during the absence of the Shire Clerk on annual leave from Monday 24th December 1990 to Monday 28th January 1991 (inclusive).

ALEX READ, Shire Clerk.

LG402

City of Canning

Effective 1 January 1991, Council has introduced a coaching/tuition occasional fee of \$3.80 per court per hour for early morning coaching of school children which shall only apply to the use of Council's tennis facilities if no firm bookings at the full rate of \$9.00 per court be received.

28 December 1990]

6393

MAIN ROADS

MA501

MAIN ROADS ACT 1930 PUBLIC WORKS ACT 1902 NOTICE OF INTENTION TO TAKE OR RESUME LAND

MRD 42-28-C.

The Minister for Works hereby gives notice, in accordance with the provisions of section 17 (2) of the Public Works Act 1902, that it is intended to take or resume under section 17 (1) of that Act the pieces or parcels of land described in the Schedule hereto and being all in the Kondinin District, for the purpose of the following public works namely, the widening and realignment of the Armadale-Ravensthorpe Road (233.88-237.60 SLK) and that the said pieces or parcels of land are marked off on Plan MRD WA 9009-16-1 and 9009-15-1, which may be inspected at the office of the Commissioner of Main Roads, Waterloo Crescent, East Perth.

Schedule

No	Owner or Reputed Owner	Occupier or Reputed Occupier	Description	Area (Approx)
1.	Koorikin Pty Ltd	Koorikin Pty Ltd	Portion of Avon Location 19832 and being part of Lot 1 on Diagram 75714 and being part of the land contained in Certifi- cate of Title Volume 1843 Folio 019	4.868 0 ha
2.	Koorikin Pty Ltd	Koorikin Pty Ltd	Portion of Avon Location 21255 and being part of the land con- tained in Certificate of Title Volume 1863 Folio 970	1.577 2 ha

Dated this 21st day of December 1990.

D. R. WARNER, Director, Administration and Finance.

MA502

MRD 42-83-A

MAIN ROADS ACT 1930; PUBLIC WORKS ACT 1902 NOTICE OF INTENTION TO TAKE OR RESUME LAND

The Minister for Works hereby gives notice, in accordance with the provisions of section 17 (2) of the Public Works Act 1902, that it is intended to take or resume under section 17 (1) of that Act the pieces or parcels of land described in the Schedule hereto and being all in the Narrogin District, for the purpose of the following public works namely, the widening of the Williams-Kulin Road (21.35-22.10 SLK) and that the said pieces or parcels of land are marked off on Plan MRD WA 9009-021-1 which may be inspected at the office of the Commissioner of Main Roads, Waterloo Crescent, East Perth.

Schedule

No	Owner or Reputed Owner	Occupier or Reputed Occupier	Description	Area (Approx)
1.	Arnold Richard Stott and Vivienne Mary Monica Stott	A. R. & V. M. M. Stott	Portion of Dumberning Agri- cultural Area Lot 202 and being part of the land con- tained in Certificate of Title Volume 998 Folio 77.	ha

Dated this 21st day of December 1990.

MARINE AND HARBOURS

MH401

NAVIGABLE WATERS REGULATIONS DECLARATION OF EMERGENCY VESSELS

Acting pursuant to the powers conferred by Regulation 19H of the Navigable Waters Regulations, I hereby declare the following vessels to be emergency vessels, and are permitted to use a lamp displaying intermittent blue flashes whilst operating in conjunction with a Volunteer Sea Rescue Group and when actually deployed on sea search and rescue operations authorised by the Marine Emergency Operations Centre.

West Pilbarra Volunteer Sea Search and Rescue Group Vessel "Jody Holland".

Whitford Volunteer Sea Rescue Group—Private Pleasure Vessel 52445. Whitford Volunteer Sea Rescue Group—Private Pleasure Vessel 54777. Whitford Volunteer Sea Rescue Group—Private Pleasure Vessel 43420. Whitford Volunteer Sea Rescue Group—Private Pleasure Vessel 53972. Whitford Volunteer Sea Rescue Group—Private Pleasure Vessel 2870. Whitford Volunteer Sea Rescue Group—Private Pleasure Vessel 2870.

J. M. JENKIN, General Manager.

PLANNING AND URBAN DEVELOPMENT

PD401

TOWN PLANNING AND DEVELOPMENT ACT 1928 Shire of Collie Interim Development Order No. 4

Charles Parties

Ref: 26/6/8/1, Vol. 2.

Notice is hereby given that the Honourable Minister for Planning has approved of the extension for twelve months from 27 October 1990 of the Shire of Collie Interim Development Order No. 4, pursuant to the provisions of section 7B of the Town Planning and Development Act 1928.

GORDON G. SMITH, Secretary.

PD402

TOWN PLANNING AND DEVELOPMENT ACT 1928 SCHEME AMENDMENT AVAILABLE FOR INSPECTION *City of Canning*

Town Planning Scheme No. 16-Amendment No. 499

Ref: 853/2/16/18, Pt. 499.

Notice is hereby given that the City of Canning has prepared the abovementioned scheme amendment for the purpose of—

- (A) Rezoning portion of the Cannington Hotel Site, 1417-21 Albany Highway (Lot 37), from "Hotel" to "Showroom/Warehouse"; and by
- (B) Modifying Serial 59 of Appendix 2 (Schedule of Special Zones) to show that the subject Lot 37 may be used for the additional purpose of "Hotel, Restaurant, Bottle Shop and TAB Agency".

Plans and documents setting out and explaining the scheme amendment have been deposited at Council Offices, 1317 Albany Highway, Cannington and at the Department of Planning and Urban Development, Albert Facey House, 469-489 Wellington Street, Perth, and will be available for inspection during office hours up to and including 25 January 1991.

Submissions on the scheme amendment should be made in writing on Form No. 4 and lodged with the undersigned on or before 25 January 1991.

This amendment is available for inspection in order to provide an opportunity for public comment and it should not be construed that final approval will be granted. PD403

TOWN PLANNING AND DEVELOPMENT ACT 1928 SCHEME AMENDMENT AVAILABLE FOR INSPECTION City of Perth

City Planning Scheme—Amendment No. 34

Ref: 853/2/10/9, Pt. 34.

Notice is hereby given that the City of Perth has prepared the abovementioned scheme amendment for the purpose of rezoning Lot 116 (No's 596-598) Newcastle Street, West Perth from Residential R80 to General Commercial C2.

Plans and documents setting out and explaining the scheme amendment have been deposited at Council Offices, 27-29 St Georges Terrace, Perth and at the Department of Planning and Urban Development, Albert Facey House, 469-489 Wellington Street, Perth, and will be available for inspection during office hours up to and including February 8, 1991.

Submissions on the scheme amendment should be made in writing on Form No. 4 and lodged with the undersigned on or before February 8, 1991.

This amendment is available for inspection in order to provide an opportunity for pubic comment and it should not be construed that final approval will be granted.

R. F. DAWSON, Town Clerk.

PD404

TOWN PLANNING AND DEVELOPMENT ACT 1928 SCHEME AMENDMENT AVAILABLE FOR INSPECTION City of Stirling

District Planning Scheme No. 2-Amendment No. 150

Ref: 853/2/20/34, Pt. 150.

Notice is hereby given that the City of Stirling has prepared the abovementioned scheme amendment for the purpose of amending Table 1—Zoning Table of the Scheme Text so that Public Workshop becomes an "AA" use within the Restricted Business Zone.

Plans and documents setting out and explaining the scheme amendment have been deposited at Council Offices, Civic Place, Stirling and at the Department of Planning and Urban Development, Albert Facey House, 469-489 Wellington Street, Perth, and will be available for inspection during office hours up to and including February 8, 1991.

Submissions on the scheme amendment should be made in writing on Form No. 4 and lodged with the undersigned on or before February 8, 1991.

This amendment is available for inspection in order to provide an opportunity for pubic comment and it should not be construed that final approval will be granted.

R. H. FARDON, Town Clerk.

PD501

TOWN PLANNING AND DEVELOPMENT ACT 1928 APPROVED TOWN PLANNING SCHEME AMENDMENT Shire of Beverley

Town Planning Scheme No. 1-Amendment No. 18

Ref: 853/4/5/1, Pt. 18.

It is hereby notified for public information, in accordance with section 7 of the Town Planning and Development Act 1928 that the Hon Minister for Planning approved the Shire of Beverley Town Planning Scheme Amendment on December 14, 1990 for the purpose of—

rezoning Beverley Suburban Lots 101 to 103, 342, Pt 128 and 111 to Pt 119 from "Recreation" to "Light Industry" and Beverley Suburban Lots 104 to 110 from "Residential" to "Light Industry" and Beverley Suburban Lot 100 (Reserve 24290) from "Government Uses" to "Light Industry".

PD502

TOWN PLANNING AND DEVELOPMENT ACT 1928 APPROVED TOWN PLANNING SCHEME AMENDMENT *City of Canning*

Town Planning Scheme No. 16-Amendment No. 566

Ref: 853/2/16/18 Pt. 566.

It is hereby notified for public information, in accordance with section 7 of the town Planning and Development Act 1928 that the Hon Minister for Planning approved the City of Canning Town Planning Scheme Amendment on 17 December 1990 for the purpose of rezoning the rear portion (fronting Tate Street) of 1120-1126 Albany Highway (Portion Lot 76), Bentley, from "Hotel" to "G.R.4", as depicted on the amending plan adopted by the Council on the 28th day of May, 1990; with Group Housing Criteria (Appendix 4) to apply.

> S. W. CLARKE, Mayor. I. F KINNER, Town Clerk.

PD503

TOWN PLANNING AND DEVELOPMENT ACT 1928 APPROVED TOWN PLANNING SCHEME AMENDMENT

Shire of Chittering

Town Planning Scheme No. 5-Amendment No. 11

Ref: 853/3/4/5, Pt. 11.

It is hereby notified for public information, in accordance with section 7 of the Town Planning and Development Act 1928 that the Hon Minister for Planning approved the Shire of Chittering Town Planning Scheme Amendment on 17 December 1990 for the purpose of inserting the following clauses within the Scheme text under the heading, Part VII—Administration after Part VI.

Part VII—ADMINISTRATION

7.1 Powers of the Scheme

The Council in implementing the Scheme has, in addition to all other powers vested in it, the following powers—

- (a) the Council may enter into an agreement with any owner, occupier or other person having an interest in land affected by the provisions of the Scheme in respect of any matters pertaining to the Scheme;
- (b) the Council may acquire any land or buildings within the district pursuant to the provisions of the Scheme or the Act. The Council may deal with or dispose of any land which it has acquired pursuant to the provisions of the Scheme or the Act in accordance with law and for such purpose may make such agreement with other owners as it considers fit;
- (c) an officer of the Council, authorised by the Council for the purpose, may at all reasonable times enter any building or land for the purpose of ascertaining whether the provisions of the Scheme are being served.
- 7.2 Offences

7.2.1 A person shall not erect, alter or add to or commence to erect, alter or add to a building or use or change the use of any land, building or part of a building for any purpose—

- (a) otherwise than in accordance with the provisions of the Scheme;
- (b) unless all consents required by the Scheme have been granted and issued;
- (c) unless all conditions imposed upon the grant and issue of any consent required by the Scheme have been and continue to be complied with;
- (d) unless all standards laid down and all requirements prescribed by the Scheme or determined by the Council pursuant to the Scheme with respect to that building or that use of that land or building or that part have been and continue to be complied with.

7.2.2 A person who fails to comply with any of the provisions of the Scheme is guilty of an offence and without prejudice to any other remedy given herein is liable to the penalties prescribed by the Act.

7.3 Notices

7.3.1 Twenty eight (28) days written notice is hereby prescribed as the notice to be given pursuant to section 10 of the Act.

7.3.2 The Council may recover expenses under section 10 (2) of the Act in a court of competent jurisdiction.

7.4 Claims for Compensation

Except where otherwise provided in the Scheme, the time limit for the making of claims for compensation pursuant to section 11 (1) of the Act is six (6) months after the date of publication of the Scheme in the *Government Gazette*.

7.5 Appeals

An applicant aggrieved by a decision of the Council in respect of the exercise of a discretionary power under the Scheme may appeal in accordance with Part V of the Act and the rules and regulations made pursuant to the Act.

> J. TAYLOR, President. R. W. HERBERT, Shire Clerk.

PD504

TOWN PLANNING AND DEVELOPMENT ACT 1928 APPROVED TOWN PLANNING SCHEME AMENDMENT

Town of Kwinana

Town Planning Scheme No. 1-Amendment No. 59

Ref: 853/2/26/1, Pt. 59.

It is hereby notified for public information, in accordance with section 7 of the Town Planning and Development Act 1928 that the Hon Minister for Planning approved the Town of Kwinana Town Planning Scheme Amendment on December 17, 1990 for the purpose of—

- 1. Rezoning Lots 332, 333 and 334 of Pt Kwinana Lot 255 on Plan 17229 from "Residential" to "Commercial".
- 2. Listing under Clause 3.9 Portion of Lot 334 of Pt Kwinana Lot 255 on Plan 17229 as depicted on the Scheme Amendment Map for the purpose Special Use/Service Station.

D. J. NELSON, Mayor. R. K. SMILLIE, Town Clerk.

PORT AUTHORITIES

PH301

FREMANTLE PORT AUTHORITY ACT 1902

FREMANTLE PORT AUTHORITY AMENDMENT REGULATIONS (No. 3) 1990

Made by the Fremantle Port Authority and approved by His Excellency the Governor in Executive Council.

Citation

1. These regulations may be cited as the Fremantle Port Authority Amendment Regulations (No. 3) 1990.

Commencement

2. These regulations shall come into operation 1 January 1991.

Principal Regulations

3. In these regulations the Fremantle Port Authority Regulations 1971* are referred to as the principal regulations.

[*Reprinted in the Gazette of 9 August 1979 at pp. 2295-2418. For amendments to 11 December 1990 see pp. 239-243 of 1989 Index to Legislation of Western Australia and Gazettes of 22 June 1990 and 5 October 1990.]

Regulation 102 amended

4. Regulation 102 of the principal regulations is amended in paragraph (d) by deleting "Northern Anchorage" and substituting the following—

all anchorages within ".

Regulation 127 amended

5. Regulation 127 of the principal regulations is amended in paragraph (b) by deleting "\$0.0045" and substituting the following—
" \$0.0051 ".

The Common Seal of the Fremantle Port Authority was affixed on 12 December 1990 by order in the presence of—

J. SUMICH, Commissioner. T. POUSTIE, Commissioner. A. MEYER, Secretary.

Approved by His Excellency the Governor in Executive Council on 18 December 1990.

D. G. BLIGHT, Clerk of the Council.

STATE TAXATION

SX401

LAND TAX ASSESSMENT ACT 1976 (NOTICE PURSUANT TO SECTION 50)

To: Donald Richard Ashby, Lot 206 Gordon Road, Mandurah.

Being the owner of all that land being portion of Cockburn Sound Location 16 and being Lot 5 on Plan 8565 being the whole of the land contained in Certificate of Title Volume 1315 Folio 413, and all that land being portion of Cockburn Sound Location 16 and being Lot 6 on Plan 8565 being the whole of the land contained in Certificate of Title Volume 169 Folio 32A, and all that land being portion of Cockburn Sound Location 16 and being Lot 11 on Diagram 35288 being the whole of the land contained in Certificate of Title Volume 202 Folio 86A.

Take Notice: the amount of land tax due and owing by yourself as the owner of the abovementioned land is as follows---

1986/87 Assessment Land Tax M.R.I.T. A.T.L.P. Memorial	Amount \$ 923.21 118.13 15.43 18.00	Total \$
Less Payment	$\begin{array}{r}1 & 074.77 \\ & 761.33\end{array}$	313.44
1987/88 Assessment		
Land Tax	1 389.00	
M.R.I.T.	135.00	
A.T.L.P.	76.20	
Memorial	35.00	1 635.20
1988/89 Assessment		
Land Tax	2 690.00	
M.R.I.T	151.88	
A.T.L.P	142.09	
Memorial	35.00	3 018.97
1989/90 Assessment		
Land Tax	3 350.00	
M.R.I.T.	168.75	
A.T.L.P.	175.94	3 694.69
Total .		8 622.30

And further take notice that if the amount of \$1 948.64, being the amount of land tax unpaid for a period of two years, is not paid within one year from the first publication of this notice, the Commissioner of State Taxation intends to apply to the Supreme Court for an Order for the sale of the land. Upon such sale, the Commissioner shall be entitled to retain proceeds of the said sale sufficient to pay all arrears of land tax due up to the time of sale and all costs of attending the application, and of attending the sale of the land.

TRANSPORT

TR301 PORT HEDLAND PORT AUTHORITY ACT 1970

PORT HEDLAND PORT AUTHORITY AMENDMENT REGULATIONS (No. 2) 1990

Made by the Port Hedland Port Authority with the approval of the Governor in Executive Council.

Citation

"

1. These regulations may be cited as the Port Hedland Port Authority Amendment Regulations (No. 2) 1990.

Principal regulations

2. In these regulations the Port Hedland Port Authority Regulations* are referred to as the principal regulations.

[*Reprinted in the Gazette of 29 April 1976 at pp. 1277-1331. For amendments to 8 October 1990 see pp. 325-26 of 1989 Index to Legislation of Western Australia and Gazette of 30 June 1989.]

Regulation 91 amended

3. Regulation 91 of the principal regulations is amended in subregulation (2)-

(a) by deleting "9.6" and substituting the following-

" 9.7 "; and

(b) by deleting "\$185.00" and substituting the following-

"**\$190.00**".

Second Schedule repealed and

a Schedule substituted

4. The Second Schedule to the principal regulations is repealed and the following Schedule is substituted—

Second Schedule

PART 1—PILOTAGE CHARGES

1. Comprehensive charges for inward and outward pilotage of vessels—

Vessels up to 20 000 tons GRT—12.5 cents per ton of the Gross Registered Tonnage of the vessel.

Registered lonnage of the vessel.	\$
Minimum Charge	1 180
Vessels exceeding 20 000 GRT and not exceeding 40 000 GRT.	$2\ 625$
Vessels exceeding 40 000 GRT and not exceeding 60 000 GRT .	3 110
Vessels exceeding 60 000 GRT and not exceeding 80 000 GRT .	3 535
Vessels exceeding 80 000 GRT	3 655
2. The charges for any vessel within the Pilotage Area are, in addition to any other pilotage charges that may apply	900
3. The charges for pilotage of any vessel being removed from a place	

PART II—WHARFAGE HANDLING AND HAULAGE CHARGES PER TONNE

Goods	Wharfage \$	Handling \$	Haulage \$	Total \$
Bunker oil (inwards only) per				
tonne	0.25	—	—	0.25
Piped commodities-oil, bitumen,				
cement, barite etc.				4.65
Brine-road tanker				0.40
6.1 m Containers per FCL	86.00	101.00		187.00
Empty returns (each)— where containers are less than 6.1 metres linear measure-				
where containers are not less than 6.1 metres linear measure-	—	5.90	—	5.90
ment		74.20		74.20
Livestock (each)	1.70			1.70
Bulk Feldspar		2.95		4.55
Bulk Bentonite		6.20		10.50
Bulk Manganese				2.60
All other goods		14.45	2.30	21.05

¢

PART III—CARGO STORAGE AND STORAGE CHARGES

1. Subject to clause 2 the charges set out in columns 2 and 3 in the table to this clause shall apply for the corresponding periods set out in column 1 of the table.

Column 1	Column 2	Column 3
Period of Storage	Charge (per tonne or part thereof per week or part thereof)	Minimum Charge (per week or part thereof)
	\$	\$
Up to 1 week	no charge	_
8 days to 4 weeks	1.80	18
29 days and over	3.60	36

TABLE OF CHARGES

- 2. Where the consignee or owner hands to the Port Authority an indemnity, in the form provided and approved by the Wharf Manager, relieving the Port Authority from all liability, the storage charges on goods for which goods shed accommodation is not provided, and which are not protected from the weather, may be reduced by one half.
- 3. Notwithstanding anything contained in this Part, the Wharf Manager may remove or order the removal of all or any goods referred to in clause 2, at any time after the time appointed for their removal by the consignee and where the goods are removed by or on the order of the Wharf Manager the Port Authority shall not be responsible for any loss, damage or injury occasioned to the goods by reason of their being removed into the open.

PART IV-MISCELLANEOUS HIRE AND OTHER CHARGES

	Ψ
Forklift Hire (7 tonnes) per hour with operator	43.00
Forklift Hire (6 tonnes) per hour with operator	37.00
Truck Hire (4 tonnes) per hour with operator	49.00
Crane Hire (10 tonnes) per hour with operator	51.00
Tractor c/w attachments per hour with operator	37.00
Scissor Lift Barge per hour with operator	51.00

Charges for provision of lighting-

Numbers 1 and 3 wharves—\$47.00 per vessel per night or part thereof. Goods sheds or transit sheds—\$47.00 per shed per night or part thereof.

Goods yards-\$91.00 per yard per night or part thereof.

Fresh water: Supplied to all vessels at \$1.72 per tonne.

Ships Stores: Stores for consumption on vessels by which shipped are free of wharfage dues, but handling charges shall be payable at ordinary cargo rates, according to services rendered. ".

Resolved by the Port Hedland Port Authority at a meeting held on 21st November 1990.

The Common Seal of the Port Hedland Port Authority was affixed hereto in the presence of—

J. HAYNES, Chairman. T. SUMMERS, Member. I. BAIRD, Secretary.

Approved by the Governor in Executive Council.

D. G. BLIGHT, Clerk of the Council.

28 December 1990]

WATER AUTHORITY

WA401

RIGHTS IN WATER AND IRRIGATION ACT 1914 NOTICE UNDER SECTION 13 OF THE ACT

(Regulation 14 (1))

The Applications in the following schedule have been received for a licence to divert, take and use water from the Warren Donnelly Rivers System.

Any owner or occupier of land within 4.8 kilometres of the applicants land and contiguous to the watercourse may object to that application.

Objections should be sent to reach me, prior to January 11, 1991 by certified mail.

Schedule

Occupier	Postal Address	Description of Land
J. and K. L. Bendotti	PO Box 29 Pemberton 6260	Nelson loc. 8215 Golf Links Road Pemberton

C. ELLIOTT, Regional Manager, South West Region Water Authority of W.A. PO Box 305 Bunbury W.A. 6230.

TENDERS

ZT501

MARINE AND HARBOURS ACT 1981

Broome Channel Rock Beacon No. 3 Replacement

Contract No.		Project					Closing Date	Tender Document From:
E 101	Broome Replac	Channel ement	Rock	Beacon	No.	3	15/1/91 2.30 p.m.	Administration Assistant Engineering

Broome Channel Rock Beacon No. 3 Replacement.

Tender documents available from Thursday, 27 December 1990 on payment of a non-refundable deposit of \$15.00

M. J. PAUL, Director Engineering.

PUBLIC NOTICES

ZZ201

TRUSTEES ACT 1962 NOTICE TO CREDITORS AND CLAIMANTS

Isobel Wilberforce Clarkson, late of 15 Bindaring Parade, Claremont, Spinster.

Creditors and other persons having claims (to which section 63 of the Trustees Act 1962 relates) in respect of the estate of the abovenamed deceased who died on the 30th June 1990 are required by the executors to send particulars of their claims to Jackson McDonald of 81 St. George's Terrace, Perth by 30th January 1991, after which date the executors may convey or distribute the assets having regard only to the claims of which they then have notice.

G. D. CLARKSON and I. K. WARNER, Executors.

ZZ202

TRUSTEES ACT 1962

NATIONAL MUTUAL TRUSTEES LIMITED

Creditors and other persons having claims (to which section 63 of the Trustees Act 1962, relates) in respect of the Estate of Alice Gloria Hickey, late of 4 Marino Place, Waterford who died on 19th August 1990, are required by the executors National Mutual Trustees Limited of 111 St. George's Terrace, Perth (Box B76 GPO Perth) and Sean Bartlett to send particulars of their claims to them by 31st January 1991, after which date the Company may convey or distribute the assets of the Estate having regard only to the claims of which it then has notice.

AUSTIN KNIGHT.

CHILD SEXUAL ABUSE TASK FORCE

A REPORT TO THE GOVERNMENT OF WESTERN AUSTRALIA DECEMBER 1987

Prices:-

Counter Sales—\$6.00 Mailed plus postage on 500 grams

STATE PRINT (PUBLICATION SALES) SPECIAL NOTICE SUBSCRIPTION CHARGES 1991

All subscriptions and standing orders run from 1 January to 31 December 1991.

The policy of the State Print is that no refunds or credits will be given if a subscription is cancelled during the year.

GOVERNMENT GAZETTE

The Government Gazette is published on Friday of each week, unless disrupted by public holidays or unforeseen circumstances.

Special Government Gazettes and Extraordinary Government Gazettes are published periodically. Only the special gazettes are included in the subscription price.

Subscription rates:	\$
All Surface Mail (WA)	351.00
All Airmail within Australia	383.00
All Overseas Airmail	576.00

HANSARD

Hansard is printed and posted weekly during a parliamentary session.

Subscription rates:	\$
All Surface Mail (WA)	234.00
All Airmail within Australia	272.00
All Overseas Airmail	539.00

INDUSTRIAL GAZETTE

Industrial Gazette is published monthly.


Subscription rates:	\$
All Surface Mail (WA)	169.00
All Airmail within Australia	189.00
All Overseas Airmail	333.00

STANDING ORDER SUBSCRIPTION SERVICE


Postage is included in quoted price of all W.A. statutes.


\$
167.00
181.00
500.00
77.00
80.00
73.00

28 December 1990]









BREAK THE SILENCE

REPORT OF THE TASK FORCE ON DOMESTIC VIOLENCE.

TO THE W.A. GOVERNMENT JAN. 1986

COUNTER SALES—\$10.20 MAILED PLUS POSTAGE ON 2 KG

Order your Bound Volumes of Government Gazette 1991

An attractively presented set of 4 Bound Volumes of Government Gazette

For Government Departments and private firms who presently arrange binding for their copies of Government Gazettes, the State Print is now offering a subscription covering 4 Quarterly Volumes at a cost of \$760.00.

The Gazettes will be bound in black cloth with gold foil lettering on the spine and personalised by the addition of the client's name in gold lettering on the front cover.

PLEASE NOTE

On the rare occasion where extra gazettes are published in one quarter, a fifth volume may be required. In this instance an invoice will be issued to recoup the binding costs only of \$105.00 over and above the subscription.

For further information please contact:

Publication Sales, State Print Telephone: 383 8851 zz999

CONTENTS

REGULATIONS, BY-LAWS, RULES, DETERMINATIONS, ORDERS

	Page
Alteration of Statutory Designations Order (No. 2) 1990	6370
Fremantle Port Authority Amendment Regulations (No. 3) 1990	6397-8
Jetties Act Regulations—Corrigendum	6370-1
Pearling (Annual Fees) Notice 1991	6373
Pearling (Declaration of Pearl Oysters) Notice 1991	6372
Pearling (Declaration of Zones) Notice 1991	6372
Pearling (Minimum Pearl Oyster Shell Size) Notice 1991	6373
Port Hedland Port Authority Amendment Regulations (No. 2) 1990	6399-400
Registration of Births, Deaths and Marriages Amendment Regulations 1990	6369-70

GENERAL CONTENTS

	Page
Community Services	6369-70
Conservation and Land Management	6370
Crown Law	6370-1
Electoral Commission	6371
Fisheries	6372-3
Land Administration—	00120
	6381-92
General Information	6373-80
Orders in Council	
Local Government	6392
Main Roads	6393
Marine and Harbours	6394
Planning and Urban Development	6394-7
Port Authorities	6397-98
Proclamations	6369
Public Notices	
Deceased Persons Estates	6401-2
State Taxation	6398
Tenders—	
Marine and Harbours	6401
Transport	6399-400
Water Authority	6401
water Authority	0-101

6406