

PERTH, TUESDAY, 7 APRIL 1992 No. 51

PUBLISHED BY AUTHORITY G. L. DUFFIELD, GOVERNMENT PRINTER AT 3.30 PM

Publishing Details

The Western Australian *Government Gazette* is published by State Print for the State of Western Australia on Tuesday and Friday of each week unless disrupted by Public Holidays or unforeseen circumstances (changes to this arrangement will be advertised beforehand on the inside cover).

Special Government Gazettes and Extraordinary Government Gazettes are published periodically, only the special gazettes are included in the subscription price.

The following guidelines should be followed to ensure publication in the *Government Gazette*.

- Material submitted to the Executive Council and which requires gazettal will require a copy of the signed Executive Council Minute Paper and in some cases the Parliamentary Counsel's Certificate.
- Copy should be received by the Manager, Law Publisher no later than 3.00 p.m. on Wednesday (Friday edition) or 3.00 p.m. on Friday (Tuesday edition).
- Lengthy or complicated notices should be forwarded several days before advertised closing date for copy. This is to ensure inclusion in current edition. Failure to observe this request could result in the notice being held over until the following edition.
- Proofs will be supplied only when requested.
- No additions or amendments to material for publication will be accepted by telephone.

Send copy to:

The Manager, Law Publisher State Print Station Street, Wembley, 6014 Telephone: 383 8851 Fax: 383 8888

Advertisers should note:

- All Notices should be written in 'plain English'.
- Signatures (in particular) and proper names must be legible.
- All copy should be typed and double spaced.
- If it is necessary through isolation or urgency to communicate by facsimile, confirmation is not required by post. If original copy is forwarded later and published, the cost will be borne by the advertiser.
- Documents not clearly prepared and in the required format for gazettal, will be returned to the sender unpublished.
- Late copy received at Law Publisher will be placed in the following issue irrespective of any date/s mentioned in the copy.

IMPORTANT COPYRIGHT NOTICE

© State of Western Australia

This work is copyright. Apart from any use as permitted under the *Copyright Act 1968*, no part may be reproduced by any process without written permission from the Government Printer, State Print. Inquiries should be directed to the Manager, Law Publisher, P.O. Box 38, Wembley, W.A. 6014.

Advertising Rates and Payments

As from 1 July 1991.

Deceased Estate notices, (per estate)-\$14.00

Real Estate and Business Agents and Finance Brokers Licences, (per notice)-\$32.25

Other Public Notices Section articles \$32.25 (except items of an exceptionally large nature, then arrangements will be made for invoicing).

All other Notices

Per Column Centimetre—\$6.40

Bulk Notices-\$118.00 per page

Clients will be invoiced for advertising charges

COUNTER SALES 1992	
(As from 1 July 1991)	
	\$
Government Gazette-(General)	1.70
Government Gazette—(Special)	
Up to 2 pages	1.70
Over 2 pages	3.40
Hansard	10.50
Industrial Gazette	9.35
Bound Volumes of Statutes	178.00

SPECIAL PUBLICATION NOTICE GOVERNMENT GAZETTE—EASTER 1992

Advertisers are advised to note the following changes to Publication Dates for Government Gazette over the Easter Period 1992.

There will be no editions for TUESDAY 14 APRIL OR 21 APRIL.

EASTER ISSUES:

THURSDAY 16 APRIL (Copy closes Tuesday 14 April at 3.00 pm)

FRIDAY 24 APRIL (Copy closes Wednesday 22 April at 3.00 pm)

Any enquiries should be directed to The Editor, Phone 383 8851

AA101

NOTICE

LAW PUBLISHER—STATE PRINT

PAYROLL TAX ACT 1971

REPRINT OF 13TH DECEMBER 1991

Copies of this item of legislation have recently gone on sale through our sales outlet.

Due to technical problems with the reproduction of some of the mathematical symbols, copies sold may be incorrect.

Customers are requested to return copies to our sales outlets where they will be exchanged at no cost.

We regret any inconvenience caused.

GARRY L. DUFFIELD, Director and Government Printer.

CONSERVATION AND LAND MANAGEMENT

CM301

SANDALWOOD ACT 1929

SANDALWOOD (LIMITATION OF REMOVAL OF SANDALWOOD) ORDER 1992

Made by His Excellency the Governor in Executive Council under section 2.

Citation

1. This order may be cited as the Sandalwood (Limitation of removal of sandalwood) Order 1992.

Limitation

2. The quantity of sandalwood that may be pulled or removed from Crown land and alienated land during the period commencing on 1 January 1992 and ending on 30 June 1992 is limited to a total of 977 tonnes.

By His Excellency's Command,

D. G. BLIGHT, Clerk of the Council.

CROWN LAW

CW401

ERRATUM

JUSTICES ACT 1902

Whereas an error occurred in the notice published under the above heading on page 1334 of Government Gazette No. 45 dated 27 March 1992, it is corrected as follows.

Delete the last entry commencing "Ralph Edward Ashwin . . ." and insert the following-

* Ralph Edward Ashwin of 954B Rochester Street, Leonora and Leonora District High School, Gwalia Street, Leonora. "

EDUCATION

ED401

MURDOCH UNIVERSITY ACT 1973

Office of the Minister for Education, Perth, 7 March 1992.

It is hereby notified for general information the Governor, in Executive Council has in accordance with section 12 (1) (i) of the Murdoch University Act 1973, approved the appointment of Ms June Moorhouse of 71 Attfield Street, Fremantle as a member of the Murdoch University Senate for a term expiring on 31 January 1995.

KAY HALLAHAN, Minister for Education.

HERITAGE COUNCIL

HR401

HERITAGE OF WESTERN AUSTRALIA ACT 1990

NOTICE OF INTENTION TO ENTER PLACES IN THE REGISTER OF HERITAGE PLACES

The Minister for Heritage has directed that the places described in the attached schedule be entered in the Register of Heritage Places on an interim basis pursuant to section 47 (1) of the Heritage of Western Australia Act 1990.

In accordance with the requirements of section 49 (1) of that Act, the Heritage Council of Western Australia hereby gives notice that it intends to enter those places in the Register of Heritage Places.

The Council will supply, on request, a statement giving details of each place including the assessment of its cultural heritage significance.

Submissions on the proposed entries are invited from interested persons. Submissions must be in writing and should be forwarded to the following address—

The Director Office of the Heritage Council PO Box 6201 East Perth WA 6892

Submissions concerning entries of places listed in the Schedule must be lodged by 19th May 1992.

Schedule

Place	Location	Land Description
Residence (Present Office of the Heritage Council)	292 Hay Street, East Perth	Perth Lot 950; Vol. 1810, Fol. 174
Government House Ballroom	St. Georges Terrace, Perth	Reserves 1149 & 1150
WA Maritime Museum Buildings (Former Commissariat Stores Complex)	Cnr Cliff & Croke Streets, Fre- mantle	Reserve 29859
Three Blocks of Terrace Houses	7-41 Henderson Street, Fre- mantle	Reserve 35346
Warders' Cottages (Four Terrace Houses)	3-9 Holdsworth Street, Fre- mantle	Reserve 24043
Courthouse and Police Station Complex	45 Henderson Street, Fre- mantle	Reserve 24043

Dated this 2nd day of April 1992.

A. HOPKINS, Director, Office of the Heritage Council.

LAND ADMINISTRATION

LB301

PUBLIC WORKS ACT 1902 SALE OF LAND

File No. 1224/991.

Notice is hereby given that His Excellency the Governor has approved under section 29B (1) (a) (i) of the Public Works Act 1902 of the sale by public auction or private contract of the land hereinafter described, which was compulsorily taken or resumed under that Act for a public work, namely items 1, 2, 3 and 5 Addition and Improvements to the Bunbury Station Yard, item 4 South Western Railway—Additions and Improvements (Extension of Marshalling Yards) at Bunbury and used for that public work for a period of ten years or more and being no longer required for that work.

Item

1. Bunbury Town Lots 14, 15, 16, 18, 19, 20, 21 and portion of Bunbury Town Lot 17 the whole of the within land being the subject of Diagram 10525 and being the whole of the land contained in Certificate of Title Volume 1167 Folio 740.

Land

- 2. Resumed as: that portion of Ommanney Street as shown on LTO Plan 2256, between Wollaston Street and The Strand and now being Bunbury Lot 517 held as Reserve 30396.
- 3. Portion of Bunbury Town Lot 13 and being the land remaining in Certificate of Title Volume 953 Folio 79.
- 4. Portion of Bunbury Building Lot 17 and being the land remaining in Certificate of Title Volume 42 Folio 12.
- 5. Portion of Clifton Street and The Strand the subject of Diagram 10835

as is shown more particularly delineated and coloured green on Plan LAWA 886. Dated this 31st day of March 1992.

> A. A. SKINNER, Chief Executive Officer, Department of Land Administration.

LB302

PUBLIC WORKS ACT 1902

SALE OF LAND

Notice is hereby given that His Excellency the Governor has authorised under section 29 (7) (a) (ii) of the Public Works Act 1902 the sale by public auction or private contract the land hereunder described, such land being no longer required for the work for which it was acquired.

File No. 577/978.

Fremantle Lot 2073 held as Part of Reserve 35456 as is shown more particularly delineated and coloured green on Plan LAWA 890.

File No. 911/989.

Fremantle Lot 2071 held as Reserve 38024 as is shown more particularly delineated and coloured green on Plan LAWA 891.

File No. 938/991.

Kununurra Lot 76 held as Reserve 27651 as is shown more particularly delineated and coloured green on Plan LAWA 889. Land

File No. 1307/989.

Merredin Lots 1422, 1423, 1425, 1428 held as Reserve 23707 as is shown more particularly delineated and coloured green on Plan LAWA 888. Land

File No. 2365/1969.

Gledhow Lots 101 and 102 held as Reserve 30409 as is shown more particularly delineated and coloured green on Plan L.A., W.A. 885. Land

File No. 2776/991.

Wongan Hills Lot 415 being the whole of the land contained in Crown Grant Volume 306 Folio 21A as is shown more particularly delineated and coloured green on Plan LAWA 893. Dated this 31st day of March 1992.

A. A. SKINNER, Chief Executive Officer, Department of Land Administration.

Land

Land

LB303

PUBLIC WORKS ACT 1902 SALE OF LAND

Notice is hereby given that His Excellency the Governor has authorised under section 29 (7) (a) (ii) of the Public Works Act 1902, the sale by public auction or private contract of the land hereunder described, such land being no longer required for the work for which it was acquired.

Land

File No. 1224/991.

Portion of each of Bunbury Town Lots 1 and 2 and being Lot 15 the subject of Diagram 19091 and being the whole of the land contained in Certificate of Title Volume 1183 Folio 632.

Portion of each of Bunbury Town Lots 1, 2, 10 and 12 and being part of the land on Diagram 12518 and being the whole of the land contained in Certificate of Title Volume 1263 Folio 611.

Bunbury Town Lot 12a and portion of each of Bunbury Town Lots 10 and 12 the whole of the said land being Lot 13 the subject of Diagram 27043 and being the whole of the land contained in Certificate of Title Volume 1263 Folio 198.

Bunbury Town Lot 3 and being the whole of the land contained in Certificate of Title Volume 478 Folio 103.

Bunbury Town Lot 9 and being the whole of the land contained in Certificate of Title Volume 552 Folio 144.

Bunbury Town Lots 7 and 8 and being the whole of the land contained in Certificate of Title Volume 552 Folio 144.

Bunbury Town Lot 4 and being the whole of the land contained in Certificate of Title Volume 1060 Folio 670.

Portion of Bunbury Town Lot 6 and being the whole of the land contained in Certificate of Title Volume 1167 Folio 206.

Portion of Bunbury Town Lot 5 and being the whole of the land contained in Certificate of Title Volume 529 Folio 116.

Portion of each of Bunbury Town Lots 13 and 14 and being Lot 5 the subject of Diagram 17494 and being the whole of the land contained in Certificate of Title Volume 1166 Folio 221.

Portion of each of Bunbury Town Lots 13 and 14 and being Lot 4 the subject of Diagram 17852 and being the whole of the land contained in Certificate of Title Volume 1166 Folio 222.

Portion of each of Bunbury Town Lots 14, 22 and 24 and being Lot 7 the subject of Diagram 18579 and being the whole of the land contained in Certificate of Title Volume 1191 Folio 575.

Portion of each of Bunbury Town Lots 22 and 24 together being Lot 6 the subject of Diagram 20939 and being the whole of the land contained in Certificate of Title Volume 1202 Folio 231.

Portion of Bunbury Town Lot 23 and being Lots 1, 2 and 3 on Diagram 1891 and being the whole of the land contained in Certificate of Title Volume 1191 Folio 576.

Portion of Bunbury Town Lots 22 and 23 together being the subject of Diagram 20941 and being the whole of the land contained in Certificate of Title Volume 1202 Folio 234.

Portion of Bunbury Building Lot 17 formerly being the land contained in Certificate of Title Volume 165 Folio 181 now held as Reserve 7878 as is shown more particularly delineated and coloured green on Plan LAWA 887.

Dated this 31st day of March 1992.

A. A. SKINNER, Chief Executive Officer, Department of Land Administration.

LB701

File No. 719/1984. Ex. Co. No. 0544.

LOCAL GOVERNMENT ACT 1960; PUBLIC WORKS ACT 1902 LAND RESUMPTION

Road Deviation-Southern Brook Road-Road No. 3663-Shire of Northam

Notice is hereby given, and it is hereby declared, that pursuant to a resolution of the Shire of Northam passed at a meeting of the Council held on or about 30 April 1982, the several pieces or parcels of land described in the Schedule hereto, being all in the Avon District have, in pursuance of the written approval and consent of His Excellency the Governor, acting by and with the advice of the Executive Council, dated the 31st day of March 1992, been set apart, taken or resumed for the purpose of the following public work, namely—Road Deviation—Southern Brook Road—Road No. 3663—Shire of Northam. And further notice is hereby given that the said pieces or parcels of land so set apart, taken, or resumed marked off and more particularly described on Department of Land Administration Diagram 90168, which may be inspected at the Department of Land Administration, Perth. The additional information contained in the Schedule after the land descriptions is to define locality only and in no way derogates from the Transfer of Land Act description. And it is hereby directed that the said lands shall vest in Her Majesty for an estate in fee simple in possession for the public work herein expressed, freed and discharged from all trusts, mortgages, charges, obligations, estates, interests, rights-of-way or other easements whatsoever.

Schedule

Owner or Reputed Owner	Occupier or Reputed Occupier	Description	Area (approx.)
Terrance Vincent Bowles and Yvonne Elsie Bowles	T. V. & Y. E. Bowles	Portion of Avon Location 21507 being part of Lot 3 on Diagram 46772 being part of the land con- tained in Certificate of Title Vol- ume 1383 Folio 939.	1.345 9 ha

Certified correct this 16th day of March 1992.

Dated this 31st day of March 1992.

DAVID SMITH, Minister for Lands.

FRANCIS BURT, Governor in Executive Council.

LB702

File No. 1914/1985. Ex. Co. No. 0543.

LOCAL GOVERNMENT ACT 1960; PUBLIC WORKS ACT 1902 LAND RESUMPTION

Road Widening and Road Deviation—Port Gregory Road—Road No. 14846—Shire of Northampton Notice is hereby given, and it is hereby declared, that pursuant to a resolution of the Shire of Northampton passed at a meeting of the Council held on or about July 17, 1987 the several pieces or parcels of land described in the Schedule hereto, being all in the Victoria District have, in pursuance of the written approval and consent of His Excellency the Governor, acting by and with the advice of the Executive Council, dated the 31st day of March 1992, been set apart, taken or resumed for the purpose of the following public work, namely, Road Widening and Road Deviation—Port Gregory Road—Road No. 14846—Shire of Northampton.

And further notice is hereby given that the said pieces or parcels of land so set apart, taken, or resumed are marked off and more particularly described on Department of Land Administration Plans 17829 and 17830 which may be inspected at the Department of Land Administration, Perth. The additional information contained in the Schedule after the land descriptions is to define locality only and in no way derogates from the Transfer of Land description. And it is hereby directed that the said lands shall vest in Her Majesty for the public work herein expressed, freed and discharged from all trusts, mortgages, charges, obligations, estates, interests, rights-of-way or other easements whatsoever.

Schedule

Owner or Reputed	Occupier or Reputed	Description	Area
Owner	Occupier		(approx.)
Crown	Ronald Wesley Simkin	Portion of Lynton Lot 44 being part of the Land contained in Crown Lease 3116/5931 (C.L. 290/ 1990).	2.5211 ha

Certified correct this 5th day of March 1992.

Dated this 31st day of March 1992.

DAVID SMITH, Minister for Lands.

FRANCIS BURT, Governor in Executive Council.

File No. 1552/1990. Ex. Co. No. 0545.

LOCAL GOVERNMENT ACT 1960; PUBLIC WORKS ACT 1902 LAND RESUMPTION

Road Widening-Dale Road West-Road No. 2426-Shire of Beverley

Notice is hereby given, and it is hereby declared, that pursuant to a resolution of the Shire of Beverley passed at a meeting of the Council held on or about September 20, 1989 the several pieces or parcels of land described in the Schedule hereto, being all in the Avon District have, in pursuance of the written approval and consent of His Excellency the Governor, acting by and with the advice of the Executive Council, dated the 31st day of March 1992, been set apart, taken or resumed for the purpose of the following public work, namely, Road Widening—Dale Road West—Road No. 2426—Shire of Beverley.

And further notice is hereby given that the said pieces or parcels of land so set apart, taken, or resumed are marked off and more particularly described on Department of Land Administration Diagram 90053 which may be inspected at the Department of Land Administration, Perth. The additional information contained in the Schedule after the land descriptions is to define locality only and in no way derogates from the Transfer of Land Act description. And it is hereby directed that the said lands shall vest in Her Majesty for an estate in fee simple in possession for the public work herein expressed, freed and discharged from all trusts, mortgages, charges, obligations, estates, interests, rights-of-way or other easements whatsoever.

Schedule

Owner or Reputed Owner	Occupier or Reputed Occupier	Description	Area (approx.)
James Forbes Willis Woods and Marna Ann Woods	J. F. W. & M. A. Woods	Portion of Avon Location 2524 being part of the land contained in Certificate of Title Volume 1425 Folion 835.	1 725 m ²
James Forbes Willis Woods and Marna Ann Woods	J. F. W. & M. A. Woods	Portion of Avon Location 1599 being part of the land contained in Certificate of Title Volume 1275 Folio 903.	293 m ²

Certified correct this 16th day of March 1992.

Dated this 31st day of March 1992.

DAVID SMITH, Minister for Lands.

FRANCIS BURT, Governor in Executive Council.

LB704

File No. 3267/1990. Ex. Co. No. 0547.

LOCAL GOVERNMENT ACT 1960; PUBLIC WORKS ACT 1902 LAND RESUMPTION

Road Extension-Paperbark Way-Shire of Busselton

Notice is hereby given, and it is hereby declared, that pursuant to a resolution of the Shire of Busselton passed at a meeting of the Council held on or about December 12, 1990 the several pieces or parcels of land described in the Schedule hereto, being all in the Sussex District have, in pursuance of the written approval and consent of His Excellency the Governor, acting by and with the advice of the Executive Council, dated the 31st day of March 1992, been set apart, taken or resumed for the purpose of the following public work, namely, Road Extension—Paperbark Way—Shire of Busselton.

And further notice is hereby given that the said pieces or parcels of land so set apart, taken, or resumed are marked off and more particularly described on Department of Land Administration Diagram 90264 which may be inspected at the Department of Land Administration, Perth. The additional information contained in the Schedule after the land descriptions is to define locality only and in no way derogates from the Transfer of Land Act description. And it is hereby directed that the said lands shall vest in Her Majesty for the public work herein expressed, freed and discharged from all trusts, mortgages, charges, obligations, estates, interests, rights-of-way or other easements whatsoever.

Schedule

Owner or Reputed	Occupier or Reputed	Description	Area
Owner	Occupier		(approx.)
Crown	Shire of Busselton as vestee	Portion of Sussex Location 4829 held as part of Reserve 39593 (Drainage and Bridge Path).	301 m ²

Certified correct this 23rd day of March 1992.

Dated this 31st day of March 1992.

DAVID SMITH, Minister for Lands.

FRANCIS BURT, Governor in Executive Council.

LB705

File No. 1914/1985. Ex. Co. No. 0543.

LOCAL GOVERNMENT ACT 1960; PUBLIC WORKS ACT 1902 LAND RESUMPTION

Road Widenings and Deviations—Port Gregory Road—Road Nos 14846 and 7548 and Road Deviation—Yallabatharra Road—Road No. 7970—Shire of Northampton

Notice is hereby given, and it is hereby declared, that pursuant to a resolution of the Shire of Northampton passed at a meeting of the Council held on or about July 17, 1987 and July 20, 1984 the several pieces or parcels of land described in the Schedule hereto, being all in the Victoria District have, in pursuance of the written approval and consent of His Excellency the Governor, acting by and with the advice of the Executive Council, dated the 31st day of March 1992, been set apart, taken or resumed for the purpose of the following public work, namely, Road Widenings and Deviations—Port Gregory Road—Road Nos 14846 and 7548 and Road Deviation— Yallabatharra Road—Road No. 7970—Shire of Northampton.

And further notice is hereby given that the said pieces or parcels of land so set apart, taken, or resumed are marked off and more particularly described on Department of Land Administration Plans 17829, 17830, 17836 and 17164 to 17168 inclusive which may be inspected at the Department of Land Administration, Perth. The additional information contained in the Schedule after the land descriptions is to define locality only and in no way derogates from the Transfer of Land Act description. And it is hereby directed that the said lands shall vest in Her Majesty for an estate in fee simple in possession for the public work herein expressed, freed and discharged from all trusts, mortgages, charges, obligations, estates, interests, rights-of-way or other easements whatsoever.

Schedule

Owner or Reputed Owner	Occupier or Reputed Occupier	Description	Area (approx.)
Ronald Wesley Simkin	R. W. Simkin	Portion of Victoria Location 7454 being part of the Land contained in Certificate of Title Volume 1119 Folio 599.	3 940 m ²
Ronald Wesley Simkin	R. W. Simkin	Portion of Victoria Location 405 being part of the Land contained in Certificate of Title Volume 1713 Folio 711.	3 970 m ²
Ronald Wesley Simkin	R. W. Simkin	Portion of Victoria Location 406 being part of the Land contained in Certificate of Title Volume 1713 Folio 712.	5757 m ²
Alen Williams and Carol Elvina Williams	A. Williams and C. E. Williams	Portion of Victoria Location 9424 being part of the Land contained in Certificate of Title Volume 1238 Folio 824.	105 m ²
Ronald Wesley Simkin	R. W. Simkin	Portion of Victoria Location 3579 being part of the land contained in Certificate of Title Volume 85 Folio 164A.	5.0373 ha
Ronald Wesley Simkin	R. W. Simkin	Portion of Victoria Location 3349 being part of the Land contained in Certificate of Title Volume 1044 Folio 411.	1.0843 ha

Owner or Reputed Owner	Occupier or Reputed Occupier	Description	Area (approx.)
Harry Robert Taylor	H. R. Taylor	Portion of Victoria Location 4483 and being part of Lot 2 on Plan 7436 being part of the Land con- tained in Certificate of Title Vol- ume 1237 Folio 269.	3.4527 ha
Ronald Wesley Simkin	R. W. Simkin	Portion of Victoria Location 4483 being part of the Land contained in Certificate of Title Volume 1324 Folio 668.	6 720 m ²
Henry Richard Grellet	Vacant	Portion of Lynton Building Lot 41 being part of the Land held in Memorial Town Enrolment 1311.	$325 m^2$
Francis Watson Pearson	Vacant	Portion of Lynton Building Lot 42 being part of the Land held in Memorial Town Enrolment 1320.	393 m ²
Richard Alexander Clinch	Vacant	Portion of Lynton Building Lot 43 being part of the Land held in Memorial Town Enrolment 1317.	$384 m^2$
Ronald Wesley Simkin	R. W. Simkin	Portion of Victoria Location 10 and being part of the Land con- tained in Certificate of Title Vol- ume 1713 Folio 713.	6 593 m ²
Ronald Wesley Simkin	R. W. Simkin	Portion of Lynton Suburban Lot M and being part of the Land contained in Certificate of Title Volume 1713 Folio 708.	1 312 m ²
Ronald Wesley Simkin	R. W. Simkin	Portion of Victoria Location 6262 being part of Lot 5 on Plan 7486 and being part of the Land con- tained in Certificate of Title Vol- ume 1536 Folio 733	8.0799 ha
Ronald Wesley Simkin	R. W. Simkin	Portion of Victoria Location 4370 being part of the Land contained in Certificate of Title Volume 1324 Folio 667.	15.9876 ha
Ronald Wesley Simkin	R. W. Simkin	Portion of Victoria Location 1500 being part of the Land contained in Certificate of Title Volume 1051 Folio 285.	2.7958 m ²
Ronald Wesley Simkin	R. W. Simkin	Portion of Victoria Location 9434 being part of the Land contained in Certificate of Title Volume 1592 Folio 999.	1 711 m ²
Ronald Wesley Simkin	R. W. Simkin	Portion of Victoria Location 9435 being part of the Land contained in Certificate of Title Volume 1592 Folio 999.	5 924 m ²
Ronald Wesley Simkin	R. W. Simkin	Portion of Victoria Locations 1473 and 2387 being part of the Land contained in Certificate of Title Volume 1324 Folio 668.	3.8562 ha

Schedule—continued

Certified correct this 5th day of March 1992.

Dated this 31st day of March 1991.

DAVID SMITH, Minister for Lands.

FRANCIS BURT, Governor in Executive Council.

Road Dedication

It is hereby notified that the Minister for Lands has approved, pursuant to section 288 of the Local Government Act, the dedication as public street the roads in the various Municipalities as described in the abovementioned resumption notices.

By Order of the Minister for Lands.

Dated this 1st day of April 1992.

A. A. SKINNER, Chief Executive Officer.

LB706

File No. 2159/1988. Ex. Co. No. 0546.

PUBLIC WORKS ACT 1902

LAND RESUMPTION

Gold Refinery Site-Kalgoorlie-Boulder

Notice is hereby given, and it is hereby declared, that the several pieces or parcels of land described in the Schedule hereto, being all in the Boulder District have, in pursuance of the written approval and consent of His Excellency the Governor, acting by and with the advice of the Executive Council, dated the 31st day of March 1992, been set apart, taken or resumed for the purposes of the following public work, namely—Gold Refinery Site—Kalgoorlie-Boulder.

And further notice is hereby given that the said pieces or parcels of land so set apart, taken, or resumed are marked off and more particularly described on Plan, L.A., W.A. 875, which may be inspected at the Department of Land Administration, Perth. The additional information contained in the Schedule after the land descriptions is to define locality only and in no way derogates from the Transfer of Land Act description. And it is hereby directed that the said lands shall vest in Her Majesty for an estate in fee simple in possession for the public work herein expressed, freed and discharged from all trusts, mortgages, charges, obligations, estates, interests, rights-of-way, or other easements whatsoever.

Schedule

No. on Plan L.A., W.A. No. 875	Owner or Reputed Owner	Occupier or Reputed Occupier	Description	Area (approx.)
	Stanley Scoble	S. Scoble	Boulder Lot 2122 being the whole of the Land contained in Certificate of Title Volume 580 Folio 92.	1 012 m ²
	Edward Samuel Vincent Chapman	E. S. V. Chapman	Boulder Lot 2124 being the whole of the Land contained in Certificate of Title Volume 485 Folio 43.	1 012 m ²
	Henry Gamble	H. Gamble	Boulder Lot 2125 being the whole of the Land contained in Certificate of Title Volume 1034 Folio 994.	1 012 m ²

Certified correct this 16th day of March 1992.

Dated this 31st day of March 1992.

DAVID SMITH, Minister for Lands.

FRANCIS BURT, Governor in Executive Council.

LOCAL GOVERNMENT

LG401

CORRIGENDUM

LOCAL GOVERNMENT ACT 1960

Shire of Perenjori

Notice of Intention to Borrow

Whereas an error occurred in the notice published under the above heading on page 783 of the Government Gazette dated 14 February 1992 it is corrected as follows—

Delete 252000 and insert 15200

JOHN GILFELLON.

LG402

LOCAL GOVERNMENT ACT 1960

Shire of Busselton

Fees, Licence, Rents and Other Charges

In pursuance of the powers conferred upon it by the abovementioned Act, and all other powers enabling it, the Council hereby records having resolved on 25 March 1992, to set the following charges in respect of the facilities or services of Council. 1.1 Civic Centre Hall

1.1	Civic Cen		φ
	1.1.1	Dances, cabarets, weddings, conferences and any other function organised by and for the benefit of a resident person or organisation of the Shire of Busselton. Day 9 am-5 pm Evening 5 pm-12 pm	58 110
	1.1.2	Commercial Functions No door charge or charge \$10 Door charge \$10-\$20 Door charge \$20-\$30 Door charge \$30	170 200 220 250
	1.1.3	*Rehearsals *Providing no booking is refused from some other party	25
		Committee Room (Civic Centre) Deposits—	6.00/hr
		Ôrganisations Private	150 60
1.2	Churchill	Park	
	1.2.1	Hall (including Supper Room)	55 25

1.2.2 Organisations paying the ground rental fee for the use of Churchill Park shall be allowed to use the facilities for providing amenities to their usual or normal activities e.g. womens hockey use for making afternoon tea on Saturdays.

Any request for use outside the normal activities (i.e. wind-up dinner or AGM etc) shall be allowed subject to the organisation paying the appropriate fee and bond in accordance with the requirements of the external user.

1.3 Ground Rental Charges

Council, as a matter of policy, charges all organisations using recreation grounds, for their exclusive use of a portion of, or the whole of a recreation facility by reference to bookings for the use of the facilities. The fees charged are as follows:—

A. Associations of Senior Players

\$39.00 per week for training and fixtures, plus power where applicable.

A \$20.00 per week surcharge to apply where special ground preparation/maintenance is required, i.e. cricket and softball.

- B. Association of Junior Players
- 50% of senior rates plus full power costs where applicable.
- C. Exceptions to Categories A and B above-
 - 1. Busselton Trotting Club—\$120.00 per meeting plus an annual contribution towards initial track preparation of \$260 plus power costs.
 - 2. Busselton Agriculture Society—\$120.00 per day plus power costs.
 - 3. South West National Football League—(by private agreement with Council—15% of gate takings).
 - 4. Busselton Netball Association—Nil per week plus power costs (N.B. small grassed area used occasionally, some refuse removal entailed and cleaning of changerooms).
 - 5. School Groups-Sports Carnivals etc-no charge
- D. Associations in their Formative Stages or whose Membership is less than 25 Participants.

This category grouping is to encourage certain sports, and charges \$20.00 per week for senior associations, and \$10.00 per week for junior associations, plus power costs where applicable.

1.4	Housing Ranger Clinic Sister Aged Persons Homes (Harris Road Units) Aged Persons Homes (West Street Units) (Single) (Double)	\$ 50.00 wk 40.00 wk 30.00 wk 30.00 wk 47.00 wk
1.5	Other Rentals	
	Rizon Pty Ltd (Oceanarium—commercial enterprise) (occupy by Council permission) Ballet group (old Council Chambers) no lease charge	100.00 mth + power + power, insur. & water
	(occupy by Council permission) Nautical Lady (occupy by Council permission) Busselton Peace & Environment Group (occupy by Council permission 6 mth trial)	 power, insur. & water no charge + share water power & insur. power & insur. power & 0 p.a. (B)
1.6	Ranger Service	
	Per Hour Mileage Agistment of horses	20.00 35.1c/km 12.00 pw per horse
1.7	Overflow Camping Area	
	Per night (4 persons) each additional person	6.50 2.00
1.8	Circus Hire	95.00
1.0	\$95.00 per day plus power plus for use of site \$95.00 per 7 day period for rubbish collection Beachfront Sites (Showmen)	95.00 respectively
1.9	\$95.00 per day plus power plus for use of site	95.00
	\$95.00 per 7 day period for rubbish collection	95.00 respectively
	Connection to Stormwater Drains	110.00
1.11	Town Planning Charges	250.00
	1.11.1 Road Closure Processing (refer policy FM32) 1.11.2 Town Planning Development Applications:	350.00
	 i) Residential Single Dwellings & Outbuildings 	per applic. 30.00
	Duplex	per applic. 60.00
	Grouped Dwellings per unit up to 10 units Minimum fee \$100 Multiple Dwellings per unit up to 10 units	30.00 15.00
	Minimum fee \$100 Other Residential Development	
	Minor	per application 30.00
	Major or \$30	per application 100.00) per unit up to 10 units or \$15 after 10 units
	ii) Commercial & Industrial	• • • • • • •
	Shops, Restaurants, Offices, Medical/Dental & like mum fee \$100 Hostel, Motel or 10 cents/m ² of floor space, whichev	shop 30.00
	minimum fee \$200	30.00
	Hotel, Tavern or 10 cents/m ² of floor space, whichev	er greater Minimum 300.00
	Factory, Factoryettes or minimum of \$60 per a whichever greater	
	Showrooms/Warehouses or minimum of \$60 per a whichever greater	application, per unit 30.00
	Other Commercial Development or minimum of \$60 p tion, whichever greater	oer applica- per unit 30.00
	Other Industrial Development or minimum of \$60 p tion, whichever greater iii) Holiday Accommodation	
	Caravan Parks or minimum of \$200, whichever grea	ater per bay
	Holiday Units (all types) up to 10 units and thereaft unit minumum fee \$100	5.00 er \$15 per per unit 30.00
	Tent Parks minimum fee \$100	per site 5.00
	Other Holiday Developments Based upon units numbers, basically as per above.	. 0.00

	iv) Rural Developments (Special Rural included)	\$
	Single Dwellings & Outbuildings	per application 30.00
		per application 60.00
	Rural Pursuits	per application 60.00
	Other Rural Development v) Miscellaneous Planning Consent Applications	per application 60.00
	Extractive Industry	per application 60.00 + advertising costs
	Home Occupations	per application 40.00 + advertising costs
	Cottage Industry	per application 40.00 + advertising costs
	Bed and Breakfast	per application 40.00 + advertising costs
	'PS' and 'AP' Applications	per application 40.00
	Others—General	+ advertising costs
	Minor application	60.00
	Major application	100.00
1.11.3	Processing Scheme Amendments (Refer Policy FM33)	
	Initial Application to seek consent	
	DPUD Advertising etc.	30.00
	Advertising final approval etc.	230.00 160.00
	Letter Charge for Special T/P items	6.00 ltr
	Strata Title Proposals (refer Policy FM38)	category 1 50.00
		category 2 100.00
	Sign Rental	70.00
1.12 Administr		
1.14.1.	Rate Searches (5 or less)	3.50
	Additional Searches (FM35)	0.60
1.12.2	Annual Subscription for Building Lists	120.00 pa 12.00 p/mth
1.12.3	Subscription to Council Minutes (refer Policy OC5)	220.00 pa
1.12.4	Electoral Rolls/Street Directories (refer Policy FM14) (plus	single copy 15.00 ward 25.00
	magnetic media where applicable \$5)	
	Zoning or Information Certificates (refer Policy FM14)	35.00
	Lost Library Books—Bookkeeping fee (refer Policy LIB3) Family Care Scheme—pays & administration	5.00
		1500.00 pa
1.13 Animal Pe Bond	ens—Churchill Park	per animal 5.00 300.00
1.14 Use of Bu	sselton Jetty	
	yrs old or over)	
	ss \$3 (daily ticket only)	
Day's usag	ge (1 visitation only)	1.00
Week's us	age	5.00
Month's u		10.00
Year's usa		50.00
Unildren (under 5yrs of age) 3 and Children	free
5 to 16 yr.		
	ge (1 visitation only)	0.50
Week's usa	age	2.50
Month's us		5.00
Year's usa	ge	25.00
Notes		

* Pensioners to include all those in receipt of a Pensioner Health Benefits Card or Unemployment Benefits.

* Family passes include parents and their children of any age.

* School Bus Excursions-Rates are half as per normal children's rates.

PD401

TOWN PLANNING AND DEVELOPMENT ACT 1928 Shire of Dundas

Interim Development Order No. 5

Ref: 26/11/5/1.

Notice is hereby given that in accordance with the provisions of Subsection (2) of section 7B of the Town Planning and Development Act 1928, and by direction of the Hon Minister for Planning a summary as set out hereunder of the Shire of Dundas Interim Development Order No. 5 made pursuant to the provisions of section 7B of that Act is published for general information.

The Minister for Planning has made copies of this Order available for inspection by any person free of charge at the offices of the Department of Planning and Urban Development, Albert Facey House, 469-489 Wellington Street, Perth, and at the offices of the Dundas Shire Council, Prinsep Street, Norseman, during normal office hours.

Summary

- 1. The Shire of Dundas Interim Development Order No. 5 contains provisions inter alia:
 - (a) That the Order applies to that part of the Shire of Dundas specified in the Order.
 - (b) That, subject as therein stated, the Dundas Shire Council is the authority responsible for its administration.
 - (c) That the carrying out of certain development on land within the scope of the Order without approval as stated therein is prohibited.
 - (d) Relating to the application for, and grant of approval for, development other than development permitted by the Order.
 - (e) Relating to development by a public authority.
 - (f) Relating to certain development permitted by this Order.
 - (g) Relating to the continuance of the lawful use of land and buildings.
 - (h) Relating to appeals against refusal of approval for development or against conditions subject to which approval to carry out development is granted.
- 2. The Order has effect from and after the publication of this Summary in the Government Gazette.

E. A. GILBERT, Shire Clerk.

PD402

TOWN PLANNING AND DEVELOPMENT ACT 1928 SCHEME AMENDMENT AVAILABLE FOR INSPECTION

City of Canning

Town Planning Scheme No. 24-Amendment No. 13

Ref: 853/2/16/20, Pt. 13.

Notice is hereby given that the City of Canning has prepared the abovementioned scheme amendment for the purpose of removing the current designation of "Local Public Open Space" from a $96m^2$ (approximately) portion of Lot 532 Burrendah Reserve and the adjoining portion of 58 Burrendah Boulevard (Lot 476), Willetton, and by redesignating the land as "Residential".

Plans and documents setting out and explaining the scheme amendment have been deposited at Council Offices, 1317 Albany Highway, Cannington and at the Department of Planning and Urban Development, Albert Facey House, 469-489 Wellington Street, Perth, and will be available for inspection during office hours up to and including 19 May 1992.

Submissions on the scheme amendment should be made in writing on Form No. 4 and lodged with the undersigned on or before 19 May 1992.

This amendment is available for inspection in order to provide an opportunity for public comment and it should not be construed that final approval will be granted.

I. F. KINNER, Town Clerk.

PD403

TOWN PLANNING AND DEVELOPMENT ACT 1928 SCHEME AMENDMENT AVAILABLE FOR INSPECTION

City of Canning

Town Planning Scheme No. 16—Amendment Nos. 620 and 622

Ref: 853/2/16/18, Pts. 620 and 622.

Notice is hereby given that the City of Canning has prepared the abovementioned scheme amendments for the purpose of—

Amendment No. 620

removing from a 96 m² (approximately) portion of Lot 532 Burrendah Reserve, Willetton, the current designation of Reserve for "Local Park and Recreation Area" and by placing the land in the "SR 3" zone; and by adding that portion of Lot 532 with 58 Burrendah Boulevard (Lot 476), Willetton, to Appendix 2 (Schedule of Special Zones) vide Clauses 19 and 20, to allow the additional use of "Health Centre for 3 Practitioners, with associated Residence".

Amendment No. 622

rezoning a total of 1.2 ha at the corner of the roads nominated as "Woodspring Trail" and "The Crescent" on the approved Structure Plan (DPUD Ref: 82519) from "SR 3" to "Local Shopping" to accommodate 2 991 m² Nett Leasable Area retail floorspace; and rezoning a 3 400 m² site adjoining the western side of the "Local Shopping" site on the road nominated as "Woodspring Trail" from "SR 3" to "Civic and Cultural" to accommodate a Community Purpose site.

Plans and documents setting out and explaining the scheme amendment have been deposited at Council Offices, 1317 Albany Highway, Cannington and at the Department of Planning and Urban Development, Albert Facey House, 469-489 Wellington Street, Perth, and will be available for inspection during office hours up to and including 19 May 1992.

Submissions on the scheme amendment should be made in writing on Form No. 4 and lodged with the undersigned on or before 19 May 1992.

These amendments are available for inspection in order to provide an opportunity for public comment and it should not be construed that final approval will be granted.

I. F. KINNER, Town Clerk.

PD404

TOWN PLANNING AND DEVELOPMENT ACT 1928 APPROVED TOWN PLANNING SCHEME AMENDMENT City of Wanneroo

Town Planning Scheme No. 1—Amendment No. 396

Ref: 853/2/30/1, Pt. 396.

It is hereby notified for public information, in accordance with section 7 of the Town Planning and Development Act 1928, that the Hon Minister for Planning approved the City of Wanneroo Town Planning Scheme Amendment on 30 March 1992, for the purpose of—

1. Reclassifying the use classes Service Station and Petrol Filling Station under Table 1 for the Light Industrial zone as follows:

"Service Station AA"; "Petrol Filling Station AA"

2. Reclassifying the use classes Service Station and Petrol Filling Station under Table 1 for the General Industrial zone as follows:

"Service Station AA"; "Petrol Filling Station AA"

3. Reclassifying the use classes Service Station and Petrol Filling Station under Table 1 for the Service Industrial zone as follows:

"Service Station AA"; "Petrol Filling Station AA"

W. H. MARWICK, Mayor. R. F. COFFEY, Town Clerk.

PD405

TOWN PLANNING AND DEVELOPMENT ACT 1928 SCHEME AMENDMENT AVAILABLE FOR INSPECTION

Town of Kwinana

Town Planning Scheme No. 1-Amendment No. 69

Ref: 853/2/26/1, Pt. 69

Notice is hereby given that the Town of Kwinana has prepared the abovementioned scheme amendment for the purpose of—

(a) Rezoning Lot 683 Lyon Road, Mandogalup, from Rural Zone to Special Rural Zone No. 16;

(b) Modifying the Scheme Text—Special Rural Zone No. 16 by: Adding to Column (a)

"Special Rural Zone-Lot 683 Lyon Road, Mandogalup."

Plans and documents setting out and explaining the scheme amendment have been deposited at Council Offices, Gilmore Avenue, Kwinana and at the Department of Planning and Urban Development, Albert Facey House, 469-489 Wellington Street, Perth, and will be available for inspection during office hours up to and including 19 May 1992.

Submissions on the scheme amendment should be made in writing on Form No. 4 and lodged with the undersigned on or before 19 May 1992.

This amendment is available for inspection in order to provide an opportunity for public comment and it should not be construed that final approval will be granted.

R. L. THOMPSON, Town Clerk.

PD406

TOWN PLANNING AND DEVELOPMENT ACT 1928 SCHEME AMENDMENT AVAILABLE FOR INSPECTION

Town of Kwinana

Town Planning Scheme No. 1—Amendment No. 73

Ref: 853/2/26/1, Pt. 73.

Notice is hereby given that the Town of Kwinana has prepared the abovementioned scheme amendment for the purpose of rezoning Lot 676 Lyon Road, Mandogalup, from Rural Zone to Special Rural Zone No. 16, together with accompanying development provisions.

Plans and documents setting out and explaining the scheme amendment have been deposited at Council Offices, Gilmore Avenue, Kwinana and at the Department of Planning and Urban Development, Albert Facey House, 469-489 Wellington Street, Perth, and will be available for inspection during office hours up to and including 19 May 1992.

Submissions on the scheme amendment should be made in writing on Form No. 4 and lodged with the undersigned on or before 19 May 1992.

This amendment is available for inspection in order to provide an opportunity for public comment and it should not be construed that final approval will be granted.

R. K. SMILLIE, Town Clerk.

POLICE

PE301

ROAD TRAFFIC ACT 1974

ROAD TRAFFIC (SPEED MEASURING EQUIPMENT) NOTICE 1992

Made by the Minister for Police under section 98A (2).

Citation

1. This notice may be cited as the Road Traffic (Speed Measuring Equipment) Notice 1992.

"Kustom KR-10 SP" approved

2. The radar system bearing the name "Kustom KR-10 SP" is approved as apparatus for ascertaining the speed at which a vehicle is moving.

"LTI 20-20" approved

3. The speed detection system bearing the name "LTI 20-20" is approved as apparatus for ascertaining the speed at which a vehicle is moving.

Minister for Police.

PUBLIC NOTICES

ZZ301

INQUIRY AGENTS LICENSING ACT 1954 APPLICATION FOR LICENCE IN THE FIRST INSTANCE

To the Court of Petty Sessions at Perth.

I Maurice Ernest Tong of 14 Tennyson Road, Gooseberry Hill 6076, occupation Company Managing Director having attained the age of twenty-one years, hereby apply on my own behalf for a licence under the abovementioned Act. The principal place of business will be at 1st Floor, 28 Ord Street, West Perth.

Dated the 30th day of March 1992.

M. E. TONG.

APPOINTMENT OF HEARING

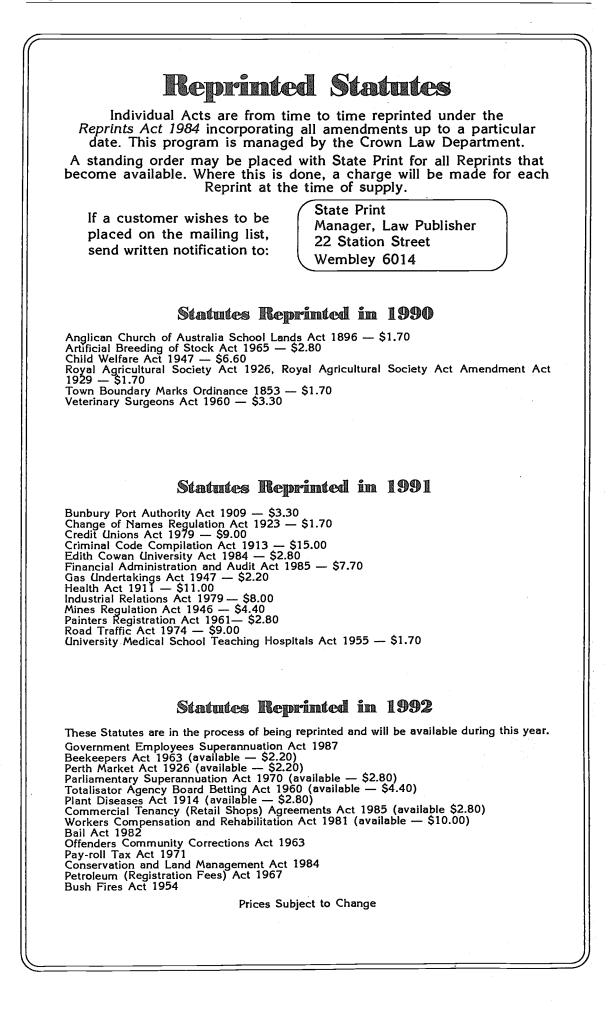
I hereby appoint the 7th day of May 1992 at 2.15 o'clock in the afternoon as the time for the hearing of the foregoing application at the Court of Petty Sessions at Perth.

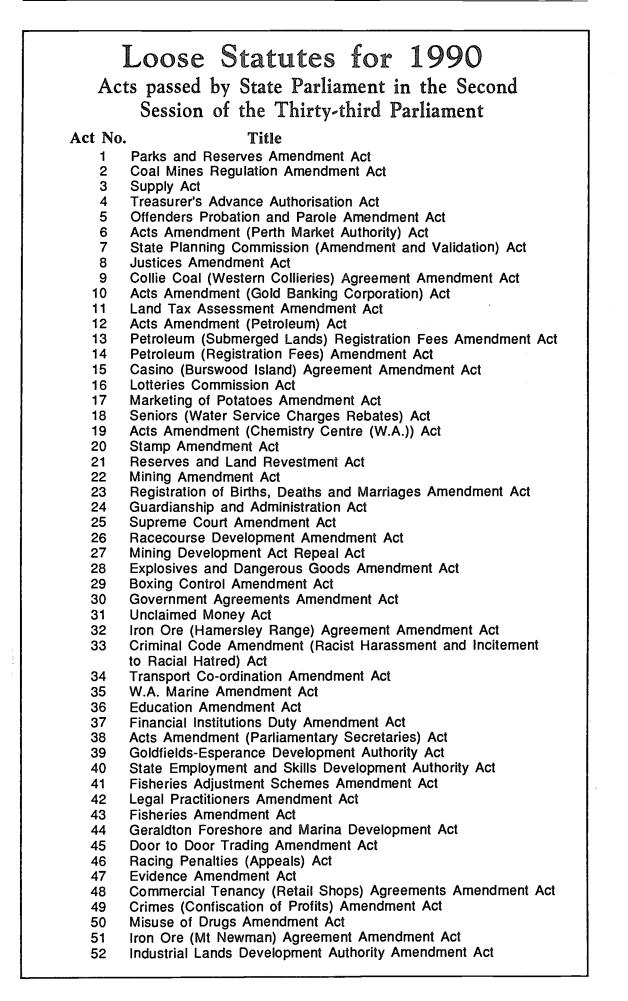
Dated the 2nd day of April 1992.

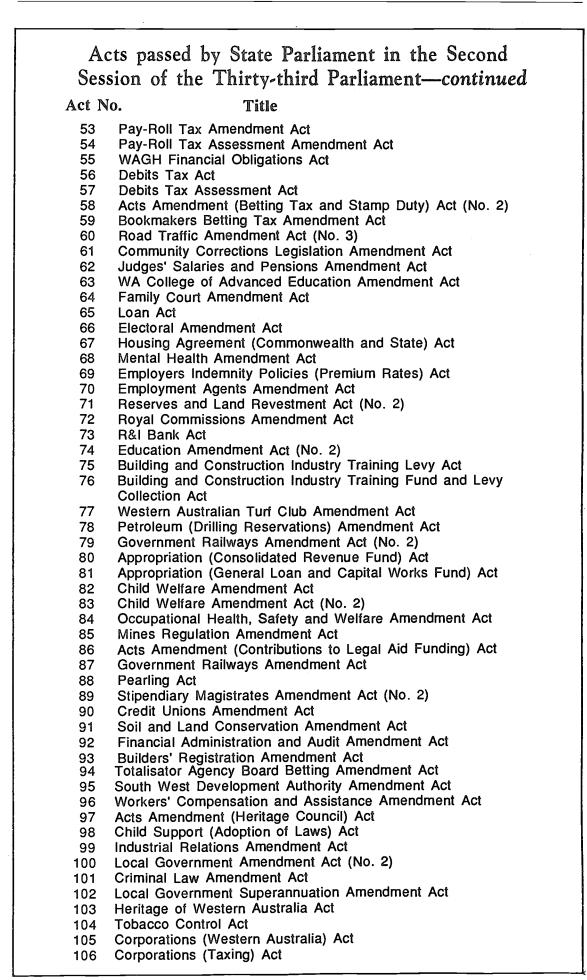
M. RAKICH, Clerk of Petty Sessions.

Objection to the granting of the application may be served on the applicant and the Clerk of Petty Sessions at any time prior to seven days before the date appointed for the hearing.









WESTERN AUSTRALIA

CHILD WELFARE ACT 1947

Reprinted under the Reprints Act 1984 as at 23 May 1990

Price: \$6.00 Counter Sales Plus Postage on 400 grams

WESTERN AUSTRALIA

CORPORATIONS (WESTERN AUSTRALIA) ACT 1990

> Price: \$4.40 Counter Sales Plus Postage on 150 grams

WESTERN AUSTRALIA

TOBACCO CONTROL ACT 1990

Price: \$2.80 Counter Sales Plus Postage on 80 grams

WESTERN AUSTRALIA

HERITAGE OF WESTERN AUSTRALIA ACT 1990

Price: \$9.00 Counter Sales Plus Postage on 200 grams



STATION STREET, WEMBLEY 6014, PHONE 383 8811

CONTENTS

REGULATIONS, BY-LAWS, RULES, DETERMINATIONS, ORDERS

	Page
Road Traffic (Speed Measuring Equipment) Notice 1992	1571
Sandalwood (Limitation of Removal of Sandalwood) Order 1992	1557

GENERAL CONTENTS

Conservation and Land Management Crown Law Education	1557
Crown Law	
Heritage Council of WA	1558
Land Administration	1559-65
Local Government	1565-8
Planning and Urban Development	1569-71
Police	1571
Public Notices—Inquiry Agents	1572