

# WESTERN AUSTRALIAN GOVERNMENT A Z C C



## PERTH, TUESDAY, 16 JUNE 1992 No. 81

PUBLISHED BY AUTHORITY G. L. DUFFIELD, GOVERNMENT PRINTER AT 3.30 PM

#### Publishing Details

The Western Australian *Government Gazette* is published by State Print for the State of Western Australia on Tuesday and Friday of each week unless disrupted by Public Holidays or unforeseen circumstances (changes to this arrangement will be advertised beforehand on the inside cover).

Special *Government Gazettes* and Extraordinary *Government Gazettes* are published periodically, only the special gazettes are included in the subscription price.

The following guidelines should be followed to ensure publication in the *Government Gazette*.

- Material submitted to the Executive Council and which requires gazettal will require a copy of the signed Executive Council Minute Paper and in some cases the Parliamentary Counsel's Certificate.
- Copy should be received by the Manager, Law Publisher no later than 3.00 p.m. on Wednesday (Friday edition) or 3.00 p.m. on Friday (Tuesday edition).
- Lengthy or complicated notices should be forwarded several days before advertised closing date for copy. This is to ensure inclusion in current edition. Failure to observe this request could result in the notice being held over until the following edition.
- Proofs will be supplied only when requested.
- No additions or amendments to material for publication will be accepted by telephone.

#### Send copy to:

The Manager, Law Publisher State Print

Station Street, Wembley, 6014

Telephone: 383 8851 Fax: 383 8888

#### Advertisers should note:

- All Notices should be written in 'plain English'.
- Signatures (in particular) and proper names must be legible.
- All copy should be typed and double spaced.
- If it is necessary through isolation or urgency to communicate by facsimile, confirmation is not required by post. If original copy is forwarded later and published, the cost will be borne by the advertiser.
- Documents not clearly prepared and in the required format for gazettal, will be returned to the sender unpublished.
- Late copy received at Law Publisher will be placed in the following issue irrespective of any date/s mentioned in the copy.

#### IMPORTANT COPYRIGHT NOTICE

© State of Western Australia

This work is copyright. Apart from any use as permitted under the Copyright Act 1968, no part may be reproduced by any process without written permission from the Government Printer, State Print. Inquiries should be directed to the Manager, Law Publisher, P.O. Box 38, Wembley, W.A. 6014.

#### Advertising Rates and Payments

As from 1 July 1992.

Deceased Estate notices, (per estate)—\$14.70

Real Estate and Business Agents and Finance Brokers Licences, (per notice)—\$33.90

Other Public Notices Section articles \$33.90 (except items of an exceptionally large nature, then arrangements will be made for invoicing).

All other Notices

Per Column Centimetre—\$6.70

Bulk Notices-\$124.00 per page

Clients will be invoiced for advertising charges

COUNTER SALES 1992-93		
(As from 1 July 1992)	\$	
Government Gazette—(General)	1.80	
Government Gazette—(Special)		
Up to 2 pages	1.80	
Over 2 pages	3.60	
Hansard	11.00	
Industrial Gazette	9.80	
Bound Volumes of Statutes	187.00	

### **Notice to Subscribers**

As Government Gazette (No. 79) pages 2465 to 2466 contained only a determination of the restricted publications and as the issue is not covered by the Annual Subscription it was not issued to subscribers in the usual manner. Copies may be purchased from—

State Print, Law Publisher, 22 Station Street, Wembley. State Government Bookshop, Ground Floor, Supply House, 815 Hay St. (cnr. King St.), Perth.

> GARRY L. DUFFIELD, Government Printer.

#### PROCLAMATION

#### **AA101**

#### SPEAR-GUNS CONTROL ACT 1955

#### **PROCLAMATION**

WESTERN AUSTRALIA FRANCIS BURT, Governor. [L.S.] By His Excellency the Honourable Sir Francis
Theodore Page Burt, Companion of the Order of
Australia, Knight Commander of the Most Distinguished Order of Saint Michael and Saint
George, Queen's Counsel, Governor of the State
of Western Australia.

Under section 5 of the Spear-guns Control Act 1955, I, the Governor, acting with the advice and consent of the Executive Council do hereby—

- (a) vary the proclamation as published in the Government Gazette on 17 October 1958 at p. 2620—
  - (i) after paragraph (a) by deleting "; and" and substituting a comma; and
  - (ii) by deleting paragraph (b);

and

(b) declare that area described in the Schedule to be a prohibited area within the meaning of the Spear-guns Control Act 1955.

#### Schedule

All those portions of the Indian Ocean and seabed shown delineated in black and bordered in red on Department of Land Administration Miscellaneous Plan 1741.

Given under my hand and the Public Seal of the State on 9 June 1992.

By His Excellency's Command,

GRAHAM EDWARDS, Minister for Police.

GOD SAVE THE QUEEN !

#### **EDUCATION**

#### **ED401**

#### CURTIN UNIVERSITY OF TECHNOLOGY ACT 1966

Office of the Minister for Education, Perth, 1992.

It is hereby notified that the Lieutenant Governor and Deputy of the Governor in Executive Council, acting under the provision of section 35 of the Curtin University of Technology Act 1966, has approved Statute No. 21 (University Academic Board).

KAY HALLAHAN, Minister for Education.
M. C. WAUCHOPE, Clerk of the Council.

#### CURTIN UNIVERSITY OF TECHNOLOGY ACT 1966

Curtin University of Technology, Bentley, 11 March 1992.

The Council of the Curtin University of Technology has made the Statute set out in the Schedule hereunder by resolution dated 27 November 1991.

#### Schedule

#### Statute No. 21

#### University Academic Board

- 1. There shall be a Board of the University called the Academic Board.
- 2. The Board shall elect its chairperson from amongst its members.
- 3. Membership of the Academic Board, the method of appointment and tenure of office of members and all other matters necessary or desirable to ensure the effective exercise of the functions of the Academic Board shall be prescribed in Rules made under this Statute.

- 4. The functions of the Academic Board shall include-
  - (a) the discussion and submission to the Council of opinions and recommendations on academic policy, academic development, the admission of students, instruction, studies and examinations, research, the admission to degrees, the discipline of the University and any other matters which in the opinion of the Academic Board are of an educational nature;
  - (b) the furnishing to the Council of reports on all matters referred to it by the Council for consideration; and
  - (c) such other acts or matters as may be conferred or imposed by the Rules.
- The Academic Board shall have all such powers as may be necessary to discharge its functions.

The Common Seal of the Curtin University of Technology was hereto affixed on the 11th day of March 1992 by the authority of the Council.

JOHN E. MALONEY, Vice-Chancellor.

P. R. MAIN, Administrative Secretary.

#### FISHERIES

FI301

#### FISHERIES ACT 1905

#### FISHERIES AMENDMENT REGULATIONS (NO. 5) 1992

Made by His Excellency the Governor in Executive Council.

#### Citation

1. These regulations may be cited as the Fisheries Amendment Regulations (No. 5) 1992.

#### Commencement

2. These regulations come into operation on 19 June 1992.

#### Principal regulations

- 3. In these regulations the *Fisheries Regulations 1938*\* are referred to as the principal regulations.
  - [\* Reprinted as at 15 September 1988. For amendments to 22 May 1992 see 1991 Index to Legislation of Western Australia, pp. 324-25 and Gazettes of 31 January, 28 February, 27 March and 8 May 1992.]

#### Regulations 12EB to 12EH inserted

4. After regulation 12EA of the principal regulations the following regulations are inserted —

#### Interpretation

- " 12EB. For the purposes of regulations 12EC, 12ED, 12EE, 12EF, 12EG and 12EH
  - "Ningaloo Marine Park" means all waters of the Indian Ocean and Exmouth Gulf within the boundaries of the Ningaloo Marine Park Reserve No. 2 shown on Plan No. 1735;

#### "Ningaloo Marine Park Land Zone" means all land —

- (a) between 23° 34' south latitude (Amherst Point) and 21° 53' south latitude and west of the Minilya-Learmonth and Murat Roads, but excluding the townsite of Exmouth; and
- (b) on North West Cape, north of 21° 53' south latitude;

"one day" means a period of 24 hours commencing at midnight;

"Plan No. 1735" means the Department of Conservation and Land Management plan No. 1735 held for public inspection by the Fisheries Department.

#### Possession of fish within Ningaloo Marine Park

12EC. (1) A person shall not, within Ningaloo Marine Park, have in his possession or in a boat any fish other than whole fish.

Penalty: \$1 000.

- (2) Notwithstanding subregulation (1), a person may have in his possession within Ningaloo Marine Park
  - (a) gilled and gutted fish; and
  - (b) filleted mackerel of the family Scombridae.
- (3) Subsection (2) (b) does not apply unless a fish is filleted so that
  - (a) each fillet consists of one complete side of the fish, excluding the head and backbone; and
  - (b) the skin and pectoral fin are intact and attached to each fillet.

## Bag limits within Ningaloo Marine Park and Ningaloo Marine Park Land Zone

- 12ED. (1) Notwithstanding regulation 3AB, the bag limits prescribed by this regulation apply in respect of Ningaloo Marine Park and Ningaloo Marine Park Land Zone.
- (2) The bag limit appearing directly opposite an item in Table 1 or Table 2 is the prescribed bag limit for one day in respect of fish of the species referred to in that item.
- (3) If an item in Table 1 or Table 2 refers to 2 or more species of fish, the prescribed bag limit applies in respect of fish that consist of one of those species or any combination of those species.
- (4) If fish consist of any species, or any combination of species, other than the species referred to in Table 2, the prescribed bag limit for one day in respect of that species, or combination of species, is 7 fish, but this does not authorize the bag limit prescribed opposite any particular item in Table 1 to be exceeded.

- (5) A person shall not
  - (a) bring into Ningaloo Marine Park;
  - (b) take while within Ningaloo Marine Park; or
  - (c) bring ashore into Ningaloo Marine Park Land Zone,

any fish in excess of the bag limits prescribed by this regulation.

Penalty: \$1 000.

## BAG LIMITS FOR NINGALOO MARINE PARK AND NINGALOO MARINE PARK LAND ZONE

#### TABLE 1

(Reg. 12ED)

Fish	Bag limit for one day
Cobia (Rachycentron canadus)	4
Cods (a) (Serranidae family) (b) (Epinephelus spp.) in excess of 30kg in weight or in excess of 1 200 mm in length :	<b>4</b>
Coral Trout ( <i>Plectropomus spp.)</i> and Coronation Trout ( <i>Variola louti)</i>	1
Dolphinfish (mahi mahi) (Coryphaena hippurus)	4
Mackerel, Spanish (Scomberomorus spp.)	4
Mackerel, wahoo and shark (Acanthocybium solandri, Grammatorcynus bicarinatus)	4
Mulloway (Argyosomus hololepidotus) and black jewfish (northern mulloway) (Protonibea diacanthus)  (a) between 45 cm and 70 cm in length	2
(b) over 70 cm in length	3 1
Queenfish (Scomberoides	4
Samson fish (Seriola hippos)	4
Sharks (All spp.)	4
Funa, Southern bluefin (Thunnus maccoyii)	4
Vallowtail kingfish (Seriola Islandi)	

#### TABLE 2

Fish	Bag limit for one day
Mullet, Sea and Yellow Eye (Mugil cephalus, Aldrichetta forsteri)	. 40
Whiting, Sand or School (Sillago spp.)	40
Tailor (Pomatomus saltatrix)	20
Octopus, Squid and Cuttlefish (all species of Cephalopods of the sub class <i>Caleoidea</i> )	15
Rock Lobster, Western and Tropical (Panulirus spp.)	4
Threadfin Salmon and Bluenose Salmon (Polydactylus spp.)	20
Cockle (Ark shell) (Anadara trapezia)  Venus clams (all species of the genus  Katelysia)	<pre>} } } 2 litres } </pre>

## Boats used for taking rock lobsters in Ningaloo Marine Park

- 12EE. (1) Notwithstanding the prescribed bag limit under regulation 12ED, a boat that is being used within Ningaloo Marine Park for taking rock lobsters shall not be used to hold or transport more than 8 rock lobsters in any one day unless
  - (a) the boat is licensed under regulation 2; and
  - (b) taking rock lobsters is authorized under section 32.
- (2) A person in charge or control of a boat that is used contrary to subregulation (1) commits an offence.

Penalty: \$1 000.

#### Fish and rock lobsters within Ningaloo Marine Park Land Zone to be labelled

#### 12EF. (1) In this regulation —

"fish" means whole fish, portion of fish or package of fish, but excludes rock lobster;

"other fish" means, in the definition of "prescribed quantity of fish", whole fish or portion of fish, but excludes rock lobster;

- "package" means any type of wrapping, package, or container;
- "prescribed quantity of fish" means the greater amount by weight of either
  - (a) 10 kg of fish and 7 other fish; or
  - (b) 17 kg of fish.
- "rock lobster" means whole rock lobster or package of rock lobster;
- "stores" includes, in relation to fish or rock lobsters, the act of placing in a refrigerator, freezer, icebox, or other means of storage.
- (2) A person who, within Ningaloo Marine Park Land Zone, has in his possession or stores any fish (other than cephalopods) or rock lobsters shall attach a label to each fish or rock lobster.
  - (3) For the purposes of subregulation (2) a label shall
    - (a) be not less than 75 mm in length and 25 mm in width;
    - (b) have legibly written on it the full name of the owner of the fish or rock lobster to which it is attached:
    - (c) be attached externally to the fish or rock lobster in such a manner that it is clearly visible to an Inspector.
- (4) The person referred to in subregulation (2) shall ensure that a label, which conforms to this regulation, remains attached to each fish or rock lobster while the fish or rock lobster is within Ningaloo Marine Park Land Zone.
- (5) Notwithstanding the bag limits prescribed by regulation 12ED, a person shall not, within Ningaloo Marine Park Land Zone, have in his possession or store more than the prescribed quantity of fish and 8 rock lobsters.
- (6) A person who has in his possession or stores any fish or rock lobsters contrary to this regulation commits an offence.

Penalty: \$1 000.

#### Presumption of possession or storing

- 12EG. (1) Where an Inspector finds fish or rock lobsters within Ningaloo Marine Park Land Zone that he reasonably suspects are the subject of an offence under regulation 12EF, and the Inspector is unable at the time of finding to determine who is in possession of or stored those fish or rock lobsters, any person
  - (a) in a vehicle; or

(b) using a refrigerator, freezer, icebox, or other means of storage,

in which the fish or rock lobsters are found shall be deemed to be in possession of or to have stored the fish or rock lobsters, as the case may be.

(2) In this regulation —

"fish" and "rock lobster" have their respective meanings as in regulation 12EF.

#### Exemptions from regulations 12EC to 12EG

12EH. Regulations 12EC, 12ED, 12EE, 12EF and 12EG do not apply to —

- (a) the holder of a professional fisherman's licence endorsed to permit the taking of fish within Ningaloo Marine Park;
- (b) the holder of a professional fisherman's licence using a boat operating under a Fishing Boat Licence, if the Fishing Boat Licence is endorsed to permit the use of that boat to take fish within Ningaloo Marine Park;
- (c) a person operating a business involving the storage, sale, or transportation of fish, if the person is operating in accordance with a written exemption from the Director;
- (d) bait fish of the family Clupeidae or Engraulididae.

By His Excellency's Command,

M. C. WAUCHOPE, Clerk of the Council.

#### HERITAGE COUNCIL OF WA

#### HR401

#### HERITAGE OF WESTERN AUSTRALIA ACT 1990 NOTICE OF INTENTION TO ENTER PLACES IN THE REGISTER OF HERITAGE PLACES

The Minister for Heritage, Jim McGinty MLA, has directed that the places described in Schedule 1 be entered in the Register of Heritage Places on an interim basis pursuant to section 47 (1) of the Heritage of Western Australia Act 1990.

In accordance with the requirements of section 49 (1) of that Act, the Heritage Council of Western Australia hereby gives notice that it intends to enter those places in the Register of Heritage Places.

The Council will supply, on request, a statement giving details of each place including the assessment of its cultural heritage significance.

Submissions on the proposed entries are invited from interested persons. Submissions must be in writing and should be forwarded to the following address:

The Director Office of the Heritage Council PO Box 6201 East Perth WA 6892

Submissions concerning entries of places listed in Schedule 1 must be lodged by 28th July 1992.

#### Schedule 1

Place	Location	Land Description
Administration Building	Yanchep National Park	Reserve 9868
Army Bunkers	Yanchep National Park	Reserve 9868
Yanchep Inn & Garden	Yanchep National Park	Reserve 9868
Ghost House, Chauffeur's Room & Garage	Yanchep National Park	Reserve 9868
McNess Guest House	Yanchep National Park	Reserve 9868
Yanchep Tram Cottages	Yanchep National Park	Reserve 9868
Gloucester Lodge	Yanchep National Park	Reserve 9868
Tom Collins' House	9 Servetus Street, Cottesloe	Lot 115 P 581 (2)
Cottesloe Primary School	Cnr Keane St & Stirling Hwy, Cottesloe	Reserve 23582
Applecross Primary School	Cnr Glenelg & Kintail Roads, Applecross	Reserve 36726
Old Midland Junction	Gt Eastern Hwy/Viveash Road	Reserve 28348
School Building Group	Midland	
Fmr West Australian	22 Viveash Road	Reserve 35000
Bank Building	Midland	D 0044
Boulder Courthouse	72 Burt Street, Boulder	Reserve 9911

The Minister for Heritage, Jim McGinty MLA, has directed that the place described in Schedule 2 be entered in the Register of Heritage Places on a permanent basis pursuant to section 47 (1) of the Heritage of Western Australia Act 1990.

#### Schedule 2

Place	Location	Land Description
The Old Swan Brewery Precinct	Mounts Bay Road, Perth	The whole of Reserve C39880 comprising Perth Lots 985, 986 & 708 & portion of Reserve A1720 being Perth Lots 469 & 470 on Original Plan 13905

Dated this 12th day of June 1992.

IAN BAXTER, Director, Office of the Heritage Council.

#### LAND ADMINISTRATION

#### LB301

#### PUBLIC WORKS ACT 1902 SALE OF LAND

Notice is hereby given that His Excellency the Governor has authorised under section 29 (7) (a) (ii) of the Public Works Act, 1902 (as amended) the sale by public auction or private contract the land hereunder described, such land being no longer required for the work for which it was acquired.

Land

File No. 2035/960

Camballin Lot 85 held as Reserve 25977 as is shown more particularly delineated and coloured green on Plan LAWA 905.

Land

File No. 2755/956

Swan Location 6676 held as Reserve 25199 as is shown more particularly delineated and coloured green on Plan LAWA 898.

Dated this 9th day of June 1992.

A. A. SKINNER, Chief Executive Officer.

LB701

File No. 573/1992. Ex.Co. No. 0908.

#### LOCAL GOVERNMENT ACT 1960; PUBLIC WORKS ACT 1902 LAND RESUMPTION

Road Extension—Hodges Way—Canning Vale

Notice is hereby given, and it is hereby declared, that pursuant to a resolution of the City of Canning passed at a meeting of the Council held on or about March 10, 1992 the several pieces or parcels of land described in the Schedule hereto, being all in the Canning District have, in pursuance of the written approval and consent of His Excellency the Governor, acting by and with the advice of the Executive Council, dated the 9th day of June 1992, been set apart, taken or resumed for the purpose of the following public work, namely: Road Extension—Hodges Way—Canning Vale.

And further notice is hereby given that the said pieces or parcels of land so set apart, taken, or resumed are marked off and more particularly described on Department of Land Administration L.T.O. Diagram 80515 which may be inspected at the Department of Land Administration, Perth. The additional information contained in the Schedule after the land descriptions is to define locality only and in no way derogates from the Transfer of Land Act description. And it is hereby directed that the said lands shall vest in Her Majesty for an estate in fee simple in possession for the public work herein expressed, freed and discharged from all trusts, mortgages, charges, obligations, estates, interests, rights-of-way or other easements whatsoever.

#### Schedule

Owner or Reputed Owner	Occupier or Reputed Occupier	Description	Area (approx)
Perth Market Authority	Perth Market Authority	Portion of Canning Location 21 and being the land shown as "Road Widening" the subject of diagram 80515 being part of the Land contained in certificate of title volume 1832 folio 26.	977m <sup>2</sup>
Certified correct this 21	lst day of May 1992.	DAVID SMITH, Ministe	r for Lands.
	Allesten		
Dated this 9th day of J		FRANCIS BURT, Governor in Execut	ive Council.

**LB702** 

File No. 398/1948. Ex. Co. No. 0907.

## LOCAL GOVERNMENT ACT 1960; PUBLIC WORKS ACT 1902 LAND RESUMPTION

Road Widening-Arthur Road-Main Roads Department

Notice is hereby given, and it is hereby declared, that pursuant to a resolution of the Shire of West Arthur and Wagin passed at a meeting of the Council held on or about January 16, 1990 the several pieces or parcels of land described in the Schedule hereto, being all in the Williams District have, in pursuance of the written approval and consent of His Excellency the Governor acting by and with the advice of the Executive Council, dated the 9th day of June 1992, been set apart, taken or resumed for the purpose of the following public work, namely: Road Widening—Arthur Road—Main Roads Department.

And further notice is hereby given that the said pieces or parcels of land so set apart, taken, or resumed are marked off and more particularly described on Department of Land Administration L.T.O. Plan 17987 which may be inspected at the Department of Land Administration, Perth. The additional information contained in the Schedule after the land descriptions is to define locality only and in no way derogates from the Transfer of Land Act description. And it is hereby directed that the said lands shall vest in Her Majesty for the public work herein expressed, freed and discharged from all trusts, mortgages, charges, obligations, estates, interests, rights-of-way or other easements whatsoever.

#### Schedule

Owner or Reputed	Occupier or Reputed	Description	Area
Owner	Occupier		(approx)
Crown	Mary Eileen Jessup and Allan Ernest Jes- sup as Lessees, Siphon Pty Ltd Lessee Vide Caveat D123501, and Pioneer Concrete Pty Ltd Licence Vide Caveat C316928	Portion of Williams Location 13904 and being part of the Land contained in Perpetual Lease P/466 (Crown Lease 180/1950).	9029m²

Certified correct this 26th day of May 1992.

DAVID SMITH, Minister for Lands.

Dated this 9th day of June 1992.

FRANCIS BURT, Governor in Executive Council.

**LB703** 

File No. 14006/1908. Ex. Co. No. 0911.

#### LOCAL GOVERNMENT ACT 1960; PUBLIC WORKS ACT 1902 LAND RESUMPTION

Road Extension—Fairclough Road—Shire of Dumbleyung

Notice is hereby given, and it is hereby declared, that pursuant to a resolution of the Shire of Dumbleyung passed at a meeting of the Council held on or about the several pieces or parcels of land described in the Schedule hereto, being all in the Williams District have, in pursuance of the written approval and consent of His Excellency the Governor, acting by and with the advice of the Executive Council, dated the 9th day of June 1992, been set apart, taken or resumed for the purpose of the following public work, namely: Road Extension—Fairclough Road—Shire of Dumbleyung.

And further notice is hereby given that the said pieces or parcels of land so set apart, taken, or resumed are marked off and more particularly described on Department of Land Administration diagram 90375 which may be inspected at the Department of Land Administration, Perth. The additional information contained in the Schedule after the land descriptions is to define locality only and in no way derogates from the Transfer of Land Act description. And it is hereby directed that the said lands shall vest in Her Majesty for an estate in fee simple in possession for the public work herein expressed, freed and discharged from all trusts, mortgages, charges, obligations, estates, interests, rights-of-way or other easements whatsoever.

#### Schedule

Occupier		(approx)
Bellakin Nominees Pty Limited	Portion of Williams Location 9176 being part of the land contained in Certificate of title volume 1078 Folio 807.	2191m <sup>2</sup>
st day of May 1992.		
	Pty Limited	Pty Limited being part of the land contained in Certificate of title volume 1078 Folio 807.

Dated this 9th day of June 1992.

LB704

File No. 14006/1908. Ex. Co. No. 0911.

#### LOCAL GOVERNMENT ACT 1960; PUBLIC WORKS ACT 1902 LAND RESUMPTION

Road Extension-Fairclough Road-Shire of Dumbleyung

Notice is hereby given, and it is hereby declared, that pursuant to a resolution of the Shire of Dumbleyung passed at a meeting of the Council held on or about the several pieces or parcels of land described in the Schedule hereto, being all in the Williams District have, in pursuance of the written approval and consent of His Excellency the Governor, acting by and with the advice of the Executive Council, dated the 9th day of June 1992, been set apart, taken or resumed for the purpose of the following public work, namely: Road Extension—Fairclough Road—Shire of Dumbleyung.

And further notice is hereby given that the said pieces or parcels of land so set apart, taken, or resumed are marked off and more particularly described on Department of Land Administration Diagram 90375 which may be inspected at the Department of Land Administration, Perth. The additional information contained in the Schedule after the land descriptions is to define locality only and in no way derogates from the Transfer of Land Act description. And it is hereby directed that the said lands shall vest in Her Majesty for the public work herein expressed, freed and discharged from all trusts, mortgages, charges, obligations, estates, interests, rights-of-way or other easements whatsoever.

#### Schedule

Owner or Reputed Owner	Occupier or Reputed Occupier	Description	Area (approx)
Crown	Minister for Water Resources as Vestee.	Portion of Williams Location 9496 being part of the Land held as reserve 12645.	1.1807ha
Certified correct this 2	21st day of May 1992.	DAVID SMITH, Ministe	r for Lands
			i ioi Dands
Dated this 9th day of	June 1992.		

Dated this 5th day of 5the 1952.

FRANCIS BURT, Governor in Executive Council.

**LB705** 

File No. 3077/1984 Ex. Co. No. 0910

#### LOCAL GOVERNMENT ACT 1960; PUBLIC WORKS ACT 1902 LAND RESUMPTION

Road Widening—Cnr Mallawillup Road and Martagallup Road—Shire of Plantagenet

Notice is hereby given, and it is hereby declared, that pursuant to a resolution of the Shire of Plantagenet passed at a meeting of the Council held on or about January 1991 the several pieces or parcels of land described in the Schedule hereto, being all in the Hay District have, in pursuance of the written approval and consent of His Excellency the Governor, acting by and with the advice of the Executive Council, dated the 9th day of June 1992, been set apart, taken or resumed for the purpose of the following public work, namely: Road widening—Cnr Mallawillup Road and Martagallup Road—Shire of Plantagenet.

And further notice is hereby given that the said pieces or parcels of land so set apart, taken, or resumed are marked off and more particularly described on Department of Land Administration Diagram 90603 which may be inspected at the Department of Land Administration, Perth. The additional information contained in the Schedule after the land descriptions is to define locality only and in no way derogates from the Transfer of Land Act description. And it is hereby directed that the said lands shall vest in Her Majesty for an estate in fee simple in possession for the public work herein expressed, freed and discharged from all trusts, mortgages, charges, obligations, estates, interests, rights-of-way or other easements whatsover.

#### Schedule

Owner or Reputed	Occupier or Reputed	Description	Area
Owner	Occupier		(approx)
Clifton Hill (Kende- nup) Pty Ltd	Clifton Hill (Kende- nup) Pty Ltd	Portion of Hay Location 662 and being part of Lot 1 on diagram 12670 being part of the Land con- tained in Certificate of Title Vol- ume 1886 Folio 25.	7950m²

Certified correct this 21st day of May 1992.

DAVID SMITH, Minister for Lands.

Dated this 9th day of June 1992.

FRANCIS BURT, Governor in Executive Council.

#### Road Dedication

It is hereby notified that the Minister for Lands has approved, pursuant to Section 288 of the Local Government Act, the dedication as public street the roads in the various Municipalities as described in the abovementioned resumption notices.

By Order of the Minister for Lands.

Dated this 16th day of June 1992.

A. SKINNER, Executive Director.

#### LOCAL GOVERNMENT

LG401

#### **CEMETERIES ACT 1986**

## THE MUNICIPALITY OF THE CITY OF BUNBURY BUNBURY CEMETERY BOARD

#### Scale of Fees and Charges

In pursuance of the powers conferred upon it by section 53 of the Cemeteries Act, the Council of the above Municipality hereby records having resolved on the 8th June 1992 that the following Bunbury Cemetery Board Fees and Charges shall apply.

#### General Cemetery

A:	In Open Ground	\$
	Interment in grave any depth to 2.13m including registration fee and use of number plate.	350.00
	Interment of any still-born child in ground set aside for that purpose	90.00
B:	In Private Ground	
	Ordinary land for grave 2.44m x 1.22m where directed	530.00
	Ordinary land for grave 2.44m x 2.44m where directed	940.00
	Ordinary land for grave 2.44m x 0.30m where directed	170.00
	Interment in grave any depth to 2.13m including registration fee and use of number plate.	350.00
	Interment of a still-born child.	90.00
	Pre-need purchase of grave site	630.00
	Reserved position.	150.00
C:	Extra Charges	
	Interment in open ground, without due notice.	200.00
	Interment in private ground, without due notice	200.00
	Interment not in usual hours, as prescribed.	200.00
	Interment on a Saturday, Sunday or Public Holiday	270.00
	Interment of cremated ashes.	80.00
	Fee of exhumation	800.00
	Reinterment in new grave	350.00

Lav	vn Cemetery	\$
A:	Ordinary land for grave 2.44m x 1.22m	530.00
	Interment in grave any depth to 2.13m including registration fee and use of	
	number plate.	350.00
	Interment of a still born child	90.00
	Interment of cremated ashes.	80.00
B:	Extra Charges	
	Interment without due notice.	200.00
	Interment not in usual hours as prescribed	200.00
	Interment on Saturday, Sunday or Public Holiday	270.00
	Fee of exhumation	800.00
	Reinterment in new grave.	350.00
	Pre-need purchase of grave site.	630.00
Vau	•	
,	Standard vault including reservation for two interments (including land fee)	3 500.00
	First interment.	350.00
	Second interment.	350.00
	Interment without due notice	200.00
	Interment not in usual hours as prescribed	200.00
	Interment on Saturday, Sunday or Public Holiday	270.00
Mic	cellaneous Charges	210.00
IVII	Funeral Directors Annual Licence Fee	150.00
	Single Funeral Permit (Funeral Directors Only).	60.00
	Single Funeral Permit (Other than Funeral Directors).	200.00
	Monumental Mason's Annual Licence Fee.	150.00
	Single Monument Permit (Monumental Mason's only).	60.00
	Permit to erect a headstone	110.00
		20.00
	Copy of By-laws and Regulations	40.00
	Copy of Grant of Right of Burial	40.00
	Refund of an unexpired Grant of Right of Burial, not to exceed the amount originally paid, less an administration fee of	60.00
	Renewal of Grant of Right of Burial	100.00
	Annual maintenance of grave 2.44m x 1.22m	220.00
	Annual maintenance of grave 2.44m x 2.44m	330.00
Cro	matorium	, 000.00
	Cremation Fees	
A.	Persons thirteen (13) years or over.	310.00
	Children under thirteen (13) years.	200.00
	Still-born child.	90.00
	Pre-need purchase of cremation.	360.00
В:	on the control of th	300.00
D:	Extra Charges Cremation without due notice.	200.00
	Cremation not in usual hours as prescribed	200.00
	• •	
	Cremation on a Saturday, Sunday or Public Holiday	270.00
	Refund of Pre-Need Cremation Certificate, not to exceed the amount originally paid, less an administration fee of	60.00
C:	Disposal of Ashes	33.00
1:	Niche Walls	
1.	Placement in single niche including bronze plaque and inscription	200.00
	Placement in double niche including bronze plaque and first inscription	300.00
	Second inscription	100.00
	Plaque for reserved position— Single Niche	90.00
	Double Niche	150.00
2:	Garden of Remembrance	
	Interment including chrome plated plaque and reservation for a second	
	interment.	225.00
	Second interment	125.00
	Second inscription	100.00

_		
3:	Memorial Garden	\$
	Interment under Family Rose Bush or Shrub, including 143mm x 118mm bronze plaque and reservation for three additional interments	720.00
	Second, third and fourth interment (Each).	150.00
	Additional inscription (Each)	100.00
	Plaque for reserved position	100.00
	Interment under selected Shrub or Tree including 229mm x 229mm bronze plaque and reservation for three additional interments.	950.00
	Second, third and fourth interment (Each)	10.00
	Additional Inscriptions (Each)	100.00
	Plaque for reserved position	150.00
4:	Other Fees	
	Interment in family grave.	80.00
	Scattering to the winds	60.00
	Postage of ashes within Australia	75.00
	Postage of ashes overseas	120.00
	Collection of ashes from crematorium	60.00
	Transfer of ashes to new position (Plus cost of plaque if required)	60.00
	Acceptance and registration of ashes from other crematoria	60.00
	Storage of Cremated ashes, per month, after 6 months	5.00

V. S. SPALDING, Town Clerk.

#### LG402

#### CITY OF GOSNELLS

It is hereby notified for public information that-

Renee Hendrika Maria Damave; Margaret Anne Johnson; and Ian Knapp Stewart

have been appointed, effective from 26th May 1992, to carry out the powers contained within the Local Government Act, Dog Act and Regulations; Dog By-laws; Litter Act and by-laws relating to parking.

G. WHITELEY, Town Clerk.

#### LG403

#### CITY OF CANNING

Scale of Fees and Charges

The following details amendments to Council's Scale of Fees & Charges as advertised in the Government Gazette 31 May 1991 and 7 June 1991.

Grassed Sports Areas

The Council amend the ratio of fees between seniors and juniors as 7:1 (approx to nearest dollar) with fees for 1992/93 year being:

\$40.50 for seniors per player per season.

\$6.00 for juniors per player per season.

to take effect from 1 October 1992.

#### Recreation Activities

The following scale of charges be adopted for participation in Recreation Activity Programmes conducted by Council as selected to be implemented as of 1 July 1992:

Schedule	0	free	Schedule	<b>25</b> .	\$24.00
Donodalo	1.	\$0.50		26.	\$25.00
	2.	\$1.00		27.	\$30.00
	3.	\$1.50		28.	\$35.00
	4.	\$2.00		29.	\$40.00
	5.	\$2.50		30.	\$45.00
	6.	\$3.00		31.	\$50.00
	7.	\$3.50		32.	\$55.00
	8.	\$4.00		33.	\$60.00
	9.	\$4.50		34.	\$65.00
	10.	\$5.00		35.	\$70.00
	11.	\$10.00		36.	\$75.00
	12.	\$11.00		37.	\$80.00
	13.	\$12.00		38.	\$100.00
	14.	\$13.00		39.	\$105.00
	15.	\$14.00		40.	\$110.00
	16.	\$15.00		41.	\$115.00
	17.	\$16.00		<b>42</b> .	\$120.00
	18.	\$17.00		43.	\$125.00
	19.	\$18.00		44.	\$130.00
	20.	\$19.00		45.	\$150.00
	21.	\$20.00		46.	\$155.00
	22.	\$21.00		47.	\$160.00
	23.	\$22.00		48.	\$170.00
	24.	\$23.00		49.	\$180.00

#### Council Halls

The bond charged be amended to take effect from 1 July 1992:

Bond fee for hall hirings in Category 1 & 2-\$200 per occasion.

#### Queens Park Recreation Centre

The following additional clause be added to take effect from 1 July 1992:

Queens Park Recreation Centre—Cleaning Time First  $^{1}/_{2}$  hour following conclusion of function—No charge.

Additional time for cleaning purposes only to be applied following social functions—\$30.00 per hour or part thereof.

#### Canning Swimming Centre

The following scale of charges be implemented as from 1 July 1992:

Adults (per entry)	\$1.70
Adult Concession (pre-paid concession tickets available at all times in	
books of 10)	\$14.00
Adult Concession Vacation Classes	\$14.00
Children under 16 years	\$1.00
Children under 16 years (pre-paid concession tickets in books of 10) 10 @	\$8.00
Children under 5 years	free
Groups instructed by authorised teachers/coaches	
Schools (students) paid by schools	\$0.80
Coaching/Child	\$0.90
Coaching/Adult	\$1.40
Coaching/Concession Child (prepaid in books of 10)	\$8.00
Coaching/Concession Adult (prepaid in books of 10)	\$10.00
Coaching/Spectator Parent	free
Coaching/Locker Hire	\$0.50
Hire Charges:	*
Locker Hire (Daily)	\$1.00
Locker Key Deposit (Daily)	\$1.00
Locker Hire (Season)	A = C 00
Locker Key Deposit (Season)	
Lost Property	\$1.00
Tube Hire per half hour	\$0.50
Facility Room & Equipment (clubs per season)	\$0.80
Facility Room & Equipment (clubs per season)	\$6.00
Facility Room & Equipment Hire per week (Mon-Fri only)	\$15.00 per/wk
Spectator/Resident/Ratepayer (City of Canning) Parents Vacation Swimming	φ10.00 po1/
Classes Non Swimming (Registration required prior to 20/12/92)10 @	\$10.00
Aged Pensioners & Seniors Card Holders Seasonal Concession Pass (Registra-	Ψ10.00
tion required prior to 20/12/92)	\$10.00
Aged Pensioners & Seniors Card Holders Single Entry Fee	\$0.80
Aged rensioners & beniors card flowers bringle Entry fee	<b>+0.00</b>

Ratepayer Passes for Saturday/Sunday Entry prior to 11.30 am (limited to 10 family passes per family per season)—City of Canning (Registration required prior to 20/12/92) free City of Gosnells Residents/Ratepayer Passes for Saturday/Sunday Entry prior to 11.30 am (limited to 10 family passes per family per season) (Registration required prior to 20/12/92) ..... half normal individual entry fee

Whaleback Public Golf Course

The following increases to take effect from 1 July 1992-

Pensioners/Seniors/Organised Student Groups-

Weekdays only-

9 Holes—\$4.50

18 Holes-\$6.50

Players-

Weekday-

9 Holes—\$6.00

18 Holes-\$9.00

Weekend-

9 Holes—\$7.00 18 Holes—\$10.00

Driving Range-

per hour or part thereof-\$2.00

Corporate Golf Day-

per head surcharge-\$2.00

Social Planning Department Programmes

The increase in charges detailed hereunder be approved to commence on 1 July 1992—

Programme	Charges 1992/93
Meals on Wheels: Delivered Dining Room Queens Park Day Centre Herald Avenue Day Centre	\$3.40 \$3.20
Herald Avenue Day Centre Attendance Meal Morning Tea	\$1.80 \$3.20 \$0.20 \$5.20

#### LG404

#### SHIRE OF NANNUP

#### Shire Clerk

It is hereby notified that Mr Andrew Hammond has been appointed Shire Clerk for the Shire of Nannup, effective from the 15th June, 1992.

The appointment of Mr Douglas A. Walker, is hereby cancelled.

M. CAMARRI, President.

#### LG901

#### LOCAL GOVERNMENT ACT 1960 NOTICE OF INTENTION TO BORROW

Proposed Loan Number 45 of \$375 000.00

Pursuant to section 610 of the Local Government Act 1960, the Shire of Dardanup hereby gives notice that it proposes to borrow money by the sale of debentures, repayable at the office of the Council, on the following terms and conditions:

\$375 000.00 for a period of 10 years repayable by half yearly instalments of principal and

Purpose: The purchase of Lot 1 Wellington Location 3003 for the purpose of a future Rubbish Disposal Site and the extraction of Road Base materials.

Details of the proposed expenditure as required by section 609 of the Act will be available for inspection at the Office of the Council, 3 Little Street, Dardanup, for a period of 35 days from the date of this publication.

> L. D. HARRIS, President. C. J. SPRAGG, Shire Clerk.

#### PLANNING AND URBAN DEVELOPMENT

#### PD401

## TOWN PLANNING AND DEVELOPMENT ACT 1928 SCHEME AMENDMENT AVAILABLE FOR INSPECTION

City of Cockburn

District Zoning Scheme No. 2-Amendment No. 61

Ref: 853/2/23/19, Pt. 61.

Notice is hereby given that the City of Cockburn has prepared the abovementioned scheme amendment for the purpose of rezoning Lot 33 of Cockburn Sound Location 264 situated in Garden Road, Spearwood from "Rural" to "Residential" (R30), as depicted on the Amendment Map.

Plans and documents setting out and explaining the scheme amendment have been deposited at Council Offices, 9 Coleville Crescent, Spearwood and at the Department of Planning and Urban Development, Albert Facey House, 469-489 Wellington Street, Perth, and will be available for inspection during office hours up to and including July 28, 1992.

Submissions on the scheme amendment should be made in writing on Form No. 4 and lodged with the undersigned on or before July 28, 1992.

This amendment is available for inspection in order to provide an opportunity for public comment and it should not be construed that final approval will be granted.

A. J. ARMAREGO, Town Clerk.

#### PD402

#### TOWN PLANNING AND DEVELOPMENT ACT 1928 TOWN PLANNING SCHEME AVAILABLE FOR INSPECTION

Shire of Augusta-Margaret River
Town Planning Scheme No. 18 Prevelly Park

Ref: 853/6/3/18.

Notice is hereby given that the Shire of Augusta-Margaret River has prepared the abovementioned town planning scheme for the purpose of:

- 1. Reserving land for coastal protection and foreshore management.
- 2. Zoning the land within the Scheme Area for the purposes described in the Scheme;
- Providing development controls for the purposes of securing and maintaining the orderly and properly planned use and development of land within the scheme area;
- 4. Making provision for other matters authorised by the enabling Act;
- 5. Outlining objectives for the scheme area with particular reference to landscape and landform protection.

Plans and documents setting out and explaining the town planning scheme have been deposited at Council Offices, Town View Terrace, Margaret River and at the Department of Planning and Urban Development, Albert Facey House, 469-489 Wellington Street, Perth, and will be available for inspection during office hours up to and including September 16, 1992.

Submissions on the town planning scheme should be made in writing on Form No. 4 and lodged with the undersigned on or before September 16, 1992.

A. G. BROWN, Acting Shire Clerk.

#### PD403

## TOWN PLANNING AND DEVELOPMENT ACT 1928 SCHEME AMENDMENT AVAILABLE FOR INSPECTION

Shire of Broome

Town Planning Scheme No. 2-Amendment No. 92

Ref: 853/7/2/3, Pt. 92.

Notice is hereby given that the Shire of Broome has prepared the abovementioned scheme amendment for the purpose of rezoning land from Recreation Reserve and Rural zone to Reserve for Highways and Major Roads, Other Reserve (Drainage) and Chinatown zone, as shown on the Amendment Map.

Plans and documents setting out and explaining the scheme amendment have been deposited at Council Offices, Weld Street, Broome and at the Department of Planning and Urban Development, Albert Facey House, 469-489 Wellington Street, Perth, and will be available for inspection during office hours up to and including July 28, 1992.

Submissions on the scheme amendment should be made in writing on Form No. 4 and lodged with the undersigned on or before July 28, 1992.

This amendment is available for inspection in order to provide an opportunity for public comment and it should not be construed that final approval will be granted.

W. LENYSZYN, Shire Clerk.

PD404

#### TOWN PLANNING AND DEVELOPMENT ACT 1928 SCHEME AMENDMENT AVAILABLE FOR INSPECTION

Shire of Kalamunda

District Planning Scheme No. 2-Amendment No. 108

Ref: 853/2/24/16, Pt. 108.

Notice is hereby given that the Shire of Kalamunda has prepared the abovementioned scheme amendment for the purpose of rezoning Lot 200 Canning Location 12 Crystal Brook Road, Wattle Grove from "Rural" to "Special Rural" and including appropriate provisions in the Scheme Text.

Plans and documents setting out and explaining the scheme amendment have been deposited at Council Offices, 2 Railway Road, Kalamunda and at the Department of Planning and Urban Development, Albert Facey House, 469-489 Wellington Street, Perth, and will be available for inspection during office hours up to and including July 28, 1992.

Submissions on the scheme amendment should be made in writing on Form No. 4 and lodged with the undersigned on or before July 28, 1992.

This amendment is available for inspection in order to provide an opportunity for public comment and it should not be construed that final approval will be granted.

E. H. KELLY, Shire Clerk.

PD405

## TOWN PLANNING AND DEVELOPMENT ACT 1928 SCHEME AMENDMENT AVAILABLE FOR INSPECTION

Shire of Shark Bay

Town Planning Scheme No. 2—Amendment No. 30

Ref: 853/10/5/3, Pt. 30.

Notice is hereby given that the Shire of Shark Bay has prepared the abovementioned scheme amendment for the purpose of adjusting the boundaries and corresponding zonings of Reserves 2593 and 27271, Hughes Street, Denham.

Plans and documents setting out and explaining the scheme amendment have been deposited at Council Offices, Hughes Street, Denham and at the Department of Planning and Urban Development, Albert Facey House, 469-489 Wellington Street, Perth, and will be available for inspection during office hours up to and including July 28, 1992.

Submissions on the scheme amendment should be made in writing on Form No. 4 and lodged with the undersigned on or before July 28, 1992.

This amendment is available for inspection in order to provide an opportunity for public comment and it should not be construed that final approval will be granted.

M. G. OLIVER, Shire Clerk.

PD501

## TOWN PLANNING AND DEVELOPMENT ACT 1928 APPROVED TOWN PLANNING SCHEME AMENDMENT

City of Canning

Town Planning Scheme No. 16-Amendment No. 615

Ref: 853/2/16/18, Pt. 615.

It is hereby notified for public information, in accordance with section 7 of the Town Planning and Development Act 1928 that the Hon Minister for Planning approved the City of Canning Town Planning Scheme Amendment on June 9, 1992 for the purpose of rezoning 68-70 Bannister Road (Lot 279), Canning Vale, from "Hotel" to "Industrial Service", as depicted on the amending plan adopted by the Council on the 12th day of November 1991.

M. S. LEKIAS, Mayor.

I. F. KINNER, Town Clerk.

PD502

## TOWN PLANNING AND DEVELOPMENT ACT 1928 APPROVED TOWN PLANNING SCHEME AMENDMENT

City of South Perth

Town Planning Scheme No. 5-Amendment No. 43

Ref: 853/2/11/7, Pt. 43.

It is hereby notified for public information, in accordance with section 7 of the Town Planning and Development Act 1928 that the Hon Minister for Planning approved the City of South Perth Town Planning Scheme Amendment on June 4, 1992 for the purpose of:

- 1. Excising portion of Lot 1 on Plan 14563 described on Certificate of Title Volume 1792 Folio 763, extending along the eastern boundary of Lot 17 (South Perth Community Hospital), from the Open Space Reserve—Park and Recreation Area, and including that land in the Private Institutions Zone.
- 2. Amending the Scheme Map accordingly.

P. CAMPBELL, Mayor. L. L. METCALF, Town Clerk.

PD503

## TOWN PLANNING AND DEVELOPMENT ACT 1928 APPROVED TOWN PLANNING SCHEME AMENDMENT

City of Wanneroo

Town Planning Scheme No. 1—Amendment No. 529

Ref: 853/2/30/1, Pt. 529.

It is hereby notified for public information, in accordance with section 7 of the Town Planning and Development Act 1928 that the Hon Minister for Planning approved the City of Wanneroo Town Planning Scheme Amendment on June 8, 1992 for the purpose of:

- rezoning Portion of Lot 908 on the corner Hester Avenue and Baltimore Parade, Merriwa from "Residential Development R20" to "Residential Development R40, Commercial, Service Station, Tavern, Civic, Special Zone (Restricted Use) Fast Food Outlet, Special Zone (Restricted Use) Medical Centre and Special Zone (Restricted Use) Retail Nursery";
- 2. amending the Residential Density Code Map to recode several sites within the subject area from R20 to R40;
- 3. amending section 2 of Schedule 1 by inserting:

  Baltimore Parade/Hester Avenue—Pt Lot 908—Fast Food Outlet
  Baltimore Parade/Jenolan Way—Pt Lot 908—Medical Centre
  Baltimore Parade/Jenolan Way—Pt Lot 908—Retail Nursery
- 4. amending Schedule 5 by inserting:

Merriwa Local Shopping Centre, Baltimore Parade/Jenolan Way, Merriwa—2 900 m<sup>2</sup>

W. H. MARWICK, Mayor.

R. F. COFFEY, Town Clerk.

PD504

## TOWN PLANNING AND DEVELOPMENT ACT 1928 APPROVED TOWN PLANNING SCHEME AMENDMENT

Shire of Busselton

Town Planning Scheme No. 5-Amendment No. 209

Ref: 853/6/6/6, Pt. 209.

It is hereby notified for public information, in accordance with section 7 of the Town Planning and Development Act 1928 that the Hon Minister for Planning approved the Shire of Busselton Town Planning Scheme Amendment on June 4, 1992 for the purpose of amending Town Planning Scheme No. 5, Appendix V Restricted Use Zone by the following modifications—

1. Deleting the words 'Lot 11' from the 'Particulars' column of the Restricted Use on Caves Road and Dunn Bay Roads and inserting the words 'Lots 1, 2, 3 and 5 of Lot 11'

2. The addition of the following to Appendix V, Restricted Use Zone-

Street

**Particulars** 

Only Use Permitted

Caves Road and Dunn Bay Road

Lot 4 of Lot 11 on Diagram 79357 Certificate of Title Vol. 1900 and Folio 18

- 1. The only land uses permitted are those which the Council may approve within 'Other Commercial' and 'Shopping' Zones as listed within Appendix I of the Town Planning Scheme No. 5.
- Development of the land shall be in accordance with a detailed Subdivision and Development Guide Plan approved by Council which addresses the following matters:
  - (a) vehicle access and egress, parking and servicing.
  - (b) the siting of buildings and storage areas.

(c) provisions for landscaping.

- (d) provides elevation drawings of buildings to be developed which shall depict a common architectural theme.
- (e) provides details of building materials to be used. Council may refuse to approve roofs constructed of reflective materials unless Colorbonded or painted in a colour that is considered in Council's opinion to be in keeping with the amenity of the locality.

(f) proposed subdivision boundaries.

J. R. COOPER, President.

I. W. STUBBS, Shire Clerk.

PD505

## TOWN PLANNING AND DEVELOPMENT ACT 1928 APPROVED TOWN PLANNING SCHEME AMENDMENT

Shire of Busselton

Town Planning Scheme No. 5-Amendment No. 208

Ref: 853/6/6/6, Pt. 208.

It is hereby notified for public information, in accordance with section 7 of the Town Planning and Development Act 1928 that the Hon Minister for Planning approved the Shire of Busselton Town Planning Scheme Amendment on June 9, 1992 for the purpose of:

- Rezoning portion of Sussex Location 1403, Rendezvous Road, Vasse from 'General Farming' to 'Restricted Use'; and,
- 2. Amending the Scheme Text by adding to 'Appendix V-Restricted Use Zones' the following:

Street

Particulars

Only Permitted Land Use

Rendezvous Road

Portion of Sussex Location 1403 on Diagram 4226 Certificate of Title Vol. 1422 and Folio 611

- 1. The following uses are permitted:
  - (a) 5 chalets,
  - (b) Rural pursuits and associated farm buildings,

(c) One dwelling house.

No person shall occupy the chalets for more than three months in any one twelve month period.

Development in General

- Development of the land shall be generally in accordance with the development plan endorsed by the Shire Clerk and attached to the Scheme Amendment.
- 4. Buildings shall be designed and constructed of materials which allow them to blend into the landscape of the lot.
- 5. No tree or substantial vegetation shall be felled or removed from the lot except where:

(i) required for approved development works,

- (ii) required for fire prevention purposes by regulation or by-laws; or,
- (iii) trees are diseased, dead or dangerous.

#### Effluent Disposal

- Effluent disposal systems are to be located a minimum of 100 metres from the high water mark of the drainage channel.
- A minimum of depth of 2 metres is to be maintained between the base of each leach drain and groundwater or bedrock.
- 8. A minimum of 30 metres clearance is to be maintained between the effluent disposal systems and any bore or well which is intended or available for animal or human consumption.

#### Drainage

9. Run-off and stormwater is to be disposed of on-site.

J. R. COOPER, President. I. W. STUBBS, Shire Clerk.

#### PD506

## TOWN PLANNING AND DEVELOPMENT ACT 1928 APPROVED TOWN PLANNING SCHEME AMENDMENT

Shire of Capel

Town Planning Scheme No. 2—Amendment No. 26

Ref: 853/6/7/2, Pt. 26.

It is hereby notified for public information, in accordance with section 7 of the Town Planning and Development Act 1928 that the Hon Minister for Planning approved the Shire of Capel Town Planning Scheme Amendment on June 4, 1992 for the purpose of:

- 1. Rezoning Lot 3 being portion of Wellington Location 41 Minninup Road from 'Rural' to 'Special Rural';
- 2. Inserting into the First Schedule to the Scheme Text the following; and,
- (a) Specific area and intent of zone

(b) Special provisions referring to each specific area zone

#### LESCHENAULT VINEYARD AND WINERY

Lot 3 being portion of Wellington Location 41 Minninup Road. The intent is to facilitate subdivision and strata titling to permit development of co-operative agricultural project.

#### Subdivision

- Subdivision shall be generally in accordance with the plan attached to this amendment and endorsed by the Shire Clerk. No further subdivision shall be permitted. For the purpose of this special rural zone the lots created shall be referred to as the Winery Lot' and the 'Vineyard Lot'.
- 2. As a condition of subdivision suitable arrangements are to be made with Council to ensure reciprocal rights of access are created over the access routes indicated on the Proposed Subdivision and Strata Titling Plan. As a condition of subdivision Minninup Road is to be sealed from its present extent northward over the bridge crossing the Five Mile Brook drain reserve to the northern side of the access to the Winery Lot.

(a) Specific area and intent of zone

(b) Special provisions referring to each specific area zone

'The Winery Lot'

The intent is to permit the continued making of wine, ancillary uses and a range of uses directed toward the tourist side of the wine industry.

#### Permitted Uses

- 3. The following uses are permitted (P):
  - -Winery;
  - -One Dwelling House;
  - —One Manager's House;
  - -Sale of Wine and Agricultural Produce; and,
  - Tasting of Wine.

The following uses are permitted subject to Council Approval (AA):

- -Licensed Restaurant;
- -Chalets/Guesthouse; (Maximum of 7 units) and,
- -Caretakers House and accommodation for full-time staff.

The following use is permitted if carried on as incidental to the predominant use of the lot (IP):

—Grazing of Livestock.
The Strata Titling of the Winery Lot is not permitted.

4. Occupancy of the Chalet/Guesthouse accommodation by an individual is restricted to three months within any twelve month period.

'The Vineyard Lot'

The intent is to permit the land to be strata titled and used for a co-operative agricultural enterprise.

#### Strata Titling

- 5. Strata titling of the lot shall be generally in accordance with the plan attached to this amendment and endorsed by the Shire Clerk. No further strata titling will be permitted.
- 6. At the time the Strata Plan is lodged it shall contain an endorsement of restricted uses as detailed in this amendment and specific reference shall be made to Dwelling House as a use which is not permitted.

#### Permitted Uses

- 7. The following uses are permitted (P):
  - -Viticulture; and,
  - -Uses reasonably ancillary to the above.

The following use is permitted if carried on as incidental to the predominant use on the lot (IP):

-Grazing of Livestock.

The following uses are expressly not permitted (X):

- -Dwelling House.
- 8. Viticulture and the grazing of livestock on the lot shall be undertaken in a co-ordinated manner and the strata company shall be required to nominate a Manager to ensure that this occurs.
- 3. Deleting existing clause 3.8 (h) of the Scheme Text and inserting a new clause 3.8 (h) as follows.
  - 3.8 (h) In addition to any provisions which are more generally applicable to land zoned Special Rural, Appendix 1 sets out specific provisions for controlling subdivision, landuse and development relating to particular Special Rural Zone Areas. No person shall subdivide, use or develop land zoned Special Rural except in accordance with the provisions set out for the particular Special Rural Zone Area.

**PD507** 

## TOWN PLANNING AND DEVELOPMENT ACT 1928 APPROVED TOWN PLANNING SCHEME AMENDMENT

Shire of Dardanup

Town Planning Scheme No. 3-Amendment No. 44

Ref: 853/6/9/6, Pt. 44.

It is hereby notified for public information, in accordance with section 7 of the Town Planning and Development Act 1928 that the Hon Minister for Planning approved the Shire of Dardanup Town Planning Scheme Amendment on June 9, 1992 for the purpose of:

- 1. Rezoning part of Portion Collie Agricultural Area Lot 36 Harris Road from 'General Farming' to 'General Farming' and 'Additional Use' as detailed on the rezoning map;
- 2. Adding to clause 1.1.8 of the Scheme Text the following term and interpretation;

'Emu and Poultry Processing Plant means land and buildings used for the slaughtering and processing of emus and poultry and uses reasonably associated with these activities.'

and

3. Adding the following to Appendix IV of the Scheme Text.

Street	Particulars of Land	Additional Use Permitted	Conditions
Harris Road	Part of Portion Collie Agricultural Area Lot 36	Emu and Poultry Processing Plant	<ol> <li>Development shall be in accordance with the development standards of the Noxious and Hazardous Industry Zone.</li> <li>At the time of development a 6 metre wide vegetation buffer is to be established along the northern boundary of the site to the specification and satisfaction of Council.</li> <li>The processing of poultry other than emus will require the written approval of Council and will need to be subject to a specific application detailing the nature of processing, the type of poultry to be processed and methods by which waste products will be disposed of.</li> </ol>

N. J. KALAF, President. C. J. SPRAGG, Shire Clerk.

PD508

## TOWN PLANNING AND DEVELOPMENT ACT 1928 APPROVED TOWN PLANNING SCHEME AMENDMENT

Shire of Swan

Town Planning Scheme No. 9-Amendment No. 157

Ref: 853/2/21/10. Pt. 157.

It is hereby notified for public information, in accordance with section 7 of the Town Planning and Development Act 1928 that the Hon. Minister for Planning approved the Shire of Swan Town Planning Scheme Amendment on June 8, 1992 for the purpose of:

- (1) Amending the Scheme Maps to rezone Portion of Lot 381 West Swan Road, West Swan from "Rural" to "Special Rural".
- (2) Amending the Scheme Text by adding to the column headed "Specified Area of Special Rural Zone" of Appendix 7, Special Rural Zone No. 4—"Henley Brook" the following: Pt. Lot 381 on Plan 4560, Certificate of Title Volume 1041 Folio 360.
- (3) Amending Special Rural Zone Subdivisional Guide Plan No. 4 by adding Plan 4/2.

C. M. ZANNINO, President. E. W. LUMSDEN, Shire Clerk.

PD509

## TOWN PLANNING AND DEVELOPMENT ACT 1928 APPROVED TOWN PLANNING SCHEME AMENDMENT

Town of Narrogin

Town Planning Scheme No. 1A—Amendment No. 26

Ref: 853/4/2/9. Pt. 26.

It is hereby notified for public information, in accordance with section 7 of the Town Planning and Development Act 1928 that the Hon. Minister for Planning approved the Town of Narrogin Town Planning Scheme Amendment on June 9, 1992 for the purpose of:

- 1. Rezoning Narrogin Town Lots 538, 539 & 540 Cnr. Williams Road & Earl Street from their existing zone "Offices" to "Single & Group Housing" zone and adding a "Special" zoning over the subject land.
- 2. Amending the Special Use Table by the addition of a new Special listing classification as follows:—

Code	Particulars of La	ınd	Base Z	one	Specia	l Use	Co	nditions	
No.	(As shown on Sch	ıeme	Area	a					
	Map)								
14	Narrogin Town	Lots	Single &	Group	Art	Studio	No cha	ange of	use
	538, 539, 540		Housing		Teaching	Ceram-	without	special	ap-
					ics		proval o	f the Cou	ıncil.

J. W. PARRY, Mayor.

P. J. WALKER, Town Clerk.

#### POLICE

#### PE401

#### **ROAD TRAFFIC ACT 1974**

I, Anthony Royston Pilkington, Commander (Traffic Operations) being the delegated officer of the Minister for Police under section 83 (6) of the Road Traffic Act 1974, pursuant to the powers conferred by section 83 (1) of that Act and the consent of the Local Authorities having been obtained and nominated for the purpose of a cycle race by members/entrants of the West Coast Veterans Cycle Club on August 2nd 1992 between the hours of 10.00am and 5.00pm do hereby approve the temporary suspension of regulations made under such Act on the Carriageway/s mentioned hereunder.

Racing to be confined to the left hand side of the Carriageway on—Great Eastern Hwy, Hawke Ave, Wundowie, Werribee Rd, Linley Valley Road, Great Eastern Hwy. All participants in the Cycle event to wear approved head protection all times.

Dated at Perth this 4th day of June 1992.

A. R. PILKINGTON, Commander (Traffic Operations).

#### PE402

#### **ROAD TRAFFIC ACT 1974**

I, Anthony Royston Pilkington, Commander (Traffic Operations) being the delegated Officer of the Minister for Police under section 83 (6) of the Road Traffic Act 1974, pursuant to the powers conferred by section 83 (1) of that Act and the consent of the Local Authorities having been obtained and nominated for the purpose of a cycle race by members/entrants of the Australian Time Trials Association on July 12th, August 9th, September 6th, 1992 between the hours of 8.00am and 10.30am do hereby approve the temporary suspension of Regulations made under such Act on the carriageway/s mentioned hereunder.

Racing to be confined to the left hand side of the carriageway on—Bibra Drive, Hope Rd, Progress Dve, Bibra Lake.

All participants in the cycle event to wear approved head protection at all times.

Dated at Perth this 4th day of June 1992.

#### **ROAD TRAFFIC ACT 1974**

I, Anthony Royston Pilkington, Commander (Traffic Operations) being the delegated Officer of the Minister for Police under section 83 (6) of the Road Traffic Act 1974, pursuant to the powers conferred by section 83 (1) of that Act and the consent of the Local Authorities having been obtained and nominated for the purpose of a Cycle Race by members/entrants of the Southern Districts Cycle Club on June 28th 1992 between the hours of 9.30am and 3.30pm do hereby approve the temporary suspension of regulations made under such Act on the Carriageway/s mentioned hereunder.

Racing to be confined to the left hand side of the Carriageway on—Federal St, Park St, Eggerton Rd to Williams South on Tarwonga Rd, East on Highbury, North on Grt. Southern Hwy, Narrogin. All participants in the cycle event to wear approved head protection at all times.

Dated at Perth this 9th day of June 1992.

A. R. PILKINGTON, Commander (Traffic Operations).

#### PE404

#### **ROAD TRAFFIC ACT 1974**

I, Anthony Royston Pilkington, Commander (Traffic Operations) being the delegated officer of the Minister for Police under section 83 (6) of the Road Traffic Act 1974, pursuant to the powers conferred by section 83 (1) of that Act and the consent of the local Authorities having been obtained and nominated for the purpose of a cycle race by members/entrants of the Eastern Goldfields on 21st, 28th June, 5th, 12th July 1992 between the hours of 8.30 am and 12.00 noon do hereby approve the temporary suspension of regulations made under such Act on the Carriageway/s mentioned hereunder.

Racing to be confined to the left hand side of the Carriageway on—Coolgardie Road, BP East Kambalda to Coolgardie, Boulder to Kambalda Road.

All participants in the Cycle event to wear approved head protection at all times.

Dated at Perth this 9th day of June 1992.

A. R. PILKINGTON, Commander (Traffic Operations).

#### PE405

#### **ROAD TRAFFIC ACT 1974**

I, Anthony Royston Pilkington, Commander (Traffic Operations) being the delegated officer of the Minister for Police under section 83 (6) of the Road Traffic Act 1974, pursuant to the powers conferred by section 83 (1) of that Act and the consent of the local authorities having been obtained and nominated for the purpose of a cycle race by members/entrants of the Bunbury Cycle Club on July 12th 1992 between the hours of 9.00 am and 1.00 pm do hereby approved the temporary suspension of regulations made under such Act on the carriageway/s mentioned hereunder.

Racing to be confined to the left hand side of the carriageway on Southwest Highway, to Donnybrook, Donnybrook to Boyupbrook Road, to Lowden on Wellington-Lowden Road, Ferguson Road to Dardanup, Southwest Highway to Boyanup.

All participants in the cycle event to wear approved head protection at all times.

Dated at Perth this 9th day of June 1992.

A. R. PILKINGTON, Commander (Traffic Operations).

#### PE406

#### **ROAD TRAFFIC ACT 1974**

I, Anthony Royston Pilkington, Commander (Traffic Operations) being the delegated officer of the Minister for Police under section 83 (6) of the Road Traffic Act 1974, pursuant to the powers conferred by section 83 (1) of that Act and the consent of the local authorities having been obtained and nominated for the purpose of a cycle race by members/entrants of the Bunbury Cycle Club on July 18th 1992 between the hours of 10.00 am and 5.00 pm do hereby approved the temporary suspension of regulations made under such Act on the carriageway/s mentioned hereunder.

Racing to be confined to the left hand side of the carriageway on Charlotte Street, Ferguson Road, Upper Ferguson Road, Doolan Street, Little Street, Dardanup, Wellington-Louden Road, Hayward Street, Dardanup.

All participants in the cycle event to wear approved head protection at all times.

Dated at Perth this 9th day of June 1992.

#### **ROAD TRAFFIC ACT 1974**

I, Anthony Royston Pilkington, Commander (Traffic Operations) being the delegated officer of the Minister for Police under section 83 (6) of the Road Traffic Act 1974, pursuant to the powers conferred by section 83 (1) of that Act and the consent of the Local Authorities having been obtained and nominated for the purpose of a cycle race by members/entrants of the Bunbury Cycle Race on August 30th 1992 between the hours of 9.00am and 1.00pm do hereby approve the temporary suspension of regulations made under such Act on the carriageway/s mentioned hereunder.

Racing to be confined to the left hand side of the carriageway on—Charlotte St, Ferguson Rd, Wellington—Lowden Rd, to Lowden then return to Dardanup via Hayward St, Little St, Doolan St.

All participants in the cycle event to wear approved head protection at all times.

Dated at Perth this 9th day of June 1992.

A. R. PILKINGTON, Commander (Traffic Operations).

#### PE409

#### **ROAD TRAFFIC ACT 1974**

I, Anthony Royston Pilkington, Commander (Traffic Operations) being the Delegated Officer of the Minister for Police under section 83 (6) of the Road Traffic Act 1974, pursuant to the powers conferred by section 83 (1) of that Act and the Consent of the Local Authorities having been obtained and nominated for the purpose of a cycle race by members/entrants of the West Coast Veterans Cycle Club on August 2nd 1992 between the hours of 10.00am and 5.00pm do hereby approve the temporary suspension of Regulations made under such Act on the carriageway/s mentioned hereunder.

Racing to be confined to the left hand side of the carriageway on—Grt. Eastern Hwy, Hawke Ave, Wundowie, Werribee Rd, Linley Valley Rd, Grt. Eastern Hwy.

All participants in the cycle event to wear approved head protection at all times.

Dated at Perth this 9th day of June 1992.

A. R. PILKINGTON, Commander (Traffic Operations).

#### PE410

#### **ROAD TRAFFIC ACT 1974**

I, Anthony Royston Pilkington, Commander (Traffic Operations) being the Delegated Officer of the Minister for Police under section 83 (6) of the Road Traffic Act 1974, pursuant to the powers conferred by section 83 (1) of that Act and the consent of the Local Authorities having been obtained and nominated for the purpose of a Soapbox Race by members/entrants of the Esperance Soapbox Club on June 27th 1992 between the hours of 1.00pm and 5.00pm do hereby approve the temporary suspension of Regulations made under such Act on the carriageway/s mentioned hereunder.

Racing to be confined to the left hand side of the carriageway on—Davis Road and Kimbarra Close, Esperance.

All participants in the event to wear approved head protection at all times.

Dated at Perth this 4th day of June 1992.

A. R. PILKINGTON, Commander (Traffic Operations).

#### PE411

#### **ROAD TRAFFIC ACT 1974**

I, Anthony Royston Pilkington, Commander (Traffic Operations) being the delegated officer of the Minister for Police under section 83 (6) of the Road Traffic Act 1974, pursuant to the powers conferred by section 83 (1) of that Act and the consent of the local authorities having been obtained and nominated for the purpose of a soapbox race by members/entrants of the Esperance Soapbox Club on June 27th 1992 between the hours of 1.00 pm and 5.00 pm do hereby approve the temporary suspension of regulations made under such Act on the carriageway/s mentioned hereunder.

Racing to be confined to the left hand side of the carriageway on Davis Road and Kimbarra Close, Esperance.

All participants in the event to wear approved head protection at all times.

Dated at Perth this 4th day of June 1992.

#### **ROAD TRAFFIC ACT 1974**

I, Anthony Royston Pilkington, Commander (Traffic Operations) being the delegated officer of the Minister for Police under section 83 (6) of the Road Traffic Act 1974, pursuant to the powers conferred by section 83 (1) of that Act and the consent of the local authorities having been obtained and nominated for the purpose of a run/walk race by members/entrants of the Northam Running Club on June 21st 1992 between the hours of 9.00 am and 11.00 am do hereby approve the temporary suspension of regulations made under such Act on the carriageway/s mentioned hereunder.

Racing to be confined to the left hand side of the carriageway on Spencers Brook Road, from Clackline to Spencers Brook Tavern, Northam.

Dated at Perth this 4th day of June 1992.

A. R. PILKINGTON, Commander (Traffic Operations).

#### PE413

#### **ROAD TRAFFIC ACT 1974**

I, Anthony Royston Pilkington, Commander (Traffic Operations) being the delegated officer of the Minister for Police under section 83 (6) of the Road Traffic Act 1974, pursuant to the powers conferred by section 83 (1) of that Act and the consent of the local authorities having been obtained and nominated for the purpose of a marathon by members/entrants of the West Australian Marathon Club on August 23rd 1992 between the hours of 6.30 am and 12.00 pm do hereby approve the temporary suspension of regulations made under such Act on the carriageway/s mentioned hereunder.

Racing to be confined to the left hand side of the carriageway on Great Eastern Highway, Mundaring, Great South Highway to York.

Dated at Perth this 4th day of June 1992.

A. R. PILKINGTON, Commander (Traffic Operations).

#### PE414

#### **ROAD TRAFFIC ACT 1974**

I, Anthony Royston Pilkington, Commander (Traffic Operations) being the delegated officer of the Minister for Police under section 83 (6) of the Road Traffic Act 1974, pursuant to the powers conferred by section 83 (1) of that Act and the consent of the local authorities having been obtained and nominated for the purpose of a relay running race by members/entrants of the Athletic Association of W.A. on June 14th 1992 between the hours of 7.30 am and 9.00 am do hereby approve the temporary suspension of regulations made under such Act on the carriageway/s mentioned hereunder.

Racing to be confined to the left hand side of the carriageway on Adelaide Terrace, Queen Victoria Street, Stirling Highway, Winthrop Avenue, Poole Avenue, May Drive, Kings Park.

Dated at Perth this 9th day of June 1992.

A. R. PILKINGTON, Commander (Traffic Operations).

#### PE415

#### **ROAD TRAFFIC ACT 1974**

I, Anthony Royston Pilkington, Commander (Traffic Operations) being the delegated officer of the Minister for Police under section 83 (6) of the Road Traffic Act 1974, pursuant to the powers conferred by section 83 (1) of that Act and the consent of the local authorities having been obtained and nominated for the purpose of a bike-a-thon by members/entrants of the Pinjarra Senior High School on 18th June 1992 between the hours of 12.00 pm and 3.15 pm do hereby approve the temporary suspension of regulations made under such Act on the carriageway/s mentioned hereunder.

Racing to be confined to the left hand side of the carriageway on Greensland Road, out 10klm and return.

All participants in the cycle event to wear approved head protection at all times.

Dated at Perth this 9th day of June 1992.

#### **ROAD TRAFFIC ACT 1974**

I, Anthony Royston Pilkington, Commander (Traffic Operations) being the delegated officer of the Minister for Police under section 83 (6) of the Road Traffic Act 1974, pursuant to the powers conferred by section 83 (1) of that Act and the consent of the local authorities having been obtained and nominated for the purpose of a biathlon by members/entrants of the Nickol Bay Triathlon Club on June 13th 1992 between the hours of 4.00 pm and 5.30 pm do hereby approve the temporary suspension of regulations made under such Act on the carriageway/s mentioned hereunder.

Racing to be confined to the left hand side of the carriageway on Searipple Road, Millstream Road, Mystery Road, Maitland Road, Karratha.

All participants in the cycle event to wear approved head protection at all times.

Dated at Perth this 4th day of June 1992.

A. R. PILKINGTON, Commander (Traffic Operations).

#### PE417

#### **ROAD TRAFFIC ACT 1974**

I, Anthony Royston Pilkington, Commander (Traffic Operations) being the delegated officer of the Minister for Police under section 83 (6) of the Road Traffic Act 1974, pursuant to the powers conferred by section 83 (1) of that Act and the consent of the local authorities having been obtained and nominated for the purpose of a triathlon by members/entrants of the ANZ Banking Group on 1 November 1992 between the hours of 9.00 am and 11.00 am do hereby approve the temporary suspension of regulations made under such Act on the carriageway/s mentioned hereunder.

Racing to be confined to the left hand side of the carriageway on Rosedale Road, Northcote Street, Old Northam Road, and return to Lake Leschenaultia.

All participants in the cycle event to wear approved head protection at all times.

Dated at Perth this 9th day of June 1992.

A. R. PILKINGTON, Commander (Traffic Operations).

#### PE418

#### **ROAD TRAFFIC ACT 1974**

I, Anthony Royston Pilkington, Commander (Traffic Operations) being the delegated officer of the Minister for Police under section 83 (6) of the Road Traffic Act 1974, pursuant to the powers conferred by section 83 (1) of that Act and the consent of the local authorities having been obtained and nominated for the purpose of a biathlon by members/entrants of the Bunbury Triathlon Club on June 14th 1992 between the hours of 8.00 am and 10.00 am do hereby approve the temporary suspension of regulations made under such Act on the carriageway/s mentioned hereunder.

Racing to be confined to the left hand side of the carriageway on Wilson Street, Craigie Street, Bunbury.

All participants in the cycle event to wear approved head protection at all times.

Dated at Perth this 9th day of June 1992.

A. R. PILKINGTON, Commander (Traffic Operations).

#### PE419

#### ROAD TRAFFIC ACT 1974

I, Anthony Royston Pilkington, Commander (Traffic Operations) being the delegated officer of the Minister for Police under section 83 (6) of the Road Traffic Act 1974, pursuant to the powers conferred by section 83 (1) of that Act and the consent of the local authorities having been obtained and nominated for the purpose of a duathon by members/entrants of the W.A. Triathlon Association on July 19th 1992 between the hours of 9.00 am and 10.30 am do hereby approve the temporary suspension of regulations made under such Act on the carriageway/s mentioned hereunder.

Racing to be confined to the left hand side of the carriageway on Rosedale Road, Clifton Road, Old Northam Road, Mundaring.

All participants in the cycle event to wear approved head protection at all times.

Dated at Perth this 9th day of June 1992.

#### PORT AUTHORITIES

PH301

#### ALBANY PORT AUTHORITY ACT 1926

#### ALBANY PORT AUTHORITY AMENDMENT REGULATIONS 1992

Made by the Albany Port Authority.

#### Citation

1. These regulations may be cited as the Albany Port Authority Amendment Regulations 1992.

#### Commencement

2. These regulations shall come into operation on 1 July 1992.

#### Regulation 74 amended

- 3. Regulation 74 of the Albany Port Authority Regulations 1951\* is amended
  - (a) under the subheading "GENERAL RATES " by deleting —

    "Inward tonne 3.40
    Outward tonne 2.14"

and substituting the following -

Inward tonne 2.31 Outward tonne 2.31

and

(b) under the subheading "SPECIFIC RATES — " by deleting —

"Petroleum products —

(a) Bulk, by pipeline tonne 3.74
(b) Bunkers — (on which inward wharfage has not been paid) tonne 2.60"

and substituting the following -

" Petroleum products —

(a) Bulk, by pipeline tonne 2.31

(b) Bunkers — (on which inward wharfage has not been paid) tonne 2.31

[\* Published in the Gazette of 30 March 1951 at pp.680-714. For amendments to 8 June 1992 see 1991 Index to Legislation of Western Australia, p.247-51.]

Passed by a resolution of the Albany Port Authority at a meeting of the Port Authority held on the 9th day of June 1992.

The Common Seal of the Albany Port Authority was at the time of the above-mentioned resolution affixed in the presence of—

W. J. PLEWRIGHT, Chairman. N. S. HALL, Member. C. R. BERRY, General Manager.

#### PUBLIC NOTICES

#### **ZZ401**

#### DISSOLUTION OF PARTNERSHIP

Notice is hereby given that the partnership previously subsisting between Mostyn Richard Johns and Kaye Winifred Johns carrying on business as fabricators and agistors at 411B Dellar Road, Maddington under the style or firm name of "Johns Fabrication and Agistment Centre" has been dissolved as from the 8th day of June, 1992 so far as concerns the said Mostyn Richard Johns who retired from the said firm on that date.

Dated the 9th day of June 1992.

A. AUGUSTE, Solicitor for Mostyn Richard Johns.

**ZZ402** 

0

0

#### PARTNERSHIP ACT 1895 NOTICE UNDER SECTION 47

Notice is hereby given that the Partnership heretofore subsisting between Martyn Allan Spencer and Desmond Norman Hay carrying on Business as Cabinet Makers and Retailers at PPS Building, 168 Hampton Street, Bridgetown under the style or Firm Name of "Bridgetown Furnishing Industries (BFI)" has been dissolved as from the 1st day of April 1992.

Dated the 1st day of April 1992.

BANNERMAN ZIATAS as Solicitors and Agents for

Martyn Allan Spencer and Desmond Norman Hay.

Level 4, 16 Irwin Street, Perth 6000.

41 Giblett Street, Manjimup 6258.

## NOW AVAILABLE !!

## Order your Bound Volumes of Government Gazette 1992

An attractively presented set of 4 Bound Volumes of Government Gazette

For Government Departments and private firms who presently arrange binding for their copies of Government Gazettes, the State Print is now offering a subscription covering 4 Quarterly Volumes at a cost of \$760.00.

The Gazettes will be bound in black cloth with gold foil lettering on the spine and personalised by the addition of the client's name in gold lettering on the front cover.

#### PLEASE NOTE

On the rare occasion where extra gazettes are published in one quarter, a fifth volume may be required. In this instance an invoice will be issued to recoup the binding costs only of \$105.00 over and above the subscription.

For further information please contact: Law Publisher, State Print Telephone: 383 8851



#### 22 STATION STREET, WEMBLEY

Providing a Streamlined Instant Printing and Binding Service for all Government Departments

**TELEPHONE: 383 8877** 

#### CLAIMS FOR MISSING ISSUES

#### (SUBSCRIPTION ITEMS)

For a claim to be recognised as valid, written notification must be lodged at Law Publisher, State Print within 28 days of publication of the missing item. Claims lodged after this date will attract payment in full.

#### STATE PRINT (LAW PUBLISHER) SPECIAL NOTICE SUBSCRIPTION CHARGES 1993

All subscriptions and standing orders run from 1 January to 31 December

The policy of the State Print is that no refunds or credits will be given if a subscription is cancelled during the year.

#### **GOVERNMENT GAZETTE**

The Government Gazette is published on Industrial Gazette is published monthly. Tuesday and Friday of each week, unless disrupted by public holidays or unforeseen circumstances.

Special Government Gazettes and Extraordinary Government Gazettes are published periodically. Only the special gazettes are included in the subscription price.

Subscription rates:	\$
All Mail within WA	394.00
All Mail within Australia	431.00
All Overseas Airmail	649.00
Bound Volumes of	
Government Gazette	760.00

#### HANSARD

Hansard is printed and posted weekly during a parliamentary session.

iling a parmamentary session.	
Subscription rates:	\$
All Mail within WA	262.00
All Mail within Australia	307.00
All Overseas Airmail	605.00

#### INDUSTRIAL GAZETTE

Subscription rates:	\$
All Mail within WA	189.00
All Mail within Australia	213.00
All Overseas Airmail	375.00

#### STANDING ORDER SUBSCRIPTION SERVICE

Postage is included in quoted price of all W.A. statutes.

Bound Statutes:	\$
Within W.A.	187.00
Interstate (surface mail)	204.00
Overseas (surface mail)	215.00
Half Calf Bound Statutes	
(all areas)	500.00
Loose Statutes:	
Within W.A.	86.00
Interstate & Overseas	
(surface mail)	90.00
Sessional Bills	
Within W.A.	105.00
Interstate & Overseas	
(surface mail)	115.00

#### WESTERN AUSTRALIA

### CHILD WELFARE ACT 1947

Reprinted under the Reprints Act 1984 as at 23 May 1990

Price: \$6.00 Counter Sales

Plus Postage on 400 grams

#### WESTERN AUSTRALIA

## **CORPORATIONS (WESTERN AUSTRALIA) ACT 1990**

Price: \$4.40 Counter Sales

Plus Postage on 150 grams

#### WESTERN AUSTRALIA

## TOBACCO CONTROL ACT 1990

Price: \$2.80 Counter Sales

Plus Postage on 80 grams

#### WESTERN AUSTRALIA

## HERITAGE OF WESTERN AUSTRALIA **ACT 1990**

Price: \$9.00 Counter Sales

Plus Postage on 200 grams

Now Available!!!

WESTERN AUSTRALIA

#### THE CRIMINAL CODE

(Reprinted as at 31 May 1991)

Price: \$19.00 Counter Sales
Plus Postage on 700 grams



#### 22 STATION STREET, WEMBLEY

For Fast Instant Printing, Photocopying and Binding "While You Wait" or 24 hour Courier Pick-up and Delivery Service.

**TELEPHONE: 383 8877** 

## BUY ...

### AN INVALUABLE ASSET

To Equal Opportunity
Recruitment and Selection

## THE GUIDELINES RECOMMENDED

By the Office of the Director Equal Opportunity in Public Employment


\$8.50

ON SALE FROM . .

#### STATE PRINT STATIONERY SALES

22 Station Street, Wembley
Phone: 383 8853
Also available from
Department of State Services
State Government Bookshop

State Government Bookshop 815 Hay Street, Perth—Phone 222 8216, 222 8227



## Do you need something printed?

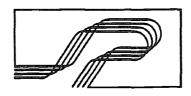


## 3 Reasons why you should:

- QUALITY WORK
- COMPETITIVE RATES
- FAST EFFICIENT SERVICE

Telephone our Marketing section for a quote or advice on how to produce your next publication in the most efficient and economical way

#### WE KNOW YOU'LL BE IMPRESSED!



STATE PRINT
DEPARTMENT OF STATE SERVICES

STATION STREET, WEMBLEY 6014, PHONE 383 8811

## Reprinted Statutes

Individual Acts are from time to time reprinted under the Reprints Act 1984 incorporating all amendments up to a particular date. This program is managed by the Crown Law Department.

A standing order may be placed with State Print for all Reprints that become available. Where this is done, a charge will be made for each Reprint at the time of supply.

If a customer wishes to be placed on the mailing list, send written notification to:

State Print Manager, Law Publisher 22 Station Street Wembley 6014

#### Statutes Reprinted in 1990

Anglican Church of Australia School Lands Act 1896 — \$1.70
Artificial Breeding of Stock Act 1965 — \$2.80
Child Welfare Act 1947 — \$6.60
Royal Agricultural Society Act 1926, Royal Agricultural Society Act Amendment Act 1929 — \$1.70
Town Boundary Marks Ordinance 1853 — \$1.70
Veterinary Surgeons Act 1960 — \$3.30

#### Statutes Reprinted in 1991

Bunbury Port Authority Act 1909 — \$3.30
Change of Names Regulation Act 1923 — \$1.70
Credit Unions Act 1979 — \$9.00
Criminal Code Compilation Act 1913 — \$15.00
Edith Cowan University Act 1984 — \$2.80
Financial Administration and Audit Act 1985 — \$7.70
Gas Undertakings Act 1947 — \$2.20
Health Act 1911 — \$11.00
Industrial Relations Act 1979 — \$8.00
Mines Regulation Act 1946 — \$4.40
Painters Registration Act 1961 — \$2.80
Road Traffic Act 1974 — \$9.00
University Medical School Teaching Hospitals Act 1955 — \$1.70

#### Statutes Reprinted in 1992

These Statutes are in the process of being reprinted and will be available during this year. Government Employees Superannuation Act 1987 (available — \$7.70)

Beekeepers Act 1963 (available — \$2.20)

Perth Market Act 1926 (available — \$2.20)

Parliamentary Superannuation Act 1970 (available — \$2.80)

Totalisator Agency Board Betting Act 1960 (available — \$4.40)

Plant Diseases Act 1914 (available — \$2.80)

Commercial Tenancy (Retail Shops) Agreements Act 1985 (available \$2.80)

Workers Compensation and Rehabilitation Act 1981 (available — \$10.00)

Bail Act 1982 (available — \$6.60)

Offenders Community Corrections Act 1963 (available — \$15.00)

Pay-roll Tax Act 1971 (available — \$3.30)

Conservation and Land Management Act 1984 (available — \$8.00)

Petroleum (Registration Fees) Act 1967 (available — \$1.70)

Bush Fires Act 1954 (available — \$6.60)

Justices Act 1902

Education Act 1928

Evidence Act 1906

Petroleum Pipelines Act 1969 (available — \$4.40)

Motor Vehicle (Third Party Insurance) Act 1943

Petroleum (Submerged Lands) Registration Fees Act 1982

Police Act 1892

Petroleum (Submerged Lands) Act 1982

Abattoirs Act 1909

Explosives and Dangerous Goods Act 1961

Prices Subject to Change

GGNOTICE-12

## FINANCIAL ADMINISTRATION AND AUDIT ACT 1985 REGULATIONS

#### TREASURER'S INSTRUCTIONS

Price-

Counter Sales—\$55.65 Mailed, plus postage on 3 kilos.

#### CURRENT RELEASE

## W.A. LAW ALMANAC 1992

Prices:—

Counter Sales—\$12.50 Mailed plus postage on 485 grams

Available from Marine and Harbours Department, 1 Essex Street, Fremantle. Phone 335 0888.

Navigable Waters Regulations, 1958.

Regulations for Preventing Collisions at Sea.


Regulations for the Examination of Applicants for Masters, Mates, Coxswain, Engineers, Marine Motor Engine Drivers and Marine Surveyors.

## BREAK THE SILENCE

REPORT OF THE TASK FORCE ON DOMESTIC VIOLENCE.

TO THE W.A. GOVERNMENT JAN. 1986

COUNTER SALES—\$10.20 MAILED PLUS POSTAGE ON 2 KG



# LET US TAKE THE BUDGET PRESSURE OFF YOUR PRINTING COSTS

State Print Now Offers
You The Complete Solution to Your
Publishing Needs!!

- □ Photocopy Paper
- □ Computer Listing Paper
- Plain and Ruled Pads
- ☐ Government Stationery and Forms
- ☐ Statutory Publications— Acts, Bills, Regulations
- Graphic Design Service
- □ Colour Computer Graphics
- □ Professional Typesetting

- Disk Conversion Bureau
- Document Scanning
- Desktop Publishing
- ☐ Instant Printing—The Rapid Copy Centre
- □ Electronic Publishing—Personalised On-demand Printing
- General Single or Multi-Colour Printing and Publishing
- Binding and Finishing Service
- Plain Paper Orders—383 8864
  Photocopy Paper Orders—383 8879
  The Rapid Copy Centre—383 8882

Ask our Marketing Branch how we can save you dollars on your printing costs today!

**CONTACT OUR MARKETING BRANCH ON 383 8811** 



STATE PRINT
DEPARTMENT OF STATE SERVICES

#### CONTENTS

#### REGULATIONS, BY-LAWS, RULES, DETERMINATIONS, ORDERS

	rage
Albany Port Authority Amendment Regulations 1992	2507
Fisheries Amendment Regulations (No. 5) 1992	2480-5

#### GENERAL CONTENTS

	Page
Education	2479-80
Fisheries	2480-85
Heritage Council	2485-6
Land Administration—General Information	2486-90
Local Government	2490-4
Planning and Urban Development	2495-502
Police	2502-6
Port Authorities	2507
Proclamations	
Public Notices—Partnerships	2508



199200081GG

**GENERAL**