

WESTERN AUSTRALIAN GOVERNMENT ALE



PERTH, FRIDAY, 15 JANUARY 1993 No. 14

PUBLISHED BY AUTHORITY G. L. DUFFIELD, GOVERNMENT PRINTER AT 3,30 PM

Publishing Details

The Western Australian *Government Gazette* is published by State Print for the State of Western Australia on Tuesday and Friday of each week unless disrupted by Public Holidays or unforeseen circumstances (changes to this arrangement will be advertised beforehand on the inside cover).

Special Government Gazettes and Extraordinary Government Gazettes are published periodically, only the special gazettes are included in the subscription price.

The following guidelines should be followed to ensure publication in the *Government Gazette*.

- Material submitted to the Executive Council and which requires gazettal will require a copy of the signed Executive Council Minute Paper and in some cases the Parliamentary Counsel's Certificate.
- Copy should be received by the Manager, Law Publisher no later than 3.00 p.m. on Wednesday (Friday edition) or 3.00 p.m. on Friday (Tuesday edition).
- Lengthy or complicated notices should be forwarded several days before advertised closing date for copy. This is to ensure inclusion in current edition. Failure to observe this request could result in the notice being held over until the following edition.
- Proofs will be supplied only when requested.
- No additions or amendments to material for publication will be accepted by telephone.

Send copy to:

The Manager, Law Publisher State Print

Station Street, Wembley, 6014

Telephone: 383 8851 Fax: 383 8888

Advertisers should note:

- All Notices should be written in 'plain English'.
- Signatures (in particular) and proper names must be legible.
- All copy should be typed and double spaced.
- If it is necessary through isolation or urgency to communicate by facsimile, confirmation is not required by post. If original copy is forwarded later and published, the cost will be borne by the advertiser.
- Documents not clearly prepared and in the required format for gazettal, will be returned to the sender unpublished.
- Late copy received at Law Publisher will be placed in the following issue irrespective of any date/s mentioned in the copy.

IMPORTANT COPYRIGHT NOTICE

© State of Western Australia

This work is copyright. Apart from any use as permitted under the Copyright Act 1968, no part may be reproduced by any process without written permission from the Government Printer, State Print. Inquiries should be directed to the Manager, Law Publisher, P.O. Box 38, Wembley, W.A. 6014.

Advertising Rates and Payments

As from 1 July 1992.

Deceased Estate notices, (per estate)-\$14.70

Real Estate and Business Agents and Finance Brokers Licences, (per notice)—\$33.90

Other Public Notices Section articles \$33.90 (except items of an exceptionally large nature, then arrangements will be made for invoicing).

All other Notices

Per Column Centimetre—\$6.70

Bulk Notices—\$124.00 per page

Clients will be invoiced for advertising charges

COUNTER SALES 1992-93 (As from 1 July 1992)		The second secon
	\$	
Government Gazette—(General)	1.80	
Up to 2 pages	1.80	
Over 2 pages	3.60	
Hansard	11.00	
Industrial Gazette	9.80	
Bound Volumes of Statutes	187.00	

Notice to Subscribers

As Government Gazette (No. 12) pages 163 to 164 contained only a determination of the restricted publications and as the issue is not covered by the Annual Subscription it was not issued to subscribers in the usual manner. Copies may be purchased from—

State Print, Law Publisher, 22 Station Street, Wembley. State Government Bookshop, Ground Floor, Supply House, 815 Hay St. (cnr. King St.), Perth.

GARRY L. DUFFIELD,

Government Printer.

PROCLAMATION

AA101

MARINE AND HARBOURS ACT 1981

PROCLAMATION

WESTERN AUSTRALIA FRANCIS BURT, Governor. [L.S.] By His Excellency the Honourable Sir Francis Theodore Page Burt, Companion of the Order of Australia, Knight Commander of the Most Distinguished Order of Saint Michael and Saint George, Queen's Counsel, Governor of the State of Western Australia:

I, the Governor, acting under section 9 of the Marine and Harbours Act 1981, and with the advice and consent of the Executive Council, do hereby vary the proclamation made under that Act and published in the *Government Gazette* on 15 January 1988, by deleting item 1 of the Schedule to the proclamation.

Given under my hand and the Public Seal of the State on 22 December 1992.

By His Excellency's Command,

PAM BEGGS, Minister for Transport.

GOD SAVE THE QUEEN!

BUSH FIRES BOARD

BU401

BUSH FIRES ACT 1954

Shire of Yilgarn

Bush Fires Board, Perth.

Correspondence No. S137.1.

Pursuant to the powers contained in section 25B of the Bush Fires Act 1954, I hereby revoke the suspension relating to the burning of refuse at the Council's disposal sites on Reserve 30776 Southern Cross, Reserve 20219 Bullfinch and Reserve 39426 Marvel Loch.

GRAHAM EDWARDS, Minister for Emergency Services.

CONSERVATION AND LAND MANAGEMENT

CM101

ERRATA

WILDLIFE CONSERVATION REGULATIONS 1970

Reprinted under the Reprints Act 1984 as at January 1992.

Page iii

Delete:

PART 7-MARKETING, SALE AND TRANSPORT OF FAUNA

- 50. Marketing, sale and transport of carcasses and skins
- 52. Marketing, sale and transport of live fauna

Insert:

PART 7-MARKING, SALE AND TRANSPORT OF FAUNA

- 50. Marking, sale and transport of carcasses and skins
- 52. Marking, sale and transport of live fauna

Page iv

Delete:

57. Marketing of wild fauna

Insert:

57. Marking of wild fauna

Page 50; Appendix C

Part A, item 1 delete "pextoralis" and substitute-

" pectoralis ".

Page 51; Appendix C

Part B-

- (i) delete "Naratha" and substitute—
 "Naretha"; and
- (ii) delete "Nephema" and substitute—
 " Neophema".

ENVIRONMENTAL PROTECTION

EP301

ENVIRONMENTAL PROTECTION ACT 1986

ENVIRONMENTAL PROTECTION (SWAN COASTAL PLAIN WETLANDS) REPEAL REGULATIONS 1992

Made by His Excellency the Governor in Executive Council on the recommendation of the Environmental Protection Authority.

Citation

1. These regulations may be cited as the Environmental Protection (Swan Coastal Plain Wetlands) Repeal Regulations 1992.

Regulations repealed

- 2. The Environmental Protection (Swan Coastal Plain Wetlands) Regulations 1991* are repealed.
 - [* Published in the Gazette of 28 March 1991 at p. 1333.]

Recommended by resolution of the Environmental Protection Authority made on 17th December 1992.

B. CARBON.

By His Excellency's Command,

D. G. BLIGHT, Clerk of the Council.

FISHERIES

FI301

PEARLING ACT 1990

PEARLING (JOINT AUTHORITY PEARL OYSTER FISHERY) (ANNUAL FEES)
NOTICE 1993

Made by the Minister for Fisheries under section 27 (1) (a).

Citation

1. This notice may be cited as the Pearling (Joint Authority Pearl Oyster Fishery) (Annual Fees) Notice 1993.

Interpretation

2. In this notice "Joint Authority pearl oyster fishery" means the fishery to which the arrangement made by the State with the Commonwealth under Part IIA of the Fisheries Act 1905 and published in the Commonwealth of Australia Gazette of 20 March 1991 applies.

Application

3. This notice applies in respect of the Joint Authority pearl oyster fishery.

Annual fees for farm leases, pearling licences, hatchery licences and permits

- 4. For the purposes of section 27 (1) (a) of the Act, the annual fee in respect of-
 - (a) a farm lease is declared for the year 1993 to be \$130.00 per square nautical mile or part thereof of the area of the relevant pearl oyster farm and, in the case of an initial farm lease, the costs of preparing diagrams for the purposes of that farm lease;
 - (b) a pearling licence is declared for the year 1993 to be \$1.00 per pearl oyster of the quota of pearl oysters that may be taken under the pearling licence;
 - (c) a hatchery licence is declared for the year 1993 to be \$100.00;
 - (d) a pearling permit is declared for the year 1993 to be \$20.00; or
 - (e) a hatchery permit is declared for the year 1993 to be \$20.00.

GORDON HILL, Minister for Fisheries, Delegate of the Western Australian Fisheries Joint Authority.

HEALTH

HE401

NURSES ACT 1968

Health Department of WA, Perth, 15 January 1993.

203/92

I, Ian Frederick Taylor, being the Minister administering the Nurses Act 1968, select under the provisions of section 9 (2) of the Nurses Act, Ms S. Wilson as chairman of the Nurses Board of Western Australia, for the period ending 14 August 1993.

IAN TAYLOR, Minister for Health.

HE402

HEALTH ACT 1911

Health Department of WA, Perth, 8 January 1993.

8469/92

The appointment of Mr George Stark as an Environmental Health Officer to the Shire of Ashburton effective for the period 5 January 1993 to 25 January 1993 is approved.

WAYNE JOLLEY, delegate of Executive Director, Public Health.

HE403

HEALTH ACT 1911

Health Department of WA, Perth, 12 January 1993.

8282/90

The cancellation of the appointment of Mr Rex Rennick, Mr Bevan Mold and Mr Ronald Birch Environmental Health Officers to the City of Wanneroo effective from 29 December 1992 is hereby notified.

WAYNE JOLLEY, delegate of Executive Director, Public Health.

HE404

HEALTH ACT 1911

Health Department of WA, Perth, 12 January 1993.

7667/90

The appointment of Mr Ian Kenneth Wilkinson as an Environmental Health Officer to the City of Rockingham effective for the period 11 January 1993 to 19 February 1993 is approved.

WAYNE JOLLEY, delegate of Executive Director, Public Health.

HE405

HEALTH ACT 1911

Health Department of WA, Perth, 12 January 1993.

8776/89

The cancellation of the appointment of Mr Graham Blackmore as an Environmental Health Officer to the City of Subiaco effective from 12 June 1992 is hereby notified.

The appointment of Mr Glen Lange as an Environmental Health Officer to the City of Subiaco effective from 22 December 1992 is approved.

WAYNE JOLLEY, delegate of Executive Director, Public Health.

LAND ADMINISTRATION

LA101

CORRIGENDUM

DOLA File: 928/977.

In the Notice at page 5320 of the Government Gazette dated 30 October 1992 in respect to Reserve No. 34381 the reference to 874.5 square metres is amended to read 8 745 square metres.

> A. A. SKINNER, Chief Executive, Department of Land Administration.

LA102

CORRIGENDUM

DOLA File 597/912V2.

In the Notice at page 5320 of the Government Gazette dated 30 October 1992 in respect to Reserve No. 14076 the reference to about 545.2606 hectares is amended to read about 550.6075 hectares.

> A. A. SKINNER, Chief Executive, Department of Land Administration.

LA103

CORRIGENDUM SHIRE OF BROOMEHILL

Road Closure

File No. 2366/1982.

On page 6339 of the Government Gazette dated 31 December, 1992 after the heading "Declaration of Closure of Streets" to read-

Shire of Broomehill

in lieu of-

Shire of Kojonup

A. A. SKINNER, Chief Executive, Department of Land Administration.

LA301

CONSERVATION AND LAND MANAGEMENT ACT 1984

RESERVATION OF STATE FOREST ORDER

CALM File 011624F3001; DOLA File 4085/926V2.

Made by His Excellency the Lieutenant-Governor and Administrator under Section 8. It is directed that the area described in the schedule be dedicated as an addition to State Forest No. 20.

Schedule

Nelson Location 13436 as surveyed and shown bordered green on Land Administration Diagram 90639 containing an area of 21.5002 hectares.

Public Plan: Bridgetown NW 1:25 000.

D. G. BLIGHT, Clerk of the Council.

LA401

LOCAL GOVERNMENT ACT 1960

DECLARATION OF CLOSURE OF STREETS

Made by the Minister for Lands under Section 288A

At the request of the local government nominated, the streets described in the Schedule are now declared to be closed.

Schedule

1. City of Canning (DOLA File 3163/1990; Closure No. C1251).

The whole of Riley Road commencing at the southeastern side of the Standard Gauge Railway and extending in a south easterly direction to its terminus.

Public Plan: BG 34 (2) 16.11 (Perth).

2. Town of Kwinana (DOLA File 3832/1990, Closure No. K1070). All that portion of Mandogalup Road shown coloured blue on Crown Survey Diagram 90172.

Public Plan: BG 33 (10) 3.8.

3. Shire of Bridgetown-Greenbushes (DOLA File No. 1991/1989, Closure B1320).

All that portion of Giblett Bolton Road (Road No. 6572) shown bordered blue on Crown Survey Plan 17787.

Public Plan: Yerraminnup N.W. (25).

4. Shire of Mundaring (DOLA File No. 1238/1974, Closure No. M1341).

All that portion of Ash Road contained within Chidlow Lot 357 (Reserve 32482) comprised in Crown Survey Plan 17465.

Public Plan: BG 34 (2) 37.35, 38.35 (Perth).

A. A. SKINNER, Chief Executive, Department of Land Administration.

LB401

LOCAL GOVERNMENT ACT 1960

DECLARATION OF PUBLIC STREETS

Orders of the Minister for Lands made under Section 288

At the request of the local governments nominated each piece of land specified in the Schedule are now declared to be absolutely dedicated as a public street.

Schedule

1. Shire of Swan (DOLA File 2930/1982) Road No. 18538 (Whittome Street).

The whole of Whittome Street as delineated and coloured pink on Office of Titles Plan 8632. (Extension) The whole of the Right of Way as delineated and coloured brown on Office of Titles Diagram 33381.

Public Plan: BG 34 (2) 22.34.

2. City of Perth (DOLA File 2191/1992) Road No. 18539. All that portion of Right of Way as delineated and coloured brown on Office of Titles Diagram 3110.

Public Plan: BG 34 (2) 13.26

A. A. SKINNER, Chief Executive, Department of Land Administration.

LB701

File No. 1093/1988 Ex. Co. No. 0004

PUBLIC WORKS ACT 1902

LAND RESUMPTION

East Perth Redevelopment Scheme

Notice is hereby given, and it is hereby declared, that the several pieces or parcels of land described in the Schedule hereto, being all in the Perth District have, in pursuance of the written approval and consent of His Excellency the Governor, acting by and with the advice of the Executive Council, dated the 5th day of January 1993, been set apart, taken or resumed for the purpose of the following public work, namely: East Perth Redevelopment Scheme.

And further notice is hereby given that the said pieces or parcels of land so set apart, taken, or resumed are marked off and more particularly described on Plans L.A., W.A. 955, 965 and 957 which may be inspected at the Department of Land Administration, Perth. The additional information contained in the Schedule after the land descriptions is to define locality only and in no way

derogates from the Transfer of Land Act description. And it is hereby directed that the said lands shall vest in East Perth Redevelopment Authority for an estate in fee simple in possession for the public work herein expressed, freed and discharged from all trusts, mortgages, charges, obligations, estates, interests, rights-of-way or other easements whatsoever.

Schedule

No. on Plan L.A., W.A. No.	Owner or Reputed Owner	Occupier or Reputed Occupier	Description	Area (Approx)
955 965	City of Perth	City of Perth	(Firstly) Portion of each of Perth Town Lots E89 and E90 and being part of the land on Diagram 9169; (Secondly) Perth Lot 724; (Thirdly) Por- tion of Perth Suburban Lot f being the whole of the land contained in Certificate of Title Volume 1585 Folio 284.	6.4072 ha
957	City of Perth	City of Perth	Portion of Perth Suburban Lot e and being the whole of the land contained in Certificate of Title Volume 1156 Folio 360.	7932 m ²

Certified correct this 24th day of December 1992.

DAVID SMITH, Minister for Lands.

Dated this 5th day of January 1993.

FRANCIS BURT, Governor in Executive Council.

LB702

File No. 2557/1989. Ex. Co. No. 2244.

PUBLIC WORKS ACT 1902

LAND RESUMPTION

Road Widening-Crossman Road-Road No. 688-Shire of Boddington

Notice is hereby given, and it is hereby declared, that pursuant to a resolution of the Shire of Boddington passed at a meeting of the Council held on or about 20 May 1992 the several pieces or parcels of land described in the Schedule hereto, being all in the Williams District have, in pursuance of the written approval and consent of His Excellency the Governor, acting by and with the advice of the Executive Council, dated the 10th day of December 1992, been set apart, taken or resumed for the purpose of the following public work, namely: Road Widening—Crossman Road—Road No. 688—Shire of Boddington.

And further notice is hereby given that the said pieces or parcels of land so set apart, taken, or resumed are marked off and more particularly described on Department of Land Administration Diagram 90576 which may be inspected at the Department of Land Administration, Perth. The additional information contained in the Schedule after the land descriptions is to define locality only and in no way derogates from the Transfer of Land Act description. And it is hereby directed that the said lands shall vest in Her Majesty for an estate in fee simple in possession for the public work herein expressed, freed and discharged from all trusts, mortgages, charges, obligations, estates, interests, rights-of-way or other easements whatsoever.

Schedule

Owner or Reputed Owner	Occupier or Reputed Occupier	Description	Area (approx.)
Kenneth William Austic and Wendy Kathleen Austic	K. W. and W. K. Austic	Portion of Williams Location 5339 being part of the Land contained in Certificate of Title Volume 1594 Folio 293	9 580 m ²

Certified correct this 19th day of November 1992.

DAVID SMITH, Minister for Lands.

Dated this 10th day of December 1992.

FRANCIS BURT, Governor in Executive Council.

LB703

File No. 1250/1970. Ex. Co. No. 2246.

LOCAL GOVERNMENT ACT 1960 PUBLIC WORKS ACT 1902

LAND RESUMPTION

Road Deviation and Road Extension-Geraldine Road-Shire of Northampton

Notice is hereby given, and it is hereby declared, that pursuant to a resolution of the Shire of Northampton passed at a meeting of the Council held on or about 27 August 1987 the several pieces or parcels of land described in the Schedule hereto, being all in the Murchison District have, in pursuance of the written approval and consent of His Excellency the Governor, acting by and with the advice of the Executive Council, dated the 10th day of December 1992, been set apart, taken or resumed for the purpose of the following public work, namely: Road Deviation and Road Extension—Geraldine Road—Shire of Northampton.

And further notice is hereby given that the said pieces or parcels of land so set apart, taken, or resumed are marked off and more particularly described on Department of Land Administration Plan 17158 which may be inspected at the Department of Land Administration, Perth. The additional information contained in the Schedule after the land descriptions is to define locality only and in no way derogates from the Transfer of Land Act description. And it is hereby directed that the said lands shall vest in Her Majesty for the public work herein expressed, freed and discharged from all trusts, mortgages, charges, obligations, estates, interests, rights-of-way or other easements whatsoever.

Schedule

Owner or Reputed Owner	Occupier or Reputed Occupier	Description	Area (approx.)
Crown	Crown	Portion of Murchison Location 247 set aside as part of Reserve 1474 for the purpose of "Water for Travellers"	16.5234 ha
Crown	Crown	Portion of Murchison Location 131 set aside as part of Reserve 14851 for the purpose of "Travellers and Stock"	8.8519 ha

Certified correct this 17th day of November 1992.

DAVID SMITH, Minister for Lands.

Dated this 10th day of December 1992.

FRANCIS BURT, Governor in Executive Council.

LB704

File No. 1250/1970 Ex. Co. No. 2246

LOCAL GOVERNMENT ACT 1960 PUBLIC WORKS ACT 1902

LAND RESUMPTION

Road Deviation, Road Extension and Road Widening—Geraldine Road—Shire of Northampton Notice is hereby given, and it is hereby declared, that pursuant to a resolution of the Shire of Northampton passed at a meeting of the Council held on or about August 27, 1987 the several pieces or parcels of land described in the Schedule hereto, being all in the Murchison District have, in pursuance of the written approval and consent of His Excellency the Governor, acting by and with the advice of the Executive Council, dated the 10th day of December 1992, been set apart, taken or resumed for the purpose of the following public work, namely: Road Deviation, Road Extension and Road Widening—Geraldine Road—Shire of Northampton.

And further notice is hereby given that the said pieces or parcels of land so set apart, taken, or resumed are marked off and more particularly described on Department of Land Administration Plan 17158 and Diagram 90756 which may be inspected at the Department of Land Administration, Perth. The additional information contained in the Schedule after the land descriptions is to define locality only and in no way derogates from the Transfer of Land Act description. And it is hereby directed that the said lands shall vest in Her Majesty for an estate in fee simple in possession for the public work herein expressed, freed and discharged from all trusts, mortgages, charges, obligations, estates, interests, rights-of-way or other easements whatsoever.

Schedule

Owner or Reputed Owner	Occupier or Reputed Occupier	Description	Area (approx.)
Reuben Walter Francis Starling and Patricia Anne Starling	R. W. F. and P. A. Starling	Portion of Murchison Locations 106 and 107 being part of the land contained in Certificate of Title Volume 1546 Folio 572.	from Location
Eric Hans Heinsen	E. H. Heinsen	Portion of Murchison Location 7 being part of the Land contained in Certificate of Title Volume 1239 Folio 100.	
Caroline Elizabeth Staite and Brian Edward Staite	C. E. and B. E. Staite	Portion of Murchison Location 9 contained in Memorial 28-419.	4.6329 ha on Plan 17158 and 2.1359 ha on Diagram 90756

Certified correct this 17th day of November 1992.

DAVID SMITH, Minister for Lands.

Dated this 10th day of December 1992.

FRANCIS BURT, Governor in Executive Council.

Road Dedication

It is hereby notified that the Minister for Lands has approved, pursuant to section 288 of the Local Government Act, the dedication as public street the roads in the various Municipalities as described in the abovementioned resumption notices.

By Order of the Minister for Lands.

Dated this 11th day of January 1993.

A. A. SKINNER, Chief Executive.

LOCAL GOVERNMENT

LG401

TOWN PLANNING AND DEVELOPMENT ACT 1928

ADVERTISEMENT OF RESOLUTION DECIDING TO PREPARE A TOWN PLANNING SCHEME

Shire of Busselton

District Town Planning Scheme 1993

Notice is hereby given that the Busselton Shire Council of Southern Drive, Busselton on the 25 November 1992 passed on the following Resolution—

Resolved that the Council, in pursuance of Section 7 of the Town Planning and Development Act 1928, prepare the above Town Planning Scheme with reference to an area situated wholly within the Shire of Busselton and enclosed within the inner edge of the broken black border on a plan now produced to the Council and marked and certified by the Shire Clerk under his hand dated 25 November 1992 as "Scheme Area Map".

Dated this 12th day of January 1993.

LG402

BUSH FIRES ACT 1954

Shire of Pingelly

On the nomination of the Shires below, the following appointments as dual Fire Control Officers are hereby notified for public information—

Brookton-R. Huddleston, B. Hobbs, R. Walters, N. Turner, L. Eyre, G. Bassett.

Corrigin-G. S. Cyprian, K. E. McPharlin.

Cuballing-I. L. Watts, B. Weatherhead.

Wickepin-A. Coxon, C. Simpson.

All previous appointments of dual Fire Control Officers are hereby cancelled.

N. MITCHELL, Shire Clerk.

LG403

SHIRE OF LAVERTON

Acting Shire Clerk

It is hereby notified for public information that Mr John Frederick Polmear, has been appointed Acting Shire Clerk from 11 January 1993 until a new Shire Clerk has been appointed.

LG404

DOG ACT 1976

Shire of Laverton

It is hereby notified for public information that the following persons are authorised Registration Officers under the provision of the Dog Act 1976—

John Frederick Polmear Kay Lesley Crooks Melanie June Williams

All previous appointments are hereby cancelled.

LG405

SHIRE OF LAVERTON

It is hereby notified for public information that the Shire of Laverton has appointed-

John Frederick Polmear Walter Vlado Turansky

an authorised officer under the provisions of the Bush Fires Act

a Poundkeeper and Ranger under section 449 of the Local Government Act

an authorised person under section 29 of the Dog Act

an authorised person under the by-laws relating to Control of Hawkers

an authorised person under the by-laws relating to the Parking of Vehicles

an authorised person under the by-laws relating to the Removal/Disposal of Obstructing Vehicles or Animals

an authorised officer under the provisions of the Litter Act.

J. F. POLMEAR, Acting Shire Clerk.

LG406

LOCAL GOVERNMENT ACT 1960

FORM No. 30

Esperance Shire Council
Sale of Land for Rates
(Section 584)

Notice is hereby given that default in the payment of rates for a period of not less than three years having occurred, the Esperance Shire Council, acting under the powers conferred by subsection C of Division 6 of Part XXV of the Local Government Act 1960, will offer for sale, by Public Auction, at the Esperance Civic Centre Reception Room on the 12th day of February 1993, at 11.30 am the pieces of land specified in the Schedule hereto.

R. T. SCOBLE, Shire Clerk.

Schedule

Description of Land and Lot or Location Number; Plan or Diagram Number; Title Reference; Area; Street; Description of improvements if any; Name of Registered Proprietor; Name of other persons appearing to have an interest; Rates outstanding; Other Charges due on the Land.

Portion of Esperance Location 93 Lot 80; 2275; Vol. 1508 Folio 077; 680 m²; Princess; Vacant Land; John Joseph Raymond Manford; Nil; \$547.45; —.

Portion of Esperance Location 59 Lot 105; 3117; Vol. 487 Folio 47; 660.14 m²; Stewart; Vacant Land; Evelyn Myrtle Agnes Haglund; Nil; \$668.23; —.

Portion of Esperance Location 59 Lot 106; 3117; Vol. 487 Folio 47; 607.03 m²; Stewart; Vacant Land; Evelyn Myrtle Agnes Haglund; Nil; \$668.23; —.

LG901

LOCAL GOVERNMENT ACT 1960

Shire of Sandstone

NOTICE OF INTENTION TO BORROW

Proposed Loan No. 21—\$150 000

Pursuant to Section 610 of the Local Government Act 1960, the Shire of Sandstone hereby gives notice that it proposes to borrow money by the sale of a single debenture on the following terms for the following purpose—

\$150 000 for a term of five (5) years repayable at the Office of the Council by ten (10) equal half-yearly instalments of principal and interest.

Purpose: Purchase of Road Plant.

Plans, specifications and estimate of costs as required by Section 609 of the Act are available for inspection at the Office of the Council for thirty five (35) days following publication of this Notice. Dated this 12th day of January 1993.

V. M. ATKINSON, President. J. M. RIPEPI, Shire Clerk.

Main Roads

MA401

PUBLIC WORKS ACT 1902

Sale of Land

MRWA 41-137-10VB.

Notice is hereby given that his Excellency the Governor has authorised under section 29 (7) (a) (ii) of the Public Works Act 1902, the sale by public auction or private contract of the land hereunder described, such land being no longer required for the work for which it was acquired.

Land

Portion of each of Perthshire Locations Au and Aq and being part of the land on Diagram 22086 and being the whole of the land contained in Certificate of Title Volume 1936 Folio 999 as is more particularly delineated and shown as Area A and Area B and coloured green on Plan MRWA 92-133 (Scarborough Beach Road, Glendalough).

Dated this 13th day of January 1993.

MA402

PUBLIC WORKS ACT 1902

Sale of Land

MRWA 41-60-121.

Notice is hereby given that His Excellency the Governor has authorised under section 29 (7) (a) (ii) of the Public Works Act 1902, the sale by public auction or private contract of the land hereunder described, such land being no longer required for the work for which it was acquired.

Land

Portion of Canning Location 8 and being part of Lot 40 on Plan 2728 and being part of the land comprised in Certificate of Title Volume 1420 Folio 455 as is more particularly shown delineated and coloured green on Plan MRWA 92-132 (Ladywell Street, Gosnells).

Dated this 13th day of January 1993.

D. R. WARNER, Director Corporate Services.

MA403

PUBLIC WORKS ACT 1902

Sale of Land

MRWA 10-728.

Notice is hereby given that His Excellency the Governor has authorised under section 29 (7) (a) (ii) of the Public Works Act 1902 the sale by public auction or private contract of the land hereunder described, such land being no longer required for the work for which it was acquired.

Land

Portion of Leschenault Location 6 and being Lot 654 on Plan 8658 and being the whole of the land comprised in Certificate of Title Volume 41 Folio 288A.

Dated this 13th day of January 1993.

D. R. WARNER, Director Corporate Services.

MA501

File No. MR 90-2080V2. Ex. Co. No. 1885.

PUBLIC WORKS ACT 1902

LAND RESUMPTION

Reid Highway (9.48-14.00 SLK)

Notice is hereby given, and it is hereby declared, that the several pieces or parcels of land described in the Schedule hereto, being all in the Stirling and Swan Districts have, in pursuance of the written approval and consent the Deputy of the Lieutenant-Governor and Administrator, acting by and with the advice of the Executive Council, dated the 13th day of October 1992, been set apart, taken or resumed for the purposes of the following public work, namely—Reid Highway—City of Stirling and Shire of Swan.

And further notice is hereby given that the said pieces or parcels of land so set apart, taken or resumed are marked off and more particularly described on the Plans specified in the Schedule, which may be inspected at Main Roads, Waterloo Crescent East Perth. The additional information contained in the Schedule after the land descriptions is to define locality only and in no way derogates from the Transfer of Land Act description.

And it is hereby directed that the said lands shall vest in Her Majesty for an estate in fee simple in possession for the public work herein expressed, freed and discharged from all trusts, mortgages, charges, obligations, estates, interests, rights-of-way, or other easements whatsoever.

Schedule

Plan MR No.	Owner or Reputed Owner	Occupier or Reputed Occupier	Description	Area
92-49	Crown	Crown	Portion of Swan Location L and being part of the land shown as Barcoo Road and Marloo Road on Plan 1701 now comprised in Plan 18011 and being part of the land contained in Certificate of Title Volume 315 Folio 67.	1 867 m ²
92-50	Crown	Crown	That portion of road reserve now comprised in Plan 18012.	851 m ²
92-51	Crown	Crown	That portion of Agett Road now comprised in Plan 18012.	$2~377~\mathrm{m}^2$
92-52	Crown	Crown	That portion of Camboon Road now comprised in Plan 18012.	4 096 m ²
92-53	Crown	Crown	That portion of Malaga Road now comprised in Plan 18014.	2 212 m ²
92-54	Crown	Crown	That portion of Maritana Road and Glyde Avenue now comprised in Plan 18014.	$3~965~\mathrm{m}^2$
92-55	Crown	Crown	That portion of Della Road now comprised in Plan 18014.	4 438 m ²

Certified correct this 13th day of October 1992.

PAM BEGGS, Minister for Transport.

Dated this 13th day of October 1992.

W. P. PIDGEON, Deputy of the Lieutenant-Governor and Administrator in Executive Council.

MINERALS AND ENERGY

MN401

PETROLEUM ACT 1967

INVITATION FOR APPLICATIONS FOR THE GRANT OF EXPLORATION PERMITS AND DRILLING RESERVATIONS UNDER SECTION 30(1) AND 43A OF THE ACT

Applications are invited for the grant of exploration permits and drilling reservations within Western Australia's sedimentary basins and will be received up until 4.00 p.m. on 5 March 1993.

Any areas not taken up from this invitation will be regazetted.

Each application for an exploration permit should comprise single area of contiguous blocks of the applicant's choice. While the Act allows that a maximum of 200 blocks may be applied for in a single application, only applications that propose work programs relative to the whole of the area applied for, shall be considered.

Each application for a drilling reservation shall comprise a block or a contiguous group of blocks containing potential sites of petroleum deposits. A drilling reservation carries a minimum commitment to drill a well within 12 months of being granted.

Not included in this invitation are blocks which, at the time of this notice being published:

- are the subject of exploration permits, production licence or applications therefor;
- are capable of being the subject of an invitation under Section 33 of the Act (surrendered etc licence and location blocks);
- cover offshore islands.

Plans of 1:1 000 000 series showing the areas available for application are available from the Public Counter located on the first floor of the Department of Minerals and Energy.

Applications for exploration permits are to be made in accordance with Section 31 of the Act, submitted in duplicate and be accompanied by—

(a) Details of-

- (i) the blocks comprising the application by reference of the numbers of the blocks as shown on the Department's 1:1 000 000 series map sheets and by a plan delineating those blocks:
- (ii) the applicant's assessment of the petroleum potential of the area, including a geological and geophysical review and technical assessment of the area, and the concepts underlying the proposed exploration program;
- (iii) the minimum work program proposed for each of the five years, specifying the number of wells to be drilled, the line kilometres of seismic survey to be carried out and the estimated expenditure. Wells referred to in the work program should not include development wells (the AAPG well classification scheme will be the basis of identification).

(b) Particulars of-

- (i) the technical qualifications of the applicant and of its employees;
- (ii) the technical advice available to the applicant;
- (iii) the financial resources available to the applicant, including evidence of the applicant's ability to fund the work program proposed, and a copy of the latest annual report for each applicant company;
- (iv) where relevant, the viability of the consortium lodging the application, including evidence that a satisfactory settlement has been, or can be, reached on a Joint Operating Agreement (a copy of a Heads of Agreement dealing will generally suffice);
- (v) the percentage participating interest of each party to the application; and
- (vi) a single address for service of notices in respect of the application.
- (c) A fee of \$3,000 (non-refundable) made payable to the Department of Minerals and Energy through an Australian bank or by bank cheque.
- (d) Such other information as the applicant wishes to be taken into account in consideration of the application.

Consideration of an application for the grant of a permit shall take into account the adequacy of the work program for each of the five years of the permit term and the applicant's technical and financial ability to undertake the work. The prior purchase of any speculative or contractor seismic data relevant to the area applied for will be taken into favourable account when considering the adequacy of the work program.

The successful applicant will be required to fulfill the minimum commitment for the first two years without variation. This is known as the firm commitment phase, however, the balance of the program may be re-negotiated based on or taking into consideration the results of prior exploration.

Applications for drilling reservations are to be made in accordance with Section 43B of the Act and shall be submitted in duplicate and be accompanied by—

(a) Details of-

- (i) the block(s) comprising the application by reference to the number(s) of the block(s) as shown on the Department's 1:1 000 000 series map sheets and by a plan delineating the block(s);
- (ii) the applicants proposal for the drilling of a well or wells and other work in respect of the block(s) in the application;
- (iii) a statement as to size and configuration of the potential petroleum deposit(s) and a geological prognosis of the well(s);
- (iv) a statement as to an approximate time for the completion of the well(s).

(b) Particulars of-

- (i) the technical qualifications of the applicant and of its employees;
- (ii) the technical advice available to the applicant;
- (iii) the financial resources available to the applicant, including evidence of the applicant's ability to fund the work programme proposed, and a copy of the latest annual report for each applicant company;
- (iv) where relevant, the viability of the consortium lodging the application, including evidence that a satisfactory settlement has been, or can be, reached on a Joint Operating Agreement (a copy of a Heads of Agreement dealing will generally suffice);
- (v) the percentage participating interest of each party to the application; and
- (vi) a single address for service of notices in respect of the application.
- (c) A fee of \$3 000 (non-refundable) made payable to the Department of Minerals and Energy through an Australian bank or by bank cheque.
- (d) Such other information as the applicant wishes to be taken into account in consideration of the application.

Consideration of an application for the grant of a drilling reservation shall take into account the adequacy of the applicant's assessment of the potential petroleum deposit, the well prognosis and its ability both technically and financially to undertake the work.

In situations where a drilling reservation application may be within an area also the subject of an exploration permit application the award will be on the basis of which application offers the most definitive assessment of a petroleum resource. Should such a decision result in a drilling reservation being awarded, the balance of the area (the blocks not the subject of the drilling reservation) may be offered to the applicant for the exploration permit.

When selecting an area of interest in preparation for an application, consideration should be given to the likelihood of other land uses within that area, particularly land the subject of nature reserves or other areas of conservation value. While the occurrence of such land does not necessarily preclude the grant of a title or petroleum operations being conducted, environmental assessment will be necessary.

Applications made on the approved form are to be addressed to-

The Director Petroleum Division Department of Minerals and Energy Level 3, Mineral House, 100 Plain Street East Perth W.A. 6004 Tel: (09) 222 3291

Enquiries concerning the availability of the relevant basic exploration data should be addressed as

(a) For microfilm data information to-The Librarian Geological Survey Division Department of Minerals and Energy Mineral House, 100 Plain Street EAST PERTH W.A. 6004 Tel: (09) 222 3165

Fax: (09) 222 3633

Fax: (09) 222 3515

- (b) For full scale data to-
 - (i) Petroleum Information Energy Services 180 Stirling Highway CLAREMONT WA 6010 Tel: (09) 389 8499 Fax: (09) 389 8243
 - (ii) Advanced Reprographic Services 1321 Hay Street WEST PERTH WA 6005 Tel: (09) 322 2933

Fax: (09) 481 5911

MN402

MINING ACT 1978

Notice of Cancellation of Exemption of Crown Land

Pursuant to section 19 (1) (b) of the Mining Act 1978, I hereby cancel the Instrument of Exemption dated 29 January 1989 and published in the Government Gazette dated 3 February 1989, such area described hereunder and situated north east of Koolyanobbing in the Coolgardie Mineral Field now being subject to Divisions 1 to 5 of Part IV of the Mining Act 1978.

Commencing at the intersection of latitude 30°22'40" (AMG) south and longitude 120°8'45" (AMG) east, thence 2 240 metres east, 2 240 metres south, 2 240 metres west, and 2 240 metres north back to starting point.

Area: 5 km²

Public Plan: Nearanging 1:100 000

Dated this 9th day of January 1993.

MN403

MINING ACT 1978

Notice of Intention to Forfeit

Department of Minerals and Energy, Perth WA 6000.

In accordance with Regulation 50 (b) of the Mining Act 1978, notice is hereby given that unless the rent due on the undermentioned leases and licences is paid on or before 22 January 1993, it is the intention of the Hon Minister for Mines under the provisions of sections 97 (1) and 96A (1) of the Mining Act 1978, to forfeit such covenant, viz, non-payment of rent.

D. R. KELLY, Director General.

Number; Holder; Mineral Field.

Exploration Licences

09/498; Ford, Terrance Sydney, Tecan Pty Ltd; Gascoyne. 15/235; Stout Holdings Pty Ltd; Coolgardie.

28/426; Quicksilver Resources NL; N.E. Coolgardie. 47/553; Foulkes-Taylor, Raymond John; Pilbara. 51/141; Atkins, Colin Ross; Murchison.

51/142; Atkins, Colin Ross; Murchison. 51/143; Atkins, Colin Ross; Murchison. 51/238; Glendich, Arthur, Glendich, Maryanne; Murchison.

69/283; Fraser Range Granite; Warburton. 69/284; Growth Resources NL; Warburton.

70/1015; Thornton, Robert Jeffery, Goldhill Corporation Pty Ltd; South West.

Mining Leases

08/83; Pinniger, William Hamilton; Ashburton.

08/110; Forrester, Mark Bowman; Ashburton. 15/402; Eltin Minerals Pty Ltd; Coolgardie.

15/444; Stillman, William James; Coolgardie.

15/596; Eltin Minerals Pty Ltd; Coolgardie. 16/176; Deadman, Brett William; Coolgardie.

20/31; Rose, Frederic Raymond; Murchison.

26/366; Bierberg, William Gene; East Coolgardie. 28/82; Poseidon Exploration Ltd; N.E. Coolgardie. 30/13; Barrack Exploration Pty Ltd; North Coolgardie.

31/78; European Pacific Resources Pty Ltd; North Coolgardie.

31/79; European Pacific Resources Pty Ltd; North Coolgardie.

45/397; Pilgan Mining Pty Ltd; Pilbara. 51/134; Fisher, Darryl; Murchison. 57/183; Meekal Pty Ltd; East Murchison.

59/8; Isbister, Robert Patterson, Ladyman, Christopher Robin, Ladyman, Wavely Hester, Lanigan, Thomas; Yalgoo.

59/20; Inco Australasia Ltd; Yalgoo.

59/131; Grossman, Arnold William; Yalgoo. 63/154; Hillerman, William Patrick, Sime, Antonia Kathleen, Sime, Kenneth Andrew, Wandel, Neil Jeffrey; Dundas.

70/246; Ardler, Ian Ross, Green, Keith Langlauis, Green, Pearl McKinnon; South West.

70/416; Duffy, Bernard James, Duffy, Raymond Allen; South West.

77/164; Gasgoyne Gold Mines NL, Orion Resources NL; Yilgarn.

77/166; Carnicelli, Eric Bernard; Yilgarn.

77/292; Crook, Donald Robin, Edson, Gordon Keith, Milne, Harry William; Yilgarn.

80/156; Spargo, Paul Anthony; Kimberley.

MN404

MINING ACT 1978

Department of Minerals and Energy, Perth WA 6000.

I hereby declare in accordance with the provisions of section 96A (1) and 97 (1) of the Mining Act 1978 that the undermentioned mining tenements are forteited for breach of covenant viz; non-payment of rent.

GORDON HILL, Minister for Mines.

Schedule "A"

Number; Holder; Mineral Field.

Exploration Licences

04/235; Eon Metals NL; West Kimberley

08/467; Golden Bounty Resources NL; Ashburton.

28/436; Monacan Nominees Pty Ltd; North East Coolgardie. 37/219; Sisson, Norman Frank; Mt Margaret.

38/342; Sullivan, Donald Anthony-Sullivan, James Noel-Sullivan, Mervyn Ross-Sullivan, Peter Ross; Mt Margaret.

45/1019; Mount Bennett Resources NL; Pilbara.

47/547; Lee, Darren; Pilbara.

51/306; Moses, Eric Raymond; Murchison. 52/542; Giralia Resources NL; Peak Hill.

59/301; Capricorn Resources Australia NL; Yalgoo. 77/403; Capricorn Resources Australia NL; Yilgarn.

Mining Leases

24/60; Mullavey, Terrance Patrick; Broad Arrow.

38/240; Tezlyn Mining NL; Mt Margaret. 39/153; Sian Holdings Pty Ltd; Mt Margaret.

51/401; Norgold Ltd; Murchison.

52/216; Armfield, Ross Wilson-Bennett, John-RSN Nominees Pty Ltd; Peak Hill.

MN405

MINING ACT 1978

NOTICE OF CANCELLATION OF EXEMPTION OF CROWN LAND

Pursuant to section 19 (1) (b) of the Mining Act 1978 I hereby cancel the Exemption relating to a release of areas in the Pilbara contained within former Ministerial Temporary Reserve at Chichester Range, Mindy Mindy and Painkiller Bore and published in the Government Gazette on 12 June 1992.

Dated at Perth this 2nd day of January 1993.

GORDON HILL, Minister for Mines.

MN406

Commonwealth of Australia

PETROLEUM (SUBMERGED LANDS) ACT 1967

Section 37 (1)

Declaration of Location

I, Ian Fraser, Director of the Petroleum Division in the Department of Minerals and Energy for the State of Western Australia being the officer for the time being, which holds certain powers and functions of the Commonwealth-Western Australia Offshore Petroleum Joint Authority in respect of the area specified as being adjacent to the State of Western Australia by virtue of an instrument of delegation dated 25 September 1991 and published in the Government Gazette of Western Australia on 18 October 1991, do by the publication of this instrument in the Government Gazette, declare the following block to be a location for the purposes of Part III of the Act.

Hamersley Range

Field

Location

Block 1302

Outtrim

2SL/92-3

This block is the subject of Exploration Permit WA-155-P held by:

BHP Petroleum (Australia) Pty Ltd; and Ampol Exploration Limited

Dated at Perth on 13 January 1993.

OCCUPATIONAL HEALTH SAFETY AND WELFARE

OA401

OCCUPATIONAL HEALTH, SAFETY AND WELFARE ACT 1984 OCCUPATIONAL HEALTH, SAFETY AND WELFARE REGULATIONS 1988

EXEMPTION CERTIFICATE UNDER REGULATION 213

(No. 30 of 1992)

I. Neil Bartholomaeus, Commissioner for Occupational Health, Safety and Welfare hereby grant an exemption to A. Goninan & Co. Limited from the requirements of Regulation 507 (2) (c) of the Occupational Health, Safety and Welfare Regulations 1988 for the purpose of lifting a locomotive on and off a road transporter on 20 occasions only, to be on or before 31 December 1993 subject

- (i) the lift not exceeding 120 tonnes;
- (ii) the 4 x P & H Kobelco T500 cranes used for the lift to have a boom angle not less than 60° and a boom length not greater than 10.92 metres;
- (iii) no luffing or slewing during the lift;
- (iv) a certificated rigger controlling the lift; and
- (v) approved procedures for lifting a locomotive.

Dated this twenty fourth day of December 1992.

NEIL BARTHOLOMAEUS, Commissioner for Occupational Health, Safety and Welfare.

OA402

OCCUPATIONAL HEALTH, SAFETY AND WELFARE ACT 1984 INSTRUMENT OF DECLARATION

Made under section 4(3).

The Minister for Productivity and Labour Relations and the Minister for Mines hereby jointly declare that all of the provisions of the Occupational Health, Safety and Welfare Act 1984 and the Regulations under the Act, shall apply from the service of a copy of this instrument pursuant to Section 4 (4) of the Act until the completion of the work specified in Schedule 2 to this Instrument to, and in relation to the workplace specified in Schedule 1 hereto at which such work is being carried out.

Schedule 1 Workplace

Crushing and Screening Ore Handling Plant at the Yandicoogina Mine, Shire of E. Pilbara.

Schedule 2 Description of Work

Construction and installation of a tertiary crushing station, construction of an addition to the screening building and construction of associated conveyors as shown on drawings.

J2291, 2292, 2293 8325-CV4 -001

CV12 -001

CV13 -001

CV13A-001

CV14 -001

Dated this 24th day of December 1992.

YVONNE HENDERSON, Minister for Productivity and Labour Relations. GORDON HILL, Minister for Mines.

OA403

OCCUPATIONAL HEALTH, SAFETY AND WELFARE ACT 1984 INSTRUMENT OF DECLARATION

Made under section 4 (3).

The Minister for Productivity and Labour Relations and the Minister for Mines, hereby jointly declare that all of the provisions of the Occupational Health, Safety and Welfare Act 1984, and the Regulations made under the Act, shall apply from the service of a copy of this Instrument pursuant to section 4 (4) of the Act until the completion of the work specified in Schedule 2 to this Instrument to, and in relation to the workplace specified in Schedule 1 hereto at which such work is being carried out.

Schedule 1 Workplace

The areas outlined in orange on Drawing No. KBP-60/C-206 drawn by T.P.N. dated August 1992 of the Kanowna Belle Gold Mine's Kanowna Belle Project CIP Treatment Plant and associated facilities located approximately 20 kilometres East of Kalgoorlie.

Schedule 2 Description of Work

Construction work (as defined in the Regulations under the Act) on the construction site (as so defined) associated with the Stage I construction of the Kanowna Belle Treatment Plant and associated works and facilities, taking place in the areas outlined in orange on the plan referred to in Schedule 1 to this instrument described as follows—

The CIP/CIL Treatment Plant including Crushing, Reclaim, Grinding, Flotation, Leach and Adsorption Areas; Offices; Borefield; Powerline; Stormwater Diversion Drains and the Site Access Road.

Dated this 24th day of December 1992.

YVONNE HENDERSON, Minister for Productivity and Labour Relations.

GORDON HILL, Minister for Mines.

OA404

OCCUPATIONAL HEALTH, SAFETY AND WELFARE ACT 1984 INSTRUMENT OF DECLARATION

Made under section 4 (3).

The Minister for Productivity and Labour Relations and the Minister for Mines, hereby jointly declare that all of the provisions of the Occupational Health, Safety and Welfare Act 1984, and the Regulations under the Act, shall apply from the service of a copy of this Instrument pursuant to section 4 (4) of the Act until the completion of the workplace specified in Schedule 1 hereto at which such work is being carried out.

Schedule 1 Workplace

The areas outlined in green on Alcoa of Australia Ltd Drawing Number 92617-SK134 dated 13 November 1992 of the Alumina Leach Drying Project at the Pinjarra Refinery of Alcoa of Australia Ltd.

Schedule 2 Description of the Work

Construction work (as defined in the Regulations under the Act) on the construction site (as so defined) associated with the Alumina Leach Drying Project, including the erection of the new Building 54, electrical sub-stations and cable racks.

Dated this 24th day of December 1992.

YVONNE HENDERSON, Minister for Productivity and Labour Relations.

GORDON HILL, Minister for Mines.

OA405

OCCUPATIONAL HEALTH, SAFETY AND WELFARE ACT 1984 INSTRUMENT OF DECLARATION

Made under section 4 (3).

The Minister for Productivity and Labour Relations and the Minister for Mines, hereby jointly declare that all of the provisions of the Occupational Health, Safety and Welfare Act 1984, and the Regulations under the Act, shall apply from the service of a copy of this Instrument pursuant to section 4 (4) of the Act until the completion of the work specified in Schedule 2 to this Instrument to, and in relation to the workplace specified in Schedule 1 hereto at which such work is being carried out.

Schedule 1 Workplace

The areas outlined in yellow and numbered 1 to 7 inclusive on Drawing No. B1-4092-300-G-01 REV.A drawn by D. Ritchie in May 1992 submitted by Signet Engineering Pty Ltd of the Wiluna Sulphide Plant within the existing ore treatment plant of the Wiluna Gold Mine, Wiluna managed by Asarco Gold Pty Ltd.

Schedule 2 Description of Work

Construction work (as defined in the Regulations under the Act) on the construction site (as so defined) associated with the construction of a sulphide ore treatment plant within the existing ore treatment plant taking place in the areas outlined in yellow and numbered 1 to 7 on the plan referred to in Schedule 1 to this instrument described as follows—

Area 1—the addition of two cone (tertiary) crushers to crush fresh sulphide ore as well as the installation of conveyor CV10 and motor control centre (MCC) 3 (area 1A).

Area 2—the building of a new sulphide fine ore shed including conveyor CVII.

Area 3—the installation of a new rod mill in circuit with the larger of the two existing mills.

Area 4—the construction of a BIOX (bacterial oxidation) circuit consisting of six x 450 cubic metres BIOX leach tanks, neutralisation tanks, thickener, BIOX water tank, reagent grinding circuit as well as a blower house (area 4A) and motor control centre (MCC) 7 and 8 (area 4B).

Area 5—the installation of two additional 1200 kW generators in the existing power station to include a new day tank/lube tank waste oil facility (area 5A).

Area 6—the building of a new workshop.

Area 7—the modification of existing oxide leaching tanks for cyanidation of oxidised sulphide ore to include an extension to the existing motor control centre (MCC) 1 (area 7A).

Dated this 6th day of December 1992.

YVONNE HENDERSON, Minister for Productivity and Labour Relations.

GORDON HILL, Minister for Mines.

PLANNING AND URBAN DEVELOPMENT

PD501

TOWN PLANNING AND DEVELOPMENT ACT 1928

APPROVED TOWN PLANNING SCHEME AMENDMENT

City of Belmont

Town Planning Scheme No. 11—Amendment No. 37

Ref: 853-2-15-10, Pt. 37.

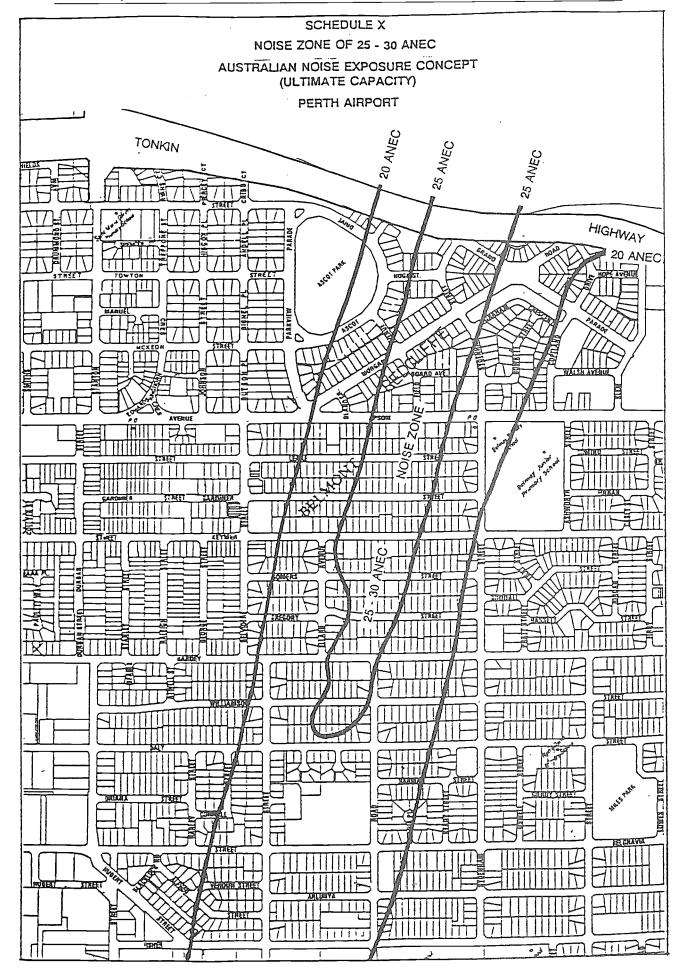
It is hereby notified for public information, in accordance with section 7 of the Town Planning and Development Act 1928 that the Hon Minister for Planning approved the City of Belmont Town Planning Scheme Amendment on 7 January 1993 for the purpose of—

- (A) Amending Clause 5.3.1 to read as follows—
 - 5.3.1 For the purpose of this Scheme "Residential Planning Codes" means the Residential Planning Codes set out in Appendix 2 to the Statement of Planning Policy No. 1, together with any amendments thereto.
- (B) Amending Clause 5.4 Residential Zones as follows-
 - (i) 5.4 Residential Zones
 - 5.4.1 Residential A Zone
 - 5.4.1.1 The purpose and intent of the "Residential A" Zone is to encourage a mix of single housing and medium density housing to encourage families to the district and increase the population.
 - 5.4.1.2 Council may require applications for the development of more than two grouped or multiple dwellings to be advertised in accordance with Clause 6.2 and the Council may require the application to be modified having regard to submissions received on the proposed development.
 - 5.4.1.3 (a) Except for the erection of a single house Council may refuse the development of grouped or multiple dwellings unless such housing is connected to a reticulated sewerage system.
 - (b) Where residential land abuts a regional road reserve, vehicular access to that road shall not be permitted for residential development other than for a single house, unless a vehicular access plan has been approved by the responsible authority(s).
 - 5.4.1.4 (a) All residential development apart from a single house or an existing development is required to be connected to a reticulated sewerage system.
 - (b) If no sewerage is available, development in excess of the single house is not permitted unless such development complies with the requirements of the Government Sewerage Policy.

5.4.1.5 Dual Code R20/R40

- (a) Notwithstanding the dual code of R20/R40, the R12.5 Code shall apply to those properties within or partly within the noise zone of 25-30 ANEC (Australian Noise Exposure Concept—Ultimate Capacity) for Perth Airport, as shown in Schedule X.
- (b) The Council shall decide the appropriate R Code between R20 and R40 of the Residential Planning codes for each street block or part thereof, the subject of the dual code R20/R40 taking into account relevant statements of planning policy adopted by Council pursuant to Clause 5.16.
- (ii) Deleting redundant Clauses 5.4.2 and 5.4.2.1.
- (C) Deleting from Table 1—Zoning Table the Use Class of "Attached House" and renumber accordingly.
- (D) Including under Schedule X a map entitled "Noise Zone of 25-30 ANEC (Australian Noise Exposure Concept—Ultimate Capacity) Perth Airport".
- (E) Amending the Scheme Maps by-
 - (i) Showing the 25-30 ANEC (Australian Noise Exposure Concept—Ultimate Capacity) noise zone and including the following notation—
 - "The R12.5 Code shall apply to development within the 25-30 ANEC Noise Zone—refer to Clause 5.4.1.5 (a) of the Scheme Text".
 - (ii) Designating all land within the Residential "A" zone coded R12.5/R25, R25 and R30 to be shown R20/R40.

P. P. PARKIN, Mayor. B. R. GENONI, Town Clerk.



PD502

TOWN PLANNING AND DEVELOPMENT ACT 1928

APPROVED TOWN PLANNING SCHEME AMENDMENTS

City of Canning

Town Planning Scheme No. 16-Amendment Nos. 592, 607 and 626.

Ref: 853-2-16-18, Pts. 592, 607 and 626.

It is hereby notified for public information, in accordance with section 7 of the Town Planning and Development Act 1928 that the Hon Minister for Planning approved the City of Canning Town Planning Scheme Amendments on January 7, 1993 for the purpose of—

Amendment No. 592

- A. Rezoning 1389 Albany Highway (Lot 16), Cannington, from "G.R. 4 (RESTRICTED)" to "Showroom/Warehouse", as depicted on the amending plan adopted by the Council on the 30th day of April, 1991; and
- B. By adding the following Serial 29 to Appendix 2 (Schedule of Special Zones) vide Clauses 19 and 20.

Serial	Lot No.	Location	Address	Additional Purpose for which the Premises may be used
29	16	Can. 95	1389 Albany Highway, Cannington.	Office

Amendment No. 607

Rezoning 11-13 Harrolyn Avenue (Lots 48 and 49), Riverton, from "SR 2" to "GR 4 (RESTRICT)" as depicted on the amending plan adopted by Council on the 27th day of August, 1991.

Amendment No. 626

Making the following text alteration:

Appendix 2 (Schedule of Special Zones)—delete the existing Serial No. 25, and substitute the following new Serial No. 65—

Serial No.	Lot No.	Location	Address	Additional Purpose for which the Premises may be used
65	101	Can. 25	38 Granville Way, Willetton	Health Centre for 4 General Practitioners and 2 Specialists at any one time, associated with a residence to be occupied by one of the General Practitioners.

M. S. LEKIAS, Mayor. I. F. KINNER, Town Clerk.

PD503

TOWN PLANNING AND DEVELOPMENT ACT 1928 APPROVED TOWN PLANNING SCHEME AMENDMENT

City of South Perth

Town Planning Scheme No. 5—Amendment No. 53

Ref: 853-2-11-7, Pt. 53.

It is hereby notified for public information, in accordance with Section 7 of the Town Planning and Development Act 1928 that the Hon Minister for Planning approved the City of South Perth Town Planning Scheme Amendment on 31 December 1992 for the purpose of—

- 1. Excising portions of Swan Location 39 being portion of Carey Street and portion of Broad Street each extending 37.20 metres in a north-easterly direction from the north-eastern alignment of Collins Street, from the Communication Reserves—Local Roads, including the southern 33.54 metres in the Residential-R zone with a density coding of R15 and the remainder in the Open Space Reserve—Park and Recreation.
- 2. Amending the Scheme Map accordingly.

P. CAMPBELL, Mayor. L. L. METCALF, Chief Executive.

PD504

TOWN PLANNING AND DEVELOPMENT ACT 1928 APPROVED TOWN PLANNING SCHEME AMENDMENT

Shire of Dandaragan

Town Planning Scheme No. 6—Amendment No. 7

Ref: 853-3-6-7, Pt. 7.

It is hereby notified for public information, in accordance with section 7 of the Town Planning and Development Act 1928 that the Hon Minister for Planning approved the Shire of Dandaragan Town Planning Scheme Amendment on January 7, 1993 for the purpose of adding a new clause 6.11 to read as follows—

- " 6.11 Power to Make Policies
 - 6.11.1 In order to achieve the objectives of the Scheme, the Council may make town planning scheme policies relating to parts or all of the scheme area and relating to one or more of the aspects of the control of development.
 - 6.11.2 A town planning scheme policy shall become operative only after the following procedures have been completed—
 - (a) The Council having prepared and having resolved to adopt a draft town planning scheme policy, shall advertise a summary of the draft policy once a week for two consecutive weeks in a newspaper circulating in the area giving details of where the draft policy may be inspected and where, in what form, and during what period (being not less than 21 days) representations may be made to the Council.
 - (b) The Council shall review its draft town planning scheme policy in the light of any representations made and shall then decide to finally adopt the draft policy with or without amendment, or not proceed with the draft policy.
 - (c) Following final adoption of a town planning scheme policy, details thereof shall be advertised publicly and a copy kept with the Scheme documents for inspection during normal office hours.
 - 6.11.3 A town planning scheme policy may only be altered or rescinded by-
 - (a) Preparation and final adoption of a new policy pursuant to this clause, specifically worded to supersede an existing policy.
 - (b) Publication of a formal notice of rescission by the Council twice in a newspaper circulating in the area.
 - 6.11.4 A town planning scheme policy shall not bind the Council in respect of any application for planning consent but the Council shall take into account the provisions of the policy and objectives which the policy was designed to achieve before making its decision. "

G. SNOOK, President.

B. GOLDING, Shire Clerk.

PD505

TOWN PLANNING AND DEVELOPMENT ACT 1928 APPROVED TOWN PLANNING SCHEME AMENDMENT

Shire of Dardanup

Town Planning Scheme No. 3—Amendment No. 42

Ref: 853-6-9-6, Pt. 42.

It is hereby notified for public information, in accordance with section 7 of the Town Planning and Development Act 1928 that the Hon Minister for Planning approved the Shire of Dardanup Town Planning Scheme Amendment on January 7, 1993 for the purpose of—

- (1) Rezoning Lot 121 of Wellington Location 27 Venn Road, Dardanup from "General Farming" to "Small Holdings".
- (2) Modifying Appendix VIII of the Scheme Text as follows-
 - " AREA

AREA 1: COPPLESTONE

Those portions of Wellington Locations 309, 293, 27, 617, BAA 314, 315 and Lot 121 of Wellington Location 27 shown on the Scheme Map.

Additional Requirements and Modifications to Provisions of the Scheme Text

- (1) Subdivision and Development criteria-
- (a) Minimum lot size 2.0 ha.
- (b) The established drainage system shall be maintained as constructed with any modifications requiring the written consent of Council.

- (c) The use of fibrous cement, metal sheeting or wooden pickets as boundary fencing material will not be permitted.
- (d) Subdivision of land within Area 1—Copplestone shall generally be in accordance with an Outline/Guide Subdivision Plan for the land as endorsed by the Shire President and Shire Clerk.
- (e) The minimum vertical clearance between the bottom of any leach drain and the highest known water table or bedrock shall be 2.0 metres.
- (f) As a condition of planning consent on lots created, Council shall require the planting and maintenance of thirty (30) native trees capable of growing to at least 3 metres in height on each lot. The planting shall be concentrated around the proposed buildings and between boundaries and the building setback line unless otherwise stipulated by Council.
- (g) Notwithstanding those provisions at Clause 3.14.1, no landowner shall cut, remove or otherwise destroy any tree unless consent is obtained from Council.
- (h) Before the subdivision of land hosting frontage to the Picton-Boyanup Road is recommended, the developer/landowner shall establish, to the satisfaction of the Council, a Vegetation Buffer Strip by the planting of indigenous species of trees capable of growing to a height of at least 3 metres.
- (i) The developer/landowner shall execute an agreement, to the satisfaction of the Council, for the maintenance of the Vegetation Buffer Strip for a period of 2 years.
- (j) No person shall cut, remove or otherwise destroy any tree or shrub within the Vegetation Buffer strip unless consent is obtained from Council.
- (2) Land Use Controls

As for the zoning table and the provisions of Clause 3.14.1 except that dog kennels will not be permitted. ".

L. D. HARRIS, President.
J. EYLES, Acting Shire Clerk.

PD601

METROPOLITAN REGION TOWN PLANNING SCHEME ACT 1959

METROPOLITAN REGION SCHEME—S.33A AMENDMENT

Approved Amendment

Ashfield Flats, Town of Bassendean

No.: 704/33A.

File: 833-2-13-4, Vol. 2.

The Hon Minister for Planning has approved, with modification, the abovementioned Amendment to the Metropolitan Region Scheme.

The Amendment, as shown on State Planning Commission Plan No. 4.0951/3 shall have effect as from the date of publication of this notice in the *Gazette*.

The Plan, as approved, can be viewed at-

- Department of Planning and Urban Development, 469-489 Wellington Street, Perth WA 6000.
- 2. J S Battye Library, Alexander Library Building, Cultural Centre, Francis Street, Northbridge WA 6000.
- Office of the Municipality of the Town of Bassendean, 48 Old Perth Road, Bassendean WA 6054.
 GORDON G. SMITH, Secretary.

POLICE

PE401

POLICE AUCTION

Under the provisions of the Police Act 1892-1982 unclaimed and stolen property will be sold by Public Auction at Kalgoorlie Police Station, Brookman Street, Kalgoorlie at approximately 9.30 am on February 13, 1993.

Auction to be conducted by Stanley Collins, Auctioneer.

B. BULL, Commissioner of Police.

PE402

POLICE AUCTION

Under the provisions of the Police Act 1892-1992 unclaimed stolen bicycles will be sold by public auction at the Department of State Services, State Supply Branch, Disposal Centre, 21 Pilbara Street, Welshpool, on Tuesday, 16th February 1993 at 9.00 am.

Auction to be conducted by Mr K. Treloar, Government Auctioneer.

B. BULL, Commissioner of Police.

PE403

POLICE AUCTION

Under the provisions of the Police Act 1892-1992 unclaimed found and stolen property will be sold by public auction at the Department of State Services, State Supply Branch, Disposal Centre, 21 Pilbara Street, Welshpool, on Thursday, 25th February 1993 at 9.00 am.

Auction to be conducted by Mr K. Treloar, Government Auctioneer.

B. BULL, Commissioner of Police.

PORT AUTHORITIES

PH401

GERALDTON PORT AUTHORITY

Applications to Lease Land

Applications are invited from persons or companies interested in leasing land from the Authority for fishing industry purposes.

Land vested in the Authority under the Geraldton Port Authority Act No. 10 of 1968 may be leased for any term not exceeding twenty one years, as yards or sites for—

- (a) shipbuilding, boatbuilding, storing of goods
- (b) the erection of workshops or foundries
- (c) other purposes connected with shipping.

Vacant land is available within Reserve 20606 off Willcock Drive and adjacent to the Geraldton Building Company.

Any enquiries concerning this land, contact Gavin Treasure on (099) 64 0533.

Applications close at 5 pm Wednesday, 20 January 1993 with-

L. W. Graham General Manager Geraldton Port Authority PO Box 1856 Geraldton WA 6530

No application will necessarily be accepted.

RACING AND GAMING

RA401

SUMMARY OF LIQUOR LICENSING APPLICATIONS

The following is a summary of applications received under the Liquor Licensing Act 1988, and required to be advertised. Any person wishing to obtain more details about any application, or about the objection process, should contact the Liquor Licensing Division, 1st Floor, Hyatt Centre, 87 Adelaide Terrace, Perth (telephone: 425 1888), or consult a solicitor or relevant industry organisation.

App. No.	Applicant	Nature of Application	Last Day for Objections
TRANSFEI	R OF LICENCE		
172	Fascine Developments P/L; R C Roberts and Fintein P/L	Application to transfer restaurant licence in respect of premises known as Quality Inn Carnarvon, and situated at 309 Robinson Street, Carnarvon from Quality Pacific Resorts Ltd.	21/1/93
173	Bronze Star P/L	Application to transfer liquor store licence in respect of premises known as Claremont Cellars, and situated at 10-12 Ashton Avenue, Graylands, from Berbar Pty Ltd.	21/1/93
174	N Ioannou and P Ioannou	Application to transfer hotel licence in respect of premises known as New Norcia Hotel, and situated at Great Northern Highway, New Norcia from C Cadman-Miles.	20/1/93

App. No.	Applicant	Nature of Application	Last Day for Objections
TRANSFEI	R OF LICENCE—continued		
175	Tani Holdings P/L	Application to transfer hotel licence in respect of premises known as John Barleycorn Hotel, and situated at Hillsborough Drive, Nollamara from D M Mewett.	22/1/93
176	G Lembo	Application to transfer liquor store licence in respect of premises known as Town and Country Liquor Store and Situated at 397 Guildford Road, Bayswater from Sable Accounting Services Pty Ltd.	22/1/93
NEW LICE	INCE		
129	Liquorland (Australia) P/L	Application for the grant of a liquor store licence in respect of premises to be known as Liquorland Woodvale and situated at cnr Whitfords Avenue and Trappers Drive, Woodvale.	5/2/93
130	Austie Nominees P/L	Application for the grant of a liquor store licence in respect of premises to be known as Liberty Liquors Malaga and situated at Shop 6, 1892 Beach Road, Malaga.	5/2/93

This notice is published under section 67 (5) of the Liquor Licensing Act 1988.

G. B. AVES, Director of Liquor Licensing.

WATER AUTHORITY

WA401

Water Authority of Western Australia

RIGHTS IN WATER AND IRRIGATION ACT 1914

NOTICE UNDER SECTION 13 OF THE ACT

(Regulation 14 (1))

The Applications in the following schedule have been received for a licence to divert, take and use water from the Warren-Donnelly Rivers System.

Any owner or occupier of land within 4.8 kilometres of the applicants land and contiguous to the watercourse may object to that application.

Objections should be sent to reach me at the-

Water Authority of WA PO Box 305 Bunbury WA 6230

Bullbury WA 6230

1

prior to the 29th of January, 1993 by certified mail.

K. BRADLEY, Acting/Regional Manager, South West Region, Water Authority of WA.

Schedule

Occupier	Postal Address	Description of Land
J. M. and S. E. Cukela	RMB 59, Manjimup WA 6258	Nelson Loc. 9588 and 9589 Mitchell- dean Road, Manjimup
L. and P. Murphy	PO Box 547, Manjimup WA 6258	, ,

TENDERS

ZT301

STATE SUPPLY COMMISSION

Tenders Invited

Tender forms and full particulars of the Schedule hereunder may be obtained on application at the State Supply Commission, 815 Hay Street, Perth, 6000.

TELEPHONE No. 222 8491 or 222 8241

FACSIMILE No. 321 7918

Date of Advertising	Schedule No.	Description	Date of Closing
			1993
Dec. 18, 1992	037A1992	Photographic Materials to various Government Departments for a one (1) year period with an option to extend for a further twelve (12) month period	Jan. 21
Dec. 18, 1992	202A1992	Primary Library Books (multiple copies) to the Ministry of Education for a one (1) year period with an option to extend for a further twelve (12) month period	Jan. 21
1993			
an. 15	036A1993	Supply and delivery of Drafting and Plan Printing Materials to various Government Departments for a one (1) year period with an option to extend for a further twelve (12) months	Feb. 4
an. 15	104A1993	Supply and delivery of Gas—Industrial, Domestic and Medical in Cylinders for a one (1) year period with an option to extend for Two (2) further twelve (12) month periods	Feb. 4
Jan. 15	307A1993	Supply and delivery of a Straight Blade Bulldozer with a Three (3) Tyre Ripper for Department of Conservation and Land Management	Feb. 4
an. 15	311A1993	Supply and delivery of VHF FM Radio Transceivers to the Department of Conservation and Land Management for a one (1) year period with an option to extend for two (2) further twelve (12) month periods	Feb. 4
an. 15	016A1993	Supply and delivery of Beverages for various Government Departments for a one (1) year period with an option to extend for two (2) further twelve (12) month	Feb. 11
an. 15	308A1993	periods	March
		For Service	
Dec. 18, 1992	142A1992	Inspection and Maintenance of Fire Equipment: Extinguishers, Hose Reels, Layflat Hoses and Hydrant outlets for various Government Departments for a one (1) year period with an option to extend for a further	_
Jan. 15	241A1993	one (1) year period	Jan. 21
		for Disability Services)	Feb. 4
Jan. 8	ITRI 7/92	Invitation to Register Interest Electronic Trading Services and Associated Support Activities for the Western Australian Public Sector Supply Environment	Feb. 11
Jan. 8	301A1993	For Sale Clark Michigan Loader 35B (MRWA 8376) (6QA 799) for	_
Jan. 8	302A1993	Main Roads, Welshpool	Jan. 28 Jan. 28
Jan. 8	303A1993	Chamberlain Rear End Loader R1250 (MRWA 3001) (XQF 683) for Main Roads, Welshpool	Jan. 28

STATE SUPPLY COMMISSION—continued Tenders Invited—continued

Date of Advertising	Schedule No.	Description	Date of Closing
1993			1993
Jan. 8	304A1993	1972 BHB Forklift TC 36C (MR 0433) (UQM 131) for Main Roads, Welshpool	Jan. 28
Jan. 8	305A1993	Surplus Scaffolding, Fans and Ducting from Department of Conservation and Land Management, Dwellingup.	Jan. 28
Jan. 8	306A1993	1988 Nissan Navara Dual Cab (6QS 117); 1989 Ford Falcon XF Utility (6QH 082); 1989 Ford Falcon Sedan (6QH 119); and 1989 Ford Falcon Sedan (6QH 118) for	5411. 2 6
		the Department of Agriculture, Kununurra	Jan. 28
Jan. 15	309A1993	Blaw Knox Road Widening Machine RW38 (MR 5827) (XQO 630)—Main Roads, Welshpool	Feb. 4
Jan. 15	310A1993	Broomwade Portable Air Compressor CV 125S (MR	reb. 4
5an. 10	010111000	0572)—Main Roads, Welshpool	Feb. 4

Tenders addressed to the Chairman, State Supply Commission, 815 Hay Street, Perth 6000 will be received for the abovementioned tenders until 10.00 am on the date of closing.

Tenders must be properly endorsed on envelopes otherwise they are liable to rejection. No tender necessarily accepted.

L. W. GRAHAM, Chairman, State Supply Commission.

ZT302

Accepted Tenders

Schedule No.	Particulars	Contractor	Rate
524A1992	Supply Construction, supply and free delivery of a Semi Trailer Mammography Screening Unit to a nominated desti- nation within a 20 km radius of Perth Central Business District	Osborne Motor Bodies	\$195 372.00
	Purchase and Re		
539A1992	1976 Hino Tip Truck EH100 (UQR 826)—Department of Agriculture, Kununurra	A. M. Anthony	\$3 700.00
540A1992	1988 Toyota Landcruiser 4WD Tray- back/Extended Cab (6QP 483)— Department of Agriculture, Kununurra	D. Pratchett	\$16 600.00
544A1992	1986 Mazda Cab Chassis with Van Body (6QI 600) (MRWA 9118)—Main Roads, Welshpool	Kenwick Vehicle Whole- salers P/L	\$4 791.00
545A1992	Item 1: 1988 Toyota Landcruiser Tray Body (6QR 569)	R. M. Simpson	\$16 550.00
	Item 2: 1988 Toyota Landcruiser Extended Cab (6QP 687)	Crosse Hulle P/L	\$15 250.00
	Item 3: 1988 Toyota Landcruiser Extended Cab (6QR 581)	Elgee Toyota	\$15 000.00
	Item 4: 1968 Massey Ferguson Tractor (135) (UQA 147)	G. Johns	\$1 509.00
	Item 5: Suzuki LT185 2WD All Terrain Vehicle—Unserviceable	Kununurra Earthmoving	\$415.00
	Agriculture Protection Board— Kununurra		

ZT501

MARINE AND HARBOURS

Tenders Invited

Contract No.	Project	Closing Date	Tender Document from	
E116	Bunbury—Casuarina Boat Harbour Boat Launching Facility Earth- works, Drainage, Roadworks and Revetments	9 February 1993	Administrative Assistant Technical Services.	

Tender documents available from Monday, 18 January 1993 on payment of a non-refundable deposit of \$15.00.

M. J. PAUL, Director, Technical Services.

Public Notices

ZZ201

TRUSTEES ACT 1962

STATUTORY NOTICE TO CREDITORS

Creditors and other persons having claims (to which section 63 of the Trustees Act 1962, and amendments thereto relate) in respect of the Estates of the undermentioned deceased persons, are required by the personal representatives of care of Messrs. Corser & Corser, 1st Floor, 256 Adelaide Terrace, Perth, to send particulars of their claims to them within one month from the date of publication of this notice at the expiration of which time the personal representatives may convey or distribute the assets having regard only to the claims of which they have then had notice—

Cearns, Ian Eldred Shepherd, late of 15 Bournville Street, Floreat Park, Solicitor died on 21st November 1992.

Easton, Penelope Ann, late of 6/173 Derby Road, Shenton Park, Solicitor, died on 9th November 1992

Wallis, Leonard Charles, late of 9 Shady Glen, Edgewater, Retired Chartered Accountant, died on 24th December 1992.

Dated this 7th day of January 1993.

CORSER & CORSER.

ZZ202

PUBLIC TRUSTEE ACT 1941

Notice is hereby given that pursuant to section 14 of the Public Trustee Act 1941, the Public Trustee has elected to administer the estates of the undermentioned deceased persons.

Name of Deceased; Address; Date of Death; Date Election Filed.

Ackland, Thomas Walter; Kalgoorlie; 27/10/92; 18/12/92.

Kendall, Marjorie Hilda Amy; Subiaco; 13/11/92; 18/12/92.

Stone, Herbert Forrest; Joondanna; 21/11/92; 18/12/92.

Sheridan, Raymond Lewis; Everard Park; 14/9/92; 18/12/92.

O'Brien, Maurice Joseph; St Albans, Hertfordshire; 25/3/14; 18/12/92.

Dated at Perth the 7th day of January 1993.

J. HUNTER, Deputy Public Trustee. Public Trustee, 565 Hay Street, Perth WA 6000. **ZZ203**

TRUSTEES ACT 1962

NOTICE TO CREDITORS AND CLAIMANTS

Creditors and other persons having claims (to which section 63 of the Trustees Act relates) in respect of the Estates of the undermentioned deceased persons are required to send particulars of their claims to me on or before the 15th February 1993, after which date I may convey or distribute the assets, having regard only to the claims of which I then have notice.

Birnie, Thomas Lockhart, late of St Davids Home, Lawley Crescent, Mount Lawley, died 31/12/92. Bollard, Ethel Rosina, late of Craigville Convalescent Hospital, Cnr Stock and French Roads, Melville, died 7/12/92.

Bowman, Mary Frances, late of 44 Bruce Street, Nedlands, died 12/12/92.

Bromley, Thomas Henry, late of 145 Palmerston Street, West Perth, died 16/12/92.

Burbidge, Raymond Harry Paul, late of 15 Valmae Road, Riverton, died 30/3/84.

Cody, John Edmund, late of Victoria Park Nursing Home, Alday Street, St James, died 1/12/92.

Courchee, Ethel Irene Victoria, late of 94 Birkett Street, Bedford, died 12/12/92.

 $\label{eq:coke} \mbox{De Luca, Mary Josephine, late of Joseph Cooke Hostel}, 2\mbox{ Houtmans Road, Rossmoyne, died } 26/11/92.$

Fink, Siegfried Karl, late of 6 Ind Street, Lesmurdie, died 23/11/92.

Fraser, Brian, late of 114 Burton Road, Castletown, Esperance, died 10/10/91.

Freeman, Thelma Elizabeth Mary, late of 5 Hodges Road, Viveash, died 7/12/92.

Gelazius, Mecys, late of 17 Hurlingham Road, South Perth, died 2/12/92.

Griffiths, Hilton James, late of Unit 39/40 Cambridge Street, Leederville, died 10/11/92.

Henry, Sylvia Dorothy Collier, late of 111 Woodbridge Drive, Rockingham, died 14/12/92.

Hore, Nellie May, late of Bassendean Nursing Home, Hamilton Street, Bassendean, died 30/11/92.

Jacoby, Gwendoline Logan, late of 1 Withnell Street, Port Hedland, died 2/10/92.

Kilgallon, John Darrell, late of 24 Wicca Street, Rivervale, died 30/11/92.

McInerney, Norma Violet, late of St Davids Retirement Centre, Mount Lawley, died 11/11/92.

MacKellar, Annmaree Louise, formerly of Unit 13/3 Mitchell Street, Mount Lawley, late of Menzies Hotel, 22 Shenton Street, Menzies, died 20/11/92.

Mason, Lillian May, late of 16G Bollig Gardens, Swan Cottage Homes, Bentley, died 8/12/92.

Paterson, Constance May, late of Mount St Camillus Nursing Home, Lewis Road, Forrestfield, died 14/12/92.

Perham, William Humphrey, late of 67 The Strand, Bayswater, died 9/12/92.

Phillips, Stanley Hubert, late of 36 Gallagher Street, Eden Hill, died 23/8/92.

Pittaway, William Thomas, late of 22 Ellison Drive, Padbury, died 13/12/92.

Porteous, Francis Adrien, late of 6 Margaret Street, Bremer Bay, died 11/10/92.

Roberts, Ethel Harriet, late of 5 Titus Road, Lockridge, died 28/1/92.

Schoppe, Veronica Maud, late of 38 King Street, Boulder, died 15/11/92.

Talbot, Sarah Elizabeth, late of Mount Henry Hospital, Cloister Avenue, Como, died 4/11/92.

Taylor, Sydney Robert, late of 37 Sevington Street, Maddington, died 3/11/92.

Ward, Vivian Douglas, late of 1 Janice Court, Falcon, died 12/11/92.

Watts, David Bruce, formerly 9/30 Mangana Road, Wanneroo, late of Unit 6/107 Campion Avenue, Balcatta, died 11/11/92.

Wilson, Alida, late of 1 Hebbard Street, Sampson, died 26/11/92.

Wood, Alice Harriet, late of Craigville Nursing Home, French Road, Melville, died 3/10/92.

Dated this 11th day of January 1993.

J. HUNTER, Deputy Public Trustee, Public Trust Office, 565 Hay Street, Perth 6000.

ZZ204

TRUSTEES ACT 1962

NOTICE TO CREDITORS AND CLAIMANTS

Creditors and other persons having claims (to which section 63 of the Trustees Act 1962 relates) in respect of the Estate of the undermentioned deceased persons, are required by Perpetual Trustees W.A. Ltd of 89 St George's Terrace Perth, to send particulars of their claims to the Company, by the undermentioned date, after which date the said Company may convey or distribute the assets, having regard only to the claims of which the Company then has notice.

Claims for the following expire one month after the date of publication hereof.

Bartlett, Norman, late of Hollywood Senior Citizens Village, 31 Williams Road, Nedlands, Retired Journalist, died 28 December 1992.

Cross, Rose, late of Braille Nursing Home, Victoria Park, Widow, died 10 December 1992.

Garrett, Doris Victoria Catherine, late of 253 Canning Highway, Como, Widow, died 5 January 1993.

Hass, Ida Lilian, late of Belmont Nursing Home, Rivervale, Retired Clerk, died 12 November 1992.Kean, William John McKendry, late of 1/1 Wingfield Avenue, Crawley, Retired Farmer, died 12 December 1992.

Mason, Donald Robert Muir, late of 5/2 Bruce Street Como, Retired Farmer, died 1 December 1992. Mavric, Fredica Muriel, late of 24 Venn Street, Collie, Widow, died 4 December 1992.

Rigg, Alma Kathleen, late of St George's Nursing Home, Mt Lawley, Spinster, died 30 December 1992.

Walker, Rona, late of 2/326 Stirling Highway, Claremont, Widow, died 12 December 1992. Dated this 13th day of January 1993.

J. KMIECIK, Manager Trusts and Estates, Administration.

ZZ401

PARTNERSHIP DISSOLUTION

The Partnership between Nikki Jennings and Kevin Archer trading as Finest Frames—Gallery 2 at 5/2880 Albany Highway, Kelmscott, 21/88 Broadway Fair, Nedlands 6009, give notice that Nikki Jennings is retiring as a partner, effective 5/1/93. This will mean the Dissolution of the above partnership, but the business will continue under the ownership of Kevin Archer.

ZZ402

LIMITED PARTNERSHIPS ACT

NOTICES OF ASSIGNMENT OF SHARE OF LIMITED PARTNER PURSUANT TO SECTION 10 Notice is given that by a transfer dated 25 September 1992, the share of James Becke in Byvest Limited Partnership No. 2 (represented by 100 000 ordinary units in Byvest Limited Partnership No. 2) is transferred to Dr. Joseph David Ross.

Notice is given that by a transfer dated 25 June 1992, the share of E.S. Sale Developments Pty Ltd A.C.N. 004 965 986 in Byvest Limited Partnership No. 9 (represented by 100 000 ordinary units in Byvest Limited Partnership No. 9) is transferred to Herman & Edith Rockefeller.

Notice is given that by a transfer dated 5 October 1991, the share of Gumala Pty Ltd A.C.N. 002 828 873 in Byvest Limited Partnership No. 10 (represented by 100 000 ordinary units in Byvest Limited Partnership No. 10) is transferred to Robert Bryant.

Notice is given that by a transfer dated 30 October 1992, the share of Adrina Trading Pty Ltd A.C.N. 006 466 495 in Byvest Limited Partnership No. 11 (represented by 100 000 ordinary units in Byvest Limited Partnership No. 11) is transferred to Dr. Joseph David Ross.

Notice is given that by a transfer dated 29 June 1992, the share of Erinbridge Pty Ltd A.C.N. 010 413 939 in Byvest Limited Partnership No. 9 (represented by 100 000 ordinary units in Byvest Limited Partnership No. 9) is transferred to Septimus Pty Ltd A.C.N. 052 197 707.

Notice is given that by a transfer dated 28 August 1992, the share of Pelaut Investments Pty Ltd A.C.N. 004 687 736 in Byvest Limited Partnership No. 11 (represented by 100 000 ordinary units in Byvest Limited Partnership No. 11) is transferred to Dr. Joseph David Ross.

Notice is given that by a transfer dated 20 July 1992, the share of Jolamy Pty Limited A.C.N. 001 358 541 in Byvest Limited Partnership No. 4 (represented by 100 000 ordinary units in Byvest Limited Partnership No. 4) is transferred to G & F Associates Pty Limited A.C N. 003 021 903.

Notice is given that by a transfer dated 31 October 1991, the share of Limnic Pty Limited A.C.N. 003 230 528 in Byvest Limited Partnership No. 15 (represented by 35 000 ordinary units in Byvest Limited Partnership No. 15) is transferred to Cheryl Lea Matthews.

Dated 11 January 1993.

Freehill Hollingdale & Page 15 William Street Perth WA 6000.

WESTERN AUSTRALIA

CHILD WELFARE ACT 1947

Reprinted under the Reprints Act 1984 as at 23 May 1990

Price: \$7.00 Counter Sales

Plus Postage on 400 grams

WESTERN AUSTRALIA

CORPORATIONS (WESTERN AUSTRALIA) ACT 1990

Price: \$4.60 Counter Sales

Plus Postage on 150 grams

WESTERN AUSTRALIA

TOBACCO CONTROL ACT 1990

Price: \$3.00 Counter Sales

Plus Postage on 80 grams

WESTERN AUSTRALIA

HERITAGE OF WESTERN AUSTRALIA ACT 1990

Price: \$8.40 Counter Sales

Plus Postage on 200 grams

Reprinted Statutes

Individual Acts and Regulations are from time to time reprinted under the Reprints Act 1984 incorporating all amendments up to a particular date.

This program is managed by the Crown Law Department.

A standing order for either Acts or Regulations may be placed with State Print for all Reprints that become available.

Where this is done, a charge will be made for each Reprint at the time of supply.

If a customer wishes to be placed on either or both mailing lists, send written notification to: State Print Manager, Law Publisher 22 Station Street Wembley 6014

Statutes Reprinted in 1992

These Statutes are in the process of being reprinted and will be available during this year.

Government Employees Superannuation Act 1987 (available — \$8.10)

Beekeepers Act 1963 (available — \$2.30)

Perth Market Act 1926 (available - \$2.30)

Parliamentary Superannuation Act 1970 (available — \$3.00)

Totalisator Agency Board Betting Act 1960 (available - \$4.60)

Plant Diseases Act 1914 (available - \$3.00)

Commercial Tenancy (Retail Shops) Agreements Act 1985 (available \$3.00)

Workers Compensation and Rehabilitation Act 1981 (available - \$13.40)

Bail Act 1982 (available - \$7.00)

Offenders Community Corrections Act 1963 (available — \$9.40)

Pay-roll Tax Act 1971 (available - \$3.50)

Conservation and Land Management Act 1984 (available - \$8.40)

Petroleum (Registration Fees) Act 1967 (available - \$1.80)

Bush Fires Act 1954 (available - \$7.00)

Justices Act 1902 (available - \$12.40)

Education Act 1928 (available — \$7.00)

Evidence Act 1906 (available — \$8.40)

Petroleum Pipelines Act 1969 (available - \$4.60)

Motor Vehicle (Third Party Insurance) Act 1943 (available \$3.50)

Petroleum (Submerged Lands) Registration Fees Act 1982 (available \$1.80)

Police Act 1892 (available \$9.40)

Petroleum (Submerged Lands) Act 1982 (available \$11.40)

Abattoirs Act 1909 (available \$3.00)

Explosives and Dangerous Goods Act 1961 (available \$4.60)

Public Works Act 1902 (available \$9.40)

Prisons Act 1981 (available \$8.10)

Petroleum Act 1967

Betting Control Act 1954 (available \$4.40)

Parliamentary Commissioner Act 1971 (available \$3.50)

Declarations and Attestations Act 1913 (available \$1.80)

Pay-roll Tax Act 1971 (available \$2.30)

Interpretation Act 1984

Spent Convictions Act 1988

Financial Institutions Duty Act 1983

Metropolitan Region Town Planning Scheme Act 1959

Regulations Reprinted in 1992

These Regulations are in the process of being reprinted and will be available during the year.

Betting Control Regulations 1978 (available \$3.00)

Bunbury Port Authority Regulations 1962 (available \$7.00)

Health (Meat Inspection and Branding) Regulations 1950 (available \$3.00)

Wildlife Conservation Regulations 1970 (available \$3.50)

Workers Compensation and Rehabilitation Regulations 1982 (available \$3.00)

Workers Compensation Board Rules 1982 (available \$3.50)

Real Estate and Business Agents Regulations 1979 (available \$1.80)

Poisons Regulations 1965

Totalisator Agency Board Rules 1961

Valuation of Land Regulations 1979

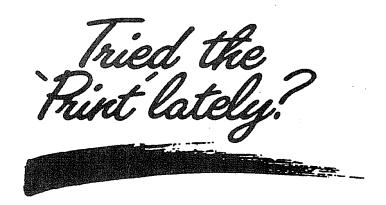
Totalisator Agency Board (Betting) Regulations 1988

Land Regulations 1968

Prices Subject to Change

GGNOTICE-9

Do you need something printed?

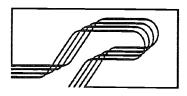


3 Reasons why you should:

- QUALITY WORK
- COMPETITIVE RATES
- FAST EFFICIENT SERVICE


Telephone our Marketing section for a quote or advice on how to produce your next publication in the most efficient and economical way

WE KNOW YOU'LL BE IMPRESSED!



STATE PRINT
DEPARTMENT OF STATE SERVICES

STATION STREET, WEMBLEY 6014, PHONE 383 8811



LET US TAKE THE BUDGET PRESSURE OFF YOUR PRINTING COSTS

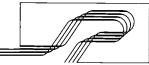
State Print Now Offers
You The Complete Solution to Your
Publishing Needs!!

- Photocopy Paper
- Computer Listing Paper
- ☐ Plain and Ruled Pads
- ☐ Government Stationery and Forms
- ☐ Statutory Publications— Acts, Bills, Regulations
- ☐ Graphic Design Service
- □ Colour Computer Graphics
- Professional Typesetting

- Disk Conversion Bureau
- Document Scanning
- Desktop Publishing
- Instant Printing—The Rapid Copy Centre
- Electronic Publishing—Personalised On-demand Printing
- ☐ General Single or Multi-Colour Printing and Publishing
- Binding and Finishing Service
- Plain Paper Orders—383 8864
 Photocopy Paper Orders—383 8879
 The Rapid Copy Centre—383 8882

Ask our Marketing Branch how we can save you dollars on your printing costs today!

CONTACT OUR MARKETING BRANCH ON 383 8811



STATE PRINT DEPARTMENT OF STATE SERVICES

Now Available!!!

WESTERN AUSTRALIA

THE CRIMINAL CODE

(Reprinted as at 31 May 1991)

Price: \$19.40 Counter Sales

Plus Postage on 700 grams



22 STATION STREET, WEMBLEY

For Fast Instant Printing, Photocopying and Binding "While You Wait" or 24 hour Courier Pick-up and Delivery Service.

TELEPHONE: 383 8877

BUY . . .

AN INVALUABLE ASSET

To Equal Opportunity Recruitment and Selection

THE GUIDELINES RECOMMENDED

By the Office of the Director Equal Opportunity in Public Employment

\$8.50


ON SALE FROM . . .

STATE PRINT STATIONERY SALES

22 Station Street, Wembley Phone: 383 8853

Also available from Department of State Services State Government Bookshop

815 Hay Street, Perth—Phone 222 8216, 222 8227



WESTERN AUSTRALIA

LOTTERIES COMMISSION ACT 1990

Price: \$2.30 Counter Sales

Plus Postage on 100 grams

WESTERN AUSTRALIA

HEALTH (ROTTNEST ISLAND) BY-LAWS 1989

Price: \$3.00 Counter Sales

Plus Postage on 150 grams

WESTERN AUSTRALIA

JETTIES ACT REGULATIONS 1940

Price: \$3.00 Counter Sales

Plus Postage on 150 grams

WESTERN AUSTRALIA

HEALTH (PET MEAT) REGULATIONS 1990

Price: \$3.00 Counter Sales

Plus Postage on 150 grams

CONTENTS

REGULATIONS, BY-LAWS, RULES, DETERMINATIONS, ORDERS

	Page
Conservation and Land Management Act—Reservation of State Forest Order	172
Environmental Protection (Swan Coastal Plain Wetlands) Repeal Regulations 1992	170
Pearling (Joint Authority Pearl Oyster Fishery) (Annual Fees) Notice 1993	170

GENERAL CONTENTS

	rage
Bush Fires Board	169
Conservation and Land Management	169
Environmental Protection	170
Fisheries	170
Health	171
Land Administration—General Information	172-6
Local Government	176-8
Main Roads	178-80
Minerals and Energy	180-4
Occupational Health, Safety and Welfare	185-7
Planning and Urban Development	188-92
Police	192-3
Port Authorities	193
Proclamations	169
Public Notices—	
Deceased Persons Estates	197-9
Partnerships	199
Racing and Gaming	193-4
Tenders—	
Marine and Harbours	197
State Supply	195-6
Water Authority	194