

WESTERN AUSTRALIAN GOVERNMENT ALZE



PERTH, FRIDAY, 23 APRIL 1993 No. 64

PUBLISHED BY AUTHORITY G. L. DUFFIELD, GOVERNMENT PRINTER AT 3.30 PM

Publishing Details

The Western Australian *Government Gazette* is published by State Print for the State of Western Australia on Tuesday and Friday of each week unless disrupted by Public Holidays or unforeseen circumstances (changes to this arrangement will be advertised beforehand on the inside cover).

Special Government Gazettes and Extraordinary Government Gazettes are published periodically, only the special gazettes are included in the subscription price.

The following guidelines should be followed to ensure publication in the *Government Gazette*.

- Material submitted to the Executive Council and which requires gazettal will require a copy of the signed Executive Council Minute Paper and in some cases the Parliamentary Counsel's Certificate.
- Copy should be received by the Manager, Law Publisher no later than 3.00 p.m. on Wednesday (Friday edition) or 3.00 p.m. on Friday (Tuesday edition).
- Lengthy or complicated notices should be forwarded several days before advertised closing date for copy. This is to ensure inclusion in current edition. Failure to observe this request could result in the notice being held over until the following edition.
- Proofs will be supplied only when requested.
- No additions or amendments to material for publication will be accepted by telephone.

Send copy to:

The Manager, Law Publisher State Print Station Street, Wembley, 6014 Telephone: 383 8851 Fax: 383 8888

Advertisers should note:

- All Notices should be written in 'plain English'.
- Signatures (in particular) and proper names must be legible.
- All copy should be typed and double spaced.
- If it is necessary through isolation or urgency to communicate by facsimile, confirmation is not required by post. If original copy is forwarded later and published, the cost will be borne by the advertiser.
- Documents not clearly prepared and in the required format for gazettal, will be returned to the sender unpublished.
- Late copy received at Law Publisher will be placed in the following issue irrespective of any date/s mentioned in the copy.

IMPORTANT COPYRIGHT NOTICE

© State of Western Australia

This work is copyright. Apart from any use as permitted under the *Copyright Act 1968*, no part may be reproduced by any process without written permission from the Government Printer, State Print. Inquiries should be directed to the Manager, Law Publisher, P.O. Box 38, Wembley, W.A. 6014.

Advertising Rates and Payments

As from 1 July 1992.

Deceased Estate notices, (per estate)—\$14.70

Real Estate and Business Agents and Finance Brokers Licences, (per notice)—\$33.90

Other Public Notices Section articles \$33.90 (except items of an exceptionally large nature, then arrangements will be made for invoicing).

All other Notices

Per Column Centimetre—\$6.70

Bulk Notices-\$124.00 per page

Clients will be invoiced for advertising charges

| COUNTER SALES 1992-93 | | |
|------------------------------|--------|--|
| (As from 1 July 1992) | \$ | |
| Government Gazette—(General) | 1.80 | |
| Government Gazette—(Special) | | |
| Up to 2 pages | 1.80 | |
| Over 2 pages | 3.60 | |
| Hansard | 11.00 | |
| Industrial Gazette | 9.80 | |
| Bound Volumes of Statutes | 187.00 | |

IMPORTANT NOTICE

Periodically notices are published indicating a variation in normal publishing arrangements:

- Easter or Christmas editions etc—these notices appear approximately 4 weeks prior to any change.
- Extraordinary gazettes not circulated to all subscribers these notices appear in the following general edition of the gazette.

In all cases notices are published on page 2 and readers are urged to check accordingly prior to contacting State Print.

G. L. DUFFIELD, Director.

Proclamations

AA101

TRANSFER OF LAND ACT 1893 TRANSFER OF LAND (REVESTMENT) PROCLAMATION

WESTERN AUSTRALIA FRANCIS BURT, Governor. [L.S.] By His Excellency the Honourable Sir Francis
Theodore Page Burt, Companion of the Order of
Australia, Knight Commander of the Most Distinguished Order of Saint Michael and Saint
George, Queen's Counsel, Governor of the State
of Western Australia.

DOLA File 623/968

Under Section 243 of the Transfer of Land Act 1893, I, the Governor acting with the advice and consent of the Executive Council, do hereby revest in Her Majesty as of her former estate, the land described as portion of Albany Lot 694 being the land comprised in Certificate of Title Volume 1953 Folio 865 (now Portion of Lot 1392)

Given under my hand and the Seal of the State on 15 April 1993.

By His Excellency's Command,

G. CASH, Minister for Lands.

GOD SAVE THE QUEEN!

AA102

TRANSFER OF LAND ACT 1893 TRANSFER OF LAND (REVESTMENT) PROCLAMATION

WESTERN AUSTRALIA FRANCIS BURT, Governor. [L.S.] By His Excellency the Honourable Sir Francis
Theodore Page Burt, Companion of the Order of
Australia, Knight Commander of the Most Distinguished Order of Saint Michael and Saint
George, Queen's Counsel, Governor of the State
of Western Australia.

DOLA File 5735/950V12.

Under Section 243 of the Transfer of Land Act 1893, I, the Governor acting with the advice and consent of the Executive Council, do hereby revest in Her Majesty as of her former estate, the land described in the Schedules to this Proclamation

Given under my hand and the Seal of the State on 15 April 1993.

By His Excellency's Command,

G. CASH, Minister for Lands.

GOD SAVE THE QUEEN!

| | Schedule I | | |
|------------|---|----------------------|-------|
| DOLA File | Description of Land | Certificate of Title | |
| | | Volume | Folio |
| 2041/992 | Portion of Canning Location 31 and being Lot 38 on Plan 18053 (now Location 3804) | 1906 | 399 |
| 2045/992 | Portion of Canning Location 299 and being Lot 1 on Plan 18283 (now Location 3803) | 1920 | 269 |
| 1293/992 | Portion of Swan Location 1370 and being Lot 1100 on Plan 18562 (now Location 11866) | 1942 | 376 |
| 2802/976 | Portion of Wellington Location 50A and being the land marked Drain Reserve on Diagram 51030 (now Location 5631) | 1041 | 977 |
| 3014/991 | Kellerberrin Lot 387 (now Lot 425) | 1921 | 221 |
| 1608/992PF | Portion of Cockburn Sound Location 543 coloured brown and marked Pedestrian Accessway on Plan 17115 | 1852 | 842 |

| | Schedule II |
|------------|---|
| DOLA File | Description of Land |
| 544/993PF | Portion of Kwinana Lots M905 and M955 being the land marked Pedestrian Accessway on Diagram 56826 and being part of the land comprised in Certificate of Title Volume 1533 Folio 837 |
| 1807/992PF | Portion of Swan Location 1370 being the land marked Pedestrian Accessway adjoining Lots 368 and 369 on Plan 12005 and being part of the land comprised in Certificate of Title Volume1469 Folio 651 |
| 1508/989PF | Portion of Swan Location 1370 being the land marked Pedestrian Accessway on Plan 10477 and being part of the land comprised in Certificate of Title Volume 1345 Folio 491 |

AA103

TRANSFER OF LAND ACT 1893 TRANSFER OF LAND (REVESTMENT)

PROCLAMATION

WESTERN AUSTRALIA FRANCIS BURT, Governor. [L.S.] By His Excellency the Honourable Sir Francis
Theodore Page Burt, Companion of the Order of
Australia, Knight Commander of the Most Distinguished Order of Saint Michael and Saint
George, Queen's Counsel, Governor of the State
of Western Australia.

DOLA File 5735/950V9.

Under Section 243 of the Transfer of Land Act 1893, I, the Governor acting with the advice and consent of the Executive Council, do hereby revest in Her Majesty as of her former estate, the land described in the Schedules to this Proclamation

Given under my hand and the Seal of the State on 15 April 1993.

By His Excellency's Command,

G. CASH, Minister for Lands.

GOD SAVE THE QUEEN !

Schedule I

| DOLA File | Description of Land | Certificate | of Title |
|-----------|--|-------------|----------|
| | - | Volume | Folio |
| 2322/992 | Portion of Wellington Location 120 and being Lot 502 on Diagram 78059 (now Location 5636) | 1916 | 90 |
| 2194/992 | Portion of Jandakot Agricultural Area Lot 106 and being Lot 593 on Plan 18450(now Lot 636) | 1932 | 971 |
| 2411/992 | Portion of Canning Location 3694 and being Lot 29 on Plan 18392 (now Location 3821) | 1933 | 731 |
| 1953/992 | Portion of each of Moora Lots 395 and 396 and being Lot 32 on Plan 18405(now Lot 404) | 1926 | 575 |
| 2641/992 | Portion of Moora Lot 185 and being Lot 4 on Diagram 82957 (now Lot 406) | 1938 | 204 |
| 1950/992 | Portion of each of Victoria Locations 13 and 1312 and being Lot 684 on Plan 18176 (now Location 11949) | 1932 | 183 |
| 2440/992 | Portion of Wellington Location 50A and being Lot 25 on Plan 17527 (now Location 5640) | 1878 | 296 |
| 2323/992 | Portion of Plantagenet Location 2015 and being Lot 24 on Diagram 82226 (now Location 7734) | 1924 | 278 |
| 2439/992 | Portion of Wellington Location 1 and being Lot 44 on Plan 18237 (now Location 5639) | 1924 | 144 |
| 2405/992 | Portion of Victoria Location 681 and being Lot 58 on Diagram 82486(now Location 11955) | 1931 | 148 |
| 1895/992 | Portion of Jandakot Agricultural Area lot 110 and being Lot 137 on Plan 18089 (now Lot 633) | 1910 | 364 |

Schedule II

| DOLA File | Description of Land |
|-----------|---|
| 2636/992 | Portion of Waroona Lot 337 being Lot 77 on Plan 13202 and being part of the Land comprised in Certificate of Title Volume 1188 Folio 999 (now Lot 406) |
| 1317/980 | Portion of Northam Suburban Lot N84 and being Lot 355 on Diagram 58906 and being part of the land comprised in Certificate of Title Volume 1569 Folio 494 (now Lot 424) |

AA104

TRANSFER OF LAND ACT 1893 TRANSFER OF LAND (REVESTMENT) PROCLAMATION

WESTERN AUSTRALIA FRANCIS BURT, Governor. [L.S.]

By His Excellency the Honourable Sir Francis
Theodore Page Burt, Companion of the Order of
Australia, Knight Commander of the Most Distinguished Order of Saint Michael and Saint
George, Queen's Counsel, Governor of the State
of Western Australia.

DOLA File 5735/950V7.

Under Section 243 of the Transfer of Land Act 1893, I, the Governor acting with the advice and consent of the Executive Council, do hereby revest in Her Majesty as of her former estate, the land described in the Schedule to this Proclamation

Given under my hand and the Seal of the State on 15 April 1993.

By His Excellency's Command,

G. CASH, Minister for Lands.

GOD SAVE THE QUEEN!

Schedule I

| DOLA File | Description of Land | Certificate | of Title |
|-----------|---|-------------|----------|
| | | Volume | Folio |
| 798/993 | Portion of Swan Location 1315 and being Lot 1 the subject of Diagram 74339 (now Location 11819) | 1934 | 75 |
| 2193/992 | Portion of Jandakot Agricultural Area Lot 106 and being lot 594 on Plan 18450 (now Lot 637) | 1932 | 972 |
| 2047/992 | Portion of Canning Location 2423 and being Lot 21 on Plan 18218 (now Location 3805) | 1918 | 668 |
| 615/993 | Portion of Victoria Location 1945 and being Lot 400 on Plan 18580 (now Location 11964) | 1942 | 224 |
| 617/993 | Portion of Swan Location I and being Lot 220 on Diagram 82778(now Location 11870) | 1942 | 400 |
| 2402/992 | Portion of Canning Location 15 and being Lot 106 on Diagram 80797 (now Location 3820) | 1930 | 472 |
| 2830/992 | Portion of Jandakot Agricultural Area Lot 251 and being Lot 127 on Plan 18039 (now Lot 640) | 1911 | 556 |
| 717/993 | Portion of Cockburn Sound Location 16 and being Lot 41 on Diagram 80616(now Location 4060) | 1925 | 230 |
| 2259/992 | Portion of Swan Location 13 and being Lot 634 on Plan 18819 (now Location 11748) | 1944 | 79 |
| 2281/983 | Portion of Swan Location 1931 and being Lot 224 on Plan 14310 (Sheet 1) (now Location 11856) | 1650 | 777 |
| 4489/989 | Portion of Swan Location 1586 and being Lot 41 on Plan 17245 (now Location 11814) | 1860 | 0502 |
| 2399/992 | Portion of Swan Location 31 and being Lot 150 on Diagram 82725 (now Location 11848) | 1938 | 25 |
| 791/993 | Portion of Swan Location 398 and being Lot 155 on Diagram 80847 (now Location 11864) | 1938 | 758 |

AA105

TRANSFER OF LAND ACT 1893

TRANSFER OF LAND (REVESTMENT)

PROCLAMATION

WESTERN AUSTRALIA FRANCIS BURT, Governor. [L.S.]

By His Excellency the Honourable Sir Francis
Theodore Page Burt, Companion of the Order of
Australia, Knight Commander of the Most Distinguished Order of Saint Michael and Saint
George, Queen's Counsel, Governor of the State
of Western Australia.

DOLA File 3202/989.

Under Section 243 of the Transfer of Land Act 1893, I, the Governor acting with the advice and consent of the Executive Council, do hereby revest in Her Majesty as of her former estate, the land described as portion of Swan Location 6221 and being Lot 2 on Plan 17185 and being the land contained in Certificate of Title Volume 1853 Folio 686 (now Location 11798).

Given under my hand and the Seal of the State on 15 April 1993.

By His Excellency's Command,

G. CASH, Minister for Lands.

GOD SAVE THE QUEEN !

AA106

TRANSFER OF LAND ACT 1893

TRANSFER OF LAND (REVESTMENT)

PROCLAMATION

WESTERN AUSTRALIA FRANCIS BURT, Governor. [L.S.] By His Excellency the Honourable Sir Francis
Theodore Page Burt, Companion of the Order of
Australia, Knight Commander of the Most Distinguished Order of Saint Michael and Saint
George, Queen's Counsel, Governor of the State
of Western Australia.

DOLA File 1858/985.

Under Section 243 of the Transfer of Land Act 1893, I, the Governor acting with the advice and consent of the Executive Council, do hereby revest in Her Majesty as of her former estate, the land described as portion of Cockburn Sound Location 16 and being the whole of the land on deposited diagram 2508 being the land comprised in Certificate of Title Volume 397 Folio 13 (less portion resumed)(now Locations 4045 and 4046).

Given under my hand and the Seal of the State on 15 April 1993.

By His Excellency's Command,

G. CASH, Minister for Lands.

GOD SAVE THE QUEEN !

AA107

LAND ACT 1933

CLASSIFICATION OF RESERVED LANDS PROCLAMATION

WESTERN AUSTRALIA FRANCIS BURT, Governor. [L.S.] By His Excellency the Honourable Sir Francis Theodore Page Burt, Companion of the Order of Australia, Knight Commander of the Most Distinguished Order of Saint Michael and Saint George, Queen's Counsel, Governor of the State of Western Australia.

DOLA File 1762/991.

Under Section 31(1)(a) of the Land Act 1933, I, the Governor acting with the advice and consent of the Executive Council, hereby classify as of Class "A" Reserve No 42375 Comprising Melbourne Locations 4135 and 4136 with an area of 229.9586 hectares for the designated purpose of "Conservation of Flora and Fauna".

Local Authority—Shire of Wongan-Ballidu.

Given under my hand and the Seal of the State on 15 April 1993.

By His Excellency's Command,

G. CASH, Minister for Lands.

AA108

TRANSFER OF LAND ACT 1893 TRANSFER OF LAND (REVESTMENT)

PROCLAMATION

WESTERN AUSTRALIA FRANCIS BURT, Governor. [L.S.] By His Excellency the Honourable Sir Francis
Theodore Page Burt, Companion of the Order of
Australia, Knight Commander of the Most Distinguished Order of Saint Michael and Saint
George, Queen's Counsel, Governor of the State
of Western Australia.

DOLA File 1762/991.

Under Section 243 of the Transfer of Land Act 1893, I, the Governor acting with the advice and consent of the Executive Council, do hereby revest in Her Majesty as of her former estate, the land described as:—

- (i) Portion of Melbourne Location 1412 being the land comprised in Certificate of Title Volume 1934 Folio 915 (now portion of Location 4136)
- (ii) Portion of Melbourne Location 2214 being the land comprised in Certificate of Title Volume 1934 Folio 917 (now portion of Locations 4135 and 4136)

Given under my hand and the Seal of the State on 15 April 1993. By His Excellency's Command,

G. CASH, Minister for Lands.

GOD SAVE THE QUEEN !

AA109

TRANSFER OF LAND ACT 1893 TRANSFER OF LAND (REVESTMENT) PROCLAMATION

WESTERN AUSTRALIA FRANCIS BURT, Governor. [L.S.] By His Excellency the Honourable Sir Francis Theodore Page Burt, Companion of the Order of Australia, Knight Commander of the Most Distinguished Order of Saint Michael and Saint George, Queen's Counsel, Governor of the State of Western Australia

DOLA File 3064/972

Under Section 243 of the Transfer of Land Act 1893, I, the Governor acting with the advice and consent of the Executive Council, do hereby revest in Her Majesty as of her former estate, the land described as portion of Boulder Lot 3202 and being the land comprised in Certificate of Title Volume 1913 Folio 923 (now portion of Lot 4513).

Given under my hand and the Seal of the State on 15 April 1993.

By His Excellency's Command,

GEORGE CASH, Minister for Lands.

GOD SAVE THE QUEEN

AA110

GOVERNMENT EMPLOYEES' HOUSING ACT 1964

PROCLAMATION

WESTERN AUSTRALIA FRANCIS BURT, Governor. [L.S.] By His Excellency the Honourable Sir Francis
Theodore Page Burt, Companion of the Order of
Australia, Knight Commander of the Most Distinguished Order of Saint Michael and Saint
George, Queen's Counsel, Governor of the State
of Western Australia.

Under section 7 of the Government Employees' Housing Act 1964 I, the Governor, acting with the advice and consent of the Executive Council, do hereby vary the Schedule to the proclamation made under that section and published in the *Government Gazette* on 31 May 1991 at p. 1935, and varied under that section as published in the *Government Gazette* on 15 November 1991 at p. 5789 and 2 February 1993 at p. 959—

- (a) by deleting "The Art Gallery of Western Australia"; and
- (b) by inserting in their appropriate alphabetical positions the following items-
 - "Gascoyne Development Commission '
 - " Kimberley Development Commission "
 - " Wheatbelt Development Commission ".

Given under my hand and the Public Seal of the State at Perth on 16 March 1993. By His Excellency's Command,

D. SHAVE, Minister for Housing.

GOD SAVE THE QUEEN!

AGRICULTURE

AG301

SOIL AND LAND CONSERVATION ACT 1945

SOIL AND LAND CONSERVATION (CHAPMAN VALLEY LAND CONSERVATION DISTRICT) AMENDMENT ORDER 1993

Made by His Excellency the Governor in Executive Council under section 23 (2d) of the Soil and Land Conservation Act 1945 and on the recommendation of the Minister for Primary Industry.

Citation

1. This order may be cited as the Soil and Land Conservation (Chapman Valley Land Conservation District) Amendment Order 1993.

Principal Order

2. In this order the Soil and Land Conservation (Chapman Valley Land Conservation District) Order 1991 is referred to as the principal order.

[*Published in the Gazette of 12 July 1991 at pp. 3422-24.]

Clause 5 amended

- 3. Clause 5 of the principal order is amended in subclause (1)-
 - (a) by deleting "9" and substituting the following-

" 12 "; and

(b) in paragraph (e) by deleting "3" and substituting the following—

" 6"

By His Excellency's Command,

D. G. BLIGHT, Clerk of the Council.

AG302

SOIL AND LAND CONSERVATION ACT 1945

SOIL AND LAND CONSERVATION (YALLINGUP LAND CONSERVATION DISTRICT) ORDER 1993

Made by His Excellency the Governor in Executive Council under sections 22 and 23 of the Soil and Land Conservation Act 1945 and on the recommendation of the Minister for Primary Industry.

Citation

1. This order may be cited as the Soil and Land Conservation (Yallingup Land Conservation District) Order 1993.

Interpretation

- 2. In this order-
 - "appointed member" means a person appointed under clause 5 (1) (b) or (c) to be a member of the committee;
 - "committee" means that Land Conservation District Committee for the Yallingup Land Conservation District;
 - "member" means a member of the committee;
 - "the district" means the Yallingup Land Conservation District constituted by clause 3;
 - "the producer organisations" means the bodies known respectively as the Western Australian Farmers Federation (Inc.) and the Pastoralists and Graziers Association of Western Australia.

Yallingup Land Conservation District

3. The land described in the Schedule to this order is hereby constituted the Yallingup Land Conservation District.

Establishment of the committee

4. Pursuant to section 23 (2) of the Soil and Land Conservation Act 1945 there is hereby established for the district a land conservation district committee to be known as the Land Conservation District Committee for the Yallingup Land Conservation District.

Constitution of the committee

- 5. (1) It is hereby determined, on the recommendation of the Minister, after consultation with the Shire of Busselton, that the committee shall comprise 11 members of whom—
 - (a) one shall be the Commissioner of Soil and Land Conservation or his nominee;
 - (b) one shall be appointed by the Minister on the nomination of the Shire of Busselton;
 - (c) 9 shall be appointed by the Minister and shall be persons actively engaged in, or affected by or associated with, land use in the district.
- (2) Subject to this clause, each appointed member shall hold office for such period not exceeding 3 years as is specified in the instrument of his appointment and is eligible for reappointment.
- (3) The Minister may grant leave of absence to an appointed member on such terms and conditions as the Minister determines.
- (4) The Minister may terminate the appointment of an appointed member for inability, inefficiency or misbehaviour.
- (5) If an appointed member-
 - (a) is or becomes an undischarged bankrupt or person whose property is subject to an order or arrangement under the laws relating to bankruptcy;
 - (b) has his appointment terminated by the Minister, pursuant to subclause (4);
 - (c) is absent, except on leave duly granted by the Minister, from 3 consecutive meetings of the committee of which he has had notice; or
- (d) resigns his office by written notice addressed to the Minister, the office of that appointed member becomes vacant.

Proceedings of the committee

- 6. (1) The committee shall hold its meetings at such place on such days and at such intervals as the committee shall from time to time determine.
- (2) At any meeting of the committee-
 - (a) a majority of the members constitute a quorum;
 - (b) the Chairman shall preside and where he is absent from the meeting the members may appoint one of their number to preside at that meeting;
 - (c) each member present is entitled to a deliberative vote; and
 - (d) where the votes cast on any question are equally divided the Chairman, or the presiding member in terms of paragraph (b), shall have a casting vote.
- (3) The committee shall cause accurate minutes to be kept of the proceedings at its meetings.
- (4) To the extent that it is not prescribed, the committee may determine its own procedure.

Schedule

(Clause 3)

Yallingup Land Conservation District

All that portion of land bounded by lines starting from the intersection of the High Water Mark of the Indian Ocean with the northern boundary of Sussex Location 4308 (Class A Reserve 8427) and extending easterly, southerly, again easterly, again southerly and again easterly along boundaries of that location to the centreline of Yallingup Brook; thence generally southwesterly downwards along that centreline to the centreline of Yallingup Caves Road; thence generally northwesterly along that centreline to the prolongation easterly of the southern boundary of Location 4309 (Class A Reserve 8427); thence westerly to and along that boundary to the northeastern corner of Part Location 360 (Class A Reserve 8427); thence southerly along the eastern boundary of that location and southerly and southeasterly along boundaries of Location 4421 to the northwestern corner of the northeastern severance of Location 4422; thence southeasterly and southwesterly along boundaries of that severance and onwards to the centreline of Yallingup Beach Road; thence southeasterly along that centreline and onwards to the centreline of Caves Road; thence generally southerly along that centreline to the prolongation northeasterly of the centreline of Quininup Road; thence southwesterly to and generally southwesterly along that centreline to the eastern boundary of Location 4751; thence southerly and westerly along boundaries of that location and westerly along the southern boundary of Location 348 to the southernmost southeastern corner of Location 4918 (Class A Reserve 8428); thence westerly along the southernmost southern boundary of that location and westerly along the northern boundary of Location 4690 (Class A Reserve 8429) to the High Water Mark of the Indian Ocean and thence generally northwesterly and generally northeasterly along that water mark to the starting point.

Department of Land Administration Public Plans: BF29(10)2.8, BF29(2)06.36, YALLINGUP SW & PT CLAIRAULT SE 1:25000.

By His Excellency's Command,

D. G. BLIGHT, Clerk of the Council.

AG303

SOIL AND LAND CONSERVATION ACT 1945

SOIL AND LAND CONSERVATION (SUSSEX LAND CONSERVATION DISTRICT)
ORDER 1993

Made by His Excellency the Governor in Executive Council under sections 22 and 23 of the Soil and Land Conservation Act 1945 and on the recommendation of the Minister for Primary Industry.

Citation

1. This order may be cited as the Soil and Land Conservation (Sussex Land Conservation District) Order 1993.

Interpretation

- 2. In this order-
 - "appointed member" means a person appointed under clause 5 (1) (b), (c) or (d) to be a member of the committee;
 - "committee" means that Land Conservation District Committee for the Sussex Land Conservation District;
 - "member" means a member of the committee;
 - "the district" means the Sussex Land Conservation District constituted by clause 3;
 - "the producer organisations" means the bodies known respectively as the Western Australian Farmers Federation (Inc.) and the Pastoralists and Graziers Association of Western Australia.

Sussex Land Conservation District

3. The land described in the Schedule to this order is hereby constituted the Sussex Land Conservation District.

Establishment of the committee

4. Pursuant to section 23 (2) of the Soil and Land Conservation Act 1945 there is hereby established for the district a land conservation district committee to be known as the Land Conservation District Committee for the Sussex Land Conservation District.

Constitution of the committee

- 5. (1) It is hereby determined, on the recommendation of the Minister, after consultation with the Shire of Busselton, that the committee shall comprise 16 members of whom—
 - (a) one shall be the Commissioner of Soil and Land Conservation or his nominee;
 - (b) 2 shall be appointed by the Minister on the nomination of the Shire of Busselton;
 - (c) 3 shall be appointed in accordance with subclause (2);
 - (d) 10 shall be appointed by the Minister and shall be persons actively engaged in, or affected by or associated with, land use in the district.
- (2) The Western Australian Farmers Federation (Inc.) shall submit to the Minister a panel containing the names of persons willing to be appointed as members of the committee and, where such a panel is submitted in accordance with this order, 3 persons whose names appear on the panel shall be appointed by the Minister.
- (3) Subject to this clause, each appointed member shall hold office for such period not exceeding 3 years as is specified in the instrument of his appointment and is eligible for reappointment.
- (4) The Minister may grant leave of absence to an appointed member on such terms and conditions as the Minister determines.
- (5) The Minister may terminate the appointment of an appointed member for inability, inefficiency or misbehaviour.
- (6) If an appointed member-
 - (a) is or becomes an undischarged bankrupt or person whose property is subject to an order or arrangement under the laws relating to bankruptcy;
 - (b) has his appointment terminated by the Minister, pursuant to subclause (5);
 - (c) is absent, except on leave duly granted by the Minister, from 3 consecutive meetings of the committee of which he has had notice; or
 - (d) resigns his office by written notice addressed to the Minister,

the office of that appointed member becomes vacant.

Proceedings of the committee

- 6. (1) The committee shall hold its meetings at such place on such days and at such intervals as the committee shall from time to time determine.
- (2) At any meeting of the committee-
 - (a) a majority of the members constitute a quorum;
 - (b) the Chairman shall preside and where he is absent from the meeting the members may appoint one of their number to preside at that meeting;
 - (c) each member present is entitled to a deliberative vote; and
 - (d) where the votes cast on any question are equally divided the Chairman, or the presiding member in terms of paragraph (b), shall have a casting vote.
- (3) The committee shall cause accurate minutes to be kept of the proceedings at its meetings.
- (4) To the extent that it is not prescribed, the committee may determine its own procedure.

Schedule

(Clause 3)

Sussex Land Conservation District

All that portion of land bounded by lines starting from the intersection of the High Water Mark of the Indian Ocean with the western boundary of the northern severance of Sussex Location 866 (Reserve 16061) and extending southerly along that boundary and southerly along an eastern boundary of Location 6 to a northern side of Bussell Highway; thence easterly to the centreline of Vasse River Diversion Drain; thence generally southerly and generally southeasterly along that centreline to the centreline of Gale Road; thence generally southeasterly and generally southwesterly along that centreline to the prolongation easterly of the centreline of Ambergate Road; thence westerly to and generally westerly along that centreline and onwards to the centreline of Queen Elizabeth Avenue; thence southerly along that centreline to the prolongation easterly of the centreline of Ambergate Road; thence westerly to and generally southwesterly along that centreline to the prolongation northerly of the western boundary of Lot 6 of Locations 2311 and 2312, as shown on Office of Titles Diagram 73167, thence southerly to and southerly and easterly along boundaries of that lot to the northeastern corner of Location 2310; thence southerly along the eastern boundary of that location and onwards to the centreline of Doyle Road; thence easterly along that centreline to the prolongation northerly of the eastern boundary of Location 2052; thence southerly to and along that boundary and southerly along the eastern boundary of Location 2056 and onwards to the centreline of Paynes Road; thence easterly along that centreline to the prolongation northerly of the eastern boundary of Location 2061; thence southerly to and southerly and westerly along boundaries of that location and westerly along the southern boundaries of Locations 2060, 2059 and 2058 and onwards to the centreline of Jamisons Road; thence generally southerly along that centreline and onwards to the centreline of Price Road; thence westerly along that centreline to the prolongation northerly of a western side of Road Number 14192; thence southerly to and generally southerly along sides of that road to intersect with a line joining the northernmost northwestern corner of Location 3002 with the northernmost northeastern corner of Location 2241; thence westerly to the lastmentioned corner and generally westerly along northern boundaries of Location 2241 to the easternmost northeastern corner of Location 3954; thence generally northwesterly along boundaries of that location and generally northwesterly along boundaries of Location 4314 and onwards to the centreline of Jindong-Treeton Road; thence generally northerly along that centreline to the prolongation northeasterly of the southeastern boundary of Location 3932; thence southwesterly to and southwesterly and northwesterly along boundaries of that location and northwesterly along the southwestern boundary of Location 2564 to the southernmost southwestern corner of Location 2561; thence northwesterly and northerly along boundaries of that location and onwards to a northwestern side of Payne Road; thence generally westerly along sides of that road and onwards to the centreline of North Jindong Road; thence northeasterly along that centreline to the prolongation easterly of the centreline of Roy Road; thence westerly to and along that centreline and onwards to the centreline of Lucy Road; thence northerly along that centreline to the prolongation easterly of the southern boundary of Location 2515; thence westerly to and westerly, northerly, again westerly and again northerly along boundaries of that location to the southernmost southwestern corner of Location 2511; thence northerly and westerly along boundaries of that location and westerly, northeasterly, again westerly and again northeasterly along boundaries of the southern severance of Location 3891 to the prolongation easterly of the southern boundary of Location 2852; thence westerly to and along that boundary and westerly along the southern boundary of Location 1276 to the southeastern corner of Location 4079; thence northerly, easterly, northwesterly and westerly along boundaries of that location to the prolongation southerly of the easternmost eastern boundary of Location 4187; thence northerly to and northerly, westerly, again northerly and again westerly along boundaries of that location to the southeastern corner of Location 4186; thence northerly along the eastern boundary of that location and northerly and westerly along

boundaries of Location 4185 to the prolongation southerly of the western boundary of Location 1154; thence northerly to and along that boundary to the southernmost southeastern corner of Location 3086; thence westerly, northerly, southwesterly and generally northeasterly along boundaries of that location to the prolongation easterly of the easternmost southern boundary of Location 4528; thence westerly to and generally westerly, northerly and eastern boundaries of that location to the prolongation southerly of the southernmost eastern boundary of Location 3967; thence northerly to and generally northerly along boundaries of that location and onwards to the southern boundary of the southern severance of Location 3960; thence easterly, northerly and westerly along boundaries of that severance and onwards to the centreline of Commonage Road; thence generally northerly and generally northeasterly along that centreline to the prolongation southwesterly of the southeastern boundary of Lot 10 of Location 858, as shown on Office of Titles Diagram 67195; thence northeasterly to and along that boundary to the southern boundary of Location 369; thence westerly and northerly along boundaries of that location to the northeastern corner of Location 498; thence westerly along the northern boundary of that location to the eastern boundary of Lot 74 of Locations 146, 1258 and 1138, as shown on Office of Titles Diagram 74070; thence northerly along that boundary and onwards to and along the eastern boundaries of Lots 75 and 76 of Location 1138, as shown on Office of Titles Diagram 70336 to the southeastern corner of Lot 77, as shown on Office of Titles Plan 15721; thence northerly along the eastern boundary of that lot and generally northerly along boundaries of Lot 78 and onwards to the southeastern corner of Lot 79 of Location 1306; thence northerly along the eastern boundary of that lot and northerly and westerly along boundaries of Lot 13, as shown on Office of Titles Plan 15733 and onwards to the centreline of Windle Place; thence generally northwesterly along that centreline to the prolongation southerly of the northernmost western boundary of Location 1306; thence northerly to and along that boundary and onwards to the centreline of Caves Road; thence generally northeasterly along that centreline and onwards to and generally northeasterly along the centreline of Dunn Bay Road and again onwards to the centreline of Geographe Bay Road; thence generally southeasterly along that centreline to the southwestern boundary of Dunsborough Townsite; thence northeasterly along that boundary to the High Water Mark of the Indian Ocean and thence generally southeasterly and generally easterly along that water mark to the starting point.

Department of Land Administration Public Plans: BF29(2)23.36, 23.35, 23.34, 24.34, 10.39, 11.39, BF29(10)5.7, 2.8, 3.8 Busselton SW, Whicher NW, Cowaramup NE, Yallingup SE, Yallingup SW 1:25000's.

By His Excellency's Command,

D. G. BLIGHT, Clerk of the Council.

AG304

SOIL AND LAND CONSERVATION ACT 1945

SOIL AND LAND CONSERVATION (CAPEL LAND CONSERVATION DISTRICT) ORDER 1993

Made by His Excellency the Governor in Executive Council under Sections 22 and 23 of the Soil and Land Conservation Act 1945 and on the recommendation of the Minister for Primary Industry.

Citation

1. This order may be cited as the Soil and Land Conservation (Capel Land Conservation District) Order 1993.

Interpretation

2. In this order-

"appointed member" means a person appointed under clause 5 (1)(b), (c), (d) or (e) to be a member of the committee;

"committee" means that Land Conservation District Committee for the Capel Land Conservation District;

"member" means a member of the committee;

"the district" means the Capel Land Conservation District constituted by clause 3;

"the producer organisations" means the bodies known respectively as the Western Australian Farmers Federation (Inc.) and the Pastoralists and Graziers Association of Western Australia.

Capel Land Conservation District

3. The land described in the Schedule to this order is hereby constituted the Capel Land Conservation District.

Establishment of the committee

4. Pursuant to Section 23 (2) of the Soil and Land Conservation Act 1945 there is hereby established for the district a land conservation district committee to be known as the Land Conservation District Committee for the Capel Land Conservation District.

Constitution of the committee

- 5. (1) It is hereby determined, on the recommendation of the Minister, after consultation with the Shire of Capel, that the committee shall comprise 15 members of whom—
 - (a) one shall be the Commissioner of Soil and Land Conservation or his nominee;
 - (b) 2 shall be appointed by the Minister on the nomination of the Shire of Capel;
 - (c) 2 shall be appointed in accordance with subclause (2);
 - (d) one shall be appointed in accordance with subclause (3);
 - (e) 9 shall be appointed by the Minister and shall be persons actively engaged in, or affected by or associated with, land use in the district.
- (2) The Western Australian Farmers Federation (Inc.) shall submit to the Minister a panel containing the names of persons willing to be appointed as members of the committee and, where such a panel is submitted in accordance with this order, 2 persons whose names appear on the panel shall be appointed by the Minister.
- (3) The Pastoralists and Graziers Association of Western Australia shall submit to the Minister a panel containing the names of persons willing to be appointed as members of the committee and, where such a panel is submitted in accordance with this order, one person whose name appears on the panel shall be appointed by the Minister.
- (4) Subject to this clause, each appointed member shall hold office for such period not exceeding 3 years as is specified in the instrument of his appointment and is eligible for reappointment.
- (5) The Minister may grant leave of absence to an appointed member on such terms and conditions as the Minister determines.
- (6) The Minister may terminate the appointment of an appointed member for inability, inefficiency or misbehaviour.
- (7) If an appointed member-
 - (a) is or becomes an undischarged bankrupt or person whose property is subject to an order or arrangement under the laws relating to bankruptcy;
 - (b) has his appointment terminated by the Minister, pursuant to subclause (6);
 - (c) is absent, except on leave duly granted by the Minister, from 3 consecutive meetings of the committee of which he has had notice; or
 - (d) resigns his office by written notice addressed to the Minister,

the office of that appointed member becomes vacant.

Proceedings of the committee

- 6. (1) The committee shall hold its meetings at such place on such days and at such intervals as the committee shall from time to time determine.
- (2) At any meeting of the committee-
 - (a) a majority of the members constitute a quorum;
 - (b) the Chairman shall preside and where he is absent from the meeting the members may appoint one of their number to preside at that meeting;
 - (c) each member present is entitled to a deliberative vote; and
 - (d) where the votes cast on any question are equally divided the Chairman, or the presiding member in terms of paragraph (b), shall have a casting vote.
- (3) The committee shall cause accurate minutes to be kept of the proceedings at its meetings.
- (4) To the extent that it is not prescribed, the committee may determine its own procedure.

Schedule

(Clause 3)

Capel Land Conservation District

All that portion of land bounded by lines starting from the intersection of the High Water Mark of the Indian Ocean with the southwestern boundary of Reserve 670, a point on a present northeastern boundary of the Shire of Capel and extending southeasterly, southwesterly, easterly, generally southeasterly, northerly and again generally southeasterly along boundaries of that shire to the intersection of the prolongation westerly of the northernmost northern boundary of Boyanup Agricultural Area Lot 282 with the right bank of the Preston River; thence generally southeasterly upwards along that to the centreline of Joshua Creek; thence generally easterly upwards along that centreline to the western boundary of Wellington Location 1333, a point on a present

eastern boundary of the Shire of Capel; thence generally southwesterly and westerly along boundaries of that shire to the southeastern corner of the northeastern severance of Location 2716; thence west to the centreline of Road Number 4630; thence generally northwesterly and generally northeasterly along that centreline and onwards to the centreline of Goodwood Road; thence generally northwesterly along that centreline to the prolongation easterly of the centreline of Plantation Road; thence westerly to and generally westerly, generally southwesterly and again generally westerly along that centreline and onwards to the centreline of portion of State Forest Number 12, formerly Road Number 3888, as surveyed and shown on Department of Land Administration Original Plan Wellington 126; thence generally northwesterly along that centreline and onwards to the centreline of the Bunbury-Busselton Railway; thence northeasterly along that centreline to the prolongation easterly of the easternmost southern boundary of Location 1133; thence westerly to and westerly, southerly and again westerly along boundaries of that location and onwards to the centreline of Bussell Highway; thence northeasterly along that centreline to the prolongation easterly of the centreline of Road Number 4038; thence westerly to and along that centreline to the centreline of McCharlies Road; thence southwesterly along that centreline and onwards to the centreline of Ludlow Road North; thence generally northwesterly and generally north-easterly along that centreline to the prolongation southeasterly of the northeastern boundary of Stirling Estate Lot 107; thence northwesterly to and along that boundary and onwards to a northwestern boundary of Lot 258 (Reserve 25037); thence generally southwesterly and northwesterly along boundaries of that lot to the southern corner of the northeastern severance of Wellington Location 63; thence generally northwesterly along boundaries of that severance to the High Water Mark of the Indian Ocean and thence generally northeasterly along that water mark to the starting point.

Department of Land Administration Public Plans: BF30(10) Pt 8.6, 8.5, 7.2, BG30(10) 1.5, 2.5, 2.3, BG30(2) 01.25, 02.25, 07.14, 07.15, 08.11, Bunbury SE, Donnybrook NW, Capel NE, SE, SW, Busselton NE 1:25000's.

By His Excellency's Command,

D. G. BLIGHT, Clerk of the Council.

AG305

SOIL AND LAND CONSERVATION ACT 1945

SOIL AND LAND CONSERVATION (VASSE-WONNERUP LAND CONSERVATION DISTRICT) AMENDMENT ORDER 1993

Made by His Excellency the Governor in Executive Council under section 23 (2d) of the Soil and Land Conservation Act 1945 and on the recommendation of the Minister for Primary Industry.

Citation

1. This order may be cited as the Soil and Land Conservation (Vasse-Wonnerup Land Conservation District) Amendment Order 1993.

Principal Order

2. In this order the Soil and Land Conservation (Vasse-Wonnerup Land Conservation District) Order 1990* is referred to as the principal order.

[*Published in the Gazette on 21 September 1990 at pp. 4891-92 and amended in the Gazette on 18 September 1992 at pp. 4666-67.]

Clause 5 amended

- 3. Clause 5 of the principal order is amended in subclause (1)—
 - (i) by deleting "12" and substituting the following—
 - " 14 "; and
 - (ii) by deleting paragraph (e) and substituting the following paragraph—
 - " (e) 9 shall be appointed by the Minister, of whom-
 - (i) 8 shall be persons actively engaged in, or affected by or associated with landuse in the district; and
 - (ii) one shall be a representative of the Department of Conservation and Land Management.

Schedule repealed and a schedule substituted

4. The Schedule to the principal order is repealed and the following Schedule is substituted—

Schedule

(Clause 3)

Vasse-Wonnerup Land Conservation District

All that portion of land bounded by lines starting from the intersection of the High Water Mark of the Indian Ocean with the western boundary of the northern severance of Sussex Location 866 (Reserve 16061) and extending southerly along that boundary and southerly along an eastern boundary of Location 6 to a northern side of Bussell Highway; thence easterly to the centreline of Vasse River Diversion Drain; thence generally southerly and generally southeasterly along that centreline to the centreline of Gale Road; thence generally southeasterly and generally southwesterly along that centreline to the prolongation easterly of the centreline of Ambergate Road; thence westerly to and generally westerly along that centreline and onwards to the centreline of Queen Elizabeth Avenue; thence southerly along that centreline to the prolongation easterly of the centreline of Ambergate Road; thence westerly to and generally southwesterly along that centreline to the prolongation northerly of the western boundary of Lot 6 of Locations 2311 and 2312, as shown on Office of Titles Diagram 73167; thence southerly to and southerly and easterly along boundaries of that lot to the northeastern corner of Location 2310; thence southerly along the eastern boundary of that location and onwards to the centreline of Doyle Road; thence easterly along that centreline to the prolongation northerly of the eastern boundary of Location 2052; thence southerly to and along that boundary and southerly along the eastern boundary of Location 2056 and onwards to the centreline of Paynes Road; thence easterly along that centreline to the prolongation northerly of the eastern boundary of Location 2061; thence southerly to and southerly and westerly along boundaries of that location and westerly along the southern boundaries of Locations 2060, 2059 and 2058 and onwards to the centreline of Jamisons Road; thence generally southerly along that centreline and onwards to the centreline of Price Road; thence westerly along that centreline to the prolongation northerly of a western side of Road Number 14192; thence southerly to and generally southerly along sides of that road and generally southerly, generally easterly and generally northeasterly along boundaries of State Forest Number 32 and onwards to the southwestern corner of the eastern severance of Location 4234, a present western corner of State Forest Number 33; thence generally northeasterly, generally easterly and generally southeasterly along boundaries of that state forest to the easternmost northeastern corner of Location 973; thence generally northwesterly along boundaries of that location and generally northwesterly along southwestern sides of Road Number 114 to the prolongation southerly of the eastern boundary of Location 4409 (Reserve 1460); thence northerly to and northerly and westerly along boundaries of that location to a northeastern side of Scott Road; thence generally northwesterly along sides of that road to the southernmost southwestern corner of Location 4521; thence easterly and northerly along boundaries of that location and northerly along the eastern boundary of Location 4520 and onwards to the centreline of Quilergup Road (an unsurveyed and undedicated road); thence generally southeasterly along that centreline to the centreline of Haley Road (an unsurveyed and undedicated road); thence generally northerly along that centreline to the prolongation westerly of the southern boundary of Location 1793, a point on a present northern boundary of State Forest Number 33; thence generally northeasterly and generally southeasterly along boundaries of that state forest to the northwestern corner of the southern severance of Location 4344; thence southerly, easterly and northerly along boundaries of that severance and onwards to the southeastern corner of the northern severance of that location; thence northerly, westerly and southerly along boundaries of that severance to the right bank of the Ludlow River; thence generally northwesterly downwards along that bank to the southwestern corner of the western severance of Location 2717; thence easterly along the southern boundary of that severance and onwards to and easterly, northerly and westerly along boundaries of the eastern severance of that location to the northeastern corner of the eastern severance of Location 2721; thence westerly along the northern boundary of that severance to its northwestern corner, a point on a present southwestern boundary of State Forest Number 28; thence generally northwesterly along boundaries of that State Forest to the southeastern corner of the northeastern severance of Location 2716; thence west to the centreline of Road Number 4630; thence generally northwesterly and generally northeasterly along that centreline and onwards to the centreline of Goodwood Road; thence generally northwesterly along that centreline to the prolongation easterly of the centreline of Plantation Road; thence westerly to and generally westerly, generally southwesterly and again generally westerly along that centreline and onwards to the centreline of portion of State Forest Number 12, formerly Road Number 3888, as surveyed and shown on Department of Land Administration Original Plan Wellington 126; thence generally northwesterly along that centreline and onwards to the centreline of the Bunbury-Busselton Railway; thence northeasterly along that centreline to the prolongation easterly of the easternmost southern boundary of Location 1133; thence

westerly to and westerly, southerly and again westerly along boundaries of that location and onwards to the centreline of Bussell Highway; thence northeasterly along that centreline to the prolongation easterly of the centreline of Road Number 4038; thence westerly to and along that centreline to the centreline of McCharlies Road; thence southwesterly along that centreline and onwards to the centreline of Ludlow Road North; thence generally northwesterly and generally northeasterly along that centreline to the prolongation southeasterly of the northeastern boundary of Stirling Estate Lot 107; thence northwesterly to and along that boundary and onwards to a northwestern boundary of Lot 258 (Reserve 25037); thence generally southwesterly and northwesterly along boundaries of that lot to the southern corner of the northeastern severance of Wellington Location 63; thence generally northwesterly along boundaries of that severance to the High Water Mark of the Indian Ocean and thence generally southwesterly along that water mark to the starting point.

Department of Land Administration Public Plans: Busselton SW, NE, SE, Whicher NW, NE, Cambray Capel SW, SE, NE, NW, BF30(10)7.2.

By His Excellency's Command,

D. G. BLIGHT, Clerk of the Council.

AG306

SOIL AND LAND CONSERVATION ACT 1945

SOIL AND LAND CONSERVATION (DARDANUP LAND CONSERVATION DISTRICT) AMENDMENT ORDER 1993

Made by His Excellency the Governor in Executive Council under section 23 (2d) of the Soil and Land Conservation Act 1945 and on the recommendation of the Minister for Primary Industry.

Citation

1. This order may be cited as the Soil and Land Conservation (Dardanup Land Conservation District) Amendment Order 1993.

Principal Order

2. In this order the Soil and Land Conservation (Dardanup Land Conservation District) Order 1992* is referred to as the principal order.

[*Published in the Gazette on 11 September 1992 at pp. 4595-97.]

Schedule repealed and a schedule substituted

3. The Schedule to the principal order is repealed and the following Schedule is substituted—

Schedule

(Clause 3)

Dardanup Land Conservation District

All that portion of land bounded by lines starting from the intersection of the left bank of the Collie River with the centreline of the Australind Bypass a point on a present northern boundary of the Shire of Dardanup and extending generally northeasterly along that centreline to the prolongation northwesterly of the centreline of Raymond Road; thence southeasterly to and generally southeasterly, generally easterly and again generally southeasterly along that centreline and onwards to and generally southeasterly and generally northeasterly along the centreline of Coalfields Road to the prolongation northeasterly of the northernmost southeastern boundary of Lot 23 of Wellington Location 5, as shown on Office of Titles Plan 10674; thence southwesterly to and southwesterly and southerly along boundaries of that lot and southerly along the eastern boundary of Lot 28, as shown on Office of Titles Plan 15118 to the northwestern corner of Location 734; thence easterly and southerly along boundaries of that location to the northern boundary of Location 686; thence easterly, southerly and westerly along boundaries of that location and westerly along the southern boundary of Location 734 to the eastern boundary of Lot 28 of Location 5; thence southerly along that boundary and southerly along the southernmost eastern boundary of Lot 25, as shown on Office of Titles Plan 10674 and onwards to the left bank of the Collie River; thence generally southeasterly upwards along that bank to the western boundary of Wellington Dam Catchment Area; thence generally southerly along that boundary to the centreline of South Road; thence generally southwesterly along that centreline to the prolongation easterly of the centreline of Pattersons Road; thence westerly to and generally southwesterly along that centreline and onwards to the centreline of Road Number 1104; thence generally northwesterly and generally westerly along that centreline to the centreline of Road Number 3750; thence generally southerly and generally southwesterly along that centreline to the prolongation easterly of the centreline of Road Number 1166; thence westerly to and generally westerly along that centreline and onwards to the easternmost eastern boundary of

Location 1141; thence southerly along that boundary and southerly, westerly, southwesterly and again southerly along boundaries of the central severance of Location 4549 to the southwestern corner of that severance; thence westerly to and along the northern boundary of Location 626 and westerly along the northern boundary of Reserve 21583 and onwards to the southeastern corner of the western severance of Location 1244; thence westerly and northerly along boundaries of that severance to the northeastern corner of the northeastern severance of Location 2419, a point on a present southern boundary of the Shire of Dardanup; thence westerly, southerly, again westerly, again westerly, again westerly, and again northerly along boundaries of that shire to the northeastern corner of Boyanup Agricultural Area Lot 206; thence westerly along the northern boundary of that lot and westerly along the northern boundary of the northern severance of Wellington Location 2640 and onwards to the centreline of Hurst Road; thence generally northwesterly along that centreline to the prolongation westerly of the northern boundary of the eastern severance of Location 2627, a point on a present southern boundary of the Shire of Capel; thence easterly and northerly along boundaries of that shire to the centreline of Joshua Creek; thence generally westerly along that centreline to the right bank of the Preston River; thence generally northwesterly downwards along that bank to the southernmost eastern boundary of Location 5133 (Reserve 31866), a point on a present western boundary of the Shire of Dardanup and thence generally northerly and generally northeasterly along boundaries of that shire to the starting point.

Department Of Land Administration Public Plans:

125000's: Burekup NE, SE, Donnybrook NE, NW, Bunbury SE

1:10000's: BG30/1.5, 2.3 & Pt 2.4, 2.5, 2.6, 2.7, 2.8, 3.7, 3.8, 1:2000's: BG30/05.30, 05.31, 05.32, 05.33, 05.34, 06.34, 06.35, 06.36, 07.12, 07.14, 07.15, 08.11, 08.12, 12.35.

By His Excellency's Command,

D. G. BLIGHT, Clerk of the Council.

AG307

SOIL AND LAND CONSERVATION ACT 1945

SOIL AND LAND CONSERVATION (NEWDEGATE LAND CONSERVATION **DISTRICT) ORDER 1993**

Made by His Excellency the Governor in Executive Council under Sections 22 and 23 of the Soil and Land Conservation Act 1945 and on the recommendation of the Minister for Primary Industry.

Citation

1. This order may be cited as the Soil and Land Conservation (Newdegate Land Conservation District) Order 1993.

Interpretation

- 2. In this order—
 - "appointed member" means a person appointed under clause 5 (1)(b), (c), (d) or (e) to be a member of the committee;
 - "committee" means that Land Conservation District Committee for the Newdegate Land Conservation District:
 - "member" means a member of the committee;
 - "the district" means the Newdegate Land Conservation District constituted by
 - "the producer organisation" means the bodies known respectively as the Western Australian Farmers Federation (Inc.) and the Pastoralists and Graziers Association of Western Australia.

Newdegate Land Conservation District

The land described in the Schedule to this order is hereby constituted the Newdegate Land Conservation District.

Establishment of the committee

4. Pursuant to Section 23 (2) of the Soil and Land Conservation Act 1945 there is hereby established for the district a land conservation district committee to be known as the Land Conservation District Committee for the Newdegate Land Conservation District.

Constitution of the committee

- 5. (1) It is hereby determined, on the recommendation of the Minister, after consultation with the Shire of Lake Grace, that the committee shall comprise 14 members of whom—
 - (a) one shall be the Commissioner of Soil and Land Conservation or his nominee;
 - (b) one shall be appointed by the Minister on the nomination of the Shire of Lake Grace;
 - (c) 2 shall be appointed in accordance with subclause (2);
 - (d) one shall be appointed in accordance with subclause (3);
 - (e) 9 shall be appointed by the Minister and shall be persons actively engaged in, or affected by or associated with, land use in the district.
- (2) The Western Australian Farmers Federation (Inc.) shall submit to the Minister a panel containing the names of persons willing to be appointed as members of the committee and, where such a panel is submitted in accordance with this order, 2 persons whose names appear on the panel shall be appointed by the Minister.
- (3) The Pastoralists and Graziers Association of Western Australia shall submit to the Minister a panel containing the names of persons willing to be appointed as members of the committee and, where such a panel is submitted in accordance with this order, one person whose name appears on the panel shall be appointed by the Minister.
- (4) Subject to this clause, each appointed member shall hold office for such period not exceeding 3 years as is specified in the instrument of his appointment and is eligible for reappointment.
- (5) The Minister may grant leave of absence to an appointed member on such terms and conditions as the Minister determines.
- (6) The Minister may terminate the appointment of an appointed member for inability, inefficiency or misbehaviour.
- (7) If an appointed member—
 - (a) is or becomes an undischarged bankrupt or person whose property is subject to an order or arrangement under the laws relating to bankruptcy;
 - (b) has his appointment terminated by the Minister, pursuant to subclause (6);
 - (c) is absent, except on leave duly granted by the Minister, from 3 consecutive meetings of the committee of which he has had notice; or
 - (d) resigns his office by written notice addressed to the Minister,

the office of that appointed member becomes vacant.

Proceedings of the committee

- 6. (1) The committee shall hold its meetings at such place on such days and at such intervals as the committee shall from time to time determine.
- (2) At any meeting of the committee-
 - (a) a majority of the members constitute a quorum;
 - (b) the Chairman shall preside and where he is absent from the meeting the members may appoint one of their number to preside at that meeting;
 - (c) each member present is entitled to a deliberative vote; and
 - (d) where the votes cast on any question are equally divided the Chairman, or the presiding member in terms of paragraph (b), shall have a casting vote.
- (3) The committee shall cause accurate minutes to be kept of the proceedings at its meetings.
- (4) To the extent that it is not prescribed, the committee may determine its own procedure.

Schedule

(Clause 3)

Newdegate Land Conservation District

All that portion of land bounded by lines starting from the intersection of the centreline of the Lake Grace-Newdegate Railway with the centreline of Road Number 9410 and extending generally northerly and generally northeasterly along the lastmentioned centreline to the prolongation southwesterly of the southeastern boundary of Roe

Location 783; thence northeasterly to the southern corner of that location; thence generally southerly, easterly, southerly, again easterly, northerly and again easterly along boundaries of Location 868 to the westernmost southwestern corner of Location 2686; thence easterly, southerly, generally easterly, northerly and again easterly along boundaries of that location and onwards to the southwestern corner of the southern severance of Location 3072 (Class A Reserve 32549); thence generally northwesterly along boundaries of that severance and onwards to and along the western boundary of the northern severance of the lastmentioned location and again onwards to the westernmost southwestern corner of Location 2976; thence generally northerly and easterly along boundaries of that location to the westernmost northwestern corner of Location 2462; thence southerly and easterly along boundaries of that location and onwards to the northwestern boundary of the eastern severance of Location 2882; thence southwesterly and easterly along boundaries of that severance and easterly along the northern boundary of the western severance of Location 1266 and onwards to the northernmost northwestern corner of the eastern severance of the lastmentioned location; thence easterly and southerly along boundaries of that severance to the southwestern corner of Location 3037; thence easterly, northerly and again easterly along boundaries of that location to the western boundary of Location 3038; thence southerly and easterly along boundaries of that location and onwards to the western boundary of Location 3036; thence southerly, easterly and northerly along boundaries of that location to the northernmost northwestern corner of the western severance of Location 966; thence easterly along the northern boundary of that severance and onwards to the centreline of Dragon Rocks Road; thence generally northeasterly along that centreline and onwards to the centreline of Pingaring-Varley Road North; thence generally southeasterly along that centreline to the prolongation northerly of the centreline of Mount Vernon Road; thence southerly to and southerly and generally southeasterly along that centreline to the centreline of Mount Sheridan Road; thence southwesterly along that centreline to the centreline of Tonkin Road; thence generally southeasterly along that centreline and onwards to the centreline of Holt Rock Road South; thence generally southerly along that centreline and onwards to and generally southerly along the centreline of Tarco Road and again onwards to the centreline of Old Newdegate Road; thence easterly along that centreline to the prolongation northerly of the northernmost western boundary of Location 3026 (Reserve 36445); thence southerly to and southerly, westerly, again southerly, easterly and again southerly along boundaries of that location to the northwestern corner of Location 3016; thence southwesterly along the northwestern boundary of that location and onwards to the northeastern boundary of the northwestern severance of Location 2458; thence northwesterly and generally southwesterly along boundaries of that severance to the southernmost southeastern corner of Location 2307; thence generally westerly along boundaries of that location and westerly along the southern boundary of Location 2305 to the prolongation northeasterly of the southeastern boundary of Location 1051; thence southwesterly to and along that boundary and onwards to the eastern corner of the eastern severance of Kent Location 1024; thence southwesterly and westerly along boundaries of that severance and onwards to and along the southern boundary of the western severance of the lastmentioned location and again onwards to the easternmost northeastern boundary of Location 995; thence generally southerly and westerly along boundaries of that location and onwards to the centreline of Road Number 8834; thence generally northerly and generally northwesterly along that centreline to the prolongation easterly of the southern boundary of Roe Location 3052; thence westerly to the prolongation southerly of the western boundary of Location 3109; thence northerly to and along that boundary, northerly along the westernmost western boundary of Location 826 and northerly along the western boundary of Location 870 to the southern boundary of Location 2294; thence westerly along that boundary and westerly, northerly and generally northwesterly along boundaries of Location 3102 (Class A Reserve 25113) to the prolongation easterly of the southern boundary of Location 502; thence westerly to and along that boundary and onwards to a western side of Lockhart Road; thence southerly along that side to the southwestern side of Dyke Road; thence northwesterly along that side to the centreline of Grant Williams Road; thence northerly along that centreline and onwards to the centreline of Newdegate Road; thence generally northeasterly along that centreline to the prolongation southeasterly of the centreline of Beynon Road; thence northwesterly to and generally northwesterly along that centreline and onwards to the centreline of Mallee Hill Road; thence westerly and southwesterly along that centreline to the centreline of Burngup Road South; thence generally northwesterly and generally northerly along that centreline to the centreline of the Lake Grace-Newdegate Railway and thence generally southwesterly along that centreline to the starting point.

Department of Land Administration Public Plans: Burngup, Pingaring, Eclipse Lake, Dragon Rocks, Gulson, Bowler, Lake Cobham, Magenta, Lake Bryde & Lake Biddy 1:50000's.

By His Excellency's Command,

AG308

STOCK (BRANDS AND MOVEMENT) ACT 1970

STOCK (BRANDS AND MOVEMENT) AMENDMENT REGULATIONS 1993

Made by His Excellency the Governor in Executive Council.

Citation

1. These regulations may be cited as the Stock (Brands and Movement) Amendment Regulations 1993.

Regulation 11A inserted

- 2. After regulation 11 of the Stock (Brands and Movement) Regulations 1972*, the following regulation is inserted —
- " 11A. For the purposes of section 30 (2) (a) of the Act, the prescribed details of identification that are to appear on an appropriate waybill are
 - (a) in the case of a calf -
 - (i) the sex, breed and colour of the calf;
 - (ii) the registered brand of the proprietor of the calf;
 - (iii) if the calf is required to be identified by a tag under regulation 80 of the *Enzootic Diseases* Regulations 1970, the number of that tag; and
 - (iv) if the calf originates from a registered dairy herd, the licence number of that dairy herd;

or

- (b) in the case of a foal -
 - (i) the sex, breed and colour of the foal; and
 - (ii) the registered brand of the proprietor of the
- [* Published in the Gazette of 30 June 1972 at pp. 2205-12. For amendments to 23 March 1993 see 1991 Index to Legislation of Western Australia, pp. 499-500, and Gazette of 24 July 1992 at pp. 3608-9.]

By His Excellency's Command,

D. G. BLIGHT, Clerk of the Council.

AG309

ARTIFICIAL BREEDING OF STOCK ACT 1965

PROHIBITION OF IMPORTATION (JOHNES DISEASE) NOTICE 1993

Made by the Minister under section 9.

Citation

1. This notice may be cited as the Prohibition of Importation (Johnes Disease) Notice 1993.

Prohibition of importation of semen

2. The introduction into or use within the State of semen obtained from a ram which has grazed, within the 5 years prior to collection of the semen, on a property on which Johnes disease exists or is known or suspected to have existed within those 5 years, is prohibited.

AG310

PLANT DISEASES ACT 1914

PLANT DISEASES (CODLING MOTH) NOTICE No. 2 1993

Made by the Minister under section 12.

Citation

1. This notice may be cited as the Plant Diseases (Codling Moth) Notice No. 2 1993.

Commencement

2. This notice shall come into operation on Friday, 23 April 1993.

Definition of Disease

3. For the purposes of this notice-

"disease" means the disease known as codling moth (Cydia pomonella).

Declaration of Infested Area

4. The portion of the State defined in the Schedule to this notice is infested with disease.

Schedule

[Clause 4]

Infested Area

The whole of the area within a 10 km radius of the intersection of Hunton Road and Hassell Highway, Upper Kalgan.

MONTY HOUSE, Minister for Primary Industry.

AG401

STOCK DISEASES (REGULATIONS) ACT 1968

Department of Agriculture, South Perth, 15 April, 1993.

781/90.

His Excellency the Governor in Executive Council has been pleased to appoint pursuant to section 8 (1) of the Stock Diseases (Regulations) Act 1968 John Reginald Edwards as the Chief Inspector of Stock.

M. D. CARROLL, Director General of Agriculture.

AG402

PLANT DISEASES ACT 1914

Department of Agriculture, South Perth, 14 April 1993.

I, the undersigned Minister for Primary Industry, being the Minister responsible for the administration of the Plant Diseases Act 1914, hereby appoint the following persons as Inspectors pursuant to section 7(2) of the said Act:

Barry William Heard
Kimberley Peter Walker Fisher
David Wayne Trembath
Colleen Dupe
Terence Rowland O'Neill
Timothy Gerard Plunkett
Lindsay Ross Ward
Richard John Watkins
Ian Richard Hogg
Franklyn Penrhyn Randell
John Henry Collins
William Mitchell Woods

MONTY HOUSE, Minister for Primary Industry.

Conservation and Land Management

CM401

SHOALWATER ISLANDS MARINE PARK

Compatible Operations Notice Call For Submissions

The Department of Conservation and Land Management intends to license tour operations in the Shoalwater Islands Marine Park.

Licences will be issued for up to five years.

Unlike Penguin Island, for which there is a management plan that provides for the issuing of licences, no management plan has been prepared for the Shoalwater Islands Marine Park.

In the absence of a management plan, the CALM Act 1984 requires the Department to inform the public and to seek comment on its intention.

Submissions are invited until 4.00 pm on Friday, 25th June, 1993.

Further details may be obtained from Peter Sharp, Department of CALM, Pinnacle House, 16 Ogilvie Road, Mt Pleasant, 6153, telephone (09) 364 0777, or Peter Dans, Department of CALM, Shoalwater Islands Office (09) 592 5191.

SYD SHEA, Executive Director, Department of Conservation and Land Management.

CM402

TORNDIRRUP NATIONAL PARK

Compatible Operations Notice

Call For Submissions

The Department of Conservation and Land Management has been approached to license a vendor to operate a refreshment van at the Gap car park in the Torndirrup National Park.

The Department will call for "Expressions of Interest" from parties seeking a licence which may be issued for up to five years if the "Compatible Operations Notice" is favourably assessed.

However, as no management plan has been prepared for the Torndirrup National Park, the CALM Act 1984 requires the Department to inform the public and to seek comment on the proposal. Submissions are invited until 4.00 pm on Friday, 25th June, 1993.

Further details may be obtained from Terry Passmore, Department of CALM, 44 Serpentine Road, Albany 6330, telephone (098) 41 7133.

SYD SHEA, Executive Director, Department of Conservation and Land Management.

CONSUMER AFFAIRS

CN301

RETAIL TRADING HOURS ACT 1987

RETAIL TRADING HOURS EXEMPTION ORDER (No. 8) 1993

Made by the Minister for Consumer Affairs under section 5.

Citation

1. This Order may be cited as the Retail Trading Hours Exemption Order (No. 8) 1993.

Extended trading hours

2. Section 12 of the Retail Trading Hours Act does not apply to the general retail shops specified in Column 1 of the Schedule during the periods specified opposite and corresponding to those general retail shops in Column 2 of the Schedule.

Schedule

Column 1

General Retail Shops

Column 2

Days and Hours of Exemption

All general shops located within the boundaries of the City of Mandurah.

Monday, 26 April 1993, between the hours of 8.00 am and 5.00 pm.

PETER FOSS, Minister for Health; The Arts; Consumer Affairs.

CN302

RETAIL TRADING HOURS ACT 1987

RETAIL TRADING HOURS EXEMPTION ORDER (No. 7) 1993

Made by the Minister for Consumer Affairs under section 5.

Citation

1. This Order may be cited as the Retail Trading Hours Exemption Order (No. 7) 1993.

Exemption

2. Persons operating general retail shops within the Town of Albany, for the purposes of the Stirling Terrace Festival and associated events, are exempted from the *Retail Trading Hours Act 1987* during the periods specified in the Schedule.

Schedule

Saturday, 8 May 1993—1.00 pm to 6.00 pm

PETER FOSS, Minister for Health; The Arts; Consumer Affairs.

CN303

RETAIL TRADING HOURS ACT 1987

RETAIL TRADING HOURS EXEMPTION ORDER (No. 9) 1993

Made by the Minister for Consumer Affairs under section 5.

Citation

1. This Order may be cited as the Retail Trading Hours Exemption Order (No. 9) 1993.

Extended Trading Hours

2. Section 12 of the Retail Trading Hours Act 1987 does not apply to the general retail shops specified in Column 1 of the Schedule on the days or during the hours specified opposite and corresponding to those general retail shops in Column 2 of the Schedule.

Schedule

Column 1

General Retail Shops

Column 2
Days and Hours of Exemption

 Townsites of Jurien, Cervantes, Augusta, Cowaramup, Gracetown, Prevelly Park, Witchcliffe, Mowen, Karridale, Dongara, Kalbarri, Port Denison, Port Gregory, Pemberton, Busselton, localities of Horrocks, Two Rocks and Yanchep. Monday, 26 April 1993, between the hours of 8.00 am and 9.00 pm.

 City of Rockingham, localities of Rockingham Park, Safety Bay and Shoalwater Bay.

Monday, 26 April 1993, between the hours of 10.00 am and 5.00 pm.

PETER FOSS, Minister for Health; The Arts; Consumer Affairs.

CN304

PETROLEUM PRODUCTS PRICING ACT 1983

PETROLEUM PRODUCTS PRICING (MAXIMUM PRICES FOR MOTOR FUEL) REVOCATION ORDER 1993

Made by the Commissioner under section 12.

Citation

1. This order may be cited as the Petroleum Products Pricing (Maximum Prices for Motor Fuel) Revocation Order 1993.

Commencement

This Order takes effect on 26 April 1993.

Order revoked

3. The Petroleum Products Pricing (Maximum Prices for Motor Fuel) Order 1984* is revoked.

[*Published in the Gazette of 3 February 1984 at pp. 325-7. For amendments to 19 April 1993 see Index to Legislation of Western Australia, p. 443, and Gazette of 14 and 21 January, 28 February, 4 and 13 March, 1, 11, 14, 18 and 29 May, 5, 16 and 26 June, 11 September and 4, 8 and 16 December 1992, and 5 and 13 January, 26 February, 12 March and 8 and 16 April 1993.]

DR MARTYN FORREST, Prices Commissioner.

CN401

PETROLEUM PRODUCTS PRICING ACT 1983

PREVENTION OF EXCESSIVE PRICES (DECLARATION OF GOODS AND SERVICES) REVOCATION NOTICE 1993

Made by the Minister under section 10.

Citation

1. This notice may be cited as the Prevention of Excessive Prices (Declaration of Goods and Services) Revocation Notice 1993.

Commencement

2. This notice takes effect on 26 April 1993.

Notice revoked

3. The Prevention of Excessive Prices (Declaration of Goods and Services) Notice 1983* is revoked.

[*Published in the Gazette of 31 March 1983 at pp. 1118-9.]

PETER FOSS, Minister for Health; The Arts; Consumer Affairs.

CROWN LAW

CW401

NOTICE OF APPOINTMENT OF STIPENDIARY MAGISTRATE

His Excellency the Governor has been pleased to appoint Kieran Michael Boothman to be-

- (a) a stipendiary magistrate under the Stipendiary Magistrates Act 1957;
- (b) a warden of mines under the Mining Act 1978; and
- (c) a Children's Court magistrate under the Children's Court of Western Australia Act 1988, as from and including 27 April 1993.

D. G. DOIG, Under Secretary for Law.

DISABILITY SERVICES

DS301

DISABILITY SERVICES ACT 1992

DISABILITY SERVICES (APPOINTMENT OF ADVISORY COUNCIL) INSTRUMENT 1993

Made by the Minister under section 11 of the Act.

Citation

1. This instrument may be cited as the Disability Services (Appointment of Advisory Council) Instrument 1993.

Interpretation

2. In this instrument —

"Advisory Council" means the Advisory Council for Disability Services established under section 11 (1) of the Act;

"the Act" means the Disability Services Act 1992.

Appointment of members

3. Under section 11 of the Act the following persons are appointed as members of the Advisory Council:

LOUISA M ALESSANDRI

JOHN K HAYES

JENNIFER AU YEONG

VIVIENNE HUNTSMAN

GUY B BASKIN

RONALD JOACHIM

CAROLINE J BRAZIER

CHRISTINE KERR

JOHN C BYRNE

EVE LUCAS

ELLEN FRENCH

ALISTER J SHIELDS

Chairperson

4. Under clause 2 (1) of Schedule 3 to the Act ALISTER SHIELDS is appointed as chairperson of the Advisory Council.

Term of office

5. The term of office of the members appointed under clause 3 shall expire on 30 November 1993.

Dated 19th day of April 1993.

K. J. MINSON, Minister for Disability Services.

FISHERIES

FI301

FISHERIES ACT 1905

PILBARA FISH TRAWL FISHERY—DIRECTIONS TO LICENSING OFFICERS AMENDMENT NOTICE

Notice No. 588

FD 134/75.

1. Pursuant to section 17 I hereby amend the Pilbara Fish Trawl Fishery—Directions to Licensing Officers Notice No. 546*.

Principal Notice

2. In this notice the Pilbara Trawl Fishery—Directions to Licensing Officers Notice No. 546* is referred to as the principal notice.

Schedule amended

3. Zone 2 of Schedule 3 of the principal notice is amended by deleting " $116^{\circ}45'$ " where it appears in lines two and three and substituting " 116° ".

[*Published in the Gazette of 22 December 1992.]

Dated this 8th day of April 1993.

MONTY HOUSE, Minister for Fisheries.

FI302

FISHERIES ACT 1905

PILBARA FISH TRAWL FISHERY AMENDMENT NOTICE 1993 Notice No. 589

FD 134/75.

Made by the Minister under sections 10 and 11.

Citation

1. This notice may be cited as the Pilbara Fish Trawl Fishery Amendment Notice 1993.

Principal Notice

2. In this notice the *Pilbara Fish Trawl Fishery Notice 1992 Notice No. 545** is referred to as the principal notice.

Schedule amended

3. Zone 2 of Schedule 2 of the principal notice is amended by deleting " $116^{\circ}45'$ " where it appears in lines two and three and substituting " 116° ".

[*Published in the Gazette of 22 December 1992.]

Dated this 8th day of April 1993.

MONTY HOUSE, Minister for Fisheries.

FI303

FISHERIES ACT 1905

FISHERIES AMENDMENT REGULATIONS (NO. 2) 1993

Made by His Excellency the Governor in Executive Council.

Citation

1. These regulations may be cited as the Fisheries Amendment Regulations (No. 2) 1993.

The Schedule amended

- 2. The Schedule to the Fisheries Regulations 1938* is amended
 - (a) in item 3A (a) by deleting "450" and substituting the following —

 "470.00":
 - (b) in item 3A (b) by deleting "900" and substituting the following —

 " 930.00 ";
 - (c) in item 3A (c) by deleting "1120" and substituting the following —

 " 1 160.00 ";
 - (d) in item 3A (d) by deleting "680" and substituting the following —

 " 700.00 ":
 - (e) in item 3A (e) by deleting "220" and substituting the following —

 "230.00":
 - (f) in item 3A (f) by deleting "220" and substituting the following —

 " 230.00 ";
 - (g) in item 3A (g) by deleting "220" and substituting the following —

 " 230.00 ";
 - (h) in item 3B by deleting "25" and substituting the following —

 " 26 00 ":
 - (i) in item 3C by deleting "25" and substituting the following —

 " 26.00 ";
 - (j) in item 7 (a) by deleting "1 900.00" and substituting the following
 - 4 800.00 **"**

- (k) in item 7 (b) by deleting "3 100.00" and substituting the following
 - " 3 500.00 ";
- (l) in item 7 (c) by deleting "1 300.00" and substituting the following
 - " 2 200.00 "
- (m) in item 12 (a) by deleting "4.50" and substituting the following —

 " 5.50 ":
- (n) in item 16 (a) by deleting "10 000.00" and substituting the following
 - " 14 400.00 ";
- (o) in item 16 (b) by deleting "400.00" and substituting the following —

 " 1 200.00 ";
- (p) in item 17 by deleting "4.50" and substituting the following —"5.50":
- (q) in item 18A (a) by deleting "470.00" and substituting the following
 - **"** 600 ";
- (r) in item 18A (b) by deleting "190.00" and substituting the following
 - " 170.00 "; and
- (s) in item 18A (c) by deleting "40.00" and substituting the following —

 " 20.00 ".
- [* Reprinted as at 15 September 1988.
 For amendments to 17 March 1993 see 1991 Index to Legislation of Western Australia, pp. 324-29, and Gazette of 31 January, 28 February, 27 March, 8 May, 5, 16 and 30 June, 28 July and 23 October 1992 and 9 March 1993.]

By His Excellency's Command,

D. G. BLIGHT, Clerk of the Council.

FI304

FISHERIES ACT 1905

FISH TRAP RESTRICTIONS AMENDMENT NOTICE 1993 Notice No. 603

FD 401/77.

Made by the Minister under section 11.

Citation

1. This notice may be cited as the Fish Trap Restrictions Amendment Notice 1993.

Principal Notice

2. In this notice the Fish Trap Restrictions Notice 1990 No. 462* is referred to as the principal notice.

Clause 2 amended

- 3. Clause 2 of the principal notice is amended-
 - (a) by deleting paragraph (b);
 - (b) by deleting "(c)" and substituting "(b)"; and
 - (c) by deleting "(d)" and substituting "(c)".

[*Published in the Gazette on 23 November 1990 p. 5787. Amended by Notice No. 517 published in the Gazette on 8 November 1991 p. 5723.]

Dated this 8th day of April 1993.

MONTY HOUSE, Minister for Fisheries.

LAND ADMINISTRATION

LA101

CORRECTION

DOLA File 661/992PF No. 3.

In the notice at page 4961 of the Government Gazette dated 9 October 1992 in respect to Schedule 2 (Item No. 1) the reference to Folio 1001 is amended to read Folio 001.

A. A. SKINNER, Chief Executive.

LA102

CORRECTION

DOLA File: 3169/979.

In the notice at page 1657 of the Government Gazette dated 19 March 1993 in respect to Reserve No. 42351 the reference to Location 11273 is amended to read Location 11723.

A. A. SKINNER, Chief Executive.

LA201

LAND ACT 1933

ORDERS IN COUNCIL

(Vesting of Reserves)

By the direction of His Excellency the Governor under section 33 (2), the following reserve has been vested.

DOLA File: 2455/992.

Reserve No. 42621 (Kalbarri Lot 991) vested in The State Energy Commission of Western Australia for the designated purpose of "Padmount Site".

Local Authority—Shire of Northampton.

DOLA File: 2499/991.

Reserve No. 42624 (Avon Locations 24267, 24268 and 24374) vested in the Shire of Bruce Rock for the designated purpose of "Gravel".

DOLA File: 729/992.

Reserve No. 42668 (Kelmscott Lot 249) vested in the City of Armadale for the designated purpose of "Public Utilities Services".

DOLA File: 4017/989

Reserve No. 22996 (Sussex Location 4956) vested in the Shire of Busselton for "Recreation and Community Purposes" with power, subject to the approval in writing of the Minister for Lands to each and every lease or assignment of lease being first obtained, to lease the whole or any portion thereof for any term not exceeding twenty one (21) years from the date of the lease.

DOLA File: 2434/884V3.

Reserve No. 19291 (Ashburton Location 173) vested in Shire of Ashburton for the designated purpose of "Common".

DOLA File: 1144/965.

Reserve No. 28262 (Geraldton Lots 1179, 1180, 1181, 1183, 1185, 1186, 2351, 2475 and 2476) vested in the City of Geraldton for the designated purpose of "Recreation and Conservation".

DOLA File: 6115/927.

Reserve No. 19746 (Wyndham Lot 440) vested in the Shire of Wyndham-East Kimberley for the designated purpose of "Cemetery (Afghans)".

DOLA File: 1735/992.

Reserve No. 42386 (Cockburn Sound Location 4045) vested in the Honourable Montague Grant House M.L.A. Minister for Fisheries for the time being and his successors in office for the designated purpose of "Office Site (Fisheries Department)".

Local Authority—City of Mandurah.

DOLA File: 3810/967V2.

Reserve No. 29815 (Swan Location 11858) vested jointly in The Agriculture Protection Board of Western Australia and the Executive Director of the Department of Conservation and Land Management. for the designated purpose of "Use and Requirements of the Agriculture Protection Board and Conservation".

Local Authority-Shire of Kalamunda.

DOLA File: 779/993.

Reserve No. 42639 (Wiluna Lot 1488) vested in the Shire of Wiluna for the designated purpose of "Recreation" with power, subject to the approval in writing of the Minister for Lands to each and every lease or assignment of lease being first obtained, to lease the whole or any portion thereof for any term not exceeding twenty one (21) years from the date of the lease.

DOLA File: 2194/1992

Reserve No. 42567 (Jandakot Agricultural Area Lot 636) vested in the City of Canning for the designated purpose of "Public Recreation".

DOLA File: 2322/992

Reserve No. 42566 (Wellington Location 5636) vested in the City of Bunbury for the designated purpose of "Public Recreation".

DOLA File: 2411/1992

Reserve No. 42570 (Canning Location 3821) vested in the City of Canning for the designated purpose of "Public Recreation".

DOLA File: 1953/1992

Reserve No. 42578 (Moora Lot 404) vested in the Shire of Moora for the designated purpose of "Public Recreation".

DOLA File: 2641/1992

Reserve No. 42579 (Moora Lot 406) vested in the Shire of Moora for the designated purpose of "Public Recreation".

DOLA File: 1950/1992

Reserve No. 42580 (Victoria Location 11949) vested in the City of Geraldton for the designated purpose of "Public Recreation".

DOLA File: 2323/1992

Reserve No. 42586 (Plantagenet Location 7734) vested in the Shire of Denmark for the designated purpose of "Public Recreation".

DOLA File: 2440/1992

Reserve No. 42582 (Wellington Location 5640) vested in the Shire of Harvey for the designated purpose of "Public Recreation".

DOLA File: 2439/1992

Reserve No. 42589 (Wellington Location 5639) vested in the Shire of Dardanup for the designated purpose of "Public Recreation".

DOLA File: 1895/1992

Reserve No. 42596 (Jandakot Agricultural Area Lot 633) vested in the City of Canning for the designated purpose of "Public Recreation".

DOLA File: 2405/1992

Reserve No. 42590 (Victoria Location 11955) vested in the Shire of Irwin for the designated purpose of "Public Recreation".

DOLA File: 2636/1992

Reserve No. 42587 (Waroona Lot 406) vested in the Shire of Waroona for the designated purpose of "Public Recreation".

DOLA File: 1317/1980

Reserve No. 42594 (Northam Lot 424) vested in the Town of Northam for the designated purpose of "Public Recreation".

DOLA File: 511/963.

Reserve No. 42649 (Roe Location 3126) vested in the Shire of Kondinin for the designated purpose of "Gravel".

DOLA File: 803/993.

Reserve No. 42650 (Roe Location 3127) vested in the Shire of Kulin for the designated purpose of "Gravel".

DOLA File: 2875/989.

Reserve No. 42503 (Dinninup Lot 52) vested in the Australian and Overseas Telecommunications Corporation Limited for the designated purpose of "Country Automatic Exchange Site".

Local Authority-Shire of Boyup Brook.

DOLA File: 490/992

Reserve No. 42035 (Cockburn Sound Location 3074) vested in the City of Melville. for the designated purpose of "Depot Site".

DOLA File: 1563/992.

Reserve No. 42648 (Peel Estate Lot 1379) vested in the Water Authority of Western Australia for the designated purpose of "Drainage".

Local Authority-Shire of Serpentine-Jarrahdale.

DOLA File: 2908/978.

Reserve No. 36026 (Plantagenet Location 7430) vested in the Shire of Denmark for the designated purpose of "Recreation".

DOLA File: 2156/975.

Reserve No. 34192 (Kalamunda Lot 585) vested in the Shire of Kalamunda for the designated purpose of "Drain".

DOLA File: 2927/972.

Reserve No. 42631 (Roe Location 2966) vested in the Australian and Overseas Telecommunications Corporation Limited for the designated purpose of "Country Automatic Exchange Site".

Local Authority-Shire of Ravensthorpe.

DOLA File: 2691/991.

Reserve No. 41981 (Narrogin Lots 1649 and 1653) vested in the Town of Narrogin for the designated purpose of "Park and Recreation".

DOLA File: 3794/940.

Reserve No. 42657 (Kalgoorlie Lot 4888) vested in the Executive Director of the Department of Conservation and Land Management for the designated purpose of "Depot Site".

Local Authority-City of Kalgoorlie-Boulder.

DOLA File: 527/992.

Reserve No. 42061 (Malcolm Location 78) vested in the Shire of Leonora for the designated purpose of "Recreation" with power, subject to the approval in writing of the Minister for Lands to each and every lease or assignment of lease being first obtained, to lease the whole or any portion thereof for any term not exceeding twenty one (21) years from the date of the lease.

DOLA File: 3064/972.

Reserve No. 32246 (Boulder Lots 4513 and 4514) vested in the City of Kalgoorlie-Boulder. for the designated purpose of "Drainage".

DOLA File: 1894/988.

Reserve No. 40652 (Port Hedland Lot 5863) vested in the Town of Port Hedland for the designated purpose of "Recreation".

DOLA File: 2047/1992

Reserve No. 42571 (Canning Location 3805) vested in the City of Melville for the designated purpose of "Public Recreation".

DOLA File: 2193/1992

Reserve No. 42568 (Jandakot Agricultural Area Lot 637) vested in the City of Canning for the designated purpose of "Public Recreation".

DOLA File: 2281/1983

Reserve No. 42607 (Swan Location 11856) vested in the Shire of Kalamunda for the designated purpose of "Public Recreation".

DOLA File: 717/1993

Reserve No. 42604 (Cockburn Sound Location 4060) vested in the City of Rockingham for the designated purpose of "Public Recreation".

DOLA File: 1123/967.

Reserve No. 29384 (Canning Location 2154) vested in the Shire of Kalamunda for the designated purpose of "Public Recreation".

DOLA File: 1470/916V3.

Reserve No. 42662 (Plantagenet Location 2370) vested in the Shire of Tambellup for the designated purpose of "Landscape Protection".

DOLA File: 1642/992.

Reserve No. 42663 (Roe Location 3114) vested in the Shire of Lake Grace for the designated purpose of "Gravel" subject to the condition that rehabilitation of the Reserve shall be the responsibility of the Shire of Lake Grace and shall be in accordance with the specifications of the Department of Conservation and Land Management.

DOLA File: 557/973.

Reserve No. 32171 (Northam Lot 426) vested in the Town of Northam for the designated purpose of "Parking and Access" subject to the condition that the Town of Northam shall be responsible for the protection of all utility service mains existing on, over or under the demised land.

DOLA File: 2461/966.

Reserve No. 28268 (Kalamunda Lot 469) vested in the Shire of Kalamunda for the designated purpose of "Girl Guides" with power, subject to the approval in writing of the Minister for Lands to each and every lease or assignment of lease being first obtained, to lease the whole or any portion thereof for any term not exceeding twenty one (21) years from the date of the lease.

DOLA File: 623/968.

Reserve No. 31334 (Albany Lot 1392) vested in the Town of Albany for the designated purpose of "Public Recreation".

D. G. BLIGHT, Clerk of the Council.

LA202

LAND ACT 1933

ORDERS IN COUNCIL

(Revocation of Vestings)

By the direction of His Excellency the Governor under Section 34B(1), the following Orders in Council and associated Vesting Orders are revoked.

DOLA File: 2902/926

Order in Council gazetted on 28 February 1958 vesting Reserve No. 19280 in the Busselton Road Board for the designated purpose of "Community Centre".

DOLA File: 1975/928.

Order in Council gazetted on 22 February 1952 vesting Reserve No. 19903 in the Busselton Road Board for the designated purpose of "Recreation".

DOLA File: 4210/900.

Order in Council gazetted on 17 August 1934 vesting Reserve No. 7267 in the Sussex Road Board for the designated purpose of "Water".

Local Authority-Shire of Busselton.

DOLA File: 2952/964.

Order in Council gazetted on 26 February 1965 vesting Reserve No. 27312 (Geraldton Lots 1185 and 1186) in the Minister for Mines for the designated purpose of "Explosives".

Local Authority-City of Geraldton.

DOLA File: 1450/981.

Order in Council gazetted on 3 July 1981 vesting Reserve No. 37242 (Swan Location 10197) in The Agriculture Protection Board of Western Australia for the designated purpose of "Buffer Strip".

Local Authority—Shire of Kalamunda.

DOLA File: 2646/977.

Order in Council gazetted on 3 July 1981 vesting Reserve No. 35080 (Swan Locations 9743 and 10069) in The Agriculture Protection Board of Western Australia for the designated purpose of "Buffer Strip".

Local Authority—Shire of Kalamunda.

DOLA File: 3799/977.

Order in Council gazetted on 3 July 1981 vesting Reserve No. 35085 (Swan Location 9748) in The Agriculture Protection Board of Western Australia for the designated purpose of "Buffer Strip".

Local Authority—Shire of Kalamunda.

DOLA File: 3810/967V2.

Order in Council gazetted on 6 June 1969 vesting Reserve No. 29815 in The Agriculture Protection Board of Western Australia for the designated purpose of "Use and Requirements of the Agriculture Protection Board".

Local Authority-Shire of Kalamunda.

DOLA File: 5437/901.

Order in Council gazetted on 22 December 1978 vesting Reserve No. 7835 in the Shire of Wiluna for the designated purpose of "Racecourse and Equestrian Sports".

DOLA File: 1810/968.

Order in Council gazetted on 22 November 1985 vesting Reserve No. 39296 (Kwinana Lot M890) in the Town of Kwinana for the designated purpose of "Vehicle Parking".

DOLA File: 3250/968.

Order in Council gazetted on 30 May 1969 vesting Reserve No. 29797 (Kwinana Lot M1077) in the Shire of Kwinana for the designated purpose of "Pedestrian Access Way".

DOLA File: 2908/978.

Order in Council gazetted on 20 December 1991 vesting Reserve No. 36026 (Plantagenet Location 7430) in the Shire of Denmark for the designated purpose of "Gravel".

DOLA File: 2691/991.

Order in Council gazetted on 14 January 1992 vesting Reserve No. 41981 (Narrogin Lot 1649) in the Town of Narrogin for the designated purpose of "Park and Recreation".

DOLA File: 1877/973.

Order in Council gazetted on 13 September 1991 vesting Reserve No. 32327 (Boulder Lot 3251) in the City of Kalgoorlie-Boulder for the designated purpose of "Recreation".

DOLA File: 1873/973.

Order in Council gazetted on 15 March 1991 vesting Reserve No. 32323 (Boulder Lots 3289, 4030 and 4036) in the City of Kalgoorlie-Boulder for the designated purpose of "Recreation and Pedestrian Access Way".

DOLA File: 1894/988.

Order in Council gazetted on 16 September 1988 vesting Reserve No. 40652 (Port Hedland Lot 5699) in the Shire of Port Hedland for the designated purpose of "Recreation".

DOLA File: 557/973

Order in Council gazetted on 20 July 1973 vesting Reserve No. 32171 in the Town of Northam for the designated purpose of "Parking and Access".

DOLA File: 2461/966.

Order in Council gazetted on 17 April 1970 vesting Reserve No. 28268 in the Shire of Kalamunda for the designated purpose of "Hallsite".

DOLA File: 623/968.

Order in Council gazetted on 18 January 1991 vesting Reserve No. 31334 (Albany Lot 1232) in Town of Albany for the designated purpose of "Public Recreation".

D. G. BLIGHT, Clerk of the Council.

LA401

LAND ACT 1933

Wiluna Townsite AMENDMENT OF BOUNDARIES

DOLA File 3637/897V5.

His Excellency the Governor in Executive Council has been pleased to approve, under Section 10 of the Land Act 1933, of the amendment of the boundaries of Wiluna Townsite to include Crown Land and coincide with the boundaries shown on Reserve Diagram 1165.

Public Plans: Wiluna SE (25) and Wiluna Townsite.

A. A. SKINNER, Chief Executive.

LA402

LAND ACT 1933

Leonora Townsite
AMENDMENT OF BOUNDARIES

DOLA File 4653/897V6.

His Excellency the Governor in Executive Council has been pleased to approve, under Section 10 of the Land Act 1933, of the amendment of the boundaries of Leonora Townsite to include the area described in the Schedule hereunder.

Schedule

All that portion of land starting from the intersection of a present eastern boundary of Leonora Townsite with the north-eastern boundary of Leonora Lot 1136, as surveyed and shown on Land Administration Plan 17715 and extending south-easterly and southerly along boundaries of that lot to its easternmost south-eastern corner; thence southerly, north-westerly and generally south-westerly along the sides of Walton Street, as surveyed and shown on Land Administration Plan 17715, to its intersection with a present eastern boundary of Leonora Townsite and thence northerly along that boundary to the starting point.

Public Plan: CF43 (2) 19.04.

A. A. SKINNER, Chief Executive.

LA403

LAND ACT 1933

LAND (REVOCATION OF CONTROL) ORDER

DOLA File 2434/884V3.

Made by His Excellency the Governor under section 34B (2).

The Order in Council made under section 34 gazetted on 11 July 1975, directing that Reserve No. 19291 be placed under the control of the Shire of West Pilbara as a Board of Management for the purpose of "Common" is revoked.

D. G. BLIGHT, Clerk of the Council.

LA404

LOCAL GOVERNMENT ACT 1960 DECLARATION OF CLOSURE OF STREETS

Made by the Minister for Lands Under Section 288A

At the request of the local government nominated, the streets described in the Notice are now declared to be closed.

Notice

- (1) City of Kalgoorlie-Boulder (DOLA File 2397/988, Closure No. K1074).
 - (a) That portion of Clancy Street commencing at a line in prolongation southward of the western boundary of Boulder Lot 3400 (Reserve 32961) and extending eastward as surveyed to terminate at a line in prolongation southward of the eastward boundary of Boulder Lot 1151.
 - (b) That portion of Debaun Street commencing at a line in prolongation westward of the northern boundary of Boulder Lot 1159 (Pt. Reserve 9500) and extending southward as surveyed to terminate at a line in prolongation westward of the southern boundary of Boulder Lot 1174 (Pt. Reserve 9500).
 - (c) The whole of the surveyed way commencing at the eastern side of Debaun Street and extending eastward along the southern boundaries of Boulder Lots 1175, 1176, 1177 and 1178 (Pt. Reserve 9500) and onward to (including the intersecting portion) and along the southern boundaries of Boulder Lots 1179, 1180, 1181 and 1182 (Pt. Reserve 9500) to terminate at the western side of Keegan Street.
 - (d) The whole of the surveyed way commencing at the southern side of Clancy Street and extending southward along the eastern boundary of Boulder Lot 1162 (Pt. Reserve 9500) and onward to and along the eastern boundary of Boulder Lot 1171 (Pt. Reserve 9500) to terminate at the northern side of Davis Street.
 - (e) That portion of Davis Street commencing at a line in prolongation southward of the western boundary of Boulder Lot 1174 (Pt. Reserve 9500) and extending eastward as surveyed to terminate at a line in prolongation southward of the eastern boundary Boulder Lot 1167 (Pt. Reserve 9500).
 - (f) That portion of Keegan Street commencing at a line in prolongation westward of the northern boundary of Boulder Lot 911 and extending southward as surveyed to terminate at a line in prolongation westward of the southern boundary of Boulder Lot 919 (Pt. Reserve 9500).
 - (g) The whole of the surveyed way commencing at the eastern side of Debaun Street and extending eastward along the southern boundaries of Boulder Lots 1159, 1160, 1161 and 1162 (Pt. Reserve 9500) and onward to (including the intersecting portion) and along the southern boundaries of Boulder Lots 1163, 1164, 1165 and 1166 (Pt. Reserve 9500) to terminate at the western side of Keegan Street.
 - (h) The whole of the surveyed way commencing at the southern side of Davis Street and extending southward along the eastern boundary of Boulder Lot 1178 (Pt. Reserve 9500) and onward to and along the eastern boundary of Boulder Lot 1187 (Pt. Reserve 9500) to terminate at the northern side of Wittenoon Street.
 - (i) That portion of surveyed way commencing at western side of Keegan Street and extending eastward along the southern boundary of Boulder Lot 911 to terminate at a line in prolongation southward of the eastern boundary of the said lot.
 - (j) That portion of Keegan Street commencing at a line in prolongation westward of the northern boundary of Boulder Lot 305 (Pt. Reserve 9500) and extending southward as surveyed to terminate at a line in prolongation westward of the southern boundary of Boulder Lot 1199.
 - (k) That portion of the surveyed way commencing at western side of Keegan Street and extending westward along the northern boundaries of Boulder Lots 1199, 1200, 1201 and 1202 to terminate at a line in prolongation southward of the western boundary of Boulder Lot 1195.
 - (l) The whole of the surveyed way commencing at the southern side of Wittenoom Street and extending southward along the eastern boundary of Boulder Lot 1194 and onward to (including the intersecting portion) and along the eastern boundary of Boulder Lot 1203 to terminate at the northern side of Moran Street.
 - (m) That portion of surveyed way commencing at the eastern side of Keegan Street and extending eastward along the northern boundaries of Boulder Lots 934, 935, 936 (Pt. Reserve 9500) and the northern boundary of Boulder Lot 937 to terminate at a line in prolongation southward of the eastern boundary of Boulder Lot 929.
 - (n) The whole of the surveyed way commencing at the southern side of Wittenoom Street and extending southward along the eastern boundary of Boulder Lot 929 and onward to (including the intersecting portion) and along the eastern boundary of Boulder Lot 937 to terminate at the northern side of Moran Street.

- (o) That portion of the surveyed way commencing at a line in prolongation southward of the western boundary of Boulder Lot 960 (Pt. Reserve 9500) and extending east along the southern boundaries of Boulder Lots 960 and 961 (Pt. Reserve 9500) and onward to (and including the intersecting portion) and along the southern boundary of Boulder Lot 962 (Pt. Reserve 9500) and the southern boundary of Boulder Lot 963 to terminate at a line in prolongation southward of the eastern boundary of Boulder Lot 963.
- (p) The whole of the surveyed way commencing at the southern side of Moran Street and extending southward along the eastern boundary of Boulder Lot 961 and onwards to and along the eastern boundary of the Western severance of Boulder Lot 2518 (Pt. Reserve 9500) to terminate at the northern side of Burt Street.

Public Plan: CF37(2) 29.34, 29.35.

A. A. SKINNER, Chief Executive, Department of Land Administration.

LA701

LAND ACT 1933 RESERVATION NOTICES

Made by His Excellency the Governor under section 29.

The Crown Lands described below have been set apart as public reserves.

DOLA File 3794/940.

Reserve No. 42657 comprising Kalgoorlie Lot 4888 with an area of 905 square metres on Land Administration Diagram 90748 for the designated purpose of "Depot Site".

Public Plan: CF 37 (2) 28.39 Ward Street. Local Authority—City of Kalgoorlie-Boulder.

DOLA File 527/992.

Reserve No. 42061 comprising Malclom Location 78 with an area of 105.9961 hectares on Land Administration Diagram 90413 for the designated purpose of "Recreation".

Public Plans: Leonora Regional and Leonora (250) Kalgoorlie-Meekatharra Road. Local Authority—Shire of Leonora.

DOLA File 984/993.

Reserve No. 42664 comprising Exmouth Lot 91 with an area of 1002 square metres on Land Administration Plan 9502 for the designated purpose of "Use and Requirements of the Minister for Works".

Public Plan: BD62 (2) 15.12 Klein and Page Streets. Local Authority—Shire of Exmouth.

DOLA File 1762/991.

Reserve No. 42375 comprising Melbourne Locations 4135 and 4136 with an area of 229.9586 hectares on Land Administration Plan 17972 for the designated purpose of "Conservation of Flora and Fauna".

Public Plan: Wongan Hills NE and NW (25) Wilding Road. Local Authority—Shire of Wongan-Ballidu.

Reserve 42375 is automatically vested in the National Parks and Nature Conservation Authority pursuant to Section 7 of CALM Act 1984.

DOLA File 798/993

Reserve No. 42550 comprising Swan Location 11819 (formerly portion of Swan Location 1315 and being Lot 1 the subject of Diagram 74339) with an area of 897 square metres for the designated purpose of "Drainage". Section 20A.

Public Plan: BG34 (2) 15.38. Sandpiper Close. Local Authority—Shire of Swan.

DOLA File 2193/1992.

Reserve No. 42568 comprising Jandakot Agricultural Area Lot 637 (formerly portion of Jandakot Agricultural Area Lot 106 and being Lot 594 on Plan 18450 with an area of 3 725 square metres for the designated purpose of "Public Recreation" Section 20A.

Public Plan: BG34 (2) 12.11 Eucalyptus Boulevard. Local Authority—City of Canning.

DOLA File 2830/1992.

Reserve No. 42602 comprising Jandakot Agricultural Area Lot 640 (formerly portion of Jandakot Agricultural Area Lot 251 and being Lot 127 on Plan 18039) with an area of 1 512 square metres for the designated purpose of "Public Recreation" Section 20A.

Public Plan: BG34 (2) 11.05 Dunraven Drive. Local Authority—City of Cockburn.

DOLA File 617/1993.

Reserve No. 42576 comprising Swan Location 11870 (formerly portion of Swan Location I and being Lot 220 on Diagram 82778) with an area of 5 057 square metres for the designated purpose of "Public Recreation" Section 20A.

Public Plan: BG34 (5) 7.15 Yalgorup Gardens and Naturaliste Grove. Local Authority—Shire of Swan.

DOLA File 2402/1992.

Reserve No. 42600 comprising Canning Location 3820 (formerly portion of Canning 15 and being Lot 106 on Diagram 80797) with an area of 1 703 square metres for the designated purpose of "Public Recreation" Section 20A.

Public Plan: BG34 (2) 22.12. Local Authority—City of Gosnells.

DOLA File 615/1993.

Reserve No. 42575 comprising Victoria Location 11964 (formerly portion of Victoria Location 1945 and being Lot 400 on Plan 18580) with an area of 423 square metres for the designated purpose of "Drainage" Section 20A.

Public Plan: BE43 (10) 4.2. Local Authority—Shire of Greenough.

DOLA File 2047/1992.

Reserve No. 42571 comprising Canning Location 3805 (formerly portion of Canning Location 2423 and being Lot 21 on Plan 18218) with an area of 3 900 square metres for the designated purpose of "Public Recreation" Section 20A.

Public Plan: BG34 (2) 13.13 Tuxen Place. Local Authority—City of Melville.

DOLA File 2259/1992.

Reserve No. 42605 comprising Swan Location 11748 (formerly portion of Swan Location 13 and being Lot 634 on Plan 18819) with an area of 2 407 square metres for the designated purpose of "Public Recreation" Section 20A.

Public Plan: BG34 (2) 24.34, 24.35. Local Authority—Shire of Swan.

DOLA File 717/1993.

Reserve No. 42604 comprising Cockburn Sound Location 4060 (formerly portion of Cockburn Sound Location 16 and being Lot 41 on Diagram 80616) with an area of 7.4679 hectares for the designated purpose of "Public Recreation" Section 20A.

Public Plan: BG33 (2) 8.12, 8.13 Trenant Park Gardens and Dampier Drive. Local Authority—City of Rockingham.

DOLA File 4489/1989.

Reserve No. 42610 comprising Swan Location 11814 (formerly portion of Swan Location 1586 and being Lot 41 on Plan 17245) with an area of 8 885 square metres for the designated purpose of "Drainage" Section 20A.

Public Plan: BG35(2) 11.02 Triumph Avenue. Local Authority—City of Wanneroo.

DOLA File 2281/1983.

Reserve No. 42607 comprising Swan Location 11856 (formerly portion of Swan Location 1931 and being Lot 224 on Plan 14310 (Sheet 1)) with an area of 6 928 square metres for the designated purpose of "Public Recreation" Section 20A.

Public Plan: BG34 (2) 21.26 O'Connell Way. Local Authority—Shire of Kalamunda.

DOLA File 2399/1992.

Reserve No. 42611 comprising Swan Location 11848 (formerly portion of Swan Location 31 and being Lot 150 on Diagram 82725) with an area of 1 660 square metres for the designated purpose of "Public Recreation" Section 20A.

Public Plan: BG34 (2) 21.21 Epsom Avenue. Local Authority—Shire of Kalamunda.

DOLA File 791/1993.

Reserve No. 42614 comprising Swan Location 11864 (formerly portion of Swan Location 398 and being Lot 155 on Diagram 80847) with an area of 8 260 square metres for the designated purpose of "Public Recreation" Section 20A.

Public Plan: BG36 (2) 15.12, 16.12 Strathalbyn Way. Local Authority—Shire of Gingin.

DOLA File 1470/916V3.

Reserve No. 42662 comprising Plantagenet Location 2370 with an area of 273.1998 hectares on Land Administration Diagram 91074 for the designated purpose of "Landscape Protection".

Public Plan: Tambellup SE (25). Local Authority—Shire of Tambellup.

DOLA File 1642/992.

Reserve No. 42663 comprising Roe Location 3114 with an area of 5 hectares on Land Administration Diagram 90067 for the designated purpose of "Gravel".

Public Plan: Eclipse Lake (50). Local Authority-Shire of Lake Grace.

DOLA File 2802/1976.

Reserve No. 42595 comprising Wellington Location 5631 (formerly portion of Wellington Location 50A and being Drain Reserve on Diagram 51030) with an area of 1553 square metres for the designated purpose of "Drainage" Section 20A.

Public Plan: BG31 (10) 3.4 Powell Road. Local Authority—Shire of Harvey.

DOLA File 779/993.

Reserve No. 42639 comprising Wiluna Lot 1488 with an area of 136.8754 hectares on Land Administration Reserve Diagram 1165 for the designated purpose of "Recreation".

Public Plans: Wiluna SE (25) and Wiluna Townsite. Kalgoorlie-Meekatharra Road. Local Authority—Shire of Wiluna.

DOLA File 2194/1992.

Reserve No. 42567 comprising Jandakot Agricultural Area Lot 636 (formerly portion of Jandakot Agricultural Area Lot 106 and being Lot 593 on Plan 18450) with an area of 407 square metres for the designated purpose of "Public Recreation" Section 20A.

Public Plan: BG34 (2) 17.11 Bardie Court and Agonis Mews. Local Authority—City of Canning. DOLA File 2322/992.

Reserve No. 42566 comprising Wellington Location 5636 (formerly portion of Wellington Location 120 and being Lot 502 on Diagram 78059) with an area of about 1.100 0 hectares for the designated purpose of "Public Recreation" Section 20A.

Public Plan: BG30 (2) 4.29 near Beddingfield Street. Local Authority-City of Bunbury.

DOLA File 2411/1992.

Reserve No. 42570 comprising Canning Location 3821 (formerly portion of Canning Location 3694 and being Lot 29 on Plan 18392) with an area of 3 924 square metres for the designated purpose of "Public Recreation" Section 20A.

Public Plan: BG34 (2) 14.13 Debries Place and Karel Avenue. Local Authority—City of Canning. DOLA File 1953/1992.

Reserve No. 42578 comprising Moora Lot 404 (formerly portion of each of Moora Lots 395 and 396 and being Lot 32 on Plan 18405) with an area of 2 046 square metres for the designated purpose of "Public Recreation" Section 20A.

Public Plan: BG38 (2) 21.11 Myles Place. Local Authority—Shire of Moora.

DOLA File 2641/1992.

Reserve No. 42579 comprising Moora Lot 406 (formerly portion of Moora Lot 185 and being Lot 4 on Diagram 82957) with an area of 1012 square metres for the designated purpose of "Public Recreation" Section 20A.

Public Plan: BG38 (2) 20.11 Glasfurd Road. Local Authority-Shire of Moora.

DOLA File 1950/1992.

Reserve No. 42580 comprising Victoria Location 11949 (formerly portion of each of Victoria Locations 13 and 1312 and being Lot 684 on Plan 18176) with an area of 8.356 4 hectares for the designated purpose of "Public Recreation" Section 20A.

Public Plan: BE43 (2) 17.17, 18.17 River Valley Road. Local Authority-City of Geraldton.

DOLA File 2440/1992.

Reserve No. 42582 comprising Wellington Location 5640 (formerly portion of Wellington Location 50A and being Lot 25 on Plan 17527) with an area of 2 561 square metres for the designated purpose of "Public Recreation" Section 20A.

Public Plan: BG31 (2) 16.19 Stanford Court. Local Authority—Shire of Harvey.

DOLA File 2323/1992.

Reserve No. 42586 comprising Plantagenet Location 7734 (formerly portion of Plantagenet Location 2015 and being Lot 24 on Diagram 82226 with an area of 1.0123 hectares for the designated purpose of "Public Recreation" Section 20A.

Public Plan: BJ26 (2) 19.07 Ocean Beach Road. Local Authority—Shire of Denmark.

DOLA File 2439/1992.

Reserve No. 42589 comprising Wellington Location 5639 (formerly portion of Wellington Location 1 and being Lot 44 on Plan 18237) with an area of 1.636 3 hectares for the designated purpose of "Public Recreation" Section 20A.

Public Plan: BG30 (10) 2.18 Ditchingham Place. Local Authority—Shire of Dardanup.

DOLA File 1895/1992.

Reserve No. 42596 comprising Jandakot Agricultural Area Lot 633 (formerly portion of Jandakot Agricultural Area Lot 110 and being Lot 137 on Plan 18089) with an area of 880 square metres for the designated purpose of "Public Recreation" Section 20A.

Public Plan: BG34(2) 17.10 Hakea Plaza and Templetonia Retreat. Local Authority—City of Canning.

DOLA File 2405/1992

Reserve No. 42590 comprising Victoria Location 11955 (formerly portion of Victoria Location 681 and being Lot 58 on Diagram 82486) with an area of 1 580 square metres for the designated purpose of "Public Recreation" Section 20A.

Public Plan: BE42 (2) 36.03 Brand Highway. Local Authority—Shire of Irwin.

DOLA File 2636/1992.

Reserve No. 42587 comprising Waroona Lot 406 (formerly portion of Waroona Lot 337 being Lot 77 on Plan 13202) with an area of 4 238 square metres for the designated purpose of "Public Recreation" Section 20A.

Public Plan: BG32 (2) 18.05 Hawksley Drive. Local Authority—Shire of Waroona.

DOLA File 1317/1980.

Reserve No. 42594 comprising Northam Lot 424 (formerly portion of Northam Suburban Lot N84 being Lot 355 on Diagram 58906) with an area of 1 962 square metres for the designated purpose of "Public Recreation" Section 20A.

Public Plan: BH35 (2) 22.18 East Street. Local Authority—Town of Northam.

DOLA File 511/963.

Reserve No. 42649 comprising Roe Location 3126 with an area of 18.663 1 hectares on Land Administration Diagram 91042 for the designated purpose of "Gravel".

Public Plans Bottle Rock and Kerrigan (50) Pederah Road East. Local Authority—Shire of Kondinin.

Reserve No. 42650 comprising Roe Location 3127 with an area of 13.8047 hectares on Land Administration Diagram 91043 for the designated purpose of "Gravel".

Public Plan: Kerrigan (50) Buettners Road. Local Authority-Shire of Kulin.

DOLA File 546/993.

Reserve No. 42490 comprising Fremantle Lots 2085, 2086, 2087 and 2088 with an area of 2 040 square metres on Land Administration Diagram Perth 1501 for the designated purpose of "Use and Requirements of the Minister for Works".

Public Plan: BG34 (2) 07.13 Alma Street. Local Authority—City of Fremantle.

DOLA File 2875/989.

Reserve No. 42503 comprising Dinninup Lot 52 with an area of 1 366 square metres on Land Administration Plan Dinninup 358 for the designated purpose of "Country Automatic Exchange Site".

Public Plan: BH29 (2) 14.19. Gibbs Street. Local Authority—Shire of Boyup Brook.

DOLA File 1563/992.

Reserve No. 42648 comprising Peel Estate Lot 1379 with an area of 8.4364 hectares on Land Administration Plan 18320 for the designated purpose of "Drainage".

Public Plan: BG33 (10) 4.7 Orton Road. Local Authority—Shire of Serpentine-Jarrahdale.

DOLA File 2927/972.

Reserve No. 42631 comprising Roe Location 2966 with an area of 232 square metres on Land Administration Diagram 80546 for the designated purpose of "Country Automatic Exchange Site".

Public Plan: Magdhaba (50). Local Authority—Shire of Ravensthorpe.

DOLA File 941/993.

Reserve No. 42658 comprising Kalgoorlie Lot 4889 with an area of 1 066 square metres on Land Administration Diagram 90748 for the designated purpose of "Government Requirements".

Public Plan: CF37 (2) 28.39 Ward Street. Local Authority—City of Kalgoorlie-Boulder.

DOLA File 2455/992.

Reserve No. 42621 comprising Kalbarri Lot 991 with an area of 18 square metres on Land Administration Plan 18019 for the designated purpose of "Padmount Site".

Public Plan: BD46 (2) 25.11 Gantheaume Crescent. Local Authority—Shire of Northampton.

DOLA File 2499/991.

Reserve No. 42624 comprising Avon Locations 24267, 24268 and 24374 with an area of 12.1335 hectares on Land Administration Plan 2100 for the designated purpose of "Gravel".

Public Plan: Bruce Rock (50). Local Authority—Shire of Bruce Rock.

DOLA File 1286/991.

Reserve No. 42623 comprising Laverton Lot 567 with an area of 9 580 square metres on Land Administration Plan 17786 for the designated purpose of "Recreation".

Public Plan: CH43 (2) 04.33 Mikado Way. Local Authority—Shire of Laverton.

DOLA File 729/992.

Reserve No. 42668 comprising Kelmscott Lot 249 with an area of 304 square metres on LTO Diagram 11213 for the designated purpose of "Public Utilities Services".

Public Plan: BG34 (2) 23.08 Meyer Close. Local Authority—City of Armadale.

DOLA File 720/993.

Reserve No. 42672 comprising Narrogin Lot 1654 with an area of 1 299 square metres on Land Administration Diagram 91105 for the designated purpose of "Use and Requirements of the Minister for Works".

Public Plan: BJ31 (2) 10.36 Floreat Street. Local Authority—Town of Narrogin.

DOLA File 802/989.

Reserve No. 42670 comprising Marble Bar Lot 319 with an area of 1 012 square metres on Land Administration Diagram 88859 for the designated purpose of "Use and Requirements of the Government Employees Housing Authority".

Public Plan: BN64 (2) 18.16 Nichols Street. Local Authority—Shire of East Pilbara.

DOLA File 1735/992.

Reserve No. 42386 comprising Cockburn Sound Location 4045 with an area of 1 561 square metres on Land Administration Diagram 90849 for the designated purpose of "Office Site (Fisheries Department)".

Public Plan: BG32 (2) 05.40 Winjan Place. Local Authority—City of Mandurah.

DOLA File 797/993.

Reserve No. 42646 comprising Leake Location 328 with an area of 1.520 1 hectares on Land Administration Plan 18321 for the designated purpose of "Accessway".

Public Plan: Lake Mends (50) Ned's Corner Road. Local Authority-Shire of Esperance.

DOLA File 2821/982.

Reserve No. 42486 comprising Leake Locations 329 and 330 with an area of 2 031.963 4 hectares on Land Administration Plan 18321 for the designated purpose of "Use and Requirements of the Rural Adjustment and Finance Corporation of Western Australia".

Public Plan: Lake Mends (50) Neds Corner Road. Local Authority-Shire of Esperance.

DOLA File 1858/985.

Reserve No. 42385 comprising Cockburn Sound Location 4046 (formerly portion of Cockburn Sound Location 16 and being part of the land on Deposited Diagram 2508) with an area of 1 740 square metres on Land Administration Diagram 90849 for the designated purpose of "Use and Requirements of the Government Employees Housing Authority".

Public Plan: BG32 (2) 05.40 Winjan Place. Local Authority—City of Mandurah.

DOLA File 2041/1992.

Reserve No. 42572 comprising Canning Location 3804 (formerly portion of Canning Location 31 and being Lot 38 on Plan 18053) with an area of 490 square metres for the designated purpose of "Public Recreation" Section 20A.

Public Plan: BG34 (2) 23.01 Beazley Rise. Local Authority—City of Armadale.

DOLA File 2044/1992.

Reserve No. 42573 comprising Canning Location 3803 (formerly portion of Canning Location 299 and being Lot 1 on Plan 18283) with an area of 1.0404 hectares for the designated purpose of "Public Recreation" Section 20A.

Public Plan: BG34 (2) 21.20 Helidor Place and Hale Road. Local Authority—Shire of Kalamunda. DOLA File 1293/1992.

Reserve No. 42577 comprising Swan Location 11866 (formerly portion of Swan Location 1370 and being Lot 1100 on Plan 18562) with an area of 6.164 2 hectares for the designated purpose of "Public Recreation" Section 20A.

Public Plan: BG35 (2) 5.07, 5.08, 6.07 and 6.08 Copeland Gardens. Local Authority—City of Wanneroo.

A. A. SKINNER, Chief Executive.

LA801

LAND ACT 1933 AMENDMENT OF RESERVES

Made by His Excellency the Governor under section 37.

The following reserves have been amended

DOLA File 5438/926.

Reserve No. 22083 (Victoria Locations 3665, 3785, 6012, 6013, 6199, 7137, 7467, 8394, 8397, 8399, 8674, 8676, 8678, 8679, 8959, 9416 and 9642) "Farm School" to exclude Victoria Location 8959 and Part of Victoria Location 3665 shown as Lots 1 and 2 on Office of Titles Plan 17702 and of its area being reduced to 12281.6276 hectares accordingly.

Public Plan: 155/80. Tardun-Pindar Road. Local Authority-Shire of Mullewa.

DOLA File 4017/989.

Reserve No. 22996 (Sussex District) "Recreation and Schoolsite" to comprise Location 4956 as surveyed and shown bordered pink on Land Administration Diagram 91039 and of its area being increased to 55.999 3 hectares accordingly.

Public Plan: Cowaramup NW (25). Pusey Road. Local Authority-Shire of Busselton.

DOLA File 2434/884V3.

Reserve No. 19291 (Ashburton District) "Common" to comprise Location 173 as shown delineated and bordered red on Land Administration Reserve Plan 375 and of its area being increased to about 4 982.949 7 hectares accordingly.

Public Plans: Onslow and Jurabi Point (250), BE63 (10) 8.1 and 8.2, BE63 (2) 38.05, 38.06, 39.05 and 40.05. Local Authority—Shire of Ashburton.

DOLA File 1144/965.

Reserve No. 28262 (Geraldton Lot 2351) "Gaol Site" to include Lots 1179, 1180, 1181, 1183, 1185, 1186, 2475 and 2476 on Land Administration Plan 5121 and Diagram 72864 and of its area being increased to 63.803 9 hectares accordingly.

Public Plans: BE43 (2) 16.18, 16.19, 16.20, 17.18, 17.19 and 17.20 Fallowfield Street. Local Authority—City of Geraldton.

DOLA File 1297/976.

Reserve No. 34727 (Bunbury Lot 605) "Public Recreation" to exclude that portion shown bordered green and comprising an area of 111 square metres on Land Administration Diagram 91030 and of its area being reduced to 1.3041 hectares accordingly.

Public Plan: BG30 (2) 01.27. Jacaranda Crescent. Local Authority—City of Bunbury.

DOLA File 4169/955.

Reserve No. 24356 (at Narrogin) "Railway Purposes" to comprise Lot 1655 as surveyed and shown bordered red on Land Administration Diagram 91105 in lieu of Lots 1537 and 1538 and of its area being reduced to 2597 square metres accordingly.

Public Plan: BJ31 (2) 10.36. Floreat Street. Local Authority-Town of Narrogin.

DOLA File 3810/967V2.

Reserve No. 29815 (Swan District) "Use and Requirements of the Agriculture Protection Board" to comprise Location 11858 as surveyed and shown bordered pink on Land Administration Plan 18305 in lieu of Locations 8326 and 9510 and of its area being increased to 13.342 1 hectares.

Public Plans: BG34 (2) 21.22 and 22.22. Bougainvillea Avenue. Local Authority—Shire of Kalamunda.

DOLA File 3046/965.

Reserve No. 27745 (Fremantle Lots 392, 1628, 1630, 1631, 1632, 1927, 1940, 1943, 1968 and 1969) "School Site" to exclude Lots 1628, 1630, 1631 and 1632 (now Lots 2085, 2086, 2087 and 2088 respectively) on Land Administration Diagram Perth 1501 and of its area being reduced to 1.563 7 hectares accordingly.

Public Plan: BG34 (2) 07.13. Alma Street. Local Authority—City of Fremantle.

DOLA File 2691/991

Reserve No. 41981 (Narrogin Lot 1649) "Park and Recreation" to include Lot 1653 as surveyed and shown bordered pink on Land Administration Plan 18009 and of its area being increased to 10.506 6 hectares accordingly.

Public Plans: BJ31 (2) 11.35 and 11.36 Great Southern Highway. Local Authority—Town of Narrogin.

DOLA File 1053/991.

Reserve No. 10658 (at Narrogin) "Railway Purposes" to comprise Lot 1652 as surveyed and shown bordered pink on Land Administration Plan 18009 in lieu of Lot 720 and of its area being reduced to 7.939 6 hectares accordingly.

Public Plans: BJ31 (2) 11.35 and 11.36. Great Southern Highway. Local Authority—Town of Narrogin.

DOLA File 2445/992.

Reserve No. 42484 (Kalgoorlie Lots 4888, 4889 and 4890) "Use and Requirements of the Government Employees Housing Authority" to exclude Lots 4888 and 4889 and of its area being reduced to 1 160 square metres accordingly.

Public Plan: CF37 (2) 28.39 Ward Street. Local Authority—City of Kalgoorlie-Boulder.

DOLA File 7909/900V4.

Reserve No. 7521 (Malcolm District) "Common" to exclude:-

- (i) Location 78 and the area coloured brown on Land Administration Diagram 90413,
- (ii) Location 80 on Diagram 90915 and
- (iii) that portion the subject of Land Administration Plan 17715 and of its area being reduced to 16798.6136 hectares accordingly.

Public Plans: Leonora Regional, Leonora (250) and Leonora SW (25). Local Authority—Shire of Leonora.

DOLA File 3064/972.

Reserve No. 32246 (at Boulder) "Drainage" to comprise Lots 4513 (portion formerly portion of Boulder Lot 3202) and 4514 as surveyed and shown bordered red on Land Administration Diagram 89637 and Plan 17621 in lieu of Lots 3387, 3635 and 3859 and of its area being increased to 2 424 square metres accordingly.

Public Plan: CF37 (2) 29.35. Local Authority—City of Kalgoorlie-Boulder.

DOLA File 1894/988.

Reserve No. 40652 (at Port Hedland) "Recreation" to comprise Lot 5863 as surveyed and shown bordered pink on Land Administration Diagram 91022 in lieu of Lot 5699 and of its area being increased to 2 156 square metres accordingly.

Public Plan: BL66 (2) 28.33. Butler Way. Local Authority—Town of Port Hedland.

DOLA File 557/973.

Reserve No. 32171 (at Northam) "Parking and Access" to comprise Lot 426 as surveyed and shown bordered pink on Land Administration Diagram 90898 in lieu of Lot 365 and of its area being increased to 5 532 square metres accordingly.

Public Plan: BH35 (2) 21.18. Gordon and Grey Streets. Local Authority—Town of Northam.

DOLA File 623/968.

Reserve No. 31334 (at Albany) "Public Recreation" to comprise Lot 1392 as surveyed and shown bordered pink on Land Administration Diagram 90543 in lieu of Lot 1232 and of its area being increased to 6 640 square metres accordingly.

Public Plans: BK26 (2) 12.06, 12.07, 13.06 and 13.07. Everard Street. Local Authority—Town of Albany.

A. A. SKINNER, Chief Executive.

LA901

LAND ACT 1933

Change of Purpose of Reserves

Made by His Excellency the Governor under Section 37.

The purpose of the following reserves have been changed.

DOLA File: 4017/989.

Reserve No. 22996 (Sussex Location 4956) being changed from "Recreation and Schoolsite" to "Recreation and Community Purposes".

Public Plan: Cowaramup NW (25) Pusey Road.

Local Authority—Shire of Busselton.

DOLA File: 1144/965.

Reserve No. 28262 (Geraldton Lots 1179, 1180, 1181, 1183, 1185, 1186, 2351, 2475 and 2476) being changed from "Gaol Site" to "Recreation and Conservation".

Public Plan: BE43 (2) 16.18, 16.19, 16.20, 17.18, 17.19 and 17.20 Fallowfield Street.

Local Authority-City of Geraldton.

DOLA File: 3810/967V2.

Reserve No. 29815 (Swan Location 11858) being changed from "Use and Requirements of the Agriculture Protection Board" to "Use and Requirements of the Agriculture Protection Board and Conservation"

Public Plans: BG34 (2) 21.22 and 22.22 Bougainvillea Avenue.

Local Authority—Shire of Kalamunda.

DOLA File: 490/992.

Reserve No. 42035 (Cockburn Sound Location 3074) being changed from "Use and Requirements of the Minister for Works" to "Depot Site".

Public Plan: BG34 (2) 12.11, 12.12, 13.11 and 13.12.

Local Authority—City of Melville.

DOLA File: 2811/966.

Reserve No. 29188 (Kalamunda Lot 505) being changed from "Girl Guides Association" to "Community Purposes".

Public Plan: BG34 (2) 24.18 Varley Street.

Local Authority—Shire of Kalamunda.

DOLA File: 2373/965.

Reserve No. 29189 (Kalamunda Lot 504) being changed from "Boy Scouts Association" to "Community Purposes".

Public Plan: BG34 (2) 24.18 Sanderson Road.

Local Authority—Shire of Kalamunda.

DOLA File: 2461/966.

Reserve No. 28268 (Kalamunda Lot 469) being changed from "Hallsite" to "Girl Guides".

Public Plan: BG34 (2) 24.18 Sanderson Road.

Local Authority-Shire of Kalamunda.

LB201

LAND ACT 1933

CANCELLATION OF RESERVES

Made by His Excellency the Governor under Section 37.

The following reserves have been cancelled.

DOLA File: 4210/900.

Reserve No. 7267 (Sussex Location 2108) "Water". Public Plan: Cowaramup NW (25) Pusey Road.

Local Authority-Shire of Busselton.

DOLA File: 2902/926.

Reserve No. 19280 (Sussex Location 3163) "Community Centre".

Public Plan: Cowaramup NW (25) Pusey Road.

Local Authority—Shire of Busselton.

DOLA File: 1975/928.

Reserve No. 19903 (Sussex Location 2107) "Recreation".

Public Plan: Cowaramup NW (25) Pusey Road.

Local Authority-Shire of Busselton.

DOLA File: 2502/992.

Reserve No. 42454 (Tammin Lots 162, 163 and 164) "Use and Requirements of the Minister for

Works".

Public Plan: Tammin Townsite Ridley Street.

Local Authority-Shire of Tammin.

DOLA File: 2283/968.

Reserve No. 29292 (Geraldton Lots 2475 and 2476) "Green Belt"

Public Plans: BE43 (2) 16.18, 16.19, 17.18 and 17.19 Koojarra Street.

Local Authority—City of Geraldton.

DOLA File: 2952/964.

Reserve No. 27312 (Geraldton Lots 1185 and 1186) "Explosives".

Public Plans: BE43 (2) 16.19, 16.20, 17.19 and 17.20 Broome Street.

Local Authority—City of Geraldton.

DOLA File: 3141/894.

Reserve No. 1146 (Perth Lot X44) "Use and Requirements of the East Perth Redevelopment

Authority".

Public Plan: BG34 (2) 14.25 Wittenoom Street.

Local Authority—City of Perth.

DOLA File: 1962/992.

Reserve No. 42397 (Bunbury Lot 731) "Use and Requirements of the City of Bunbury".

Public Plans: BG30 (10) 1.5 and 1.6 Bussell Highway.

DOLA File: 3522/965.

Reserve No. 42420 (Darkan Lot 118) "Use and Requirements of the Shire of West Arthur".

Public Plan: Darkan Townsite Hillman Street.

DOLA File: 2301/991.

Reserve No. 41928 (Swan Location 11577) "Use and Requirements of the Minister for Works".

Public Plan: BG34 (2) 9.22 Shenton Road.

Local Authority-Town of Claremont.

DOLA File: 1450/981.

Reserve No. 37242 (Swan Location 10197) "Buffer Strip".

Public Plan: BG34 (2) 22.22 near Kalmia Way.

Local Authority-Shire of Kalamunda.

DOLA File: 2646/977.

Reserve No. 35080 (Swan Locations 9743 and 10069) "Buffer Strip".

Public Plan: BG34 (2) 21.22 and 22.22 Calluna Way.

Local Authority-Shire of Kalamunda.

DOLA File: 3799/977.

Reserve No. 35085 (Swan Location 9748) "Buffer Strip" Public Plans: BG34 (2) 21.22 and 22.22 Coronilla Way.

Local Authority—Shire of Kalamunda.

DOLA File: 1232/935.

Reserve No. 21467 (at Wiluna) "Golf Links"

Public Plans: Wiluna SE (25) and Wiluna Townsite Kalgoorlie-Meekatharra Road.

Local Authority-Shire of Wiluna.

DOLA File: 5437/901.

Reserve No. 7835 (at Wiluna) "Racecourse and Equestrian Sports".

Public Plan: Wiluna SE (25) Kalgoorlie-Meekatharra Road

Local Authority—Shire of Wiluna.

DOLA File: 1810/968.

Reserve No. 39296 (Kwinana Lot M890) "Vehicle Parking".

Public Plan: BG33 (2) 10.33 Barwell Road.

Local Authority—Town of Kwinana.

DOLA File: 3250/968.

Reserve No. 29797 (Kwinana Lot M1077) "Pedestrian Access Way".

Public Plan: BG33 (2) 10.33 Barwell Road.

Local Authority-Town of Kwinana.

DOLA File: 2297/977.

Reserve No. 39157 (Victoria Location 11254) "Use and Requirements of the Water Authority of

Western Australia".

Public Plan: BE43 (2) 16.11 Matthew Street.

Local Authority-Shire of Greenough.

DOLA File: 1878/973.

Reserve No. 32328 (Boulder Lot 3326) "Recreation (Swimming Pool)".

Public Plans: CF37 (2) 29.35 and 30.35 Kapai Place.

Local Authority-City of Kalgoorlie-Boulder.

DOLA File: 1877/973.

Reserve No. 32327 (Boulder Lot 3251) "Recreation".

Public Plan: CF37 (2) 29.35 Belgravia Place.

Local Authority—City of Kalgoorlie-Boulder.

DOLA File: 1871/973.

Reserve No. 32321 (Boulder Lot 3211) "Recreation and Pedestrian Access Way".

Public Plan: CF37 (2) 30.35 Auburn Street. Local Authority—City of Kalgoorlie-Boulder.

DOLA File: 1872/973.

Reserve No. 32322 (Boulder Lot 3252) "Recreation and Pedestrian Access Way".

Public Plan: CF37 (2) 30.35 Auburn Street. Local Authority—City of Kalgoorlie-Boulder.

DOLA File: 1874/973.

Reserve No. 32324 (Boulder Lot 3377) "Recreation and Pedestrian Access Way".

Public Plans: CF37 (2) 29.35 and 30.35 Kapai Place.

Local Authority—City of Kalgoorlie-Boulder.

DOLA File: 1875/973.

Reserve No. 32325 (Boulder Lots 3381 and 3602) "Recreation and Pedestrian Access Way".

Public Plans: CF37 (2) 29.36 and 30.35 Hughes Street.

Local Authority-City of Kalgoorlie-Boulder.

DOLA File: 1873/973.

Reserve No. 32323 (Boulder Lots 3289, 4030 and 4036) "Recreation and Pedestrian Access Way".

Public Plan: CF37 (2) 29.35 and 29.36 Hughes Street.

Local Authority-City of Kalgoorlie-Boulder.

LB301

PUBLIC WORKS ACT 1902

SALE OF LAND

Notice is hereby given that His Excellency the Governor has authorised under section 29(7)(a)(ii) of the Public Works Act 1902 the sale by public auction or private contract the land hereunder described, such land being no longer required for the work for which it was acquired.

Land

File No. 720/993.

Narrogin Lot 1654 comprising Reserve 42672 as is shown on DOLA Diagram 91105.

Land

File No. 781/993.

Portion of Swan Location 685 and being part of the land on Diagram 8931 and being the whole of the land contained in Certificate of Title Volume 1421 Folio 455.

Land

File No. 984/993.

Exmouth Lot 91 comprising Reserve 42664 as is shown on DOLA O.P. 9502.

Land

File No. 1048/993.

Newdegate Lots 199 and 200 comprising Reserve 42680 as is shown on DOLA Diagram 91040.

Land

File No. 4308/950.

Gledhow Suburban Lot 9 comprising Reserve 23575 as is shown on Gledhow O.P. 129.

Notice is hereby given that His Excellency the Governor has approved under section 29B(1)(a)(i) of the Public Works Act 1902 of the sale by public auction or private contract of the land hereinafter described, which was compulsorily taken or resumed under that Act for a public work, namely City of Perth—Rights of Way and Recreation and has been used for that public work for a period of ten years or more and being no longer required for that work.

Lanc

File No. 875/993.

Portion of Swan Location 41 and being part of the land contained in Certificate of Title Volume 554 Folio 63 as is shown more particularly delineated and coloured green on Plan LAWA 1007.

Dated this 15th day of April 1993.

A. A. SKINNER, Chief Executive, Department of Land Administration.

LB401

LOCAL GOVERNMENT ACT 1960 DECLARATION OF PUBLIC STREETS

Orders of the Minister for Lands made under section 288 At the request of the local governments nominated each piece of land specified in the Schedule is now declared to be absolutely dedicated as a public street.

Schedule

Shire of Leonora (DOLA File 1080/1975)

Road No. 18549. A strip of land varying in width commencing at the northern boundary of Malcolm Location 11 (Reserve 23752) and extending as delineated and coloured mid-brown on Land Administration Plan 17783 through Malcolm Location 25 (Reserve 35852) to terminate at the southwestern side of Road Number 18550 (described below) (excluding the intersecting portion of Rajah Street coloured light brown on the said plan).

Road No. 18550 (Rajah Street). A strip of land 30 metres wide commencing at the northern side of Rajah Street and extending as delineated and coloured mid and dark brown on Land Administration Plan 17783 through Reserve 7521 and Reserve 17398 to terminate at the northwestern boundary of the said Reserve 7521.

Road No. 18551 (Biggs Avenue). A strip of land 20 metres wide commencing at the southern side of Rajah Street and extending as delineated and coloured mid and dark brown on Land Administration Plan 17783 southwestward through vacant Crown land and Leonora Lot 975 (Reserve 35852) to terminate within the said reserve as shown on the said plan.

Public Plans: CF43(2) 18.04 (Leonora) Leonora S.W. (1:25,000).

A. A. SKINNER, Chief Executive, Department of Land Administration.

Local Government

LG301

LOCAL GOVERNMENT ACT 1960

The Municipality of the Shire of Northam

By-law Relating to Standing Orders

In pursuance of the powers conferred upon it by the abovementioned Act and all other powers enabling it, the Council of the abovementioned Municipality hereby records having resolved on 4 September 1992, to make and submit for the confirmation by the Governor the following amendment to its By-law relating to Standing Orders published in the Government Gazette on 9 August 1974 and amended by a notice published in the Government Gazette on 15 October 1982.

The By-law is amended as follows-

- 1. Clause 3A subclause (3) be amended by deleting the words "seven days" appearing in line one and substituting the words "twenty four hours".
- 2. Clause 6 to be amended by deleting the word "two" in line three and substituting the word " five ".
- 3. Clause 89 (b) subclause (viii) reading "Construction, maintenance and management of all recreation facilities" to be deleted and added to By-law 89 (d) and numbered (xii).
- Clause 89 (b) subclause (xii) reading "Stock pound" to be deleted and added to By-law 89 (d) and numbered (xiii).
- Clause 89 (d) subclause (xii) reading "By-laws relating to the above matters" to be renumbered (xiv).
- Clause 89 (b) subclause (ix) reading "Cemetery maintenance and management" to be renumbered (viii).
- 7. Clause 89 (b) subclause (x) reading "Bushfire control" to be renumbered (ix).
- Clause 89 (b) subclause (xi) reading "Quarrying and mining" to be renumbered (x).
- 9. Clause 89 (b) subclause (xiii) reading "Traffic and parking control" to be renumbered (xi).
- 10. Clause 89 (b) subclause (xiv) reading "By-laws relating to the above matters" to be renumbered (xii).
- 11. Clause 89 (c) subclause (xv) reading "Promotion of tourism" to be deleted and added to By-law 89 (a) and numbered (xv).
- 12. Clause 89 (a) subclause (xv) reading "By-laws relating to the above matters" to be renumbered (xvi).

Dated this 7th day of September 1992.

The Common Seal of the Shire of Northam was hereunto affixed by the authority of a resolution of the Council in the presence of—

D. R. ANTONIO, President. A. J. MIDDLETON, Shire Clerk.

Recommended-

PAUL D. OMODEI, Minister for Local Government.

Approved by His Excellency the Governor in Executive Council on this 15th day of April 1993.

LG302

LOCAL GOVERNMENT ACT 1960

The Municipality of the City of Fremantle

By-laws Relating to Clearing of Land and Removal of Refuse Rubbish and Disused Material

In pursuance of the powers conferred upon it by the Local Government Act and of all other powers enabling it, the Council hereby records having resolved on 18 August 1992 to make and submit for confirmation by the Governor the following by-laws—

- The existing By-laws relating to Clearing Vacant Land of Trees, Scrub, Undergrowth and Rubbish and Removing Refuse, Rubbish or other Material from Land which were published in the Government Gazette on 12 December 1962 and (amended) on 7 August 1981 are hereby revoked.
- 2. These By-laws may be cited as the City of Fremantle By-laws relating to clearing of land and removal of refuse, rubbish and disused material.
- 3. In these By-laws-

"Council" means the Council of the Municipality of the City of Fremantle
"Town Clerk" means the person appointed to the position of Town Clerk of the
City of Fremantle

"District" means the district of the City of Fremantle.

- 4. If there is-
 - (a) On any vacant land within the district any trees, scrub, undergrowth or rubbish; or
 - (b) On any land within the district any refuse, rubbish or disused material, unregistered motor vehicles, motor vehicle bodies or parts thereof, whether of the same kind or a different kind from that here specified;

which in the opinion of the Council is likely to affect adversely the value of adjoining property or the health, comfort or convenience of the inhabitants thereof, the Council may cause a notice under the hand of the Town Clerk to be served on the owner or occupier of such land requiring him within the time specified in such notice, to clear the land of such trees, scrub, undergrowth, refuse or rubbish, or remove such refuse, rubbish or disused material and unregistered motor vehicles, motor vehicle bodies or parts thereof from such land.

- 5. Every owner or occupier of land upon whom a notice is served under by-law 4 of these By-laws shall comply with such notice within the time therein specified or in that time give a satisfactory reason why the materials should be retained or be given extra time in which to comply.
- 6. Where the owner or occupier does not comply with the notice given by the Council, the Council may, without payment of any compensation in respect thereof, undertake the requirements of the notice at the expense of, and recover in a court of competent jurisdiction the amount of the expense, from the owner or occupier to whom the notice was given.
- 7. Any person who fails to comply with any notice served under by-law 4 of these By-laws commits an offence against these By-laws and on conviction shall be liable to a penalty commensurate with the section 190 (7) (d) (i) and (ii) of the Local Government Act 1960.

The Common Seal of the City of Fremantle was hereunto affixed this 26th day of February 1993.

J. A. CATTALINI, Mayor. M. CAROSELLA, Town Clerk.

Recommended-

PAUL D. OMODEI, Minister for Local Government.

Approved by His Excellency the Governor in Executive Council this 15th day of April 1993.

D. G. BLIGHT, Clerk of the Council.

LG303

LOCAL GOVERNMENT ACT 1960

SHIRE OF CARNAMAH (VALUATION AND RATING) ORDER No. 1, 1993 Made by His Excellency the Governor under the provisions of section 533 (17) of the Local Government Act 1960.

Citation

1. This Order may be cited as the Shire of Carnamah (Valuation and Rating) Order No. 1, 1993.

Revocation of Previous Orders

2. The "Shire of Carnamah Order in Council" published in the *Government Gazette* of 1 December, 1978 on page 4496 and the "Shire of Carnamah Valuation and Rating Order in Council" published in the *Government Gazette* of 12 September 1975 on page 3303 are hereby revoked.

Commencement

2. This Order shall take effect on and from 1 July, 1993.

Authorisation to Use Gross Rental Value

3. The Council of the Shire of Carnamah is hereby authorised to use valuations on Gross Rental Values for the purpose of rating portions of the municipality which are designated and described in the Schedule to this order.

By His Excellency's Command,

D. G. BLIGHT, Clerk of the Council.

Dated 15 April 1993.

Schedule A

All those portions of land comprising Reserve 42477 as delineated in black and shown bordered in red on Department of Land Administration Reserve Plan 392.

Schedule B The Townsite of Carnamah

Schedule C The Townsite of Eneabba

LG401

LOCAL GOVERNMENT ACT 1960

City of Armadale

1993/94—Facility Hire Charges

Pursuant to section 191A of the Local Government Act, notice is hereby given that Council, at its Meeting of March 2, 1993, adopted the following Community Centre, Hall, Pavilion and other facilities Hire Charges, effective July 1, 1993.

1. A set rate of:

| Main Hall with stage | |
|----------------------|-----------------|
| Lesser Hall | |
| Kitchen | |
| Bar/Canteen | |
| Meeting Room | \$2.00 per hour |
| Change Rooms | \$2.00 per hour |
| Toilets | \$2.50 per hour |
| Store Room | \$2.00 per week |
| Office | \$2.00 per week |

shall apply to all community centres, halls, pavilions and other facilities, excluding the Minnawarra Park School and Church buildings, available for hire from Council.

N.B. hirings of main and lesser halls, kitchen, bar/canteen and meeting room facilities shall also include the separate toilets hourly hire rate.

- A discount structure of 35% to the set rates referred to in (1) above shall apply to the Bedfordale, Karragullen and Forrestdale Halls, and Creyk Park Pavilion.
 - N.B. This discount does not apply in conjunction with any other discount.
- Playgroups, Scouts, Brownies and Guides shall be charged at 50% of the set rates referred to in (1) above.
- Commercial or non-community association users shall be charged at a surcharge of 100% of the set rates referred to in (1) above.
- The following Policy for the Control of Keys shall apply:
 - (a) for casual users of facilities without caretakers, a deposit of \$100 per hire per set of keys;
 - (b) for regular users a deposit of \$100 per set of keys;
 - (c) for seasonal bookings all keys are to be returned at the end of each period booked.
- A Bond of \$175.00 shall be charged for regular hall hirers with a 100% surcharge on occasional hire and hire of change rooms.

R. C. STUBBS, Mayor.

J. W. FLATOW, City Manager/Town Clerk.

LG402

LOCAL GOVERNMENT ACT 1960

City of Kalgoorlie-Boulder

It is hereby notified for public information that Nicholas John David Iles has been appointed as Ranger for the City of Kalgoorlie-Boulder effective from 23 April 1993 and as authorised officer for the following purposes—

- (i) Ranger authorised to exercise powers in accordance with the provisions of the Local Government Act 1960 (as amended).
- (ii) Dog Control in accordance with the provisions of the Dog Act 1976 (as amended).
- (iii) Authorised Officer under the Dog Act 1976 (as amended).
- (iv) Litter Control in accordance with the provisions of the Litter Act 1979 (as amended).
- (v) As an authorised Officer to exercise Control under Part XX of the Local Government Act 1960 (as amended).
- (vi) Control and supervision of Council's Parking Facilities By-laws, incorporating the Parking Facilities By-laws for the former Town of Kalgoorlie and former Shire of Boulder.

L. P. STRUGNELL, Town Clerk.

LG901

LOCAL GOVERNMENT ACT 1960

Shire of Tammin

Proposed Loan (No. 68) of \$150 000

Pursuant to section 610 of the Local Government Act, the Shire of Tammin hereby gives notice that it proposes to borrow by the sale of debentures on the following terms and for the following purpose:

Amount:

\$150 000

Period:

10 Years

Interest:

At ruling Treasury rates

Repayments:

20 equal six monthly Grader Purchase.

Specification and estimates of costs thereof and statements as required under section 609 of the Act are open for inspection at the office of the Council for a period of 35 days after publication of this notice.

K. G. UPPILL, President.

G. L. KEEFFE, Shire Clerk.

LG902

LOCAL GOVERNMENT ACT 1960

Shire of Harvey
NOTICE OF INTENTION TO BORROW
Proposed Loan (No. 230) of \$6 250

Pursuant to section 610 of the Local Government Act 1960, the Harvey Shire Council hereby gives notice that it proposes to borrow money by the sale of debentures for a period of 4 years, repayable at the office of the lender, at the current ruling rate of interest, repayable by equal half yearly instalments.

Purpose—Purchase of fire truck—Yarloop Bushfire Brigade.

Plans and a statement required by section 609 are available for inspection at the Council Office during normal office hours for a period of 35 days from publication of this notice.

Please note that this is a self-supporting loan and the half yearly repayments of principal and interest will be met by the Yarloop Bushfire Brigade and will not be a charge to the ratepayers of the Harvey Shire.

J. L. SABOURNE, President. K. J. LEECE, Shire Clerk.

LG903

LOCAL GOVERNMENT ACT 1960

Shire of Katanning

Proposed Self Supporting Loan No. 123-\$15 000

Pursuant to section 610 of the Local Government Act 1960, the Shire of Katanning hereby gives notice that it proposes to borrow money by the sale of debenture, repayable at the office of the lender, by equal half yearly instalments of principal and interest for the following terms and purpose—

The provision of a self supporting loan (No. 123) to the Katanning and Districts Pool Association of \$15 000 over a term of five (5) years for the purpose of completing building renovations and furnishings at its premises.

Plans, specifications and estimates as required by section 609 are available for inspection at the office of the Council during business hours for thirty five (35) days after publication of this notice. Dated this 20th day of April, 1993.

P. J. KERIN, President. T. S. RULAND, Shire Clerk.

LG904

LOCAL GOVERNMENT ACT 1960

Shire of Kellerberrin

NOTICE OF INTENTION TO BORROW

Proposed Loan 105 for \$20 000

Pursuant to section 610 of the Local Government Act 1960, the Shire of Kellerberrin hereby gives notice that it proposes to borrow money by sale of debentures on the following terms and for the following purposes;

\$20 000 for a period of twenty (20) years repayable at the office of the Shire of Kellerberrin by forty (40) equal half yearly instalments of principal and interest.

Purpose: Construction of passenger platform and beautification of surrounds.

Plans, specifications and estimates of costs are open for inspection at the office of the Council, during normal hours for a period of 35 days from the publication of this notice.

Dated this 21st day of April 1993.

A. G. COLE, President.
M. M. McCULLOCH, Acting Shire Clerk.

LG905

LOCAL GOVERNMENT ACT 1960

Shire of Kellerberrin
NOTICE OF INTENTION TO BORROW
Proposed Loan 106 for \$30 000

Pursuant to section 610 of the Local Government Act 1960, the Shire of Kellerberrin hereby gives notice that it proposes to borrow money by sale of debentures on the following terms and for the following purposes;

\$30 000 for a period of twenty (20) years repayable at the office of the Shire of Kellerberrin by forty (40) equal half yearly instalments of principal and interest.

Purpose: Construction of Warehouse/Units.

Plans, specifications and estimates of costs are open for inspection at the office of the Council, during normal office hours for a period of 35 days from the publication of this notice.

Dated this 21st day of April 1993.

A. G. COLE, President.

M. M. McCULLOCH, Acting Shire Clerk.

LG906

LOCAL GOVERNMENT ACT 1960

NOTICE OF INTENTION TO BORROW

Proposed Loan (No. 194) of \$150 000

Pursuant to section 610 of the Local Government Act 1960, the City of Bayswater hereby gives notice that it proposes to borrow money by the sale of a debenture, repayable at the office of the City of Bayswater on the following terms and conditions:

Amount: \$150 000 payable over a period of eighteen (18) months.

Purpose: Construct ten (10) retirement units on Lot 910 Corner Boronia and Redgum Way, Morley by the City of Bayswater Aged Persons Homes (Inc). The payment of principal and interest being met in full by the City of Bayswater Aged Persons Homes (Inc).

Plans, specifications and estimates as required by section 609 of the Act, are available for inspection at the office of the Council during normal business hours for thirty five (35) days after publication of this notice.

J. B. D'ORAZIO, Mayor. K. B. LANG, Town Clerk.

Marine and Harbours

MH401

NAVIGABLE WATERS REGULATIONS

Water Ski Areas

Department of Marine and Harbours, Fremantle, 23 April 1993.

Acting pursuant to the powers conferred by Regulation 48A of the Navigable Waters Regulations, the Department of Marine and Harbours by this notice amends the notice published in the Government Gazette of 26 March 1993 relating to water skiing on the Swan River by deleting 8 am and 10.30 am and inserting 1200 and 1500 hours.

STUART HICKS, Executive Director.

MINERALS AND ENERGY

MN301

MINES REGULATION ACT 1946

MINES REGULATION (EXEMPTION) ORDER (NO. 3) 1993

Made by His Excellency the Governor in Executive Council under section 5 (2).

Citation

1. This order may be cited as the Mines Regulation (Exemption) Order (No. 3) 1993.

Exemption

- 2. The mine forming part of the Labouchere Gold Mine, known as the South Chert Underground Project, located approximately 180 kilometres north of Meekatharra and managed by Dominion Mining Limited is exempted from the provisions of sections 38, 39, 42, 43 and 45 of the Mines Regulation Act 1946, for a period ending 30 June 1994 on condition that—
 - (a) shift rosters for persons employed to work underground shall be the result of mutual agreement between the workforce and the management;
 - (b) a person shall not be employed underground in heavy manual work or other activities demanding sustained concentration for more than 8 hours in any one day;
 - (c) a person shall not be employed to work for more than 12 hours in any one day except in the circumstances set out in section 39 (3);
 - (d) a disc or other individual identification system for checking in and checking out every person who travels or works underground shall be established, and shall be enforced without exception;
 - (e) a person shall not be rostered to work in or about the mine for more than 21 days in any single 28 day period;
 - (f) a person shall not be employed to work in or about the mine for more than 13 consecutive days without a break of not less than 24 consecutive hours; and
 - (g) a person shall be deemed to be employed underground from the time he arrives at an underground cribroom or fresh air base to the time he leaves the cribroom or fresh air base to return to the surface.

By His Excellency's Command,

D. G. BLIGHT, Clerk of the Council.

MN302

MINES REGULATION ACT 1946

MINES REGULATION (EXEMPTION) ORDER (NO. 2) 1993

Made by His Excellency the Governor in Executive Council under section 5 (2).

Citation

1. This order may be cited as the Mines Regulation (Exemption) Order (No. 2) 1993.

Exemption

- 2. The Bellevue Gold Mine located approximately 30 kilometres north of Leinster and managed by Bellevue Gold Project Pty. Limited is exempted from the provisions of section 39 (1) (a) and the provisions of section 39 (4) relating to that section, and from section 39 (2) of the Mines Regulation Act 1946 for a period ending 31 January 1994 on condition that—
 - (a) a person shall not be employed to work underground for any shift exceeding 8 hours in any 24 hour period;
 - (b) a person's shift shall commence upon descent into the mine and terminate upon reaching the surface; and
 - (c) a shift change will take place on the surface.

By His Excellency's Command,

MN303

MINES REGULATION ACT 1946

MINES REGULATION (EXEMPTION) ORDER (NO. 4) 1993

Made by His Excellency the Governor in Executive Council under section 5 (2).

Citation

1. This order may be cited as the Mines Regulation (Exemption) Order (No. 4) 1993.

Exemption

- 2. The Long Underground Mine and the Victor Underground Mine each of which is located in the Kambalda area and managed by Western Mining Corporation Limited are exempted from the provisions of sections 36, 38, 39, 42, 43, 44 and 45 of the *Mines Regulation Act 1946* for a period ending 31 December 1995 on condition that
 - (a) a person shall not be rostered to work in or about the mine for more than 21 days in any 28 day period;
 - (b) a person shall not be employed to work underground in the mine for more than 12 hours in any day;
 - (c) a person in charge of winding machinery or a person performing heavy manual work or work requiring exacting or sustained concentration shall not be employed to work underground in the mine for any shift exceeding 8 consecutive hours;
 - (d) a person shall not be employed to work in or about the mine for more than 13 consecutive days without a break of not less than 24 consecutive hours;
 - (e) Western Mining Corporation Limited shall ensure that at all times sufficient staff and facilities are available to provide emergency services at the mine and in particular
 - (i) first aid and ambulance services;
 - (ii) mine rescue team services;
 - (iii) fire fighting services (including services capable of handling a chemical spill);
 - (f) Western Mining Corporation Limited shall ensure that sufficient technical, professional and maintenance personnel are available to provide on-going services at the mine;
 - (g) supervisors shall be rostered in a similar manner to work teams in order to provide adequate on-site supervision;
 - (h) any person who is underground at firing time shall be at a designated fresh air base;
 - (i) any person remaining underground at a scheduled shift change must be located in a designated place from which he must communicate his location to an appointed person located on the surface; and
 - (j) no employee shall enter any area until fumes from blasting have effectively cleared from that area.

MN401

COAL MINES REGULATION ACT 1946 APPOINTMENTS

Department of Minerals & Energy, Perth April, 1993.

Pursuant to section 38 (1-9) of the Coal Mines Regulation Act, 1946, the undernoted persons were elected at the Annual General Meeting on 27 March, 1993 as members of the Accident Committees of the Board of Trustees of the Coal Mines Accident Relief Fund Trust.

Mr Kim Addis

Mr Joseph Borlini

Mr Kevin Bray

Mr Ross Edward Hebbard

Mr Robert Lowrie Payne

Mr Gary Norman Wood was re-elected as the Trustee representing the miners.

Acting Director General of Mines.

MN402

PETROLEUM ACT 1967

Notice of Grant of Exploration Permit

Exploration Permit No. EP372 has been granted to Discovery Petroleum NL of 99 Shepperton Road, Victoria Park WA 6100, to have effect for a period of five years from 5 April 1993.

IAN FRASER, Director Petroleum Division.

MN403

PETROLEUM ACT 1967

Notice of Grant of Exploration Permit

Exploration Permit No. EP373 has been granted to PASMINCO Australia Limited of Unit 1/160 Edward Street, East Perth WA 6004, to have effect for a period of five years from 5 April 1993.

IAN FRASER, Director Petroleum Division.

MN404

State of Western Australia PETROLEUM ACT 1967

(Section 43C)

Notice of Grant of Drilling Reservation

Drilling Reservation No. DR1 has been granted to Stirling Resources NL of 1st Floor, 57 Havelock Street, West Perth WA 6005, to have effect for a period of one (1) year from 24 March 1993.

IAN FRASER, Director Petroleum Division.

MN405

PETROLEUM ACT 1967

Invitation for Applications for the Grant of Exploration Permits and Drilling Reservations under section 30(1) and 43A of the Act

Applications are invited for the grant of exploration permits and drilling reservations within Western Australia's sedimentary basins and will be received up until 4.00 pm on 30 June 1993.

Any areas not taken up from this invitation will be regazetted in early July 1993 with a late September closing date.

Each application for an exploration permit should comprise a single area of contiguous blocks of the applicant's choice. While the Act allows that a maximum of 200 blocks may be applied for in a single application, only applications that propose work programs relative to the whole of the area applied for, shall be considered.

Each application for a drilling reservation shall comprise a block or a contiguous group of blocks containing potential sites of petroleum deposits. A drilling reservation carries a minimum commitment to drill a well within 12 months of being granted.

Not included in this invitation are blocks which, at the time of this notice being published:

- —are the subject of exploration permits, production licences or applications therefor;
- —are capable of being the subject of an invitation under Section 33 of the Act (surrendered etc licence and location blocks);
- —cover offshore islands.

Plans of 1:1 000 000 series showing the areas available for application are available from the Public Counter located on the first floor of the Department of Minerals and Energy.

Applications for exploration permits are to be made in accordance with Section 31 of the Act, submitted in duplicate and be accompanied by—

(a) Details of-

- (i) the blocks comprising the application by reference to the numbers of the blocks as shown on the Department's 1:1 000 000 series map sheets and by a plan delineating those blocks;
- (ii) the applicant's assessment of the petroleum potential of the area, including a geological and geophysical review and technical assessment of the area, and the concepts underlying the proposed exploration program;
- (iii) the minimum work program proposed for each of the five years, specifying the number of wells to be drilled, the line kilometres of seismic survey to be carried out and the estimated expenditure. Wells referred to in the work program should not include development wells (the AAPG well classification scheme will be the basis of identification).

(b) Particulars of-

- (i) the technical qualifications of the applicant and of its employees;
- (ii) the technical advice available to the applicant;
- (iii) the financial resources available to the applicant, including evidence of the applicant's ability to fund the work program proposed, and a copy of the latest annual report for each applicant company;
- (iv) where relevant, the viability of the consortium lodging the application, including evidence that a satisfactory settlement has been, or can be, reached on a Joint Operating Agreement (a copy of a Heads of Agreement dealing will generally suffice);
- (v) the percentage participating interest of each party to the application; and
- (vi) a single address for service of notices in respect of the application.
- (c) A fee of \$3 000 (non-refundable) made payable to the Department of Minerals and Energy through an Australian bank or by bank cheque.
- (d) Such other information as the applicant wishes to be taken into account in consideration of the application.

Consideration of an application for the grant of a permit shall take into account the adequacy of the work program for each of the five years of the permit term and the applicant's technical and financial ability to undertake the work. The prior purchase of any speculative or contractor seismic data relevant to the area applied for will be taken into favourable account when considering the adequacy of the work program.

The successful applicant will be required to fulfill the minimum commitment for the first two years without variation. This is known as the firm commitment phase, however, the balance of the program may be re-negotiated based on or taking into consideration the results of prior exploration. Applications for drilling reservations are to be made in accordance with Section 43B of the Act and shall be submitted in duplicate and be accompanied by—

(a) Details of-

- (i) the block(s) comprising the application by reference to the number(s) of the block(s) as shown on the Department's 1:1 000 000 series map sheets and by a plan delineating the block(s);
- (ii) the applicants proposal for the drilling of a well or wells and other work in respect of the block(s) in the application;
- (iii) a statement as to size and configuration of the potential petroleum deposit(s) and a geological prognosis of the well(s);
- (iv) a statement as to an approximate time for the completion of the well(s).

(b) Particulars of-

- (i) the technical qualifications of the applicant and of its employees;
- (ii) the technical advice available to the applicant;
- (iii) the financial resources available to the applicant, including evidence of the applicant's ability to fund the work programme proposed, and a copy of the latest annual report for each applicant company;
- (iv) where relevant, the viability of the consortium lodging the application, including evidence that a satisfactory settlement has been, or can be, reached on a Joint Operating Agreement (a copy of a Heads of Agreement dealing will generally suffice);

- (v) the percentage participating interest of each party to the application; and
- (vi) a single address for service of notices in respect of the application.
- (c) A fee of \$3 000 (non-refundable) made payable to the Department of Minerals and Energy through an Australian bank or by bank cheque.
- (d) Such other information as the applicant wishes to be taken into account in consideration of the application.

Consideration of an application for the grant of a drilling reservation shall take into account the adequacy of the applicant's assessment of the potential petroleum deposit, the well prognosis and its ability both technically and financially to undertake the work.

In situations where a drilling reservation application may be within an area also the subject of an exploration permit application the award will be on the basis of which application offers the most definitive assessment of a petroleum resource. Should such a decision result in a drilling reservation being awarded, the balance of the area (the blocks not the subject of the drilling reservation) may be offered to the applicant for the exploration permit.

When selecting an area of interest in preparation for an application, consideration should be given to the likelihood of other land uses within that area, particularly land the subject of nature reserves or other areas of conservation value. While the occurrence of such land does not necessarily preclude the grant of a title or petroleum operations being conducted, environmental assessment will be necessary.

Applications made on the approved form are to be addressed to-

The Director
Petroleum Division
Department of Minerals and Energy
Level 3, Mineral House, 100 Plain Street
East Perth W.A. 6004
This (00) 222 3291

Tel: (09) 222 3291 Fax: (09) 222 3515

Enquiries concerning the availability of the relevant basic exploration data should be addressed as follows—

(a) For microfilm data information to-

The Librarian Geological Survey Division Department of Minerals and Energy Mineral House, 100 Plain Street East Perth W.A. 6004 Tel: (09) 222 3165 Fax: (09) 222 3633

- (b) For full scale data to-
 - (i) Petroleum Information Energy Services 180 Stirling Highway Claremont W.A. 6010
 Tel: (09) 389 8499
 Fax: (09) 389 8243
 - (ii) Advanced Reprographic Services 1321 Hay Street West Perth W.A. 6005 Tel: (09) 322 2933

Tel: (09) 322 2933 Fax: (09) 481 5911

OCCUPATIONAL HEALTH, SAFETY AND WELFARE

OA401

OCCUPATIONAL HEALTH, SAFETY AND WELFARE ACT 1984 INSTRUMENT OF DECLARATION

Made under section 4 (3).

The Minister for Labour Relations and the Minister for Mines hereby jointly declare that all of the provisions of the Occupational Health, Safety and Welfare Act 1984, and the Regulations under the Act, shall apply from the service of a copy of this Instrument pursuant to section 4 (4) of the Act until the completion of the work specified in Schedule 2 to this Instrument to, and in relation to the workplace specified in schedule 1 hereto at which such work is being carried out.

Schedule 1 Workplace

The development by BHP Iron Ore (Goldsworthy) Ltd of an open cut ore mine at Yarrie located approximately 30 km south east of Shay Gap, Shire of E Pilbara.

Schedule 2

Description of Work

1. The extension of the existing Finucane to Shay Gap railroad a distance of approximately 30 km to Kimberley Gap along an alignment as shown on drawings.

G070-C-0005 G070-C-0006 G070-C-0007

2. The construction of a 22kV High voltage electric power transmission line from the existing Shay Gap town site to the Yarrie accommodation village and ore processing plant. The powerline route is as shown on drawing.

Y045-E0001.

3. The construction of a buried pipeline to deliver potable, process and fire water from the existing Shay Gap townsite to the Yarrie accommodation village and ore processing plant. The pipe line route will generally follow the power line route as shown on drawing.

Y045-E0001

- 4. The construction of a radio tower and terminal equipment built on top of the Yarrie Plateau.
- 5. The dismantling of the existing Shay Gap ore processing plant consisting of a Primary Crusher, Stockpiling Conveyor and Trusses, Reclaim Tunnel, Train Loading Conveyor and Train Loading Bin, and the upgrading, transportation and re-erection of the plant at the Yarrie location as shown on drawings.

Y060-M-0005 Y070-M-0006

- 6. The construction of a construction camp and facilities suitable for the construction and commissioning phase of the Yarrie plant.
- 7. The construction of a permanent accommodation village to meet the long term construction requirements of the Yarrie mine.

Dated this 14th day of April 1993.

G. D. KIERATH, Minister for Labour Relations.
GEORGE CASH, Minister for Mines.

PLANNING AND URBAN DEVELOPMENT

PD401

METROPOLITAN REGION TOWN PLANNING SCHEME ACT 1959 METROPOLITAN REGION SCHEME—S.33A AMENDMENT

Proposed Amendment for Exhibition and Comment

Land Bounded by Beeliar Drive, Stock Road, Churchill Avenue and a Railways Reserve, Yangebup, City of Cockburn

No. 918/33A.

PROPOSAL

File: 833-2-23-52.

The purpose of the amendment is to rezone land bounded by Beeliar Drive, Stock Road, Churchill Avenue and a Railways Reserve, Yangebup from the Rural Zone to the Urban Zone.

DESCRIPTION

The effect of the proposed amendment on the Metropolitan Region Scheme is to facilitate the collective and co-ordinated development of the land as shown on Plan No. 4.1228.

CERTIFICATE

The Metropolitan Planning Council for and on behalf of the State Planning Commission and acting under delegated powers hereby certifies that, in its opinion, the amendment does not constitute a substantial alteration to the Metropolitan Region Scheme.

EXHIBITION

The proposed amendment will be exhibited for public comment during normal office hours at-

- Office of the Department of Planning and Urban Development, 469-489 Wellington Street, Perth WA 6000.
- J S Battye Library, Alexander Library Building, Cultural Centre, Francis Street, Northbridge WA 6000.
- Office of the Municipality of the City of Cockburn, 9 Coleville Crescent, Spearwood WA 6163.

SUBMISSIONS

Submissions on the proposal are invited and may be made (in duplicate) on submission forms available at the offices listed above and lodged at—

The Town Planning Appeal Committee 6th Floor, 81 St George's Terrace Perth WA 6000

Submissions must be lodged by 4.00 pm Friday, June 25, 1993.

GORDON G. SMITH, Secretary, State Planning Commission.

PD402

TOWN PLANNING AND DEVELOPMENT ACT 1928

APPROVED TOWN PLANNING SCHEME AMENDMENT

Shire of Yalgoo

Town Planning Scheme No. 1—Amendment No. 1

Ref: 853/9/8/1, Pt. 1.

It is hereby notified for public information, in accordance with section 7 of the Town Planning and Development Act 1928 that the Hon Minister for Planning approved the Shire of Yalgoo Town Planning Scheme Amendment on April 17, 1993, for the purpose of—

- (a) Rezoning Yalgoo Town lots 150-157 Gibbons Street, Yalgoo, and the abutting portion of land to the west of these lots, as more accurately shown on the scheme amendment map, from "Rural/Mining" to "Special Use—Caravan Park";
- (b) Adding to Schedule II—SCHEDULE OF USES IN SPECIAL USE ZONE the following—

 Lot Description Permitted Special Use Scheme Map Designation

 Lots 150-157 Gibbons Street, Yalgoo Caravan Park CP
- (c) Rezoning Lot 20 Stanley Street, Yalgoo, from "Special Use—Caravan Park" to "Residential":
- (d) Deleting from Schedule II—SCHEDULE OF USES IN SPECIAL USE ZONE the record relating to "Lot 20 Stanley Street, Yalgoo";
- (e) Rezoning Portion of Reserve 39961, Piesse Street, Yalgoo, from "Special Use—Caravan Park" to a Local Reserve—"Recreation"; and
- (f) Deleting from Schedule II—SCHEDULE OF USES IN SPECIAL USE ZONE the record relating to "Proposed Lot Ptn Reserve 39961, Piesse Street, Yalgoo".

J. H. MORRISSEY, President. C. G. JACKSON, Shire Clerk.

PD403

TOWN PLANNING AND DEVELOPMENT ACT 1928

APPROVED TOWN PLANNING SCHEME AMENDMENT

Town of Claremont

Town Planning Scheme No. 3-Amendment No. 41

Ref: 853/2/2/3, Pt. 41.

It is hereby notified for public information, in accordance with section 7 of the Town Planning and Development Act 1928 that the Hon Minister for Planning approved the Town of Claremont Town Planning Scheme Amendment on April 17, 1993, for the purpose of—

- (a) Including Lot 36 Vaucluse Street in the Special Zone (Restricted Use).
- (b) Adding to Appendix VIII of the Scheme Text the following-

Particulars of Land Permitted Use Development Location Standards/Conditions Office No. 26 Vaucluse Portion of Swan Location Gross leaseable area of 62 and being lot 36 on building not to exceed Street Plan 1234 and a portion 200 m^2 of the land subject of Cer-tificate of Title Volume III Folio 465

(c) Amend the Scheme map accordingly.

P. H. WEYGERS, Mayor. D. H. TINDALE, Town Clerk. **PD404**

TOWN PLANNING AND DEVELOPMENT ACT 1928 APPROVED TOWN PLANNING SCHEME AMENDMENT

Shire of Albany

Town Planning Scheme No. 3-Amendment No. 108

Ref: 853/5/4/5. Pt. 108.

It is hereby notified for public information, in accordance with section 7 of the Town Planning and Development Act 1928 that the Hon. Minister for Planning approved the Shire of Albany Town Planning Scheme Amendment on April 17, 1993, for the purpose of:

(i) incorporating Lot 7 Bon Accord Road, Lower King, in Schedule 2 "Additional Use Sites" in the following manner—

| Code No. | Land Particulars | Additional Uses | Special Conditions |
|-------------|--------------------------------------|---|---|
| 3 | Lot 7 Bon Accord Road, Lower King | Sale of arts & crafts, a nine hole golf course (unlimited patronage) and a country kitchen. | The use and development of the site being carried out to the specification and satisfaction of the Council, including provision of landscaping, car parking and compliance with Council's health regulations and sign bylaws. |
| | | | The country kitchen being operated in accordance with Council's defini- tion of the use. |

and the Scheme Map is hereby amended accordingly.

(ii) Inserting the following definition of a "Country Kitchen" in Clause 1.6 of the Scheme Text between the definitions "Coastal Environmental Area" and "Cultural Use"—.

"Country Kitchen" means premises, including tearooms, where food is served to the public during daylight hours (for consumption on the premises) for gain or reward, and the premises:

- (a) are predominantly orientated towards attracting tourist patronage;
- (b) occupy a site with significant scenic or cultural quality, or which affords significant scenic views;
- (c) are sited, designed and built such that it is not readily visible from public roads and complements the environmental characteristics of the site and the locality as a whole;
- (d) are not located in an area where Council is of the opinion that unfair competition would be imposed on other eating establishments in commercial or other areas where cafes or restaurants are permitted, and where commercial rates apply.

C. G. AYRES, President.

W. F. SCHEGGIA, Shire Clerk.

PD405

TOWN PLANNING AND DEVELOPMENT ACT 1928 APPROVED TOWN PLANNING SCHEME AMENDMENT

Shire of Northam

Town Planning Scheme No. 2-Amendment No. 16

Ref: 853/4/23/2, Pt. 16.

It is hereby notified for public information, in accordance with section 7 of the Town Planning and Development Act 1928 that the Hon. Minister for Planning approved the Shire of Northam, Town Planning Scheme Amendment on April 17, 1993, for the purpose of modifying Schedule 4 by the deletion of the words "Lot 74" and the insertion of the words "Lots 74, 76 and 77".

D. R. ANTONIO, President.

A. J. MIDDLETON, Shire Clerk.

PD406

TOWN PLANNING AND DEVELOPMENT ACT 1928

APPROVED TOWN PLANNING SCHEME AMENDMENT

Shire of Northampton

Town Planning Scheme No. 4—Amendment No. 25

Ref: 853/3/14/6, Pt. 25.

It is hereby notified for public information, in accordance with section 7 of the Town Planning and Development Act, 1928 that the Hon Minister for Planning approved the Shire of Northampton Town Planning Scheme Amendment on April 17, 1993, for the purpose of:

- recoding Lots 126 to 134 and Lots 146 to 154, Smith Street, Kalbarri, within the Residential Zone, from Residential Planning Code R15 to Residential Planning Code R30.
- modifying the Development Precincts and Residential Codes Map of the Scheme, accordingly.

R. W. ALLEN, President. C. J. PERRY, Shire Clerk.

PD407

TOWN PLANNING AND DEVELOPMENT ACT 1928

APPROVED TOWN PLANNING SCHEME AMENDMENT

City of Perth

City Planning Scheme-Amendment No. 40

Ref: 853/2/10/9, Pt 40.

It is hereby notified for public information, in accordance with section 7 of the Town Planning and Development Act 1928 that the Hon Minister for Planning approved the City of Perth Town Planning Scheme Amendment on April 17, 1993 for the purpose of:

- (i) deleting "Special Precinct (Central Area)" in the heading to Division 2, Part VII and substituting "Special Precincts (Central Area)";
- (ii) deleting "Division" in Clause 107 (2) and substituting "clause";
- (iii) inserting after Clause 107 the following clause:—

"King Street Heritage Precinct

- 107A (1) The area of the Scheme Map delineated by a black dashed line and named King Street Heritage Precinct is a Special Precinct within the Shopping Zone (Central Area) and worthy of conservation.
 - (2) The provisions of the Scheme applicable to development in the Shopping Zone (Central Area) in which the King Street Heritage Precinct is located apply to development in that Precinct, except to the extent that any of those provisions is varied in this clause.
 - (3) In considering an application for town planning approval in the King Street Heritage Precinct the Council, in addition to any other aim or objective of the Scheme and to any other matter it is required or permitted to consider, shall have regard to the following objectives:—
 - (a) the retention of those buildings in the Precinct which are classified by the National Trust or included in the Fifth Schedule to the Scheme;
 - (b) that all new building work including reconstruction, renovation and redevelopment, signage and exterior decoration should reflect the predominant scale, pattern and character of existing development in the Precinct;
 - (c) the encouragement of high standards of sympathetic reconstruction, renovation and redevelopment of existing buildings in the Precinct;
 - (d) the promotion of a co-operative and co-ordinated approach to external maintenance, decoration and identification in the Precinct;
 - (e) the increased potential for pedestrian activity in and about the Precinct;
 - (f) the improvement of the comfort, attractiveness and convenience of areas used by pedestrians;
 - (g) the encouragement of the continued concentration of the clothing industry and associated activities, together with a wide range of activities in keeping with the working/commercial atmosphere of the street, including light industry, design studios, galleries, residential, specialty retail and other suitable uses;
 - (h) the discouragement of vehicular activity, particularly through traffic, which is inconsistent with the role of King Street as a local access road;
 - (i) the provision of safe and efficient vehicular servicing for all activities within the Precinct;

- (j) the promotion of the Precinct as a destination for visitors and tourists;
- (k) the promotion of development that will encourage an awareness and understanding among property owners and their tenants of the qualities which have made the Precinct worthy of conservation."
- (iv) delineating the King Street Heritage Precinct on the Scheme maps.

R. G. WITHERS, Lord Mayor.R. F. DAWSON, Town Clerk.

PD408

TOWN PLANNING AND DEVELOPMENT ACT 1928 APPROVED TOWN PLANNING SCHEME AMENDMENT

Shire of Roebourne

Town Planning Scheme No. 6—Amendment No. 23

Ref: 853/8/5/4, Pt 23.

It is hereby notified for public information, in accordance with section 7 of the Town Planning and Development Act 1928 that the Hon Minister for Planning approved the Shire of Roebourne Town Planning Scheme Amendment on April 17, 1993, for the purpose of:

- Modifying Schedule 2—"Designated Uses of Special Use Zone Sites" to include "Overnight Accommodation" as an additional designated use on De Witt Location 153, corner Madigan Road & North West Coastal Highway, Karratha.
- 2. Amending the Scheme Map accordingly.

R. MUNDY, President.F. GOW, Shire Clerk.

PD409

TOWN PLANNING AND DEVELOPMENT ACT 1928 APPROVED TOWN PLANNING SCHEME AMENDMENT

City of Belmont

Town Planning Scheme No. 11—Amendment No. 43

Ref: 853/2/15/10, Pt. 43.

It is hereby notified for public information, in accordance with Section 7 of the Town Planning and Development Act 1928 that the Hon. Minister for Planning approved the City of Belmont Town Planning Scheme Amendment on April 17, 1993, for the purpose of:

- 1. To rezone Lots 4-10 Great Eastern Highway, Pt Lot 2 and Lots 3, 11-16, 24-29 Tibradden Way, Lots 17-23 Darby Place, Redcliffe, and land comprising Darby Place and Tibradden Way from "Business Enterprise" to "Residential A", with an R40 coding, and Lot 1, Pt Lot 2 Tibradden Way from "Business Enterprise" to "Commercial".
- 2. Amending the Scheme Map accordingly.

P. P. PARKIN, Mayor.

B. R. GENONI, Town Clerk.

PD410

TOWN PLANNING AND DEVELOPMENT ACT 1928 APPROVED TOWN PLANNING SCHEME AMENDMENT

City of Bunbury

Town Planning Scheme No. 6-Amendment No. 121

Ref: 853/6/2/9, Pt. 121.

It is hereby notified for public information, in accordance with Section 7 of the Town Planning and Development Act 1928 that the Hon. Minister for Planning approved the City of Bunbury Town Planning Scheme Amendment on April 13, 1993, for the purpose of:

Rezoning Lots 1, 2, 3, 4, 5, 5, 6, 6, 7, 8, 9, 10, 20, 27, 30, 32 and Part Lots 10, 11, 12, 13, 17, 18, 19 and 52 Jubilee Road;

Lots 1, 2, 4, 38 and Part Lots 28 and 58 Ince Road;

Lots 12, 37 and 40 Jeffrey Road;

Lots 1, 7, 9, 10, 11 and Part Lots 34, 53 and 56 Vittoria Road

from "Residential" R12.5, "Rural" and "Controlled Access Highway Reserve" to "Residential R20" as depicted on the "Proposed Zoning" map.

E. MANEA, Mayor.

V. SPALDING, Town Clerk.

PD411

TOWN PLANNING AND DEVELOPMENT ACT 1928

APPROVED TOWN PLANNING SCHEME AMENDMENT

City of Cockburn

District Zoning Scheme No. 2—Amendment No. 73

Ref: 853/2/23/19, Pt. 73.

It is hereby notified for public information, in accordance with section 7 of the Town Planning and Development Act 1928, that the Hon Minister for Planning approved the City of Cockburn Town Planning Scheme Amendment on April 17, 1993, for the purpose of amending the Urban Development Area boundary on the Scheme Maps to exclude Lot 24 corner Rockingham Road and Troode Street from the Packham Urban Development Area.

D. F. MIGUEL, Mayor. R. W. BROWN, Town Clerk.

PD412

TOWN PLANNING AND DEVELOPMENT ACT 1928

APPROVED TOWN PLANNING SCHEME AMENDMENT

City of Fremantle

Town Planning Scheme No. 3—Amendment No. 26

Ref: 853/2/5/6, Pt. 26.

It is hereby notified for public information, in accordance with section 7 of the Town Planning and Development Act 1928, that the Hon Minister for Planning approved the City of Fremantle Town Planning Scheme Amendment on April 17, 1993, for the purpose of amending Clause 21 as follows:

'noxious use'—delete the word 'or' following bag store and add a ',', delete ',' following marine stores and add 'or seafood processing;'.

J. A. CATTALINI, Mayor. M. J. CAROSELLA, Town Clerk.

PD413

TOWN PLANNING AND DEVELOPMENT ACT 1928

APPROVED TOWN PLANNING SCHEME AMENDMENT

City of Nedlands

Town Planning Scheme No. 2—Amendment No. 49

Ref: 853/2/8/4, Pt. 49.

It is hereby notified for public information, in accordance with section 7 of the Town Planning and Development Act 1928, that the Hon Minister for Planning approved the City of Nedlands Town Planning Scheme Amendment on April 17, 1993, for the purpose of adding to Schedule 1 the following:

| | Lot No. | Street | Zone | Additional Use Permitted |
|----|---------|----------------|-------------|-------------------------------|
| 58 | 328 | Waratah Avenue | Residential | Two (2) aged persons units |

C. E. BARNS, Mayor.

N. G. LEACH, Town Clerk.

PD414

TOWN PLANNING AND DEVELOPMENT ACT 1928 APPROVED TOWN PLANNING SCHEME AMENDMENT

Shire of Busselton

Town Planning Scheme No. 5—Amendment No. 234

Ref: 853/6/6/6, Pt. 234.

It is hereby notified for public information, in accordance with section 7 of the Town Planning and Development Act 1928, that the Hon Minister for Planning approved the Shire of Busselton Town Planning Scheme Amendment on April 17, 1993, for the purpose of:

1. Deleting the following from Appendix V—Restricted Use Zones—of the Scheme Text.

| Street | Particulars of Land | Only Uses Permitted |
|-----------------|---|--|
| Bussell Highway | Lot 36 & 7 of Sussex Location 5 (Big Rooster—Now Lot 38, S/No 13-95) | Restricted Other Commerical wherein the only uses permitted within this zone are: Car sales premises Caravan sales premises Boating sales premises Eating House Licensed Restaurant Take-away food outlets Caretaker's Residence |

- Modifying the Scheme Maps be rezoning Lot 38 Bussell Highway from "Restricted Use" to "Other Commercial" with "Additional Uses".
- 3. Adding the following to Appendix IV-Additional Use Zones-of the Scheme Text.

| Street | Particulars of Land | Additional use Permitted |
|-----------------|------------------------|---|
| Bussell Highway | Lot 38 | Eating House Licensed Restaurant Hire of Goods (other than machinery) |

J. R. COOPER, President.I. STUBBS, Shire Clerk.

PD415

TOWN PLANNING AND DEVELOPMENT ACT 1928 APPROVED TOWN PLANNING SCHEME AMENDMENT

Shire of Busselton

Town Planning Scheme No. 5-Amendment No. 235

Ref: 853/6/6/6, Pt. 235.

It is hereby notified for public information, in accordance with section 7 of the Town Planning and Development Act 1928, that the Hon. Minister for Planning approved the Shire of Busselton Town Planning Scheme Amendment on April 17, 1993, for the purpose of:

- 1. Rezoning Pt Lot 14 of Sussex Location 5, Bussell Highway from 'Single Residential' and 'General Farming' within a 'Residential Development Area' to 'Restricted Use' while retaining the 'Residential Development Area'.
- 2. Amending the Scheme Text by adding to 'Appendix V-Restricted Use Zones', the following:

| Street | Particulars | Only Permitted Use |
|-----------------|-----------------------------------|--|
| Bussell Highway | Pt Lot 14 of Sussex Location 5 | Land Use The following uses are permitted: a. Automotive and recreational vehicle sales; b. Workshop to be used for repairs and maintenance of vehicles; c. Associated uses determined by Council to be incidental to the predominant land use occurring on the lot; and, d. The provision of residential lots at the rear of Pt Lot 14 to have access to the proposed residential development on adjoining Lot 17. |

| Street | Particulars | Only Permitted Use |
|--------|-------------|---|
| | | Development 2. Development shall be in accordance with the development plan approved by the Council which address the following matters: • Vehicle access, parking, repair and servicing; • The siting of buildings; • The provision of landscaping; and, • The provision of residential lots at the rear of Pt Lot 14 which will have access to the residential development on adjoining Lot 17 West Street. Where these lots are less than 600 square metres in land area they will be subject to the provisions of paragraph 4.8 of the Scheme. |
| | | 3. If, in the opinion of the Council, residential development at the rear of Pt Lot 14 becomes impracticable because of a redesign of the development of adjoining Lot 17, a landscaped strip with a minimum width of 3.0 metres shall be put aside and planted to provide a buffer between the proposed development and adjoining residential development. |

 Amending the Scheme Text by deleting from 'Appendix VII—Schedule of Historic Places', Code Number 21 (Yarre Mia House).
 J. R. COOPER, President.

I. STUBBS, Shire Clerk.

PD416

TOWN PLANNING AND DEVELOPMENT ACT 1928 APPROVED TOWN PLANNING SCHEME AMENDMENT

Shire of Harvey

Town Planning Scheme No. 10-Amendment No. 57

Ref: 853/6/12/14, Pt. 57.

It is hereby notified for public information, in accordance with Section 7 of the Town Planning and Development Act 1928 that the Hon. Minister for Planning approved the Shire of Harvey Town Planning Scheme Amendment on April 17, 1993, for the purpose of:

1. Rezoning portion of Lot 23 (proposed Lot 2) of Pt Wellington Location 4, Hayward Street, Roelands from "Public Utilities" to "Residential".

J. L. SABOURNE, President.
K. J. LEECE, Shire Clerk.

PD501

TOWN PLANNING AND DEVELOPMENT ACT 1928

SCHEME AMENDMENT AVAILABLE FOR INSPECTION

Shire of Augusta—Margaret River

Town Planning Scheme No. 11-Amendment No. 63

Ref: 853/6/3/8, Pt. 63.

Notice is hereby given that the Shire of Augusta-Margaret River has prepared the abovementioned scheme amendment for the purpose of rezoning Portion Sussex Location 336 Horseford Road, Margaret River from "Rural Zone" to "Special Rural Zone".

Plans and documents setting out and explaining the scheme amendment have been deposited at Council Offices, Town View Terrace, Margaret River, and at the Department of Planning and Urban Development, Albert Facey House, 469-489 Wellington Street, Perth, and will be available for inspection during office hours up to and including June 4, 1993.

Submissions on the scheme amendment should be made in writing on Form No. 4 and lodged with the undersigned on or before June 4, 1993.

This Amendment is available for inspection in order to provide an opportunity for Public Comment and it should not be construed that final approval will be granted.

L. J. CALNEGGIA, Shire Clerk.

PD502

TOWN PLANNING AND DEVELOPMENT ACT 1928 SCHEME AMENDMENT AVAILABLE FOR INSPECTION

Shire of Chapman Valley

Town Planning Scheme No. 1-Amendment No. 4

Ref: 853/3/17/1, Pt. 4.

Notice is hereby given that the Shire of Chapman Valley has prepared the abovementioned scheme amendment for the purpose of:

- (a) Rezoning Victoria Location 2733 Nanson—Howatharra Road from rural Zone to Special Rural Zone No. 2.
- (b) Adding to Appendix 6 additional requirements and modifications applicable to Special Rural Zones.

Plans and documents setting out and explaining the scheme amendment have been deposited at Council Offices, NABAWA and at the Department of Planning and Urban Development, Albert Facey House, 469-489 Wellington Street, Perth, and will be available for inspection during office hours up to and including 21 May 1993.

Submissions on the scheme amendment should be made in writing on Form No. 4 and lodged with the undersigned on or before 21 May 1993.

This amendment is available for inspection in order to provide an opportunity for public comment and it should not be construed that final approval will be granted.

R. A. SCOTT, Shire Clerk.

PD503

TOWN PLANNING AND DEVELOPMENT ACT 1928 SCHEME AMENDMENT AVAILABLE FOR INSPECTION

Shire of East Pilbara

Town Planning Scheme No. 1—Amendment No. 15

Ref: 853/8/2/2, Pt. 15.

Notice is hereby given that the Shire of East Pilbara has prepared the abovementioned scheme amendment for the purpose of:

- Rezoning Lot 2126 and 2127 Knox Way, Lot 1466 Copenhagen Way, Lot 2214 Bondini Drive, Lot 1742 Nardoo Loop and Lot 2173 Kurrawan Way, Newman, from "Residential A" zone to "Residential B" zone as shown on the amending map.
- 2. Altering Clause 3.3 of the Scheme Text.

Plans and documents setting out and explaining the scheme amendment have been deposited at Council Offices, Kalgan Drive, Newman and at the Department of Planning and Urban Development, Albert Facey House, 469-489 Wellington Street, Perth, and will be available for inspection during office hours up to and including 4 June 1993.

Submissions on the scheme amendment should be made in writing on Form No. 4 and lodged with the undersigned on or before 4 June 1993.

This amendment is available for inspection in order to provide an opportunity for public comment and it should not be construed that final approval will be granted.

S. D. TINDALE, Shire Clerk.

PD504

TOWN PLANNING AND DEVELOPMENT ACT 1928 SCHEME AMENDMENT AVAILABLE FOR INSPECTION

Shire of Northam

District Planning Scheme No. 2—Amendment No. 15

Ref: 853/4/23/2, Pt. 15.

Notice is hereby given that the Shire of Northam has prepared the abovementioned scheme amendment for the purpose of:

- 1. Adding a new Clause 6.11 Meenaar Industrial Park Control Area and Appendix 1 showing the extent of the Control Area, to the Scheme Text.
- 2. Rezoning part of lot 2 of Avon locations 7005 and 8707, and part of Avon locations 8446, 8706, 9343, 9344, 9345, 10200, 12785 and 12786 from Rural 5 to Industrial.
- Rezoning Part of lot 2 of Avon locations 7005 and 8707, and Part of Avon locations 5240, 8446, 8706, 9343, 9344, 9345, 10200, 12785 and 12786 from Rural 5 zone to Parks and Recreation Reservation.

Plans and documents setting out and explaining the scheme amendment have been deposited at Council Offices, 55 Fitzgerald Street, Northam and at the Department of Planning and Urban Development, Albert Facey House, 469-489 Wellington Street, Perth, and will be available for inspection during office hours up to and including 4 June 1993.

Submissions on the scheme amendment should be made in writing on Form No. 4 and lodged with the undersigned on or before 4 June 1993.

This amendment is available for inspection in order to provide an opportunity for public comment and it should not be construed that final approval will be granted.

A. J. MIDDLETON, Shire Clerk.

PD505

TOWN PLANNING AND DEVELOPMENT ACT 1928

SCHEME AMENDMENT AVAILABLE FOR INSPECTION

Shire of Toodyay

Town Planning Scheme No. 1—Amendment No. 27

Ref: 853/4/28/2, Pt. 27.

Notice is hereby given that the Shire of Toodyay has prepared the abovementioned scheme amendment for the purpose of:

- 1. Rezoning Pt Lot M1359, Pt Lot M1992 and Lot 111 from Rural 2 to Special Site zone.
- 2. Adding to Schedule C, Special Sites, the following:

| Description of Site Permitted Uses and Provisions Applying to Special Sites | |
|--|--|
| Pt Lot M1359 Pt Lot M1992 Lot 111 | Emu farm, tannery and workshop showroom. Art & Craft Gallery, eating facility, and accommodation units. Tannery use subject to approval of the EPA. Rural Use. |

Plans and documents setting out and explaining the scheme amendment have been deposited at Council Offices, 15 Fiennes Street, Toodyay, and at the Department of Planning and Urban Development, Albert Facey House, 469-489 Wellington Street, Perth, and will be available for inspection during office hours up to and including 4 June 1993.

Submissions on the scheme amendment should be made in writing on Form No. 4 and lodged with the undersigned on or before 4 June 1993.

This amendment is available for inspection in order to provide an opportunity for public comment and it should not be construed that final approval will be granted.

R. J. MILLAR, Shire Clerk.

Port Authorities

PH401

FREMANTLE PORT AUTHORITY ACT 1902

APPLICATION FOR LEASE

In accordance with the provisions of section 27 (4) of the Fremantle Port Authority Act 1902, Fremantle Port Authority of 1 Cliff Street, Fremantle advertises that application has been received from Mr and Mrs W. Langedyke for the lease of an area delineated as FPA Lot 110 situated on land vested in the Fremantle Port Authority for a term exceeding three years for the purpose of a kiosk. Dated April 1, 1993.

C. LEATT-HAYTER, Planning and Development Manager.

PH402

FREMANTLE PORT AUTHORITY ACT 1902

APPLICATION FOR LEASE

In accordance with the provisions of section 27 (4) of the Fremantle Port Authority Act 1902, Fremantle Port Authority of 1 Cliff Street, Fremantle advertises that application has been received from Independent Wool Group for the lease of an area delineated as Lot 42F situated on land vested in the Fremantle Port Authority for a term exceeding three years for the purpose of carparking. Dated April 1, 1993.

C. LEATT-HAYTER, Planning and Development Manager.

PH403

FREMANTLE PORT AUTHORITY ACT 1902

APPLICATION FOR LEASE

In accordance with the provisions of section 27 (4) of the Fremantle Port Authority Act 1902, Fremantle Port Authority of 1 Cliff Street, Fremantle advertises that application has been received from Belgate Holdings Pty Ltd trading as Road Tank Repairers and Services for the lease of an area delineated as Lot 51 situated on land vested in the Fremantle Port Authority for a term exceeding three years for the purpose of repair and servicing of road tanks.

Dated April 1, 1993.

C. LEATT-HAYTER, Planning and Development Manager.

PH404

FREMANTLE PORT AUTHORITY ACT 1902

APPLICATION FOR LEASE

In accordance with the provisions of section 27 (4) of the Fremantle Port Authority Act 1902, Fremantle Port Authority of 1 Cliff Street, Fremantle advertises that application has been received from Shell Company of Australia Pty Ltd who shall sublease to Standard Wools for the lease of an area delineated as Port Beach Store situated on land vested in the Fremantle Port Authority for a term exceeding three years for the purpose of storage.

Dated April 1, 1993.

C. LEATT-HAYTER, Planning and Development Manager.

PH405

FREMANTLE PORT AUTHORITY ACT 1902

APPLICATION FOR LEASE

In accordance with the provisions of section 27 (4) of the Fremantle Port Authority Act 1902, Fremantle Port Authority of 1 Cliff Street, Fremantle advertises that application has been received from Temples Freights Pty Ltd for the lease of an area delineated as Lots 62 and 62A situated on land vested in the Fremantle Port Authority for a term exceeding three years for the purpose of a container park.

Dated April 1, 1993.

C. LEATT-HAYTER, Planning and Development Manager.

PH406

FREMANTLE PORT AUTHORITY ACT 1902

APPLICATION FOR LEASE

In accordance with the provisions of section 27 (4) of the Fremantle Port Authority Act 1902, Fremantle Port Authority of 1 Cliff Street, Fremantle advertises that application has been received from McKerrow Holdings Pty Ltd for the lease of an area delineated as Lot R13 situated on land vested in the Fremantle Port Authority for a term exceeding three years for the purpose of fishing related industries.

Dated April 1, 1993.

C. LEATT-HAYTER, Planning and Development Manager.

PH407

FREMANTLE PORT AUTHORITY ACT 1902

APPLICATION FOR LEASE

In accordance with the provisions of section 27 (4) of the Fremantle Port Authority Act 1902, Fremantle Port Authority of 1 Cliff Street, Fremantle advertises that application has been received from Seachrome Marine Pty Ltd for the lease of an area delineated as FPA Lot R14 situated on land vested in the Fremantle Port Authority for a term exceeding three years for the purpose of a marine support facility.

Dated April 1, 1993.

C. LEATT-HAYTER, Planning and Development Manager.

RACING AND GAMING

RA401

SUMMARY OF LIQUOR LICENSING APPLICATIONS

The following is a summary of applications received under the Liquor Licensing Act 1988 and required to be advertised. Any person wishing to obtain more details about any application, or about the objection process, should contact the Liquor Licensing Division, 1st Floor, Hyatt Centre, 87 Adelaide Terrace, Perth (telephone: 425 1888), or consult a solicitor or relevant industry organisation.

| App. No. | Applicant | Nature of Application | Last Day for Objections |
|----------|--------------------------------------|---|-------------------------------|
| REMOVAL | OF LICENCE | | |
| 170 | Penfolds Wines P/L | Application for the removal of wholesale licence in respect of Penfolds Wine Pty Ltd from 67 Kewdale Road, Kewdale to 307 Collier Road, Bassendean. | 20/4/93 |
| 174 | Fine Wine Wholesalers Pty Ltd | Application for the removal of wholesale licence in respect of Fine Wine Wholesalers from Suite C 544 Newcastle Street, West Perth to 1 Sleeman Close, O'Connor. | 28/4/93 |
| GRANT OF | F LICENCE | | |
| 172 | K. K. & L. M. Kung | Application for the grant of a liquor store licence in respect of premises to be situated at Lot 87 Hull Way, Beechboro and known as Sellwell Liquor Centre. | 3/5/93 |
| 175 | S. C. Merrington | Application for the grant of a liquor store licence in respect of premises to be situated at Shop 2 Lot 6 Toodyay Road, Gidgegannup and known as Gidgie Grog. | 12/5/93 |
| 176 | G. M. Allsopp | Application for the grant of a liquor store licence in respect of premises to be situated at Mandiakin Road, Beverley and known as Mandiakin Pool. | 25/5/93 |
| 177 | Burekup Sporting Club Inc. | Application for the grant of a club restricted licence in respect of premises situated at Burekup Sporting Club, Burekup Hall Russell Road, Burekup and known as Burekup Sporting Club Inc. | 19/5/93 |
| 178 | Karrinyup Cricket Club Inc. | Application for the grant of a club restricted licence in respect of premises situated at Karrinyup Reserve, Huntriss Road, Karrinyup and known as Karrinyup Cricket Club Inc. | 14/5/93 |
| 179 | Serbian Orthodox Church W.A. Inc. | Application for the grant of a club restricted licence in respect of premises situated at 38 Marlborough Street, East Perth and known as the Serbian Orthodox Church W.A. Inc. | 17/5/93 |
| TRANSFEI | R OF LICENCE | | |
| 253 | P. & O. Licence Holdings Pty Ltd | Application for the transfer of special facility licence in respect of Bow River Diamond Mine, Kununurra, from Glenkay Pty Ltd. | 27/4/93 |
| 254 | Doverglen Enterprises P/L | Application for the transfer of restaurant licence in respect of The Living Room Restaurant, Scarborough, from Saliforth Pty Ltd. | 28/4/93 |
| 255 | Stonebridge Holdings Pty Ltd | Application for the transfer of tavern licence in respect Spearwood Tavern, Spearwood, from DOS Pty Ltd. | 21/4/93 |
| 256 | Glenfort Nominees Pty Ltd | Application for the transfer of liquor store licence in respect of Town and Country Liquor Store Bayswater, from, Lembo Nominees Pty Ltd. | 20/4/93 |

| App. No. | Applicant | Nature of Application | Last Day for Objections |
|----------|-----------------------------------|---|-------------------------------|
| 257 | L. F. Lonsdale | Application for the transfer of tavern licence in respect of the Ocean View Tavern, Wanneroo, from Boskovski Brick and Wall Paving Pty Ltd. | 11/5/93 |
| 258 | Debonne Holdings Pty Ltd | Application for the transfer of tavern licence in respect of the Corfield Tavern, Gosnells from, C. R. & D. Tassone. | 28/4/93 |
| 259 | Transmetro Corp Ltd | Application for the transfer of restaurant licence in respect of Paradise Restaurant East Perth, from Nottinghill Pty Ltd. | 28/4/93 |
| 260 | Fine Wine Wholesalers P/L | Application for the transfer of wholesale licence in respect of Fine Wine Wholesalers, West Perth, from R. D. & V. H. Lawrence. | 28/4/93 |
| 261 | Joondalup Golf Mgmt (Aust) P/L | Application for the transfer of tavern licence in respect of Joondalup Country Club Tavern Joondalup, from W.A. Land Authority. | 29/4/93 |
| 262 | S. Gianfranco | Application for the transfer of restaurant licence in respect of Countach Restaurant Osborne Park, from Toni Croce. | 30/4/93 |
| 264 | IMTC Pty Ltd | Application for the transfer of tavern licence in respect of a Bega Tavern West Armadale from, Patrick Keegan. | 4/5/93 |
| 265 | Shu Tai Chan | Application for the transfer of restaurant licence in respect of Princess Court Chinese Restaurant Perth, from Foon Kwon Lam. | 24/4/93 |
| 266 | L. & H. Brettschneider | Application for the transfer of restaurant licence in respect of the Casa Latina Restaurant, Perth, from Calstar Pty Ltd. | 30/4/93 |
| 267 | M. E. Norvillas | Application for the transfer of hotel licence in respect of the Kings Ambassador Hotel, Perth, from Ambassador Golf and Hotel Management Pty Ltd. | 30/4/93 |
| 268 | Menapia Pty Ltd | Application for the transfer of tavern licence in respect of J. B. O'Reilly's Leederville from Trumper Nominees Pty Ltd. | 30/4/93 |
| 269 | J. C. & M. E. Galigari | Application for the transfer of liquor store licence in respect of Safety Bay General Store, Safety Bay, from, S. Papalia. | 30/4/93 |
| 270 | Yasunga Ohara | Application for the transfer of restaurant licence in respect of Mandy's Place, Perth, from Amanda J. Hunt. | 2/5/93 |

This notice is published under section 67 (5) of the Liquor Licensing Act 1988.

G. B. AVES, Director of Liquor Licensing.

STATE TAXATION

SX401

PAY-ROLL TAX ASSESSMENT ACT 1971 NOTICE OF EXEMPTION OF CHARITABLE BODY

Notice is hereby given under the provisions of section 10 (3) of the Pay-roll Tax Assessment Act, that "Life Be in it" Australia is declared to be exempt for the purposes of section 10 (1) (k) of the Act, in relation to its charitable objects.

G. M. EVANS, Minister for Finance.

WATER AUTHORITY

WA402

METROPOLITAN WATER AUTHORITY ACT 1982

NOTICE OF ALTERATION OF DECLARED DRAINAGE AREA

Greenwood-Marangaroo-Girrawheen 1993 Excision

File: G5042.

Made by the Hon. Minister for Water Resources pursuant to section 104 (3).

1. The area formerly known as Metropolitan Main Drainage District No. 1, deemed, pursuant to section 104 (7) of the Metropolitan Water Authority Act 1982, to have been declared a drainage area, is referred to in this notice as "the declared drainage area".



500 0 500 1000 1500 2000

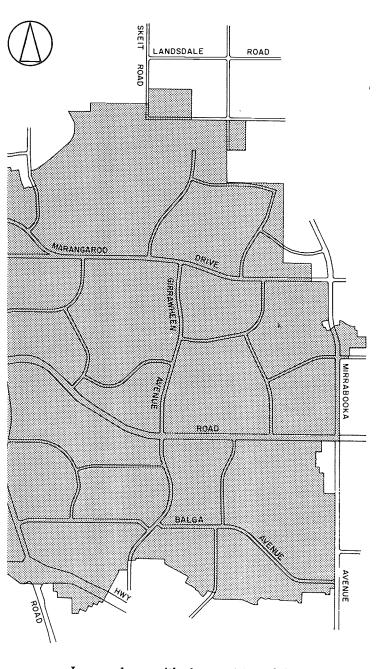
SCALE OF METRES

- Notice is hereby given that the boundaries of the declared drainage area, as altered, are, as from 23 June 1993, to be further altered by the excision of the land shown shaded in the Schedule hereto and more particularly delineated on Plan CU66, Sheets 3, 4, 5, 6, 7 and 8.
- 3. A person who is aggrieved by this proposal may, pursuant to section 104 (4) of the Metropolitan Water Authority Act 1982, by notice in writing to the Minister within one month of the publication of this notice, object to the proposal contained herein.

PAUL D. OMODEI, Minister for Water Resources.

Note: Plan CU66 may be inspected at the Perth North Design Section of the Water Authority of Western Australia, Joondalup House, 8 Davidson Terrace, Joondalup between the hours of 8.15 am and 4.30 pm on any working day.

CHEDULE



In accordance with the provision of the MWA Act 1982, it is hereby notified that all land situated within such portions of the declared drainage area as altered by this Notice, shall cease to be rated for main drainage from 1 July 1993.

W. J. COX, Managing Director, Water Authority of Western Australia. **WA401**

METROPOLITAN WATER AUTHORITY ACT 1982

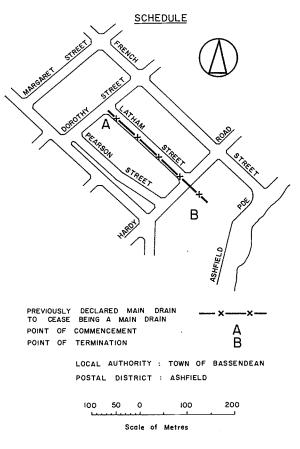
NOTICE OF CANCELLATION OF DECLARATION OF MAIN DRAIN

French Street Main Drain-Ashfield

File: A24563.

Made by the Water Authority of Western Australia pursuant to section 100 (8).

Notice is hereby given that as from 23 June 1993 the previously declared main drain of which the route, point of commencement A, and point of termination B, are shown on the plan in the Schedule hereto, shall cease to be a main drain.



W. J. COX, Managing Director.

Note: Further information and inspection of the plan CT83, (reproduced as the Schedule in this Notice), is available at the Perth North Design Section of the Water Authority of Western Australia, Joondalup House, 8 Davidson Terrace, Joondalup between the hours of 8.15 am and 4.30 pm on any working weekday.

TENDERS

ZT201

MAIN ROADS

Tenders

Tenders are invited for the following projects.

Tender documents are available from the Contracts Clerk, Supply Branch, Ground Floor, Main Roads, Waterloo Crescent, East Perth.

| Tender No. | Description | Closing Date |
|------------|---|--------------|
| | | 1993 |
| 231/92 | Litter collection, Great Northern Highway, Kununurra. | May 10 |

ZT202

Acceptance of Tenders

| Contract No. | Description | Successful Tenderer | Amount |
|-----------------|--|---------------------|------------------|
| 158/92 | Construction of two, 3 bedroom houses and one 4 bedroom house, Pilbara Division. | Kevan A. Dennis | \$ 442 986.00 |
| 204/92 | Asphalt surfacing, various roads, Northam Division. | Boral Asphalt | 655 040.00 |
| 193/92 | Supply and delivery of survey equipment (total stations with ancillary equipment). | Topcon Australia | 43 500.00 |

D. R. WARNER, Director, Corporate Services.

ZT301

STATE SUPPLY COMMISSION

Tenders Invited

Tender forms and full particulars of the Schedule hereunder may be obtained on application at the State Supply Commission, 815 Hay Street, Perth, 6000.

TELEPHONE No. 222 8491 or 222 8241

FACSIMILE No. 321 7918

| Date of Advertising | Schedule No. | Description | Date of Closing |
|------------------------|-----------------|--|--------------------|
| 1993 | _ | | 1993 |
| Mar. 26 | 355A1993 | Supply, delivery and installation of X-Ray Equipment for the Albany Regional Hospital | April 29 |
| April 8 | 369A1993 | Supply & delivery of one (1) to four (4) only Vertical Carousel Storage Units for the State Supply Distribu- | · |
| April 16 | 032A1993 | tion Centre Icecream for a one (1) year period to various Government Depts | April 29 |
| April 16 | 044A1993 | Contrast Media to meet a Whole of Health Requirement for a one (1) year period with an option to extend for | May 6 |
| April 16 | 124A1993 | a further twelve (12) month period | May 6 |
| April 8 | 273A1993 | a one (1) year period to various Government Depts Bulk LPG Gas to the Albany Regional Hospital for a period of five (5) years commencing November 16, 1993 with an additional option exercisable by the Commission to extend for two (2) periods of twelve (12) months | May 6 |
| April 16 | 376A1993 | each | May 6 |
| April 16 | 377A1993 | Supply, delivery and installation of a Captive Pallet Racking and Gravity Feed Storage System for the | Мау 6 |
| April 23 | 383A1993 | Supply West Warehouse | May 6 |
| April 23 | 378A1993 | One (1) to two (2) 4WD Heavy Duty Tractors mounted on rubber tyred wheels for Main Roads in accordance | May 6 |
| April 23 | 379A1993 | with Specification P602 Supply & Delivery of a Colour Electrostatic Plotter for the Agriculture Dept | May 13 |
| April 23 | 380A1993 | Construction, assembly and delivery of Fire Pumper Units for the Dept of Conservation & Land Manage- | May 13 |
| April 23 | 265A1993 | ment, Fire Protection Branch | May 13 May 20 |

STATE SUPPLY COMMISSION—continued Tenders Invited—continued

| Date of Advertising | Schedule No. | Description | Date of Closing |
|------------------------|-----------------|---|--------------------|
| 1993 | | Invitation to Register Interest | 1993 |
| April 16 | ITRI 3/93 | Employee Assistance Programme for the Dept of State Services for an intial period of twelve (12) months with an option to extend for a further twelve (12) month period | May 13 |
| | | For Services | |
| April 23 | 146A1993 | The production of five (5) Live "Talk-Back" Television Programs to be broadcast via satellite through the Golden West Network to Non-Metropolitan Western Australian | May 13 |
| April 23 | 166A1993 | Cleaning of Gosnells Senior High School for Category "B" Cleaners | May 13 |
| April 23 | 374A1993 | Security Service for the Western Australia Dept of Agriculture for a twelve (12) month period with an option exercisable by the Commission for two (2) successive twelve (12) month periods | May 13 |
| | | For Sale | |
| April 8 | 358A1993 | Various Motor Vehicles (6QZ 704), (6QR 639) & (6QU 451) at Dept of Agriculture—Kununurra | April 29 |
| April 8 | 359A1993 | Various Motor Vehicles (6QR 566) & (6QS 961) at Dept of Agriculture—Kununurra | April 29 |
| April 8 | A357A1993 | 1984 John Deere Grader 670A (MR 7375) (6QA 817) at Main Roads—Welshpool | April 29 |
| April 23 | 381A1993 | 1991 Ford Falcon Station Wagon 3.9L (6QZ 517) at the Dept of Employment, Vocational Education & Training (TAFE), Carnaryon | May 13 |
| April 23 | 382A1993 | Various Chainsaws and Equipment at the Dept of Con- servation & Land Management, Harvey | May 13 |

Tenders addressed to the Chairman, State Supply Commission, 815 Hay Street, Perth 6000 will be received for the abovementioned tenders until 10.00 am on the date of closing.

Tenders must be properly endorsed on envelopes otherwise they are liable to rejection. No tender necessarily accepted.

L. W. GRAHAM, Chairman, State Supply Commission.

ZT302

Accepted Tenders

| Schedule No. | Particulars | Contractor | Rate |
|-----------------|--|------------------------------|-----------------------|
| | Supply & Deli | very | |
| 006A1992 | Incontinence Management Products | Various | Details on Request |
| 016A1993 | Beverages | Various | Details on Request |
| 019A1992 | Autoclave Bags and Visual Paper Laminates | Promedica P/L | Details on Request |
| | | Aust Medical Distributors | Details on Request |
| 050A1992 | Furniture Group 4—Hospital, Hostel & Residential including Bedding, Mat- tresses and Blinds | Various | Details on Request |
| 168A1992 | Motor Vehicles to the Dept of Premier & Cabinet on a fully maintained non-residual lease basis together with a fleet management facility | Lease Plan Australia Ltd | Details on Request |
| 202A1992 | Primary School Library Books (Multiple Copies) | Westbooks P/L | Details on Request |

STATE SUPPLY COMMISSION—continued Accepted Tenders—continued

| Schedule No. | Particulars | Contractor | Rate |
|-----------------|---|----------------------|-----------------------|
| | Supply & Delivery— | -continued | |
| 300A1993 | One (1) only Seven (7) Metre Marine Aluminium Alloy Hull Patrol Vessel to the Fisheries Dept, Fremantle | Condor Marine P/L | \$69 760.00 |
| 342A1993 | Lighting Columns and Floodlights for Kwinana and Picton—Lighting Up- | Philips Lighting P/L | \$56 441.60 total |
| | grade Project | Riverton Engineering | \$103 520.00 total |
| | Purchase & Rei | noval | |
| 348A1993 | 1982 Compair Air Compressor CR 1755 (MR 6244) (XQU 554) for Main Roads—Welshpool | Raytone Motors | \$2 789.00 |
| 349A1993 | 1984 Mazda Crew Cab Truck T3000D (MR 7064) (XQZ 822) for Main Roads—Welshpool | CFC Holdings P/L | \$4 530.00 |
| 350A1993 | 1985 Isuzu Crew Cab Truck with Colrol 1000 Hoist SBR422A (6QE 037) for Main Roads—Welshpool | Soltoggio Bros. | \$7 888.00 |

ZT501

MARINE AND HARBOURS ACT 1981

| Contract No. | Project | Closing Date | Tender Document from | |
|--------------|---|--------------|--|--|
| E118 | Geraldton—Batavia Coast Marina Boat Pens | 11 May 1993 | Administrative Assistant Technical Services. | |

Tender documents available from Monday 19 April 1993 on payment of a non-refundable deposit of \$15.00.

M. J. PAUL, Director for Technical Services.

Public Notices

ZZ101

TRUSTEES ACT 1962

Notice to Creditors and Claimants

Creditors and other persons having claims (to which section 63 of the Trustees Act relates) in respect of the Estates of the undermentioned deceased persons are required to send particulars of their claims to me on or before the 24th May 1993, after which date I may convey or distribute the assets, having regard only to the claims of which I then have notice.

Adams, Barara Mavis, late of 1 Wedgewood Avenue, Edgewater, died 14/3/93.

Ayres, Ivan Maxwell Thomas, late of 128 Balga Avenue, Balga, died 22/2/93.

Bishop, Violet, late of Unit 13/27 McManus Street, Wilson, died 16/3/93.

Buckley, Terence Patrick, late of 35 Carey Street, Nannup, died between 21 and 27/1/93.

Chi, Ng Guan also known as Chi, Jimmy, late of 25 Torres Place, Broome, died 31/12/92.

Clarke, Ainslie Margaret, late of Unit 6/25 Murray Road, Palmyra, died 18/3/93.

Collis, Robert James, formerly of 23 Johnston Road, Yarloop, late of 28 McDowell Street, Yarloop, died 4/2/93.

Dacey, Alice, late of 28 Nelson Crescent, Lesmurdie, died 14/3/93.

Dargie, Gwendoline Florence, late of 221 Boomerang House, Air Force Memorial Estate, Bull Creek, died 27/3/93.

Den Hollander, Ross Patrick, late of 40 Cohuna Drive, Armadale, died 4/3/93.

Donaldson, Robert, late of Kalgoorlie District Hospital, Piccadilly Street, Kalgoorlie, died 1/12/92.

Doran, George Bennard, late of 46 Langham Street, Nedlands, died 17/2/93.

Evans, Edward, late of Leonora District Hospital, Sadie Canning Drive, Leonora, died 28/12/92.

Foster, Walter Edmond, late of Murray River Nursing Home, Coolibah Avenue, Mandurah, died 26/3/93.

Hawkshaw, Clyde William, late of 53 West Parade, East Perth, died 16/2/93.

Hill, Margaret, late of 42 Hofrad Court, Yackamia, died 8/1/93.

Innell, Mena, late of Agmaroy Nursing Home, 115 Leach Highway, Wilson, died 5/3/93.

Jarvis, Doris Florence, late of St Michaels Nursing Home, 53 Wasley Street, Mount Lawley, died 5/3/93.

Jones, Allan Norman, late of 15 Braxan Street, Glen Forrest, died 19/3/93.

Marsano, Albert Victor, late of 344 Marmion Street, Cottesloe, died 13/3/93.

Maxwell, Rebecca Stevenson, late of 12 Kirby Way, Samson, died 5/2/93.

Miller, Olive May, late of Crystal Halliday Homes, 61 Jeanes Road, Karrinyup, died 26/3/93.

Powell, Edith, formerly of 1/120 Matheson Road, Applecross, late of Mandurah Nursing Home, Hungerford Avenue, Mandurah, died 15/2/93.

Rix, Carl, late of 3B Kinley Place, Balga, died 4/1/93.

Smith, Thomasina, late of Tandara/Ningana Nursing Home, 73 Jarrah Road, Bentley, died 7/3/93.

Stagg, Marian Ada, late of St George's Nursing Home, 2 Essex Street, Bayswater, died 25/2/93.

Strother, Daphne Grace, late of 41 Freeth Road, Spearwood, died 23/6/92.

Wigley, Brian Leslie, late of Unit 5, 181 Railway Parade, Maylands, died 19/3/93.

Dated this 19th day of April 1993.

K. E. BRADLEY, Public Trustee, Public Trust Office, 565 Hay Street, Perth WA 6000.

ZZ201

TRUSTEES ACT 1962

In the matter of the Estate of Elyn Robert Davidson, late of 37 Milstead Way, Marangaroo in the State of Western Australia, Retired Schoolteacher, deceased.

Creditors and other persons having claims to which section 63 of the Trustees Act 1962 relate in respect of the Estate of the deceased, who died on the 10th day of March 1993, are required by the Executor, William Grosser, to send the particulars of their claim to Messrs Taylor Smart of 28th Floor, St Martins Tower, 44 St George's Terrace, Perth, by the 26th day of May 1993, after which date the said Executor may convey or distribute the assets, having regard only to the claims of which he then has had notice.

Dated the 20th day of April 1993.

TAYLOR SMART.

ZZ401

NOTICE OF FINAL GENERAL MEETING PURSUANT TO SECTION 509 A.C.N. 009 415 329 PTY LTD (In Members Voluntary Liquidation) A.C.N. 009 415 329

Notice is hereby given that a Final General Meeting of Members of the Company will be held on Monday 24th May 1993 at 9 a.m. at 130 Mill Street, Welshpool in Western Australia for the purpose of having laid before it the liquidator's accounts, prepared in accordance with sub-section 509 (1) showing how the winding up has been conducted and how the property of the company has been disposed of and of hearing any explanations of the account that may be given by the liquidator. Dated 19th April 1993.

MICHAEL OLIVER McKENZIE, Liquidator.

ZZ402

NOTICE OF FINAL GENERAL MEETING PURSUANT TO SECTION 509 A.C.N. 009 383 500 PTY LTD (In Members Voluntary Liquidation) A.C.N. 009 383 500

Notice is hereby given that a Final General Meeting of Members of the Company will be held on Monday 24th May 1993 at 10 a.m. at 130 Mill Street, Welshpool in Western Australia for the purpose of having laid before it the liquidator's accounts, prepared in accordance with sub-section 509 (1) showing how the winding up has been conducted and how the property of the company has been disposed of and of hearing any explanations of the account that may be given by the liquidator. Dated 19th April 1993.

FRANJO TURIBAKA, Liquidator.

Do you want to know more about Quality Assurance?


The State Supply Commission, in association with Edith Cowan University and its co-learn program, has produced a one hour video which provides a basic understanding of the principles of quality assurance.

This video is an excellent training aid for government agencies and private sector organisations wanting to know more about quality assurance and how to go about obtaining quality assurance certification.

With case studies, explanations of State Government Policy, advice from quality assurance practitioners, and information on how to obtain QA certification, "The Q. & A of Quality Assurance" provides a valuable introduction to this important topic.

Copies of the video are available for \$35 from the State Government Bookshop, 815 Hay Street, Perth. Orders can be placed by mail, fax or telephone (note: a \$2 postage charge applies).

| THE Q&A OF QUALITY ASSURANCE |
|---|
| Name: |
| Agency: |
| Address: |
| |
| I have enclosed: \$ for: copies of the video "The Q&A of Quality Assurance". (Note: \$2 postage charge applies.) |
| Send to: The State Government Bookshop, Ground Hoor, 815 Hay Street Perth, WA 6000. Tel: (09) 222 8227 Fax: (09) 321 2192 |
| <i></i> |





State Supply Commission of Western Australia 15th Floor, 815 Hay Street, Perth WA 6000. Tel. 222 8222 Fax 481 2223

PERTHOBSERVATORY



THE W.A. SPECIALISTS IN
ASTRONOMICAL
Research & Educational Astronomy
PUBLIC TOURS (DAY & NIGHT)
FIELD NIGHTS, LECTURES
Astronomical Information

Astronomical Handbook
Sun rise & set; Moon rise & set
Legal advice
Chronometer calibration
Astronomical souvenirs
SERVING WESTERN AUSTRALIA SINCE 1896

WALNUT ROAD, BICKLEY 6076 TELEPHONE 293 8255 FAX 293 8138

ASTRONOMY IS LOOKING UP

Do you need something printed?

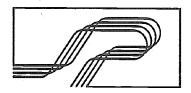


3 Reasons why you should:

- QUALITY WORK
- COMPETITIVE RATES
- FAST EFFICIENT SERVICE

Telephone our Marketing section for a quote or advice on how to produce your next publication in the most efficient and economical way

WE KNOW YOU'LL BE IMPRESSED!



STATE PRINT
DEPARTMENT OF STATE SERVICES

STATION STREET, WEMBLEY 6014, PHONE 383 8811

Reprinted Statutes

Individual Acts and Regulations are from time to time reprinted under the Reprints Act 1984 incorporating all amendments up to a particular date.

This program is managed by the Crown Law Department.

A standing order for either Acts or Regulations may be placed with State Print for all Reprints that become available.

Where this is done, a charge will be made for each Reprint at the time of supply.

If a customer wishes to be placed on either or both mailing lists, send written notification to: State Print Manager, State Law Publisher 22 Station Street Wembley 6014

Statutes Reprinted in 1993

These Statutes are in the process of being reprinted and will be available during this year.

Petroleum Act 1967 (available — \$11.40)
Interpretation Act 1984 (available — \$3.50)
Spent Convictions Act 1988 (available — \$3.00)
Financial Institutions Duty Act 1983 (available — \$8.10)
Metropolitan Region Town Planning Scheme Act 1959
Indecent Publications and Articles Act 1902
Constitution Acts Amendment Act 1899
Builders Registration Act 1939
Hospitals Act 1927
Constitution Act 1889
Soil and Land Conservation Act 1945

Legal Practitioners Act 1893 University of W.A. Act 1911

Regulations Reprinted in 1993

These Regulations are in the process of being reprinted and will be available during the year. Poisons Regulations 1965 (available — \$7.00)
Totalisator Agency Board Rules 1961 (available — \$1.80)
Valuation of Land Regulations 1979
Totalisator Agency Board (Betting) Regulations 1988 (available — \$3.00)
Land Regulations 1968

Prices Subject to Change

GGNOTICE-9



22 STATION STREET, WEMBLEY
Providing a Streamlined Instant Printing and Binding
Service for all Government Departments

TELEPHONE: 383 8877



STATE LAW PUBLISHER

AT LAST!

INSTANT ACCESS TO W.A. STATUTES



ON-LINE COMPUTER ACCESS TO WESTERN AUSTRALIAN STATUTORY AND GOVERNMENT INFORMATION

"THE COMPLETE ON-LINE SOLUTION"

- Australian text retrieval software fully supported in WA including user training & Help Desk service
- Access to current legislation
- Simple, user friendly design, providing easy access by most hardware/software configurations
- Competitive \$1.95 per minute access charge

SUBSCRIBE TODAY - CONTACT STATE PRINT TEL: (09) 383 8821 Fax: (09) 382 1079 22 Station Street Wembley WA 6014

| (0) 000 00 | 21 1 ax. (03) 302 1079 22 Station Street Wembley WA 6014 |
|---|--|
| >= | |
| I wish to find out m Western Australia b | nore about LAW-NET Western Australia! PLEASE rush me a LAW-NET prochure and APPLICATION and AGREEMENT FORM today! |
| Name: | Telephone: |
| Organisation | : |
| | Postcode: |
| SEND TO: | REPLY PAID SERVICE 191 Marketing Manager, LAW-NET Western Australia STATE PRINT, Department of State Services 22 Station Street, WEMBLEY WA 6014 |

CONTENTS

REGULATIONS, BY-LAWS, RULES, DETERMINATIONS, ORDERS Page 2178 2182-83 Fisheries Act— Pilbara Fish Trawl Fishery—Directions to Licensing Officers Amendment Notice—Notice No. 588. Pilbara Fish Trawl Fishery Amendment Notice 1993—Notice No. 589. Fish Trap Restrictions Amendment Notice 1993—Notice No. 603. Fisheries Amendment Regulations (No. 2) 1993. Local Government Act—Shire of Carnamah (Valuation and Rating) Order No. 1, 1993. Fisheries Act-2183 2183-84 2185 2184-85 2204 2203 Material Shire of Northam By-law Relating to Standing Orders 2202 Mines Regulation Act-2208 2207-8 2209 2181 Revocation Notice 1993 Plant Diseases (Codling Moth) Notice No. 2 1993 Retail Trading Hours Act— Patril Trading Trading Act— Patril Trading Trading Act— Patril Trading Tradin 2182 2179 2181 2180 2181 Soil and Land Conservation-Orders-Soil and Land Conservation (Capel Land Conservation District) Order 1993 2170-72 Soil and Land Conservation (Chapman Valley Land Conservation District) Amendment 2166 Order 1993 Order 1993 Soil and Land Conservation District) Amendment Order 1993 2174-75 2168-70 2166-67 2172-74 Order 1993 Stock (Brands and Movement) Amendment Regulations 1993 2178 GENERAL CONTENTS Page 2166-79 Conservation and Land Management 2180 2180-82 Consumer Affairs 2182 Crown Law 2182-83 Disability Services 2183-85 Fisheries 2201 Orders in Council 2186-90 Local Government 2202-7 2207 Marine and Harbours 2207-12 2212-13 2213-22 Planning and Urban Development 2222-23 Port Authorities Proclamations 2161-65 2232 2231-32 Deceased Persons Estates 2224-25 2225 Tenders 2228-29 Main Roads 2231 Marine and Harbours 2229-31 State Supply 2226-28 Water Authority



9 9 3 0 0 0 6 4 G G GENERAL 23 APRIL