

PERTH, TUESDAY, 17 MAY 1994 No. 65

PUBLISHED BY AUTHORITY G. L. DUFFIELD, GOVERNMENT PRINTER AT 3.30 PM

Publishing Details

The Western Australian *Government Gazette* is published by State Print for the State of Western Australia on Tuesday and Friday of each week unless disrupted by Public Holidays or unforeseen circumstances (changes to this arrangement will be advertised beforehand on the inside cover).

Special Government Gazettes and Extraordinary Government Gazettes are published periodically, only the special gazettes are included in the subscription price.

The following guidelines should be followed to ensure publication in the *Government Gazette*.

- Material submitted to the Executive Council and which requires gazettal will require a copy of the signed Executive Council Minute Paper and in some cases the Parliamentary Counsel's Certificate.
- Copy should be received by the Manager, Law Publisher no later than 3.00 p.m. on Wednesday (Friday edition) or 3.00 p.m. on Friday (Tuesday edition).
- Lengthy or complicated notices should be forwarded several days before advertised closing date for copy. This is to ensure inclusion in current edition. Failure to observe this request could result in the notice being held over until the following edition.
- Proofs will be supplied only when requested.
- No additions or amendments to material for publication will be accepted by telephone.

Send copy to:

16232-

The Manager, Law Publisher State Print Station Street, Wembley, 6014 Telephone: 383 8851 Fax: 383 8888

Advertisers should note:

- All Notices should be written in 'plain English'.
- Signatures (in particular) and proper names must be legible.
- All copy should be typed and double spaced.
- If it is necessary through isolation or urgency to communicate by facsimile, confirmation is not required by post. If original copy is forwarded later and published, the cost will be borne by the advertiser.
- Documents not clearly prepared and in the required format for gazettal, will be returned to the sender unpublished.
- Late copy received at Law Publisher will be placed in the following issue irrespective of any date/s mentioned in the copy.

IMPORTANT COPYRIGHT NOTICE

© State of Western Australia

This work is copyright. Apart from any use as permitted under the *Copyright Act 1968*, no part may be reproduced by any process without written permission from the Government Printer, State Print. Inquiries should be directed to the Manager, Law Publisher, P.O. Box 38, Wembley, W.A. 6014.

Advertising Rates and Payments

Effective from 20 September 1993.

Deceased Estate notices, (per estate)-\$15.20

Real Estate and Business Agents and Finance Brokers Licences, (per notice)-\$35.10

Other Public Notices Section articles \$35.10 (except items of an exceptionally large nature, then arrangements will be made for invoicing).

All other Notices

Per Column Centimetre—\$6.95

Bulk Notices-\$128.40 per page

Clients will be invoiced for advertising charges

Notice to Subscribers

As Government Gazette (No. 64) pages 2061 to 2063 contained only a determination of the restricted publications and as the issue is not covered by the Annual Subscription it was not issued to subscribers in the usual manner. Copies may be purchased from—

State Print, State Law Publisher, 22 Station Street, Wembley. State Government Bookshop, Ground Floor, Supply House, 815 Hay St. (cnr. King St.), Perth.

> GARRY L. DUFFIELD, Government Printer.

IMPORTANT NOTICE

Periodically notices are published indicating a variation in normal publishing arrangements:

- Easter or Christmas editions etc—these notices appear approximately 4 weeks prior to any change.
- Extraordinary gazettes not circulated to all subscribers these notices appear in the following general edition of the gazette.

In all cases notices are published on page 2 and readers are urged to check accordingly prior to contacting State Print.

G. L. DUFFIELD, Director.

PROCLAMATIONS

AA101

ACTS AMENDMENT (VEHICLES ON ROADS) ACT 1994

(No. 13 of 1994)

PROCLAMATION

WESTERN AUSTRALIA P. M. Jettery, Governor. [L.S.] By His Excellency Major General Philip Michael J deflery, Officer of the Order of Australia, Military Cross, Governor of the State of Western Australia.

I, the Governor, acting under section 2 of the Acts Amendment (Vehicles on Roads) Act 1994, and with the advice and consent of the Executive Council, fix the day on which this proclamation is published in the Government Gazette as the day on which that Act comes into operation.

Given under my hand and the Public Seal of the State on 10 May 1994.

By His Excellency's Command,

G. M. EVANS, Minister for Finance.

GOD SAVE THE QUEEN !

AA102

TRANSFER OF LAND ACT 1893 TRANSFER OF LAND (REVESTMENT) PROCLAMATION

WESTERN AUSTRALIA	By His Excellency Major General Philip Michael
P. M. Jeffery,	Jeffery, Officer of the Order of Australia, Military
Governor.	Cross, Governor of the State of Western
[L.S.]	Australia.

DOLA File: 4690/903V2.

UNDER Section 243 of the Transfer of Land Act 1893, I, the Governor acting with the advice and consent of the Executive Council, do hereby revest in Her Majesty as of her former estate, the land described in the Schedule to this Proclamation.

Schedule

DOLA File	Description of Land	Certificate of Title	
		Volume	Folio
4690/903V2	the eastern moiety of Boulder Town Lot R85. (now portion of Lot 4604)	449	50
	the western moiety of Boulder Town Lot R85. (now portion of Lot 4604)	449	49
	Boulder Lot R393. (now portion of Lot 4604)	394	185
	Boulder Lot R545. (now portion of Lot 4605)	377	98
	Boulder Lot R636. (now portion of Lot 4605)	377	97
	Boulder Lot R410. (now portion of Lot 4604)	363	7
	Boulder Lot R544. (now portion of Lot 4605)	354	111
	Boulder Lot R520. (now portion of Lot 4605)	329	184
	Boulder Lot R546. (now portion of Lot 4605)	284	165
	Boulder Town Lot R398. (now portion of Lot 4604)	192	120
	Boulder Town Lot R426. (now portion of Lot 4604)	192	119
	Boulder Town Lot R395. (now portion of Lot 4604)	189	112
	Boulder Lot 1100. (now portion of Lot 4602)	1631	062
	Boulder Lot R394. (now portion of Lot 4604)	390	136

Given under my hand and the Seal of the State on 10 May 1994.

By His Excellency's Command,

GEORGE CASH, Minister for Lands.

GOD SAVE THE QUEEN !

AA103

LAND ACT 1933 CLASSIFICATION OF RESERVED LANDS PROCLAMATION

WESTERN AUSTRALIA P. M. Jeffery, Jeffery, Officer of the Order of Australia, Military Governor. [LS.] Australia.

DOLA File: 4056/989.

Under Section 31 of the Land Act 1933, I, the Governor acting with the advice and consent of the Executive Council, hereby classify as of Class "A" Reserve No 43031 comprising Nelson Locations 13445 and 13446 with an area of 3993806 hectares for the designated purpose of "Conservation of Flora and Fauna".

Local Authority-Shire of Bridgetown-Greenbushes.

Given under my hand and the Seal of the State on 10 May 1994.

By His Excellency's Command,

GEORGE CASH, Minister for Lands.

GOD SAVE THE QUEEN !

AA104

LAND ACT 1933 CLASSIFICATION OF RESERVED LANDS PROCLAMATION

WESTERN AUSTRALIA P. M. Jeffery, Governor. [LS.] By His Excellency Major General Philip Michael J Jeffery, Officer of the Order of Australia, Military Cross, Governor of the State of Western Australia.

DOLA File: 1255/961.

Under Section 31(1)(a) of the Land Act 1933, I, the Governor acting with the advice and consent of the Executive Council, hereby classify as of Class "A" Reserve No 27023 comprising Leake Location 340 with an area of 61404 hectares for the designated purpose of "National Park".

Local Authority-Shire of Ravensthorpe.

Given under my hand and the Seal of the State on 10 May 1994.

By His Excellency's Command,

GEORGE CASH, Minister for Lands. GOD SAVE THE QUEEN !

AGRICULTURE

AG401

SOIL AND LAND CONSERVATION ACT 1945

SOIL AND LAND CONSERVATION (RAVENSTHORPE LAND CONSERVATION DISTRICT) AMENDMENT ORDER 1994

Made by His Excellency the Governor in Executive Council under section 23 (2d) of the Soil and Land Conservation Act 1945 on the recommendation of the Minister for Primary Industry.

Citation

1. This order may be cited as the Soil and Land Conservation Act (Ravensthorpe Land Conservation District) Amendment Order 1994.

Principle order

2. This order may be cited as the Soil and Land Conservation Act (Ravensthorpe Land Conservation District) Order 1986* is referred to as the principle order.

[*Published in the Gazette of April 18, 1986 at pp. 1457-1459 and amended in the Gazette of August 17, 1990 at pp. 4063-4065.]

Clause 5 amended

3. Clause 5 of the principal order is amended in subclause (1)-

(a) by deleting "10" and substituting the following—

" 15 ", and

By His Excellency's Command

AG402

SOIL AND LAND CONSERVATION ACT 1945

SOIL AND LAND CONSERVATION (QUAIRADING LAND CONSERVATION DISTRICT) AMENDMENT ORDER 1994

Made by His Excellency the Governor in Executive Council under section 23 (2d) of the Soil and Land Conservation Act 1945 on the recommendation of the Minister for Primary Industry.

Citation

1. This order may be cited as the Soil and Land Conservation Act (Quairading Land Conservation District) Amendment Order 1994.

Principle order

2. This order may be cited as the Soil and Land Conservation Act (Quairading Land Conservation District) Order 1985* is referred to as the principle order.

[*Published in the Gazette of 4 October 1985 at pp. 3923-24. Amended in Gazette 20 July 1990 pp. 3454-3455.]

Clause 5 amended

3. Clause 5 of the principal order is amended in subclause (1)—

(a) by deleting "12" and substituting the following-

" 13 ",

(d) in paragraph (d) by deleting "6" and substituting the following—

"7",

By His Excellency's Command

D. G. BLIGHT, Clerk of the Council.

AG403

SOIL AND LAND CONSERVATION ACT 1945

SOIL AND LAND CONSERVATION (KOJONUP LAND CONSERVATION DISTRICT) AMENDMENT ORDER 1994

Made by His Excellency the Governor in Executive Council under section 23 (2d) of the Soil and Land Conservation Act 1945 on the recommendation of the Minister for Primary Industry.

Citation

1. This order may be cited as the Soil and Land Conservation Act (Kojonup Land Conservation District) Amendment Order 1994.

Principle order

2. This order may be cited as the Soil and Land Conservation Act (Kojonup Land Conservation District) Order 1990* is referred to as the principle order.

[*Published in the Gazette of July 20, 1990 at pp. 3459-3460.]

Clause 5 amended

3. Clause 5 of the principal order is amended in subclause (1)-

(a) by deleting "12" and substituting the following-

" 24 ", and

- (d) in paragraph (e) by deleting "7" and substituting the following-
 - " 19",

By His Excellency's Command

2068

AG404

SOIL AND LAND CONSERVATION ACT 1945

SOIL AND LAND CONSERVATION (LAKES LAND CONSERVATION DISTRICT) AMENDMENT ORDER 1994

Made by His Excellency the Governor in Executive Council under section 23 (2d) of the Soil and Land Conservation Act 1945 on the recommendation of the Minister for Primary Industry.

Citation

1. This order may be cited as the Soil and Land Conservation Act (Lakes Land Conservation District) Amendment Order 1994.

Principal order

2. In this order the Soil and Land Conservation Act (Lakes Land Conservation District) Order 1990* is referred to as the principal order.

[*Published in the Gazette of 19 October 1990 at pp. 5271-5273.]

Clause 5 amended

3. Clause 5 of the principal order is amended in subclause (1)-

(a) by deleting "12" and substituting the following-

" 15 ", and

- (b) in paragraph (e) by deleting "7" and substituting the following-
 - " 10 ".

By His Excellency's Command,

D. G. BLIGHT, Clerk of the Council.

AG405

SOIL AND LAND CONSERVATION ACT 1945

SOIL AND LAND CONSERVATION (MURCHISON/MULLEWA LAND CONSERVATION DISTRICT) AMENDMENT ORDER 1994

Made by His Excellency the Governor in Executive Council under section 23 (2d) of the Soil and Land Conservation Act 1945 on the recommendation of the Minister for Primary Industry.

Citation

1. This order may be cited as the Soil and Land Conservation Act (Murchison/Mullewa Land Conservation District) Amendment Order 1994.

Principle order

2. This order may be cited as the Soil and Land Conservation Act (Murchison/Mullewa Land Conservation District) Order 1986* is referred to as the principle order.

[*Published in the Gazette of 27 June 1986 at pp. 2223-24. Amended in Gazette 20 July 1990 at pp. 3457-3458.]

Clause 5 amended

3. Clause 5 of the principal order is amended in subclause (1)—

(a) by deleting "13" and substituting the following—

" 25 "

(d) in paragraph (d) by deleting "7" and substituting the following-

" 18",

By His Excellency's Command

D. G. BLIGHT, Clerk of the Council.

AG406

SOIL AND LAND CONSERVATION ACT 1945

SOIL AND LAND CONSERVATION (MINGENEW LAND CONSERVATION DISTRICT) AMENDMENT ORDER 1994

Made by His Excellency the Governor in Executive Council under section 23 (2d) of the Soil and Land Conservation Act 1945 on the recommendation of the Minister for Primary Industry.

Citation

1. This order may be cited as the Soil and Land Conservation Act (Mingenew Land Conservation District) Amendment Order 1994.

Principle order

2. This order may be cited as the Soil and Land Conservation Act (Mingenew Land Conservation District) Order 1986* is referred to as the principle order.

[*Published in the Gazette of September 5, 1986 at pp. 3316-3317 and amended in the Gazette of October 19, 1990 at pp. 5264-5265.]

Clause 5 amended

3. Clause 5 of the principal order is amended in subclause (1)-

- (a) by deleting "13" and substituting the following-
 - " 14 ", and
- (b) in paragraph (e) by deleting "7" and substituting the following----
 - " 8",

By His Excellency's Command

D. G. BLIGHT, Clerk of the Council.

AG407

SOIL AND LAND CONSERVATION ACT 1945

MINGENEW LAND CONSERVATION DISTRICT (APPOINTMENT OF MEMBERS OF DISTRICT COMMITTEE) INSTRUMENT 1994

Made by the Minister for Primary Industry.

Citation

1. This Instrument may be cited as the Mingenew Land Conservation District (Appointment of Members District Committee) Instrument 1994.

Interpretation

2. In this Instrument-

"Constitution order" means the Soil and Land Conservation (Mingenew Land Soil Conservation District) Order 1986*.

"Committee" means the District Committee established by Clause 4 of the Constitution Order. [*Published in the Gazette of September 5, 1986 at pp. 3316-3317 and amended in the Gazettes of October 19, 1990 at pp. 5264-5265 and May 17, 1994.]

Appointment of Members

3. (1) Under Clause 5 (1) (b) of the constitution order Ivan Wilton of Mingenew and David Brindal of Mingenew are appointed members of the Committee on the Nomination of the Shire of Mingenew.

(2) Under Clause 5 (1) (c) of the constitution order Victor Elsegood of Guranu and Ian Campbell Broad of Mingenew are appointed members of the Committee to represent the Western Australian Farmers Federation.

(3) Under Clause 5 (1) (d) of the constitution order Michael Francis Kennedy Pearce of Mingenew is appointed a member of the Committee to represent the Pastoralist and Graziers Association.

(4) Under Clause 5 (1) (e) of the constitution order—

- (a) Peter Ward of Yandanooka
- (b) Thomas Gordon Campbell of Yandanooka
- (c) Wayne Murray Obst of Mingenew
- (d) Robert McTaggart of Mingenew
- (e) Helen Kennedy Duane of Yandanooka
- (f) Robert Newton of Mingenew

- (g) Robyn Soullier of Yandanooka
- (h) Kim Fleay of Mingenew

are appointed members of the Committee being persons actively engaged in or affected by, or associated with land use in the Mingenew Land Conservation District.

Terms of Office

4. The appointment is made under Clause 5 (3) shall be for a term of three years commencing on the day that this instrument is published in the *Gazette*.

MONTY HOUSE, Minister for Primary Industry.

FISHERIES

FI301

FISHERIES ADJUSTMENT SCHEMES ACT 1987

FISHERIES ADJUSTMENT SCHEMES AMENDMENT REGULATIONS 1994

Made by His Excellency the Governor in Executive Council.

Citation

u

1. These regulations may be cited as the Fisheries Adjustment Schemes Amendment Regulations 1994.

Regulation 4 repealed and a regulation substituted

2. Regulation 4 of the Fisheries Adjustment Schemes Regulations 1988* is repealed and the following regulation is substituted —

Fee for the scheme under The Western Australian Fisheries Adjustment Scheme Notice 1993

4. (1) A fee of \$100 per year for the purposes of the scheme is payable by every holder of a licence in the State in respect of each fishing unit held by him.

(2) The fee applies in respect of the period commencing 1 July in each year and is payable by 31 July in each year.

(3) The fee is payable by cash, cheque or money order by delivery at or posting to the office of the Fisheries Department, Perth.

(4) In subregulation (1) —

"scheme" means the Western Australian Fisheries Adjustment Scheme established by The Western Australian Adjustment Scheme Notice 1993*.

- [* Published in Gazette of 10 August 1993 at pp. 4302-3.]
- [* Published in Gazette of 17 June 1988 at p. 1593. For amendments to 5 April 1994 see 1992 Index to Legislation of Western Australia, Table 4, p. 86.]

By His Excellency's Command,

D. G. BLIGHT, Clerk of the Council.

"

".

"

FI302

FISHERIES ACT 1905

FISHERIES AMENDMENT REGULATIONS (NO. 2) 1994

Made by His Excellency the Governor in Executive Council.

Citation

1. These regulations may be cited as the Fisheries Amendment Regulations (No. 2) 1994.

Principal regulations

2. In these regulations the *Fisheries Regulations 1938*^{*} are referred to as the principal regulations.

[* Reprinted as at 15 September 1988. For amendments to 30 March 1994 see 1992 Index to Legislation of Western Australia, Table 4, pp. 80-1, and Gazette of 9 March, 23 April, 28 May, 29 June and 19 October 1993.]

Regulation 12EB amended

3. Regulation 12EB of the principal regulations is amended by inserting before the definition of "Ningaloo Marine Park" the following definition —

"Exmouth townsite" means the area of land described in the notice under section 10 of the Land Act 1933 published in the Gazette of 18 October 1988, pp. 3116-7, as amended by notices in the Gazette of 24 December 1971, p. 5384, 26 August 1977, p. 2984, 11 May 1979, p. 1227, and 15 February 1991, p. 691.

Regulation 12ED amended

4. Regulation 12ED of the principal regulations is amended in Table 2 by deleting the item commencing "Chinaman cod" and substituting the following items -

Garfish (Hemirhamphidae family)	40
Hardyhead (Atherinidae family)	40

Regulation 12EF amended

- 5. Regulation 12EF of the principal regulations is amended
 - (a) in subregulation (2) by inserting after "within" the following
 - " Exmouth townsite or
 - (b) in subregulation (4) by inserting after "within" the following
 - " Exmouth townsite or "; and
 - (c) in subregulation (5) by inserting after "within" the following
 - Exmouth townsite or "

16232-2

Regulation 12EG amended

6. Regulation 12EG (1) of the principal regulations is amended by inserting after "within" the following —

" Exmouth townsite or ".

By His Excellency's Command,

D. G. BLIGHT, Clerk of the Council.

HEALTH

HE401

HEALTH ACT 1911

Health Department of WA, Perth, 2 May 1994.

The appointment of the following person	s as Environmental H	ealth Officers is approved—
Officer	Date Effective	Local Authority
Robert Phillip Harwood Christopher John Tanner Neil John McGuinness George Raymond Sharpe	28 March 1994 21 March 1994 11 April 1994 30 March 1994	City of Belmont City of Rockingham City of Stirling Shire of Laverton
The appointment of the following person	s as Environmental H	ealth Offices (Meat) is approved—
Officer	Date Effective	Local Authority
Ab Van der Snoek	11 April 1994- 10 April 1995	Shire of Esperance
The cancellation of the following people	as Environmental Hea	lth Officers is hereby notified—
Officer	Date Effective	Local Authority
Emil Keith Murray	30 March 1994	Shire of Laverton
BRIAN	DEVINE, delegate of	Executive Director, Public Health.

HE402

CREMATION ACT 1929

Health Department of WA, Perth, 26 April 1994.

1040/89, ExCo No. 0562.

His Excellency the Governor in Executive Council has appointed under the provisions of section 8 (1) (a) of the Cremation Act 1929, the following doctors as medical referees—

Dr Michael Comparti Dr Denis N. Lawrance Dr Arnold E. Jones Dr Stuart C. Burton Dr Robin J. Cooper Dr Stuart C. Breden

PETER J. BRENNAN, Commissioner of Health.

HE403

HOSPITALS ACT 1927

Health Department of WA, Perth, 10 May 1994.

SG 1.9, ExCo No. 0680.

His Excellency the Governor in Executive Council has appointed under the provisions of the Hospitals Act 1927, Professor P. Burvill as a member of the Sir Charles Gairdner Hospital Board for the period ending 30 June 1994, in place of Professor J. W. Paterson, who has resigned.

PETER J. BRENNAN, Commissioner of Health.

INDUSTRIAL RELATIONS

IR401

INDUSTRIAL RELATIONS ACT 1979

NOTICE OF APPOINTMENT OF GAVIN LEONARD FIELDING TO BE ACTING PRESIDENT OF THE WESTERN AUSTRALIAN INDUSTRIAL RELATIONS COMMISSION

To: Gavin Leonard Fielding, Commissioner of the Western Australian Industrial Relations Commission:

His Excellency the Governor, acting under section 17 of the Industrial Relations Act 1979 and with the advice and consent of the Executive Council, has appointed you, a duly qualified person, to be Acting President of the Western Australian Industrial Relations Commission for the period 16 May 1994 to 25 November 1994 (both dates inclusive) while the President, the Honourable Peter Sharkey, is unable to attend to his duties.

D. G. BLIGHT, Clerk of the Council.

LAND ADMINISTRATION

LA101

CORRECTION LAND RESUMPTION

File Ref: 1500/1986.

In the notice appearing under the above heading on page 1932 of the Government Gazette dated April 2, 1993 an error occurred and is corrected as follows—

Delete "Bazeleys Road" and insert "Savages Creek Road".

A. A. SKINNER, Chief Executive, Department of Land Administration.

LA201

LAND ACT 1933

ORDERS IN COUNCIL

(Revocation of Vestings)

By the direction of His Excellency the Governor under Section 34B(1), the following Orders in Council and associated Vesting Orders are revoked.

DOLA File: 3698/955.

Order in Council gazetted on 28 September 1984 vesting Reserve No. 24334 (Mullewa Suburban Lot 8) in the Aboriginal Lands Trust for the designated purpose of "Use and Benefit of the Aboriginal Inhabitants".

Local Authority-Shire of Mullewa.

DOLA File: 3740/989.

Order in Council gazetted on 29 June 1973 vesting Reserve No. 25106 in the Aboriginal Lands Trust for the designated purpose of "Use and Benefit of Aborigines".

DOLA File: 1631/969.

Order in Council gazetted on 20 December 1974 vesting Reserve No. 31939 in the Town of Gosnells for the designated purpose of "Public Recreation".

DOLA File: 1950/988.

Order in Council gazetted on 24 December 1980 vesting Reserve No. 37023 in the Shire of Yilgarn for the designated purpose of "Agriculture Protection Board Housing".

DOLA File: 4381/974.

Order in Council gazetted on 30 May 1975 vesting Reserve No. 33308 in the Town of Albany for the designated purpose of "Recreation".

DOLA File: 2439/993.

Order in Council gazetted on 25 January 1994 vesting Reserve No. 42962 (Bunbury Lot 752) in the City of Bunbury for the designated purpose of "Recreation and Foreshore Management".

DOLA File: 7374/896.

Order in Council gazetted on 30 April 1954 vesting Reserve No. 3630 in the Tammin Road Board for the designated purpose of "Recreation".

DOLA File: 2893/933.

Order in Council gazetted on 2 December 1960 vesting Reserve No. 21156 in the Tammin Road Board for the designated purpose of "Recreation (Golf Links)".

DOLA File: 3157/962.

Order in Council gazetted on 9 September 1988 vesting Reserve No. 26873 (Cockburn Sound Location 2014) in the City of Fremantle for the designated purpose of "Public Recreation".

DOLA File: 1745/916.

Order in Council gazetted on 25 August 1916 vesting Reserve No. 16471 in The Honourable the Minister for Water Supply, Sewerage and Drainage for the designated purpose of "Water". Local Authority—Shire of Moora.

DOLA File: 2491/992.

Order in Council gazetted on 12 March 1993 vesting Reserve No. 32961 (Boulder Lot 4546) in the City of Kalgoorlie-Boulder for the designated purpose of "Park, Drainage and Recreation".

M. C. WAUCHOPE, Clerk of the Council.

LA202

LAND ACT 1933

ORDERS IN COUNCIL

(Vesting of Reserves)

By the direction of His Excellency the Governor under Section 33(2), the following reserves have been vested.

DOLA File: 3698/955.

Reserve No. 24334 (Mullewa Lot 225) vested in the Aboriginal Lands Trust for the designated purpose of "Use and Benefit of the Aboriginal Inhabitants" with power, to lease the whole or any portion thereof for any term.

Local Authority-Shire of Mullewa.

DOLA File: 1949/988.

Reserve No. 28329 (Southern Cross Lot 493) vested in The Agriculture Protection Board of Western Australia for the designated purpose of "Housing"

Local Authority-Shire of Yilgarn.

DOLA File: 3740/989.

Reserve No. 25106 (Dampier Location 347) vested in the Aboriginal Lands Trust for the designated purpose of "Use and Benefit of Aboriginal Inhabitants" with power, to lease the whole or any portion thereof for any term.

DOLA File: 590/994.

Reserve No. 43022 (Cockburn Sound Location 4064) vested in the City of Rockingham for the designated purpose of "Club and Club Premises" with power, subject to the approval in writing of the Minister for Lands to each and every lease or assignment of lease being first obtained, to lease the whole or any portion thereof for any term not exceeding twenty one (21) years from the date of the lease.

DOLA File: 11358/904V2.

Reserve No. 21338 (Kalgoorlie Lots 3509 and 3933) vested in the City of Kalgoorlie-Boulder for the designated purpose of "Park".

DOLA File: 1950/988.

Reserve No. 37023 (Southern Cross Lot 511) vested in the Shire of Yilgarn for the designated purpose of "Housing".

DOLA File: 4381/974 Reserve No. 33308 (Plantagenet Location 7760) vested in the Town of Albany for the designated purpose of "Recreation and Botanical Garden".

DOLA File: 2540/993.

Reserve No. 43021 (Plantagenet Location 7744) vested in the Shire of Denmark for the designated purpose of "Bush Fire Brigade Station.

DOLA File: 2439/993.

Reserve No. 42962 (Bunbury Lot 752) vested in the City of Bunbury for the designated purpose of "Caravan Park and Holiday Accommodation" with power, subject to the approval in writing of the Minister for Lands to each and every lease or assignment of lease being first obtained, to lease the whole or any portion thereof for any term not exceeding twenty five (25) years from the date of the lease.

DOLA File: 629/994.

Reserve No. 43025 (Nabawa Lots 1 and 2 and Victoria Locations 11984 and 11985) vested in the Shire of Chapman Valley for the designated purpose of "Recreation" with power, subject to the approval in writing of the Minister for Lands to each and every lease or assignment of lease being first obtained, to lease the whole or any portion thereof for any term not exceeding twenty one (21) years from the date of the lease.

DOLA File: 2893/933.

Reserve No. 21156 (Tammin Agricultural Area Lot 165) vested in the Shire of Tammin for the designated purpose of "Recreation (Golf Links)" with power, subject to the approval in writing of the Minister for Lands to each and every lease or assignment of lease being first obtained, to lease the whole or any portion thereof for any term not exceeding twenty one (21) years from the date of the lease.

DOLA File: 1437/993.

Reserve No. 42871 (Swan Location 11914) vested in the City of Wanneroo for the designated purpose of "Public Recreation".

DOLA File: 1000/977.

Reserve No. 38095 (Swan Location 10368) vested in the Water Authority of Western Australia for the designated purpose of "Drainage".

Local Authority-Shire of Kalamunda.

DOLA File: 2012/990.

Reserve No. 43032 (Swan Location 11988) vested in the City of Wanneroo for the designated purpose of "Pedestrian Accessway".

DOLA File: 1052/993.

Reserve No. 42704 (Swan Location 11893) vested in the City of Wanneroo for the designated purpose of "Drainage".

DOLA File: 2547/992. Reserve No. 42705 (Swan Location 11781) vested in the City of Wanneroo for the designated purpose of "Pedestrian Accessway".

DOLA File: 1352/958V2.

Reserve No. 42814 (Gascoyne Location 453) vested in the Shire of Carnarvon for the designated purpose of "Dune Vegetation Control".

DOLA File: 2458/993.

Reserve No. 43034 (Waroona Lot 404) vested in the Shire of Waroona for the designated purpose of "Historic School Site" with power, subject to the approval in writing of the Minister for Lands to each and every lease or assignment of lease being first obtained, to lease the whole or any portion thereof for any term not exceeding twenty one (21) years from the date of the lease.

DOLA File: 2459/993.

Reserve No. 43035 (Waroona Lot 405) vested in the Shire of Waroona for the designated purpose of "Recreation and Park".

DOLA File: 1059/994.

Reserve No. 43048 (Canning Location 3868) vested in the Commissioner of Main Roads for "Road Purposes".

Local Authority-City of Gosnells.

DOLA File: 1083/993.

Reserve No. 42793 (Albany Lot 1405) vested in the Town of Albany for the designated purpose of "Preservation of Historical Building and Community Centre" with power, subject to the approval in writing of the Minister for Lands to each and every lease or assignment of lease being first obtained, to lease the whole or any portion thereof for any term not exceeding twenty one (21) years from the date of the lease.

DOLA File: 1087/993.

Reserve No. 42792 (Albany Lot 1404) vested in the Town of Albany for the designated purpose of "Historical Building and Arts Centre" with power, subject to the approval in writing of the Minister for Lands to each and every lease or assignment of lease being first obtained, to lease the whole or any portion thereof for any term not exceeding twenty one (21) years from the date of the lease.

DOLA File: 4690/903V2.

Reserve No. 9500 (Boulder Lots 4601, 4602, 4603, 4604 and 4605) vested in the City of Kalgoorlie-Boulder for the designated purpose of "Park, Drainage and Recreation".

DOLA File: 2491/992.

Reserve No. 32961 (Boulder Lots 4596, 4597 and 4598) vested in the City of Kalgoorlie-Boulder for the designated purpose of "Park, Drainage and Recreation".

D. G. BLIGHT, Clerk of the Council.

LA401

LAND ACT 1933 Kalgoorlie Townsite

AMENDMENT OF BOUNDARIES

DOLA File: 2710/894V3.

His Excellency the Governor in Executive Council has been pleased to approve, under Section 10 of the Land Act 1933 of the amendment of the boundaries of Kalgoorlie Townsite to include the area described in the Schedule hereunder.

Schedule

The area containing 1803 square metres as surveyed and shown bordered green on Land Administration Diagram 91564.

Public Plan: CF37 (2) 29.40. Kitchener Road.

A. A. SKINNER, Chief Executive.

LA402

CONSERVATION AND LAND MANAGEMENT ACT 1984

RESERVATION OF STATE FOREST ORDER

CALM File: 011672F3001. DOLA File: 724/929V2.

Made by His Excellency the Governor under Section 8.

It is directed that the area described as Nelson Location 13377 be dedicated as an addition to State Forest No. 41. (Area 4.0469 hectares)

Public Plan: Shannon SW (25).

D. G. BLIGHT, Clerk of the Council.

LA403

LAND ACT 1933

LAND (REVOCATION OF CONTROL) ORDER

DOLA File: 6022/904.

Made by His Excellency the Governor under Section 34B (2).

The Order in Council made under Section 34 gazetted on 28 October 1904 directing that Reserve No. 9285 (at Nunngarra) be placed under the control of William N. Cock, Frederick Maynard, Arthur Gilbert Moses and James V. Spence as a Board of Management for the purpose of "Recreation" is revoked.

Local Authority: Shire of Sandstone.

D. G. BLIGHT, Clerk of the Council.

LA404

LAND ACT 1933

ADDITIONAL SPECIAL LEASE PURPOSE

DOLA File: 1710/982.

His Excellency the Governor in Executive Council has been pleased to approve, under Section 116(14) of the Land Act 1933 of "Residence and Storage of Mining Equipment" being an additional purpose for which a Special lease may be granted.

DOLA File: 1734/992.

His Excellency the Governor in Executive Council has been pleased to approve, under Section 116(14) of the Land Act 1933 of "Tourist Facility Associated with Emus" being an additional purpose for which a Special lease may be granted.

A. A. SKINNER, Chief Executive.

LA405

LAND ACT 1933

DECLARATION THAT PART 1A DOES NOT APPLY

I declare under Section 27H of the Land Act 1933 that Part 1A of the Act does not apply to the following proposals in respect of the land specified.

Proposal	Land	DOLA File
Sale	1200, 1201, 1202, 17, 141, 430, 1112, 1113, 1115, 2210, 2177, 1118, 1119, 2309, 2310, 1077, 1078, 80, 81, 82	2868/979
Reservation with vesting	Coolgardie Lots 1110, 1111	2868/979
Sale-Section 118CA	The vacant Crown land shown green on DOLA Dia- gram 91320.	271/956
Sale—Section 118CA	Portion of the pedestrian accessway abutting Lot 138 on Office of Titles Plan 8318 (Sheet 1).	606/992
Sale—Section 118CA	The vacant Crown land shown bordered green on DOLA Diagram 91339.	1513/993
Sale—Section 118CA	The whole of the pedestrian accessway extending between Kim Close and Heritage Court as shown on Office of Titles Plan 15571.	2007/992
Reservation "Community Purposes" with Vesting.	Corrigin Lots 11 & 12 on DOLA Plan Corrigin Nar. 2135.	3420/967
Reservation "Regulator Site" with vesting.	Plantagenet Location 7738 on DOLA Diagram 91120	1579/993
Sale-Section 29(2). Reserve for a "Commu- nity Centre/Aged Care Accommodation". Vested in the Duncraig Chris- tian Fellowship.	Merridin lots 1397 and 1413. Swan Location 11266	1294/994 3517/76v4
Cancellation of Reserve Sale of land under Sec-	Reserve 42245 Carnarvon Lot 1302	3433/990 3433/990
tion 45A. Sale—Section 45. Lease under Section 117. Closure and disposal	Margaret River Lots 25 and 26 Nullagine Lot 232. Pedestrian Accessway between Moysey Court and	1578/914 615/988 1219/994
under Section 118CA. Sale—Section 38. Cancellation for Sale and inclusion into the adjoin- ing Locations.	Reserve 36562 at Parmelia Wellington Locations 4873 and 4874 Reserve 30077 being Sussex Location 4490.	3277/57 1102/71

GEORGE CASH, Minister for Lands.

LA701

LAND ACT 1933

RESERVATION NOTICES

Made by His Excellency the Governor under Section 29.

The Crown Lands described below have been set apart as public reserves.

DOLA File: 590/994.

Reserve No. 43022 comprising Cockburn Sound Location 4064 with an area of 1.9260 hectares on Land Administration Diagram 91468 for the designated purpose of "Club and Club Premises". Public Plan: BG33 (2) 07.09. Cavender Street.

Local Authority-City of Rockingham.

DOLA File: 2540/993.

Reserve No. 43021 comprising Plantagenet Location 7744 with an area of 3043 square metres on Land Administration Diagram 91414 for the designated purpose of "Bush Fire Brigade Station". Public Plan: Owingup SE (25).

Local Authority-Shire of Denmark.

DOLA File: 629/994.

Reserve No. 43025 comprising Nabawa Lots 1 and 2 and Victoria Locations 11984 and 11985 with an area of 11.5521 hectares on Land Administration Plans 18466 and 18467 for the designated purpose of "Recreation".

Public Plans: BE44 (10) 5.1 and (2) 25.06. Chapman Valley Road.

Local Authority-Shire of Chapman Valley.

DOLA File: 615/994.

Reserve No. 43019 comprising Mount Barker Lots 620, 621, 622 and 623 with an area of 2.9166 hectares on Land Administration Plan 18473 for the designated purpose of "Use and Requirements of the Minister for Works".

Public Plans: BJ27 (2) 38.08 and 38.09. Albany Highway.

Local Authority-Shire of Plantagenet.

DOLA File: 4056/989

Reserve No. 43031 comprising Nelson Locations 13445 and 13446 with an area of 399.3806 hectares on Land Administration Reserve Diagram 1167 for the designated purpose of "Conservation of Flora and Fauna"

Public Plan: BG 29 (10) 6.1.

Local Authority-Shire of Bridgetown-Greenbushes.

Reserve 43031 is automatically vested in the National Parks and Nature Conservation Authority pursuant to Section 7 of CALM Act 1984.

DOLA File: 2012/990.

Reserve No. 43032 comprising Swan Location 11988 with an area of 256 square metres on Office of Titles Plan 11458 for the designated purpose of "Pedestrian Accessway".

Public Plan: BG34 (2) 13.37. Woodford Court.

Local Authority-City of Wanneroo.

DOLA File: 1052/993.

Reserve No. 42704 comprising Swan Location 11893 with an area of 1104 square metres on Land Administration Diagram 91410 for the designated purpose of "Drainage".

Public Plan: BG34 (2) 12.39. Highclere Boulevard.

Local Authority-City of Wanneroo.

DOLA File: 2547/992.

Reserve No. 42705 comprising Swan Location 11781 with an area of 100 square metres on Land Administration Diagram 90913 for the designated purpose of "Pedestrian Accessway".

Public Plan: BG34 (2) 12.39. Richenda Court.

Local Authority-City of Wanneroo.

DOLA File: 1229/994.

Reserve No. 43036 comprising Waroona Lot 406 with an area of 4003 square metres on Land Administration Plan 18334 for the designated purpose of "Police".

Public Plans: BG32 (2) 17.05 and 18.05. Birch Street.

Local Authority-Shire of Waroona.

DOLA File: 2458/993.

Reserve No. 43034 comprising Waroona Lot 404 with an area of 1040 square metres on Land Administration Plan 18334 for the designated purpose of "Historic School Site".

Public Plans: BG32 (2) 17.05 and 18.05. De Hamel Street.

Local Authority-Shire of Waroona.

DOLA File: 2459/993.

Reserve No. 43035 comprising Warooma Lot 405 with an area of 3278 square metres on Land Administration Plan 18334 for the designated purpose of "Recreation and Park".

Public Plans: BG32 (2) 17.05 and 18.05. South Western Highway.

Local Authority-Shire of Waroona.

DOLA File: 1379/979.

Reserve No. 43047 comprising Nungarin Lots 191, 192 and 193 with an area of 3960 square metres on Land Administration Plan 10131 for the designated purpose of "Use and Requirements of the Shire of Nungarin".

Public Plan: BK36 (2) 26.29. Danberrin Road.

Reserve No. 43046 comprising Sandstone Lots 73 and 74 with an area of 2024 square metres on Land Administration Plan Sandstone 279 for the designated purpose of "Use and Requirements of the Shire of Sandstone".

Public Plan: Sandstone Townsite. Payne Street.

Local Authority-Shire of Sandstone.

DOLA File: 1059/994.

Reserve No. 43048 comprising Canning Location 3868 with an area of 81 square metres on Land Administration Diagram 91336 for "Road Purposes".

Public Plan: BG34 (2) 18.16. Wimbledon Street.

Local Authority-City of Gosnells.

DOLA File: 2749/990.

Reserve No. 43044 comprising Derby Lot 441 with an area of 2023 square metres on Land Administration Plan Derby 35/1 for the designated purpose of "Use and Requirements of the Government Employees Housing Authority".

Public Plans: CK75 (2) 3.06 and 3.07. Stanley Street.

Local Authority-Shire of Derby/West Kimberley.

DOLA File: 1294/994.

Reserve No. 43054 comprising Merredin Lots 1397 and 1413 with an area of 2267 square metres on Land Administration Plan 18511 for the designated purpose of "Use and Requirements of the Minister for Works".

Public Plans: BK35 (2) 36.36 and 36.37. Ellis and Kitchener Roads. Local Authority—Shire of Merredin.

A. A. SKINNER, Chief Executive.

LA801

LAND ACT 1933 AMENDMENT OF RESERVES

Made by His Excellency the Governor under Section 37.

The following reserves have been amended.

DOLA File: 3698/955.

Reserve No. 24334 (at Mullewa) "Use and Benefit of the Aboriginal Inhabitants" to comprise Lot 225 as surveyed and shown bordered pink on Land Administration Diagram 91484 in lieu of Suburban Lot 8 and of its area being increased (recalculated) to 3.2371 hectares accordingly.

Public Plan: BF44 (2) 30.02. Darlot and Mingenew Roads.

Local Authority-Shire of Mullewa.

DOLA File: 3740/989.

Reserve No. 25106 (Dampier District) "Use and Benefit of Aborigines" to comprise Location 347 as shown delineated and bordered red on Land Administration Reserve Diagram 1233 in lieu of Location 64 and of its area remaining unaltered at about 1619 hectares.

Public Plan: Yampi (250).

DOLA File: 1271/988.

Reserve No. 26471 (Cockburn Sound Location 1991) "Public Recreation" to exclude that portion now comprised in Location 4064 as surveyed and shown bordered red on Land Administration Diagram 91468 and of its area being reduced to 6.6078 hectares accordingly.

Public Plans: BG33 (2) 07.09 and 07.10. Cavender Street.

Local Authority-City of Rockingham.

DOLA File: 1631/969.

Reserve No. 31939 (Canning District) "Public Recreation" to comprise Location 3886 as surveyed and shown bordered green on Land Administration Diagram 91589 in lieu of Location 2467 and of its area being reduced to 1317 square metres accordingly.

Public Plan: BG34 (2) 22.10. James Street.

Local Authority-City of Gosnells.

DOLA File: 4381/974.

Reserve No. 33308 (Plantagenet District) "Recreation" to comprise Location 7760 as delineated and shown bordered red on Land Administration Reserve Diagram 26 and of its area remaining unaltered.

Public Plans: Albany NE and SE, Oyster Harbour SE (25).

Local Authority-Town of Albany.

DOLA File: 2693/906.

Reserve No. 10338 (Mount Barker Lots 51, 173 to 176 inclusive and 384) "Railway" to exclude those portions now comprised in Lots 620, 621, 622 and 623 as surveyed and shown bordered green on Land Administration Plan 18473 and of its area being reduced by 2.9166 hectares accordingly.

Public Plans: BJ27 (2) 38.08 and 38.09. Albany Highway.

Local Authority-Shire of Plantagenet.

DOLA File: 2893/933.

Reserve No. 21156 (Tammin Agricultural Area) "Recreation (Golf Links)" to comprise Lot 165 as surveyed and shown bordered pink on Land Administration Diagram 91465 in lieu of Lots 117 and 118 and of its area being increased to 84.6406 hectares accordingly.

Public Plans: Tammin NE and Kellerberrin NW (25). Yorkrakine Road.

Local Authority-Shire of Tammin.

DOLA File: 1768/955.

Reserve No. 24362 (Swan District) "Schoolsite" to comprise Location 11688 as surveyed and shown bordered pink on Land Administration Diagram 90653 in lieu of Location 5661 and of its area being increased to 2.6311 hectares accordingly.

Public Plans: BG34 (2) 22.32 and 23.32. Morrison Road and Wellaton Street.

Local Authority-Shire of Swan.

DOLA File: 4050/965.

Reserve No. 29598 (Swan Location 8331) "Drainage" to exclude that portion now containing an area of 506 square metres as surveyed and shown bordered green on Land Administration Diagram 91581 and of its area being reduced to 425 square metres accordingly.

Public Plan: BG34 (2) 15.32. Annison Place.

Local Authority-City of Stirling.

DOLA File: 2757/989.

Reserve No. 32879 (Canning Location 2610) "Drain" to exclude that portion now comprised in Location 3868 as surveyed and shown bordered red on Land Administration Diagram 91336 and of its area being reduced to 1269 square metres accordingly.

Public Plan: BG34(2)18.16. Wimbledon Street.

Local Authority—City of Gosnells.

DOLA File: 2749/990.

Reserve No. 29942 (Derby Lots 441, 694 to 697 inclusive) "Housing (Public Works Department)" to exclude Lot 441 and of its area being reduced to 4035 square metres accordingly.

Public Plans: CK75 (2) 3.06 and 3.07. Beaven, Stanley, Heytesbury and Alfonsas Streets.

Local Authority-Shire of Derby/West Kimberley.

DOLA File: 1255/961 V2.

Reserve No. 27023 (Leake District) "National Park" to comprise Location 340 as shown delineated and bordered pink on Land Administration Reserve Plan 72 and of its area being reduced to about 61404 hectares accordingly.

Public Plans: Lake Johnston (250), Halter Hill (50), Mount Madden (50), Swallow Rock (50) and Gemmell (50).

Local Authority-Shire of Ravensthorpe.

Reserve 27023 is automatically vested in the National Parks and Nature Conservation Authority pursuant to Section 7 of CALM Act 1984.

DOLA File: 4690/903V2.

Reserve No. 9500 (at Boulder) "Drainage" to comprise Lots 4601, 4602, 4603, 4604 and 4605 as surveyed and shown bordered red on Land Administration Plan 18446 and of its area being reduced to 11.3706 hectares accordingly.

Public Plans: CF37 (2) 29.33, 29.34, 30.33 and 30.34. Burt, Dwyer, Forrest, Piesse, Richardson and Vivian Streets.

Local Authority—City of Kalgoorlie-Boulder.

DOLA File: 2491/992.

Reserve No. 32961 (at Boulder) "Park, Drainage and Recreation" to comprise Lots 4596, 4597 and 4598 as surveyed and shown bordered pink on Land Administration Plan 18419 in lieu of Lot 4546 and of its area being increased to 17.7086 hectares accordingly.

Public Plans: CF37 (2) 29.34 and 29.35. Kingsmill Street.

Local Authority-City of Kalgoorlie-Boulder.

DOLA File: 12146/911.

Reserve No. 13267 (at Merredin) "Railway Employees' Quarters" to comprise Lots 1378 to 1396 inclusive, 1408 to 1412 inclusive and 1414 to 1420 inclusive as surveyed and shown bordered red on Land Administration Plan 18511 in lieu of Lot 163 and of its area being reduced to 12.4581 hectares accordingly.

Public Plans: BK35 (2) 36.36 and 36.37. Allbeury Street. Local Authority—Shire of Merredin.

A. A. SKINNER, Chief Executive.

LA901

LAND ACT 1933

CHANGE OF PURPOSE OF RESERVES

Made by His Excellency the Governor under Section 37.

The purpose of the following reserves have been changed.

DOLA File: 1949/988.

Reserve No. 28329 (Southern Cross Lot 493) being changed from "Quarters Site (Agriculture Protection Board)" to "Housing".

Public Plan: BM36 (2) 19.24. Taurus Street.

Local Authority-Shire of Yilgarn.

DOLA File: 3740/989.

Reserve No. 25106 (Dampier Location 347) being changed from "Use and Benefit of Aborigines" to "Use and Benefit of Aboriginal Inhabitants".

Public Plan: Yampi (250).

DOLA File: 11358/904V2.

Reserve No. 21338 (Kalgoorlie Lots 3509 and 3933) being changed from "Park Lands" to "Park". Public Plan: CF37 (2) 28.39. Memorial Drive.

Local Authority-City of Kalgoorlie-Boulder.

DOLA File: 1631/969.

Reserve No. 31939 (Canning Location 3886) being changed from "Public Recreation" to "Use and Requirements of the City of Gosnells".

Public Plan: BG34 (2) 22.10. James Street.

DOLA File: 1950/988.

Reserve No. 37023 (Southern Cross Lot 511) being changed from "Agriculture Protection Board Housing" to "Housing".

Public Plan: BM36 (2) 18.24. Altair Street.

Local Authority-Shire of Yilgarn.

DOLA File: 4381/974.

Reserve No. 33308 (Plantagenet Location 7760) being changed from "Recreation" to "Recreation and Botanical Garden".

Public Plans: Albany NE and SE, Oyster Harbour SE (25).

Local Authority-Town of Albany.

DOLA File: 2439/993.

Reserve No. 42962 (Bunbury Lot 752) being changed from "Recreation and Foreshore Management" to "Caravan Park and Holiday Accommodation".

Public Plans: BG30 (2) 01.32, 01.33, 02.32 and 02.33.

Local Authority-City of Bunbury.

DOLA File: 1083/993.

Reserve No. 42793 (Albany Lot 1405) being changed from "Historical Building" to "Preservation of Historical Building and Community Centre".

Public Plan: BK26 (2) 11.04. Proudlove Parade.

Local Authority-Town of Albany.

DOLA File: 1745/916.

Reserve No. 16471 (Melbourne Location 1873) being changed from "Water" to "Conservation of Flora and Fauna".

Public Plan: Miling (50). Dalwallinu Road.

Local Authority-Shire of Moora.

Reserve 16471 is automatically vested in the National Parks and Nature Conservation Authority pursuant to Section 7 of CALM Act 1984.

DOLA File: 4690/903V2.

Reserve No. 9500 (Boulder Lots 4601, 4602, 4603, 4604 and 4605) being changed from "Drainage" to "Park, Drainage and Recreation".

Public Plan: CF37 (2) 29.33, 29.34, 30.33 and 30.34. Burt, Dwyer, Forrest, Piesse, Richardson and Vivian Streets.

Local Authority-City of Kalgoorlie-Boulder.

DOLA File: 12146/911.

Reserve No. 13267 (Merredin Lots 1378 to 1396 inclusive, 1408 to 1412 inclusive and 1414 to 1420 inclusive) being changed from "Railway Employees' Quarters" to "Use and Requirements of the Minister for Western Australian Government Railways".

Public Plans: BK35 (2) 36.36 and 36.37. Allbeury Street.

Local Authority-Shire of Merredin.

A. A. SKINNER, Chief Executive.

LB201

LAND ACT 1933

CANCELLATION OF RESERVES

Made by His Excellency the Governor under Section 37.

The following reserves have been cancelled.

DOLA File: 361/934.

Reserve No. 21210 (Cockburn Location 844 and Kwinana Lot 61) "Children's Playground". Public Plan: BG33 (2) 7.32.

Local Authority-Town of Kwinana.

DOLA File: 2660/926.

Reserve No. 42857 (Dwellingup Lots 176, 178, 180, 181 and 186) "Use and Requirements of the Government Employees Housing Authority".

Public Plan: Dwellingup Townsite. Banksiadale Road.

Local Authority-Shire of Murray.

DOLA File: 2441/987.

Reserve No. 42858 (Derby Lots 1231, 1240 and 1255) "Use and Requirements of the Government Employees Housing Authority".

Public Plan: CK75 (2) 03.05. Cycad Cove and Bloodwood Crescent.

Local Authority-Shire of Derby/West Kimberley.

DOLA File: 3710/915.

Reserve No. 16250 (Avon Location 17997) "Schoolsite". Public Plan: Trayning (50). Doodlakine Kununoppin Road. Local Authority—Shire of Trayning.

DOLA File: 1271/932.

Reserve No. 20931 (Nelson District) "Recreation".

Public Plan: Shannon SW (25).

Local Authority-Shire of Manjimup.

DOLA File: 7374/896.

Reserve No. 3630 (Tammin Agricultural Area Lot 77) "Recreation". Public Plans: Tammin NE and Kellerberrrin NW (25). Yorkrakine Road. Local Authority—Shire of Tammin.

DOLA File: 1136/966.

Reserve No. 28422 (Dalwallinu Lot 401) "Use and Requirements of the Shire of Dalwallinu". Public Plan: BH39 (2) 20.11. Cousins Road.

DOLA File: 7716/912V3.

Reserve No. 15531 (Swan Location 11062) "Use and Requirements of the Minister for Works". Public Plan: BG35 (2) 11.01. Gnangara Road. Local Authority—City of Wanneroo.

DOLA File: 644/993. Reserve No. 42617 (Kwolyin Agricultural Area Lot 426) "Use and Requirements of the Minister for Works". Public Plan: BK34 (2) 09.27. Jermyn Street. Local Authority-Shire of Bruce Rock. DOLA File: 3157/962. Reserve No. 26873 (Cockburn Sound Location 2014) "Public Recreation". Public Plan: BG34 (2) 7.11. Naylor and Culver Streets. Local Authority—City of Fremantle. DOLA File: 450/966. Reserve No. 31575 (Canning Location 2420) "Use and Requirements of the City of Belmont". Public Plan: BG34 (2) 17.22. Mercury Street. DOLA File: 2028/970. Reserve No. 31481 (Cockburn Sound Location 2231) "Use and Requirements of the Minister for Works". Public Plans: BG33 (2) 5.26 and 6.26. Fawdon Street. Local Authority-City of Rockingham. DOLA File: 1122/993. Reserve No. 42887 (Broomehill Lot 42) "Use and Requirements of the Government Employees Housing Authority". Public Plan: BJ29 (2) 37.15. Janus Street. Local Authority-Shire of Broomehill. DOLA File: 6022/904. Reserve No. 9285 (at Nunngarra) "Recreation". Public Plan: Sandstone (250). Local Authority-Shire of Sandstone. DOLA File: 1887/909. Reserve No. 11790 (Kaluwiri District) "Water (under Act 57 Vict No. 20)" Public Plan: Sandstone (250). Local Authority-Shire of Sandstone. DOLA File: 4963/904. Reserve No. 9272 (Kaluwiri District) "Rubbish Depot". Public Plan: Sandstone (250). Local Authority-Shire of Sandstone. DOLA File: 3243/897V2D. Reserve No. 4318 (Waroona Lot 387) "Use and Requirements of the Minister for Works". Public Plan: BG32 (2) 17.05 and 18.05. De Hamel Street. Local Authority-Shire of Waroona. DOLA File: 3177/990. Reserve No. 41454 (Waroona Lot 24) "Police Purposes". Public Plans: BG32 (2) 17.05 and 18.05. Birch Street. Local Authority-Shire of Waroona. DOLA File: 2149/898V2D.

Reserve No. 5375 (Boulder Lots R778 and R779) "Public utility". Public Plan: CF37 (2) 29.35. Local Authority--City of Kalgoorlie-Boulder.

A. A. SKINNER, Chief Executive.

LB301

PUBLIC WORKS ACT 1902 SALE OF LAND

Notice is hereby given that His Excellency the Governor has authorised under section 29B (1) (a) (i) of the Public Works Act 1902 of the sale by public auction or private contract of the land hereinafter described, which was compulsorily taken or resumed under that Act for a public work, namely "Standard Gauge Railway-Bellevue to East Northam" and has been used for that public work for a period of ten years or more and being no longer required for that work.

LAND

File No. 2555/964v2.

Portion of Avon Location V and being that part of the land on Plan 1227 and being the resumed portion remaining in Certificates of Title Volume 592, 1212 and 1365 Folios 193A, 990 and 846. File No. 2555/964v2.

Portion of Avon Location V and being that part of the land on Plan 1227 and being the resumed portion remaining in Certificate of Title Volume 1365 Folio 846.

File No. 525/994.

Portion of Swan Location 41 and being part of the land contained in Certificate of Title Volume 669 Folio 149 as is shown more particularly delineated and coloured green on Plan LAWA 1032.

NOTICE is hereby given that His Excellency the Governor has authorised under section 29 (7) (a) (ii) of the Public Works Act 1902 the sale by public auction or private contract of the land hereunder described, such land being no longer required for the work for which it was acquired.

LAND

File No. 1294/994.

Merredin Lots 1397 and 1413 comprising Reserve 43054 as is shown on DOLA Plan 18511. File No. 1064/994.

Portion of Canning Location 292 and being part of the land on Plan 9192, being the land held in Certificates of Title Volume 246 Folio 136A and Volume 246 Folio 137A.

File No. 1579/993.

Part of Reserve 16969 being Plantagenet Location 7738 as is shown on DOLA Diagram 91120. File No. 2283/984v3.

Portion of Murray Location 1130 and being part of Lot 2 on Diagram 20348 being part of the land held in Certificate of Title Volume 1965 Folio 572 more particularly delineated and coloured green on Plan LAWA 1033.

File No. 3420/967.

Reserve 29118 containing Corrigin Lots 11 and 12 as is shown on DOLA Plan Corrigin Nar. 2135. File No. 1976/993.

Portion of Katanning Town Lot 288 and being Lot 2 on Diagram 13909 and being the land remaining in Certificate of Title Volume 1165 Folio 671.

Dated this 12th day of May 1994.

A. A. SKINNER, Chief Executive.

LB701

File No. 4690/1903 Ex. Co. No. 0614

LOCAL GOVERNMENT ACT 1960 PUBLIC WORKS ACT 1902 LAND RESUMPTION

Drainage-Gribble Creek-City of Kalgoorlie-Boulder

Notice is hereby given, and it is hereby declared, that the several pieces or parcels of land described in the Schedule hereto, being all in the Boulder District have, in pursuance of the written approval and consent of His Excellency the Governor, acting by and with the advice of the Executive Council, dated the10th day of May 1994, been set apart, taken or resumed for the purpose of the following public work, namely:-Drainage-Gribble Creek-City of Kalgoorlie-Boulder.

And further notice is hereby given that the said pieces or parcels of land so set apart, taken, or resumed are marked off and more particularly described on Public Plan City of Kalgoorlie—29.33 and 30.30 which may be inspected at the Department of Land Administration, Midland. The additional information contained in the Schedule after the land descriptions is to define locality only and in no way derogates from the Transfer of Land Act description. And it is hereby directed that the said lands shall vest in Her Majesty for an estate in fee simple in possession for the public work herein expressed, freed and discharged from all trusts, mortgages, charges, obligations, estates, interests, rights-of-way or other easements whatsoever.

Schedule

	L		
Owner or Reputed Owner	Occupier or Reputed Occupier	Description	Area (approx.)
Margaret Hicks	Vacant	Boulder Lot R394 being the whole of the land contained in Certificate of Title Volume 390 Folio 136.	1 012 m ²
Edward McMahon	Vacant	Boulder Town Lot R395 being the whole of the land contained in Certif- icate of Title Volume 189 Folio 112.	1 012 m ²
Mary Richey	Vacant	Boulder Town Lot R398 being the whole of the land contained in Certif- icate of Title Volume 192 Folio 120.	1 012 m ²
Ellen Friezer	Vacant	Boulder Lot R410 being the whole of the land contained in Certificate of Title Volume 363 Folio 7.	1 012 m ²
Constance Martha Richmond	Vacant	The Western Moiety of Boulder Town Lot R85 being the whole of the land contained in Certificate of Title Vol- ume 449 Folio 49.	506 m ²
William McDonald	Vacant	The Eastern Moiety of Boulder Town Lot R85 being the whole of the land contained in Certificate of Title Vol- ume 449 Folio 50.	506 m ²
Peter Taffi	Vacant	Boulder Lot R544 being the whole of the land contained in Certificate of Title volume 354 Folio 111.	
Charles Henry Nanker- vis	Vacant	Boulder Lot R545 being the whole of the land contained in Certificate of Title Volume 377 Folio 98.	1 012 m ²
Lilian Cecelia Westa- way	Vacant	Boulder Lot R546 being the whole of the land contained in Certificate of Title Volume 284 Folio 165.	1 012 m ²
Thomas Henry Cook	Vacant	Boulder Lot R520 being the whole of the land contained in Certificate of Title Volume 329 Folio 184.	836 m ²
Jeremiah Scannell	Vacant	Boulder Town Lot R426 being the whole of the land contained in Certif- icate of Title Volume 192 Folio 119.	1 012 m ²
Laura Violet Smith	Vacant	Boulder Lot R636 being the whole of the land contained in Certificate of Title Volume 377 Folio 97.	1 012 m ²
Edith Sclanders	Vacant	Boulder Lot R393 being the whole of the land contained in Certificate of Title Volume 394 Folio 185.	986 m ²
		TIME ANIMINE ODE L'OHO TOO.	

Certified correct this 4th day of May 1994.

Dated this 10th day of May 1994.

GEORGE CASH, Minister for Lands.

P. M. JEFFERY, Governor in Executive Council.

LB702

File No. 3811/1980 Ex. Co. No. 0616

LOCAL GOVERNMENT ACT 1960 PUBLIC WORKS ACT 1902

LAND RESUMPTION

Road and Road Widening-Denham-Hamelin Road-Road No. 11333-Shire of Shark Bay Notice is hereby given, and it is hereby declared, that pursuant to a resolution of the Shire of Shark

Bay passed at a meeting of the Council held on or about 28 January, 1994 the several pieces or parcels of land described in the Schedule hereto, being all in the Edel and Murchison District have, in pursuance of the written approval and consent of His Excellency the Governor, acting by and with the advice of the Executive Council, dated the 10th day of May, 1994, been set apart, taken or resumed for the purpose of the following public work, namely:—Road and Road Widening— Denham-Hamelin Road—Road No. 11333—Shire of Shark Bay. And further notice is hereby given that the said pieces or parcels of land so set apart, taken, or resumed are marked off and more particularly described on Department of Land Administration Plans 18045-18062 inclusive which may be inspected at the Department of Land Administration, Midland. The additional information contained in the Schedule after the land descriptions is to define locality only and in no way derogates from the Transfer of Land Act description. And it is hereby directed that the said lands shall vest in Her Majesty for the public work herein expressed, freed and discharged from all trusts, mortgages, charges, obligations, estates, interests, rights-of-way or other easements whatsoever.

Schedule

Owner or Reputed Owner	Occupier or Reputed Occupier	Description	Area (approx.)	
Crown	Mooltunya Pty. Ltd. as Lessee	Portion of Murchison Location 220 contained in Pastoral Lease 3114/476 (Crown Lease 461/66)	192.9840 ha	
Crown	Commissioner of Main Roads as Vestee	Portion of Murchison Location 158 set aside as Reserve 24887 for the purpose of "Water Sup- ply Main Roads Department".	6 018 m ²	
Crown	National Parks and Na- ture Conservation Au- thority as Vestee	Portion of Edel Location 88 set aside as Reserve 42443 for the purpose of "Conservation Park".	9 394 m ²	
Crown	Shire of Shark Bay as Vestee	Portion of Edel Location 15 set aside as Reserve 24512 for the purpose of "Aerodrome".	24.8510 ha	

Certified correct this 26th day of April 1994.

Dated this 10th day of May 1994.

GEORGE CASH, Minister for Lands.

P. M. JEFFERY, Governor in Executive Council.

ROAD DEDICATION

It is hereby notified that the Minister for Lands has approved, pursuant to section 288 of the Local Government Act, the dedication as public street the roads in the various Municipalities as described in the abovementioned resumption notice.

By Order of the Minister for Lands Dated this 17th day of May 1994.

A. A. SKINNER, Chief Executive.

LB801

File No. 740/1994 Ex. Co. No. 0615

EAST PERTH REDEVELOPMENT ACT 1991 PUBLIC WORKS ACT 1902

LAND ACQUISITION

Public Works-Lots 3 and 4, Trafalgar Road-East Perth Redevelopment Authority

Notice is hereby given, and it is hereby declared, that the several pieces or parcels of land described in the Schedule hereto being all in the Swan District have, in pursuance of the written consent under the East Perth Redevelopment Act 1991 and approval under section 17 (1) of the Public Works Act 1902 of His Excellency the Governor, acting by and with the advice of the Executive Council, dated the 10th day of May, 1994, been compulsorily taken and set apart for the purpose of the following public work, namely:—Public Works—Lots 3 and 4, Trafalgar Road—East Perth Redevelopment Authority.

And further notice is hereby given that the said pieces or parcels of land so taken and set apart are shown marked off on LTO Diagram 10895 which may be inspected at the Department of Land Administration, Midland. The additional information contained in the Schedule after the land descriptions is to define locality only and in no way derogates from the Transfer of Land Act description. And it is hereby directed that the said lands shall vest in East Perth Redevelopment Authority for the public work herein expressed, freed and discharged from all trusts, mortgages, charges, obligations, estates, interests, rights-of-way or other easements whatsoever.

Schedule			
Owner or Reputed Owner	Occupier or Reputed Occupier	Description	Area (approx.)
City of Perth	City of Perth	Portion of Swan Location A1 and being Lots 3 and 4 the subject of Diagram 2222 now the subject of Diagram 10895 being the whole of the land contained in Certificate of Title Volume 1061 Folio 487.	1 341 m ²

Certified correct this 21st day of April 1994.

Dated this 10th day of May 1994.

GEORGE CASH, Minister for Lands.

P. M. JEFFERY, Governor in Executive Council.

LOCAL GOVERNMENT

LG401

DOG ACT 1976

City of Belmont

It is hereby notified for public information that, effective from 9 May 1994, the following persons have been appointed under the provisions of the Dog Act 1976 for the City of Belmont.

Registration Officers

Daphne Rector Christine Harford Margaret Susan Lambert Vanessa Shrimpton Susan Edna Parker Maureen Kay Kiernan Allan Stanley Reed Tony Douglas Williamson Alexander John Butcher Mark Garner

The appointments advertised on page 1916 of the Government Gazette on 12 April 1990 are hereby cancelled.

B. R. GENONI, Town Clerk.

LG402

LOCAL GOVERNMENT ACT 1960

City of Belmont

It is hereby notified for public information that—

Peter Douglas Anderson Allan Ralph Steel Nathan McIntosh Delville James Stickland Laurie Kelly

have been appointed Honorary Parking Inspectors effective 23 May 1994, for that land bounded by Wright Street, Belmont Avenue, Knutsford Avenue, Lot 2 (No. 266) Belmont Avenue and Lot 38 (No. 235) Knutsford Avenue, Cloverdale, known as the Belmont District and Village Shopping Centres, under the provisions of section 669DA of the Local Government Act 1960, and are authorised to enforce the following Acts, Regulations and Council By-laws.

Local Government Uniform General (Parking for Disabled Persons) By-laws 1988.

City of Belmont Parking Facilities By-laws.

LG403

SHIRE OF BROOME

Lifeguard/Ranger

It is hereby notified for public information that Mr Bruce James Andrews is an Authorised Officer within the meaning of the Dog Act and By-laws Relating to Dogs, the Litter Act and By-laws Controlling Vehicles and Use of Bathing Appliances on Cable Beach.

G. S. POWELL, Shire Clerk.

LG901

LOCAL GOVERNMENT ACT 1960

City of Canning

NOTICE OF INTENTION TO BORROW

Proposed Loan No. 234-\$30 000

Pursuant to section 610 of the Local Government Act 1960 the Council of the City of Canning hereby gives notice that it proposes to borrow the sum of \$30 000 by the sale of debentures, repayable at the Office of the City of Canning, 1317 Albany Highway, Cannington on the following terms and conditions—

Loan No. 234 of \$30 000 for a term of 10 years repayable by half-yearly instalments of Principal and Interest, at a ruling rate of interest.

Purpose-Clubroom Extensions-Shelley Sailing Club (Inc).

Plans, specifications and estimates required by section 609 are open for inspection at the Office of the Council during business hours for thirty five (35) days and after the publication of this Notice.

Dated this 6th day of May 1994.

M. S. LEKIAS, Mayor. I. F. KINNER, Chief Executive/Town Clerk.

OCCUPATIONAL HEALTH. SAFETY AND WELFARE

OA401

OCCUPATIONAL HEALTH, SAFETY AND WELFARE ACT 1984 OCCUPATIONAL HEALTH, SAFETY AND WELFARE REGULATIONS 1988 EXEMPTION CERTIFICATE PURSUANT TO REGULATION 213

(No. 11 of 1994)

I, Neil Bartholomaeus, Commissioner for Occupational Health, Safety and Welfare, hereby grant an exemption to:

Howard Morris; Ian McCann; Wayne Tyson; and Frank Marshall

of Vertical Services from the requirements of Regulation 1003 (2) (d) of the Occupational Health, Safety and Welfare Regulations 1988 in relation to the carrying out of window cleaning and maintenance work using the Industrial Rope Access system, subject to a S9 Certificate of Competency (any other type of scaffolding work or rigging work specified by the Commissioner on the Certificate of Competency) being obtained individually prior to the expiry of this exemption.

This exemption valid until 30 June 1994.

Dated this ninth day of May 1994.

NEIL BARTHOLOMAEUS, Commissioner for Occupational Health, Safety and Welfare.

PLANNING AND URBAN DEVELOPMENT

PD401

TOWN PLANNING AND DEVELOPMENT ACT 1928 SCHEME AMENDMENT AVAILABLE FOR INSPECTION

City of Canning

Town Planning Scheme No. 40-Amendment No. 6

Ref: 853/2/16/44, Pt. 6.

Notice is hereby given that the City of Canning has prepared the abovementioned scheme amendment for the purpose of deleting the existing Use Class "Night Club/Tavern" and the symbols which appear against it in the Zoning Table—Table 3; and by inserting new Use Classes "Tavern" and "Night Club", with appropriate symbols.

Plans and documents setting out and explaining the scheme amendment have been deposited at Council Offices, 1317 Albany Highway, Cannington and at the Department of Planning and Urban Development, Albert Facey House, 469-489 Wellington Street, Perth, and will be available for inspection during office hours up to and including June 28, 1994.

Submissions on the scheme amendment should be made in writing on Form No. 4 and lodged with the undersigned on or before June 28, 1994.

This amendment is available for inspection in order to provide an opportunity for public comment and it should not be construed that final approval will be granted.

I. F. KINNER, Town Clerk.

PD402

TOWN PLANNING AND DEVELOPMENT ACT 1928 SCHEME AMENDMENT AVAILABLE FOR INSPECTION City of Wanneroo

Town Planning Scheme No. 1-Amendment No. 664

Ref: 853/2/30/1, Pt. 664.

Notice is hereby given that the City of Wanneroo has prepared the abovementioned scheme amendment for the purpose of-

- (a) zoning portion of Lot 20 Clarecastle Retreat, Mindarie, which is currently "Reserved Land Waterways" to "Marina Development" zone;
- (b) amending the Residential Density Code Map to code Lot 20 Clarecastle Retreat, Mindarie R40.

Plans and documents setting out and explaining the scheme amendment have been deposited at Council Offices, Boas Avenue, Joondalup and at the Department of Planning and Urban Development, Albert Facey House, 469-489 Wellington Street, Perth, and will be available for inspection during office hours up to and including June 28, 1994.

Submissions on the scheme amendment should be made in writing on Form No. 4 and lodged with the undersigned on or before June 28, 1994.

This amendment is available for inspection in order to provide an opportunity for public comment and it should not be construed that final approval will be granted.

R. F. COFFEY, Town Clerk.

PD403

TOWN PLANNING AND DEVELOPMENT ACT 1928 SCHEME AMENDMENT AVAILABLE FOR INSPECTION Shire of Broome

Town Planning Scheme No. 2-Amendment No. 109

Ref: 853/7/2/3, Pt. 109.

Notice is hereby given that the Shire of Broome has prepared the abovementioned scheme amendment for the purpose of rezoning Lot 202 Frederick Street from "Local Reserve—Airways, Ground Facilities and Airstrip" to "Commercial".

Plans and documents setting out and explaining the scheme amendment have been deposited at Council Offices, corner Weld and Barker Streets, Broome and at the Department of Planning and Urban Development, Albert Facey House, 469-489 Wellington Street, Perth, and will be available for inspection during office hours up to and including June 28, 1994.

Submissions on the scheme amendment should be made in writing on Form No. 4 and lodged with the undersigned on or before June 28, 1994.

This amendment is available for inspection in order to provide an opportunity for public comment and it should not be construed that final approval will be granted.

G. POWELL, Shire Clerk.

PD404

TOWN PLANNING AND DEVELOPMENT ACT 1928

SCHEME AMENDMENT AVAILABLE FOR INSPECTION

Shire of Busselton

Town Planning Scheme No. 5-Amendment No. 279

Ref: 853/6/6/6, Pt. 279.

Notice is hereby given that the Shire of Busselton has prepared the abovementioned scheme amendment for the purpose of—

- 1. rezoning Lot 100 Bussell Highway and West Street, Busselton to include additional uses to the existing "restricted uses".
- 2. amending the Scheme Text by adding to Appendix V---Additional Use Zones.

Plans and documents setting out and explaining the scheme amendment have been deposited at Council Offices, Southern Drive, Busselton and at the Department of Planning and Urban Development, Albert Facey House, 469-489 Wellington Street, Perth, and will be available for inspection during office hours up to and including June 21, 1994.

Submissions on the scheme amendment should be made in writing on Form No. 4 and lodged with the undersigned on or before June 21, 1994.

This amendment is available for inspection in order to provide an opportunity for public comment and it should not be construed that final approval will be granted.

I. STUBBS, Shire Clerk.

PD405

TOWN PLANNING AND DEVELOPMENT ACT 1928 SCHEME AMENDMENT AVAILABLE FOR INSPECTION

Shire of Busselton

Town Planning Scheme No. 5-Amendment No. 286

Ref: 853/6/6/6, Pt. 286.

Notice is hereby given that the Shire of Busselton has prepared the abovementioned scheme amendment for the purpose of—

- 1. rezoning Pt Lot 100 Sussex Location 458 Caves Road, from the Additional Use zone and General Farming to Restricted Use as shown on the Amendment Plan;
- 2. deleting the reference to Sussex Location 458 from Appendix IV "Additional Use Zones"; and
- 3. incorporating the land within the Schedule at Appendix V of the Scheme text "Restricted Use Zones".

Plans and documents setting out and explaining the scheme amendment have been deposited at Council Offices, Southern Drive, Busselton and at the Department of Planning and Urban Development, Albert Facey House, 469-489 Wellington Street, Perth, and will be available for inspection during office hours up to and including June 28, 1994.

Submissions on the scheme amendment should be made in writing on Form No. 4 and lodged with the undersigned on or before June 28, 1994.

This amendment is available for inspection in order to provide an opportunity for public comment and it should not be construed that final approval will be granted.

I. STUBBS, Shire Clerk.

PD406

TOWN PLANNING AND DEVELOPMENT ACT 1928 SCHEME AMENDMENT AVAILABLE FOR INSPECTION

Shire of Busselton

Town Planning Scheme No. 5-Amendment No. 291

Ref: 853/6/6/6, Pt. 291.

Notice is hereby given that the Shire of Busselton has prepared the abovementioned scheme amendment for the purpose of amending the Scheme Text to allow duplex developments to be built detached in areas currently zoned "Single Residential".

Plans and documents setting out and explaining the scheme amendment have been deposited at Council Offices, Southern Drive, Busselton and at the Department of Planning and Urban Development, Albert Facey House, 469-489 Wellington Street, Perth, and will be available for inspection during office hours up to and including June 14, 1994. Submissions on the scheme amendment should be made in writing on Form No. 4 and lodged with the undersigned on or before June 14, 1994.

This amendment is available for inspection in order to provide an opportunity for public comment and it should not be construed that final approval will be granted.

I. STUBBS, Shire Clerk.

PD407

TOWN PLANNING AND DEVELOPMENT ACT 1928 SCHEME AMENDMENTS AVAILABLE FOR INSPECTION

Shire of Gingin

District Planning Scheme No. 8-Amendment Nos. 27 and 29

Ref: 853/3/8/10, Pts. 27 and 29.

Notice is hereby given that the Shire of Gingin has prepared the abovementioned scheme amendments for the purpose of:

Amendment No. 27

Excising lots 12, 13 and 14 of Lancelin Town lot 8 from the Residential Zone and including them in the Tourist Zone as depicted on the Amending Map, and the Scheme Map is hereby amended accordingly.

Amendment No. 29

1. Including in Appendix One-Interpretations of the Scheme Text a definition for Transportable Dwelling; and,

2. Including in Part 5 Development Requirements of the Scheme Text provisions for Transportable Dwellings.

Plans and documents setting out and explaining the scheme amendment have been deposited at Council Offices, 7 Brockman Street, Gingin, and at the Department of Planning and Urban Development, Albert Facey House, 469-489 Wellington Street, Perth, and will be available for inspection during office hours up to and including June 28, 1994.

Submissions on the scheme amendment should be made in writing on Form No. 4 and lodged with the undersigned on or before June 28, 1994.

These amendments are available for inspection in order to provide an opportunity for public comment and it should not be construed that final approval will be granted.

A. W. HORTIN, Shire Clerk.

PD408

TOWN PLANNING AND DEVELOPMENT ACT 1928

SCHEME AMENDMENT AVAILABLE FOR INSPECTION

Shire of Harvey

Town Planning Scheme No. 10-Amendment No. 68

Ref: 853/6/12/14, Pt. 68.

Notice is hereby given that the Shire of Harvey has prepared the abovementioned scheme amendment for the purpose of rezoning Lot 10 Clifton Road, Brunswick, from "Other Community" to "Shop".

Plans and documents setting out and explaining the scheme amendment have been deposited at Council Offices, 102 Uduc Road, Harvey and at the Department of Planning and Urban Development, Albert Facey House, 469-489 Wellington Street, Perth, and will be available for inspection during office hours up to and including June 28, 1994.

Submissions on the scheme amendment should be made in writing on Form No. 4 and lodged with the undersigned on or before June 28, 1994.

This amendment is available for inspection in order to provide an opportunity for public comment and it should not be construed that final approval will be granted.

K. J. LEECE, Shire Clerk.

PD409

TOWN PLANNING AND DEVELOPMENT ACT 1928

SCHEME AMENDMENT AVAILABLE FOR INSPECTION

Shire of Harvey

Town Planning Scheme No. 10-Amendment No. 76

Ref: 853/6/12/14, Pt. 76.

Notice is hereby given that the Shire of Harvey has prepared the abovementioned scheme amendment for the purpose of-

1. adding a new definition of "Relocated Dwelling";

2. adding a new Clause 3.4.9 to control relocated houses within the Scheme Area; and

3. alter Clause 2.2 Zoning and Development Table accordingly.

Plans and documents setting out and explaining the scheme amendment have been deposited at Council Offices, 102 Uduc Road, Harvey and at the Department of Planning and Urban Development, Albert Facey House, 469-489 Wellington Street, Perth, and will be available for inspection during office hours up to and including June 28, 1994.

Submissions on the scheme amendment should be made in writing on Form No. 4 and lodged with the undersigned on or before June 28, 1994.

This amendment is available for inspection in order to provide an opportunity for public comment and it should not be construed that final approval will be granted.

K. J. LEECE, Shire Clerk.

PD410

TOWN PLANNING AND DEVELOPMENT ACT 1928

SCHEME AMENDMENT AVAILABLE FOR INSPECTION

Shire of Moora

Town Planning Scheme No. 3-Amendment No. 24

Ref: 853/3/11/4, Pt. 24.

Notice is hereby given that the Shire of Moora has prepared the abovementioned scheme amendment for the purpose of-

- (a) rezoning Portion of Lot 114 Long Street from "Recreation Zone" to "Special Rural" Zone in accordance with the Scheme Amendment Map.
- (b) inserting into the Scheme Text a new Appendix (Appendix IX) to include specific development standards relating to the Special Rural Zone.

Plans and documents setting out and explaining the scheme amendment have been deposited at Council Offices, 34 Padbury Street, Moora and at the Department of Planning and Urban Development, Albert Facey House, 469-489 Wellington Street, Perth, and will be available for inspection during office hours up to and including June 28, 1994.

Submissions on the scheme amendment should be made in writing on Form No. 4 and lodged with the undersigned on or before June 28, 1994.

This amendment is available for inspection in order to provide an opportunity for public comment and it should not be construed that final approval will be granted.

J. N. WARNE, Shire Clerk.

PD411

TOWN PLANNING AND DEVELOPMENT ACT 1928 SCHEME AMENDMENT AVAILABLE FOR INSPECTION

Shire of Northam

Town Planning Scheme No. 2-Amendment No. 17

Ref: 853/4/23/2, Pt. 17.

Notice is hereby given that the Shire of Northam has prepared the abovementioned scheme amendment for the purpose of incorporating the provision of a Special Residential Zone and rezoning Lot 1006 from "Rural 1 Zone" to "Special Residential Zone".

Plans and documents setting out and explaining the scheme amendment have been deposited at Council Offices, 55 Fitzgerald Street, Northam, and at the Department of Planning and Urban Development, Albert Facey House, 469-489 Wellington Street, Perth, and will be available for inspection during office hours up to and including 14 June, 1994. Submissions on the scheme amendment should be made in writing on Form No. 4 and lodged with the undersigned on or before June 14, 1994.

This amendment is available for inspection in order to provide an opportunity for public comment and it should not be construed that final approval will be granted.

A. J. MIDDLETON, Shire Clerk.

PD412

TOWN PLANNING AND DEVELOPMENT ACT 1928

SCHEME AMENDMENT AVAILABLE FOR INSPECTION

Shire of Pingelly

Town Planning Scheme No. 2—Amendment No. 2

Ref: 853/4/25/2, Pt. 2.

Notice is hereby given that the Shire of Pingelly has prepared the abovementioned scheme amendment for the purpose of rezoning Lot 534 and 535 Bodey Street and Lots 537 to 539 Pitt Street, Pingelly from "Residential" to "Rural-Residential" to permit future development of a pheasant farm.

Plans and documents setting out and explaining the scheme amendment have been deposited at Council Offices, 17 Queen Street, Pingelly and at the Department of Planning and Urban Development, Albert Facey House, 469-489 Wellington Street, Perth, and will be available for inspection during office hours up to and including June 28, 1994.

Submissions on the scheme amendment should be made in writing on Form No. 4 and lodged with the undersigned on or before June 28, 1994.

This amendment is available for inspection in order to provide an opportunity for public comment and it should not be construed that final approval will be granted.

N. MITCHELL, Shire Clerk.

PD413

TOWN PLANNING AND DEVELOPMENT ACT 1928

SCHEME AMENDMENT AVAILABLE FOR INSPECTION

Shire of Roebourne

Town Planning Scheme No. 6-Amendment No. 36

Ref: 853/8/5/4, Pt. 36.

Notice is hereby given that the Shire of Roebourne has prepared the abovementioned scheme amendment for the purpose of amending the Special Conditions column of Schedule 5 "Schedule of Additional Uses" of the Scheme Text by deleting existing Special Conditions listed at the entries for Karratha Lot 997 Coolawanyah Road and Lots 983 and 984 Woodbrook Road and replacing with a special condition that allows the temporary additional uses to be effective until December 31, 2005, reviewed once a year.

Plans and documents setting out and explaining the scheme amendment have been deposited at Council Offices, Welcome Road, Karratha and at the Department of Planning and Urban Development, Albert Facey House, 469-489 Wellington Street, Perth, and will be available for inspection during office hours up to and including June 28, 1994.

Submissions on the scheme amendment should be made in writing on Form No. 4 and lodged with the undersigned on or before June 28, 1994.

This amendment is available for inspection in order to provide an opportunity for public comment and it should not be construed that final approval will be granted.

F. GOW, Shire Clerk.

PD414

TOWN PLANNING AND DEVELOPMENT ACT 1928

SCHEME AMENDMENT AVAILABLE FOR INSPECTION

Town of Kwinana

Town Planning Scheme No. 2-Amendment No. 27

Ref: 853/2/26/3, Pt. 27.

Notice is hereby given that the Town of Kwinana has prepared the abovementioned scheme amendment for the purpose of:

(a) rezoning portion of Crown Reserve 33581 Wellard Road, Leda from "Rural Zone" to "Special Residential Zone (R5)"; and

(b) modifying the Scheme Text by modifying the "First Schedule—Special Residential Zones". Plans and documents setting out and explaining the scheme amendment have been deposited at Council Offices, Gilmore Avenue, Kwinana, and at the Department of Planning and Urban Development, Albert Facey House, 469-489 Wellington Street, Perth, and will be available for inspection during office hours up to and including July 18, 1994.

Submissions on the scheme amendment should be made in writing on Form No. 4 and lodged with the undersigned on or before July 18, 1994.

This amendment is available for inspection in order to provide an opportunity for public comment and it should not be construed that final approval will be granted.

G. H. BRYANT, A/Town Clerk.

POLICE

PE401

PUBLIC AUCTION

Under the provisions of the Police Act 1892, unclaimed, found and stolen property will be sold by public auction at the Department of State Services, State Supply Disposal Centre, 21 Pilbara Street, Welshpool on Tuesday, 14 June 1994 at 9.00 am.

Auction to be conducted by Mr K. Treloar, Government Auctioneer.

B. BULL, Commissioner of Police.

PREMIER AND CABINET

PR401

APPOINTMENTS

It is hereby notified for public information that the Governor in Executive Council, under clause XVI of the Letters Patent relating to the Office of the Governor of Western Australia dated 14 February 1986, has appointed the Lieutenant-Governor, the Honourable David Kingsley Malcolm AC, to be deputy of the Governor and in that capacity to perform and exercise all the powers and functions of the Governor for the following periods (all dates inclusive)—

21 to 25 May 1994;

30 May to 5 June 1994; and

13 to 25 June 1994

M. C. WAUCHOPE, Chief Executive, Office of State Administration.

PR402

MINISTERIAL ACTING ARRANGEMENTS

It is hereby notified for public information that His Excellency the Governor has approved the following temporary allocation of portfolios during the absence from office of the Hon K. J. Minson, MLA at any time in the period 13 to 22 May 1994 inclusive—

Acting Minister for Disability Services-Hon R. K. Nicholls, MLA

Acting Minister for Environment-Hon G. D. Kierath, MLA

M. C. WAUCHOPE, Chief Executive.

PR403

MINISTERIAL ACTING ARRANGEMENTS

It is hereby notified for public information that His Excellency the Governor has approved the following temporary allocation of portfolios during the absence from office of the Hon. R. F. Court, MLA at any time in the period 11 to 29 May 1994 inclusive:--

Acting Premier	Hon. H. J. Cowan, MLA (11-14 and 25-29 May 1994)
Acting Premier	Hon. C. J. Barnett, MLA (15-24 May 1994)
Acting Treasurer; Minister for Tourism; Federal Affairs	Hon. C. J. Barnett, MLA (11-29 May 1994)
Acting Minister for Public Sector Management	Hon. S. G. E. Cash, MLC (11-29 May 1994)

M. C. WAUCHOPE, Chief Executive.

PR404

MINISTERIAL ACTING ARRANGEMENTS

It is hereby notified for public information that His Excellency the Governor has approved the following temporary allocation of portfolios during the absence from office of the Hon. G. M. Evans, MLC at any time in the period 11 to 31 May 1994 inclusive:---

Acting Minister for Finance; Racing & Gaming

Hon. S. G. E. Cash, MLC

M. C. WAUCHOPE, Chief Executive.

PR405

MINISTERIAL ACTING ARRANGEMENTS

It is hereby notified for public information that His Excellency the Governor has approved the following temporary allocation of portfolios during the absence from office of the Hon. P. D. Omodei, MLA at any time in the period 14 to 19 May 1994 inclusive:---

Acting Minister for Water Resources; Local Government

Hon. R. K. Nicholls, MLA

M. C. WAUCHOPE, Chief Executive.

TENDERS

ZT501

MARINE AND HARBOURS

Tenders

Contract No.	Project	Closing Date	Tender Document from
E132	Port of Perth Office Building	7 June 1994	Administrative Assistant, Coastal & Management Facilities

Tender documents are available from Monday 9 May, 1994 on payment of a non-refundable deposit of \$15.00.

M. J. PAUL, Coastal & Facilities Management.

PUBLIC NOTICES

ZZ201

TRUSTEES ACT 1962

NOTICE TO CREDITORS AND CLAIMANTS

John King of 21 Margaret Street, Waterman requires creditors and other persons having claims (to which Section 63 of the Trustees Act 1962 relates) in respect of the estate of the undermentioned deceased person to send particulars of their claims to him by the date stated hereunder, after which he may convey or distribute the assets having regard only to the claims of which he then has notice.

Lillis Mary Cross, late of 33 Sasse Avenue, Mount Hawthorn, Businesswoman died 13/3/94.

Last Day for Claims 30th June 1994.

ZZ202

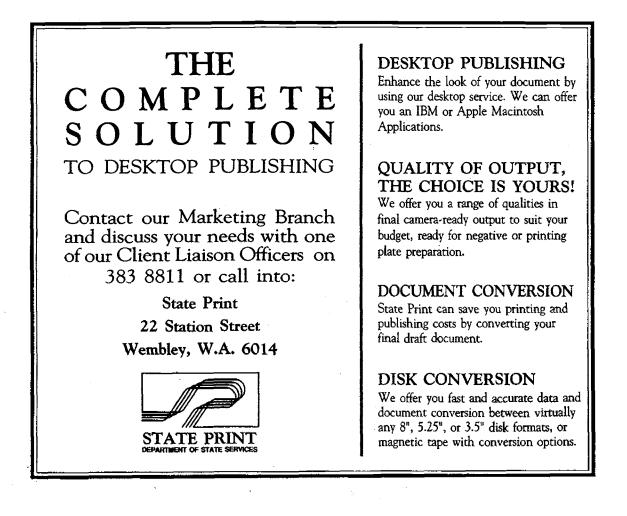
TRUSTEES ACT 1962


NOTICE TO CREDITORS AND CLAIMANTS

Ronald Edward Bertram of 42 Stewart Street, Scarborough requires creditors and other persons having claims (to which Section 63 of the Trustees Act 1962 relates) in respect of the estate of the undermentioned deceased person to send particulars of their claims to him by the date stated hereunder, after which he may convey or distribute the assets having regard only to the claims of which he then has notice.

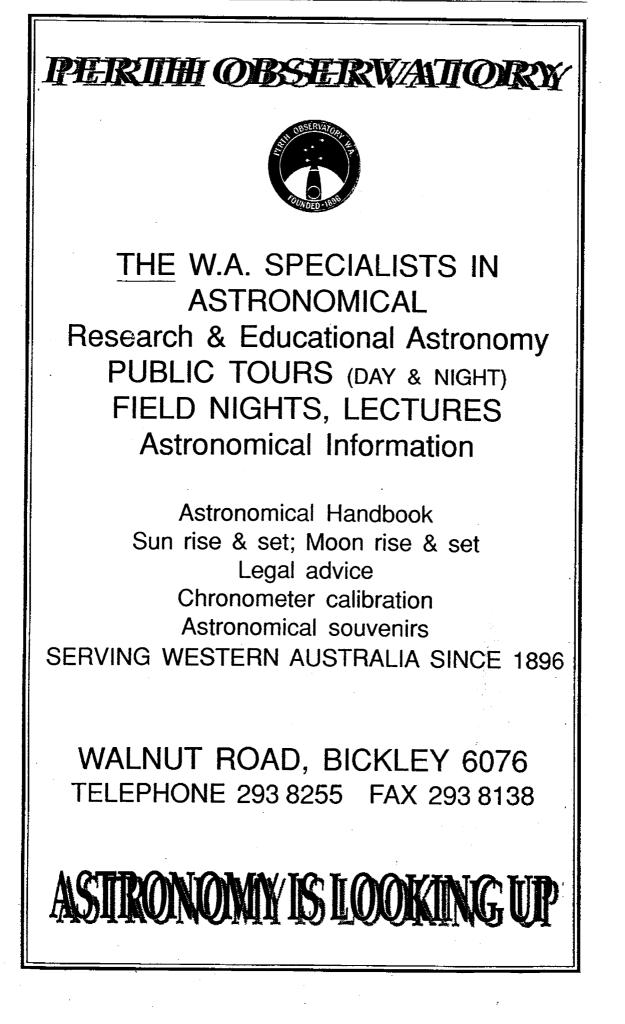
Dorothy May Cranstoun late of Maurice Zeffert Memorial Homes, Cresswell Road, Dianella, Widow, died 14/10/93.

Last Day for Claims 30th June 1994.





STATE PRINT DEPARTMENT OF STATE SERVICES





- COMPETITIVE RATES
- FAST EFFICIENT SERVICE

Telephone our Marketing section for a quote or advice on how to produce your next publication in the most efficient and economical way

WE KNOW YOU'LL BE IMPRESSED!



STATE PRINT DEPARTMENT OF STATE SERVICES.

STATION STREET, WEMBLEY 6014, PHONE 383 8811



STATE LAW PUBLISHER



INSTANT ACCESS TO W.A. STATUTES



WESTERN AUSTRALIA

ON-LINE COMPUTER ACCESS TO WESTERN AUSTRALIAN STATUTORY AND GOVERNMENT INFORMATION

"THE COMPLETE ON-LINE SOLUTION"

- Australian text retrieval software fully supported in WA including user training & Help Desk service
- Access to current legislation
- Simple, user friendly design, providing easy access by most hardware/software configurations
- Competitive \$1.95 per minute access charge

SUBSCRIBE TODAY	- CONTACT	STATE PRINT
-----------------	-----------	-------------

TEL: (09) 383 8821 Fax: (09) 382 1079 22 Station Street Wembley WA 6014

	ore about LAW-NET Western Australia! PLEASE rush me a LAW-NET
	prochure and APPLICATION and AGREEMENT FORM today!
Name:	
Organisation	•
Address:	
SEND TO:	REPLY PAID SERVICE 191
	Marketing Manager, LAW-NET Western Australia
	STATE PRINT, Department of State Services
	22 Station Street, WEMBLEY WA 6014

Reprinted under the Reprints Act 1984 as at 30 January 1992 WESTERN AUSTRALIA

WILDLIFE CONSERVATION REGULATIONS 1970 Including any amendments published since

*Prices:---

Counter Sales—\$5.00 Mailed plus postage on 107 grams

* Prices subject to change on addition of amendments.

NOW AVAILABLE !!

3¹/₂" DISK IN ASCII FORMAT

FREEDOM OF INFORMATION ACT 1992

*PRICE \$38.00 PLUS POSTAGE

ELECTRONIC VERSIONS OF LEGISLATION ARE SUBJECT TO COPYRIGHT

* Prices subject to change on addition of amendments.



CONTENTS

REGULATIONS, BY-LAWS, RULES, DETERMINATIONS, ORDERS

	Page
Fisheries Adjustment Schemes Amendment Regulations 1994	2070
Fisheries Amendment Regulations (No. 2) 1994	2071-2

GENERAL CONTENTS

Agriculture	Page 2066-70
Fisheries	2070-2
Health	2072
Industrial Relations	2073
Land Administration—	
General Information	2076-87
Orders in Council	2073-6
Local Government	2087-8
Occupational Health, Safety and Welfare	2088
Planning and Urban Development	2089-94
Police	2094
Premier and Cabinet	2094-5
Proclamations	2065-6
Public Notices—Deceased Persons Estates	2096
Tenders-Marine and Harbours	2095

ŝ,



GENERAL 17 MAY