

australian government AZZETE



PERTH, FRIDAY, 3 FEBRUARY 1995 No. 13

PUBLISHED BY AUTHORITY G. L. DUFFIELD, GOVERNMENT PRINTER AT 3,30 PM

Publishing Details

The Western Australian Government Gazette is published by State Law Publisher for the State of Western Australia on Tuesday and Friday of each week unless disrupted by Public Holidays or unforeseen circumstances (changes to this arrangement will be advertised beforehand on the inside cover).

Special Government Gazettes and Extraordinary Government Gazettes are published periodically, only the special gazettes are included in the subscription price.

The following guidelines should be followed to ensure publication in the Government Gazette.

- Material submitted to the Executive Council and which requires gazettal will require a copy of the signed Executive Council Minute Paper and in some cases the Parliamentary Counsel's Certificate.
- Copy should be received by the Manager, State Law Publisher no later than 3.00 p.m. on Wednesday (Friday edition) or 3.00 p.m. on Friday (Tuesday edition).
- Lengthy or complicated notices should be forwarded several days before advertised closing date for copy. This is to ensure inclusion in current edition. Failure to observe this request could result in the notice being held over until the following edition.
- Proofs will be supplied only when requested.
- No additions or amendments to material for publication will be accepted by telephone.

Send copy to:

The Manager, State Law Publisher Station Street, Wembley, 6014 Telephone: 383 8851 Fax: 383 8888

Advertisers should note:

- All Notices should be written in 'plain English'.
- Signatures (in particular) and proper names must be legible.
- All copy should be typed and double spaced.
- If it is necessary through isolation or urgency to communicate by
- facsimile, confirmation is not required by post. If original copy is forwarded later and published, the cost will be borne by the advertiser.
 - Documents not clearly prepared and in the required format for gazettal,
- will be returned to the sender unpublished.
- Late copy received at State Law Publisher will be placed in the following issue irrespective of any date/s mentioned in the copy.

IMPORTANT COPYRIGHT NOTICE

© State of Western Australia

This work is copyright. Apart from any use as permitted under the *Copyright Act 1968*, no part may be reproduced by any process without written permission from the Government Printer, State Law Publisher. Inquiries should be directed to the Manager, State Law Publisher, P.O. Box 38, Wembley, W.A. 6014.

Advertising Rates and Payments

Effective from 1 July 1994.

Deceased Estate notices, (per estate)—\$15.50

Real Estate and Business Agents and Finance Brokers Licences, (per notice)—\$36.00

Other Public Notices Section articles \$36.00 (except items of an exceptionally large nature, then arrangements will be made for invoicing).

All other Notices

Per Column Centimetre—\$7.10

Bulk Notices—\$132.00 per page

COUNTER SALES 1994-95		
(As from 1 July 1994)	_	
	\$	
Government Gazette—(General)	2.20	
Government Gazette—(Special)		
Up to 2 pages	2.20	
Over 2 pages	4.40	
Hansard	12.60	
Industrial Gazette	11.20	
Bound Volumes of Statutes	195.00	·

IMPORTANT NOTICE

Periodically notices are published indicating a variation in normal publishing arrangements:

- Easter or Christmas editions etc—these notices appear approximately 4 weeks prior to any change.
- Extraordinary gazettes not circulated to all subscribers these notices appear in the following general edition of the gazette.

In all cases notices are published on page 2 and readers are urged to check accordingly prior to contacting State Law Publisher.

G. L. DUFFIELD, Director.

PROCLAMATIONS

AA101

HOSPITALS AMENDMENT ACT 1994

PROCLAMATION

WESTERN AUSTRALIA
P. M. Jeffery,
Governor.
[L.S.]

By His Excellency Major General Philip Michael Jeffery, Officer of the Order of Australia, Military Cross, Governor of the State of Western Australia

I, the Governor, acting under section 2 of the Hospitals Amendment Act 1994 and with the advice and consent of the Executive Council, fix the day on which this proclamation is published in the Government Gazette as the day on which all the provisions of that Act, except the provisions in the Table to section 18 of that Act specified in the Schedule, come into operation.

Schedule

Item 8 and, in item 11, the following passage—

In section 80C (5), insert after "Incorporated" the following—

" or any other association, whether registered under this Act or not, approved by the Commission in relation to the application or claim in question ".

Given under my hand and the Public Seal of the State on 31 January 1995. By His Excellency's Command,

PETER FOSS, Minister for Health.

GOD SAVE THE QUEEN!

AA102

TRANSFER OF LAND ACT 1893

TRANSFER OF LAND (REVESTMENT)

PROCLAMATION

WESTERN AUSTRALIA
P. M. Jeffery.
Governor.
[L.S.]

By His Excellency Major General Philip Michael Jeffery, Officer of the Order of Australia, Military Cross, Governor of the State of Western Australia.

DOLA File 5735/950v12

Under Section 243 of the Transfer of Land Act 1893, I, the Governor acting with the advice and consent of the Executive Council, do hereby revest in Her Majesty as of her former estate, the land described in the Schedules to this Proclamation.

Given under my hand and the Seal of the State on 31 January 1995.

By His Excellency's Command,

GEORGE CASH, Minister for Lands.

GOD SAVE THE QUEEN!

Schedule I

DOLA File	Description of Land	Certificate o Volume	of Title Folio
2189/991	Portion of Ninghan Location 2940.	2009	833
2189/991	Portion of Ninghan Location 2936.	2008	571
3066/968	Portion of Melbourne Location 918 and being Lot 7 on Diagram 7915 (now Location 4148).	1026	303
2124/948	Avon Locations 10100, 10101 and 9302 (now portion of Location 27176).	1099	703
2968/962v2	Portion of East Location 1 (now portion of reserves 28807 and 27318).	1262	65
1291/99 3	Portion of Canning Location 13 and being Lot 513 on Diagram 80153 (now Location 3837).	1916	904
788/987	Portion of Avon Location 1953 and being Lot 58 on Plan 15579 (now Location 28923).	1737	987
2164/993	Portion of Cockburn Sound Location 552 and being Lot 212 on Plan 19238 (now Location 4101).	1987	426

DOLA File	Description of Land	Certificate o Volume	f Title Folio
2240/993	Portion of Swan Locations 1791 and 1796 being Lot 139 on Plan 19480 (now Location 12046).	1980	650
2544/993	Portion of Swan Location G and being Lot 1000 on Plan 16313 (now Location 12025).	1799	184
1187/993	Portion of Cockburn Sound Location 391 and being part of Lot 4 on Diagram 1757 (now Location 4107).	1051	741

Schedule II

2450/994	Portion of Canning Location 19 comprising the area of 306 square metres marked Pedestrian Accessway on Plan 11010 being portion of the land held in Certificate of Title Volume 1395 Folio 141.
1250/994	Portion of Perthshire Location Au comprising the area marked Pedestrian Accessway on Plan 11801 being the balance of the land held in Certificate of Title Volume 1453 Folio 460.
1894/994	Portion of Swan Location L comprising the area marked Pedestrian Accessway on Plan 12525 (adjoining lots 398 and 415) being portion of the land held in Certificate of Title Volume 1509 Folio 101.
1244/992	Portion of Plantagenet Location 44 comprising the area marked ROW on Diagram 50570 being the balance of the land held in Certificate of Title Volume 1443 Folio 259.
2229/994	Portion of Canning Location 16 comprising the area marked ROW on Diagram 63669 being the balance of the land held in Certificate of Title Volume 1330 Folio 963.
3261/968	Portion of Canning Location 32 and being Lot 23 on Diagram 36899 being portion of the land held in Certificate of Title Volume 1272 Folio 650 (now Location 2233).
1297/975	Portion of Dowerin Lot 186 and being Lot 18 on Diagram 36566 comprising portion of the land in Certificate of Title Volume 1155 Folio 861 (Now Lot 273).
1763/975	Portion of Canning Location 21 comprising the area marked Pedestrian Accessway on Plan 11011 (1) being portion of the land held in Certificate of Title Volume 1411 Folio 601.
2189/994	Portion of Swan Location 2894 comprising the area marked Pedestrian Accessway on Plan 11299 held in Certificate of Title Volume 1414 Folio 801.
2189/994	Portion of Swan Location 2894 comprising the area marked Pedestrian Accessway on Plan 10880 held in Certificate of Title Volume 1382 Folio 001.
2033/994	Portion of Swan Location 1370 comprising portion of the area marked PAW abutting Lots 334 and 335 only on Plan 19103, being portion of the land held in Certificate of Title Volume 1959 Folio 852.

AA103

NORTH WEST GAS DEVELOPMENT (WOODSIDE) AGREEMENT AMENDMENT ACT 1994

(No. 95 of 1994)

PROCLAMATION

WESTERN AUSTRALIA
P. M. Jeffery,
Governor.
[L.S.]

By His Excellency Major General Philip Michael Jeffery, Officer of the Order of Australia. Military Cross. Governor of the State of Western Australia.

I, the Governor, acting under section 2 of the North West Gas Development (Woodside) Agreement Amendment Act 1994, and with the advice and consent of the Executive Council, fix the day after the day on which this proclamation is published in the *Government Gazette* as the day on which that Act comes into operation.

Given under my hand and the Public Seal of the State on 31 January 1995. By His Excellency's Command,

COLIN BARNETT, Minister for Resources Development.

BUSH FIRES BOARD

BU401

BUSH FIRES ACT 1954

Shire of Gnowangerup

Bush Fires Board, Perth.

Correspondence No. S103.1

Pursuant to the powers contained in section 25B of the Bush Fires Act 1954, I hereby revoke the suspension relating to the burning of refuse at the Council's disposal site on Reserve 22741 Strathavon Road, as published in the *Government Gazette* on 8 November 1991.

HON. BOB WIESE, MLA, Minister for Emergency Services.

BU402

BUSH FIRES ACT 1954

Shire of Plantagenet

Bush Fires Board, Perth.

Correspondence No. S123.1

Pursuant to the powers contained in section 25B of the Bush Fires Act 1954, I hereby revoke the suspension relating to the burning of refuse at the Council's disposal site on Reserve 23969, Golf Links Road, Mt Barker, as published in the *Government Gazette* on 31 August 1990.

HON. BOB WIESE, MLA, Minister for Emergency Services.

BU403

BUSH FIRES ACT 1954

Shire of Wagin

Bush Fires Board, Perth.

Correspondence No. S62.1

Pursuant to the powers contained in section 25B of the Bush Fires Act 1954, I hereby revoke the suspension relating to the burning of refuse at the Council's disposal site on Wagin Lots 666, 667, 668 and 669, as published in the *Government Gazette* on 29 January 1993.

HON. BOB WIESE, MLA, Minister for Emergency Services.

FISHERIES

FI401

FISHERIES ACT 1905

ONSLOW PRAWN LIMITED ENTRY FISHERY AMENDMENT NOTICE 1995 Notice No. 692

FD 134/75.

Made by the Minister under section 32.

Citation

1. This notice may be cited as the Onslow Prawn Limited Entry Fishery Amendment Notice 1995.

Principal Notice

2. In this notice, the Onslow Prawn Limited Entry Fishery Notice 1991* is referred to as the principal notice

Schedule 4 amended

- 3. Schedule 4 to the principal notice is amended-
 - (a) in the item commencing "Area 1" by deleting "4 April" and substituting "2 April";
 - (b) in the item commencing "Area 2" by deleting "4 April" and substituting "2 April";
 - (c) in the item relating to the Fortescue West Nursery by deleting "1 August" and substituting "1 September"; and

- (d) in the item relating to the Fortescue West Nursery
 - (i) by deleting "1 March" and substituting "21 March"; and
 - (ii) by deleting "1 August" and substituting "1 September".

Schedule 5 amended

4. Schedule 5 to the principal notice is amended by deleting "15°38'" and substituting "21°38'".

Schedule 6 repealed and substituted

5. Schedule 6 to the principal notice is repealed and the following schedule substituted—

All the waters of the Indian Ocean bounded by a line drawn from latitude 21°38′ South and longitude 115°06′24″ East (Beadon Point) at 330°53′ true to the intersection of latitude 21°33′28″ South and longitude 115°3′42″ East; thence easterly to its intersection with the high water mark at the southern extremity of Direction Island, and then southerly to the high water mark at the Beadon Creek breakwater. ".

[*Published in the Gazette of 22 March 1991. For amendments to 16 January 1995, see Notice No. 519 published in the Gazette of 29 November 1991, Notice No. 529 published in the Gazette of 31 January 1992, erratum published in the Gazette of 7 January 1992, Notice No. 594 published in the Gazette of 26 March 1993 and Notice No. 644 published in the Gazette of 11 March 1994.]

Dated this 23rd day of January 1995.

MONTY HOUSE, Minister for Fisheries.

FI402

FISHERIES ACT 1905

PROHIBITION ON FISHING ("SANKO HARVEST" WRECK SITE) NOTICE 1995 Notice No. 693

FD 17/93.

Made by the Minister under section 9.

Citation

1. This notice may be cited as the Prohibition on Fishing ("Sanko Harvest" Wreck Site) Notice 1995.

Determination of position by reference to the Australian Geodetic Datum

2. (1) Where, for the purpose of this notice it is necessary to determine a position on the surface of the earth by geographical coordinates, that position shall be determined on the Australian Geodetic Datum which is defined by an ellipsoid having a semi-major axis (equatorial radius) of 6 378 160 metres and a flattening of 1/298.25 and fixed by the position of the origin being the Johnston Geodetic Station in the Northern Territory of Australia.

(2) The Johnston Geodetic Station referred to in subclause (1) shall be taken to be situated at 25°56′54.5515″ south latitude and 133°12′30.0771″ east longitude and to have a ground level elevation of 571.2 metres above the ellipsoid referred to in that subclause.

Prohibition on taking fish

3. A person shall not take, or attempt to take, any fish by any means from the waters of the Southern Ocean within 500 metres of the intersection of 34°07′22.98″ south latitude and 122° 04′56.34″ east longitude.

Dated this 23rd day of January 1995.

MONTY HOUSE, Minister for Fisheries.

FAIR TRADING

FT401

IN THE MATTER OF THE COMPANIES (CO-OPERATIVE) ACT 1943

(Section 296 Subsection (3))

Notice is hereby given that at the expiration of three months from the date hereof the name of the undermentioned Co-operative Companies will, unless cause is shown to the contrary, be struck off the register and the said Co-operative Companies will be dissolved.

C0819581L Milk Vendors Co-operative Ltd

C0170078A Perenjori District Farmers' Co-operative Company Ltd

C0350174B Newdegate Farmers' Co-operative Company Ltd

C1005552G Australian Lapin Co-operative Ltd

C0792631D Hills Fruit Growers Co-operative Ltd

Dated the Thirtieth day of January 1995.

R. MINEIF, A/Manager, Ministry of Fair Trading, Business Names Branch.

FT402

RETAIL TRADING HOURS ACT 1987

RETAIL TRADING HOURS (TOURISM PRECINCTS) EXEMPTION ORDER 1995

Made by the Minister for Fair Trading under section 5 of the Act.

Citation

1. This order may be cited as the Retail Trading Hours (Tourism Precincts) Exemption Order 1995.

Commencement

2. This order comes into operation on 5 February 1995.

Interpretation

- 3. In this order, unless the contrary intention appears
 - "Fremantle area" means the portion of the State delineated in black and bordered red on Department of Land Administration Miscellaneous Diagram No. 504 (a representation of which is reproduced in Schedule 1 and shaded grey);
 - "motor shop" means a general retail shop or portion of a general retail shop, as the case requires
 - in, on or from which motor vehicles are sold by way of retail sale; or
 - in, on or from which spare parts for motor vehicles are sold by way of retail sale in conjunction with the sale of motor vehicles;
 - "Perth area" means the portion of the State delineated in black and bordered red on Department of Land Administration Miscellaneous Diagram No. 503 (a representation of which is reproduced in Schedule 2 and shaded grey).

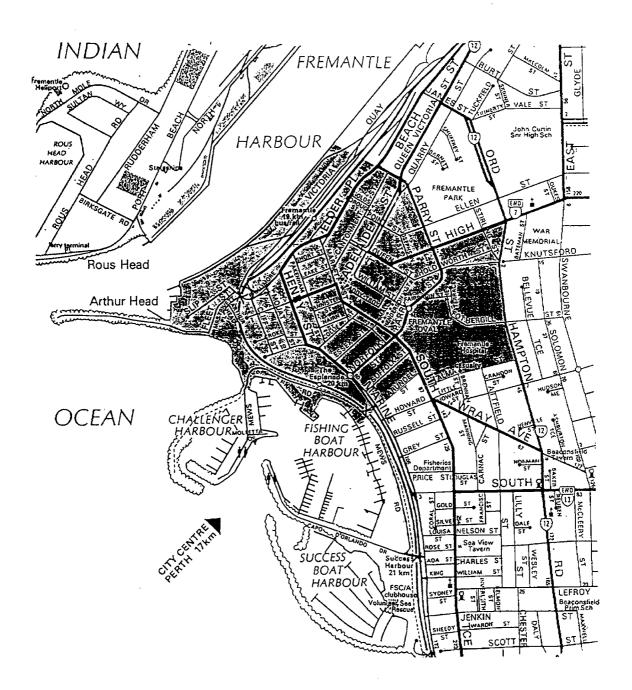
Retail trading hours - Fremantle area

- 4. General retail shops, other than motor shops, in the Fremantle area are exempted from section 12 (1) of the Act on the days specified in column 1 of the Table to this clause in each week on the condition that those general retail shops shall be closed
 - (a) on those days during the hours specified opposite and corresponding to those days in column 2 of the Table; and
 - (b) on Anzac Day, Good Friday and Christmas Day.

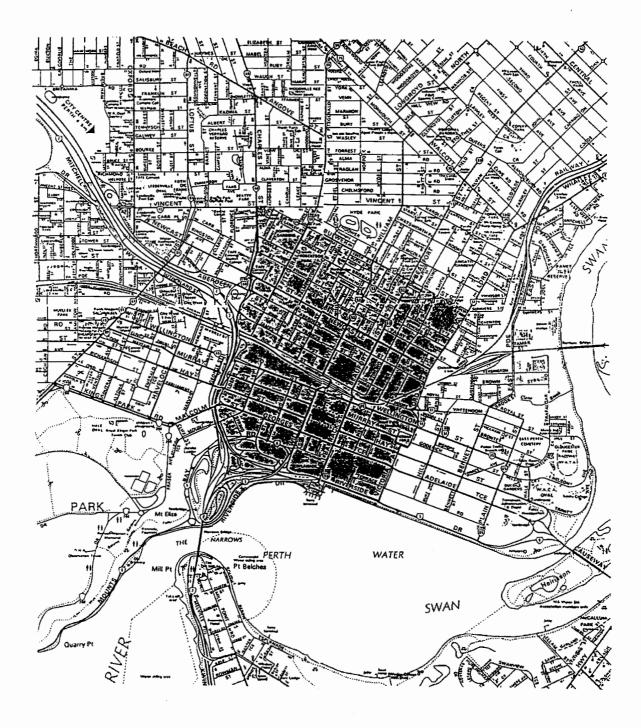
TABLE

Column 1	Column 2
Days	Hours of closing
Sunday	until 10 a.m. and from and after 4 p.m.
Monday, Tuesday, Wednesday	until 8 a.m. and from and after 7 p.m.
Thursday	until 8 a.m. and from and after 9 p.m.
Friday	until 8 a.m. and from and after 7 p.m.
Saturday	until 8 a.m. and from and after 5 p.m.

SCHEDULE 1 FREMANTLE AREA



SCHEDULE 2 PERTH AREA



Retail trading hours — Perth area

- 5. General retail shops in the Perth area, other than motor shops, are exempted from section 12 (1) of the Act on the days specified in column 1 of the Table to this clause in each week on the condition that those general retail shops shall be closed
 - (a) on those days during the hours specified opposite and corresponding to those days in column 2 of the Table; and
 - (b) on Anzac Day, Good Friday and Christmas Day.

TABLE

Column 1

Column 2

Days

Hours of closing

Sunday

until 12 p.m. and from and after 6 p.m.

Monday, Tuesday, Wednesday, until 8 a.m. and from and after 7 p.m.

Wednesday, Thursday

Friday

until 8 a.m. and from and after 9 p.m.

Saturday

until 8 a.m. and from and after 5 p.m.

PETER FOSS, Minister for Fair Trading.

FT403

RETAIL TRADING HOURS ACT 1987

RETAIL TRADING HOURS (PERTH) REVOCATION ORDER 1995

Made by the Minister for Fair Trading under section 12 (1b) of the Act.

Citation

1. This order may be cited as the Retail Trading Hours (Perth) Revocation Order 1995.

Commencement

2. This order comes into operation on 5 February 1995.

Revocation

- 3. The Retail Trading Hours (Perth) Order 1993* is revoked.
 - [* Published in Gazette of 12 November 1993 at p. 6130 and amended from time to time.]

FT404

RETAIL TRADING HOURS ACT 1987

RETAIL TRADING HOURS (MOTOR VEHICLE DEALERS) REVOCATION ORDER 1995

Made by the Minister for Fair Trading under section 5 of the Act.

Citation

1. This order may be cited as the Retail Trading Hours (Motor Vehicle Dealers) Revocation Order 1995.

Commencement

2. This order comes into operation on 5 February 1995.

Revocation

- 3. The Retail Trading Hours (Motor Vehicle Dealers) Exemption Order 1993* is revoked.
 - [* Published in Gazette of 21 January 1994 at p.150.]

PETER FOSS, Minister for Fair Trading.

HEALTH

HE101

CORRECTION

HEALTH ACT 1911

Health Department of WA, Perth, 31 January 1995.

HE403 Gazette No. 2 dated 10/1/95 should read-

The cancellation of the following person as an Environmental Health Officer is hereby notified.

Officer

Date Effective

Local Authority

Kyle Boardman

24 October 1994

City of Fremantle

BRIAN DEVINE, Delegate of Executive Director, Public Health.

HE301

POISONS ACT 1964

POISONS AMENDMENT REGULATIONS (NO. 9) 1994

Made by His Excellency the Governor in Executive Council.

Citation

1. These regulations may be cited as the Poisons Amendment Regulations (No. 9) 1994.

Principal regulations

- 2. In these regulations the Poisons Regulations 1965* are referred to as the principal regulations.
 - [* Reprinted as at 7 February 1993. For amendments to 13 December 1994 see 1993 Index to Legislation of Western Australia, Table 4, pp. 206-8, and Gazettes of 26 May, 24 June, and 2 and 16 September 1994.]

Regulation 51F repealed and a regulation substituted

- 3. Regulation 51F of the principal regulations is repealed and the following regulation substituted —
- "
 Treatment not to exceed 60 days unless authorized by Commissioner of Health
 - 51F. (1) A medical practitioner shall not write, issue or authorize a prescription or document or supply a drug of addiction for the treatment of a person, other than a drug addict, for a period in excess of 60 days, or for periods that in the aggregate over the preceding 12 months exceed 60 days, or for a course of treatment exceeding 60 days, unless he has first obtained written authorization to do so from the Commissioner of Health
 - (2) Where a medical practitioner has written, issued or authorized a prescription or document prescribing the use, sale or supply of a drug of addiction, for the treatment of a person other than a drug addict, or supplied a drug of addiction for the treatment of a person, other than a drug addict, for a period of 60 days, or for periods that in the aggregate over the preceding 12 months exceed 60 days, or for a course of treatment exceeding 60 days, the medical practitioner shall not thereafter write, issue or authorize a prescription or document prescribing the use, sale or supply of a drug of addiction in relation to that person or supply a drug of addiction in relation to that person unless—
 - (a) the medical practitioner has first obtained written authorization under this regulation to do so from the Commissioner of Health; or
 - (b) the Commissioner of Health has issued an authorization under this regulation to do so in relation to that person and the authorization is current.
 - (3) Notwithstanding any authorization referred to in subregulation (1) or (2) a medical practitioner shall not write, issue or authorize a prescription or document prescribing the use, sale or supply of methadone for the treatment of a person or supply methadone for the treatment of a person except for a person suffering from intractable pain arising from a condition of health other than addiction to drugs.
 - (4) In any authorization issued for the purposes of subregulation (1) or (2) given with respect to a particular person the Commissioner of Health may specify that any one or more of the conditions and restrictions set out below apply, namely—
 - (a) that the prescription be issued by or the treatment be administered by a specified medical practitioner;
 - (b) that only a specified drug of addiction be prescribed or used for treatment;
 - (c) that the type of the drug of addiction specified be of the type specified;
 - (d) that the amount to be prescribed or used for treatment shall not exceed the amount specified;
 - (e) that the amount to be prescribed or used on any one day shall not exceed the amount specified;
 - (f) that the concentration to be prescribed shall not exceed the concentration specified;
 - (g) that the intervals between the issue of prescriptions or the administration of the drug of addiction shall be such as are specified;
 - (h) that the prescription be supplied at the pharmacy specified;

- (i) that the amount dispensed on a single prescription not exceed such amount as is specified;
- (j) that the amount that may be supplied on any one day shall not exceed such amount as is specified.
- (5) An authorization issued for the purposes of subregulation (1) or (2) is valid for such period as is specified unless revoked by the Commissioner of Health before the expiration of that period.
- (6) A medical practitioner shall not write, issue or authorize a prescription or document prescribing the use, sale or supply of a drug of addiction or supply a drug of addiction otherwise than in accordance with such conditions and restrictions as are specified.
- (7) A pharmaceutical chemist shall not sell or supply a drug of addiction otherwise than in accordance with such conditions and restrictions as are specified pursuant to this regulation.
- (8) An authorization issued prior to 1 October 1980 is valid until revoked by the Commissioner of Health or until it expires whichever first occurs.
- (9) In this regulation "specified" means by the Commissioner of Health in an authorization issued by him under this regulation in relation to a person other than a drug addict.

Regulation 51G amended

- 4. Regulation 51G (3) of the principal regulations is amended
 - (a) in paragraph (c) by deleting "16" and substituting the following —

" 18 "; and

(b) in paragraph (g) by deleting "16" and substituting the following —

' 18 "

Appendix J amended

5. Appendix J to the principal regulations is amended by deleting "LOPERAMIDE, when included in the Third Schedule.".

By His Excellency's Command,

J. I. GILL, Clerk of the Council.

HE401

HEALTH ACT 1911

Health Department of WA, Perth, 31 January 1995.

226/94, Ex Co No. 0127

His Excellency the Governor in Executive Council has approved, pursuant to section 119 of the Health Act 1911, the setting apart by the Shire of Chittering of the following lands as sites for the deposit and disposal of refuse—

- (i) the portion of Swan Location 1372 and being part of Lot 101 on Diagram 48571, being the whole of the land contained in Certificate of Title Volume 1509 Folio 766; and
- (ii) the portion of Swan Location 1352 and being Lot 16 on Diagram 86166, being the whole of the land contained in Certificate of Title Volume 2006 Folio 225.

PETER J. BRENNAN, Commissioner of Health.

HE302

HEALTH ACT 1911

Town of Albany

Whereas under the provision of the Health Act 1911, a Local Authority may make or adopt by-laws and may alter, amend or repeal any by-laws so made or adopted. Now, therefore, the Town of Albany being a Local Authority within the meaning of the Act and having adopted the Model By-laws described as Series "A" as published in the Government Gazette of 17 July 1963, and as amended from time to time thereafter, hereby resolves and determines that the said Model By-law so amended and adopted shall be further amended as follows—

By-law 19 of Part 1 of the Model By-laws Series "A" is amended by deleting sub-bylaws (3) and (4) and substituting the following—

- "(3) A person wishing to deposit refuse on land set aside for such purpose by the Council shall, upon entry on the land and prior to depositing the refuse on the land, pay to the Council one or more of the fees specified in sub-bylaws (4); (5); (6) or (7).
- (4) (a) The fee payable for the deposit refuse from a vehicle, trailer or bulk bin with a maximum volume capacity of 4 cubic metres or less shall be the fees as determined by multiplying—
 - (i) the rate specified in Column 2 of Schedule 1 to this by-law that corresponds to the maximum volume capacity of the bulk bin containing the refuse as specified in Column 1 of that Schedule,
 - (ii) the charge specified in Column 2 of Schedule 2 to this by-law that corresponds to the type of refuse to be deposited as specified in Column 1 of that Schedule
 - (b) For the purpose of paragraph (a) the maximum volume capacity of a bulk bin shall be the maximum volume capacity as displayed on the outside of the bin in accordance with the provisions of sub-bylaw (8).
- (5) (a) The fee payable for the deposit of refuse from a vehicle with a payload of more than 4 tonnes shall be the fee as determined by multiplying—
 - (i) the actual payload of the vehicle
 - (ii) the charge specified in Column 2 of Schedule 2 to this by-law that corresponds to the type of refuse to be deposited as specified in Column 1 of that Schedule.
 - (b) For the purposes of paragraph (a) the actual payload of a vehicle will be determined in whole tonnes and where the payload of a vehicle incorporates part of a tonne that part shall be rounded to the next whole tonne.
- (6) Notwithstanding anything in sub-bylaws (4) and (5)-
 - (a) the fee payable for the deposit and burial of asbestos shall be \$20.00 for each cubic metre, or part thereof, deposited; and
 - (b) the fee payable for the deposit of tyres at the Hanrahan Road Refuse Site shall be—
 - (i) \$1.00 for each car tyre deposited;
 - (ii) \$3.00 for each truck tyre deposited; and
 - (iii) \$5.00 for each tractor tyre deposited.
- (7) The minimum fee that shall be paid for any deposit of refuse shall be \$2.00.
- (8) For the purpose of sub-bylaw (4), a bulk bin shall have displayed on the outside of the bin, in lettering of a minimum height of 250mm, the maximum volume capacity of the bin.
- (9) The Council may, at its discretion, refuse the deposit of recyclable material on the Hanrahan Road Refuse Site.

Schedule 1

Column 1	[Bylaws 19(4) and (5)] Column 2
Maximum Volume Capacity	
of Vehicle; Trailer of Bulk Bin	Rate
Less than 0.5 cubic metres	0.5
0.5 cubic metres but less than 1 cubic metre	1
1 cubic metre but less than 2 cubic metres	2
2 cubic metres but less than 3 cubic metres	3
3 cubic metres to 4 cubic metres	4

Schedule 2

Column 1	(Bylaws 19(4) and (5) Column 2	
Type of Refuse	Charge	
Household/Putrescible	\$4.00	
Building Material	\$4.00	
Industrial/Commercial	\$4.00	
Compacted	\$5.00	
Green Waste	\$2.00	
Clean Fill	\$2.00	
Algae	No Charge	

Passed by resolution at a meeting of the Town of Albany Council held on the 25th day of October 1994.

Dated 3 November 1994.

A. G. KNIGHT, Mayor.

M. A. JORGENSEN, General Manager/Town Clerk.

Confirmed:

P. PSAILA-SAVONA, Delegate of Executive Director of Public Health.

Approved by His Excellency the Governor, in Executive Council, 31 January 1995.

G. I. GILL, Clerk of the Council.

HE402

HEALTH ACT 1911

Health Department of WA, Perth, 31 January 1995.

248/94, Ex Co No. 0128

His Excellency the Governor in Executive Council has approved, pursuant to section 119 of the Health Act 1911, the setting apart by the Shire of Exmouth of the following land as a site for the deposit and disposal of refuse—

the portion of Reserve No. 43252 comprising Lyndon Location 219, with an area of 28.3559 hectares, on Land Administration Diagram 91996.

PETER J. BRENNAN, Commissioner of Health.

HE403

PSYCHOLOGISTS REGISTRATION ACT 1976PSYCHOLOGISTS BOARD APPOINTMENTS INSTRUMENT 1995

Made by His Excellency the Governor in Executive Council.

Citation

1. This instrument may be cited as the Psychologists Board Appointments Instrument 1995.

Appointment

2. Under section 9 subsection (1)(c) Barry White is appointed to be a member of the Psychologists Board for the period ending 20 April 1996.

By His Excellency's Command,

J. I. GILL, Clerk of the Council.

HE404

OPTOMETRISTS ACT 1940

OPTOMETRISTS REGISTRATION BOARD APPOINTMENTS INSTRUMENT (No. 2) 1994

Made by His Excellency the Governor in Executive Council.

Citation

1. This instrument may be cited as the Optometrists Registration Board Appointments Instrument (No. 2) 1994.

Appointment

2. Under section 5 subsection (3)(d) Douglas B. Starling is appointed to be a member of the Optometrists Registration Board for the period ending 30 November 1996.

By His Excellency's Command,

J. I. GILL, Clerk of the Council.

HE405

HEALTH ACT 1911

Health Department of WA, Perth, 31 January 1995.

The appointment of the following persons as Environmental Health Officers is approved.

Officer	Date Effective	Local Authority
Tamara Anne Callow	28 November 1994	City of Rockingham
Gordon William Tester	31 January 1995	Shire of Moora
Heather Booker	4 January 1995 to 31 January 1995	City of Mandurah
Piotr John Zenni	17 October 1994	Shire of Jerramungup
Daniel John Bolton	4 January 1995	City of Fremantle
Malcolm John Osborne	9 January 1995	Shire of Katanning
John McCleary	9 January 1995 to 27 January 1995	City of Subiaco
Trevor Messenger	3 January 1995	City of Bayswater
Nicholas Che-Hang Lee	16 January 1995 to 12 May 1995	Town of Port Hedland
Craig Daniel Willis	16 January 1995	City of Nedlands
Keith William Cleverly	18 January 1995 to 31 January 1995	Shire of Merredin

The cancellation of the following person as an Environmental Health Officer is hereby notified.

Officer	Date Effective	Local Authority
David Shimmin	10 February 1995	Shire of Moora
Timothy Nigel Jeffries	17 October 1995	Shire of Jerramungup
Daniel Bolton	23 December 1994	City of Bayswater

Homeswest

HM401

HOUSING ACT 1980

in accordance with section 40 of the Housing Act 1980, and as determined by the Honourable Minister for Housing, the maximum value of the house and land and the maximum loan advanced to a person under the State Housing Commissions' Real Start Loan scheme shall not exceed the amounts shown below—

To Buy or Build Privately

Area	Maximum House and Land Limit	Maximum Loan Advance Limit
Metropolitan	\$ 110 000	\$80 000
Country South of 26th Parallel	\$100 000	\$80 000
Kalgoorlie/Boulder and Esperance	\$110 000	\$80 000
North of 26th Parallel, Northwest and Eastern Division	\$135 000	\$80 000
Kimberley	\$150 000	\$80 000

This is effective from 30 December 1994.

JOHN COLES, A/Executive Director.

HERITAGE COUNCIL OF W.A.

HR301

HERITAGE OF WESTERN AUSTRALIA ACT 1990

HERITAGE OF WESTERN AUSTRALIA AMENDMENT REGULATIONS 1994

Made by His Excellency the Governor in Executive Council.

Citation

1. These regulations may be cited as the Heritage of Western Australia Amendment Regulations 1994.

Form 1 repealed and a form substituted

2. Form 1 in the Schedule to the Heritage of Western Australia Regulations 1991* is repealed and the following form substituted —

Form 1

(Part 5, Division 2)
REGISTER OF HERITAGE PLACES
INTERIM/PERMANENT* ENTRY

1.	No	
2 .	Name	
3.	Location	

[* Published in the Gazette of 22 February 1991 at page 883.]

By His Excellency's Command,

Delete where inapplicable.

M. C. WAUCHOPE, Clerk of the Council.

JUSTICE

JM401

JUSTICES ACT 1902

It is hereby notified for public information that His Excellency the Governor in Executive Council has approved of the following appointments to the Office of Justice of the Peace for the State of Western Australia—

John Edward Patrick Hogan of 31 Mildura Street, Norseman

Ronald Peter Loughton of corner of Great Northern Highway and Kalannie Road, Dalwallinu and Lot 11 Kalannie Road, Dalwallinu

Christopher Millard Wright of 21 McDaniel Road, Broome

Approved the appointment of Kevin Lloyd Dann of 6A Piggott Way, Broome to the Office of Justice of the Peace for the Broome Magisterial District.

RICHARD FOSTER, Executive Director, Courts Development and Management.

LAND ADMINISTRATION

LA101

CORRECTION

DOLA File 8310/898.

In the notice at page 5834 of the Government Gazette dated 18 November 1994 in respect to Reserve 6058, the reference to "Swan Location 145" is amended to read "Wanneroo Lot 145".

A. A. SKINNER, Chief Executive .

LA201

LAND ACT 1933

ORDERS IN COUNCIL

(Revocations of Vestings)

By the direction of His Excellency the Governor under Section 34B(1), the following Orders in Council and associated Vestings Orders are revoked.

DOLA File 3621/915.

Order in Council gazetted on 16 November 1984 vesting Reserve No 865 (Nannup Lot 107) in the Shire of Nannup for the designated purpose of "Recreation and Tourist Information Centre".

DOLA File 2383/992.

Order in Council Gazetted on 11 January 1907 vesting Reserve No. 10638 (Victoria District) in the Minister for Works for "Water Supply".

Local Authority—Shire of Mingenew.

DOLA File 10104/906.

Order in Council gazetted on 20 December 1985 vesting Reserve No. 20939 (Narrogin Lots 1133, 1560 and 1594) in the Town of Narrogin for the designated purpose of "Parkland and Recreation".

DOLA File 4371/950.

Order in Council 28 September 1951 vesting Reserve No. 23294 (Mount Barker Lot 400) in the Minister for Education for the designated purpose of "Junior Farmers Club".

Local Authority-Shire of Plantagenet.

DOLA File 3317/963.

Order in Council gazetted on 19 November 1965 vesting Reserve No. 27515 (Swan Location 7865) in the Shire of Perth for the designated purpose of "Recreation".

Local Authority-City of Stirling.

DOLA File 4291/965.

Order in Council gazetted on 1 September 1972 vesting Reserve No 28327 (at Kwinana) in the Shire of Kwinana for the designated purpose of "Recreation (Basketball Courts)".

DOLA File 2766/976.

Order in Council gazetted on 7 September 1990 vesting Reserve No. 34305 (Broome Lots 1201, 1212 and 2628) in the Shire of Broome for the designated purpose of "Drain".

DOLA File 557/980.

Order in Council gazetted on 29 August 1980 vesting Reserve No. 36797 (Kwinana Lot C692) in the Town of Kwinana for the designated purpose of "Recreation".

DOLA File 1145/985.

Order in Council 22 November 1985 vesting Reserve No. 39305 (Wittenoom Lot 397) in the Western Australian Tourism Commission for "Tourist Purposes".

Local Authority—Shire of Ashburton.

DOLA File 418/989

Order in Council gazetted on 23 June 1989 vesting Reserve No. 41007 (Cockburn Sound Location 2994) in the City of Cockburn for the designated purpose of "Child Care and Family Centre".

DOLA File 2577/962.

Order in Council 3 July 1964 vesting Reserve No. 27220 (Doodlakine Lots 136 and 149) in the Minister for Native Welfare for the designated purpose of "Native Housing".

Local Authority-Shire of Kellerberrin.

M. C. WAUCHOPE, Clerk of the Council.

LA202

LAND ACT 1933

ORDERS IN COUNCIL

(Vesting of Reserves)

By the direction of His Excellency the Governor under Section 33 (2), the following reserves have been vested.

DOLA File 3621/915.

Reserve No. 865 (Nannup Lot 309) vest in the Shire of Nannup for the designated purpose of "Recreation and Tourist Information Centre" with power, subject to the approval in writing of the Minister for Lands to each and every lease or assignment of lease being first obtained, to lease the whole or any portion thereof for any term not exceeding twenty one (21) years from the date of the lease.

DOLA File 1017/929.

Reserve No. 20333 (Nannup Lot 308) vested in the Shire of Nannup for the designated purpose of "Parkland, Camping and Caravan Park" with power, subject to the approval in writing of the Minister for Lands to each and every lease or assignment of lease being first obtained, to lease the whole or any portion thereof for any term not exceeding twenty one (21) years from the date of the lease.

DOLA File 10104/906.

Reserve No. 20939 (Narrogin Lots 1133, 1560 and 1594) vested in the Town of Narrogin for the designated purpose of "Parkland and Recreation" with power, subject to the approval in writing of the Minister for Lands to each and every lease or assignment of lease being first obtained, to lease the whole or any portion thereof for any term not exceeding twenty one (21) years from the date of the lease.

DOLA File 2766/976.

Reserve No. 34305 (Broome Lots 1201, 1212 and 2628) vested in the Shire of Broome for the designated purpose of "Drainage and Parking" with power, subject to the approval in writing of the Minister for Lands to each and every lease or assignment of lease being first obtained, to lease the whole or any portion thereof for any term not exceeding twenty one (21) years from the date of the lease.

DOLA File 418/989.

Reserve No. 41007 (Cockburn Sound Location 2994) vested in the City of Cockburn for the designated purpose of "Child Care and Family Centre" with power, subject to the approval in writing of the Minister for Lands to each and every lease or assignment of lease being first obtained, to lease the whole or any portion thereof for any term not exceeding twenty one (21) years from the date of the lease.

DOLA File 604/992.

Reserve No. 43268 (Sussex Location 4981) vested in the Shire of Augusta-Margaret River for the designated purpose of "Foreshore Protection and Recreation" with power, subject to the approval in writing of the Minister for Lands to each and every lease or assignment of lease being first obtained, to lease the whole or any portion thereof for any term not exceeding twenty one (21) years from the date of the lease.

DOLA File 2144/994.

Reserve No. 43270 (Cockburn Sound Location 4104) vested in the City of Rockingham for the designated purpose of "Family Centre" with power, subject to the approval in writing of the Minister for Lands to each and every lease or assignment of lease being first obtained, to lease the whole or any portion thereof for any term not exceeding twenty one (21) years from the date of the lease.

DOLA File 8310/898.

Reserve No. 6058 (Wanneroo Lot 145) vested in the Executive Director of the Department of Conservation and Land Management for the designated purpose of "Government Requirements".

Local Authority-City of Wanneroo.

DOLA File 2383/992.

Reserve No. 10638 (Victoria Location 11981) vested in the Shire of Mingenew for "Water and Agricultural Purposes" with power, subject to the approval in writing of the Minister for Lands to each and every lease or assignment of lease being first obtained, to lease the whole or any portion thereof for any term not exceeding twenty one (21) years from the date of the lease.

DOLA File 2631/929.

Reserve No. 20457 (Cockburn Sound Location 810) vested in the City of Melville for the designated purpose of "Drainage".

DOLA File 2465/964

Reserve No. 27730 (Canning Location 1978) vested in the Shire of Kalamunda for the designated purpose of "Public Recreation."

DOLA File 1372/991.

Reserve No. 41761 (Cockburn Sound Location 3069) vested in the City of Melville for the designated purpose of "Recreation and Wetlands".

DOLA File 2240/993.

Reserve No. 43261 (Swan Location 12046) vested in the City of Wanneroo for the designated purpose of "Drainage".

DOLA File 2544/993.

Reserve No. 43263 (Swan Location 12025) vested in the City of Wanneroo for the designated purpose of "Drainage".

DOLA File 2164/993

Reserve No. 43264 (Cockburn Sound Location 4101) vested in the Water Authority of Western Australia for the designated purpose of "Sewage Pumping Station".

Local Authority-City of Cockburn.

DOLA File 790/992

Reserve No. 42257 (Canning Locations 3795 and 3796) vested in the City of Melville for the designated purpose of "Public Recreation".

LA401

EAST PERTH REDEVELOPMENT ACT 1991 LOCAL GOVERNMENT ACT 1960

DECLARATION OF CLOSURE OF STREETS

Made by the Minister for Lands Under Section 288A

At the request of the East Perth Redevelopment Authority and the Local Government nominated, the Streets described in the Notice are now declared to be closed.

NOTICE

City of Perth (DOLA File No. 481/993; Closure No. P813).

- (a) All those portions of Plain, Princess and Jewell Streets shown bordered blue on DOLA Crown Survey Plan 18585.
- (b) All those portions of Plain, Jewell, Brook and Glyde Streets now comprised in Perth Lot 1063 shown bordered green on DOLA Crown Survey Plan 18585.
- (c) All that portion of Henry Street shown bordered blue on DOLA Crown Survey Diagram 91989. Public Plan: BG34 (2) 14.25 (Perth).

A. A. SKINNER, Chief Executive, Department of Land Administration.

LA402

LOCAL GOVERNMENT ACT 1960

DECLARATION OF CLOSURE OF STREETS

Made by the Minister for Lands Under Section 288A

At the request of the local governments nominated, the streets described in the Schedule are now declared to be closed.

SCHEDULE

- City of Gosnells (DOLA File No. 1692/994; Closure No. G802).
 All that portion of the truncation of McLean Road now comprised in the land the subject of Office of Titles Diagram 87655.
 Public Plan: BG34(2) 17.11 (Perth).
- Shire of Donnybrook-Balingup (DOLA File No. 480/963; Closure No. D774).
 All that portion of Southampton Road (Road No. 1011) shown bordered blue on DOLA Crown Survey Diagram 91754.
 Public Plan: Balingup N.E. (25); BG29(2) 22.21 (Balingup).
- Shire of Victoria Plains (DOLA File No. 4422/927 V2; Closure No. V118).
 All that portion of Bin Road (Road No. 18388) now comprised in Melbourne Location 4146 shown bordered red on DOLA Crown Survey Diagram 90788.
 Public Plan: Calingiri Townsite.

A. A. SKINNER, Chief Executive, Department of Land Administration.

LA403

in favour of the WA Baptist Hospital

and Homes Trust Inc

LAND ACT 1933

DECLARATION THAT PART 1A DOES NOT APPLY

I declare under Section 27H of the Land Act 1933 that Part 1A of the Act does not apply to the following proposals affecting the land specified.

Proposal	Land	DOLA File
Reservation for "Government Requirements (Main Roads Department)"	Canning Loc 3854	01692-1971-01RO
Reservation for "Road Purposes" with vesting in the Commissioner of Main Roads	Canning Loc 3853	03106-1977-01RO
To release the subject land for "Light Industry"	Norseman (as bordered green on Page 381) Lot 1795, 1796	01481-1979-02RO
To issue a reserve for a "Heritage Site" with vesting in the Shire of Corrigin	Avon (being vacant Crown land coloured pink at Page 19) Loc 23987	00020-1927-01RO
Reservation for "Aged Persons Homes" and the issue of a Crown Grant in Trust	Byford Lot 108	02181-1981-02RO

352	GOVER	NMENT GAZETTE, WA	[3 February 1995
Proposal Reservation for "Use and Requi of the Shire of Menzies" and dis Section 29(2).		Land Kookynie Lot 28, 29	DOLA File 11401-1901-01RO
Reservation of the said land for purpose of "Camping" with vest the Shire of Halls Creek		Portion of "Common" Reserve 23136 vested in the Shire of Halls Creek and Vacant Crown Land as bordered red at page 86 and designated	01950-1993-01RO
Vesting of Reserve 35694 in Agr Protection Board of Western Au with the amended purpose "Dep	stralia	Bulara Locations 138 and 139 Victoria (South of Geraldton) Loc 11329	04800-1954-01RO
Sale—Sections 118A(2) and 118		All that portion of the closed road within the boundaries of Lot 14 of Office of Titles Plan 19353 (near Mundijong)	00437-1994-01RO
Sale—Section 118A(3)		All that portion of the truncation of McLean Road now comprised in the land the subject of Office of Titles Diagram 87655 (Canning Vale)	01692-1994-01RO
Sale—Section 118A(3) and Ease Section 134B	ement	All that portion of Harvey Street (Road No. 10219) shown bordered blue on DOLA Crown Survey Diagram 90750 (Harvey)	02273-1991-01RO
Sale—Section 118A(3)		All those portions of James Street (Road No. 13215) shown coloured green on the Schedules at pages 91, 92 and 93 (Esperance) Portion of closed road comprising 808m2 and shown coloured blue on DOLA Crown Survey Plan 17275	01547-1993-01RO
Sale—Section 118A(2)		Portion of closed road comprising 808m ² and shown coloured blue on DOLA Crown Survey Plan 17275	02511-1911-02RO
Reservation—"Railway Purpose	s"	All that portion of Bin Road (Road No. 18388) now comprised in Melbourne Location 4146 shown bordered red on DOLA Crown Survey Diagram 90788 (Calingiri)	04422-1927-02RO
Sale Section 118CA of the Land	Act	Portion of Swan location adj lots 125/6 Grebe Street, Stirling	02592-1979-01RO
Freehold (Section 45B)		Collie Lot 2744 (Licence 345B/1501)	01033-1986-01RO
Freehold (Section 45B)	•	Tom Price Lot 40 (Licence 345B/1614)	02813-1987-01RO
Freehold (Section 117AA)	•	Kalgoorlie Lot 3225 (Lease 3117/2517)	01998-1938-01RO
Freehold (Section 117AA)		Boulder Lot 3035 (Lease 3117/4019)	01223-1954-01RO
Freehold (Section 117AA)		Boulder Lot 3152 (Lease 3117/4075)	02989-1957-01RO
Freehold (Section 38)		Broome Lot 2461 (Licence 338/20462)	02323-1994-01RO
Freehold (Section 38)		Broome Lot 2555 (Licence 338/20465)	04218-1989-01RO
Freehold (Section 38)		Broome Lot 2509 (Licence 338/20457)	02671-1989-01RO
Freehold (Section 38)		Kalbarri Lot 672 (Licence 338/20471)	02837-1990-01RO

Proposal	Land	DOLA File
Freehold (Section 45B)	Hopetoun Lot 494 (Licence 34B/668)	01628-1979-01RO
Freehold (Section 45B)	Kununurra Lot 1658 (Licence 345B/2256)	00983-1994-01RO
Freehold (Section 45B)	Kununurra Lot 1656 (Licence 345B/2204)	00981-1994-01RO
Sale—Section 118CA	Portion of Reserve No. 34815 ("Recreation") on Diagram 91832	133 96 -1911-01RO
Sale—Section 118A(3) and 118D	All that portion of Southampton Road (Road No. 1011) shown bordered blue on DOLA Crown Survey Diagram 91754 (Balingup)	00480-1963-01RO

GEORGE CASH, Minister of Lands.

LA404

TRANSFER OF LAND ACT 1893

Department of Land Administration, Perth.

DOLA File 1102/993.

His Excellency the Governor in Executive Council has been pleased to cancel the appointments under Section 8 of the "Transfer of Land Act 1893" of Edric Ray Spurling, Herbert John Trigwell, Keith Gillon Abbott, Thomas Conway McDonough, Alfred Kevin Caporn, Reginald Desmond Davies, Cyril Raymond Davies, Charles James Rowling, John Loyal Jamieson, Brian Hanley Cook, Cecil Thomas Bogg, Arthur Rayner Gleeson, Barry Robert Murphy, Arthur Charles Towers, Robert George Esser, Keith Andrew Davis, Constantine Nicholas Kikeros, John Kubiak and Daryl Ray Anderson as Assistant Registrars of Titles.

A. A. SKINNER, Chief Executive.

LA701

LAND ACT 1933 RESERVATION NOTICES

Made by His Excellency the Governor under Section 29.

The Crown Lands described below have been set apart as public reserves.

DOLA File 2240/993.

Reserve No. 43261 comprising Swan Location 12046 (formerly Lot 139 on Plan 19480) with an area of 2438 square metres for the designated purpose of "Drainage" Section 20A.

Public Plan: BG35 (2) 10.07. Belgrade Road.

Local Authority—City of Wanneroo.

DOLA File 2544/993.

Reserve No. 43263 comprising Swan Location 12025 (formerly Lot 1000 on Plan 16313) with an area of 930 square metres for the designated purpose of "Drainage" Section 20A.

Public Plan: BG34 (2) 13.39. Off Highview Street.

Local Authority—City of Wanneroo.

DOLA File 2164/993.

Reserve No. 43264 comprising Cockburn Sound Location 4101 (formerly Lot 212 on Plan 19238) with an area of 406 square metres for the designated purpose of "Sewage Pumping Station" Section 20A.

Public Plan: BG34 (2) 11.09. Constitution Gardens.

Local Authority—City of Cockburn.

DOLA File 604/992.

Reserve No. 43268 comprising Sussex Location 4981 with an area of 6.8100 hectares on Land Administration Plan 18537 for the designated purpose of "Foreshore Protection and Recreation".

Public Plan: BF29 (10) 1.1 & 2.1, BF28 (2) 5.40. Margaret River foreshore.

Local Authority—Shire of Augusta-Margaret River.

DOLA File 2144/994.

Reserve No. 43270 comprising Cockburn Sound Location 4104 with an area of 3761 square metres on Land Administration Diagram 91940 for the designated purpose of "Family Centre".

Public Plan: BG33 (2) 07.24. Rand Street.

Local Authority—City of Rockingham.

DOLA File 2639/991.

Reserve No. 43274 comprising Leeman Lot 548 with an area of 747 square metres on Land Administration Plan 15429 for the designated purpose of "Use and Requirements of the Government Employees Housing Authority".

Public Plan: BE40 (2) 39.07.

Local Authority-Shire of Coorow.

DOLA File 2377/994.

Reserve No. 43286 comprising Williams Location 15841 with an area of 63.7241 hectares on Land Administration Reserve Diagram 1292 for the designated purpose of "Conservation of Flora and Fauna".

Public Plan: Kukerin SW (25). Rifle Range Road.

Local Authority-Shire of Dumbleyung.

Reserve 43286 is automatically vested in the National Parks and Nature Conservation Authority pursuant to Section 7 of CALM Act 1984.

A. A. SKINNER, Chief Executive.

LA801

LAND ACT 1933 AMENDMENT OF RESERVES

Made by His Excellency the Governor under section 37.

The following reserves have been amended.

DOLA File 3621/915.

Reserve No. 865 (at Nannup) "Recreation and Tourist Information Centre" to comprise Lot 309 as surveyed on Land Administration Diagram 88339 in lieu of Lot 107 and of its area being reduced to 3986 square metres accordingly.

Public Plan: BG28 (2) 09.40. Brockman Street. Local Authority-Shire of Nannup.

DOLA File 2383/992.

Reserve No. 10638 (Victoria District) "Water Supply" to comprise Location 11981 as surveyed on Land Administration Diagram 91407 and of its ares being increased (recalculated) to 18.2111 hectares accordingly.

Public Plan: Wongoondy (25) SW and SE. Off Depot Hill Road. Local Authority—Shire of Mingenew. DOLA File 13983/911.

Reserve No. 14431 (Ninghan District) "Water" to comprise Location 4310 on Land Administration Plan 18620 and of its area being reduced to 2847 square metres accordingly.

Public Plan: BK42 (10) 10.11. Great Northern Road. Local Authority-Shire of Yalgoo.

DOLA File 1418/990.

Reserve No. 14972 (Ninghan Location 4245) "Water Supply" to exclude those portions now comprised in Location 4317 and portion of the road as shown coloured dark brown on Land Administration Plan 18620 and of its area being reduced to 33.5983 hectares accordingly.

Public Plan: BK42 (10) 10.11. Great Northern Road. Local Authority-Shire of Yalgoo.

DOLA File 6335/919 v3.

Reserve No. 17336 (Ninghan Location 660) "Common" to exclude those portions now comprised in Location 4317 and portion of the road as shown coloured dark brown on Land Administration Plan 18620 and of its area being reduced to 3759.0386 hectares accordingly.

Public Plan: BK42 (10) 10.11. Great Northern Road. Local Authority—Shire of Yalgoo.

DOLA File 1017/929.

Reserve No. 20333 (at Nannup) "Government Requirements (Forests Department)" to comprise Lot 308 on Land Administration Diagram 88339 in lieu of lots 215, 219 and 257 and of its area being increased to 2.1987 hectares accordingly.

Public Plan: BG28 (2) 09.40. Brockman Street. Local Authority—Shire of Nannup.

DOLA File 3241/982.

Reserve No. 38418 (Cockburn Sound Locations 2740 and 3099) "Public Recreation" to exclude that portion of Location 2740 now comprised in Location 4104 as surveyed on Land Administration Diagram 91940 and of its area being reduced to 8.2383 hectares accordingly.

Public Plan: BG33 (2) 07.24Rand Avenue. Local Authority—City of Rockingham.

DOLA File 3282/980.

Reserve No. 42284 (Williams District) "Gravel" to comprise Location 15842 as shown delineated and bordered red on Land Administration Reserve Diagram 1291 in lieu of Locations 15818 and 15819 and of its area being reduced to 19.8349 hectares accordingly.

Public Plan: Kukerin SW (25). Rifle Range Road. Local Authority-Shire of Dumbleyung.

DOLA File 515/993.

Reserve No. 42488 (Bruce Rock Lots 58, 59, 60, 125, 126, 187, 192, 193, 201, 202, 203, 234, 259, 326, 355, 367, 375, 409, 410, 411, 412, 414, 417, 418, 424, 425 and 464) "Use and Requirements of the Shire of Bruce Rock" to exclude Lots 58, 59, 60, 201, 202, 355, 414 and 418 and of its area being reduced to 1.9436 hectares accordingly.

Public Plan-Bruce Rock Townsite. Local Authority-Shire of Bruce Rock.

A. A. SKINNER, Chief Executive.

LA901

LAND ACT 1933

CHANGE OF PURPOSE OF RESERVES

Made by His Excellency the Governor under section 37.

The purpose of the following reserves have been changed.

DOLA File 2383/992.

Reserve No 10638 (Victoria Location 11981) being changed from "Water Supply" to "Water and Agricultural Purposes".

Public Plan: Wongoondy (25) SW and SE. Off Depot Hill Road. Local Authority—Shire of Mingenew.

DOLA File 1017/929.

Reserve No 20333 (Nannup Lot 308) being changed from "Government Requirements (Forests Department)" to "Parkland, Camping and Caravan Park".

Public Plan: BG28 (2) 09.40. Brockman Street. Local Authority-Shire of Nannup.

DOLA File 3317/963.

Reserve No 27515 (Swan Location 7865) being changed from "Recreation" to "Use and Requirements of the City of Stirling".

Public Plan: BG34 (2) 12.31. Michael Street. Local Authority—City of Stirling.

DOLA File 2465/964.

Reserve No 27730 (Canning Location 1978) being changed from "Recreation" to "Public Recreation".

Public Plan: Perth (2) 25.20. Anthony Street. Local Authority—Shire of Kalamunda.

DOLA File 4291/965.

Reserve No. 28327 (Kwinana Lot C694) being changed from "Recreation (Basketball Courts)" to "Use and Requirements of the Town of Kwinana".

Public Plan: BG33 (2) 10.33. Walgreen Crescen.t Local Authority-Town of Kwinana.

DOLA File 2766/976.

Reserve No. 34305 (Broome Lots 1201, 1212 and 2628) being changed from "Drain" to "Drainage and Parking".

Public Plan: CG73 (2) 30.15. Local Authority—Shire of Broome.

DOLA File 557/980.

Reserve No 36797 (Kwinana Lot C692) being changed from "Recreation" to "Use and Requirements of the Town of Kwinana".

Public Plan: BG33 (2) 10.33. Walgreen Crescent Local Authority—Town of Kwinana.

A. A. SKINNER, Chief Executive.

LB201

LAND ACT 1933

CANCELLATION OF RESERVES

Made by His Excellency the Governor under section 37.

The following reserves have been cancelled.

DOLA File 952/990.

Reserve No. 3278 (Bardoc Town Lot 142) "School".

Public Plan: Bardoc TS. Martin Street. Local Authority-City of Kalgoorlie-Boulder.

DOLA File 4133/989.

Reserve No. 6385 (Norseman Lots 591 and 592) "Public Utility".

Public Plan: CG33 (2) 9.38. Angove Stree.t Local Authority—Shire of Dundas.

DOLA File 2352/899.

Reserve No. 6722 (Burbanks Lot 35) "Schoolsite".

Public Plan: Burbanks Townsite. Welch Street. Local Authority—Shire of Coolgardie.

DOLA File 14655/899.

Reserve No. 6959 (Malcolm Lot 183) "Schoolsite".

Public Plan: Malcolm Townsite. Richmond Street. Local Authority-Shire of Leonora.

DOLA File 1506/914.

Reserve No. 15500 (Toolibin Lot 68) "Schoolsite".

Public Plan: Toolibin Townsite. Progress Street. Local Authority-Shire of Wickepin.

DOLA File 3833/913.

Reserve No. 15667 (Corinthia Lot 165) "Schoolsite".

Public Plan: Corinthia Townsite. Breton Street. Local Authority-Shire of Yilgarn.

DOLA File 761/946.

Reserve No. 22563 (Trayning Lot 96) "Church and Schoolsite (Roman Catholic)".

Public Plan: Trayning TS. Railway Street. Local Authority-Shire of Trayning.

DOLA File 778/946.

Reserve No. 22590 (Babakin Lot 16) "Rest Room (Country Women's Association)".

Public Plan: Babakin Townsite. Local Authority-Shire of Bruce Rock.

DOLA File 4371/950.

Reserve No. 23294 (Mount Barker Lot 400) "Junior Farmers Club".

Public Plan; BJ27 (2) 39.08. Oatlands Street. Local Authority-Shire of Plantagenet.

DOLA File 5275/950.

Reserve No. 24155 (Manjimup Lot 286) "Use and Requirements of the Minister for Works".

Public Plan: BG28 (2) 31.12. Edwards Street. Local Authority-Shire of Manjimup.

DOLA File 1145/985.

Reserve No. 39305 (Wittenoom Lot 397) "Tourist Purposes".

Public Plans: BL61 (2) 06.21 and 07.21. Carey Street. Local Authority—Shire of Ashburton.

DOLA File 1034/991.

Reserve No. 41336 (Marmion Lot 14) "Use and Requirements of the Minister for Works".

Public Plan: BG34 (2) 07.37. Bettles Street. Local Authority—City of Wanneroo.

DOLA File 3433/990.

Reserve No. 42245 (Carnarvon Lot 1302) "Government Requirements".

Public Plan: AN54 (2) 09.07. Lewer Road. Local Authority—Shire of Carnarvon.

DOLA File 2472/994.

Reserve No. 43228 (Canning Location 3890) "Telecommunication Site".

Public Plan: BG34 (2) 15.18. Off McKay Street. Local Authority-City of Perth.

DOLA File 2577/962.

Reserve No. 27220 (Doodlakine Lots 136 and 149) "Native Housing".

Public Plan: BK35 (2) 13.23. Leake Street. Local Authority—Shire of Kellerberrin.

A. A. SKINNER, Chief Executive.

LB401

LOCAL GOVERNMENT ACT 1960

DECLARATION OF PUBLIC STREETS

Orders of the Minister for Lands Made under Section 288

At the request of the local government nominated, the portion of land specified in the Notice is now declared to be absolutely dedicated as a public street.

NOTICE

Shire of Waroona (DOLA File No. 2837/992).

Road No. 9261 (Pagannini Road) (Regazettal). A strip of land, plus widenings, as delineated and coloured mid-brown on DOLA Crown Survey Plan 18629.

Public Plan: BG32(10) 4.2 (Waroona).

A. A. SKINNER, Chief Executive, Department of Land Administration.

LOCAL GOVERNMENT

LG301

LOCAL GOVERNMENT ACT 1960

CITY OF KALGOORLIE-BOULDER (ABOLITION OF WARDS) ORDER No. 1, 1995 Made by His Excellency the Governor under the provisions of sections 12 and 20 of the Local Government Act 1960.

Citation

1. This Order may be cited as the City of Kalgoorlie-Boulder (Abolition of Wards) Order No. 1, 1995.

Abolition of Existing Wards

2. On and from 6 May 1995 all wards of the City of Kalgoorlie-Boulder shall be abolished.

Sitting Members to go out of Office

3. Immediately before 6 May 1995 all Councillors of the City of Kalgoorlie-Boulder shall go out of office.

Elections to be held

 Elections to fill the offices of Councillor for City of Kalgoorlie-Boulder shall be held on 6 May 1995.

By His Excellency's Command,

J. I. GILL, Clerk of the Council.

LG302

LOCAL GOVERNMENT ACT 1960

SHIRE OF KOJONUP (WARD BOUNDARIES AND REPRESENTATION) ORDER No. 1, 1995

Made by His Excellency the Governor under the provisions of sections 10, 12 and 20 of the Local Government Act 1960.

Citation

1. This Order may be cited as the Shire of Kojonup (Ward Boundaries and Representation) Order No. 1, 1995.

Creation of Wards

2. On and from 6 May 1995 there shall be created 5 Wards as designated and described in the schedule to this Order, and they shall be known as the Balgarup, Muradjup, Ongerup, Namarillup and Town Wards.

Sitting Members to go out of Office

3. Immediately before 6 May 1995 all Councillors holding office for the Shire of Kojonup shall go out of office.

Increase in the Number of Councillors

4. On and from 6 May 1995 the number of offices of Councillor for the Shire of Kojonup shall be increased from 10 to 11.

Membership of Wards

5. The number of offices of Councillor for Balgarup, Muradup, Ongerup and Namarillup Wards shall be two each and the number of offices of councillor for the Town Ward shall be three.

Elections to be Held

6. Elections to fill the offices of Councillor for the Balgarup, Muradup, Ongerup, Namarillup and Town Wards shall be held on 6 May 1995.

By His Excellency's Command,

J. I. GILL, Clerk of the Council.

Schedule

MURADUP WARD

All that portion of land bounded by lines starting from the northernmost northeastern corner of Nelson Location 12209, a point on a present western boundary of the Shire of Kojonup and extending generally easterly along southern sides of Tenner West Road (Road Number 385) and onwards to the prolongation southerly of the westernmost western boundary of Location 2011; thence northerly to and along that boundary to the westernmost southwestern corner of Location 7954; thence northerly, northeasterly, easterly, again northerly and again easterly along boundaries of that location and onwards to the westernmost

northwestern corner of Kojonup Location 9122; thence generally northeasterly along southeastern sides of Eatt Road (Road Number 385) to the northwestern corner of Location 4020; thence northeasterly along the northwestern boundary of that location and northeasterly along the northwestern boundaries of Locations 7711 and 4084 (Reserve 10346) to a southwestern side of Road Number 385 (Orchid Valley Road and Tone Road); thence southeasterly and generally northeasterly along sides of that road to the prolongation southerly of an eastern side of Tone Road (Road Number 12894); thence northerly to and generally northerly along sides of that road to a southeastern side of Boyup Brook-Kojonup Road (Road Number 2421); thence generally northeasterly along sides of that road to the western corner of Muradup Lot 81 (Reserve 18715), a point on the present southwestern boundary of Muradup Townsite; thence southeasterly and northeasterly along boundaries of that townsite to a southern side of Boyup Brook-Kojonup Road (Road Number 381); thence generally easterly along sides of that road to the prolongation southeasterly of a northeastern side of Hughenden Road (Road Number 3075); thence northwesterly to, generally northwesterly and northerly along sides of that road and generally northerly along eastern sides of Anderson Road (Road Number 4032) to a southern side of Collie Changerup Road (Road Number 1462); thence generally southeasterly along sides of that road to the prolongation southerly of an eastern side of Boilup North Road (Road Number 12902 and Road Number 2780); thence northerly to and generally northerly, generally northwesterly and northerly along sides of that road and onwards to a northern side of Boscabel Chittinup Road; thence westerly along that side to the southwestern corner of Kojonup Location 4850, a point on a present northern boundary of the Shire of Kojonup, and thence generally westerly and generally southerly along boundaries of that Shire to the starting point.

ONGERUP WARD

All that portion of land bounded by lines starting from the northernmost northeastern corner of Nelson Location 12209, a point on a present western boundary of the Shire of Kojonup and extending generally easterly along southern sides of Tenner West Road (Road Number 385) and onwards to the prolongation southerly of the westernmost western boundary of Location 2011; thence northerly to and along that boundary to the westernmost southwestern corner of Location 7954; thence northerly, northeasterly, easterly, again northerly and again easterly along boundaries of that location and onwards to the westernmost northwestern corner of Kojonup Location 9122; thence generally northeasterly along southeastern sides of Eatt Road (Road Number 385) to the northwestern corner of Location 4020; thence northeasterly along the northwestern boundary of that location and northeasterly along the northwestern boundaries of Locations 7711 and 4084 (Reserve 10346) to a southwestern side of Road Number 385 (Orchid Valley Road and Tone Road); thence southeasterly and generally northeasterly along sides of that road to the prolongation southerly of an eastern side of Tone Road (Road Number 12894); thence northerly to and generally northerly along sides of that road to a southeastern side of Boyup Brook-Kojonup Road (Road Number 2421); thence generally northeasterly along sides of that road to the western corner of Muradup Lot 81 (Reserve 18715), a point on the present southwestern boundary of Muradup Townsite; thence southeasterly and northeasterly along boundaries of that townsite to a southern side of Boyup Brook-Kojonup Road (Road Number 381); thence generally easterly along sides of that road to the prolongation northerly of an eastern side of Kojonup Frankland Road (Road Numbers 382, 1823 and 2467); thence southerly to and southerly, generally southwesterly and generally southerly along sides of that road to the prolongation westerly of a southern side of Jingalup Road (Road Number 2467); thence easterly to and generally easterly along sides of that road to the western side of Wanwindup North Road; thence southerly along that side and onwards to the southern side of Ashe Road; thence easterly along that side to the western side of Wanwindup Road (Road Number 8574); thence southerly along that side and southerly along a western side of Balgarup Road to a northeastern corner of the western severance of Kojonup Location 7398; thence generally southerly and southwesterly along boundaries of that location and onwards to the eastern corner of Location 7443; thence southwesterly along the southeastern boundary of that location and onwards to the northeastern corner of the northern severance of Location 7915; thence generally southwesterly along southeastern boundaries of that severance and onwards to an eastern side of the southern severance of Location 7916; thence generally southerly and westerly along boundaries of that severance to the easternmost southeastern corner of Location 3968; thence westerly, southerly and again westerly along boundaries of that location to the northeastern corner of Location 3947; thence generally southerly along eastern boundaries of that location and the eastern boundaries of Locations 3948 and 3949 and onwards to the northernmost northeastern corner of Location 9127; thence easterly to the northernmost northwestern corner of Location 7883; thence generally southeasterly along northeastern boundaries of that location and southeasterly along the northeastern boundary of Location 8067 (Reserve 18786) to a northwestern side of Fisher Road (Road Number 2465); thence generally southwesterly along sides of that road to the prolongation northerly of the eastern boundary of Location 6550; thence southerly to and along that boundary and onwards to the northern boundary of the northern severance of Location 7214, a point on a present southern boundary of the Shire of Kojonup, and thence generally westerly and generally northerly along boundaries of that Shire to the starting point.

KOJONUP TOWNSITE WARD

All that portion of land bounded by lines starting from the southwestern corner of Kojonup Location 8869 and extending easterly along the southern boundary of that location and easterly along the southern boundary of the central severance of Location 3194 and onwards to the southwestern corner of the eastern severance of that location; thence easterly along the southern boundary of that severance to the western boundary of the southwestern severance of Location 7; thence southerly and easterly along boundaries of that severance and onwards to the southwestern corner of the eastern severance of that location; thence easterly along the southern boundary of that severance and easterly along the southern boundary of Location 7100 and onwards to a southwestern corner of Location 2478; thence easterly and southerly along boundaries of that location and onwards to the northwestern corner of Location 3074; thence southerly along the western boundary of that location to the northern boundary of the northern severance of Location 3; thence westerly and southerly along boundaries of that severance and onwards to the westernmost northwestern corner of the central severance of that location; thence southerly along the western boundary of that severance and onwards to and southerly along the western boundary of the southwestern severance of that location to the northern boundary of Location 778; thence westerly and southeasterly along boundaries of that location to the prolongation easterly of the northern boundary of Location 2431; thence westerly to and along that boundary to the northeastern corner of Location 9178 (Reserve 29851); thence westerly and southerly along boundaries of that location to the northeastern boundary of the southern severance of Location 8; thence northwesterly along that boundary and onwards to the eastern corner of the northern severance of that location; thence northwesterly and southwesterly along boundaries of that severance and onwards to the northeastern corner of Location 1334; thence westerly along the northern boundary of that location to the prolongation southerly of the eastern boundary of the southern severance of Location 834; thence northerly to and along that boundary and onwards to the southernmost southeastern corner of the northern severance of that location and thence northerly, westerly, again northerly, easterly and again northerly along boundaries of that location to the starting point.

NAMARILLUP WARD

All that portion of land bounded by lines starting from the southwestern corner of Kojonup Location 4850, a point on a present western boundary of the Shire of Kojonup, and extending generally easterly along northern sides of Boscabel Chittinup Road to the prolongation northerly of an eastern side of Boilup North Road (Road Numbers 2780 and 12902); thence southerly to and southerly generally southeasterly and generally southerly along sides of that road and onwards to a southwestern side of Collie Changerup Road (Road Number 1462); thence generally northwesterly along sides of that road to an eastern side of Anderson Road (Road Number 4032); thence generally southerly along sides of that road and generally southerly and generally southeasterly along eastern and northeastern sides of Hughenden Road (Road Number 3075) and onwards to a southern side of Boyup Brook-Kojonup Road (Road Number 381); thence generally easterly along sides of that road to the northeastern corner of Location 1334; thence northeasterly to the western corner of the northern severance of Location 8; thence northeasterly and southeasterly along northwestern and northeastern boundaries of that severance and onwards to the northeastern corner of the southern severance of that location; thence southeasterly along the northeastern boundary of that severance to the northernmost southwestern corner of Location 9178 (Reserve 29851); thence northerly and easterly along boundaries of that location to the northernmost northwestern corner of Location 2431; thence easterly along the northern boundary of that location and onwards to a southwestern boundary of Location 778; thence northwesterly and easterly along boundaries of that location to the southwestern corner of the southwestern severance of Location 3; thence northerly along the western boundary of that severance to a southwestern side of Broomehill Kojonup Road (Road Numbers 351, 811 and 1097); thence generally southeasterly and easterly along sides of that road to the westernmost northwestern corner of Location 8783, a point on a present western boundary of the Shire of Kojonup, and thence generally northerly, generally westerly and southerly along boundaries of that Shire to the starting point.

BALGARUP WARD

All that portion of land bounded by lines starting from the intersection of a southern side of Boyup Brook-Kojonup Road (Road Number 381) with the prolongation northerly of an eastern side of Kojonup Frankland Road (Road Numbers 382, 1823 and 2467) and extending southerly to and southerly, generally southwesterly and generally southerly along sides of that road to the prolongation westerly of a southern side of Jingalup Road (Road Number 2467); thence easterly to and generally easterly along sides of that road to the western side of Wanwindup North Road; thence southerly along that side and onwards to the southern side of Ashe Road; thence easterly along that side to the western side of Wanwindup Road (Road Number 8574); thence southerly along that side and southerly along a western side of Balgarup Road to a northeastern corner of the western severance of Kojonup Location 7398; thence generally southerly and southwesterly along boundaries of that location and onwards to the eastern corner of Location 7443; thence southwesterly along the southeastern boundary of that location and onwards to the northeastern corner of the northern severance of Location 7915; thence generally southwesterly along southeastern boundaries of that severance and onwards to an eastern side of the southern severance of Location 7916; thence generally southerly and westerly along boundaries of that severance to the easternmost southeastern corner of Location 3968; thence westerly, southerly and again westerly along boundaries of that location to the northeastern corner

of Location 3947; thence generally southerly along eastern boundaries of that location and the eastern boundaries of Locations 3948 and 3949 and onwards to the northernmost northeastern corner of Location 9127; thence easterly to the northernmost northwestern corner of Location 7883; thence generally southeasterly along northeastern boundaries of that location and southeasterly along the northeastern boundary of Location 8067 (Reserve 18786) to a northwestern side of Fisher Road (Road Number 2465); thence generally southwesterly along sides of that road to the prolongation northerly of the eastern boundary of Location 6550; thence southerly to and along that boundary and onwards to the northern boundary of the northern severance of Location 7214, a point on a present boundary of the Shire of Kojonup; thence generally northwesterly and generally northerly along boundaries of that Shire to the northeastern corner of Location 3936; thence westerly and generally northwesterly along southern and southwestern sides of Broomehill Kojonup Road (Road Numbers 1097, 811 and 351) to the northwestern corner of the southwestern severance of Location 3; thence southerly along the western boundary of that severance to the northern boundary of Location 778; thence westerly and southeasterly along boundaries of that location to the prolongation easterly of the northern boundary of Location 2431; thence westerly to and along that boundary to the northeastern corner of Location 9178 (Reserve 29851); thence westerly and southerly along boundaries of that location to the northeastern boundary of the southern severance of Location 8; thence northwesterly along that boundary and onwards to the eastern corner of the northern severance of that location; thence northwesterly and southwesterly along boundaries of that severance and onwards to the northeastern corner of Location 1334 and thence generally southwesterly along southeastern sides of Boyup Brook-Kojonup Road (Road Number 381) to the starting point.

Department of Land Administration Public Plans-

MURADUP TOWNSITE

BJ.29 (2) 09.18, 10.16, 10.17 and 10.18

BJ.29 (10) 2.3

(25) BUSCABEL	5.W.
CARLECATUP	N.W. S.W.
DINNINUP	S.E.
KOJONUP	N.W. N.E. S.W.
MOODIARRUP	S.E.
QUALEUP	N.E. S.W. S.E.
UANNUP	N.W. S.W.

LG303

LOCAL GOVERNMENT ACT 1960

CITY OF ROCKINGHAM (WARD BOUNDARIES AND REPRESENTATION)
ORDER No. 1, 1995

Made by His Excellency the Governor under the provisions of sections 10, 12 and 20 of the Local Government Act 1960.

Citation

1. This Order may be cited as the City of Rockingham (Ward Boundaries and Representation) Order No. 1, 1995.

Decrease in Membership of the Safety Bay Ward

2. On and from 6 May 1995 the number of offices of councillors for the Safety Bay Ward shall be decreased from 5 to 4.

Increase in Membership of the Town Ward

3. On and from 6 May 1995 the number of offices of councillor for the Town Ward shall be increased from 3 to 4.

Elections to be held

4. Elections to fill the additional office of councillor for the Town Ward shall be held on 6 May 1995.

Alteration of Existing Ward Boundaries

5. On and from 6 May 1995 the existing safety Bay Ward and Town Ward shall be as designated and described in the Schedule to this Order.

By His Excellency's Command,

J. I. GILL, Clerk of the Council.

Schedule

All that portion of land bounded by lines starting from the intersection of a former north-eastern side of Read Street (Road Number 40) with the prolongation southwesterly of the southeastern boundary of late Lot 1 of Cockburn Sound Location 16, as shown on Office of Titles Plan 10499, a present southwestern corner of the Town Ward and extending south-westerly along that prolongation to a southwestern side of Read Street; thence southeast-erly along that side to the prolongation westerly of a southern side of Safety Bay Road; thence easterly along that prolongation to a former northeastern side of Read Street (Road Number 40), a point on a present southern boundary of the Safety Bay Ward and thence easterly, northerly, westerly, generally northwesterly, west, again generally northwesterly and southwesterly along boundaries of that ward to the starting point.

Department of Land Administration Public Plans—BG.33 (2) 07.23, 07.24, 07.25, 07.26, 08.23, 08.26. BG.33 (10) 2.5, 2.6.

LG304

LOCAL GOVERNMENT ACT 1960

CITY OF SUBIACO (CORRECTION OF DESCRIPTION OF DISTRICT BOUNDARIES)
ORDER 1995

Made by His Excellency the Governor under the provisions of section 12 (3a) (d) of the Local Government Act 1960.

Citation

1. This Order may be cited as the City of Subiaco (Correction of Description of District Boundaries) Order 1995.

Correction of Errors

2. The error which occurred in the description of the district of the City of Subiaco in the Schedule of the City of Subiaco Description of Boundaries is hereby corrected in accordance with the attached schedule.

By His Excellency's Command,

J. I. GILL, Clerk of the Council.

Schedule

Correction of errors to the redescription of City of Subiaco gazetted on the 19 July 1968 page 2006.

In the schedule headed "City of Subiaco" from line 19 to 21 delete the words "and onwards to the centreline of the Eastern Railway Reserve; thence generally easterly" and insert the words "to the prolongation westerly of the westernmost southern side of Railway Parade; thence easterly to and easterly and generally northeasterly and generally southeasterly along sides of that Parade and onwards to the centreline of Thomas Street, thence southwesterly along that centreline to the centreline of the Railway reserve; thence generally southeasterly".

LG305

LOCAL GOVERNMENT ACT 1960

LOCAL GOVERNMENT (ELECTORAL) AMENDMENT REGULATIONS 1995

Made by His Excellency the Governor in Executive Council.

Citation

1. These regulations may be cited as the Local Government (Electoral) Amendment Regulations 1995.

Regulation 3 amended

- 2. Regulation 3 of the Local Government (Electoral) Regulations 1984* is amended
 - (a) by inserting after the regulation designation "3." the subregulation designation "(1)"; and
 - (b) by inserting the following subregulation
 - (2) For the purpose of a poll conducted under section 611 of the Act the returning officer shall use the owners and occupiers roll last compiled prior to the taking of the poll.
 - [* Published in Gazette of 28 December 1984 at p. 4218-28. For amendments to 23 January 1995 see 1993 Index to Legislation of Western Australia, Table 4, p. 165.]

By His Excellency's Command,

J. I. GILL, Clerk of the Council.

LG401

LOCAL GOVERNMENT ACT 1960

Town of Bassendean

Declaration of Rating-Swan Districts Football Club

In accordance with section 532 (12) of the Local Government Act 1960, Council resolved to declare land owned by the Swan Districts Football Club on Crown Grant in Trust, rateable land.

The declaration was made by resolution of the Ordinary Council Meeting of the 29 September 1993 and re-affirmed at a Special Council Meeting held on 17 January 1995.

S. SMITH, General Manager/Town Clerk.

LG402

LOCAL GOVERNMENT ACT 1960 DOG ACT 1976

Shire of Leonora

It is hereby notified for public information that Peter Arne Wright and Gregor Hart have been appointed pound keepers and rangers pursuant to the provisions of the Local Government Act 1960 and Dog Act 1976 as from 30th January 1995.

The appointment of Matthew Wade Vernon Taylor, Ronald Clifton Wood and Neil Lambrecht is hereby cancelled.

Dated 30th January 1995.

LG403

LOCAL GOVERNMENT ACT 1960

City of Gosnells
SALE OF LAND FOR RATES
(Section 584)

Form No. 30

Notice is hereby given that default in payment of rates for a period of not less than three years having occurred, the Gosnells City Council, acting under the powers conferred by subdivision C of Division 6 Part XXV of the Local Government Act 1960, will offer for sale, by public auction at the City of Gosnells Administration Centre, 2120 Albany Highway, Gosnells on 25 March 1995 at 10.30 am, the piece of land specified in the schedule hereto.

Schedule

Description of Land- Location and Lot Numbers	Title Reference Vol. Fol.	Area (m2)	Street	Improve- ments	Name of Registered Proprietor	Name of other Persons appearing to have an Interest	Rates Out- standing	Other Charges Due on the Land
Canning Loc 315 Lot 22 on Dia 62195	1608 431	2136m²	Luyer Av., Beckenham		Mark Joseph Reilly	The Commissioners of the Rural and Industries Bank of Western Australia	\$2718.78	\$1176.05

G. WHITELEY, Town Clerk.

LG901

LOCAL GOVERNMENT ACT 1960

Shire of Busselton

NOTICE OF INTENTION TO BORROW

Proposed Loan No. 176 of \$60 000

Pursuant to section 610 of the Local Government Act 1960, the Shire of Busselton hereby gives notice that it proposes to borrow \$60 000 by the sale of a debenture on the following terms and for the following purpose.

Term: \$60 000 repayable over a period of 10 years at the office of the Shire of Busselton, by equal half yearly instalments of principal and interest.

Purpose: Provision of a covered balcony for the Busselton Hockey Stadium Club's club rooms, club room renovations and the installation of a cool room.

Note: The loan will be self supporting in that the Busselton Hockey Stadium Club (Inc.) will meet the cost of Council's debt servicing.

The schedule required by section 609 of the Local Government Act 1960, for the above loan is available for inspection at the office of the Council during normal business hours for a period of thirty five (35) days from the publication of this notice.

MICK SULLY, President. IAN STUBBS, Chief Executive Officer.

LG902

LOCAL GOVERNMENT ACT 1960

Shire of Albany

NOTICE OF INTENTION TO BORROW

Proposed Loan No. 140—\$150 000

Pursuant to section 610 of the Local Government Act 1960, the Council of the Shire of Albany hereby gives notice that it proposes to borrow money by the sale of a single debenture on the following terms for the following purpose.

\$150 000 for a term of fifteen (15) years repayable at the office of the Council by thirty (30) half yearly instalments of principal and intrest. The interest rate is to be re-negotiated after each five (5) years. Purpose: Self supporting loan for extensions to the Princess Royal Sailing Club premises.

Specifications as required by section 609 of the Act are available for inspection at the office of the Council during working hours for a period of thirty five (35) days after the publication of this notice.

Note: All repayments for this loan will be met by the Princess Royal Sailing Club and therefore there will be no cost on the ratepayers.

Dated this 27th day of January, 1995.

C. G. P. AYRES, President. WAYNE F. SCHEGGIA, Chief Executive Officer.

MINERALS AND ENERGY

MN401

PETROLEUM PIPELINES ACT 1969

Notice of Grant of Pipeline Licence

Pipeline Licence No. PL24 has been granted to Wesminco Oil Pty Ltd of Level 37, QV1 Building, 250 St Georges Terrace, Perth WA 6000; Normandy Pipelines Pty Ltd of 8 Kings Park Road, West Perth WA 6005; and Pilbara Energy Pty Ltd of Level 18, 200 St Georges Terrace, Perth WA 6000 to have effect for a period of twenty one years from 27 January 1995.

IAN FRASER, Director, Petroleum Operations Division.

MN402

PETROLEUM PIPELINES ACT 1969

Section 32H

Declaration that Part IIA does not apply

I declare under Section 32H of the Petroleum Pipelines Act 1969 that Part IIA—licence affecting Crown Land, objection based on rights of traditional usage, does not apply to certain lands at Mt Newman and Sturt Meadows Station shown hachured "red" on the plans appearing at pages 166A, B and C of Minerals and Energy File No. 3408/94.

These lands are subject of the proposed Goldfields Gas Pipeline by Wesminco Oil Pty Ltd, Normandy Pipelines Pty Ltd and BHP Minerals Pty Ltd the Joint Venturers under the Agreement ratified by the Goldfields Gas Pipeline Agreement Act 1994.

Dated at Perth this 25th day of January 1995.

GEORGE CASH, Minister for Mines.

MN403

MINING ACT 1978

Department of Minerals and Energy, Perth WA 6000.

I hereby declare in accordance with the provisions of sections 96A (1) and 97 (1) of the Mining Act 1978, that the undermentioned mining tenements are forfeited for breach of covenant viz; non-payment of rent.

GEORGE CASH, Minister for Mines.

Number	Holder	Mineral Field
	Exploration Licences	
04/822 46/344 47/657 51/414 59/505	Salt Exporters (Australia) Pty Ltd Foynes, Desmond John; Wedgefield Holdings Pty Ltd Fremark Pty Ltd; Scullion, Willfred John; Thomas, Gregory Mark; Yeowart, John Murray North Coolgardie Resources NL Barcfin Pty Ltd; Bredelle Pty Ltd; Thornton, Robert	West Kimberley Pilbara West Pilbara Murchison Yalgoo
16/155 38/369	Jeffery; Titanic Holdings Pty Ltd Mining Leases Gould, Albert Roy Crosse, Raymond Charles; Crosse, Raymond Stanley	Coolgardie Mt Margaret

MN404

MINING ACT 1978

Department of Minerals and Energy, East Perth WA 6000.

I hereby declare in accordance with the provisions of section 96A (1) and 97 (1) of the Mining Act 1978 that the undermentioned mining tenements are forfeited for breach of covenant viz; failure to comply with the prescribed expenditure conditions.

GEORGE CASH, Minister for Mines.

Number	Holder	lumla matica. I i a man	Mineral Field
70/1237	Peko Exploration Ltd	Exploration Licence	South West
		Mining Leases	
36/240	Brennan, Hector James; Hol Arnold Edward; Redman, Lu		East Murchison
47/295	Dumpna Pty Ltd	ixey	West Pilbara

MN405

MINING ACT 1978

Notice of Application for an Order for Forfeiture

Department of Mines.

In accordance with regulation 49 (2) (c) of the Mining Act 1978, notice is hereby given that the licences are liable to forfeiture under the provisions of section 96 (1) (a) for breach of covenant, viz. non payment of rent.

G. COCKRAM. Warden.

To be heard in the Warden's Court Norseman on the 15th March, 1995.

```
P63/708—Max Resources N.L.
P63/711—Max Resources N.L.
P63/713—Max Resources N.L.
P63/714—Max Resources N.L.
P63/715—Max Resources N.L.
P63/757—Max Resources N.L.
P63/758—Australasian Gold Mines N.L.
P63/762—Australasian Gold Mines N.L.
P63/813—Australasian Gold Mines N.L.
P63/814—Max Resources N.L.
P63/815—Max Resources N.L.
P63/816—Max Resources N.L.
P63/825—William Craig Scrimegour
```

MN407

Western Australia MINING ACT 1978

Notice of Cancellation of Exemption of Crown Land

Pursuant to section 19 (1) (b) of the Mining Act 1978, I hereby CANCEL the Instrument of Exemption dated 29 July 1991 and published in the *Government Gazette* dated 9 August 1991, pages 4185-6. The area affected is described in the Schedule hereunder, and such land is now subject to Divisions 1 to 5 of Part IV of the Mining Act 1978.

Schedule

Western portion: from the starting point at the north-west corner of surveyed Mining Lease 20/47—

Thence 392.77 metres on a bearing of 184°06′ Thence 200 metres on a bearing of 266°31′

Thence 392.77 metres on a bearing of 4°06'

Thence 200 metres on a bearing of 87°45'

back to the starting point.

Eastern portion: from the starting point at the south-east corner of surveyed Mining Lease 20/47-

Thence 200 metres on a bearing of 355°20′

Thence 300 metres on a bearing of 85°20′

Thence 350 metres on a bearing of 175°20′ Thence 300 metres on a bearing of 265°20′

Thence 150 metres on a bearing of 355°20'

back to the starting point.

Public Plan: Tuckanarra 1:50 000

Dated at Perth this 30th day of January 1995.

GEORGE CASH, Minister for Mines.

MN406

MINING ACT 1978

Notice of Application for an Order for Forfeiture

Department of Minerals & Energy, 10th January 1995, Coolgardie WA 6429.

In accordance with regulation 49 (2) (c) of the Mining Act 1978, notice is hereby given that the licences are liable to forfeiture under the provisions of section 96 (1) (a) for breach of covenant, viz. non payment of rent.

P. G. COCKRAM, Warden.

To be heard in the Warden's Court Coolgardie on the 14th March, 1995.

COOLGARDIE MINERAL FIELD

Coolgardie District
Prospecting Licences

15/2742—Biddle, Kim David 15/3437—Gill Mining Pty Ltd

15/3445—Sherar, David Elwood; Seabrooke, Gary

Kunanalling District

Miscellaneous Licence

16/49—Butchart, Robert Gordon; Goode, William Donald

Prospecting Licence

16/1665-Byron Exploration Pty Ltd

PLANNING AND URBAN DEVELOPMENT

PD401

TOWN PLANNING AND DEVELOPMENT ACT 1928

SCHEME AMENDMENT AVAILABLE FOR INSPECTION

City of Bunbury

Town Planning Scheme No. 6-Amendment No. 164

Ref: 853/6/2/9, Pt. 164.

Notice is hereby given that the City of Bunbury has prepared the abovementioned scheme amendment for the purpose of—

- rezoning Lot 89, corner of Picton Road and Henley Drive, Wollaston from 'Special Use-Motel, Health Resort, Licensed Restaurant, Coffee Shop' to 'Commercial A'; and
- deleting from Appendix 4 First Schedule—Special Uses, Special Use No. 42 for Lot 89 Inkpen Road, corner of Henley Drive

Plans and documents setting out and explaining the scheme amendment have been deposited at Council Offices, Stephen Street, Bunbury and at the State Planning Commission/Department of Planning and Urban Development, Albert Facey House, 469-489 Wellington Street, Perth, and will be available for inspection during office hours up to and including March 17, 1995.

Submissions on the scheme amendment should be made in writing on Form No. 4 and lodged with the undersigned on or before March 17, 1995.

This amendment is available for inspection in order to provide an opportunity for public comment and it should not be construed that final approval will be granted.

G. P. BRENNAN, Town Clerk.

PD402

TOWN PLANNING AND DEVELOPMENT ACT 1928

SCHEME AMENDMENT AVAILABLE FOR INSPECTION

City of Mandurah

Town Planning Scheme No. 1A-Amendment No. 223

Ref: 853/6/13/9, Pt. 223.

Notice is hereby given that the City of Mandurah has prepared the abovementioned scheme amendment for the purpose of rezoning Part Lot 1011 Sticks Boulevard, Erskine from "Residential 1 (R12.5)" to "Residential 3 (R40)".

Plans and documents setting out and explaining the scheme amendment have been deposited at Council Offices, Mandurah Terrace, Mandurah and at the State Planning Commission/Department of Planning and Urban Development, Albert Facey House, 469-489 Wellington Street, Perth, and will be available for inspection during office hours up to and including March 17, 1995.

Submissions on the scheme amendment should be made in writing on Form No. 4 and lodged with the undersigned on or before March 17, 1995.

This amendment is available for inspection in order to provide an opportunity for public comment and it should not be construed that final approval will be granted.

S. K. GOODE, Town Clerk.

PD403

TOWN PLANNING AND DEVELOPMENT ACT 1928 SCHEME AMENDMENT AVAILABLE FOR INSPECTION

City of Melville

Town Planning Scheme No. 3—Amendment No. 121

Ref: 853/2/17/10, Pt. 121.

Notice is hereby given that the City of Melville has prepared the abovementioned scheme amendment for the purpose of—

- (a) rezoning Lots 130 and 131 Canning Highway, Applecross from "Residential C" zone to "Commerical" zone;
- (b) modifying Clause 4.9.1—Policy 4 by deleting "and Lots 6, 7 and 8 Canning Highway"; and
- (c) incorporating additional policy statements to Clause 4.9.1.

Plans and documents setting out and explaining the scheme amendment have been deposited at Council Offices, Almondbury Road, Ardross and at the State Planning Commission/Department of Planning and Urban Development, Albert Facey House, 469-489 Wellington Street, Perth, and will be available for inspection during office hours up to and including March 17, 1995.

Submissions on the scheme amendment should be made in writing on Form No. 4 and lodged with the undersigned on or before March 17, 1995.

This amendment is available for inspection in order to provide an opportunity for public comment and it should not be construed that final approval will be granted.

J. McNALLY, Town Clerk.

PD404

TOWN PLANNING AND DEVELOPMENT ACT 1928

SCHEME AMENDMENT AVAILABLE FOR INSPECTION

City of Nedlands

Town Planning Scheme No. 2-Amendment No. 79

Ref: 853/2/8/4, Pt. 79.

Notice is hereby given that the City of Nedlands has prepared the abovementioned scheme amendment for the purpose of adding to Schedule 1 and Additional Use for "Two (2) Senior Person's Dwellings" for No. 75 (Lot 693) Stanley Street, corner Princess Road, Nedlands.

Plans and documents setting out and explaining the scheme amendment have been deposited at Council Offices, 71 Stirling Highway, Nedlands and at the State Planning Commission/Department of Planning and Urban Development, Albert Facey House, 469-489 Wellington Street, Perth, and will be available for inspection during office hours up to and including March 17, 1995.

Submissions on the scheme amendment should be made in writing on Form No. 4 and lodged with the undersigned on or before March 17, 1995.

This amendment is available for inspection in order to provide an opportunity for public comment and it should not be construed that final approval will be granted.

N. G. LEACH, Town Clerk.

PD405

TOWN PLANNING AND DEVELOPMENT ACT 1928

SCHEME AMENDMENT AVAILABLE FOR INSPECTIONS

Shire of Albany

Town Planning Scheme No. 3—Amendment No. 120

Ref: 853/5/4/5, Pt. 120.

Notice is hereby given that the Shire of Albany has prepared the abovementioned scheme amendment for the purpose of—

- 1. rezoning Pt Plantagenet Location 374 Quaranup Road, Frenchman Bay from "Rural" to "Special Rual" and to Parks and Recreation (non restricted) Reserve.
- including in Schedule 1—Special Rural Zones, provisions which apply to Pt Plantagenet Location 374 Quaranup Road, Frenchman Bay.

Plans and documents setting out and explaining the scheme amendment have been deposited at Council Offices, Mercer Road, Albany and at the State Planning Commission/Department of Planning and Urban Development, Albert Facey House, 469-489 Wellington Street, Perth, and will be available for inspection during office hours up to and including March 17, 1995.

Submissions on the scheme amendment should be made in writing on Form No. 4 and lodged with the undersigned on or before March 17, 1995.

This amendment is available for inspection in order to provide an opportunity for public comment and it should not be construed that final approval will be granted.

W. F. SCHEGGIA, Shire Clerk.

PD406

TOWN PLANNING AND DEVELOPMENT ACT 1928

SCHEME AMENDMENT AVAILABLE FOR INSPECTIONS

Shire of Albany

Town Planning Scheme No. 3-Amendment No. 124

Ref. 853/5/4/5, Pt. 124

Notice is hereby given that the Shire of Albany has prepared the abovementioned scheme amendment for the purpose of—

- 1. rezoning Lot 129 Coombes Road, Torbay from "Rural" to "Special Rual".
- 2. including the special provisions for development of the land within the First Schedule of the Scheme Text.

Plans and documents setting out and explaining the scheme amendment have been deposited at Council Offices, Mercer Road, Albany and at the State Planning Commission/Department of

Planning and Urban Development, Albert Facey House, 469-489 Wellington Street, Perth, and will be available for inspection during office hours up to and including March 17, 1995.

Submissions on the scheme amendment should be made in writing on Form No. 4 and lodged with the undersigned on or before March 17, 1995.

This amendment is available for inspection in order to provide an opportunity for public comment and it should not be construed that final approval will be granted.

W. F. SCHEGGIA, Shire Clerk.

PD407

TOWN PLANNING AND DEVELOPMENT ACT 1928 SCHEME AMENDMENT AVAILABLE FOR INSPECTIONS

Shire of Harvey

Town Planning Scheme No. 10—Amendment No. 72

Ref: 853/6/12/14, Pt. 72.

Notice is hereby given that the Shire of Harvey has prepared the abovementioned scheme amendment for the purpose of rezoning Part Lots 1 and 2 and Diagram 5634 Clifton Road, Australind, from "General Farming" to "Special Rural" and "Recreation".

Plans and documents setting out and explaining the scheme amendment have been deposited at Council Offices, 102 Uduc Road, Harvey and at the State Planning Commission/Department of Planning and Urban Development, Albert Facey House, 469-489 Wellington Street, Perth, and will be available for inspection during office hours up to and including March 17, 1995.

Submissions on the scheme amendment should be made in writing on Form No. 4 and lodged with the undersigned on or before March 17, 1995.

This amendment is available for inspection in order to provide an opportunity for public comment and it should not be construed that final approval will be granted.

K. J. LEECE, Shire Clerk.

PD408

TOWN PLANNING AND DEVELOPMENT ACT 1928 SCHEME AMENDMENT AVAILABLE FOR INSPECTIONS

Shire of Kalamunda

District Planning Scheme No. 2-Amendment No.154

Ref: 853/2/24/16, Pt. 154.

Notice is hereby given that the Shire of Kalamunda has prepared the abovementioned scheme amendment for the purpose of amending Appendix D of the Scheme Text to provide for an Additional use on Lot 108 (120) Victoria Road, Wattle Grove, to accommodate an Art Studio, Art Gallery, and Art School.

Plans and documents setting out and explaining the scheme amendment have been deposited at Council Offices, 2 Railway Road, Kalamunda and at the State Planning Commission/Department of Planning and Urban Development, Albert Facey House, 469-489 Wellington Street, Perth, and will be available for inspection during office hours up to and including March 17, 1995.

Submissions on the scheme amendment should be made in writing on Form No. 4 and lodged with the undersigned on or before March 17, 1995.

This amendment is available for inspection in order to provide an opportunity for public comment and it should not be construed that final approval will be granted.

G. DUTTON, Shire Clerk.

PD409

TOWN PLANNING AND DEVELOPMENT ACT 1928 SCHEME AMENDMENT AVAILABLE FOR INSPECTIONS

Shire of Mundaring

Town Planning Scheme No. 3-Amendment No. 4

Ref: 853/2/27/3, Pt. 4.

Notice is hereby given that the Shire of Mundaring has prepared the abovementioned scheme amendment for the purpose of rezoning portion of Lot 442 Torquata Boulevard, Helena Valley from "Residential R30 (Aged or Dependent Persons' Dwellings)" to "Residential R30".

Plans and documents setting out and explaining the scheme amendment have been deposited at Council Offices, 7000 Great Eastern Highway, Mundaring and at the State Planning Commission/Department of Planning and Urban Development, Albert Facey House, 469-489 Wellington Street,

Perth, and will be available for inspection during office hours up to and including March 10, 1995.

Submissions on the scheme amendment should be made in writing on Form No. 4 and lodged with the undersigned on or before March 10, 1995.

This amendment is available for inspection in order to provide an opportunity for public comment and it should not be construed that final approval will be granted.

M. N. WILLIAMS, Shire Clerk.

PD410

TOWN PLANNING AND DEVELOPMENT ACT 1928 SCHEME AMENDMENT AVAILABLE FOR INSPECTIONS

Shire of Shark Bay

Town Planning Scheme No. 2-Amendment No. 40

Ref: 853/10/5/3, Pt. 40.

Notice is hereby given that the Shire of Shark Bay has prepared the abovementioned scheme amendment for the purpose of—

- 1. deleting Edel Locations 33 and 34 (Reserve 28774)—Monkey Mia from the Scheme maps and Appendix 5 of the Scheme Text—Schedule of Special Uses Zones, as zoned Special Use Zone (Caravan Park, Shop, Petrol Filling Station and Residence);
- including new Reserve 40726—Edel Location 67, Monkey Mia and new Reserve 1686—Edel Location 80, Monkey Mia and zoning that land Special Use Zone (Tourist Development) and adding it to Appendix 5—Schedule of Special Use Zones. Rezoning the portions of Lots 33 and 34, which are not part of Edel Location 67 or 80, from Special Use Zone to Parks and Recreation Reserve.

Plans and documents setting out and explaining the scheme amendment have been deposited at Council Offices, 42 Hughes Street, Denham and at the State Planning Commission/Department of Planning and Urban Development, Albert Facey House, 469-489 Wellington Street, Perth, and will be available for inspection during office hours up to and including March 17, 1995.

Submissions on the scheme amendment should be made in writing on Form No. 4 and lodged with the undersigned on or before March 17, 1995.

This amendment is available for inspection in order to provide an opportunity for public comment and it should not be construed that final approval will be granted.

A. R. COOPER, Acting Shire Clerk.

PD411

TOWN PLANNING AND DEVELOPMENT ACT 1928 SCHEME AMENDMENT AVAILABLE FOR INSPECTIONS

Shire of Swan

Town Planning Scheme No. 9-Amendment No. 237

Ref. 853/2/21/10, Pt. 237.

Notice is hereby given that the Shire of Swan has prepared the abovementioned scheme amendment for the purpose of amending the Scheme map by reclassifying portion of Pt Lot 182 (Ray Marshall Park) off First Avenue, Midland from "Local Authority Reserve—Recreation" to "Residential 2 R40".

Plans and documents setting out and explaining the scheme amendment have been deposited at Council Offices, Corner Great Northern Highway and Bishop Road, Middle Swan and at the State Planning Commission/Department of Planning and Urban Development, Albert Facey House, 469-489 Wellington Street, Perth, and will be available for inspection during office hours up to and including March 17, 1995.

Submissions on the scheme amendment should be made in writing on Form No. 4 and lodged with the undersigned on or before March 17, 1995.

This amendment is available for inspection in order to provide an opportunity for public comment and it should not be construed that final approval will be granted.

E. W. LUMSDEN, Chief Executive Officer/Shire Clerk

PD412

METROPOLITAN REGION TOWN PLANNING SCHEME ACT 1959

Shire of Kwinana

METROPOLITAN REGION SCHEME

NOTICE OF RESOLUTION—CLAUSE 27

Lots Located in the South Leda Area

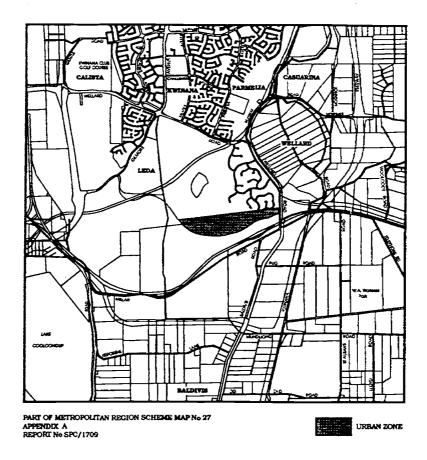
File No.: 812/2/26/2.

Amendment No.: 965/27.

Notice is hereby given that in accordance with Clause 27 of the Metropolitan Region Scheme, the State Planning Commission resolved on January 24, 1994 to transfer from the Urban Deferred Zone to the Urban Zone the area stipped on the schedule below.

The zoning is effective as of the date published in this Gazette.

IAN WIGHT-PICKIN, Acting Secretary, State Planning Commission.



POLICE

PE401

POLICE AUCTION

Under the provisions of the Police Act 1982, unclaimed and stolen property will be sold by police auction at the premises of Fuller Actions of 95 Forrest Avenue, Bunbury on the 15th April 1995 at 9.30 am.

Dated 9th January 1995.

PE402

ROAD TRAFFIC ACT 1974

I, Robin John Devlin, Commander (Traffic Operations) being the delegated officer of the Minister for Police under Section 83(6) of the Road Traffic Act 1974, pursuant to the powers conferred by section 83(1) of that Act and the consent of the Local Authorities having been obtained and nominated for the purpose of a Footrace by members/entrants of the W.A. Marathon Club on February 5th, 1995 between the hours of 0730 hrs and 0930 hrs do hereby approve the temporary suspension of the Regulations made under such Act on the carriageway/s mentioned hereunder.

Racing to be confined to the left hand side of the carriageway on Hackett Drive, The Avenue, Birdwood Parade, Julland Parade, Viking Road, and reverse to The Esplanade, Cycle path to Matilda Bay Restaurant.

Dated at Perth this 13th January 1995.

R. J. DEVLIN, Commander (Traffic Operations).

RACING AND GAMING

RA401

LIQUOR LICENSING ACT 1988

SUMMARY OF LIQUOR LICENSING APPLICATIONS

The following is a summary of applications received under the Liquor Licensing Act 1988 and required to be advertised. Any person wishing to obtain more details about any application, or about the objection process, should contact the Liquor Licensing Division, 1st Floor, Hyatt Centre, 87 Adelaide Terrace, Perth (Telephone: 425 1888), or consult a solicitor or relevant industry organisation.

App No.	Applicant	Nature of Application	Last Date for Objections
TRANSFE	R OF LICENCE		_
869/94	Insite Pty Ltd & Paul Stobbs and Raewyn Stobbs	Application for the transfer of a Restaurant Licence in respect of premises situated in Midland and known as Larrikins Family Restaurant, from Insite Pty Ltd & Paul Stobbs and Raewyn Stobbs (S87).	9/2/95
870/94	Deoran Pty Ltd	Application for the transfer of a Hotel Licence in respect of premises situated in Scarborough and known as the Contacio International Motor Hotel, from Emu International Pty Ltd.	13/2/95
871/94	Rossi Nominees 1995 Pty Ltd	Application for the transfer of a Tavern Licence in respect of premises situated in Mundijong and known as the Mundijong Tavern, from Wade Clatworthy, Toni Macyntyre & Clatworthy Nominees P/L.	10/2/95
872/94	Curbrie Pty Ltd	Application for the transfer of a Hotel Licence in respect of premises situated in Narembeen and known as the Narembeen Hotel, from Tacea Pty Ltd.	13/2/95
GRANT O	F LICENCE		
545/94	White Dolphin Cruises Pty Ltd	Application for the grant of a Special Facility Licence in respect of premises situated in Perth and known as the White Dolphin II.	
546/94	Secret Harbour Pty Ltd	Application for the grant of a Special Facility Licence in respect of premises situated in Secret Harbour and known as Secret Harbour Golf Links.	1/3/95

This notice is published under section 67 (5) of the Liquor Licensing Act 1988.

TRANSPORT

TR401

NAVIGABLE WATERS REGULATIONS

Prohibited Swimming Areas

Department of Transport, Fremantle, 3 February 1995.

Acting pursuant to the powers conferred by Regulations 10A (b) of the Navigable Waters Regulations, the Department of Transport, by this notice, defines and sets aside the following area of Navigable Waters as an area where swimming is prohibited.

15 (ii) City of Wanneroo-Hillarys Boat Harbour

All of those waters contained within the Boat Harbour and extending outside the entrance to the Harbour and including the entrance channels, but excluding the designated closure of Navigable Waters areas within the Harbour.

This notice includes all diving operations.

STUART HICKS, Director General of Transport.

TENDERS

ZT301

STATE SUPPLY COMMISSION

Tenders Invited

Tenders forms and full particulars of the Schedule hereunder may be obtained on application at the State Supply Commission, 6th Floor, 441 Murray Street, Perth, 6000.

TELEPHONE No. 365 8491

FACSIMILE No. 321 7918

Date of Advertising	Schedule No.	Description	Date of Closing
1995			1995
January 20	098A1995	Polishers and Vacuum Cleaners (Industrial and Domestic) for various Government Departments	February 9
January 20	304A1995	MacIntosh Computer Equipment for the Department of Training	February 9
January 20	408A1995	Treasury Lending System for the W.A. Treasury Corporation	February 9
January 27	412A1995	One (1) only Wheel Mounted Industrial Front End Loader for the Ministry of Justice	February 16
January 27	413A1995	One (1) only Mechanical Front Wheel Assist, 4WD Agricultural Tractor for the Education Department of W.A.	February 16
February 3	414A1995	Supply, Installation and Maintenance of Unix Based Computing Equipment and associated software for Bureau Services	February 23
February 3	416A1995	One (1) only Six (6) Tonne Forward Control Tray Top Truck for Department of Agriculture	February 23
February 3	418A1995	Supply, Delivery and Installation of a Hospitality Management System for the South East Metropolitan College	February 23
		Invitation to Register Interest	
January 13	ITRI 1/95	Provision of Communications and Inter-Network Redesign and Upgrade for the Department of Land Administration	February 16
		Request for Proposal	
January 31	2/95	For the complete production of all Commission on Government Publications and Final Reports	February 9

STATE SUPPLY COMMISSION—continued Tenders Invited—continued

Date of Advertising	Schedule No.	Description	Date of Closing
1995			1995
		Provision of Service	
January 20	725A1995	Attendant, Security and Lock-Up Services for the Art Gallery of W.A.	February 9
January 20	243A1995	Security Services Staff for the Central Law Courts and May Holman Centre for the Ministry of Justice	Extended February 16
January 20	409A1995	Consultancy Service to facilitate the Progressive Development and Implementation of Human Resource Management Info System for the Education Department	Extended February 23
January 20	410A1995	Charter of Aircraft for transport of staff to and from Laverton Workcamp	February 9
January 20	415A1995	Medical Practitioner Services for the development of Sick Leave and Workers Compensation Policies and the examination of employees for the Ministry of Justice	February 16
February 3	250A1995	Instrument Repairers for the School of Instrumental Music, Education Department	February 23
February 3	290A1995	Provision of Fleet Management Services for the passenger and light commercial vehicles of WA Police Services (Contract D)	February 23
		Purchase and Removal	
January 20	407A1995	1994 Toyota Landcruiser Std Wgn (7QR 487), 1991 Toyota Landcruiser (XQN 742) (both extensively burnt) for the Dept of CALM—Wanneroo	February 9
January 20	411A1995	Four (4) only 1975 Leyland Omnibuses for the Eastern Goldfields Transport Board—Kalgoorlie	February 9
February 3	417A1995	1982 Isuzu 4x4 Tray Top (XQQ 621) (Burnt) for Department of CALM, Kirup	February 23
February 3	419A1995	One (1) only Honda CB 900F Motorcycle (UK 0446) for Police Traffic Branch, Merredin	February 23

Tenders addressed to the Chairman, State Supply Commission, 6th Floor, 441 Murray Street, Perth WA 6000, before 10.00 am on the nominated closing date.

Tenders must be properly endorsed on envelopes otherwise they are liable to rejection. No tender necessarily accepted.

L. W. GRAHAM, Chairman, State Supply Commission.

ZT302

Accepted Tenders

Schedule No.	Particulars	Contractor	Rate
	Supply and Deliv	ery	
312A1994	General Stationery Items for Department of Minerals and Energy	Perth Stationery Supplies	Details on Request
698A1994	Flat White Finished Leather for Ministry of Justice	Stewart & Heaton Clothing Co	\$33.50 per m ²
717A1994	Eight tonne Forward Control Truck for Department of Agriculture	Skipper Trucks Belmont	\$72 318.00

Public Notices

ZZ101

TRUSTEES ACT 1962

NOTICE TO CREDITORS AND CLAIMANTS

Creditors and other persons having claims (to which section 63 of the Trustees Act relates) in respect of the Estates of the undermentioned deceased persons are required to send particulars of their claims to me on or before the 3rd March 1995, after which date I may convey or distribute the assets, having regard only to the claims of which I then have notice.

Arroyd-Vargas, Edvardo, late of 6 Steyning Way, Balga, died 25/10/94. (DEC 276996 DE2)

Cameron, Phyllis Lillian, formerly of Unit 7/9 Freshwater Parade, Claremont, late of Unit 2/117 Nicholson Road, Shenton Park, died 4/12/94. (DEC 278903 DC2)

Cooksey, Annie, late of Ray Lodge, Bussell Highway, Busselton, died 30/12/94. (DEC 278790 DA2)

Duncan, Lucy Skene, late of 6 Lucine Court, Heathridge, died 5/1/95. (DEC 279101 DS2)

Faull, William Morris, late of Sunset Hospital, Birdwood Parade, Dalkeith, died 22/10/94. (DEC 278769 DC4)

Fletcher, Agnes Camillia, late of Home of Peace, Thomas Street, Subiaco, died 5/1/95. (DEC 278953 DS4)

Gufteva, Drina, formerly of 33 Alma Road, Mount Lawley, late of 1/2 Monterey Court, Nollamara, died 8/8/94. (DEC 274817 DG1)

Haldane, Keith Leslie, late of Lakeside Nursing Home, 68 Lyall Street, Redcliffe, died 21/10/94. (DEC 276677 DD2)

Hansen, James Joseph, late of 66 Westview Street, Scarborough, died 26/12/94. (DEC 279103 DG2)
 Holyoake, Ellen Mary, late of Lakeside Nursing Home, Lyall Street, Redcliffe, died 9/1/95. (DEC 279066 DL4)

Howell, Karen Lee, late of 9 Burntoak Way, Kingsley, died 30/12/94. (DEC 278955 DA3)

Moebius, Arnold Otto Walter, late of Chrystal Halliday Nursing Home, 61 Jeanes Road, Karrinyup, died 10/1/95. (DEC 279189 DC4)

Morphett, Peter Humphrey, late of 6 Maldon Way, Mount Pleasant, died 11/12/94. (DEC 278430 DS3)

Powell, Mervyn Edward, late of 2B Fitzroy Street, Dianella, died 26/12/94. (DEC 279036 DS3)

Simpson, Sarah Johnson, late of 8 Seagate Street, Safety Bay, died 31/12/94. (DEC 279174 DS4) Spalding, Emma Dorothy, late of 269 Cape Street, Yokine, died 19/12/94. (DEC 279065 DD3)

Templeton, Andrew Francis, also known as Templeton, Andrew Frank, late of 23 France Street, Mandurah, died 11/12/94. (DEC 278446 DA3)

Weber, Brett Gavin, late of Apartment 1, 297-299 Scarborough Beach Road, Scarborough, died 21/11/94. (DEC 278914 DE2)

Williams, Eric Raymond, formerly of 150 Tower Street, Leederville, late of Gordon Lodge, Air Force, Memorial Estate, Bullcreek Drive, Bullcreek, died 2/1/95. (DEC 278810 DD1)

K. E. BRADLEY, Public Trustee, Public Trust Office, 565 Hay Street, Perth 6000. Telephone: 222 6777.

ZZ102

PUBLIC TRUSTEE ACT 1941

Notice is hereby given that pursuant to section 14 of the Public Trustee Act 1941 the Public Trustee has elected to administer the estates of the undermentioned deceased persons.

Dated at Perth the 30th day of January 1995.

K. E. BRADLEY, Public Trustee, 565 Hay Street, Perth 6000.

Name of Deceased: Address: Date of Death: Date Election Filed.

Burke, Elsie May; Maidavale; 1/11/94; 25/1/95.

Hamilton, Adrian; Shotts; 7/11/94; 25/1/95.

Lasquellec, Louis Paul Eugene; Mount Hawthorn; 28/9/94; 25/1/95.

7.7201

TRUSTEES ACT 1962

NOTICE TO CREDITORS AND CLAIMANTS

Creditors and other persons having claims in respect of the following estates—

- (a) Estate of Alexander Ivan Day, late of 12 Dinsdale Road, Gidgegannup in the State of Western Australia who died on the 28th day of October 1994 at Nedlands are requested to send particulars of their claims to the Administrator, Alice Evelyne Day;
- (b) Estate of Brian Albert Eiffler, late of "Youanmi" Valley Farm, Location 473, South Yilgarn, Jilbadji in the State of Western Australia who died on the 23rd day of January 1994 are requested to send particulars of their claims to the Executrix, Wendy Helen Eiffler;
- (c) Estate of Cecilia Rona Hamilton, late of 18 Bedlington Street, Collie, Western Australia who died on the 4th day of August 1994 at Collie are requested to send particulars of their claims to the Executor, James Clarke;
- (d) Estate of John Lewis Hay III, late of 5417 E. Palo Drive, Paradise Valley, Arizona, United States of America who died on the 31st day of October 1993 at Scottsdale, Maricopa, United States of America are requested to send particulars of their claims to the Executrix, Carol Hay Mathiesen;
- (e) Estate of Dorothy Amelia Bolton, late of 91/60 Kalinda Drive, City Beach in the State of Western Australia, who died on the 15th day of May 1994 at Nedlands are requested to send particulars of their claims to the Administrator, Erica May Finlen.

All claims should be addressed to the respective Executor and/or Administrator and forwarded to Michael Whyte & Co, Barristers and Solicitors, Level 1, 42-43 Ord Street, West Perth 6005 within one (1) month from the date of this notice after which date the Executor may distribute the assets having regard only to the claims of which they have then had notice and the said Executor and/or Administrator shall not be liable to any person of whose claim they have had no notice at any time of administration or distribution.

ZZ301

INQUIRY AGENTS LICENSING ACT 1954

APPLICATION FOR LICENCE IN THE FIRST INSTANCE

To the Court of Petty Sessions at Perth.

I, Shan Hura of 1A Ross Court, Spearwood, Phone Number—418 3796, Insurance Investigator having attained the age of twenty-one years, hereby apply on my own behalf for a licence under the abovementioned Act. The principal place of business will be at Perth Investigative Services, Colin Street, West Perth.

Dated the 23rd day of January 1995.

S. HURA, Signature of Applicant.

Appointment of Hearing

I hereby appoint the 28th day of February 1995 at 2.15 o'clock in the afternoon as the time for the hearing of the foregoing application at the Court of Petty Sessions at Perth.

Dated the 23rd day of January 1995.

WARREN SIMMONS, Clerk of Petty Sessions.

Objection to the granting of the application may be served on the applicant and the Clerk of Petty Sessions at any time prior to seven days before the date appointed for the hearing.

ZZ401

RULES OF TROTTING

Notice of Amendment

Notice is hereby given that at a meeting of the Committee of the Western Australia Trotting Association held at Gloucester Park, East Perth, on the 10th day of January 1995, it was resolved by an absolute majority of the members of the Committee that the Rules of Trotting be amended as follows—

Insert Rule 83A which reads-

Effect of Disqualification on Licences

- (a) All licences and permits held by a person shall, upon that person being disqualified, be revoked.
- (b) A person holding a licence or permit revoked under this clause shall return the licence or permit to the Controlling Body within 7 days after the disqualification.
- (c) A person who fails to return a licence or permit as required by paragraph (b) of this Rule 83A commits an offence.
- (d) A disqualified person may reapply for a licence or permit at any time, including during the disqualification period.

GARY PAPADOPOULOS, President.

ZZ402

UNCLAIMED MONEY

Listing of Unclaimed Moneys as at 31 December 1994 Police and Nurses Credit Society, 246 Adelaide Terrace Perth.

Contact Phone No. 265 7708

Member Number	Name	Last Known Address	Amount	Desc	Last Claim Date
004350	R. K. Reed	30 Ostrend Road, Scarborough WA	\$355.53	Sav Acc	29 June 1988
71839	Wines	Unknown	\$162.17	Sav Acc	30 June 1988
0100795	Kelly	Unknown	\$162.58	Sav Acc	16 June 1988
0107963	McCaughy	Unknown	\$137.99	Sav Acc	16 June 1988
*Grand Tot	tal (4 Members)		\$818.27		

CONTENTS

REGULATIONS, BY-LAWS, RULES, DETERMINATIONS, ORDERS	Page	
Health Act—Town of Albany	344-5	
Heritage of Western Australia Act—Heritage of Western Australia Amendment Regu-		
lations 1994	347-8	
Local Government Act—		
Local Government (Electoral) Amendment Regulations 1995	362	
City of Kalgoorlie-Boulder (Abolition of Wards) Order No. 1, 1995	357	
City of Rockingham (Ward Boundaries and Representation) Order No. 1, 1995	360-1	
City of Subiaco (Correction of Description of District Boundaries) Order 1995	361 357-60	
Shire of Kojonup (Ward Boundaries and Representation) Order No. 1, 1995		
Poisons Act—Poisons Amendment Regulations (No. 9) 1994	341-43	
Retail Trading Hours Act—		
Retail Trading Hours (Motor Vehicle Dealers) Revocation Order 1995	341	
Retail Trading Hours (Perth) Revocation Order 1995	340	
Retail Trading Hours (Tourism Precincts) Exemption Order 1995	337-40	
GENERAL CONTENTS		
	Page	
Bush Fires Board	335	
Fair Trading	336-41	
Fisheries	335-36	
Health	341-46	
7	947 49	

