

PERTH, TUESDAY, 29 SEPTEMBER 1998 No. 194

PUBLISHED BY AUTHORITY KEVIN J. MCRAE, ACTING GOVERNMENT PRINTER AT 3.30 PM

PUBLISHING DETAILS

The Western Australian *Government Gazette* is published by State Law Publisher for the State of Western Australia on Tuesday and Friday of each week unless disrupted by Public Holidays or unforeseen circumstances (changes to this arrangement will be advertised beforehand on the inside cover).

Special *Government Gazettes* containing notices of an urgent or particular nature are published periodically.

The following guidelines should be followed to ensure publication in the *Government Gazette*.

- Material submitted to the Executive Council prior to gazettal will require a copy of the signed Executive Council Minute Paper and in some cases the Parliamentary Counsel's Certificate.
- Copy should be received by the Manager (Sales and Editorial), State Law Publisher no later than 12 noon on Wednesday (Friday edition) or 12 noon on Friday (Tuesday edition).

Postal address:

State Law Publisher P.O. Box 8448, Perth Business Centre 6849 Delivery address: State Law Publisher Ground Floor, 10 William St. Perth, 6000 Telephone: 9321 7688 Fax: 9321 7536

- Lengthy or complicated notices should be forwarded early to allow for preparation. Failure to observe this request could result in the notice being held over.
- Proofs will be supplied only on request.
- No additions or amendments to material will be accepted by telephone.

Advertisers should note:

- All Notices should be written in 'plain English'.
- Signatures (in particular) and proper names must be legible.
- All copy should be typed and double spaced.
- If it is necessary through isolation or urgency to fax copy, confirmation is not required by post. *If original copy is forwarded later and published, the cost will be borne by the advertiser.*
- Documents not prepared clearly or in the required format for gazettal, will be returned to the sender unpublished.
- Copy received after the deadline will be placed in the following edition irrespective of any date/s mentioned in the copy.

IMPORTANT COPYRIGHT NOTICE

© State of Western Australia

This work is copyright. Apart from any use as permitted under the *Copyright Act 1968*, no part may be reproduced by any process without written permission from the Government Printer, State Law Publisher. Inquiries should be directed to the Manager Sales & Editorial, State Law Publisher, 10 William St, Perth 6000.

Advertising Rates and Payments

EFFECTIVE FROM 1 JULY 1998.

Deceased Estate notices, (per estate)—\$17.70

Real Estate and Business Agents and Finance Brokers Licences, (per notice)—\$41.30

Other articles in Public Notices Section—\$41.30 (except items of an exceptionally large nature. In these instances arrangements will be made for pricing the notice at time of lodging).

All other Notices

Per Column Centimetre—\$8.15

Bulk Notices—\$153.00 per page

Clients who have an account will be invoiced for advertising charges. Clients without an account will need to pay at time of lodging the notice.

COUNTER SALES 1998-99		
(As from 1 July 1998)	¢	
	Φ	
Government Gazette—(General)	2.50	
Government Gazette—(Special)		
Up to 2 pages	2.50	
Over 2 pages	5.00	
Hansard	14.40	
Industrial Gazette	12.80	
Bound Volumes of Statutes	223.00	

IMPORTANT NOTICE

Periodically notices are published indicating a variation in normal publishing arrangements:

- Easter or Christmas editions etc—these notices appear approximately 4 weeks prior to any change.
- Extraordinary gazettes not circulated to all subscribers these notices appear in the following general edition of the gazette.

In all cases notices are published on page 2 and readers are urged to check accordingly prior to contacting State Law Publisher.

JOHN A. STRIJK, Government Printer.

AGRICULTURE

AG401

HORTICULTURAL PRODUCE COMMISSION ACT 1988

Agriculture, Western Australia, South Perth WA 6151.

I, the undersigned Minister for Primary Industry; Fisheries being the Minister charged with the administration of the Horticultural Produce Commission Act 1988 grant, pursuant to Section 14 of the said Act, implementation of an increase in the "Fee for Service" for the Pome, Citrus and Stone Fruit Growers Committee. The new "Fee for Service" rates are as follows—

Commodity	Tray	22 litre container	36 litre container	Bin
Apples	5.5 cents	16.5 cents	22 cents	\$5.32
Pears and Nashi	5.5 cents	16.5 cents	22 cents	\$5.81
to operate from 1 N	lovember 199	8.		

MONTY HOUSE, Minister for Primary Industry; Fisheries.

CS401*

CENSORSHIP ACT 1996

I, Cheryl Lynn Edwardes, being the Minister administering the Censorship Act 1996, acting in the exercise of the powers conferred by Section 15 of that Act, do hereby determine that the publications specified in the schedule below shall be classified as refused publications for the purposes of that Act. Dated this 21st day of September 1998.

CHERYL LYNN EDWARDES, Minister for Labour Relations.

Schedule 15 September 1998 Refused Classification

Publisher

Title or Description Australian Skin (Cat 2) Vol 1 No 5 Hard Core No 72 New Eros, The No 3

Redrock Media Pty Ltd Color-Climax Corporation Bookpress BV

CS402*

CENSORSHIP ACT 1996

I, Cheryl Lynn Edwardes, being the Minister administering the Censorship Act 1996, acting in the exercise of the powers conferred by Section 15 of that Act, do hereby determine that the publications specified in the schedule below shall be classified as restricted publications for the purposes of that Act. Dated this 21st day of September 1998.

CHERYL LYNN EDWARDES, Minister for Labour Relations.

Schedule 15 September 1998 Restricted Classification

Title or Description 40 Plus Vol 7 No 11 Asian Babes Vol 6 No 12 Australian Hustler (Gold Label—Cat 2) Vol 3 No 9 Australian Hustler (Gold Label—Cat 2) Jul 1998 Vol 3 No 7 Australian Penthouse Forum Vol 7 No 4 Australian Rosie, The (Aussie Couples) Summer 1997 No 6 Publisher

Fantasy Publications Ltd Fantasy Publications Ltd JT Publishing Pty Ltd JT Publishing Pty Ltd Forum International Ltd Xpress Australia Pty Ltd

Restricted Classification—continued

Title or Description Australian Rosie, The Sep 1998 No 108 Backside Girls (Silwa Special) No 9 Best of Asian Babes, The Vol 1 Iss 4 Best of Big & Black, The Vol 1 Iss 4 Best of Escort, The No 32 Big Girls Vol 4 No 11 Big Ones (International) Vol 9 No 7 Blow Up No 25 Buttman Vol 1 No 1 Buttman Vol 1 No 2 Club International Vol 27 No 8 Contact Girls Vol 2 No 5 Dinovision Vol 6 No 10 **Encounters Iss 39** Eros Iss 67 Eroticat No 20 Escort Vol 18 No 8 Fantasy Import XXX Vol 2 No 3 Flesh (Čat 2) Iss 71 For Men Iss 97 For Men (The Ultimate Collection) Vol 4 No 2 Freeway Iss 170 Girls of Australian Penthouse, The No 110 Hustler (Canadian Edition) Sep 1998 Vol 1 No 9 Inside Foxy Lady No 70 Link 1998 Iss 10 Live Young Girls Sep 1998 Vol 18 No 8 Mayfair Vol 33 No 8 Men Only Vol 63 No 8 Model Directory Vol 16 No 8 Naughty Neighbors Sep 1998 Vol 4 No 9 New Talent Vol 5 No 7 Only 18 Vol 1 No 5 Penthouse Couples (Black Label Collection) No 50 Penthouse Variations No 71 Pirate Sep 1998 No 51 Pleasure Vol 25 No 143 Posh Wives Jul 1998 No 3 Razzle Vol 16 No 8 Razzle (Readers' Wives) Vol 18 Real Wives Vol 5 No 6 Rodox No 76 Teeny No 5 Triple X No 25 Very Best of High Society, The #98 Vol 15 No 6

Publisher **Xpress Australia Pty Ltd** Silwa Film Fantasy Publications Ltd Fantasy Publications Ltd Paul Raymond Publications Ltd Fantasy Publications Ltd Fantasy Publications Ltd Scandinavian Picture GMBH **Evil Angel Productions Inc Evil Angel Productions Inc** Paul Raymond Publications Ltd Fantasy Publications Ltd Dino Pleasures Pty Ltd Fantasy Publications Ltd Scandinavian Picture GMBH Paul Raymond Publications Ltd Fantasy Publications Ltd Redrock Media Pty Ltd Fantasy Publications Ltd Fantasy Publications Ltd Not Known Gemkilt Publishing Pty Ltd **BRZ** Publications Inc VTO-Video Verlag In Touch Publications Live Periodicals Inc Paul Raymond Publications Ltd Paul Raymond Publications Ltd Paul Raymond Publications Ltd The Score Group Fantasy Publications Ltd Fantasy Publications Ltd Gemkilt Publishing Pty Ltd General Media Communications Inc Private Media Group Pleasure-Verlags GMBH Fantasy Publications Ltd Paul Raymond Publications Ltd Paul Raymond Publications Ltd Fantasy Publications Ltd Color-Climax Corporation MTC GMBH Private Media Group The Crescent Publishing Group

CS403*

CENSORSHIP ACT 1996

I, Cheryl Lynn Edwardes, being the Minister administering the Censorship Act 1996, acting in the exercise of the powers conferred by Section 15 of that Act, do hereby determine that the publications specified in the schedule below shall be classified as unrestricted publications for the purposes of that Act.

Dated this 21st day of September 1998.

CHERYL LYNN EDWARDES, Minister for Labour Relations.

Schedule 15 September 1998 Unrestricted Classification

Title or Description Australian Playboy Sep 1998 Bizarre Jul 1998 Iss 10 Bizarre Aug 1998 Iss 11 H & E Aug 1998 New Zealand Naturist Sep 1998 No 166 Playboy Oct 1998 Vol 45 No 10 Publisher Emap Australia Pty Ltd Not Known Not Known New Freedom Publications Ltd New Zealand Nudist Federation Inc Playboy

HEALTH

HE301*

POISONS ACT 1964

POISONS (AUTHORIZED POSSESSION OF SUBSTANCES) AMENDMENT ORDER (NO. 2) 1998

Made by the Governor in Executive Council under section 41 of the Act.

Citation

1. This order may be cited as the *Poisons (Authorized Possession of Substances) Amendment Order (No. 2) 1998.*

Commencement

2. This order comes into operation on the day on which it is published in the *Gazette*.

Principal order

3. In this order the *Poisons (Authorized Possession of Substances) Order (No.4) 1997** is referred to as the principal order.

[* Published in Gazette 11 November 1997, pp. 6215]

Clause 4 amended

4. The table in clause 3 of the principal order is amended by deleting the entries commencing "Kitty-Kay George" and "Andrew Webster" and substituting the following—

Andrew Wester, Toxicology Unit Manager, Perth

Pathology Service, 243 Great Eastern Highway, Midland ".

By Command of the Governor,

M. C. WAUCHOPE, Clerk of the Executive Council.

HE302*

POISONS ACT 1964

POISONS (AUTHORIZED POSSESSION OF SUBSTANCES) ORDER (NO. 4) 1998

Made by the Governor in Executive Council under section 41 of the Act.

Citation

1. This order may be cited as the *Poisons (Authorized Possession of Substances) Order* (*No. 4) 1998.*

Commencement

2. This order comes into operation on the day on which it is published in the *Gazette*.

Interpretation

- 3. In this order—
 - "Ag WA officers" means the people listed in Schedule 1 to the *Poisons (Authorization to Possess Cannabis) Order 1996**;

"Mrs Chivers" means Dawn Janette Chivers of 8 Fourth Avenue, Burns;

- "premises" means the premises at 8 Fourth Avenue, Burns and used by Mrs Chivers for spinning yarn for weaving into fabric.
- [* Published in Gazette 20 December 1996, pp. 7053-5. For amendments to 31 August 1998 see 1997 Index to Legislation of Western Australia, Table 4, p. 211.]

Possession of certain substance authorized

4. (1) Subject to clause 5 Mrs Chivers is authorized to possess, for the purpose of researching the fibrous properties of hemp for use for spinning yarn for weaving into fabric, not more than 50 kg of the leaves and stems of the cannabis plants grown as part of the experimentation and research referred to in the *Poisons (Authorization to Possess Cannabis) Order 1996.*

(2) The Ag WA officers are authorized to deliver to Mrs Chivers not more than 50 kg of the leaves and stems of the cannabis plants which the Ag WA officers are authorized to possess under the *Poisons (Authorization to Possess Cannabis) Order 1996.*

(3) The authorizations in subclauses (1) and (2) applies in respect of-

- (a) the premises;
- (b) the offices of Agriculture WA at 3 Baron-Hay Court, South Perth; and
- (c) the direct route between those places.

Conditions of authorized possession

- 5. The possession authorized under clause 4 (1) is subject to the conditions that—
 - (a) the cannabis is obtained from an Ag WA officer;
 - (b) on the day on which the order expires Mrs Chivers is to return any unused leaves or stems to an Ag WA officer;
 - (c) when the cannabis is not being used for the purposes referred to in clause 4 (1), Mrs Chivers is to keep it at the premises in a secure manner as directed by the Commissioner of Health; and
 - (d) Mrs Chivers provides to the Commissioner of Health any information relating to the cannabis which is requested by the Commissioner.

Expiry

6. This order expires on 1 August 1999.

By command of the Governor,

M. C. WAUCHOPE, Clerk of the Executive Council.

HE303

Health Act 1911

Health (Meat Inspection, Branding and Processing) Amendment Regulations (No. 2) 1998

Made by the Governor in Executive Council.

1. Citation

These regulations may be cited as the *Health (Meat Inspection, Branding and Processing) Amendment Regulations (No. 2) 1998.*

2. Schedule C to the regulations amended

Schedule C, Table 2 to the *Health (Meat Inspection, Branding and Processing) Regulations 1950** is amended as follows:

- (a) in Part 1, Scale F, after "goat," insert " rabbit, ";
- (b) in Part 2, in the item commencing "Scale D", delete "City of Bunbury";
- (c) in Part 2, in the item commencing "Scale F", insert in the appropriate alphabetical positions
 - " City of Bunbury "; and
 - " City of Rockingham ";
- (d) in Part 2, in the item commencing "Scale G", insert in the appropriate alphabetical position
 - " Shire of Northam ";

- (e) in Part 2, in the item commencing "Scale H", delete "Shire of Northam" and "City of Rockingham".
- [* Reprinted as at 10 September 1992. For amendments to 25 August 1998 see 1997 Index to Legislation of Western Australia, Table 4, pp. 132-3, and Gazette 16 January and 15 May 1998.]

By Command of the Governor,

M. C. WAUCHOPE, Clerk of the Executive Council.

HE304

HEALTH ACT 1911

HEALTH ACT (MOORA TOWNSITE SEWERAGE SCHEME IMPROVEMENT) ORDER 1998

Made by the Governor in Executive Council under section 60.

Citation

1. This order may be cited as the *Health Act (Moora Townsite Sewerage Scheme Improvement)* Order 1998.

Commencement

2. The order comes into operation on the day on which it is published in the Gazette.

Moora Townsite Sewerage Scheme Improvement

3. The Shire of Moora is empowered to undertake the construction of a waste water stablisation pond, together with all necessary associated works, for the purpose of improving the treatment capacity of the existing sewerage scheme serving the Moora Townsite. By Command of the Governor,

M. C. WAUCHOPE, Clerk of the Executive Council.

HE305*

Hospitals and Health Services Act 1927

Hospitals and Health Services (Re-organization of Hospital Boards) Notice (No. 2) 1998

Made by the Governor in Executive Council under section 16 of the Act.

1. Citation

This notice may be cited as the *Hospitals and Health Services* (*Re-organization of Hospital Boards*) Notice (No. 2) 1998.

2. Commencement

This notice comes into operation on the day on which it is published in the *Gazette*.

3. Amalgamation of boards to form new board

The boards mentioned in Division 1 of Schedule 1 are re-organized by amalgamating them to form a new board.

4. Assignment of corporate name to new board

The new board formed under clause 3 is assigned the name "Upper Great Southern Health Service".

5. Constitution of Upper Great Southern Health Service in relation to certain public hospitals

The Upper Great Southern Health Service is constituted in relation to the public hospitals mentioned in Division 2 of Schedule 1.

Schedule 1 — Formation and constitution of Upper Great Southern Health Service

[cls. 3 and 5]

Division 1 — Amalgamated boards

Dumbleyung District Memorial Hospital Board

Kondinin District Hospital Board

Kukerin Nursing Post Board

Lake Grace and Districts Health Service

Narrogin Regional Hospital Board

Pingelly District Hospital Board

Wagin Health Service

Wickepin Health Service

Williams Medical Centre Board

Division 2 — Public hospitals: Upper Great Southern Health Service

- Dumbleyung District Memorial Hospital
- Kondinin District Hospital
- Kukerin Nursing Post
- Lake Grace District Hospital
- Narrogin Regional Hospital
- Pingelly District Hospital
- Wagin District Hospital
- Wickepin District Hospital
- Williams Medical Centre

By Command of the Governor,

M. C. WAUCHOPE, Clerk of the Executive Council.

HE306*

Hospitals and Health Services Act 1927

Hospitals and Health Services (Directions for Re-organization of Hospital Boards) Instrument (No. 2) 1998

Made by the Governor in Executive Council under section 16(4) of the Act.

1. Citation

This instrument may be cited as the *Hospitals and Health* Services (Directions for Re-organization of Hospital Boards) Instrument (No. 2) 1998.

2. Commencement

This instrument comes into operation immediately after the re-organization notice comes into operation.

3. Interpretation

In this instrument —

- "commencement day" means the day on which this instrument comes into operation;
- **"former board"** means a board mentioned in Division 1 of Schedule 1 to the re-organization notice;
- "re-organization notice" means the Hospitals and Health Services (Re-organization of Hospital Boards) Notice (No. 2)1998;
- **"Upper Great Southern Health Service"** means the board assigned that corporate name under clause 4 of the re-organization notice.

4. Transfer of assets and liabilities of former boards

It is directed that, on the commencement day —

- (a) any real or personal property or moneys vested in, acquired by, or under the control of a former board, and any other rights of a former board, are transferred to the Upper Great Southern Health Service;
- (b) any moneys payable to, or appropriated for the purposes of, a former board become payable to, or appropriated for the purposes of, the Upper Great Southern Health Service;
- (c) all obligations and liabilities of a former board, including contingent liabilities, become obligations and liabilities of the Upper Great Southern Health Service;

- (d) any agreement or instrument to which a former board is a party has effect as if the Upper Great Southern Health Service were substituted for the former board;
- (e) all proceedings commenced by or against a former board and pending on the commencement day are to be taken to be proceedings pending by or against the Upper Great Southern Health Service;
- (f) anything done or omitted to be done in relation to the property, moneys, rights, obligations and liabilities referred to in paragraphs (a), (b) and (c) before the commencement day by, to or in respect of a former board (to the extent that that thing has any force or effect) is to be taken to have been done by, to or in respect of the Upper Great Southern Health Service; and
- (g) the Upper Great Southern Health Service becomes the owner of all of a former board's registers, documents, books and other records, however compiled, recorded or stored, and of any tape, disc or other device or medium relating to such records.

5. Financial reporting of former boards

It is directed that, despite section 54 of the *Financial Administration and Audit Act 1985*, Upper Great Southern Health Service is to be the accountable authority of a former board for the purposes of the report required by section 66 of that Act with respect to the period from 1 July 1998 to the date on which this instrument comes into operation.

6. Staff of former boards

It is directed that —

- (a) on the commencement day, any person employed or engaged by a former board immediately before that day ceases to be so employed or engaged and is employed or engaged by the Upper Great Southern Health Service;
- (b) the operation of paragraph (a) in relation to a person does not
 - (i) affect the person's remuneration or terms and conditions of employment;
 - (ii) prejudice the person's existing or accruing rights;
 - (iii) affect any rights under a superannuation scheme; or
 - (iv) interrupt continuity of service;

and

(c) a person is not entitled to receive any payment or other benefit by reason only of having ceased to be employed or engaged by a former board as a result of paragraph (a).

7. References to former boards

It is directed that any reference to a former board in any instrument, contract, offer of employment or legal proceedings made or commenced before the commencement day is to be read and construed as a reference to the Upper Great Southern Health Service.

By Command of the Governor,

M. C. WAUCHOPE, Clerk of the Executive Council.

HE307*

Hospitals and Health Services Act 1927

Hospitals and Health Services (Upper Great Southern Health Service Appointments) Instrument 1998

Made by the Governor in Executive Council under section 15 of the Act.

1. Citation

This instrument may be cited as the *Hospitals and Health* Services (Upper Great Southern Health Service Appointments) Instrument 1998.

2. Commencement

This instrument comes into operation immediately after the re-organization notice comes into operation.

3. Interpretation

In this instrument —

- **"former board"** means a board mentioned in Division 1 of Schedule 1 to the re-organization notice;
- "re-organization notice" means the Hospitals and Health Services (Re-organization of Hospital Boards) Notice (No. 2) 1998;

"Upper Great Southern Health Service" means the board assigned that corporate name under clause 4 of the re-organization notice.

4. Termination of tenure (members of former boards)

The term of tenure of every member of a former board who holds office on the coming into operation of this instrument is terminated.

5. Appointments to constitute the Upper Great Southern Health Service

- (1) The persons mentioned in Schedule 1 to this instrument are appointed to constitute the Upper Great Southern Health Service for the period —
 - (a) in the case of the persons mentioned in Division 1 of that Schedule — from the date on which this instrument comes into operation to 30 September 1999;
 - (b) in the case of the persons mentioned in Division 2 of that Schedule — from the date on which this instrument comes into operation to 30 September 2000; and
 - (c) in the case of the persons mentioned in Division 3 of that Schedule the date on which this instrument comes into operation to 30 September 2001,

with both dates in that period being inclusive.

(2) The persons mentioned in Schedule 2 to this instrument are appointed as the deputies of the members of the Upper Great Southern Health Service as specified in that schedule.

Schedule 1 — Appointments to Upper Great Southern Health Service

[cl. 5(1)]

Division 1 — Appointments to 30 September 1999

Beryl Jean Hall

Ann Felicity James

Robert Grant Lukins

Division 2 — Appointments to 30 September 2000

Andrew James Coad

Terry Barrett Park

John Kelvin Nagel

Division 3 — Appointments to 30 September 2001

Henry Anthony Baxter

Sydney Raymond Martin

Moya Carne

Schedule 2 — Deputies

[cl.5(2)]

Deputy	Member
Helen Isobel Gooding	Beryl Jean Hall
Wayne Francis Gibson	Ann Felicity James
Shelley Anne Joyce	Robert Grant Lukins
Michael James Clark	Andrew James Coad
Mary Rose Graham	Terry Barrett Park
Margaret Kaye Watts	John Kelvin Nagel
Colin Ross Hemley	Sydney Raymond Martin
Dianne Margaret Warren	Moya Carne
	·

By Command of the Governor,

M. C. WAUCHOPE, Clerk of the Executive Council.

HERITAGE COUNCIL

HR401*

Government of Western Australia

HERITAGE OF WESTERN AUSTRALIA ACT 1990

NOTICE OF ENTRY OF PLACES IN THE REGISTER OF HERITAGE PLACES

Notice is hereby given in accordance with Section 51(2) of the Heritage of Western Australia Act 1990 that, pursuant to directions from the Minister for Heritage, the places described in Schedule 1 have been entered in the Register of Heritage Places on a permanent basis with effect from today.

Schedule	1	
Somoan	-	

Name	Location	Description of Place
St Joseph's Convent	49 Moran Street, Boulder	Boulder Lots 234 and 235, being the whole of the land comprised in Certificate of Title Volume 2117 Folio 301.
Mechanics' Institute, Guildford	Meadow Street, Guildford	Guildford Town Lots D and 193, being the whole of the land comprised in Certificate of Title Volume 1295 Folio 311.
Fmr Moulton's House	27 Meadow Street, Guildford	Portion of Guildford Town Lot 56, being the whole of the land comprised in Certificate of Title Volume 1131 Folio 168.
Kalgoorlie Primary School	Cnr Dugan & Cassidy Streets, Kalgoorlie	Kalgoorlie Lot 4822, being Crown Reserve 3707 and being the whole of the land com- prised in Crown Land Record Volume 3043 Folio 901.
Forrest Homestead	Picton	That part of Wellington Location 38, being part of the land comprised in Certificate of Title Volume 1444 Folio 290 as is defined in HCWA survey drawing No 0381 prepared by Steffanoni Ewing & Cruickshank Pty Ltd.

Name	Location	Description of Place
Coolgardie Fire Station	66 Sylvester Street, Coolgardie	Coolgardie Town Lot 134, being the whole of the land comprised in Certificate of Title Volume 109 Folio 1.
Holy Trinity Anglican Church	Hampton Street, Roebourne	Roebourne Town Lots 152 to 156 inclusive, being the whole of the land comprised in Certificates of Title Volume 35 Folios 14 to 18 respectively.
Dewar's House	15 Weld Street, Gingin	Gingin Town Lot 29, being the whole of the land comprised in Certificate of Title Vol- ume 1601 Folio 73.

Schedule 1—continued

HR402*

NOTICE OF ADVICE REGARDING REGISTRATION OF CROWN PROPERTY

In accordance with the requirements of Section 47 (5) of the Heritage of Western Australia Act, the Heritage Council hereby gives notice that it has advised the Minister for Heritage that the places listed in Schedule 2 should be entered in the Register of Heritage Places on an interim basis. The Heritage Council hereby gives notice of the **interim registration** and invites submissions on the matter; submissions must be in writing and should be forwarded to the following address not later than 10th November 1998.

The Director, Office of the Heritage Council

108 Adelaide Terrace East Perth WA 6004

The places listed in Schedule 2 are vested in the Crown, or in a person on behalf of the Crown, in right of the State.

Schedule 2		
Place	Location	Description of Place
North Perth Police Station	81 Angove Street, North Perth	Swan Location 11344, being Crown Reserve 41541 and being the whole of the land com- prised in Crown Land Record Volume 3092 Folio 503
Old Cable Station	2 Curtin Avenue, Cottesloe	Portions of Cottesloe Lots 346 and 225, be- ing Crown Reserve 30806 and being the whole of the land comprised in Crown Land Record Volume 3031 Folio 928.

Dated this 29th day of September 1998.

IAN BAXTER, Director, Office of the Heritage Council.

LOCAL GOVERNMENT

LG301*

HEALTH ACT 1911

SHIRE OF KULIN HEALTH LOCAL LAWS 1998

Made by the Council of the Shire of Kulin

Citation

1. These local laws may be cited as the "Shire of Kulin Health Local Laws 1998".

Incorporation by Reference

- 2. (i) In these local laws, "The Shire of Plantagenet Health Local Laws 1997";
 - (a) means *The Shire of Plantagenet Health Local Laws 1997* published in the *Government Gazette*, special edition number 69, on the 30 March 1998; and
 - (b) does not include any amendments that might be made to those Local Laws
 - (ii) Subject to the modifications set out in the Schedule, *The Shire of Plantagenet Health Local Laws 1997* are incorporated with and form part of these Local Laws.

Repeal

3. (1) The Health Local Laws adopted by the Shire of Kulin and published in the *Government Gazette* on 13 April 1933 and amended from time to time, are repealed; and

(2) The Health Local Laws adopted by the Shire of Kulin on 16 October 1956 and published in the *Government Gazette* on 13 February 1957 and amended from time to time, are repealed.

SCHEDULE

Modifications to The Shire of Plantagenet Health Local Laws 1997

Item	Sections Affected	Description
1.	1.1	Delete Section 1.1 and substitute the following:
		"1.1 These local laws may be cited as the "Shire <i>of Kulin Health Local Laws 1998</i> "."
2.	1.2	Delete Section 1.2.
3.	1.3 (1), and Schedules 1-12	Delete "Shire of Plantagenet" wherever it occurs and substitute "Shire of Kulin".
4.	2.1.5 (1)(c)(ii)	Insert the word "flap" before the word "valve".
5.	2.1.9 (2)	In the first line, delete the word "a" before the words "the premises".
6.	3.2.4 (1)	In the first line, delete the word "of" before the "occupy" and substitute the word "or".
7.	3.3.2	In the first line, delete the word "for" before the words "a rainwater tank" and substitute the word "from".
8.	4.2.10 (2)(a)(i)	In subsection (2)(a)(i), delete the last word "or" and substitute "and".
9.	4.2.10 (2)(a)(ii)	In subparagraph (ii), delete the word "suitable" and substitute "unsuitable".
10.	4.2.13	After section 4.2.12, insert a new section as follows: "4.2.13 The whole district is specified as the area within which the provisions of Section 112A of the Act, shall operate and have effect."
11.	4.3.1	Delete the definition of "butchers' waste" and substitute—
		' "butchers' waste" includes animal skeletons and rib cages from a boning room and the inedible products of an abattoir.'.
12.	5.2.4 (1)	Delete the words "of the Council" after the word "District" in the second line.
13.	5.3.3 (1)(b)(ii)	Insert the word "a" before the word "minimum".
14.	5.3.3 (2)(a)	Delete the word "to" after the word "Officer" and substitute a comma.
15.	5.3.3 (2)(b)	In the second line, delete the word "of" before the word "other" and substitute the word "or".
16.	6.1.4	In paragraph (c), delete the words "of flies" and insert them on the next line, aligned with the first word of the section.
17.	7.3.1 and 7.3.2	In PART 7, delete Division 3—Skin Penetration.
18.	8.2.5	Delete paragraph (e) and insert a new subsection (6) as follows:
		"(6) Paragraphs (b) and (c) of subsection (5) do not apply to a serviced apartment."
19.	8.3.9	In paragraph (i), delete the comma after the word "bedding" and insert a comma after the word "furniture".
20.	9.4.1	Delete the definition of "exempt laundry" .
21.	9.4.1	In the definition of "laundry" , delete the words "an exempt laundry or".
22.	9.4.2 d	Delete the word "withdrawn" and substitute "with- raw".
23.	9.4.3	Delete the word "except" from the first line of sub- section (1)(a).
24.	10.1.1	In subsection (2), delete the words "of this section".
25.	Schedule 2	In the title, insert the words "REGISTRATION OF" before the words "A LODGING HOUSE".

Passed at a meeting of the Council of the Shire of Kulin held on the 8th day of July 1998. The Common Seal of the Shire of Kulin was hereunto affixed in the presence of— On this 13th day of July 1998.

> J. M. SULLIVAN, Acting Shire President. G. HADLOW, Chief Executive Officer.

Consented to-

RICHARD LUGG, delegate of Executive Director, Public Health. Dated this 2nd day of September 1998.

LG401*

SHIRE OF ROEBOURNE

It is hereby notified for public information that Anya Christina Long has been appointed to the position of Shire Ranger effective from the 31st day of August 1998 and John Anthony Scotland has been appointed to the position of Shire Ranger effective from the 14th day of September and is authorised on behalf of the Shire of Roebourne to enforce and administer the provisions of the following Acts and Regulations as an Authorised Person within the Shire of Roebourne—

Local Government Act 1995

Local Government Miscellaneous Provisions Act 1995

Dog Act 1976 (as amended)

Litter Act (as amended)

Control of Vehicles (Off Road Areas) Act 1978 (as amended)

and all other Local Laws and/or Regulations administered or enforced by the Shire of Roebourne.

BUSH FIRES ACT 1954

Shire of Roebourne

It is hereby notified for public information that the following persons have been appointed in accordance with the provisions of the Bush Fires Act 1954 (as amended) as a Bush Fire Control Officer for the Shire of Roebourne—

John Anthony Scotland, Deputy Chief Bush Fire Control Officer Anya Christina Long

LG402

BUSH FIRES ACT 1954

METROPOLITAN FIRE DISTRICT

Note to all owners and/or occupiers of land in the following Local Authorities—Town of Claremont, Town of Cottesloe, Town of Mosman Park and Shire of Peppermint Grove.

Pursuant to the powers contained in Section 33 of the above Act, you are hereby required on or before 30 November 1998 or within fourteen days of the date of your becoming owner or occupier should this be after 30 November 1998 and thereafter up to and including 31 March 1999 to have a fire break, clear of all flammable materials, at least 3 metres wide immediately inside all external boundaries of the land and also immediately surrounding all buildings situated on the land.

If it is considered to be impracticable for any reason to clear fire breaks as required by this notice, you may apply to the council or its duly authorised officer not later than 15 November 1998 for permission to provide fire breaks in alternative positions on the land. If permission is not granted by the Council or its duly authorised officer, you shall comply with the requirements of this notice.

The penalty for failing to comply with this notice is a fine of not more than \$1000 and a person in default is also liable, whether prosecuted or not, to pay the cost of performing the work directed in this notice if it is not carried out by the owner or occupier by the date required by this notice.

The requirements of this notice should be carried out by means other than burning eg. mowing, rotary hoeing.

Burning Rubbish or Refuse

A person shall not—

(a) without the written approval of the Manager Environmental Services, and

- (b) except in accordance with the terms and conditions to which the approval is subject, set fire to, or cause to be set on fire, any rubbish or refuse either;
 - (i) in any incinerator, or
 - (ii) on the ground

In addition, Officers appointed under the Bush Fires Act 1954, whose names are contained on the undermentioned list, are hereby authorised by the Council's named to issue permits to set fire to the bush on their behalf within the gazetted boundaries of their Councils which lie within the Metropolitan Fire District.

By Order of Town of Claremont	R. STEWART, Chief Executive Officer.
By Order of Town of Cottesloe	B. AUSTIN, Chief Executive Officer.
By Order of Town of Mosman Park	T. J. HARKEN, Chief Executive Officer.
By Order of Shire of Peppermint Grove	G. SIMPSON, Chief Executive Officer.
Schedule:	
David Roper	Town of Mosman Park and Shire of Peppermint Grove
Greg Lyons	Town of Cottesloe
Kevin James Pond	Town of Claremont

LG403

SHIRE OF BROOKTON

EXTENSIONS TO BROOKTON TOWNSITE SEWERAGE SCHEME

An application will be made to the Executive Director of Public Health for approval of an extension to the Brookton town site Sewerage Scheme to include Lots 147, 148, 149 and 150 Withall Street, Lots 161, 162 Gaynor Street and Lot 163 Corberding Road.

Construction of the extension is expected to cost \$65,000. The finance will be funded by a loan. Plans for the proposed extensions may be viewed at the Shire Office, White Street, Brookton or by arrangement with the Environmental Health Officer/Building Surveyor on (08) 9642 1106. Dated this 10th day of September 1998.

IAN CURLEY, Chief Executive Officer.

LG404

DOG ACT 1976

City of Belmont

It is hereby notified for public information that the following persons have been appointed under the provisions of the Dog Act 1976 for the City of Belmont, effective 18th September 1998.

Registration Officers— Allan Stanley Reed Alexander John Butcher Kevin Ronn Phillips Jozef Zygadlo Samantha Edda Cristina Marciano Rebecca Jane Anderson Margaret Susan Lambert Carol Anne McQueen Bethwyn Walshaw Simone Caroline King

All previous appointments are hereby cancelled.

LG405

BUSH FIRES ACT 1954

City of Belmont

1998/99 Firebreak Notice

Notice to all owners and or occupiers of land in the City of Belmont.

Pursuant to the powers contained in Section 38 of the Bush Fires Act 1954 (as amended) you are hereby required on or before the 30th day of November 1998, or within fourteen days of the date of you becoming the owner or occupier should this be after the 30th day of November 1998, to remove from the land owned or occupied by you all flammable material as to clear firebreaks in accordance with the following and thereafter to maintain the land or firebreaks clear of flammable material up to and including the 31st day of March 1999, in such positions and to such dimensions as required by this notice.

- (1) Where the area of land is less than 3000 square metres remove all inflammable material from the whole of the land.
- (2) Where the area of land is 3000 square metres or more a firebreak must be provided not less than 2.5 metres in width inside and along the whole of the external boundaries of the land.
- (3) Where the area of land is 3000 square metres or more provide a firebreak not less than two (2) metres in width immediately abutting all buildings, outbuildings, sheds etc, with all overhanging branches, trees, limbs etc to be trimmed back clear of all firebreaks and removed from the land.

If for any reason it is considered impractical to clear firebreaks or to remove the flammable material from the land as required by this Notice, application must be made in writing to the Council or its duly Authorised Officer on or before the 15th day of November 1998 for permission to provide firebreaks in alternative positions or take alternative action to abate a fire hazard. If permission is not granted by the Council or its duly Authorised Officer you shall comply with the requirements of this Notice in its entirety.

Penalty: The penalty for failing to comply with this Notice is a fine of not more than \$1,000 and a person in default is also liable whether prosecuted or not, to pay the cost of performing the work directed in this Notice, if it is not carried out by the owner or occupier by the date required by this Notice.

Note: The requirements of this Notice should be carried out by means other than burning, ie. Mowing, rotary hoeing, ploughing, scarifying or cultivating.

BRUCE R. GENONI, Chief Executive Officer.

LG406

BUSH FIRES ACT 1954

City of Belmont

APPOINTMENT OF OFFICERS

It is hereby notified for public information that in accordance with Section 38 of the Act, the Council of the City of Belmont have appointed the following Officers—

Chief Fire Control Officer— Allan Stanley Reed Deputy Chief Fire Control Officer— Alexander John Butcher Fire Control Officers— Kevin Ronn Phillips Jozef Zygadlo Darryl King

All previous appointments are hereby cancelled.

PLANNING

PD401*

WESTERN AUSTRALIAN PLANNING COMMISSION

METROPOLITAN REGION SCHEME (SECTION 33) AMENDMENT REGIONAL ROADS (PART 4)

CALL FOR PUBLIC SUBMISSIONS

File No: 809-2-1-56.

Amendment No: 1003/33.

The Western Australian Planning Commission intends to amend the Metropolitan Region Scheme for land in the Cities of Bayswater, Cockburn, Gosnells, Perth, Stirling and Subiaco, the Town of Cambridge and the Shire of Swan and is seeking public comment.

The purpose of the amendment is to revise the reservation and land requirements for ten existing and proposed Regional Roads (Controlled Access Highways, Other Major Highways and Important Regional Roads).

The procedure for amending the Scheme, as set out in section 33 of the Metropolitan Region Town Planning Scheme Act, is to be used to advertise this proposal. Public submissions are invited and the amendment will eventually be put to Parliament for final approval. In accordance with the procedure in section 33, the Hon Minister for Planning has approved the amendment for public display and for the calling of submissions.

Copies of the amending plans and detail plans showing the proposed changes to the zones and reservations of the Scheme, and the Commission's *Amendment Report* which explains the various proposals, will be available for public inspection from Monday 31 August 1998 to Friday 4 December 1998 at each of the following places—

- Ministry for Planning 1st Floor Albert Facey House 469 Wellington Street PERTH
- Main Roads WA Waterloo Crescent EAST PERTH
- J S Battye Library Alexander Library Building Cultural Centre Francis Street NORTHBRIDGE

Council Offices of the municipalities of-

- City of Bayswater
- City of Cockburn
- City of Fremantle
- City of Gosnells
- · City of Perth
- City of Stirling
- · City of Subiaco
- Town of Cambridge
- · Shire of Swan

Any person who desires to make a submission either supporting or objecting to any provisions of the proposed amendment should do so on the Form 6A. This submission form is available on request from the display locations and is also contained in the explanatory *Amendment Report*.

Submissions must be lodged with the-

Secretary Western Australian Planning Commission 469 Wellington Street PERTH WA 6000

on or before 5.00pm Friday 4 December 1998. Late submissions will not be considered.

PETER MELBIN, Secretary, Western Australian Planning Commission.

PD402*

TOWN PLANNING AND DEVELOPMENT ACT 1928

ADVERTISEMENT OF APPROVED TOWN PLANNING SCHEME AMENDMENT

CITY OF CANNING

TOWN PLANNING SCHEME NO 29-AMENDMENT NO 9

Ref: 853/2/16/30 Pt 9

It is hereby notified for public information, in accordance with Section 7 of the Town Planning and Development Act, 1928 (as amended) that the Hon Minister for Planning approved the City of Canning Town Planning Scheme Amendment on 19 September 1998 for the purpose of:

- 1. Scheme Map Modification: Delete the link road affecting Lot 112 Burton Street, Lot Pt 28 and Lot 27 Hamilton Street.
- 2. Scheme Text Modification: Delete Clause 6.

M. S. LEKIAS, Mayor. I. F. KINNER, Chief Executive Officer.

PD403*

TOWN PLANNING AND DEVELOPMENT ACT 1928

ADVERTISEMENT OF APPROVED DISTRICT PLANNING SCHEME AMENDMENT

CITY OF STIRLING

DISTRICT PLANNING SCHEME NO 2-AMENDMENT NO 320

Ref: 853/2/20/34 Pt 320

It is hereby notified for public information, in accordance with Section 7 of the Town Planning and Development Act, 1928 (as amended) that the Hon Minister for Planning approved the City of Stirling Town Planning Scheme Amendment on 21 September 1998 for the purpose of rezoning Lots 356, 360 & 361 Cottonwood Crescent, Lots 362-365 and 878 Shannon Road, Pt Lots 6, 175 and 176 Yirrigan Drive, Pt Lot 174 Dianella Drive and Pt Lot 178 Sycamore Rise, Dianella and the closed road between these lots from "Special Use—Media Establishments" to "Low Density Residential R20".

D. C. VALLELONGA, Mayor. R. A. CONSTANTINE, Acting Chief Executive Officer.

PD404*

TOWN PLANNING AND DEVELOPMENT ACT 1928

ADVERTISEMENT OF APPROVED DISTRICT PLANNING SCHEME AMENDMENT

CITY OF STIRLING

DISTRICT PLANNING SCHEME NO 2-AMENDMENT NO 331

Ref: 853/2/20/34 Pt 331

It is hereby notified for public information, in accordance with Section 7 of the Town Planning and Development Act, 1928 (as amended) that the Hon Minister for Planning approved the City of Stirling Town Planning Scheme Amendment on 23 September 1998 for the purpose of rezoning Lots 46, 47 & 48 (HN 196—200) West Coast Highway, Scarborough from "Residential R40" to "Special Use Zone—Holiday Units and Restaurant" and adding the use to Schedule 11 of the Scheme.

D. C. VALLELONGA, Mayor. R. A. CONSTANTINE, Acting Chief Executive Officer.

PD405*

TOWN PLANNING AND DEVELOPMENT ACT 1928

TOWN PLANNING SCHEME AMENDMENT AVAILABLE FOR INSPECTION

TOWN OF CLAREMONT

TOWN PLANNING SCHEME NO 3—AMENDMENT NO 66

Ref: 853/2/2/3 Pt 66

Notice is hereby given that the local government of the Town of Claremont has prepared the abovementioned scheme amendment for the purpose of amending the Scheme Text by inserting a new Clause 65 into Division 3 "Town Centre Zone" relating to development standards for properties abutting Walt Drabble Lane including provisions relating to Design Guidelines and relaxation of car parking requirements.

Plans and documents setting out and explaining the scheme amendment have been deposited at Council Offices, 308 Stirling Highway, Claremont and at the Western Australian Planning Commission, Albert Facey House, 469 Wellington Street, Perth, and will be available for inspection during office hours up to and including 10 November 1998.

Submissions on the scheme amendment may be made in writing on Form No 4 and lodged with the undersigned on or before 10 November 1998.

This amendment is available for inspection in order to provide an opportunity for public comment and it should not be construed that final approval will be granted.

R. J. STEWART, Chief Executive Officer.

PD406*

TOWN PLANNING AND DEVELOPMENT ACT 1928

ADVERTISEMENT OF APPROVED TOWN PLANNING SCHEME AMENDMENT

SHIRE OF CHAPMAN VALLEY

TOWN PLANNING SCHEME NO 1-AMENDMENT NO 19

Ref: 853/3/17/1 Pt 19

It is hereby notified for public information, in accordance with Section 7 of the Town Planning and Development Act, 1928 (as amended) that the Hon Minister for Planning approved the Shire of Chapman Valley Town Planning Scheme Amendment on 17 September 1998 for the purpose of:

- 1. Rezoning Victoria Location 6209 Hickety Road, Hickety from "General Farming" to "Special Rural" and amending the Scheme Maps accordingly.
- Modifying Appendix 6 of the Scheme to read as follows: "Area No 8—Portion of Victoria Location 2502, Nanson-Howatharra Road and Victoria Location 6209, Hickety Road".

N. P. EXTEN, President. G. EDWARDS, Chief Executive Officer.

PD407*

TOWN PLANNING AND DEVELOPMENT ACT 1928

TOWN PLANNING SCHEME AMENDMENT AVAILABLE FOR INSPECTION SHIRE OF KALAMUNDA

DISTRICT PLANNING SCHEME NO 2-AMENDMENT NO 191

Ref: 853/2/24/16 Pt 191

Notice is hereby given that the local government of the Shire of Kalamunda has prepared the abovementioned scheme amendment for the purpose of rezoning Lot 1, Part Lot 20 and Lot 40 West Sultana Road, and Part Lot 552 Dundas Road, High Wycombe from 'Rural' and 'Special Rural' to 'Mixed Use' and 'Light Industry'.

Plans and documents setting out and explaining the scheme amendment have been deposited at Council Offices, 2 Railway Road, Kalamunda and at the Western Australian Planning Commission, Albert Facey House, 469 Wellington Street, Perth, and will be available for inspection during office hours up to and including 10 November 1998.

Submissions on the scheme amendment may be made in writing on Form No 4 and lodged with the undersigned on or before 10 November 1998.

This amendment is available for inspection in order to provide an opportunity for public comment and it should not be construed that final approval will be granted.

TOWN PLANNING AND DEVELOPMENT ACT 1928

ADVERTISEMENT OF APPROVED TOWN PLANNING SCHEME AMENDMENT

SHIRE OF SERPENTINE-JARRAHDALE

TOWN PLANNING SCHEME NO 2—AMENDMENT NO 58

Ref: 853/2/29/3 Pt 58

It is hereby notified for public information, in accordance with Section 7 of the Town Planning and Development Act, 1928 (as amended) that the Hon Minister for Planning approved the Shire of Serpentine-Jarrahdale Town Planning Scheme Amendment on 19 September 1998 for the purpose of amending the Scheme Text by:

- 1. Adding after 'Conservation Zone' in sub-clause 3.1.1 the following additional zone "Agriculture Protection Zone"
- 2. Adding after Clause 5.14.6 'Conservation Zone' the following clause:
 - 5.15 AGRICULTURE PROTECTION ZONE
 - 5.15.1 The intent of the Agriculture Protection zone is to:
 - (i) protect existing and potential agricultural production areas from inappropriate subdivision and land use;
 - (ii) identify land that should have a level of agricultural protection over and above that which is provided for in the Rural zone. Such land should include land identified as good quality in the Land Capability Assessment for Annual and Perennial Horticulture and Grazing mapping, prepared by Agriculture Western Australia; and
 - (iii) acknowledge the policy provisions of the Shire of Serpentine-Jarrahdale Rural Strategy (April 1994 as amended) pertaining to the Agriculture Protection Policy Area.
 - 5.15.2 The objectives for the Agriculture Protection Zone are:
 - (a) to ensure that productive agricultural enterprises remain the primary land use and to maintain the integrity of agricultural infrastructure; and
 - (b) to support and protect agricultural and horticultural industries through:
 - reduced pressure for fragmentation of land to other land uses;
 - resource security for agricultural enterprise;
 - maintenance of relative land values and rates levied.
 - 5.15.3 Council will adopt proactive and co-operative approaches with landowners in this Zone to address environmental, catchment, and land degradation problems so that land and environmental values are maintained and rehabilitated.
 - 5.15.4 Before including land within the Agriculture Protection Zone Council may require the owners of the land to prepare a submission in support of its inclusion and any submission shall include those matters set down in sub-clause 5.9.3 of this Scheme.
 - 5.15.5 A description of the land included in the Agriculture Protection Zone together with the uses permitted and any special provisions relating to the land are set out in Appendix 4E. Such uses will generally be in accordance with the recommended landuses for the Agricultural Protection Policy Area of the Rural Strategy subject to land capability and suitability considerations.

Land uses selected will be on the basis that they will not conflict with, or they will contribute to protecting the viability of the agricultural use.

- 5.15.6 In addition to the provisions contained in Appendix 4E and other such provisions of the Scheme as may affect it any land which is included in the Agriculture Protection Zone shall be subject to the following conditions:
 - (a) Council will only support subdivision of land in the zone provided the lots are no less than 60 hectares in area, unless it can be established that the lot proposed is suitable for and can sustain horticultural pursuits.

Where it can be established through an evaluation of soil and landform, water supply, clearing controls, climate and servicing that the land is suitable for horticultural pursuits, Council may support a reduction in lot size to no less than 40 hectares.

- (b) The relevant guidelines contained within the Council's Planning Guidelines for Nutrient Management dated May 1994 (as amended) shall apply to the use and development of land.
- 5.15.7 The incentives for these agriculture protection measures will be a reduction in the general rural rate which shall be set at 50% unless otherwise amended by Council.
- 3. Adding a new Appendix 4E as follows: APPENDIX 4E AGRICULTURE PROTECTION ZONE Provisions relating to Specified Areas
- 4. Adding to the list of Zones in Table 1 AGRICULTURE PROTECTION ZONE and inserting in the columns of Use Classes under Zones the words "see Appendix 4E".

5. Adding to the notation to the Scheme Map by including the following notation under the heading Zones-

Agriculture Protection Zone-light green fill, red border and a red letter "AP".

6. Inserting after "Hotel" a definition of "Horticultural Pursuit" in appendix 1 which reads:

"horticultural pursuit"—means the use of land for any purpose set out hereunder and the use of buildings normally associated therewith:

- (a) The growing of grapes, vegetables, fruit, cereals or food crops;
- (b) The growing of vines, trees, plants, shrubs or flowers for replanting;
- (c) The sale of produce grown solely on the lot or on any adjoining or nearby lot forming part of the same landholding used for horticultural pursuits.

C. RANKIN, President. N. D. FIMMANO, Chief Executive Officer.

PD409*

TOWN PLANNING AND DEVELOPMENT ACT 1928

ADVERTISEMENT OF APPROVED TOWN PLANNING SCHEME AMENDMENT

SHIRE OF WYNDHAM-EAST KIMBERLEY

TOWN PLANNING SCHEME NO 4-AMENDMENT NO 36

Ref: 853/7/5/6 Pt 36

It is hereby notified for public information, in accordance with Section 7 of the Town Planning and Development Act, 1928 (as amended) that the Hon Minister for Planning approved the Shire of Wyndham-East Kimberley Town Planning Scheme Amendment on 21 September 1998 for the purpose of:

- 1. Rezoning Lot 2420 Casuarina Way, Lakeside—Kununurra from Special Foreshore Reserve to Special Site Zone (Tourist Accommodation).
- 2. Adding to Appendix 4—Special Sites

Use	Lot/Reserve No	Location	Permitted Use
Tourist Accommodation	Lot 2420	Casuarina Way Lakeside	As part of a development application, Council shall require a full assess- ment report prepared to the satisfac- tion of the Water and Rivers Commission to address the following issues:
			(a) on-site drainage
			(b) on-site nutrient retention
			(c) water management
			(d) vegetation retention
			(e) conservation of valuable ecosystems.

3. Adding to Appendix No 3—Interpretations the following:

"Tourist Accommodation: means accommodation specifically designed for and occupied by tourists on a short term basis and includes motel units, hostels, chalets and the like but does not include caravans or tents".

POLICE

PE301*

Police Act 1892

Police Districts Notice 1998

Given by the Governor in Executive Council under section 39.

1. Citation

This notice may be cited as the Police Districts Notice 1998.

2. Interpretation

In this notice —

"local government district" means an area of the State declared to be a district under section 2.1 of the *Local Government Act 1995*.

3. Police Districts established

- (1) The Police Districts defined in Schedule 1 are established for the purposes of the Act.
- (2) For information a plan showing the approximate boundaries of the Police Districts defined in Part 1 of Schedule 1 is set out in Schedule 2.
- (3) For information a plan showing the approximate boundaries of the Police Districts defined in Part 2 of Schedule 1 is set out in Schedule 3.

4. **Revocation**

The Police Districts Notice 1996 is revoked.

District	Definition	
Albany	The area consisting of these local government districts and all islands adjacent to the districts:	
	Albany, Broomehill, Cranbrook, Denmark, Gnowangerup, Jerramungup, Katanning, Kent, Kojonup, Plantagenet, Ravensthorpe, Tambellup, Woodanilling.	
Bunbury	The area consisting of these local government districts and all islands adjacent to the districts:	
	Augusta-Margaret River, Boyup Brook, Bridgetown-Greenbushes, Bunbury, Busselton, Capel, Collie, Dardanup, Donnybrook, Harvey, Mandurah, Manjimup, Murray, Nannup and Waroona.	

District	Definition
Geraldton	The area consisting of these local government districts and all islands adjacent to the districts:
	Carnamah, Carnarvon, Chapman Valley, Coorow, Geraldton, Greenough, Irwin, Mingenew, Morawa, Mullewa, Northampton, Perenjori, Shark Bay, Three Springs, Upper Gascoyne.
Kalgoorlie	The area consisting of all the land bounded by a line starting from a point where the southern boundary of Halls Creek local government district intersects the Western Australia / Northern Territory Border and extending —
	• south along that border to the coast and generally south- westerly along the seashore to its intersection with the western boundary of Esperance local government district;
	• then generally northerly along that boundary to its intersection with the southern boundary of Dundas local government district;
	• then west and north along that boundary to its intersection with the southern boundary of Yilgarn local government district;
	• then westerly and generally north-westerly and northerly along that boundary to its intersection with the southern boundary of Menzies local government district;
	• then northerly, easterly and generally northerly along that boundary to its intersection with the western boundary of Leonora local government district;
	• then east, south and east along that boundary to its intersection with the western boundary of Sturt Meadows Pastoral Lease;
	• then north and east along that boundary to its intersection with the southern boundary of Weebo Pastoral Lease;
	• then generally east and north along that boundary to its intersection with the southern boundary of Melrose Pastoral Lease;
	• then generally easterly and northerly along that boundary to its intersection with the western boundary of Banjawarn Pastoral Lease;
	• then generally northerly along that boundary to its intersection with the north-eastern boundary of Leonora loca government district;
	• then generally northerly along that boundary to its intersection with the southern boundary of Wiluna local government district;
	• then easterly, northerly, generally easterly and northerly alon that boundary and extending onward along a line in a northerly direction to its intersection with the Canning Stock Route;
	• then generally north-easterly along the Canning Stock Route to its intersection with the western boundary of Halls Creek local government district;
	• then south and east along that boundary to the starting point.
Kimberley	The area consisting of all that portion of land bounded by lines starting from a point on the seashore where the Western Australia Northern Territory border meets the coastline and extending —
	• south along that border to its intersection with the southern boundary of the Halls Creek local government district;
	• then west and north along that boundary to its intersection with the southern boundary of the Derby-West Kimberley local government district;

District	Definition
	• then west along the boundary to its intersection with the eastern boundary of Broome local government district;
	• then south and generally westerly along that boundary to the seashore:
	 then generally northerly and easterly along the shore to the starting point,
	including all islands adjacent to that land.
Meekatharra	The area consisting of all the land bounded by a line starting from a point at the intersection of the Canning Stock Route and line of latitude 24° S and extending —
	 westerly along latitude 24° S to its intersection with the western boundary of Wiluna local government district;
	• then generally south-westerly along that boundary to its intersection with the northern boundary of Marymia Pastoral Lease;
	• then west, south, and west along that boundary to its intersection with the northern boundary of Three Rivers Pastoral Lease;
	• then west along that boundary to its intersection with the northern boundary of an unnamed area;
	• then west along that boundary to its intersection with the eastern boundary of Mingah Springs Pastoral Lease;
	• then north and westerly along that boundary to its intersection with the eastern boundary of Mulgul Pastoral Lease;
	• then north, west, and north along that boundary to its intersection with the southern boundary of Mt. Vernon Pastoral Lease;
	• then generally north-westerly along that boundary to its intersection with the eastern boundary of Upper Gascoyne local government district;
	• then generally southerly and westerly along that boundary to its intersection with the eastern boundary of Shark Bay local government district;
	• then generally southerly along that boundary to its intersection with the eastern boundary of Northampton local government district;
	• then generally southerly along that boundary to its intersection with the northern boundary of Mullewa local government district;
	• then generally easterly and southerly and easterly along that boundary to its intersection with the western boundary of Yalgoo local government district;
	• then generally south-easterly along this boundary to its intersection with the southern boundary of Sandstone local government district;
	• then generally north-easterly along that boundary to its intersection with the western boundary of Leonora local government district;
	• then east, south and east along that boundary to its intersection with the western boundary of Sturt Meadows Pastoral Lease;
	• then north and east along that boundary to its intersection with the southern boundary of Weebo Pastoral Lease;
	• then generally east and north along that boundary to its intersection with the southern boundary of Melrose Pastoral Lease;

District	Definition
	• then generally easterly and northerly along that boundary to its intersection with the western boundary of Banjawarn Pastoral Lease;
	• then generally northerly along that boundary to its intersection with the north-eastern boundary of Leonora local government district;
	• then north along that boundary to its intersection with the southern boundary of Wiluna local government district;
	• then easterly, northerly, generally easterly and northerly along that boundary and extending onward along a line in a northerly direction to its intersection with the Canning Stock Route;
	• then generally south-westerly along the Canning Stock Route to the starting point.
Narrogin	The area consisting of these local government districts:
	Beverley, Boddington, Brookton, Corrigin, Cuballing, Dumbleyung, Kondinin, Kulin, Lake Grace, Narembeen, Narrogin Town of Narrogin, Pingelly, Wagin, Wandering, West Arthur, Wickepin and Williams.
Northam	The area consisting of these local government districts and all islands adjacent to the districts:
	Bruce Rock, Chittering, Cunderdin, Dalwallinu, Dandaragan, Dowerin, Gingin, Goomalling, Kellerberrin, Koorda, Merredin, Moora, Mt. Marshall, Mukinbudin, Northam, Town of Northam, Nungarin, Quairading, Tammin, Toodyay, Trayning, Victoria Plains, Westonia, Wongan-Ballidu, Wyalkatchem and York.
Pilbara	The area consisting of all the land bounded by a line starting from a point on the seashore where the northern boundary of East Pilbara local government district meets the coastline and extending —
	• generally easterly and southerly along that boundary to its intersection with the Canning Stock Route;
	 then generally south-westerly along the Canning Stock Route to its intersection with line of latitude 24° S;
	• then westerly along latitude 24° S to its intersection with the western boundary of Wiluna local government district;
	• then generally south-westerly along that boundary to its intersection with the northern boundary of Marymia Pastoral Lease;
	• then west, south and west along that boundary to its intersection with the northern boundary of Three Rivers Pastoral Lease;
	• then west along that boundary to its intersection with the northern boundary of an unnamed area;
	• then west along that boundary to its intersection with the eastern boundary of Mingah Springs Pastoral Lease;
	• then north and westerly along that boundary to its intersection with the eastern boundary of Mulgul Pastoral Lease;
	• then north, west and north along that boundary to its intersection with the southern boundary of Mt. Vernon Pastoral Lease;
	• then generally north-westerly along that boundary to its intersection with the eastern boundary of Upper Gascoyne local government district;
	• then generally northerly and westerly along that boundary to its intersection with the eastern boundary of Carnarvon local government district;

District	Definition
	• then generally north-westerly along that boundary to its intersection with the southern boundary of Exmouth local government district;
	• then generally westerly and northerly along that boundary to the seashore;
	• then generally northerly and north-easterly along the shore to the starting point,
	and all islands adjacent to that land

and all islands adjacent to that land.

District	Definition
Cannington	• The area consisting of all the land bounded by a line starting from a point where the Swan and Canning Rivers meet and extending —
	• generally southerly and easterly along the Canning River to its intersection with the eastern boundary of the postal locality of Riverton;
	• then south and east along that boundary to its intersection with the eastern boundary of the postal locality of Willetton;
	• then south and generally south-westerly along that boundary and the eastern boundary of the postal locality of Leeming to the intersection with the eastern boundary of the postal locality of Jandakot;
	• then generally south-easterly along that boundary and onward along the eastern boundaries of the postal localities of Banjup, Wandi, Anketell, Casuarina, Wellard, Baldivis and Karnup to the intersection with the southern boundary of Serpentine-Jarrahdale local government district;
	• then generally easterly and northerly along that boundary to its intersection with the eastern boundary of the City of Armadale local government district;
	• then generally northerly along that boundary and westerly along the northern boundary of the City of Armadale local government district to its intersection with the eastern boundary of the postal locality of Martin;
	• then northerly and westerly and northerly along that boundary and onward along the eastern boundaries of the postal localities of Orange Grove, Kenwick, Welshpool, Kewdale, Newburn and Perth Airport;
	• then generally north-easterly, north-westerly and westerly along the boundary of Perth Airport to its intersection with the southern boundary of the postal locality of South Guildford;
	• then north-westerly along that boundary to the Swan River;
	• then generally south-westerly along the Swan River to the starting point.
Fremantle	The area consisting of all the land bounded by a line starting from a point on the seashore where the northern boundary of the postal locality of North Fremantle meets the coastline and extending —
	• generally easterly along that boundary to its intersection with the Swan River;
	• then generally easterly along the Swan River to its intersection with the Canning River;
	• then generally southerly and easterly along the Canning River to its intersection with the eastern boundary of the postal locality of Riverton;

Part 2 — Metropolitan Police Districts

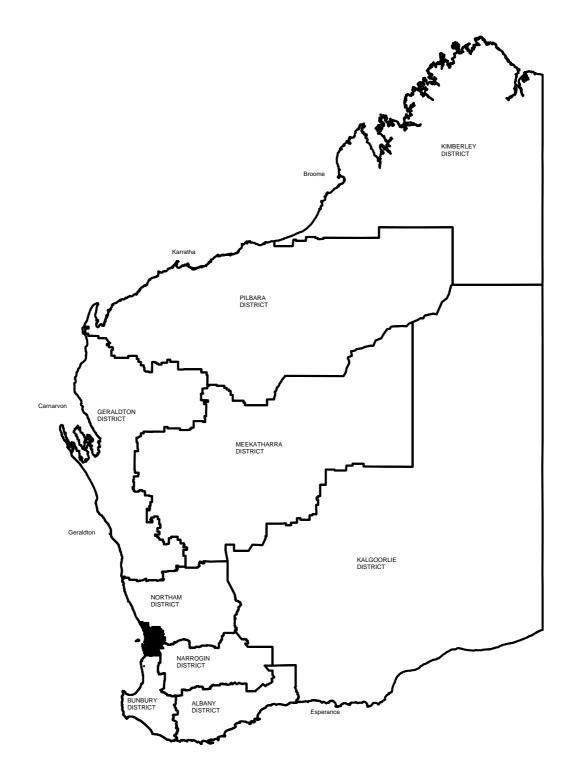
District	Definition
	• then south and west along that boundary to its intersection with the eastern boundary of the postal locality of Willetton;
	• then south and generally south-westerly along that boundary and the eastern boundary of the postal locality of Leeming to the intersection with the eastern boundary of the postal locality of Jandakot;
	• then generally south-easterly along that boundary and onward along the eastern boundaries of the postal localities of Banjup, Wandi, Anketell, Casuarina, Wellard, Baldivis and Karnup;
	• then west along the southern boundaries of the postal localities of Karnup and Singleton to the intersection with the seashore;
	• then generally northerly along the shore to the starting point,
	and all islands adjacent to that land.
Joondalup	The area consisting of all the land bounded by a line starting from a point on the seashore where the northern boundary of the City of Wanneroo local government district meets the coastline and extending —
	• generally easterly and southerly along that boundary to its intersection with Gnangara Road;
	• then east along Gnangara Road to its intersection with the eastern boundary of the postal locality of Cullacabardee;
	• then south along that boundary and onward along the eastern boundary of the postal locality of Ballajura;
	• then west along the southern boundary of Ballajura and onward following the southern boundaries of the postal localities of Koondoola, Girrawheen, Hamersley, Carine and Waterman to the intersection with the seashore;
	• then generally north-westerly along the shore to the starting point,
	and all islands adjacent to that land.
Midland	The area consisting of all the land bounded by a line starting from a point where the Swan River intersects the western boundary of the postal locality of Ashfield and extending —
	• generally northerly along that boundary and onward along the western boundaries of the postal localities of Bassendean, Eden Hill, Kiara, Beechboro and Whiteman to the intersection with Gnangara Road;
	• then west along Gnangara Road to its intersection with the western boundary of Swan local government district;
	• then north, generally easterly and generally southerly along that boundary and onward along the eastern boundary of Mundaring local government district and the southern boundary of Kalamunda local government district;
	• then generally northerly along that boundary to its intersection with the eastern boundary of the postal locality or Martin;

District	Definition
	• then northerly and westerly and northerly along that boundary and onward along the eastern boundaries of the postal localities of Orange Grove, Kenwick, Welshpool, Kewdale, Newburn and Perth Airport;
	• then generally westerly along the boundary of Perth Airport to its intersection with the south-western boundary of the postal locality of South Guildford;
	• then north-westerly along that boundary to its intersection with the Swan River;
	• then generally south-westerly along the Swan River to the starting point.
Mirrabooka	 The area consisting of all the land bounded by a line starting from a point on the seashore where the northern boundary of the postal locality of North Beach meets the coastline and extending — generally easterly following the northern boundaries of the postal localities of North Beach, Karrinyup, Gwelup, Balcatta, Balga, Mirrabooka and Malaga, to the intersection with the eastern boundary of the postal locality of Malaga;
	• then generally south along that boundary to its intersection with the northern boundary of the postal locality of Morley;
	• then east and generally southerly along that boundary and onward following the eastern boundary of the postal locality of Bayswater to the intersection with the Swan River;
	• then generally south-westerly along the Swan River to its intersection with the southern boundary of the postal locality of Mt Lawley;
	• then generally north-westerly along that boundary and onward following the southern boundaries of the postal localities of North Perth, Mt Hawthorn, Glendalough, Osborne Park, Woodlands, Doubleview and Scarborough to the intersection with the seashore;
	• then generally northerly along the shore to the starting point,
	and all islands adjacent to that land.
Perth	The area consisting of all the land bounded by a line starting from a point on the seashore where the northern boundary of the postal locality of City Beach meets the coastline and extending —
	• generally easterly and south-easterly along that boundary and onward following the northern boundaries of the postal localities of Wembley Downs, Churchlands, and the northern boundary of Herdsman Lake, then Wembley, Leederville, West Perth, Perth City, Highgate and East Perth to the intersection with the Swan River;
	• then generally south-westerly along the Swan River to its intersection with the northern boundary of the postal locality of North Fremantle;
	• then generally north-westerly along that boundary to its intersection with the seashore;
	• then generally northerly along the shore to the starting point,
	and all islands adjacent to that land

and all islands adjacent to that land.

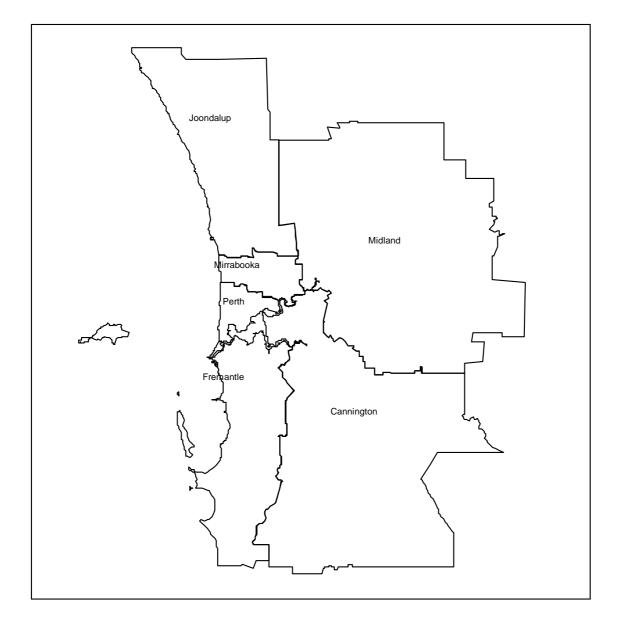
Schedule 2 — Country Police Districts

[cl. 3(2)]



Schedule 3 — Metropolitan Police Districts

[cl. 3(3)]



Command of the Governor,

ROD SPENCER, Clerk of the Executive Council.

PREMIER AND CABINET

PR401

MINISTERIAL ACTING ARRANGEMENTS

It is hereby notified for public information that the Governor in accordance with section 52(1)(b) of the Interpretation Act 1984 has approved the following temporary appointment in the place of the Hon M. F. Board MLA in the period 3 to 18 October 1998 inclusive—

Minister for Works; Services; Youth; Citizenship and Multicultural Interests—Hon C. J. Barnett MLA

M. C. WAUCHOPE, Director General, Ministry of the Premier and Cabinet.

PR402

MINISTERIAL ACTING ARRANGEMENTS

It is hereby notified for public information that the Governor in accordance with section 52(1)(b) of the Interpretation Act 1984 has approved the following temporary appointment in the place of the Hon G. M. Evans MLC in the period 2 to 11 October 1998 inclusive—

Minister for Finance; Racing and Gaming-Hon K. D. Hames MLA

M. C. WAUCHOPE, Director General, Ministry of the Premier and Cabinet.

PR403

MINISTERIAL ACTING ARRANGEMENTS

It is hereby notified for public information that the Governor in accordance with section 52(1)(b) of the Interpretation Act 1984 has approved the following temporary appointment in the place of the Hon R. K. Parker MLA in the period 5 to 10 October 1998 inclusive—

Minister for Family and Children's Services; Seniors; Women's Interests-Hon P. D. Omodei MLA

M. C. WAUCHOPE, Director General, Ministry of the Premier and Cabinet.

RACING, GAMING AND LIQUOR

RA401

WESTERN AUSTRALIAN TROTTING ASSOCIATION

RULES OF HARNESS RACING

Notice of Amendment

Notice is hereby given that at a meeting of the Committee of the Western Australian Trotting Association held at Gloucester Park, East Perth, on the 15th day of September 1998, it was resolved by an absolute majority of the members of the Committee that the Rules of Harness Racing be amended as follows—

- 1. Rules of Trotting to be called Rules of Harness Racing
- 2. Rule 2 to be amended by replacing the word "Trotting" with the words "Harness Racing".

G. PAPADOPOULOS, President.

TRANSPORT

TR301*

Transport Co-ordination Act 1966

Transport Co-ordination Amendment Regulations 1998

Made by the Governor in Executive Council.

1. Citation

These regulations may be cited as the *Transport Co-ordination Amendment Regulations 1998*.

2. The regulations amended

The amendments in these regulations are to the *Transport Co-ordination Regulations* 1985*. [* *Published in Gazette 20 December 1985, pp. 4835-55.*

For amendments to 17 July 1998 see 1997 Index to Legislation of Western Australia, Table 4, p. 271.]

3. **Regulation 8A amended**

Regulation 8A(a) is amended after subparagraph (i) by deleting "and" and inserting —

- "
- (ia) the prescribed manner of assessment of the gross earnings is to calculate gross earnings on the fare component directly related to the carriage of passengers or freight wholly within Western Australia, less any part of the fare used for passenger accommodation, entry fee, agent's commission and similar ancillary charges; and

".

4. **Regulation 8AB inserted**

After regulation 8A the following regulation is inserted —

"

8AB. Prescribed records (section 29(1)(e))

The following records are prescribed for the purposes of section 29(1)(e) of the Act —

- (a) the time and date each journey was commenced and completed;
- (b) the make and licence plate number of the vehicle used;

".

- (c) the driver of the vehicle for each journey;
- (d) the picking up and setting down location(s);
- (e) a record of the charge for each journey and proof of payment;
- (f) the names of the passengers, and a contact number or address for each passenger;
- (g) the financial records and receipts required to support claims for subsidies under the Act.

By Command of the Governor,

M. C. WAUCHOPE, Clerk of the Executive Council.

TR401*

NAVIGABLE WATERS REGULATIONS 1989

DECLARATION OF EMERGENCY VESSELS

Department of Transport,

Fremantle WA, 29 September 1998.

Acting pursuant to the powers conferred by Regulation 19H of the Navigable Waters Regulations I hereby revoke all previously published notices in respect of this regulation and declare as follows—

(1) The following vessels to be emergency vessels and exempt from the provisions of the Regulations whilst the masters of the vessels are acting in the course of their duties and where they reasonably believe that it is expedient and safe to do so—

i C	cy reasonably believe that it is expedient and safe to do so						
	Department of Transport	Patrol Vessel	"Walcott"				
	Department of Transport	Patrol Vessel	"Guardian"				
	Department of Transport	Patrol Vessel	1				
	Department of Transport	Patrol Vessel	2				
	Department of Transport	Patrol Vessel	3				
	Department of Transport	Patrol Vessel	4				
	Department of Transport	Patrol Vessel	5				
	Department of Transport	Patrol Vessel	6				
	Department of Transport	Patrol Vessel	7				
	Department of Transport	Patrol Vessel	8				
	Department of Transport	Patrol Vessel	9				
	Department of Transport	Patrol Vessel	10				
	Department of Transport	Patrol Vessel	11				
	Department of Transport	Patrol Vessel	12				
	Department of Transport	Patrol Vessel	13				
	Department of Transport	Patrol Vessel	14				
	Department of Transport	Patrol Vessel	15				
	Department of Transport	Patrol Vessel	16				
	Department of Transport	Patrol Vessel	17				
	Department of Transport	Patrol Vessel	18				
	Department of Transport	Patrol Vessel	19				
	Department of Transport	Patrol Vessel	20				
	Police Department	Patrol vessel	Cygnet IV				
	Police Department	Patrol vessel	VM 2				
	Police Department	Patrol vessel	VM 3				
	Police Department	Patrol vessel	VM 4				
	Police Department	Patrol vessel	VM 5				

(2) I declare the following vessels to be emergency vessels and are permitted to use a lamp displaying intermittent blue flashes when actually deployed on sea search and rescue operations and authorised by the Water Police Operations Centre in the Metropolitan Area. In country areas the prior approval of local Police or the Department of Transport will be required.

RESCUE GROUP	VESSEL NAME	REG No.
Albany Volunteer Rescue Group	"Dennis G Robinson III"	AB 976
Bunbury Lifeboat Foundation	"Spirit of Bunbury 2"	AG 552
Cockburn Volunteer Sea Rescue Group	"Avail II"	A 888
Esperance Volunteer Sea Rescue Group	"Volunteer"	AG 792
Exmouth Volunteer Sea Rescue Group	"Exmouth Endeavour"	AK 120
Fremantle Volunteer Sea Rescue Group	"R100"	AF 833
Fremantle Volunteer Sea Rescue Group	"Yamaha 1"	AY 052
Geraldton Volunteer Sea Rescue Group	"Zulu"	42152
Jurien Bay Volunteer Sea Rescue Group		AK 551
Jurien Bay Volunteer Sea Rescue Group	Commercial Vessel "K2"	LFBF441
Mandurah Volunteer Sea Rescue Group	"Ruby A11"	AG 600
Naturaliste Volunteer Sea Rescue Group	"Linley Scott"	AC 599
West Pilbara Volunteer Rescue Group	"Shirley Holland"	466
Whitford Volunteer Sea Rescue Group	Green 6"	39540
Whitford Volunteer Sea Rescue Group	Green 7"	69453
Whitford Volunteer Sea Rescue Group	Green 20"	53972
Whitford Volunteer Sea Rescue Group	Green 23"	52966
Whitford Volunteer Sea Rescue Group	Green 28"	2870
Rottnest Island Board	"Ranger 1"	C 506
State Emergency Service—Bassendean		AJ454

MICHAEL LINLAY HARRIS, Acting Director General of Transport.

TR402*

WESTERN AUSTRALIAN MARINE ACT 1982

RESTRICTED SPEED AREAS—ALL VESSELS Sticks Channel, Mandurah

Department of Transport,

Fremantle WA, 29 September 1998.

ACTING pursuant to the powers conferred by Section 67 of the Western Australian Marine Act 1982 the Department of Transport by this notice revokes paragraph (e) of the notice published in the *Government Gazette* of 25 October 1991 relating to the restricted speed limit of twelve (12) knots within the Sticks Channel, Mandurah Estuary.

MICHAEL LINLAY HARRIS, Acting Director General of Transport.

TR403*

NAVIGABLE WATERS REGULATIONS 1989

PERSONAL WATERCRAFT—FREESTYLE DRIVING AREA

Mindarie Keys

Department of Transport, Fremantle WA, 29 September 1998.

Acting pursuant to the powers conferred by Regulation 50A of the Navigable Waters Regulations, the Department of Transport by this notice defines and sets aside the following area of navigable water for the purpose of a Personal Watercraft Freestyle Driving Area between the hours of 8.00am and sunset—

MINDARIE PERSONAL WATERCRAFT FREESTYLE DRIVING AREA: Within the area of water commencing 600 metres south of the Mindarie Keys Breakwater at Latitude 31°42.1' S and extending in a southerly direction for 1110 metres and extending 200 metres offshore.

MICHAEL LINLAY HARRIS, Acting Director General of Transport.

TR404*

WESTERN AUSTRALIAN MARINE ACT 1982

RESTRICTED SPEED AREAS—ALL VESSELS

Metropolitan Beaches

Department of Transport,

Fremantle WA, 29 September 1998.

Acting pursuant to the powers conferred by Section 67 of the Western Australian Marine Act 1982 the Department of Transport by this notice limits the speed of motor vessels to that of eight (8) knots within the following area—

Within the area of water commencing at a point on the foreshore intersecting with the prolongation of Oceanic Drive and the City Beach Southern Groyne, northward to a point on the foreshore intersecting the prolongation of Pipidinny Road, Eglinton and extending 200 metres offshore **excepting** the following areas—

- (1) The Personal Watercraft (PWC) take off and landing area which commences 600 metres south of Mindarie Keys and extends in a southerly direction for 1110 metres and offshore for 200 metres.
- (2) The Water Ski Area as published at paragraph (1) (a) (15) of the *Government Gazette* dated 25 October 1991.
- (3) The Pinnaroo Point Parasailing Area as published in the *Government Gazette* dated 4 September 1992.
- (4) The Hillarys Parasailing Area as published in the *Government Gazette* dated 4 February 1994.
- (5) All those waters gazetted as a six (6) knot speed restriction area at the Hillarys Boat Harbour as published at paragraph (c) (2) (ii) of the *Government Gazette* dated 25 October 1991.
- (6) All those waters gazetted as a five (5) knot speed restriction area at the Ocean Reef Boat Harbour as published at paragraph (b) (4) of the *Government Gazette* dated 25 October 1991.
- (7) All those waters gazetted as a five (5) knot speed restriction area at the Two Rocks Marina as published in the *Government Gazette* dated 11 August 1995.
- (8) All those waters gazetted as boating prohibited areas as published at paragraph (31) of the *Government Gazette* dated 27 January 1995 and as amended.

MICHAEL LINLAY HARRIS, Acting Director General of Transport.

WATER

WA301*

Water Agencies (Powers) Act 1984

Water Agencies (Water Restrictions) By-laws 1998

Made by the Minister under section 34(1) of the Act.

1. Citation

These by-laws may be cited as the *Water Agencies (Water Restrictions) By-laws 1998*.

2. Use of water restricted

 A person must not, without the written approval of the Corporation, use water supplied by the Corporation in contravention of the stage of restrictions applicable under this by-law.

Penalty: \$200.

- (2) Subject to sub-bylaw (3), the stage of restrictions designated stage 1 applies throughout the State.
- (3) The Corporation may, by notice published in the *Gazette*, specify that another stage of restrictions applies to an area of the State specified in the notice.
- (4) A notice under sub-bylaw (3) must specify the day from which the stage of restrictions applies to the area, being a day not less than 48 hours after the publication of the notice in the *Gazette*.
- (5) A person does not commit an offence under sub-bylaw (1) if
 - (a) the person uses water to water a market garden or plant nursery to the minimum extent necessary to ensure the viable operation of the market garden or plant nursery; and
 - (b) the market garden or plant nursery is not supplied with water other than by the Corporation.
- (6) In this by-law —

"stage of restrictions" means a stage of restrictions set out in Schedule 1.

Schedule 1 — Restrictions on the use of water

[bl. 2]

1. Interpretation

In this Schedule —

"specified" means specified in a notice under by-law 2(3).

2. Stage 1

A person must not water a lawn or garden except by ----

- (a) reticulation during the period between 6.00 p.m. and 9.00 a.m.;
- (b) a hand held hose with one outlet; or
- (c) a hand held watering can.

3. Stage 2

- (1) A person must not water a lawn or garden except by
 - (a) reticulation during the period between 6.00 p.m. and 9.00 a.m. commencing
 - (i) on any even numbered day of the month if the relevant property has an even street number or, where there is no street number, an even lot number; or

- (ii) on any odd numbered day of the month if the relevant property has an odd street number or, where there is no street number, an odd lot number;
- (b) a hand held hose with one outlet; or
- (c) a hand held watering can.
- (2) A person must not spray a building, path, paved area or road except to the minimum extent necessary for
 - (a) fire fighting;
 - (b) the cleaning of the building, path, paved area or road so as to avoid a threat to public health; or
 - (c) the construction or repair of the building, path, paved area or road.
- (3) A person must not fill a swimming pool except to the minimum extent necessary to maintain the proper functioning of the pool by replacing water lost through evaporation or ordinary use.

4. Stage 3

- (1) A person must not water a lawn or garden except by
 - (a) reticulation during the period between 6.00 p.m. and 9.00 a.m. commencing
 - (i) on any Saturday, Monday or Thursday if the relevant property has an even street number or, where there is no street number, an even lot number; or
 - (ii) on any Sunday, Tuesday or Friday if the relevant property has an odd street number or, where there is no street number, an odd lot number;
 - (b) a hand held hose with one outlet; or
 - (c) a hand held watering can.
- (2) A person must not spray a building, path, paved area or road except to the minimum extent necessary for
 - (a) fire fighting;
 - (b) the cleaning of the building, path, paved area or road so as to avoid a threat to public health; or
 - (c) the construction or repair of the building, path, paved area or road.
- (3) A person must not fill a swimming pool except to the minimum extent necessary to maintain the proper functioning of the pool by replacing water lost through evaporation or ordinary use.

5. Stage 4

- (1) A person must not water a lawn or garden except by
 - (a) reticulation during the period between 6.00 p.m. and
 9.00 a.m. on one or both of 2 days of the week specified in relation to the relevant property;
 - (b) a hand held hose with one outlet; or
 - (c) a hand held watering can.

- (2) A person must not spray a building, path, paved area or road except to the minimum extent necessary for
 - (a) fire fighting;
 - (b) the cleaning of the building, path, paved area or road so as to avoid a threat to public health; or
 - (c) the construction or repair of the building, path, paved area or road.
- (3) A person must not fill a swimming pool except to the minimum extent necessary to maintain the proper functioning of the pool by replacing water lost through evaporation or ordinary use.

6. Stage 5

- (1) A person must not water a lawn or garden except by
 - (a) reticulation during the period between 6.00 p.m. and
 9.00 a.m. on one day of the week specified in relation to the relevant property;
 - (b) a hand held hose with one outlet; or
 - (c) a hand held watering can.
- (2) A person must not spray a building, path, paved area or road except to the minimum extent necessary for
 - (a) fire fighting;
 - (b) the cleaning of the building, path, paved area or road so as to avoid a threat to public health; or
 - (c) the construction or repair of the building, path, paved area or road.
- (3) A person must not fill a swimming pool except to the minimum extent necessary to maintain the proper functioning of the pool by replacing water lost through evaporation or ordinary use.

7. Stage 6

- (1) A person must not water a lawn or garden except by
 - (a) a hand held hose with one outlet; or
 - (b) a hand held watering can.
- (2) A person must not spray a building, path, paved area or road except to the minimum extent necessary for
 - (a) fire fighting;
 - (b) the cleaning of the building, path, paved area or road so as to avoid a threat to public health; or
 - (c) the construction or repair of the building, path, paved area or road.
- (3) A person must not fill a swimming pool except to the minimum extent necessary to maintain the proper functioning of the pool by replacing water lost through evaporation or ordinary use.

8. Stage 7

(1) A person must not water a lawn or garden except by a hand held watering can.

- (2) A person must not spray a building, path, paved area or road except to the minimum extent necessary for
 - (a) fire fighting;
 - (b) the cleaning of the building, path, paved area or road so as to avoid a threat to public health; or
 - (c) the construction or repair of the building, path, paved area or road.
- (3) A person must not fill a swimming pool.

KIM HAMES, Minister for Water Resources.

WA302*

Water Agencies (Powers) Act 1984

Metropolitan Water Supply, Sewerage and Drainage Amendment By-laws (No. 2) 1998

Made by the Minister under section 34(1) of the Act..

1. Citation

These by-laws may be cited as the *Metropolitan Water Supply*, *Sewerage and Drainage Amendment By-laws (No. 2) 1998.*

2. Commencement

These by-laws come into operation on the day on which the *Water Agencies (Water Restrictions) By-laws 1998* come into operation.

3. By-law 6.2.7 repealed

By-law 6.2.7 of the *Metropolitan Water Supply, Sewerage and Drainage By-laws 1981** is repealed.

[* Reprinted as at 19 May 1997.

For amendments to 25 August 1998 see 1997 Index to Legislation of Western Australia, Table 4, p. 188 and Gazette 26 June 1998.] WA303*

Water Agencies (Powers) Act 1984

Country Areas Water Supply Amendment By-laws 1998

Made by the Minister under section 34(1) of theAct.

1. Citation

These by-laws may be cited as the *Country Areas Water Supply Amendment By-laws 1998*.

2. Commencement

These by-laws come into operation on the day on which the *Water Agencies (Water Restrictions) By-laws 1998* come into operation.

3. By-law 76 repealed

By-law 76 of the *Country Areas Water Supply By-laws 1957** is repealed.

[* Reprinted as authorised 26 April 1968. For amendments to 25 August 1998 see 1997 Index to Legislation of Western Australia, Table 4, pp. 281-6 and Gazette 26 June 1998.]

KIM HAMES, Minister for Water Resources.

WA304*

Water Agencies (Powers) Act 1984

Water Agencies (Infringements) Amendment Regulations (No. 2) 1998

Made by the Governor in Executive Council.

1. Citation

These regulations may be cited as the *Water Agencies* (*Infringements*) Amendment Regulations (No. 2) 1998.

2. Commencement

These regulations come into operation on the day on which the *Water Agencies (Water Restrictions) By-laws 1998* come into operation.

3. The regulations amended

The amendments in these regulations are to the *Water Agencies* (*Infringements*) *Regulations* 1994*.

[* Published in Gazette 28 October 1994, pp. 5553-6. For amendments to 16 September 1998 see 1997 Index to Legislation of Western Australia, Table 4, pp. 292-3, and Gazette 17 February 1998.]

4. **Regulation 3 replaced**

Regulation 3 is repealed and the following regulation is inserted instead —

3. Prescribed offences

The offence under by-law 2(1) of the *Water Agencies* (*Water Restrictions*) *By-laws 1998* is prescribed as an offence that may be dealt with under section 103 of the Act.

5. Schedule amended

(1) The Schedule is amended in Form 1 by deleting the text beginning "you committed the offence of —" and ending with a full stop, and inserting instead —

"

"

you committed the offence of using water supplied by the Corporation in contravention of the stage of restrictions applicable under by-law 2 of the *Water Agencies (Water Restrictions) By-laws 1998*, contrary to by-law 2(1) of those by-laws.

(2) The Schedule is amended in Form 2 by deleting the text beginning "for the alleged offence of —" and ending with "on —" and inserting instead —

"

for the alleged offence of using water supplied by the Corporation in contravention of the stage of restrictions applicable under by-law 2 of the *Water Agencies (Water Restrictions) By-laws 1998*, contrary to by-law 2(1) of those by-laws, on —

By Command of the Governor,

M. C. WAUCHOPE, Clerk of the Executive Council.

".

"

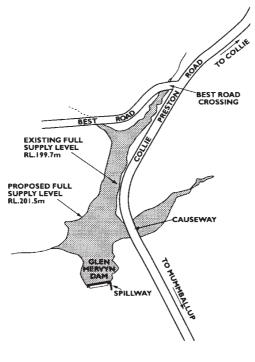
".

WA401*

WATER AGENCIES (POWERS) ACT 1984

Improvements to Irrigation Supply: Shire of Donnybrook/Balingup-Mumballup NOTICE OF PROPOSAL TO RAISE FULL SUPPLY LEVEL AT GLEN MERVYN DAM

This project will begin in January 1999 and will take approximately six months to complete. It involves raising the crest level of Glen Mervyn Dam by two metres, raising the Collie Preston Road Causeway and the Best Road crossing, rebuilding the upper section of the concrete spillway, upgrading the outlet works, improving the embankment drainage, clearing vegetation to the new full supply level and other associated construction work. For further information on this essential water supply project please telephone Ron McLean during normal office hours on (08) 9791 3544. If you have an objection to the proposed works, please write to: Ron McLean Project Manager WML Consultants Suite 13 Edward Court 8 Edward Street Bunbury WA 6230 Any objections must be lodged by the close of business on 2 November 1998.





PERTH OBSERVATORY



THE W.A. SPECIALISTS IN ASTRONOMICAL Research & Educational Astronomy PUBLIC TOURS (DAY & NIGHT) FIELD NIGHTS, LECTURES Astronomical Information

Astronomical Handbook Sun rise & set; Moon rise & set Legal advice Chronometer calibration Astronomical souvenirs SERVING WESTERN AUSTRALIA SINCE 1896

WALNUT ROAD, BICKLEY 6076 TELEPHONE 9293 8255 FAX 9293 8138

ASTRONOMY IS LOOKING UP

WESTERN AUSTRALIA

NURSES ACT 1992

*Price: \$6.70 Counter Sales Plus Postage on 150 grams

NURSES RULES 1993

*Price: \$6.70 Counter Sales Plus Postage on 80 grams

* Prices subject to change on addition of amendments.

CLAIMS FOR MISSING ISSUES

(SUBSCRIPTION ITEMS)

For a claim to be recognised as valid, written notification must be lodged at State Law Publisher, 10 William Street, Perth 6000 within 28 days of publication of the missing item.

Claims lodged after this date will attract payment in full.

STATE LAW PUBLISHER

SUBSCRIPTION CHARGES 1999

All subscriptions run from 1 January to 31 December 1999. The policy of the State Law Publisher is that no refunds or credits will be given if a subscription is cancelled during the year. Quoted price includes postage by surface mail unless stated otherwise.

GOVERNMENT GAZETTE

The *Government Gazette* is published on Tuesday and Friday of each week, unless disrupted by public holidays or unforeseen circumstances.

Special *Government Gazettes* are published periodically and are included in the subscription price.

Subscription rates:	\$
Within WA	595.00
Interstate	616.00
Overseas (airmail)	914.00
Bound Volumes of	
Government Gazette	891.00

INDUSTRIAL GAZETTE

Industrial Gazette is published monthly.

Subscription rates:	\$
Within WA	260.00
Interstate	305.00
Overseas (airmail)	433.00

HANSARD	
Hansard is printed and posted wee	kly during
a parliamentary session.	
Subscription rates:	\$
Within WA	317.00
Interstate	371.00
Overseas (airmail)	731.00
Bound Volumes of Hansard:	
Within W.A.	500.00
Interstate	533.00
STATUTES	¢
Bound Statutes:	\$
Within W.A.	223.00
Interstate	246.00
Overseas	251.00
Half Calf Bound Statutes	612.00
Loose Statutes:	
Within W.A.	231.00
Interstate	239.00
Overseas	346.00
Sessional Bills	
Within W.A.	215.00
Interstate	224.00
Overseas	336.00

CONTENTS

SUBSIDIARY LEGISLATION

	Page
Health Act 1911—	-
Health (Meat Inspection, Branding and Processing) Amendment Regulations (No. 2)	
1998	5370-1
Health Act (Moora Townsite Sewerage Scheme Improvement) Order 1998	5371
Shire of Kulin Health Local Laws 1998	5378-80
Hospitals and Health Services Act 1927—	
Hospitals and Health Services (Directions for Re-organization of Hospital Boards)	
Instrument (No. 2) 1998	5373-5
Hospitals and Health Services (Re-organization of Hospital Boards) Notice (No. 2) 1998	5371-2
Hospitals and Health Services (Upper Great Southern Health Service Appointments)	
Instrument 1998	5375-7
Poisons Act 1964—	
Poisons (Authorized Possession of Substances) Amendment Order (No. 2) 1998	5369
Poisons (Authorized Possession of Substances) Order (No. 4) 1998	5369-70
Police Act 1892—Police Districts Notice 1998	5388-96
Transport Co-ordination Act 1966—Transport Co-ordination Amendment Regulations 1998	5398-9
Water Agencies (Powers) Act 1984—	
Country Areas Water Supply Amendment By-laws 1998	5406
Metropolitan Water Supply, Sewerage and Drainage Amendment By-laws (No. 2) 1998	5405
Water Agencies (Infringements) Amendment Regulations (No. 2) 1998	5406-7
Water Agencies (Water Restrictions) By-laws 1998	5401-5

GENERAL CONTENTS

	Page
Agriculture	5367
Censorship	5367-8
Health	5369-77
Heritage Council	5377-8
Local Government	5378-83
Planning	5383-7
Police	5388-96
Premier and Cabinet	5397
Racing, Gaming and Liquor	5397
Transport	5398-5401
Water	5401-8

