

Licensed Surveyors (General Surveying Practice) Regulations 1961

Compare between:

[26 Jul 2013, 04-b0-01] and [01 Oct 2013, 04-c0-05]

Western Australia

Licensed Surveyors Act 1909

Licensed Surveyors (General Surveying Practice) Regulations 1961

General

Part 1 — Preliminary matters

[Heading inserted in Gazette 26 Jul 2013 p. 3455.]

1. Citation

These regulations may be cited as the *Licensed Surveyors* (*Guidance of Surveyors* <u>General Surveying Practice</u>) Regulations 1961¹.

[Regulation 1 amended in Gazette 26 Jul 2013 p. 3456.]

[2. Omitted under the Reprints Act 1984 s. 7(4)(f).]

3. Terms used in these regulations

In these regulations unless the context requires otherwise —

field record, in relation to a survey, means the field record of the survey;

guideline means a guideline referred to in regulation 3A;

lodge means to lodge with the Western Australian Land Information Authority;

plans includes diagrams;

surveyor means a surveyor licensed under the Act whose name appears on the register;

Compare 26 Jul 2013 [04-b0-01] / 01 Oct 2013 [04-c0-05] Published on www.legislation.wa.gov.au

<u>r. 3</u>

Surveyor General includes as well any other person appointed by the Governor to approve plans of authorised surveys;

the Act means the Licensed Surveyors Act 1909, as amended.

[Regulation 3 amended in Gazette 5 Sep 2000 p. 5054<u>;</u> 26 Jul 2013 p. 3456.]

page 2

Part 2 — General duties of surveyors

[Heading inserted in Gazette 26 Jul 2013 p. 3456.]

3A. Guidelines

- (1) From time to time the Board may make guidelines as to the practices to be followed by surveyors.
- (2) Copies of the guidelines are to be made available at the offices of the Board.

[Regulation 3A inserted in Gazette 5 Sep 2000 p. 5054.]

4. Duties of surveyors

- (1) It is the duty of every surveyor making surveys under these regulations
 - (a) to work in a professional manner and to study the interests of the State in all <u>his or herthe surveyor's</u> operations;
 - (b) to disclose all doubts, discrepancies and difficulties as soon as practicable after discovering them; and
 - (c) to afford to the Surveyor General all information obtained by <u>him or herthe surveyor</u> in the due performance of surveys entrusted to <u>him or herthe</u> <u>surveyor</u>.
- (2) Before commencing a survey, the surveyor shall obtain the relevant survey information from
 - (a) the department of the Public Service principally assisting in the administration of the *Land Administration Act 1997*; and
 - (b) the department of the Public Service principally assisting in the administration of the *Mining Act 1978*; and

Compare 26 Jul 2013 [04-b0-01] / 01 Oct 2013 [04-c0-05] Published on www.legislation.wa.gov.au

(c) the Western Australian Land Information Authority established by the *Land Information Authority Act 2006* section 5.

[Regulation 4 inserted in Gazette 4 Apr 1997 p. 1758; amended in Gazette 5 Sep 2000 p. 5054; 29 Dec 2006 p. 5899<u>;</u> 26 Jul 2013 p. 3456-7.]

5. Accuracy

- (1) The necessity for the greatest practical accuracy cannot be too strongly impressed upon surveyors.
- (2) In many instances no means exist by which errors can be immediately detected.
- (3) If, therefore, it is found that-___
 - (a) a surveyor's work is not up to the necessary standard of accuracy, or is that is required under a written law or is otherwise necessary; or
 - (b) a surveyor's work is generally unreliable; or that he
 - (c) a surveyor has in other respects neglected to comply with these regulations, he will
 - the finding may be dealt with taken into account in determining whether there is proper cause for disciplinary action under section 21 of the Act-in respect of the surveyor.
 - [Regulation 5 amended in Gazette 26 Jul 2013 p. 3457-8.]
- 6. Knowledge of Acts and regulations relevant legislation

A surveyor conducting authorised surveys under the these regulations should make himself be conversant with the provisions of the Act and all other Acts and regulations written laws a knowledge of which is necessary to enable him to efficiently the efficient discharge his the surveyor's duties as a surveyor.

[Regulation 6 inserted in Gazette 26 Jul 2013 p. 3458.]

page 4

7. Other instructions

A surveyor effecting any authorised survey under the Act shall comply with —

- (a) guidelines under these regulations;
- (b) directions or guidelines under other Acts under which the survey is effected,

unless the surveyor can <u>showdemonstrate to the Surveyor</u> <u>General</u> that compliance is inappropriate in the particular circumstances of the survey or that an equivalent alternative action has been taken.

[Regulation 7 amended in Gazette 5 Sep 2000 p. 5054<u>;</u> 26 Jul 2013 p. 3458.]

Part 3 — Field notes records Field books Field notes shall be recorded in books provided or approved by (1)the Surveyor General. Except as provided by regulation 55B the original notes taken in the field shall be lodged. Where, in cases of accidental destruction or mutilation, it is not possible to lodge the original notes, replacements or copies, with the written approval of the Surveyor General, may be lodged provided a written signed statement, stating which parts are copies, is made on the index page immediately following the certificate, referred to in regulation 17. The use of ball point pens and biro type pencils is prohibited. Great care must be taken by a surveyor that his field notes show everything he does or finds to exist on the ground. [Heading inserted in Gazette 26 Jul 2013 p. 3458.] Keeping and lodging field records for authorised surveys 8. A surveyor must keep a field record for each authorised survey (1)conducted by the surveyor. The field record for an authorised survey must be kept in such a (2A) manner that another surveyor would readily gain from the record a complete understanding of the methodology and scope of the survey, including the marks used. The field record for an authorised survey must show everything (2B)that was done, or found on the ground, in the course of the survey. The field record for an authorised survey that establishes one or (2C)more boundaries must be lodged with the plan of the authorised survey. (2)If a survey is an authorised survey referred to in paragraph (c) of the definition of "Authorised Survey" in section 3(1) of the

page 6

Act, a field **book**<u>record</u> is to be lodged only if there is in that survey —

- (a) a material variation from existing surveys;
- (b) the placement of additional reference marks; or
- (c) the replacement of deteriorated survey marks.
- (3) A field **book**<u>record</u> required by subregulation (2) to be lodged is to be lodged within 6 months after the date of completion of the relevant authorised survey.
- (4) The Board may request a surveyor to give to the Board a copy of the field record for an authorised survey conducted by the surveyor.
- (5) A surveyor must comply with a request made under subregulation (4).

[*Regulation 8 amended in Gazette 26 Sep 1986 p. 3705;* 4 Apr 1997 p. 1758.]

9. Making of field notes

Field notes shall be kept in a neat and professional manner, and indexed and referenced in such a way that a qualified draftsman may be able to prepare a plan therefrom. Minute figuring or lettering must be avoided. A margin of at least 10 millimetres must be left at each edge of the pages.

[Regulation 9 amended in Gazette 1 Sep 1972; 26 Jul 2013 p. 34113459-60.]

10. Recording of field notes

Field notes shall be recorded in the field in ink. When it is not practicable to use ink in the field a hard pencil may be used. In such cases the surveyor shall ink in the notes himself. Black or blue-black ink shall be used generally and may be used throughout. Red ink may be used to show offset or traverse lines and values, reference marks and values and such other detail as

Compare 26 Jul 2013 [04-b0-01] / 01 Oct 2013 [04-c0-05] Published on www.legislation.wa.gov.au

<u>r. 119</u>

seems desirable in the interests of clarity. No other colours shall be used by the surveyor. The use of purple ink is reserved for the examining staff.

[Regulation 10 amended in Gazette 26 Oct 1990 p. 5382.]

<u>119</u>. Distances

- (1) Distances shallmust be recorded in metres as observed and reduced to the nearest a precision of at least 0.005 metre except that for short lengths where circumstances require greater accuracy, such as metres.
- (2) Referencing distances to offsets, and offset distances must be recorded with the highest precision practicable.
- (3) The reference marks, buildings and structures, etc., values should be recorded to the nearest millimetresurface of each distance must be stated.

[Regulation-11_9 inserted in Gazette 1 Sep 197226 Jul 2013 p. 3460.]

[10, 11. Deleted in Gazette 26 Jul 2013 p. 3411; amended in Gazette 5 Sep 2000 p. 5055.]3460.]

12. Calculated or original values

Any distance or angle not measured by the surveyor shall be designated "cal." or "orig." according to whether it has been calculated by <u>himthe surveyor</u> or copied from earlier survey data.

13. Abbreviations and symbols

A boundary line shall be indicated by a full ink line; a traverse line or a tie line across a road by a broken black line or full red line. A circle shall indicate a post, peg or intermediate spike actually in position upon completion of the survey. A cross shall indicate a reference mark. A filled square will indicate a faced peg. Except in the case of newly placed marks each circle shall

page 8

have its appropriate description or symbol — e.g., "O.P." or "P.F.", etc. It is important to describe clearly the condition of old marks for which a search has been made; whether they have been found in a suitable condition to positively identify a point; or whether some remains have been found sufficient only to indicate the point approximately; or whether the mark has disappeared. A practise to be avoided is to show a circle with the description "O.P. gone." If the O.P. is gone and not replaced the circle should be cancelled by a cross. The use of the abbreviation "O.P.R." without any further explanation is not to be used. The position of all new trenches shall be shown in the field book.

[*Regulation*-<u>13</u>_<u>12</u> amended in Gazette <u>4 Aug 196526 Jul 2013</u> p. <u>22233460</u>.]

14. Survey marks

- (1) Any post, peg and intermediate spike shall be recorded in the field notes as a circle and any variation from a standard centred mark is to be described by an annotation.
- (2) Any old post, peg or intermediate spike of a Crown survey shall be shown
 - (a) if found and recorded in the field notes, as "O.M.";
 - (b) if renewed to preserve its identity for a longer period (whether during a Crown survey or a freehold survey), as "O.M.R.";
 - (c) if adjusted, as "O.M.adj.";
 - (d) if gone, as "O.M.G."; or
 - (e) if gone and replaced by a new post, peg or spike (whether during a Crown survey or a freehold survey), as "O.M.G.R.".
- (3) Any old post, peg or intermediate spike of a freehold survey shall be shown —

(a) if found and recorded in the field notes, as "M.F.";

Compare 26 Jul 2013 [04-b0-01] / 01 Oct 2013 [04-c0-05] Published on www.legislation.wa.gov.au

	(b) if renewed to preserve its identity for a longer period (whether during a freehold survey or a Crown survey),
	as "M.F.R.";
	(c) if adjusted, as "M.F.adj.";
	(d) if gone, as "M.G."; or
	(e) if gone and replaced by a new post, peg or spike (whether during a freehold survey or a Crown survey), as "M.G.R.".
(4)	In this regulation
	<i>gone</i> , in relation to a post, peg, or intermediate spike, means not in evidence after a competent search is conducted.
	<u>[Regulation 14 inserted</u> [13-15. <u>Deleted</u> in Gazette 5 Sep 2000 26 Jul 2013 p. 5055-6 3460.]
15.	- Topography
	Offsets to and intersections with natural or other features shall be recorded. The topographical features of the land, the nature of the water supply, soil and vegetation along and adjacent to the lines of survey shall also be recorded.
16.	Names
	All known names of rivers, creeks, hills, lakes, localities, etc., shall be recorded.
17.	Certificate
	(1) Each page <u>Certification</u> of a-field book, where notes appear, shall be initialled by the surveyor and shall bear the date on which the survey was made. <u>record</u>
(<u>21</u>)	The surveyor shall who carried out an authorised survey must certify the field notes by signing a certificate, in the form set out in the Table to this regulation, the field record.

page 10

Table

Certificate

	This is to I,, licensed surveyor, certify that—
	(a) the I accept full responsibility for this field record and the authorised survey recorded in these field notes has been carried out *by me personally/*under my own personal supervision, inspectionit represents and field check in strict accordance_certify that both comply with the <i>Licensed Surveyors</i> <i>(Guidance of Surveyors) Regulations 1961</i> and the relevant law_written laws in relation to which it-the survey was carried out and this field record is lodged; and.
	 (b) these field notes are the actual results of observations, measurements, calculations and adopted values made or obtained in accordance with the <i>Licensed Surveyors</i> (<i>Guidance of Surveyors</i>) <i>Regulations 1961</i>.
	Date
	Licensed Surveyor (*strike out whichever does not apply)
	Licensed Surveyor
	Licensed Surveyor
	Licensed Surveyor (*strike out whichever does not apply)
(2)	<u>Licensed Surveyor</u> (*strike out whichever does not apply) Name:
(2)	Licensed Surveyor (*strike out whichever does not apply) Name: Dated: Each page of the field record on which notes about the survey
(2)	Licensed Surveyor (*strike out whichever does not apply)

Part 4 Apr 1997 p. 1758.]

Compare 26 Jul 2013 [04-b0-01] / 01 Oct 2013 [04-c0-05] Published on www.legislation.wa.gov.au

— Field work

[Heading inserted in Gazette 26 Jul 2013 p. 3461.]

[18, 19. Deleted in Gazette 5 Sep 2000 p. 5056.]

20. Calibration

- (1) A surveyor shall calibrate measuring equipment at regular intervals (not exceeding 2 years) in accordance with accepted practice.
- (2) The Surveyor General is to arrange for a standard or standards to be available to enable surveyors to comply with subregulation (1).

[Regulation 20 inserted in Gazette 5 Sep 2000 p. 50565056; amended in Gazette 26 Jul 2013 p. 3461.]

[21. Deleted in Gazette 5 Sep 2000 p. 5056.]

22. Connection to old alignment

- (1) Each survey must be connected to a previous survey unless otherwise provided by a regulation or guideline.
- (2) In all re-establishment the position indicated by thereliable reference marks should be generally accepted in preference to that indicated by the post or peg if there is disagreement between them.

[Regulation 22 amended in Gazette 5 Sep 2000 p. 5056<u>;</u> 26 Jul 2013 p. 3462.]

22A. Connections to standard survey marks

- (1) In accordance with the guidelines, authorised surveys are to be connected on a map grid approved by the Board.
- (2) For the purposes of subregulation (1) guidelines are to be made specifying —

page 12

- (a) the map grids approved by the Board; and
- (b) the extent of the connection.

[Regulation 22A inserted in Gazette 5 Sep 2000 p. 5056.]

22B. Re-establishment using standard survey marks

- (1) When an authorised survey has been connected to a geodetic station in accordance with regulation 22A any re-establishment of the alignments and boundaries established by the survey may, at the option of the surveyor, be based on that connection.
- (2) For the purposes of subregulation (1) guidelines are to be made specifying details of the re-establishment.

[Regulation 22B inserted in Gazette 5 Sep 2000 p. 5056-7.]

- 23. <u>Proof of Remarking connecting boundary between</u> old <u>alignment and new surveys</u>
 - In all cases where (1) This regulation applies if a surveyor is required under regulation 22 to connect a new survey is connected with to an old one, survey.
 - (2) In this regulation —

connecting boundary, in relation to a new survey, means the boundary connecting the new survey to an old survey.

- (3) <u>The</u> surveyor <u>shallmust</u> range sufficient of the <u>oldconnecting</u> boundary to verify <u>theits</u> alignment <u>thereof</u>. Normally a <u>minimum</u>.
- (4) For the purposes of subregulation (3), it is sufficient if the surveyor uses
 - (a) _3 reliable, reasonably spaced marks-in agreement constitutes a satisfactory alignment, provided that in special cases; or
- (b) fewer such marks as approved by the Surveyor General may approve of a survey based on a lesser number. All .

Compare 26 Jul 2013 [04-b0-01] / 01 Oct 2013 [04-c0-05] Published on www.legislation.wa.gov.au

(5)	For the purposes of subregulation (3) —
	(a) all portions of any old survey lines so used shall line
	<u>must</u> be carefully measured; and,
	(b) if inthe land being surveyed is rural lands land and the
	measurements taken in accordance with paragraph (a)
	are found to be in disagreement to the extent of with the
	measurements previously accepted in relation to the old
	<u>survey line by an average of more than 1:4000 average</u> with the previous value, they shall be re-measured —
	the old survey line must be carefully remeasured and the
	results of the remeasure must be recorded in the field
	record.
(6)	The surveyor must, as necessary —
	(a) replace the posts and pegs used in the old survey to mark
	the connecting boundary; and
	(b) clearly indicate the direction of the connecting
	boundary.
	[Regulation23 amendedinserted in Gazette
	1 Sep 1972<u>26 Jul 2013</u> p. <u>3411<u>3462-3</u>.]</u>
2 4.	-Renovation of survey
	In connecting with old surveys, the surveyor must renew the posts and pegs, if at all decayed, and also clear out the trenches.
<u>[24.</u>	Deleted in Gazette 26 Jul 2013 p. 3462.]
24A.	Additional reference marks in relation to corners
	If a surveyor uses reference marks at a corner of a location, road, street or subdivisional lot to re-establish alignments for his or hera survey, whether near or far from the subject parcel, and those reference marks cannot confidently be expected to remain safe from disturbance in the long term, the surveyor must establish additional reference marks in a place which is confidently expected to be safe from such disturbance.

page 14

[Regulation 24A inserted in Gazette 4 Apr 1997 p. 17591759; amended in Gazette 26 Jul 2013 p. 3463.]

25. Re-establishment of original Crown surveys

- (1) When re-establishing original Crown surveys the surveyor must adhere to the principle of the unchangeableness of the position of the boundary marks except as hereinafter mentioned, and where they have been originally established on the ground by a Government surveyor in pursuance of the survey system at that time in force they must be regarded as the true positions even if found by the new survey not to be in the exact position assigned to them; but.
- (2) <u>However</u>, to prevent the perpetuation of patent errors in original surveys and to guard against fraud in case where a material disagreement is found to exist between a new and an old survey, the surveyor shallmust, within 3 months after completing the <u>new survey</u>, forward to the Surveyor General a full report and a, sketch and field record showing the position of and describing all old survey marks and improvements on or near the boundary line.
- (3) Where original intermediate marks are not truly aligned between the corners the surveyor may correct the alignment of them provided that no improvements are affected by the alteration. The original and amended positions of the marks must be clearly recorded in the field book and a full report thereon must be made to the Surveyor General.
- (4) The original and amended positions of the marks must be clearly recorded in the field record and a full report on the positions of those marks must be forwarded to the Surveyor General within 3 months after completion of the new survey.
 [Regulation 25 amended in Gazette 26 Jul 2013 p. 3464-5.]

Compare 26 Jul 2013 [04-b0-01] / 01 Oct 2013 [04-c0-05] Published on www.legislation.wa.gov.au

25A. Certificates relating to re-establishment surveys

(1) If a survey is an authorised survey referred to in paragraph (c) of the definition of "Authorised Survey" in section 3(1) of the Act, the surveyor carrying out that survey shall within 30 days after its completion give to the registered proprietor of the land surveyed and the client of that surveyor copies of a certificate in the form in the Table to this subregulation.

Table

Licensed Surveyors Act 1909 SURVEYOR'S CERTIFICATE

Date

Licensed surveyor

* Insert parcel identifier.** Delete "sketch/" or "/plan", whichever is appropriate.

- (2) A surveyor who has given copies of a certificate under subregulation (1) must
 - (a) keep a duplicate of the certificate for 7 years after it was made; and
 - (b) if requested to do so by the secretary or a person authorised by the Chairman on behalf of the Board, make that duplicate available to the secretary or that person.

page 16

[Regulation 25A inserted in Gazette 4 Apr 1997 p. 17591759; amended in Gazette 26 Jul 2013 p. 3465.]

26. New alignments

- (a1) All new boundary lines shall be accurately ranged and measured except where distances and alignments can be computed from connections with another fully ranged line such as the opposite side of a road, an offset, traverse, or similar line parallel or nearly so. Boundaries with calculated distances shall be fully cleared and marked unless otherwise provided by a regulation or guideline.
- (b) (2) Boundaries with calculated distances must be cleared and marked in accordance with these regulations.
- (3) Where a new survey line intersects an unsurveyed boundary of leasehold land or freehold land, the intersection shall be marked in accordance with these regulations.

[*Regulation 26 amended in Gazette 4 Aug 1965 p. 2223; 5 Sep 2000 p. 5057; <u>26 Jul 2013 p. 3465-6</u>.]*

26A. Special surveys

- (1) The Surveyor General may authorise a survey to be conducted by a method other than in accordance with these regulations.
- (2) The Board may authorise the conduct of types of surveys by methods other than those set forth in these regulations.
- (3) The Surveyor General or the Board, as the case requires, may issue directions or guidelines applying to a survey or type of survey conducted in accordance with an authorisation under subregulation (1) or (2).
- (4) The Surveyor General may declare an area to be a special survey area within which special conditions apply.
- (5) The conditions referred to in subregulation (4) are to be specified in guidelines under these regulations.

Compare 26 Jul 2013 [04-b0-01] / 01 Oct 2013 [04-c0-05] Published on www.legislation.wa.gov.au

[Regulation 26A i	inserted in Gazette	5 Se	p 2000 j	p. 5057.]
-------------------	---------------------	------	----------	-----------

27. Offsets and traverses

In ranging an old line or running a new line, the true line should be run for preference. If an offset is necessary, a parallel offset should be used if possible. If a skew offset is necessary it should be in one line only for the full length of the true line or the portion picked up. In any exceptional case in which it is necessary to run a series of traverse lines in place of an offset line a special report must be lodged with the field book.

28. Connection traverse

- Long lines of feature and connection surveys shall be marked in accordance with regulation 47.
- [Regulation 28 inserted in Gazette 4 Aug 1965 p. 2223.]
- [**29.** Deleted in Gazette 5 Sep 2000 p. 5057.]

30. Azimuth

- (1) The direction of a survey line with reference to the meridian shallmust be determined-____
 - (a) by observation; or
 - (b) by applying the correction for convergence from the nearest point of observation for azimuth. A bearing
- (2) An azimuth may be adopted from an adjoining survey unless there appears to be a reason to doubt its accuracy. Carried on bearings of survey lines shall be adjusted so as to show true bearings in the field book to the nearest minute. Observations for azimuth shall be
- (3) The derivation of azimuth must be obtained at intervals of not more than 8 kilometres.
 - [Regulation 27 inserted in Gazette 26 Jul 2013 p. 3466.]

page 18

28.	Old surveys: adjustment of distances
	If an old survey line is being re-established, this information
	must be recorded in the field record —
	(a) the actual distance measurements taken in the survey for
	that purpose;
	(b) the distance measurements previously accepted.
	[Regulation 30 amended 28 inserted in Gazette 26 Jul 2013 p. 3466.]
29.	Old surveys: adjustment of angles
	If an old survey line is being re-established, this information must be recorded in the field record —
	(a) the actual measurement of the value of each angle taken in the survey for that purpose;
	(b) the value of each angle previously accepted.
	[Regulation 29 inserted in Gazette 1 Sep 1972 26 Jul 2013 p. 3411; 5 Sep 2000<u>3467.</u>]
<u>/30.</u>	<u>Deleted in Gazette 26 Jul 2013</u> p. 5057<u>3466</u>.]
[31 .	Deleted in Gazette 5 Sep 2000 p. 5057.]
[32	-Adjustment of distances
—(1)	The actual distance measurement of each old line re-established must be recorded in the field book. If the distance differs from the previously accepted distance for that line by more than 1:4000 the line shall be measured again. Upon confirmation of the discrepancy the newly measured distance shall be adopted.
(2)	There shall be recorded in the field book not only the actual measurement referred to in subregulation (1) but also the previously accepted distance referred to in that subregulation and the difference between that measurement and that distance.

Compare 26 Jul 2013 [04-b0-01] / 01 Oct 2013 [04-c0-05] Published on www.legislation.wa.gov.au

	<u>[Regulation 32 amended, 33.</u> <u>Deleted</u> in Gazette 1 Sep 1972<u>26 Jul 2013</u> p. 3411; 4 Apr 1997 p. 1759-60; 5 Sep 2000 p. 5058.]
33.	Adjustment of angles
—(1)-	The actual measurement of each angle in a survey shall be recorded in the field book. If it differs by more than 30 seconds in value from the previous value the measurement shall be repeated and upon confirmation of the discrepancy the newly measured value shall be adopted.
(2)	There shall be recorded in the field book not only the actual measurement referred to in subregulation (1) but also the previous value referred to in that subregulation and the difference between that measurement and that previous value.
	<u> [Regulation 33 amended in Gazette 4 Apr 1997 p. 1760;</u> 5 Sep 2000 p. 5058<u>3466</u>.]
34.	Limits of error of closure
	The normal limits of error of closure are set out in sections (a) and (b) herein, provided that the Surveyor General may vary the limits on consideration of the particular survey and the examining officer's reportAs accurate surveys and a high standard of work shall be the first object of surveyors, they will be expected to obtain as nearly as possible a true closure.
	 (a) Angular: City and suburban

page 20

|

Limit of closure:

City and suburban..... 1 minute Rural...... 3 minutes

(b) Linear:

Linear closure shall be determined by the following formula:

The square root of the sum of the squares of the differences in latitude and in departure divided by the total perimeter.

The linear closure shall not exceed the ratio of 1 in 8000 for surveys of city and suburban lands and 1 in 4000 for surveys of rural lands.

[Regulation 34 amended in Gazette 1 Sep 1972 p. 3411: <u>26 Jul 2013 p. 3467.</u>]

35. Distribution of misclose

Angular miscloses shall be distributed evenly between angles unless there is good reason to the contrary. Linear miscloses shall be distributed according to the Bowditch Rule:

As the total length of the traverse is to the length of each line, so is the whole error in latitude or departure to the correction of the corresponding latitude or departure, each correction being so applied as to diminish the whole error in latitude or departure.

An angular or linear misclose must be adjusted according to a mathematically sound process that is generally accepted as good survey practice.

[Regulation-_35 amendedinserted in Gazette 1 Sep 197226 Jul 2013 p. 34113467.]

Compare 26 Jul 2013 [04-b0-01] / 01 Oct 2013 [04-c0-05] Published on www.legislation.wa.gov.au

r. 35A

35A. Calculation of areas

For all areas, latitudes and departures shall be calculated to the
nearest 0.01 metre. When the resulting calculation for
The result of calculating an area does not exceed one
hectare it shallmust be recorded toin the nearest field record —
(a) if the result is less than one hectare — in square metres
to the nearest square metre. For areas of; or
(b) if the result is equal to or greater than one hectare and
greater, areas shall be shown — in hectares to 4at least 5
significant figures and at least 3 decimal places of a
hectarepoints.
[Regulation35A inserted in Gazette 1 Sep 197226 Jul 2013

p. 3411<u>3467-8</u>.]

page 22

Part 5 — Survey marks

[Heading inserted in Gazette 26 Jul 2013 p. 3468.]

<u>Division 1 — Marking rural lands (except feature</u> surveys)boundaries generally

[Heading inserted in Gazette 26 Jul 2013 p. 3468.]

36. Specification of survey marks

- (1A) The corners and angles of a boundary or land parcel must be marked in accordance with this regulation.
 - (1) Posts and pegs are to be made from jarrah, jam (wood) wandoo, steel, concrete or polypropylene.
 - (2) Survey marks are to be placed so that they are firm and stable.
 - (3) The size of posts or pegs is determined by the area enclosed by the perimeter upon which they are placed in accordance with the Table to this regulation.
 - (4) Where pegs or posts are placed on 2 adjoining perimeters of different categories the larger size is to be used on the angles of the common boundary.
 - (5) Where a mark specified in the Table to this regulation is inappropriate, an alternative mark which
 - (a) is of equivalent durability and stability to the specified mark; and
 - (b) is identifiable as a cadastral mark; and
 - (c) sufficiently resembles a standard mark so as to be identifiable as such by the public,

may be used.

(6) Where, in accordance with subregulation (5), an alternative mark is used a full description of the mark is to be shown in the field notes record.

Compare 26 Jul 2013 [04-b0-01] / 01 Oct 2013 [04-c0-05] Published on www.legislation.wa.gov.au

Where practicable all exposed portions of posts and pegs — (7)shall be coloured white; or (a) (b) if they are hardwood pegs 75 mm square, may be coloured red. (8) All concrete posts are to be topped by a secure non-corrosive metal plate. The numbers of all relevant land parcels are to be marked on the (9) post or peg on the side or top respectively facing the parcel and in the direction so as to be read from within the parcel with — (a) where the land is rural land, "R" marked towards the road abuttal: or where the land is urban land, "R" marked towards the (b) road abuttal where it would add to clarity. Table Area over 4 hectares: (a)

> A hardwood post, pointed at the top, 100 mm square, at least 0.6 m long, a concrete post, 60 mm square, at least 0.45 m long, a steel post or peg, 60 mm square, at least 0.9 m long or a mark made from polypropylene, 75 mm square, at least 0.45 m long.

(b) Area 4 000 square metres to 4 hectares:

A peg, 75 mm square, at least 0.35 m long, a concrete post 60 mm square, at least 0.45 m long or a steel peg 75 mm square, at least 0.6 m long.

(c) Area under 4 000 square metres:

A peg, 50 mm square, at least 0.35 m long or a concrete post, 50 mm square, at least 0.4 m long.

page 24

[Regulation 36 inserted in Gazette 5 Sep 2000 p. 5058-9; amended in Gazette 12 Sep 2003 p. 4075; 22 Apr 2005 p. 1342-3; <u>26 Jul 2013 p. 3468</u>.]

37. Where to place <u>Placement of</u> reference marks

<u>At every (1)</u> This regulation applies in relation to the survey of a boundary.

- (2) Two reference marks must be placed
 - (a) if it is the boundary of a land parcel that is greater than 4 hectares — at each angle of the boundary; or
 - (b) if it is the boundary of a location, allotment etc., containing an area exceedingland parcel that is equal to or less than 4-hectares, and — at key points for smaller areas, or at along the angles of any other boundary lines, 2; or
 - (c) if it is another boundary at each corner and angle of the boundary.
- (3) Each of those reference marks shall<u>must</u> be placed, each being related by distance to the alignments. and, if practicable, direction to an alignment.
- (4) The distance between the 2those reference marks shallmust be measured, and recorded in the field bookrecord, to the nearest millimetre. Where practicable each reference mark is to be related by angle or otherwise to an alignment.
 - (5) A single reference mark (without trenching shall) must be placed at everyeach instrument point that is not being otherwise permanently marked. A set up for producing a line shall be so marked.
- (6) The distance to these marks shall be recorded objective of the placement of a reference mark is to ensure its long term stability and accessibility.

Compare 26 Jul 2013 [04-b0-01] / 01 Oct 2013 [04-c0-05] Published on www.legislation.wa.gov.au

[Regulation-_37 inserted in Gazette 9 Nov 197926 Jul 2013] p. 3520; amended in Gazette 5 Sep 2000 p. 50593468-9.]

38. Specifications of reference marks

- (1) A reference mark shall be an iron spike at least 0.01 metres in diameter and 0.4 metres long, driven flush into a paved surface or sunk, where practicable, at least 0.25 metres below an unpaved surface.
- (2) Where such marks are not reasonably available or conditions are unsuitable for their use, alternative marks of other materials of equivalent durability and stability may be used.
- (3) A full description of alternative marks used must be shown in the field notes record.
 - (4) Marks with a head or lip such as bridge nails or dog spikes should not be placed in situations where they are to be excavated for use.

[Regulation 38 inserted in Gazette 9 Nov 1979 p. 35203520; amended in Gazette 26 Jul 2013 p. 3469-70.]

39. Intermediate marks

- (1) On all permanent boundaries that exceed 250 metres in length a mark consisting of an iron spike at least 0.01 metres in diameter and 0.4 metres long driven flush, shall be placed exactly on the alignment at intervals not exceeding 250 metres such that from each mark at least one other mark is visible forward and backward.
- (2) Where such marks are not reasonably available or conditions are unsuitable for their use, alternative marks of other materials of equivalent durability and stability may be used. A full description of alternative marks used must be shown in the field notes.
- (3) A full description of alternative marks used must be shown in the field record.

page 26

[Regulation 39 inserted in Gazette 9 Nov 1979 p. 3520; amended in Gazette 26 Jul 2013 p. 3470.]

40A.Streets, rights-of-way, pedestrian access ways, drainagereserves and railways: additional requirements

- (1) This regulation applies in relation to the survey of a street, rightof-way, pedestrian access way, drainage reserve or railway in addition to regulations 37, 38 and 39.
- (2) Each corner and angle of the street, right-of-way, pedestrian
 access way, drainage reserve or railway must be marked by a
 peg or post as specified in paragraph (b) of the Table to
 regulation 36 the exposed portion of which must be coloured
 red.
- (3) At any truncated corner of the street, right-of-way, pedestrian access way, drainage reserve or railway —
 - (a) the intersection of 2 adjoining alignments must be marked with a single reference mark; and
 - (b) 2 other reference marks, each being related by angle and distance to those alignments, must be placed in positions so as to minimise the chance of disturbance and to enable the re-establishment of both alignments.
- (4) If a corner or angle of the street, right-of-way, pedestrian access way, drainage reserve or railway is not intervisible with an adjoining corner or angle, the intermediate instrument point (being the point from which both corners or angles are visible) must be marked by a single reference mark (without trenching) and the distance to that point from each of those corners or angles must be recorded in the field record.

[Regulation 40A inserted in Gazette 26 Jul 2013 p. 3471.]

40. Kilometre posts

(1) If the length of any boundary exceeds 2 kilometres, numbered referenced kilometre posts shall be placed on the boundary.

Compare 26 Jul 2013 [04-b0-01] / 01 Oct 2013 [04-c0-05] Published on www.legislation.wa.gov.au

(2) Posts and reference marks shall be similar to those placed at angles.

[Regulation 40 inserted in Gazette 1 Sep 1972 p. 34123412; amended in Gazette 26 Jul 2013 p. 3472.]

41. Shorter boundaries

- (1) When 2 or more adjoining boundary lines are 100 metres or less in length the mark to be placed at the angle between them may be as specified in paragraph (c) of the Table to regulation 36.
- (2) If, as in the case of traverse of a natural feature or the marking of a winding road or a railway boundary, there are more than 5 consecutive boundaries less than 100 metres long, reference spikes may be omitted from every second pair of angles.

[*Regulation 41 amended in Gazette 1 Sep 1972 p. 3412;* 5 Sep 2000 p. 5060<u>; 26 Jul 2013 p. 3472</u>.]

42. Road surveys

- (1) When marking both sides of a new road, the angle posts on both sides will be referenced according to regulation 37.
- (2) Where a surveyor is instructed to mark only one side of a road, he shall the surveyor must set out posts for the angle points on the opposite side of the road, according to its width and reference them, as specified above, but without intermediate marks or trenches or line clearing.
- 43. Road frontage posts
 - All posts on a road shall be marked on the side facing the road with the letter "R".

44. Isolated surveys

At each corner of every isolated block of rural land, the nearest sound tree (if within 40 metres of the corner) shall be marked with a broad arrow, and under it the number of the block, cut

page 28

into the solid wood (the sap wood having been first removed) at least 0.020 metres. The bearing and distance of the broad arrow (which is the point of reference) from the comer must be carefully recorded in the field notes and on the diagram or plan. Reference marks shall be placed as required by regulation 37.

[Regulation-44_42 amended in Gazette 1 Sep 197226 Jul 2013 p. 34133472-3.]

Marking of town and suburban lands

45. Town corner pegs

Each corner and angle of a street, right-of-way, pedestrian access way, drainage reserve or railway shall be marked by a peg or block as specified in paragraph (b) of the Table to regulation 36 with the exposed portion coloured red and marked with numbers as for rural lands. Reference marks will be placed at each such corner in accordance with regulations 37 and 38. At truncated corners the intersection shall be marked by a single reference mark and 2 other reference marks, each being related by azimuth and distance to the alignments, shall be placed in positions chosen so as to minimize the chance of disturbance and to enable future re-establishment of both alignments. Where the corners are not intervisible the intermediate instrument point shall be marked by a single reference mark without trenches and the distance to it recorded.

[Regulation 45 inserted[43, 44. Deleted in Gazette 9 Nov 197926 Jul 2013 p. 3520; amended3473.]

[<u>Heading deleted</u> in Gazette <u>5 Sep 200026 Jul 2013</u> p. <u>5060; 12 Sep 2003</u> p. <u>40753473</u>.]

[45, 46. Town subdivision pegs

The remaining corners and angles of allotments shall be marked by pegs or blocks as specified in the Table to regulation 36, with the exposed portion coloured white. At key points on the

Compare 26 Jul 2013 [04-b0-01] / 01 Oct 2013 [04-c0-05] Published on www.legislation.wa.gov.au

Licensed Surveyors (General Surveying Practice) Regulations 1961	
Part 5	Survey marks
Division 2	Marking

r.	47

boundaries of any lot containing an area exceeding 4 hectares reference marks shall be placed in accordance with regulations 37 and 38.

[Regulation 46 inserted<u>Deleted</u> in Gazette 9 Nov 1979 p. 3520; amended in Gazette 5 Sep 2000 p. 5060; 12 Sep 2003 p. 407626 Jul 2013 p. 3473.]

<u>Division 2 — Marking pastoral and timber leases lease</u> boundaries

[Heading inserted in Gazette 26 Jul 2013 p. 3473.]

47. Marking boundaries of pastoral and timber leases

- (1) The boundaries of pastoral and timber leases shall be marked in a similar manner to other-rural lands, with the exception that the intermediate marks may be placed at intervals of not more than 500 metres.
- (2) These marks may be flat-topped pegs, 0.075 metres square, and 0.4 metres long, sunk 0.3 metres in the ground, with consecutive numbers clearly cut or stamped thereon, or spikes or bottles.
- (3) Kilometre posts shall be placed as provided in regulation 40, and alternative use of concrete blocks as specified in paragraph (a) of the Table to regulation 36 shall be permitted.

[Regulation 47 inserted in Gazette 1 Sep 1972 p. 3413; amended in Gazette 5 Sep 2000 p. 5060.]

Marking generally

48. Departmental marks

The Departmental marks referred to in these regulations to be placed on posts, pegs, trees, etc., shall be—

Department within the meaning of the Land Administration Act 1997 \uparrow

page 30

	Department within the meaning of the <i>Mining Act 1978</i> Δ
	Western Australian Land Information Authority T.
	<u>[Regulation 48 amended in Gazette 4 Apr 1997; 26 Jul 2013</u> p. 1761; 5 Sep 2000 p. 5060; 29 Dec 2006 p. 5900<u>3473-4</u>.]
49.	CentringDivision 3 — Other matters relating to marking
	[Heading inserted in Gazette 26 Jul 2013 p. 3474.]
<u>48.</u>	Positioning of marks
	In all marking carried out under these regulations, the centre of every post, peg, block or spike shall be placed with precision over the point which it is intended to indicate and such post, peg, block or spike shall be truly perpendicular.
50.	Size and <u>A mark must clearly indicate the</u> position of trenches
—(1)	All posts, pegs, concrete blocks, intermediate marks or their alternatives (but not reference marks) shall be trenched except where improvements already indicate the direction of the line or make trenching impracticable or where an alternative to trenching has been approved by the Surveyor General.
(2)	The size of trenches shall be one metre long, 0.25 metres wide and 0.25 metres deep.
	All posts, pegs, etc., will be trenched in the direction of the boundary lines commencing 1.5 metres from the post, peg, etc., except in the case of the intermediate marks as specified in regulation 39 where they will commence one metre from the markthat the mark is intended to indicate. [Regulation-50 48 inserted in Gazette 23 Sep 198326 Jul 2013 p. 37993474.]

Compare 26 Jul 2013 [04-b0-01] / 01 Oct 2013 [04-c0-05] Published on www.legislation.wa.gov.au

Licensed Surveyors (General Surveying Practice) Regulations 1961	
Part 5	Survey marks
Division 3	Other matters relating to marking

<u>r. 51</u>

51.	Method 49. Methods of marking where trench cannot be
	made
	In any place where, on account of rock or other causes, a hole or
	trench cannot be sunk or cut, a cross shall be cut in the rock to indicate the exact position of the corner post or intermediate
	mark, and the post or mark must be placed exactly over the
	cross and protected by a cairn of stones, with neat pointers of
	stones, one metre long in the direction of the boundary lines.
	If there are no improvements indicating the direction of a
	boundary, the direction must be clearly indicated by trenches,
	stakes, stone pointers or other appropriate marks on the ground.
	[Regulation -51 amended <u>49 inserted</u> in Gazette
	1 Sep 1972<u>26 Jul 2013</u> p. 3413<u>3474</u>.]
<u>5250</u> .	Line clearing
(1)	New (1) Subject to environmental considerations, any new
	boundary <u>lines are toline must</u> be cleared sufficiently to indicate the <u>position of the</u> boundary by removal of all scrub above the <u>line of vision</u> .
(2)	Trees within 0.5 m of the <u>A</u> boundary are to be blazed on the side facing the line.
(3)	If a tree too large to remove is on line, a triangle is to be cut into the wood on each side of the tree with the apex of each triangle on the line.
(4)	 New boundary lines which are not run are to be cleared and trenched.
(5)	Subregulation (1) does not apply if, in the opinion of a surveyor
	in the particular circumstances of a survey, line clearing is not necessary in light of —

page 32

(6)	If a boundary line or part of a boundary isline that has not been
	cleared, this is to in accordance with subregulation (1) must be
	recorded shown in the field notes for the survey record as not
	having been cleared.
	nuthig oben eleured.

[Regulation-52_50 inserted in Gazette 5 Sep 200026 Jul 2013 p. 5060-13475.]

53<u>51</u>. Damage to survey marks

- <u>The</u> (1) A person must not remove or deface a survey mark.
- Penalty: a fine of \$1 000.
- (2) A surveyor must report the removal or defacement of anya survey mark is a misdemeanour under the provisions of *The Criminal Code*. Any such misdemeanour coming under the notice of a surveyor should be reported to the Surveyor General to the Surveyor General as soon as practicable after becoming aware of it.

[Regulation 51 inserted in Gazette 26 Jul 2013 p. 3475.]

[52, 53. Deleted in Gazette 26 Jul 2013 p. 3474.]

53A. Certificate required if plan or diagram not lodged within 2-years

Where a plan-or diagram of a survey is not lodged within 2 years from the time of ground marking, the surveyor shall lodge a certificate to the effect that the survey has been inspected and that all marks are intact.

[Regulation 53A inserted in Gazette 24 Feb 1970 p. 553553; amended in Gazette 26 Jul 2013 p. 3475.]

Compare 26 Jul 2013 [04-b0-01] / 01 Oct 2013 [04-c0-05] Published on www.legislation.wa.gov.au

Part 6 — Drafting

[Heading inserted in Gazette 26 Jul 2013 p. 3475.]

54. Certificate on plan-or diagram

A certificate in the form in the Table to this regulation shall be written on every plan-or diagram, other than a compiled diagram, plan within the meaning of the *Transfer of Land* (Surveys) Regulations 1995 regulation 4(1), and signed by the surveyor.

Table

Certificate

I hereby certify that this plan is accurate and is a correct representation of the —

- (a) *survey; and/or
- (b) *calculations from measurements recorded in the field records,

[* delete if inapplicable]

undertaken for the purposes of this plan and that it complies with the relevant written law(s) in relation to which it is lodged.

Date

Licensed surveyor

[Regulation 54 inserted in Gazette 26 Oct 1990 p. 5383; amended in Gazette 4 Apr 1997 p. 1760; 10 Feb 2006 p. 661<u>:</u> 26 Jul 2013 p. 3476.]

55. Drafting

Plans shall be accurately plotted in accordance with the requirements of the Department concerned or the Western Australian Land Information Authority, as the case requires.

page 34

r. 55

[Regulation 55 amended in Gazette 29 Dec 2006 p. 5900.]

Early preparation of Certificate of Title

Compare 26 Jul 2013 [04-b0-01] / 01 Oct 2013 [04-c0-05] Published on www.legislation.wa.gov.au

r. 55A

Pa	<u>rt 7 — Surveys of land in special survey areas</u>
	[Heading inserted in Gazette 26 Sep 1986<u>Jul 2013</u> p. <u>3705<u>3476</u>.]</u>
55A.	Surveys must comply with these regulations
	Plans will not be examined and CertificatesApplication of Title partially prepared prior to completion of field marking unless the survey is in accordance with the regulations 55A to 55F. The survey should also conform with any guidelines under the regulations unless the surveyor can show that compliance is inappropriate in the particular circumstances of the survey or that an equivalent alternative action has been taken. this Part
	This Part applies to a subdivision in a special survey area declared under regulation 26A(4).
	[Regulation-55A inserted in Gazette 26 Sep 1986Jul 2013 p. 3705; amended3476.]
<u>55BA.</u>	Early lodgment for dealings
	A plan of survey for a subdivision may be lodged in order for dealings before completion of field marking if the survey is in accordance with this Part.
	<u>[Regulation 55BA inserted</u> in Gazette <u>4 Apr 199726 Jul 2013</u> p. 1760 3477.]
55B.	-Contents of field book
	-55BB. Standard requirements for survey
(1)	The subdivision must have adequate connections to the State geodetic network in accordance with the guidelines issued by the Surveyor General under regulation 26A(5).
(2)	Sufficient control points must be placed in safe and protected areas so as to survive the engineering and construction works.
page 36	Compare 26 Jul 2013 [04-b0-01] / 01 Oct 2013 [04-c0-05] Published on www.legislation.wa.gov.au

(3)	The corners of each lot in the subdivision must be marked prior
	to the plan of survey being lodged in order for dealings.
(4)	Notification to the Western Australian Land Information
	Authority can be by lodgment of a certificate in a form that is
	the same as, or sufficiently similar to, the Initial Survey
	Certificate set out in the guidelines issued by the Surveyor
	General under regulation 26A(5).
(5)	A certificate lodged under subregulation (4) must state —
	(a) that the marks referred to in subregulation (3) are in
	place; and
	(b) that final marking will be carried out when the
	subdivision has been completed.
(6)	Final marking must be completed not more than 14 days after
(0)	the day of practical completion of the engineering and
	construction works.
$\langle 7 \rangle$	
(7)	These documents must be lodged with the Western Australian Land Information Authority within 14 days after the day on
	which final marking is completed —
	(a) the plan of survey for the subdivision;
	(b) a field record referencing the final marking;
	(c) a Final Survey Certificate referred to in regulation 55E.
(8)	The plan and the field record must be annotated
	"Reg. 26A-referencing/final marking deferred".
(9)	The surveyor who carried out the survey must take reasonable
	steps to ensure —
	(a) that it is disclosed to purchasers of lots on the plan
	referred to subregulation (8) that access to the land may
	not be possible at the date of settlement; and
	(b) that those purchasers are advised of any changes to the
	timeframe for practical completion of the engineering
	and construction works.

r. 55B

55B.	[Regulation 55BB inserted in Gazette 26 Jul 2013 p. 3477-8.] Field records for subdivisions in special survey areas
(1)	Every subdivision (involving one or more plans)-to be examined must be effected through a control survey network, integral with the re-establishment of the original boundaries and be shown in a registeredlodged field bookrecord.
(2)	The control survey network must be marked and measured before examination, and the marks of thisthe control survey should be placed as far as possible so as to remain undisturbed throughout the installation of services and until permanent cadastral survey marking is completed.
_	<u>This(3)</u> The field book record shall contain —
	(ia) Western Australian Planning Commission file number;
	(iib) re-establishment survey;
	(iiic) graphic summary of control network including observed values and adjusted, adopted values;
	(ivd) connections between control network and re-establishment survey.
	[Regulation 55B inserted in Gazette 26 Sep 1986 p. 3705; amended in Gazette 4 Apr 1997 p. 1761; 26 Jul 2013

<u>p. 3478-9</u>.]

page 38

55C. Network summary

- (1) Observed and adjusted values for the control survey network shall be shown on the network summary in the field book. record.
- (2) Distances and angles shown must result in zero closures (or negligible miscloses due to rounding errors only) for all polygons, including new (precalculated) lots.

[Regulation 55C inserted in Gazette 26 Sep 1986 p. 37053705; amended in Gazette 26 Jul 2013 p. 3480.]

[55D. Deleted in Gazette 4 Apr 1997 p. 1760.]

55E. Final survey certificate

A final survey certificate in the form in the Table to this regulation shall be signed and given by the surveyor to the Inspector of Plans and SurveysSurveyor General in relation to a survey conducted in accordance with regulations 55A to 55Fthis Part.

Table

Certificate

I hereby certify that —

- (a) <u>I accept full responsibility for the plan of survey shown</u> on Plan No. <u>has been surveyed * by</u> me personally/* under my own personal supervision, inspection..... and field check the authorised survey it represents;
- (b) the plan of survey is an accurate representation of the results, observations, measurements, calculations and adopted values which have been validated and found to be accurate and in strict accordance with the *Licensed Surveyors* (*Guidance of Surveyors General Surveying*)

Compare 26 Jul 2013 [04-b0-01] / 01 Oct 2013 [04-c0-05] Published on www.legislation.wa.gov.au

r. 55F

	<u><i>Practice</i></u>) Regulations 1961 and in particular regulations 23 and 34 of those regulations;
	(c) the plan of survey conforms with the relevant law in relation to which it is lodged; and
	 (d) the marks shown on the plan of survey and in referencing Field <u>BooksRecords</u> Nos
	(date)
	Date Licensed Surveyor
	(*strike out whichever does not apply)
	[Regulation 55E inserted in Gazette 26 Oct 1990 p. 5383-4; amended in Gazette 4 Apr 1997 p. 1760 <u>; 26 Jul 2013</u> <u>p. 3480-1</u> .]
5 F .	ContentsLodgment of <u>final survey certificate and</u> field book <u>record</u>
<u>(1)</u>	Before any examined plan will be passed for dealings, the surveyor must lodge the certificate required by regulation 55E in relation to the plan and the field book <u>record</u> recording referencing detail.
_	<u>This(2)</u> The field book record shall contain —
	(i) Western Australian Planning Commission file number
	and plan number;
	(ii) road casements sufficient to show positioning of reference marks;
	(ii) road casements sufficient to show positioning of

page 40

56. Penalty

Any person committing a breach of any of the foregoing regulations, either by act or omission shall on conviction be liable to a penalty not exceeding \$1 000.

Compare 26 Jul 2013 [04-b0-01] / 01 Oct 2013 [04-c0-05] Published on www.legislation.wa.gov.au

r. 56

	Part 8 — Miscellaneous matters [Heading inserted in Gazette 26 Jul 2013 p. 3482.]
<u>56.</u>	Grounds for disciplinary action
	Whether a surveyor has or has not acted in accordance with these regulations may be taken into account in determining whether there is proper cause for disciplinary action under section 21 of the Act in respect of the surveyor.
	[Regulation56 amended by Act No113 of 1965 s. 8(1); amended<u>inserted</u> in Gazette <u>4 Apr 199726 Jul 2013</u> p. 1761<u>3</u>482.]

page 42

Notes

1

This is a compilation of the *Licensed Surveyors* (*Guidance of Surveyors* <u>General</u> <u>Surveying Practice</u>) Regulations 1961 and includes the amendments made by the other written laws referred to in the following table^{-la}. The table also contains information about any reprint.

Compilation table

Citation	Gazettal	Commencement
<i>Licensed Surveyors (Guidance of Surveyors) Regulations 1961</i> ²	28 Nov 1961 p. 3253-60	1 Jan 1962
Untitled regulations	4 Aug 1965 p. 2223	4 Aug 1965
Decimal Currency Act 1965 assented to 21 Dec 1965		Act other than s. 4-9: 21 Dec 1965 (see s. 2(1)); s. 4-9: 14 Feb 1966 (see s. 2(2))
Untitled regulations	24 Feb 1970 p. 553	24 Feb 1970

Reprint of the *Licensed Surveyors (Guidance of Surveyors) Regulations 1961* approved **22 Feb 1971** (see *Gazette* 4 Mar 1971 p. 583-93) (includes amendments listed above)

Untitled regulations	1 Sep 1972 p. 3411-13	1 Sep 1972
Untitled regulations	9 Nov 1979 p. 3519-20	9 Nov 1979
Licensed Surveyors (Guidance of Surveyors) Amendment Regulations 1982	26 Feb 1982 p. 648	26 Feb 1982
Licensed Surveyors (Guidance of Surveyors) Amendment Regulations 1983	23 Sep 1983 p. 3799	23 Sep 1983

Reprint of the *Licensed Surveyors* (*Guidance of Surveyors*) *Regulations 1961* as at 20 Jan 1986 (see *Gazette 5* Feb 1986 p. 367-82) (includes amendments listed above)

Licensed Surveyors (Guidance of Surveyors) Amendment Regulations 1986	26 Sep 1986 p. 3705-6	19 Jan 1987 (see r. 2 and <i>Gazette</i> 31 Dec 1986 p. 5027)
Licensed Surveyors (Guidance of Surveyors) Amendment Regulations 1990	26 Oct 1990 p. 5382-4	25 Nov 1990 (see r. 2)
Licensed Surveyors Amendment Regulations 1997 Pt. 2	4 Apr 1997 p. 1757-67	5 Apr 1997 (see r. 2 and <i>Gazette</i> 4 Apr 1997 p. 1750)

Compare 26 Jul 2013 [04-b0-01] / 01 Oct 2013 [04-c0-05] Published on www.legislation.wa.gov.au

Citation	Gazettal	Commencement	
Licensed Surveyors (Guidance of Surveyors) Amendment Regulations 2000	5 Sep 2000 p. 5053-61	5 Sep 2000	
Reprint of the <i>Licensed Surveyors</i> (C 2 Aug 2002 (includes amendments lis	U	eyors) Regulations 1961 as at	
Licensed Surveyors (Guidance of Surveyors) Amendment Regulations 2003	12 Sep 2003 p. 4074-6	12 Sep 2003	
Licensed Surveyors (Guidance of Surveyors) Amendment Regulations 2005	22 Apr 2005 p. 1342-3	22 Apr 2005	
Licensed Surveyors (Guidance of Surveyors) Amendment Regulations 2006	10 Feb 2006 p. 660-1	10 Feb 2006	
Licensed Surveyors (Guidance of Surveyors) Amendment Regulations (No. 2) 2006	29 Dec 2006 p. 5899-900	1 Jan 2007 (see r. 2 and <i>Gazette</i> 8 Dec 2006 p. 5369)	

Reprint 4: The *Licensed Surveyors (Guidance of Surveyors) Regulations 1961* as at 6 Jun 2008 (includes amendments listed above)

On the date as at which this compilation was prepared, provisions referred to in the following table had not come into operation and were therefore not included in this compilation. For the text of the provisions see the endnotes referred to in the table.

Provisions that have not come into operation

Citation	Gazettal	Commencement
Licensed Surveyors (Guidance of Surveyors) Amendment Regulations 2013 r. 3-55 ²	26 Jul 2013 p. 3449-82	r. 1 and 2: 26 Jul 2013 (see r. 2(a)): Regulations other than r. 1 and 2: 1 Oct 2013 (see- <u>r</u> 2(b))

² On the date<u>Now known</u> as at which this compilation was prepared, the Licensed Surveyors (Guidance of Surveyors) Amendment Regulations 2013 r. 3 55 had not come into operation. They read as follows:

3. Regulations amended

 These regulations amend the *Licensed Surveyors* (*Guidance of Surveyors*) *Regulations* 1961.

page 44

 $\frac{1a}{1a}$

4	Heading replaced
	Before regulation 1 delete the heading "General" and insert:
	Part 1 Preliminary matters
5	Regulation 1 amended
	In regulation 1 delete "(Guidance of Surveyors)" and insert:
	(General Surveying Practice)
6	
	In regulation 3 insert in alphabetical order:
7	Part 2 heading inserted
	After regulation 3 insert:
	Part 2 General duties of surveyors
8	Regulation 4 amended
	In regulation 4(1):
	(a) in paragraph (a) delete "his or her" and insert:
	the surveyor's
	(b) in paragraph (b) delete "difficulties; and" and insert:

	— (c) in paragraph (c) delete "him or her" (first occurrence) and insert:
	(d) in paragraph (c) delete "him or her." and insert:
	the surveyor.
9.	Regulation 5 amended
	In regulation 5:
	(a) delete "The" and insert:
	(1) The
	(b) delete "In" and insert:
	<u>(2) In</u>
	(c) delete the passage that begins with "If," and continues the end of the regulation and insert:
	(3) If it is found that
	reyor's work is not up to the standard of accuracy that is required ons 1961, citation changed (see note under a written law or is others
necessary	
-	(b) a surveyor's work is generally unreliable; or
	(c) a surveyor has in other respects neglected to comp with these regulations,
	the finding may be taken into account in determining
	whether there is proper cause for disciplinary action unde section 21 of the Act in respect of the surveyor.
10.	Regulation 6 replaced

page 46

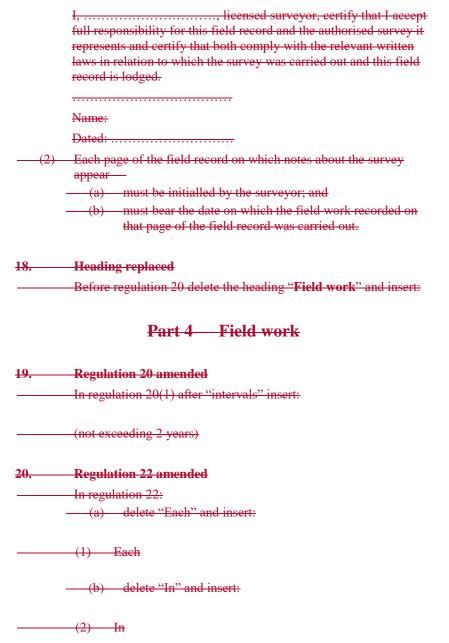
	A surveyor conducting authorised surveys under these regulations should be conversant with the provisions of all written laws a knowledge of which is necessary to enable the efficient discharge the surveyor's duties.
1	Regulation 7 amended
	In regulation 7 delete "show" and insert:
	demonstrate to the Surveyor General
2.	Heading replaced
	Before regulation 8 delete the heading "Field notes" and insert:
	Part 3 Field records
3	
	Delete regulation 8(1) and insert: A surveyor must keep a field record for each authorised
(1)	Delete regulation 8(1) and insert:
(1) (<u>;</u>	 Delete regulation 8(1) and insert: (1) A surveyor must keep a field record for each authorised survey conducted by the surveyor. 2A) The field record for an authorised survey must be kept in such a manner that another surveyor would readily gain from the record a complete understanding of the methodology and scope of the survey, including the marks
(1) (;	 Delete regulation 8(1) and insert: (1) A surveyor must keep a field record for each authorised survey conducted by the surveyor. 2A) The field record for an authorised survey must be kept in such a manner that another surveyor would readily gain from the record a complete understanding of the methodology and scope of the survey, including the marks used. 2B) The field record for an authorised survey must show everything that was done, or found on the ground, in the

	(4) The Board may request a surveyor to give to the Board a copy of the field record for an authorised survey conducted
	by the surveyor.
	(5) A surveyor must comply with a request made under subregulation (4).
	Note: The heading to amended regulation 8 is to read: Keeping and lodging field records for authorised surveys
14.	Regulations 9 to 11 replaced
	Delete regulations 9 to 11 and insert:
	9. Distances
	(1) Distances must be recorded as observed and reduced to a precision of at least 0.005 metres.
	(2) Referencing distances and offset distances must be recorded with the highest precision practicable.
	(3) The reference surface of each distance must be stated.
15.	Regulation 12 amended
	In regulation 12 delete "him" and insert:
	the surveyor
16.	Regulations 13 to 15 deleted
	Delete regulations 13 to 15.
17.	Regulation 17 replaced
	Delete regulation 17 and insert:

page 48

Table

Certificate



Compare 26 Jul 2013 [04-b0-01] / 01 Oct 2013 [04-c0-05] Published on www.legislation.wa.gov.au

	(c) delete "the reference marks" and insert:	
21.	Regulations 23 and 24 replaced	
	Delete regulations 23 and 24 and insert:	
	23. Remarking connecting boundary between old and n surveys	e
	(1) This regulation applies if a surveyor is required under regulation 22 to connect a new survey to an old survey.	
	 (2) In this regulation <i>connecting boundary</i>, in relation to a new survey, mean the boundary connecting the new survey to an old surv	
	(3) The surveyor must range sufficient of the connecting boundary to verify its alignment.	
	 (4) For the purposes of subregulation (3), it is sufficient if t surveyor uses (a) 3 reliable, reasonably spaced marks; or (b) fewer such marks as approved by the Surveyor General. 	he
	 (5) For the purposes of subregulation (3) (a) all portions of any old survey line must be carefully measured; and (b) if the land being surveyed is rural land and the measurements taken in accordance with paragraph (a) are found to be in disagreement w the measurements previously accepted in relation to the old survey line by an average of more tha 1:4000 the old survey line must be carefully remeasured and the results of the remeasurem mu be recorded in the field record. 	m n
	 (6) The surveyor must, as necessary — (a) replace the posts and pegs used in the old survey mark the connecting boundary; and (b) clearly indicate the direction of the connecting boundary. 	y I

page 50

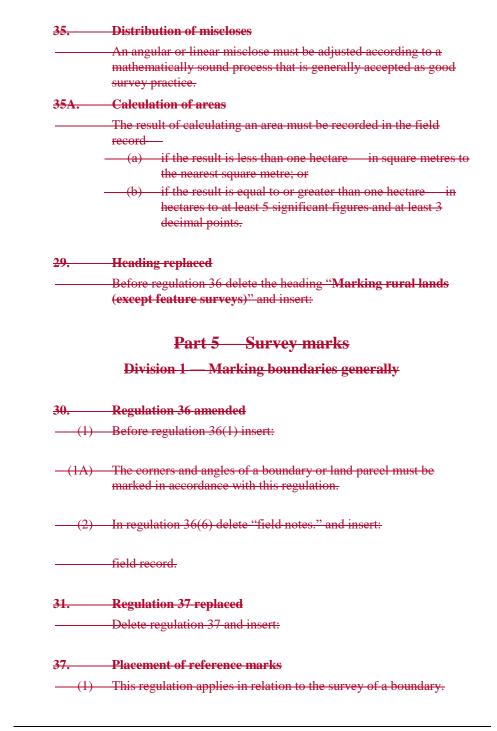
22.	
	In regulation 24A delete "his or her survey," and insert:
	— a survey,
<u>23.</u>	Regulation 25 amended
	In regulation 25: (a) delete "When" and insert:
	(1) When
	(b) delete "them;" and insert:
	(c) delete "but" and insert:
	(2) However,
	(d) delete "the surveyor shall forward a full report and a sketch" and insert:
	the surveyor must, within 3 months after completing the new survey, forward to the Surveyor General a full report, sketch and field record
	(e) delete "Where" and insert:
	(3) Where
	(f) delete "The" and insert:
	<u>(4) The</u>

Licensed Surveyors (General Surveying Practice) Regulations 1961

	(g) delete "field book and a full report thereon must be ma
	to the Surveyor General." and insert:
	field record and a full report on the positions of those marks must be forwarded to the Surveyor General wit 3 months after completion of the new survey.
	Note: The heading to amended regulation 25 is to read: Re-establishment of original Crown surveys
2 4.	Regulation 25A amended
	In regulation 25A(1) in the Table delete "the provisions of the <i>Licensed Surveyors (Guidance of Surveyors) Regulations 1961</i> and the <i>Licensed Surveyors (Transfer of Land Act 1893)</i> Regulations 1961." and insert:
	all relevant written laws.
25.	Regulation 26 amended
	In regulation 26:
	(a) delete "(a) All" and insert:
	<u>(1)</u> <u>All</u>
	(b) delete the passage that begins with "Boundaries" and ends with "guideline." and insert:
	(2) Boundaries with calculated distances must be cleared ar marked in accordance with these regulations.
(2)	In regulation 26 delete "(b) Where" and insert:
	(3) Where
26	Regulations 27 to 33 replaced
20.	

page 52

27.	Azimuth
(1)	The direction of a survey line with reference to the meridian must
	be determined
	(a) by observation; or
	(b) by applying the correction for convergence from the nearest point of observation for azimuth.
(2)	An azimuth may be adopted from an adjoining survey unless there appears to be a reason to doubt its accuracy.
(3)	The derivation of azimuth must be obtained at intervals of not more than 8 kilometres.
<u>28.</u>	Old surveys: adjustment of distances
	 If an old survey line is being re-established, this information must be recorded in the field record
	(a) the actual distance measurements taken in the survey for that purpose;
	(b) the distance measurements previously accepted.
29.	Old surveys: adjustment of angles
	If an old survey line is being re-established, this information must be recorded in the field record
	 (a) the actual measurement of the value of each angle taken in the survey for that purpose;
	(b) the value of each angle previously accepted.
27	
	- In regulation 34:
	 (a) delete the passage that begins with "The normal limits" and ends with "report.";
	(b) delete "field book" and insert:
28.	Regulations 35 and 35A replaced
	Delete regulations 35 and 35A and insert:





(2)	- Two reference marks must be placed
	(a) if it is the boundary of a land parcel that is greater than 4 hectares — at each angle of the boundary; or
	 (b) if it is the boundary of a land parcel that is equal to or less than 4 hectares — at key points along the boundary;
	or (c) if it is another boundary at each corner and angle of the boundary.
(3)	Each of those reference marks must be related by distance and, if practicable, direction to an alignment.
(4)	The distance between those reference marks must be measured, and recorded in the field record, to the nearest millimetre.
(5)	A single reference mark (without trenching) must be placed at each instrument point that is not otherwise permanently marked.
(6)	The objective of the placement of a reference mark is to ensure its long term stability and accessibility.
32.	Regulation 38 amended
	In regulation 38:
	(a) delete "A reference" and insert:
	(1) A reference
	(b) delete "Where" and insert:
	— (2) — Where
	(c) delete "A full" and insert:
	(3) A full
	(d) delete "field notes." and insert:
	———
	(e) delete "Marks" and insert:

	(4) Marks
33.	Regulation 39 amended
	In regulation 39:
	(a) delete "On" and insert:
	<u>(1)</u> On
	(b) delete "Where" and insert:
	(2) Where
	(c) delete "A" and insert:
	<u>(3)</u> A
	(d) delete "field notes." and insert:
	field record.
34.	Regulation 40A inserted
	After regulation 39 insert:
	4 <mark>0A. Streets, rights-of-way, pedestrian access ways,</mark> drainage reserves and railways: additional requirements
	(1) This regulation applies in relation to the survey of a stree right of way, pedestrian access way, drainage reserve or railway in addition to regulations 37, 38 and 39.
	(2) Each corner and angle of the street, right of way, pedestrian access way, drainage reserve or railway must marked by a peg or post as specified in paragraph (b) of the Table to regulation 36 the exposed portion of which must be coloured red.
	(3) At any truncated corner of the street, right of way, pedestrian access way, drainage reserve or railway

Published on www.legislation.wa.gov.au

	 (a) the intersection of 2 adjoining alignments must be marked with a single reference mark; and
	 (b) 2 other reference marks, each being related by angle and distance to those alignments, must be placed in positions so as to minimise the chance of disturbance and to enable the re-establishment of both alignments.
	(4) If a corner or angle of the street, right of way, pedestrian access way, drainage reserve or railway is not intervisible with an adjoining corner or angle, the intermediate instrument point (being the point from which both corners or angles are visible) must be marked by a single reference mark (without trenching) and the distance to that point from each of those corners or angles must be recorded in the field record.
35.	Regulation 40 amended
	In regulation 40:
-	(a) delete "If" and insert:
	<u>(1)</u> If
-	(b) delete "Posts" and insert:
	-(2) Posts
36.	Regulation 41 amended
	In regulation 41:
	(a) delete "When" and insert:
	<u>(1)</u> When
-	(b) delete "If," and insert:
	<u>(2)</u> If,

37	Regulation 42 amended
	In regulation 42:
	(a) delete "When" and insert:
	(1) When
	(b) delete "Where" and insert:
	(2) Where
	(c) delete "he shall" and insert:
	the surveyor must
38.	
	Delete regulations 43 and 44.
<u> 39.</u>	
	Before regulation 45 delete the heading "Marking of town and
	suburban lands".
4 0.	Regulations 45 and 46 deleted
	Delete regulations 45 and 46.
41.	Heading replaced
	Before regulation 47 delete the heading "Marking pastoral and timber leases" and insert:
	Division 2 — Marking lease boundaries
42.	
	In regulation 47:
	(a) delete "The" and insert:
	<u>(1) The</u>
	(b) delete "rural";
	(c) delete "These" and insert:

page 58

Licensed Surveyors (General Surveying Practice) Regulations 1961

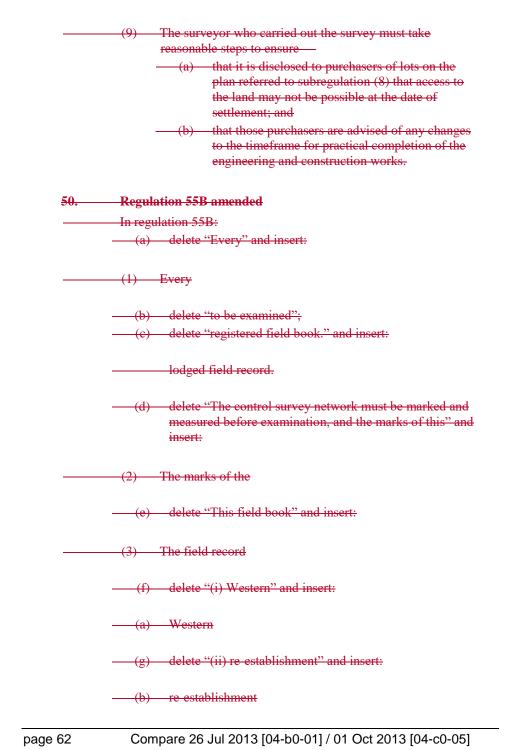
	(2)	These
	(d)	delete "Kilometre" and insert:
	(3)	Kilometre
4 3.		ing replaced e regulation 48 delete the heading "Marking generally" and :
	Divis	ion 3 Other matters relating to marking
44	Regu	lations 48 to 53 replaced
	Delet	e regulations 48 to 53 and insert:
	4 8.	- Positioning of marks
		A mark must clearly indicate the position of the boundary that the mark is intended to indicate.
	49.	<u>Methods of marking</u>
		If there are no improvements indicating the direction of a boundary, the direction must be clearly indicated by trenches, stakes, stone pointers or other appropriate marks on the ground.
	50.	Line clearing
	(1)	Subject to environmental considerations, any new boundary line must be cleared sufficiently to indicate the position of the boundary.
	(2)	A boundary line or part of a boundary line that has not been cleared in accordance with subregulation (1) must be shown in the field record as not having been cleared.
	51.	- Damage to survey marks
	(1)	
		Penalty: a fine of \$1 000.

Compare 26 Jul 2013 [04-b0-01] / 01 Oct 2013 [04-c0-05] Published on www.legislation.wa.gov.au

	(2) A surveyor must report the removal or defacement of a survey mark to the Surveyor General as soon as practic after becoming aware of it.
4 5.	
	In regulation 53A delete "or diagram". Note: The heading to amended regulation 53A is to read:
46	Certificate required if plan not lodged within 2 years Heading replaced
	Before regulation 54 delete the heading " Drafting " and insert
	Part 6 — Drafting
47.	Regulation 54 amended
	In regulation 54:
	(a) delete "plan or diagram, other than a compiled diagra and insert:
	plan, other than a compiled plan within the meaning the <i>Transfer of Land (Surveys) Regulations 1995</i> regulation 4(1),
	(b) in the Table delete "measurements," and insert:
	measurements recorded in the field records,
	Note: The heading to amended regulation 54 is to read: Certificate on plan
4 8.	Heading replaced
	Before regulation 55A delete the heading "Early preparation Certificate of Title" and insert:
Ŧ	Part 7 Surveys of land in special survey areas
49.	Regulation 55A replaced
	Delete regulation 55A and insert:

page 60

55A.	Application of this Part
	This Part applies to a subdivision in a special survey area declared under regulation 26A(4).
55BA.	Early lodgment for dealings
	A plan of survey for a subdivision may be lodged in order for dealings before completion of field marking if the survey is in accordance with this Part.
55BB.	Standard requirements for survey
(1)	The subdivision must have adequate connections to the State geodetic network in accordance with the guidelines issued by the Surveyor General under regulation 26A(5).
(2)	Sufficient control points must be placed in safe and protected areas so as to survive the engineering and construction works.
(3)	The corners of each lot in the subdivision must be marked prior to the plan of survey being lodged in order for dealings.
(4)	Notification to the Western Australian Land Information Authority can be by lodgment of a certificate in a form that is the same as, or sufficiently similar to, the Initial Survey Certificate set out in the guidelines issued by the Surveyor General under regulation 26A(5).
(5)	A certificate lodged under subregulation (4) must state
(a)	 that the marks referred to in subregulation (3) are in place; and
(b)	 that final marking will be carried out when the subdivision has been completed.
(6)	Final marking must be completed not more than 14 days after the day of practical completion of the engineering and construction works.
(7)	These documents must be lodged with the Western Australian Land Information Authority within 14 days after the day on which final marking is completed
	(a) the plan of survey for the subdivision;
	— (b) a field record referencing the final marking;
	 (c) a Final Survey Certificate referred to in regulation 55E.
(8)	The plan and the field record must be annotated
(~)	"Reg. 26A referencing/final marking deferred".



Published on www.legislation.wa.gov.au

	(h) delete "(iii) graphic" and insert:
	— (c) graphic
	— (i) delete "(iv) connections" and insert:
	——(d) — connections
	Note: The heading to amended regulation 55B is to read: Field records for subdivisions in special survey areas
51.	
	In regulation 55C:
	(a) delete "Observed" and insert:
	(1) Observed
	(b) delete "field book." and insert:
	field record.
	(2) Distances
52.	Regulation 55E amended
	— In regulation 55E:
	(a) delete "Inspector of Plans and Surveys" and insert:
	<u>Surveyor General</u>
	(b) delete "regulations 55A to 55F." and insert:
	(c) in the Table delete paragraph (a) and insert:

Licensed Surveyors (General Surveying Practice) Regulations 1961

	 (a) I accept full responsibility for the plan shown on Pla No and the authorised survey it represents;
	no and the autorised survey it represents,
	(d) in the Table in paragraph (b) delete "(Guidance of
	Surveyors)" and insert:
	(General Surveying Practice)
	(e) in the Table in paragraph (d) delete "Field Books" a insert:
53.	
	In regulation 55F:
	(a) delete "Before" and insert:
	(1) Before
	(b) delete "field book" (first occurrence) and insert:
	(c) delete "This field book" and insert:
	(2) The field record
	Note: The heading to amended regulation 55F is to read: Lodgment of final survey certificate and field record
54.	Part 8 heading inserted
	After regulation 55F insert:
5 4	
	Part 8 Miscellaneous matters
55.	
	— Delete regulation 56 and insert:

page 64

56. Grounds for disciplinary action

Whether a surveyor has or has not acted in accordance with these regulations may be taken into account in determining whether there is proper cause for disciplinary action under section 21 of the Act in respect of the surveyor.

Compare 26 Jul 2013 [04-b0-01] / 01 Oct 2013 [04-c0-05] Published on www.legislation.wa.gov.au

page 66