WATER/SEWERAGE

WA301*

Water Agencies (Powers) Act 1984

Water Agencies (Water Use) Amendment By-laws 2012

Made by the Minister for Water under the *Water Agencies (Powers)* Act 1984 section 34.

1. Citation

These by-laws are the *Water Agencies (Water Use) Amendment By-laws 2012.*

2. Commencement

- (a) by-laws 1 and 2 on the day on which these by-laws are published in the *Gazette*;
- (b) the rest of the by-laws on the day after that day.

3. By-laws amended

These by-laws amend the *Water Agencies (Water Use) By-laws 2010*.

4. By-law 10A replaced

Delete by-law 10A and insert:

10A. Use of scheme water in Area 4 — Manjimup scheme water area

- In this by-law —
 coordinate means a Map Grid of Australia (Geocentric Datum of Australia 1994) coordinate for zone 50.
- (2) This by-law applies from 1 September to 30 November 2012.
- (3) The stage of restrictions that applies in relation to the use of scheme water in the Manjimup scheme water area is stage 6.
- (4) The Manjimup scheme water area is the area (around Manjimup) defined by boundaries joining the coordinates in the Table sequentially.

Table		
Point No.	Easting	Northing
1	423568.46	6213447.39
2	423622.84	6206716.95
3	416294.83	6206659.15
4	416310.55	6204688.22
5	412430.10	6204651.65
6	412403.71	6207436.43
7	415077.14	6207463.02
8	415026.25	6213371.91
9	423568.46	6213447.39

(5) The Manjimup scheme water area is shown on the appropriate map in Schedule 4 and a copy of this map is available for inspection at —

- (a) the Department of Water, 168 St Georges Terrace, Perth or 35-39 McCombe Road, Bunbury; and
- (b) the Water Corporation, 629 Newcastle Street, Leederville or Level 3, 61 Victoria Street, Bunbury.

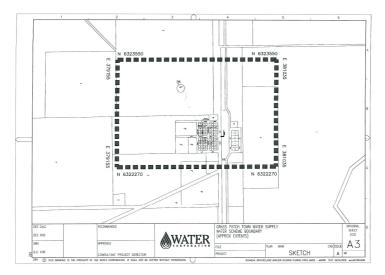
5. Schedule 4 replaced

Delete Schedule 4 and insert:

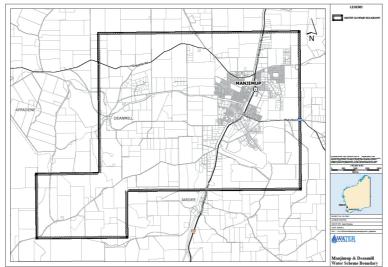
Schedule 4 — Maps of certain scheme water areas

[bl. 10AA(6) and 10A(5)]

Map 1 — the Grass Patch scheme water area



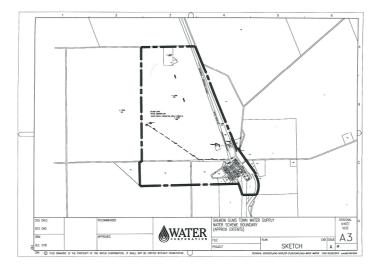
Note: This map is for information only.



Map 2 — the Manjimup scheme water area

Note: This map is for information only.





Note: This map is for information only.

BILL MARMION, Minister for Water.

Date: 17 August 2012.